"At-a-Glance" Report Summary Property Information & Applicable Criteria



Resource Address: 820 Fort Stocton Drive	APN:
Resource Name (per HRB naming policy): Not Applic	able
Resource Type: commercial building	Will you be Submitting a Mills Act Application Following Designation? Y □ N ■
Date of Construction: 1912 Arcl	hitect/Builder: Unknown /McFadden and Buxton
Prior Resource Address (if relocated): N/A	
Date of Relocation: N/A	
Applicant's Name: Nexus Planning & Research Address: 2801 B Street, #100	Owner's Name: Affordable Development 820, LLC
Address: 2801 B Street, #100	Address: 10850 Wilshire Boulevard, Suite 1050
San Diego, CA 92102	Los Angeles, California 90024
Phone #: 619-985-9280 Email: jennifer@nexplanning.com	Phone #:
Email: jennifer@nexplanning.com	Email:
	who/which is significant in s):
☐ HRB Criterion C as a good/excellent example of N/A	 4
☐ HRB Criterion D as a notable work of ☐ Previously established as a Master ☐ Pro	, a Master N/A
☐ HRB Criterion E as a property which has been determented the National Register of Historic Places or is listed or has Preservation Office for listing on the State Register of H	
☐ HRB Criterion F as a contributing resource to the	Historical District.
Are interior elements/features included in the notify Yes, list elements and location:	omination and proposed for designation? □ Yes

"At-a-Glance" Report Summary Required Forms and Documentation



Circle Yes or No, indicating whether or not the following required documentation has been provided:

Report Copies Y N Provide one copy of the Historical Re	esource Research Report, double sided and stapled
Department of Parks and Recreation Forms Y ✓ N ☐ Primary Record (523a) Y ✓ N ☐ BSO Record (523b) Y ☐ N ✓ Archaeological Record (523c) (if applicable) Y ☐ N ✓ District Record (523d) (if applicable) Y ☐ N ✓ Locational Map (523j) (if applicable) Y ☐ N ✓ Sketch Map (523k) (if applicable) Y ☑ N ☐ Continuation Sheet (523l)	licable)
Attachment A Y ✓ N ☐ Assessor's Record Y ✓ N ☐ Notice of Completion Y ✓ N ☐ Water Sewer Records Y ✓ N ☐ Building Permits Y ✓ N ☐ Site Plan with Footprint Y ✓ N ☐ County Lot & Block Book Y ✓ N ☐ Previous Survey Forms	Attachment B Y N Chain of Title Y N Directory Search Y N Deed from the Date of Construction
Attachment C Y \(\vert \) N \(\cdot \) City SD 800 Scale Eng Maps Y \(\vert \) N \(\cdot \) USGS Maps Y \(\vert \) N \(\cdot \) Original Subdivision Map Y \(\cdot \) N \(\vert \) 1886/1887 Sanborn Y \(\cdot \) N \(\vert \) 1906 Sanborn Y \(\cdot \) N \(\vert \) 1921 Sanborn Y \(\cdot \) N \(\vert \) 1950 Sanborn Y \(\vert \) N \(\vert \) 1956 Sanborn	Attachment D Y ☑ N ☐ Historical and Transitional Photos Y ☑ N ☐ Current Photos of North Elevation Y ☑ N ☐ Current Photos of East Elevation Y ☑ N ☐ Current Photos of South Elevation Y ☑ N ☐ Current Photos of West Elevation Y ☐ N ☑ Photos with a key floor plan (for interiors under consideration) Attachment E Y ☐ N ☑ Criterion A Documentation Y ☐ N ☑ Criterion B Documentation Y ☑ N ☐ Criterion C Documentation Y ☐ N ☑ Criterion D Documentation Y ☐ N ☑ Criterion E Documentation

Historical Resource Research Report

January 25, 2023

Revised May 19, 2023 June 12, 2023

820 Ft. Stockton San Diego, CA 92103

Prepared by:

Jennifer Ayala, RA, LEED AP
Principal Architect

Submitted to:

The City of San Diego Historical Resources Board 1222 First Avenue, Fifth Floor San Diego, California 92101

Prepared for:
Affordable Development 820, LLC.
10850 Wilshire Boulevard
Suite 1050
Los Angeles, California 90024



2801 B Street, Suite 100 San Diego, CA 92102 Tel. (619) 985-9280

PRIMARY RECORD

Primary # HRI # Trinomial

NRHP Status Code 6Z Other Listings

Review

Code Reviewer Date

Page 1 of 213 *Resource Name or #: 820 Fort Stockton Drive

P1. Other Identifier: n/a

*P2. Location: Not for Publication X Unrestricted

*a. County San Diego and (P2c, P2e, and P2b or P2d. Attach a Location Map as necessary.)

*b. USGS 7.5' Quad La Jolla Date 2015 T; R; of of Sec; B.M.

c. Address: 820 Fort Stockton Drive City: San Diego Zip: 92103

d. UTM: (Give more than one for large and/or linear resources) Zone __, ____ mE/ ____ mN

e. Other Locational Data: (e.g., parcel #, directions to resource, elevation, decimal degrees, etc., as appropriate) APN 444-411-07

*P3a. Description: (Describe resource and its major elements. Include design, materials, condition, alterations, size, setting, and boundaries)

820 Fort Stockton Drive (Property) is a legal lot measuring 3,999 square-feet, located on the northeastern corner of Fort Stockton Drive and Goldfinch Street in the Mission Hills Neighborhood of the Uptown Community Plan Area in the City of San Diego. The Property contains one rectangular, single-story, wood-framed commercial building measuring 1,612 square-feet. The Property's date of construction is 1912. The 1912 Property is a one-story building with rectangular and asymmetrical massing and Craftsman Bungalow characteristic features. The Property has a raised wood floor, concrete foundation, wood-frame, shiplap wood-siding, and a hipped-roof with open-faced gables, exposed eaves, and composition shingles. In general, the Property contains wood-framed doors and wood-framed windows. The Property also contains non-original sash-less windows (four glass and two plastic). The Property's wood-framed sash windows are double hung and fixed styles. The Property was initially developed as a residential duplex; with two formal porch entries. One of the porch entries faces Fort Stockton Drive and was historically addressed as 820 Fort Stockton Drive. The second front porch entry faces Goldfinch Street and was historically addressed as 4053 Goldfinch Street. Both porches are asymmetrically located on the left side of their elevations, containing open-faced gable roofs supported by columns, piers, and balustraded walls. The Property's materials are generally in poor condition with rotted wood siding,

P5a. Photograph



inoperable windows, decayed and deteriorating foundation, a rotted and collapsing front porch, and two failing chimneys.

(See Continuation Sheet for additional information and discussion.)

*P3b. Resource Attributes: (List attributes and codes)_HP2

*P4. Resources Present: X Building

Structure Object Site District

Element of District Other (Isolates, etc.)

P5b. Description of Photo: (view, date, accession #) December 2022, view from southwest corner of site

*P6. Date Constructed/Age and Source:

X Historic Prehistoric Both

*P7. Owner and Address:

Affordable Development 820, LLC 10850 Wilshire Blvd. Ste 1050 Los Angeles, CA 90024

*P8. Recorded by: (Name, affiliation, and address) Jennifer Ayala, RA LEED AP | Nexus Planning & Research

2801 B Street, #100; San Diego, CA 92102

*P9. Date Recorded: January, 2023

*P10.Survey Type: (Describe) Intensive

*P11. Report Citation: (Cite survey report and other sources, or enter "none.")

*Attachments: NONE Location Map X Continuation Sheet X Building, Structure, and Object Record Archaeological Record District Record Linear Feature Record Milling Station Record Rock Art Record Artifact Record Photograph Record

X Other (List): Attachments A-F

Primary #

HRI#

BUILDING, STRUCTURE, AND OBJECT RECORD

*Resource Name or #820 Fort Stockton Drive

*NRHP Status Code

5S2

Page 2 of 213

B1. Historic Name: 820 Fort Stockton Drive **B2. Common Name:** 820 Fort Stockton Drive **B3.** Original Use: Residential/Multi-Family **B4. Present Use:** Commercial/Vacant

*B5. Architectural Style: Craftsman Bungalow

***B6. Construction History:** (Construction date, alterations, and date of alterations)

Perry David Griswold (P.D. Griswold) took ownership of Lots 9, 10, 11, and 12, Block 47, Arnold & Choate's on April 21, 1908. Griswold engaged with McFadden and Buxton to erect three individual residential buildings across all four lots. The buildings were completed on September 11, 1912. P.D. Griswold maintained the Property as two separate dwellings connected by a common wall, and his wife, Olive Griswold, continued to rent the property out after his death in 1916. Olive Griswold died in 1931, and the Property was sold by her estate in 1935 to Isabel T. Ayres; Ayres continued to maintain the Property as a rental property. The Property was converted to a commercial use (pet shop) between 1945 and 1947. Alterations include: Fort Stockton front-porch was partially enclosed. New sash-less windows were installed from top of balustrade to bottom of porch header on west side of porch (before 1947); Fort Stockton Drive front-porch door was removed, relocated, and reconfigured (before 1947); Fort Stockton Drive front-porch wood plank floor was removed and replaced with plywood (between 1949 and 1964); rear courtyard was infilled: floor, roof, and wall with plastic windows and vertical wood security bars (before 1921); southeast corner rear porch enclosed (before 1921); dwelling unit facing Fort Stockton converted from residential duplex to commercial shop. (1945); kitchens and devising walls removed (1959); and wood security grills added to (14) windows: (1) Goldfinch Street front porch; (11) at east elevation; and (2) at north elevation.

*B7. Moved? X No Unknown Date: N/A Original Location: Yes *B8. Related Features: N/A B9a. Architect: Unknown b. Builder: McFadden and Buxton *B10. Significance: N/A Area: N/A Period of Significance: 1912 Property Type: Single-Family Applicable Criteria: 820 Fort Stockton Drive was assessed under The Historical Resources Guidelines of the City of San Diego's Land Development Manual's Criteria for its potential historical significance. The Property does not represent its historic context through the HRB Criteria: The Property does not exemplify or reflect special elements of any aspect of the City's, community's or neighborhood's development under Criterion A: Community Development. "Special elements" under that criterion are "resources that are distinct among others of their kind or that surpass the usual in significance." The Property is not significant under Criterion B: Person or Event, as no persons or events of importance were found to be associated with the Property. 820 Fort Stockton Drive's 1912 representation of the Craftsman architectural style is no longer intact due to significant alterations and deterioration resulting in a lack of Materials, Design, and Workmanship. Therefore, the Property no longer embodies the characteristics of a style, type, period, or method of construction at a level necessary for significance under Criterion C: Architecture. The Property's architect may be Master Architect William H. Wheeler; however, historical evidence does not confirm this as fact. The Property's builder (McFadden and Buxton) is not currently considered or eligible for consideration as a Master Builder. Therefore, Criterion D: Work of a Master, does not apply. Neither Criteria E nor F apply to the

B11. Additional Resource Attributes: (List attributes and codes)

*B12. References: Published authorities on Vernacular Architecture; City Building Records; County Assessor's records; City Water and Sewer Records; San Diego City Directories; the Union Tribune archives, and others, see continuation sheets.

B13. Remarks: Sketch Not-to-Scale, nearest cross streets are: Goldfinch Street and Fort Stockton Drive

*B14. Evaluator: Nexus Planning & Research: J Ayala, RA, LEED AP

*Date of Evaluation: January, 2023

(This space reserved for official comments.)

Property. See continuation sheets for Integrity.

(Sketch Map with north arrow required.)



DPR 523A (9/2013) *Required information

Primary# HRI # Trinomial

CONTINUATION SHEET

Property Name: 820 Fort Stockton Drive

Page <u>3</u> of <u>213</u>

P3.A Building Description

820 Fort Stockton Drive (Property) is a legal lot measuring 3,999 square-feet, located on the northeastern corner of Fort Stockton Drive and Goldfinch Street in the Mission Hills Neighborhood of the Uptown Community Plan Area in the City of San Diego.

The Property contains one rectangular, single-story, wood-framed commercial building measuring 1,612 square-feet. According to a County of San Diego recorded Notice of Completion, the Property was constructed in 1912 by McFadden & Buxton for P. D. Griswold. According to a San Diego County Lot Block Book Page, the Property was first assessed with improvements in 1912. Therefore, for the purposes of this Historical Resources Research Report (Report), the Property's date of construction is 1912.

The 1912 Property is a one-story building with rectangular and asymmetrical massing and Craftsman Bungalow characteristic features. The Property has a raised wood floor, concrete foundation, wood-frame, shiplap wood-siding, and a hipped-roof with open-faced gables, exposed eaves, and composition shingles. In general, the Property contains wood-framed doors and wood-framed windows. The Property also contains non-original sash-less windows (four glass and two plastic). The Property's wood-framed sash windows are double hung and fixed styles.

The Property was initially developed as two separate dwellings connected by a common wall with two formal porch entries. (Historical research reveals that the Property was called a "duplex" for the first time in 1945. See Pages 37-39 for discussion regarding the history of attached single-family dwellings in San Diego.) One of the Property's porch entries faces Fort Stockton Drive and was historically addressed as 820 Fort Stockton Drive. The second front porch entry faces Goldfinch Street and was historically addressed as 4053 Goldfinch Street. Both porches are asymmetrically located on the left side of their elevations, containing open-faced gable roofs supported by columns, piers, and balustraded walls.

South Elevation

The Property's south elevation faces Fort Stockton Drive. It contains a gable-roofed wood-floor porch projecting from the Property's main rectangular form. The south elevation's open-faced gable is finished with horizontal wood siding and a wood lattice attic vent within the gable eave. The partially enclosed front porch is framed by balustraded walls finished with horizontal wood siding and a plywood floor. Two square wood posts with square capitals support the porch's gable-front roof. The posts are sitting on battered piers finished with wood siding. The elevation contains a grouped French door with a frame-less fixed style side-lite (within the porch) and three (3) double-hung sash windows. The far eastern side of the south elevation contains a recessed rear entry with a solid wood door accessed from a concrete stoop. A failing wood outrigger supports the east side's extended roof eave. The south elevation's materials are generally in poor condition with rotted wood siding, inoperable windows, decayed and deteriorating foundation, and a rotted and collapsing front porch.

West Elevation

The Property's west elevation faces Goldfinch Street. The main body of the west elevations contains an open-faced gable roof located on the north end of the elevation and a gable eave-edge along the south

Primary# HRI # Trinomial

CONTINUATION SHEET

Property Name: 820 Fort Stockton Drive

Page 4 of 213

half of the roof. The elevation's front porch is partially enclosed, "L" shaped, and located at the north end of the west elevation projecting from the main open-faced gable-roof. Similar to the Fort Stockton Drive facing porch, the Goldfinch Street porch contains an open-faced gable roof with exposed wood eaves, balustraded half-walls finished with horizontal wood siding, and a wood-plank floor. The elevation's doors and windows include: a solid wood door with vertical lites (within the porch), one (1) double-hung sash window with vertical wood security grill (also within the porch), three (3) double hung sash-windows, a fixed single lite window, and three fixed, sash-less windows at the Fort Stockton Drivefacing porch. The west elevation also contains two brick chimneys. One of the chimneys is centered on the primary open-faced gable roof and the other chimney is located at the hip-roof junction. Both chimneys are finished with red brick with bricks extruding from the body of the chimney in a decorative gridded pattern. Unique to the Goldfinch front porch, the gable roof is supported by full-height battered columns finished entirely with horizontal wood siding. The west elevation's materials are generally in poor condition with rotted wood siding, inoperable windows, decayed and deteriorating foundation, a rotted and collapsing front porch, and two failing chimneys. The mortar between bricks is disintegrating causing bricks to come loose and fall.

North elevation

The Property's north elevation faces a narrow side yard. The elevation contains the primary gable-roof's eave edge and is finished with horizontal wood siding. The north elevation's windows include two (2) double-hung sash windows and a fixed single-lite window. The majority of the Property's foundation along this elevation is no longer extant.

East Elevation

The Property's east elevation faces the Property's rear yard. The east elevation's north side contains an open-faced gable roof with wood-lattice attic vent and exposed wood eaves. The gable face contains two (2) double-hung wood-sash windows with vertical wood security grills and a door with a half lite window. The east elevation's south side contains a gable eave edge with exposed wood eaves. The far southern side contains a single, plastic ribbon window with vertical wood security grill. The center of the elevation contains floor to ceiling plastic windows in fixed and jalousie styles and vertical wood security grills. The east elevation's materials are generally in poor condition with rotted wood siding, inadequate foundation and porch structural support, plastic windows, and areas of decayed and deteriorating foundation.

The Property's site contains concrete pads, concrete sidewalks, and mature landscaping.

B.6 Construction History

Construction per Assessor Building Record (See Attachment A)

<u>Dates</u> <u>Details on Record</u>

1914 Assessor's Parcel Number 444-411-07

1 Stories Single

Use: Double, Pet Shop Standard construction

Primary# HRI # Trinomial

CONTINUATION SHEET

Property Name: 820 Fort Stockton Drive

Page <u>5</u> of <u>213</u>

Concrete foundation

2x4, 16" on center, Frame structure

Siding: ½" x 6" shiplap

Double-hung wood frame windows with screens Gable roof with 1/3 pitch and composition shingles

2 fireplaces

Convert to pet shop in 1945 (E)

845 sf unit + 767 sf unit, total of 1,612 sf

199 sf wood (2) covered porch

15 sf wood uncovered porch

9 sf stair

58 If fence

Notes: Plumbing removed from "shop" in 1956

Entire building used for pet shop, no longer used as dwelling by 1969

Notice of Completion (Attachment A.2)

10/1/1912

Per Notice of Completion filed on October 1, 1912, P.D. (Perry David) Griswold owned Lots 9, 10, 11, and 12, of Block 47, Arnold & Choates Addition, upon which McFadden & Buxton completed the erection of three houses on September 11, 1912.

Water and Sewer (See Attachment A.3.)

City of San Diego Records Staff confirmed no water or sewer record connections are on file. November 18, 2022, contact: Dritjon Nikillari

<u>Building Permits per Assessor's Building Record, Union Tribune Archives, and City of San Diego Records:</u> (See Attachment A.4.)

Historical research reveals a building permit notice for a residence located at Getti (Fort Stockton today) and Goldfinch by P. D. Griswold, along with two other residences in the general vicinity. This could be a building permit for the Property; however, it should be noted that the permit describes a "Residence". The permit does not describe two separate dwellings connected by a common wall. Therefore, it is possible that this permit does not describe the Property. Regardless, it is included for reference.

Date	Permit #	Туре	Scope of Work	Designer/Contractor
6/14/19121	San Diego Union Permit Notice	Building	P. D. Griswold, eight room residence, Getti and Goldfinch, \$2,750	Not noted
6/14/1944	San Diego Union Permit Notice	Building	P. D. Keeley. Per self. Repairs. 820 Ft. Stockton: \$200	Self
8/16/1954	23582	Electrical	Neon sign	Q.R.S Neon Co. Ltd.
8/16/1954	23582	Building	Neon sign	Q.R.S Neon Co. Ltd.

DPR 523L (Rev. 1/1995) (Word 9/2013)

5

¹ San Diego Union. "Day's Permits Total \$60,800". Page 13.

State of California Natural Resources Agency	Primary#
DEPARTMENT OF PARKS AND RECREATION	HRI#
	Trinomial
CONTINUATION SHEET	
Property Name: 820 Fort Stockton Drive	
Page <u>6</u> of <u>213</u>	

10/11/1954	23582	Final approval of work		
2/27/1976	Unclear	Final approval of work	Unclear	
9/2/1998	5401406.98	Sign	Gift shop sign	
5/19/1999	E502645-99	Electrical	Underground conversion	Call Doug Electric

Site Plan with Building Footprint and Additions (See Attachment A.5.)

A site plan is included in this report's Attachments.

Lot Block Book Page (See Attachment A.6.)

The County of San Diego Lot Book Page shows that the Property was first assessed with improvements for tax purposes in 1912 under P. D. Griswold's ownership.

Previous Survey Forms (See Attachment A.7.)

CHRID: The City of San Diego's online database, California Historical Resources Inventory Database (CHRID) does not include a DPR for the Property.

A historic resources survey was prepared in 1980 titled, Historic Resources Inventory for "Uptown Area, San Diego" completed by the University of San Diego, June 1981 and prepared by Dr. Ray Brandes, Project Director. The Property was not included in this survey.

A historic resources survey was prepared in 1990 - 1993 titled, "Uptown Survey". It was completed by Office of the City Architect, City of San Diego Planning Department. The Property was not included in this survey

The 2016 Uptown Community Plan Update included the Property within its list of Potential Individual Resources. Analysis of 2016 Historic Survey²

Analysis of 2016 Historic Survey, See Appendix A.6 for a copy of this form.

2016 Historic Survey		Nexus Analysis	
1. "1910" Per Nexus research, the Property was built in 1912.		Per Nexus research, the Property was built in 1912.	
2.	"Minimally altered"	Per Nexus research, the Property contains significant alterations that are not consistent with the Secretary of the Interior Standards.	
3.	"Craftsman Bungalow"	See Analysis of Criterion C for more information about architectural style. Nexus evaluation: Craftsman Bungalow.	
4.	"HP02" No, the property is not a single-family residence. The proper code is HP06 for a "1-3 stories commercial building".		

² City of San Diego and Historic Uptown Community Plan Area Historic Resources Survey Report.

State of California	Natural Resources Agency
DEPARTMENT OF P	ARKS AND RECREATION

Primary# HRI # Trinomial

CONTINUATION SHEET

Property Name: 820 Fort Stockton Drive

Page _ 7 _ of _ <u>213</u> _

5.	"5S3"	Per Nexus research and evaluation, contained herein, the Property is not eligible for local listing or designation.
6.	"One Part Commercial"	Per Nexus analysis this building type does not fit the actual building which is reminiscent of residentially scaled buildings.
7.	"Not a District Contributor"	Does not apply.

Chain of Title (See Attachment B.1.)

The Property was built in 1912; property owners are listed below, from 1908 through 2023.

	Dates	Total Years	Owner
1	1908	-	Wm. M. Herbert and Genevieve A. Herbert
2	1908 – 1916	8	P. D. Griswold and Olive B Griswold
	1916 - 1935	19	Olive B Griswold
3	1935 – 1944	9	Isabel T. Ayres
4	March 1944 – July 1944	<4	Frank D. Keeley
5	1944 – 1946	2	Sidelle Pearl and Edith Pearl Abramowitz
6	1946 – 1947	1	Albert Greene
7	1947 – 1952	5	William Albert Greene
8	1952 – 1956	4	Albert Greene and Gladys Irene Greene
9	1956 – 1956	<1	James Marlow and Kathyrn Marlow
10	1956 – 1971	15	Roy B. Olson and Hilda Olson
11	1971 – 2017	46	Albert J. Regis and Carol Jean Regis
12	2017 – 2018	1	Carol Jean Regis
13	2018 – 2021	3	Robert W. Regis, Surviving Trustee
14	2021 – 2023	2	Affordable Development 820, LLC

San Diego City Directory – through today (See Attachment B.2.)

The Property's list of occupants from 1926 through 2017 was compiled from directory archives hosted on the following websites: https://www.sandiego.gov/digitalarchives/collections/city-directories/
https://www.lightboxre.com/product/edr-environmental-data-resources/ and https://archive.org/

Deed from Date of Construction (Attachment B.3.)

P. D. Griswold took ownership of the Property in April of 1908 and according to a Notice of Completion and the County of San Diego Lot Block Book Page, the Property was developed in 1912.

Architect: Not clear

The Property's architect may potentially be identified as Master Architect William H. Wheeler. See Criterion D discussion.

Builder: McFadden & Buxton

State of California	Natural Resources Agency
DEPARTMENT OF P	ARKS AND RECREATION

Primary# HRI # Trinomial

CONTINUATION SHEET

Property Name: 820 Fort Stockton Drive

Page <u>8</u> of <u>213</u>

According to Notice of Completion, McFadden & Buxton were responsible for construction in 1912 of three individual houses built across four parcels, Lots 9, 10, 11, and 12 on Block 47 of Arnold and Choate's Addition. The Property is located on portions of Lots 10 and 12. Therefore, for purposes of this Report, the Property's builder is assumed to be McFadden & Buxton.

Maps (Attachment C.1 and C.2.)

Copies of the 800 scale Engineering, the USGS Maps, and original Subdivision Map are included within the Attachments.

Sanborn Fire Insurance Maps (Attachment C4.)

Sanborn Fire Insurance Maps for the Property are available for the following years:

Year	Sanborn Map		
1921	Property contains:		
	 Residential building containing two "D"s (Dwellings) addressed as 4053 Goldfinch and 820 Fort 		
	Stockton Drive		
	Front porches on Goldfinch and Fort Stockton Drive		
	Both porches are "L" shaped		
	Rear courtyard		
1950	Changes:		
	Front porch at Fort Stockton Drive shows modification with chamfered corner, infill		
	Corner unit is labeled "S" (Store)		
1956	No changes		
1959	No Changes		
1960 No Changes 1962 No Changes			
		1965	No Changes
1970	No Changes		

Historical Photos (See Attachment D1.)

Historical photographs were located from the following sources:

- https://missionhillsheritage.org/
- The San Diego History Center;
 - o Filename: 13997-1 Aerial Mission Hills 1947 OBJECTID: 13997-1 Date: 1947
 - o Filename: 2007 93-859 OBJECTID: 2007 93-859 Date: 1/8/1967
- https://www.web.edrnet.com/ordering/switchboard/login.aspx
 - o 1949 Aerial
 - o 1953 Aerial
 - o 1964 Aerial
 - o 1966 Aerial
 - o 1970 Aerial
 - o 1979 Aerial
 - o 1994 Aerial

Current Photographs (See Attachment D2.)

State of California Natural Resources Agency DEPARTMENT OF PARKS AND RECREATION	Primary# HRI # Trinomial
CONTINUATION SHEET	
Property Name: 820 Fort Stockton Drive	
Page 9 of 213	

The Property was photographed in December of 2022 for this Report.

B.6.1 Alterations

The Property contains the following alterations:

	Alteration	Date	Notes
1.	The Fort Stockton Drive front- porch was partially enclosed. New sash-less windows were installed from top of balustrade to bottom of porch header on west side of porch.	Before 1947, according to historical photographs, see appendix D.1; #1 and #2.	Original 'L' shaped, porch is now rectangular. Porch floor-area reduced. Added windows lack sashes.
2.	The Fort Stockton Drive front- porch door was removed, relocated, and reconfigured (a full-height, sash-less, side-light was added).	Before 1947, according to historical photographs, see appendix D.1; #1 and #2.	Area that was initially outdoors, is now interior space. Added sidelight lacks sashes.
3.	The Fort Stockton Drive front- porch wood plank floor was removed and replaced with plywood.	Historical research did not reveal evidence to date this alteration.	Probably, before 1947 because material change is aligned with new front door location.
4.	Rear courtyard was infilled: floor, roof, and wall with plastic windows and vertical wood security bars added.	Estimated between 1947 and 1964 based upon historical photographs. Courtyard is present in 1947 SDHC historical photograph and in 1949 historical aerial. However; it is no longer visible in 1964 historical aerial.	Infill floor does not have adequate structural posts or foundation and the exterior wall is plastic.
5.	Rear porch at southeast corner enclosed.	Before 1956, according to Assessor's Building Record and before 1921 according to Sanborn Fire Insurance Map.	Plastic window added, similar to courtyard in-fill. Roof slope creates low ceiling condition; therefore, roof was probably extended to cover area, hence the added outrigger that is currently failing. Solid wood door, accessed from concrete pad, is not original.
6.	Dwelling unit facing Fort Stockton Drive converted from two separate dwellings connected by a common wall to commercial shop.	1945, according to Assessor's Building Record.	

Primary# HRI # Trinomial

CONTINUATION SHEET

Property Name: 820 Fort Stockton Drive

Page <u>10</u> of <u>213</u>

7. Dwelling unit facing Goldfinch
Street converted from
residential unit to commercial
pet shop, by removing devising
walls and kitchen.

1959, according to Assessor's Building Record and city directory research.

8. Wood security grills added windows. (1) at Goldfinch Street front porch; (11) at east elevation); and (2) at north elevation.

Historical evidence did not reveal exact date; however, the wood grills all match and were probably installed at the same time.

B.10 Significance

Historic Context Statement: Uptown Community

The founder of modern San Diego was Alonzo Erastus Horton, who arrived in San Diego on April 15, 1867. Upon Horton's arrival, he immediately purchased 960 acres of what is now downtown San Diego for 27.5 cents an acre. Horton advertised widely, gave to people who could develop their holdings, offered free quarter lots to those who promised to build houses, and donated land to churches. Horton saw the San Diego harbor as a great natural asset and believed that wharves would be of immense aid in the development of the new town site. His wharf at the foot of Fifth Street came to be the entrance to the city in the nineteenth century.

Soon after the purchase of Horton's Addition, San Diego experienced a real estate boom. Some 226 blocks of Horton's Addition sold with such rapidity that Horton complained of handling such a volume of money. At the end of 1870, prospects for San Diego looked bright. Assessed valuation of real estate in the city was \$2.28 million with a population of about 3,000. There were 915 occupied houses and 69 business buildings

In early 1871, it was announced that the Texas and Pacific Railroad Line would be built linking San Diego with the east via Texas. The city prepared for a glowing future. However, by 1873 the railroad still had not arrived. Depression soon settled over the city. The city's population had fallen from approximately 4,000 to 2,000, and many left San Diego to find prosperity elsewhere. Periods of booms and busts would plague San Diego for the remainder of the decade. Nevertheless, during the 1870s, the telephone, telegraph, and electricity arrived in San Diego, and the water supply was improved.

Throughout the early 1880s, San Diego experienced a massive real estate boom. During this period, San Diego real estate was being bought and sold almost as fast as maps could be drawn up. In 1886, San Diego's first electric streetlights cast their glow over newly graded streets. Trolley lines were laid down, and by 1888, the city had approximately 37 miles of trolley tracks. By 1890, San Diego's population reached 16,200. While San Diego grew in population during the boom, it also expanded physically. The creation of inter-urban transportation led to the development of the neighborhoods within the city including La Jolla, Pacific Beach, Ocean Beach, Grantville, Florence Heights, and University Heights.

Primary# HRI # Trinomial

CONTINUATION SHEET

Property Name: 820 Fort Stockton Drive

Page <u>11</u> of <u>213</u>

Between the Crash of 1888 and the beginning of planning for the Panama-California Exposition in 1909, San Diego continued to grow as the population increased from 16,200 in 1890 to 39,600 in 1910. In business and commerce, the city experienced solid and steady growth. Agricultural production in the county grew and became one of the mainstays of the economy. Much of the town was concerned with local businesses--wholesale, retail, and service. Major business enterprises such as electric power, streetcars and ferries were developed by John Spreckels, while other enterprises were begun by E.W. Scripps.

The area of San Diego known as Uptown is located just north of the Centre City Area on a level mesa that is dissected by heavily vegetated canyons and borders two major parks, Presidio and Balboa. Uptown contains some of the oldest neighborhoods in San Diego and exhibits a range of historic architectural types and abundant landscaping.

According to Lawrence R. Ford, author of The Historical Evolution of the San Diego Cityscape:

"Downtown was not the only area that experienced a building boom in Victorian times. Residential districts to the north and east thrived: Uptown, the area north of downtown and called Horton's Addition was legally recorded in 1867 and encompassed land that had previously been an Indian reservation. The Florence Hotel was constructed in 1883 at the corner of Third and Fir, and although considered to be "in the sticks" was still the showplace of San Diego during the 1880s."

"Fifth Avenue was graded as far north as Ivy in 1885, thus paving the way for development in the area. Date, Cedar, Elm, Third and Fourth were also graded that year. The San Diego Street Car Company, offering horse or mule drawn cars on tracks, opened a line in 1886 and the route through Uptown went up Fifth to Fir to accommodate the Florence Hotel."

"By 1887, a route was constructed all the way to University Avenue (now Normal Street) thus allowing low density, linear development to occur as far as two miles from downtown during the boom of the late 1880s. In 1888, over one hundred new homes were built with many more people living in hotels and boarding houses."

"During the boom of the eighties land appreciated by the hour and reached fantastic prices before the inevitable bust followed. The boom ended long before all of Uptown could be developed. Development was fairly dense south of Laurel, but there was none north of Walnut until 1894. By 1904, only 23 percent of Uptown was developed, mostly single-family houses. Sixth Avenue was not graded until the 1890s but it soon became a prestigious location."

"Uptown was an ideal suburban, park side location during Victorian times and six San Diego mayors lived there between 1873 and 1915, along with a former governor of California. Many of the beautiful mansions of this period remain, although a great many have been torn down to make way for the new high-rise office and condominium structures now going up. Many historic sites are located in Uptown such as the Long-Waterman house, Britt Scripps house, Torrance House, and the Temple Beth Israel, one of the first synagogues in California."

Primary# HRI # Trinomial

CONTINUATION SHEET

Property Name: 820 Fort Stockton Drive

Page <u>12</u> of <u>213</u>

As Mr. Ford concluded, "[a]II in all, the landscape of Uptown makes for San Diego's best temporal collage as remnants and relics from all of San Diego's eras can be seen there from 1887 mansions, to 1920's bungalows, to 1970's condominiums."

History of Mission Hills Neighborhood

The first wave of development in Uptown, 1885-1909, began closest to downtown and progressively moved northwards but did not quite reach the neighborhood of Mission Hills. The majority of Mission Hills' development takes place during the historic context theme of "The Panama-California Exposition and Streetcar Suburbs: 1909-1929". Development interest in this time period was boosted by the announcement of the 1915 Panama-California Exposition ("1915 Exposition") which spurred a doubling of San Diego's population. During this time development was pushed to the farthest reaches of the mesa top made possible by the expansion of transit lines. By 1925 the San Diego Electric Railway had a rail line that extended through to the farthest reaches of the Uptown Community, including Mission Hills. The rail line extended along the neighborhood's development spine, Fort Stockton Drive, ending at Arista Street. While Craftsman style remained popular, residential design in Mission Hills was heavily influenced by the 1915 Exposition's Spanish Colonial Revival architecture leading to the popularity of Spanish Eclectic and Mission Revival styles. By the 1930's most of Mission Hills was completely developed.

The neighborhood of Mission Hills covers a significant portion of the northwestern area of the Uptown Community planning area. And within that boundary, it has a variety of micro-planning areas. One of the first micro-planning areas of Mission Hills to develop, an area referred to as North Florence Heights is comprised of 96 properties and dates back to 1903 when the San Diegan horticulturist, Kate Sessions purchased tracts of this subdivision. She originally used the land to grow plants and trees, establishing a nursery at the intersection of West Lewis and Stephens Streets. She later convinced John Spreckels to extend the San Diego Electric Railway streetcar into the community, enabling its residential development. Kate Sessions influenced the overall character of the neighborhood through the planting of street trees, Queen Palms, pink concrete sidewalks, and turf parkways.

The area immediately surrounding the Property contains a mix of commercial and residential uses (including single- and multi-family densities). The Arnold & Choates Addition was filed in 1872. However, historical research shows that the neighborhoods development did not take off until 1906. According to the California Historical Resources Inventory Database (CHRID) there are twenty-seven historically designated homes located in the Mission Hills neighborhood and between 1906 and 1912; and twenty-eight historically designated homes built in 1928. CHRID shows a steady pace of development from 1913 through 1921 with between eleven and thirty-nine homes being built each year. The earliest map of the area, a 1921 Sanborn Fire Insurance Map, shows that the Property's vicinity was densely developed by 1921 with residential uses along most neighborhood streets and commercial uses located along Washington Street.³

³ Sanborn Fire Insurance Maps. 1921.

Primary# HRI # Trinomial

CONTINUATION SHEET

Property Name: 820 Fort Stockton Drive

Page <u>13</u> of <u>213</u>

As shown on Sanborn Fire Insurance Maps and in historical photographs, the Property's setting changed dramatically during the last half of the twentieth century as the neighborhood's demand for more residential units and commercial space grew. In response, a number of single-story residential buildings were demolished for low and mid-rise apartment buildings, including The Green Manor at 4041 lbis Street in 1970, and a number of residential buildings located one and two blocks north and south of Washington Street were converted or redeveloped into commercial uses. New buildings tended to be at least two-stories tall and designed in Modern or Contemporary architectural styles, popular at the time

History of Property's Development

According to grant deeds, Perry David Griswold (P.D. Griswold) took ownership of Lots 9, 10, 11, and 12, Block 47, Arnold & Choate's on April 21, 1908. Griswold engaged with McFadden and Buxton to erect three houses on the lots. All three houses were completed on September 11, 1912. The Property is located on portions of Lots 10, 11, and 12.

P.D. Griswold maintained the Property as a rental with two separate dwellings, and his wife, Olive Griswold, continued the use after his death in 1916.⁴ Olive Griswold died in 1931, and the Property was sold by her estate in 1935 to Isabel T. Ayres; Ayres continued to maintain the Property as a rental with two separate dwellings throughout her ownership, eleven years, culminating with her death. The Ayers estate conveyed the Property to Frank D. Keeley in April and March of 1944. Mr. Keeley owned the Property for approximately four months, conveying it to Sidelle Pearl and Edith Pearl in July of 1944.

William Albert and Gladys Irene Greene assumed ownership of the Property from the Sidelle Pearl and Edith Abramowitz (ne' Pearl) estate in 1946. According to historical research the Property's southern half, 820 Fort Stockton Drive, was converted to a commercial use (pet shop) between 1945 and 1947. The Property's Assessor's Building Record estimates it was converted in 1945, and 1945 newspaper advertisements included the following descriptions: an "8-room duplex"; "on a commercial corner"; "centrally located for clinic doctors, dentists, shops or home and income". (The 1945 newspaper notices are the first mentions describing the Property as a "duplex".) Newspaper advertisements from 1946 and 1947, advertising the sale of the Property, identify 1947 as the year when the Property was converted. A 1947 newspaper advertisement confirms that the Property was being used as a pet shop in June of 1947, "pet skunk for sale; 820 Ft. Stockton Dr." However, according to City of San Diego directory research, 1956 was the last year the Property's northern half, 4053 Goldfinch Street, had a tenant. This coincides with the Greenes' ownership.

The Property's pet shop continued to operate after the Greenes transferred the Property in 1956.

⁴ San Diego Weekly Union. "Griswold". 6/1/1916. Page 2.

⁵ San Diego Union. 3/24/1946. 4/7/1946. 9/6/1946.

⁶ San Diego Union. 6/28/1947. Page 20.

Primary# HRI # Trinomial

CONTINUATION SHEET

Property Name: 820 Fort Stockton Drive

Page <u>14</u> of <u>213</u>

According to City of San Diego directory research, 4053 Goldfinch Street was converted from residential to commercial use between 1956 and 1959 and according to the Assessor's Building Record, its kitchen and devising walls were removed in 1959.

In 1996, the pet shop closed and renters, Marielle and Pascal Giai, opened *Maison en Provence* also known as, "the little French store", within the Property. The Giais retired in 2021 and the Property was vacated.

The Property remains vacant in January of 2023.

<u>Historic Context and Historical Significance</u>

The Property is located within the Arnold and Choate's Addition and its development took place during the community's *Panama-California Exposition and Streetcar Suburbs: 1909-1929* historic context. The Uptown Community Plan, 2016, describes this context as follows;

"The next wave of development in Uptown was touched off in 1909 with the announcement of the Panama-California Exposition in 1915. Between the Exposition's inception in 1909 and its opening celebration in 1915, San Diego experienced an economic upswing and its population nearly doubled in size. Similar to previous waves of development in Uptown, new construction in the Exposition era consisted primarily of residential structures."

"Prior to the Exposition, development had been largely confined to the southernmost section of the planning area, but by 1921, the density of residential development in Hillcrest, Mission Hills and University Heights increased. Architecturally, the Churrigueresque motifs of the Exposition grounds sparked a widespread interest in Spanish architecture. Accordingly, many homes erected in the 1910s and 1920s were designed in the Spanish Eclectic and Mission Revival styles, though others continued to assume Craftsman-style characteristics. In addition to individual homes, a substantial number of residential flats, rooming houses, residential hotels and apartment buildings were built. These were interspersed among several Uptown neighborhoods, particularly those neighborhoods bordering Balboa Park."

"Throughout Uptown, the rapid rate of residential development gave rise to the construction of small commercial nodes along the Fifth Avenue, University Avenue, Washington Street and Park Boulevard streetcar lines. Patterns of development in Uptown, both during and after the Exposition, underscore the relationship between mass transit and city-building, with the majority of new construction occurring near the streetcar routes. Development in Uptown remained remarkably steady in the years following the close of the Exposition, as the city's population nearly doubled in size between the years 1920 and 1930. The influx of newcomers facilitated a wave of continuous development in the planning area, and by 1921 the number of developed parcels far exceeded the number of unimproved properties. The continuous growth of Uptown's population sparked the construction of a number of commercial districts by the early 1920s - some along the streetcar routes, and others in more outlying areas, reflecting the proliferation of the automobile after World War I. Among the most common businesses constructed in the early 1920's were automobile garages which provided residents with facilities to

Primary# HRI # Trinomial

CONTINUATION SHEET

Property Name: 820 Fort Stockton Drive

Page 15 of 213

service their personal vehicles. Several gasoline and service stations were also constructed on prominent and accessible corners in the aforementioned business districts."⁷

The Uptown Community Plan describes potential historical significance criteria for properties developed during the Panama-California Exposition and Streetcar Suburbs: 1909-1929 historic context:

"A property may be significant under this theme for its association with or representation of the development of Uptown as a streetcar suburb, or as the home of an important person in local history. A property may also be significant as a good or rare example of a popular architectural style from the period, such as Craftsman, Prairie, Mission Revival, Spanish Eclectic, Colonial Revival or other period architectural styles. Lastly, a property may be significant if it reflects the notable work of a master builder, architect, or designer, such as Eugene Hoffman, Frank Allen, Frank Mead, Richard Requa or Irving Gill. Extant property types are likely limited to residential buildings."

The Uptown Community Plan Area 2016 Historic Resources Survey Report describes potential historical significance criteria, under Criterion A, for properties developed during the Panama-California Exposition and Streetcar Suburbs: 1909-1929 historic context;

"Residential properties constructed between 1909 and 1929 in Uptown may be significant under HRB Criterion A as a special element of Uptown and its development as a streetcar suburb. These homes would likely be very prominent buildings that were built directly as a result of the streetcar line or influenced the development of the streetcar. Most likely, if a property represents a special element of Uptown during this period, it will reflect the historical, cultural, social, economic, political, or architectural development of the community."

Historic Context of the Resource

According to the Guidelines for the Application of Historical Resources Board Designation Criteria, the significance of a historic property can be judged and explained only when it is evaluated in its historic context. Historic contexts are those patterns or trends in history by which a specific occurrence, property or site is understood and its meaning (and ultimately its significance) within history is made clear. In order to decide whether a property is significant within its historic context, the following things must be determined. ¹⁰

1. Identify the themes, geographical limits and chronological period that the property represents:

⁷ Uptown Community Plan. Historic Preservation. Page HP 168.

⁸ Ibid. pg. HP-168.

⁹ Uptown Community Plan Area 2016 Historic Resources Survey Report. Page A-47.

¹⁰ Guidelines, p 2.

State of California	Natural Resources Agency
DEPARTMENT OF P	ARKS AND RECREATION

Primary# HRI # Trinomial

CONTINUATION SHEET

Property Name: 820 Fort Stockton Drive

Page <u>16</u> of <u>213</u>

The Property was built in 1912. It is located north of Goldfinch's intersection with Washington Street, within a mixed-use commercial neighborhood in the Mission Hills Neighborhood of the Uptown Community Plan Area in the City of San Diego, California. Its geographical limits are defined as the Mission Hills neighborhood in the Uptown Community. The Property's development occurred during Uptown's Panama-California Exposition and Streetcar Suburbs: 1909-1929 historic context.

2. Determine how the theme of the context is significant in the history of the local area:

The *Panama-California Exposition and Streetcar Suburbs: 1909-1929* historic context's theme is significant in the history of Uptown as it represents important trends and patterns of development in Uptown as development expanded north of downtown San Diego and before and after the 1915 Panama-California Exposition supported by the street-car system.

3. Determine what the property type is and whether it is important in illustrating the historic context:

The Property includes a commercial building that was initially developed as two separate dwellings connected by a common wall with vernacular architectural characteristics common for its 1912 period of significance. Individual examples of residential development in itself are not important in illustrating this context as there are many with this description. Additionally, the Property is not a good example of a recognized architectural style popular during its historic context, Craftsman Bungalow, due to significant alterations and a lack of historical Integrity. Therefore, the Property represents a common aspect of its 1912 historic context.

- 4. Determine how the property represents the context through HRB Criteria:
 - Under Criterion A: The Property does not exemplify or reflect special elements of any aspect of the City's, community's or neighborhood's development. "Special elements" under this criterion are "resources that are distinct among others of their kind or that surpass the usual in significance."
 - Under Criterion B: is not significant under Criterion B: *Person* or *Event*, as no persons or events of importance were found to be associated with the Property.
 - Under Criterion C: The Property possesses some Craftsman Bungalow characteristics. However, the Property is not a good representation of the Craftsman Bungalow architectural style due to significant alterations, a lack of historical Integrity, and poor condition as a result of substandard building methods and materials from its 1912 date of construction.¹¹ Therefore, the Property is not eligible for historical designation under Criterion C: Architecture.
 - Under Criterion D: The Property's architect may potentially be identified as Master Architect William H. Wheeler; however, historical evidence does not confirm this as fact. See Criterion D discussion. The Property's builder, McFadden and Buxton is not currently considered a Master Builder. Therefore, the Property is not eligible for historical designation under Criterion D.

DPR 523L (Rev. 1/1995) (Word 9/2013)

16

 $^{^{11}}$ Gates, Jim. "820 Fort Stockton Structural Evaluation". 1/20/2023. Page 1.

State of California	Natural Resources Agency
DEPARTMENT OF P	ARKS AND RECREATION

Primary# HRI # Trinomial

CONTINUATION SHEET

Property Name: 820 Fort Stockton Drive

Page <u>17</u> of <u>213</u>

- Neither Criteria E nor F apply to the Property.
- 5. Determine what physical features the property must possess for it to reflect the significance of the historic context:

To reflect the significance of the "Panama-California Exposition and Streetcar Suburbs: 1909-1929" the Property would need to:

- Be a prominent building that was built directly as a result of the streetcar line or influenced the development of the streetcar.
- Be a good or rare example of a popular architectural style from the period, such as Craftsman, Prairie, Mission Revival, Spanish Eclectic, Colonial Revival or other period architectural styles.
- Be a good or rare example of the Mission Revival or Spanish Eclectic architectural styles inspired by the 1915 Panama-California Exposition;
- Be the home of an important person in local history; or
- Reflects the notable work of a master builder, architect, or designer, such as Eugene Hoffman, Frank Allen, Frank Mead, Richard Requa, or Irving Gil.¹²

Integrity

In addition to determining the significance of a resource under local, state, and federal criteria, a resource is also assessed for integrity. Integrity is the ability of a resource to convey and maintain its significance. To retain historic integrity, a resource must possess several, and usually a majority, of the seven key aspects of integrity: Location, Design, Setting, Materials, Workmanship, Feeling and Association.

According to the City's Guidelines for the application of the Historical Resources Board Designation Criteria, there are two important principles for understanding Integrity:

- 1. Integrity is the authenticity of a historical resource's physical integrity clearly indicated by the retention of characteristics that existed during the resource's period of significance.
- 2. Integrity relates to the presence or absence of historic materials and character defining features.

Historical resources eligible for designation by the HRB must meet one or more of the designation criteria and retain enough of their historic character or appearance to be recognizable as historical resources and to convey the reasons for their significance.¹³

¹² Uptown Community Plan. Historic Preservation. Pg. HP 168.

¹³ Guidelines for the Application of Historical Resources Board Designation Criteria, pages 3-4.

Primary# HRI # Trinomial

CONTINUATION SHEET

Property Name: 820 Fort Stockton Drive

Page <u>18</u> of <u>213</u>

Application of the seven aspects of Integrity:

1. Location: Location is the place where a resource was constructed or where an event occurred.

The Property remains in its original location. Therefore, it retains its <u>Location</u> Integrity for its 1912 period of construction.

2. <u>Design</u>: Design results from intentional decisions made during the conception and planning of a resource. Design includes form, plan, space, structure, and style of a property.

The Property was originally designed and built as a one-story residential building containing two separate dwellings connected by a common wall in 1912. Since construction, several alterations were made to the Property's design and materials have deteriorated leaving some character defining features no longer intact:

- <u>Form alterations</u>: Fort Stockton Drive facing front porch was partially enclosed, an original southeast wood porch was fully enclosed; an original courtyard was infilled with roof and walls;
- <u>Plan alterations</u>: Fort Stockton porch changed from 'L' shape to rectangular; southeast corner porch enclosed; rear courtyard infilled;
- <u>Spatial alterations</u>: Rear courtyard infilled;
- <u>Structural alterations</u>:
 - Courtyard infill structure added;
 - Significant portions of its foundation are no longer present;
 - Ridge beam cracked; and
 - Floors and eaves are not plumb;
- Style alterations:
 - o Plastic windows added at enclosed rear porch and courtyard infill;
 - An original window (within the courtyard) was blocked; and
 - Fort Stockton Drive door and window removed, reconfigured, and replaced with new door; and
 - Bricks are falling out of its chimneys; wood-siding appears rotten; and window sashes are no longer operable

Due to the Property's significant alterations as well as structural and deteriorated or rotten features, as described above, the Property does not retain its Integrity of *Design*.

3. <u>Setting</u>: Setting applies to the physical environment, the character of a resource's location, and a resource's relationship to the surrounding area.

The Property is sited in a mixed-use neighborhood on a flat site in the Mission Hills neighborhood. The Property was built at the same time, by the same contractor, and under the same ownership as the parcels immediately north and east of the Property: 4061 Goldfinch Street and 818 Fort Stockton Drive. Based upon previous historical reviews, neither 4061 Goldfinch Street and 818 Fort Stockton Drive

State of California	Natural Resources Agency
DEPARTMENT OF P	ARKS AND RECREATION

Primary# HRI # Trinomial

CONTINUATION SHEET

Property Name: 820 Fort Stockton Drive

Page <u>19</u> of <u>213</u>

retain integrity from their 1912 period of significance due to significant alterations. Therefore, all three of the buildings that were designed and built at the same time by the same builder for the same owner are no longer intact. As a result, the Integrity of <u>Setting</u> is no longer present for the Property.

4. <u>Materials</u>: Materials comprise the physical elements combined or deposited in a particular manner or configuration to form a property.

A significant portion of the Property's exterior Materials were replaced, as described under <u>Design</u> Integrity above. Additionally, the Property lacks significant portions of its foundation; its floors and eaves are not plumb; bricks are falling out of its chimneys; large sections of wood-siding are rotten; and a number of window sashes are no longer operable. As a consequence, the Property does not retain its Integrity of *Materials*.

5. <u>Workmanship</u>: Workmanship consists of the physical evidence of the crafts employed by a particular culture, people, or artisan, which includes traditional, vernacular and high styles.

As described and explained under *Design* aspect of Integrity above, significant portions of the Property's exterior character-defining features were replaced. Additionally, similar to the discussion under *Materials* aspect of Integrity, the Property lacks significant portions of its foundation; its floors and eaves are not plumb; bricks are falling out of its chimneys; large sections of wood-siding are rotten; and a number of window sashes are no longer operable. As a consequence, the Property does not retain its Integrity of *Workmanship*.

6. <u>Feeling</u>: Feeling relies on present physical features to a property to convey and evoke an aesthetic or historic sense of past time and place.

As viewed from the public right-of-way, the Property retains its original massing and scale; however, the Property was significantly altered along its west, south, and east elevations, between 1945 and 1959 as it was converted from residential to commercial use (porch reconfiguration, courtyard infill, and rear porch infill). These alterations convey a false sense of history and, as a consequence, the Property no longer retains its authentic 1912 period of significance, and it does not maintain Integrity of <u>Feeling</u>.

7. <u>Association</u>: Association is the direct link between an important historic event or person and a historic property.

Historical research did not indicate an important historical association between an important person or event and the Property. Consequently, the Property does not possess an associative element with a significant historical person or event in the City of San Diego and therefore does not possess an <u>Associative</u> aspect of Integrity.

Integrity Conclusion

Primary# HRI # Trinomial

CONTINUATION SHEET

Property Name: 820 Fort Stockton Drive

Page <u>20</u> of <u>213</u>

Due to significant alterations made to the Property and its immediate surroundings, the Property does not retain five aspects of Integrity: Design, Setting, Materials, Workmanship, or Feeling; and lastly, the Property does not possess the Integrity of Association.

The Property only retains one aspect of Integrity, Location.

As a result, the Property has extremely low historic Integrity.

Guidelines for the Application of Historical Resources Board Designation Criteria

According to the City of San Diego Land Development Manual, Historical Resources Guidelines, Appendix E, Part 2, any improvement, building, structure, sign, interior element and fixture, site, place, district, area, or object may be designated as a historical resource by the City of San Diego Historical Resources Board if it meets one or more of the following criteria:

- Criterion A: Exemplifies or reflects special elements of the City's, a community's, or a neighborhood's, historical, archaeological, cultural, social, economic, political, aesthetic, engineering, landscaping or architectural development;
- Criterion B: Is identified with persons or events significant in local, state or national history;
- Criterion C: Embodies distinctive characteristics of a style, type, period, or method of construction or is a valuable example of the use of indigenous materials or craftsmanship;
- Criterion D: Is representative of the notable work or a master builder, designer, architect, engineer, landscape architect, interior designer, artist, or craftsman;
- Criterion E: Is listed or has been determined eligible by the National Park Service for listing on the National Register of Historic Places or is listed or has been determined eligible by the State Historical Preservation Office for listing on the State Register of Historical Resources; or
- Criterion F: Is a finite group of resources related to one another in a clearly distinguishable way
 or is a geographically definable area or neighborhood containing improvements which have a
 special character, historical interest or aesthetic value or which represent one or more
 architectural periods or styles in the history and development of the City.

Criterion A: Community Development:

It exemplifies or reflects special elements of a City's, a community's or a neighborhood's <u>historical</u>, <u>archaeological</u>, <u>cultural</u>, <u>social</u>, <u>economic</u>, <u>political</u>, <u>aesthetic</u>, <u>engineering</u>, <u>landscaping</u> or <u>architectural</u> <u>development</u>.

Primary# HRI # Trinomial

CONTINUATION SHEET

Property Name: 820 Fort Stockton Drive

Page <u>21</u> of <u>213</u>

Criterion A states that a resource must exemplify or reflect special elements of development. "Special elements of development refer to a resource that is distinct among others of its kind or that surpass the usual in significance." ¹⁴ For each aspect of development, the resource shall exemplify or reflect a special element of that development which either maintains an established precedent or may itself be the model for development. ¹⁵

In the context of Criterion A and per the Uptown Community Plan's Historic Element: Does the Property reflect a special element of *Panama-California Exposition and Streetcar Suburbs: 1909-1929* historic context and retain sufficient Integrity to convey this association? Specifically,

- Does the Property exemplify or reflect the development residential buildings designed in the Spanish Eclectic and Mission Revival styles, inspired by the 1915 Panama-California Exposition?
- Does the Property exemplify or reflect the special development of residential flats, rooming houses, residential hotels or apartment buildings built in expectation of 1915 The Panama-California Exposition?
- Was the property constructed between 1909-1929, and is it a very prominent building that was built directly as a result of the streetcar line or influenced the development of the streetcar?
- 1. <u>Historical Development</u> shall exemplify or reflect a special or unique aspect of the City's general historical development; or shall exemplify or reflect a unique aspect of the City's history.

The Property's construction occurred during Uptown's *Panama-California Exposition and Streetcar Suburbs:* 1909-1929 historic context. However, the Property does not exemplify or reflect a special or unique aspect of this context's historical development for the following reasons:

The Property is located within the Arnold and Choate's subdivision, mapped in 1872 before the streetcar rail extension was planned. According to the Uptown Community Plan,

"Arnold and Choate's, unlike other neighborhoods in Mission Hills, has a rectilinear layout. Clearly, this is a reflection of the age of the subdivision, which predated many of the ideas espoused by the City Beautiful Movement and the Nolen Plan, responsible for producing the curvilinear streets found elsewhere throughout Mission Hills. The rectilinear gridiron pattern used by Arnold and Choate's was the most profitable means to develop and sell land for residential use. Furthermore, it was a logical extension of the grid pattern established in Horton's Addition and Middletown." ¹⁶

¹⁴ Guidelines, page 7.

¹⁵ Guidelines, p 8.

¹⁶ Uptown Community Plan Area. Historic Resources Survey Report. Page D-8.

Primary# HRI # Trinomial

CONTINUATION SHEET

Property Name: 820 Fort Stockton Drive

Page <u>22</u> of <u>213</u>

The Property is not located within one of the three subdivisions that were mapped and developed as a direct result of the rail line expansion into Mission Hills, established in 1907.¹⁷ The Uptown Community Plan states:

"[Kate] Sessions aided the eventual development of North Florence Heights by convincing John Spreckels to extend his San Diego Electric Railway streetcar line into the central Mission Hills area. The extension of transportation to the area brought a renewed interest in developing the area, and new residences soon dotted the neighborhood. Sessions also influenced the overall character of the streetscape with her trademark Queen Palm street trees, pink sidewalks, and generous turf parkways that unify the neighborhood and provide an aura of gentility." ¹⁸

<u>The Property's parcel was not a prominent location when it was developed.</u> The Arnold and Choates subdivision map depicts the Property situated amidst a sprawling grid of city blocks and parcels. The Property was not located on or near one of the subdivision's boundaries or entries.

The Property is not a large prominent home positioned along the rail line with any of the Kate Sessions designed characteristics. The Property was developed consistent with neighboring residential development and did not include any character-defining features that made it prominent (important, famous, or distinguished) in comparison with neighboring residential development.

In recent years, the Maison en Provence shop occupied the Property from 1995-2021. The proprietors maintained the Property's exterior and landscape in a neat and inviting manner. However, these characteristics are not associated with the "Panama-California Exposition and Streetcar Suburbs: 1909 – 1929" historic context; and therefore, do not substantiate a claim that the building is "prominent" or associated with the historical development of the streetcar.

The area surrounding the Property has experienced dramatic changes since it was developed in 1912. Significant redevelopment over the past 20 years, including roadways, traffic patterns, development patterns, architectural styles, and land uses have brought about substantially different appearances between the south side and the north side of Fort Stockton Drive. These general community changes, combined with the Property's red color, make it dissimilar among its neighbors to the south. Again, these characteristics do not support a claim that the Property is or was "prominent" (famous, important, or distinguished).

The Property is not located within the Fort Stockton Line Historic District's boundary, the Property was not located on the rail-line, and the Property does not have frontage on a wider street or parkway specifically planned to accommodate the rail line.

¹⁷ Uptown Community Plan Area. Historic Resources Survey Report. Page D-104

¹⁸ Uptown Community Plan Area. Historic Resources Survey Report. Page 52.

Primary# HRI # Trinomial

CONTINUATION SHEET

Property Name: 820 Fort Stockton Drive

Page <u>23</u> of <u>213</u>

Uptown contains the Fort Stockton Line Historic District, a historic district reflecting development influenced by the City's streetcar system. According to historical research and maps from the streetcar era, *Route No. 3, Fifth Street and Mission Hills Line*, of the San Diego Electric Railway Co. originated in downtown San Diego, traveled north along Fifth Avenue, jogged west along Spruce Street, ran north along First Street, turned west at Washington Street, north at Hawk Street and west along Fort Stockton Drive, terminating at Trias Street. The *Route No. 3, Fifth Street and Mission Hills Line* was established in 1907.¹⁹

According to the analysis contained within the Fort Stockton Line Historic District staff report to the Historical Resources Board, properties located within the Fort Stockton Line Historic District boundary are historically significant under Criterion A,

"... as a special element of the City and neighborhood's historical, cultural, landscaping and architectural development reflecting the design and development of streetcar suburbs, incorporating subdivision design features which include wider streets and parkways on the main thoroughfare on which the streetcar ran; narrower side streets; and large, prominent homes in Craftsman, Prairie and Spanish Revival styles along the streetcar route. Although the physical remnants of the streetcar itself, including the tract and overhead wiring, are no longer extant, the influence of the streetcar on both the location and design of the subdivision is evident today, representing a distinct and significant era in suburban development in San Diego."²⁰

In addition, the report defined the district's proposed boundary,

"The boundaries of the district are justified in that, while the district is composed of or lies within three distinct subdivision tracts recorded in different years, the development within these boundaries occurred in unison and was triggered by the final extension of Streetcar Line No. 3 of the San Diego Electric Railway Company."²¹

The Fort Stockton Line Historic District contains 209 contributing historic resources listed on the City's register by the Historical Resources Board. The district's contributing properties are historically significant as reflecting the influence of the streetcar. These properties were developed as a direct result of the expanded streetcar system, which allowed for land located further from the San Diego core to be developed. The properties are located within three specific subdivisions that were mapped, developed, and sold as a direct result of the expanded Electric Railway. See Attachment E.1 for a copy of the Fort Stockton Line Historic District Department of Parks and Recreation District Record.

Therefore, according to the evidence provided within this HRRR, the Property is not a special element of the City's architectural development history reflecting streetcar development within the *Panama*-

¹⁹ https://www.sdmts.com/about/history. Web accessed May 2023.

²⁰ Saunders, Kelley. Report No. HRB-07-031. Item 8 – Fort Stockton Line Historic District. 2007. Page 2.

²¹ DPR523D -District Record for Fort Stockton Line Historic District. 2007.

Primary# HRI # Trinomial

CONTINUATION SHEET

Property Name: 820 Fort Stockton Drive

Page <u>24</u> of <u>213</u>

California Exposition and Streetcar Suburbs: 1909-1929 historic context. The Property did not influence the development of the streetcar; the Property was not built directly as a result of the streetcar line; the Property is not a very prominent building fronted by Queen Palm street trees, pink sidewalks, or a generous turf parkway; the Property is not located within the Fort Stockton Line Historic District's boundary; the Property is not located within one of the three subdivisions created as a result of the streetcar's expansion into Mission Hills; and the Property was not identified during the development of the Fort Stockton Line Historic District as a potential contributor to the historic district.²²

The Property was developed as an income producing residential property with two single-family attached dwellings on a parcel mapped in 1872. Development from this historic context is common throughout Uptown and reflects development previously well established in Horton's Addition. The Property is not distinct among other extant examples of this kind. According to historical evidence, the Property exemplifies a common aspect of the City's broader <u>Historical Development</u> and is not a special or unique aspect within the *Panama-California Exposition and Streetcar Suburbs: 1909-1929* historic context.

2. <u>Archaeological Development</u> exemplifies subsurface deposits and features that were part of early human development on the site.

The Property is not a prehistoric or historic archaeological resource and no such deposits or features exist at the Property; therefore, the Property does not exemplify <u>Archaeological Development</u>.

3. <u>Cultural Development</u> exemplifies or reflects development that is associated with a group people linked together by shared values or beliefs, properties associated with significant achievements in the visual and fine arts, or disciplines associated with the public or private institutions of higher learning and/or academic inquiry.

<u>Cultural Development</u> exemplifies or reflects development that is associated with a group of people linked together by shared values, beliefs, and historical associations, or is a property associated with significant achievements in the visual and fine arts (painting, sculpture, architecture, theater, dance, music, literature, philosophy, religion, science, mathematics, the social studies, or any of the disciplines associated with the public or private institutions of higher learning and/or academic inquiry. Historical research did not identify any association with visual or fine arts, literature, philosophy, religion, science, mathematics, the social studies, or any of the disciplines that are commonly associated with public or private institutions of higher learning or institutions of academic inquiry. Therefore, the Property does not exemplify or reflect Cultural Development.

²² Note: In 2016, the Uptown Community Plan update identified twenty-two potential historic districts. These districts were not approved and do not exist in 2023. However, it should be noted that the Property is not located within any of the proposed historic districts. In particular, the Property was not included within the Arnold & Choate's proposed historic district boundary. (Uptown Community Plan Area. Historic Resources Survey Report. Pages 20 - 26.) See Attachment E.1 for a map of Uptown and its proposed historic districts, as well as a map of the proposed Arnold & Choate's historic district.

State of California	Natural Resources Agency
DEPARTMENT OF P.	ARKS AND RECREATION

Primary# HRI # Trinomial

CONTINUATION SHEET

Property Name: 820 Fort Stockton Drive

Page <u>25</u> of <u>213</u>

4. <u>Social Development</u> exemplifies or reflects development that is associated with relations or interactions with others.

Nexus research did not identify any historical evidence which would support a finding that the Property exemplifies or reflects a special or unique aspect of the City's general Social Development (relations and interactions with others). The Property, therefore, is not significant with respect to any form of <u>Social Development</u>.

5. <u>Economic Development</u> shall exemplify or reflect development associated with the local, regional, state or national economy or economics, including manufacturing, labor, agriculture, maritime or transportation industries.

Nexus research did not identify any historical evidence which would support a finding that the Property exemplifies or reflects development associated with the industries that were significant in the economic development of the Mission Hills neighborhood or City of San Diego. Therefore, it does not an association with significant <u>Economic Development</u>.

6. <u>Political Development</u> shall exemplify or reflect development associated politics or the political atmosphere or related movements.

Nexus research did not identify any historical evidence which would support a finding that the Property exemplifies or reflects development associated with politics or the political atmosphere, including political organizations that were significant in the Mission Hills Neighborhood or City of San Diego. Therefore, it does not an association with significant Political Development.

7. <u>Aesthetic Development</u> shall exemplify or reflect development associated with an artistic arrangement in theory or practice.

Nexus research did not identify any historical evidence which would support a finding that the Property exemplifies or reflects development associated with artistic arrangement in theory or practice. Therefore, it does not have an association with significant <u>Aesthetic Development</u>.

8. <u>Engineering Development</u> shall exemplify or reflect development associated with engineering. Engineering development may include professionally applied standards or design ingenuity within engineering disciplines. Engineering solutions may be applied within individual buildings, structures and objects, or be associated with large scale infrastructure development like ports, railroads, roads and freeways, dams and flood control, electrical transmission and water systems.

The Property did not incorporate any new or significant engineering systems or means or methods of construction. Therefore, it does not exemplify or reflect any aspect or elements of <u>Engineering</u> <u>Development</u>.

State of California	Natural Resources Agency
DEPARTMENT OF P	ARKS AND RECREATION

Primary# HRI # Trinomial

CONTINUATION SHEET

Property Name: 820 Fort Stockton Drive

Page 26 of 213

9. <u>Landscape Development</u> shall exemplify or reflect development associated with garden and park design, subdivision design or ecosystem/habitat restoration.

The Property does not exhibit any principles of landscape design related to garden, park design, subdivision, or ecosystem/habitat restoration; therefore, it does not reflect significant <u>Landscape</u> <u>Development</u>.

10. <u>Architectural Development</u> shall exemplify or reflect development associated with the city's built environment, especially that designed and constructed by non-architects, including real estate developers, contractors, speculators, homeowners and others associated with the building industry.

Properties developed in Uptown during the *Panama-California Exposition and Streetcar Suburbs: 1909-1929* historic context can exemplify or reflect the context's <u>Architectural Development</u> if they are representative examples of the community's interest with the Spanish Eclectic and Mission Revival architectural styles made popular by the 1915 Panama-California Exposition. The Property was not designed in either of these styles and does not exemplify or reflect this special development aspect of the Uptown Community in 1912. Therefore, the Property does not exemplify or reflect a unique aspect of Uptown's <u>Architectural Development</u>.

Integrity Evaluation under Criterion A: Development of the Property as representative of Streetcar Development during the *Panama-California Exposition and Streetcar Suburbs: 1909-1929* historic context

According to the Uptown Community Plan Area 2016 Historic Resources Survey Report;

"A property significant under HRB Criterion A should retain integrity of location, setting, design, feeling, and association." 23

1. Location: Location is the place where a resource was constructed or where an event occurred.

The Property remains in its original Location.

2. <u>Setting</u>: Setting applies to the physical environment, the character of a resource's location, and a resource's relationship to the surrounding area.

The Property's parcel is located within the Arnold and Choates subdivision, a subdivision mapped in 1872 as an extension Horton's addition and its regular grid pattern. According to a recorded Notice of Completion, the Property's parcel was developed along-side neighboring properties to the north and east, as three individual buildings, containing 4 dwelling units. According to Sanborn Fire Insurance

²³ Uptown Community Plan Area 2016 Historic Resources Survey Report. Page A-47.

Primary# HRI # Trinomial

CONTINUATION SHEET

Property Name: 820 Fort Stockton Drive

Page <u>27</u> of <u>213</u>

Maps and historical photographs, the Property's development type and density of development was consistent with its surrounding parcels. During the 1940's and 1950's, some residential properties were redeveloped with commercial uses, particularly along Washington Street, including the block immediately south and southwest of the Property. [The conversion of the Property's south facing dwelling unit into a commercial use in 1945-47 and conversion of the Property's west facing dwelling unit in 1956-1959 mirrored this trend.] The 1960's and 1970's saw the removal of the streetcar line and construction of the I-5 with little mitigation for the impact of traffic patterns on the Uptown neighborhoods. A general decline in Uptown's and Mission Hills' business district was the result.²⁴ Renewed interest in the Uptown communities began in the 1990's and a pattern of redevelopment with larger and denser mixed-use buildings along the Washington Street, University Avenue, and Fort Stockton Drive have revitalized the area. Given the area's significant redevelopment and removal of the streetcar, the Property does not retain its Integrity of Setting from the Panama-California Exposition and Streetcar Suburbs: 1909-1929 historic context.

3. Design: Design results from intentional decisions made during the conception and planning of a resource. Design includes form, plan, space, structure, and style of a property.

The Property was originally designed and built as a one-story residential building containing two separate dwellings connected by a common wall in 1912. Since construction, several alterations were made to the Property's design:

- <u>Form alterations</u>: Fort Stockton Drive facing front porch was partially enclosed, an original southeast wood porch was fully enclosed; an original courtyard was infilled with roof and walls;
- <u>Plan alterations</u>: Fort Stockton porch changed from 'L' shape to rectangular; southeast corner porch enclosed; rear courtyard infilled;
- Spatial alterations: Rear courtyard infilled;
- Structural alterations: Courtyard infill structure added;
- <u>Style alterations</u>:
 - Plastic windows added at enclosed rear porch and courtyard infill;
 - o An original window (within the courtyard) was blocked; and
 - Fort Stockton Drive door and window removed, reconfigured, and replaced with new door.

Due to the Property's significant alterations, as described above, the Property does not retain its Integrity of <u>Design</u>.

4. <u>Feeling</u>: Feeling relies on present physical features to a property to convey and evoke an aesthetic or historic sense of past time and place.

DPR 523L (Rev. 1/1995) (Word 9/2013)

²⁴ 2016 historic Resources Survey Report. Page 1-68.

Primary# HRI # Trinomial

CONTINUATION SHEET

Property Name: 820 Fort Stockton Drive

Page <u>28</u> of <u>213</u>

The Property was originally designed and built as a one-story residential building containing two separate dwellings connected by a common wall in 1912. The Property no longer conveys its original historic time and place Feeling due to alterations summarized under Design above.

5. <u>Association</u>: Association is the direct link between an important historic event or person and a historic property.

Historical research did not reveal a historically significant association between the electric street car rail that was established in Mission Hills and the Property under Criterion A. Therefore, the Property does not possess an <u>Associative</u> element of integrity with Uptown's Streetcar Development.

Integrity Conclusion

Of the five aspects of integrity, that are important, under Criterion A, the Property retains only one, Location.

Conclusion: Criterion A: Community Development

The Property does not merit local designation under the City's Criterion A in that it does not exemplify or reflect any aspect of development as defined in that Criterion.

Criterion B: Persons or Events:

According to the San Diego Register, under Criterion B, the Resource is identified with persons or events significant in local, state, or national history, and:²⁵

- For a property to qualify for designation under Criterion B for identification with a person significant in local, state or national history, the person must have made demonstrable achievements and contributions to the history of San Diego, the state or the nation.
- For a property to qualify for designation under Criterion B for identification with an event significant in local, state or national history, the event must be significant in the history of San Diego, the state or the nation.
- To be significant under Criterion B, the resource must be associated with the person during the period that the person's significant achievement and contributions occurred. The person must have made demonstrable achievements and contributions to the history of San Diego, the state, or the nation.²⁶

-

²⁵ Guidelines for the Application of Historical Resources Board Designation Criteria, Pg. 15.

²⁶ Guidelines. Page 16.

Primary# HRI # Trinomial

CONTINUATION SHEET

Property Name: 820 Fort Stockton Drive

Page <u>29</u> of <u>213</u>

In the context of Criterion B was the Property the home of an important person in local history?²⁷

Consistent with prior Historical Resource Research Reports (accepted by City of San Diego Historic Plan Review), research is prepared for owners or occupants who are associated with a property for five or more years but not for owners or occupants who are associated with a property within the past 45 years.

Consistent with prior HRRR (accepted by City of San Diego Historic Plan Review), research is prepared for owners or occupants who are associated with a property for five or more years but not for owners or occupants who are associated with a property within the past 45 years.

Owner #1: Perry David Griswold (1908 – 1916) and Olive B. Griswold (1908 – 1931)

Perry David Griswold was born in 1841 and is a native of Illinois.²⁸ According to the US Census, the Griswolds were living in Poway, California in 1900 and Mr. Griswold was working as a farmer. Their children (Herbert, Lucy, Walter, Nellie, and Frederick) were living with them. The children were either in school or working (Walter, as a laborer and Alice and Herbert as teachers). The Griswolds moved to Mission Hills shortly thereafter, building a home at the intersection of Goldfinch and Washington Streets. According to the 1908 City Directory their residence was located at 4001 Goldfinch Street;²⁹ it is no longer extant.

According to her obituary in April of 1931, Olive B. Griswold was a native of Kalamazoo, Michigan and born in 1844. She relocated with her family to Petaluma, California, via a train of ox teams in the summer of 1857. In 1882 she moved to Poway with her husband, Perry Griswold. Olive Griswold was active in the Women's Christian Temperance Union and considered to have many friends.³⁰

Historical research did not reveal a significant association between the Griswolds and the City of San Diego in association with their ownership of the Property. Therefore, the Property does not have historical significance for its association with the Griswolds.

Owner #2: Isabel T. Ayres (1935 – 1944)

According to her obituary, Isabel T. Ayres was a native of Ohio, born in 1877, and she died in her home located at 4435 Trias Street in January of 1944 at the age of 67. Isabel T. Ayres, ne Anderson, married Henry Ayres in 1932, when she was 56 years-old.³¹ Her husband, Henry C. Ayres survived her.³² According to the 1940 U.S. Census, Mrs. Ayres lived with her husband, Henry Ayres, at 4435 Trias Street.

²⁷Consistent with prior Historical Resource Research Reports and Historical Resource Technical Reports (accepted by City of San Diego Historic Plan Review), research is prepared for owners or occupants who are associated with a property for five or more years but not for owners or occupants who are associated with a property within the past 45 years.

²⁸ US Census. 1900.

²⁹ San Diego City Directory. 1908.

³⁰ San Diego Union. "Pioneer's Rites Set Tomorrow". 4/30/1931. Page 12.

³¹ San Diego Union. "Marriage Licenses". 6/15/1932.

³² San Diego Union. "Mrs. Isabel Ayres". 1/18/1944. Page 20.

Primary# HRI # Trinomial

CONTINUATION SHEET

Property Name: 820 Fort Stockton Drive

Page <u>30</u> of <u>213</u>

The 1940 U.S. Census also shows that both of the Ayres were living in San Diego in 1930; however, a search for Isabel T. Anderson did not yield results. Today, the Ayres' former home is a historical resource, the *Isabel T. Ayres House*, significant under Local Criterion F, as a member of the Fort Stockton Line Historic District.³³ Historical research does not reveal any work completed by Mrs. Ayres on the property during her ownership. Nexus research did not reveal any information regarding Isabel Ayres that would imply there might be a significant historical association between Mrs. Ayres and the history of the City of San Diego. Therefore, the Property does not have historical significance for its association with Isabel T. Ayres.

Owner #3: Frank D. Keeley (1944 – 1944)

Although Frank D. Keeley owned the Property for less than one-year, historical research reveals that he completed work on the Property in 1944 which required a building permit. The work was valued at \$200. However, Nexus' historical research did not reveal the extent of the completed work. A newspaper article from 1943 reveals that Keeley may have been a real estate broker.³⁴ Historical research did not reveal any information regarding Mr. Keeley that would imply there might be a significant historical association between Mr. Keeley and the history of the City of San Diego. Therefore, the Property does not have historical significance for its association with Frank D. Keeley.

Owner #4: Sidelle Peral and Edith Pearl (1944 – 1946)

Consistent with prior Historical Resource Research Reports prepared and accepted by City of San Diego Development Services Department Historic Planning Staff, Nexus' historical research was not prepared for Sidelle Pearl and Edith Pearl as their period of ownership was not even two years long and historical evidence did not find that they completed any significant work on the Property during their ownership.

Owner #6: Albert Greene and Gladys Irene Greene (1946 – 1956)

The Greenes owned the Property for ten years. During this time, they were responsible for opening the initial pet shop in 820 Fort Stockton Drive in 1947 while they lived in 4053 Goldfinch Street. Based upon historical research, the Greenes could be responsible for the Property's significant alterations. Historical research did not yield information regarding where the Greenes were from, when they were born, or when they died. According to City directory research the Greenes were not listed from 1940 through 1944 or in 1957 as residents of the City of. San Diego. U. S. Census research did not yield records for either of the Greene's. Based upon the lack of historical evidence indicating any significance on the Greene's part in association with the history of the City of San Diego, the Property does not have historical significance for its association with either of the Greenes.

Owner #7: James Marlow and Kathryn Marlow (1956 – 1956)

Consistent with prior Historical Resource Research Reports prepared and accepted by City of San Diego Development Services Department Historic Planning Staff, historical research was not prepared for the Marlows as their period of ownership was only one day long.

³³ Hager, B.; Sandel, S.; and Seyfert, V. DPR Form for APN#443-250-14, 4435 Trias Street.

³⁴ The San Diego Union. "Broker Reports Growing Interest in Well-located Residence Sites". 3/28/1943. Page 27.

Primary# HRI # Trinomial

CONTINUATION SHEET

Property Name: 820 Fort Stockton Drive

Page <u>31</u> of <u>213</u>

Owner #8: Roy B. Olson and Hilda Olson (1956 – 1971)

The Olsons owned the Property for fifteen years. Hilda Olson was born Hilda Messalt in 1912 to Nels and Matilda Messalt. Mrs. Olson was a native of Winger, Polk, Minnesota.³⁵ Historical research did not yield any information regarding Roy B. (Bernard) Olson. According to historical research, the Olsons are responsible for some portion of the Property's significant alterations; however, historical research did not reveal the extent of the work they are responsible for. Based upon the lack of historical evidence indicating any significance on the Olson's part in association with the history of the City of San Diego, the Property does not have historical significance for its association with either of the Olsons.

Owner #9: Albert J. Regis and Carol Jean Regis (1971 – 2018) (and surviving trustee from 2018-2021) Albert J. Regis was born in 1925 and is a native of Michigan. Mr. Regis died in 2017 and was buried at sea. Albert was a business owner, specifically, the pet retail store located at the Property.³⁶ Mr. Regis was married to Carol Jean Regis. Mrs. Regis was born in 1931 and is a native of Illinois. Mrs. Regis was a school teacher and she died in 2018. Mrs. Regis was also buried at sea.³⁷ According to historical research, Mr. Regis was a resident of San Diego County for 35 years and Mrs. Regis was a resident of San Diego County for 60 years. Most recently, they were residents of Alpine, California.³⁸ Based upon historical research, the Regises could be responsible for a portion of the Property's significant alterations; however, historical research did not reveal the extent of their work on the Property. Based upon a lack of historical evidence indicating any significance on the Regis' part in association with the history of the City of San Diego, the Property does not have historical significance for its association with either of the Regises.

Owner #10: Affordable Development 820, LLC (2021 – Current)

Consistent with prior Historical Resource Research Reports prepared and accepted by City of San Diego Development Services Department Historic Planning Staff, historical research was not prepared for Affordable Development as their period of ownership is outside the Property's period of significance, is less than five years, and their ownership is within the past 45 years.

Occupant: The Mission Hills Pet House / Pet Shop (1947 – 1995)

The Property was occupied by a pet shop for forty-eight years. The pet shop was operated by multiple people: Albert Greene, Mrs. H. M. Layton, Mrs. Mary R. Mullican, Mr. Clifford L. Duke, Mr. Laurence and Mrs. Peggy Foster, and Albert and Carole Regis. Significant alterations were made to the Property as a result of the change of use and pet shop use. Based upon the lack of historical evidence indicating any significance on the pet shops's part in association with the history of the City of San Diego, the Property does not have historical significance for its association with its use as a pet shop.

³⁵ https://www.geni.com/people/Hilda-Emily-Olson/6000000177161460857 web accessed. January 2023.

³⁶ County of San Diego. Certificate of Death. Albert E. Regis. 2/24/2017.

³⁷ County of San Diego. Certificate of Death. Carol Jean Regis. 6/20/2018.

³⁸ https://www.officialusa.com/names/Carol-Regis/ web accessed January 2023.

Primary# HRI # Trinomial

CONTINUATION SHEET

Property Name: 820 Fort Stockton Drive

Page <u>32</u> of <u>213</u>

Occupant: Maison en Provence (1995 – 2021)

The Property was occupied by Maison en Provence for twenty-five years. Maison en Provence was operated by Marielle and Pascal Giai from 1996 until they retired back to France in 2021. According to the Giais and their shop's website,

"We opened up Maison en Provence in 1996 realizing a long-time dream of sharing all the great products and crafts from the South of France where we grew up. Over the time the shop had evolved from home and garden to a real concept store of everything French! We took great care in selecting our products: perfumes, triple milled soaps, linens, dishes, children toys as well as women accessories, scarves, jewelry, hand crafted knives or delicious jams and cookies! Most of all we loved our clients and have built up an incredible loyal clientele base."

According to photographs contained within the Maison en Provence website and social media posts, the Giais maintained the Property throughout their occupation. They decorated the porch with merchandise and cultivated the Property's landscaping.³⁹ Their efforts provided a very attractive presence on the corner of Goldfinch Street and Fort Stockton. However, these features are not associated with historical significance under Criterion B. Additionally, evidence does not indicate any historical significance between the Giais or the Maison en Provence shop in association with the history of the City of San Diego, the Uptown Community, or the Mission Hills neighborhood; therefore, the Property does not have historical significance for its association with the Giais or Mason en Provence.

Event

In order for a property to qualify for designation under Criterion B for association with an event significant in local, state or national history, the event must be significant in the history of San Diego, the state or the nation. No such event has been identified with this Property, and therefore, the Property does not merit designation under Criterion B.

Conclusion: Criterion B: Persons or Events

Persons or events significant in local, state, or national history were not identified with the Property. Therefore, the Property is not eligible for historical designation under Criterion B.

Criterion C: Architectural Style

Embodies distinctive characteristics of a <u>style, type, period</u> or <u>method of construction</u> or is a <u>valuable</u> example of the use of indigenous materials or craftsmanship. ⁴⁰

³⁹ Mason en Provence. Web accessed May 2023.

⁴⁰ Guidelines, p 20.

Primary# HRI # Trinomial

CONTINUATION SHEET

Property Name: 820 Fort Stockton Drive

Page <u>33</u> of <u>213</u>

"Style" means the composition, massing, scale, materials and details exhibit the essential physical features of a recognized architectural style. 41

Architectural Style of the Property

The 1912 Property includes characteristics and features belonging to the Craftsman architectural style. The following includes analyses under Criterion C.

Craftsman Architectural Style

The Craftsman style architecture was a product of Southern California's concept of sunshine, ease of living, and a desire to connect with a more natural environment. Partially a reaction to the machine age and the excesses of Victorian architecture, the Craftsman style also reflected the 20th century trend away from live-in household help who could handle the heavy cleaning chores associated with Victorian architecture. The Craftsman style focused on a simpler environment which offered an ease of maintenance combined with a desire to incorporate natural elements into the design. The work of two brothers, Charles Sumner Greene and Henry Mather Greene, was built on the foundation of the Arts and Crafts movement begun by such luminaries as William Morris, Gustav Stickley, and Elbert Hubbard. The Greene brothers worked in Pasadena designing "ultimate bungalows" for wealthy clients. As their work migrated into popular magazines of the day, their designs filtered down to more modest clients. The simple, naturalistic style became very popular from 1905 through the early 1930s.

The Craftsman style features long, horizontal lines combined with a use of natural materials such as cobble stones, clinker brick, wood shingles, and boulders. In many cases, the line between the natural landscape and the beginnings of the structure is blurred in the more elaborate examples of the style. The more modest, simpler homes use the same materials but combine them in a much more restrained fashion. The typical Craftsman residence usually includes a low-pitched, gabled roof with a wide, unenclosed eave overhang with multiple roof planes. Occasionally one sees a hipped roof with this style. Roof rafters are generally exposed and decorative or false beams are often added under the gables. Often the roof is supported by tapered square columns which often rest on solid piers of various types. The roof has a wide eave overhang and along horizontal edges the actual rafter ends are exposed or false rafter ends are added. Many times, the rafter edges are cut into decorative shapes. Triangular knee braces are also used for decorative and supportive elements. Multiple roof planes are common.

Porches are common and can be full or partial-width across the main elevation. Many times, the roof of the porch forms a cross-gable section with the main roof area. Columns for supporting the porch roofs are distinctive and many times include short, square upper columns that rest upon more massive piers, or upon a solid porch balustrade. Many times, the columns have sloping, or battered, sides. Materials used for the porch can be combined and often use stone, clapboard, brick, concrete block, and stucco. Large numbers of windows that vary in size and shape are used to continue the airy, natural feel of the house. Foundations may be sloped and walls are clad with shingles, stucco, or shiplap siding. Brick and stone are used extensively on chimneys, foundations, and as decorative elements.

-

⁴¹ Guidelines, p 21.

Primary# HRI # Trinomial

CONTINUATION SHEET

Property Name: 820 Fort Stockton Drive

Page 34 of 213

Evaluation of the	Property	's Craftsman	character	defining features

	eature of haracteristic	Present in 1912?	Present today?	Integrity of Design, Materials, or Workmanship? Condition?
1.	Asymmetrical exterior design;	Yes The Property's plan was asymmetrical.	Partial The configuration of the Property's front porch on Fort Stockton Drive is not original; it was partially enclosed.	Integrity Impacted. Design, Materials and workmanship are no longer original to their 1912 period of significance.
2.	Multiple roof planes	Yes	Partial The roof plan over the east elevation is not original after the recessed courtyard was infilled and fully enclosed.	Integrity Impacted. Design, Materials and workmanship are no longer original to their 1912 period of significance.
3.	Low pitched, front gable roof system with eave overhang;	Yes	Yes	Condition Poor. Eaves have differential settlement due to foundation decay.
4.	Wood knee braces;	No	No	N/A
5.	Exposed wood rafters;	Yes	Yes	Condition Poor. Wood rot.
6.	Exterior brick chimney;	Yes	Yes	Condition Poor. Chimney mortar failed and bricks are loose, chimney structures are unstable.
7.	Wood-frame windows with moulded wood trim;	Partial Wood trim is flat and unmoulded	Partial Windows along rear elevation are not original	Condition Poor. Sashes are rotted and warped due to foundation differential settlement.
8.	Rectangular massing;	Yes	Yes	Yes.
9.	Full or partial width porch;	Yes	Yes The configuration of the Property's front porch on Fort Stockton Drive is not original; it was partially enclosed.	Integrity Impacted. Condition Poor. Design, materials, and workmanship impacted by porch plan alterations and rotten wood due to earth to

Primary# HRI # Trinomial

CONTINUATION SHEET

Property Name: 820 Fort Stockton Drive

Page <u>35</u> of <u>213</u>

10.	Limited horizontal lines;	Yes House is single-story; therefore, it is horizontal	Yes	Condition Poor. Differential settlement requires new foundation and releveling of house.
11.	Front gable roof system with vertical vents;	Partial Historical evidence does not show vertical vents.	Partial The Property has five open-faced gables. Three are solid with no vents and two have combination horizontal and vertical latticing for ventilation openings.	N/A.
12.	Concrete foundation;	Yes	Partial A significant portion of the Property's concrete cobble foundation is no longer extant.	Condition Poor. Foundation failure, due to decay, is imminent.
13.	Porch piers of brick with supporting posts that rise from the pier to support the porch roof;	Partial Porch piers are wood finished solid balustrades. The posts are a combination of simple square posts and battered wood- sided columns.	Partial	Integrity Impacted. Design, Materials and workmanship are no longer original to their 1912 period of significance (820 Fort Stockton). Condition Poor. Foundation problems and earth to wood contact resulting in differential settlement and rotten wood.
14.	Wood clapboard siding; and	Yes	Partial A significant portion of the Property's original wood siding is rotten and must be replaced.	Condition Poor. Earth to wood contact resulting in rotten wood.
15.	Porch materials of stone, brick or concrete block.	No	No No	N/A
	Total	10 of 15 Physical features	6 original, unaltered features.	Property lacks Integrity of Design, Materials, & Workmanship. Property has Poor Condition.

The Property's Condition Impacts its Historical Integrity

Primary# HRI # Trinomial

CONTINUATION SHEET

Property Name: 820 Fort Stockton Drive

Page 36 of 213

During preparation of this HRRR, Nexus observed significant physical material deterioration at the Property. Most significantly, the Property lacks substantial portions of its foundation; its floors and eaves are not plumb; bricks are falling out of its chimneys; large sections of wood-siding are rotten; and a number of window sashes are no longer operable. The main cause of the Property's structural problems appears to be large sections of missing foundation where the wood structure and wood-siding were in contact with the earth. Inadequate foundation support can cause serious differential settlement (sloped interior floors and insufficiently supported roof structures). Inadequate separation between wood structure and wood-siding and earth can cause rot due to excessive moisture.

Nexus enlisted the expertise of Jim Gates, Architect with the James Gates Architectural Corporation, to conduct an evaluation of the Property's existing materials to answer the following questions:

- 1. What is the Property's extent of deterioration and a summary of its defects? and
- 2. What caused the Property's deterioration?

Mr. Gates' report, "820 Fort Stockton Structural Evaluation", dated January 20, 2023, determined that the Property contains significant structural and material deterioration due to natural decay, as a result of poor original 1912 construction means and methods, including:

- The Property's concrete foundation is no longer present along significant portions of the Property's perimeter. The Property's foundation naturally decayed due to its concrete composition, a common issue amongst foundations from the early 20th century which commonly used beach sand in the mix. Beach sand has a high alkalinity, making it prone to natural decay.⁴²
- The chimneys are unstable and falling apart due to mortar issues from the Property's 1912 date of construction.⁴³
- Significant portions of the Property's wood structure and exterior wood-siding are rotted. The wood materials rotted due to their lack of a separation from the earth during construction in 1912.⁴⁴
- The Property's finished floors and roof structure are no longer plumb. Structural issues include: sloped interior floors, sagging roof eaves, a cracked ridge beam, failing outriggers, and window sashes that no longer open. Differential settlement was caused by lack of adequate continuous foundation support.⁴⁵

Mr. Gates' evaluation determined that the Property's condition is extremely poor.

The Property's condition impacts its Integrity of Design, Materials and Workmanship. See Integrity section for additional detail.

⁴² Gates, Jim. "820 Fort Stockton Structural Evaluation". 1/20/2023. Page 1.

⁴³ Ibid.

⁴⁴ Gates, Jim. "820 Fort Stockton Structural Evaluation". 1/20/2023. Page 1 – 2.

⁴⁵ Ibid.

Primary# HRI # Trinomial

CONTINUATION SHEET

Property Name: 820 Fort Stockton Drive

Page <u>37</u> of <u>213</u>

Evaluation - Craftsman Architectural Style

Based upon historical evidence and a site observation, the Property appears to have included ten character-defining Craftsman features out of fifteen total character defining features related to the Craftsman_style. Therefore, the Property's original design could be described as a Craftsman styled single-family attached building. Currently, the Property only retains six original unaltered Craftsman features.

Between 1945 and 1959 the Property was significantly altered: the porch facing Fort Stockton Drive was partially enclosed into the main body of the house; a rear southeast porch was enclosed, and a recessed courtyard was infilled and fully enclosed.

Additionally, per the "820 Fort Stockton Structural Evaluation", prepared by the James Gates Architectural Corporation, the Property is in extremely poor condition. The Property's poor condition includes: a foundation that is no longer intact; a structure that is no longer level; rotten and / or broken structural members (including a roof ridge board); a significant amount of rotten wood framing and siding, two unstable chimneys; and two rotten porch structures and finishes. ⁴⁶ Due to the extent of deterioration, the Property no longer retains its Integrity of Design, Materials, or Workmanship.

Due to the Property's significant alterations and poor condition, the Property is not a good example of the Craftsman Bungalow architectural style.

Criterion C: Type of Building

Type of Building refers to the way certain properties are related to one another by cultural tradition or function, by dates of construction or style, or by choice or availability of materials and technology. The form and material clearly demonstrate through the presence of essential physical features a specific purpose and/or function.⁴⁷ A building is eligible as an example of its type of construction if it is an important example (within its context) of building practices of a particular time in history.⁴⁸

The Property's original building type, by function, was residential. (The Property's type was converted completely to commercial by 1959. The south facing dwelling unit was converted between 1945 and 1947 and the west facing dwelling unit was converted between 1956 and 1959.) The Property's essential residential building type character-defining features included: residentially sized entries, cooking rooms, sleeping rooms, fireplaces, living spaces, and porches. The Property's residential building type can further be described as "single-family attached" because it contained two individual dwelling units with two distinct entrances and the dwelling units were separated by a common wall. "Single-family attached" housing is defined as,

_

⁴⁶ G Gates, Jim. "820 Fort Stockton Structural Evaluation". 1/20/2023. Page 1 – 2.

⁴⁷ Guidelines, p.22.

⁴⁸ Ibid.

Primary# HRI # Trinomial

CONTINUATION SHEET

Property Name: 820 Fort Stockton Drive

Page <u>38</u> of <u>213</u>

"Single Family Attached means a housing unit connected to another housing unit, generally with a shared wall, that provides living space for one household or family. Attached houses are considered single-family houses as long as they are not divided into more than one housing unit and they have an independent outside entrance. A single-family house is contained within walls extending from the basement (or the ground floor, if there is no basement) to the roof. Townhouses, rowhouses, and duplexes are considered single-family attached housing units, as long as there is no household living above another one within the walls extending from the basement to the roof to separate the units. This includes modular homes but does not include manufactured homes."

From the 1860's through today, "single-family attached" housing has been referred to by various terms, including (and not limited to): "double bungalow"; double-house"; "double-residence"; "two-houses"; "twin houses"; "paired houses"; and most recently, "duplex".

According to a historic context regarding multi-family housing prepared for the City of Los Angeles, one of the earliest mentions of multi-family housing in Los Angeles appears in a Los Angeles Times article on New Year's Day of 1895, which remarked that "the rapid extension of the city has led to a demand for flats....and this demand is rapidly being supplied. By 1899, flats were numerous enough to be recognized as a separate residential classification by the City's Building Department...Two-family dwellings – now called duplexes – also started to appear by 1900 and came in various configurations, including the double bungalow" (a single-story structure with side-by-side units), the "double house" (a pair of adjoining, two-story units), and the "two-flat" (a two-story building with a unit on each floor)." 50

The context explains why single-family attached housing was a popular housing building type,

"Chief among them was the fact that duplexes presented even the average homeowner with the opportunity to capitalize on the concurrent population and real estate booms. Composed of two separate dwelling units, the arrangement of the typical duplex allowed the homeowner to live in one unit while renting out the other, thus enabling the construction of both a residence and income property on a single lot. Duplexes were also appealing because their size and scale resembled that of the single-family homes with which they sometimes shared the block. Todd Gish explains the various iterations of the most common duplex plans. The 'double' bungalow was a single-story structure divided down the middle, forming two units, side -by-side." 51

The context explains how this building type mimicked popular architectural styles and was not innovative in itself,

⁴⁹ https://www.lawinsider.com/dictionary/single-family-attached. web accessed. May 2023.

⁵⁰ Los Angeles Citywide Historic Context Statement. Residential Development and Suburbanization/Multi-family Residential Development, 1895-1970. Page 9.

⁵¹ Ibid. Page 24.

Primary# HRI # Trinomial

CONTINUATION SHEET

Property Name: 820 Fort Stockton Drive

Page <u>39</u> of <u>213</u>

"The similarity in scale and massing allowed duplexes to be designed in many of the same styles as were popular for single-family residences at the time, including the craftsman style and various period revival styles."52

Historical research reveals that multi-family patterns of development similar to that of Los Angeles, a combination of flats and single-family attached (duplex) development, developed concurrently in San Diego. According to City of San Diego Sanborn Fire Insurance Maps (Sanborn Maps) from 1887, 1888, and 1906, both "flats" and "single-family attached" housing were developed in San Diego. Also similar to Los Angeles, Sanborn Maps did not differentiate between detached and attached single-family dwelling units; the Sanborn Maps labeled each half of a single-family attached building with a "D" for "dwelling". The Sanborn Maps depict "single-family attached" dwellings with a dashed line along the common wall separating the two units. See Attachment E.3 for a selection of Sanborn Maps from 1887, 1888, and 1906 containing examples of single-family attached buildings.

According to historical research, references regarding "single-family attached" housing can be found in the San Diego Union archives as far back as 1882. The Union Tribune archives contain over 700 references to "double house" from 1900 to 1910. See attachment E.3 for newspaper references mentioning: "two house dwelling"; "double cottage"; "double house"; "double residence"; and "duplex".

Alterations, completed between 1945 and 1947, converted the Property to commercial use. The Property's form and materials were altered to support this new function: its interior common wall was removed; one entry porch's configuration was altered; one entry porch's doors and windows were removed and reconfigured; and the shared rear porch was enclosed. As a result of the alterations, the Property no longer contains its most important character defining feature, its common wall separating the two units. This feature defined it as a "single-family attached" residential building type with two units, otherwise known as a duplex, today.

The Property's building type, a "single-family attached" residential building with two dwelling units is a common form of low-density residential housing found throughout the United States and the City of San Diego during the late 19th and 20th centuries.⁵³ The Property's representation of this building type (from 1912 – 1945/1947) was not innovative or a significant iteration of existing single-family attached residential housing in the City of San Diego. Additionally, with the removal of its common wall separating the building into two dwelling units, the Property no longer functions as this building type and does not have integrity for this association.

The Property is not a rare or unique type of building; therefore, it is not eligible for designation as an important example of a building type, "single-family attached housing", or a duplex, in the City of San Diego.

⁵² Ibid. Page 26.

⁵³ Ibid. Page 9.

Primary# HRI # Trinomial

CONTINUATION SHEET

Property Name: 820 Fort Stockton Drive

Page <u>40</u> of <u>213</u>

Criterion C: Method of Construction

Method of construction refers to the manner the procedures and techniques that are used during the construction process in order to build a building. A building is eligible as an example of a method of construction if it is a rare or an important example of building practices, construction innovations or technological advances during a specific time in history.⁵⁴

The Property's construction utilized a common wood-frame construction Method of Construction and is not a "rare or an important example of building practices, construction innovations or technological advances" in the City of San Diego.

Criterion C Conclusion: Architecture

In conclusion, due to significant alterations and building material and structural deterioration, the Property no longer embodies the essential character defining features of a recognized architectural style in order to be a representative example of the Craftsman Bungalow architectural style per the City's Guidelines. The Property is not a valuable example of a type, period, or method of construction and it did not use indigenous materials or craftsmanship. These facts preclude the Property from being a unique, notable, or unusual example of a recognized style of architecture. The Property does not meet the criteria for significance under Criterion C: Architecture.

Criterion D: Master Builder:

Is representative of the notable work of a master builder, designer, architect, engineer, landscape architect, interior designer, artist, or craftsman. ⁵⁵ According to the HRB Designation Guidelines, a property is not eligible under Criterion D simply because it was designed by a prominent architect, builder, etc. but rather must be the work of a master. A "master" is defined a "figure of generally recognized greatness in a field." Additionally, not all examples of a Master's work are eligible. Criterion D requires that the resource be a notable work of the Master, and that must be clearly demonstrated.

Architect / Designer: Possibly William H. Wheeler (historical research does not confirm this as fact.)

William Henry Wheeler

The Property's architect may potentially be identified as Master Architect William H. Wheeler (Wheeler). Wheeler's association with the Property is possible based upon a May of 1912 Union Tribune article announcing that Wheeler was recently engaged by the McFadden & Buxton enterprise, "to have charge of the building department of the Mcfadden & Buxton real estate business, a new adjunct of the office." ⁵⁶

⁵⁴ Guidelines, p.23

⁵⁵ Guidelines for the Application of Historical Resources Board Designation Criteria, page 28.

⁵⁶ Ibid.

Primary# HRI # Trinomial

CONTINUATION SHEET

Property Name: 820 Fort Stockton Drive

Page 41 of 213

The article introduced Wheeler to San Diego and touted his experience and passion for Spanish Revival architecture. The article notes that Wheeler (before joining McFadden & Buxton) was responsible for the design of the Sante Fe Depot. In addition, the article noted that Wheeler was drawn to San Diego's particular beauty, "I have not seen Rio Janerio, but when Mr. Buxton took me out to Inspiration Heights the other day and I looked over San Diego and its bay and harbor, I was convinced that is none so beautiful....As for the City, let me tell you, there is nothing about a level city which can in any way compare with hills and canyons and bay. Here a 5-cent car fare will take you to the most wonderful views in the world." ⁵⁷

The article concluded with a list of developments already underway by McFadden & Buxton, including the Property. However, Wheeler was not identified as the Property's designer within the article.

The Property is not an example of Spanish Revival architecture, and could have been designed before Wheeler joined the firm. Historical evidence is not clear either way.

According to historical research prepared by Legacy 106,

"After the death of his first wife, Wheeler moved to San Diego where in 1912 he became associated with Joseph McFadden and George Buxton as they were beginning their development of the Burlingame tract. In May of 1912, it was announced that Wheeler had assumed supervision of the building department for McFadden & Buxton's System Firm. One year later, when the firm moved into the newly renovated Arcade Building, Wheeler was the Supervisor of the architectural department." 58

According to the City of San Diego's Biographies of the Established Masters,

"William Henry Wheeler was born in Australia in 1878. When he was 15, he began an apprenticeship with an architect in Melbourne. When his apprenticeship ended in 1893, he moved to Vancouver, British Columbia, to pursue his architectural career. In 1900, he moved to San Francisco and began studying engineering at UC Berkely. After graduating, he moved to Arizona in 1906. He then moved to San Diego in 1913."

"Wheeler designed in a variety of styles, including Spanish Eclectic, Italian Renaissance Revival, Colonial revival, neoclassical, and Egyptian Revival. He worked with John Siebert on one of his first commissions in San Diego, Eagles Hall (HRB #189). They originally designed Eagles Hall in the Neoclassical style in 1917, but they remodeled it in 1934 in an Egyptian Revival style. In 1924, Wheeler designed the Balboa Theater (HRB #77) in the Spanish Colonial Revival style. Wheeler was interested in theatre and boxing and was involved in a variety of fraternal organizations, including the Eagles, the Masons, the Shriners and the American Legion. These connections led to several of his commissions, including numerous theatre designs, the San Diego Athletic Club, Coliseum Athletic Club and the Eagles Hall. Wheeler also

⁵⁷ San Diego Union. Many Buildings Will Be Erected". 5/29/1912. Page 9.

⁵⁸ Legacy 106. Historical Nomination of the Lt. Earl R. and Mildred B. De Long House, 4990 Westminster Terrace. 2009. Page 80.

Primary# HRI # Trinomial

CONTINUATION SHEET

Property Name: 820 Fort Stockton Drive

Page <u>42</u> of <u>213</u>

served as the president of the California State Board of Architectural Examiners and the Architectural Association of San Diego."59

According to the San Diego biography, Wheeler's list of notable buildings include:60

- HRB #77- Balboa Theater (335 E Street), 1924
- HRB #159-The Klauber-Wangeheim Building (611 Island Avenue), 1911
- HRB #163- Dr. Harry & Rachel Granger Wegeforth Home (3004 Laurel Street), 1912
- HRB #189– Eagles Hall (733 8th Avenue), 1917 (Siebert and Wheeler)
- HRB #457/526-009

 Whiteman House (2523 San Marcos Avenue), 1914
- HRB #526-014

 Burlingame Historic District Contributor (2447 Dulzura Avenue), 1912
- HRB #526-016— Burlingame Historic District Contributor (3055 Kalmia Street), 1912
- HRB #685– San Diego Athletic Club (1250 6th Avenue), 1928 (Wheeler and Stevenson)
- HRB #766- Percy Benbough/William Wheeler House (2174 Guy Street), 1926
- HRB #1006– Lt. Earl and Mildred De Long/William H. Wheeler/A. L. and A. E. Dennstedt
- House (4990 Westminster Terrace), 1935

The San Diego Union includes over 1,600 mentions of Wheeler from when he first arrived in San Diego to his death in 1956. Wheeler's first mention in a San Diego local newspaper was in May of 1912, when he joined McFadden and Buxton. One of the last articles, in 1956, includes Wheeler's obituary. According to Wheeler's obituary in the San Diego Union, "Wheeler came to San Diego from Arizona, where he was supervising architect for the Southern Pacific Railway. Buildings he designed included the San Diego Club, the Balboa Theater Building and the San Diego Hotel annex in San Diego, the Four Square Gospel Temple in Los Angeles and the governor's palace in Mexicali."

Evaluation under Criterion D

Per the Guidelines,

A property is not eligible under Criterion D simply because it was designed by a prominent architect, but rather must be the work of a master. Additionally, not all examples of a master's work are eligible. Criterion D requires the resource be representative of the notable work of the Master, as demonstrated in the nomination.⁶²

Per the Guidelines, association with a Master must be substantiated through one or more of the following; ⁶³ **Expression in Resource**

⁵⁹ City of San Diego's Biographies of the Established Masters. 2020. Pages 61-62.

⁶⁰ Ibid. Page 59.

⁶¹ The San Diego Union. "William Wheeler, Retired Architect Succumbs at 83". 2/1/1956. Page A-7.

⁶² Guidelines. Pages. 28-29.

⁶³ Ibid.

Primary# HRI # Trinomial

CONTINUATION SHEET

Property Name: 820 Fort Stockton Drive

Page 43 of 213

1. Construction drawing documentation.

2. Specific written accounts describing the individual's association and work on the property.

3. Archival information.

4. Design and quality of detailing comparable with other works by the Master, supplemented by documented information establishing the Master's association with the property, and experts on the work of this Master agreeing that the resource in question is the work of this Master.

No.

No.

The May 1912 article does not specifically mention Wheeler as the designer of the Property. 64

No.

No.

Historical research finds over 20 articles with architectural renderings, from 1912, highlighting Wheeler's designs for McFadden & Buxton. (See Attachment E.4 for twelve examples.)

The San Diego Union articles describe Wheeler's designs as: "beautiful", "handsome", "classic", "artistic", "unique", "a notable addition", "he paid special attention", "one of the finest dwellings", "triumph in architectural and builder's skills", and "architectural craftmanship".

The articles and advertisements note that the Wheeler designed homes were located on or within areas that were considered special or prestigious. Examples: "The location is considered a most beautiful one for a home, in in the center of a lemon grove on a high elevation commanding a view extending from Point Loma on the north to Mexico on the south"; "Residence will Command fine view of Ocean, Mountains, and City"; 66 and "Residence will Occupy Commanding Site". 67

These articles and advertisements highlight Wheeler's association with the designs and each design's particularly unique architectural details. Historical research did not find any newspaper articles referencing the Property in this manner. The Property's parcel does not occupy a prestigious location with views, and nor does the Property contain any rare or unique architectural details. In conclusion, there is no evidence that the Property was overseen or designed by Wheeler or is representative of his body of work.

Per the Guidelines, in order to be a notable example of Wheeler's work and established significance, one or more of the following is required; ⁶⁸

Significance Original Expression

DPR 523L (Rev. 1/1995) (Word 9/2013)

⁶⁴ San Diego Union. Many Buildings Will Be Erected". 5/29/1912. Page 9.

⁶⁵ San Diego Union. "Dr. B.S. Gowen is Building Residence in National City". 11/24/1912. Page 55.

⁶⁶ San Diego Union. "Lookout Tower is feature of Modern Home on Heights". 8/18/1912. Page 36.

⁶⁷ San Diego Union. "Ground Is Broken for Artistic Home". 8/12/1912. Page 8.

⁶⁸ Guidelines. p 28-29.

State of California	Natural Resources Agency
DEPARTMENT OF P	ARKS AND RECREATION

Primary# HRI # Trinomial

CONTINUATION SHEET

Property Name: 820 Fort Stockton Drive

Page 44 of 213

1.	The scope and excellence of
	the Wheeler's overall body of
	work, as it is understood.

No

Wheeler is considered a Master Architect by the City of San Diego for his custom "high-styled" single-family residential designs and his ability to design buildings in a variety of styles; Spanish Colonial, Italian Renaissance, Colonial Revival, Neo-Classical, Egyptian Deco and several other styles. ⁶⁹ The Property is not a good example of a custom designed "high styled" single-family house.

2. Quality of design and detailing excellence.

No

Wheeler is known for his custom single-family residential designs with excellent detailing. The Property is not a custom single-family property and its detailing is not consistent with Wheeler's notable works.⁷⁰

 The use of new or traditional materials in a new way resulting in a special or unique design expression.

No

 Special attention to work while under construction, basing much of the design refinements on field work and experience.

No

Wheeler joined McFadden & Buxton in May of 1912 and the Property's construction was complete in September of 1912. While it is possible Wheeler was associated with the Property, historical evidence was not located to confirm this as fact. Historical evidence does not support an assertion that Wheeler paid the Property any special attention while it was under construction.

Publication in trade journals and/or the popular press.

No

As noted above, McFadden and Buxton are highlighted in many articles throughout 1912 (See Attachment E.4 for ten examples) regarding their development of homes designed by their staff architect, Wheeler. However, historical research does not reveal a similar article regarding the Property.

Publication in scholarly journal articles or books.

No

7. Being the subject of Master's thesis or Doctoral dissertations. No

8. Acknowledgement by design peers through formal awards and citations.

No

9. Acknowledgement by the general public through

No

⁶⁹ Biographies of the Masters, 2020. Page 52.

⁷⁰ Ibid.

State of California	Natural Resources Agency
DEPARTMENT OF P	ARKS AND RECREATION

Primary# HRI # Trinomial

CONTINUATION SHEET

Property Name: 820 Fort Stockton Drive

Page 45 of 213

formal awards, citations and commendations.

10. Favorable reviews by professional architectural critics.

No

Summary of Evaluation Under Criterion D

- The 1912 Property cannot be confirmed through standard historical research, as a work of Wheeler's.
- The 1912 Property is not a good example of Wheeler's skill designing "custom "high-styled" single-family residential designs and his ability to design buildings in a variety of styles; Spanish Colonial, Italian Renaissance, Colonial Revival, Neo-Classical, Egyptian Deco and several other styles";
- The 1912 Property is not a rare or notable example of Wheeler's residential designs;
- The 1912 Property is not comparable with other Wheeler designed custom residential buildings; and therefore, it is not a notable and representative example of his body of work.

Per the Guidelines, an association between Wheeler and the 1912 Property's design cannot be substantiated through established criteria per the Guidelines. This HRRR concludes that the Property is not a unique, or notable example of Wheeler's works as a Master Architect.

Integrity under Criterion D

Per the Guidelines,

A property important as a representative example of the work of a Master must retain most of the physical features and design quality attributable to the Master. A property that has lost some historic materials or details can be eligible if it retains the majority of the features that illustrate its style in terms of the massing, spatial relationships, proportion, pattern of windows and doors, texture of materials, and ornamentation. The property is not eligible, however, if it retains some basic features conveying massing but has lost the majority of the features that once characterized its style and identified it as the work of a Master.⁷¹

Integrity of Property under Criterion D.⁷²

In	tegrity under Criterion D	Evaluation
1.	Does the building retain most of the	No.
	physical features and design quality attributable to the Master?	Historical evidence cannot confirm an association with Wheeler, as fact. Regardless, the Property contains

DPR 523L (Rev. 1/1995) (Word 9/2013)

⁷¹ Guidelines. p 32.

⁷² Ibid.

State of California Natural Resources Agency Primary#
DEPARTMENT OF PARKS AND RECREATION HRI #
Trinomial

CONTINUATION SHEET

Property Name: 820 Fort Stockton Drive

Page <u>46</u> of <u>213</u>

		alterations and does not retain integrity of design, materials, and workmanship.
2	. Does the building retain the majority of the features that illustrate its style in terms of massing, spatial relationships, proportion, pattern of windows and doors, texture of materials, and ornamentation?	No. See response #1, this section.
3	. Does the building retain the majority of the features that once characterized its style?	No. See response #1, this section.
4	Does the building retain the majority of the features that identified it as the work of a Master?	No. See response #1, this section.

Historical research was unable to confirm the Property as an example of Master William H. Wheeler's body of work; regardless, the Property contains significant alterations no longer passes the test of Integrity.

In Conclusion: The Property is not representative as a notable work of Master Architect William H. Wheeler and does not retain Integrity as it relates to its original 1912 design; therefore, the 1912 Property does not meet the criteria for significance under Criterion D: Master Architect.

Builder (Contractor): McFadden& Buxton

The Property's contractor, McFadden & Buxton was substantiated through a newspaper article and a Notice of Completion filed with the County of San Diego.

As of 2023, McFadden & Buxton has not been evaluated or identified as a Master Builder within the City of San Diego. Based upon research prepared by Nexus, nothing implies there might be a significant historical association between McFadden & Buxton's skills as a builder and the history of the City of San Diego in association with their construction of the Property. Future study of one of McFadden & Buxton's built projects may yield more information regarding their potential significance as a builder in San Diego.

Criterion D (San Diego Register) Conclusion:

In conclusion, the Property does not meet the criteria for significance under Criterion D: Master Architect or Master Builder.

Conclusion: Criterion D: Master Architect or Builder:

Primary# HRI # Trinomial

CONTINUATION SHEET

Property Name: 820 Fort Stockton Drive

Page <u>47</u> of <u>213</u>

The Property was evaluated as a notable example of William H. Wheeler's body of work according to the Guidelines. This HRRR's evaluation finds the Property is not a notable example of Wheeler's body of work according to the Guidelines. Additionally, the Property's builder, McFadden & Buxton is not currently considered a Master Builder. Therefore, the Property cannot be significant as representative of the work of a Master Architect or Builder and is not eligible for designation under Criterion D.

Criterion E: National Register

Is listed or has been determined eligible by the National Park Service for listing on the National Register of Historic Places or is listed or has been determined eligible by the State Historical Preservation Office for listing on the State Register of Historical Resources; or

The Property is not listed on either the National Register of Historic Places or the California Register of Historical Resources, and it has not been determined to be eligible for listing on either register by the National Park Service or the State Historic Preservation Office. The property does not qualify under HRB Criterion E (National or California Register Eligible).

Conclusion: Criterion E: National Register or California Register

The Property is not currently listed on the National Register of Historic Places. Therefore, it does not qualify under HRB Criterion E: *National Register*.

Criterion F: Historic District

Is a finite group of resources related to one another in a clearly distinguishable way or is a geographically definable area or neighborhood containing improvements which have a special character, historical interest or aesthetic value or which represent one or more architectural periods or styles in the history and development of the City.

Conclusion: Criterion F: Historic District

The Property is not located within an existing historic district. Therefore, it does not qualify under HRB Criterion F: *Historic District*.

<u>Significance Conclusion: City of San Diego Historical Designation Criteria</u>

The Property, a one-story commercial building, located at 820 Fort Stockton Drive, built in 1912, contains significant alterations. The Property lacks Integrity of Design, Materials, and Workmanship due to its significant alterations. The Property's Integrity of Setting and Feeling are also impacted. Additionally, the Property contains significant deterioration at its foundation, structural frame, brick chimneys, exterior finish, and window frames. Therefore, the Property is not eligible for the San Diego Historical Resources Register under any of the established criteria.

Primary# HRI # Trinomial

CONTINUATION SHEET

Property Name: 820 Fort Stockton Drive

Page <u>48</u> of <u>213</u>

B.12 References

1. Archives of Marie Burke Lia, Attorney at Law.

- 2. California Lot Book, Inc., Chain of Title for 820 Fort Stockton Drive, San Diego CA 92103.
- 3. California Room, San Diego Public Library for City Directories.
- 4. California Department of Parks and Recreation, Office of Historic Preservation, *California Historic Resources Inventory Survey Workbook*, Third Revision, August 1986.
- Historic Resources Group. Los Angeles Citywide Historic Context Statement. Residential Development and Suburbanization/Multi-family Residential Development, 1895-1970.
 December 2018.
- 6. Historic Resources Group. Uptown Community Plan Area Historic Resources Survey Report. November 2016.
- 7. McAlester, Virginia Savage, A Field Guide to American Houses (Revised): The Definitive Guide to Identifying and Understanding America's Domestic Architecture, New York, Alfred A. Knopf. 2015.
- 8. City of San Diego. City of San Diego Historical Resources Board. Biographies of Established Masters. October 2020.
- 9. City of San Diego. California Historical Resources Inventory Database. Web. October 2020
- 10. City of San Diego. *Guidelines for the Application of Historical Resources Board Designation Criteria*, Land Development Manual, Historical Resources Guidelines, Appendix E, Part 2, Adopted August 27, 2009.
- 11. City of San Diego. Historical Resources Board, *Historical Resource Research Report Guidelines* and *Requirements*, Land Development Manual, Historical Resources Guidelines, Appendix E, Part 1.1, Updated February 9, 2009.
- 12. City of San Diego. Land Development Code, *Historical Resources Guidelines*. Adopted September 28, 1999, Amended June 6, 2000 & April 30, 2001.
- 13. City of San Diego, Sewer and Water Connection Records.
- 14. County of San Diego County Assessors' Office, Residential Building Record. APN 444-411-07-00
- 15. San Diego Historical Center Research and Photographic Archives.
- 16. San Diego Union Tribune newspaper Archives.
- 17. Urbana Preservation & Planning, LLC. Historical Resources Research Report for 820 Fort Stockton Drive, San Diego, CA 92103, published in July 2022.
- 18. Uptown Community Plan. 2019.

Attachment A

Building Development Information

- A.1 San Diego County Assessor's Building Record
- A.2 Notice of Completion
- A.3 Water/Sewer Connection Records
- A.4 Building Construction Permits
- A.5 Site Plan with Footprint Showing Additions
- A.6 County Lot and Block Book Page
- A.7 Previous Survey Forms

<u>.</u>	
San Diego County Assessor'	
င်	
ļ.	
Š	
ses	
Š,	
ВП	
s Buildin	
₽ F	
ng Record	
ă	

RESIDENTIAL BUILDING RECORD ADDRESS 4053 GOLD FINCH - 820 FF. STOCKION DA SHEETS DESCRIPTION OF BUILDING CLASS & SHAPE CONSTRUCTION STRUCTURAL EXTERIOR ROOF LIGHTING AIR CONDITION ROOM AND FINISH DETAIL D 5.048 Flat A Pitch FLOORS FLOOR FINISH INTERIOR FINISH Light X Frame Stucco on Wiring X Heating Cooling ROOMS B I 2 D5C Forced Sub-Standard X Z "x4"-16" X Gable % 1/3 X K.T. Conduit Clean's Material Grade Walls Ceilings ARCHITECTURE X Stondard PL. PT PLAPT X Siding 12"x 6 " Coble Grovity Humid. All Sheathing Hip B.X. Y HWD. A O.P. PLAPTHAIP PLIPT SHIPLAP Shed Fixtures Wall Unit ASP.TI. G Above-Standard Concrete Block PETSUP Stories Special B. B. T. B. G. Cut Up Few Cheap UNIT P Ent. Hall 1 TYPE X. Med. 1/ Brick Shingle Dormers X Avg. Floor Unit Living Use Design FOUNDATION Adobe Shoke X Roft. 2 "x 4 "-30 Mony Special Zone Unit Dining 1/ X Concrete Single X Floor Joist: B. & B. Gutters Central * Double Reinforced X 187. 2"x 8"-20 **PLUMBING** Bed 1 Brick 2" "x Brick Shingle Poor X Std. Spec Bed Duplex X Sub-Floor Stone . Shake Wood Oil Burner Apartment WINDOWS Tile X SINK Flot-Court Piers Concrete Floor Motel X D.H. Cosement Tile Trim Loundry M-8.T. U. X PETSAGA X Water Hir. - Aufo. X Fireplace Z. Kitchen 1 LINO. A Insulated Ceilings | Metal Sash Compo.; Wnits Light Heavy Insulated Walls X Screens X Compo Shingle Water-Softner Drain Bd. Material: HEX. T1. Lath: 9 Ft. Splash: Tr. 1 CONSTRUCTION RECORD NORMAL % GOOD RATING (E,G,A,F,P) BATH DETAIL EFFEC. APPR. Permit Arch. Func. Con- Storage Space Work-Attr. Plan form Cupbid Closet minshp FINISH FIXTURES SHOWER Remainia YEAR YEAR FI. No. Wc La Tub Type Grade St. QT. G.D. Finish For Life Floors Wolls 43 18 RS5 47 AAAFFA PLIPE 11/063 1914 1914 1957 LINO SE+ 540 1945E 44 17 R55 41 1914 1959 A 1965 4% 57 17 RGO A A A 4 SPECIAL FEATURES 56 . 161 RB 1914 1970 27 1974 Book Cases X Built-in Beds Venetian Blinds ARAIA 64 10. 8-60 56 Shutters 19781 X SIDE BA ?. 18C -C COMPUTATION 5-18.38 PIN Appraiser & Date GQH 8/31/56 Unit Cost 938-14-69 1.TIPTO וראוואצ Unit Unit Unit Area Cost Cost Cost Cost Cost Cost Cost 6084 1630 RES. 720 7.70 6084 7.20 260 3 880 26308 5.40 PET SHOP *4 4153 2.60 650 2.50 895 716 716 3.60 450 1293 100 W.UP 1.00 15 9 40

- STAIR	9	1.00	9	1.00	9	2:10	.19		30					
FENCE	58.	140	81	1.40	81	1.40	81	1	100		150	L		
FENCE F.P.(2).			500		700		500	1	500		1100			
B+ Shop	769			6.10	4691	_		J	· -					
								24		10				
(10							
TOTAL		I	11558		12296		13534		15 445		28851			
NORMAL %	600D	1.	x-47.		46	15	4/		37		56			
R.C.L.N.L	, ,	7	5430		5656	4)	5549	and a	5715		16 157.		1,	
· SBE-DAS A	H 530A 3	-54 7	n2.V	A. V-17	عد EFC									

A.1 San Diego County Assessor's Building Record

MISCELLANEOUS STRUCTURES Structure Found Cons. Ext. Roof Floor Int. FENCE 3 LINK CHAIN FLAT CON	Size, etc.
TON DOED THE FENCE 3'LINK CHAIN	Size, etc.
	1 2
	58.LF.
	50 N.V.
	
	1
	
PET SHOP: Ve 2/1, COMPUTATIONS	
PET SHOP: (e. 211, COMPUTATIONS 30 31 X 7 = 217 2 109 WUP	
36 × 11.5 = 414 . 3×5 =	15.
	<i>'</i> -
25 x 5.5 = 138.	
769. STAIR	
3×3 =	9.
	,
25×5= /25.	
36×15= 540	روسمور
	. 2.77
	×93_
W.CP "A" - AREA-FOR MADO: 1614-22-807 8071	7.20 : #
13×6.5 = 85 . 1965 DWEN 109	B. F 7.50
6×13= 78 . + NOW	0.00
6×6= -36	- 7.74
199	
Remarks: 1. Plumb. PEONED FROM SUPP. East 8/2/56	
PROSED FREDERICAST TRANSP F	Prosuit.
WENTIAE OWEN WEST FOR PET SHOL & STG F	
NOT WIFE AS A DWEN , PIBC YN, TONEN REM.	ONED FROM
FRONT PORTION TOE PROJECT TAKEN BY ONE	DWEII.
ONO ENTRY. 9+2 8/11/2	
5 South	
	 .
	
 	

Property Name: <u>820 Fort Stockton Drive</u>

Page 52 of 213

A.2 Notice of Completion

	39	141
	7	77.7
in give therefor but that such maritime live shall be he	ld to	8
I addach thineto and to continue until each price in ful		
Sixed for consigning passingers in the commediate vicinity of	1	
Degr, and that the total proceeds received from the		- 9
shall be remitted daily to the Hatfield Machinery Comp		
her necessary running expenses, such as fuel, and may	er of	P. G
operator, the intent of this contract bring that ever	y effort	
will be made to complete payment for engine at the is	rlust.	- 15
all positie		- 15
ndli be gived preference of ourse, over either the Launch "!	perial	
- mall we gave preference of auna, war ellars the Lauren.	Ma Kishley	7
or "M Kinley Si" and that the Hatfield Machinery Company	i may,	1
should it so desire, during the life of this agreement,	rame	3
the operator of paid Launch "Imperial". 2 deknowledge receipt of a copy of this again	ument	3 2
Reside at San Diego California		6
Signature		1
Witness: Blara L. Smith		
I. M. Huntabager		
State of baliforma,		
Country of Low Angelia \ On this ab the day of Septer	nber, in	THE STATE OF THE S
the year nineteen hundred and tirely, A. D. before me	F. J.	
Typiell, a notary Quelic in and for the said County	offor	1
Angeles, State of California, residing therein, duly come	missionia	
and sworn, personally appeared blana L. Smith per	sonally	
lenown to me to be the person wasse name is subs	cribed	
to the within instrument, and acknowledged to me	that	
she executed the same.	.,	
hand and affixed my official seal the day and of this certificate first about written.	temy	8
hand and affixed my official seal the day and of	nar in	
this certificate first about written.		
Fire Viller Silver Silv		
(Smill) notary Quelic in and for Los	. Magella	- Salar
Runded at request of J. A. Hatfield, Sep. 30, 1912, at 50 mi	5 P. a.L	1
O'clock PM	C. Past.	
John & Frank County Mar	115	
Tee 1 60 Dy Harold Angier, Deputy Rose	der	
	car.	
EA Woodwa		
		4
		3
7: no en C. San Diego Cealifornia, Oct 1 st. 19	1/2.	
To Whom it May Concerns		
This is to certify that I, P. & Griswold, am the	wer of	
Lots 9, 10, 11 and 12, Block 47, annold of Charles addit	on on	all the same of th
which Mc Fraden & Burton Lave completed the erection	forme	
of three houses, this, the 11th days of September 1912.		27
	1.0	

Property Name: <u>820 Fort Stockton Drive</u>

Page 53 of 213

A.2 Notice of Completion

	D. Pragiold Comer.	
	Landing to the same of the sam	
	County Os an Viego)	
	Twilve, before sie, Constance Seitch, a notary Fublic in and for said County, residing therein, duly commissioned and awarm, person-	- Section
	ally appeared I & Frewold Known to me to be the person whom	1
	name is subscribed to the within instrument and a commolodged	1
	to me that be executed the same	Comme
	affixed my Notarial Seal at my office in San Diego, County of San Diego, State of California the day and year in this Cirlificate birds, above written	THE PERSON NAMED IN
	San Diego, State of California the day and year in this Certifi-	CASE TO
	(Constance Leited Notary Public in and Jorthe Courty of San Diego (Little))	DE-FORM
•• • • • •	(Counting) Rolary Virblic in and for the Country of San Wiege	-/3
	Recorded at request of HJ. Scannell, Oct 2, 1912 at 10 min	
	Pact 4 o'clock G. M. John H. Ferry County Recorder Son A Ferry County Recorder COMPARED Lind Sterry By Harold aligier Deputy Recorder.	-
• • • • •	Tee 8/12 John At Ferry County Cecorder	Spring
	Graff Ferrit y farold august deputy hecorder	- 20
	Ecopiery Micorole	4
	Owner's Notice of Completion.	- 4
· · · · · · · · · · · · · · · · · · ·	Of Quilding, Improvement addition or Reparation Thereof.	72024
	Phence take notice that Q O Voring the owner of the real prop-	1
<i>:</i>	Please take notice that R. Q. young the owner of the real property socuated in the city of Coronado Country of San Diego, State	- Action
	of California, described as follows, to wit:	·
	of California, described as follows, to wit:	1
	That the nature of his title is (a) fee simple (b) October 2nd 1912	A STATE
	State Dealstonia	444
	Stite of California Sissi County of San Diego Sissi R. O. Woung Leing Rivorn Saus: that he is	
· · · · · ·	the owner of the above describercal property. That he has read this notice and know the contents thereof and it is true.	- State
	Detot this 2nd day of Oct a 8 1912	- 3
	Subscribed and sworm to before me)	- 188
	this 2 nd day of October A. D. 1912	- 1
	The man appearance of the state	-
	((Stephen)) Holary Vuolie mana for Country of Dan belgo.	
	for the second of the second s	
	Recorded at request of alfred anderson Oct 3 1912 at min.	132
	The state of the s	- 2

Property Name: <u>820 Fort Stockton Drive</u>

Page 54 of 213

A.3. Water and Sewer Connection Records:

TRANSCER METER GATE VALVE MAIN-	RENEW SERVICE
TENNANCE	Service 4-Kill
Old some	요즘 그 사람들이 나가 하면 하는 이렇게 되는 것이 하면 하다가 되었다.
(65UED	ARSIONED
11. Mendazo	
DATE 2 -5-57	DATE .
13.6000 (2000) (現代の) 保護的 (2000) (200	Tep Number 193, Melar Identification 909 #772233343
4. Service Address Go	to the large Land Land
6. Logal Description	NB 5
7 Prysiant Location	Cort Struction and
(A)	
PODE PAGE AND PAGE AND ASSESSION	Fast Studenten va
Gold Frack 4 9 Field Rep. 10. Local	ien Approval (Signaturo Property Witer)
11. New Location — As Instal	

Property Name: <u>820 Fort Stockton Drive</u>

Page 55 of 213

A.3. Sewer Connection Records

	OFFICE OF THE NO 9138 DEPARTMENT OF SEWERS
	SEWER PERMIT NO. 9138
N	San Diego, Calif., Color 16 191 2
200	In consideration of the sum of \$2.50 for this permit and the sum of \$ 2.50
100	for the construction of a sewer lateral from the main city sewer on
100	Street, between Selle f and
100	Streets,
	to the property line of Lot 1 - Block - 6,
	Addition, paid to this Department by Owner is hereby granted permission to connect to said lateral, in accordance with the provisions of Ordinance No. 4280.
	A. E. Dodson, Supt. Severs
*	C. D. CG. 15 BKS. 9-19-15. By Jensey

OFFICE OF THE DEPARTMENT OF SEWERS	Nº 9142
SEWER PERM	IIT NO.
San L	Diego, Calif., 191
In consideration of the sum of \$2.50 j	for this permit and the sum of \$ 2
for the construction of a sewer lateral from	the main city sewer on Tallagu
Street, between Street	and Streets,
to the property line of Lot, Block	
Addition, paid to this Department by receipt of which is hereby acknowledged, said to said lateral, in accordance with the provision.	d Owner is hereby granted permission to connect
	DEPARTMENT OF SEWERS, A. E. Dodson, Supt. Severs
C,48. CG, 12 BKS, 3-16-12.	BY ALL SUPERINTENDENT
	SEWER PERM San D In consideration of the sum of \$2.50 f for the construction of a sewer lateral from Street, between to the property line of Lot, Block Addition, paid to this Department by receipt of which is hereby acknowledged, said to said lateral, in accordance with the provise

Property Name: 820 Fort Stockton Drive

Page 56 of 213

A.3. Water and Sewer Connection Records

Water Connection Records

Request submitted to Development Services Department Records: 11/18/2022

Point of contact: Dritjon Nikillari

Records: No water or sewer connection records found

Property Name: 820 Fort Stockton Drive

Page 57 of 213

A.4 Building Permits -

San Diego Union 1944-06-14 15

San Diego Union 1912-06-14 13

BUILDING -CITY

Carl Nelson, per J. P. Learke, sun porch add., 4077 Winona; \$200.

H. S. Marks, per self, addn. and alterations to bldg, moved in, 4548 37th; \$700. John H. McMahon, per self, repair garate, 4525 47th; 3350.

Thos. G. Cox. per E. S. Lewis, int. repairs, 4329 46th; \$100.

J. R. Cerny ner self, fence, 3327 41st; J. R. Cerny, per self, fence, 3327 41st; \$50. Henry Schurr, per self, add to res., 2865 C: \$150.

L. D. Briggs, per self, remodel, 3704
Park, lot 15-16, bik, 241, U.H.: \$430.

J. Gerouse, per self, foundation, 4230
Nordica: \$150.

F. H. Thurman, per self, alter res., 2752

F. H. Thurman, per self, alter res., 2752 Imperial: \$50.

J. L. Vick, per self, fence, 4255 Pepper: \$30.

A. Moreno, per self, garage, 347 28th; \$90. W. A. Bolinger, per self, add to res. 1605 Diamond, Pacific Beach: \$516. E. M. Olson, per self, shed, 722 62nd:

\$100. L. M. Ulerg, per self, fence, 4245 Cen-

P. D. Keeley, per self, repairs, 820 Pt. Stockton: \$200. self narch 721 Fer

Degun.

F

r ì

T

1

Issue One for \$25,000 Apartments on Third: Another for \$10,000 Structure.

Permits for new buildings valued at more than \$60,000 were issued yesterday, bringing the total to \$3,650,692, which shows a gain of more than 90 per cent over the figures of the corresponding period last year.

Among yesterday's permits were two for apartment houses. One of these is a three-story structure with cement plaster exterior to be built, for D. S. Lamar on Thorn street, between Third and Fourth, at a cost of \$25,000. It will cover a ground area of 57x90 feet, being a little more than half of the building for which plans have been prepared to occupy the corner 100x100 feet. The other half of the building will be erected at a later date.

of the building will be erected at a later date.

The other apartment house for which a permit was issued is a three-story structure to be built by W. T. Stewart on B street, between Twenty-eighth and Twenty-ninth, at a cost of \$10,000. This building will be con-

P. D. Griswold, five-room residence, Goldfinch, between Getti and Lewis. \$1500.

P. D. Griswold, five-room residence. Getti, between Goldsinch and Falcon. \$1750.

P. D. Griswold. eight-room residence, Getti and Goldfinch, \$2750. Total value of permits issued from January 1 to date, \$3,650,692.

Herbert and University, \$500. George Burnham, 12-room George Burnham, 12-room residence, three stories, Chatsworth boulevard, Loma Portal, Peint Loma,

Thomas Hooker, three-room board house, Pacific avenue, Pacific Beach,

Thorn.

Thorn, between \$25.000.

DeWitt Williams, six-room residence, Fourth, between Walnut and Brooks, \$2000.

W. T. Stewart, apartment house, B,

P. D. Griswold, five-room residence, Goldfinch, between Getti and Lewis, \$1500.

P. D. Griswold, five-room residence, Getti, between Goldfinch and Falcon.

\$300. D. S. Lamar. Lamar, appartment house, between Third and Fourth.

\$1750.
P. D. Griswold, eight-room residence, Getti and Goldfinch, \$2750.
Total value of permits issued from January 1 to date, \$2,650,692.

Property Name: <u>820 Fort Stockton Drive</u>

Page 58 of 213

I. STREET AD	DRESS OF	J08.	,					APPLI	CATION FOR ELEC	TRICAL	PERK; T
820	#	52	20	f.	2	2	كرااا	P 148 91649	Nº	23	582
Missin	n. 4	4	D. C	ny	ee		I. HASE	Do	CAL CONTRACTOR		A Y
4. SERVICE E	UIPMENT	445	LEL	5. MOT	ORS. TRA	NSF	ETC.	21)	6. PERMIT FEE	N	Con
1111	Ligar	****	POWER	•0.	w.r. 00	•.•.	•e.	*.*. 00 4.5.	****	10.	***
101tca									autiers		1
compuctoms									1489 HOLDERS		1
Compair									waters, rtc.		1
7. TYPE OF SE	RAICE	_	. BUILD	ING ARE	A AND TY	TIPE			******		1
	6.				10. 11.				1494		1
9. DATE CITY	INSPECTIO	ONS ARE	REQUEST	I			-		40 04 Teaste.	1	1 150
1817EC7+04		-	195	FINAL	*104	100 (C.) (C.)		195	ere treeser	-	1
1,	,	**** *		••• ••	.,				****		
*115 411	*****			4		****		,,	Carett or		1
thereby.		** ****	.,, .	*****					WIREFLLANT OUT		
*****	*****			٦	,	****		m:4 1	111		
10. SIGNATURE	OF ELECT	Mark Co	DATRAC	9		T	4	UG 18 1		£7 101	
06	11	Sa 1	N.	23		1	JI	Vs	9,5 -		,
m m forman	100		-	6			O.	LPARTMEN	ž.		,

23582	PAID	AUG 1 6 1954	DEPARTMENT	INSPECTOR'S SIGNATURE																									teres	UNUSUAL CONDITIONS	201101	1	, 3, , 5	1000	*	_					
	U	NO I	9	DATE OF APPROVAL		. 4																							h 9-11. 21	SPECIAL OR U		H		7	2000						-
	BUILDI	INSPECT	RECORD	INSPECTION	1. ALL SETBACKS	2. ERCAVATION & PRINS	3. CONCRETE	4. REINFORCED STEEL	5. GROUT BLOCKS	6. BOND BEAM	7. FRAME	8, ROOF ING	9. ROOM VENTRATION	10. KITCHEN VENT	11. BATHROOM VENT	12. FOUNDATION VENT	13. " ACCESS HOLE	14. ATTIC " "	15. eines Pintynopping	16. FIREPLACE	17. HEATER VENTS	18. LATH	10.	20.	21.	22.	23.	24.	25. FINAL	**. REPORT OF SP		1	1	Berp							1

Property Name: 820 Fort Stockton Drive

Page 59 of 213

· ·
23182
820 FT. STOCKTON NO FLAN FILE NO. Y
APPLICATION FOR BUILDING PERMIT
APPLICANT: PRINT WITHIN HEAVY LINES ONLY
COMPLETE LEGAL DESCRIPTION OF PROPERTY
TYPE OF BUILDING TO BE CONSTRUCTED
Suga Duan
YES D NO [
STORIES OTHER O
CLASS OF WORK
2000
THE AND MATTERS APOSTED #
Tuission Kells Williamber
8 ADDIEST
QRS rean Co
8 " Cy 1184
I HERENY CERTIFY THAT THE ABOVE APPLICATION IS CORRECT, THAT CONSTRUCTION WILL COMPLY WITH ALL LAWS. AND I WILL NOT EMPLOY ANY PERSON IN VIOLATION OF THE STATE OF CALIFORNIA LABOR COSE RELATING TO WORKMAN'S COMPENSATION INSURANCE.
STANSTURE OF APPLY NT
AN Darker 8/16
TO CODE CENTUS TREET USE R C M P 307 8/16/12
TOR BUILDING INSPECTION DEPARTMENT LAS ONLY
THE STATE OF THE S
OCCUPANCY GROUP
A.B C D E F G H I (J.
1 2 (3) 816 49 Brunett.
708W 11 5-54

Property Name: <u>820 Fort Stockton Drive</u>

Page 60 of 213

R	City Plann	ing Com	MEYER CLEAR. ANCE NUMBER REMARKS
I	DATE	INSPECTOR	REMARKS
			Find ok
		v	

Property Name: 820 Fort Stockton Drive

Page 61 of 213

	FIELD INSPECT	ION BECC)RD	JOB ADDRESS		
		DATE	INSPECTOR	INSPECTION APPROVALS	DATE	INSPECTOR
- FRONT 6	ON APPROVALS			7 SIGN TYPE		
REARYA	ADS EASEMENTS NATURAL GROUND FILL SPEC'L FTG.			8 SIGN LOCATION		
FOUNDA	TION TRENCHES &			9 IVERIFY)		
REINFOR	ICING STEEL			10 ELECTRICIAN CONNECTIONS	10	
	TING ELEMENTS ructural)			11 SPECIAL INSPECTOR'S		
S SIGN SIZ				12 FINAL APPROVAL OF WORK	2-27-6	Boinue
	CANCELLED (EXPLA)	N)				
DATE	INSPECTOR	ITEM		ADDITIONAL INSPECTIONS, REMARKS.	ETC.	
					-	
		-				

Property Name: <u>820 Fort Stockton Drive</u>

Page 62 of 213

	ly of Sen Diego Irmit Services Divi Ivelopment Service Irmit Center - 1222 In Diego, CA 92101	Department	LC 213	-1717		Perm
**************************************	n Diego, GA 92101	HER AVE MS-301		V-3		Application
	9) 236-6270	54014	oc.98 Y	40140	7.98 S	191408-98
2. Project Address	: Include Building or	☐ Mobile Home ☐ Bee	rical Plumbing & (iae 🗆 Masia	otici 🗆 Domelli	officientical features Building Ed Signa
820 F		CKTON D	eivE			The No. For Cay Use City
Lot No.	to design at the first contract of the first	Advision Name	N/-	Unit No		4101182-9
Parcel No.	tion of 47			· · · · · ·		Map No. 334
Existing Use		Parcel	Map No.		Accessor's P	areal No.
Essening Uses	SIFT SHO)P	Condition	of Soil at Si	le: 🗆 Undete	hed Compact Fil Local
Description of Work	SIGN		NOTE OF THE	1000		Total Floor Area
2. Designer name	N/A	The Control of the Co		Address		
City	7/7	Ship				
			Zip Code		Telephone	License Number
	L GIAI	Contractor	Contractor 20	mer D A	gent for Owner	
A THE RESIDENCE OF THE PARTY OF	ALL DESCRIPTION OF THE PARTY OF	KTON DE S	ALL Dicco	Staje	Zio Code	Talanhana
Property Coment	Acces Tonant Name	Please check one	Owner Brisman	CA	92103	69 291 53 11
PASCAL	GIAI			or lishest		
120 F	DET STOCK	TON DR. SA	W DIEGO	574	92 IO3	Telephone
. Contractor Hame	N/A		N. S. J. Wyder Committee	- 41	22103	619 297 53/7
lddress		City	Spiriture of the latest	Shake	Zip Code	
Itale License No.		II				Telephone
		License Class		eineee Tax		
the Business and Prignature	rofessions Code, and		eed under provision and effect. Title	ne of Chapt		ng with Section 7000) of Division
					Date	
Workers' Common	eation Declaration;	horsby affirm under penal	ly of perjury one of th	(allowing de		
Workers' Compone	the commit is issued	hereby affirm under penal sent to self-insure for works	us combanamion en bi	ovided by Sec	eterations: don 3700 of the La	tor Code, for the performance
Workers' Componed at the work for whice the work for whice the b. I have and will no seed. My workers' or	ch this permit is issued. Naintain workers' compens compensation insurance co	office on manifest the Contin	es compansation as pr	ovided by Sec	eterations: don 3700 of the La	tor Code, for the performance
Workers' Company a. I have and will not the work for which b. I have and will not and will not and will not and will not an and he workers' of the work for which workers' of the work for which	th this permit is issued. naintain workers' compane compansation insurance of	ation, as required by Section errier and policy number are:	es compansation as pr	ovided by Sec	don 5700 of the La formance of the we	her Code, for the performance ft for which this permit is is-
Workers' Compone a. I have and will a of the work for whic b. I have and will a sued. My workers' of hourance Company (this rection need not be as Off. C. I certify that in the a	th this permit is issued. Naintain workers' compens compensation insurance of y mploted if the penut is for one is ediamence of the work by	ation, as required by Section errier and policy number are: Pol unded defen (\$100) or less).	3700 of the Labor Cod loy No.	ie, for the peri	interestione: Son 3700 of the La formance of the we	her Code, for the performance it for which this permit is is- Expiration Date
Workers' Compone a. I have and will a of the work for whice b. I have and will a sued. My workers' c incurance Company (this section need and be as C. I certify that in the p rise, and agree that it is	th this permit is issued. Naintain workers' compens compensation insurance of y mploted if the penut is for one is ediamence of the work by	ation, as required by Section errier and policy number are: Po	is companisation as printing of the Labor Con- ley No. Apply any person in any ma- section 3700 of the Labor Co	in, for the peri	informations: Ifon 3700 of the La Investment of the we time adject to the the the comply with those y	her Code, for the participance it for which this permit is is- Expiration Date
Workers' Compone a. I have and will a of the work for whic b. I have and will a sued. My workers' of heurance Company (the section need not be as Off. c. I order that in the a	th this permit is issued. Naintain workers' compense compensation insurance ci y myleted if the permit is for one i entomico of the work for which house become subject in fill or on a subject i	ation, as required by Section tries and policy number and policy number (section). unded delars (\$100) or loss). this possit in lessed, I shall not a face? companion produces of it	a 3700 of the Labor Coding No. Apply any person in any management of the Labor Coding No.	is, for the peri	informations: Ifon STOO of the La information of the we information of the we information in the We information in the We information in the West Information in the West Info	her Code, for the participance it for which this permit is is- Expiration Date
Workers' Compone a. I have and will a of the work for whic b. I have and will a sued. My workers' o insurance Company (the section need not be on C. I cortly that in the p nis, and agree that it is Signature Washing Fallus to secure or	th this permit is issued. Naintain workers' company companyation insurance of y myland if he permit is for one is endomence of the work for what hould become related to the second codings.	etion, as required by Section errier and policy number are: Pol unded delars (\$100) or less). I be peast is lessed, I shall not a fact' companishes precisions of its policy companishes precisions of its policy companishes.	a 3700 of the Labor Cor key No. hapley any person in any ma feetien 3700 of the Labor D Date	in, for the peri	identitions: Iden \$700 of the La immance of the me immance of the me immanded to be the identity with those; identity with those;	ter Code, for the participance It for which this permit is is- Enginetism Date here Companishen Laws of Option
Workers' Compone a. I have and will a of the work for whic b. I have and will a sued. My workers' o insurance Company (the section need not be on C. I cortly that in the p nis, and agree that it is Signature Washing Fallus to secure or	th this permit is issued. Naintain workers' company companyation insurance of y myland if he permit is for one is endomence of the work for what hould become related to the second codings.	etion, as required by Section errier and policy number are: Pol unded delars (\$100) or less). I be peast is lessed, I shall not a fact' companishes precisions of its policy companishes precisions of its policy companishes.	a 3700 of the Labor Cor key No. hapley any person in any ma feetien 3700 of the Labor D Date	in, for the peri	identitions: Iden \$700 of the La immance of the me immance of the me immanded to be the identity with those; identity with those;	ter Code, for the participance It for which this permit is is- Enginetism Date here Companishen Laws of Option
Workers' Compone a. I have and will a of the work for whic b. I have and will a sued. My workers' o insurance Company (the section need not be on C. I cortly that in the p nis, and agree that it is Signature Washing Fallus to secure or	th this permit is issued. Naintain workers' company companyation insurance of y myland if he permit is for one is endomence of the work for what hould become related to the second codings.	etion, as required by Section errier and policy number are: Pol unded delars (\$100) or less). I be peast is lessed, I shall not a fact' companishes precisions of its policy companishes precisions of its policy companishes.	a 3700 of the Labor Cor key No. hapley any person in any ma feetien 3700 of the Labor D Date	in, for the peri	identitions: Iden \$700 of the La immance of the me immance of the me immanded to be the identity with those; identity with those;	ter Code, for the participance It for which this permit is is- Enginetism Date here Companishen Laws of Option
Workers' Compone a. I have and will a of the work for whic b. I have and will a sued. My workers' o insurance Company (the section need not be on C. I cortly that in the p nis, and agree that it is Signature Washing Fallus to secure or	th this permit is issued. Naintain workers' company companyation insurance of y myland if he permit is for one is endomence of the work for what hould become related to the second codings.	etion, as required by Section errier and policy number are: Pol unded delars (\$100) or less). I be peast is lessed, I shall not a fact' companishes precisions of its policy companishes precisions of its policy companishes.	a 3700 of the Labor Cor key No. hapley any person in any ma feetien 3700 of the Labor D Date	in, for the peri	identitions: Iden \$700 of the La immance of the me immance of the me immanded to be the identity with those; identity with those;	ter Code, for the partirmance It for which this permit is is- Enginetism Date here Companies Laws of Californian
Werkers' Company a. I have and will in of the work for whic b. I have and will in sued. My workers' o hoursnow Company (this section need not be on its, and agree that it is c. I certly that in the p ris, and agree that it is for c. I certly that in the p ris, and agree that it is for c. I certly that in the p ris, and agree that it is for course of the course or the cost of company that the section of the course of not need that the is is assure of not need that the is assure of not need that the is assure of not need that the is assure of not need to other that the intended or character of the prope Certlesful Liams Lai intended or observed tree	ch this permit is issued. Raintain workers' compense contractation insurance of y imputed if the permit is for one i edominose of the work for wheil should become subject for the output of the work for the output of the work for the output of the work for the output of the output	affor, as required by Section artist and policy number are; present a leave of the peaks in terest, I shall not a fact of the peaks in terest, I shall not a fact of the peaks in terest, I shall not a fact of the peaks in terest, I shall not a fact of the peaks in terest, I shall not a fact of the Labor Code, the little of the Labor Code, the little I am assumpt from the Code after, improve, demotish, or in myrous, demotish, or in or the alleged exemption. A set their sale compensation, all properly who builds are improved.	a 3700 of the Labor Cor- licy No. Applys any person in any ma- section 3700 of the Labor Co Date The property is returned purelles property in returned Law returned in the color property violation of Section de the west and the obsert Servers, and who does not returned.	in, for the parties, for the parties, for the parties, i shall be the same of	identification of the Landson of the well- terminate of the well- terminate of the well- terminate of the research of the research of the control of the con	tor Code, for the participance It for which this parmit is is- Expiration Date here Companishes Laws of Californian and dates (\$100,000), in addition to 1.5, Districts and Productions Code; Are applicant for such parmit to the a signal factor, 2 of the Districts and Productions of endpoint the applicant to a circle parmit of endpoints the applicant to a circle parmit of the Code; The applicant to a circle parmit of the Code; The applicant to a circle parmit of the code; The applicant to a circle parmit of the code; The applicant to a circle parmit of the code; The applicant to a circle parmit of the code; The applicant to a circle parmit of the code; The applicant to a circle parmit of the code in parmit of the code in participant of the code in the co
Werkers' Compone a. I have and will a of the work for with b. I have and will a sued. My workers' o hoursno Company (this section need not be so C. I certly that in the p ris, and agree that if it Signature Weeking Father to secure w the cost of companyation that man that he is is cost code) or that he is easen of not may han the hun I is a secure of the period I is disner that he in the I is disner that he in the Las center of the present	ch this parmit is issued. Naintain workers' compans companisation insurance of proposed if the penet is for use of endomence of the work for when house become maked to 450 cm. A damage: as provided for in a house parmit to company or down and the basis interest of the proposed of the particular in the provise particular in the	ation, as required by Section terrier and policy number are: Policy number are: Policy number are: Policy number delian (\$150) or less; in the possit is invest, I shall not a fact? comparation precisions of (\$2) and the Laber Code, see that I am essempt from the Coaler; improve, demotiph, or one of the Coeffactor's Licential for the alleged essemption. A property who hadds or improved prevented in reld attack one page.	a 3700 of the Labor Co- ley No. Apply any person in any ma- lection 3700 of the Labor Co- pany, and attempts leas. Anticolor's License Law- opaly any siructure, pri- ced Law (Chapter S. co- my violation of Section de the wat and the start Seems, and the other Seems, and the date of	in, for the particle, for the particle, for the particle, in the latest partic	informations: Son \$700 of the La Information of the wealth of the second of the wealth of the second of the seco	tor Code, for the participance It for which this parmit is is- Expiration Date here Companishes Laws of Californian and dates (\$100,000), in addition to 1.5, Districts and Productions Code; Are applicant for such parmit to the a signal factor, 2 of the Districts and Productions of endpoint the applicant to a circle parmit of endpoints the applicant to a circle parmit of the Code; The applicant to a circle parmit of the Code; The applicant to a circle parmit of the code; The applicant to a circle parmit of the code; The applicant to a circle parmit of the code; The applicant to a circle parmit of the code; The applicant to a circle parmit of the code; The applicant to a circle parmit of the code in parmit of the code in participant of the code in the co
Werkers' Compone a. I have and will a of the work for wisk b. I have and will a sued, My workers' o hoursnow Company (this section need not be so C. I certly that in the p rise, and agree that if it Signature Weeking Fallers to secure or the cost of components Oursner-Builder Descript or county which require statement that he is food of not map than the hun I will be the components I will be	ch this parmit is issued. Raintain workers' compans companisation insurance of yeapstod if the posset in to case is endomance of the work for when house become maked to full on the companies of the work for when house become maked to full or when the companies of the work for when house become maked to full or when the companies of the work particular in the provise particular in the particular particular in the provise particular in the particular in the provise particular in the particular in the particular in the particular particular in the part	ation, as required by Section terrier and policy number are: Policy number are: Policy number delices; in the point is leaved, I shall not a fair? compensation precisions of its authority, and shall nelged are excited 3746 of the Laber Code, he had I am essempt from the Coaler, improve, demotiph, or a long of the Contractor's Lices for the alleged essemption. A sea field safe compensation, all preparty who hadde or improve prevented in ord safeth are species for the alleged essemption. A sea field safe or improved prevented in ord safeth are species for the alleged essemption.	a 3700 of the Labor Co- ley No. Apply any person in any ma- lection 3700 of the Labor Co- pany, and attempts leas. Anticolor's License Law- opaly any siructure, pri- ced Law (Chapter S. co- my violation of Section de the wat and the start Seems, and the other Seems, and the date of	in, for the particle, for the particle, for the particle, in the latest partic	informations: Son \$700 of the La Information of the wealth of the second of the wealth of the second of the seco	ter Code, for the partirmance It for which this permit is is- Enginetism Date here Companies Laws of Californian
Werkers' Component of the work for white of the work for white of the work for white and will me aud. My workers' c hoursone Company (this section need not be set of a contry that in the price, and agree that if it signatures. Wearing Fathers to secure with the country witch negativement that he is local code or that he is local code or that he is local code or that he is seen code or that he is seen code or that he is seen code or that he is local code of the hurt. 2. I all the higher than the intended or otherefor a beginner to the proper properly who habits or improphy who habits or imp	th this parmit is issued. Naintain workers' compans compansation insurance or yespectation insurance or yespectation in the market of the work for which heads become subject to 185 cm. A damage: as provided for in a permit to construct, head pursuant to construct, head pursuant to the provide pit therefore, and the basis of the release of the section of the sect	ation, as required by Section terrier and policy inumber any. Policy inumber any. Policy inumber any. Policy in the point in trouvel, I shall not a dear? comparestion precisions of its unituals, and shall notice that I am exempt from the Coaler, morrows, demoliph, or one of the Contractor's Licer for the alleged exemption. A property who builds or improve prevention is not distributed on your of the Contractor's Licer for the alleged exemption. A property who builds or improve prevention is not distributed on your of the Contractor's Licer for the alleged exemption, all property who builds or improve prevention is not distributed on the contractor or much projects with contractory) its reason:	a 3700 of the Labor Co- licy No. Apply any person in any ma- becton 3700 of the Labor Co- plants of the Labor Co- do the west and the start flants of the Labor Co- Date Co-	in, for the part in, for the part in, for the part in, i shall below and shall beauty for the telepoor in to its instant in to its instant in the telepoor in	informations: Son STOO of the Later STOO of the	ter Code, for the participance It for which this permit is is- Expiration Date Anne Compensation Laws of Cultim- resistant and distant (\$100,000), in addition to 1.5, Burninger and Productions Code: Any applicant for outh permit in the a signal house. 3 of the Burninger and Production all endpoints the applicant to a circle permit because 3 of the Burninger and Productions all endpoints the applicant to a circle permit because 3, produced that outh improvement are on the code of the progress of the propose of calculations (a) and interest of the propose of calculations (a) and the code of the propose of the propose of calculations (a) and the code of the code out oppy to an owner of
Werkers' Component a. I have and will a of the work for which and will a sued. My workers' c hoursone Company (this section need not be set if a Signature Westing Falure to socure where could companish the could be section of the county within requirement that he is is concluded or that he is seen code) or that he is seen code) or that he is seen code) or that he is seen code or the thin the companish of the proportion of the propor	th this parmit is issued. Naintain workers' compans compansation insurance or yespectation insurance or yespectation in the market of the work for which heads become subject to 185 cm. A damage: as provided for in a permit to construct, head pursuant to construct, head pursuant to the provide pit therefore, and the basis of the release of the section of the sect	ation, as required by Section trief and policy inumber any, property in the post of the po	a 3700 of the Labor Co- licy No. Apply any person in any ma- becton 3700 of the Labor Co- plants of the Labor Co- do the west and the start flants of the Labor Co- Date Co-	in, for the part in, for the part in, for the part in, i shall below and shall beauty for the telepoor in to its instant in to its instant in the telepoor in	informations: Son STOO of the Later STOO of the	ter Code, for the participance It for which this permit is is- Expiration Date Anne Compensation Laws of Cultim- resistant and distant (\$100,000), in addition to 1.5, Burninger and Productions Code: Any applicant for outh permit in the a signal house. 3 of the Burninger and Production all endpoints the applicant to a circle permit because 3 of the Burninger and Productions all endpoints the applicant to a circle permit because 3, produced that outh improvement are on the code of the progress of the propose of calculations (a) and interest of the propose of calculations (a) and the code of the propose of the propose of calculations (a) and the code of the code out oppy to an owner of
Werkers' Compone a. I have and will a of the work for wisk b. I have and will a sued. My workers' or heurance Compan (this section need not be so C. I certify that in the p rise, and agree that if it Signature Weening Fallure to socure w the cast of components of the country which negativement that he is focar of not more than the proper of not more than the proper of the certification to be Let owner of the proper contractor's License Las intended or offend for se Let owner of the proper property who halds ar if an except under Section I am except under Section Signature Constituted Land Lender's Name	th this parmit is issued. Asintain workers' compense compensation insurance of y inputed if the pennt in for one is electronic adjustment of the work for which house become adjust in the selection of the work for which house is not previous for in a formage: an pennial commence in, damage: an previous for in a formage: an pennial commence in a pennial to construct, need pursuant to construct, need pursuant to construct, need pursuant to construct, need pursuant to construct information and the base indred dollars (\$500)): http://doi.org/10.1001/j. http://do	affor, as required by Section artist and policy number are. Pro- parable delars (\$100) or less). This peaks is issued, I shall not a dear outpersoin provision of it. The peaks is issued, I shall not a dear outpersoin provision of it. The artist of the Labor Cale, is the Brad I am exempt from the Coaler, improve, demotist, or notions of the Coaler, improve, demotist, or lore of the alleged exemption. A loss for the alleged exemption. A property who hadden or improve the cale and other are per on the personnel is read arbitration policy or such projects with continuously) its reason. But there is a exembedon tending and a canada.	a 3700 of the Labor Cor- licy No. Appley any person in any ma- becton 3700 of the Labor Co- Date The Company of the Labor Co- Date Applying to retained parallele retail, and attempty too. Infraction's License Law repair any attracture, pri- tool Law (Cappier 6, co- any violation of Section do the wast and the start Section, and the dates and do the wast and the start Section, and the dates are do the mast and the color Section to the color Date Date Date	in, for the parties, for the parties of the parties	identification of the Landson STOO of the Landson STOO of the Landson STOO of the Landson Stoom of the Landson STO	ter Code, for the partermance It for which this parent is in- Expiration Date Figure Companyon Law of Callin- House and dates (\$100,000), in addition to 1.5, Summans and Professions Code: Any a conficent for each parent to the a signar- inches 3 of this Statement and Professional in this Statement and Professional Code: The first and the Statement and Professional if each code the applicant to a circl parently liber 7046, Statement and Professional code; The form, provided that each improvement are not and not had or improve for the purpose of calls; start's Literate Law does not apply to an exerce of
Werkers' Compone a. I have and will a of the work for wisk b. I have and will a sued. My workers' or heurance Compan (this section need not be so C. I certify that in the p rise, and agree that if it Signature Weening Fallure to socure w the cast of components of the country which negativement that he is focar of not more than the proper of not more than the proper of the certification to be Let owner of the proper contractor's License Las intended or offend for se Let owner of the proper property who halds ar if an except under Section I am except under Section Signature Constituted Land Lender's Name	th this parmit is issued. Asintain workers' compense compensation insurance of y inputed if the pennt in for one is electronic adjustment of the work for which house become adjust in the selection of the work for which house is not previous for in a formage: an pennial commence in, damage: an previous for in a formage: an pennial commence in a pennial to construct, need pursuant to construct, need pursuant to construct, need pursuant to construct, need pursuant to construct information and the base indred dollars (\$500)): http://doi.org/10.1001/j. http://do	affor, as required by Section artist and policy number are. Pro- parable delars (\$100) or less). This peaks is issued, I shall not a dear outpersoin provision of it. The peaks is issued, I shall not a dear outpersoin provision of it. The artist of the Labor Cale, is the Brad I am exempt from the Coaler, improve, demotist, or notions of the Coaler, improve, demotist, or lore of the alleged exemption. A loss for the alleged exemption. A property who hadden or improve the cale and other are per on the personnel is read arbitration policy or such projects with continuously) its reason. But there is a exembedon tending and a canada.	a 3700 of the Labor Cor- licy No. Appley any person in any ma- becton 3700 of the Labor Co- Date The Company of the Labor Co- Date Applying to retained parallele retail, and attempty too. Infraction's License Law repair any attracture, pri- tool Law (Cappier 6, co- any violation of Section do the wast and the start Section, and the dates and do the wast and the start Section, and the dates are do the mast and the color Section to the color Date Date Date	in, for the parties, for the parties of the parties	identification of the Landson STOO of the Landson STOO of the Landson STOO of the Landson Stoom of the Landson STO	ter Code, for the partermance It for which this parent is in- Expiration Date Figure Companyon Law of Callin- House and dates (\$100,000), in addition to 1.5, Summans and Professions Code: Any a conficent for each parent to the a signar- inches 3 of this Statement and Professional in this Statement and Professional Code: The first and the Statement and Professional if each code the applicant to a circl parently liber 7046, Statement and Professional code; The form, provided that each improvement are not and not had or improve for the purpose of calls; start's Literate Law does not apply to an exerce of
Werkers' Compone a. I have and will a of the work for wisk b. I have and will a sued. My workers' or heurance Compan (this section need not be so C. I certify that in the p rise, and agree that if it Signature Weening Fallure to socure w the cast of components of the country which negativement that he is focar of not more than the proper of not more than the proper of the certification to be Let owner of the proper contractor's License Las intended or offend for se Let owner of the proper property who halds ar if an except under Section I am except under Section Signature Constituted Land Lender's Name	th this parmit is issued. Asintain workers' compense compensation insurance of y inputed if the pennt in for one is electronic adjustment of the work for which house become adjust in the selection of the work for which house is not previous for in a formage: an pennial commence in, damage: an previous for in a formage: an pennial commence in a pennial to construct, need pursuant to construct, need pursuant to construct, need pursuant to construct, need pursuant to construct information and the base indred dollars (\$500)): http://doi.org/10.1001/j. http://do	affor, as required by Section artist and policy number are. Pro- purched delars (\$100) or less). This peaks is insued, I shall not a dear outpersoin provision of it. The antimity, and shall indiged on a ciden 3700 of the Labor Code, into the Section 3700 of the Labor Code, inches and it. In province, demodish, or in lone of the Coderactor's Licer for the alleged exemption. A section of the coderactor's Licer for the alleged exemption. A property who habits are improved in section of the coderactor's and property who habits are improved in the coderactor of the c	a 3700 of the Labor Cor- licy No. Appley any person in any ma- becton 3700 of the Labor Co- Date The Company of the Labor Co- Date Applying to retained parallele retail, and attempty too. Infraction's License Law repair any attracture, pri- tool Law (Cappier 6, co- any violation of Section do the wast and the start Section, and the dates and do the wast and the start Section, and the dates are do the mast and the color Section to the color Date Date Date	in, for the parties, for the parties of the parties	identification of the Landson STOO of the Landson STOO of the Landson STOO of the Landson Stoom of the Landson STO	ter Code, for the parformance It for which this parent is is- Expiration Date And Companions Law of Califor- renders and dates (\$100,000), in addition to 1.5, Burninges and Protessions Code: Any applicant for each parent in the a signal house. 3 of the Sections and Protessions If eachpoint the applicant in a circl parent protection in the California and Protessions If eachpoint the applicant in a circl parent protection, provided that out improvement as a many pool, provided that out improvement as and pool material or improvement as a california pool material provided that out improvement as an and pool material provided that are the propose of calc.)

Property Name: 820 Fort Stockton Drive
Page 63 of 213

This information is available in alternative ton To request this information in alternative format, cal DS-3032 (Rev.	Lender's Address 10. Applicant's Signature: I oprify that I have read the application and state that the at the owner, I agree it comply will be only and state then reading to building continuous. I necessary for inspect of purposes, it, after making the Certificate of Esampton to such provision, I all the making purposes, it, after making the Certificate of Esampton to such provision, I all the making purposes, it after making the Certificate of Esampton to such provision, I all the making the certificate of Esampton to such provision, I all the making the certificate of Esampton to such provision, I all the making the certificate of Esampton to such provisions, I all the making the certificate of Esampton to such provisions.	Les omine et les property, une socialisés possibles de formand contractors le construct les project property who habits or improves thereou, and constacts for such projects with contractor(s) icontend puri i une sergifique under Section D. B.P.C. for this resser. Signature O. Construction I annothing & Assence: I have a transparent and a service and a s	Owner-Builder Declaration: Inserby affen that I am exempt from the Contractor's L. and or county which requires a permit to continue, step; reprove, demolat, or repair any structure and the Contractor's Longes Leve (Ch. Code) or that he is exempt therefrom, and the basis for the adeged exemption. Any violation of not more than he hundred doctain (S200): I seemed of the propert, or my employees with wages as their sole compensation, sell do the work of Contractor's License Lise does not apply to an owner of property who builds or improves thereon, and a relevant or othered for sale, it, however, he building or improvement is sold within one year of complete sale.)	brail, and agree that if I brought according to the workers' comparession provisions of Section 37 Signature Signature Warning false to section sensitive or opposition or overage is unlimed, and shall action to employe to not be excelled comparession, clamages as provided for in Section 3706 of the Labor Code, interest, and it	D. I have and well guillain a certificate of consent to self-insure for workers' compension mance of the work for which this permit is issued. D. I have and will maintain workers' compensation, as required by Section 3700 of the sued. My workers' compensation insurance carrier and policy number and insurance Company LEG 1011 This section need not be opposed if the jumit is for on handred design (\$100) or least.	Licensed Coltractidits inclaration: I hereby affirm that I am licensed under 3 of the Business and Polessions Code, and my license is in full force and Signature. Tris. 7. Worksey Coltraction Decision: I hereby affirm under penalty of penjung.		Address Nach Stockton Drive San Diago 8. Contractor Name Flority 1. Co	b; ego	City State Zip Code	J. Designer name		1 6	2. Project Address: Include Building or Suite vio. 930 Fort Stockton Drive	n Diego ent Services Ave. • MS.; CA 92101
mats for person (619) 236-770 12-96)	bows information is control, and that I am the comer or the duty authorized agent of thereby suffering representatives of the City of San Olego to enter upon the aboverom the Worker's Compressation provisions of the Labor Code I should become subject compressation Law, this permy shall be deemed revoked. Date THE PROPERTY OF THE P	ect (Sec. 7044, Shaireas and Professions Codo: The Contextor's License Law does not apply to an owner of pursuant to the Contextor's License Law). Date	protector's License Lew for the following reason [Sec. 7031.5, Business and Professions Code: Any spain any structure, prior to its sessiones, also requires the applicant for such permit to like a signer of the Lew (Chapter's), commencing with Section 7000, of Devision 3 of the Business and Professions thy violation of Section 7031.5 by any applicant for a permit subjects the applicant to a civil penalty by violation of Section 7031.5 by any applicant for a permit subjects the applicant to a civil penalty of 60 the work and the structure is not intended or alked for subjects the applicant to a civil penalty is 60 the work and the structure is not intended or alked for suppose and Professions Code: The Berron, and who does such not instead of though his own employees, provided that such improvements are not as of completon, the emmit business and house of the purpose of	employ any person in any manore so as in incompt subject to the Wenters' Compensation Level of Caba of Section 3700 of the Labor Code. I shall formed prompting among provisions. Datio 5 (C C CC) employer to crimical purposes and chall free thip to one handred thousand dollars (\$100,000), in addition i, interest, and attorney's level.	nt to self-insure for workers' compensation as provided by Section 3700 of the Labor Code, for the performance of the work for which this permit is iser and policy number and: Policy No. WC 20530062 Expiration Date 01/00 Fed description or less.	beration: I hereby affirm that I am licensed under provisions of Chapter 9 (commencing with Section 700t) vi Division sions Code, and my license is in full force and effect. Title Detail Sibon: I hereby affirm under penalty of perjuny one of the following declarations:	State Zip Code Telephone 7-33:5 CA 93:17 (619) 377-33:5 City Business Tax No. 76030450	State Zp Code Telephone CA 92103 (619) 298-5318	Clor Owner Agent for Owner State Zip Code Telephone Classes or Tenent Gall 7 (L/4) 377-23:5	ode Telephone License Number	Address Total Floor Area	Condition of Soil at Sile: Undisturbed Compact Fill Loose Fill	Unit No. Map No.	200	Linds Towler & Young V67-0426 Permit Application



Property Name: <u>820 Fort Stockton Drive</u>

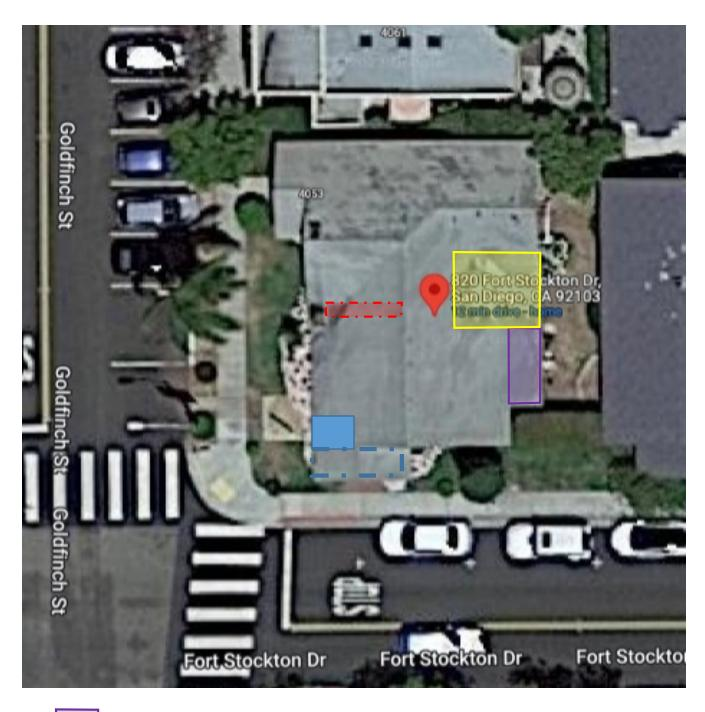
Page 64 of 213

Development Services Ce 1222 First Avenue, MS 30 Sen Diego, CA 92101 – 4 (619) 236-6270	Mon Services Division inter 11 1153	V-3	Owner - Builder Verification
PROJECT ADDRESS: 820 For	rt Stockton I	Dr PU	W FILE NO. A 1077829
Attention: Property Owner			
An owner-builder permit application liked for Building Electrical Databove address.	bearing your name and [] Plumbing/Gas Heating	your signature g/Air Conditionin	your agent's signature has been g Sign construction work at the
Please review the accompanying OWN wrier-builder before providing the info The permit will not be issued until this PROPERTY OWNE	NER-BUILDER INFORMATION INFORMATION Reported below. Reported and the provide information is completed and the provide information in the provide in	received in this o	ed form as soon as possible.
. I Skhave have not signed an ap	colication for a		
I intend to personally perform ALL of (If Yes, proceed to Item 8; If No, and	n permit. Of the labor for this project:		
 I will personally perform part of the and/or provide the work indicated in I have hired the following person 	work, but have hired the folk them 5 below. (n(s) or firm(s) to perform	ALL of the none	need work indicated to the F t
I will personally perform part of the and/or provide the work indicated in I have hired the following person	work, but have hired the folk in item 5 below. In(s) or I firm(s) to perform thave been hired to perform the	ALL of the propose work indicated	DESCRIBE TYPE & EXTENT OF WORK TO BE DONE BY
I will personally perform part of the and/or provide the work indicated in I have hired the following person The person(s) and/or firm(s) listed h	work, but have hired the folk in item 5 below. In(s) or I firm(s) to perform have been hired to perform the	ALL of the propose work indicated	peed work indicated in Item 5 below.
I will personally perform part of the and/or provide the work indicated in I have hired the following person. The person(s) and/or firm(s) listed h	work, but have hired the folk in item 5 below. In(s) or I firm(s) to perform thave been hired to perform the	ALL of the propose work indicated	DESCRIBE TYPE & EXTENT OF WORK TO BE DONE BY
I will personally perform part of the and/or provide the work indicated in I have hired the following person. The person(s) and/or firm(s) listed h	work, but have hired the folk in item 5 below. In(s) or I firm(s) to perform thave been hired to perform the	ALL of the propose work indicated	DESCRIBE TYPE & EXTENT OF WORK TO BE DONE BY
I will personally perform part of the and/or provide the work indicated in I have hired the following person. The person(s) and/or firm(s) listed h	work, but have hired the folk in item 5 below. In(s) or I firm(s) to perform thave been hired to perform the	ALL of the propose work indicated	DESCRIBE TYPE & EXTENT OF WORK TO BE DONE BY
I will personally perform part of the and/or provide the work indicated in I have hired the following □ person. The person(s) and/or firm(s) listed h	work, but have hired the folk in item 5 below. In(s) or I firm(s) to perform thave been hired to perform the	ALL of the propose work indicated	DESCRIBE TYPE & EXTENT OF WORK TO BE DONE BY
i. I will personally perform part of the and/or provide the work indicated in I have hired the following person. The person(s) and/or firm(s) listed h	work, but have hired the folk in item 5 below. In(s) or I firm(s) to perform thave been hired to perform the	ALL of the propose work indicated	DESCRIBE TYPE & EXTENT OF WORK TO BE DONE BY
I will personally perform part of the and/or provide the work indicated in I have hired the following person The person(s) and/or firm(s) listed h	work, but have hired the folk in item 5 below. In(s) or I firm(s) to perform thave been hired to perform the	ALL of the propose work indicated	DESCRIBE TYPE & EXTENT OF WORK TO BE DONE BY
I will personally perform part of the and/or provide the work indicated in I have hired the following □ person. The person(s) and/or firm(s) listed h	work, but have hired the folk in item 5 below. In(s) or I firm(s) to perform thave been hired to perform the	ALL of the propose work indicated	DESCRIBE TYPE & EXTENT OF WORK TO BE DONE BY

Property Name: 820 Fort Stockton Drive

Page 65 of 213

A.5. Site plan with Alterations



Rear porch infill with roof extension (before 1921)

"L" shaped porch reconfigured and front door relocated with new glazing and door (c.1947)

Courtyard infill (between 1949

and 1964)

Interior devising walls removed (c.1959)

Property Name: <u>820 Fort Stockton Drive</u>

Page 66 of 213

A.6. San Diego County Assessor Lot Block Book Page

NAME OF OWNER, ALVOSO OF PART Day in Juneary, 1865						-					Arnold & Ulluate a non-		
NAME OF OWNER, as on First Day is Justicy, 1916	The Last Name Cive	The Last Name Given is the One to Whom Prope	Property is Assess	ped	The Last	Value	Given is the	Assessed	d Value for the	or the Pre	sent Yea		
	NAME OF OWNER, At Noos on First Day in James 7, 2514	At Nose on First Day in Jamesey, 2014 At Nose on First Day in Jamesey, 2013	NAME OF OWNER, At Nosn on Pirst Day is January, 1012	NAME OF OWNER, At Note on First Day is Jessery, 1011.	DESCRIPTION OR DOUNDARY FOR ASSESSMENT	E B	A de la	3300	1		ii.		7
				Carrie Pertham	and the same the same and managed as a second control of the same	1. 47	00/	0/	×	2	X	×	4.50
				004."		000	- h-	100	×	000	N 360	Ţ,	360
				- Company		0.4	1	00	× ×	200	***	8	360
C. S. Shineld						20	-	250 100	275 X	2003 27	î, X	700	360 110
						9		8	×	o c	X.,	7	3,5
	-			4	AND IT I TO SEE THE PROPERTY OF THE PROPERTY O			T	X 2	1000	\$.	2	1707 110
*				1)		0 0	1, 2	0 0	Κ.Χ.	200	2 2		200
,	,			10		or	22.0	300	×	60,50	8 X	Z	-
7	7				and the second s	11	22.5	30	*	300 300	S. 540	Mon	540 880
	1			1 0 0	The second secon	12	27.5	170	×	65%	0.6 X	Ϋ.	1006
Comma Jeanson	Line of many	Otto de Juncone		d J. Leaves		13	8	200	80.4	10 m	1 2 0 0 0 0 0 0 0 0 0 0 0 0 0 0 0 0 0 0	0	guot a
"	1.1.4.0	11. 11. 17.3	The second second second second	1	and the start of the second contracted the start of the second contract of	* ;	200	5	4	35	200	-/	40
	Janny W. Michola	Cour count	agent commence of the second	0		07	0 (1	2	0	-	9	10 7 70
	13 60			1000	The same of the sa	0 7	1::	3	-	2	2		450
	C. B. Brasante	and the same of the same		Viel Vilawood		10,	-		2	5 \	x 2	2	200
				"		70	3 5	3. 6	1	3	2	2	
					The second secon	200				0 0		3.3	0 0
			086.1	2		200			2	0 0	7	- 3	1,5
			C. A. D. Manner Lat.				+		->	000	· S	-2	0
				4		58	1		×	0	,3 \2	- 3	0
						7	15		2	6	8	7	30
		- 1				-							
7	Notice Moses	1 O Meason		Robert - Juli Sew les Sur	The state of the s	17	1	1007	W 600 W	120	X	West !	600
	000000	7	0	4 20 0 0		0	Š	-	27.2	S	X/	3	160
	J. M. M. Charman	and the same of th	J. M. 176 James	and the same of the same		05 '	3		×	9 6	1 8	*	0 0
	la 4. Same	Vest & Soul !	0 Q			4 2	1	- 6	*	000	25	800 14	(0)
		The state of the s		A		9	,	90	A	000	2	×	620)
8 L. Vanch				a. I Randale		,	2	n.	×	30.0	8	-×	00
0.				4		- 30	7	'n	*	0	3 *	7	1450
				Polont Jose Sucho		6	7	20	24	1	2	773	27007 200
The state of the s	Ma & 6 Chase File	de 6 blow Et	And the second s	0 "		70	Š	m.	300 7 376 16	200		95	270
	or any one over any or reduced any required to the form	Mr. C. Blundell WY				11	ž	**	300	2000	70	200	37574 300
T				With the same of t		12	275	*	,	000	075	*	
		When of Wortred		"		73	280	*	300 K	0	9	800	
	THE RESIDENCE AND ADDRESS OF THE PERSON OF T					14	2 6	1	0	000	8	\$ * E	340 7 290
	The second secon				the same of the sa	-16			0 0				1014
		the following of the same and t		1 1 1 1		76	9-0				2	12	16.
				Wester In January	The same of the sa	77	1	9	X	000	3	X	7000
	Sand No.	1.1.1		denni. m Store.		70	1000	.59	2	300	7	8	680
				D. Commence of the commence of	And the second s	20	Š		*	300	8	X	
	C Comen		The second secon	mayer Emery		27	8	5	0	300	X	330V	480
	0 1			0 " 0		23	Ş	fin.	N	300	X	*	160
4 + Emery	May Ok Eming	The second secon				23	ģ	5	0	0	X.	×	108
	The state of the s			"	and the same of th	75	Ž.	*	9	6	X	× .	7.0
		The same of the sa			The state of the s	+	‡						
				AND DESCRIPTIONS OF THE PROPERTY OF THE PROPER		+	ļ						
						1							_
								1				7	

Property Name: 820 Fort Stockton Drive

Page 67 of 213

A.7 Previous Survey Forms

Potential Individual Resources Appendix C

				STATUS		ARCHITECTURAL			
APN	NUM	DIR	STREET	CODE	MPL	STYLE	DESCRIPTION	ТҮРЕ	DAT
4444110700	820		Fort Stockton Dr	5S3		Craftsman Bungalow Craftsman Bungalow	Minimally Altered	1912	HP0
4444041000	1011		Fort Stockton Dr	593		Art Moderne	Minimally Altered	1025	HPO
4444051400	1111		Fort Stockton Dr	5S3		Minimal Traditional	Heavily Altered	1935	HP0
4444050100	1129		Fort Stockton Dr	5S3	Victorian	Victorian Vernacular	Minimally Altered	1912	HP0
4436830100	1225		Fort Stockton Dr	5S3	Victorian	Victorian Vernacular	Minimally Altered	1912	HP0
4436830100	1227		Fort Stockton Dr	5S3	Victorian	Victorian Vernacular/Transitional Craftsman Bungalow	Heavily Altered	1912	HP0
						Victorian Vernacular/Transitional			
4436820600	1330		Fort Stockton Dr	5S3	Victorian	Craftsman Bungalow	Minimally Altered	1912	HP0
4436630700	1525		Fort Stockton Dr	5B		Craftsman	Heavily Altered	1910	HP0
4436630800	1525		Fort Stockton Dr	5B		Craftsman	Heavily Altered	1910	HP0
4436610500	1602		Fort Stockton Dr	5S3		Contemporary	Minimally Altered	1950	HP0
43808009	1149		Franciscan Way	5S3		Contemporary	Minimally Altered	1950	HP0
4380800300	1250		Franciscan Way	5S3		Ranch	Minimally Altered	1954	HPC
4380800100	1404		Franciscan Way	5S3		Contemporary	Minimally Altered	1960	HPO
5332520300	1939		Front St	5B		Mission Revival	Heavily Altered	1909	HPO
						Craftsman Bungalow			
5332510300	1946		Front St	5S3		W/Classical Elements	Minimally Altered	1908	HPO
5332520200	1951		Front St	5S3		Contemporary	Minimally Altered	1957	HPC
5332520100	1967		Front St	5B	Victorian	Queen Anne Free Classic	Minimally Altered	1915	HPC
5331760500	2011		Front St	5S3		Spanish Colonial Revival	Heavily Altered	1916	HPO
5331631000	2048		Front St	5S3	Victorian	Queen Anne	Minimally Altered	1885	HPO
5331631100	2060		Front St	5S3	Victorian	Queen Anne Free Classic	Minimally Altered	1907	HPC
5331631200	2068		Front St	5S3	Victorian	Queen Anne	Minimally Altered	1896	HPC
5331620800	2104		Front St	5B		Prairie	Heavily Altered	1911	HPC
5331710600	2117		Front St	5B	Y/interior	Spanish Colonial Revival	Minimally Altered	1929	HPO
5331621100	2140		Front St	5B	Victorian	Queen Anne Free Classic	Minimally Altered	1890	HPC
5331710300	2149 2172		Front St Front St	5B 5B		Monterey Revival Neoclassical	Minimally Altered Minimally Altered	1946 1912	HPC
5331621200 5331860500	2215		Front St	5S3		Minimal Traditional	Minimally Altered	1912	HP(
5331540800	2220		Front St	5B	Victorian	Queen Anne Free Classic	Minimally Altered	1906	HPO
5331860100	2265		Front St	5B	Victorian	Queen Anne Free Classic	Minimally Altered	1903	HPO
5331800100	2343		Front St	5S3	Victorian	Oueen Anne	Heavily Altered	1900	HPO
5331810200	2363		Front St	5S3	Victorian	Tudor Revival W/False Thatch Roof	Minimally Altered	1916	HPO
5330840600	2426		Front St	5S3	Victorian	Queen Anne Free Classic	Heavily Altered	1900	HPC
5330830400	2431		Front St	5S3	· ictorium	Art Moderne	Minimally Altered	1927	HPC
5330840800	2452		Front St	5S3	Victorian	Queen Anne	Heavily Altered	1900	HPC
5330820500	2515		Front St	5S3	- IOISI IMII	Craftsman Bungalow	Minimally Altered	1910	HPC
5330810700	2528		Front St	5S3		Spanish Colonial Revival	Minimally Altered	1925	HPO
5330810800	2542		Front St	5S3		Mission Revival	Minimally Altered	1925	HPC
5330810900	2554		Front St	5S3		Mission Revival	Minimally Altered	1925	
5330811000	2564		Front St	5S3		Spanish Colonial Revival	Minimally Altered	1925	HP0
4527071800	2600		Front St	5S3		Spanish Colonial Revival Victorian	Minimally Altered	1925	HPO
						Vernacular/Transitional			
4527072000	2646		Front St	5S3	Victorian	Craftsman	Minimally Altered	1905	
4526580500	2926		Front St	5S3		Minimal Traditional	Minimally Altered	1943	HPC
4525372300	3312		Front St	5S3		Ranch Victorian	Minimally Altered	1953	HPO
	3355		Front St	5S3	Victorian	Vernacular/Transitional Craftsman Bungalow	Minimally Altered	1893	

A.7 Previous Survey Forms

							Spanish Colonial					1	
4444221100	4195		Falcon St	HP02	7R	1022	Revival		Minimally Altered		N	110303-32	
4444221100	4204		Falcon St	HFU2	7R	1980	Revivai		Willimally Altered		N	N/A	\vdash
4442730300	4242		Falcon St	-	7R	1982					N	N/A	\vdash
4440922400	4304		Falcon St	-	7R	1975					N	N/A	\vdash
4440922300	4308		Falcon St	-	7R	1977					N	N/A	\vdash
4440922200	4312		Falcon St	-	7R	1964					N	N/A	\vdash
4440922200	4316		Falcon St	-	7R	1964					N	N/A	\vdash
4440922000	4320		Falcon St	-	7R	1963					N	N/A	\vdash
4440921900	4322		Falcon St	 	7R	1963					N	N/A	$\vdash \vdash$
4440921800	4326		Falcon St	 	7R	1963					N	N/A	\vdash
4440921800	4320		raicon sc	-	/10	1903					IN .	IN/A	\vdash
5332530200	101		Fir St	HP03	5S3	1955	Contemporary		Minimally Altered		N	061505-42	
							Mission						
5332531000	123		Fir St	HP03	5S3	1912	Revival/Prairie	\ \ \ \ \ \ \ \ \ \ \ \ \ \ \ \ \ \ \	Minimally Altered		N	061505-41	
5332520600	126		Fir St		7R	1980				John Sherman	N	N/A	
5332520602	126		Fir St		7R	2001				John Sherman	N	N/A	
5332520601	130	W	Fir St		7R	2001				John Sherman	N	N/A	
										John Sherman,			
5332520500	136		Fir St	HP02	5S1	1887	Queen Anne		Minimally Altered	Victorian MPL	Υ	061505-30	104
5332530700	143		Fir St	HP02	7R	1920	Unknown		Unknown		N	061505-43	
5332831400	201		Fir St		7R	1965					N	N/A	
5332820500	202		Fir St	HP03	7R	1952	Contemporary		Minimally Altered		N	092105-10	
5332920700	424		Fir St	- 4	7R	1986					N	N/A	
5332930600	590		Fir St		7R	1965					N	N/A	
							Craftsman						
4444120800	704		Fort Stockton Dr	HP02	5D3	1914	Bungalow		Unaltered	Arnold & Choate's	Υ	011705-41	
							Victorian Vernacular/transitio nal Craftsman			Arnold & Choate's,			
4444120700	710		Fort Stockton Dr	HP03	5S3	1914	Bungalow		Minimally Altered	Victorian MPL	Y	011705-40	\sqcup
4444111500	808		Fort Stockton Dr		7R	1971					N	N/A	
							Craftsman						Н
4444110600	919		Fort Stockton Dr	ньоз	553	1013	Dungalow		Minimally Altered		N.	110303 50	
4444110700	820		Fort Stockton Dr	HP02	5S3	1910	Craftsman Bungalow		Minimally Altered		N	110303-51	
4444031200	925		Fort Stockton Dr		7R	1981					N	N/A	

Page 69 of 213

Attachment B

Ownership and Occupant Information

- B.1 Chain of Title
- **B.2** Directory Listing of Occupants
- B.3 Deed from Date of Construction

Property Name: 820 Fort Stockton Drive

Page 70 of 213

B.1 Chain of Title Page 1 of 5

California Lot Book, Inc.

dba California Title Search Co.

P.O. Box 9004 Rancho Santa Fe, CA 92067 (858) 278-8797 Fax (858) 278-8393 <u>WWW.LOTBOOK.COM</u>

Chain of Title Report

Nexus Planning & Research 2801 B St., Suite 100 San Diego, CA 92102 Attn: Jennifer Ayala CTS Reference No.: 1122586

Title Search Through:

November 13, 2022

Property Address:

820 Fort Stockton Drive

San Diego, CA 92103

Assessor's Parcel No.:

444-411-07-00

Assessed Value:

\$1,350,000

Exemption:

None

Property Characteristics

Use:

Commercial Lot

Improvements:

1,955 square feet

Legal Description

THE WEST 61.09 FEET OF LOTS 10, 11 AND 12, EXCEPTING THE NORTH 9.66 FEET OF LOT 10 IN BLOCK 47 OF ARNOLD & CHOATE'S ADDITION, IN THE CITY OF SAN DIEGO, COUNTY OF SAN DIEGO, STATE OF CALIFORNIA, ACCORDING TO THE MAP THEREOF NO. 334, FILED IN THE OFFICE OF THE COUNTY RECORDER OF SAN DIEGO COUNTY, NOVEMBER 29, 1872.

Property Name: 820 Fort Stockton Drive

Page 71 of 213

B.1 Chain of Title Page 2 of 5

California Lot Book, Inc., dba California Title Search Co. CTS Reference No.: 1122586

Chain of Title

(April 21, 1908 through November 13, 2022)

1. Grant Deed

Grantor:

Wm. M. Herbert and Genevieve A. Herbert

Grantee:

P. D. Griswold

Recorded:

April 21, 1908, No. 5507, Deed Book 438, Page 212

2. Notice of Completion

Recorded:

October 2, 1912, No. 25545, Miscellaneous Book 39,

Page 417

3. The San Diego County Assessor Lot Block Book Page shows the first year with assessed improvements as being 1913.

4. Order Confirming Sale of Real Estate

Estate of:

Olive B. Griswold

Confirmed to:

Isabel T. Ayres

Recorded:

September 13, 1935, No. 49786, Official Records Book 424,

Page 449

5. Executor's Deed

Grantor:

Hubert C. Griswold, Executor of the Estate of Olive B.

Griswold

Grantee:

Isabel T. Ayres

Recorded:

September 20, 1935, No. 52250, Official Records Book 427,

Page 425

Please be advised that this is not Title Insurance. The information provided herein reflects matters of public record which impart constructive notice in accordance with California Insurance Code 12340.10

Property Name: 820 Fort Stockton Drive

Page 72 of 213

B.1 Chain of Title Page 3 of 5

6. Order Confirming Sales and Directing Conveyances

Estate of:

Isabel T. Ayres

Grantee:

Frank D. Keeley

Recorded:

March 28, 1944, No. 22476, Official Records Book 1653,

Page 159

7. Grant Deed

Grantor:

H. C. Ayers, es Executor of the Last Will of Isabel T. Ayres

Grantee:

Frank D. Keeley

Recorded:

April 18, 1944, No. 27380, Official Records Book 1656,

Page 333

8. Grant Deed

Grantor:

Frank D. Keeley

Grantee:

Sidelle Pearl and Edith Pearl

Recorded:

July 18, 1944, No. 52184, Official Records Book 1710,

Page 245

9. Grant Deed

Grantor:

Sidelle Pearl and Edith Pearl Abramovitz, who acquired title

Edith Pearl

Grantee:

Albert Greene

Recorded:

September 13, 1946, No. 98458, Official Records Book 2202,

Page 499

10. Quitclaim Deed

Grantor:

Albert Greene

Grantee:

William Albert Greene

Recorded:

June 3, 1947, No. 57396, Official Records Book 2422,

Page 44

Note:

Subject to Life Estate retained by Albert Greene

Please be advised that this is not Title Insurance. The information provided herein reflects matters of public record which impart constructive notice in accordance with California Insurance Code 12340.10

Property Name: 820 Fort Stockton Drive

Page 73 of 213

B.1 Chain of Title Page 4 of 5

11. Grant Deed

Grantor:

Albert Greene and Gladys Irene Greene

Grantee:

Albert Greene and Gladys Irene Greene

Recorded:

June 6, 1952, No. 68860, Official Records Book 4488,

Page 439

12. Grant Deed

Grantor:

Gladys Irene Greene and Albert Greene James Marlow and Kathryn Marlow

Grantee: Recorded:

March 14, 1956, No. 34843, Official Records Book 6016,

Page 82

13. Grant Deed

Grantor:

James Marlow and Kathryn Marlow

Grantee:

Roy B. Olson and Hilda Olson

Recorded:

March 14, 1956, No. 34844, Official Records Book 6016,

Page 83

14. Grant Deed

Grantor:

Roy B. Olson and Hilda Olson

Grantee:

Albert J. Regis and Carol Jean Regis

Recorded:

November 18, 1971, Recorders File No. 269037

15. Affidavit - Death of Joint Tenant

Decedent:

Albert Joseph Regis

Recorded:

April 12, 2017, Recorders File No. 2017-0165274

16. Quitclaim Deed

Grantor:

Carol J. Regis

Grantee:

Carol J. Regis and Robert W. Regis, Trustees

Recorded:

April 12, 2017, Recorders File No. 2017-0165275

17. Affidavit - Death of Trustee

Decedent:

Carole Jean Regis, aka Carol Jean Regis

Recorded:

July 19, 2018, Recorders File No. 2018-0294748

Please be advised that this is not Title Insurance. The information provided herein reflects matters of public record which impart constructive notice in accordance with California Insurance Code 12340.10

Property Name: 820 Fort Stockton Drive

Page 74 of 213

B.1 Chain of Title Page 4 of 5

18. Grant Deed

Grantor: Grantee: Robert W. Regis, Surviving Trustee Affordable Development 820, LLC

Recorded:

October 15, 2021, Recorders File No. 2021-0720190

- End of Report -

Please be advised that this is not Title Insurance. The information provided herein reflects matters of public record which impart constructive notice in accordance with California Insurance Code 12340.10. Note that we are not a Title Insurance Company, and that no express or implied warranty as to the accuracy or completeness of the information provided herein is granted. Our work has been performed under short time constraints with a quick turn around, and is based in part on the use of databases outside of our control. The recipient hereby acknowledges that California Lot Book, Inc. assumes no liability with respect to any errors or omissions related to the information provided herein. Also note that this search has been performed without the benefit of a Statement of Identification from the property owners, and if a search was performed for liens recorded against owner names, we cannot be sure that the information provided relates to the actual property owners, or is complete with respect to the property owners. In any event, our liability is limited to the amount of fees collected for the information provided herein.

Property Name: <u>820 Fort Stockton Drive</u>

Page 75 of 213

B.2 Directory Listing of Occupants – **820 Ft. Stockton Drive**Year Occupant/Occupation Year

Year	Occupant/Occupation	Year	Occupant/Occupat	ion
2020	No Information	1967 - 1969	No Information	
2019	No Information	1966	Mission Hills Pet House	
2018	No Information	1962 - 1965	No Information	
2017	MAISON EN PROVENCE	1961	Mission Hills Pet House	
2016	No Information	1960	Mission Hills Pet House	
2015	No Information	1959	No Information	
2014	MAISON EN PROVENCE	1958	Mission Hills Pet House	
2013	No Information	1957	Mission Hills Pet House	
2012	No Information	1956	Mission Hills Pet House	
2011	No Information	1955	Mission Hills Pet H	
2010	No Information	1953-1954	Mission Hills Pet House	
2009	MAISON EN PROVENCE	1952	Mission Hills Pet House	
2008	No Information	1951	Mission Hills Pet House	
2007	No Information	1950	Layton H M Mrs	0400
2006	MAISON EN PROVENCE	1330	Pet shop	
2005	No Information	1949	No Information	
2004	MAISON EN PROVENCE	1948	Greene A A	
2003	No Information	1947	Greene A A	Property become
2002	No Information	1946	No Information	pet shop in 1947
2002	No Information	1944-1945	Jack Pearl	pet 3110p 111 1347
2001 2000	MAISON EN PROVENCE	1943	Miller H E, welder	
1999	MAISON EN PROVENCE	1943	·	
1999 1998			Miller H E, welder	
	No Information	1941	Miller H E, welder	
1997	No Information	1940	Miller H E, welder	
1996	No Information	1939	Miller H E, welder	
1995	No Information	1938	A Davis A A Mrs	
1994	Mission Hills Pet House	1937	Stevens D.C. building contractor	
1993	No Information	1936	Stevens D C, building contractor	
1992	Mission Hills Pet House	1935	Stevens D C, building contractor	
	Regis Ben and Hilda, Albert J	1934	Thom L P, muscian	
1991	No Information	1933	Walsh Tresa Mrs.	
1990	No Information	1932	Walsh Tresa Mrs.	
1989	Mission Hills Pet House	1931	Walsh Tresa Mrs.	
	Regis Albert J	1930	John Walsh	
1988	No Information	1929	No information	
1987	No Information	1928	Lewis C T	
1986	No Information	1927	Lewis C T	
1985	No Information	1926	Lewis CT, foreman for Pacific Tele	
L984	Mission Hills Pet House	1925	Lewis CT, foreman or Pacific Tele	
1983	No Information	1924	Lewis C T, foreman for Pacific Tele	
1982	No Information	1923	Lewis C T, foreman for Pacific Tele	
1981	No Information	1922	Lewis C T, cable slicer for Pacific Tele	
L980	Mission Hills Pet House	1921	Lewis C T, cable slicer for Pacific Tele	
1979	No Information	1920	Louis W. & Bertha H. Cutting, County	
1978	No Information		Assessor	
1977	No Information	1919	Joseph L. & Goldie R. Myers	
1976	No Information	1918	Joseph L. & Goldie R. Myers	
1975	Mission Hills Pet House	1917	Edwin R. & Myrna Forsburg, fireman	
	No Information	1916	Edwin R. & Myrna Forsburg, horseman	
L970	Mission Hills Pet House	1915	Mrs. Amy H Webster	
			rung ii vvcbst	~ .
		1914	Leah R. Cheeley	

а

Property Name: <u>820 Fort Stockton Drive</u>

Page 76 of 213

B.2 Directory Listing of Occupants – **4053 Goldfinch Street**

Year	Occupant/Occupation		
1959 – 2020	Not Listed		
1958	No Return		
1957	Vacant		
1956	Foster Laurence		
1955	No Information		
1953-1954	No listing		
1952	No listing		
1951	No listing		
1950	Layton J W , US Navy		
1949	No Information		
1948	Green Albt		
1947	Green Albt Property becomes a pet shop in 1947		
1946	No Information		
1944-1945	Not Listed		
1943	Not Listed		
1942	Not Listed		
1941	Miller S R, laborer		
1940	Miller S R, laborer		
1939	Vacant		
1938	Davis A A Mrs		
1937	Davis A A Mrs		
1936	Davis A A Mrs		
1935	Adams W N,		
1934	Vacant		
1933	Kierstead J W, restaurant		
1932	Kierstead J W, restaurant		
1931	Kilpatrick J D, radio mechanic		
1930	Boulay O W, bookkeeper		
1929	Boulay O W, bookkeeper		
1928	Boulay O W, bookkeeper		
1927	Boulay O W, bookkeeper		
1926	Holcomb Mary Mrs.		
1925	Holcomb Mary Mrs.		
1924	Holcomb Mary Mrs.		
1923	Gay & Edna M Crum, purchasing agent; motor hardware & equipment company		
1922	No listing		
1921	Harold R. Baranov, Myers & Baranov		
1920	Harold R. Baranov, Myers & Baranov		
1919	Harold R. Baranov, Myers & Baranov		
1918	Harold R. Baranov, Myers & Baranov		
1917	Harold R. Baranov, Myers & Baranov		
1916	Mrs. Lottie L. Hanlin		
1915	Cedric E. & Elva Hoskins, Order clerk SDG&E		
1914	Mrs. Martha L. Young		
	•		

Page 77 of 213

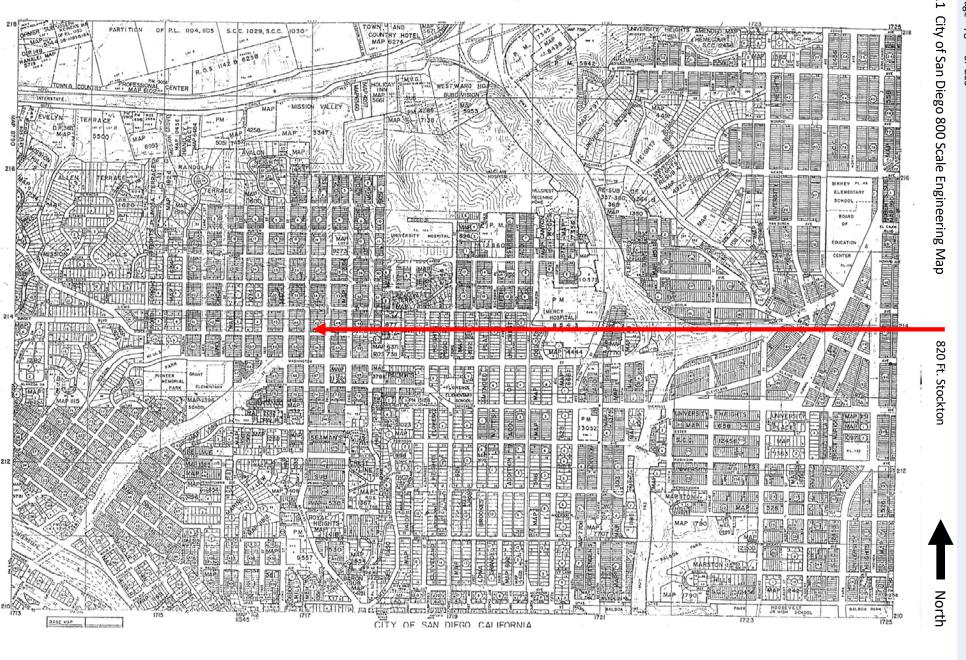
Attachment C

Maps

- C.1 City of San Diego 800 Scale Engineering Map
- C.2 USGS Map (Current)
- C.3 Original Subdivision map
- C.4 San Diego County Assessor's Parcel Map
- C.5 Sanborn Fire Insurance Maps

Property Name: 820 Fort Stockton Drive

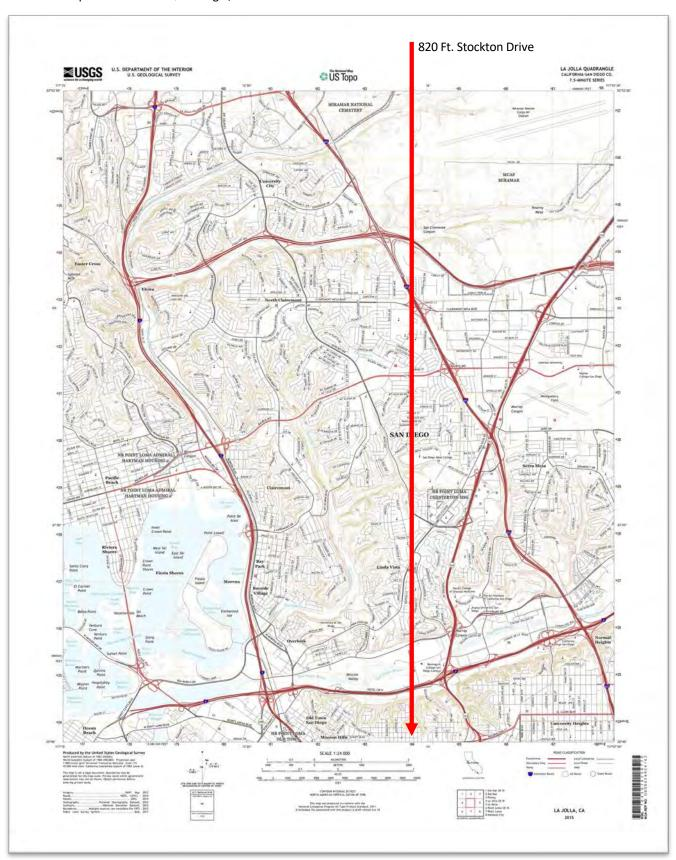
of 213



Property Name: <u>820 Fort Stockton Drive</u>

Page 79 of 213

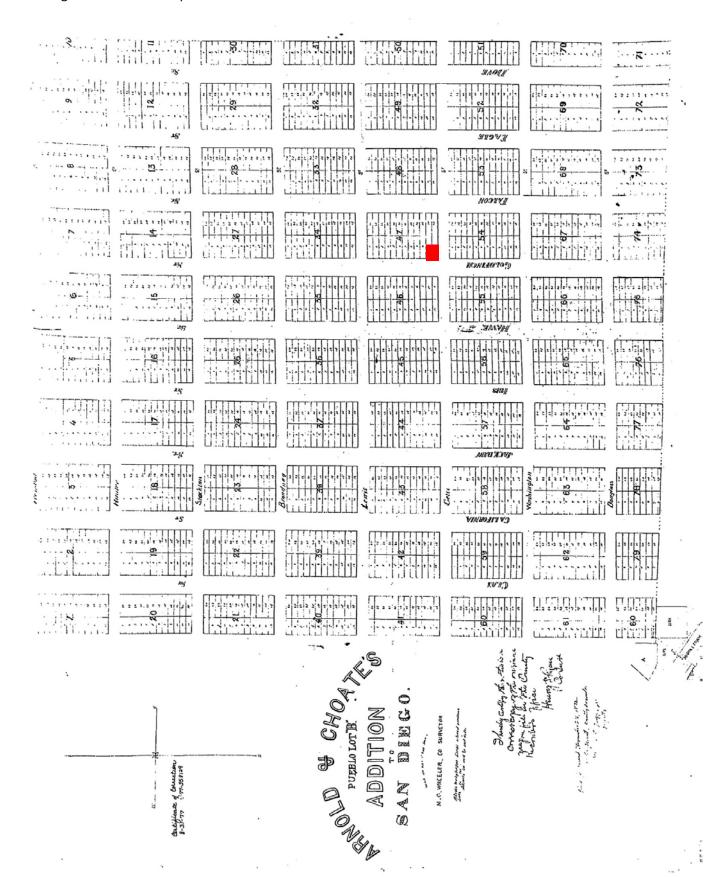
C.2 USGS Map – 2015 La Jolla Quadrangle, 7.5 Minute



Property Name: 820 Fort Stockton Drive

Page 80 of 213

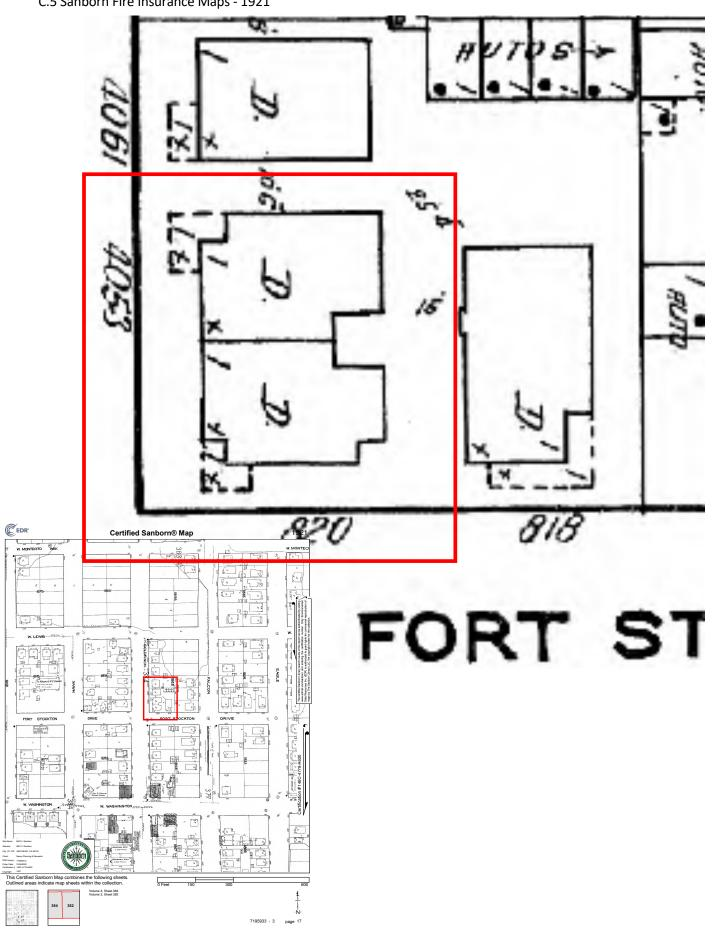
C.3 Original Subdivision map



Property Name: <u>820 Fort Stockton Drive</u>

Page 81 of 213

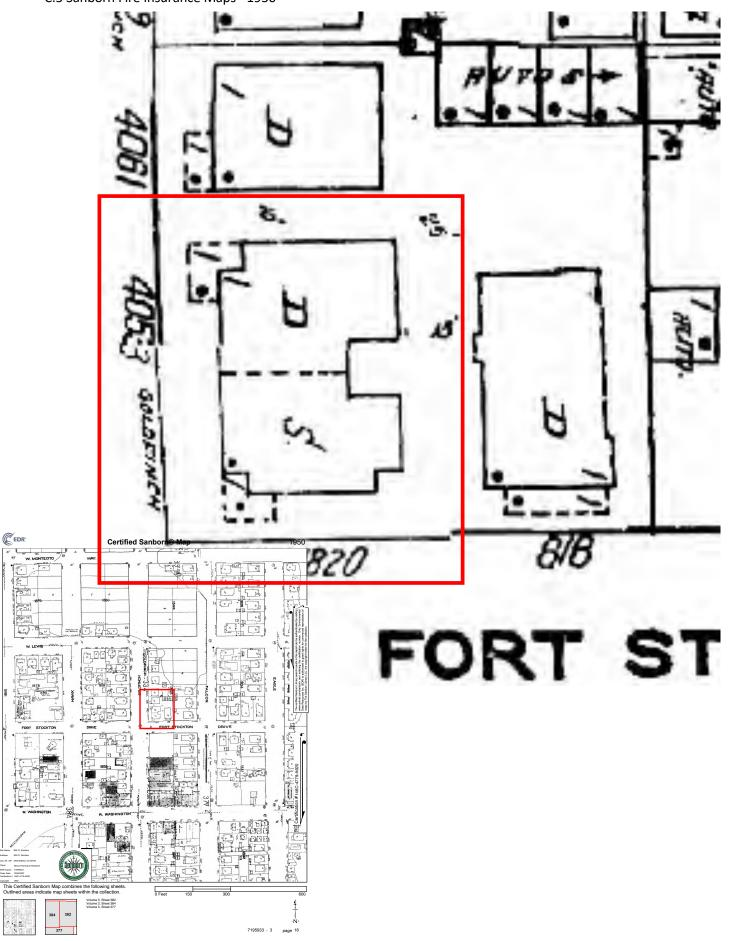
C.5 Sanborn Fire Insurance Maps - 1921



Property Name: 820 Fort Stockton Drive

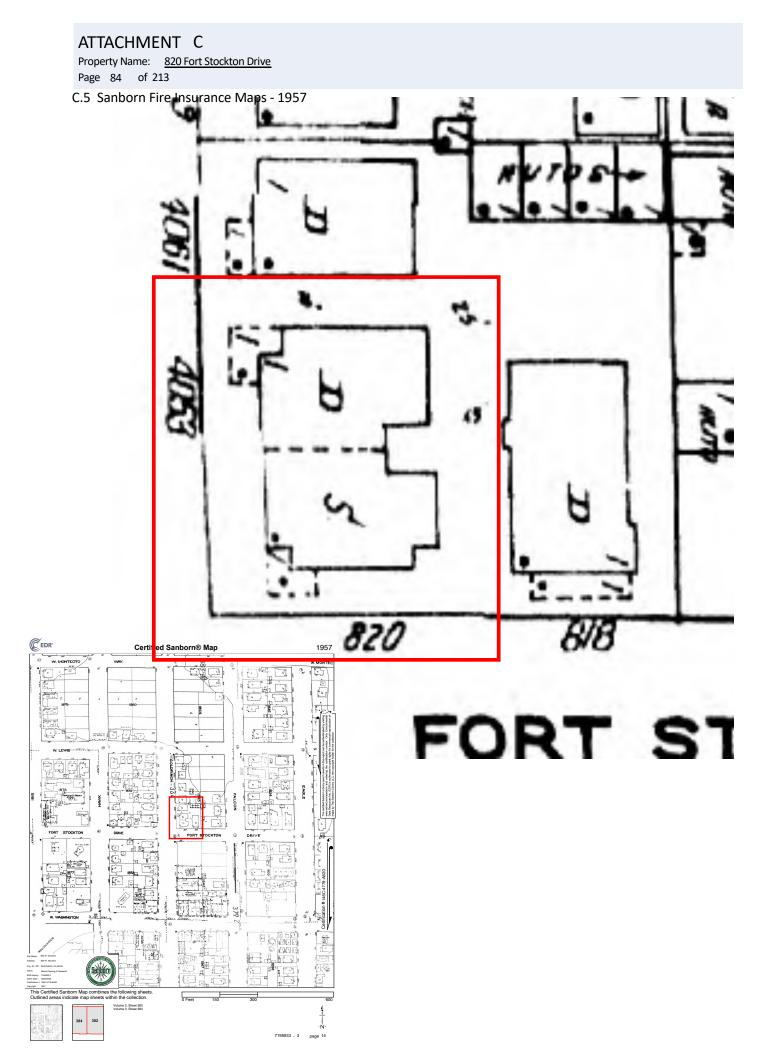
Page 82 of 213

C.5 Sanborn Fire Insurance Maps - 1950

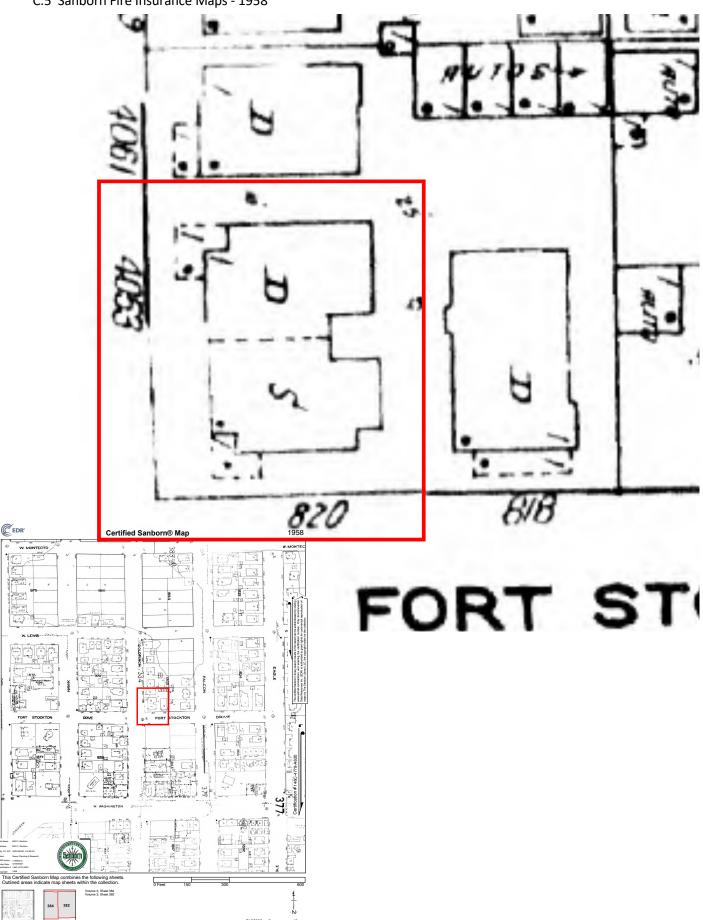


ATTACHMENT C Property Name: 820 Fort Stockton Drive Page 83 of 213 C.5 Sanborn Fire Insurance Maps - 1956 Certified Sanborn® Map FORT ST

CEDR'



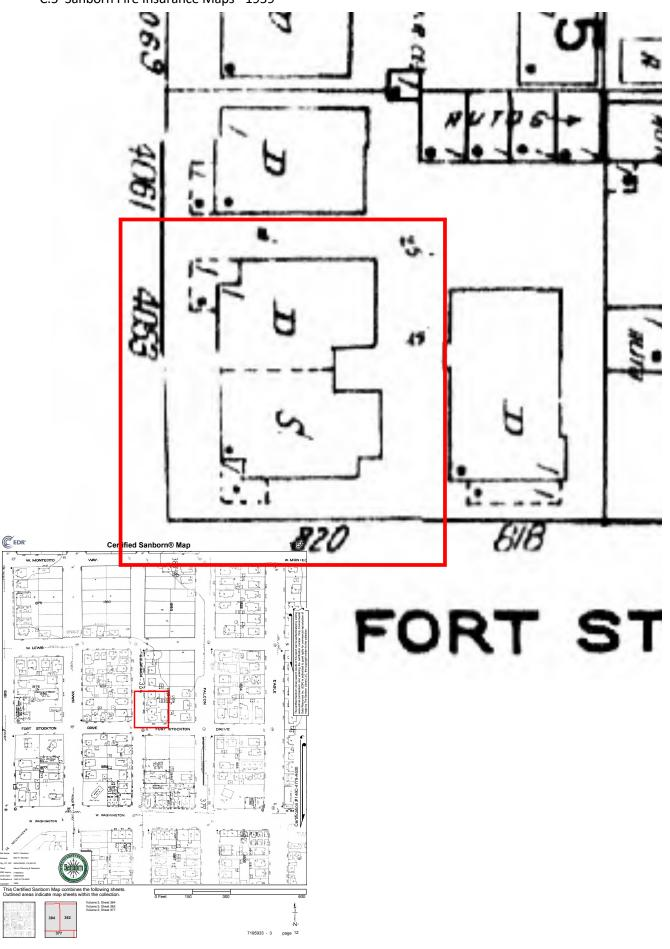
ATTACHMENT C Property Name: 820 Fort Stockton Drive Page 85 of 213 C.5 Sanborn Fire Insurance Maps - 1958



Property Name: 820 Fort Stockton Drive

Page 86 of 213

C.5 Sanborn Fire Insurance Maps - 1959

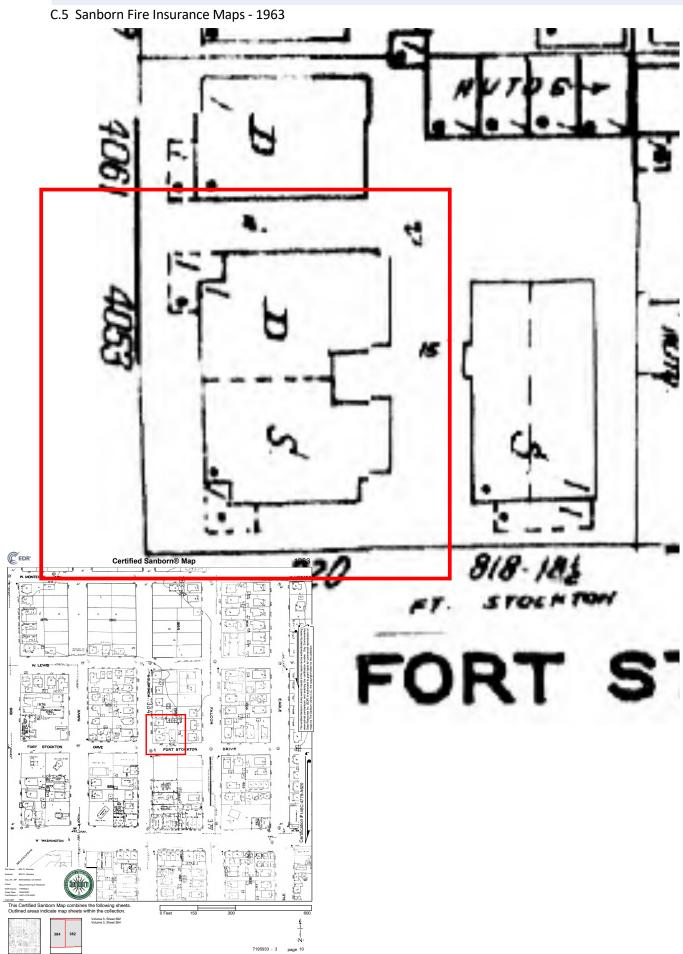


ATTACHMENT C Property Name: 820 Fort Stockton Drive Page 87 of 213 C.5 Sanborn Fire Insurance Maps - 1960 820 Certified Sanborn® Map FORT

Volume 3, Sheet 377 Volume 3, Sheet 384 Volume 3, Sheet 382


Property Name: 820 Fort Stockton Drive

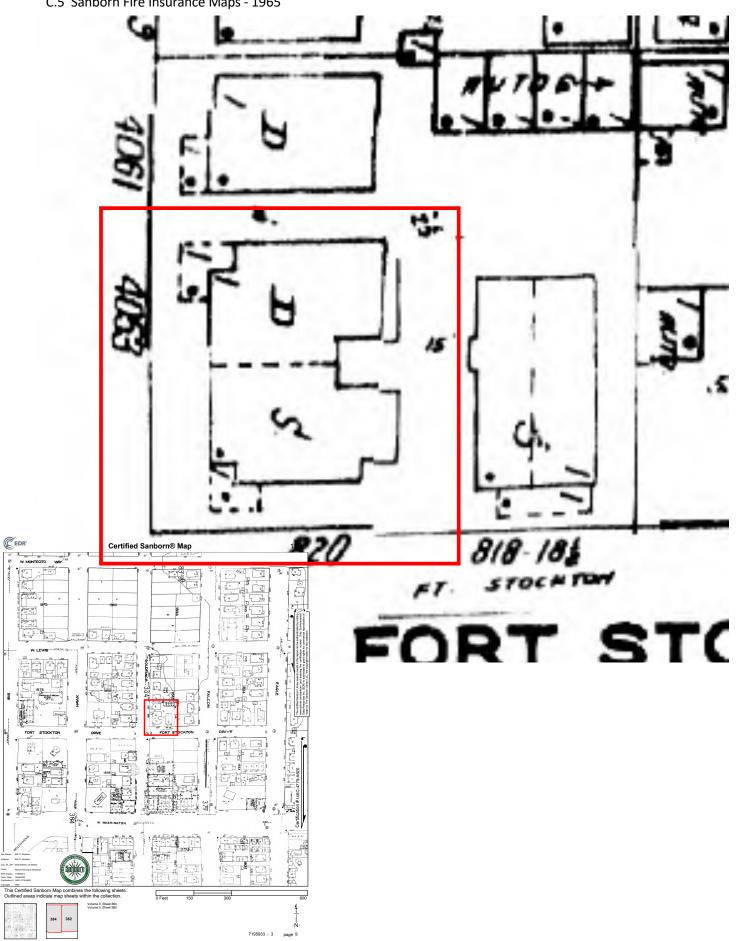
Page 88 of 213



Property Name: 820 Fort Stockton Drive

Page 89 of 213





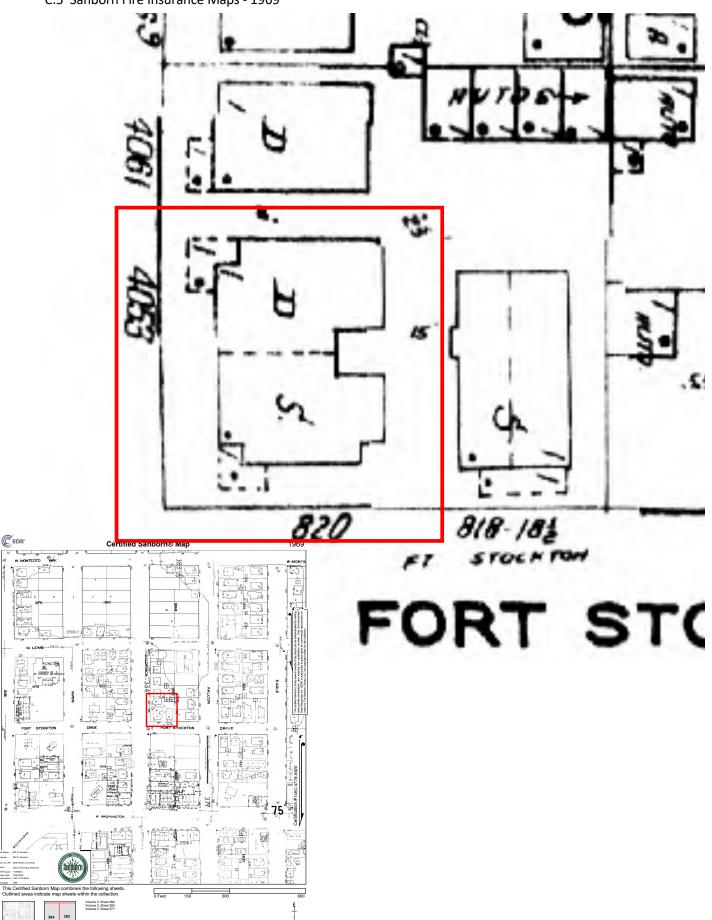
ATTACHMENT C Property Name: 820 Fort Stockton Drive Page 90 of 213 C.5 Sanborn Fire Insurance Maps - 1967 Certified Sanborn® Map FORT STO

EDR'

Property Name: 820 Fort Stockton Drive

Page 91 of 213

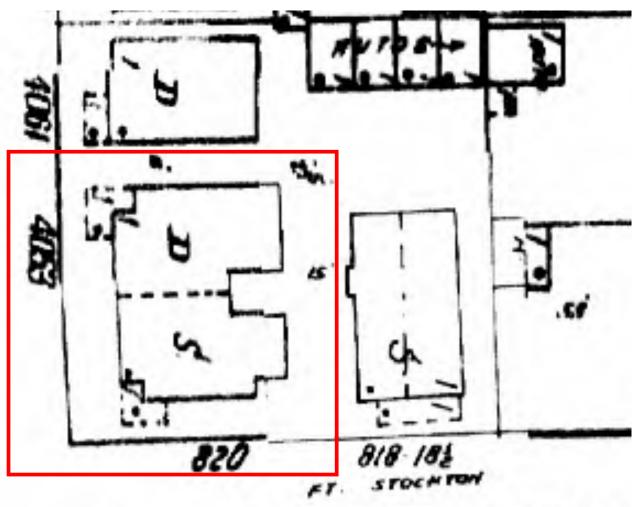
C.5 Sanborn Fire Insurance Maps - 1969




Property Name: 820 Fort Stockton Drive

Page 92 of 213

C.5 Sanborn Fire Insurance Maps - 1970





Page 93 of 213


Attachment D

Photographs

- D.1 Historical Photographs
- D.2 Current (December 2022)

Property Name: <u>820 Fort Stockton Drive</u>

Page 94 of 213





Photograph #1: Courtesy Mission Hills Heritage, estimated between 1912 and 1947

Property Name: <u>820 Fort Stockton Drive</u>

Page 95 of 213





Photograph #2: Courtesy Mission Hills Heritage between 1947 and 1975

Property Name: 820 Fort Stockton Drive

Page 96 of 213

D.1 Historical Photographs






Photograph #3: Courtesy San Diego History Center, Filename: 13997-1 Aerial Mission Hills - 1947 OBJECTID: 13997-1 Date: 1947

Property Name: 820 Fort Stockton Drive

Page 97 of 213

D.1 Historical Photographs





Photograph #49: Courtesy San Diego History Center, Filename: 2007_93-859 OBJECTID: 2007_93-859

Date: 1/8/1967

Property Name: 820 Fort Stockton Drive

Page 98 of 213



Property Name: 820 Fort Stockton Drive

Page 99 of 213



Property Name: 820 Fort Stockton Drive


Page 100 of 213



Photograph #7: Courtesy EDR.net; 1964

Property Name: 820 Fort Stockton Drive

Page 101 of 213



Photograph #8: Courtesy EDR.net; 1966

Property Name: 820 Fort Stockton Drive

Page 102 of 213



Photograph #9: Courtesy EDR.net; 1970

Property Name: <u>820 Fort Stockton Drive</u>

Page 103 of 213



Photograph #10: Courtesy EDR.net; 1979

Property Name: 820 Fort Stockton Drive

Page 104 of 213



Photograph #11: Courtesy EDR.net; 1994

Property Name: 820 Fort Stockton Drive

Page 105 of 213

D.1 Historical Photographs



Photo undated, according to posting the photo includes: Jacqueline and Dorothy Griswold's grand parents Olive and Perry D Griswold are here in front sitting on the chairs. On the left is Nellie Griswold.

https://maisonenprovencesandiego.wordpress.com/category/the-shop-through-the-years/

Property Name: 820 Fort Stockton Drive

Page 106 of 213

D.1 Historical Photographs



Undated, "Harold and Wilma on Fort Stockton Drive"

https://maisonenprovencesandiego.wordpress.com/category/the-shop-through-the-years/

Property Name: 820 Fort Stockton Drive Page 107 of 213

D.1 Historical Photographs



https://maisonenprovencesandiego.wordpress.com/category/the-shop-through-the-years/ 1963, "Petshop"

Property Name: <u>820 Fort Stockton Drive</u>

Page 108 of 213

D.1 Historical Photographs



Undated, "Petshop"

https://maisonenprovencesandiego.wordpress.com/category/the-shop-through-the-years/

Property Name: 820 Fort Stockton Drive

Page 109 of 213

D.1 Historical Photographs

Good Bye Dear Friends!



Carol and Al Regis - saying good-bye after 34 years

nother quaint, independently owned business in Mission Hills has gone, having closed it's doors for business on December 31 of

Many folk will miss the Mission Hills Pet Shop, located on the corner of Fort Stockton and Goldfinch.

"It was a hard decision to come to," said Carol Regis, owner of the Pet Shop. Carol and Al Regis have owned the small Mission Hills business since 1960 and have worked there themselves during the last 34 years.

The Regis' bought the business, that has apparently been in the same location since the 1920's or 30's, when they moved to San Diego from Milwaukee. Now they can look forward to enjoying a well deserved retirement, having worked six days a week in their business for so long.

Changes are inevitable, especially with big corporations and companies making it more and more difficult for independent shop owners to compete and stay in business. And, once again, the development of shopping malls has slowly but surely changed small neighborhoods as

Mission Hills wishes you The VERY DEST - JUST AS YOU HAVE GIVEN YOUR VERY DEST TO US FOR 34 YEARS!

> people travel out of the area to do their shopping. It's getting harder for small business owners in local neighborhoods to keep above water.

Regises' friendly smiles and helpful service your very best to us for 34 years!

(something that's not quite the same at the chain stores).

Carol and Al were even known to deliver items to their customer's homes, always ready to give a more personal and friendly service. And they always had time for a neighborly chat when visiting their store.

And even though the decision to finally close the doors was a difficult one, Carol and Al Regis will be able to direct their boundless energy in another direction. A vacation, perhaps?

The red building which housed the Pet Shop is owned

by the couple. "What's going to happen, are you going to sell?" "We're going to take one thing at a time," Carol said.

Well Carol and Al, Mission Hills wishes But the neighborhood will miss the you the very best - just as you have given

FEBRUARY/MARCH, 1995

MISSION HILLS NEWS

Page 15

Property Name: 820 Fort Stockton Drive

Page 110 of 213

D.1 Historical Photographs



Property Name: <u>820 Fort Stockton Drive</u>

Page 111 of 213

D.1 Historical Photographs



Undated, "Petshop"

https://maisonenprovencesandiego.wordpress.com/category/the-shop-through-the-years/

Property Name: 820 Fort Stockton Drive

Page 112 of 213

D.1 Historical Photographs



1995, Marielle and Pascal Giai owners of Maison en Provence AKA " the little French store https://maisonenprovencesandiego.wordpress.com/a-propos/

Property Name: 820 Fort Stockton Drive

Page 113 of 213



Photograph #1: Southwest corner at Fort Stockton Drive and Goldfinch Street



Photograph #2: South elevation, Fort Stockton Drive

Property Name: <u>820 Fort Stockton Drive</u>

Page 114 of 213



Photograph #3: West elevation, Goldfinch Street



Photograph #4: West elevation, Goldfinch Street

Page 115 of 213



Photograph #5: West elevation, chimney

Property Name: <u>820 Fort Stockton Drive</u>

Page 116 of 213



Photograph #6: West elevation, Goldfinch Street, front porch



Photograph #7: West elevation, Goldfinch Street, front porch

Property Name: <u>820 Fort Stockton Drive</u>

Page 117 of 213



Photograph #8: West elevation, Goldfinch Street, front porch



Photograph #9: West elevation, Goldfinch Street, front porch

Property Name: <u>820 Fort Stockton Drive</u>

Page 118 of 213




Photograph #10: South elevation, Fort Stockton Drive, front porch



Photograph #11: South elevation, Fort Stockton Drive, front porch

Property Name: <u>820 Fort Stockton Drive</u>

Page 119 of 213




Photograph #12: South elevation, Fort Stockton Drive




Photograph #13: South elevation, enclosed rear porch door stoop

Page 120 of 213



Photograph #14: East elevation, enclosed rear porch


Page 121 of 213



Photograph #15: Southeast elevation, enclosed rear porch door

Property Name: <u>820 Fort Stockton Drive</u>

Page 122 of 213



Photograph #16: South elevation, enclosed rear porch roof edge



Photograph #17: East elevation, rear yard with enclosed porch and recess

Property Name: <u>820 Fort Stockton Drive</u>

Page 123 of 213



Photograph #18: East elevation, enclosed rear recess



Photograph #19: East elevation, porch infill

Property Name: <u>820 Fort Stockton Drive</u>

Page 124 of 213



Photograph #20: East elevation



Photograph #21: North elevation

Page 125 of 213



Photograph #15: Southeast elevation, enclosed rear porch door

Property Name: <u>820 Fort Stockton Drive</u>

Page 126 of 213



Photograph #22: East elevation, roof extension intersection



Photograph #23: West elevation, chimney roof intersection

Property Name: <u>820 Fort Stockton Drive</u>

Page 127 of 213



Photograph #24: West elevation, chimney deterioration



Photograph #25: North elevation, foundation crumbled away

Property Name: 820 Fort Stockton Drive

Page 128 of 213



Photograph #26: North elevation, foundation crumbled away



Photograph #27: North elevation, foundation crumbled away

Property Name: <u>820 Fort Stockton Drive</u>

Page 129 of 213




Photograph #28: South elevation, wood rot




Photograph #29: South elevation, wood rot

Page 130 of 213



Photograph #30: Enclosed rear porch with plastic windows, from interior looking east

Page 131 of 213



Photograph #31: Enclosed rear porch with plastic windows, from interior looking north

Property Name: <u>820 Fort Stockton Drive</u>

Page 132 of 213



Photograph #32: Rear yard, recess infill, looking north



Photograph #33: Rear yard, recess infill, looking north

Page 133 of 213



Photograph #34: Rear yard, recess infill, looking northeast

Property Name: <u>820 Fort Stockton Drive</u>

Page 134 of 213




Photograph #35: Rear yard, recess infill, roof infill



Photograph #36: Rear yard, recess infill, looking southeast

Property Name: <u>820 Fort Stockton Drive</u>

Page 135 of 213



Photograph #37: Rear yard, recess infill, looking south into enclosed rear porch

Property Name: <u>820 Fort Stockton Drive</u>

Page 136 of 213




Photograph #38: Rear yard, recess infill, looking west



Photograph #39: Rear yard, recess infill, looking southwest

Property Name: <u>820 Fort Stockton Drive</u>

Page 137 of 213



Photograph #40: Rear yard, recess infill, looking at roof



Photograph #41: Rear yard, recess infill, looking east

Property Name: <u>820 Fort Stockton Drive</u>

Page 138 of 213



Photograph #42: Interior, walls removed at former porch recess



Photograph #43: Interior, walls removed between units

Property Name: <u>820 Fort Stockton Drive</u>

Page 139 of 213




Photograph #44: Interior, walls removed at former porch recess



Photograph #45: Interior, walls removed at former porch recess

Page 140 of 213



Photograph #46: Interior, walls removed between units and into bedrooms

Page 141 of 213



Photograph #47: Interior, porch window into exterior recess blocked in

Page 142 of 213

Attachment E

Supplemental Documentation

- E.1 Criterion A Community Development
- E.2 Criterion B Owners and Occupants
- E.3 Criterion C Fort Stockton Structural Evaluation, James Gates Architectural Corporation
- E.4 Criterion D William Henry Wheeler
- E.5 Criterion E N/A
- E.6 Criterion F N/A

Property Name: <u>820 Fort Stockton Drive</u>

Page 143 of 213

E.1 Criterion A – Community Development

DEPA	of California - The Resource Agend ARTMENT OF PARKS AND REC		Primary #:
DIST	RICT RECORD		
	*NRHP Status Code:		
			rrvey Title:
D1. I	Historic Name: Fort Stockton Line	Historic District	_D2. Common Name:
D3. Detailed Description: The Fort Stockton Line Historical District (the "District") is historically significant as a historical district for its development and layout as an early twentieth-century "streetcar suburb" using Progressive-Era planning philosophies, and for its architecture. The period of significance for the District is 1910 to 1939, the time period between the planning of the development and its build-out. The District is significant under Historical Resources Board (HRB) Criterion A, as it exemplifies or reflects special elements of the City's and the Mission Hills neighborhood's historical, cultural, landscaping and architectural development. The District is also significant under HRB Criterion C, as it embodies distinctive characteristics of certain styles, types and period of construction, namely Craftsman and Prairie-style, and Spanish and Mission Revival architectural styles during San Diego's development of Streetcar Suburbs during the early 20th Century. The contributing resources are historically significant under HRB Criterion F as a geographically definable area or neighborhood containing improvements which have a special character, historical interest or aesthetic value and which represent architectural periods or styles in the history and development of the City.			
j	Boundary Description: Various addresses within the intensive survey area boundaries, defined by the properties fronting on West Lewis Street transitioning to Fort Stockton Drive between Stephens Street and Trias Street (including 4244 and 4247 Saint James Place, 4250 and 4251 Sierra Vista, 4249 Arden Way, 4390 and 4430 Witherby Street, and 4391, 4405 and 4435 Trias Street), as well as the properties on the southwest side of Pine Street between Witherby and Trias Streets; individual site designation at 1760 West Lewis Street, Uptown Community, Council District 2		
	Boundary Justification: The boundaries of the District are justified in that, while the District is composed of or lies within three distinct subdivision tracts recorded in different years, the development within these boundaries occurred in unison and was triggered by the final extension of Streetcar Line No. 3 of the San Diego Electric Railway Company.		
D6. S	Significance: Theme: "streetcar sul	burb"	Area: Mission Hills
]	Period of Significance: 1910-1939		_
I	Applicable Criteria: HRB Criterion A as a special element of the City and neighborhood's historical, cultural, landscaping and architectural development: 1) reflecting the design and development of streetcar suburbs, incorporating subdivision design features which include wider streets and parkways on the main thoroughfare on which the streetcar ran; narrower side streets; and large, prominent homes in Craftsman, Prairie and Spanish Revival styles along the streetcar route. Although the physical remnants of the streetcar itself, including the tract and overhead wiring, are no longer extant, the influence of the streetcar on both the location and design of the subdivision is evident today, representing a distinct and significant era in suburban development in San Diego, 2) reflecting an association with San Diego Progressive Era civic politics, attracting many of San Diego's leading citizens, including doctors, lawyers, businessmen, educators and artists, and 3) reflecting a high concentration of quality design and construction, with a substantial number of individually significant structures. HRB Criterion C, as it embodies distinctive characteristics of various styles, types and period(s) of construction reflecting the evolution and development of architectural styles and trends in San Diego from the Craftsman and Prairie style (and to some extent the Mission Revival style) of the 1910's, to the Spanish Revival architecture of the 1920s and 1930s. HRB Criterion D, as it reflects the quality design and construction work of several established Master Architects and Builders including: Requa and Jackson, Nathan Rigdon, Martin Melhorn, Alexander Schreiber, and Henry Lang		
	References:		
D8. I	Evaluator:	Da	te of Evaluation:
Affiliation and Address:			
	D (01/04) Page 1 of 2	*P,	quired Information

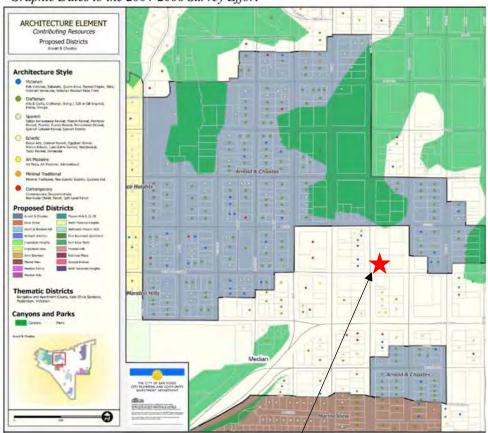
E.1 Criterion A – Community Development

Potential Historic Districts

Appendix D

Figure D-3: Map of Arnold & Choate's Historic District*

*Graphic Dates to the 2004-2006 Survey Effort



The Property is not located within the proposed Arnold and Choates historic district.

Property Name: 820 Fort Stockton Drive

Page 145 of 213

E.1 Criterion B – Owners and Occupants

Evening Tribune 1912-05-29 9

MANY BUILDINGS WILL BE ERECT

Noted Architect Takes Charge of New Department Established by McFadden & Buxton and Thousands of Dollars Worth of Homes Have Been Ordered

W. H. Wheeler, recently depot architect for the Southern railway in Arizona. New Mexico and on the Mexican coast line, has been engaged to have charge of the build-ing department of the McFadden & Buxton real estate business, a new adjunct of the office. In designing depots for the railway company in Mexico, Mr. Wheeler was

company in Mexico, Mr. Wheeler was sent by the-company on a long tour of the country with orders to plan his buildings to conform with the architecture of the localities where they would be built. As a consequence, he took many photographs and drawings of the old Spanish buildings and Mexican staphs and drawings of the old Spanish buildings and Mexican structures, which he declares will prove a revelation to architects and artists who have never seen the interior of that ancient country, infested with revolutionists

bandits. The style of architecture, he de-clares, to be as marvelous as that of old Spain and quite a little more amazing in departure from the com-monplace than modern architects who are drawing purported imita-tions, imagine.

But all this will be shown for it-self at an early date when the trunks of photographs and drawings arrive of photographs and drawings arrive here. The big display will be placed on exhibition at the McFadden & Buxton office in the Union building. The firm will begin immediately to have constructed in their office a mezzinine floor, which is to be used exclusively by the building department and its displays. Architect Wheeler is a graduate in his profession in Australia from whence he come to the employ of the Southern Pacific and in his display will be many pictures of the architecture of that continent.

that continent Before deciding to accept the offer of the local firm. Wheeler made an extended tour of the cities of the Pacific coast and the middle west. Denver alone, outside of San Diego appealed to him but the possibilities and beauties of San Diego brought him here.

The harbor of Sidney, Australia, is said to be one of the few most beautiful in the world. I have not seen Rio Janerio, but when Mr. Buxton took me out to Inspiration heights the other day and I looked over San Diego and its bay and harbor, I was convinced that there is none so beautiful.

And in all the cities I have visited, I have found none with such a street as is D street, coming from the Santa Fe depot. I speak as an artist and I say this street with its plaza and U. S. Grant hotel is a dreamland. I have sent scores of picture post-cards of it to my friends urging them to come and see if dreamland is not an appropriate description.

"As for the city, let me tell you, there is nothing about a level city which can in any way compare with hills and canyons and bay. Here a 5-cent car fare will take you to the most wonderful yiews in the world."

While Mr. Wheeler may be wrapt

up in the artistic elements of the city he has also been busy during his brief stay and has made plans for more than \$40,000 worth of building for

than \$40,000 worth of building to his firm.

The firm is ready to build for W. H. Howden on Point Loma Heights a \$4,000 residence for J. M. Mc-Crady, a \$4500 residence on Point Loma Heights and a \$5,000 residence on Point Loma Heights and a \$5,000 residence on Point Loma Heights for Charles A. Richardson, plans for which were prepared by Quayle Bros. & Cressey. Also a \$4,000 residence for W. C. Whitman on lot 4, block 1. Burlingame, four houses for Mary L. Rhinehart at \$5,000 each on lots 2, 3, 4 and 5, block D in Burlingame, and And 5, block D in Burlingame, and three flat buildings to cost \$9,000 for P. D. Griswold at Ghetti and Goldinch streets, on the northeast corner. They have in addition \$19,000 worth of work on the tables.

San Diego Union 1912-06-14 13

101AL \$60,800

Issue One for \$25,000 Apart ments on Third; Another for \$10,000 Structure.

Permits for new buildings valued at more than \$60,000 were issued yes-terday, bringing the total to \$3,650. 692, which shows a gain of more than 90 per cent over the figures of the

90 per cent over the figures of the corresponding period last year.
Among yesterday's permits were two for apartment houses. One of these is a three-story structure with coment plaster exterior to be built for D. S. Lamar on Thorn street, between Third and Fourth, at a cost of \$25,000. It will cover a ground area of \$7390 feet, being a little more than half of the building for which plans have been prepared to occupy the corner 100x100 feet. The other half of the building will be erected at a later date. later date.

Inter date.

The other apartment house for which a permit was issued is a three-story structure to be built by W. T. Stewart on B street, between Twenty-eighth and Twenty-ninth, at a cost of \$10,000. This building will be constructed of hollow tile with walls and foundation of sufficient strength to carry two additional stories.

The Carter Construction company

carry two additional stories.

The Carter Construction company filed plans yesterday with the building inspector for the Williams' apartments to be built on the southeast corner of Twenty-seventh and B streets, and the permit will be issued within the next few days. The building will cost about \$11,000.

Yesterday's permits follow:

C. Comparet, foundation and repairs, Fourth and Becch, \$150.

Carter Construction company, sixroom brick store building, northwest corner Fourth and E. \$6750.

W. O. Harden, platform, Lewis and Stephens, \$40.

F. Peano, tile studio and foundry, two stories, three rooms, 651 Seventh, \$1000.

two stories, three rooms. 651 Seventh, \$1000.

E. D. Morrison, addition, 2097 Lincoln avenue, \$112.

James A. Whitcher, board chapel, Herbert and University, \$500.

George Burtham, 12-room residence, three stories, Chatsworth boulevard, Loma Portal, Peint Loma, \$8000.

Thomas Hooker, three-room board house, Pacific avenue, Pacific Beach.

D. S. Lamar. appartment house, Thorn, between Third and Fourth.

DeWitt Williams, six-room residence, Fourth, between Walnut and

Brooks, \$3000. W. T. Stewart, apartment house. B.

between Twenty-eighth and Twenty-ninth, \$10,000.

P. D. Griswold, five-room residence, Goldfinch, between Getti and Lewis. \$1500.

P. D. Griswold, five-room residence, Getti, between Goldfinch and Falcon.

P. D. Griswold, eight-room residence, Getti and Goldfinch, \$2750.

Total value of permits issued from January 1 to date, \$3,650,692.

Property Name: 820 Fort Stockton Drive

Page 146 of 213

E.1 Criterion B – Owners and Occupants

Evening_Tribune_1940-04-17_4

Motorcyclist Injured; Pursuit by Dog Blamed

Thrown from his motorcycle on Reynard Way late yesterday when a barking dog pursued him, Edward H. Miller, 24, of 820 Ft. Stockton dr., suffered multiple abrasions of the arms, legs and body, police reported.

The dog, which caused the accident, was struck by the front wheel of Miller's motorcycle and injured, police said. Bart G. Baron, 3534 Reynard Way, owner of the dog, took the animal to a veterinaray

hospital.

San_Diego_Union_1921-02-16_9

Card Party Given (At Baranov Home

Mr. and Mrs. H. R. Baranov were hostesses at a delightful card party given at their home, 405% Goldfinch avenue, last Saturday evening. The guests included Mr. and Mrs. C. Silverman, Mr. and Mrs. J. Baranov. Mr. and Mrs. C. E. Owens, Mr. and Mrs. C. Reparty, Mr. Sorou and Mr. Green.

San Diego Union 1931-12-06 43

MISSION HILLS 6-room house: newly decorated: 2 bedrooms and sun room.

820 Ft. Stockton. Hill. 1610-R.

\$35.00—6 ROOMS. 3 bedrooms 3040 2nd

San Diego Union 1934-01-01 2

Woman Injured

Frances Tanner, 25, Ocean Beach, was injured critically, three others were shaken and bruised and two escaped injury last night when the car in which they were riding down Reynard way got beyond control of the driver on a curve and overturned three times.

Sgt. Paul A. Agar, stational at the marine base, was driving according to Frank Merritt, motorcycle officer. Agar, Miss Tanner, Chester Donnelly, 28, Admiral hotel, and Dora Jones, 49, 4053 Goldfinch street, were taken to Mercy hospital in the police ambulance.

Two others in the car, Elizabeth Jones and L. A. Murphy, are uninjured, Marritt reported. Miss Tanner, the hospital reported, was not

expected to live.

San_Diego_Union_1935-08-04_27

WONDERFUL BARGAIN

Income property, always rented, MIS-SION HILLS: under priced to close an estate; splendid, well-built, 4 bungalows, corner of Goldfinch and Pt. Stockton drive; also 6-room bungalow on Falcon st., hear Washington. Do not disturb tenants. See H. C. Griswold, 4053 Goldfinch st., executor of estate.

San Diego Union 1937-09-03 6

S. D. GIRL'S DEATH DUE TO FALL, NOT PARALYSIS, CLAIM

Juanita J. Davis, 12, 4053 Goldfinch st., who died at County hospital Aug. 30, died from infection resulting from an accidental fall at a summer camp July 27 and not from infantile paralysis as has been rumored, A. E. Gallagher, deputy coroner, reported yesterday.

Gallagher said the girl complained of illness on Aug. 1 at the camp and was taken to the hospital. Two tests taken showed that she was not suffering from infantile paralysis, Gallagher said.

Property Name: 820 Fort Stockton Drive

Page 147 of 213

E.1 Criterion B – Owners and Occupants

San_Diego_Union_1931-04-30_12

Mrs. Olive B. Griswold, Active in Many Club and Social Circles, dies at 85.

Funeral services for Mrs. Olive B. Griswold, pioneer resident of San Diego, will be held at 2 o'clock tomorrow afternoon in Little Church of the Roses in Gien Abbey Memorial park. The Rev. Isaac McRae will officiate. Burial will be in Glen Abbey Memorial perk.

Mrs. Griswold was born in Kalamazoo, Mich., in 1844. She crossed the plains in a train of ox teams in the summer of 1857 and settled with her parents at Petaluma, Calif. For several years she lived in various other states of the Union and returned to California in 1892, moved to Poway, Calif. Soon she moved with her husband to San Diego and was among the first to build a residence in Mission Hills. She and her husband, Perry D. Gris-wold, who died in 1916, built the first home on the corner of Washington and Goldfinch streets when that location was considered to be almost in the country. Since then they acquired considerable property in that district.

Mrs. Griswold was active in many social circles, especially the W. C. T. U., and her social activities made her many friends in this community, and she was loved and respected by all who knew ner.

Mrs. Griswold died at the age of 86 at the home of her daughter, Mrs. Rubie Redmond, at Ramona, last Sunday. She went to Ramona about a year ago for her health.

Besides Mrs. Redmond, Mrs. Griswold is survived by two other daughters, Mrs. Emma P. Hallett of San Diego and Mrs. Nellie B. Mendenhall of Escondido, and three sons, Edgar G. Griswold, Rossville, Kan., Herbert C. Griswold, Redlands, and Frederick A. Griswold of Chula Vista. Also 32 grandchildren and 28 great-grandchildren.

Mourned By Many

Mrs. Olive B. Griswold, a resident of San Diego and vicinity since 1892, died Sunday, aged 26 years. She was active in many club and social circles.



pe St se th p ō٤ in CL ú th pr dr 21 pĿ ZΠ th gr gr by p!: Jo- \mathbf{a} cu wł B

Property Name: 820 Fort Stockton Drive

Page 148 of 213

E.1 Criterion B – Owners and Occupants

San_Diego_Union_1942-05-22_34

day worker: 1 blk No. 3 car. 4053 Goldfinch, J-6871 after 4 p.m.

San_Diego_Union_1943-03-07_29

Purchase of Sites Advised by Broker

Purchase of home sites for future building is advised by F. D. Keeley, broker in charge of Paradise Hills lots.

"What is more important than the home you are going to build?" he said. "The war has stopped home building almost entirely. To-day the country needs millions of homes—and you can imagine the flood of building that will be released when the war ends.

"Smart people are buying their home sites now in Paradise Hills, preparing plans and getting ready for the day when construction can start. Lots in Paradise Hills are generous in size, streets are concreted and taxes are low.

"To reach Paradise Hills, go to National City and turn east on Eighteenth st. two miles to Paradise Hills." San Diego Union 1944-09-26 18

GIRLS—Lovely room with kitchen and laundry privileges; near carline and shopping district. 4053 Goldfinch.

ROOM, kitchen privileges; couple; wife

San_Diego_Union_1945-09-27_22

SERVICE couple to share art, with service wife. 820 Ft. Stockton dr.

San_Diego_Union_1946-03-24_37

MISSION FILLS business cor. 61x65
820 Pt. Stockton dr. cor. of Goldfinch
Dunier on it. 8 rooms
Centrally located for clinic doctors,
dentists, shops or home and income.
Price \$15.000, Terms, Mr. Brace B-4567.

Property Name: 820 Fort Stockton Drive

Page 149 of 213

E.1 Criterion B – Owners and Occupants

San Diego Union 1946-04-07 40

\$15,000—NETS 10%

a stucce units, furnished including elec. * stucco units, furnished including electrics: 4 garages: excellent condition: annual income \$1986; leaving: sell this week \$15.000. Owner M-9119, J-5615.

MISSION HILLS business cor. 61x65.

220 Ft. Stockton dr. cor. of Goldfinch Duplex on it. 8 rooms
Centrally located for clinic doctors dentists, shops or home and income \$12.500, \$5000 down, Mr. Bruce, B-4567

San_Diego_Union_1946-09-16_15

BUSINESS corner in Mission Hills for rent or lease, 820 Ft. Stockton, Mon., M-1339. Mr. Green

San_Diego_Union_1947-06-28_20

PET SKUNK FOR SALE 820 FT. STOCKTON DR. DIIDEDDED Corman

San Diego Union 1947-10-24 34

10th Ave. F-2073. FOR SALE Greyhound, to good home only Mission Hills Pet House, 820 Ft.

Stockton Open 1/2 day Sun.

San Diego Union 1931-12-04 18

CLOSING ESTATE BY EXECUTOR

MISSION HILLS INCOME

Valuable corner with 4 rentals: 2 bungalows and one duplex on 100 feet square. with garages: also 6-room house and garage on 50x100 ft.; all clear.

Call Hill, 1610-R.

820 Ft. Stockton Dr.

TALMADGE HOMF, \$4250; beautiful stuc-

San Diego Union 1921-01-20 2

ROGERS—At the residence, No. 820 Ft. Stockton drive, Jan. 12, 1921, Harriett Mary Rogers, sister of James A. Rogers of San Francisco, Mrs. M. R. Haymes of Cleveland, Ohio, Dr. A. E. Easty of Medina, Pa., and Miss Annie Rogers of Detroit, Mich.; a native of England, aged 65 years 6 months 25 days. San Diego Union 1955-08-16 13

Duke's Parents Sued In Pet Shop Deal

Lawrence L. Foster of El Paso, Tex., yesterday filed a suit which asks Superior Court to compel Mr. and Mrs. C. L. Duke Sr. to complete the sale of a pet shop to him or to pay \$5,000 damages.

Murry Luftig, attorney for Foster, identified the defendants as the parents of Clifford L. Duke Jr., San Diego attorney who is one of three men on trial in Federal Court on bird smuggling and conspiracy charges.

Foster said in his suit that the Dukes made an agreement with him July 9 to sell the Mission Hills Pet Shop, 820 Fort Stockton Dr., for \$11,990. Foster said he deposited \$2,490 in escrow and was to pay the \$9.500 balance in installments after delivery of the shop to him.

The complaint alleges the Dukes failed to turn over the business to Foster July 29, the scheduled date.

Property Name: 820 Fort Stockton Drive

Page 150 of 213

E.2 Criterion B – Owners and Occupants

Helen F Layton Marina, 84

Helen F. Layton Monterey County Herald, The (CA) - Thursday, March 1, 2007 Marina CA United States

Helen F. Layton April 27, 1922 ~ February 23, 2007 MARINA Helen F. Layton, 84, passed away on Friday, February 23, 2007. Helen was preceded in death by her husband, John W. Layton in 1975; a brother, Robert Porta; and a sister, Lois Oakland. She is survived by three daughters, Virginia (Wayne) McMillan of Watsonville, CA, Lois (Bill) Squires of Gambrills, MD, and Denise Layton of Castroville, CA; a son, John (Lynn) Layton of Winton, CA; two sisters, Leona Dean and Barbara Shigley; a close family friend, Jerry Evans; nine grandchildren and eight great-grandchildren. Funeral services are private. Committal will be at Mission Memorial Park, Seaside, CA. Arrangements are under the direction of Mission Memorial Park Funeral Home.

Property Name: 820 Fort Stockton Drive

Page 151 of 213

E.3 Criterion C – Fort Stockton Structural Evaluation, James Gates Architectural Corporation

James Gates Architectural Corporation

Architecture + Planning 816 West Montecito Way San Diego, CA 92103 619.823.4083 jim@jfgarchitect.com James Gales, Principal

February 02, 2023

Attn: Jennifer Ayala

Nexus Planning and Research 2801 B street, Suite 100 San Diego, CA 92102

Subject: 820 Fort Stockton structural evaluation;

Per your request, I have undertaken a preliminary structural investigation of the subject property to develop an outline of work required to rehabilitate the building per the Secretary of the Interior Standards for the Treatment of Historic Properties. The following report is based upon interior and exterior visual investigations of readily observable portions of the building's structure, including the crawl space and attic, undertaken between Nov 15, 2022 and Dec 15, 2022. The Historical Resource Research Report prepared by Urban Preservation (July 2022) and permit history was also reviewed. No destructive removal of finishes was undertaken to view in-accessible portions of the property. No structural pest investigation was performed.

Existing Building:

The existing building is a one-story wood framed duplex constructed in 1912 in the craftsman bungalow style. The building is currently vacant with the most current use being a home goods store. The building's exterior has original lapped wood siding, exposed rafter tails and beams, two exterior wood floored porches, two clinker brick chimneys and wood double-hung windows. A former courtyard, located at the building's rear was filled in at some point in the past. The building has typical 1912-era raised foundations with interior piers, wood joists over girder floor construction, wood stud walls and wood framed roof. The roof surface is asphalt shingles over one layer of wood shingles over spaced 1x sheathing. The building's interior was extensively modified with removal of walls and original detailing presumably when the building was converted to commercial use circa 1947.

<u>Current conditions</u>: The building has 3 critically deteriorated components that must be corrected in order to make the building safe to re-occupy.

- 1. FOUNDATION. The entire building is experiencing differential settlement of the walls and roof line due to a failed foundation system. Major sections of the perimeter foundation are missing due to the deterioration of the existing concrete which is endangering the stability of the structure above. (This deterioration is attributed to the beach sand commonly used in the concrete mix designs from the early 20th century and can only be remedied with a complete replacement of the foundation. The deterioration of the building is exacerbated by poor site drainage and the wood to earth contact inherent in the original detailing of the building's South and West exposures. Both of these conditions need to be remedied in order to eliminate the re-occurrence of this issue.
- 2. FIREPLACES: Both brick chimneys are unstable. The mortar has deteriorated to the point that the bricks are readily movable by hand and, in some case displaced or missing altogether. Both fire boxes of the chimneys show a similar loss of mortar integrity and should not be used. This deterioration extends throughout the brick work and cannot be addressed through re-pointing of the exterior mortar joints. The chimneys will need to be re-constructed or removed to render the building safe.
- ENTRY PORCH STRUCTURE: Both porch floor structures and steps are failing due to rot. The siding at the columns has rotted and become detached from the structure allowing water intrusion with decayed wood observable beyond that is endangering the stability of the porch roofs above.

Property Name: 820 Fort Stockton Drive

Page 152 of 213

E.3 Criterion C – Fort Stockton Structural Evaluation, James Gates Architectural Corporation

James Gates Architectural Corporation

Architecture + Planning 816 West Montecito Way San Diego, CA 92103 619.823.4083 jim@jfgarchitect.com James Gales, Principal

Separate and apart from the above conditions, The building has 6 building envelope issues that must be corrected before the building may be re-occupied.

- SIDING. This issue is most apparent at the building's South and West facades and entry porches. The wood siding on the South and West facades is in poor condition with areas of splitting, detachment and rot. This is allowing water intrusion into the building and must be corrected to avoid ongoing structural damage to the building. The siding damage is greatest at the bottom of the wall where there is not the proper amount of earth to wood separation. There is readily observable damage to the sills and lower framing. The balance of the siding is roughly patched and painted with additional areas of detachment and splitting observed on the upper portion of the south walls. It is expected that the structure beyond is damaged due to water intrusion and will need to be repaired and or replaced once this siding is removed. It is my opinion that all of the siding on the South elevation will not be able to be salvageable due to the extent of the damage.
- WINDOWS. The (17) wood double hung windows are in place but are in-operable. The sash weights have been cut and the windows are painted shut. Localize damage to the sills and sashes can be repaired. Three West facing and two South facing upper and lower sashes will need to be replaced inkind due to their condition.
- 3. ROOF AND EAVES. The eave line is also showing differential settlement, primarily due to foundation conditions but also from the loss of support due to water damage and rot of the porch columns and outriggers. The rafter tails, soffits and outriggers are locally damaged by water and wood rot and are generally roughly painted and patched. The roof outrigger located at the South East corner has failed at the wall connection and is visibly displaced. The asphalt shingles are at the end of their service life. The eastern roof exposure has buckling of the shingles in the valleys and extensive patching that indicates additional structural/ water damage concerns.
- 4. ELECTRICAL SERVICE AND PLUMBING SYSTEM. The structure is served by two 30amp non-standard electrical services with a mix of Romex and knob and tube wiring. The electric system should be considered obsolete with a new service and system wiring installed. The plumbing system is a combination of cast iron, ABS and galvanized piping and should also be replaced with a modern system. It would be more economical to replace both of these systems while the house is raised during the foundation replacement.
- 5. INTERIOR. The interior of the structure has been modified to accommodate the change in use with the removal of dividing walls and the original kitchens. The wall and ceiling plaster is cracked and detached in areas due to settling. Window and door openings are also displaced out of plumb. It should be expected that additional damage will occur if the foundation is repaired and the framing re-leveled.
- COURTYARD. The courtyard at the rear of the property has been infilled at some point with a nonstructural wood slat wall at the exterior. The floor system in this area has grossly undersized framing and needs to be re-structured for safe use.

Property Name: 820 Fort Stockton Drive

Page 153 of 213

E.3 Criterion C – Fort Stockton Structural Evaluation, James Gates Architectural Corporation

James Gates Architectural Corporation

Architecture + Planning 816 West Montecito Way San Diego, CA 92103 619.823.4083 jim@jfgarchitect.com James Gates, Principal

The building's current condition requires stabilization and rehabilitation before continued use. Due to the extent of deterioration, some of the building's existing materials cannot be rehabilitated, therefore, these materials must be replaced in-kind. In other cases, such as the bottom of wall condition modification of the original detailing and appearance is necessary to protect the rehabilitated building from continued rot. In the case of the brick chimneys, the California historical building code (CHBC) requires life safety hazards to be brought to a safe condition. The CHBC provides structural values for and allows the use of archaic materials when rebuilding historic features that can be incorporated into the permit drawings for the work.

Required Rehabilitation Scope of Work in rough order of operations.

- 1. Raise house on temporary supports in order to access the foundations.
- 2. Disassemble the two brick chimneys, save bricks for possible reuse as a veneer.
- 3. Remove the first 2'-3' of siding to gain access to the sill and rim joists.
- 4. Remove porch floor structure and adjacent walls and columns, support with temporary bracing
- 5. Remove and replace the perimeter footings and interior pads and posts.
- Provide new concrete stem walls with current code required detailing to maintain the required wood to earth separation in order to prevent the repeat of the current failure.
- 7. Re-grade South and West underfloor areas to maintain a minimum 18" crawl space.
- 8. Replace deteriorated sill plates and damaged rim boards. Bolt the structure to the new foundation.
- 9. Level the building's structure to the extent practical.
- 10. Re-construct two new chimneys. If the fire places are to be functional, they will need a code compliant fire box and flue extended to 3' above the roof and capped with a spark arrestor. This may alter the exact dimensions and appearance of the chimneys. Clad the exterior with salvaged brick.
- 11. Repair the damaged floor and wall framing at porches and South façade.
- 12. Replace siding with new material milled to match the existing profile where removed or damaged.
- 13. Replace rear porch flooring, return exterior to previous condition.
- 14. Repair broken ridge board, replace rotted roof outrigger, address open gable vents for water intrusion.
- 15. Remove asphalt and wood shingle layers, install plywood sheathing, re-roof.
- 16. Repair window and door openings to plumb condition. Re-set doors and windows so they operate.
- 17. Replace (5) rotted sashes, repair damaged sills, re-hang window weights and re-set trim.
- 18. Repair plaster finishes damaged by previous settling and building re-leveling.
- 19. Replace finished flooring at damaged areas or areas removed to gain access for repairs.
- 20. Inspect, patch, repair, repaint exterior.
- 21. Provide a new single code compliant electrical service and meter on the exterior of the building
- 22. Provide an ADA compliant entry ramp in at least one location
- 23. Voluntary: Provide new code compliant outlets, switches and lighting.
- 24. Voluntary: Rebuild walls and doorways previously removed.
- 25. Voluntary: Replace missing or dilapidated plumbing fixtures.
- 26. Voluntary: Provide heating and ventilation prescribed by the building code for the intended use.
- 27. Voluntary: Provide a weather barrier and insulation to walls and roof.
- 28. Voluntary: Provide a seismic retrofit to enhance the survivability of the building in an earthquake.

Property Name: 820 Fort Stockton Drive

Page 154 of 213

E.3 Criterion C – Fort Stockton Structural Evaluation, James Gates Architectural Corporation

James Gates Architectural Corporation

Architecture + Planning 816 West Montecito Way San Diego, CA 92103 619.823.4083 jim@jfgarchitect.com James Gales, Principal

Conclusion:

The above recommendations are based on a visual inspection of the structure and our experience with similar projects in San Diego to identify the minimum scope of work required to stabilize the structure and rehabilitate it according to the Secretary of the Interior's Standards for the Treatment of Historic Properties so that the building may be placed back into service. Additional structural issues may become apparent once the rehabilitation is underway. A licensed general contractor who is familiar with this type of historic building should be engaged to further evaluate the exact scope of work required to complete the project.

The above work will require a building permit issued by the City of San Diego. It is recommended that a licensed architect evaluate the owner's program and identify any code requirements and recommended upgrades that effect the final scope of work based on the owner's intended re-use of the project.

Sincerely, James Gates, Architect



Page 155 of 213

E.3 Criterion C – Fort Stockton Structural Evaluation, James Gates Architectural Corporation

820 Fort Stockton existing conditions photos




Failing foundation must be replaced



Complete loss of support. Foundation must be replaced

Page 156 of 213

E.3 Criterion C – Fort Stockton Structural Evaluation, James Gates Architectural Corporation



Page 157 of 213

E.3 Criterion C – Fort Stockton Structural Evaluation, James Gates Architectural Corporation




Wood to earth contact. Siding must be removed and replaced with a 6" concrete stem



Page 158 of 213

E.3 Criterion C – Fort Stockton Structural Evaluation, James Gates Architectural Corporation



Rotted floor and framing. Porch must be reconstructed

Wood to earth contact. Siding must be removed and replaced with a 6" concrete stem



Page 159 of 213

E.3 Criterion C – Fort Stockton Structural Evaluation, James Gates Architectural Corporation



Differential settlement. Foundation must be replaced and framing re-leveled



Rotten siding. Balustrade must be reconstructed

Page 160 of 213

E.3 Criterion C – Fort Stockton Structural Evaluation, James Gates Architectural Corporation




Rotten porch structure. Porch must be reconstructed

Differential settlement. Foundation must be replaced and balustrade reconstructed



Page 161 of 213

E.3 Criterion C – Fort Stockton Structural Evaluation, James Gates Architectural Corporation



Page 162 of 213

E.3 Criterion C – Fort Stockton Structural Evaluation, James Gates Architectural Corporation





Typical wood condition. Siding must be replaced in-kind. Sills must be repaired Page 163 of 213

E.3 Criterion C – Fort Stockton Structural Evaluation, James Gates Architectural Corporation



Roof Outrigger failure. Siding must be removed, framing repaired and outrigger replaced in kind



Rot at eave edges. Starter boards must be replaced in-kind, rafeter tails repaired

E.3 Criterion C – Fort Stockton Structural Evaluation, James Gates Architectural Corporation



Displaced siding at gable end.
Siding must be removed, framing repaired, roof to wall flashing installed and siding replaced in-kind



Displaced fascia at valley. Remove fascia, correct water intrusion source and replace fascia in-kind

Page 165 of 213

E.3 Criterion C – Fort Stockton Structural Evaluation, James Gates Architectural Corporation



Broken ridge board. Remove and replace ridge during roof reconstruction



Displaced siding at gable end. Remove siding, correct water intrusion source, replace siding in-kind

Page 166 of 213

E.3 Criterion C – Fort Stockton Structural Evaluation, James Gates Architectural Corporation



Page 167 of 213

E.3 Criterion C – Fort Stockton Structural Evaluation, James Gates Architectural Corporation



Inadequate floor structure. Replace or reinforce framing.



Inadequate floor structure. Replace or reinforce framing. Page 168 of 213

E.3 Criterion C – Fort Stockton Structural Evaluation, James Gates Architectural Corporation



Differential settlement and brittle finishes.

Additional damage will occur when the building is re-leveled during hte foundation replacement



Property Name: <u>820 Fort Stockton Drive</u>

Page 169 of 213

E.3 Criterion C – Fort Stockton Structural Evaluation, James Gates Architectural Corporation







Two electrical services serving one lease space is potentially dangerous. 30 amps is in adequate to provide current code required electric loads.

Page 170 of 213

E.3 Criterion C – Fort Stockton Structural Evaluation, James Gates Architectural Corporation

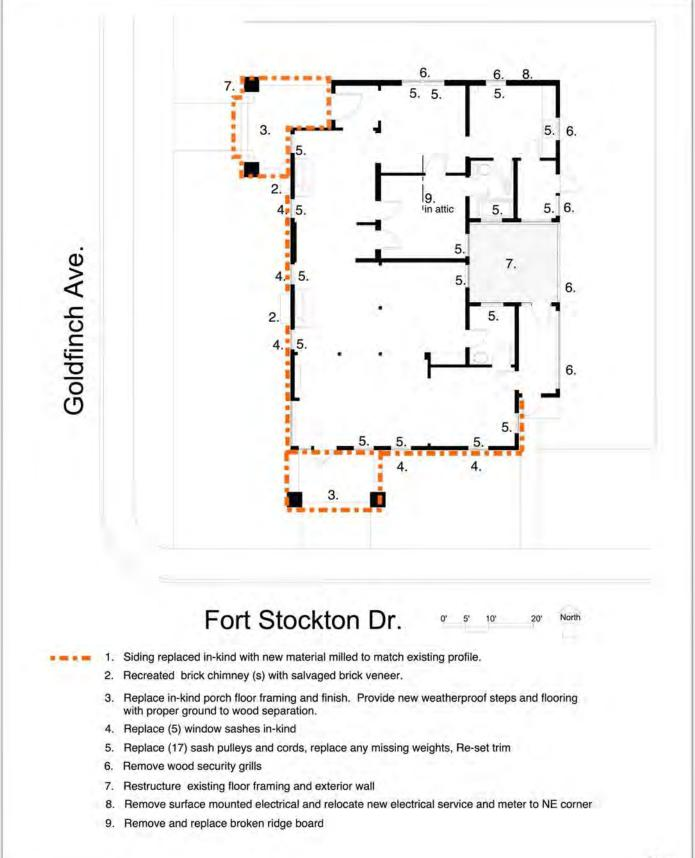


Archaic plumbing system. It would be more economical to address at time of foundation replacement



Deteriorated wood and concrete at wood to earth contact. Replace foundation, provide 6" min. stem to separate wood from earth Page 171 of 213

E.3 Criterion C – Fort Stockton Structural Evaluation, James Gates Architectural Corporation



Property Name: 820 Fort Stockton Drive

Page 172 of 213

E.3 Criterion C – Fort Stockton Structural Evaluation, James Gates Architectural Corporation

Goldfinch Elevation



- 1. Siding replaced in-kind with new material milled to match existing profile.
- 2. Recreated brick chimney (s) with salvaged brick veneer.
- Replace in-kind porch floor framing and finish. Provide new weatherproof steps and flooring with proper ground to wood separation.
- 4. Replace (3) window sashes in-kind



Page 173 of 213

E.3 Criterion C – Fort Stockton Structural Evaluation, James Gates Architectural Corporation

Fort Stockton Elevation



- 1. Siding replaced in-kind with new material milled to match existing profile.
- Replace in-kind porch floor framing and finish. Provide new weatherproof steps and flooring with proper ground to wood separation.
- 4. Replace (2) window sashes in-kind



Property Name: 820 Fort Stockton Drive

Page 174 of 213

E.3 Criterion C – Fort Stockton Structural Evaluation, James Gates Architectural Corporation

Rear Elevation



- 1. Siding replaced in-kind with new material milled to match existing profile.
- 5. Re-structure in fill wall and floor
- 6. Remove wood security grills



Page 175 of 213

E.3 Criterion C – Fort Stockton Structural Evaluation, James Gates Architectural Corporation

North Elevation



- 1. Siding replaced in-kind with new material milled to match existing profile.
- 6. Remove wood security grills
- 8. Remove surface mounted electrical and relocate new electric service and meter to the NE corner of the building

Property Name: 820 Fort Stockton Drive

Page 176 of 213

E.3 Criterion C – "Two-dwelling houses"; "double house"; "double cottage"; "double bungalow"

Sun 1882-05-13 1

Four carloads of wood were received over the Cal. Southern last evening.... Two dwelling houses will be commenced in the northern part of the city this week "Howard"The schooner ished unloading her cargo and dropped down to San Diego this afternoon to take on ballast.

Sun 1882-04-15 4

Jackson the baker, is erecting two dwelling houses of 6 rooms each on Seventeenth street.

Daily San Diegan 1888-01-07 4

αθείνοα ποιπτω πετου, φουρουί Two dwelling houses, lot 100x100, Seventh street between A and Ash. A splendid buy at \$18,000. 20 narra fantila and hannliful maga land noon

Frank Kimball has sommoned

San Diego Union 1890-09-04 1

MR. AND MRS. WILLIAM P. HAY.

Something About Two of the Drowned Party.

Captain and Mrs. Hay resided in the north half of a double house, 543 Twelfth street, which is owned by Captain Sher-Mrs. Hay was 29 years old, a daughter of Mrs. Vesta Ripley of Lynn, Mr. Ripley is supposed to be at present in Alameda county, this State, as he is a sufferer from asthma.

San Diego Union 1892-11-20 7

DOUBLE HOUSE FOR \$5,000.

Attractive and Commodious - Eight Rooms and a Bath on Each Side.

San Diego Union 1902-09-20 8

WANTED-THREE TO SIX ROOM FURNished cottage with yard close to school. Either detached or would except half of a double house provided occupants of the other half were acceptable. Address the undersigned at general delivery. C. I. Maddux

San Diego Union 1903-05-27 8

\$5,600-Good corner south and east front. streets graded and sidewalked. 5 houses all rented choice location near in pays good or investment. \$5.00-Double house, well located and rented. \$50 per month rental, good tenants \$7,000-Four flats, near in all rented \$3.500—Four fints, good corner, finest of locations, rental \$30 per month.
\$1.500—Entire block on Florence heights

big bargain.

GORDON & GOODWIN. 1202 Fourth Street.

Evening Tribune 1905-07-07 6

\$900 CASH. \$1500 LONG TIME, BUYS A double nouse; 6 rooms each side; 2 boths, tollets, etc.; elegant marine view. This is a close-in Middletown snap, as owner must sell, D-94. Tribune IF VAL WASTER CHES VAHIDANS HAME

San Diego Union 1906-06-17 9

J. L. Huestis, residence, double house. Franklin avenue, between Twenty-sixth and Twenty-seventh streets, \$2000.

San Diego Union 1910-10-30 31

HEADQUARTERS FOR HOMES AND INVESTMENTS

£3750-5-room cottage; -New, modern: hardwood floors, tinted fine view. walls, beamed ceilings:

Part cash, balance to suit. \$2600—Fine, new, modern home, 50x 140-foot lot; best location in city; south front; 6-room, double house; 2-rooms each side; rent \$12 each, \$1000 cash, balance like rent.

S3COC 5-room house, all modern, 40x 100-foot lot; cast front; good view.

100-foot lot; east front; good view location. \$500 cash, balance to suit. \$3200 — New. 5-room house; north front; I block from car; strictly modern; hardwood floors, fire place. sun room, etc. \$1000 cash, balance

Watch for This Ad. We Change It Every Week.

WILCOX & SON

S55 Second St.

Both Phones.

Property Name: 820 Fort Stockton Drive

Page 177 of 213

E.3 Criterion C – "Two-dwelling houses"; "double house"; "double cottage"; "double bungalow"

San_Diego_Union_1905-05-11_3

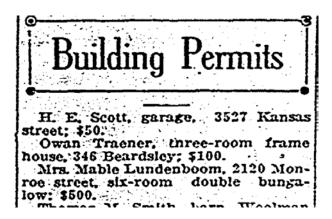
The property sold is 100x100 feet in extent and is accounted one of the most choice corners in the city. There is a small double cottage on the property, but this, it is expected, will be torn down in the near future and more modern improvements erected.

San_Diego_Union_1911-08-03_8

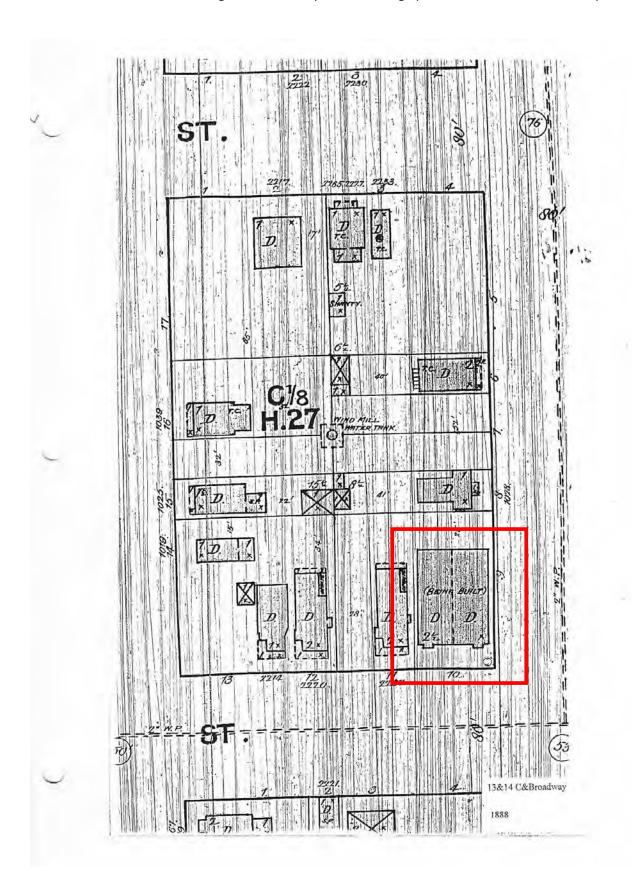
nearing completion.

Mrs. Howard, one of the recent purchasers in Villa Tract, has completed and is now living in her residence. She also is creeting a double bungalow on the property.

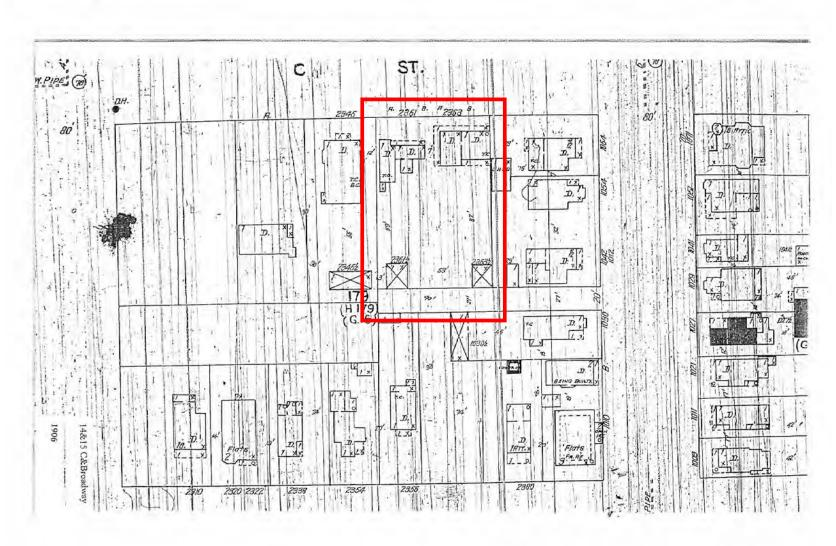
San_Diego_Union_1912-12-04_12



Page 178 of 213

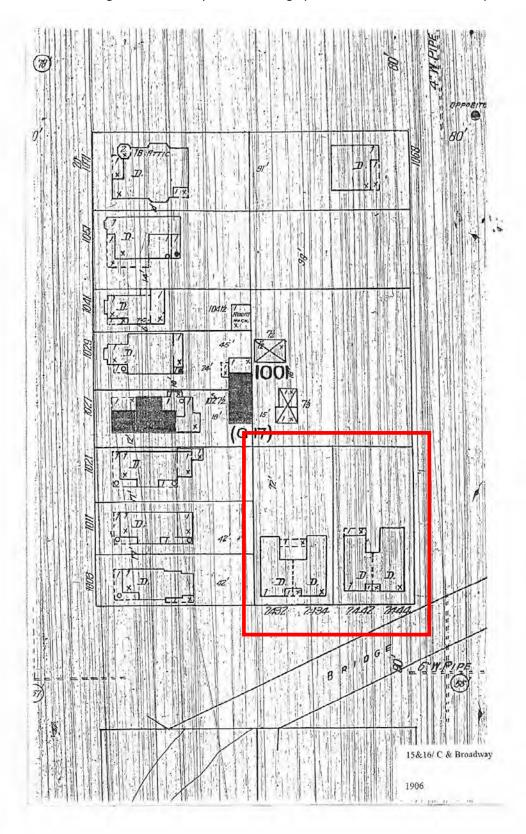


Property Name: 820 Fort Stockton Drive
Page 179 of 213

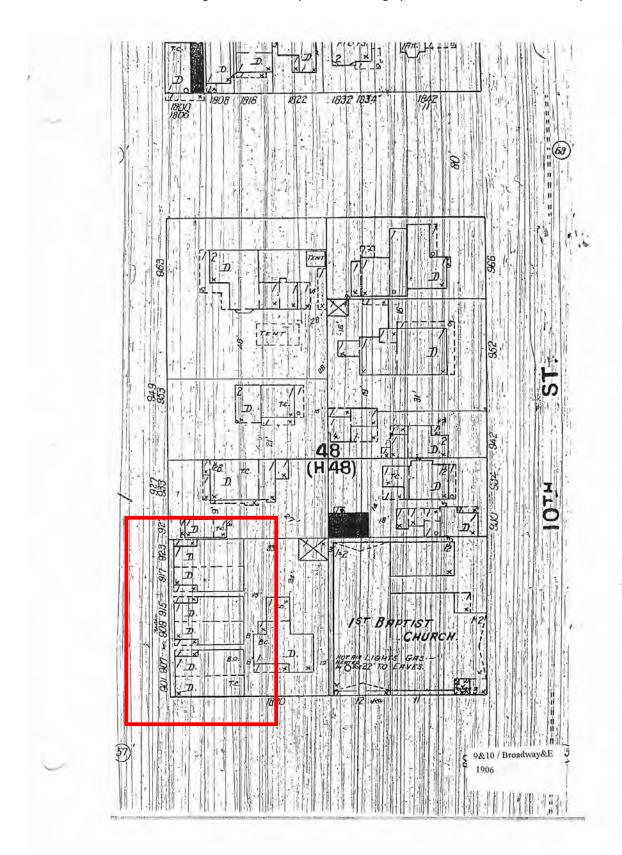


Property Name: 820 Fort Stockton Drive

Page 180 of 213

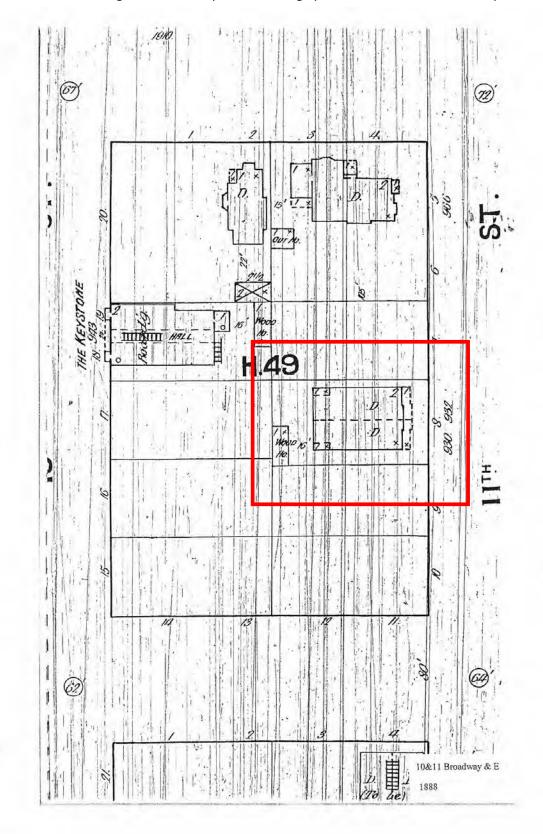


Page 181 of 213

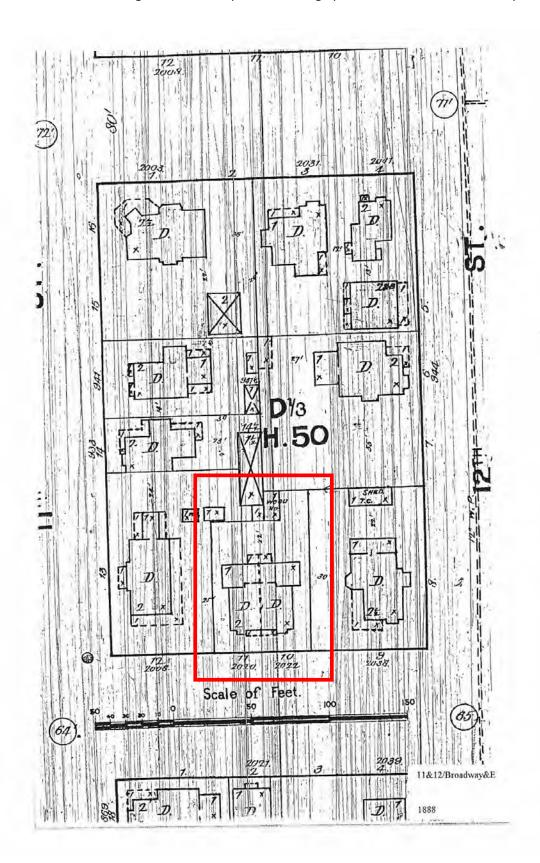


Page 182 of 213

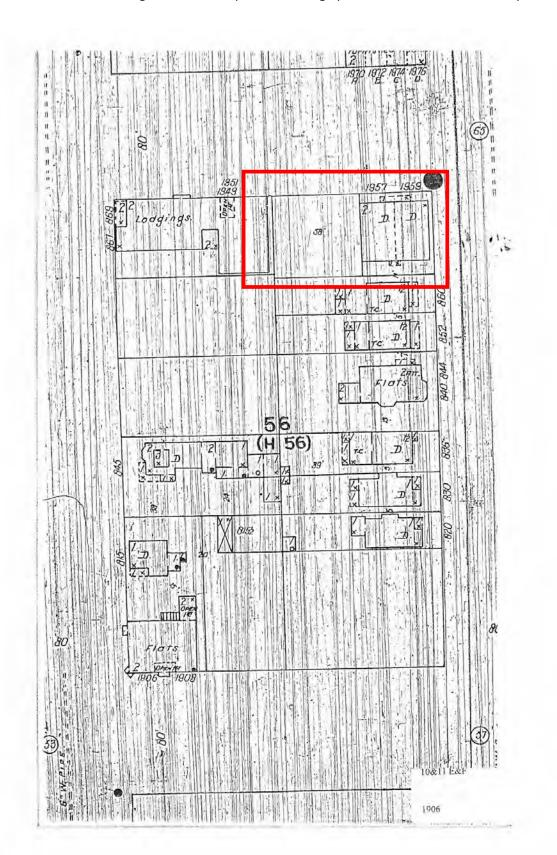
E.3 Criterion C – "Two-dwelling houses": examples in San Diego per Sanborn Fire Insurance Maps



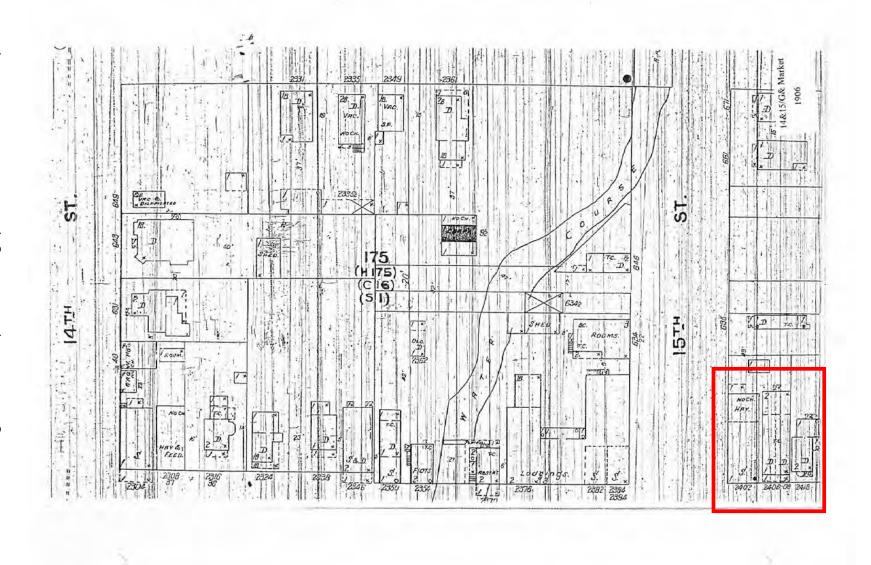
E.3 Criterion C – "Two-dwelling houses": examples in San Diego per Sanborn Fire Insurance Maps



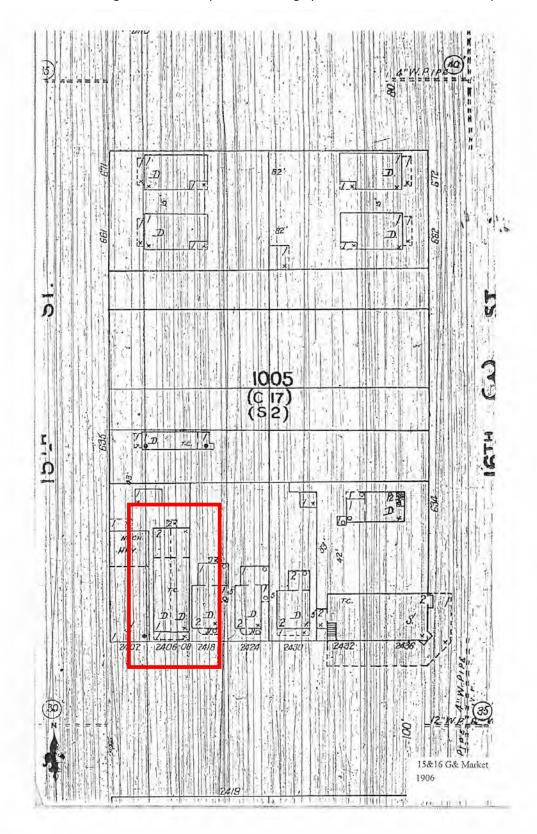
Page 184 of 213



Property Name: 820 Fort Stockton Drive Page 185 of 213

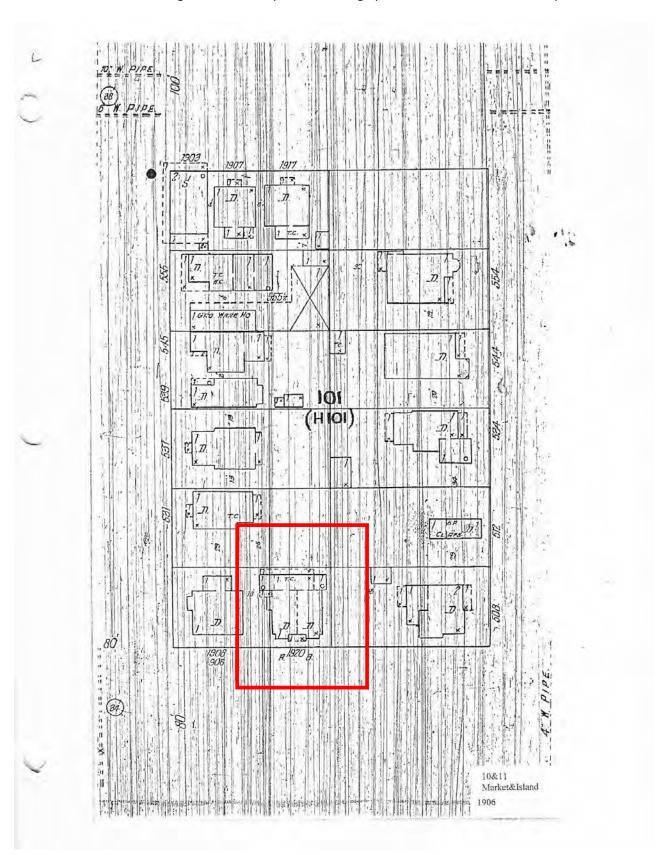


Page 186 of 213



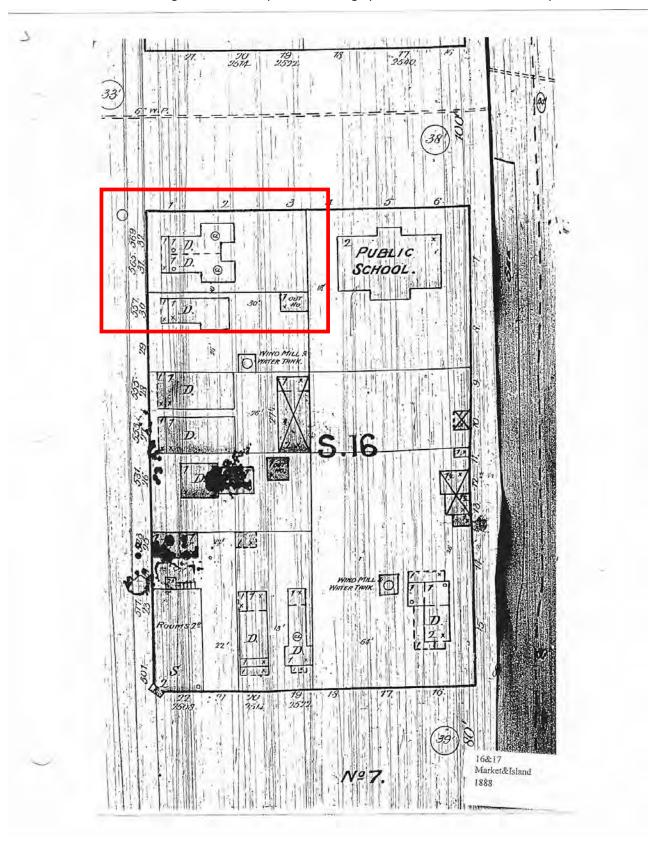
Property Name: <u>820 Fort Stockton Drive</u>

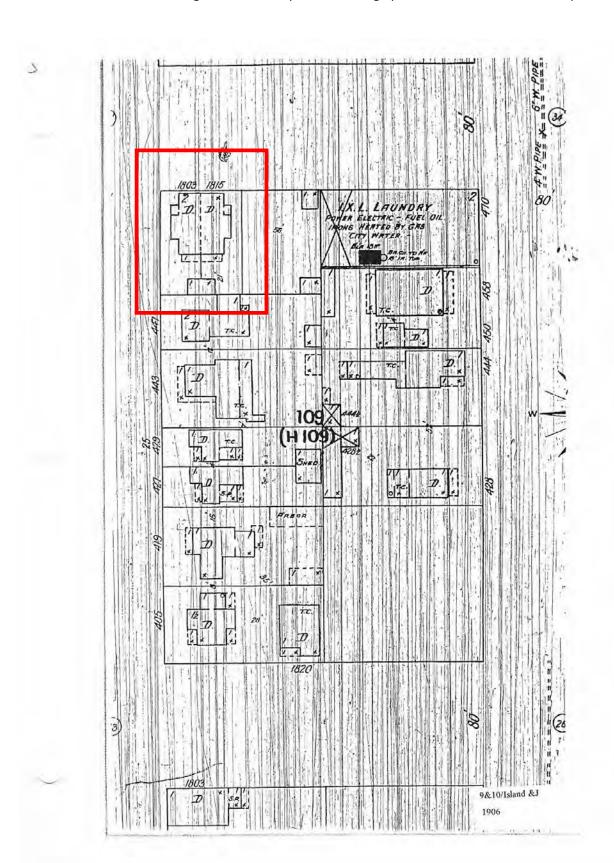
Page 187 of 213



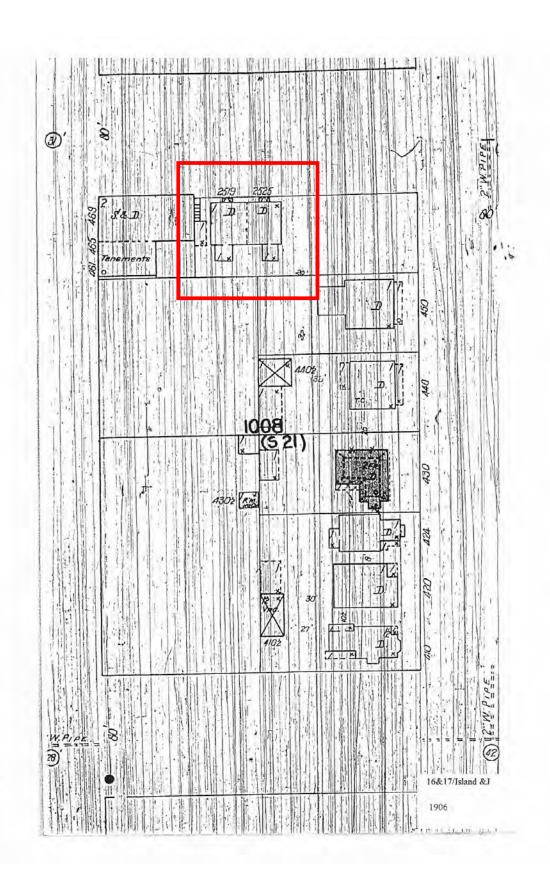
Property Name: 820 Fort Stockton Drive

Page 188 of 213

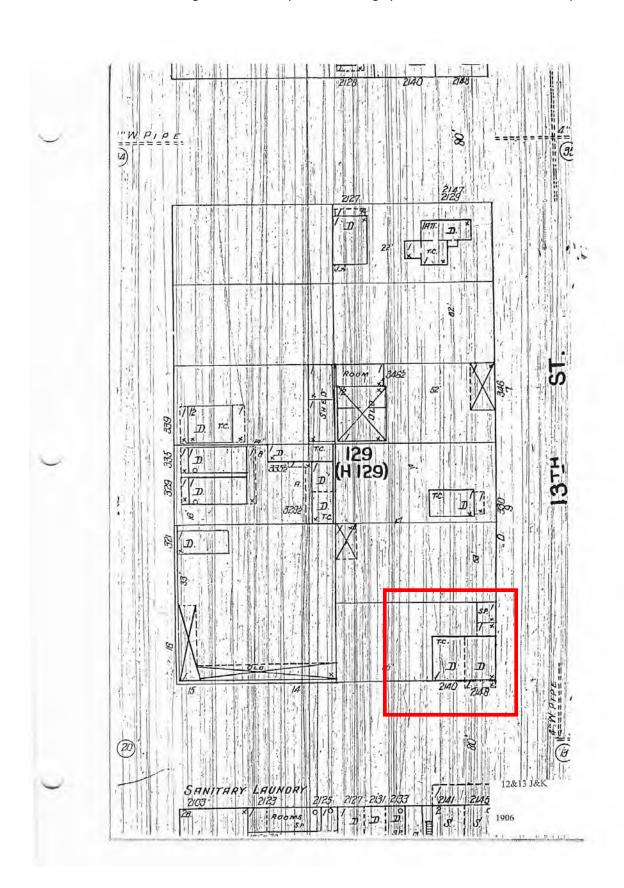




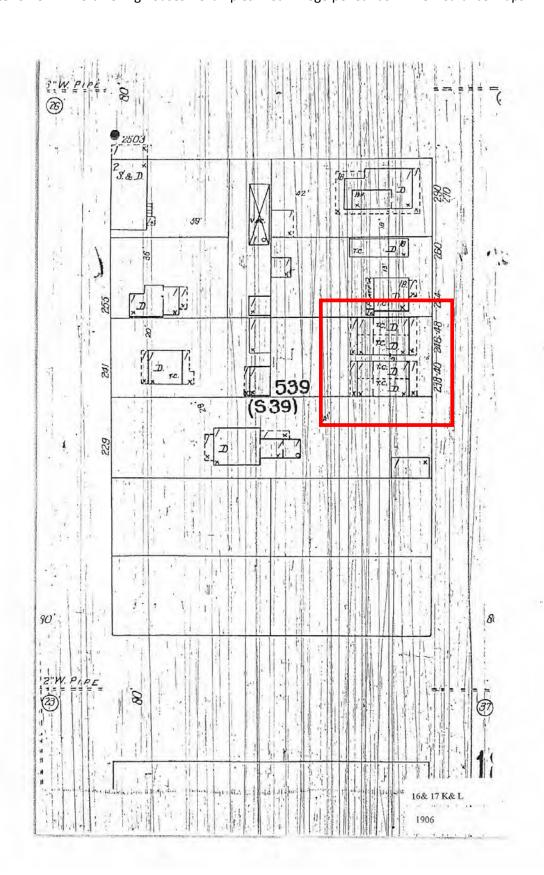
Page 190 of 213



Page 191 of 213

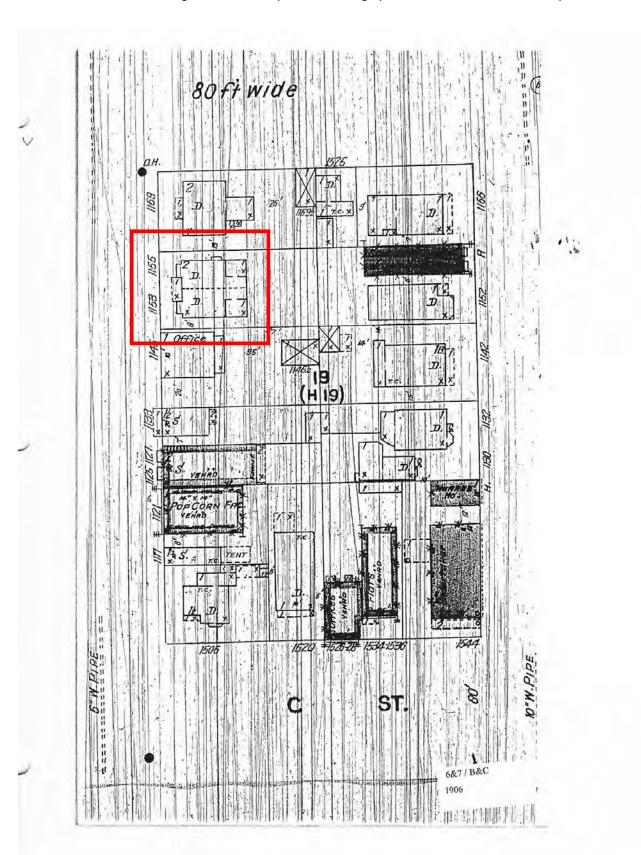


E.3 Criterion C – "Two-dwelling houses": examples in San Diego per Sanborn Fire Insurance Maps



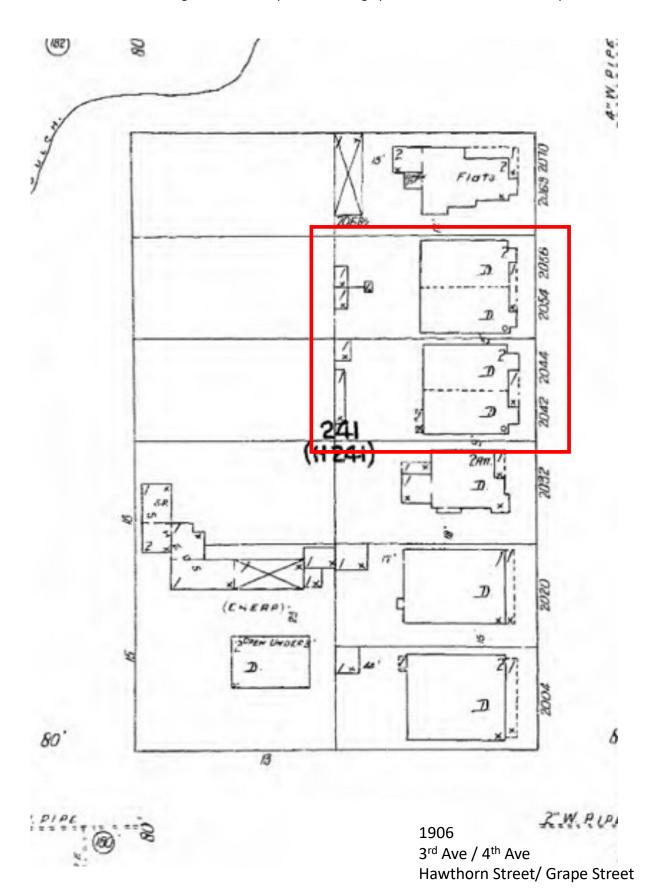
Property Name: 820 Fort Stockton Drive

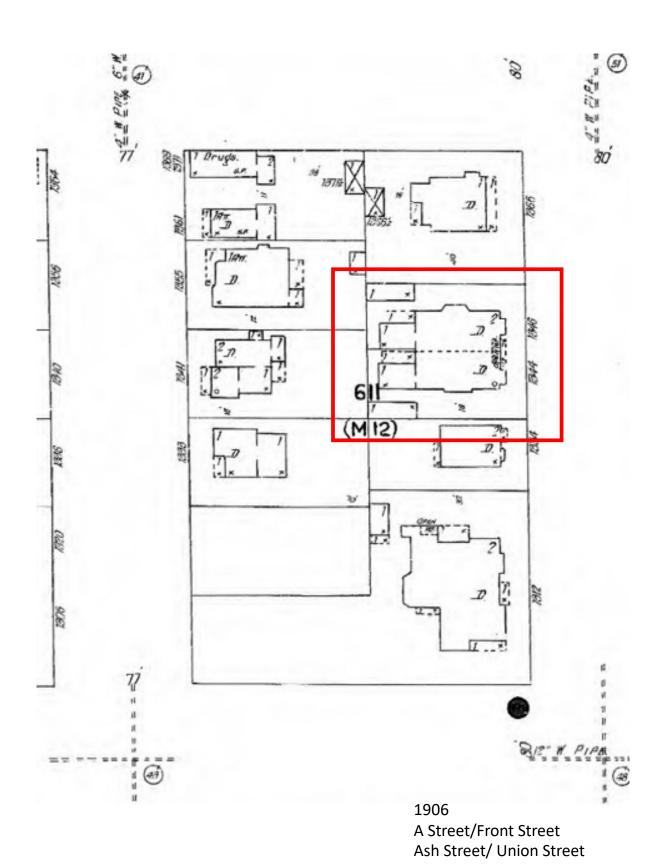
Page 193 of 213



Property Name: 820 Fort Stockton Drive

Page 194 of 213





Property Name: 820 Fort Stockton Drive

Page 196 of 213

E.4 Criterion D – Master Architect / Master Builder

William Wheeler (1878-1956)

William Henry Wheeler was born in Australia in 1878. When he was 15, he began an apprenticeship with an architect in Melbourne. When his apprenticeship ended in 1893, he moved to Vancouver, British Columbia, to pursue his architectural career. In 1900, he moved to San Francisco and began

studying engineering at UC Berkeley. After graduating, he moved to Arizona in 1906. He then moved to San Diego in 1913.

Wheeler designed in a variety of styles, including Spanish Eclectic, Italian Renaissance Revival, Colonial Revival, Neoclassical, and Egyptian Revival. He worked with John Siebert on one of his first commissions in San Diego, Eagles Hall (HRB #189). They originally designed Eagles Hall in the Neoclassical style in 1917, but they remodeled it in 1934 in an Egyptian Revival style. In 1924, Wheeler designed the Balboa Theater (HRB #77) in the Spanish Colonial Revival style.

Wheeler was interested in theatre and boxing and was involved in a variety of fraternal organizations, including the Eagles, the Masons, the Shriners and the American Legion. These connections led to several of his commissions, including numerous theatre designs, the San Diego Athletic Club, Coliseum Athletic Club and the Eagles Hall. Wheeler also served as the president of the California State Board of Architectural Examiners and the Architectural Association of San Diego.

Wheeler was the father of Richard Wheeler, another well-known San Diego architect.

Partial List of Notable Works:

- HRB #77- Balboa Theater (335 E Street), 1924
- HRB #159-The Klauber-Wangeheim Building (611 Island Avenue), 1911
- HRB #163- Dr. Harry & Rachel Granger Wegeforth Home (3004 Laurel Street), 1912
- HRB #189- Eagles Hall (733 8th Avenue), 1917 (Siebert and Wheeler)
- HRB #457/526-009- Whiteman House (2523 San Marcos Avenue), 1914
- HRB #526-014- Burlingame Historic District Contributor (2447 Dulzura Avenue), 1912
- HRB #526-016- Burlingame Historic District Contributor (3055 Kalmia Street), 1912
- HRB #685- San Diego Athletic Club (1250 6th Avenue), 1928 (Wheeler and Stevenson)
- HRB #766- Percy Benbough/William Wheeler House (2174 Guy Street), 1926
- HRB #1006- Lt. Earl and Mildred De Long/William H. Wheeler/A. L. and A. E. Dennstedt House (4990 Westminster Terrace), 1935

Designation Summary:

At least 10 of Wheeler's works have been designated as historical resources by the City of San Diego Historical Resources Board. They include Balboa Theater (HRB #307), Eagles Hall (HRB #189), and the Percy Benbough/William Wheeler House (HRB #766).

Carleton Winslow, Sr. (1876-1946)

Carleton Winslow, Sr., was born in Maine in 1876. He studied architecture at the Art Institute of Chicago and the École des Beaux-Arts in Paris. He began his career in 1910, working for the architectural firm of Cram, Goodhue and Ferguson. Bertram Goodhue was the lead architect of the 1915 Panama-California Exposition, and Winslow was assigned to be the supervising architect on site in San Diego. He is credited with choosing the Spanish Colonial Revival style of architecture that

Property Name: 820 Fort Stockton Drive

Page 197 of 213

E.4 Criterion D – Master Architect / Master Builder

San Diego Union 1956-02-03 29

THE SAN DIEGO UNION

Wed., Feb. 1, 1956 SAN DIEGO. CALIFORNIA

a-7

SAN DIEGO OBITUARIES

William Wheeler, Retired Architect, Succumbs At 83

William Henry Wheeler, 83, as retired architect who designed many buildings here, died Monday at his home, 2151 Guy St. He had lived here since 1912.

Wheeler, a former actor, had played in vaudeville with the late Jack Dodge. A native of Melbourne, Australia, he was on the operatic stage three years and was a captain in the Army Corps of Engineers in World War I.

Wheeler came to San Diego from Arizona, where he was supervising architect for the Southern Pacific Railway. Buildings he designed included the San Diego Club, the Balboa Theater Building and the San Diego Hotel Annex in San Diego, the Four Square Gospel Temple in Los Angeles and the governor's palace in Mexicali.

Funeral services will be at 9 a.m. Friday in Benbough Mortuary. Private graveside services will be conducted at Ft. Rosecrans National Cemetery.

He is survived by his widow, Mary K.; three sons, Richard, George and Henry L., and a daughter, Mrs. Ethel H. Turpin, all of San Diego.

*Resource Name or #: Perry D. and Olive B. Griswold Rental Property 2

*Recorded by: Urbana Preservation & Planning, LLC

McFadden & Buxton Real Estate and Building Firm

Commissioned by Mr. Griswold, the property's original builder was McFadden & Buxton, a real estate and building firm established in October 1911 when Joseph McFadden and George Buxton consolidated their real estate agencies to form their partnership. The company operated from 1100 D Street, and later, Fourth Street between B and C Streets. By the fall of 1913 the firm had dissolved; however, for its brief duration, the firm represented and constructed several notable subdivision projects including the North Park Addition (east of Arnold & Choates Addition), West End, Hollywood Park, Hector Square, South Orchard Tract, and Burlingame. In December 1911, McFadden & Buxton reported completion of 72 houses in the West End tract sited east and north of Balboa Park. The company is specifically cited as the builder of the homes; the article additionally credits the firm for negotiating "a large number of real estate deals." In 1912 the firm begin to develop the Burlingame Subdivision wherein they utilized a team of specialists to develop, market, and construct the community including consulting architect William Henry Wheeler who served as the firm's Principal Architect and head of its building department.

The company pioneered the concept of specialization rather than generalization of different work expertise. The company's "system" consisted of twenty-four employees who each commanded a specialty in some aspect of real estate investment and development. Included within the "system" were land developers, architects, builders, sales managers, investment brokers, and insurance underwriters. While the McFadden and Buxton Company existed for only two years, 1911-1913, it proved to be one of the most innovative and enterprising real estate development firms experimenting in the concept of modern housing tract development.

McFadden & Buxton's three-year run corresponds to local anticipation of the Panama-California Exposition. Search of the *San Diego Union* and *Evening Tribune* newspapers published between 1911 and 1914 located references to hundreds of building permit and construction notices for McFadden & Buxton-built projects, primarily via the West End and Burlingame tracts. The firm's new construction projects appear to have tapered off into early 1913. Its Pacific Beach tent cottages were regularly advertised for rent and the firm continued to represent real estate transactions. In the Spring of 1913, the firm moved to its new location in the "McFadden & Buxton Arcade" building located between B and C and Fourth and Fifth Streets, coinciding with the initial construction activities in its North Park Addition. By August of 1913 McFadden & Buxton sought out a real estate partner in Arizona. By October of 1913 local newspapers advertised the dissolution of McFadden & Buxton, with each man publishing notice of his new separate entity.

William Henry Wheeler appears to have produced or supervised the designs for all buildings from May 1912 through the firm's dissolution in October 1913. A native of Australia, Wheeler was born in the state of Victoria on January 9, 1874. He received his architectural education and training in Melbourne prior to emigrating to Vancouver, Canada in 1893. Mr. Wheeler practiced from Vancouver through circa 1897 at which time he ceased to be listed in British Columbia Directories. By 1900 he had relocated to the United States, first settling in San Francisco, California (1900-1906), then Tucson, Arizona where he served as the Supervising Architect for the Southern Pacific Railway (1907-1912), then San Diego where he continued his private architectural practice while simultaneously serving as the Principal Architect and Building Department Head for McFadden & Buxton. He is recognized as a Master Architect by the City of San Diego with eleven known works included in the City's California Historical Resources Inventory Database (CHRID). Many of these properties are designated under Local Register Criterion C and D for their architectural qualities and for representing the work of a master.

*B10. Significance (Continued from Page 2):

⁷ "Advertisement - McFadden & Buxton" *The San Diego Union*, Monday October 30, 1911 (14: 2).

⁸ "Firm Builds 72 Houses in Year" The San Diego Union, Sunday December 31, 1911 (10: 3).

⁹ City of San Diego, Burlingame Historic District: The Tract of Character (2010).

¹⁰ "Many Buildings Will Be Erected" Evening Tribune, Wednesday, May 29, 1912 (9:2).

¹¹ "Wheeler, William Henry" Biographical Dictionary of Architects in Canada. http://dictionaryofarchitectsincanada.org/node/2271. Accessed October 2021.

¹² City of San Diego, California Historical Resources Inventory Database. Search "Architect: William Wheeler". https://sandiego.cfwebtools.com/. Accessed October 2021.

ATTACHMENT F	
Property Name: 820 Fort Stockton Drive	
Para 400 of 212	
State of California-The Resources Agency	Primary #
E.4 DEPARTMENT OF PARKS AND RECREATION	HRI #
CONTINUATION SHEET	Trinomial:

styles such as Craftsman, Prairie, Mission Revival, Spanish Eclectic, Colonial Revival or other period architectural styles. The 4061 Goldfinch Street property no longer embodies the distinctive characteristics of Craftsman Bungalow construction, having been identified as "Heavily Altered in the 2016 Survey Report. While it may have once reflected one the most prominent styles of architecture within the district, Craftsman, the property no longer retains the original design elements common to Craftsman style single-family properties. Per the 2016 Uptown Historical Resources Survey, heavily altered properties mean that the

...inventoried resource appears to no longer be close to its original configuration, or alterations have occurred that are not easily reversible, or several alterations have occurred that cumulatively obscure the resource beyond its original design intent. However, the overall original massing is discernible. Typical alterations include additions that do not match stylistically the original resource, or alterations that create a different style, and window replacements that do not coincide with the original openings.¹⁴

The property does not exhibit any character-defining features of the Craftsman style including wide unenclosed eave overhangs, decorative beams or braces under the gables, columns or column bases that continue to the ground level without interruption at porch floor, exposed roof rafters, or a full-or-partial-width porch. Due to the lack of any remaining significant Craftsman style character defining features that are distinctive of a typical Craftsman Bungalow, the building is not individually significant under Criterion C.

<u>Local Register Criterion D: Is representative of the notable work of a master builder, designer, architect, engineer, landscape architect, interior designer, artist, or craftsman.</u>

4061 Goldfinch Street is one of three homes constructed in 1912 by McFadden & Buxton on Lots 9-12 Block 47 of Arnold & Choates Addition. The subject building is sited on Lots 9-10. McFadden & Buxton was a real estate and building firm in existence from 1911 to 1913, led by Joseph McFadden and George Buxton, who each worked as real estate agents prior to forming the partnership. The quality of their builds and subdivision projects, including the West End tract (in 1911), Burlingame (in 1912), and North Park (in 1913) give cause to consider the firm as Master Builders. The duo hired William Henry Wheeler, a recognized Master Architect in the City of San Diego, to serve as the Principal Architect and Head of their company's building department. For this reason, Mr. Wheeler is assumed to be the architect of the 4061 Goldfinch Street property, however, supporting evidence via architectural drawings, permit records, newspaper articles, published histories, etc. was not found during historical research. A May 29, 1912, Evening Tribune article states that McFadden & Buxton were ready to build three flat buildings for P.D. Griswold. The same article announces Wheeler as the architect and department supervisor for McFadden & Buxton. P.D. Griswold obtained permits to construct the three flats, including the subject property in June of 1912. However, the building no longer conveys the original design intent of McFadden & Buxton due to extensive alterations since 1912, most notably in the mid-1970s. Therefore, the subject property at 4061 Goldfinch Street is no longer eligible as an example of a Craftsman Bungalow constructed by McFadden & Buxton. As such the property is not eligible under Criterion D.

<u>Local Register Criterion E: Is listed or has been determined eligible by the National Park Service for listing on the National Register of Historical Preservation Office for listing on the State Register of Historical Resources.</u>

The 4061 Goldfinch Street property is not currently listed on the NRHP, and it has not been determined eligible for listing as part of a previous intensive level study or project review process undertaken by a local, state, or federal agency. Similarly, the building is not listed on, nor has it been officially determined eligible for listing on the CRHR. The property is not eligible under Local Register Criterion E.

<u>Local Register Criterion F: Is a finite group of resources related to one another in a clearly distinguishable way or is a geographically definable area or neighborhood containing improvements which have a special character, historical</u>

^{*}Resource Name or #: Perry D. and Olive B. Griswold Rental Property 2

^{*}Recorded by: Urbana Preservation & Planning, LLC

¹⁴ San Diego. Uptown Survey, 9.

Page 200 of 213

E.4 Criterion D – Master Architect / Master Builder

San_Diego_Union_1912-05-26_11

ARCHITECT OF ESPEE IS ENGAGED BY FIRM

W. H. Wheeler From Mexico Takes Charge of Company's Building Department.

William H. Wheeler, a certificated architect, who for five years was supervising architect for the Southern Pacific railroad in Mexico, has been engaged by McFadden & Buxton to take charge of their building department, which is being substantially enlarged to meet the growing activities in local building operations.

The firm now is having plans completed for the construction of a mezzanine floor in their quarters in the Union building, which will increase the floor space by 50 per cent. Work will be commenced on this improvement the first of this week. The woodwork will be finished in mahogany to correspond with the finish of the rest of the office fixtures. The entire mezzanine floor will be occupied by the building department, with architect's office and drafting rooms.

During his service in Mexico Mr. Wheeler had charge of all architectural work and the supervision of all building construction on the Southern Pacific line. Prior to that time he practiced in Berkeley and in the office of the chief engineer of the Southern Pacific. Grove E. Hermann will act as assistant to Mr. Wheeler in the building department.

WRIGHT TO BECOME

Property Name: 820 Fort Stockton Drive

Page 201 of 213

đ 8.


5

E.4 Criterion D – Master Architect / Master Builder

San Diego Union 1912-06-23 18

VORK IS COMMENCED ON BEAUTIFUL HOME

Perspective of the First of Four Residences to Be Constructed in Burlingame for Mrs. Mary S. Rhinehart, From Plans by Architect William H. Wheeler.



First of Four Dwellings to Be Erected For Mrs Rhinehart In Burlingame

Work has been commenced on the construction of a beautiful two-story residence in Burlingame for Mrs. S. Rhinehart. William H. Wheeler. architect for McFadden & Buxton, contractors, paid particular attention to surrounding conditions in designing this house and when completed it will be one of the finest dwellings in the tract of Burlingame.

The exterior is to be in clap boarding to the second story, and plaster above, giving it a rustic and unique appearance. There will be a porte cochere, with columns of rough hart in Burlingame, and which are to clinker bricks, and a heavy beam be built by the McFadden & Buxton pergola leading to the garage.

The dwelling will contain nine rooms, having a spacious reception hall, a large living room, adjoining which will be the music room. remainder of the first floor will contain the dining room, kitchen, breakfast room, laundry and porch. the second floor there will be four large bedrooms a large bath room and a balcony, from which can be obtained a magnificent view of the sur-

rounding country.

This is the first of four handsome

Property Name: 820 Fort Stockton Drive


Page 202 of 213

E.4 Criterion D – Master Architect / Master Builder

San_Diego_Union_1912-07-11_7

PLANS BEING COMPLETED FOR HANDSOME BURLINGAME HOME

Design of \$5000 Residence for Dr. John L. Taylor to De Erected at Dulzura and Laurel Streets, Burlingame Tract, From Plans by Architect W. H. Wheeler,



Dr. John L. Taylor to Erect Modern Residence at Cost of \$5000.

Plans are being finished for a beautiful two-story residence to be erected in Burlingame by Dr. John L. Taylor. The house, which will cost about \$5000, will front east and north at Dulzura and Laurel streets.

On the exterior the first story will be veneered with red brick. Between this and the roof the building will be finished in half timber work and rough plaster. The roof will be shingled.

A garage will adjoin the main structure in the rear. It will have a flat roof designed for use as an observation balcony and roof garden.

The first floor plan includes a spacious entrance porch, reception half, living room, dining room, kitchen, pass pantry, serven porch and servants' room. On the second floor will be three bedrooms, sleeping porch, balcony and bath.

The hall, living and dining rooms will be finished in redwood left natural. Oak floors will be laid downstairs and maple above. The hall and dining room will be wainscoted and in the living room will be a massive fireplace.

The entire house will be complete with built-in fixtures and will be modernly equipped throughout. The plans are being prepared by William 11. Wheeler, architect for the building department of McFadden & Buxton.

Property Name: 820 Fort Stockton Drive

Page 203 of 213

E.4 Criterion D – Master Architect / Master Builder

San_Diego_Union_1912-07-28_31

TOUR PRINTING AND AND ADDRESS OF THE PROPERTY OF THE PROPERTY

CLASSIC DESIGN IS CHOSEN FOR HOME IN BURLINGAME

Perspective of \$5500 Residence of the Ionic Type of Architecture to Be Erected in Burlingame for Mrs. Mary S. Rhinehart From Plans by Architect William H. Wheeler.



lonic Type of Architecture to Be Distinctive Feature Of Residence.

The contract has been awarded to McFadden & Buxton for a \$5500 residence to be erected in Burlingame for Mrs. Mary S. Rhinehart from plans by Architect William H. Wheeler. The building will be a two-story structure designed in a rather severe classic of the Ionic order. The plans provide for a seven-room house to be finished on the interior in keeping with the exterior style of architecture.

ture. —
The exterior will be finished in cement plaster with balconies and balconettes for sleeping porches adjoining all the bedrooms on the second floor. A feature will be a specially designed solarium off the living room

ing room.

The entire house will be completed with all modern conveniences and it is said will be one of the most artistic types of buildings yet built in Burlingame.

DITTO SEATON HOUSEO IN

Property Name: 820 Fort Stockton Drive


Page 204 of 213

E.4 Criterion D – Master Architect / Master Builder

San_Diego_Union_1912-08-18_36

KOUT TOWER IS FEATURE

Perspective of Dwelling Being Erected in Burlingame by McIntyre & Sons, from Plans by Architect W. H. Wheeler



Residence Will Command Fine View of Ocean, Mountains and City.

Among the homes under construc-tion in Burlingame is a two-story dwelling being erected by W. A. Mc-Intyre & Sons for McFadden & Bux-ton from plans by Architect W. H.

Wheeler. 'The house consists of eight rooms and two baths. In the living room, will be a mantel of special design, modeled on the ground by a sculptor. The dwelling will be complete with every modern convenience, including

overy modern convenience, including a vacuum cleaning system.

One of the main features will be a large deck or lookout leading from the tower, which will command a grand view of the mountains to the east and the city and ocean to the

west.

The exterior will be finished in roughcast cement plaster and the roof in Mission tile.

The house is one of ten now being erected in Burlingame by McIntyre roughcast'

Property Name: 820 Fort Stockton Drive


Page 205 of 213

E.4 Criterion D - Master Architect / Master Builder

San Diego Union 1912-08-12 8

GROUND IS BROKEN FOR ARTISTIC HOME

Residence Will Occupy Commanding Site



Attractive Design Is Chosen For Residence at Thirtieth and B.

Ground was broken last week by McFadden & Buxton for a handsome dwelling to be erected on the southeast corner of Thirtieth and B streets for Mrs. Goldie Eastman, from plans

for Mrs. Goldie Eastman from plans by William: H. Wheeler, architect.

The elevations show a story and a half-structure, containing six rooms and bath on the first floor and two rooms and bath on the second floor. The first floor embraces a living room, dining room and breakfast room, finished in select slash grain oregon pine, with proper wall decorations to match. Oak floors will be laid throughout.

The second floor is to be finished in white enamel; with selected wall fabric and decorated frieze.

The exterior of the building is to be plastered on combination laths, and is to have a shingle roof. An open sleeping porch over the front veranda will make a most unique design, and will be consistent with the superb elevation of the site.

Property Name: 820 Fort Stockton Drive

Page 206 of 213

E.4 Criterion D – Master Architect / Master Builder

San Diego Union 1912-09-29 25

Another Palatial Home for Group of Attractive Buildings in Burlingame

Design of \$6000 Residence Being Erected in Burlingame by McFadden & Buxton for Dr. Harry M. Wegeforth From Plans by Architect William H. Wheeler.



New Dwelling Now Being Built For Dr. Wegeforth to Be Modernly Beautiful.

A notable addition to the large group of homes under construction in Burlingame is a palatial residence to be erected at Thirtieth and Laurel streets from plans prepared by Architect William H. Wheeler. It will be built for Dr. Harry M. Wegeforth by McFadden & Buxton. Work was commenced on the improvement last week.

The dwelling will contain a large entrance half, living room, music room, dining room, pantry, breakfast room and kitchen on the first floor and two bedrooms with dressing room and sleeping porch adjoining each, bath room shower room and deck porches on the second floor.

The interior will be elaborately fin-

The interior will be elaborately finished in selected hardwoods throughout. A vacuum gas heating system will be installed. Special attention will be paid to garden features on the grounds surrounding the house. The site has a frontage of 90 feet. The contract price on the house is \$6000.

MILLER TAKEN NORTH

Property Name: 820 Fort Stockton Drive


Page 207 of 213

E.4 Criterion D – Master Architect / Master Builder

San Diego Union 1912-10-27 54

MISSION ARCHITECTURE IS USED FOR ATTRACTIVE LOMA PORTAL RE

Perspective of \$6500 Residence to Be Erected in Lonia Portal, Point Lonia, for George W. Lawrence and Bob Blankenship From Plans by Architect William H. Wheeler.



Promenade Deck Will Afford Good View of City and · Coronado.

Plans have been completed by William H. Wheeler, architect for McFadden &-Buxton, for a handsome dwelling to be erected for Bob Blankenship and George W. Lawrence, local clothing men. The building will be located on Villa lot 56, fronting Chatsworth Terrace in Loma Portal on Point Loma.

Architectural craftsmanship in San Diego is constantly being subjected to a severe test in order to cope with the high standard of dwellings demanded

high standard of dwellings demanded by the numerous home builders in this city. The new Point Loma home will present a severe treatment of Mission architecture, the elevation being dominated by a large central arch.

Among the salient features of the dwelling is a large promenade deck commanding a view of San Diego and Coronado. The plans provide for a large living room twenty-eight feet in length, a dining room, kitchen, two bedrooms and bathroom, all of which ree to be completely equipped, conveniently arranged and handsomely finished. finished.

finished.

The interior finish will be in oak throughout, including the floors. The house will have a basement and will be heated by the hot air furnace system. In the rear will be a garage with laundry attached and apartments for the maid. The improvement will cost about \$6500.

Property Name: 820 Fort Stockton Drive


Page 208 of 213

E.4 Criterion D – Master Architect / Master Builder

San Diego Union 1912-11-10 23

MISSION STYLE RESIDENCE IS BEING BUILT FOR H. A. JEPSON

Perspective of \$5000 Residence Being Erected on Clay Street, Between Twenty-ninth and Thirtieth, for H. Jepson From Plans Prepared by Architect William H. Wheeler.



House Will Be Fully Modern® With Hardwood Floors and Sleeping Porch.

Work was commenced last week by McFadden & Buxton on the construction of an attractive mission style residence for H. A. Jepson of the New England creamery. The site consists of lots 4 and 5 and part of lot 6, in block 323, Reed & Daley's addition, fronting north on Clay street between Twenty-ninth and Thirtieth. The improvement will cost about \$5000.

On the ground floor will be a large porch in front while the interior will

On the ground floor will be a large porch in front while the interior will contain a music room, living room, dining room, pantry, kitchen and a bath: On the second floor will be three bedrooms, a large sleeping porch, bath and a spacious balcony or promense over the front porch.

porch, bath and a spacious balcony or promenade over the front porch.

The house will have a plastered exterior. The inside will be finished in birch throughout and hardwood floors will be laid in every room. Numerous built-in fixtures of attractive design will be provided in the kitchen and principal rooms. The plans were prepared by Architect Wm. H. Wheeler.

Property Name: 820 Fort Stockton Drive

Page 209 of 213

E.4 Criterion D - Master Architect / Master Builder

San Diego Union 1912-11-24 55

DR. B. S. GOWEN IS BUILDING RESIDENCE IN NATIONAL CITY

Design of Residence Being Erected in National City For Dr. B. S. Gowen, Superintendent of National City Schools, From Plans Prepared by William H. Wheeler.



New Home Will Contain Seven Rooms, Two Sleeping Porches and Bath.

Work has been commenced on the construction of a two-story house for Dr. B. S. Gowen, superintendent of the National City schools and principal of the high school of that piace. The site is described as lot 9 in the Thelin addition to National City. The house is being built by Contractor John McInnis from plans prepared by William H. Wheeler of the McFadden & Buyton building department.

is being built by Contractor John McInnis from plans prepared by William H. Wheeler of the McFadden & Buxton building department.

This pretty home will contain seven rooms, two large sleeping porches and bath. The exterior of the first floor will be finished with resawed rustic and the second story exterior and roof will be shingled.

exterior and roof will be shingled. The living room, dining room and study on the lower floor will have wainscoting and beams of selected Oregon pine. Electric fixtures and hardware of special design will add materially to the interior decorations. Hardwood floors will be laid throughout.


The location is considered a most beautiful one for a home, being in the center of a lemon grove on a high elevation commanding a view extending from Point Loma on the north to Mexico on the south.

The summer girl has resigned in favor of the cuddlesome girl.

Page 210 of 213

E.4 Criterion D – Master Architect / Master Builder

San_Diego_Union_1912-12-08_55



McFadden & Buxton to Erect Attractive 8-Room Dwelling.

Plans have been completed for a beautiful two-story residence to be erected by McFadden & Buxton on lot 6 in block A of Burlingame. The architecture of the dwelling is a decided departure from that of the many attractive homes already built in Burlingame. The design is worked out in an old English effect.

The house will contain eight rooms with a large sleeping porch in the rear. The gables will be finished in hardwood timber. The first story will be constructed of veneer brick, while the second floor walls wil be shingled with rough cast plaster between half timber work. The reception hall will be exceptionally large and beautifully decorated. This rough together with the dining and living rooms will have beam ceilings. The wainscoting throughout is to be finished in hardwood and the floors in oak and maple.

in eak and maple.

The owners expect to have the house rendy for occupancy in about ninety days. It was designed by William H. Wheeler. H. C. Sparks is the contractor.

Property Name: 820 Fort Stockton Drive

Page 211 of 213

E.4 Criterion D – Master Architect / Master Builder Evening_Tribune_1912-09-04 9

Departure in Architectural Design Embodied in New Home Of Mrs. Charlotte Martin in Burlingame

A departure in architectural design for San Diego homes has been embodted in a residence in Burlingame for Mrs. Charlotte Martin planned by Archictect W. H. Wheeler of the McFadden & Buxton company and to be built by that company. The house will be built on lot 15, block 7. Burlingame facing Capitan avenue between Kalmia and Laurel streets. The lot was purchased for \$2200 and the will cost \$4500. home

The building is to be of two stories. a heavy beam of 12x12 inches to form band at the top of the first story. The second story will contain three screentd bed rooms in open-air arrangement but will be provided with Pullman car windows to be raised in case of stormy weather. This second story will be set back so as to provide for a veranda around the entire house.

Special designed shakes will used on the exterior of the house. The foundation will be of brick and the porch piers and chimney will be of clinker brick. The bath room will be 12x13 feet with a tile floor, walls and ceiling and will be equipped with showers. There are to be hardwood floors throughout the remainder of the rooms. The living room will have hardwood finishing and the dining and breakfast rooms polished redwood panels and woodwork. Other rooms will have oiled finish walls.

McFadden & Buxton also sold to J.

E. Dufton for a consideration of \$1850 lot 12 in block D. Burlingame on which they will build for him a \$4000 bungalow on plans drawn by Architect Wheeler.

J. F. Conroy of the Union Title & Trust company has purchased the sixroom bungalow just completed by the company on Thirtieth street between Upon and Myrtle sideets for \$3750.

AIIIALL AFAALIFA


Property Name: 820 Fort Stockton Drive

Page 212 of 213

E.4 Criterion D - Master Architect / Master Builder San Diego Union 1912-09-15 41

SAN DIEGO, CALIFOL

Perspective of Handsome Country Residence Being Completed in El Cajon Valley for J. Gaylord Martin of Pass dena From Plans by Architect W. H. Wheeler, With McFadden & Buxton.



Attractive and Unique Bungalow Occupies Site in El Cajon Valley.

Construction practically is completed on a handsome bungalow in El Cajon valley for J. Gaylord Martin of Pasadena, erected from plans prepared by Architect W. H. Wheeler, head of the building department of McFadden & Buxton.

The dwelling occupies a unique lo-cation on the highest point of the hill-side among orange and lemon trees. From the promenade in front is ob-tained an unsurpassed view of the sur-

rounding country.

The living room is 15x21 and is finished with 4x4 redwood studding and 1x5 V-Jointed redwood rustic showing

Ins V-folited redwood rustic showing on the interior, all being finished natural. The fireplace in this room is 8 feet in width and is especially designed in rough clinker bricks.

The dining room finish is in redwood and is acid stained, producing a sea-drift finish. The buffet extends completely across the dining room, a distance of thirteen feet, and consists of especially-designed columns.

The dwelling consists of six rooms on the main floor, while the basement is divided into billiard room, garage and workroom. The home will roost over \$4000.

over \$4000.


Property Name: 820 Fort Stockton Drive

Page 213 of 213

E.4 Criterion D – Master Architect / Master Builder

San_Diego_Union_1912-10-06_9

A Triumph In Architectural and Builder's Skill



W. H. Wheeler, Architect

McFadden & Buxton, Builders

Exceedingly arduous is the writer's task to properly present this very latest creation of the builders' world, an eight-room Swiss Chalet in Burlingame. The architect may be justly proud of his work and San Diego consider herself fortunate in having builders who plan and erect modern houses with the idea of meeting the demands of the most exacting.

Mentioned below are only a few of the most striking features of this chalet, which should

command the attention of the most fastidious buyer.

Grounds already planted to lawn, flowers and shrubs.

Living room and dining room are wainscoted and completely trimmed, cased, beamed and moulded with the finest grade of curly birch hardwood, all of which is left in the natural color and finished with six-coat work and rubbed with pumice stone and oil. The walls are glue sized and given a coat of flat oil, on which are hand-painted soft-tone cloudy scenes running into the frieze in a soft gray. The ceilings are marole white. Heavy beveled plate glass windows.

The massive fireplace is a feature in itself, and is provided with a gas device.

Buffet in the dining room has a window in the center, giving a view into the yard on the south. Two more windows at either end provide fifteen feet of plate glass exposure. Heavy beveled plate glass windows.

The breakfast room has a south, cast and west exposure, being a sun room all day, fully protected with copper screen windows, and is tinted in oils. The frieze and ceiling are decorated

with hand-painted flower design.

The kitchen is provided with every conceivable modern built-in feature and convenience.

The bedroom opening off the living room is finished in baby blue, frieze and ceiling being ivory-tinted. The east bedroom is finished in a right olive green, with cream frieze and ceiling. This room has four double-casement windows opening to the east and north.

The bath room is especially designed with a view to conveniences and sanitation. A built-in

dressing table, provided with commodious drawers, is a feature of this room.

One of the two upstairs bedrooms is equipped with an Anderson oscillating hed. The east bedroom is finished in old rose with ivory ceiling, and the southeast bedroom in light brown with cream ceiling, trim of both rooms being white enamel and all tints in oil. Each room has an exposure on three sides to sun and air, and are provided with five large casement windows, copper screened. The closets to all bedrooms are exceptionally large and well lighted.

The halls, both upper and lower, and the stairway are finished to match the decorating scheme carried throughout the dwelling. In the lower hall a linen closet of unusual size is located. The lighting features are especially beautiful and unique.

Nickel-plated plumbing throughout the house.

The outside of this dwelling conforms with the interior in its massive porches, entrance,

outside trim, chimney and roof.

Everything used in the construction of this beautiful place is the best obtainable on the market. Price \$7500. A payment of \$2000 will take this beautiful home. Easy terms on balance.

Home 4453