Transportation & Storm Water

Master Storm Water System Maintenance Program

Community Planners Committee May 26, 2020





Agenda

- Storm Water Division Overview and Goals
- Master Storm Water System Maintenance
 Program (MMP) Overview
- Channel Maintenance
 - Completed
 - Planned

Mitigation






Storm Water Division Overview

- Working to provide clean waterways and flood safe communities
- Creating a vibrant, sustainable San Diego through innovative flood control and water quality management
- Building and maintaining efficient storm water infrastructure for safe and thriving communities



Storm Water Division Goals











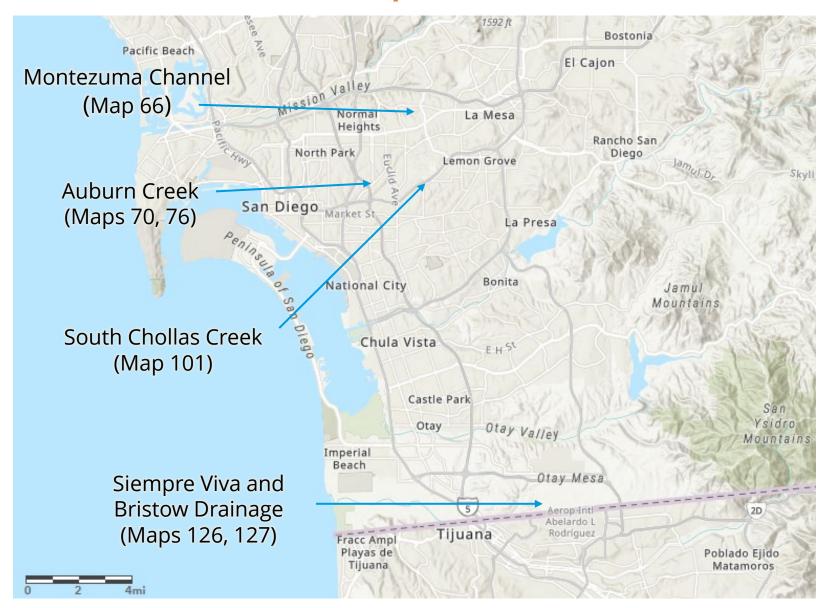
Master Storm Water System Maintenance Program (MMP)

- Requested and Approved by Regulators
- September 2013-September 2018
- Years in the Making
 - Three Years of Public Outreach and Input
 - Revised to Meet Environmental Concerns
 - Based on Careful Ongoing Evaluations of Conditions






Channel Maintenance Completed 2018-2019



Source: City of San Diego



Montezuma Channel (Map 66)



7



Auburn Creek (Maps 70, 76)



8



South Chollas Creek (Map 101)





BEFORE



AFTER

Source: City of San Diego

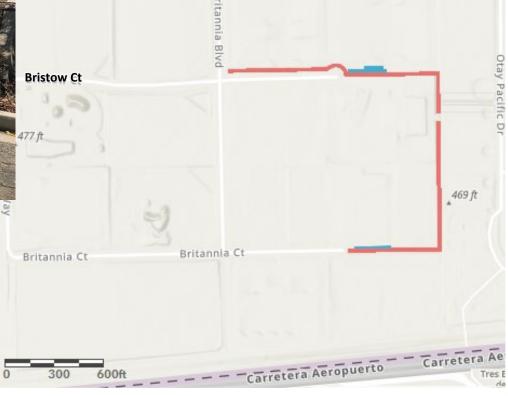
9 sandiego.gov



Siempre Viva and Bristow Drainage (Map 126, 127)



DURING

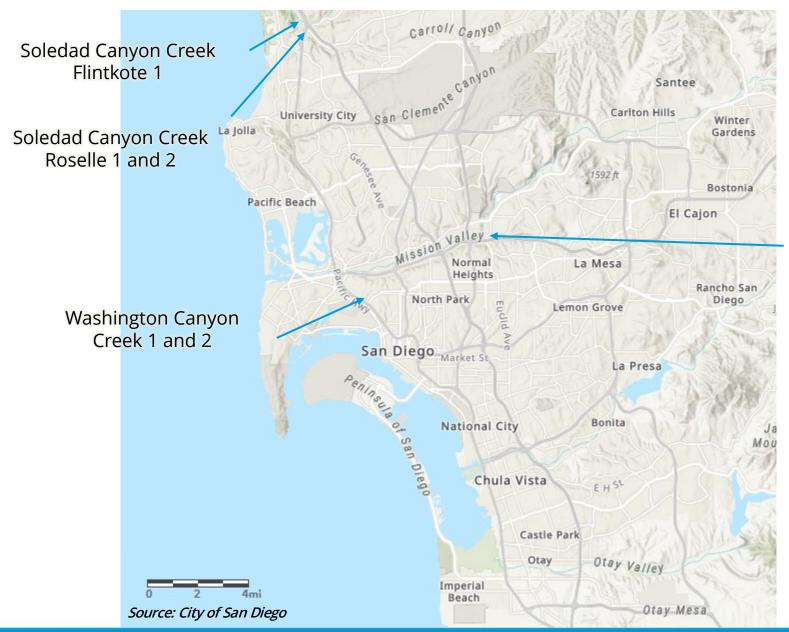


Siempre Viva Rd

Source: City of San Diego



Planned 2020-2021



Alvarado Creek Mission Gorge 3 and 4

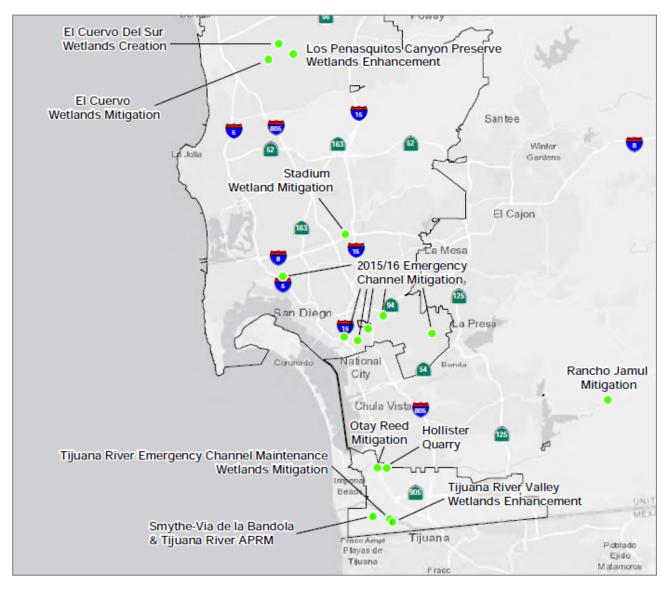
11



Wetland Mitigation



Wetland Mitigation Locations



Highlights

- 55+ acres total planned
- 28+ acres complete
- 12 sites, many more in the preliminary planning phase

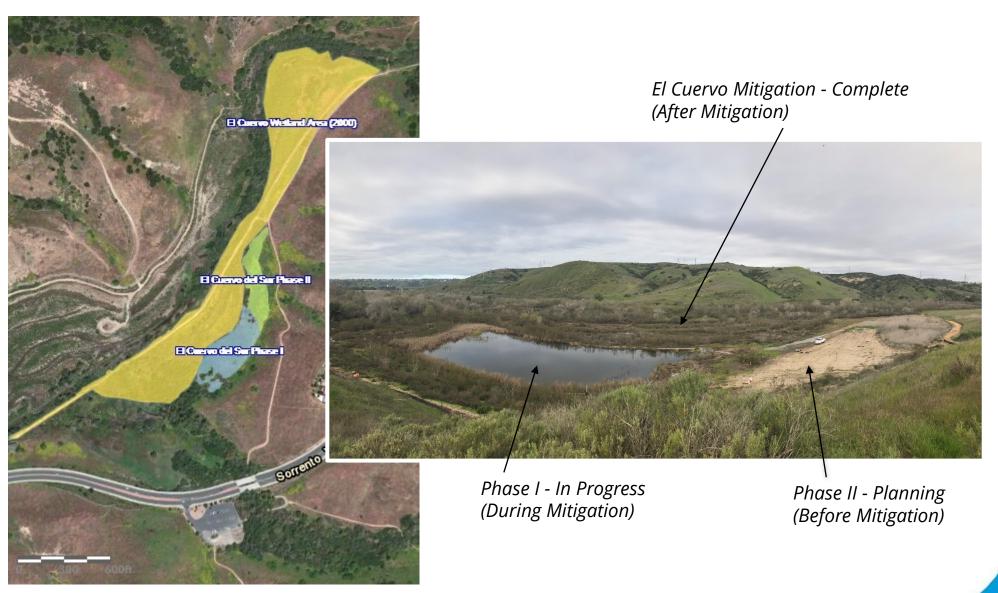


Source: City of San Diego

13 sandiego.gov



El Cuervo (2000), El Cuervo del Sur Phase I & II



Source: City of San Diego

14 sandiego.gov



Los Peñasquitos Enhancement Phase I

In progress



15



Stadium Wetland Mitigation Project

In progress



Source: City of San Diego, Helix EPI



Famosa Slough Mitigation Project

In Progress

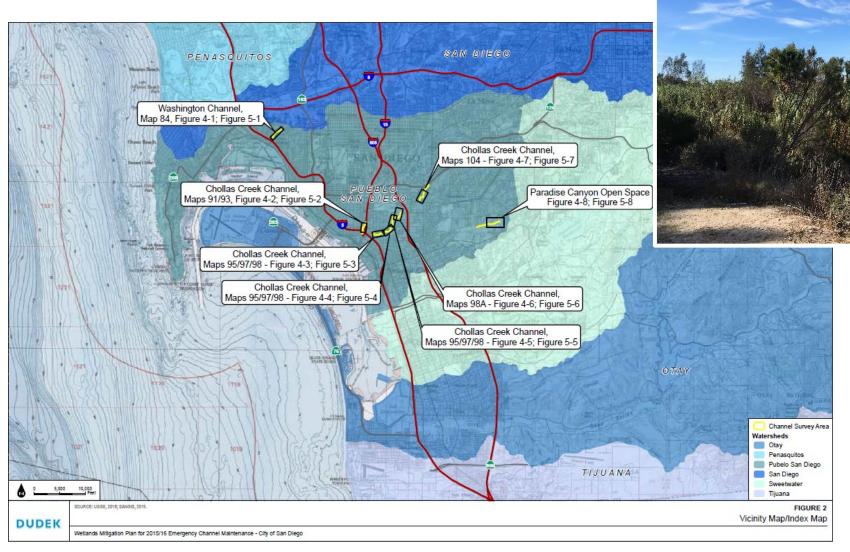


Source: City of San Diego, Dudek



Emergency Channel Maintenance Enhancement Mitigation

Planning



BEFORE

Source: Dudek, City of San Diego



Otay Reed Mitigation Site

Source: City of San Diego

Planning



BEFORE



Hollister Quarry Mitigation Site

Planning



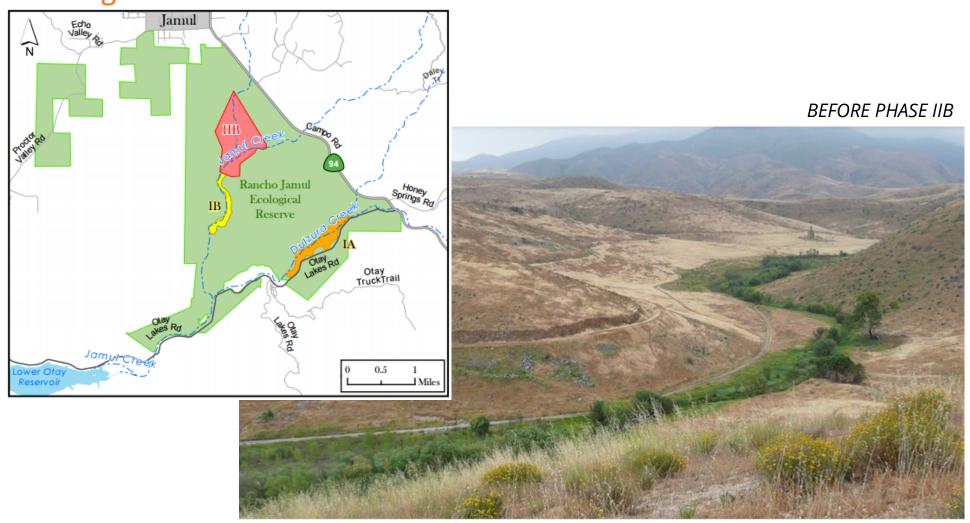
BEFORE

Source: City of San Diego



Rancho Jamul Mitigation Bank

Planning



Source: Wildlands, City of San Diego

21 sandiego.gov



Tijuana River Valley (Complete) & Smythe-Bandola Mitigation (Planning)





Questions?

Master Storm Water System Maintenance Program:

https://www.sandiego.gov/stormwater/services/mswsmp

Storm Water Work Requests:

HOTLINE: 619-235-1000

https://www.sandiego.gov/get-it-done





#trackthequack #waterawarenessmonth #stormwaterchannels