BARRIO LOGAN GATEWAY SIGN

Ready to Submit! Community Meeting January 30, 2013

HISTORY

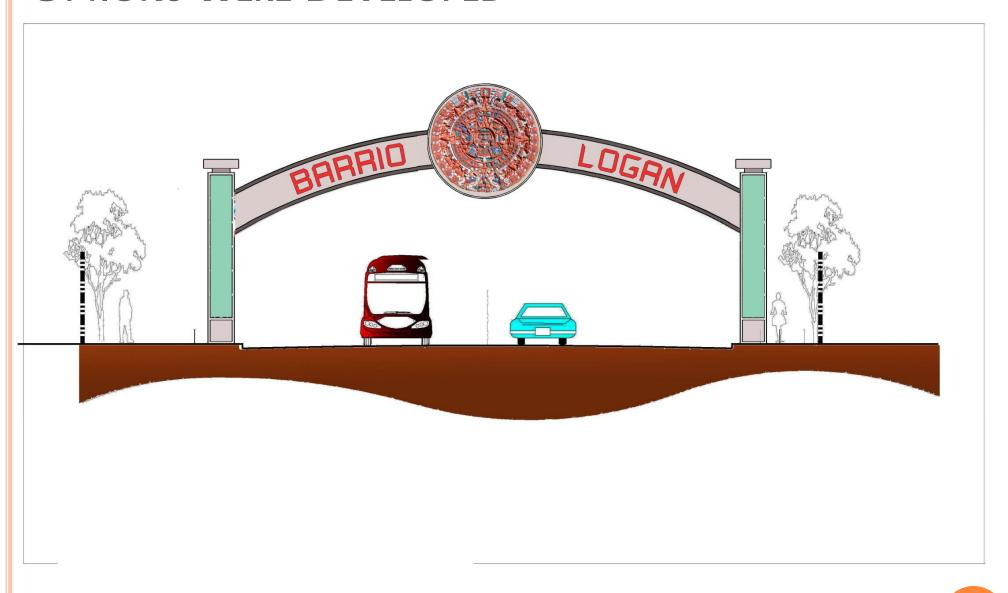
- Transportation Corridor Improvement Funds (TCIF)
- 3 Projects Port Access
 - Bay Marina & Civic Center
 - Almost complete
 - Harbor Dr./Cesar Chavez improvements
 - Extension of left turn pocket to Cesar Chavez
 - Enhanced median
 - Message signs for truck idling
 - Raised median on Cesar Chavez
 - Gateway sign

GATEWAY SIGN DESIGN PROCESS

- Three public meetings
 - August 30
 - October 4
 - November 14
- Small group design meeting
 - November 27
- Maintenance Assessment District
 - January 17
- Purpose receive design input and refine at each meeting

CONCEPT DESIGN PROCESS


OPTIONS WERE DEVELOPED





CESAR E. CHAVEZ PARKWAY - EASTBOUND





CESAR E. CHAVEZ PARKWAY - EASTBOUND





CESAR E. CHAVEZ PARKWAY - EASTBOUND COLUMNS: CERAMIC TILES





CESAR E. CHAVEZ PARKWAY - EASTBOUND






CESAR E. CHAVEZ PARKWAY - EASTBOUND



2 Basic Concepts Were Decided Upon



COLORS ARE IMPORTANT









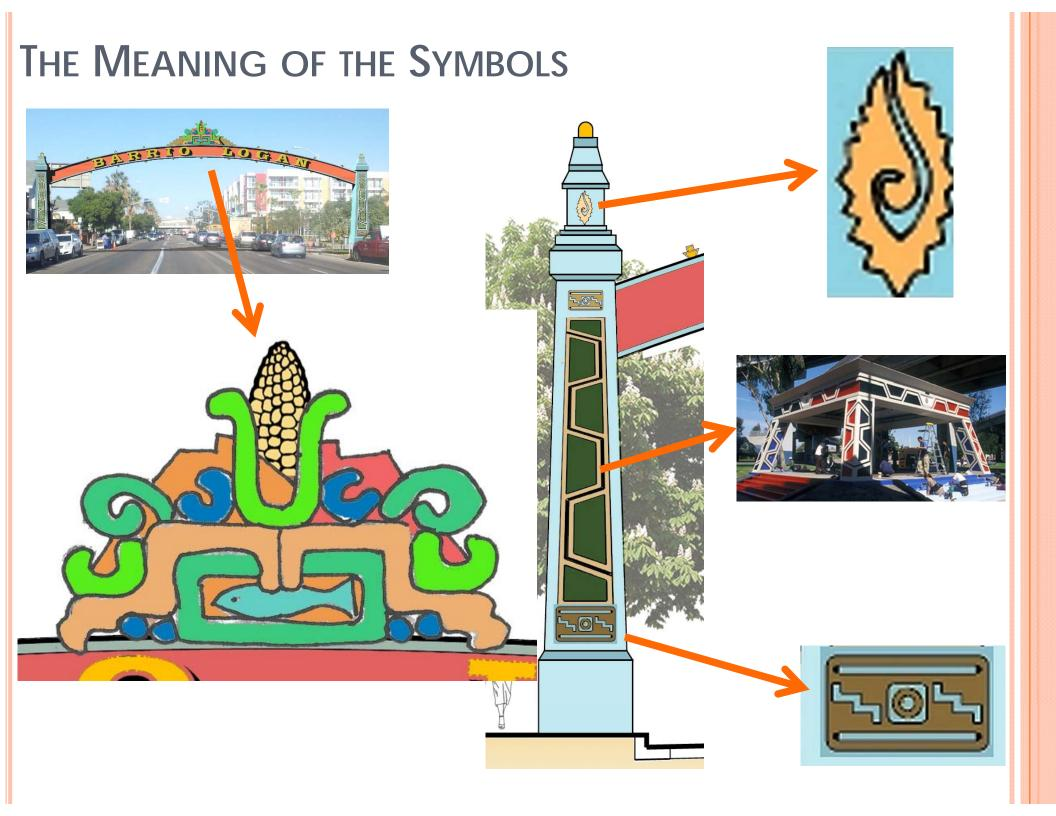







Concept Was Refined

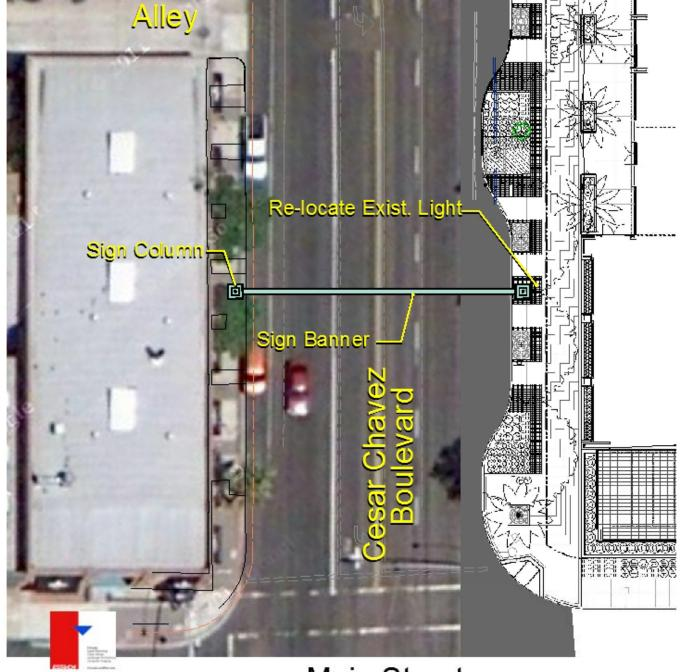


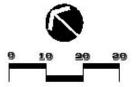


SIGN LOCATION





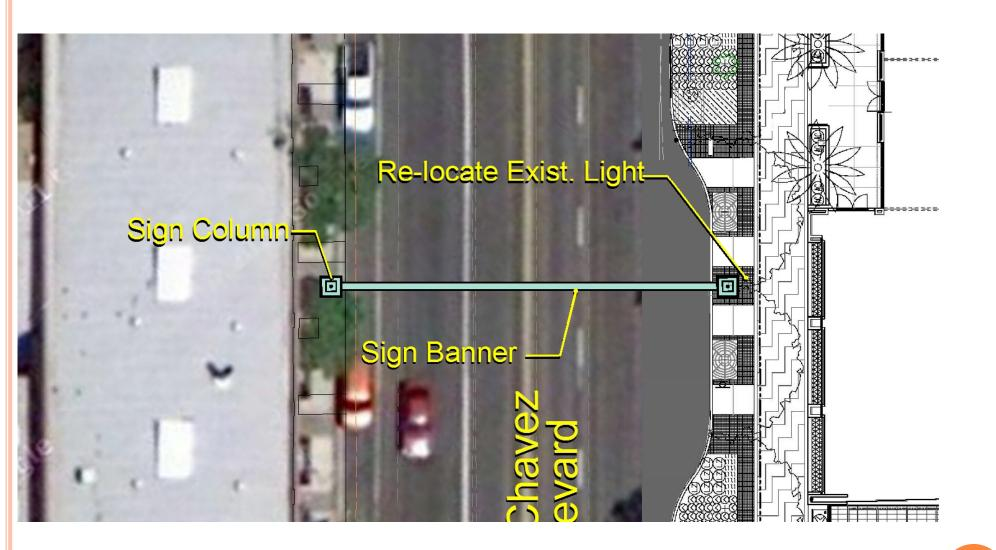




Site Plan

Main Street

Barrio Logan Community Sign



Final Simulation - Looking Northeast



Final Simulation Enlargement - Looking Northeast



NEXT STEPS

- Board of Port Commissioners
 - Presentation and update
 - March 2013 tentative
- Begin construction
 - Late 2013
- Finish Construction
 - Mid to Late 2014

City of San Diego Barrio Logan Community Plan Update

http://www.sandiego.gov/planning/community/cpu/barriologan/index.shtml

FEEDBACK AND WARAP UP