APPENDIX A

CAPITAL IMPROVEMENT PROGRAM (CIP) PROJECTS

C1P NO. 52-458.0 TITLE: GENESEE AVENUE - NOBEL DRIVE TO STATE ROUTE 52 COUNCIL DISTRICT 1 47 COMMUNITY PLAN DEPARTMENT: ENGINEERING & CAPITAL PROJECTS STREETS INITIAL SCHEDULE 90/94/95 230,000 ENGR/CONSTR EXPENDITURE: LAND 3,861,200 REVENUE SOURCE EXPEND/ENCUMB CONT APPROP FY 1997 FY 1998 FY 1999 FY 2000 FY 2001 FY 2002 2,469,200 FBA C 100,000 1,523,600 845,600 1,450,000 TNBOND N 1,450,000 172,000 STATE N 172,000 PD DLC 4,091,200 TOTAL 100,000 845,600 3,145,600

<u>Description</u>: This project provides for widening Genesee Avenue from Nobel Drive to State Route 52 to a modified six-lane major street north of Decoro Street and a modified six-lane primary arterial south of Decoro Street. It includes a right-turn lane, eastbound to southbound, at the Genesee Avenue/Nobel Drive intersection, additional right and left turn lanes, including a traffic signal at State Route 52 interchange, and Class II bicycle lanes. See project #A in the North University City Public Facilities Financing Plan.

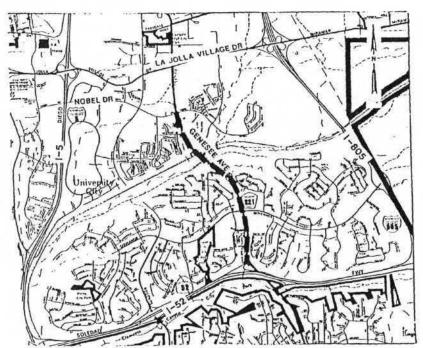
Justification: This project is needed to increase the capacity of this facility.

<u>Scheduling</u>: Preliminary design was scheduled in FY 1992. Final design and land acquisition were scheduled to begin in FY 1994. Construction is scheduled to begin in FY 1998. This schedule is contingent upon the rate of development and fees collected in the community.


<u>Relationship to General and Community Plans</u>: This project is consistent with the University Community Plan, and is in conformance with the *City's Progress Guide and General Plan*.

Operating Budget Effect: The operating budget effect is estimated to be minimal.

CIP No. 52-458.0



TITLE: REGENTS ROAD BRIDGE DEPARTMENT: ENGINEERING & CAPITAL PROJECTS STREETS EXPENDITURE: LAND 50,000 ENGR/CONSTR 16,085,000 REVENUE SOURCE EXPEND/ENCUMB CONT APPROP FY 1997 FY 1998 COUNCIL DISTRICT 1 COMMUNITY PLAN 47 INITIAL SCHEDULE 87/91/--



<u>Description</u>: This project provides for a 925-foot long bridge spanning the AT&SF Railroad and a portion of the flood plain. This project includes Class II bike lanes.

CIP NO. 53-044.0

<u>Justification</u>: This project will complete Regents Road and provide a continuous access to the northern City communities. This project is included in the Council-approved North University City Financing Plan and Facilities Benefit Assessment Plan as project #NUC-18.

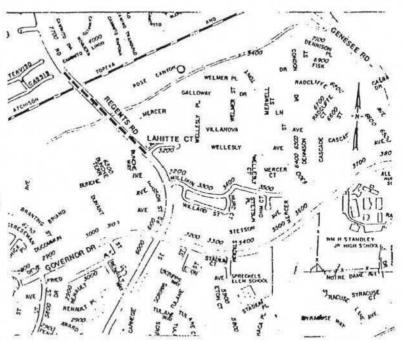
<u>Scheduling</u>: Preliminary design was scheduled in FY 1992. Environmental assessment was scheduled in FY 1994. Design is scheduled in FY 1997 and FY 2001. Land acquisition is scheduled in FY 1999. Construction is scheduled in FY 2003. This schedule is contingent upon the rate of development and fees collected in the community.

<u>Relationship to General and Community Plans</u>: This project is consistent with the University Community Plan, and is in conformance with the *City's Progress Guide and General Plan*.

Operating Budget Effect: The operating budget effect is estimated to be minimal.

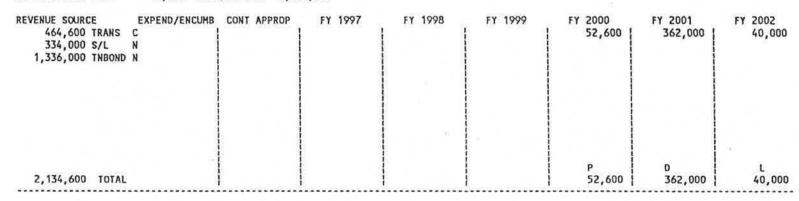
CIP No. 53-044.0

A-3



CIP NO. 52-302.0 TITLE: REGENTS RD - AT&SF RAILROAD BRIDGE TO 100 FEET NORTH OF LAHITTE

DEPARTMENT: ENGINEERING & CAPITAL PROJECTS STREETS EXPENDITURE: LAND 40,000 ENGR/CONSTR 2,094,600 COUNCIL DISTRICT 1 COMMUNITY PLAN 47 INITIAL SCHEDULE 83/86/--



Description: This project provides for construction of Regents Road from AT&SF Railroad Bridge to 100 feet north of Lahitte Court as a four-lane major street with Class II bicycle lanes. See project #12 in the North University City Public Facilities Financing Plan.

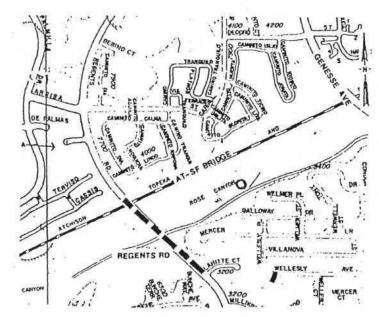
Justification: Widening Regents Road at this location will enhance traffic flow.


<u>Scheduling</u>: Preliminary design was scheduled to begin in FY 1993 and is scheduled again in FY 2000. Design is scheduled to begin in FY 2001. Land acquisition is scheduled in FY 2002. Construction is scheduled in FY 2003.

<u>Relationship to General and Community Plans</u>: This project is consistent with the University Community Plan, and is in conformance with the *City's Progress Guide and General Plan*.

Operating Budget Effect: The operating budget effect is estimated to be minimal.

CIP No. 52-302.0





Description: This project provides for widening Regents Road from 100 feet north of Lahitte Court to Governor Drive. The project will widen the existing half-width street to a four-lane major street with Class II bicycle lanes. See project #14 in the North University City Public Facilities Financing Plan.

Justification: Widening Regents Road at this location will enhance traffic flow.

<u>Scheduling</u>: Preliminary design was scheduled to begin in FY 1993, and is scheduled again in FY 2000. Design is scheduled in FY 2001. Construction is scheduled in FY 2003.

Relationship to General and Community Plans: This project is consistent with the University Community Plan, and is in conformance with the City's Progress Guide and General Plan.

Operating Budget Effect: The operating budget effect is estimated to be minimal.

CIP No. 52-303.0

A-5

