





Introduction

Purpose

- Formalize uses and activities already occurring on the Island.
- Address water quality, erosion, and sensitive natural resources
- Enhance shoreline access
- Reduce the amount of planned parkland and increase additional regional recreation opportunities





sandiego.gov

Illustration of the Adopted Concept Plan

SD







SD) Fiesta Is crowner	ption A	
Southwest Subarea	Option A	Option B
Coastal Landscape - Fenced Off Leash Area	85 acres	92 acres
Least Tern Habitat	Yes	Yes
Active Recreation (Parkland)	Dog Activity Park (6 acres)	Dog Park for small dogs
	Southwest Park (4 acres)	(3 acres)
ence Proposed Eelgrass Expansion	Yes	Yes
og A Beach	Yes	Yes
Road extension	Yes	No
Parking	2 locations	2 locations
ADA Shore Access in	Yes	No
Southwest Subarea		
Playground	Yes	No
Pedestrian and Bicycle Bridges	Yes	No ich
Personal Water Craft Storage	Yes	No
and Parking		
Restroom	Yes - 2	No
Multi-Use Path	Yes – along the loop road and southern roadway and beach	Yes – along the loop road





Fiesta Island Amendment

Land Use Element

- Overall description of Fiesta Island and detailed description of subareas (Options A & B)
- Active recreation expanded sand-oriented uses
- Shoreline treatment removal of dredging along western shoreline







Overview of Master Plan Amendment

sandiego.gov



Fiesta Island Amendment

Water Use Element

- Personalized water craft (PWC) trailer parking
- Beach launching/parking
- Supervised and/or beach swimming areas





Overview of Master Plan Amendment

andiego.gov



Fiesta Island Amendment

Environment Element





- Wetland restoration and upland habitat expansion
 - North & Southeast subareas
- Preservation of Least Tern areas
 - North subarea & Stony Point
- Revised Eelgrass enhancement
- Water quality
 - Drainage towards the inward of the Island
 - Controlled hydraulic connections at causeway

Overview of Master Plan Amendment

sandiego.gov



Fiesta Island Amendment

South Shores and Fiesta Island Element

- Detailed description of uses by subarea (type/intensity/location)
- Detailed recommendations:
 - Circulation: causeway, roadway, trails
 - Supervised swimming beach
 - Large group picnic facilities
 - Beachfront parking
 - Sand recreation
 - Primitive camping
 - Signage and entryway monumentation
 - Dog off-leash areas

Overview of Master Plan Amendment

sandiego.gov



Fiesta Island Amendment

Off Leash Dog Area

San Diego City Council Resolution No. 291472 (Apr. 12, 1999)

• Identifies Fiesta Island as a leash-free area for dogs pending future public hearings for design and initial development of Fiesta Island.

Municipal Code § 63.20.12(d) (O-19008, Nov. 19 2001)

• "Legally licensed dogs shall be allowed to go unleashed in Fiesta Island in Mission Bay Park"

The Fiesta Island Amendment does not include an amendment to Municipal Code Chapter 6 related to unleashed dog area regulations. An evaluation of current regulations may occur during development of general development plans within Fiesta Island.

sandiego.gov



5D Fiesta Island Amendment

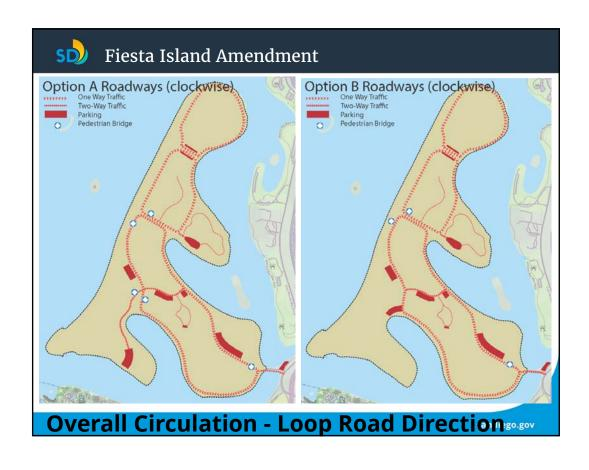
Access and Circulation

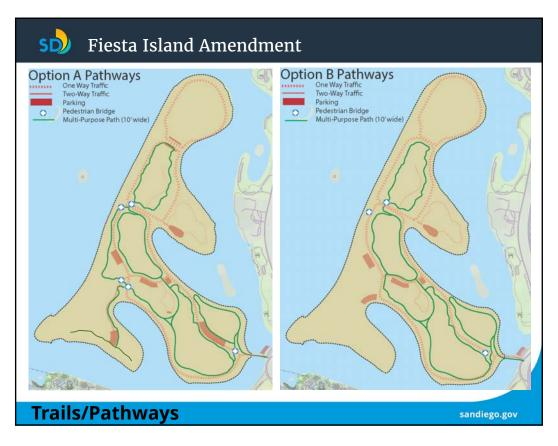
- Proposed Roadway direction
- Roundabout
- Trails/Pathways-Bike & ped safety/access improvements
- Parking

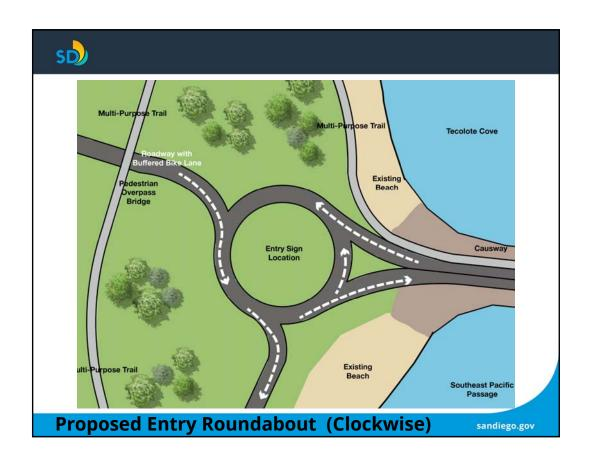


Overview of Master Plan Amendment

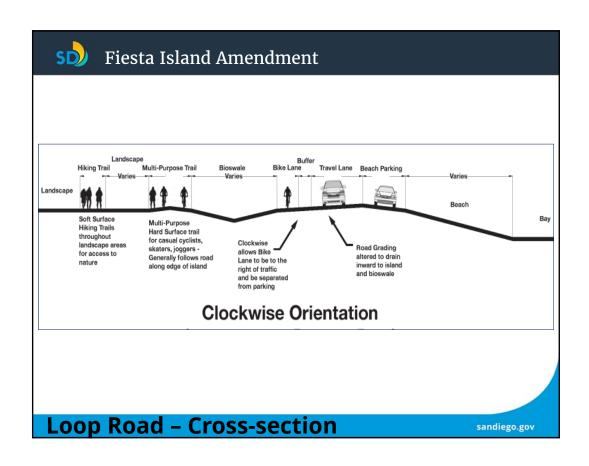
sandiego.gov















January Recommendations

1/8/2019 Mission Bay Park Committee

Action: (6-0-1) Adopt Option B, retain launch for paddlers until a viable option for paddlers is designated and if not, leave paddlers at current location.

1/17/2019 Wetlands Advisory Board

The Board heard the item however they were unable to take action due to a lack of a quorum. They discussed having the item return in March.

sandiego.gov

Planning Department

Staff is asking for the Park and Recreation Board to recommend approval of either Option A or Option B of the Fiesta Island Amendment to the City Council.



