

Date of Notice: December 18, 2023

NOTICE OF RIGHT TO APPEAL ENVIRONMENTAL DETERMINATION

SPECIAL EVENTS DEPARTMENT

PROJECT NAME: Special Event Permit - San Diego Resolution Run 5K, 10K & Half Marathon
 COMMUNITY PLAN AREA: Mission Bay Park
 COUNCIL DISTRICT: 2
 LOCATION: Fiesta Island and Tecolote Shores South

PROJECT DESCRIPTION: Special Event Permit for the San Diego Resolution Run 5K, 10K & Half Marathon event that would occur on January 13, 2024. The event would include the routes (see attached maps & tables), vendors, food, a stage, music, entertainment, sound amplification, generators, onsite food preparation, tables, chairs, canopies, portable restrooms, and fencing and/or barriers. Noise associated with the event activities and set-up/dismantling would occur on January 12, 2024, from 10 AM to January 13, 2024, at 1 PM. Set-up would occur on January 12, 2024, from 10 AM to 6 PM, the event would occur on January 13, 2024, from 4 AM to 11:30 AM and dismantling would occur from 11:30 AM to 1 PM.

Road closures associated with the event would occur and would occur on January 13, 2024, and would include:

Fiesta Island from entrance to entrance from 5 AM through 9:30 AM,

De Anza Cove Road (southbound) from the cul-de-sac to North Mission Bay Drive from 7 AM to 10 AM, East Mission Bay Drive between Sea World Drive and Parking Lot south of San Diego Mission Bay Resort (lot stays open) from 5 AM until 9:30 AM,

North Mission Bay Dr (eastbound) from Mike Gotch Memorial Bridge to West Entrance to De Anza Cove Lot East from 7 AM to 10 AM, Parking lot south of Tecolote Shores (adjacent to new park construction) from 4 AM to 11 AM.

ENTITY CONSIDERING PROJECT APPROVAL: City of San Diego

ENVIRONMENTAL DETERMINATION: Categorically exempt from CEQA pursuant to State CEQA Guidelines Section 15301 (Existing Facilities); Section 15304 (Minor Alterations to Land); Section 15311 (Accessory Structures).

ENTITY MAKING ENVIRONMENTAL DETERMINATION: City of San Diego Mayor-Appointed Designee

STATEMENT SUPPORTING REASON FOR ENVIRONMENTAL DETERMINATION: The City of San Diego conducted an environmental review that determined the project would not have the potential for

causing a significant effect on the environment pursuant to State CEQA Guidelines Section(s): Section 15301 (Existing Facilities) which allows for the operation, repair, maintenance, permitting, leasing, licensing or minor alterations of existing public or private structures or facilities involving negligible or no expansion of use; Section 15304 (Minor Alterations to Land) which allows for minor, temporary use of land that has negligible or no permanent effects on the environment; Section 15311 (Accessory Structures) which allows for construction, or placement of minor structures accessory to existing commercial, industrial, or institutional facilities, including, but not limited to, temporary use items in publicly owned facilities or other facilities designated for public use; and where the exceptions listed in CEQA Guidelines Section 15300.2 would not apply in that no cumulative impacts were identified; no significant effects on the environment were identified; the project is not adjacent to a scenic highway; no historical resources would be affected by the action; and the project was not identified on a list of hazardous waste sites pursuant to Section 65962.5 of the Government Code.

CITY CONTACT:	McKinna Dartez Chrismer
MAILING ADDRESS:	1200 Third Avenue, Suite 1326, MS 56A
	San Diego, CA 92101
PHONE NUMBER/ EMAIL ADDRESS:	(619) 685-1336/ <u>mdartez@sandiego.gov</u>

On December 18, 2023, the City of San Diego made the above-referenced environmental determination pursuant to the California Environmental Quality Act (CEQA). This determination is appealable to the City Council. If you have any questions about this determination, contact the City Contact listed above.

Applications to appeal CEQA determination to the City Council must be filed with the Office of the Clerk within 10 business days from the date of the posting of this Notice (**January 3, 2023**). Appeals to the City Clerk must be filed via email or in-person as follows:

1. <u>Appeals filed via E-mail</u>: The Environmental Determination Appeal Application Form <u>DS-3031</u> can be obtained at:

https://www.sandiego.gov/sites/default/files/legacy/developmentservices/pdf/industry/forms/ds 3031.pdf. Send the completed appeal form (including grounds for appeal and supporting documentation in pdf format) by email to <u>Hearings1@sandiego.gov</u> by 5:00p.m. on the last day of the appeal period; your email appeal will be acknowledged within 24 business hours. You must separately mail the appeal fee by check payable to the City Treasurer to: City Clerk/Appeal, MS 2A, 202 C Street, San Diego, CA 92101. The appeal filing fee must be United States Postal Service (USPS) postmarked) before or on the final date of the appeal.

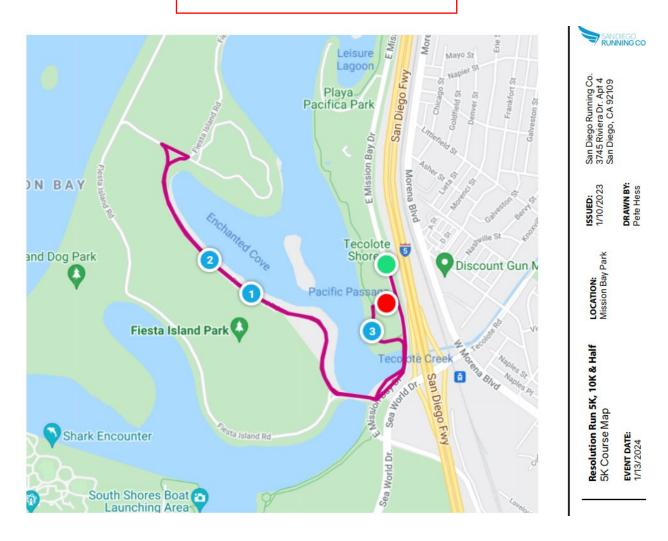
2. <u>Appeals filed In-Person:</u> The Environmental Determination Appeal Application Form <u>DS-3031</u> can be obtained at:

https://www.sandiego.gov/sites/default/files/legacy/developmentservices/pdf/industry/forms/ds 3031.pdf. Bring the fully completed appeal application DS-3031 (including grounds for appeal and supporting documentation) to the City Administration Building— Public Information Counter (Open 8:00am to 5:00pm Monday through Friday excluding City approved holidays), 1st Floor Lobby, located at 202 C Street, San Diego, CA 92101, by 5:00pm on the last day of the appeal period. The completed appeal form shall include the required appeal fee, with a check payable to: City Treasurer.

The appeal application can also be obtained from the City Clerk, 202 'C' Street, 1st Floor Lobby, San

Diego, CA 92101. This information will be made available in alternative formats upon request.

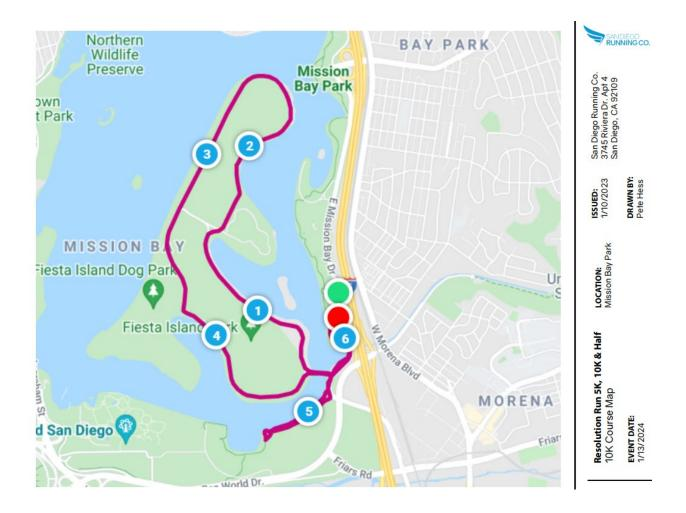
POSTED ON THE CITY'S CEQA WEBSITE POSTED: <u>December 18, 2023</u> REMOVED:_____ POSTED: <u>McKinna Dartez Chrismer</u>



SAN DIEGO RUNNING	со

ing Co.	Apt 4	92109
jo Runni	-	Jo, CA 9
an Dieg	745 Rivi	an Dieç

Resolution Run			Distance	5K	
Saturday, January 13, 2024			Race Start	7:30:00	
			Lead Pace	0:05:24	
			Last Pace	0:27:32	
			Wave Time	0:05:00	
	Part of Road Runners Use	Runner Direction	Mile Mark	Lead Time	Last Time
Start on E Mission Bay Drive	Full Road	South	0.1	7:30:32	7:37:45
RIGHT turn onto Fiesta Island Rd.	Westbound lane	West	0.4	7:32:10	7:46:01
STAY RIGHT on Fiesta Island Rd.	Counterclock wise loop staying on the right	Northwest	0.6	7:33:14	7:51:31
Fiesta Island Rd.	Counterclock wise loop staying on the right	Northwest	1	7:35:24	8:02:32
VEER RIGHT Fiesta Island Rd. fork	Full Road	Northeast	1.4	7:37:34	8:13:33
LEFT TURN on Fiesta Island Rd.	Full Road	West	1.5	7:38:06	8:16:18
LEFT TURN on Fiesta Island Rd.	Full Road	Southeast	1.6	7:38:38	8:19:03
STAY RIGHT Fiesta Island Rd. fork	Clockwise loop staying on the right	Southeast	1.7	7:39:11	8:21:48
Fiesta Island Rd.	Clockwise loop staying on the right	Southeast	2	7:40:48	8:30:04
LEFT TURN onto Mission Bay sidewalk	Sidewalk	North	2.7	7:44:35	8:49:20
Mission Bay sidewalk	Sidewalk	North	3	7:46:12	8:57:36
Right Turn to FINISH	Grass Field at Tecolote Shores South	East	3.1	7:46:44	9:00:21



Resolution Run			Distance	10K	
Saturday, January 13, 2024			Race Start	7:15:00	
			Lead Pace	0:05:00	
			Last Pace	0:20:00	
			Wave Time	0:05:00	
	Part of Road Runners Use	Runner Direction	Mile Mark	Lead Time	Last Time
Start on E Mission Bay Drive	Full Road	South	0.1	7:15:30	7:22:00
RIGHT turn onto Fiesta Island Rd.	Westbound lane	West	0.4	7:17:00	7:28:00
STAY RIGHT on Fiesta Island Rd.	Counterclock wise loop full road	Northwest	0.5	7:17:30	7:30:00
Fiesta Island Rd.	Counterclock wise loop full road	Northwest	1	7:20:00	7:40:00
VEER RIGHT Fiesta Island Rd. fork	Full Road	Northeast	1.4	7:22:00	7:48:00
Fiesta Island Rd.	Counterclock wise loop full road	Northeast	2	7:25:00	8:00:00
Fiesta Island Rd.	Counterclock wise loop full road	South	3	7:30:00	8:20:00
Fiesta Island Rd.	Counterclock wise loop full road	Southeast	4	7:35:00	8:40:00
VEER RIGHT Fiesta Island Rd. fork to exit island	Eastbound lande	East	4.6	7:38:00	8:52:00
RIGHT TURN onto Sidewalk	Sidewalk	South	4.8	7:39:00	8:56:00
VEER RIGHT to go on lower sidewalk	Sidewalk	Southwest	4.9	7:39:30	8:58:00
Mission Bay Sidewalk	Sidewalk	Southwest	5	7:40:00	9:00:00
Stay right at roundabout around gazebo	Counterclock wise loop		5.2	7:41:00	9:04:00
LEFT TURN onto upper sidewalk	Upper sidewalk	East	5.3	7:41:30	9:06:00
LEFT TURN to stay on sidewalk at E Mission Bay Dr.	Sidewalk	North	5.7	7:43:30	9:14:00
CROSS Fiesta Island Rd.	Sidewalk to Sidewalk	North	5.9	7:44:30	9:18:00
Mission Bay Sidewalk	Sidewalk	Northwest	6	7:45:00	9:20:00
Right Turn to FINISH	Grass Field at Tecolote Shores South	East	6.2	7:46:00	9:24:00

 Resolution Run 5K, 10K & Half
 LOCATION:
 ISSUED:
 San Diego Running Co.

 10K Pace Chart & Turn by Turn
 Mission Bay Park
 1/10/2023
 3745 Riviera Dr. Apt 4

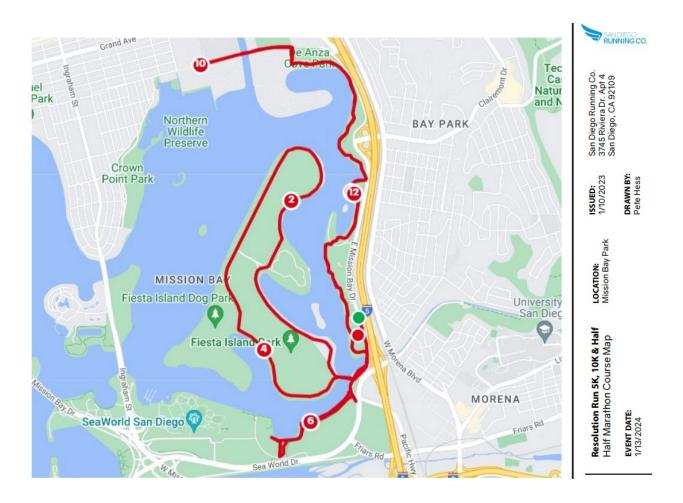
 10K Pace Chart & Turn by Turn
 Mission Bay Park
 1/10/2023
 3745 Riviera Dr. Apt 4

 Event Parts

 DRAWN BY:

 1/13/2024

SAN DIEGO RUNNING CO.



Resolution Run			Distance	HALF		SAN DIEG
Saturday, January 13, 2024			Race Start	7:15:00		RUNNIN
			Lead Pace	0:05:20		
			Last Pace	0:16:00		
			Wave Time	0:05:00		O T O
						O t O
	Part of Road Runners Use	Runner Direction	Mile Mark	Lead Time	Last Time	San Diego Running Co. 3745 Riviera Dr. Apt 4 San Diego, CA 92109
Start on E Mission Bay Drive	Full Road	South	0.1	7:15:32	7:21:36	A D I
RIGHT turn onto Fiesta Island Rd.	Westbound lane	West	0.4	7:17:08	7:26:24	N R O
STAY RIGHT on Fiesta Island Rd.	Counterclock wise loop full road	Northwest	0.5	7:17:40	7:28:00	g je
Fiesta Island Rd.	Counterclock wise loop full road	Northwest	1	7:20:20	7:36:00	Sie Riv
VEER RIGHT Fiesta Island Rd. fork	Full Road	Northeast	1.4	7:22:28	7:42:24	- 1
Fiesta Island Rd.	Counterclock wise loop full road	Northeast	2	7:25:40	7:52:00	Sa 32
Fiesta Island Rd.	Counterclock wise loop full road	South	3	7:31:00	8:08:00	
Fiesta Island Rd.	Counterclock wise loop full road	Southeast	4	7:36:20	8:24:00	
VEER RIGHT Fiesta Island Rd. fork to exit island	Eastbound lande	East	4.6	7:39:32	8:33:36	1/10/2023
RIGHT TURN onto Sidewalk	Sidewalk	South	4.8	7:40:36	8:36:48	IV10/2023
VEER RIGHT to go on lower sidewalk	Sidewalk	Southwest	4.9	7:41:08	8:38:24	3 8
Mission Bay Sidewalk	Sidewalk	Southwest	5	7:41:40	8:40:00	S ≥ 8
Stay right at roundabout around gazebo	Counterclock wise loop	C TARGER	5.2	7:42:44	8:43:12	
U-Turn from Sidewalk to Road at South Shores Lot	Curb Lane South Shores Parking Lot	Southeast	5.5	7:44:20	8:48:00	
LEFT TURN from South Shores Lot to Sidewalk	Sidewalk	North	5.7	7:45:24	8:51:12	×
RIGHT TURN when sidewalks meet	Sidewalk	East	5.8	7:45:56	8:52:48	L OCATION: Mission Bay Park
VEER RIGHT at Sidewalk fork	Sidewalk	Northeast	5.9	7:46:28	8:54:24	
Mission Bay Sidewalk	Sidewalk	Northeast	6	7:47:00	8:56:00	ää
LEFT TURN to stay on sidewalk at E Mission Bay Dr.	Sidewalk	North	6.3	7:48:36	9:00:48	2 2
CROSS Fiesta Island Rd.	Sidewalk to Sidewalk	North	6.4	7:49:08	9:02:24	Si S
Mission Bay Sidewalk	Sidewalk	North	7	7:52:20	9:12:00	LOCATION: Mission Ba
CROSS parking lot access road north of hotel	Sidewalk to Sidewalk	North	7.5	7:55:00	9:20:00	
Mission Bay Sidewalk	Sidewalk	North	8	7:57:40	9:28:00	
CROSS boat ramp off Mission Bay Dr.	Sidewalk to Sidewalk	North	8.6	8:00:52	9:37:36	
Mission Bay Sidewalk	Sidewalk	North	9	8:03:00	9:44:00	i an i i
VEER LEFT onto De Anza Cove Dr. round about	Sidewalk to Road	North	9.2	8:04:04	9:47:12	L I ≥ ≥
STRAIGHT on De Anza Cove Dr.	Single Lane of Road	Northwest	9.3	8:04:36	9:48:48	84
LEFT TURN on N Mission Bay Dr.	Single Lane of Road	North	9.4	8:05:08	9:50:24	ð 5
U-TURN just before Pacific Beach Dr.	Sidewalk	North	9.9	8:07:48	9:58:24	5 ⊢
Mission Bay Sidewalk on Bridge	Sidewalk	South	10	8:08:20	10:00:00	K ∞ 5
STRAIGHT on N Mission Bay Dr.	Single Lane of Road	South	10.5	8:11:00	10:08:00	Resolution Run 5K, 10K & Haif Half Pace Chart & Turn by Turn EVENT DATE:
U-TURN on N Mission Bay Dr.	Single Lane of Road	North	10.6	8:11:32	10:09:36	B Z Z
LEFT TURN on De Anza Cove Dr.	Single Lane of Road	West	10.7	8:12:04	10:11:12	i e o iii
VEER LEFT at round about	Single Lane of Road to Sidewalk	South	10.8		10:12:48	A get I
Mission Bay Sidewalk	Sidewalk	South	11	8:13:40	10:16:00	Resolution Half Pace (
CROSS boat ramp off Mission Bay Dr.	Sidewalk to Sidewalk	South	11.3	8:15:16	10:20:48	s ≓ s
Mission Bay Sidewalk	Sidewalk	South	12	8:19:00	10:32:00	
CROSS parking lot access road north of hotel	Sidewalk to Sidewalk	South	12.7	8:22:44	10:43:12	
Mission Bay Sidewalk	Sidewalk	South	13	8:24:20	10:48:00	
LEFT TURN to FINISH	Grass Field at Tecolote Shores South	East	13.1	8:24:52	10:49:36	