





# **Purpose**

To guide future growth and development into a sustainable citywide development pattern, while maintaining or enhancing the quality of life in our communities.

#### Introduction

The Land Use and Community Planning Element (Land Use Element) provides policies to guide the City of San Diego's growth and implement the City of Villages strategy within the context of San Diego's community planning program. -The Land Use Element addresses land use issues that apply to the Gcity as a whole.- The community planning program is the mechanism to refine citywide policies, designate land uses, and

make additional site-specific recommendations as needed. The Land Use Element establishes the structure to respect the diversity of each community and includes policy direction to govern the preparation of community plans. The element also provides policy direction in areas including zoning and policy consistency, the plan amendment process, coastal planning, airportland use planning, annexation policies, balanced communities, equitable development, and environmental justice.





#### Land Use - Present and Planned

Parks, open space, and recreation areas comprise nearly 28 percent of the existing land uses in the <u>Grity.</u> Residential acreage forms the next largest use of land, at nearly 2425 percent of. A full breakdown of existing land use distribution across the total City acreage. Tables is shown in Table LU-1, <u>Existing Land Uses</u>, and.

<u>Table</u> LU-2, <u>'Adopted Community Plan Land Uses, summarize Uses'</u>, summarizes the <u>Goity's</u> acreage distribution in terms of <u>existing uses and planned land use designations</u> as they are grouped into seven General Plan land use categories <u>(see also Section B)</u>. Existing uses



represent those uses as they are currently developed throughout the <code>Gity</code>. Planned land uses are the recommended land use designations as identified in the adopted community plans. It should be noted that existing uses may not always match the planned land use designations for certain sites as specified in the adopted community plans. For example, a site may have <a href="agriculturalcommercial">agriculturalcommercial</a> uses on it while the planned land use designation calls for <a href="multiple use, including">multiple use, including</a> residential <a href="use, in the future">use, in the future</a>. Existing uses may be located on sites with planned land use designations that allow other types of uses that have not yet been implemented in accordance with the adopted community plans.

#### **TABLE Table** LU-1 - Existing Land Uses (May 2006 as of 2023)

General Plan Land Use Category	Existing Uses		
General Plan Land Ose Category	Acres	% of Total	
Agriculture	<del>6,055</del> <b>4,45</b> 8	2.8	
Commercial Employment, Retail, and Services <sup>2</sup>	<del>7,887<u></u>8,485</del>	<del>3.6</del> <b>4</b>	
Industrial Employment	8, <del>928</del> <u>547</u>	4 <del>.1</del>	
Institutional, Public and Semi-Public Facilities 1	37, <del>103</del> 704	<del>16.9</del> 17	
Multiple Use_2			
Park, Open Space and Recreation <sup>23</sup>	60,654 <u>62,075</u>	<del>27.6</del> 28	
Residential	<del>52,389</del> <b>54,028</b>	<del>23.9</del> <b>25</b>	
Roads / Freeways / Transportation Facilities 34	<del>31,291</del> <b>33,045</b>	<del>14.3</del> 15	
Water Bodies 34	6,932	3 <del>.2</del>	
Vacant <sup>3.4</sup>	<del>8,002</del> <b>3,966</b>	<del>3.6</del> 2	
Total	219,241	100 <del>.0</del>	

- 1 This land use category includes 26,547 of existing acres of military use.
- 22 Multiple Use is a General Plan land use category; however, SANDAG existing land use data identifies most mixed-use areas based on their prominent non-residential use such as office or commercial, even when residential exists on-site. Therefore, Multiple Use information is not complete for existing land uses.
- 3 This land use category includes 2,578 acres of water bodies that are recreational areas and located within park and open space areas.
- 34 Not a General Plan land use category, however, it is included to provide an accurate account for total acreage in the Ccity. Water bodies identified here are not for recreational purposes. Includes vacant undevelopable and potentially developable land.

Source: San Diego Association of Government's (SANDAG's) Regional Land Use Database, April 2023



## TABLETable LU-2 -Adopted Community Plan Land Uses (May 2006)

General Plan Land Use Category	Existing Ad	ExistingAdopted Uses		
General Plan Land Ose Category	Acres	% of Total		
Agriculture	3, <del>809</del> 775	<u> 1.72</u>		
Commercial Employment, Retail, and Services	<del>5,475</del> <b>4,933</b>	2.5		
Industrial Employment	<del>12,278</del> <b>10,818</b>	<del>5.6</del>		
Institutional, Public and Semi-Public Facilities <sup>1</sup>	37, <del>184<u>116</u></del>	17 <del>.0</del>		
Multiple Use	4,534 <b>5,520</b>	<del>2.1</del> 3		
Park, Open Space and Recreation <sup>2</sup>	<del>62,692</del> <b>64,298</b>	<del>28.6</del> 29		
Residential	55,842 <b>56,457</b>	<u>25.5</u> 26		
Roads / Freeways / Transportation Facilities <sup>3</sup>	<del>30,495</del> <b>29,392</b>	13 <del>.9</del>		
Water Bodies <sup>3</sup>	6,932	<del>3.2</del>		
Vacant <sup>3</sup>	_	_		
Total	219,241	100 <mark>.0</mark>		

<sup>1</sup> This land use category includes 26,547 of existing acres of military use.

Source: SANDAG's Regional Land Use Database

<sup>2</sup> This land use category includes 2,578 acres of water bodies that are recreational areas and located within park and open space areas.

Not a General Plan land use category, however, it is included to provide an accurate account for total acreage in the <code>Gc</code>ity. Water bodies identified here are not for recreational purposes.



<u>Below are trends related to</u> the <u>following land use changes if existing and planned</u> land <u>use designations are implemented uses</u> in <u>accordance with adopted community plans, as shown in Tables LU-1 and LU-2 above, respectively:</u>

- **Agriculture**—which is use designations are currently mostly located in the extreme northern and southern portions of the Ccity, will experience a decline.
- Commercial Employment, Retail, and Services use designations are distributed throughout the central urbanized communities and downtown area. (Additional areas of multiple use development would be anticipated as city to address the commercial related needs of the various community plans are updated and villageplanning areas. This existing use is sometimes built on sites are designated.)
- Industrial use designations are mostly found in the northern and southern portions of the <u>GC</u>ity where research and development, manufacturing, warehouse and distribution facilities have traditionally been established due to availability of large parcels of land and ease of access to major freeway corridors. A small increase in industrial land area would occur upon community plan implementation. More lands are designated as industrial than what is built on the ground. This is likely because some industrial lands including business parks are categorized as commercial and because there is industrial land near the border that has not developed.
- Institutional, Public and Semi-Public Facilities—this category will experience the least amount of use designations do not substantially change, as the majority of lands have been designated for these types of facilities are being. Over time, however, additional uses may be proposed on these sites to help meet community needs for housing, recreation, etc.
- Mixed Use / Multiple Use designations are focused within the central urbanized communities and downtown area. Existing land use data may not fully utilized capture all the mixed-use areas because existing land use data identifies mixed-use areas based on their prominent non-residential use. As community plans are updated and village sites are designated, the Multiple Use designation is expected to expand significantly in terms of total area.
- Residential use designations will increase in area as community plans are updated and sites are identified to accommodate these transition to higher and better uses.
- **Vacant land** that is identified on Table LU-1 is comprised of lands considered to be developable (for example, stand alone parking lots not associated with a specific use), as well as undevelopable vacant land in the Gcity.



# TABLE Table LU-3 Breakdown of Vacant Developable Land in Terms of Existing Community Plan Land Use Designations (May 2006 April 2023)

General Plan Land Use Category Planned Land Uses	Vacant Developable Acres	% of Total
Commercial Employment, Retail, and Services	<del>617</del> 352	<del>9.3</del> 10
Industrial Employment	<del>2,107</del> <b>1,339</b>	<del>31.7</del> <b>37</b>
Institutional, Public and Semi-Public Facilities	<del>702</del> <u>555</u>	<del>10.6</del> 15
Multiple Use	423 <u>628</u>	<del>6.4<u>17</u></del>
Residential	<del>2,788</del> <b>757</b>	4 <del>2.0</del> 21
Total Acres (Vacant Developable)	<del>6,756</del> 3,631	100.0

Developable vacant land comprises a very limited portion of the city. Table LU-3, Breakdown of Vacant Developable Land, includes data specific tosummarizes how the available acreage of developable vacant land in the City and how it is designated per the adopted land use plans in order to allow for future growth and development. It shows that 4337 percent of the total developable land is designated for industrial uses, followed by 21 percent of total vacant developable land in the City is designated for residential uses while another 31 percent is designated for industrial related uses.

Since the majority of the City. Development, however, is not limited to entirely vacant land, and in fact, it is developed, anticipated that most development will occur through infill development and redevelopment will play an increasingly significant role in providing to help provide for needed housing homes, jobs, and services in our communities while reducing our environmental impact and improving air quality. Guidance for how this development should occur is provided by the City of Villages strategy.



# A. City of Villages Strategy

#### Goal

- ◆ A sustainable land use pattern that helps the city meet the needs of current and future generations, while helping advance climate goals.
- Mixed-use villages located throughout the City and city that are connected by high-quality transit.
- ♠ Mixed-use villages that serve a wide variety of daily community needs for homes, jobs, public facilities, recreation, and other services and amenities.
- ◆ Mixed-use villages that offer a variety of homes that are affordable for people with different incomes and needs.
- ◆ Pedestrian-friendly mixed-use villages that are characterized by inviting, accessible, and attractive public streets and spaces.

#### **Discussion**

The city strives to be a leader in sustainability and proactively address the challenges presented by climate change. Much of the city is shaped by homes located far away from places of work, school, and other daily needs. This pattern has resulted in significant traffic congestion and harmful pollutants, or greenhouse gas emissions, that worsen our environment and air quality. The limited availability of homes to serve the needs of the city's diverse population has further worsened emissions by creating long distances and lengthy travel times to daily destinations. Due to the limited availability of developable vacant land, infill and redevelopment must play an increasing role in providing homes and jobs to support the city's future growth.

The City of Villages strategy is to focus or growth into in pedestrian-friendly mixed-use activity centers that are pedestrian friendly, centers of community, and linked connected to the regional transit system. This strategy makes it possible for larger numbers of people to make fewer and shorter auto trips, and improves opportunities to walk/roll, bike, and take transit (see Mobility Element and Conservation Element). The strategy draws upon the strengths of San Diego's natural environment, neighborhoods, commercial centers, institutions, and employment centers. The strategy also focuses on the long-term economic, environmental, and social health of the City and its many communities. It recognizes the value of San Diego's distinctive neighborhoods and open spaces that together form the City as a whole. Implementation of the City of Villages strategy is an important component of the City's strategy to reduce local contributions to greenhouse gas emissions, because the strategy makes it possible for larger numbers of people



to make fewer and shorter auto trips (see also Mobility Element, Introduction, and Conservation Element, Section A). \_.

#### What is a Village?

A "village" is defined as the mixed-use heart of a community where residential, commercial, employment, and civic uses are all present and integrated. -Each village will be unique to the community in which it is located.- All villages will be pedestrian-friendly and characterized by inviting, accessible, and attractive streets and public spaces. -These spaces will vary from village to village and may consist of: public parks or plazas, community meeting spaces, outdoor gathering spaces, passive or active open space areas that contain desirable landscape and streetscape design amenities, or outdoor dining and market activities. -Individual villages will offer a variety of housing types and rents/prices.- Over time, villages will be increasingly connected to each other by an expanded regional transit system. -The village land use pattern and densities will help make transit operate more efficiently, which in turn allowswill allow for improved and more cost-effective transit services, as well as more safe and enjoyable streets for people to get around. The mix of land use shouldwill also include take into consideration needed public facilities such as schools, libraries, or other community facilities as appropriate in each community.

#### Village Types and Mixed-Use Locations

Implementation of the City of Villages strategy relies upon the designation and development of village sites. The To address the variety of local conditions and contexts across the city, a hierarchy of village types and development areas is described below. These village types are intended to be further refined to reflect local conditions through community plans.

**Downtown** – Downtown San Diego has a unique role to play in the 21st century development of the San Diego region. In addition to being the administrative, legal, cultural, and entertainment center in the region, Downtown also offers the most convenient and extensive transit connections and has emerged as an exciting pedestrian environment. The Downtown Community Plan provides detailed site specific land use recommendations. Due to its unique role in the region, the Downtown community will continue to have a planning framework that is specialized to its context.

**Subregional Employment Areas** – Subregional Employment Areas are major employment and/or commercial districts within the region containing corporate or multiple-use office, industrial, and retail uses with some adjacent multifamily residential uses. Existing Subregional Districts include the Mission Valley/Morena/Grantville and University/Sorrento Mesa areas.

**Urban Village Centers -** Urban Village Centers are higher-density/intensity areas located in subregional employment districts. They are characterized by a cluster of more intensive



employment, residential, regional and subregional commercial uses that maximize walkability and support transit.

Community and Neighborhood Village Centers - Community and Neighborhood Village Centers should be located in almost every community plan area. They are community and neighborhood-oriented areas with local commercial, office, and multifamily residential uses, including some structures with office or residential space above commercial space. Village Centers will contain public gathering spaces and/or civic uses. Uses will be integrated to the maximum extent possible in order to encourage a pedestrian-oriented design and encourage transit ridership. Community and Neighborhood Village Centers range in size from just a few acres to more than 100 acres. Community Village Centers are intended to serve a larger area than Neighborhood Village Centers. Community Village Centers may also have a more significant employment component than a neighborhood village.

**Transit Corridors** - The City contains a significant number of linear commercial areas that are lively and vital, pedestrian-friendly, and home to a rich variety of small businesses, restaurants, and homes. They are located along streets and major roads and are served by higher frequency transit service. These transit corridors provide valuable new housing opportunities with fewer impacts to the regional freeway system because of their available transit service.

Factors to consider when locating village sites include: community plan-identified capacity for growth, existing public facilities or an identified funding source for facilities, existing or an identified funding source for transit service, community character, and environmental constraints. Some of these factors, including the location of parks, fire stations, and transit routes, have been mapped as shown on Figure LU-1, the Village Propensity Map. This figure is based upon existing and community plan-designated land uses. By overlaying the facilities factors with the land uses, the Village Propensity Map illustrates existing areas that already exhibit village characteristics and areas that may have a propensity to develop as village areas. It is an illustrative tool, not a land use map; actual village locations will be designated in community plans with the input from recognized community planning groups and the general public. The methodology used for determining village propensity can be found in Appendix B, LU-1. Community plans will also contain site-specific design guidelines to ensure the successful implementation of each site.





Downtown continues to be the administrative, legal, cultural, and entertainment center in the region and offers the most convenient and extensive transit connections.

Downtown - Downtown San Diego has a unique role to play in the 21<sup>st</sup> century development of the San Diego region. In addition to being the administrative, legal, cultural, and entertainment center in the region, Downtown also offers the most convenient and extensive transit connections and has emerged as an exciting pedestrian environment. The Downtown Community Plan provides detailed site-specific land use designations and recommendations. Due to its unique role in the region, the Downtown community will continue to have a planning framework that is specialized to its context.



Subregional Employment Areas, such as University/Sorrento Mesa, include a variety of employment serving uses such as office, industrial, and retail. These areas support the city's economic growth and provide jobs.

Subregional Employment Areas - Subregional Employment Areas are major employment and/or commercial districts within the region containing corporate or multiple-use office, industrial, and retail uses. Key Subregional Employment Areas include Kearny Mesa, Midway-Pacific Highway, Otay Mesa, Mission Valley/Morena/Grantville, and University/Sorrento Mesa. In addition to the Land Use and Community Planning Element, policies specific to Subregional Employment Areas are discussed in greater detail in the Economic Prosperity Element.









Urban Village Centers provide higher density/intensity areas that cluster a variety of uses together. Mission Valley, for example, provides a variety of residential and office jobs as well as higher density residential homes within close proximity to each other. Multiple transit connections, retail services, other amenities also support this area.

Urban Village Centers - Urban Village Centers are higher-density/intensity areas. Urban Village Centers are characterized by a cluster of more intensive employment, residential, regional and subregional commercial uses that maximize walkability and support transit. These Centers play a key role in supporting the vitality of broader Subregional Employment Areas and the city by improving jobs-housing balance and providing services and amenities for community members, employees, and visitors alike. Urban Village Centers may be located outside subregional employment areas where large employers, such as hospitals and universities, are located.







Community and Neighborhood Village Centers range in size. Both play a vital role in fulfilling local needs for homes, jobs, amenities, and services. COMM22 in Logan Heights, for example, provides a variety of homes, community-serving retail space, and public space next to the 25th Street & Commercial Street Trolley Station.

Community and Neighborhood Village Centers -Community and Neighborhood Village Centers should be located in almost every community plan area. They are community and neighborhood-oriented areas that support daily needs and enjoyment by providing local commercial, office, and multifamily residential uses, including some structures with office or residential space above commercial space. Village Centers contain public gathering spaces and/or civic uses. Uses are integrated to the maximum extent possible in order to encourage a pedestrian-oriented design and encourage transit ridership. Community and Neighborhood Village Centers range in size from just a few acres to more than 100 acres. Community Village Centers are intended to serve a larger area than Neighborhood Village Centers. Community Village Centers may also have a more significant employment component than a neighborhood village. integrated to the maximum extent possible in order to encourage a pedestrianoriented design and encourage transit ridership.









Transit Corridors, such as University
Avenue and El Cajon Boulevard, connect
a variety of homes, jobs, and other uses
throughout the city.

Transit Corridors - The city contains a significant number of linear commercial areas that are lively and vital, pedestrian-friendly, and home to a rich variety of small businesses, restaurants, and homes. They are located along streets and major roads and are served by higher speed and more frequent transit service. These Transit Corridors provide valuable new home opportunities with fewer impacts to the regional freeway system because of their available transit service.





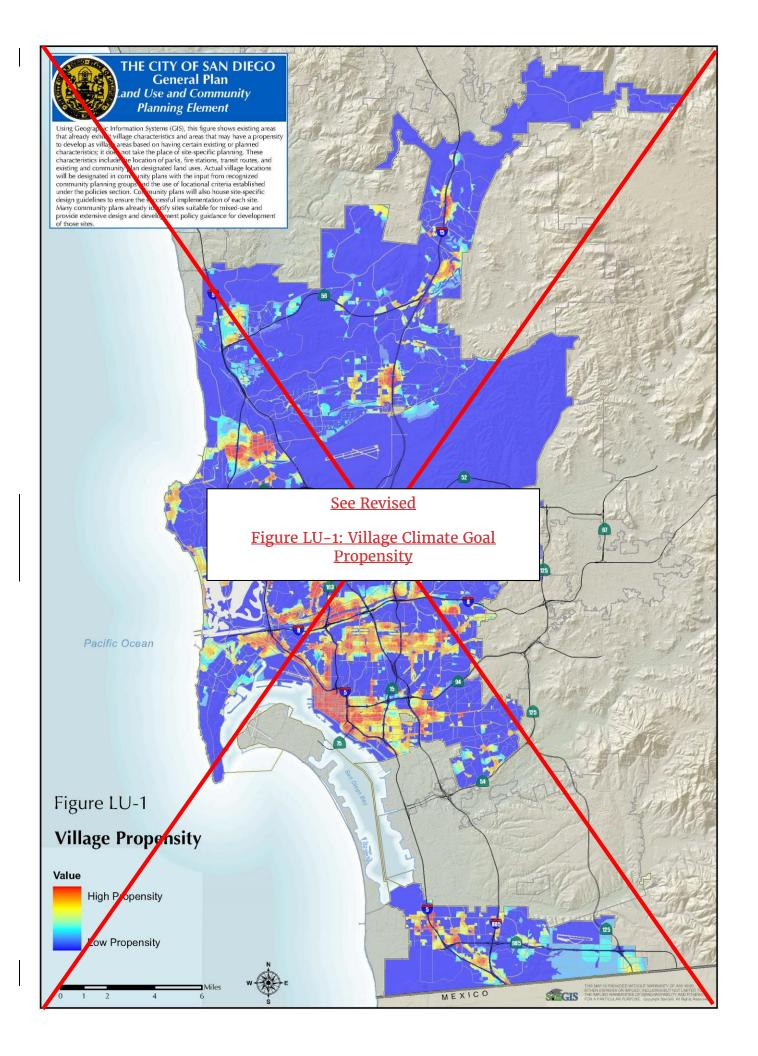
<u>Village Locations Figure LU-1</u>, the <u>Village Climate Goal Propensity Map</u>, shows areas where future growth could occur and be supported by convenient and affordable opportunities to walk/roll, bike and ride transit to conduct daily activities, including work, school, shopping, and play. This map identifies areas across the city with the following features, including:

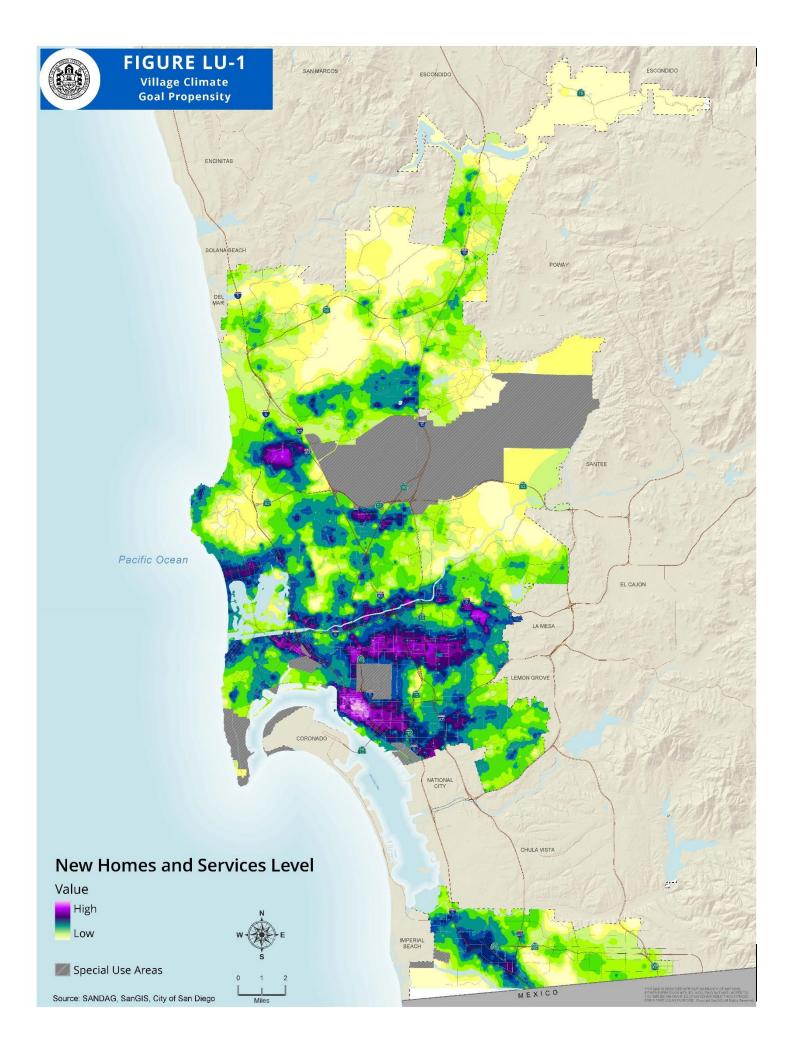
- Access to homes, jobs, and mixed-use destinations.
- Available high-frequency transit services based on the 2050 regional transportation network.
- Competitive transit access to job centers based on the 2050 regional transportation network.
- Connections between transit and destinations based on intersection density, which measures the number of intersections in an area to assess street connectivity.

Areas shown in purple and blue have the highest likelihood of supporting the greatest walking/rolling, biking and transit usage compared to driving. These areas have the potential to support future growth in a manner aligned with the broader goals of the City of Villages strategy and expand mobility options across the city in alignment with the City's Climate Action Plan. Village areas can also play a significant role in expanding housing opportunities for households of all incomes and family sizes.

Figure LU-1 is intended to provide guidance regarding the general siting of village locations across the city in a manner that can best achieve the City's climate goals in the Climate Action Plan. Actual village locations will be designated in community plans with input from the public. Through the community plan update process, other factors for siting villages can be considered, such as planned improvements, existing and planned public facilities, and environmental considerations and opportunities.

By focusing growth into areas with a higher likelihood of supporting walking/rolling, biking, and transit use, the City can make progress towards its climate goals and create opportunities for all San Diegans. In addition to the land use policies identified in this Element, the City of Villages strategy is supported through the wide variety of other policies discussed throughout the other General Plan Elements. As the city changes over time, the City of Villages strategy serves as the overarching framework to guide future decision–making and growth.







#### **Policies**

#### **Village Types and Locations**

- LU-A.1. Designate a hierarchy of village sites for citywide implementation that promotes a sustainable land use pattern and progress towards climate goals and greenhouse gas emission reductions identified in the Climate Action Plan.
  - a. Affirm the position of Downtown San Diego as the regional hub by maintaining and enhancing its role as the major business center in the region and encouraging its continued development as a major urban residential center with the largest concentration of high-density multifamily housing in the region.
  - b. Encourage further intensification of employment uses throughout Subregional Employment Districts. Where appropriate, consider collocating medium- to high- density residential uses with employment uses, especially where supported by existing or planned transit (see also Economic Prosperity Element).
  - c. Designate Urban Village Centers that cluster more intensive employment, residential, and regional and subregional commercial uses in order to maximize walkability, support transit, and promote the vitality of broader Subregional Employment Areas and the city.
  - c.d. Designate Neighborhood, and Community, and Urban Village Centers, as appropriate, in community plans throughout the City, where consistent with public facilities adequacy and other goals of the General Plancity. Encourage a mix of uses in these areas that are responsive to local needs.
  - d.e. Revitalize transit corridors through the application of plan designations and zoning that permits a higher intensity of mixed-use development. Include some combination of: residential above commercial development, employment uses, commercial uses, and higher density-residential development.
- LU-A.2. Identify sites suitable for mixed-use village development that will complement the existing community fabric or help achieve desired community character, with input from recognized community planning groups and the general public.
- LU-A.3. Identify and evaluate Evaluate potential village sites during the Community

<u>Plan Update process by</u> considering the following physical characteristics:

- Shopping centers, districts, or corridors that could be enhanced or expanded;
- Community or mixed-use centers that may have adjacent existing or planned residential neighborhoods;
- Vacant or underutilized sites that are outside of open space or community-plan designated single-family residential areas; areas;
- Areas that have significant remaining development capacity based upon the adopted community plan; and
- Areas that are not subject to major development limitations due to topographic, environmental, or other physical constraints.
- Areas that are served by multiple transit routes with high frequencies (headways of at least once every 15-minutes);
- Areas with a gridded street network and/or potential to establish a pedestrian network; and
- Areas with economic and social indicators that demonstrate high access to quality resources, such as parks, public spaces, high-performing public schools, access to healthy food, and good job opportunities.
- LU-A.43. Locate village sites where they can be served by existing or planned public facilities and services, including transit services.
- LU-A.54. Conduct environmental review and focused study during the community plan update process, of potential village locations, with input from recognized community planning groups, community-based organizations, and the general public, to determine if these locations are appropriate for mixed-use development and village design.——

#### Village Land Use Mix and Design

- LU-A.65. Recognize that various villages, or individual projects within village areas, may serve specific functions in the community and ccity; some villages may have an employment orientation, while others may be major shopping destinations, or primarily residential in nature.
- LU-A.7LU-A.6. Establish a mix of uses within village areas, or individual projects within village areas, to promote walking/rolling, biking, and transit usage and support progress towards climate goals and greenhouse gas emission reductions.



- LU-A.7. Consider higher densities/intensities in village areas to support the production of new homes that are affordable to people of all incomes.
- <u>LU-A.8</u>. Determine the appropriate mix and densities/intensities of village land uses at the community plan level, or at the project level when adequate direction is not provided in the community plan.
  - a. Consider the role of the village in the <u>GC</u>ity and region; surrounding neighborhood uses; uses that are lacking in the community; <u>uses and policies that can enhance the</u> community <del>character and preferences</del>; and balanced community goals <u>(see also Section H).</u>
  - b. —Achieve transit-supportive density and design, where such density can be adequately served by public facilities and services (see also Mobility Element, Policy ME B.9). Due to the distinctive nature of each of the community planning areas, population density and building intensity will differ by each community. in alignment with the Village Climate Goal Propensity Map (Figure LU-1).
  - c. e.—Evaluate the quality of existing and planned transit service.
  - d. Evaluate the quality of existing public facilities and the potential to expand these facilities to support future growth.
  - e. Engage public agencies for facility planning efforts (refer to Public Facilities, Services and Safety Element).
- LU-A.89. Determine at the community plan level where commercial uses should be intensified within villages and other areas served by transit, and where commercial uses should be limited or converted to other uses.
- LU-A.<u>910</u>. Integrate public gathering spaces and civic uses into village design (see also Urban Design Element, Policies UD-C.5 and UD-E.1).
- LU-A.<del>10</del>11. Design infill projects that are located along transit corridors to enhance or maintain a "Main Street" character through attention to site and building design, land use mix, housing opportunities, and streetscape improvements.
- LU-A.11. Design and evaluate mixed—use village projects based on the design goals and policies contained in the Urban Design Element.

# **B.** General Plan Land Use Categories

#### Goals

- ◆ Land use categories and designations consistent with City of Villages strategy.
- Land use categories and designations that remain consistent with provide consistency between the General Plan Land Use Categories as, community plans are updated and/or amended., and the City's climate goals set forth in the Climate Action Plan.

#### **Discussion**

As of 2006, the The City's community plans used approximately 160 use a wide variety of different land use designations (approximately 160) to plan for the intensity and distribution of land uses. However, many of these designations share similar definitions. To retain the diversity of plan land uses, while striving for citywide consistency in nomenclature, these 160 community plan designations have been grouped into

3040 recommended community land use designations. -For purposes of illustrating land use distribution at the citywide level, these 3040 designations are further grouped into seven General Plan land use categories as follows: Parks, Open Space and Recreation; Agriculture; Residential; Commercial Employment, Retail, and Services; Industrial Employment; Institutional, Public and Semi-Public Facilities; and Multiple Use. Figure LU-2 illustrates land use distribution across the city based upon these seven categories.

The General and Community Land Use Categories, Table are defined in table LU-4, establishes; Tables LU-5 through LU-11 indicate land use densities and allowed land uses by category. These tables establish the linkage between the General Plan land use categories and a menu of 30the 40 standardized community plan designations that are to be applied through the community plan update process. -Table LU-4 also includes descriptions, special considerations, and a short general description of each land use designation for further reference.

Tables LU-5 through LU-11 sort the General Plan land use designations into the same seven groups as Table LU-4: Residential; Multiple Use; Commercial Employment, Retail, & Services; Industrial Employment; Park, Open Space, and Recreation; Institutional and Public and Semi-Public Facilities; and Agriculture.. Each Table indicates the land use designation color / pattern for Community Plans, the primary and the secondary land uses allowed by designation, whether the particular designation allows residential uses and, if residential uses are allowed, the General Plan density ranges for range associated with each of the designations.



#### use.

These standardized designations will be applied as community plans are updated or amended.- Land uses such as those existing community plan designations that are not necessarily defined as a Village land use, but identified in the Multiple Use General Plan category, can be further tailored to meet community needs through specific recommendations in plan text and/or footnotes on a land use map to denote emphasis or to limit uses. The relationship between the 30-land use designations compared to the existing (2006) community plan land use designations can be found in Appendix B, LU-2. Standardized designations were developed The General Plan has established standardized designations so that, over time, community plans will share a common terminology, enabling better citywide land use analysis and measurement against regional programs.

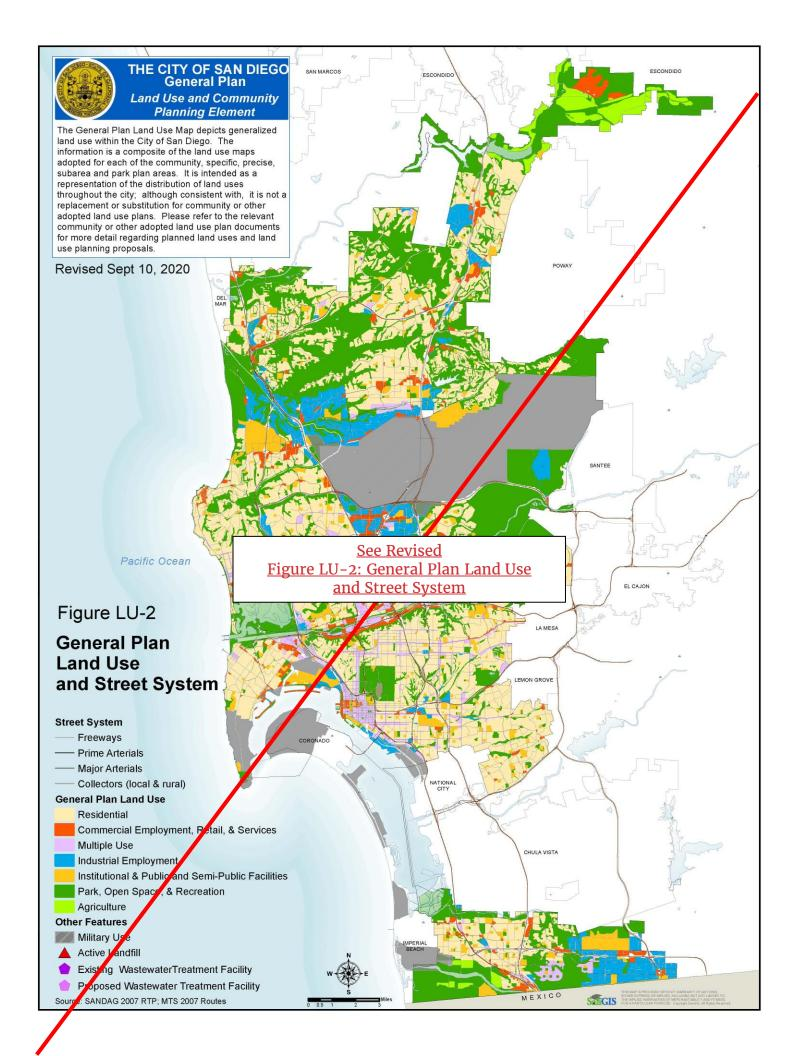
Due to the distinctive nature of each of the community planning areas, population density and building intensity will differ by each community. This can be attributed to each community's development patterns, household size, and existing population. SANDAG prepares and maintains long-term demographic forecasts for population, housing, and employment. Each community plan contains existing and forecasted demographic data. As the recommended land use designations and implementing zoning are applied to each community during the community plan update process, associated population and building intensity standards will be established.

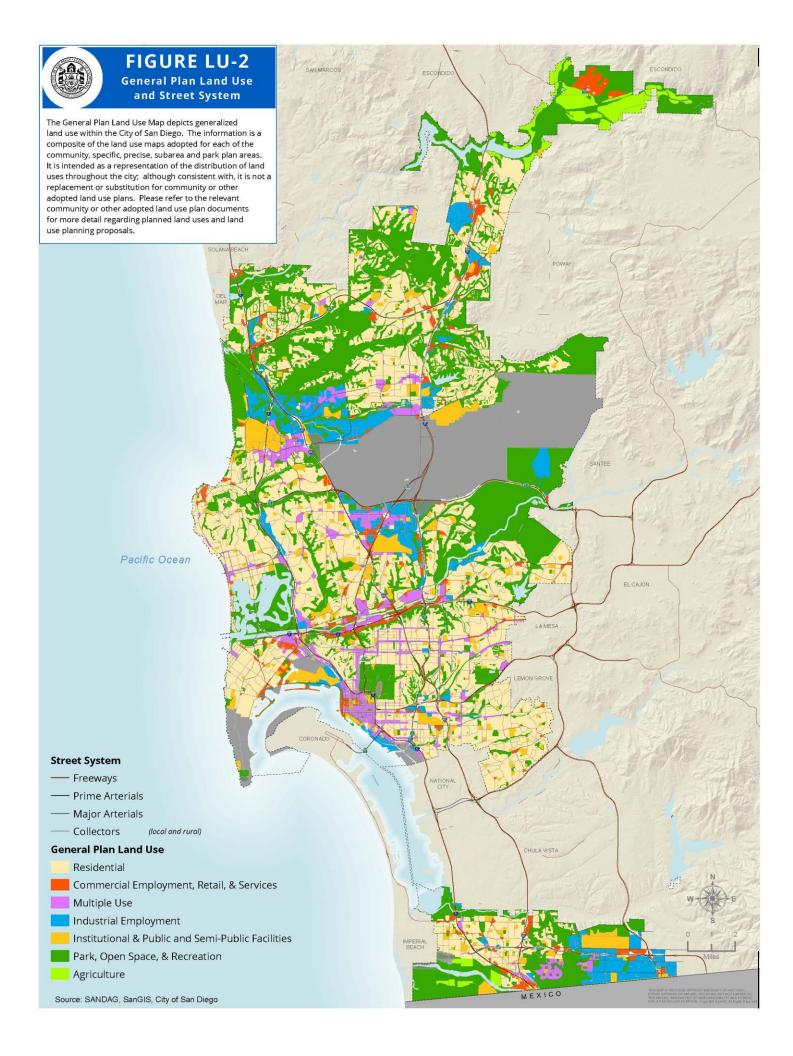
#### General Plan Land Use and Street System Map

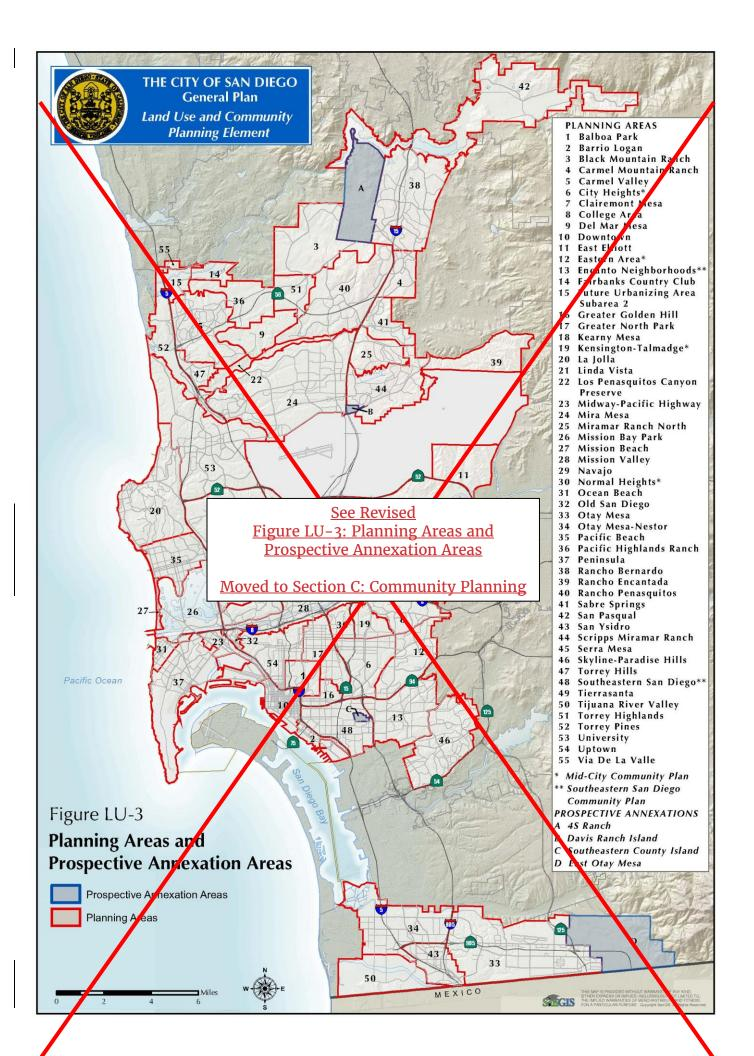
The General Plan Land Use and Street System Map (see Figure LU-2) depicts the distribution of the General Plan land use categories and identifies the planned freeways, expressways, arterials, and collector streets needed to serve vehicular transportation demand resulting from the buildout of the Ccity in accordance with this General Plan. The map is based upon a composite of the more detailed land use and circulation system maps adopted for each community. The land use categories depicted on this map are not precise enough to guide project level development; however, together they serve as a tool to assist in citywide and regional analysis. It will be the role of the community plans to refine General Plan goals and policies into site-specific recommendations that will guide the development of each community.

#### **Policies**

- LU-B.1. Use the recommended Community Plan Designations identified onin Table LU-4 and Tables LU-5 through LU-11 so that over time, all community plans will use a common nomenclature to describe similar land uses and densities.
  - a. Use community plan text and graphics to provide greater specificity than is provided onin Table LU-4 and Tables LU-5 through LU-11, as needed.
    - 1. Identify the lower and upper ends of the allowable density ranges in community plans, with environmental review.
    - 2. Allow community plans to analyze and define a more narrownarrower residential density range within the ranges established onin Table LU-4 and Tables LU-5 through LU-11.
    - 3. Use icons to identify various types of institutional uses.
    - 4. Establish standards for population density and building intensity for each land use designation as community plans are updated.
- LU-B.2. Identify a more refined street system than is included in the General Plan Land Use and Streets Map through the community plan update and amendment process (see also Mobility Element, Section C).
- LU-B.3. Plan for and develop mixed-use projects where a site or sites are developed in an integrated, compatible, and comprehensively planned manner involving two or more land uses.









# TABLE LU-4 -General Plan and Community Plan Land Use Categories

# Table LU-4 includes a short description of each land use designation for further reference.

General Plan Land Use	Recommended Community Plan Designation	Use Considerations	Description	General Plan Density -Range (du/ac) <sup>±</sup>
eation	Open Space	<del>-None</del>	Provides for the preservation of land that has distinctive scenic, natural or cultural features; that contributes to community character and form; or that contains environmentally sensitive resources. Applies to land or water areas that are undeveloped, generally free from development, or developed with very low-intensity uses that respect natural environmental characteristics and are compatible with the open space use. Open Space may have utility for: primarily passive park and recreation use; conservation of land, water, or other natural resources; historic or scenic purposes; visual relief; or landform preservation.	N/A
	Population- based Parks	-None	Provides for areas designated for passive and/or active recreational uses, such as community parks and neighborhood parks. It will allow for facilities and services to meet the recreational needs of the community as defined by the community plan.	N/A
Park, Open Space, and Recreation	Resource-based Parks	<del>-None</del>	Provides for recreational parks to be located at, or centered on, notable natural or man-made features (beaches, canyons, habitat systems, lakes, historic sites, and cultural facilities) and are intended to serve the citywide population as well as visitors.	N/A
Park, Open S <sub>l</sub>	Private/Comme rcial Recreation	<del>-None</del>	Provides for private recreational areas or commercial recreation areas that do not meet the definition of population-based or resource-based parks, but that still provide recreational opportunities.	N/A
Agriculture¹	Agriculture	<del>-None</del>	Provides for areas that are rural in character and very low-density or areas where agricultural uses are predominant. This designation is intended to accommodate a wide range of agriculture and agriculture-related uses such as: dairies; horticulture nurseries and greenhouses; raising and harvesting of crops; raising, maintaining and keeping of animals; separately regulated agriculture uses; and single dwelling units when applicable.	(Low density residential estates) 1 du/ 10 ac - 1 du/ac



# TABLE LU-4 -General Plan and Community Plan Land Use Categories (continued)

Genera l Plan Land Use	Recommended Community Plan Designation	Use Considerations	Description	General Plan Density Range (du/ac) <sup>1</sup>
	Residential - <del>Very</del> Low <u>-1</u>	None	Provides for single-family housing within the lowest-density range.	<del>0 - 4 du/ac</del>
	Residential - Low <u>-2</u>	<del>None</del>	Provides for both single-family and multifamily housing within a low-density range.	5 9 du/ac
Residential <sup>1</sup>	Residential Low-3		<u>Provides for single-family housing within a low-density range.</u>	
	Residential Low-4		<u>Provides for multifamily housing within a low-density range.</u>	
	Residential - <del>Low</del> -Medium <u>-1</u>	None	Provides for both single family and multifamily housing within a low-medium-density range.	<del>10 - 14 du/ac</del>
	Residential - Medium <u>-2</u>	None	Provides for both single-family and multifamily housing within a medium-density range.	<del>15 - 29 du/ac</del>
Resido	Residential - Medium <del>-High</del> -3	<del>None</del>	Provides for multifamily housing within a medium-high density range.	<del>30 44 du/ac</del>
	<u>Residential</u> <u>Medium-4</u>		Provides for multifamily housing within a medium-density range.	
	Residential - High <u>-1</u>	None	Provides for multifamily housing within a high-density range.	45 - 74 du/ac
	Residential High-2		Provides for multifamily housing within a high-density range.	
	Residential High-3		<u>Provides for multifamily housing within a high-density range.</u>	
	Residential - <del>Very</del> High <u>-4</u>	None	Provides for multifamily housing within the highest density range.	<del>75+ du/ac</del>
Retail, and	Neighborhood Commercial	Residential Permitted	Provides local convenience shopping, civic uses, and services serving an approximate threemile radius. Housing may be allowed only within a mixed-use setting.	<del>0 - 44 du/ac</del>
_		Residential Prohibited	Provides local convenience shopping, civic uses, and services serving an approximate three- <u>-</u> mile radius.	<del>N/A</del>
Commercial Employment, Services <sup>1,2,3</sup>	Community Commercial	Residential Permitted	Provides for shopping areas with retail, service, civic, and office uses for the community at large within three to six miles. It can also be applied to Transit Corridors where multifamily residential uses could be added to enhance the viability of existing commercial uses.	0-74 du/ac
Commercia Services <sup>1,2,3</sup>		Residential Prohibited	Provides for shopping areas with retail, service, civic, and office uses for the community at large within three to six miles.	N/A

TABLE LU-4 -General Plan and Community Plan Land Use Categories (continued)

Genera l Plan Land Use	Recommended Community Plan Designation	Use Considerations	Description	General Plan Density Range (du/ac) <sup>1</sup>
	Regional Commercial	Residential Permitted	Serves the region, within five to 25-plus miles, with a wide variety of uses, including commercial service, civic, retail, office, and limited industrial uses. Residential uses may occur only as part of a mixed-use (commercial/residential) project.	<del>0 71 du/ac</del>
		<del>Residential</del> <del>Prohibited</del>	Serves the region, within five to 25-plus miles, with a wide variety of uses, including commercial service, civic, retail, office, and limited industrial uses.	N/A
	Office Commercial	Residential Permitted	Provides for office employment uses with limited, complementary retail uses. Residential uses may occur only as part of a mixed-use (commercial/residential) project.	<del>0 44 du/ac</del>
	Visitor Commercial	Residential Permitted	Provides for the accommodation, dining, and recreational uses for both tourists and the local population. This designation is intended for land located near employment centers and areas with recreational resources or other visitor attractions. Residential uses may occur only as part of a mixed-use (commercial/residential) project.	0 74 du/ac
	Heavy Commercial	Residential Prohibited	Provides for retail sales, commercial services, office uses, and heavier commercial uses such as wholesale, distribution, storage, and vehicular sales and service. This designation is appropriate for transportation corridors where the previous community plan may have allowed for both industrial and commercial uses.	N/A
Institutional and Public and Semi-Public Facilities <sup>4</sup>	Institutional	None	Provides a designation for uses that are identified as public or semi-public facilities in the community plan and which offer public and semi-public services to the community. Uses may include but are not limited to: airports, military facilities, community colleges, university campuses, landfills, communication and utilities, transit centers, water sanitation plants, schools, libraries, police and fire facilities, cemeteries, post offices, hospitals, park-and-ride lots, government offices and civic centers.	N/A
Multiple Use	Neighborhood Village	Residential Required	Provides housing in a mixed-use setting and convenience shopping, civic uses as an important component, and services serving an approximate threemile radius.	<del>15 to 44 du/ac</del>



# TABLE LU-4 -General Plan and Community Plan Land Use Categories (continued)

Genera l Plan Land Use	Recommended Community Plan Designation	Use Considerations	Description	General Plan Density Range (du/ac)*
	Community Village	Residential Required	Provides housing in a mixed-use setting and serves the commercial needs of the community-at-large, including the industrial and business areas. Integration of commercial and residential use is emphasized; civic uses are an important component. Retail, professional/administrative offices, commercial recreation facilities, service businesses, and similar types of uses are allowed.	<del>30 to 71 du/ac</del>
	Urban Village	Residential Required	Serves the region with many types of uses, including housing, in a high-intensity, mixed-use setting. Integration of commercial and residential use is emphasized; larger, civic uses and facilities are a significant component. Uses include housing, business/professional office, commercial service, and retail.	30+ du/ac (upper limit is to be determined by the adopted land use plan and associated implementing ordinances).
	Downtown	None	Provides a range of single and multiple uses in a setting of high intensity appropriate to downtown's unique role as the regional center. Integration of commercial, residential, civic, institutional, and open space uses is emphasized.	Density range to be determined by the adopted land use plan and associated implementing ordinances. <sup>5</sup>
ent',2	Scientific Research	Office Use Limited	Provides for activities limited to scientific research, product development and testing, engineering, and any other basic research functions leading to new product development with limited light manufacturing. Office uses, except corporate headquarters, are not permitted, except as accessory to the primary use or as direct support for scientific research uses. This designation would not permit storage and distribution uses.	<del>N/A</del>
Industrial Employment <sup>1,2</sup>	Technology Park	Office Use Limited	Allows high technology related to applied sciences, including: light manufacturing, research and development, corporate headquarters, and storage and distribution uses. This designation also allows office uses which provide administrative, sales, and service functions directly related to these high technology uses. It is appropriate to apply in light industrial areas with some office development.	

TABLE LU-4 -General Plan and Community Plan Land Use Categories (continued)

Genera l Plan Land Use	Recommended Community Plan Designation	Use Considerations	Description	General Plan Density Range (du/ac) <sup>1</sup>
	Business Park	Office Use Permitted	Allows office, research and development, and light manufacturing uses. This designation would not permit storage and distribution uses except as accessory to the primary use. It is appropriate to apply in portions of communities primarily characterized by single- and multi-tenant office development with some light industrial uses.	N/A
	Business Park- Residential	Office Use Permitted	Applies in areas where employment and residential uses are located on the same premises or in close proximity. Permitted employment uses include those listed in the Business Park designation. Multifamily residential uses are optional with the density to be specified in the community plan. Development standards and/or use restrictions that address health and compatibility issues will be included in future zones.	Residential densities are to be determined by the adopted land use plan and associated implementing ordinances.
	International Business and Trade	Office Use Permitted	Combines the uses permitted in both the Business Park and Light Industrial designations. Allows single- and multi-tenant office, research and development, light manufacturing, and storage and distribution uses. It is appropriate to apply in portions of communities adjacent to the border, other ports of entry, or areas in transition to higher intensity industries.	<del>N/A</del>
nt <sup>1,2</sup> Continued	Light Industrial	Office Use Limited	Allows a wider variety of industrial uses by permitting a full range of light manufacturing and research and development uses, and adding other industrial uses such as storage and distribution and transportation terminals. Multi-tenant industrial uses and corporate headquarters office uses are permitted. Otherwise, only limited office or commercial uses should be permitted which are accessory to the primary industrial use. Heavy industrial uses that have significant nuisance or hazardous effects are excluded.	<del>N/A</del>
Industrial Employment <sup>1,2</sup> Continued	Heavy Industrial	Office Use Limited	Provides for industrial uses emphasizing base sector manufacturing, wholesale and distribution, extractive, and primary processing uses with nuisance or hazardous characteristics. For reasons of health, safety, environmental effects, or welfare these uses should be segregated from other uses. Non-industrial uses, except corporate headquarters, should be prohibited.	



<del>1</del>—1

Residential density ranges will be further refined and specified in each community plan. Residential densities may also be narrowed within the density ranges established for the Commercial Employment, Retail, and Services General Plan land use category in this table. Community plans may also establish density minimums where none are specified in the Commercial Employment, Retail, and Services General Plan Land Use category. Calculation of residential density is to be rounded to the nearest whole number if the calculation exceeds a whole number by 0.50 or more in most cases. In all other remaining instances, such as in the coastal areas, calculation of density is to be based on established policies and procedures. Whenever a plus (+) sign is identified next to a density number, the upper limit may be further specified in a community plan without causing the need for amending the General Plan, upon evaluation of impacts. For uses located within an airport influence area, the density ranges should be consistent with the Airport Land Use Compatibility Plan and Air Installation Compatible Use Zone study or steps should be taken to overrule the Airport Land Use Commission.

- <sup>2</sup> ConsultSee the Economic Prosperity Element for policies related to the commercial and industrial land use designations.
- <sup>3</sup> Commercial land use designations may be combined to meet community objectives.
- <sup>4</sup> Community plans will further define the specific institutional use allowed on a particular site.
- 5—The Downtown Community Plan provides building intensity standards.

#### How to read Tables LU-5 through LU-11

Tables LU-5 through LU-11 sort the General Plan land use designations into the same seven groups contained in Table LU-4: Residential; Multiple Use; Commercial Employment, Retail, & Services; Industrial Employment; Park, Open Space, and Recreation; Institutional and Public and Semi-Public Facilities; and Agriculture. Each Table identifies the land use category and the primary and the secondary land uses. Where a land use designation allows residential use, an associated maximum density is also provided. These tables also display the land use designation color or pattern for Community Plans.

These tables allow planners, developers, decision-makers, and other partners to determine what land use designation is appropriate for the development type. The tables clearly set out what is required as the primary use compared to the secondary use.

Table LU-5 Residential Only Land Use Categories<sup>1, 2, 3</sup>

		Land	d Use Category
ylıı	,		<u>Lower</u> <u>Density</u> <u>Residential</u>
ıtial C		<u>Primary Use</u>	Residential Only
Residential Only	Maximum Density (Dwelling Unit / Acre)	Residential Designation	_
R	<u>0-4</u>	<u>Low 1</u>	-
	<u>0-9</u>	<u>Low 2</u>	-
	<u>0-14+</u>	<u>Low 3</u>	-

<u>Table LU-6 Multiple-Use Land Use Categories (Neighborhood Village, Community Village and Urban Village Designations)</u> 1, 2, 3

	<u>-</u>		<u>La</u>	nd Use Category	<u>/</u>
	,		<u>Multi-Family</u> <u>Residential</u>	<u>Community-</u> <u>Commercial</u>	<u>Urban</u> <u>Village</u>
		<u>Primary Use</u>	Residential	Commercial	Residential and Commercial
		<u>Secondary Use</u>	Commercial	Residential	<u>Limited</u> <u>Industrial</u>
Multiple Use	Maximum Density (Dwelling Unit / Acre)	Residential Designation			
ultij	<u>0-29</u>	Low 4	-		_
M	<u>0-44</u>	Medium 1	_		_
	<u>0-54</u>	Medium 2	-		_
	<u>0-73</u>	Medium 3	-		_
	<u>0-109</u>	Medium 4			_
	<u>0-145</u>	High 1			_
	<u>0-218</u>	High 2	_		_
	0-290	High 3	-		
	<u>0-290+</u>	High 4	_	_	_

TABLE LU-7a Commercial Employment, Retail, & Services (Residential Permitted)



### Land Use Categories 1, 2, 3, 4

ces			Land Use Category				
& Services		<u>Visitor</u>	<u>Heavy</u>	<u>Office</u>	<u>Neighborhood</u>	<u>Regional</u>	Business Park (Residential)
	<u>Primary Use</u>	<u>Visitor</u> <u>Commercial</u>	Commercial, Limited Industrial	Office Commercial	Retail Commercial	Commercial, Limited Industrial	Industrial or Commercial
al Employment, Retail, (Residential Permitted)	<u>Secondary Use</u>	Residential	Residential	Other Commercial, Residential	Residential	Residential	Residential
l Empl Reside	Maximum Density (Dwelling Unit / Acre)						
Commercial (E	<u>0-29</u>	-		_	-	-	-
nei	<u>0 - 44</u>	-		-	-		_
	<u>0 - 54</u>	-		_	-		_
CC	<u>0 - 73+</u>	-	-	_	-	_	_

# <u>TABLE LU-7b Commercial Employment, Retail, & Services (Residential Prohibited)</u> <u>Land Use Categories 1, 2, 3, 4</u>

ent,	-		Land Use (	Category	
al Employm & Services ial Prohibite	-	Office Commercial (Residential Prohibited)	Neighborhood Commercial (Residential Prohibited)	Community Commercial (Residential Prohibited)	Regional Commercial (Residential Prohibited)
merci Retail siden	<u>Primary Use</u>	<u>Office</u>	Commercial	Commercial	Commercial
Commercia Retail, (Resident	Secondary Use	R&D, Visitor	Ξ	<u>Limited</u> <u>Industrial</u>	<u>Limited</u> <u>Industrial</u>
Ö		-	-	-	-

Table LU-8: Industrial Employment Land Use Categories 3, 5

		<u>Land Use Category</u>					
<u>Industrial</u> <u>Employment</u>	_	<u>Scientific</u> <u>Research</u>	<u>Technology</u> <u>Park</u>	<u>Business</u> <u>Park</u>	International Business and Trade	<u>Light</u> <u>Industrial</u>	<u>Heavy</u> Industrial
	Primary Use	Industrial and Commercial	Industrial and Commercial	Industrial and Commercial	Industrial and Commercial	Industrial	<u>Industrial</u>
	<u>Secondary Use</u>	Ξ	Ξ	<u> </u>	=	<u>Commercial</u>	<u>Commercial</u>
		-	-	-	-	-	

# Table LU-9: Park, Open Space, and Recreation Land Use Categories <sup>3</sup>

_ *	-	<u>Land Use Category</u>					
Open Space, Recreation	-	Open Space	Population- based Parks	<u>Resource-</u> <u>based Parks</u>	Private / Commercial Recreation	Recreation	
4 —	<u>Primary Use</u>	<u>=</u>	=	ž.	Ξ.	Ξ.	
Park and	<u>Secondary Use</u>	<u> </u>	<u>=</u>	Ξ	Ξ	Ξ	
,	_	-	-	-		-	

# Table LU-10: Institutional and Public and Semi-Public Facilities <sup>3</sup>

Ol	<u>Land Use Category</u>			
onal and Public and ublic Facilities	-	Institutional and Semi-Public Facilities		
Institutiona <u>ar</u> Semi-Publ	Primary Use Secondary Use	Government and Public Services		
·	_	-		



#### Table LU-11: Agriculture 1, 3, 5

اله	<u> Land Use Category</u>		
tur	-	<u>Agriculture</u>	
cul	<u>Primary Use</u>	<u>Agriculture</u>	
gri	<u>Secondary Use</u>	<u>Residential</u>	
A	_	-	

#### Notes on Land Use Categories:

- 1. Residential density ranges will be further refined and specified in each community plan.
- 2. Calculation of residential density is to be rounded to the nearest whole number if the calculation exceeds a whole number by 0.50 or more in most cases. In all other remaining instances, such as in the coastal areas, calculation of density is to be based on established policies and procedures. Whenever a plus (+) sign is identified next to a density number, the upper limit may be further specified in a community plan.
- 3. For uses located within an airport influence area, the maximum densities should be consistent with the Airport Land Use Compatibility Plan and Air Installation Compatible Use Zone study or steps should be taken to overrule the Airport Land Use Commission.
- 4. Residential densities may also be narrowed within the maximum densities established for Multiple Use Commercial. Community plans may also establish density minimums where none are specified for Multiple Use Commercial.
- 5. Consult the Economic Prosperity Element for policies related to the commercial and industrial land use designations.



# C. Community Planning

#### Goals

- Community plans that are clearly established as essential components of the General Plan to provide focus upon community-specific issues.
- Community plans that are structurally consistent yet diverse in their presentation and refinement of citywide policies to address specific community goals.
- Community plans that maintain or increase planned density of residential land uses in appropriate locations.
- Community plan updatesplans that are accompanied by updatedpromote sustainable and equitable development and address public facilities financing plansneeds.
- Community plans that are kept consistent with the future vision of the General Plan through comprehensive updates or amendments.

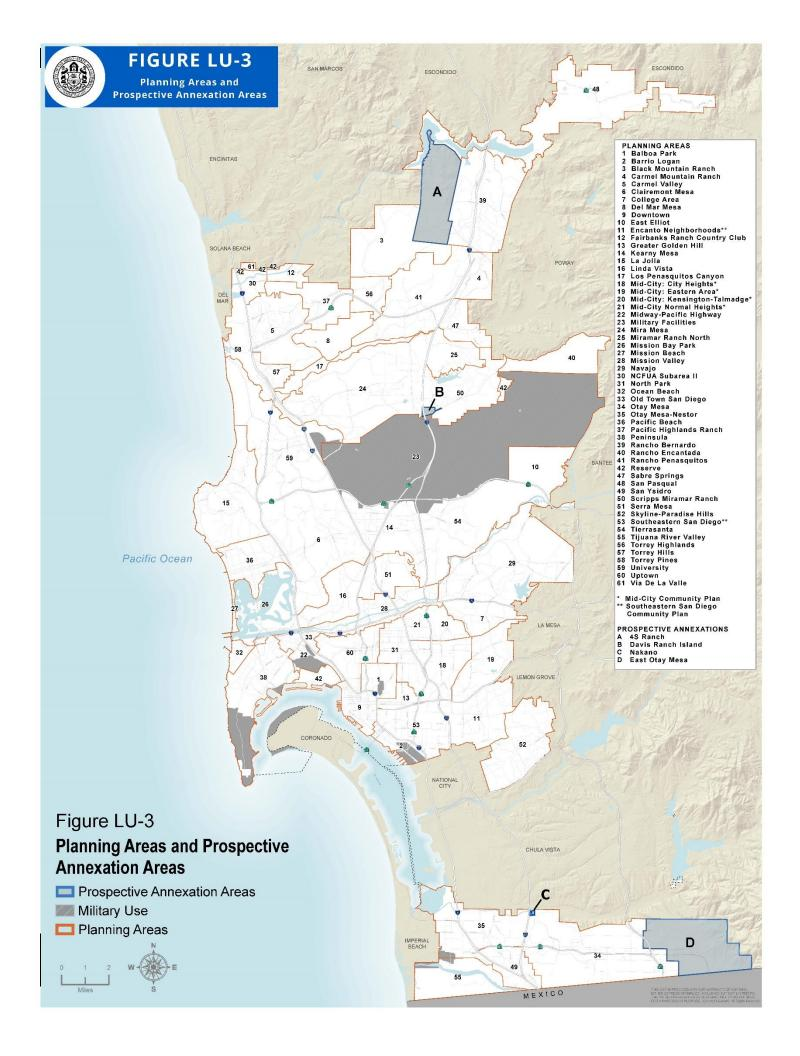
## **Discussion**

## Roles and Relationships - General Plan and Community Plans

The Ccity has more than 5049 planning areas, as illustrated on Figure LU-3, Planning Areas Map.- The community planning program has a long and diverse history, with the earliest community plans being adopted in the 1960s. -Each document is a unique reflection of the issues and trends facing the community and corresponding strategies to implement community goals.

Some planning areas have additionally benefited by the inclusion of even smaller area plans called "precise plans" or "specific plans." -These plans were created to aid these areas due to unique characteristics or needs, or timing of development. They are also part of the General Plan and use of the term "community plan" in the General Plan includes these plans.

Community plans represent a significant and vital component of the Land Use Element since they contain more detailed land use designations and site-specific policy recommendations than is possible at the citywide level. -This structure is necessary because of the <code>GC</code>ity's diverse geography, development patterns, and cultural



and ethnic communities, and other variations. The Housing Element (under separate cover) further characterizes the City's diverse communities into seven typologies: coastal, downtown, limited to military/environment, master planned suburban, newer urban, pre World War II, and post World War II. These areas are identified in the Housing Element on Figure 5, Community Typologies. While the community plan addresses specific community needs, its policies and recommendations must be in harmony with other community plans, the Housing Element (under separate cover), the overall General Plan, and citywide policies. Overall, the General Plan and community plans are intended to be used as a means to maintain or improve quality of life, and to respect the essential character of and to nurture balanced communities that offer opportunities for all San Diego's communities Diegans.

In order to maintain consistency with the Housing Element of the General PlanCity of Villages strategy and state housing law, as well as to further the City's climate goals and greenhouse gas reductions, community plans must continue to identify areas appropriate for both single—familya mix of uses, including opportunities for homes that are suitable for households of all income levels. Additionally, community plans must consider and multifamilyprovide opportunities for people to live near their workplace, where appropriate. Community plans should consider opportunities for homes and mixed-use development, in new growth areas, as well as primarily in already-developed areas where it may be appropriate to modify existing development patterns. additional infill potential exists.

Community plans are also the vehicle for implementing state law pertaining to provision of housing opportunities, and meeting the City's housing needs and regional share goal. -Regional share goals are determined for each local jurisdiction within the San Diego region by SANDAG. -These goals are the projected share of regional housing needs for all income groups, calculated for each five-year Housing Element cycle. -As community plans designate land uses and assign densities, they must preserve or increase planned capacity of residential land uses as needed to ensure compliance with the City's regional share goal. - for new homes. Implementation of community-based goals may cause a shift in densities within or between community planning areas, but together they must maintain or increase overall housing capacity increase overall new home capacity as needed. It is also important for the City to provide balanced communities by creating and maintaining economically and socially diverse communities, which can be achieved by providing a mix of housing types that are suitable for households of all income levels to provide more opportunities for people to live near their workplace.



### **Preparation and Format of Community Plans**

Community plans are to be updated on a regular basis. Community plans are to apply the land use designations discussed in Section B (see Table LU-4, and Tables LU-5 through LU-11 for General and Community Plan Land Use Categories) and provide in a pattern consistent with the City of Villages Strategy and Figure LU-1, Village Climate Goal Propensity, which illustrates the most sustainable areas in San Diego to be developed. Community Plans should pair community-specific designated land uses and with on-the-ground recommendations that will and policies to make possible the implementation of community goals and the General Plan—possible.

In some communities areas that provide opportunities for sustainable and equitable development consistent with the City of Villages Strategy, existing land use designations and implementing zoning may change as a result of the update process. -As a result, established structures or uses that were in compliance with the applicable regulations at the time of their development may no longer comply with existing regulations. -When this occurs, the community

The Community Plan Preparation Manual is a companion document to the General Plan. The manual provides information on process, recommended timeline and steps necessary to carry out the preparation of a community plan. In addition, the manual includes a recommended table of contents with all the major headings or chapters that need to be addressed in the plan. Typically, a community plan will include an introduction or executive summary that addresses the plan vision and environmental setting, and chapters or typical plan elements that cover major community issues, with plan recommendations and implementation measures.

plans should provide direction on whether there are specific nonconforming structures or uses that could be retained or expanded without adversely affecting the community plan. -The Land Development Code describes such uses or structures as "previously conforming" and includes procedures to address how they are regulated. Community plans must be structured to work in concert with the General Plan and to avoid redundancies between the documents. -For example, the General Plan contains overall policies for public spaces, while the community plan would identify specific sites where the public space should be located. -Community plans also provide the level of information and community-specific detail that is needed in order to review and assess proposed public and private development projects.

Public input <u>from multiple sources</u> is essential in ensuring that tailored community needs are addressed in the community plan. <u>Stakeholders Diverse stakeholders</u> in a community, along with the recognized community planning group, play a major role and are key partners in creating a plan that sets forth a joint vision for the

future of a community. -Community plans should be prepared through equitable and inclusive community engagement with people that are representative of the demographics of the population of the community.

## **Public Facilities Planning**

The City must carefully balance how to accommodate growth while also requiring the timely provision city has a comprehensive network of public spaces and facilities. Each community must have the opportunity to establish, through its adopted community plan and that provide important services to the city. Expanding public spaces and facilities financing plan, a specific frameworkto meet the growing needs of the city is critical to prioritize the provision of providing a high quality of life. Community plans may incorporate community priorities and preferences regarding needed public facilities and services. facilities and community-specific criteria to define and describe the desired character and location of needed facilities. Additionally, each new development proposal must be carefullycomprehensively evaluated to determine both its benefit to, and impact upon the community to ensure that it contributes any impacts to public facilities commensurate with the level of impact, and services are identified and addressed. More information on providing facilities and services can be found under the Public Facilities, Services, and Safety Element.

## **Plan Implementation**

Community plans and public facilities financing plans are frequently used by recognized community planning groups, community stakeholders, the City Council, the Planning Commission, City staff, property owners, developers, other public agencies, and others. Therefore, community plans must be understandable documents that deliver clear recommendations which will be implemented via their translation into everyday decisions made pertaining to their communities. -Plan implementation will occur through a variety of mechanisms including private and public development projects and programs, application of zoning and development regulations, and public and private partnerships (see also LU Section F).

- LU-C.1. Establish each community plan as an essential and integral component of the City's General Plan with clear implementation recommendations and links to General Plan goals and policies.
  - a. Develop community plan policies that-implement citywide goals-and-address community or neighborhood-specific issues;-such policies may be more detailed or restrictive than the General Plan as needed (see also LU C.1.c. and LU C.2.).
  - b. Rely on community plans for site-specific land use and density



- designations and recommendations.
- c. Maintain consistency between community plans and the General Plan, as together they represent the City's comprehensive plan. -In the event of an inconsistency between the General Plan and a community plan, action must be taken to either: 1) amend the community plan, or 2) amend the General Plan in a manner that is consistent with the General Plan's Guiding Principles.
- LU-C.2. Prepare community plans to address aspects of development that are specific to the community, including: distribution and arrangement of land uses (both public and private); the local street and transit network; location, prioritization, and the provision of existing and planned public facilities; community and site-specific urban design guidelines; urban design guidelines addressing the public realm; community and sitespecific recommendations to preserve and enhance natural and cultural resources; and coastal resource policies (when within the Coastal Zone).
  - a. Apply land use designations at the parcel level to guide sustainable and equitable development within a community.
    - 1. Include land use designations that support infill residential, and mixed-use development near employment, shopping, schools, recreation, transit, and walking/rolling and bicycling infrastructure.
    - \_Include a variety of residential densities<del>, including mixed</del> use, to increase the amount of housing types and sizes and provide affordable housing opportunities for more affordable homes in all communities.
    - \_Designate open space and evaluate publicly-\_owned land for future dedication and privately-owned lands for acquisition or protection through easements.
    - Evaluate employment land and designate according to its role in the community and in the region.
    - Designate land uses with careful consideration to fire evacuation routes in accordance with Section D: Fire-Rescue of the Public Facilities, Safety and Services Element; also consider hazard areas including areas affected by flooding and seismic risk as identified by Figure CE-5 Flood Hazard Areas and Figure PF-9 Geo-technical and Relative Risk Areas.
  - b. Draft each community plan with achievable goals, and avoid creating a

- plan that is a "wish list" or a vague view of the future.
- c. Provide plan policies and land use maps that are detailed enough to provide the foundation for fair and predictable land use planning.
- d. Provide detailed, site-specific recommendations for village sites.
- e. Recommend appropriate implementation mechanisms to efficiently implement General Plan and community plan recommendations.
- f. Establish a mobility network to effectively move workers and residents community members.
- g. Update Incorporate input from the applicable community regarding needed/desired public facilities financing plan to assure that public facility demands are adjusted to account for changes inaccommodate future land use and for updated costs associated with new public facilities growth as part of ongoing community plan implementation.
- LU-C.3. Maintain or increase Increase the Ccity's supply of land designated for various residential densities as community plans are prepared, updated, or amended.
- LU-C.4. Ensure efficient use of remaining land available for residential development and redevelopment by requiring that new development meet the density minimums of applicable plan designations.
- LU-C.5. Draft, update, and adopt community plans with a schedule that ensures that a community's land use policies are up-to-date and relevant, and that implementation can be achieved.
  - a. Obtain public input from a variety of sources, including but not limited to, community-based organizations, community planning groups, surveys, in-person events and online forums, as well as electronic, written, and verbal communication from individuals and organizations to ensure public participation that is representative of the demographics of the community's population.
  - h.b. Utilize the recognized community planning group meeting as the primarya vehicle to ensure public participation, in addition to engaging with general community members in ways that will best ensure that input received is representative of the community's demographics.
  - i.c. Include all community residents members, property owners, business owners, civic groups, community-based organizations, and agencies, and City departments who wish to participate in both land use and public facilities planning and implementing the community vision.

#### Land Use and Community Planning Element



- <u>i.d.</u>Concurrently update plans of contiguous planning areas in order to comprehensively address common opportunities such as open space systems or the provision of public facilities and common constraints such as traffic congestion.
- Review existing and apply new zoning at the time of a community plan LU-C.6 update to assure that revised land use designations or newly-applicable policies can be implemented through appropriate zones and development regulations (see also LU Section F).

## D. Plan Amendment Process

## Goals

- Approve plan amendments that better implement the General Plan and community plan goals and policies.
- Clearly define the process for amendments to community plans.
- Allow for changes that will assist in enhancing and implementing the community's vision for a community plan.

## **Discussion**

The General Plan is a comprehensive and long-range document; it is adopted to express a citywide vision for the future and to guide how that vision is implemented through private and public development. -Although the vision remains constant, the means of its achievement are more subject to changing demographics, technologies, economics, and federal and state laws. -As such, the General Plan must be a flexible document, allowing for changes that ultimately assist in enhancing and implementing the vision. -Too many, too frequent or inappropriate changes, however, can diminish the expressed vision, and sidetrack its implementation. Additionally, the City's approach to community-based land use plans means that any changes to land use or density or intensity is made to one of the City's 50+ community plans. -An amendment to a precise plan or specific plan is also a community plan and General Plan amendment.

It is necessary, therefore, to establish a fair, orderly, and well-<u>defined</u> process to govern how amendments occur.- This process will ensure that all proposed amendments are reviewed for internal consistency with the vision, values and goals of the General Plan. -The General Plan Amendment Manual, a companion document to the General Plan, contains specific guidance on when an amendment is required, issues to be addressed through processing, and recommended timelines.

### Initiation of Privately-Proposed Plan Amendments

The Ccity is one of a few jurisdictions that requires either Planning Commission or City Council initiation of a plan amendment before a privately-proposed plan amendment process and accompanying project may actually proceed. The initiation process has been in effect since 1986 in response to intense development activity in the 1979 Progress Guide & General Plan's "Planned Urbanizing Area." The process was first placed in Council Policy 600–35 which also required "batching" of privately-proposed community plan amendments. -Subsequently, it was moved to the Land Development Code prior to being moved into the 2008 General Plan.

While the initiation is the first point of consideration by a decision-maker (the Planning Commission or City Council), it is a limited decision. It is neither an approval nor denial of the subsequent plan amendment and accompanying development proposal. Occasionally, privately initiated plan amendments are presented without a development proposal, if an applicant wants to see if the amendment will be approved prior to submitting a project. The purpose of the hearing is not to discuss the details of the development proposal, but rather focus upon the more fundamental question of whether the proposed change to the General Plan is worthy of further analysis based upon compliance with the initiation criteria (provided below).

Although applicants have the right to submit amendment requests to the City, not all requests merit study and consideration by City staff and the decision-makers. The initiation process allows for the City to deny an application for amendment if it is clearly inconsistent with the major goals and policies of the General Plan. -Most importantly, the initiation process allows for early public knowledge and involvement in the process as a whole. -Additionally, the Planning Commission has the opportunity to advise City staff to evaluate specific factors during the processing of the proposed plan amendment.

## **Initiation of City-Proposed Plan Amendments**

Most City-proposed plan amendments occur through established work programs and do not undergo an initiation process. However, initiation is still required when a Ccity-proposed plan amendment includes land use designation changes in order to allow an opportunity for an early input from the Planning Commission or City Council, the recognized community planning group for the area, and the broader public.

#### **Technical Amendment Initiation Process**

This process was established to correct errors or omissions, or to benefit the public health, safety and welfare as expeditiously as possible. In this narrowly-constructed process, the decision to initiate is a staff-level one; however, the actual plan



amendment process is the same as for privately-proposed plan amendments. Initiation is typically based on City identification of an issue, however, a request may be considered from a private party.

### **Public Hearing Process for Plan Amendments**

After initiation, a plan amendment may be processed and brought forward to a public hearing, subject to the permit processing, environmental review, and public hearing procedures specified in the Land Development Code. The Planning Commission and the City Council will consider the factors as described in LU-D.10 and LU-D.13 in making a determination to approve or deny the proposed amendment during the public hearings.

The post-initiation process for City-proposed land use plan amendments is identical to that for privately-proposed amendments. Where an amendment is communityspecific, City staff will work with the affected community. When an amendment addresses a citywide issue or has larger-area implications, City staff will work with multiple communities or the Community Planners Committee, and the Planning Commission during the review and hearing process.

## **Policies**

#### Land Use Plan Amendment

- LU-D.1. Require a General Plan and community plan amendment for proposals that involve: a change in community plan adopted land use or density/intensity range; a change in the adopted community plan development phasing schedule; or a change in plan policies, maps, and diagrams. (Note: state law mandates that General Plan and community plan amendments are not to be required for projects utilizing state mandated housing density bonuses.)
- LU-D.2.—Require an amendment to the public facilities financing plan concurrently with an amendment to the General Plan and community plan when a proposal results in a demand for public facilities that is different from the adopted community plan and public facilities financing plan. Evaluate the public facilities needs associated with any amendment and identify additional investments needed to serve any new development.
- LU-D.3. Evaluate all privately-proposed plan amendment and City-initiated land

- use designation amendment requests amendments through the plan amendment initiation process and present the proposal to the Planning Commission or City Council for consideration.
- LU D.4. During a community plan update process, community plan amendment requests will be accepted until the final land use scenarios have been established.
- <u>LU-D.5LU-D.4</u>. Maintain and update on a regular basis a database of land use plan amendments approved by the City in order to create an annual reportregular reports for tracking of land use plan amendments.

#### **Technical Amendment Initiation**

- LU-D.65. Initiate a technical amendment without the need for a public Planning Commission hearing when the City determines, through a Single Discipline Preliminary Review, that the proposed amendment is appropriate in order to:
  - a. Correct a map or text error, and/or omission made when the land use plan was adopted or during subsequent amendments and/or implementation;
  - b. Address other technical corrections discovered during implementation;
  - c. Ensure the public health, safety, and welfare;
  - d. Establish the location and design of a public facility already identified in the adopted Capital Improvements Program;
  - e. Comply with changes in state or federal law or applicable findings of a court of law; or
  - f. Revise language concerned solely with a process or procedural matter or an appendix to update information.
- LU-D.76. Subject technical amendments to the same post-initiation processing, review, and input procedures that are required for privately-proposed plan amendments, except where there is an obvious mistake that can be corrected by references to City Council approved documents on file, or by reference to the legislative record.

#### **Criteria for Initiation of Amendments**

LU-D.87. Require that General Plan and community plan amendment initiations (except those determined to be technical as specified in LU-D.65, or initiated by City Council) be decided by the Planning Commission with the ability for the applicant to submit a request to the City Clerk for the City Council to consider the initiation if it is denied. The applicant must file the



- request with the City Clerk within 10 business days of the Planning Commission denial.
- LU-D.8. General Plan and community plan amendments that increase residential density and/or mixed-use intensity in community plan designated Village areas are exempt from the initiation requirement if they demonstrate conformance with all of the three initiation criteria in Policy LU-D.10.
- LU-D.9. Recognize the ability of the City Council to initiate a General Plan and community plan amendment when direction is received through a vote of the City Council without demonstration of meeting the initiation criteria to prepare a plan amendment.
- LU-D.10. Require that the recommendation of approval or denial to the Planning Commission be based upon compliance with all of the three initiation criteria as follows:
  - a. The amendment request appears to be consistent with the goals and policies of the General Plan and community plan and any community plan specific amendment criteria; b) the;
  - b. The proposed amendment provides additional public benefit to the community as compared to the existing land use designation, density/intensity range, plan policy or site design; and c) public
  - <u>Public</u> facilities appear to be available to serve the proposed increase in density/intensity, or their provision will be addressed as a component of the amendment process.
- LU-D.11. Acknowledge that initiation of a plan amendment in no way confers adoption of a plan amendment, that neither staff nor the Planning Commission is committed to recommend in favor or denial of the proposed amendment, and that the City Council is not committed to adopt or deny the proposed amendment.

## **Plan Amendment Processing**

- LU-D.12. Evaluate specific issues that were identified through the initiation process, whether the proposed amendment helps achieve long term community goals, as well as any additional community-specific amendment evaluation factors.
- LU-D.13. Address the following standard plan amendment issues prior to the Planning Commission decision at a public hearing related to: 1
  - Level and diversity of community support; a

- Appropriate size and boundary for the amendment site;
- Provision of additional benefit to the community; i
- Implementation of major General Plan and community plan goals, especially as related to the vision, values and City of Villages strategy; and provision of public facilities.
- Provision of public facilities.
- LU-D.14. Consider consolidating multiple concurrent land use plan amendment proposals to analyze and assess the impacts of the development projects and the land use changes cumulatively.

# **E.** Planning for Coastal Resources

#### Goals

- Certification of community plans as the City of San Diego's Local Coastal Program (LCP) Land Use Plans.
- Preservation and enhancement of coastal resources.

#### **Discussion**

The land uses and implementing zones, which are adopted as part of each community plan update, meet the Coastal Act's requirement that coastal land use provisions be sufficiently detailed to indicate the kind, location, and intensity of land uses. Coastal protection and enhancement strategies vary within each of the 18 planning areas within the Coastal Zone, but all are prepared consistent with a standardized framework of issues modeled upon the Coastal Act policies. Community planning areas wholly or partially located within the Coastal Zone include: Barrio Logan/Harbor 101, Ocean Beach, Carmel Valley, Otay Mesa/Nestor, Del Mar

Mesa, Pacific Beach, La Jolla, Pacific Highlands Ranch, Midway—Pacific Highway Corridor,
Peninsula, Mira Mesa, Torrey Hills, Mission Bay Park, Tijuana River Valley,
Mission Beach, Torrey Pines, University, and Proposition A Lands – formerly known as "North City Future Urbanizing Area" (See Section J).

Within the Coastal Zone, there are several categories of land associated with different types of permit authority. The City has the authority to issue Coastal Development Permits for areas of the Coastal Zone where the Coastal Commission has certified the LCP land use plan and related Implementation Program in the form of code regulations. This constitutes a majority of the area within the Coastal Zone and these areas are known as "Coastal Commission certified areas." These certified areas can lie within appealable as well as non-appealable areas. For instance, if a

#### Land Use and Community Planning Element



coastal development permit falls within the appealable area, then the decision involving this development is appealable to the Coastal Commission. -On the other hand, if a coastal development permit falls within the non-appealable area, then the final decision rests with the City and is not appealable to the Coastal Commission.

"Areas of deferred certification" constitute another category of land in the Coastal Zone. In these areas, the Coastal Commission has not yet certified the City's land use plan, and therefore retains coastal development permit authority. There are also "areas" Areas of original jurisdiction" or "Coastal Commission permit jurisdiction" that are not a part of the City's LCP and where the Coastal Act intends jurisdiction and permit authority to remain with the Coastal Commission.

## **Policies**

- LU-E.1. Incorporate community-specific policies into Coastal Zone community plans during community plan updates and/or amendments to address the Coastal Act policies' direction regarding biological resources and geologic stability, circulation, parking, beach impact area, public access, recreational opportunities, visitor-serving, and visual resources.
- LU-E.2. Ensure consistency of all coastal planning policies with the regional, citywide, and other community-specific planning policies included in each General Plan Element.
- Ensure that community plans contain policies to implement Chapter 3 of LU-E.3. the Coastal Act and that the Land Development Code contains provisions to fully implement those policies.

## F. Consistency

#### Goal

- Zoning concurrent with community plan updates and amendments to ensure consistency with community plan land use designations.
- Zones or development regulations to better implement updated community plans.

## **Discussion**

As the California General Plan Guidelines 200317 state, "the success of a general plan, and in particular the land use element, rests in part upon the effectiveness of a

consistent zoning ordinance in translating the long-term objectives and policies contained in the plan into everyday decisions." Despite the fact that state law exempts charter cities from a zoning consistency requirement, it is the City's practice to apply zoning that is consistent with community plan land use designations to ensure their implementation.

The General Plan provides an overarching land use pattern and growth strategy based on the City of Villages Strategy. The City's adopted land use plans provide guidance and set the framework for the implementing regulations found in the Land Development Code. The Land Development Code structure was established purposefully to enable the addition of use packages or development regulation packages when plan policies call for zoning solutions beyond those already adopted in the code.

- LU-F.1. Apply existing or new Land Development Code zone packages or other regulations as needed to better implement the policy recommendations City of Villages strategy and policies of the General Plan; land use designations of the community plans; other goals and policies of the community plans; and community-specific policies and recommendations.
- LU-F.2. Review public and private projects to ensure that they do not adversely affect the General Plan and community plans. Evaluate whether proposed projects implement specified land use, density/intensity, design guidelines, and other General Plan and community plan policies including open space preservation, community identity, mobility, and the timing, phasing, and provision of public facilities (see Public Facilities Element, Section C).
- LU-F.3 Create and apply incentive zoning measures to achieve the desired mix of land uses, housing and public benefits consistent with the City of Villages Strategy.
  - a. Continue to provide incentives to development proposals that contribute to the provision of affordable housing, environmental:
    - Affordable and diverse housing types, overall housing production,
    - Environmental enhancement, urban design, and energy conservation, as well as those that provide and assist in meeting greenhouse gas emission reduction goals,
    - Urban design and public spaces, and
    - <u>Public</u> facilities and amenities over and above regulatory requirements.
  - g.b. Ensure that the granting of development incentives does not

#### Land Use and Community Planning Element



result in an adverse impact upon health, welfare, and safety of the surrounding community or upon any designated cultural and/or historic resource to the extent required by state law.

The provision of development incentives should be re-evaluated on a regular basis to be certain that the granting of incentives remains in proportion with the benefits derived.

# G. Airport Land Use Compatibility

#### Goal

- Protection of the health, safety, and welfare of persons within an airport influence area by minimizing the public's exposure to high levels of noise and risk of aircraft accidents.
- Protection of public use airports and military air installations from the encroachment of incompatible land uses within an airport influence area that could unduly constrain airport operations.

### **Discussion**

Airports affect future land uses and, at the same time, land uses can affect airports in that incompatible land uses can restrict airport operations or lead to the closure of an airport. The city evaluates the siting and expansion of public and private-use airports, heliports, and helipads/helistops. The state requires that the San Diego County Regional Airport Authority Board, as the Airport Land Use Commission (ALUC), prepare Airport Land Use Compatibility Plans for each public-use airport and military air installation in the county. For military air installations, the state also requires that the ALUC prepare the compatibility plans consistent with the Air Installation Compatible Use Zone study prepared by the military. -Refer to the Mobility Element, Section H for the location and description of the airports and military air installations in the <u>GC</u>ity.

A compatibility plan addresses compatibility between airports and future land uses that surround them by addressing noise, overflight, safety, and airspace protection concerns to minimize the public's exposure to excessive noise and safety hazards within the airport influence area for each airport over a 20-year horizon. -Since the ALUC does not have land use authority, the City implements the compatibility plan through land use plans, development regulations, and zoning ordinances.

When a compatibility plan is amended or updated, the City is required to submit the land use plans (general plan and community plans) that are within an airport

influence area to the ALUC for a consistency determination. -At the same time an action is proposed to amend or update a land use plan, airport plan, development regulation, and zoning ordinance within an airport influence area, the City is required to submit these actions to the ALUC for a consistency determination prior to adoption of the action. -The City can revise the proposed action or amend the affected land use plans to meet the ALUC's determination, or the City Council may overrule their determination by a two-thirds vote if it makes specific findings that the proposed action is consistent with the purposes of: protecting public health, safety, and welfare; minimizing the public's exposure to excessive noise; and minimizing safety hazards within areas surrounding the airport. When a compatibility plan is amended or updated, the City is required to submit development projects that are within an airport influence area to the ALUC for a consistency determination prior to the City Council amending the affected land use plans to meet the ALUC's determination, or the City Council overruling the ALUC determination.

### **Compatibility Factors**

The compatibility factors (safety, airspace protection, noise, and overflights) vary by airport. Though the intent to protect public health, safety, and welfare is the same, land use policies are specific to each airport and community plan. The following sections identify the planning process and factors the City would consider when evaluating General Plan and community plan policies and future land use designations to ensure consistency with a compatibility plan.

## Safety

When designating future land uses, the City evaluates the consequences and severity of an accident if one were to occur, the number of people in high accident risk areas, the proposed land use densities and intensities, and the consistency with the compatibility plan for the area. The City evaluates critical land uses and infrastructure in high accident risk areas to limit future locations. Critical land uses include children's schools, <a href="childcare">childcare</a> centers, hospitals, convalescent homes, places of worship, and other uses in which the mobility of occupants is effectively limited. Critical infrastructure includes power plants, electrical substations, public communications facilities, and other facilities in which the damage or destruction of the facility would cause adverse effects to public health and welfare beyond the vicinity of the facility.

## Airspace Protection

Although the Federal Aviation Administration (FAA) has no authority to regulate or control the use of land around airports, using defined height standards, it informs development project applicants, the Airport Land Use Commission, and the City whether a proposed development would be an obstruction to air navigation and, if

#### Land Use and Community Planning Element



so, whether the obstruction would create a hazard. The FAA requires that project applicants notify the FAA prior to seeking a permit for construction. -If the FAA determines that a proposed development is a hazard to air navigation, the state requires that the proposed development obtain state approval and the ALUC requires that the development obtain a consistency determination with the compatibility plan for the area. -The particular hazards of concern are structures that pose an airspace obstruction, land uses that create wildlife hazards, particularly related to birds, and land use characteristics that create visual or electronic interference with air navigation. -The FAA relies on the state and cities to implement its height standards as defined in Code of Federal Regulations Title 14, Part 77. -For existing or future uses, airport operators can purchase or have avigation easements dedicated from a property owner to prohibit the development of structures or growth of trees, or prohibit visual and electrical interference in the acquired airspace.

## Noise

Refer to the Noise Element for an additional discussion regarding airport noise associated with aircraft operations within the city, and the Land Use - Noise Compatibility Guidelines for determining land use compatibility.

## **Overflights**

Overflights of aircraft can be bothersome to people who are sensitive to the presence of aircraft overhead. -Depending on the location, dedication of avigation easements or recorded deed, notices can be required to assure that future property owners are aware of the possibility that aircraft operating may be overhead. The state also requires real estate disclosures for all property transactions within an airport influence area.

- LU-G.1. Work with the ALUC to develop policies that are consistent with the state and federal regulations and guidelines, that balance airport land use compatibility goals with other citywide and regional goals, and that emphasize the major airport land use compatibility factors.
- LU-G.2. Submit all amendments and updates to the General Plan, community plans, specific plans, airport plans, development regulations and zoning ordinances affected by an airport influence area to the ALUC to ensure that they are consistent with the Airport Land Use Compatibility Plan or have the City Council take steps to overrule the ALUC.
- LU-G.3. Submit the General Plan, community plans, and specific plans affected by

- an airport influence area to the ALUC after the adoption or amendment to an Airport Land Use Compatibility Plan to ensure that they are consistent or have the City Council take steps to overrule the ALUC.
- LU-G.4. Submit development projects affected by an airport influence area to the ALUC after the adoption or amendment to an Airport Land Use Compatibility Plan to ensure that they are consistent up until the time that the ALUC has determined the General Plan, community plans, and specific plans consistent with the Airport Land Use Compatibility Plan or have the City Council take steps to overrule the ALUC.
- LU-G.5. Implement the height standards used by the FAA as defined by Code of Federal Regulations Title 14, Part 77 through development regulations and zoning ordinances.
- LU-G.6. Require that all proposed development projects (ministerial and discretionary actions) notify the FAA in areas where the proposed development meets the notification criteria as defined by Code of Federal Regulation Title 14, Part 77.
  - a. Require that all proposed development projects that are subject to FAA notification requirement provide documentation that FAA has determined that the project is not a Hazard to Air Navigation prior to project approval.
  - b. Require that the Planning Commission and City Council approve any proposed development that the FAA has determined to be a Hazard to Air Navigation once state and ALUC requirements are satisfied.
- LU-G.7. Evaluate the siting and expansions of airports, heliports, and helipads/helistops on the basis of aviation and land use need and potential safety and noise impacts on existing and planned surrounding land uses.
- LU-G.8. Submit all airport/heliport master plans and development plans to the ALUC prior to City Council adoption.
- LU-G.9. Coordinate with the Navy and Marine Corps to ensure that future land use and General Plan, community plan, specific plan, development regulations and zoning ordinances amendments are consistent with the Air Installation Compatible Use Zone study for military air installations.
- LU-G.10. Encourage civilian and military airport operators, to the extent practical, to:
  - Ensure safe airport operations to minimize noise and safety concerns;
  - Purchase land within the airport runway protection zone, given available funding sources, to protect airport operations; and



Obtain avigation easements or deed restrictions from property owners within the airport influence area to prevent air navigation obstructions and increase awareness of aircraft operating overhead.



## H. Balanced Communities and Equitable Development

#### Goals

- Ensure diverse and balanced neighborhoods and communities with housing available for households of all income levels.
- Community and neighborhood-specific strategies and implementation measures to achieve equitable development.

### **Discussion**

"Balanced communities" typically refer to communities that have a diverse collection of housing types that are suitable for households of various income levels. Balanced communities can contribute toward achievement of a fair and equal society, and have the additional advantage of providing more people with the opportunity to live near their work. Equitable development refers to new development that contributes to the economic and social diversity and stability of the community, particularly on current lower-income community members.

The City strives to eliminate disparities and to provide access to necessary services and resources, including housing. Fair housing occurs when individuals of similar income levels in the same housing market have the same range of housing choice available to them regardless of their characteristics as protected under local, State, and Federal laws. It is important to the City that all community members have fair housing choice, free from discrimination on the basis of race/ethnicity, religion, sex, marital status, ancestry, national origin, color, familial status or disability, and other characteristics protected by the California Fair Employment and Housing Act, the California Government Code, and other State and Federal fair housing and planning laws.

Affirmatively furthering fair housing means taking meaningful actions that together address significant disparities in housing needs and in access to opportunity by replacing segregated living patterns with truly integrated and balanced living patterns; transforming racially and ethnically concentrated areas of poverty into areas of opportunity; and fostering and maintaining compliance with civil rights and fair housing laws. The City adopted Council Policy 600–19 in 1972 to foster balanced community development in the £city, with a primary objective to distribute low and moderate-income housing throughout the £city. However, this policy has proven difficult to implement. More recent initiatives Initiatives to increase the supply and distribution of affordable housing include the Inclusionary Housing Ordinance (adopted in 2003, amended in 2022), the City of Villages strategy (2002), the Housing Element update (2006), and the remainder of the General Plan update (2008). And the Housing Element update (2021). More recent citywide initiatives to support the



development of balanced and equitable communities and affirmatively further fair housing include Parks for All of Us, which included the adoption of a Parks Master Plan and amendment to the Recreation Element (2021), Build Better SD, which included an amendment to the Public Facilities, Services and Safety Element (2022), and a variety of other efforts.

An important program that supports the development of affordable housing across the city is the Inclusionary Housing Ordinance (adopted in 2003 and amended in 2022). The Inclusionary Housing Ordinance requires all new residential developments of twofive units or more within the Coastal Overlay Zone and ten units or more outside of the Coastal Overlay Zone to provide affordable housing through a variety of methods. The required affordable housing unitshomes are either provided on the same site as the market-rate units, on a different site within the same community planning area, or through developer payment of in-lieu fees which are deposited into the Affordable Housing Trust Fund for priority use in the same community planning area from which the funds were collected. The determination to utilize these funds to assist in the development of affordable housing project elsewhere would be conducted by the Housing Commission.

The City of Villages strategy also strives to increase housing supply and diversity through the development of compact, mixed-use villages in targeted areas. This strategy helps to achieve some of the jobs/housing benefits of balanced communities at a broader scale by encouraging better links from homes to jobs and services throughout the region. Through an interlinked network of villages—Even if they are not located in the same community, jobs, housing, and specialized services could be made more accessible to each other even if they are not located in the same community.through an interlinked network of villages. It is anticipated that individual villages located throughout the Ccity will offer unique mixes of uses and services, as well as opportunities for affordable housing and employment. Village sites are to contribute to citywide needs and are to function as an integrated part of the community and Ccity.

Implementation of the City of Villages strategy carries a risk of gentrification. -The term gentrification has various definitions. The definition used here Gentrification is "typically considered the process by which higher-income households displace lower-income residents households of a neighborhood, changing especially when the essential character and flavor of that neighborhood." changes to reflect the preferences and needs of the higher-income households while the preferences and needs of lower-income households are overlooked. The negative aspects of gentrification can

<sup>&</sup>lt;sup>1</sup> Maureen Kennedy and Paul Leonard, Dealing With Neighborhood Change: A Primer on Gentrification and Policy Changes. (The Brookings Institution Center on Urban and Metropolitan Policy, April 2001) p.5.

be minimized if equitable development is achieved. Equitable development is defined as "the creation and maintenance of economically, which can and socially diverse should be addressed through various anti-displacement measures.

The City aims to create multi-generational urban communities that are stable over the long term, through means that generate a minimumprioritize the well-being and quality of transition costs that fall unfairly life for all community members. Policy LU-H.8 focuses on lower income residents." fostering inclusive neighborhoods that support families with children and intergenerational households, encourage community interaction, and provide safe, convenient, enjoyable and accessible public amenities.

Balanced commercial development in the <code>Ccity</code>'s communities and quality of life assets, such as recreational opportunities, mobility, unique neighborhoods, and an active public life are important components vital to the future of San Diego. As San Diego's population grows and developable <code>vacant</code> land <code>decreasescontinues to</code> <code>decrease</code>, many communities have experienced changes in the mix of commercial land uses because of rising rents. There are actions that <code>Actions</code> can be taken to address the shortages of <code>more</code> affordable commercial spaces available to new entrepreneurs and growing businesses. The community plan update process will provide an opportunity to identify what type of business growth is desirable in each community through a public process.

- LU-H.1. Promote Affirmatively further fair housing choice, promote equal housing opportunity, and promote the development of balanced and equitable communities that take into account community-wide involvement, participation, and needs.
  - a. Plan village development with the involvement of a broad range of neighborhood, and business, and recognized community planning groups stakeholders, including traditionally underserved communities, and take into consideration of the needs of individual neighborhoods, available resources, and willing partners.
  - b. Invest strategically in public infrastructure and offer development incentives that are consistent with the neighborhood's vision.
  - c. Recognize the important role that schools play in neighborhood life and look for opportunities to form closer partnerships among local schools, residents community members, neighborhood groups, and the City with the goal of improving public education.

<sup>&</sup>lt;sup>2</sup> Kennedy and Leonard, p.4.



- d. Ensure that neighborhood development and redevelopment addresses the needs of older people, particularly those disadvantaged by age, disability, or poverty, and children and young adults.
- e. Provide affordable housing opportunities within the community to help offset the displacement of the existing population.
- f. Provide a full range of senior housing from active adult to convalescent care in an environment conducive to the specific needs of the senior population.
- g. Plan for more homes in village areas that are located in communities with high economic opportunity.
- LU-H.2. Provide affordable housing throughout the City so that no single area experiences a disproportionate concentration city, especially in high-resource areas and in proximity to transit and walking/rolling and biking infrastructure.
- LU-H.3 Provide a variety of housing types and sizes with varying levels of affordability in residential and village developments.
- LU-H.4. Strive for balanced commercial development (see also Economic Prosperity Element, Section B).
  - a. Support communities' efforts to identify the desired business growth model for their area and implement a strategy to achieve that goal.
  - b. Encourage greater opportunities for local ownership of businesses and/or assets.
  - c. Ensure that commercial districts are balanced and do not exclude the retail, employment, and service needs of local residents community members.
  - d. Encourage local employment within new developments and provide entrepreneurial opportunities for local residents community members.
  - e. Assist existing business owners in accessing programs that can provide financial assistance and business consulting services. Such programs include Small Business Administration loans, façade renovation, and other Redevelopment Agency financial assistance.
  - f. Consider, in redevelopment and community plan update and amendment processes, where businesses displaced by commercial gentrification can be relocated.

- LU-H 5. Strive for accessible and equitably distributed social services throughout the <u>Cc</u>ity.
- LU-H.6. Provide linkages among employment sites, housing, and villages via an integrated transit system and a well-defined pedestrian and bicycle network.
- LU-H.7. Provide a variety of different types of land uses within a community in order to offer opportunities for a diverse mix of uses and to help create a balance of land uses within a community (see also LU-A.7).

## Thriving Communities for Families and Multi-Generational Homes

- LU-H.8. Foster inclusive neighborhoods that support families with children and intergenerational households, encourage community interaction, and provide safe, convenient, enjoyable and accessible public amenities.
  - a. Inclusive Housing: Plan for homes suitable for all households, including families with children and intergenerational households, to support flexible living arrangements and amenities that promote happy and healthy homes.
  - b. Child Friendly and Women+ Friendly Communities: Create spaces where children can grow, learn, create, imagine and play across all neighborhoods and communities. Foster environments where children and women+ feel safe to enjoy and use surrounding public spaces so they can most fully experience and participate in their community.
  - c. Community-Serving Infrastructure: Build infrastructure to meet the needs of existing and new homes and businesses.
  - d. **Community-Serving Businesses/Stores:** Support commercial services, including access to healthy, affordable and fresh food, that people can safely and conveniently access in their community.
  - e. Accessible Parks: Provide safe and enjoyable parks that can be reached safely by walking/rolling and biking.
  - f. Interconnected Communities: Provide a variety of activities within parks and public spaces that promote community interaction and social cohesion by encouraging people of different ages and backgrounds to engage, connect and grow.
  - g. Noise-Sensitive Homes: Plan for homes that are free from noise to ensure children and adults are able to sleep without unreasonable



interruption; promote the use of noise-reducing materials and construction techniques in housing design to create peaceful and restful living environments and ensure compatibility between types of development.

- h. Vibrant Streetscapes: Maintain streets so that they are clean and free of litter, with public art and recreational amenities that make them enjoyable to spend time using.
- i. Accessible Libraries: Build libraries equipped with diverse resources and programming for community members of all ages that cater to the interests and needs of the local community.
- j. Safe School Routes: Provide safe routes to schools so children and parents can walk/roll and bike to school.

## I. Environmental Justice

Note: An Environmental Justice Element is being developed through a separate initiative and will replace this section upon its adoption. To learn more about the Environmental Justice Initiative please visit: https://www.sandiego.gov/planning/environmentaljustice-element

## Goals

- Ensure a just and equitable society by increasing public outreach and participation in the planning process.
- Equitable distribution of public facilities, infrastructure, and services throughout all communities.
- Improve mobility options and accessibility in every community.
- Promote and ensure environmental protection that will emphasize the importance of safe and healthy communities.

## **Discussion**

Environmental justice is defined in federal and state law as "the fair treatment of people of all races, cultures and income levels with respect to the development, adoptions, implementation and enforcement of environmental laws, regulations and policies." Environmental justice is achieved when everyone, regardless of race, culture, gender, disabilities, or income, enjoys the same degree of protection from

environmental and health hazards. -Furthermore, it is also achieved when everyone has equal access to, and meaningful participation in, the decision-making process to have a healthy environment in which to live, learn, and work. It is more than an important goal in land use and transportation planning; it is a prerequisite in obtaining federal transportation funds and other grant monies. -Additionally, the state of California has an expectation that local governments will adopt policies to ensure the provision of the equitable distribution of new public facilities and services, and to expand opportunities for transit-oriented development, among other considerations.

The City of Villages strategy and emphasis on transit system improvements, transit-oriented development, and the citywide prioritization and provision of public facilities in underserved neighborhoods is consistent with environmental justice goals. The following policies are designed to address environmental justice through broadening public input, determining the benefits and burdens of transportation projects, and designing and locating public facilities that are accessible to all. Broadening public input means obtaining comments and opinions from the community in the beginning stages of a process and ensuring that the public understands the pros and cons of available options. This will allow the community to be able to make an informed decision based on their direct participation in the process and understanding of options.

## **Policies**

## **Planning Process**

- LU-I.1. Ensure environmental justice in the planning process through meaningful public involvement.
  - a. Assure potentially affected community <u>residentsmembers</u> that they have opportunities to participate in decisions that affect their environment and health, and that the concerns of all participants involved will be considered in the decision-making process.
  - b. Increase public outreach to all segments of the community so that it is informative and detailed in terms of process and options available to the community.
  - c. Consult with California Native American tribes to provide them with an opportunity to participate in local land use decisions at an early planning stage, for the purpose of protecting, or mitigating impacts to cultural places.
- LU-I.2. Balance individual needs and wants with the public good.



Implement development policies to protect the public health, safety, and LU-I.3. welfare equitably among all segments of the population. Address the needs of those who are disenfranchised in the process.

#### **Public Facilities**

- Prioritize and allocate citywide resources to provide public facilities and LU-I.4. services to communities in need. -Greater resources should be provided to communities where greater needs exist (see also Public Facilities Element, Policy PF-B.3).
- Strive to achieve meaningful participation for all community LU-I.5. residents members in the siting and design of public facilities.
- Provide equal access to public facilities and infrastructure for all LU-I.6. community residents members.

## **Transportation**

- LU-I.7. Treat all people fairly with respect to the development, adoption, implementation and enforcement of transportation policies, plans, and projects.
- Expand public outreach on transportation policy, projects, and operations LU-I.8. in order to get input from ethnic minorities, low-income residents community members, persons with disabilities, the elderly and other under-represented communities.- Ensure that people who are directly affected by a proposed action are given opportunities to provide input.
- LU-I.9. Design transportation projects so that the resulting benefits and potential burdens are equitable. Some of the benefits of transportation programs include improved accessibility, faster trips, more mobility choices, and reduced congestion. -Common negative consequences include health impacts of air pollution, noise, crash-related injuries and fatalities, dislocation of residents community members, and division of communities.
- LU-I.10. Improve mobility options and accessibility for the non-driving elderly, disabled people with disabilities, low-income and other members of the population (see also Mobility Element, Section B).
  - a. Work with regional transit planners to implement small neighborhood shuttles and local connectors in addition to other services.
  - b. Increase the supply of housing unitshomes that are in close physical

- proximity to transit and to everyday goods and services, such as grocery stores, medical offices, post offices, and drug stores.
- LU-I.11. Implement the City of Villages concept for mixed-use, transit-oriented development as a way to minimize the need to drive by increasing opportunities for individuals to live near where they work, offering a convenient mix of local goods and services, and providing access to high quality transit services.

#### **Environmental Protection**

- LU-I.12. Ensure environmental protection that does not unfairly burden or omit any one geographic or socioeconomic sector of the city.
- LU-I.13. Eliminate disproportionate environmental burdens and pollution experienced by historically disadvantaged communities through adherence to the environmental justice policies in Section I and the following:
  - a. Apply zoning designations that separate industrial and sensitive receptor uses as presented on LU Table 4.
  - b. Preserve prime industrial land for the relocation of industrial uses out of residential areas (see also Economic Prosperity Element, Section A).
  - c. Promote environmental education including principles and issues of environmental justice (see also Conservation Element, Section N).
  - d. Use sustainable development practices (see also Conservation Element, Section A).
- LU-I.14. As part of community plan updates or amendments that involve land use or intensity changes, evaluate public health risks associated with identified sources of hazardous substances and toxic air emissions (see also Conservation Element, Section F). Create adequate distance separation, based on documents such as those recommended by the California Air Resources Board and site specific analysis, between sensitive receptor land use designations and potential identified sources of hazardous substances such as freeways, industrial operations or areas such as warehouses, train depots, port facilities, etc. (See also Appendix C, EP-2)
- LU-I.15. Plan for the equal distribution of potentially hazardous and/or undesirable, yet necessary, land uses, public facilities and services, and businesses to avoid over concentration in any one geographic area, community, or neighborhood.
- LU-I.16. Ensure the provision of noise abatement and control policies that do not disenfranchise, or provide special treatment of, any particular group, location of concern, or economic status.



# **Proposition A - The Managed Growth Initiative (1985)**

#### Goals

- Future growth and development that is consistent with current land use intensity or that is subject to a "phase shift" process to approve increased intensity.
- Continued adherence to the North City Future Urbanizing Area (NCFUA) Framework Plan and other adopted subarea plans.

#### **Discussion**

## The 1979 Progress Guide and General Plan

The 1979 Progress Guide and General Plan (1979 General Plan) included Guidelines for Future Development that divided the city into three planning areas, or tiers, for the purposes of managing growth: Urbanized, Planned Urbanizing, and Future Urbanizing, Growth was to be directed to the Urbanized (developed) communities as in fill development, and to the planned Urbanizing Areas where comprehensive community plans were to be developed. The Future Urbanizing Area was set aside as an urban reserve. Major objectives of the growth management system were to prevent premature urban development, conserve open space and natural environmental features, and protect the fiscal resources of the City by precluding costly sprawl and/or leapfrog urban development.

To help implement the growth strategy embodied in the tier system, the City adopted a series of Council Policies, including two in 1981 that played key roles in development timing and phasing: 600-29 "Maintenance of Future Urbanizing Areas as an Urban Reserve," and 600-30 "General Plan Amendments to Shift Land from Future Urbanizing to Planned Urbanizing Area".

During the 1980s, it became apparent that the objectives of maintaining an urban reserve were being jeopardized through incremental approvals of General Plan amendments to shift land from Future Urbanizing to Planned Urbanizing. These approvals reduced the City's opportunities to plan for the area comprehensively and to provide a viable open space network for conservation of natural resources. In response to citizen concerns, in 1983 the City strengthened Council Policy 600-30 by adding a "Threshold Determination" which was a two-step process to evaluate the need of a phase shift by analyzing the need for developable land and the fiscal and environment impacts of proposed shifts.

## The Managed Growth Initiative

The public remained concerned with the extent of phase shifts that were occurring and, in 1985, the electorate approved Proposition A, The Managed Growth Initiative. This initiative amended the 1979 General Plan to state that: "no property shall be changed from the "future urbanizing" land use designation in the Progress Guide and General Plan to any other land use designation, and the provisions restricting development in the future urbanizing area shall not be amended except by majority vote of the people..." In addition to restrictions on land use designation changes, Proposition A (Section 3, Implementation) directed the City to implement the proposition by taking actions "including but to limited to adoption and implementation on any amendments to the General Plan and zoning ordinance or City Code reasonably necessary to carry out the intent and purpose of this initiative measure." A comprehensive package of legislative and regulatory actions implementing Proposition A was adopted by the City Council in 1990, including amendments to: the 1979 General Plan Guidelines for Future Development; Council Policy 600-29 "Maintenance of Future Urbanizing Area as an Urban Reserve"; and zoning regulations for Planned Residential Developments, A-1 zones, and Conditional Use Permits. The full text of Proposition A is included in Appendix B.

### Land Use Policy Development Following the Passage of Proposition A

Proposition A was effective in insuring that full evaluation of general plan amendments proposing phase shifts on individual properties would occur. However, the opportunity to comprehensively plan the urban reserve was in jeopardy due to approvals of residential subdivisions at rural densities consistent with existing Agriculture zones and proposition A. As a result, a public planning process took place and the City adopted the North City Future Urbanizing Area Framework Plan (NSFUA) in 1992. This plan established the vision for the <code>GC</code>ity's 12,000 acre northern urban reserve and identified five subareas where more detailed land use, transportation and open space planning was to occur. It also called for the establishment of an interconnected open space system. This system was referred to as an "Environmental Tier" of the General Plan.

The NCFUA Framework Plan is still in effect for Subarea II. Additional planning took place in the remaining four subareas resulting in voter-approved phase shifts for property within Black Mountain Ranch (Subarea I), Pacific Highlands Ranch (Subarea III), and Torrey Highlands (Subarea IV). A specific plan for Del Mar Mesa (NCFUA Subarea V) was adopted that limits residential development to rural densities and identifies MSCP core habitat area for conservation without need to process a phase shift.

The NCFUA encompasses about one-quarter of all non-shifted acres. Other planning areas that contain Proposition A lands are: Los Penasquitos Canyon Preserve; Tijuana River Valley; Rancho Encantada; and the San Pasqual Valley. The City, in collaboration with landowners and other agencies, completed additional planning efforts to address land use in the Future Urbanizing Area, including:

#### Land Use and Community Planning Element



- A comprehensive update to the San Pasqual Valley Plan that calls for preservation of the valley for agricultural, open space, and habitat uses;
- The Multiple Species Conservation Program (MSCP) and associated preserve system that encompassed much of the land called out as a part of the potential "environmental tier"
- The San Dieguito River Park Concept Plan; and
- Open space and habitat preservation actions in the Tijuana River Valley.

Proposed "environmental tier" lands have become protected through the MSCP, dedications or easements, or through Open Space land use designation. In addition, Environmentally Sensitive Lands regulations and new open space zoning tools were added to the Land Development Code. While the "Environmental Tier" was not formally added to the General Plan, the MSCOP and the Environmentally Sensitive Lands regulations have become the primary means of implementing the Environmental Tier concept and protecting open space lands.

The two remaining areas of Proposition A lands shown on Figure LU-4 are Military Use Facilities and County lands (both County Islands and Prospective Annexation Areas). Since military lands are not presently subject to the City's land use authority, the City has chosen to follow the development intensity restrictions and the requirements for a vote of the people to approve an amendment to shift the area from Proposition A lands upon receipt of jurisdiction of former military installations. County lands that have not been annexed into the Ccity are unlikely to do so in the future. However, the annexation evaluation criteria required through the Local Agency Formation Commission (LAFCO) process appropriately address the future land use and impact on City services issues that are key to the City's desire to annex.

By 2005, phase shifts, per Proposition A and the 1979 General Plan, occurred for the land determined to be appropriate for more urban levels of development within the planning horizon of this General Plan. Completion of these large-scale comprehensive planning efforts and public land acquisition of open space has changed the planning focus in the remaining undeveloped Proposition A lands from maintain an urban reserve for future growth to implementing NCFUA and General Plan policies for natural resource conservation, public recreation and protection of agriculture and open space lands. The City also completed planning efforts to address land use in the remainder of the Future Urbanizing Area subject to its jurisdiction. The City Council adopted a comprehensive update to the San Pasqual Valley Plan that requires the preservation of the San Pasqual Valley for agricultural use, open space, and Multi-Habitat Planning Area (MHPA) (see Conservation

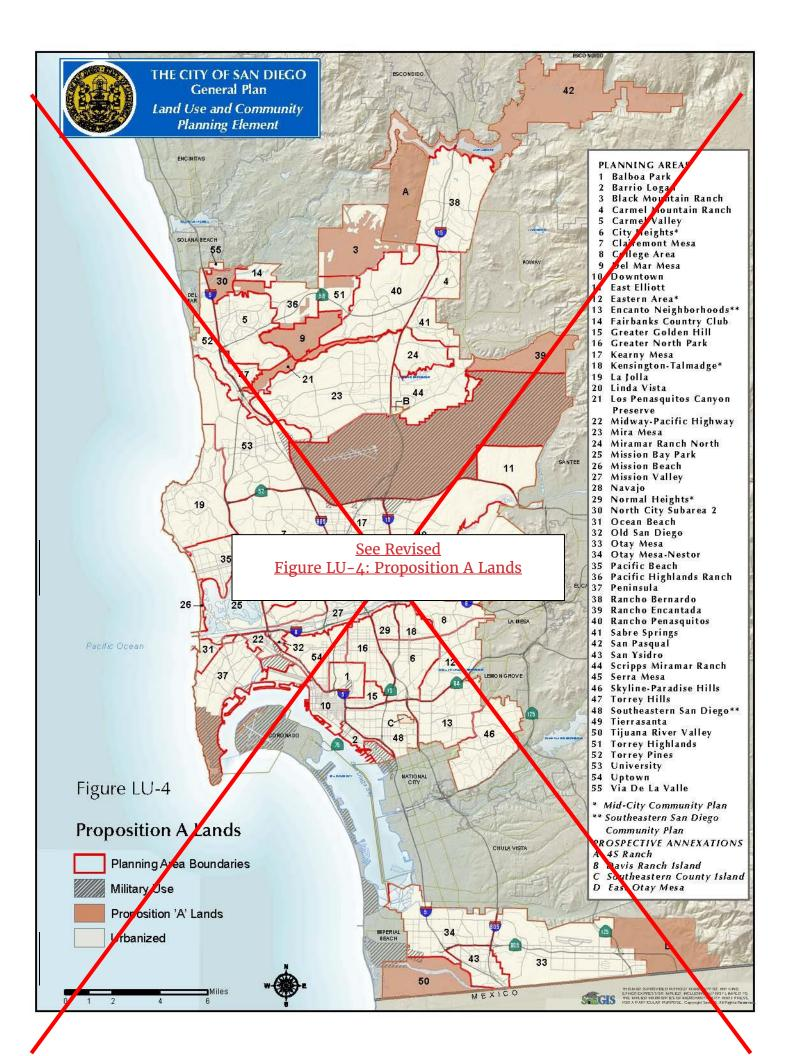
Element for more detail). Additionally, the City adopted a specific plan for Del Mar Mesa that severely limits residential development to rural densities and sets aside over half of the plan area as MHPA. Furthermore, federal, state, county, and other jurisdictions have participated with the City in planning for open space and habitat preservation in the San Dieguito and Tijuana River Valley.

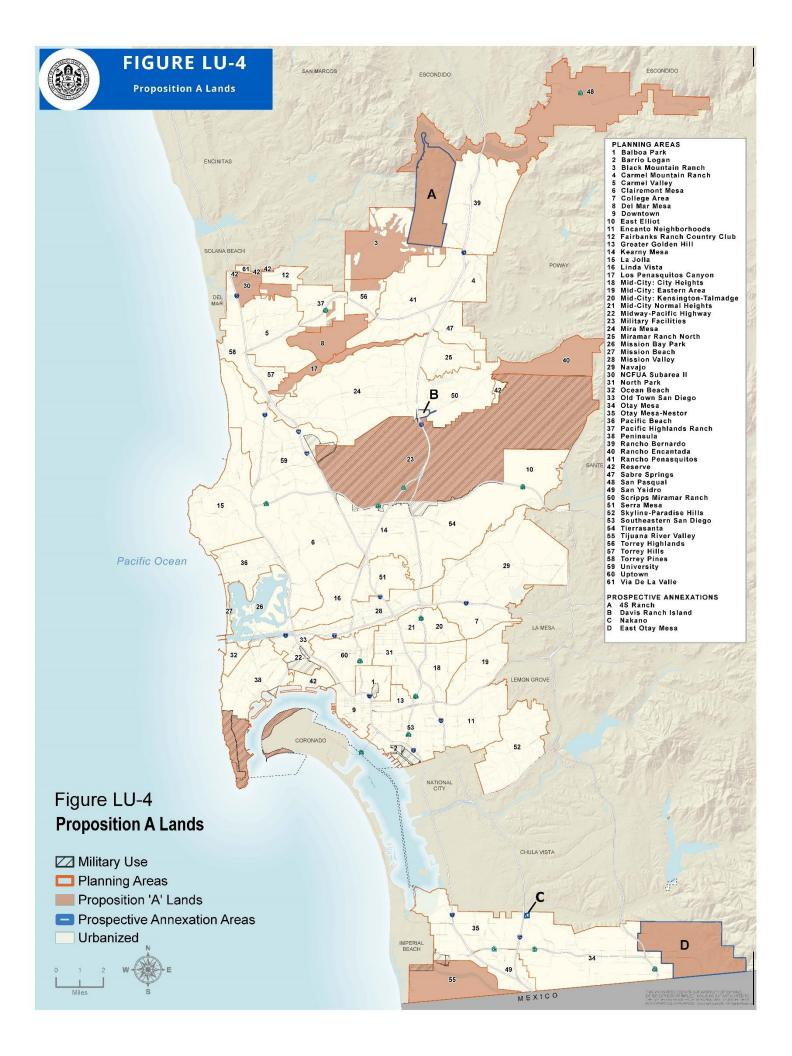
As described previously, the phased development areas system has, for the most part, become an outdated system to address future growth and development. The City has grown into a jurisdiction with primarily two tiers, see Figure LU-4, Proposition A Lands Map:

- Proposition A- (Managed Growth Initiative) characterized by very lowdensity, residential, open space, natural resource-based park, and agricultural uses; and
- Urbanized Lands characterized by older, recently developed, and developing communities at urban and suburban levels of density and intensity.

By 2006, communities formerly known as Planned Urbanizing were largely completed according to the adopted community plan, and of that group, the oldest were beginning to experience limited redevelopment on smaller sites. For information on how the tier system was linked to public facilities financing, see the Public Facilities Element Introduction and Section A.

- LU-J.1. Identify non-phase shifted lands as Proposition A lands and no longer refer to them as Future Urbanizing Area.
- LU-J.2. Follow a public planning and voter approval process consistent with the provisions of this Land Use Element for reuse planning of additional military lands identified as Proposition A lands, and other areas if and when they become subject to the City's jurisdiction.
- LU-J.3. Continue to implement Proposition A –The Managed Growth Initiative of 1985 (see Appendix B).







## K. Annexations and Reorganizations

## **Goals**

- Identification of prospective annexation areas to limit urban sprawl, avoid duplication of urban services in an efficient manner, and preserve open space.
- Annexation of county islands within the City boundaries.

## **Discussion**

Prospective annexation areas include two county islands of unincorporated land within the Ccity, and unincorporated areas that share common geographic features and are bordered by the same natural boundaries as the contiguous City area (see Figure LU-3). Land located within these prospective areas can be reviewed for the possibility of annexation upon the initiative of either the landowner or the City. Additionally, discussions regarding reorganizations or boundary adjustments between the City and other adjacent jurisdictions will occur over time and will require further evaluation. The City has a single county island known as Davis Ranch which is an approximately 77-acre property located adjacent to Interstate 15 within the Scripps Miramar Ranch Community Planning Area.

- LU-K.1. Identify prospective annexation areas for long-range planning purposes that will avoid duplication of services with special districts; promote orderly growth and development and preserve open space, as necessary, on its periphery; and promote a more cost-efficient delivery of urban services to both existing areas that already have urban services and future development areas that require urban service extensions from contiguous City areas.
- LU-K.2. Evaluate whether or not to submit an annexation application to the San Diego Local Agency Formation Commission (LAFCO).
  - a. Analyze the present and planned land uses for the proposed annexation.
  - b. Assess the present and future need for urban services and facilities.
  - c. Review the fiscal impact of the proposed annexation to the City.
  - d. Identify whether the proposal represents an orderly and logical

- extension of City boundaries.
- e. Assess the ability of the City to provide urban level services.
- f. Determine whether the proposal would induce residential growth.
- g. Determine whether the proposal would provide provisions for affordable housing.
- h. Determine whether the proposal would provide provisions for open space.
- i. Evaluate the effect of the annexation to any relevant social or economic aspects of interest.
- j. Identify appropriate Land Development Code zone packages for the property.
- <u>j.k.</u> Verify and determine the level of support on the part of affected property owners and area <u>residentscommunity members</u>.
- LU-K.3. Include areas, upon their annexation, in the appropriate community planning area, and ensure that future development implements the policies and recommendations of the General Plan and applicable community plan.
- LU-K.4. Pursue annexation of the county islands listed belowisland known as Davis Ranch based upon a review of the preceding factors, and the fact that the City has provided efficient delivery of urban services, roadways and other major public facilities to these areas for many years: the Davis Ranch, an approximately 77 acre property, designated for industrial use, located adjacent to Interstate 15 within the Scripps Miramar Ranch Community Planning Area; and the Mount Hope Cemetery, an approximately 100 acre property, designated as a public cemetery, located within the Southeastern San Diego Community Planning Areathis area for many years.