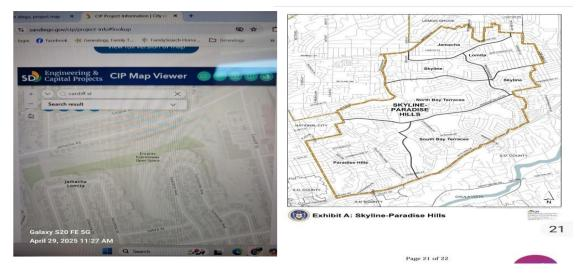
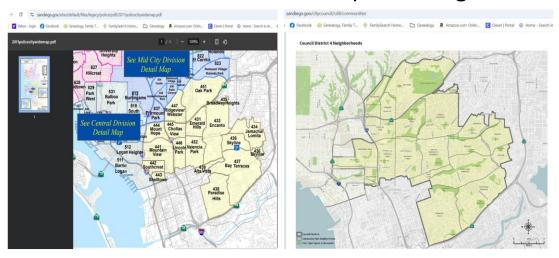
The Skyline - Paradise Hills Community Plan Map, (see 2015 map Exhibit A) verifies that Jamacha is one of six communities. The Jamacha Neighborhood is separate not merged with Lomita as shown in this inaccurate CIP Map Viewer used by City of San Diego.

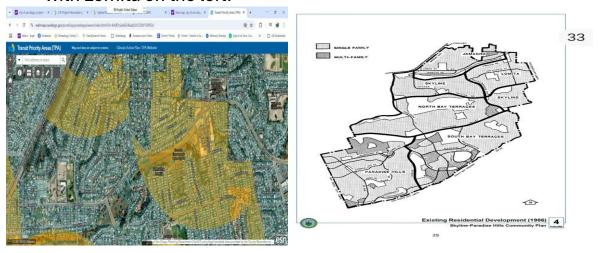


The inaccurate 2011 Police Neighborhood map on left Vs. the accurate District 4 Map on the right



Skyline-Paradise Hills Plan Map active 1987,


on the right and the inaccurate TPA map illegally merging Jamacha with Lomita on the left.



Jamacha only has Bus #4, with 18 bus stops without any connections

TRANSIT PRIORITY AREA

- Our Jamacha Community does not meet the conditions of the Transit Priority Area (TPA), as bus #4 is our only transit route and none of our 18 bus stops connect with any other bus routes.
- The City of San Diego, needs to revise the Municipal Code to correctly measure distances from the front door of homes to the ticket machines at each Transit Station. It is inappropriate to distort the distances to appear shorter, by measuring from the driveway entrances of transit stations as most people will be walking further to get to the center location of the transit stations to access the ticket machines or Pronto app scanners.



Skyline Paradise-Hills Community Plan Area

