

Date of Notice: October 13, 2022 NOTICE OF RIGHT TO APPEAL ENVIRONMENTAL DETERMINATION

SPECIAL EVENTS DEPARTMENT

PROJECT NAME/NUMBER: Special Event Permit – Ride the Point 2022

COMMUNITY PLAN AREA: Peninsula, Downtown, Ocean Beach, Mission Bay Park, Pacific Beach, Mission Valley, Navajo, Old Town, Midway/Pacific Highway Corridor
COUNCIL DISTRICT: 2,3,7
LOCATION: Liberty Station, various roadways within San Diego (see attached maps)

PROJECT DESCRIPTION: Special Event Permit for that portion of a 6 mile/25 mile and metric century bicycle ride and expo event that would occur within the right-of-way or on public property within the City of San Diego on November 12, 2022. The event would include a sound system used for announcements/entertainment and sound amplification, generators, food, temporary tables and chairs, temporary structures, fencing and/or barriers, and portable rest rooms. Noise associated with the event activities and set-up/dismantling would occur from 4 AM until 3 PM November 12, 2022. Set-up would occur from 4 AM until 6 AM, the event would occur from 7 AM until 2 PM, and dismantling would occur from 2 PM to 3 PM.

No road closures would occur with this event and all riders would obey the rules of the road. Traffic delays may occur along the route. Routes are indicated in the attached maps and route description.

ENTITY CONSIDERING PROJECT APPROVAL: City of San Diego

ENVIRONMENTAL DETERMINATION: Categorically exempt from CEQA pursuant to State CEQA Guidelines Section 15301 (Existing Facilities); Section 15304 (Minor Alterations to Land); Section 15311 (Accessory Structures).

ENTITY MAKING ENVIRONMENTAL DETERMINATION: City of San Diego Mayor-Appointed Designee

STATEMENT SUPPORTING REASON FOR ENVIRONMENTAL DETERMINATION: The City of San Diego conducted an environmental review that determined the project would not have the potential for

causing a significant effect on the environment pursuant to State CEQA Guidelines Section(s): Section 15301 (Existing Facilities) which allows for the operation, repair, maintenance, permitting, leasing, licensing or minor alterations of existing public or private structures or facilities involving negligible or no expansion of use; Section 15304 (Minor Alterations to Land) which allows for minor, temporary use of land that has negligible or no permanent effects on the environment; Section 15311 (Accessory Structures) which allows for construction, or placement of minor structures accessory to existing commercial, industrial, or institutional facilities, including, but not limited to, temporary use items in publicly owned facilities or other facilities designated for public use; and where the exceptions listed in CEQA Guidelines Section 15300.2 would not apply in that no cumulative impacts were identified; no significant effects on the environment were identified; the project is not adjacent to a scenic highway; no historical resources would be affected by the action; and the project was not identified on a list of hazardous waste sites pursuant to Section 65962.5 of the Government Code.

CITY CONTACT:	Linda J Marabian
EMAIL ADDRESS:	LJMarabian@sandiego.gov

On October 13, 2022, the City of San Diego made the above-referenced environmental determination pursuant to the California Environmental Quality Act (CEQA). This determination is appealable to the City Council. If you have any questions about this determination, contact the City Contact listed above.

Applications to appeal CEQA determination to the City Council must be filed with the Office of the Clerk within 10 business days from the date of the posting of this Notice (**October 27, 2022**). During the Statewide "Safer-at-Home" directive to reduce the spread of COVID-19, beginning March 19, 2021, appeals to the City Clerk must be filed by email or US Mail as follows:

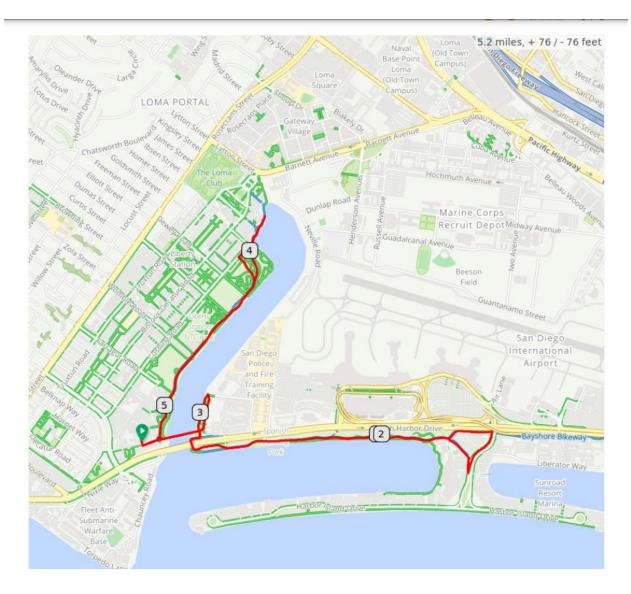
- <u>Appeals filed via E-mail</u>: Send the appeal by email to <u>Hearings1@sandiego.gov</u>; your email appeal will be acknowledged within 24 hours. The <u>appeal application can be obtained here</u>. You must separately mail the appeal fee by check payable to the City Treasurer to: City Clerk/Appeal, MS 2A, 202 C Street, San Diego, CA 92101. The appeal filing fee must be postmarked within 5 business days of the date the appeal is filed.
- <u>Appeals filed In-Person</u>: The appeal application can be obtained in the Lobby of the City Administration Building located at 202 'C' Street, San Diego, CA 92101. The completed appeal package must include the required appeal fee in the form of a check payable to the City Treasurer to: City Clerk/Appeal, MS 2A, 202 C Street, San Diego, CA 92101.

If you have any questions regarding the procedures to file the appeal, please contact Linda J Marabian at LJMarabian@sandiego.gov. The revised Public Notice can be found here: https://www.sandiego.gov/sites/default/files/office_of_the_city_clerk_public_notice_rev09252020_v2.pdf

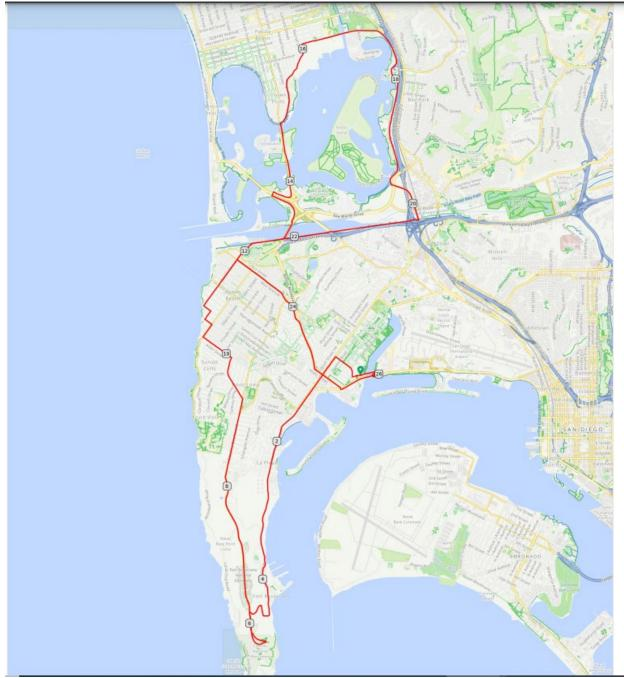
This information will be made available in alternative formats available in alternative formats upon request.

POSTED ON THE CITY'S CEQA WEBSITE POSTED: _October 13, 2022 REMOVED:_____ POSTED: Linda Marabian

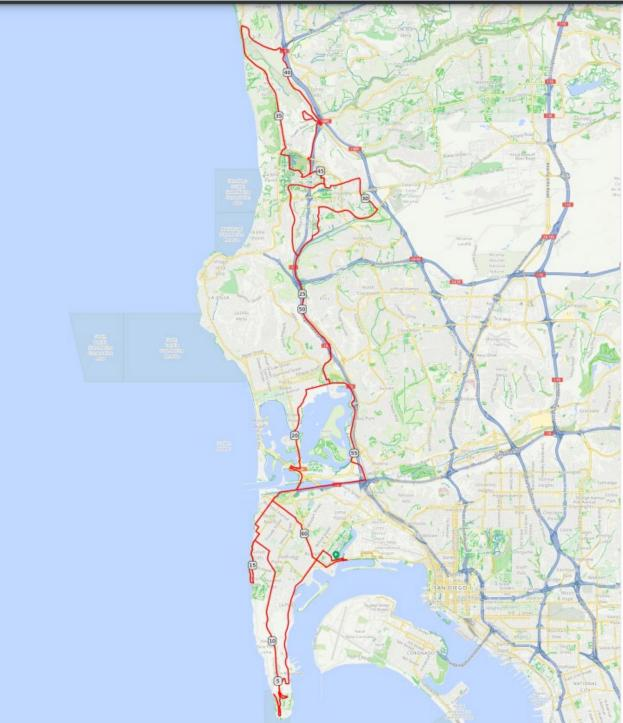
RIDE THE POINT 2022- FAMILY FUN ROUTE:



RIDE THE POINT- 25 MILE ROUTE:







TURN BY TURN DISCRIPTION:

Distance	Туре	Notes			
0	Start	Start of ro	ute		
0	Right	Turn right	toward La	ning Rd	
0.13	Right	Turn right	onto Lanir	ng Rd	
0.53	Left	Turn left o	onto Roseci	rans St	
3.68	Right	Turn right	onto Sylve	ster Rd	
4.52	Straight	Continue	onto Ashbu	urn Rd	
4.99	Left	Turn left o	onto Cabrill	o Memoria	al Dr
5.26	Right	Turn right onto Cabrillo Rd			
5.99	U-Turn	U-Turn to stay on Cabrillo Rd			
6.04	Start	KOM/QOM Time Trial			
7.9	End	KOM/QOM Time Trial			
7.97	Right	Turn right	onto Cabr	illo Memor	ial Dr
		CNM Rest	Stop		
8.59	Right	Turn right	onto Cabr	illo Memor	ial Dr
10.86	Straight	Continue onto Catalina Blvd			
11.99	Left	Turn Left onto Santa Barbara St			
12.63	Left	Turn left onto Point Loma Ave			
13.13	Left	Turn left onto Sunset Cliffs Blvd			
13.8	Right	Slight right	t to stay on	Sunset Cli	ffs Blvd

14.36	Straight	Continue onto Ladera St	
14.45	Left	Turn left onto Cordova St	
15.08	Straight	Continue onto Sunset Cliffs Blvc	k
15.96	Left	Turn left onto Orchard Ave	
16.09	Right	Turn right onto Cable St	
16.23	Left	Turn left onto Coronado Ave	
16.35	Right	Turn right onto Bacon St	
		Robb Field Rest Stop	
17.45	Left	Turn left onto Ocean Beach Bike	e Path
17.47	Right	Turn right to stay on Ocean Beach Bike Path	
17.93	Left	Turn left onto Seaworld Dr bridge	
18.17	Left	Slight left to exit SeaWorld Dr b	ridge
18.21	Right	Turn right onto Quivira Way	
18.77	Right	Turn right onto Quivira Access	
18.83	Right	Turn right onto Dana Landing R	d
19.32	Left	Turn left onto Ingraham St	
20.17	Right	Turn right onto Crown Point Dr	
21.4	Right	Turn right onto Pacific Beach Dr	
21.72	Left	Slight left onto Mike Gotch Bike Trail	
22.03	Straight	Continue onto N Mission Bay D	r

		Mission Bay Rest Stop
22.09	Left	Turn left onto Rose Creek Trail
22.37	Left	Slight left to stay on Rose Creek Trail
22.63	Straight	Continue straight to stay on Rose Creek Trai
22.89	Left	Slight left
23.59	Left	Slight left toward Santa Fe St
23.68	Left	Turn left onto Santa Fe St
25.03	Straight	Continue onto Rose Canyon Bicycle Path
26.13	Right	Turn right onto La Jolla Colony Dr
26.85	Right	Turn right onto Palmilla Dr
27.5	Right	Turn right onto Lebon Dr
27.76	Right	Turn right onto Nobel Dr
29.56	Left	Turn left onto Judicial Dr
30.65	Left	Turn left onto Eastgate Mall
31.42	Straight	Continue onto Athena Wy
31.47	Left	Turn left onto Athena Cir
31.69	Right	Turn right to stay on Athena Cir
31.86	Straight	Continue onto Medical Center Dr
		MCC Rest Stop
32.03	Right	Turn right onto Campus Point Dr

32.19	Left	Turn left onto Voigt Dr	
32.73	Straight	At the traffic circle, continue on	Voigt Dr
32.8	Right	Turn right to stay on Voigt Dr	
33.29	Right	Turn right onto Hopkins Dr	
33.76	Left	Turns slightly left onto UCSD No	orthpoint Dr
33.89	Right	Turn right onto N Torrey Pines	Rd
34.13	Left	Turn left to stay on N Torrey Pir	nes Rd
37.81	Right	Slight right onto S Camino Del N	/lar
37.84	Right	Turn right onto Carmel Valley Rd	
39.2	Right	Turn right onto Sorrento Valley Rd	
40.29	Straight	Continue onto Sorrento Valley Rd	
41.73	Right	Turn right onto Sorrento Valley	Blvd
41.78	Right	Turn right onto Roselle St	
42.38	Left	Turn left onto Estuary Way	
42.45	Left	Turn left onto Flintkote Ave	
42.74	Straight	Continue onto Dunhill St	
42.88	Right	Turn right onto Roselle St	
		Cycle Quest Rest Stop	
43.08	Right	Turn right onto 15 Bike Path	
44.23	Right	Slight right to stay on I <u>5 Bike Pa</u>	th

44.60			
44.63	Left	Turn left onto Gilman Dr	
44.65	Left	Turn left onto Voigt Dr	
45.01	Right	Turn right onto Campus Point Dr	
45.17	Left	Turn left onto Medical Center Dr	
		MCC Rest Stop	
45.35	Straight	Continue onto Athena Cir	
45.42	Right	Turn right onto Medical Center Dr	
45.91	Straight	Continue straight onto Gilman Dr	
48.45	Right	Slight right onto Rose Canyon Bicycle Path	
49.54	Straight	Continue onto Santa Fe St	
51.68	Right	Slight right onto Rose Creek Trail	
51.88	Right	Keep right to stay on Rose Creek Trail	
52.14	Right	Slight right to stay on Rose Creek Trail	
52.48	Left	Turn left onto N Mission Bay Dr	
		Mission Bay Rest Stop	
55.3	Straight	Continue onto Pacific Hwy	
55.95	Right	Turn right onto Ocean Beach Bike Path	
58.35	Left	Turn left to exit Ocean Beach Bike Path	
58.36	Right	Turn right onto Bacon St	
		Robb Field Rest Stop	

58.66	Left	Turn left onto Voltaire St	
59.7	Right	Turn right onto Wabaska Dr	
59.88	Left	Slight left onto Tennyson St	
59.94	Right	Slight right onto Nimitz Blvd	
60.65	Left	Turn left to stay on Nimitz Blvd	
61.13	Left	Turn left onto N Harbor Dr	
61.75	Right	Turn right onto Spanish Landing Ntc	
61.77	Right	Turn right to stay on Spanish Landing Ntc	
61.96	Left	Turn left onto Mitscher Rd	
61.98	Left	Turn left onto Halsey Rd	
62.19	Right	Turn right into Oggi's parking lo	t
62.2	End	End of route	