

LEGEND

 \Box

Project Study Area

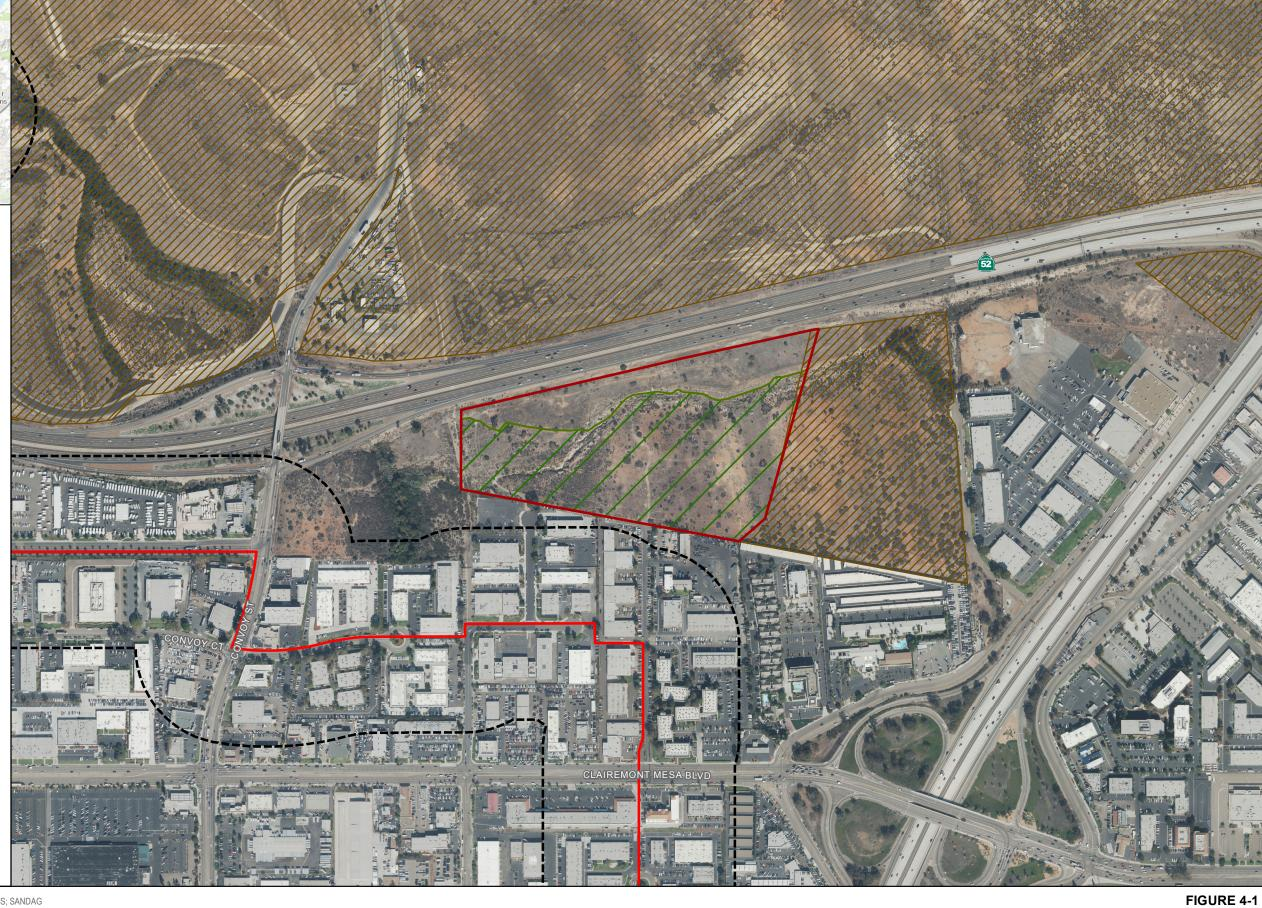
SANDER Mitigation Site

Multi-Habitat Planning Area Boundary

MCAS Miramar

Project Pipeline Alternatives

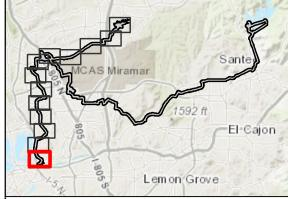
San Vicente Pure Water Pipeline





SOURCE: City of San Diego 2016, 2017; SanGIS; SANDAG

SANDER Mitigation Site



LEGEND

Project Study Area

Direct Impact Area

-- Coastal Zone Boundary

Project Pipeline Alternatives

Morena Wastewater Forcemain and Brine/Centrate Line

■■ Morena Pump Station - Influent Diversion Sewers

Morena Pump Station - Overflow Pipes

Project Facilities

Morena Pump Station

Sensitive Plants

Juncus acutus ssp. leopoldii

Jurisdictional Aquatic Resources

Non-wetland Waters (ACOE/RWQCB/CDFW)

Wetland or Riparian Area (ACOE/RWQCB/CDFW)

Vegetation Communities/Land Covers

ARU, Arundo-Dominated Riparian

CAM, Cismontane Alkali Marsh

DEV, Urban/Developed

DEV-CC, Developed - Concrete Channel

DH, Disturbed Habitat

DW, Disturbed Wetland

EUC, Eucalyptus Woodland

FWM, Coastal and Valley Freshwater Marsh

HW, Herbaceous Wetland

MFS, Mulefat Scrub

NNV, Non-native Vegetation

NVC, Non-vegetated Channel or Floodway

OW, Open Water

SWS, Southern Willow Scrub

dSWS, disturbed Southern Willow Scrub

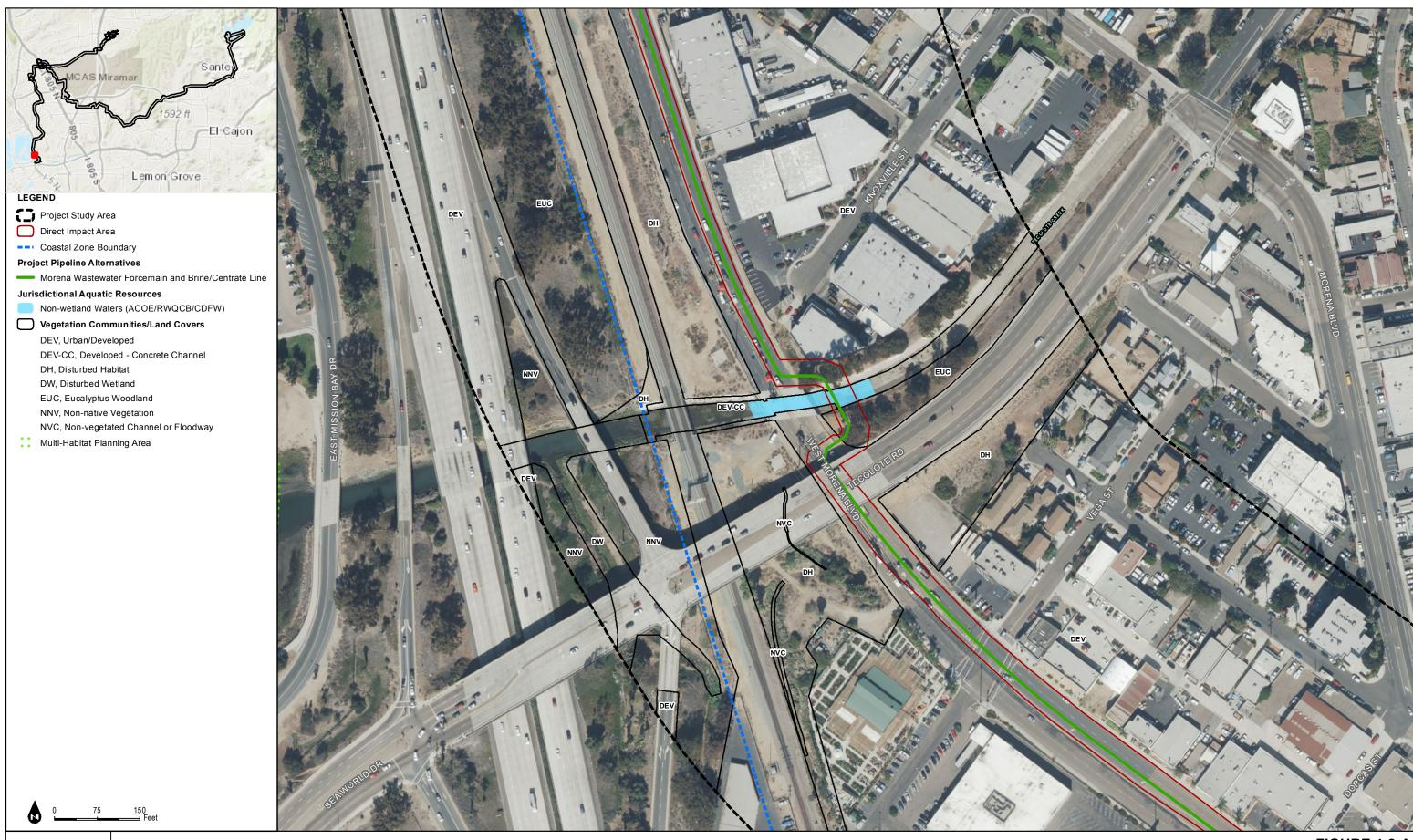
Multi-Habitat Planning Area





SOURCE: City of San Diego 2016, 2017; SANDAG, 2016

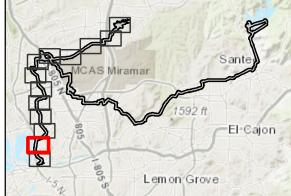
FIGURE 4-2A



DUDEK

SOURCE: City of San Diego 2016, 2017; SANDAG, 2016

FIGURE 4-2-A1



LEGEND

Project Study Area

Direct Impact Area

-- Coastal Zone Boundary

Project Pipeline Alternatives

Morena Wastewater Forcemain and Brine/Centrate Line

Vegetation Communities/Land Covers

DEV, Urban/Developed


DH, Disturbed Habitat

EUC, Eucalyptus Woodland

NNV, Non-native Vegetation

dFWM, disturbed Coastal and Valley Freshwater Marsh

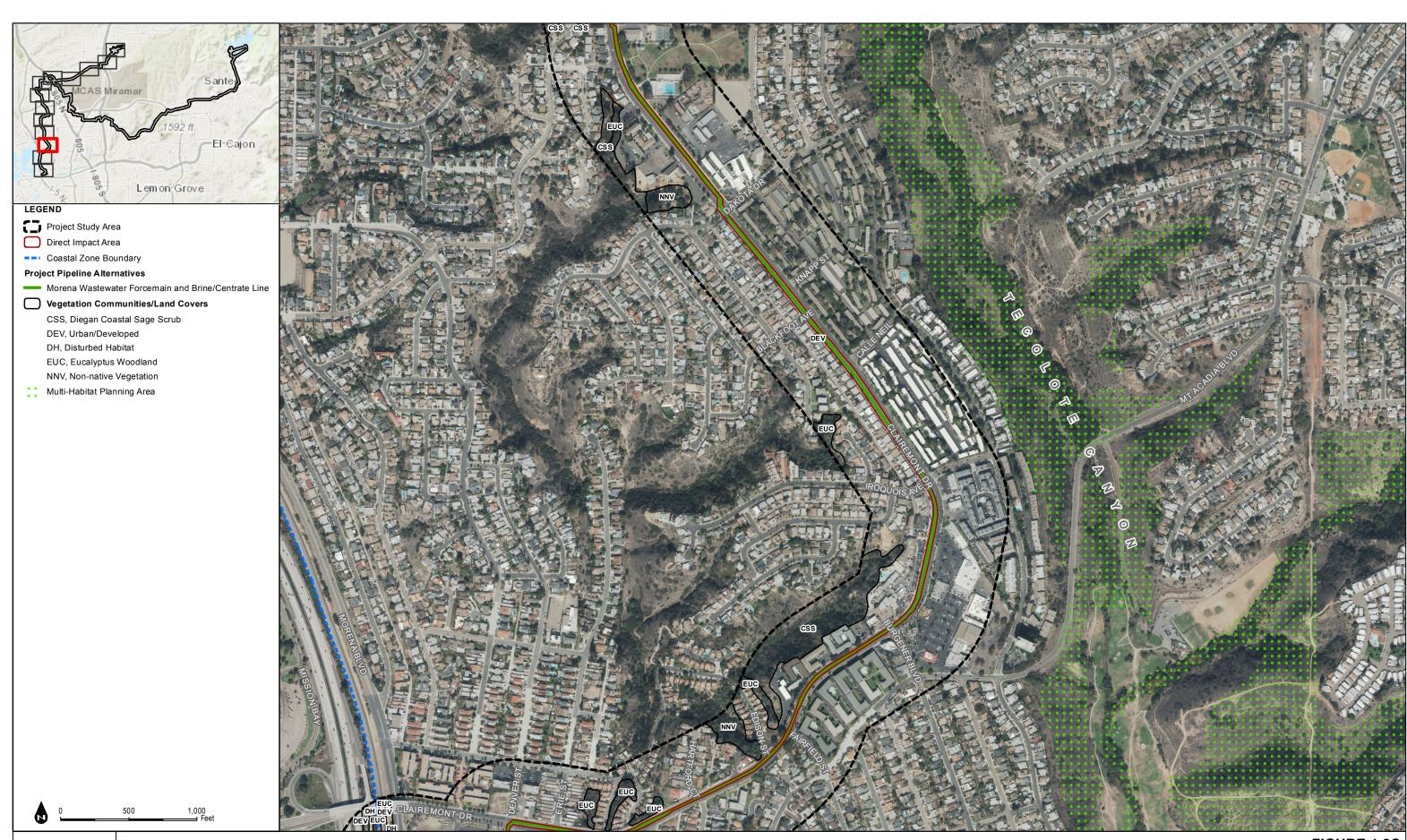
Multi-Habitat Planning Area





SOURCE: City of San Diego 2016, 2017; SANDAG, 2016

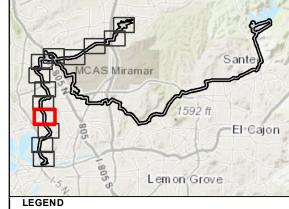
FIGURE 4-2B





SOURCE: City of San Diego 2016, 2017; SANDAG, 2016

FIGURE 4-2C



Project Study Area

Direct Impact Area

Coastal Zone Boundary

Project Pipeline Alternatives

Morena Wastewater Forcemain and Brine/Centrate Line

Vegetation Communities/Land Covers

CLOW, Coast Live Oak Woodland

CSS, Diegan Coastal Sage Scrub

DEV, Urban/Developed

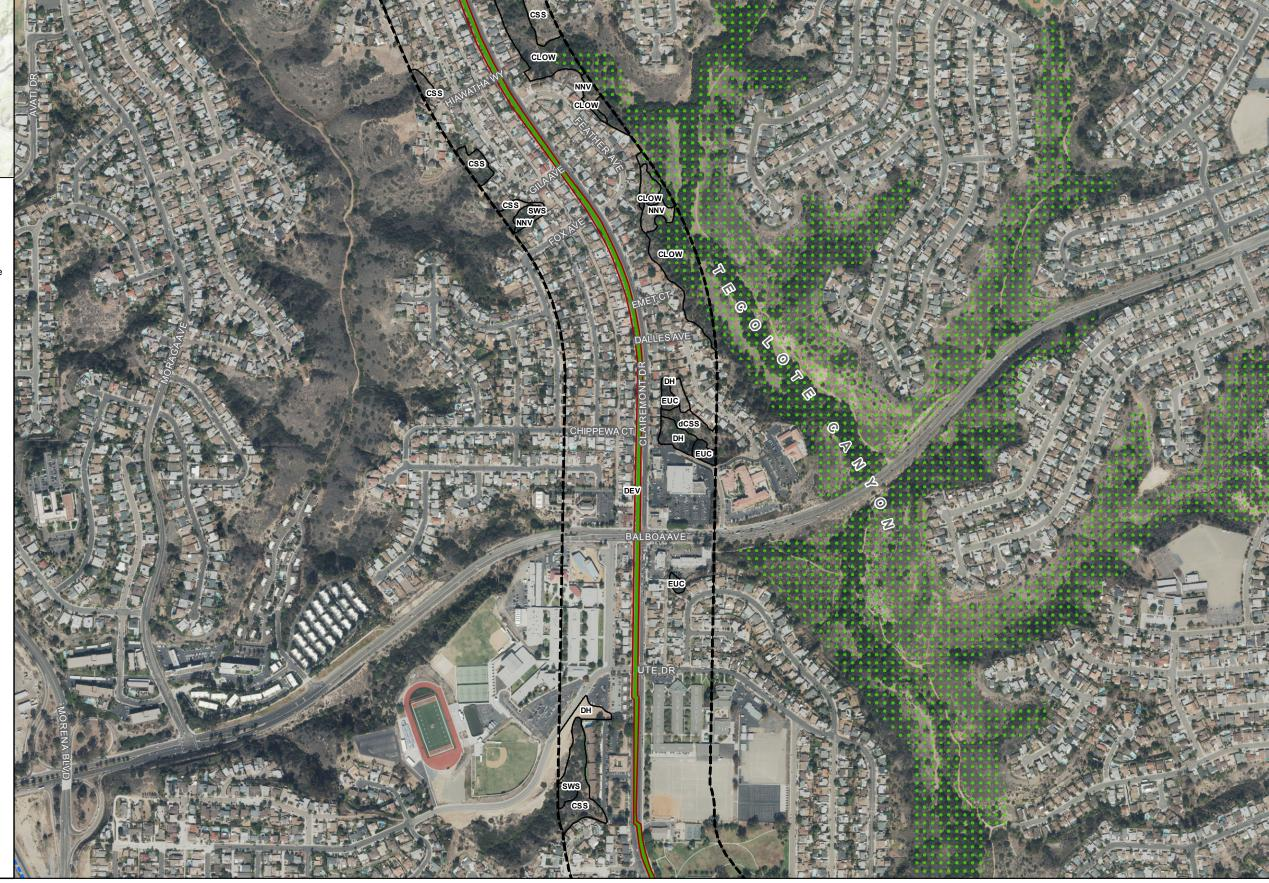
DH, Disturbed Habitat

EUC, Eucalyptus Woodland NNV, Non-native Vegetation

SWS, Southern Willow Scrub

dCSS, disturbed Diegan Coastal Sage Scrub

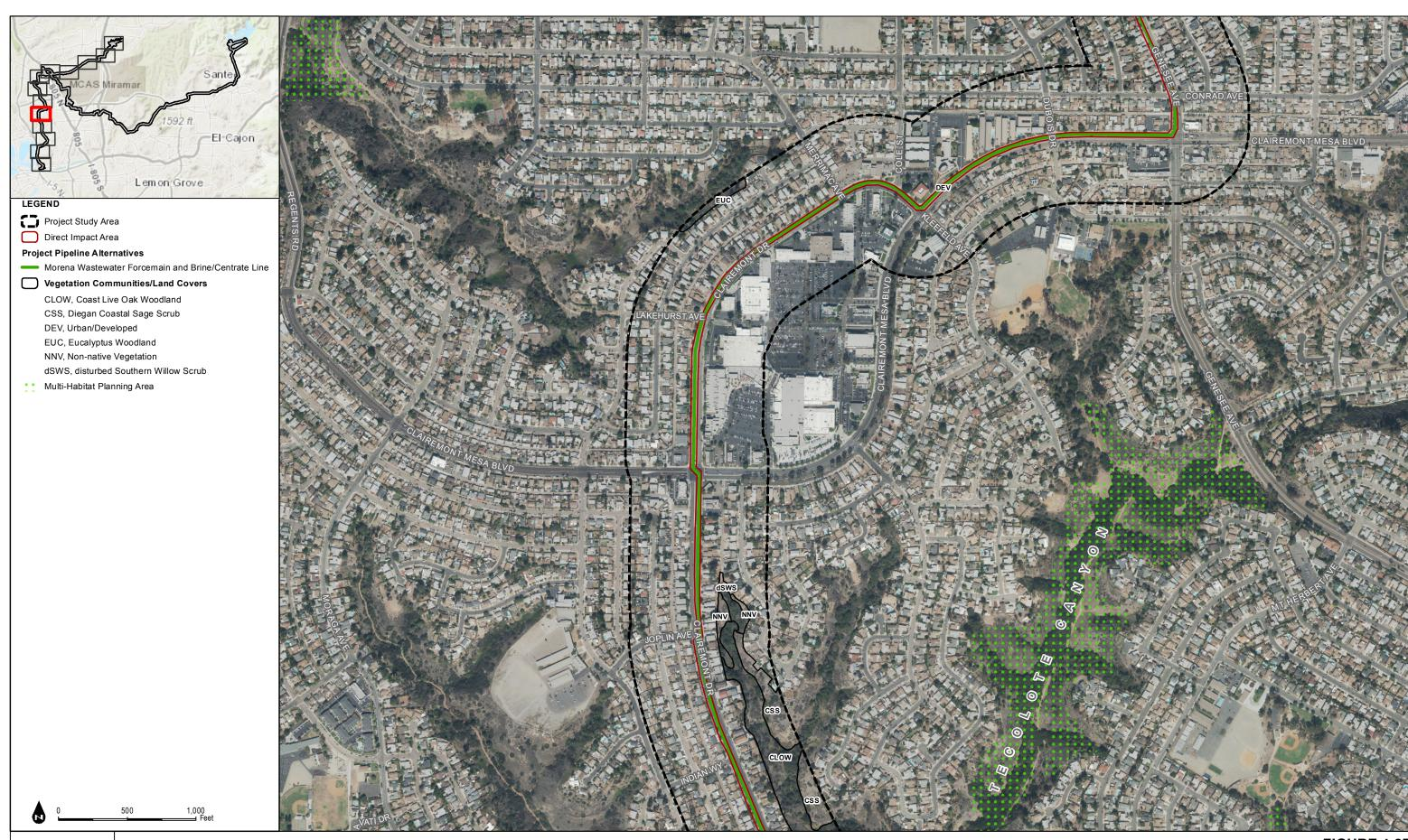
Multi-Habitat Planning Area





SOURCE: City of San Diego 2016, 2017; SANDAG, 2016

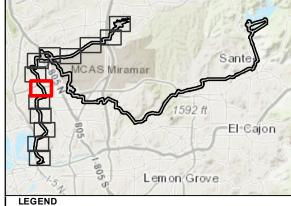
FIGURE 4-2D



DUDEK

SOURCE: City of San Diego 2016, 2017; SANDAG, 2016

FIGURE 4-2E



Project Study Area

Direct Impact Area

Project Pipeline Alternatives

Morena Wastewater Forcemain and Brine/Centrate Line

-- Trenchless Segments of Alignment

Special Status Species

coastal California gnatcatcher

western pond turtle

Sensitive Plants

Artemisia palmeri

Jurisdictional Aquatic Resources

Non-wetland Waters (ACOE/RWQCB/CDFW)

Wetland or Riparian Area (CDFW Only)

Non-wetland Water (ACOE/RWCQB)/Riparian Area (CDFW)

Vegetation Communities/Land Covers

CLOW, Coast Live Oak Woodland CSS, Diegan Coastal Sage Scrub

CSSB, Diegan Coastal Sage Scrub: Baccharis-dominated

DEV, Urban/Developed

DH, Disturbed Habitat

EUC, Eucalyptus Woodland

MFS, Mulefat Scrub

NNG, Non-native Grassland

NNV, Non-native Vegetation NVC, Non-vegetated Channel or Floodway

SCLO, Southern Coast Live Oak Riparian Forest

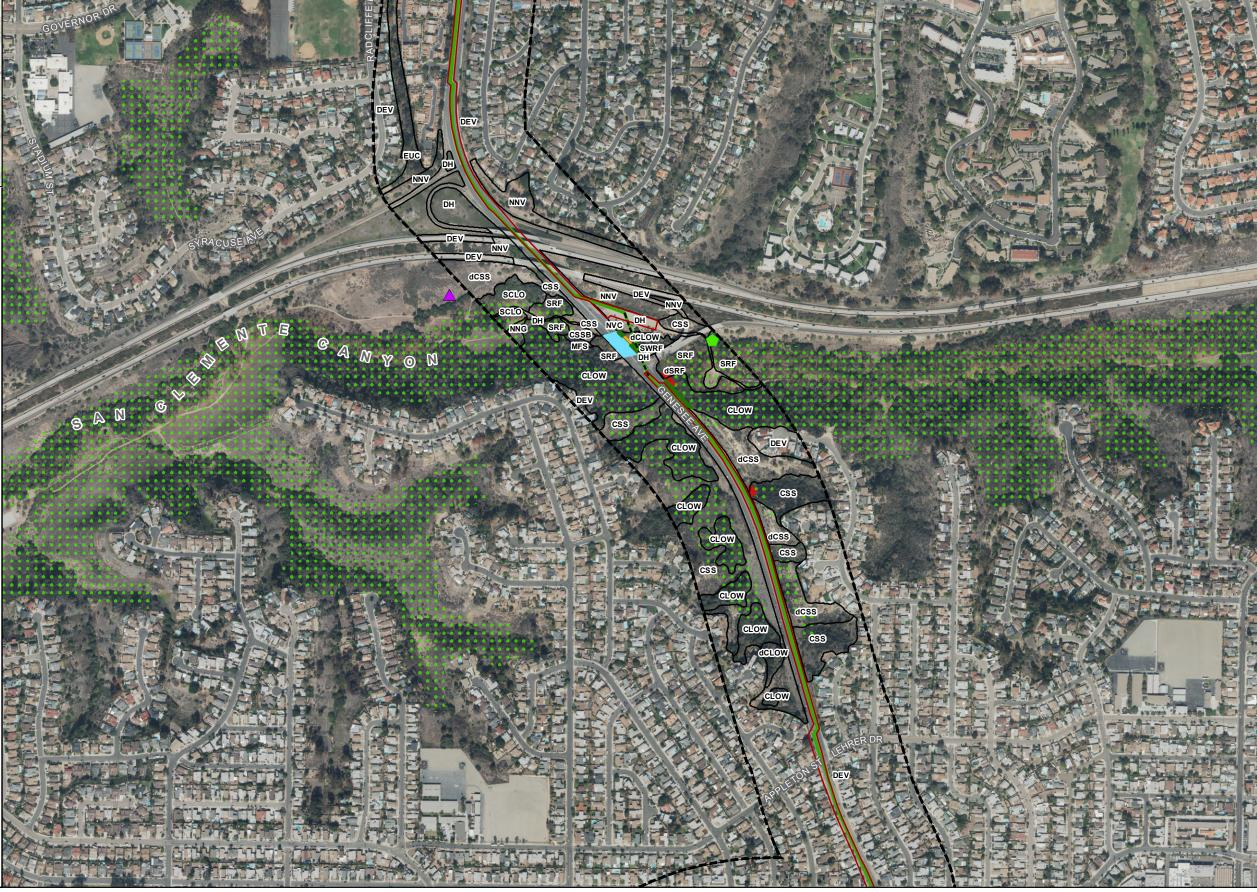
SRF, Southern Riparian Forest

SWRF, Southern Arroyo Willow Riparian Forest

dCLOW, disturbed Coast Live Oak Woodland

dCSS, disturbed Diegan Coastal Sage Scrub

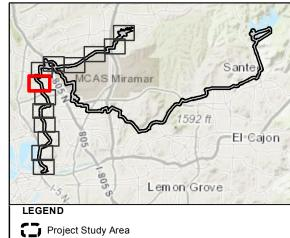
dSRF, disturbed Southern Riparian Forest Multi-Habitat Planning Area





SOURCE: City of San Diego 2016, 2017; SANDAG, 2016

FIGURE 4-2F



Direct Impact Area

Project Pipeline Alternatives

Morena Wastewater Forcemain and Brine/Centrate Line

-- Trenchless Segments of Alignment

Special Status Species

▲ Cooper's hawk

yellow warbler

Sensitive Plants Ceanothus verrucosus

Iva hayesiana

Romneya coulteri

Vegetation Communities/Land Covers

CSS, Diegan Coastal Sage Scrub

DEV, Urban/Developed

DH, Disturbed Habitat

EUC, Eucalyptus Woodland

FWM, Coastal and Valley Freshwater Marsh

NNV, Non-native Vegetation

SCLO, Southern Coast Live Oak Riparian Forest

SWRF, Southern Arroyo Willow Riparian Forest

SWS, Southern Willow Scrub

dCSS, disturbed Diegan Coastal Sage Scrub

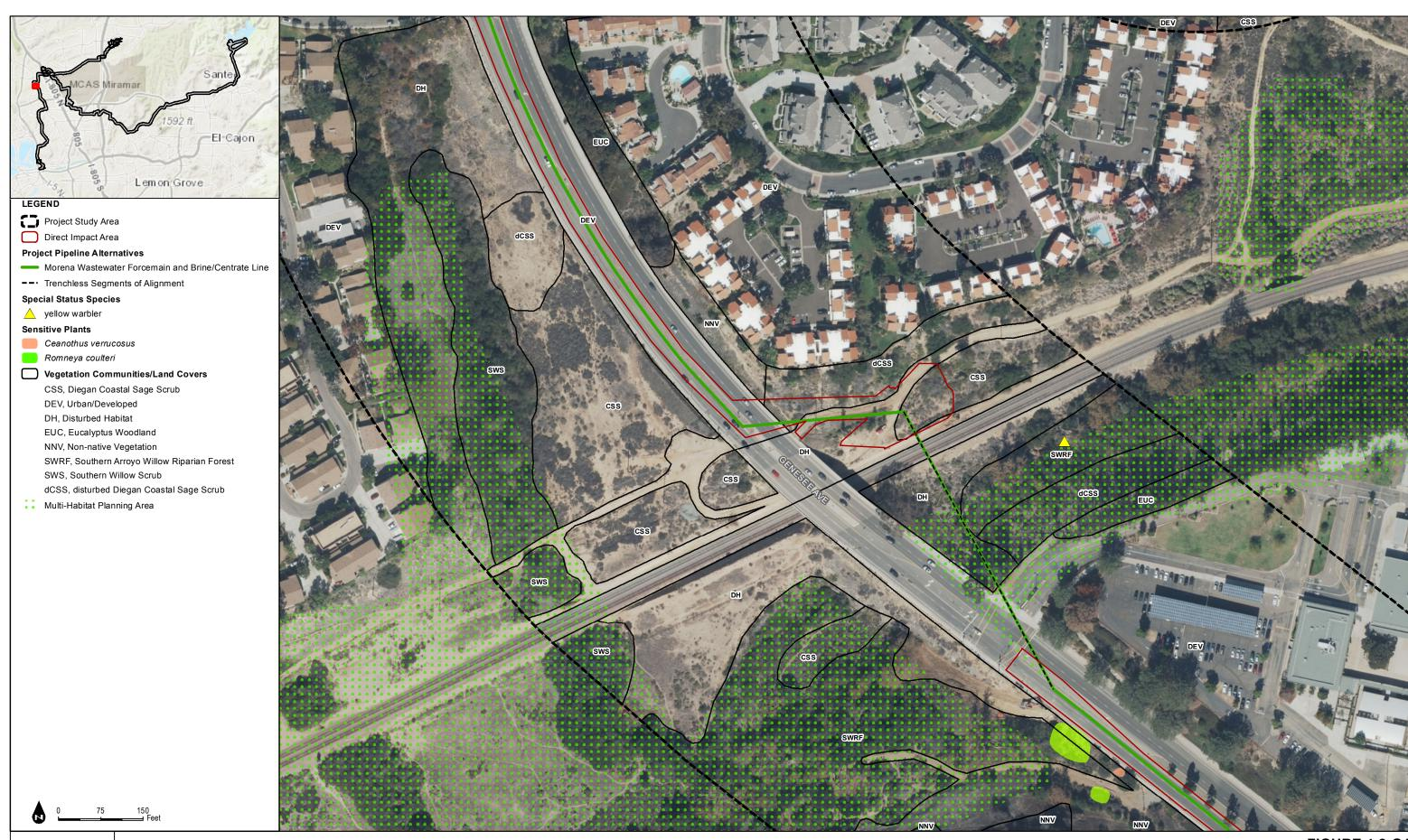
Multi-Habitat Planning Area





DUDEK

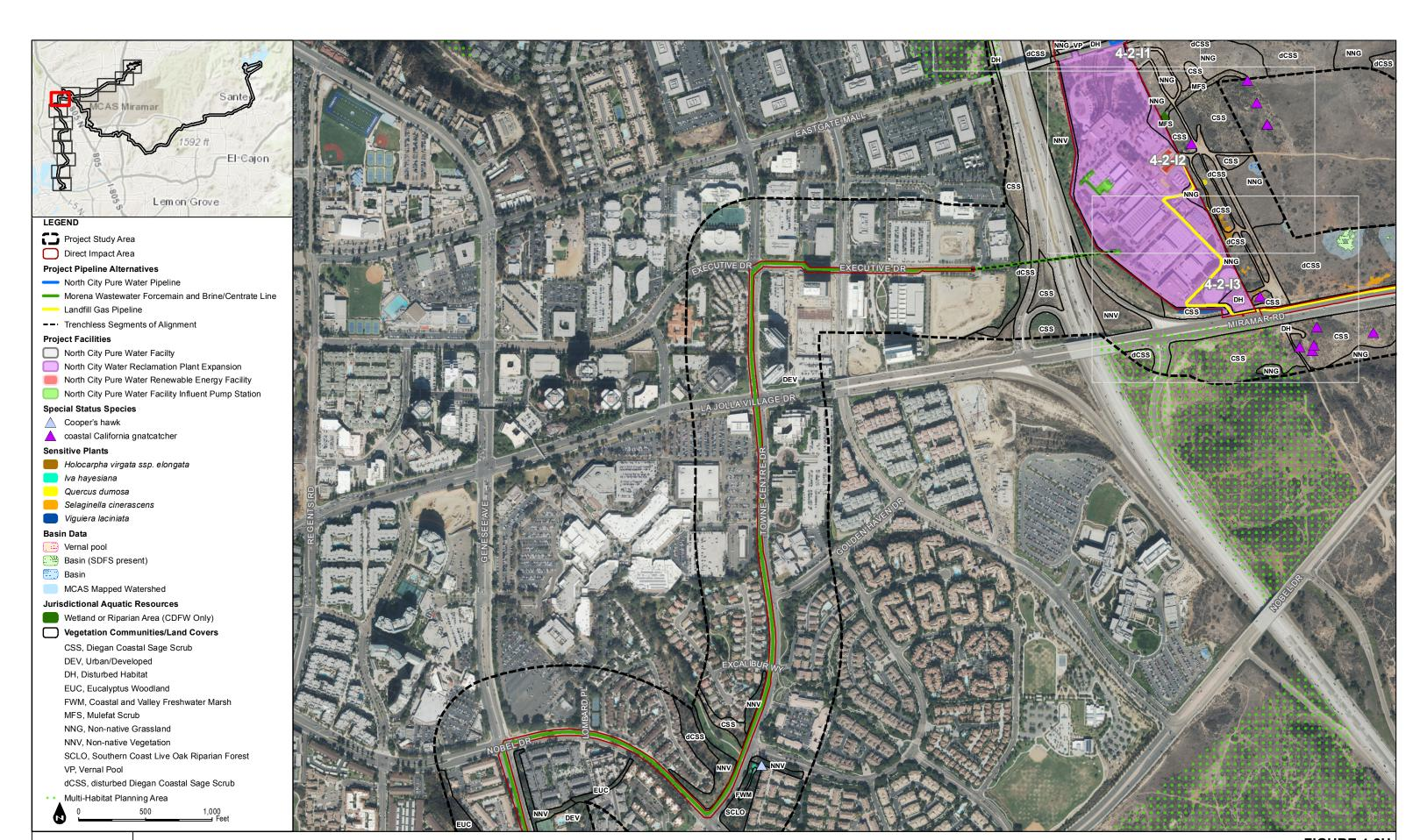
SOURCE: City of San Diego 2016, 2017; SANDAG, 2016



DUDEK

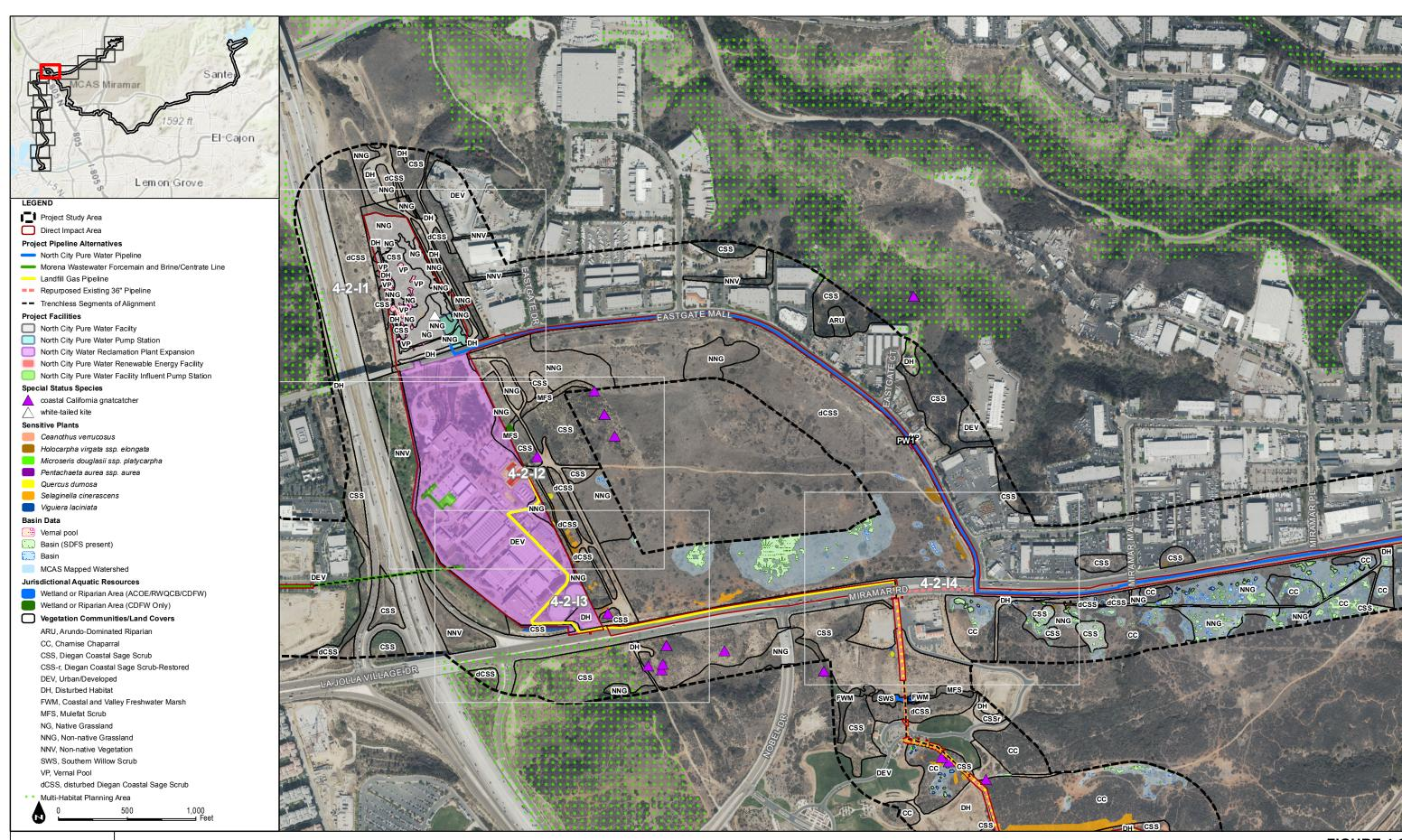
SOURCE: City of San Diego 2016, 2017; SANDAG, 2016

FIGURE 4-2-G1



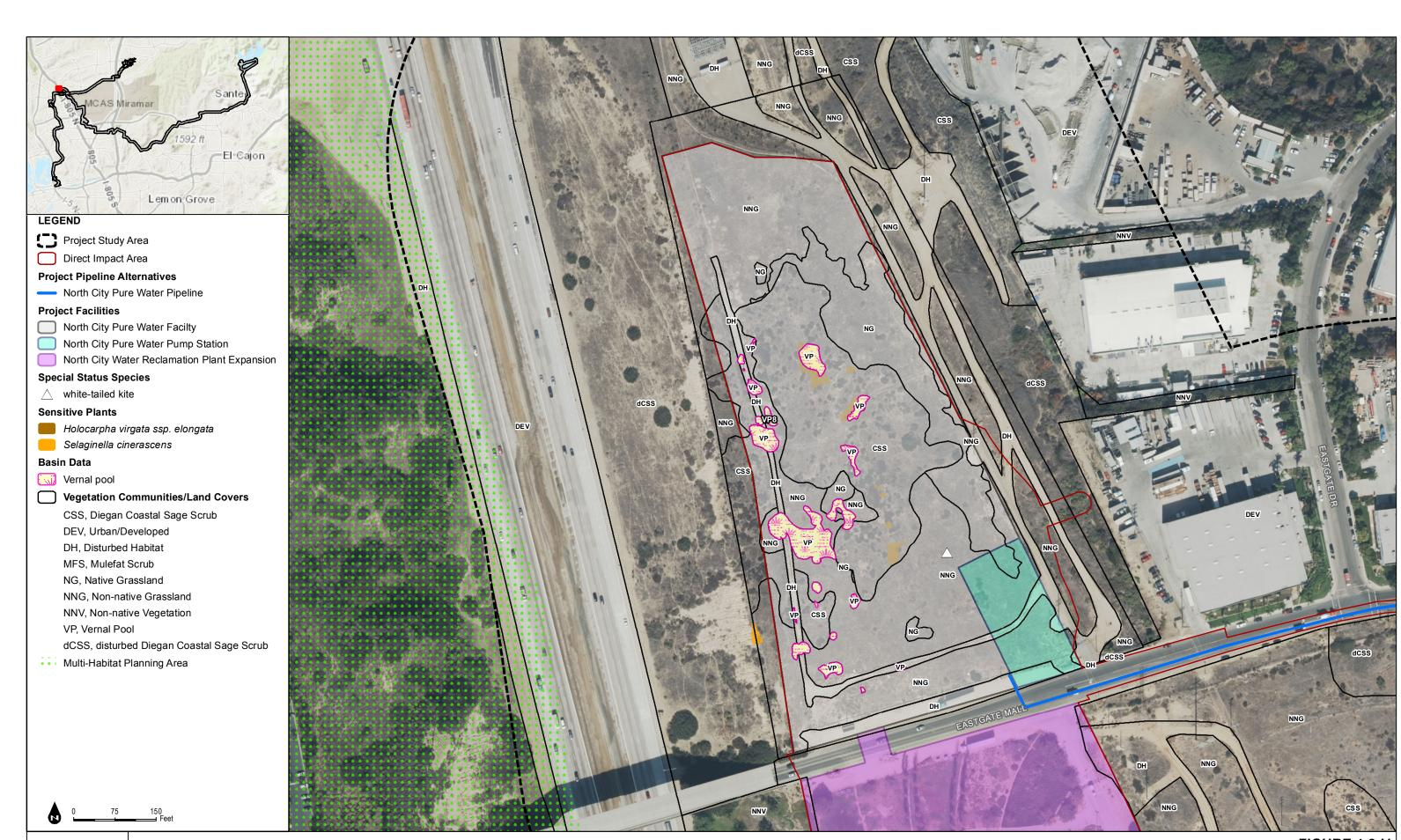


SOURCE: City of San Diego 2016, 2017; SANDAG, 2016





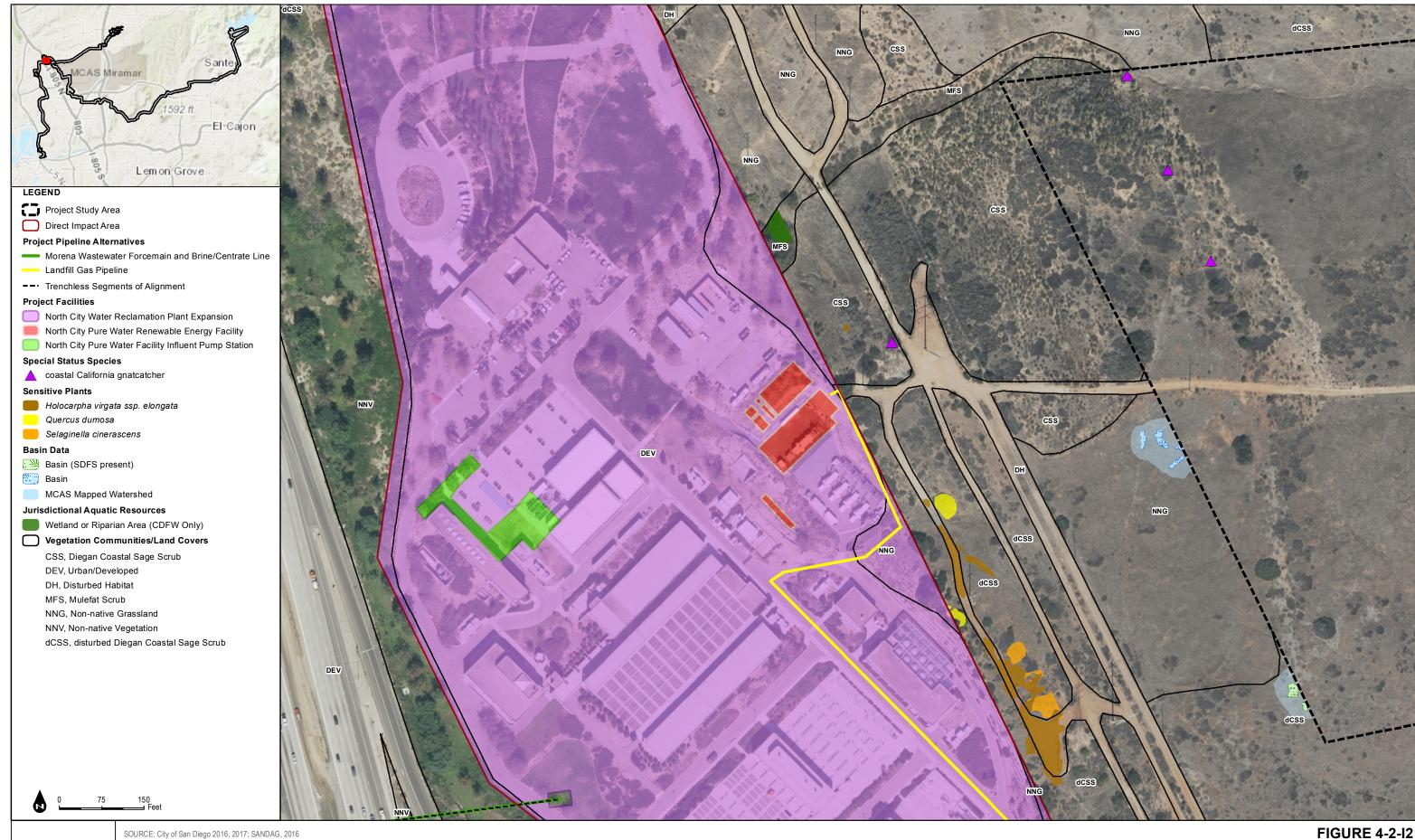
SOURCE: City of San Diego 2016, 2017; SANDAG, 2016



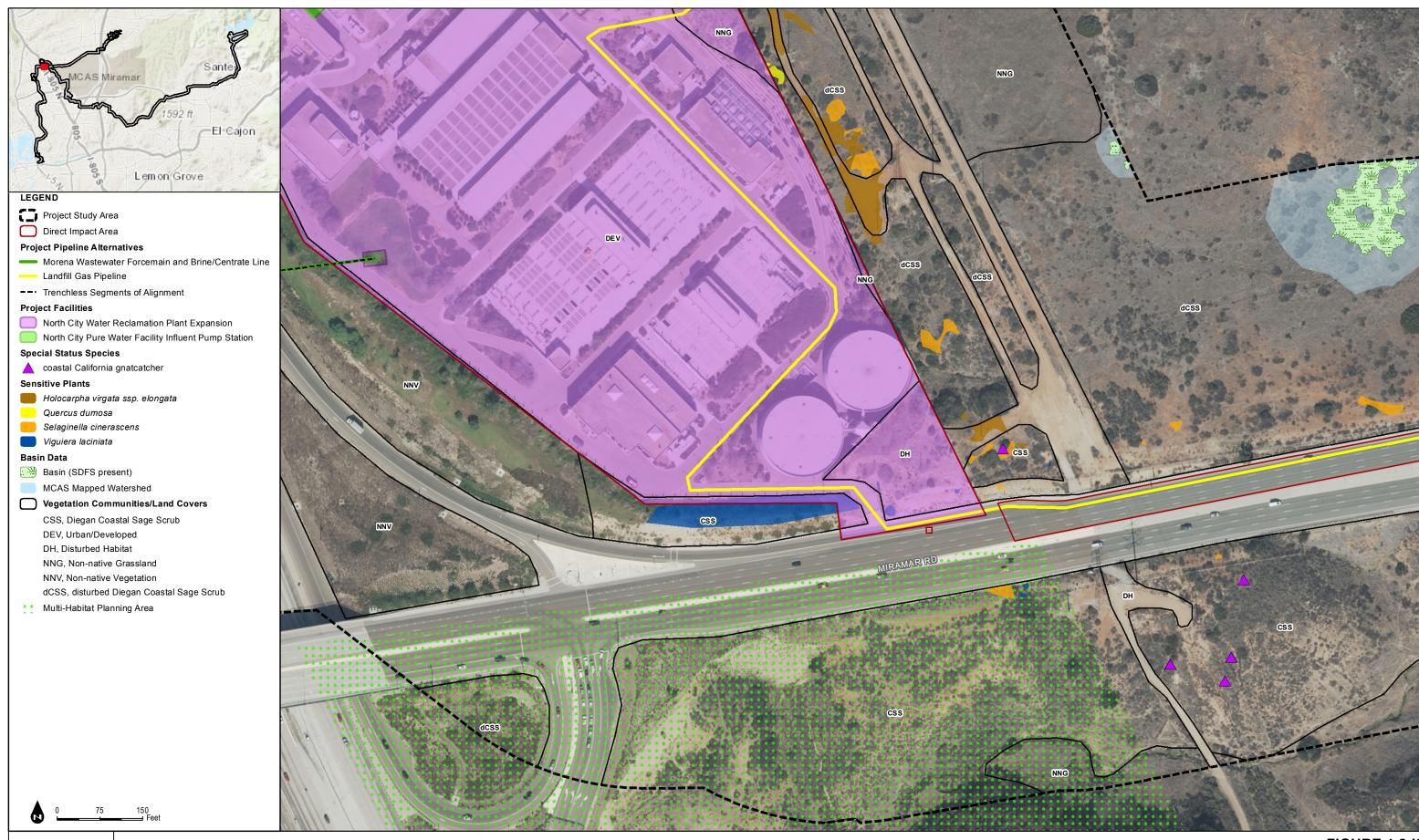


SOURCE: City of San Diego 2016, 2017; SANDAG, 2016

FIGURE 4-2-11



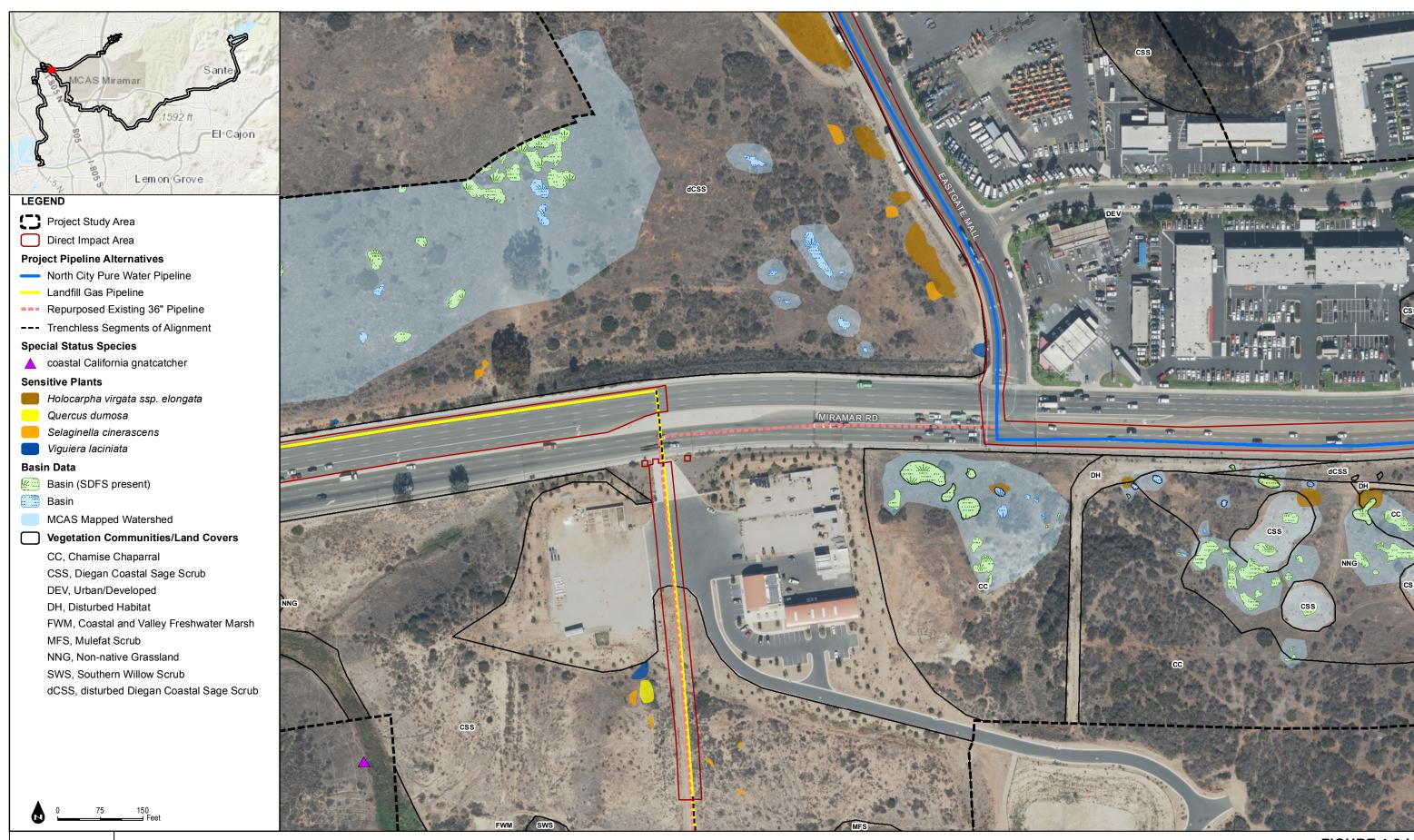
DUDEK





SOURCE: City of San Diego 2016, 2017; SANDAG, 2016

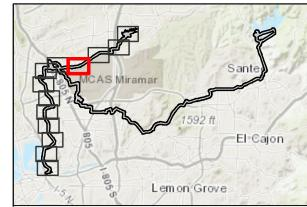
FIGURE 4-2-13



DUDEK

SOURCE: City of San Diego 2016, 2017; SANDAG, 2016

FIGURE 4-2-14



LEGEND

Project Study Area

Direct Impact Area

Project Pipeline Alternatives

North City Pure Water Pipeline

--- Trenchless Segments of Alignment

Special Status Species

▲ coastal California gnatcatcher

Sensitive Plants

Iva hayesiana

Vegetation Communities/Land Covers

CSS, Diegan Coastal Sage Scrub

DEV, Urban/Developed

DH, Disturbed Habitat

EUC, Eucalyptus Woodland

NNG, Non-native Grassland

NNV, Non-native Vegetation

SMX, Southern Mixed Chaparral

dCSS, disturbed Diegan Coastal Sage Scrub

Multi-Habitat Planning Area



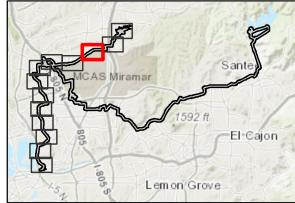


SOURCE: City of San Diego 2016, 2017; SANDAG, 2016

FIGURE 4-2J

DUDEK

Biological Resources Impacts - Miramar Reservoir Alternative



LEGEND

Project Study Area
Direct Impact Area

Project Pipeline Alternatives

Vegetation Communities/Land Covers

CSSB, Diegan Coastal Sage Scrub: Baccharis-dominated

DEV, Urban/Developed

North City Pure Water Pipeline

DH, Disturbed Habitat

EUC, Eucalyptus Woodland

NNG, Non-native Grassland

SWS, Southern Willow Scrub

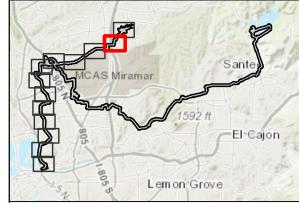




SOURCE: City of San Diego 2016, 2017; SANDAG, 2016

FIGURE 4-2K

Biological Resources Impacts - Miramar Reservoir Alternative



LEGEND

Project Study Area

Direct Impact Area

Project Pipeline Alternatives

North City Pure Water Pipeline

--- Trenchless Segments of Alignment

Jurisdictional Aquatic Resources

Non-wetland Waters (ACOE/RWQCB/CDFW)

Vegetation Communities/Land Covers

CSS, Diegan Coastal Sage Scrub

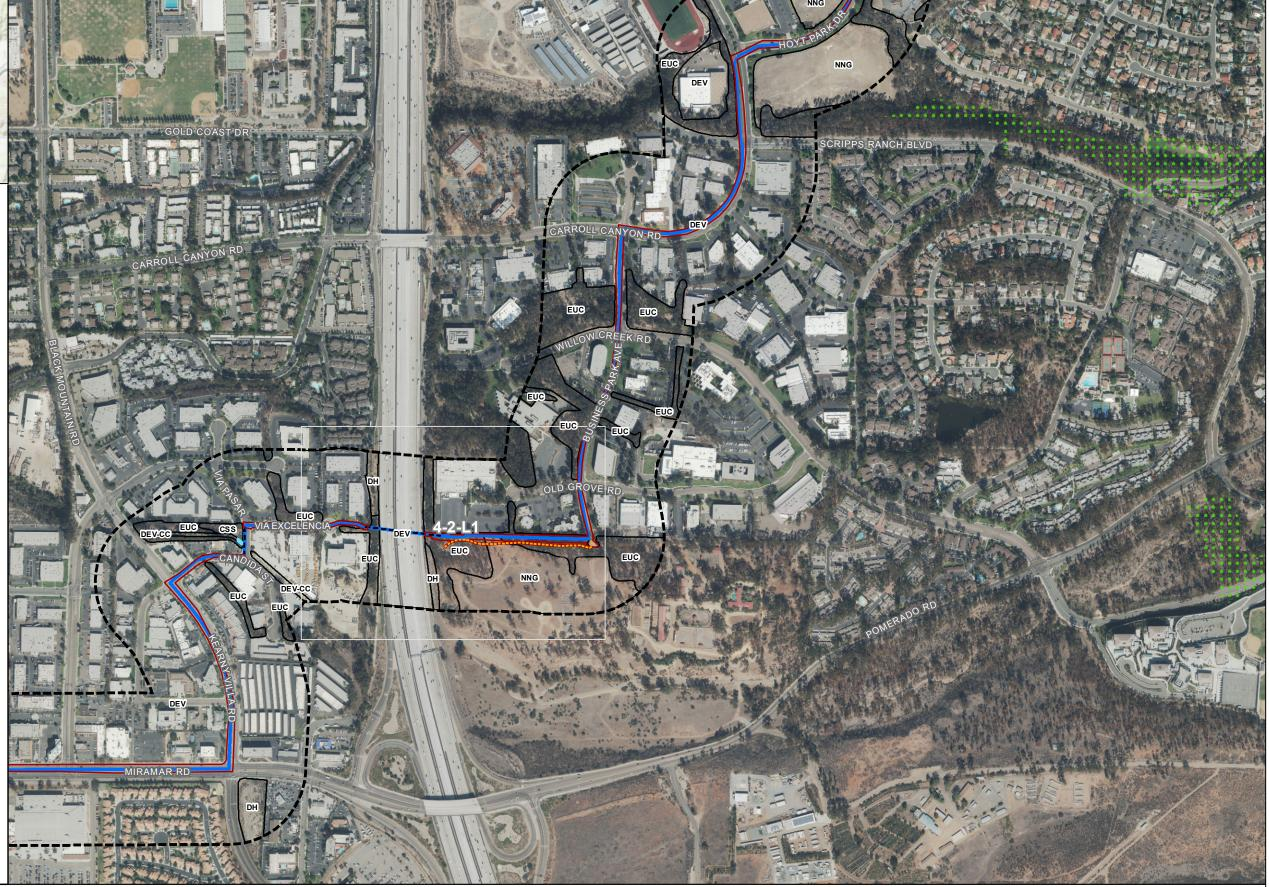
DEV, Urban/Developed

DEV-CC, Developed - Concrete Channel

DH, Disturbed Habitat

EUC, Eucalyptus Woodland NNG, Non-native Grassland

Multi-Habitat Planning Area



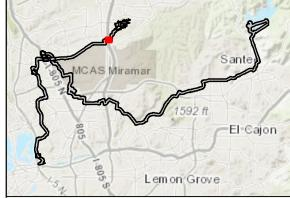


Feet

SOURCE: City of San Diego 2016, 2017; SANDAG, 2016

FIGURE 4-2L

Biological Resources Impacts - Miramar Reservoir Alternative



LEGEND

Project Study Area

Direct Impact Area

Project Pipeline Alternatives

North City Pure Water Pipeline

---- Access Roads

--- Trenchless Segments of Alignment

Vegetation Communities/Land Covers

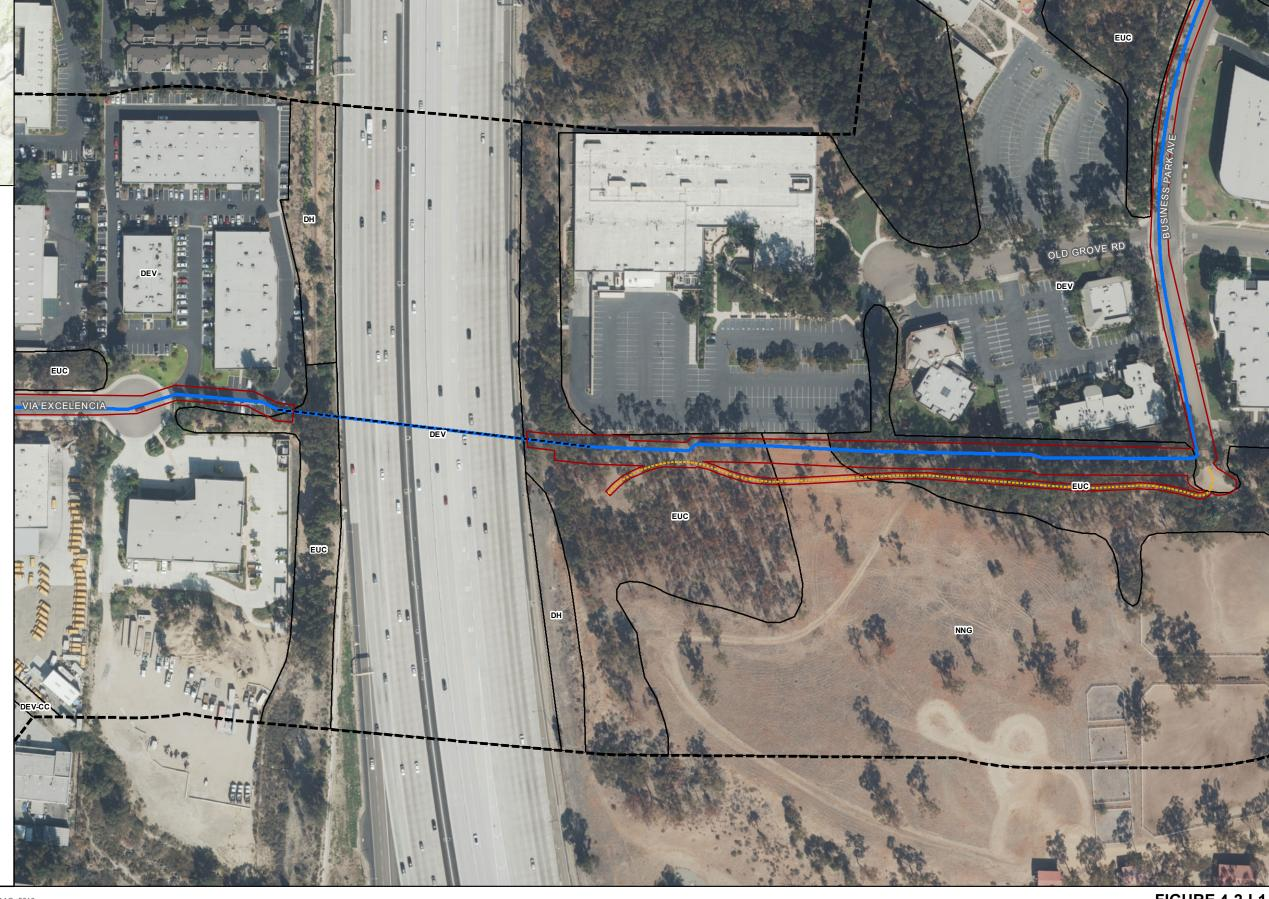
DEV, Urban/Developed

DEV-CC, Developed - Concrete Channel

DH, Disturbed Habitat

EUC, Eucalyptus Woodland

NNG, Non-native Grassland



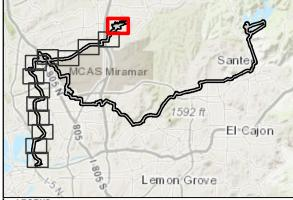




SOURCE: City of San Diego 2016, 2017; SANDAG, 2016

FIGURE 4-2-L1

Biological Resources Impacts - Miramar Reservoir Alternative



LEGENE

Project Study Area

Direct Impact Area

Project Pipeline Alternatives

North City Pure Water Pipeline

North City Pure Water Pipeline - Subaqueous Pipeline

-- Trenchless Segments of Alignment

Project Facilities

Pure Water Dechlorination Facility

Miramar Water Treatment Plant Improvements and Pump Station

Special Status Species

western pond turtle

Sensitive Plants

Adolphia californica

Ferocactus viridescens

Pentachaeta aurea ssp. aurea

Quercus dumosa
Selaginella cinerascens

Jurisdictional Aquatic Resources

Non-wetland Waters (ACOE/RWQCB/CDFW)

Wetland or Riparian Area (ACOE/RWQCB/CDFW)

Vegetation Communities/Land Covers

CSS, Diegan Coastal Sage Scrub

CSS-CHP, Coastal Sage-Chaparral Transition

DEV, Urban/Developed

DH, Disturbed Habitat

DW, Disturbed Wetland

EUC, Eucalyptus Woodland

FWM, Coastal and Valley Freshwater Marsh

MFS, Mulefat Scrub

NNG, Non-native Grassland

NNV, Non-native Vegetation

NNW, Non-native Woodland

OW, Open Water

SMX, Southern Mixed Chaparral

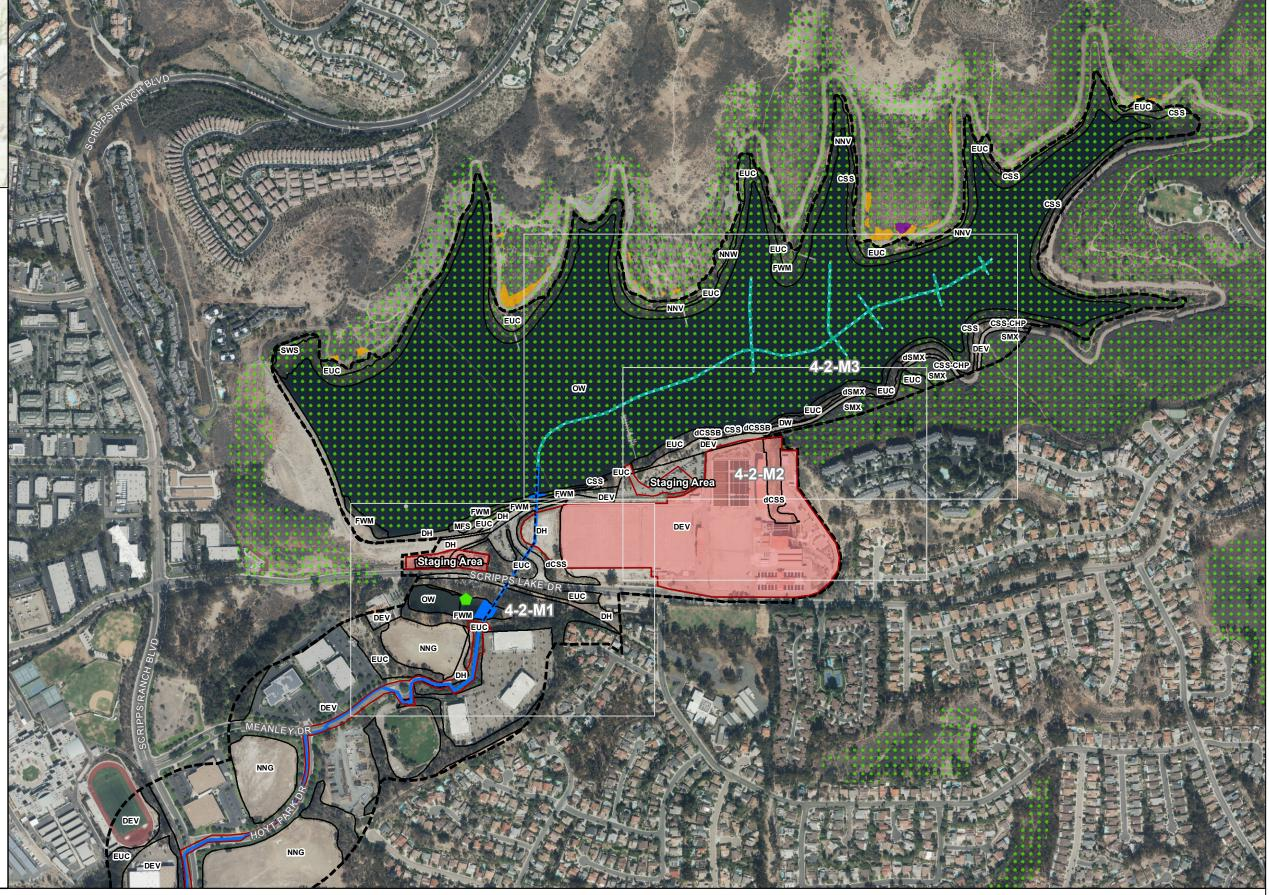
SWS, Southern Willow Scrub


dCSS, disturbed Diegan Coastal Sage Scrub

dCSSB, disturbed Diegan Coastal Sage Scrub: Baccharis-dominated

dSMX, disturbed Southern Mixed Chaparral

• • Multi-Habitat Planning Area



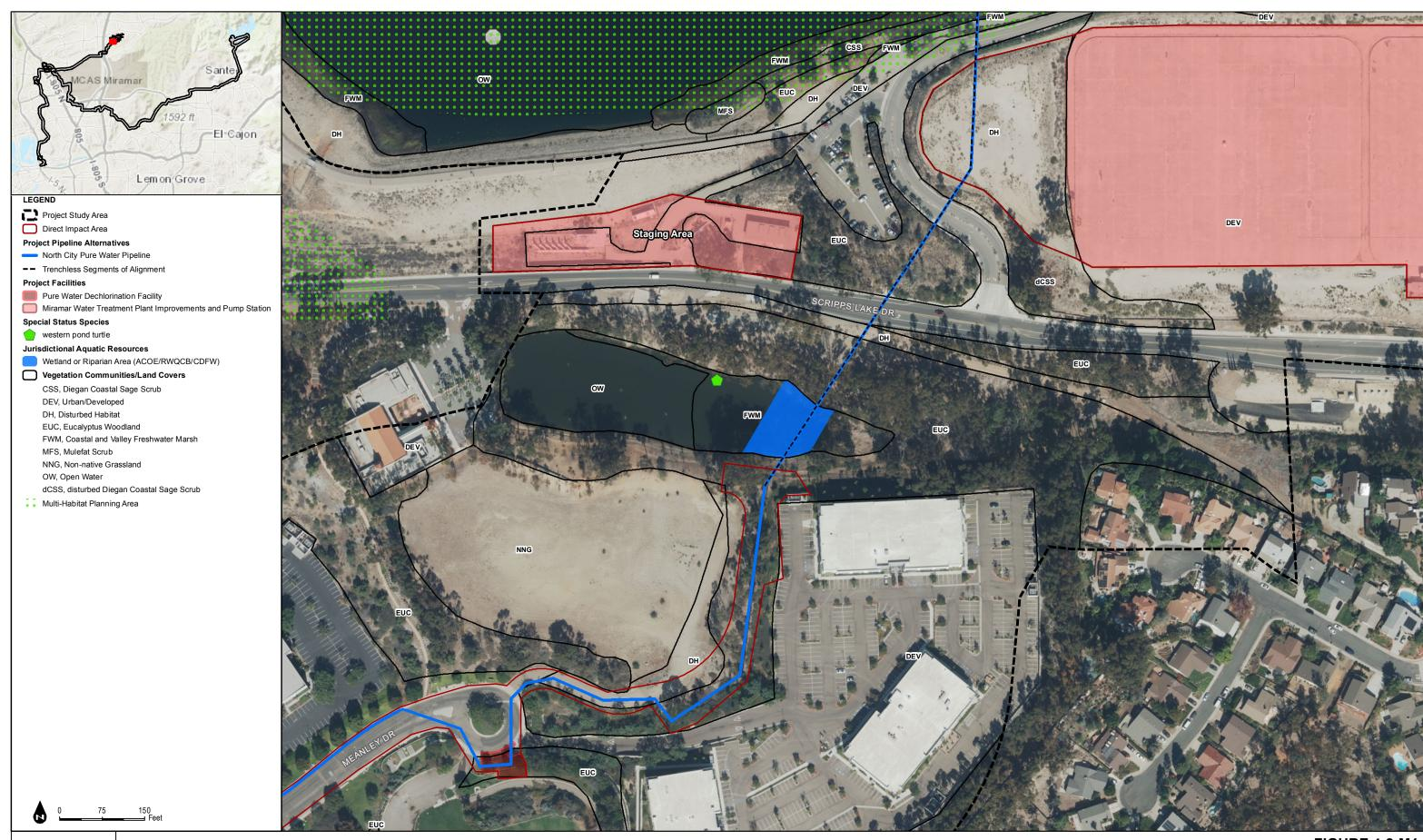


DUDEK

SOURCE: City of San Diego 2016, 2017; SANDAG, 2016

FIGURE 4-2M

Biological Resources Impacts - Miramar Reservoir Alternative



SOURCE: City of San Diego 2016, 2017; SANDAG, 2016

FIGURE 4-2-M1

Biological Resources Impacts - Miramar Reservoir Alternative



Direct Impact Area

Project Pipeline Alternatives

North City Pure Water Pipeline - Subaqueous Pipeline

Project Facilities

Miramar Water Treatment Plant Improvements and Pump Station

Jurisdictional Aquatic Resources

Non-wetland Waters (ACOE/RWQCB/CDFW)

Vegetation Communities/Land Covers

CSS, Diegan Coastal Sage Scrub

DEV, Urban/Developed

DW, Disturbed Wetland EUC, Eucalyptus Woodland

FWM, Coastal and Valley Freshwater Marsh

OW, Open Water

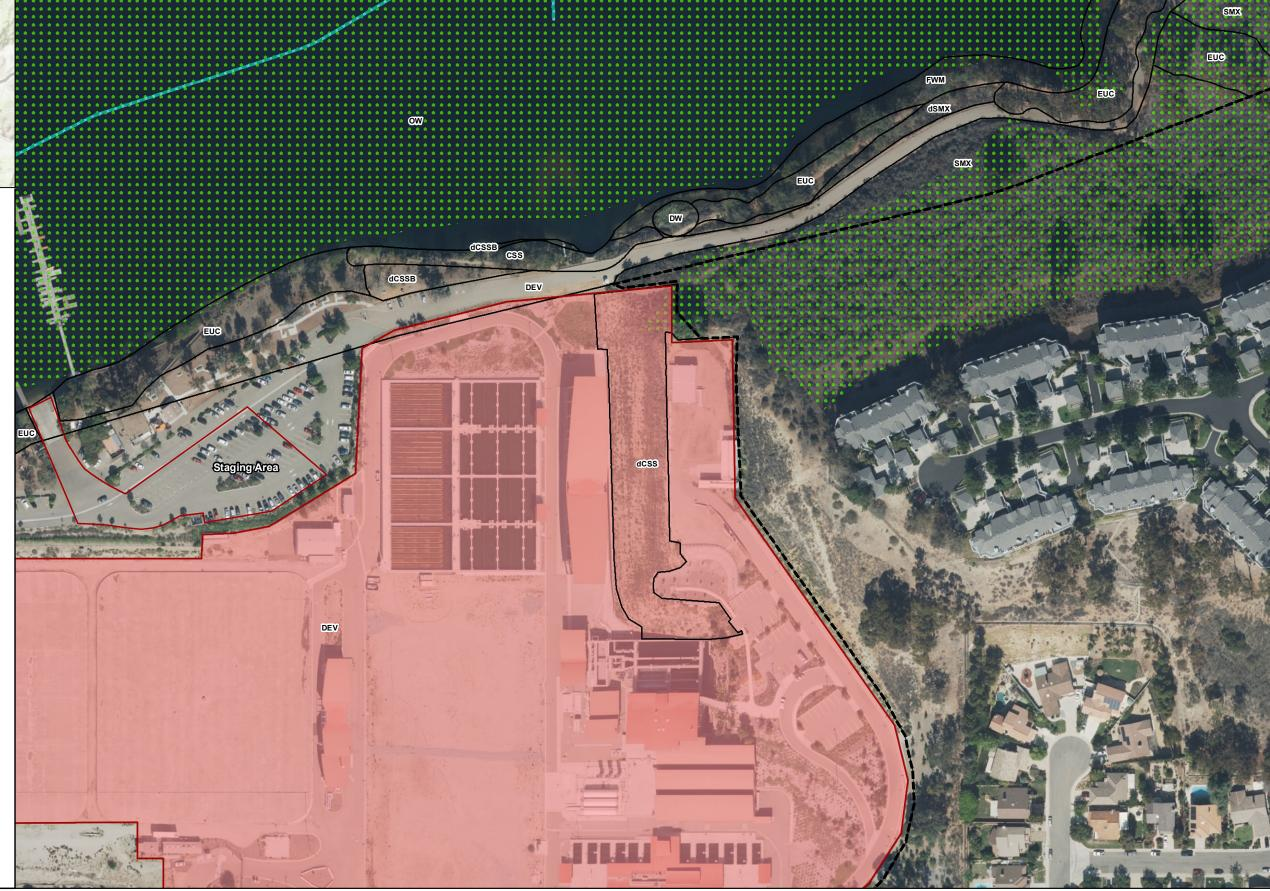
SMX, Southern Mixed Chaparral

dCSS, disturbed Diegan Coastal Sage Scrub

dCSSB, disturbed Diegan Coastal Sage Scrub: Baccharis-

dSMX, disturbed Southern Mixed Chaparral

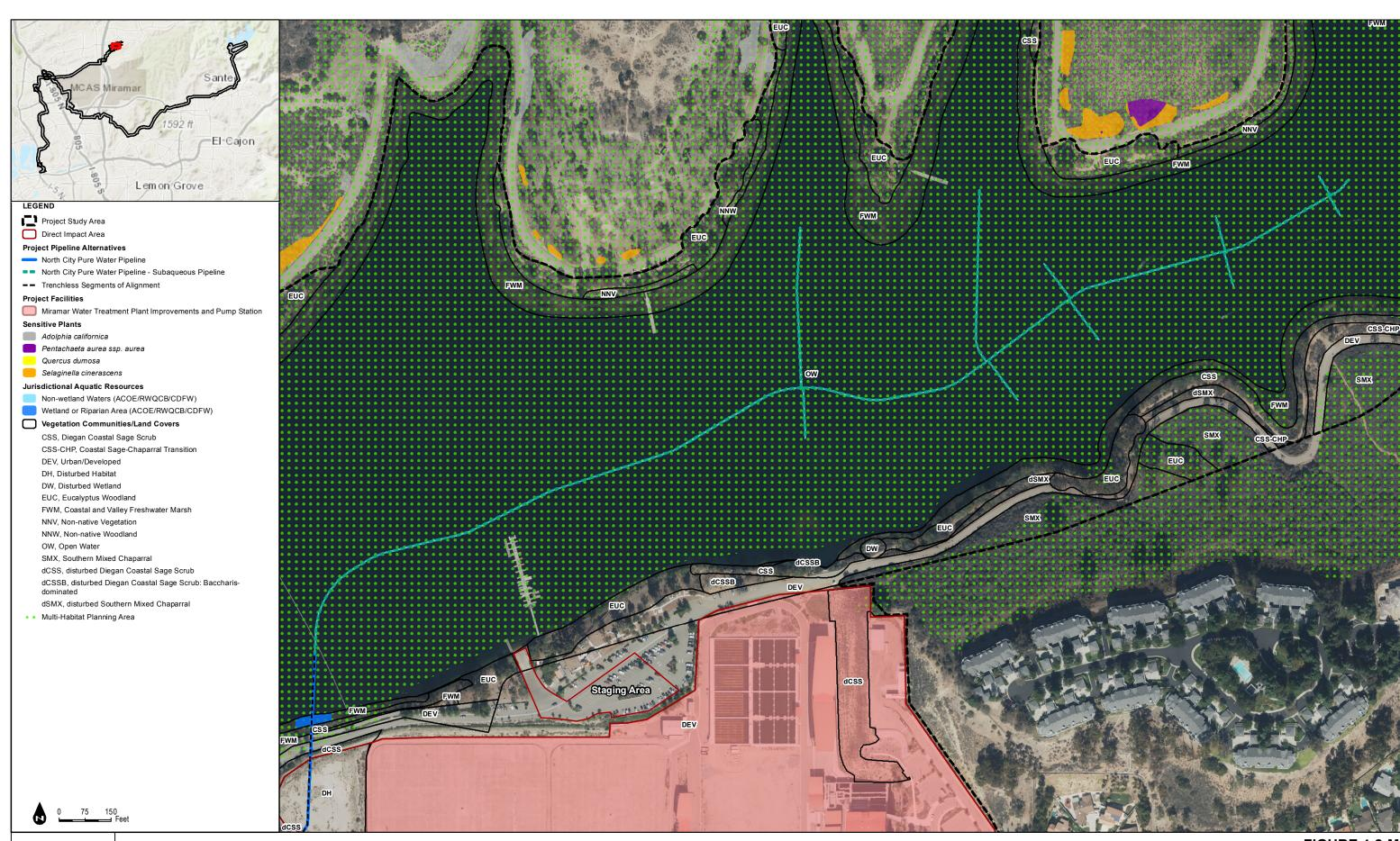
Multi-Habitat Planning Area



SOURCE: City of San Diego 2016, 2017; SANDAG, 2016

FIGURE 4-2-M2

Biological Resources Impacts - Miramar Reservoir Alternative

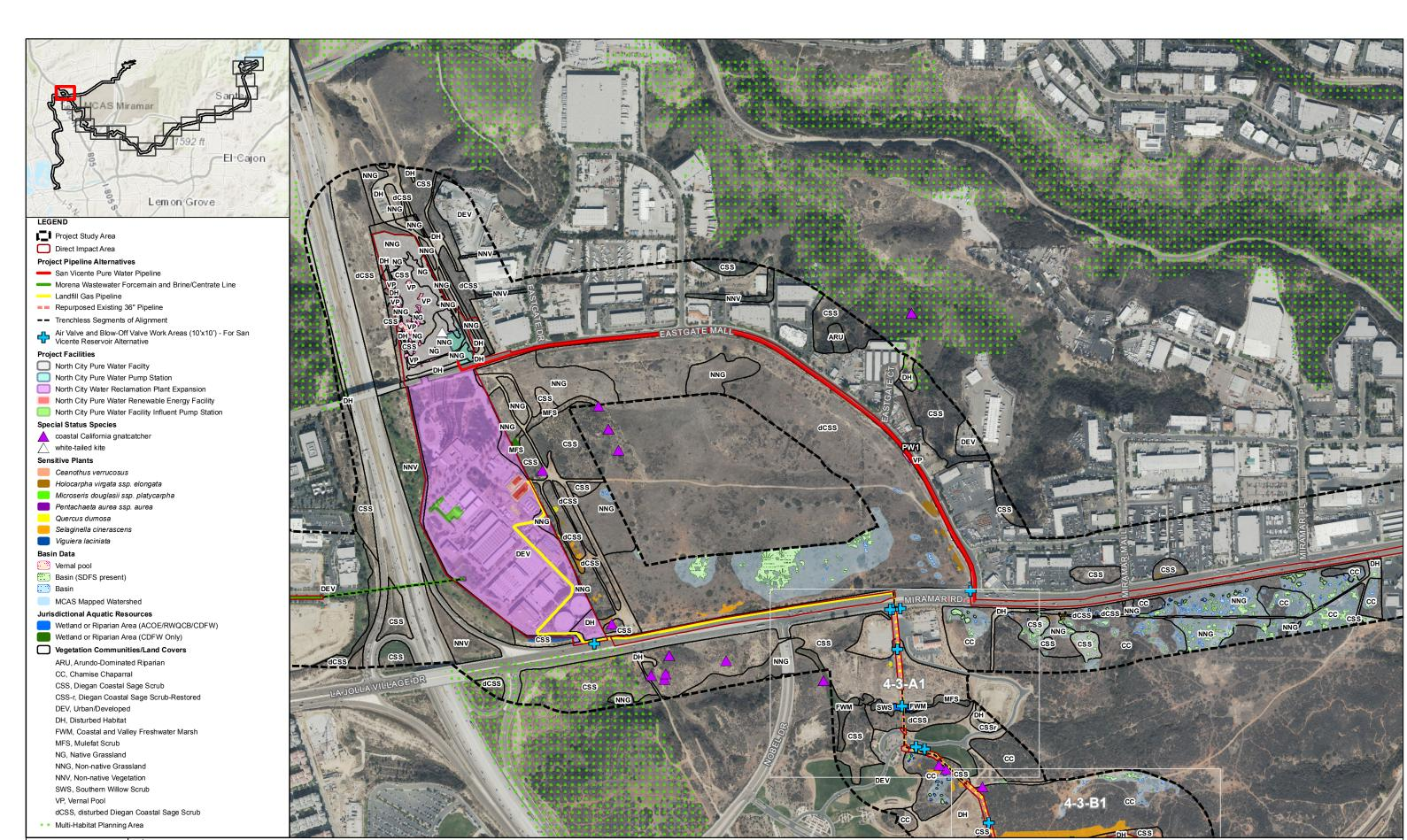


DUDEK

SOURCE: City of San Diego 2016, 2017; SANDAG, 2016

FIGURE 4-2-M3

Biological Resources Impacts - Miramar Reservoir Alternative



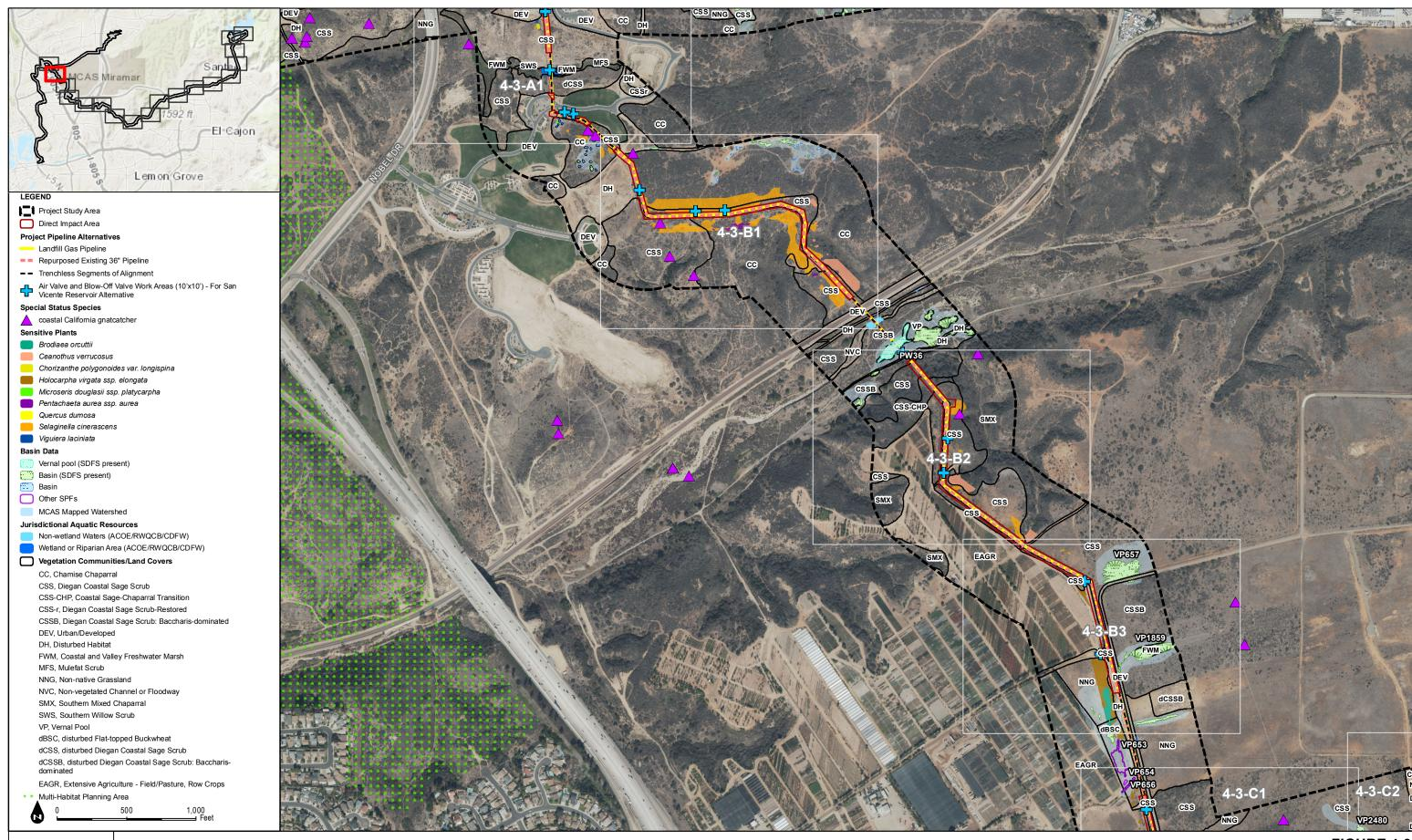


0 500 1,000 Feet SOURCE: City of San Diego 2016, 2017; SANDAG, 2016



SOURCE: City of San Diego 2016, 2017; SANDAG, 2016

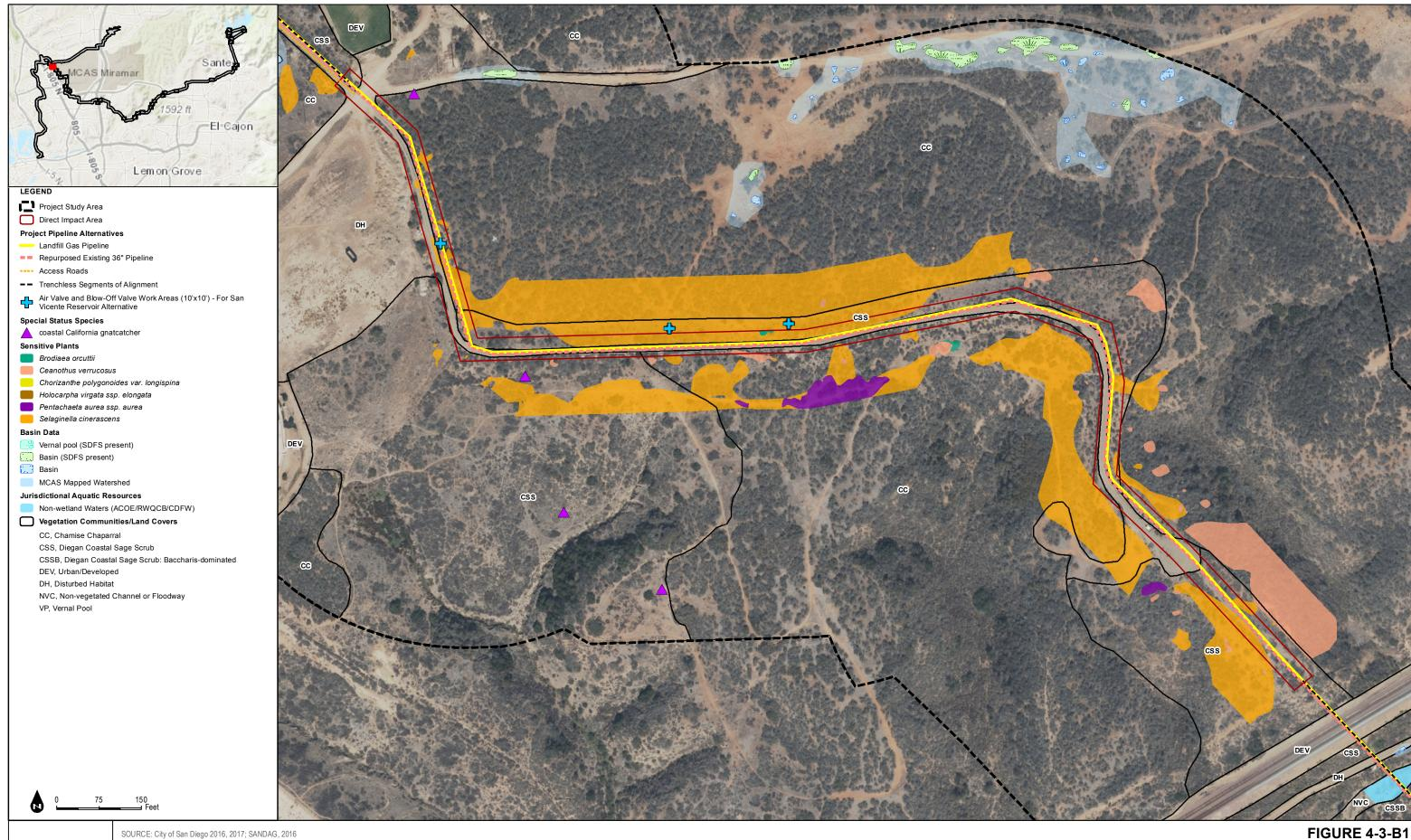
FIGURE 4-3-A1



DUDEK

SOURCE: City of San Diego 2016, 2017; SANDAG, 2016

FIGURE 4-3B



DUDEK


SOURCE: City of San Diego 2016, 2017; SANDAG, 2016





SOURCE: City of San Diego 2016, 2017; SANDAG, 2016

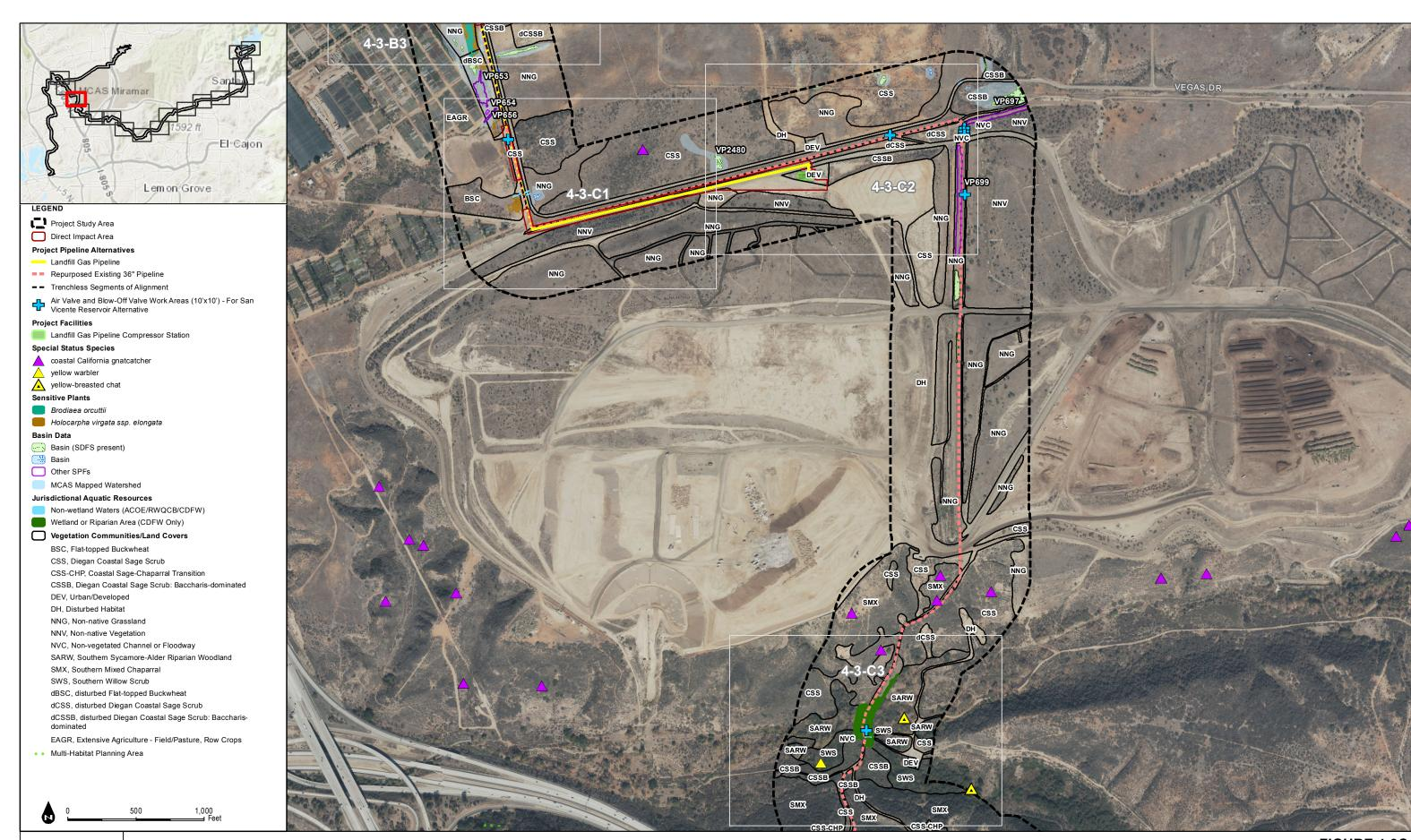
FIGURE 4-3-B2



DUDEK

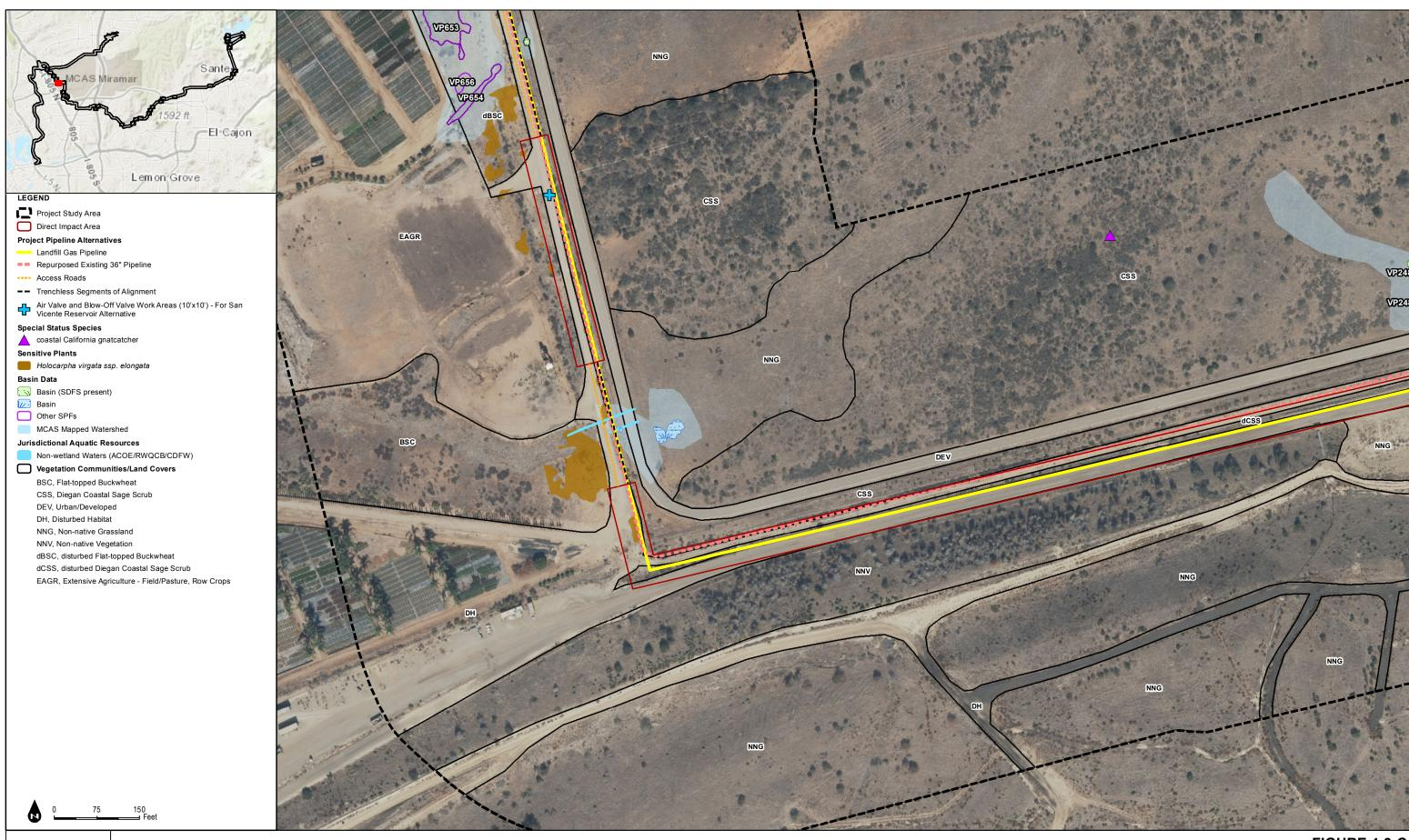
SOURCE: City of San Diego 2016, 2017; SANDAG, 2016

FIGURE 4-3-B3



SOURCE: City of San Diego 2016, 2017; SANDAG, 2016

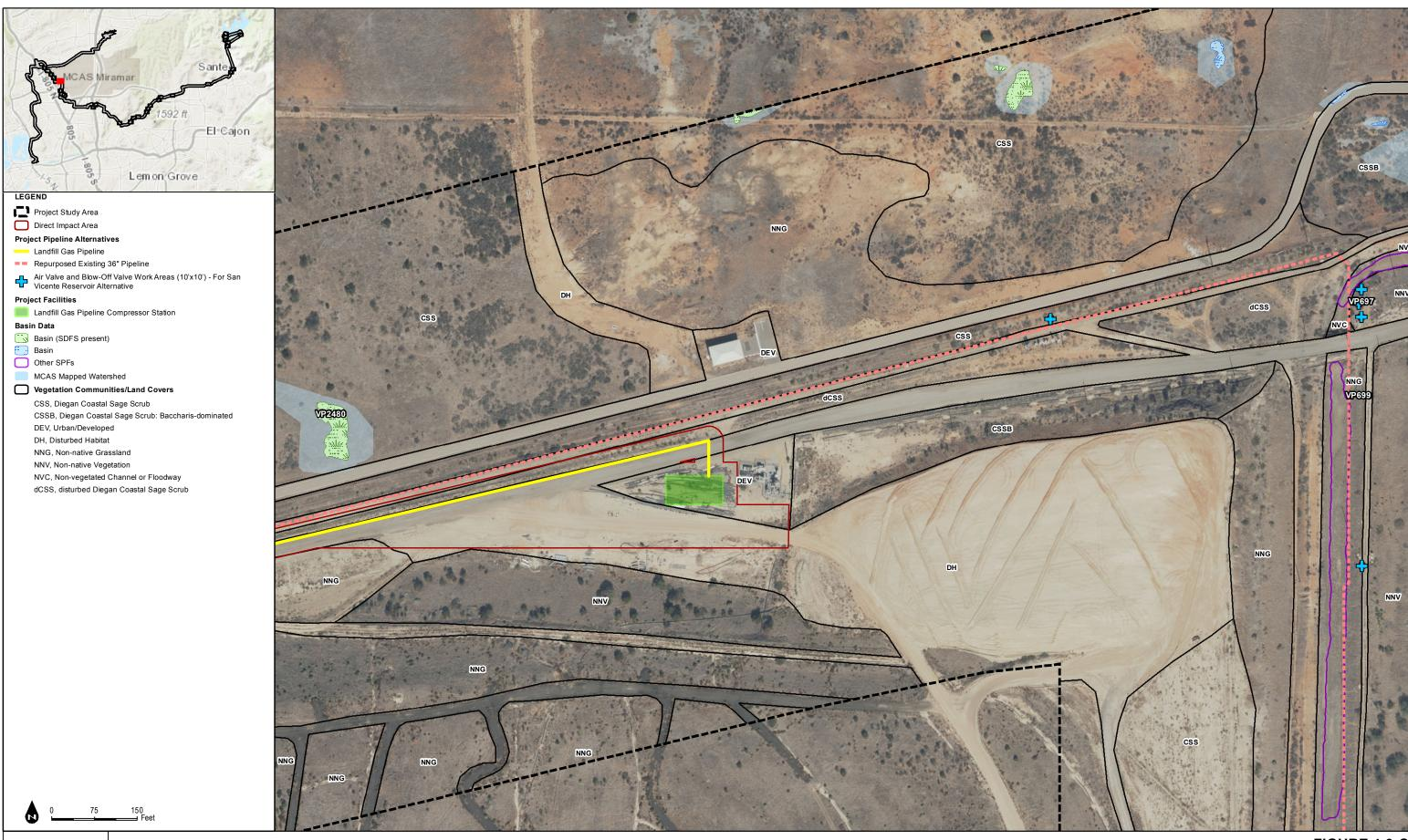
FIGURE 4-3C





SOURCE: City of San Diego 2016, 2017; SANDAG, 2016

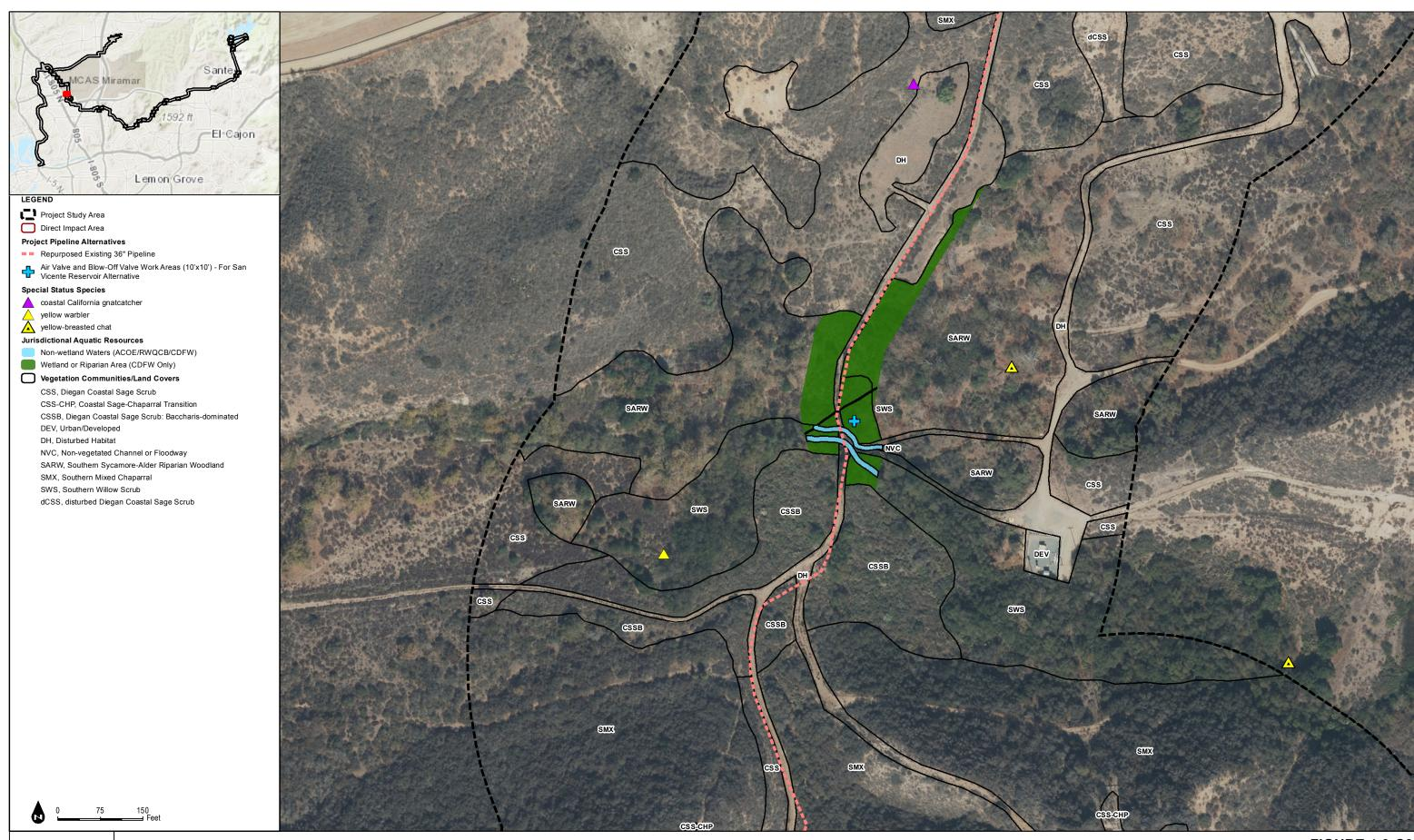
FIGURE 4-3-C1



GOOTIOL. Oily of t

SOURCE: City of San Diego 2016, 2017; SANDAG, 2016

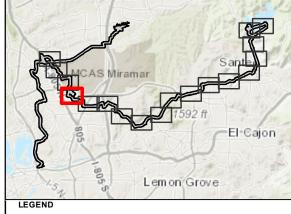
FIGURE 4-3-C2



DUDEK

SOURCE: City of San Diego 2016, 2017; SANDAG, 2016

FIGURE 4-3-C3



Project Study Area

Direct Impact Area

Project Pipeline Alternatives

San Vicente Pure Water Pipeline

Repurposed Existing 36" Pipeline

Air Valve and Blow-Off Valve Work Areas (10'x10') - For San Vicente Reservoir Alternative

Project Facilities

Metro Biosolids Center Improvements

Special Status Species

coastal California gnatcatcher

willow flycatcher

yellow warbler

yellow-breasted chat Sensitive Plants

Ceanothus verrucosus

Chorizanthe polygonoides var. longispina

Holocarpha virgata ssp. elongata

Isocoma menziesii var. decumbens
Quercus dumosa

Selaginella cinerascens

Basin Data

Vernal pool (SDFS present)

Jurisdictional Aquatic Resources

Non-wetland Waters (ACOE/RWQCB/CDFW)

Wetland or Riparian Area (CDFW Only)

Vegetation Communities/Land Covers

CSS, Diegan Coastal Sage Scrub

CSS-CHP, Coastal Sage-Chaparral Transition

CSSB, Diegan Coastal Sage Scrub: Baccharis-dominated

DEV, Urban/Developed

DH, Disturbed Habitat

NNG. Non-native Grassland

NNV, Non-native Vegetation

NVC, Non-vegetated Channel or Floodway

SARW, Southern Sycamore-Alder Riparian Woodland

SMX, Southern Mixed Chaparral

SOC, Scrub Oak Chaparral

SRF, Southern Riparian Forest SWS, Southern Willow Scrub

VP, Vernal Pool

dCSSB, disturbed Diegan Coastal Sage Scrub: Baccharisdominated

dSWS, disturbed Southern Willow Scrub

Multi-Habitat Planning Area

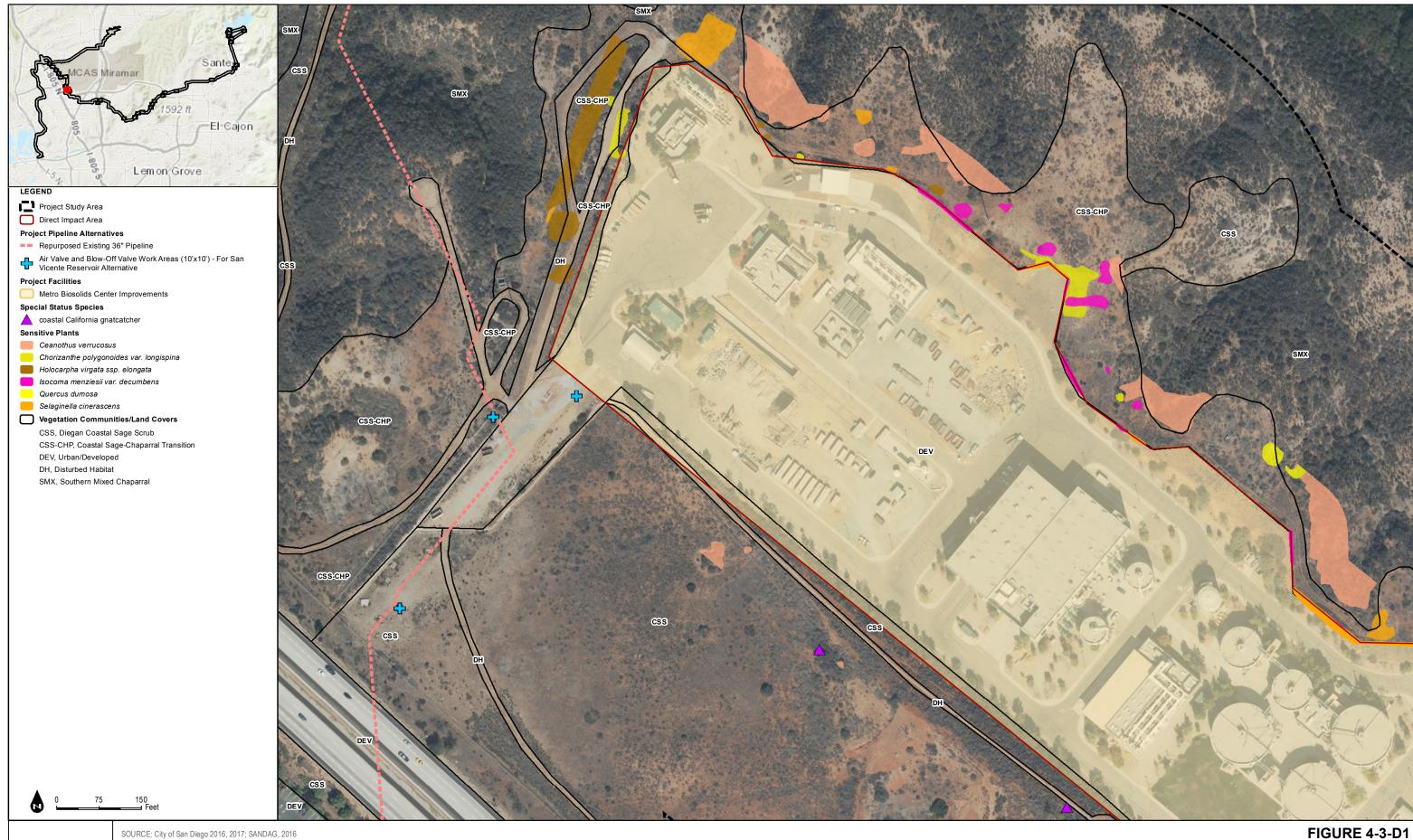




T eet

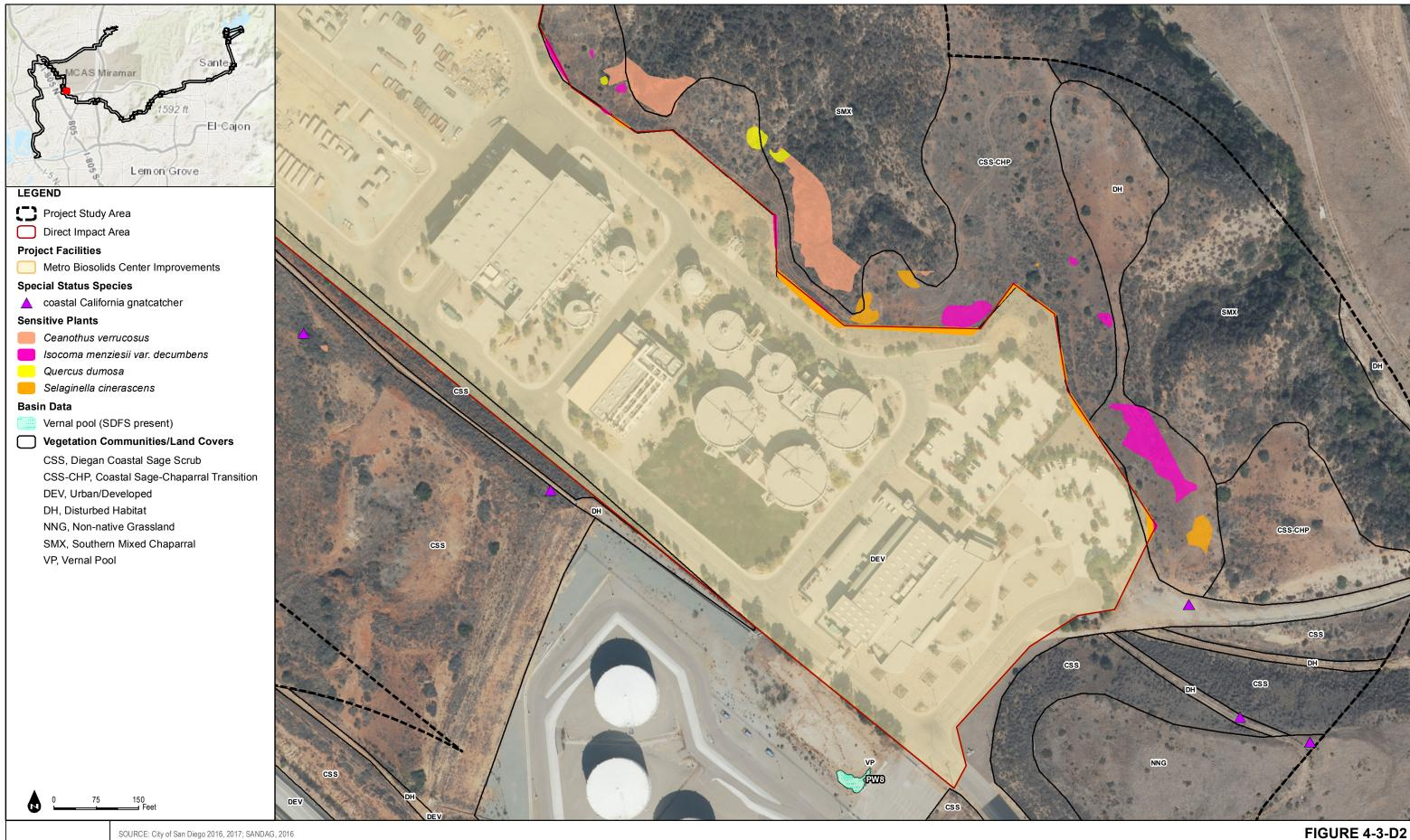
SOURCE: City of San Diego 2016, 2017; SANDAG, 2016

FIGURE 4-3D

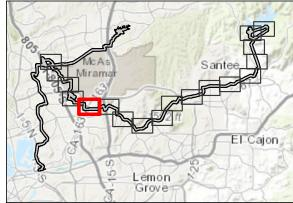


DUDEK

SOURCE: City of San Diego 2016, 2017; SANDAG, 2016



DUDEK



LEGEND

Project Study Area

Direct Impact Area

Project Pipeline Alternatives

San Vicente Pure Water Pipeline

--- Trenchless Segments of Alignment

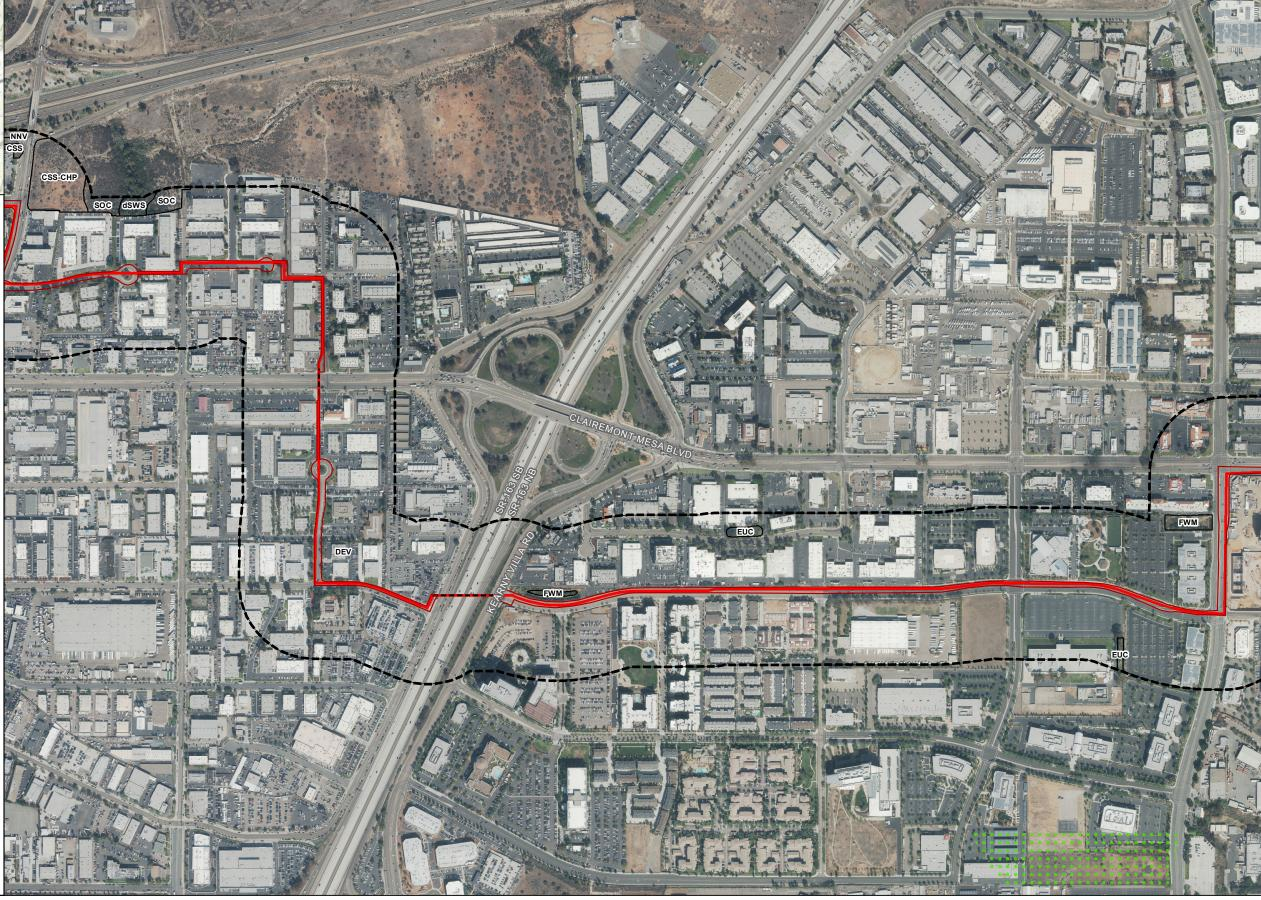
NNV, Non-native Vegetation

Vegetation Communities/Land Covers

CSS, Diegan Coastal Sage Scrub
CSS-CHP, Coastal Sage-Chaparral Transition
DEV, Urban/Developed
EUC, Eucalyptus Woodland
FWM, Coastal and Valley Freshwater Marsh

SOC, Scrub Oak Chaparral dSWS, disturbed Southern Willow Scrub

Multi-Habitat Planning Area



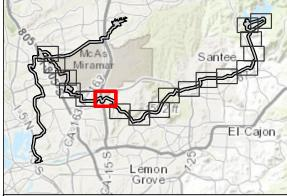


500 1,00<u>0</u>

SOURCE: City of San Diego 2016, 2017; SANDAG, 2016

FIGURE 4-3E

Biological Resources Impacts - San Vicente Reservoir Alternative



LEGEND

Project Study Area

Direct Impact Area

Project Pipeline Alternatives

San Vicente Pure Water Pipeline

--- Trenchless Segments of Alignment

Special Status Species

coastal California gnatcatcher

least Bell's vireo

yellow warbler

Sensitive Plants

- Ferocactus viridescens
- Viguiera laciniata
- Lepidium virginicum var. robinsonii
- Viguiera laciniata

Jurisdictional Aquatic Resources

Non-wetland Waters (ACOE/RWQCB/CDFW)

Wetland or Riparian Area (CDFW Only)

Vegetation Communities/Land Covers

CSS, Diegan Coastal Sage Scrub CSSB, Diegan Coastal Sage Scrub: Baccharisdominated

DEV, Urban/Developed

DH, Disturbed Habitat

DW, Disturbed Wetland

EUC, Eucalyptus Woodland

FWM, Coastal and Valley Freshwater Marsh

NG, Native Grassland

NNV, Non-native Vegetation

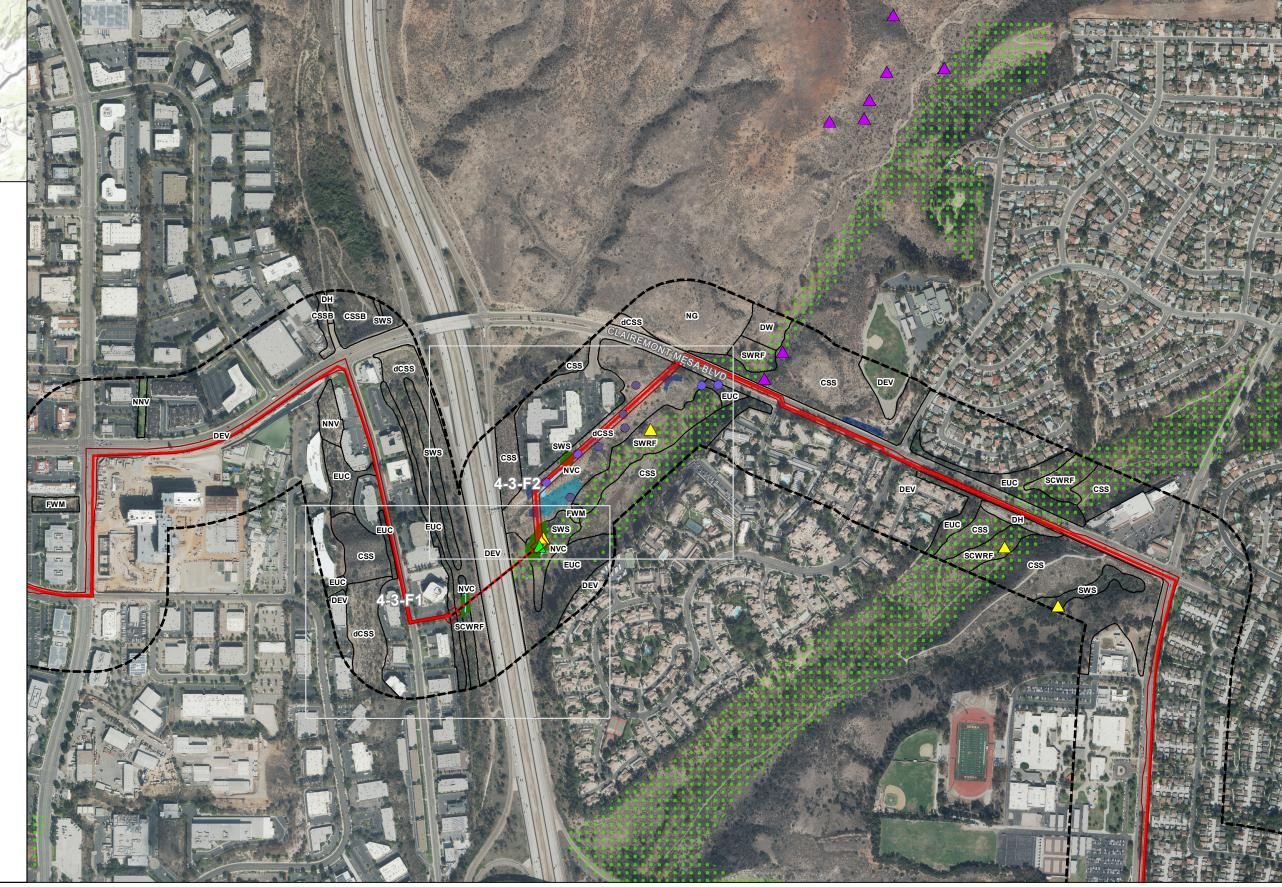
NVC, Non-vegetated Channel or Floodway

SCWRF, Southern Cottonwood-Willow Riparian

SWRF, Southern Arroyo Willow Riparian Forest SWS, Southern Willow Scrub

dCSS, disturbed Diegan Coastal Sage Scrub

Multi-Habitat Planning Area





500 1,000

SOURCE: City of San Diego 2016, 2017; SANDAG, 2016

FIGURE 4-3F

Biological Resources Impacts - San Vicente Reservoir Alternative



DUDEK

SOURCE: City of San Diego 2016, 2017; SANDAG, 2016

FIGURE 4-3-F1

Biological Resources Impacts - San Vicente Reservoir Alternative