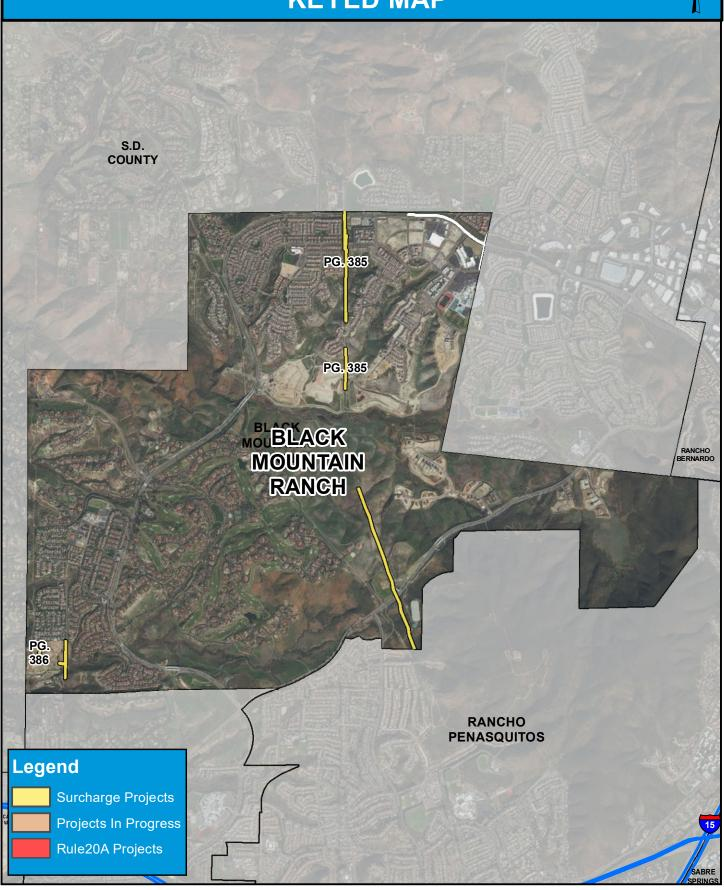


#### SD

# COUNCIL DISTRICT 5 NEIGHBORHOOD: BLACK MOUNTAIN RANCH KEYED MAP





### COUNCIL DISTRICT 5 NEIGHBORHOOD: BLACK MOUNTAIN RANCH PLANNING COMMUNITY: BLACK MOUNTAIN RANCH

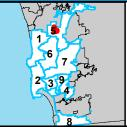


#### SURCHARGE PROJECT BMTN-S1: BLACK MOUNTAIN RANCH SEGMENT 01

## Project Boundary Parcel Boundaries

#### **PROJECT DATA**

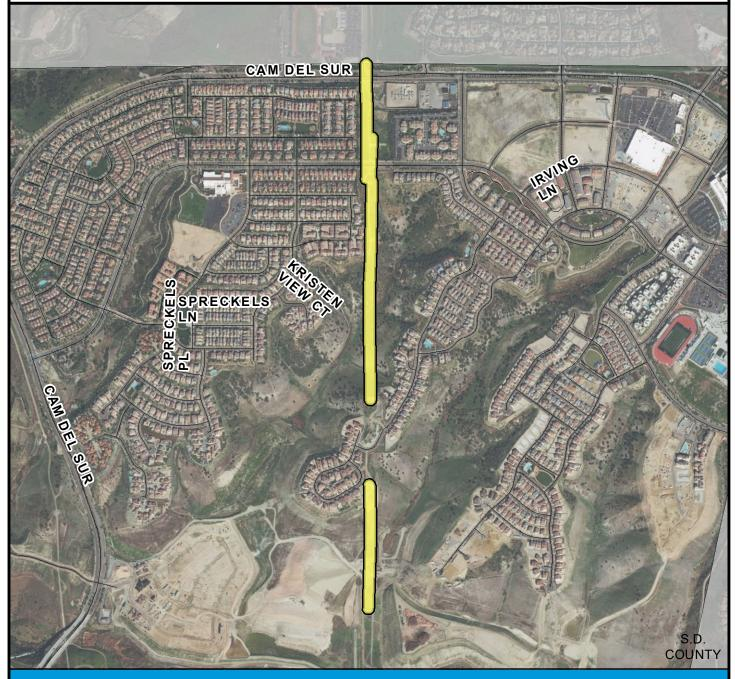
TRENCH LENGTH: 11,881 FT SERVICE DROPS: 10 POWER POLE REMOVAL: 30 TRANSFORMER COUNT: 1 ESTIMATED COST: \$ 5,633,235



# THIS MAP/DATA IS PROVIDED WITHOUT WARRANTY OF ANY KIND, EITHER EXPRESSED OR MPLIED, INCLUDING BUT NOT LIMITED TO, THE IMPLIED WARRANTIES OF MERCHANTA BILITY AND FITNESS FOR A PARTICULAR PURPOSE.



#### COUNCIL DISTRICT 5 NEIGHBORHOOD: BLACK MOUNTAIN RANCH PLANNING COMMUNITY: BLACK MOUNTAIN RANCH



#### SURCHARGE PROJECT BMTN-S2: BLACK MOUNTAIN RANCH SEGMENT 02

### Project Boundary Parcel Boundaries

#### **PROJECT DATA**

TRENCH LENGTH: 5,496 FT SERVICE DROPS: 1
POWER POLE REMOVAL: 10
TRANSFORMER COUNT: 0
ESTIMATED COST: \$ 2,641,947



# THIS MAP/DATA IS PROVIDED WITHOUT WARRANTY OF ANY KIND, EITHER EXPRESSED OR IMPLIED, INCLUDING BUT NOT LIMITED TO, THE IMPLIED WARRANTIES OF MERCHANTABILITY AND FITNESS FOR A PARTICULAR PURPOSE



## COUNCIL DISTRICT 5 NEIGHBORHOOD: BLACK MOUNTAIN RANCH PLANNING COMMUNITY: BLACK MOUNTAIN RANCH



#### SURCHARGE PROJECT BMTN-S3: BLACK MOUNTAIN RANCH SEGMENT 03

## Project Boundary Parcel Boundaries

#### **PROJECT DATA**

TRENCH LENGTH: 1,427 FT
SERVICE DROPS: 0
POWER POLE REMOVAL: 8
TRANSFORMER COUNT: 3
ESTIMATED COST: \$ 940,431



THIS MAP/DATA IS PROVIDED WITHOUT WARRANTY OF ANY KIND, EITHER EXPRESSED OR IMPLIED, INCLUDING BUT NOT LIMITED TO, THE IMPLIED WARRANTIES OF MERCHANTABILITY AND FITNESS FOR A PARTICULAR PURPOSE.



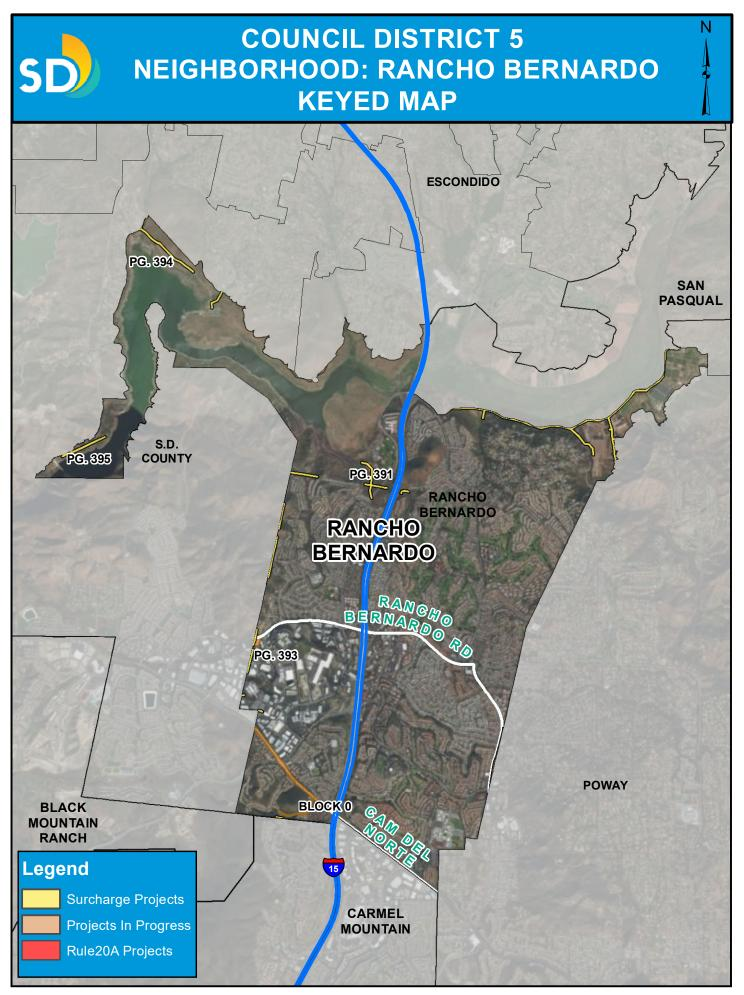
# COUNCIL DISTRICT 5 NEIGHBORHOOD: CARMEL MOUNTAIN KEYED MAP





#### **COUNCIL DISTRICT 5** NEIGHBORHOOD: MIRAMAR RANCH NORTH **KEYED MAP RANCHO PENASQUITOS POWAY** SABRE **SPRINGS** PG. 402 MIRA **MESA MIRAMAR** RANCH WIRAMAR NORTH **SCRIPPS** RANCH Legend Surcharge Projects Projects In Progress

Rule20A Projects





### COUNCIL DISTRICT 5 NEIGHBORHOOD: RANCHO BERNARDO PLANNING COMMUNITY: SAN PASQUAL



#### SURCHARGE PROJECT RCHB-S1: RANCHO BERNARDO SEGMENT 01

# Project Boundary Parcel Boundaries

#### **PROJECT DATA**

TRENCH LENGTH: 21,241 FT SERVICE DROPS: 0
POWER POLE REMOVAL: 62
TRANSFORMER COUNT: 11
ESTIMATED COST: \$ 9,941,096



THIS MAP/DATA IS
PROVIDED WITHOUT
WARRANTY OF ANY
KIND, EITHER
EXPRESSED OR
IMPLIED, INCLUDING
BUT NOT LIMITED TO,
THE IMPLIED
WARRANTIES OF
WARRANTIES OF
WARRANTIES OF
WARRANTIES FOR A
PARTICULAR PURPOSE.



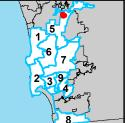


#### SURCHARGE PROJECT RCHB-S2: RANCHO BERNARDO SEGMENT 02

## Project Boundary Parcel Boundaries

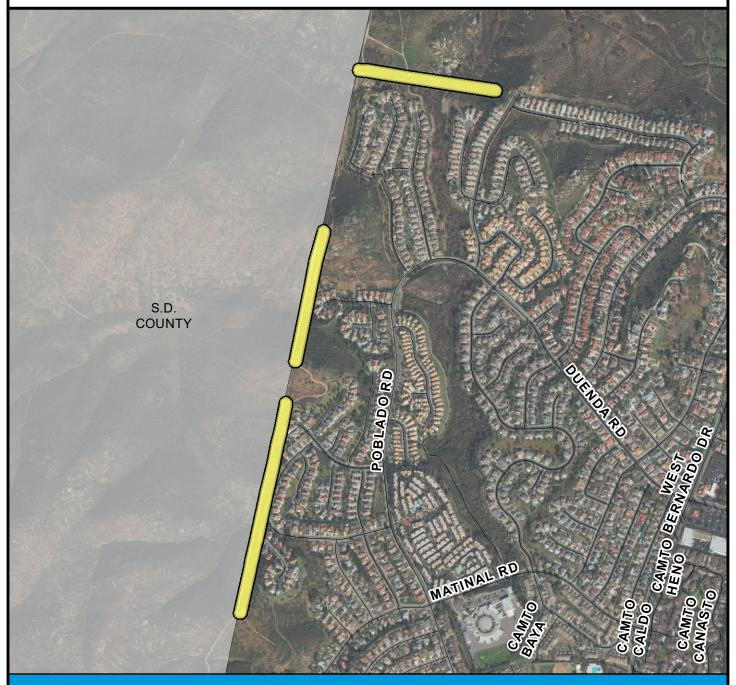
#### **PROJECT DATA**

TRENCH LENGTH: 3,619 FT
SERVICE DROPS: 0
POWER POLE REMOVAL: 25
TRANSFORMER COUNT: 1
ESTIMATED COST: \$ 1,926,066



THIS MAP/DATA IS
PROVIDED WITHOUT
WARRANTY OF ANY
KIND, EITHER
EXPENSED OR
MPLIED, INCLUDING
BUT NOT LIMITED TO,
THE IMPLIED
WARRANTIES OF
MERCHANTABILITY AND
FITNESS FOR A
PARTICULAR PURPOSE.



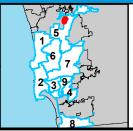


#### SURCHARGE PROJECT RCHB-S3: RANCHO BERNARDO SEGMENT 03

### Project Boundary Parcel Boundaries

#### PROJECT DATA

TRENCH LENGTH: 4,660 FT SERVICE DROPS: 3
POWER POLE REMOVAL: 10
TRANSFORMER COUNT: 0
ESTIMATED COST: \$ 2,301,910



THIS MAP/DATA IS
PROVIDED WITHOUT
WARRANTY OF ANY
KIND, EITHER
EXPERSED OR
IMPLIED, INCLUDING
BUT NOT LIMITED TO,
THE IMPLIED
WARRANTIES OF
WARCHANTABILITY AND
FITNESS FOR A
PARTICULAR PURPOSE.



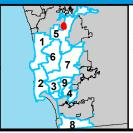


#### SURCHARGE PROJECT RCHB-S4: RANCHO BERNARDO SEGMENT 04

## Project Boundary Parcel Boundaries

#### **PROJECT DATA**

TRENCH LENGTH: 2,262 FT
SERVICE DROPS: 0
POWER POLE REMOVAL: 7
TRANSFORMER COUNT: 0
ESTIMATED COST: \$ 1,209,888



# THIS MAP/DATA IS PROVIDED WITHOUT WARRANTY OF ANY KIND, EITHER EXPRESSED OR IMPLIED, INCLUDING BUT NOT LIMITED TO, THE IMPLIED WARRANTIES OF WARRANTIES OF WARRANTIES OF WARRANTIES FOR A PARTICULAR PURPOSE.



### COUNCIL DISTRICT 5 NEIGHBORHOOD: RANCHO BERNARDO PLANNING COMMUNITY: SAN PASQUAL



#### SURCHARGE PROJECT RCHB-S5: RANCHO BERNARDO SEGMENT 05

# Project Boundary Parcel Boundaries

#### **PROJECT DATA**

TRENCH LENGTH: 4,752 FT SERVICE DROPS: 0
POWER POLE REMOVAL: 15
TRANSFORMER COUNT: 1
ESTIMATED COST: \$ 2,350,182



# THIS MAP/DATA IS PROVIDED WITHOUT WARRANTY OF ANY KIND, EITHER EXPRESSED OR MPLIED, INCLUDING BUT NOT LIMITED TO, THE IMPLIED, THE MPLIED, WARRANTIES OF MERCHANTABILITY AND FITNESS FOR A PARTICULAR PURPOSE.



### COUNCIL DISTRICT 5 NEIGHBORHOOD: RANCHO BERNARDO PLANNING COMMUNITY: SAN PASQUAL



#### SURCHARGE PROJECT RCHB-S6: RANCHO BERNARDO SEGMENT 06

# Project Boundary Parcel Boundaries

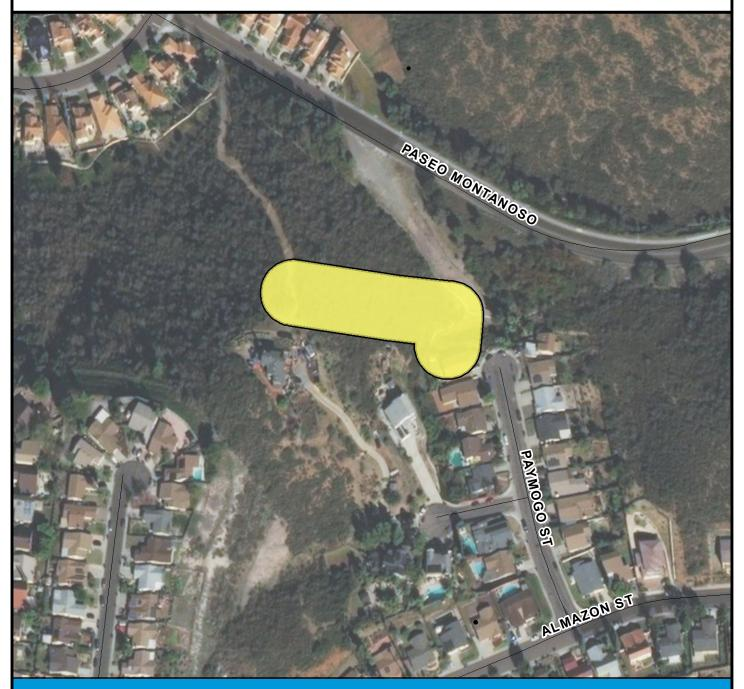
#### **PROJECT DATA**

TRENCH LENGTH: 2,340 FT SERVICE DROPS: 0
POWER POLE REMOVAL: 6
TRANSFORMER COUNT: 2
ESTIMATED COST: \$ 1,281,591



THIS MAP/DATA IS PROVIDED WITHOUT WARRANTY OF ANY KIND. EITHER EXPRESSED OR IMPLIED, INCLUDING BUT NOT LIMITED TO, THE IMPLIED, WARRANTIES OF MERCHANTABILITY AND FITNESS FOR A PARTICULAR PURPOSE.



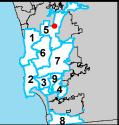


#### SURCHARGE PROJECT RCHB-S7: RANCHO BERNARDO SEGMENT 07

## Project Boundary Parcel Boundaries

#### **PROJECT DATA**

TRENCH LENGTH: 352 FT
SERVICE DROPS: 2
POWER POLE REMOVAL: 3
TRANSFORMER COUNT: 0
ESTIMATED COST: \$ 384,016

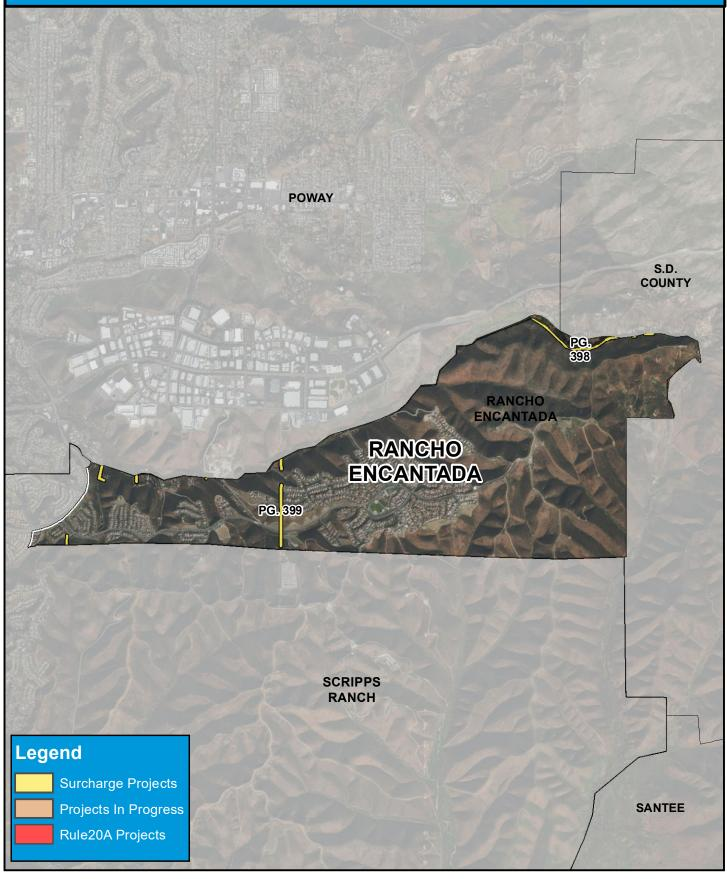


# THIS MAP/DATA IS PROVIDED WITHOUT WARRANTY OF ANY KIND, EITHER EXPRESSED OR MPLIED, INCLUDING BUT NOT LIMITED TO, THE IMPLIED WARRANTIES OF MERCHANTABILITY AND FITNESS FOR A PARTICULAR PURPOSE.



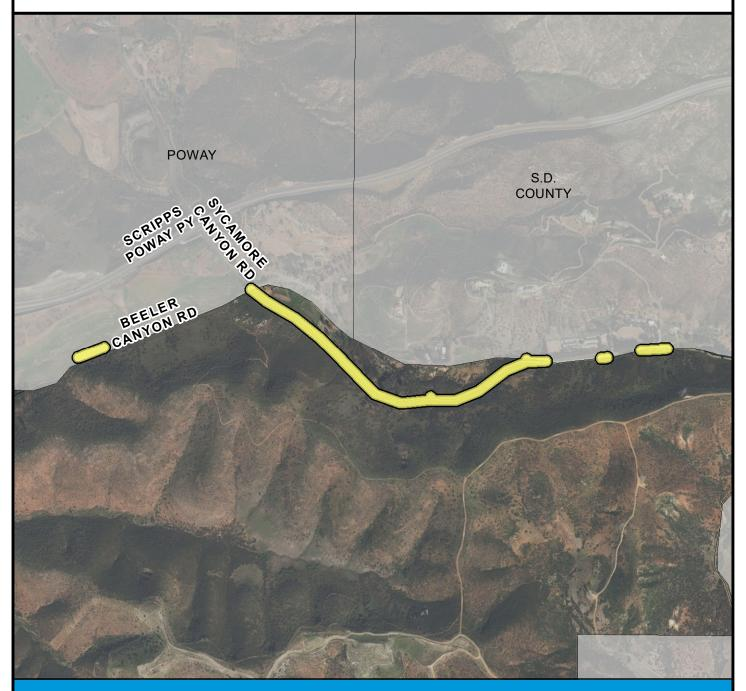
# COUNCIL DISTRICT 5 NEIGHBORHOOD: RANCHO ENCANTADA KEYED MAP







#### COUNCIL DISTRICT 5 NEIGHBORHOOD: RANCHO ENCANTADA PLANNING COMMUNITY: RANCHO ENCANTADA

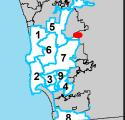


#### SURCHARGE PROJECT RCHE-S1: RANCHO ENCANTADA SEGMENT 01

## Project Boundary Parcel Boundaries

#### **PROJECT DATA**

TRENCH LENGTH: 4,657 FT SERVICE DROPS: 1
POWER POLE REMOVAL: 20
TRANSFORMER COUNT: 1
ESTIMATED COST: \$ 2,298,640



THIS MAP/DATA IS PROVIDED WITHOUT WARRANTY OF ANY KIND, EITHER EXPRESSED OR IMPLIED, INCLUDING BUT NOT LIMITED TO, THE IMPLIED, WARRANTIES OF MERCHANTABILITY AND FITNESS FOR A PARTICULAR PURPOSE.



#### COUNCIL DISTRICT 5 NEIGHBORHOOD: RANCHO ENCANTADA PLANNING COMMUNITY: RANCHO ENCANTADA

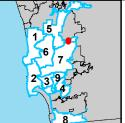


#### SURCHARGE PROJECT RCHB-S2: RANCHO ENCANTADA SEGMENT 02

## Project Boundary Parcel Boundaries

#### **PROJECT DATA**

TRENCH LENGTH: 2,719 FT SERVICE DROPS: 0
POWER POLE REMOVAL: 5
TRANSFORMER COUNT: 0
ESTIMATED COST: \$ 1,400,749



# SANCIS THIS MAP/DATA IS PROVIDED WITHOUT WARRANTY OF ANY KIND, EITHER EXPRESSED OR MPLIED, INCLUDING BUT NOT LIMITED TO, THE IMPLIED WARRANTIES OF MERCHANTABILITY AND FITNESS FOR A PARTICULAR PURPOSE.



#### COUNCIL DISTRICT 5 NEIGHBORHOOD: RANCHO ENCANTADA PLANNING COMMUNITY: RANCHO ENCANTADA



#### SURCHARGE PROJECT RCHB-S3: RANCHO ENCANTADA SEGMENT 03

# Project Boundary Parcel Boundaries

#### **PROJECT DATA**

TRENCH LENGTH: 914 FT SERVICE DROPS: 1
POWER POLE REMOVAL: 8
TRANSFORMER COUNT: 2
ESTIMATED COST: \$ 688,048

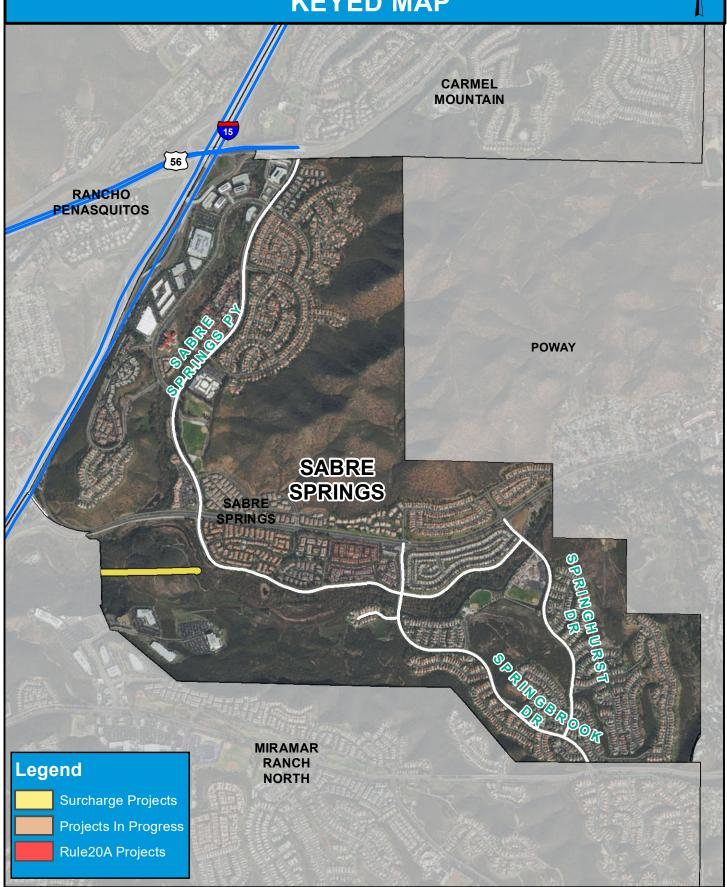


THIS MAPIDATA IS PROVIDED WITHOUT WARRANTY OF ANY KIND, EITHER EXPRESSED OR IMPLIED, INCLUDING BUT NOT LIMITED TO, THE IMPLIED WARRANTIES OF MERCH ANTABILITY AND FITNESS FOR A PARTICULAR PURPOSE.



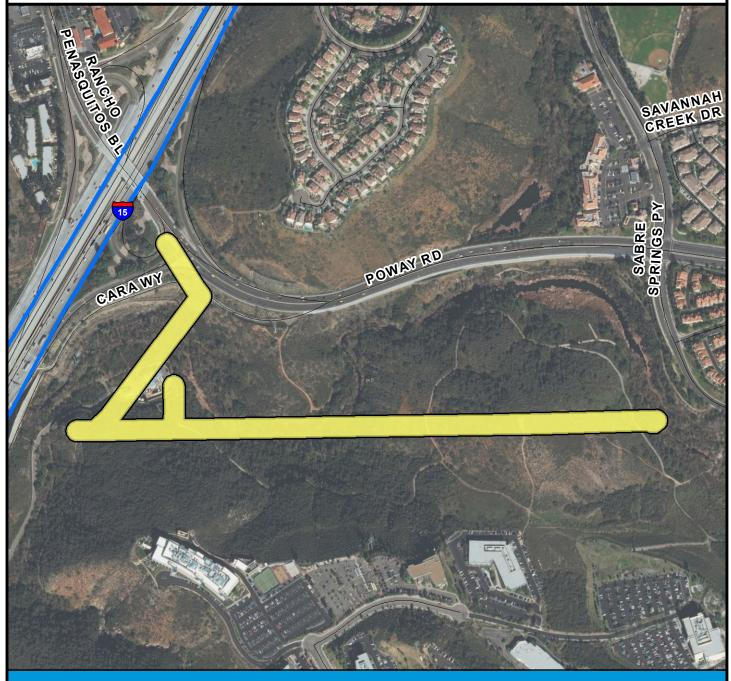
# COUNCIL DISTRICT 5 NEIGHBORHOOD: SABRE SPRINGS KEYED MAP







### COUNCIL DISTRICT 5 NEIGHBORHOOD: SABRE SPRINGS PLANNING COMMUNITY: SABRE SPRINGS

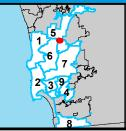


#### SURCHARGE PROJECT SSPG-S1: SABRE SPRINGS SEGMENT 01

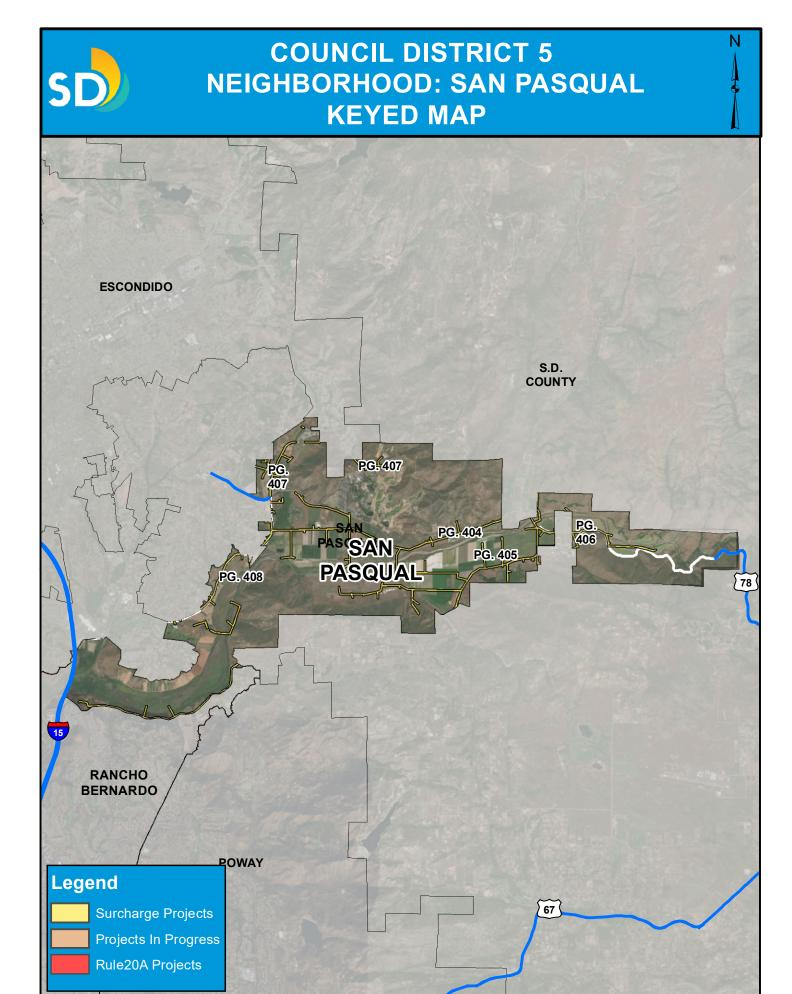
# Project Boundary Parcel Boundaries

#### **PROJECT DATA**

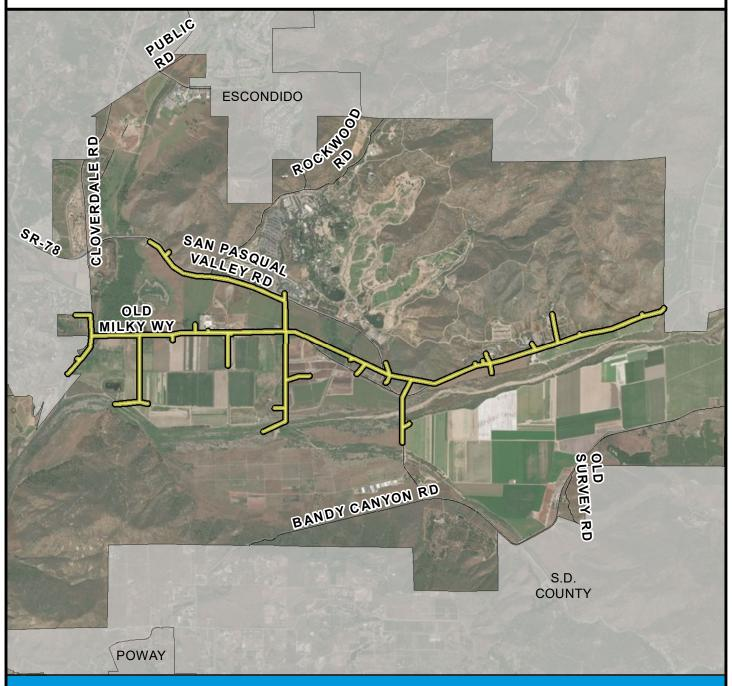
TRENCH LENGTH: 4,975 FT SERVICE DROPS: 0
POWER POLE REMOVAL: 16
TRANSFORMER COUNT: 0
ESTIMATED COST: \$ 2,429,024



# THIS MAP/DATA IS PROVIDED WITHOUT WARRANTY OF ANY KIND, EITHER EXPRESSED OR IMPLIED, INCLUDING BUT NOT LIMITED TO, THE IMPLIED WARRANTIES OF WARRANTIES OF WARRANTIES OF WARRANTIES FOR A PARTICULAR PURPOSE.





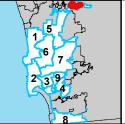


#### SURCHARGE PROJECT SAPA-S1: SAN PASQUAL SEGMENT 01

# Project Boundary Parcel Boundaries

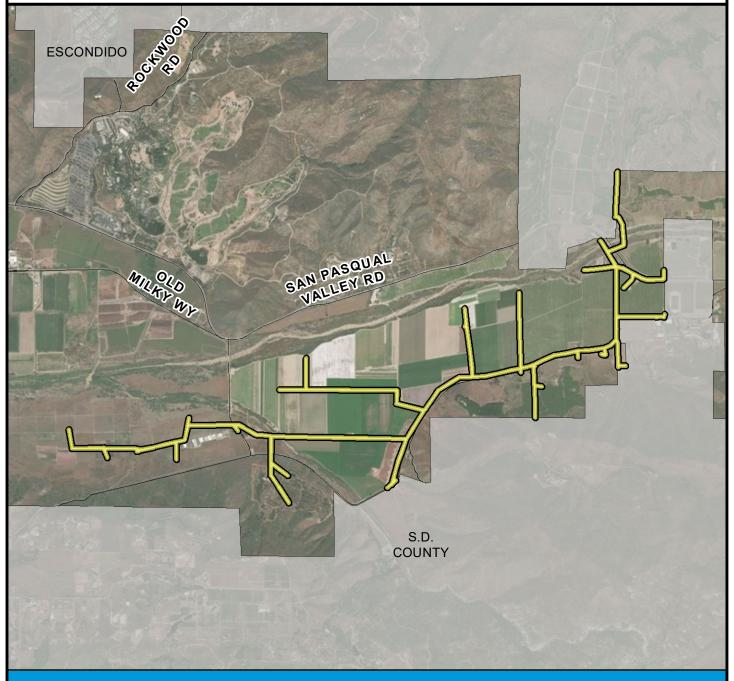
#### **PROJECT DATA**

TRENCH LENGTH: 41,455 FT SERVICE DROPS: 2
POWER POLE REMOVAL: 161
TRANSFORMER COUNT: 35
ESTIMATED COST: \$ 19,812,329



# SANGIS THIS MAP/DATA IS PROVIDED WITHOUT WARRANTY OF ANY KIND, EITHER EXPRESSED OR IMPLIED, INCLUDING BUT NOT LIMITED TO, THE IMPLIED WARRANTIES OF MERCHANTABILITY AND FITNESS FOR A PARTICULAR PURPOSE.



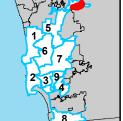


#### SURCHARGE PROJECT SAPA-S2: SAN PASQUAL SEGMENT 02

### Project Boundary Parcel Boundaries

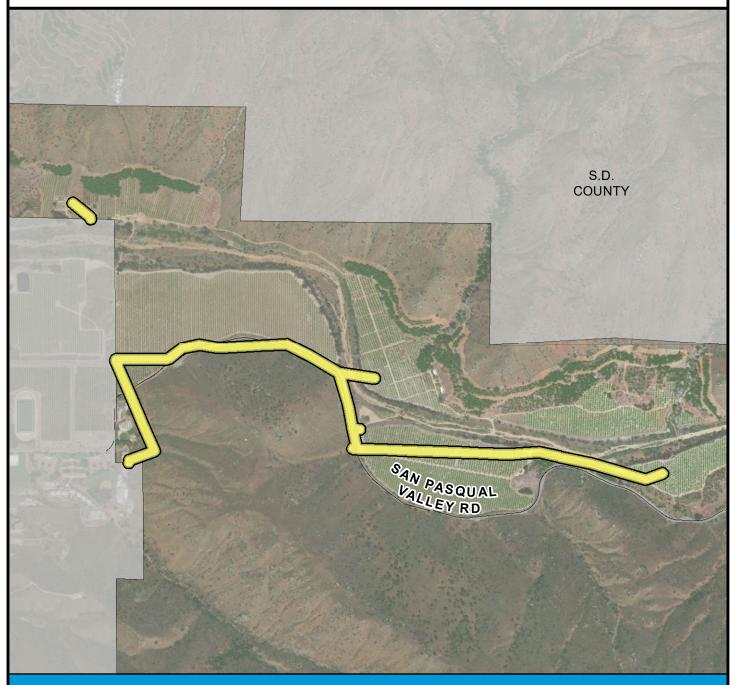
#### **PROJECT DATA**

TRENCH LENGTH: 44,772 FT SERVICE DROPS: 3
POWER POLE REMOVAL: 172
TRANSFORMER COUNT: 38
ESTIMATED COST: \$ 21,363,159



THIS MAP/DATA IS PROVIDED WITHOUT WARRANTY OF ANY KIND, EITHER EXPRESSED OR MPLIED, INCLUDING BUT NOT LIMITED TO, THE IMPLIED, THE MPLIED, WARRANTIES OF MERCHANTABILITY AND FITNESS FOR A PARTICULAR PURPOSE.



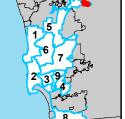


#### SURCHARGE PROJECT SAPA-S3: SAN PASQUAL SEGMENT 03

# Project Boundary Parcel Boundaries

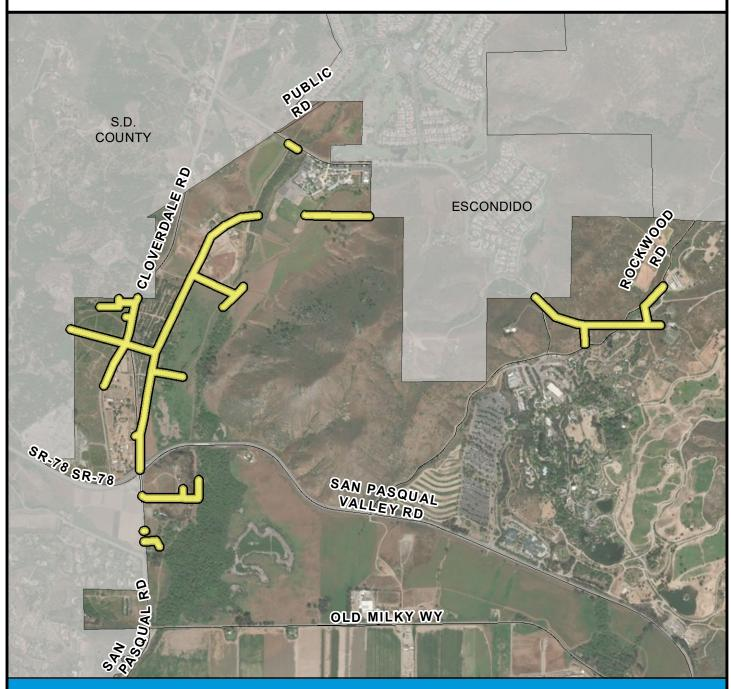
#### **PROJECT DATA**

TRENCH LENGTH: 9,494 FT
SERVICE DROPS: 0
POWER POLE REMOVAL: 38
TRANSFORMER COUNT: 10
ESTIMATED COST: \$ 4,766,586



THIS MAP/DATA IS
PROVIDED WITHOUT
WARRANTY OF ANY
KIND, EITHER
EXPRESSED OR
MPLIED, INCLUDING
BUT NOT LIMITED TO,
THE IMPLIED
WARRANTIES OF
MERCHANTABILITY AND
FITNESS FOR A
PARTICULAR PURPOSE.



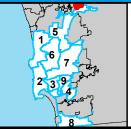


#### SURCHARGE PROJECT SAPA-S4: SAN PASQUAL SEGMENT 04

# Project Boundary Parcel Boundaries

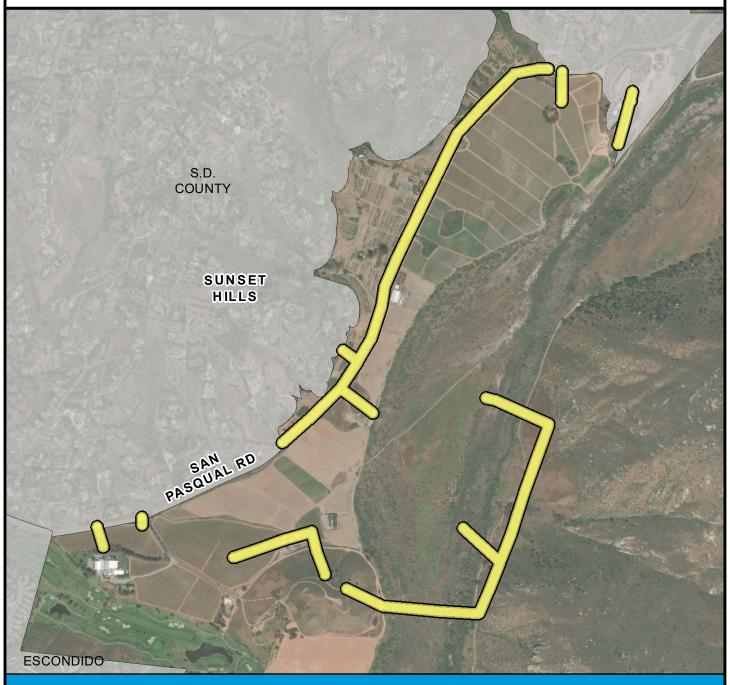
#### **PROJECT DATA**

TRENCH LENGTH: 16,717 FT SERVICE DROPS: 1
POWER POLE REMOVAL: 64
TRANSFORMER COUNT: 15
ESTIMATED COST: \$ 8,172,985



THIS MAP/DATA IS
PROVIDED WITHOUT
WARRANTY OF ANY
KIND, EITHER
EXPRESSED OR
MPLIED, INCLUDING
BUT NOT LIMITED TO,
THE IMPLIED
WARRANTIES OF
MERCHANTABILITY AND
FITNESS FOR A
PARTICULAR PURPOSE.



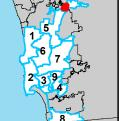


#### SURCHARGE PROJECT SAPA-S5: SAN PASQUAL SEGMENT 05

# Project Boundary Parcel Boundaries

#### **PROJECT DATA**

TRENCH LENGTH: 13,634 FT SERVICE DROPS: 0
POWER POLE REMOVAL: 44
TRANSFORMER COUNT: 13
ESTIMATED COST: \$ 6,648,587



THIS MAP/DATA IS PROVIDED WITHOUT WARRANTY OF ANY KIND, EITHER EXPRESSED OR IMPLIED, INCLUDING BUT NOT LIMITED TO, THE IMPLIED WARRANTIES OF MERCH ANTABILITY AND FITNESS FOR A PARTICULAR PURPOSE.



# COUNCIL DISTRICT 5 NEIGHBORHOOD: TORREY HIGHLANDS KEYED MAP







### COUNCIL DISTRICT 5 NEIGHBORHOOD: TORREY HIGHLANDS PLANNING COMMUNITY: TORREY HIGHLANDS

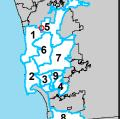


#### SURCHARGE PROJECT THLD-S1: TORREY HIGHLANDS SEGMENT 01

## Project Boundary Parcel Boundaries

#### **PROJECT DATA**

TRENCH LENGTH: 1,276 FT SERVICE DROPS: 1
POWER POLE REMOVAL: 7
TRANSFORMER COUNT: 2
ESTIMATED COST: \$831,088



# THIS MAP/DATA IS PROVIDED WITHOUT WARRANTY OF ANY KIND, EITHER EXPRESSED OR IMPLIED, INCLUDING BUT NOT LIMITED TO, THE IMPLIED WARRANTIES OF MERCH ANTABILITY AND FITNESS FOR A PARTICULAR PURPOSE.