# RECON

# An Employee-Owned Company

January 17, 2017

Ms. Christine Beck California Department of Fish and Wildlife Christine.Beck@wildlife.ca.gov

Reference: Regional Office Notification of Burrowing Owl and Least Bell's Vireo Presence/Absence Surveys for the Beyer Park Development Project (RECON Number 8359)

Dear Ms. Beck:

As required by our Scientific Collecting Permits, this letter is to notify the California Department of Fish and Wildlife (CDFW) of our intent to conduct a habitat assessment and breeding season survey for the CDFW species of special concern burrowing owl (*Athene cunicularia*) and presence/absence surveys for the federally and state listed as endangered and CDFW species of special concern least Bell's vireo (*Vireo bellii pusillus*) within the proposed Beyer Park Development Project (Project) site. The Project site is located in the communities of San Ysidro and Otay Mesa in the city of San Diego, California (Figure 1). Survey results will be used to assess potential project impacts and identify appropriate avoidance, minimization, and/or mitigation measures.

Surveys will be conducted according to the California Department of Fish and Wildlife *Staff Report on Burrowing Owl Mitigation* (CDFW 2012) and USFWS *Least Bell's Vireo Survey Guidelines* (USFWS 2001). Brenna Ogg (SC-9997) will serve as the lead biologist/surveyor. Other RECON Environmental, Inc. biologists/surveyors may include Beth Procsal (SC-10557), Erin McKinney (SC-11526), Brian Parker (SC-4448), Wendy Loeffler (SC-6264), Alex Fromer (SC-11525), and Kayo Valenti (SC-11672).

Name of project:	Beyer Park Development Project
Location:	The 44-acre project site is located on undeveloped City of San Diego park land, southeast of the eastern terminus of Beyer Boulevard in the city of San Diego. The project site is found in the southeast quarter of Section 36, Township 18 South, Range 02 West, of the U.S. Geological Survey 7.5-minute topographic map, Imperial Beach quadrangle (see Figure 1; U.S. Geological Survey 1996).
Survey Area:	The areas to be surveyed comprise suitable habitat within the project site and surrounding 300-foot buffer for least Bell's vireo and surrounding 150- meter (approx. 500-foot) buffer (see Figure 1). The actual survey area will be documented in the post-survey report.

Ms. Christine Beck Page 2 January 17, 2017

A post-survey report detailing the results of this season's survey will be submitted to the CDFW within 45 days of survey completion.

If you have any questions concerning the contents of this pre-survey notification letter, please contact me at (619) 308-9333, extension 118, or by e-mail at bogg@reconenvironmental.com.

Sincerely,

Brenna &

Brenna Ogg Senior Biologist SC-9997

BAO:sh

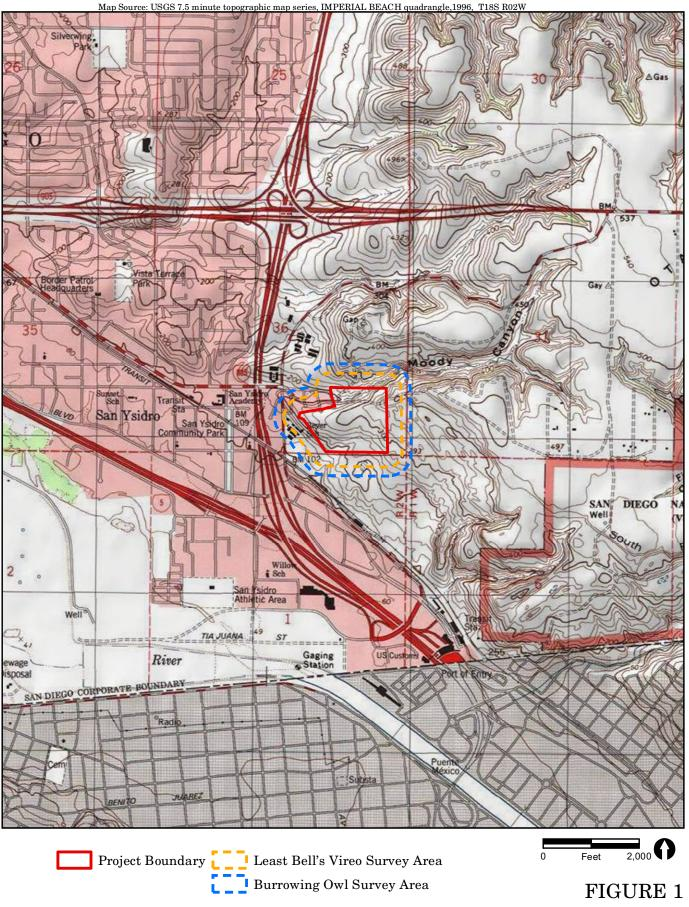
cc: Darren Genova, City of San Diego Gretchen Eichar, City of San Diego

#### **References Cited**

- California Department of Fish and Wildlife 2012 Staff Report on Burrowing Owl Mitigation. March 7.
- U.S. Fish and Wildlife Service
  - 2001 Least Bell's Vireo Survey Guidelines. January 19.

U.S. Geological Survey

1996 Imperial Beach Quadrangle 7.5-Minute Topographic Map.



Beyer Park Development Project 2017 Burrowing Owl and Least Bell's Vireo Survey Locations on USGS Map

RECON M:\JOBS5\8359\common\_gis\Fig1\_buowlbvi.mxd 1/17/2017 sab RECON

# An Employee-Owned Company

August 23, 2017

Ms. Esther Burkett California Department of Fish and Wildlife Wildlife Branch – Nongame Wildlife 1812 9<sup>th</sup> Street Sacramento, CA 95811

#### Reference: Results of the 2017 Burrowing Owl Breeding Season Surveys for the Beyer Park Development Project (RECON Number 8359)

Dear Ms. Burkett:

This letter is to notify the California Department of Fish and Wildlife (CDFW) of the results of the 2017 breeding season surveys for burrowing owl (*Athene cunicularia*), a CDFW Species of Special Concern, conducted for the City of San Diego's Beyer Park Development Project (project). A burrowing owl species description, survey area conditions, survey methods, and results are discussed in detail below. Burrowing owl was detected within the project survey area during 2017 focused breeding season surveys.

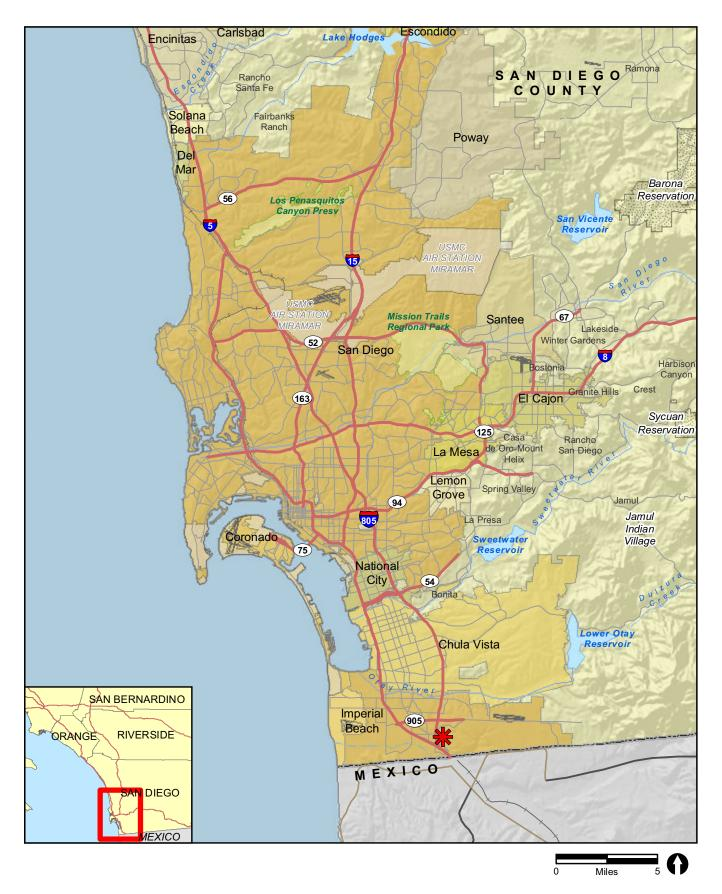
The project site is located on undeveloped City of San Diego park land, southeast of the eastern terminus of Beyer Boulevard in the community of San Ysidro in the city of San Diego (Figure 1). The project site is found in the southeast quarter of Section 36, Township 18 South, Range 02 West, of the U.S. Geological Survey 7.5-minute topographic map, Imperial Beach quadrangle (Figure 2; U.S. Geological Survey 1996). The project site comprises Assessor's Parcel Numbers (APNs) 63817018, 63817019, and 63807071. The surrounding 150-meter buffer (excluding developed areas) includes portions of APNs 63807068, 63807074, 64506110, 66701001, 66613009, 66613007, 66613028, 63817014, and 63828017; as well as the entirety of APNs 66613006, 66613005, 66613004, and 66613008.

The project site is situated within the City of San Diego Multiple Species Conservation Program (MSCP) Subarea Plan boundary. An aerial view of the project area is shown on Figure 3.

The project site includes 44 acres with approximately 12.6 acres considered usable for the proposed recreational park. The proposed park may include lighted multi-purpose sports fields, a skate park, a lighted basketball court, children's play areas, a comfort station/concession building, picnic facilities including a picnic shelter, viewpoints/overlooks and interpretive signage, bicycle paths and racks, nature trails, parking areas, walkways, security lighting, and landscaping. The project is currently in the conceptual design and preliminary environmental review phase.

# BURROWING OWL SPECIES DESCRIPTION

The burrowing owl is a CDFW Species of Special Concern, and western burrowing owl (*A. c. hypugaea*), the western subspecies, is covered by the County of San Diego Multiple Species Conservation Program. This subspecies is primarily restricted to the western United States and Mexico. A year-round resident in San Diego County, breeding burrowing owls remain in only five primary areas in San Diego County, including Otay Mesa, Imperial Beach, Naval Air Station North Island, Warner Valley, and Borrego Valley (Unitt 2004). The closest reported occurrence to the survey area is on Otay Mesa approximately one mile to the southeast, and it dates back to 1994 (CDFW 2017; County of San Diego 2017).



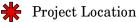
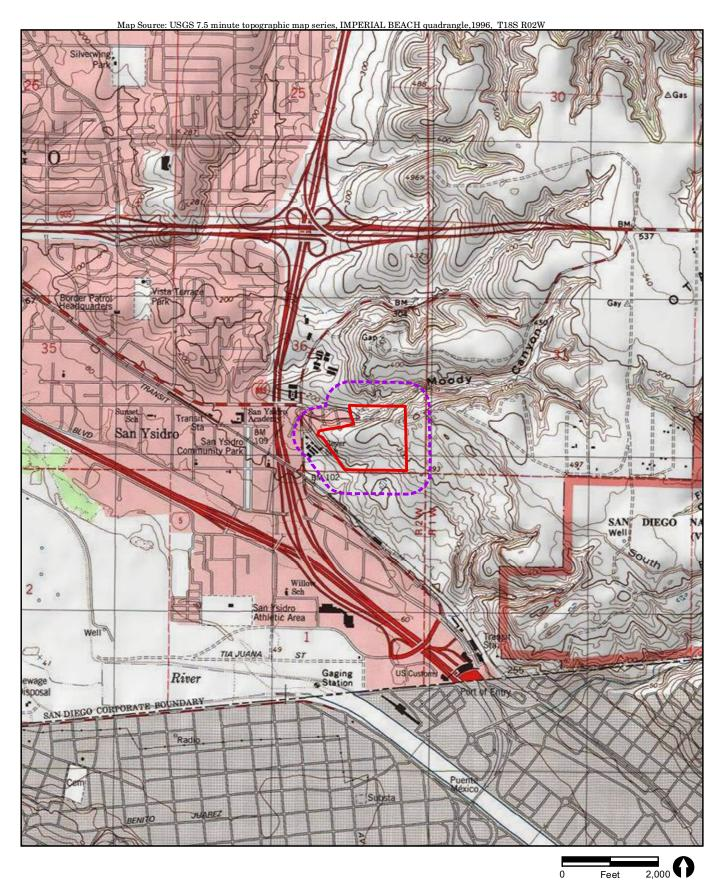


FIGURE 1 Regional Location

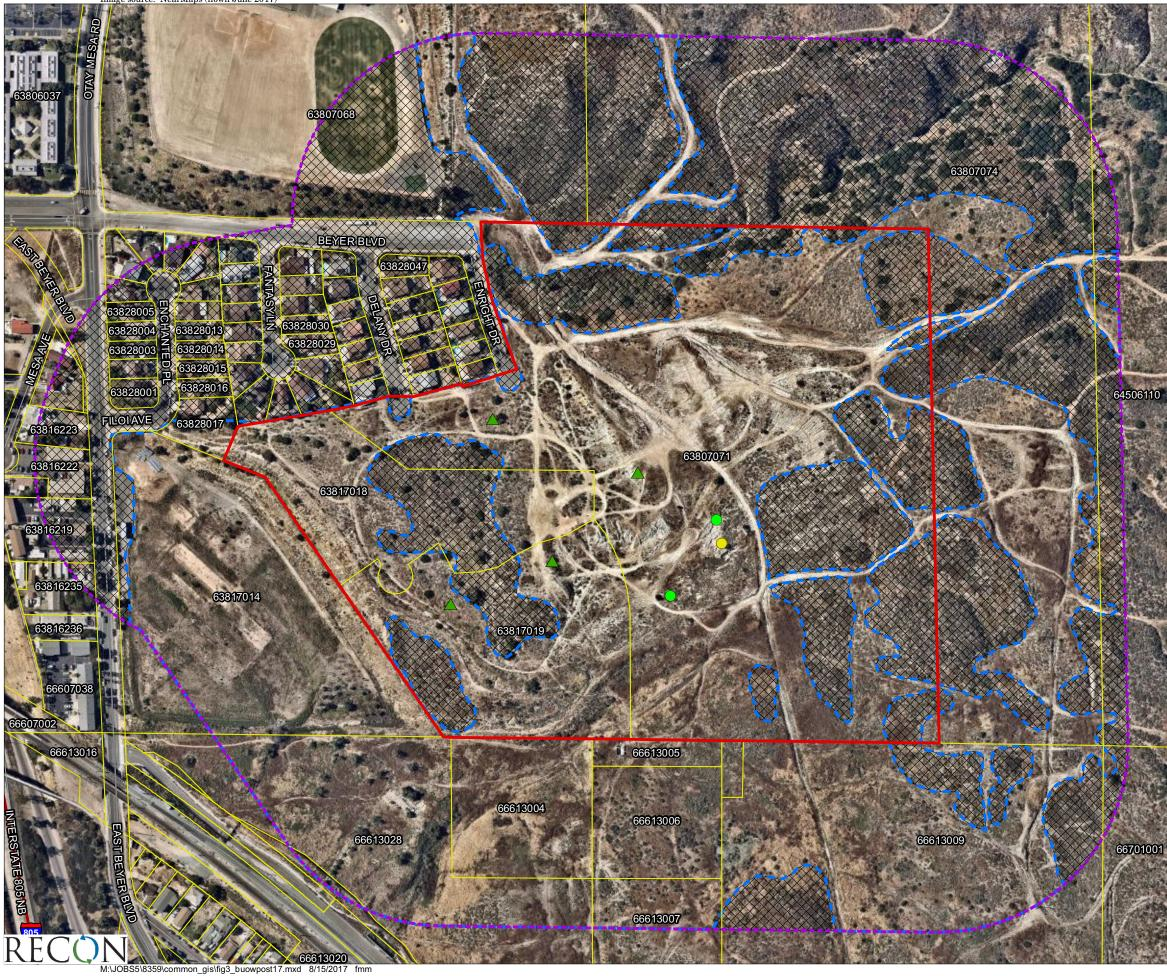


Project Boundary Burrowing Owl Habitat Assessment Area (150-meter buffer)

FIGURE 2

RECON M:\JOBS5\8359\common\_gis\fig2\_buowpost17.mxd 7/19/2017 sab

Project Location on USGS Map





Project Boundary Parcel Boundaries Burrowing Owl Habitat Assessment Area (150-meter buffer) Burrowing Owl Suitable Habitat Not Suitable Habitat Burrowing Owl and Active Burrow Observation Burrowing Owl Observation Potentially Suitable Burrow



FIGURE 3 Burrowing Owl 2017 Breeding Season Survey Area and Results Ms. Esther Burkett Page 5 August 23, 2017

Habitat for the burrowing owl includes dry, open areas of short grass with level to gentle topography and well-drained soils (CDFW 2012). These areas are also often associated with fossorial mammals, such as California ground squirrel (*Spermophilus beecheyi*) (Haug et al. 1993). Burrowing owls are known to use multiple burrows, which include nesting burrows and "satellite" burrows. "Satellite" burrows are non-nesting burrows used to seek protection from predators and for roosting during the non-breeding season (CDFW 2012).

The burrowing owl is diurnal and typically perches during daylight at the entrance to its burrow or on adjacent structures, such as low posts. Nesting occurs from March through August. Burrowing owls form a pair bond for more than one year and exhibit high site fidelity, reusing the same burrow and/or nesting areas year after year (Haug et al. 1993). The female remains inside the burrow during most of the egg laying and incubation period and is fed by the male throughout brooding. Burrowing owls are opportunistic feeders, eating arthropods, small mammals and birds, and occasionally amphibians and reptiles (Haug et al. 1993).

Urbanization has greatly reduced the amount of suitable habitat for this species. Other contributions to the decline of this species include the poisoning of squirrels and prairie dogs, road and ditch maintenance, and collisions with automobiles (CDFW 2012).

# SITE DESCRIPTION AND HABITAT ASSESSMENT SUMMARY

Prior to initiating the focused surveys, RECON Environmental, Inc. (RECON) biologists Brenna Ogg and JR Sundberg conducted a biological constraints survey of the project site in June 2016. Using vegetation mapping completed as part of the constraints survey and aerial imagery, potentially suitable habitat for burrowing owl within the project site and surrounding 150-meter buffer was identified. Based on these constraints survey results, Busby Biological Services, Inc. (BBS) biologists Erik LaCoste, Darin Busby, and Andrew Kort conducted a focused burrowing owl habitat assessment on 127.4 acres within the project area and surrounding 150-meter buffer on March 6 and 9, 2017 (BBS 2017).

The assessment area contains varied topography that generally increases in elevation from the southwest to the northeast, ranging from flat, tiered areas in the central and western portions to undulating hills and steep canyon slopes in the northern, eastern, southern, and western portions. Two soil types occur within the assessment area: Olivenhain cobbly loam, 9 to 30 percent slopes (ohE) in the east and south, and Olivenhain cobbly loam, 30 to 50 percent slopes (ohF) in the north and west (USDA 2017). Urban/developed land occurs in the northwestern portion of the assessment area. Vegetation communities within the assessment area include maritime succulent scrub, disturbed maritime succulent scrub, coastal sage scrub, disturbed coastal sage scrub, disturbed land (i.e., disturbed habitat), mule fat scrub, and non-native grassland. Per the CDFW guidelines, vegetation community classifications should follow Sawyer et al. (2009). However, Holland classifications (1986) as modified by Oberbauer et al. (2008) and the City of San Diego Biology Guidelines (City of San Diego 2012) were used to remain consistent with the City's reporting requirements. A large portion of the assessment area has been subjected to recent and historic disturbance and impacts from unauthorized access.

As detailed in the habitat assessment summary report (BBS 2017), approximately 68.9 acres of the 127.4acre assessment area contain potentially suitable habitat for breeding, resident, and migrant wintering burrowing owl. The potentially suitable habitat areas range from having low to high potential to support burrowing owl, and in general contain low to moderate shrub density, friable soils, few to numerous fossorial mammal burrows and debris piles, open to moderately open foraging habitat, and potentially suitable topography and hydrological features.

The majority of the areas that have a low potential to support burrowing owls occur in the northern undeveloped portions of the assessment area. These areas contain steep slopes, moderately dense vegetation, narrow dirt roads surrounded by dense vegetation, few to no fossorial mammal burrows, and/or little to no adjacent foraging habitat.

Ms. Esther Burkett Page 6 August 23, 2017

The majority of the areas that were identified as having a moderate potential to support burrowing owls occur in the southern and eastern portions of the project site and survey buffer. These areas contain gentle to moderate slopes, friable soils, and few fossorial mammal burrows; and at the time of the habitat assessment, these areas supported open to moderately dense vegetation, narrow dirt roads surrounded by moderately dense vegetation, and/or a moderate amount of open foraging habitat. However, when the season progressed into spring, the suitability of these areas for burrowing owl decreased, as the garland daisy (*Glebionis coronaria*) became a dominant species, forming dense stands, reaching four to six feet in height and, in turn, obstructing visibility at or close to ground level. Photographs 1, 2, and 3 show the progression of this plant from early March to July in the southeastern portion of the survey area.

The majority of the areas that have a high potential to support burrowing owls occur in the central and western portions of the project site and survey buffer. These areas contain flat to gentle slopes, open vegetation, friable soils, numerous fossorial mammal burrows, and/or large, open foraging areas.

Burrows from fossorial mammals and debris piles that have potential to be used by burrowing owl for nesting, roosting, and cover are scattered in low density throughout the assessment area. In addition, areas of eroded and friable soils that have a potential to support fossorial mammals occur along road banks, slopes, and drainages within areas of little to no vegetation.

# **BREEDING SEASON SURVEY METHODS**


RECON biologists Brenna Ogg, Diana Saucedo, Kayo Valenti, and Sonya Vargas, and Busby Biological Services, Inc. biologists Erik LaCoste and Garrett Huffman conducted four survey visits to 68.9 acres of habitat considered suitable for burrowing owl (see Burrowing Owl Suitable Habitat on Figure 3) within the habitat assessment area. In accordance with CDFW breeding season survey guidelines for this species (CDFW 2012), each survey was conducted between morning civil twilight and 10:00 A.M., and the surveying biologists walked line transects within all accessible portions of suitable habitat, stopping at the start of each transect and approximately every 100 meters to scan the survey area with binoculars. Transects were typically spaced approximately 15 to 20 meters apart, as much of the suitable habitat areas support open and low-growing vegetation, allowing for good visibility. Transect spacing was narrowed in areas of denser and/or taller vegetation.

Direct access was only available to 37.6 acres of the survey area, which included the project boundary and one parcel, APN 63807074, in the 150-meter buffer. Therefore, all remaining areas within the 150-meter buffer were surveyed only by using binoculars from the edge of the project boundary. Topography and low-lying vegetation allowed for good visibility and survey coverage in the western 150-meter buffer. However, due to the presence of dense stands of garland daisy, visibility in some of the buffer area in the southeast portion of the survey area was partially obstructed, as shown in Photograph 3.

An approximate total of 30 hours and 25 minutes of field effort was devoted to the breeding season surveys. The surveying biologist(s) recorded any burrowing owl and other sensitive wildlife species observations, active owl burrows, and potentially suitable burrows and compiled lists of wildlife species detected. Locations of sensitive species were recorded on a one-inch-equals-150-feet aerial map or using a hand-held global positioning system unit. The survey visit numbers, dates, personnel, times, and weather conditions are provided in Table 1. As shown in Table 1, weather conditions were fair, and air temperatures were mild during all survey visits and are not expected to have negatively affected burrowing owl activity or the survey results. Each survey included periods with air temperatures above 68 degrees Fahrenheit and cloud cover below 75 percent, and all surveys were conducted when winds were below 12 miles per hour.



PHOTOGRAPH 1 Habitat in Southeastern Portion of Project Site, Facing West. Taken March 6, 2017. Compare to Photograph 2.



PHOTOGRAPH 2 Habitat in Southeastern Portion of Project Site, Facing West. Taken April 6, 2017. Compare to Photograph 1.





PHOTOGRAPH 3 Garland Daisy-dominated Vegetation in Southeast Corner of Survey Area, Facing South-southeast. Taken July 6, 2017.



Table 1 Survey Dates, Personnel, Times, and Weather Conditions for 2017 Burrowing Owl Breeding Season Surveys					
Survey				Acres Surveyed	
Number	Date	Surveyors	Times	per Hour	Weather Conditions
1	3/29/2017	E. LaCoste G. Huffman	06:15–09:45 A.M.	9.8	54–74°F, clear sky, wind 1–8 mph
2	5/4/2017	B. Ogg	05:40-09:30 а.м.	9.0	64–76°F, 100% clearing to 0% cloud cover (marine
		D. Saucedo			layer), wind 0–6 mph
3	6/8/2017	B. Ogg	05:20-09:10 а.м.	8.0	65–69°F, 100% clearing to 15% cloud cover (marine
0	0/0/2011	K. Valenti	05:15–10:00 A.M.	0.0	layer), wind 0–4 mph
4	7/6/2017	B. Ogg	05:30-08:50 а.м.	9.6	68–77°F, 100% clearing to
		S. Vargas	05:30-09:20 а.м.		0% cloud cover (marine layer), wind 0–5 mph

°F = degrees Fahrenheit; % = percent; mph = miles per hour.

Each of the surveying biologists' qualifications are summarized below.

Ms. Ogg has over 11 years of experience conducting general biological surveys, constraints analyses, and impact assessments; environmental compliance monitoring; habitat restoration; mitigation implementation and monitoring; and focused surveys for sensitive floral and faunal species – including coastal California gnatcatcher (*Polioptila californica californica*) and least Bell's vireo (*Vireo bellii pusillus*) – in a variety of habitats in southern California. Ms. Ogg has years of experience conducting habitat assessments and focused breeding and non-breeding season surveys for burrowing owl, as well as construction monitoring for avoidance of impacts to this species. Ms. Ogg's experience with burrowing owl includes projects in San Diego, Imperial, and Riverside counties in California, and Yuma County in Arizona.

Mr. LaCoste has worked as a wildlife biologist in southern California for the past 20 years. He has worked with both federally and state-listed plant and wildlife species; conducted focused, protocol-level surveys for state and federally listed coastal California gnatcatcher and southwestern willow flycatcher (*Empidonax traillii extimus*); and performed focused, protocol-level presence/absence surveys, habitat assessments, and biological monitoring for many other federally and state-listed sensitive wildlife species including burrowing owl and least Bell's vireo. He has conducted burrowing owl habitat assessments, surveys, and monitoring on projects throughout San Diego and Imperial counties.

Mr. Huffman has worked as a field biologist in southern California for approximately eight years, specializing in avian surveys. Relevant work has included conducting presence/absence surveys for burrowing owl and serving as a construction monitor to establish appropriate buffers to prevent negative impacts to nesting birds. Mr. Huffman has worked on projects in San Diego, Imperial, Riverside, and San Bernardino counties that have required these specific services and/or burrowing owl experience.

Ms. Saucedo has over 18 years of biological and natural resource management experience, with over 10 years in southern California with emphasis on general and focused sensitive plant and wildlife species surveys, vegetation mapping, habitat assessments, evaluation of impacts to sensitive species, and preparation of biological technical reports and environmental impact statements. She has conducted habitat assessments and presence/absence surveys for a variety of wildlife species including burrowing owl and coastal California gnatcatcher. Burrowing owl survey experience includes projects on the Santa Ana River and El Sobrante Landfill and Open Space Preserve in Riverside County; transmission line projects in Imperial County; and various projects within San Diego County including Otay Mesa, Kearny Mesa, and Marine Corps Air Station (MCAS) Miramar.

Ms. Esther Burkett Page 10 August 23, 2017

Ms. Valenti has over 11 years of experience as a biologist in southern California, has participated in the San Diego Audubon Society Introductory Birding Course in 2012, and has conducted numerous focused bird surveys since early 2011. Ms. Valenti has conducted general and focused biological surveys; habitat assessments and focused presence/absence surveys for upland and riparian bird species, including coastal California gnatcatcher (under supervision) and least Bell's vireo; environmental compliance monitoring; and habitat restoration implementation and monitoring. Ms. Valenti's experience with burrowing owl includes construction monitoring for avoidance of impacts to this species on projects near Calexico, California, and Yuma, Arizona.

Ms. Vargas is a restoration biologist with two years of experience in southern California. She performs sensitive bird surveys, nesting bird surveys, non-native weed species surveys, sensitive plant species surveys, and vegetation transect monitoring. Ms. Vargas has conducted several burrowing owl surveys in Riverside and Imperial counties. In addition, she has conducted several nest surveys for various construction projects in San Diego County.

# BREEDING SEASON SURVEY RESULTS

# **Burrowing Owl Observations**

A minimum of one burrowing owl was observed within the project site during focused breeding season surveys. Specifically, one adult burrowing owl was observed during the first focused breeding season survey on March 29, 2017, and was using a burrow within the east-central portion of the project site. One adult burrowing owl was also observed incidentally in the same general area during two separate biological surveys conducted by RECON on March 9 and April 4, 2017. These burrowing owl observations are shown as point locations on Figure 3 and may represent the same individual. No burrowing owls or sign of active burrows were observed at these locations during the second through fourth focused surveys or during any other biological surveys conducted between April 5 and May 23, 2017.


The area in the immediate vicinity of the burrowing owl observations consists of a gentle southwest-facing slope with bare soil that has eroded over time and formed many shallow to deep rills and cuts. The burrow associated with the burrowing owl observation on March 29, 2017, is shown in Photograph 4. This area lies at the edge of the central portion of the project site and supports a mix of open disturbed land, disturbed maritime succulent scrub, and Diegan coastal sage scrub. It has been subjected to ongoing human disturbance, such as off-road vehicle use, radio control car use, and pedestrian activity. Specifically, the area immediately adjacent to the observed burrow location contains a radio-control car course with small wooden bridges, pin flags, and sign of ongoing use.

California ground squirrel is present throughout the survey area, and multiple potentially suitable (greater than 11 centimeters in diameter) burrows were observed during the focused surveys, as shown on Figure 3. However, no burrowing owl sign (e.g., cast pellets, prey remains, molted feathers, excrement at burrow entrances) or burrowing owl individuals were observed at or adjacent to any other burrow locations within the survey area.

Data for the burrowing owl occurrences were submitted to the California Natural Diversity Database on August 23, 2017 via email.

# **Burrowing Owl Predator Observations**

The following wildlife species that are considered predators of burrowing owls were detected during focused or other biological surveys conducted on-site: coyote (*Canis latrans*), bobcat (*Lynx rufus*), northern harrier (*Circus cyaneus hudsonius*), red-tailed hawk (*Buteo jamaicensis*), and prairie falcon (*Falco mexicanus*). Coyote and bobcat were only detected by vocalization and sign such as tracks and scat. None were directly observed during focused burrowing owl surveys. A pair of northern harrier was observed repeatedly throughout the central portion of the survey area, foraging and occasionally perching atop some small dirt



PHOTOGRAPH 4 Active Burrowing Owl Burrow, Taken March 29, 2017



Ms. Esther Burkett Page 12 August 23, 2017

mounds within a few hundred feet of the burrowing owl observation locations. However, when observed during the focused burrowing owl surveys, these individual northern harriers would only utilize the site temporarily. Although northern harriers were repeat visitors, their presence was not constant, and no sign of nesting was observed on-site. Red-tailed hawks were also observed on multiple occasions. Individuals were typically observed flying high overhead or foraging within and perching atop a chain-link fence in the western portion of the survey area, over 1,000 feet from the active burrow location. Prairie falcon was only observed twice during all biological surveys conducted thus far by RECON for this project, each time flying overhead. No sign of predation on burrowing owl was observed on-site. A complete list of avian species detected during the surveys is provided in Table 2.

	Table 2	
	Avian Species Observed	Evidence of
Scientific Name	Common Name	Occurrence
Odontophoridae	NEW WORLD QUAIL	
Callipepla californica californica	California quail	0, V
ACCIPITRIDAE	HAWKS, KITES, & EAGLES	,
Buteo jamaicensis	red-tailed hawk	0, V
Circus cyaneus hudsonius	northern harrier	0
FALCONIDAE	FALCONS & CARACARAS	
Falco mexicanus	prairie falcon	0
LARIDAE	Gulls, Terns, & Skimmers	
Larus californicus	California gull	0
Columbidae	PIGEONS & DOVES	
Columba livia	rock dove (I)	0
Streptopelia decaocto	Eurasian collared-dove (I)	0, V
Zenaida macroura marginella	mourning dove	0, V
STRIGIDAE	Typical Owls	
Athene cunicularia hypugaea	western burrowing owl	O, B
Apodidae	SWIFTS	
Aeronautes saxatalis	white-throated swift	0, V
TROCHILIDAE	HUMMINGBIRDS	
Calypte anna	Anna's hummingbird	0, V
Tyrannidae	TYRANT FLYCATCHERS	
Empidonax difficilis	Pacific-slope flycatcher	V
Myiarchus cinerascens cinerascens	ash-throated flycatcher	0, V
Sayornis nigricans semiatra	black phoebe	0, V
Sayornis saya	Say's phoebe	O, V
Tyrannus verticalis	western kingbird	0
Tyrannus vociferans vociferans	Cassin's kingbird	0, V
VIREONIDAE	VIREOS	
Vireo bellii pusillus	least Bell's vireo	0, V
CORVIDAE	CROWS, JAYS, & MAGPIES	
Aphelocoma californica	California scrub-jay	O, V
Corvus brachyrhynchos hesperis	American crow	0, V
Corvus corax clarionensis	common raven	0, V
HIRUNDINIDAE	SWALLOWS	
Petrochelidon pyrrhonota tachina	cliff swallow	V
Stelgidopteryx serripennis	northern rough-winged swallow	O, V
AEGITHALIDAE	BUSHTIT	
Psaltriparus minimus melanurus	bushtit	0, V
TROGLODYTIDAE	WRENS	
Salpinctes obsoletus obsoletus	rock wren	0, V

	Table 2	
Avian	Species Observed	Evidence of
Scientific Name	Common Name	Occurrence
Thryomanes bewickii	Bewick's wren	0, V
SYLVIIDAE	GNATCATCHERS	
Polioptila californica californica	coastal California gnatcatcher	0, V
TIMALIIDAE	BABBLERS	
Chamaea fasciata henshawi	wrentit	0, V
MIMIDAE	MOCKINGBIRDS & THRASHERS	
Mimus polyglottos polyglottos	northern mockingbird	0, V
Toxostoma redivivum redivivum	California thrasher	0, V
STURNIDAE	STARLINGS & MYNAS	
Sturnus vulgaris	European starling (I)	0, V
PTILOGONATIDAE	SILKY FLYCATCHERS	
Phainopepla nitens lepida	phainopepla	V
PARULIDAE	WOOD WARBLERS	
Oreothlypis [=Vermivora] celata	orange-crowned warbler	V
EMBERIZIDAE	EMBERIZIDS	
Melospiza melodia	song sparrow	0, V
Melozone [=Pipilo] crissalis	California towhee	0, V
Pipilo maculatus	spotted towhee	0, V
Zonotrichia leucophrys	white-crowned sparrow	0, V
CARDINALIDAE	CARDINALS & GROSBEAKS	
Passerina amoena	lazuli bunting	0, V
ICTERIDAE	BLACKBIRDS & NEW WORLD ORIOLES	
Icterus cucultatus nelsoni	hooded oriole	0, V
Sturnella neglecta	western meadowlark	0, V
FRINGILLIDAE	FINCHES	
Spinus [=Carduelis] psaltria hesperophilus	lesser goldfinch	O, V
Haemorhous [=Carpodacus] mexicanus frontalis	house finch	O, V, N
Nomenclature from American Ornithologists' Uni	on 2015 and Unitt 2004.	
(I) = Introduced species		
Evidence of Occurrence		
B = Burrow		
O = Observed		
V = Vocalization N = Nest		

# **Other Sensitive Avian Species Observations**

The following four additional sensitive avian species were detected within or adjacent to the survey area during focused burrowing owl surveys: northern harrier (CDFW Species of Special Concern [SSC]), prairie falcon (CDFW Watch List), least Bell's vireo (federally and state endangered, CDFW SSC), and coastal California gnatcatcher (federally threatened, CDFW SSC). Focused surveys for least Bell's vireo and coastal California gnatcatcher were completed for this project in 2017. In addition, a biological technical report will be prepared for this project following completion of 2017 biological surveys. Therefore, all other sensitive species observations will be addressed in detail in the associated survey reports and/or biological technical report. Data for these additional sensitive species occurrences were or will be submitted to the California Natural Diversity Database concurrent with completion of the focused survey reports or biological technical report.

# DISCUSSION OF SURVEY RESULTS AND AVOIDANCE AND MITIGATION REQUIREMENTS

The burrowing owl observations described above suggest that the central portion of the survey area is being used by a minimum of one burrowing owl as wintering habitat. The latest burrowing owl observation on-site was early in the breeding season, and no sign of breeding burrowing owl was observed on-site. This apparent use of the site correlates well with the observed changes in vegetation throughout the seasons. Although the central portion of the survey area maintains open habitat conditions throughout the year, the dominance of garland daisy in the disturbed land in the southeastern portion of the survey area causes substantial seasonal changes in the habitat's structure. Areas dominated by garland daisy can be functionally similar to short-grass vegetation when the garland daisy plants have died back and deteriorated, typically from late summer through winter. However, these areas quickly change to dense, tall vegetation as new garland daisy plants sprout and reach full maturity, typically during spring and early summer. This results in a decrease in suitability of the habitat for foraging burrowing owl during much of the breeding season.

Due to the positive survey results during breeding season surveys, no non-breeding season surveys are planned for this project. Take avoidance (pre-construction) focused surveys for this species will be required at least 14 days prior to ground disturbance to detect the presence of burrowing owls and inform necessary take avoidance actions (CDFW 2012). Within the Multi-habitat Planning Area (MHPA), impact to this species must be avoided. Outside the MHPA, impacts to this species must be avoided to the maximum extent practicable. In accordance with the coverage conditions in the City of San Diego MSCP Subarea Plan, any impacted individuals must be relocated out of the impact area using passive or active methodologies approved by the wildlife agencies, and habitat-based mitigation will be required for impacts to occupied habitat. Any avoidance, minimization, or mitigation measures will be developed in accordance with the CDFW Staff Report on Burrowing Owl Mitigation (2012) and require approval from the wildlife agencies.

We certify that the information in this survey report and attached exhibits fully and accurately represents our work. Please contact Ms. Ogg at 619-308-9333 extension 118 or bogg@reconenvironmental.com with any questions regarding this survey.

8/23/2017

Date

Sincerely,

Frence of

Brenna Ogg Senior Biologist CDFW Scientific Collecting Permit SC-9997

8/23/2017

Date

Erik LaCoste Senior Biologist CDFW Scientific Collecting Permit SC-9735

Ms. Esther Burkett Page 15 August 23, 2017

Cans

<u>8/23/2017</u> Date

Garrett Huffman Biologist CDFW Scientific Collecting Permit SC-12948

<u>8/23/2017</u> Date

Diana Saucedo Biologist CDFW Scientific Collecting Permit SC-006138

alenti

I (2)8/23/2017Kayo ValentiDateBiologistDateCDFW Scientific Collecting Permit SC-11672

Mon

Sonya Vargas Biologist 8/23/2017

Date

BAO:eab

cc: Darren Genova, City of San Diego Gretchen Eichar, City of San Diego Ms. Esther Burkett Page 16 August 23, 2017

#### **REFERENCES CITED**

#### American Ornithologists' Union

- 2015 Checklist of North and Middle American Birds. 7th ed. of the Check-list of North American Birds and its supplements through the 56th, accessed 10/23/2015, http://checklist.aou.org/taxa/. July.
- **Busby Biological Services (BBS)** 
  - 2017 2017 Burrowing Owl Habitat Assessment Summary Report for the Beyer Park Development Project, City of San Diego, California. April 24.

California Department of Fish and Wildlife (CDFW)

- 2012 Staff Report on Burrowing Owl Mitigation. State of California. Natural Resources Agency, Department of Fish and Game. March 7.
- 2017 Natural Diversity Data Base. Nongame-Heritage Program, California Department of Fish and Wildlife, Sacramento. Accessed March.
- Haug, E. A., B. A. Millsap, and M. S. Martell
  - 1993 Burrowing Owl. The Birds of North America, No. 61. Edited by A. Poole and F. Gill.

#### Holland, Robert F.

1986 Preliminary Descriptions of the Terrestrial Natural Communities of California. Nongame Heritage Program, California Department of Fish and Game. October.

Oberbauer, T., J. Buegge, and M. Kelly

2008 Draft Vegetation Communities of San Diego County Based on "Preliminary Descriptions of the Terrestrial Natural Communities of California" prepared by Robert F. Holland, Ph.D. for State of California, The Resources Agency, Department of Fish and Game. March.

#### San Diego, City of

2012 San Diego Municipal Code. Land Development Manual. Biology Guidelines. Adopted September 28, 1999. Amended April.

#### San Diego, County of

2017 SanBIOS GIS Database. Available at: http://www.sangis.org/. Accessed March 2017.

#### Sawyer, J. O., T. Keeler-Wolf, and J. M. Evens

2009 A Manual of California Vegetation. Second Edition. California Native Plant Society. Sacramento, California, USA.

#### Unitt, P. A.

2004 San Diego County Bird Atlas. San Diego Natural History Museum, Ibis Publishing Company. San Diego, California. October.

#### U.S. Department of Agriculture

2017 Official Soil Series Descriptions. Soil Survey Staff, Natural Resources Conservation Service. Available at: http://soils.usda.gov/technical/classification/osd/index.html. Accessed March.

#### U.S. Geological Survey (USGS)

1996 Imperial Beach Quadrangle 7.5-Minute Topographic Map.

RECON

# An Employee-Owned Company

August 3, 2017

Ms. Stacey Love Recovery Permit Coordinator Carlsbad Fish and Wildlife Office 2177 Salk Avenue, Suite 250 Carlsbad, CA 92008

Reference: Results of the 2017 Coastal California Gnatcatcher Presence/Absence Survey for the Beyer Park Development Project (RECON Number 8359)

Dear Ms. Love:

This letter is to notify the U.S. Fish and Wildlife Service (USFWS) of the results of the 2017 focused presence/absence survey for the federally threatened coastal California gnatcatcher (*Polioptila californica californica*; gnatcatcher) conducted for the City of San Diego's Beyer Park Development Project (project). The survey methods, survey area conditions, and results are discussed in detail below. Gnatcatchers were detected within the project survey area during each survey visit.

The 44-acre project site is located on undeveloped City of San Diego park land, southeast of the eastern terminus of Beyer Boulevard in the community of San Ysidro in the city of San Diego (Figure 1). The project site is found in the southeast quarter of Section 36, Township 18 South, Range 02 West, of the U.S. Geological Survey 7.5-minute topographic map, Imperial Beach quadrangle (Figure 2; U.S. Geological Survey 1996). The project site comprises Assessor's Parcel Numbers (APNs) 63817018, 63817019, and 63807071. The surrounding 300-foot buffer (excluding developed areas) includes portions of APNs 63807068, 63807074, 66613009, 66613006, 66613004, 66613028, 63817014, and 63828017; as well as the entirety of 66613005 and 66613008.

The project site is situated within the boundary of the City of San Diego Multiple Species Conservation Program (MSCP) Subarea Plan boundary. An aerial view of the project area is shown on Figure 3.

The project site includes 44 acres with approximately 12.6 acres considered usable acres for the proposed recreational park. The proposed park may include lighted multi-purpose sports fields, a skate park, a lighted basketball court, children's play areas, a comfort station/concession building, picnic facilities including picnic shelter, viewpoints/overlooks and interpretive signage, bicycle paths and racks, nature trails, parking areas, walkways, security lighting, and landscaping. The project is currently in the conceptual design and preliminary environmental review phase.

# SURVEY METHODS

Prior to initiating the focused surveys, RECON Environmental, Inc. (RECON) biologists Brenna Ogg and JR Sundberg conducted a biological constraints survey of the project site in June 2016. Using vegetation mapping completed as part of the constraints survey and aerial imagery, potentially suitable habitat for gnatcatcher within the project site and surrounding 300-foot buffer was identified. During the focused survey visits, species composition, height, and density of the vegetation communities within the suitable habitat areas were further assessed for their potential to support gnatcatcher.

RECON biologists Brenna Ogg and Diana Saucedo and Busby Biological Services, Inc. biologist Darin Busby conducted three survey visits to 52.4 acres of habitat considered suitable for gnatcatcher (Figure 3) within

Ms. Stacey Love Page 2 August 3, 2017

the project site and surrounding 300-foot buffer. RECON biologist Kayo Valenti assisted under supervision during one of the survey visits. In accordance with USFWS protocol survey guidelines for this species (USFWS 1997), the surveying biologists walked all accessible portions of suitable habitat and periodically used taped gnatcatcher vocalizations in an attempt to elicit initial calls. However, the areas within the 300-foot buffer south and west of the project boundary could not be directly accessed; therefore, these areas were surveyed by using binoculars and listening from the edge of the project boundary. In addition, the biologists used taped vocalizations very infrequently due to the prevalence of northern mockingbird (*Mimus polyglottos polyglottos*)—a potential avian nest predator—throughout the survey area. Use of any taped vocalizations was suspended when potential nest predators were detected in the vicinity. An approximate total of 24.5 hours of field effort was devoted to the survey. The surveying biologist(s) compiled lists of wildlife species detected and recorded the location of any observed sensitive wildlife species on a one-inchequals-150-feet aerial map or using a hand-held global positioning system unit. The survey visit numbers, dates, personnel, times, and weather conditions are provided in Table 1. Ms. Ogg is authorized to conduct presence/absence gnatcatcher surveys under USFWS 10(a)(1)(A) permit TE-134338-3. Ms. Saucedo is authorized under permit TE-221287-1, and Mr. Busby is authorized under permit TE-115373-3.

Survey Dates, Personnel, Times, and Weather Conditions for 2017 Gnatcatcher Surveys					
Survey				Acres Surveyed	
Number	Date	Surveyors	Times	per Hour	Weather Conditions
1	4/5/2017	B. Ogg	06:30-11:40*	0.0	50–78°F, clear sky,
1	4/5/2017	D. Saucedo	06:30-10:30*	6.8	wind 0–9 mph
2	4/27/2017		07:00-09:10,		60–70°F, 100% cloud
		B. Ogg	09:30-10:20,		cover, wind 0–6 mph
			10:50-11:20	7.3	
		D. Saucedo	07:15-08:50,		
			09:15 - 11:20		
	5/23/2017	B. Ogg, K. Valenti	06:00-11:10		62–69°F, 100%
3		D. Busby	06:45-11:10	5.5	clearing to 40% cloud cover (marine layer), wind 0–8 mph

\*A total of 25 minutes of these survey periods was devoted to a focused coastal cactus wren survey.

Per the protocol survey guidelines (USFWS 1997), three survey visits were conducted for gnatcatcher. Because the project area is within the City of San Diego MSCP Subarea Plan boundary, the survey area is considered part of an active Natural Community Conservation Planning area. The three surveys were conducted a minimum of seven days apart.

# SURVEY AREA

The northern and eastern portions of the survey area are largely characterized by steep north-, south-, and west-facing slopes, with Moody Canyon running east-west through the northern part of the survey area. The southern and western portions transition into multiple terraces with a steep manufactured slope and graded field (previous school site) along the western edge. A large portion of the vegetation within the survey area has been subjected to recent and historic disturbance and unauthorized activity (e.g., off-highway vehicle use, pedestrian traffic, transient camps).

Vegetation communities/land cover types that occur within the project area and surrounding 300-foot buffer include Diegan coastal sage scrub, disturbed Diegan coastal sage scrub, maritime succulent scrub, disturbed maritime succulent scrub, mule fat scrub, non-native grassland, disturbed land, and urban/developed land.

Ms. Stacey Love Page 3 August 3, 2017

Vegetation communities and land cover types are characterized in accordance with Oberbauer et al. (2008) and the City of San Diego Biology Guidelines (City of San Diego 2012). The survey area for gnatcatcher totals approximately 52.4 acres and includes all potentially suitable gnatcatcher habitat within the project area and surrounding 300-foot buffer (see Figure 3). Habitat considered suitable for gnatcatcher includes the Diegan coastal sage scrub, disturbed Diegan coastal sage scrub, maritime succulent scrub, and disturbed maritime succulent scrub. These vegetation communities are described below.

Diegan coastal sage scrub is present within the western portion of the survey area, largely within the project boundary, and a small portion of Moody Canyon in the northern portion of the survey area. In the western stands, the Diegan coastal sage scrub comprises a mix of California buckwheat (*Eriogonum fasciculatum*), California sagebrush (*Artemisia californica*), broom baccharis (*Baccharis sarothroides*), and laurel sumac (*Malosma laurina*). Vegetation cover is generally above 70 percent, and typical shrub height is between two and four feet with the occasional taller laurel sumac and broom baccharis. The Diegan coastal sage scrub that occurs along Moody Canyon in the northern portion of the survey area is taller, denser, and dominated by lemonade berry (*Rhus integrifolia*).

The disturbed Diegan coastal sage scrub occurs along the manufactured slope at the edge of the project boundary, in a swale at the northwestern edge of the project boundary, and in other scattered areas that show sign of previous human-caused soil disturbance and ongoing disturbance from unauthorized pedestrian activity and dumping. The species composition is similar to the undisturbed stands of Diegan coastal sage scrub. However, the overall vegetation density and height are lower, and there is a greater occurrence of non-native plant species including acacia (*Acacia* sp.), tamarisk (*Tamarix ramosissima*), tree tobacco (*Nicotiana glauca*), castor bean (*Ricinus communis*), and non-native grasses.

Maritime succulent scrub is the dominant vegetation community within the survey area. In the northwestern portion of the survey area, the maritime succulent scrub is dominated by coast cholla (*Cylindropuntia prolifera*) with waterjacket (*Lycium andersonii*), California box-thorn (*L. californicum*), cliff spurge (*Euphorbia misera*), and jojoba (*Simmondsia chinensis*) occurring as common species. The combined vegetative cover of cactus and shrub species is at or above 75 percent and typical shrub height is between two and four feet. Throughout the remainder of the maritime succulent scrub in the survey area, the coast cholla occurs in scattered patches, and dominant species include San Diego bur-sage (*Ambrosia chenopodiifolia*), jojoba, cliff spurge, coast prickly pear (*Opuntia littoralis*), California buckwheat, San Diego viguiera (*Bahiopsis laciniata*), California sagebrush, and fish-hook cactus (*Mammillaria dioica*).

Similar to the disturbed Diegan coastal sage scrub, the disturbed maritime succulent scrub occurs in areas that have been subjected to human-caused disturbance and non-native plant species invasion. The species composition is similar to the undisturbed stands of maritime succulent scrub. However, the overall vegetation density and height are lower, and there is a greater occurrence of non-native plant species including acacia, fountain grass (*Pennisetum setaceum*), garland daisy (*Glebionis coronaria*), and non-native grasses.

# SURVEY RESULTS

Multiple gnatcatcher detections were recorded within the survey area during each of the three 2017 focused survey visits, and additional incidental observations were recorded during concurrent biological surveys conducted between February 9 and May 23, 2017. Each gnatcatcher observation point shown on Figure 3 represents one detection event, whereas each Observed Use Area represents a compilation of multiple detections. The total number of points is not intended to represent the total number of gnatcatchers present within the survey area; however, the total number of Observed Use Areas represents an estimate of the total number of breeding pairs present within the survey area. For purposes of this report, each Observed Use Area has been labeled with a letter (A through I) and is described below. A complete list of avian species detected during the surveys is provided in Table 2.

Table 2         Avian Species Observed				
Scientific Name	Common Name	Evidence of Occurrence		
BIRDS (Nomenclature from American Ornitholo	Č			
Odontophoridae	NEW WORLD QUAIL			
Callipepla californica californica	California quail	0, V		
ACCIPITRIDAE	HAWKS, KITES, & EAGLES			
Buteo jamaicensis	red-tailed hawk	0, V		
Circus cyaneus hudsonius	northern harrier	0		
FALCONIDAE	FALCONS & CARACARAS			
Falco sparverius sparverius	American kestrel	0		
CHARADRIIDAE	LAPWINGS & PLOVERS			
Charadrius vociferus vociferus	killdeer	O, V		
Columbidae	PIGEONS & DOVES			
Columba livia	rock dove (I)	0		
Streptopelia decaocto	Eurasian collared-dove (I)	0, V		
Zenaida macroura marginella	mourning dove	0, V		
CUCULIDAE	CUCKOOS & ROADRUNNERS	,		
Geococcyx californianus	greater roadrunner	0		
CAPRIMULGIDAE	GOATSUCKERS			
Chordeiles acutipennis texensis	lesser nighthawk	0		
		0		
APODIDAE Aeronautes saxatalis	Swifts           white-throated swift	O V		
_		0, V		
TROCHILIDAE	HUMMINGBIRDS	0.11		
Calypte anna	Anna's hummingbird	0, V		
Calypte costae	Costa's hummingbird	0, V		
TYRANNIDAE	TYRANT FLYCATCHERS			
Empidonax difficilis	Pacific-slope flycatcher	V		
Myiarchus cinerascens cinerascens	ash-throated flycatcher	0, V		
Sayornis nigricans semiatra Sayornis saya	black phoebe Say's phoebe	O, V O, V		
Tyrannus vociferans vociferans	Cassin's kingbird	0, V 0, V		
× i i		0, v		
VIREONIDAE	VIREOS	0.17		
Vireo bellii pusillus	least Bell's vireo	O, V		
CORVIDAE	CROWS, JAYS, & MAGPIES			
Aphelocoma californica	California scrub-jay	0, V		
Corvus brachyrhynchos hesperis	American crow	0, V		
Corvus corax clarionensis	common raven	0, V		
HIRUNDINIDAE	SWALLOWS			
Petrochelidon pyrrhonota tachina	cliff swallow	V		
Stelgidopteryx serripennis	northern rough-winged swallow	0, V		
AEGITHALIDAE	BUSHTIT			
Psaltriparus minimus melanurus	bushtit	0, V		
TROGLODYTIDAE	WRENS			
Campylorhynchus brunneicapillus sandiegensis	coastal cactus wren	0, V		
Salpinctes obsoletus obsoletus	rock wren	0, V		
Thryomanes bewickii	Bewick's wren	0, V		
Sylviidae	GNATCATCHERS			
Polioptila californica californica	coastal California gnatcatcher	0, V		
TIMALIIDAE	BABBLERS			
Chamaea fasciata henshawi	wrentit	0, V		

Avian	Table 2 Species Observed	
Scientific Name	Common Name	Evidence of Occurrence
Mimidae	Mockingbirds & Thrashers	
Mimus polyglottos polyglottos	northern mockingbird	0, V
Toxostoma redivivum redivivum	California thrasher	0, V
STURNIDAE	STARLINGS & MYNAS	-, .
Sturnus vulgaris	European starling (I)	0, V
		0, V
PTILOGONATIDAE	SILKY FLYCATCHERS	17
Phainopepla nitens lepida	phainopepla	V
PARULIDAE	WOOD WARBLERS	
Setophaga [=Dendroica] coronata	yellow-rumped warbler	0
Setophaga [=Dendroica] petechia	yellow warbler	0, V
Oreothlypis [=Vermivora] celata	orange-crowned warbler	V
Oreothlypis [=Vermivora] virginiae	Virginia's warbler	0
Cardellina [=Wilsonia] pusilla	Wilson's warbler	0, V
EMBERIZIDAE	EMBERIZIDS	
Aimophila ruficeps canescens	southern California rufous-crowned sparrow	V
Melospiza melodia	song sparrow	0, V
Melozone [=Pipilo] crissalis	California towhee	0, V
Pipilo maculatus	spotted towhee	0, V
Zonotrichia leucophrys	white-crowned sparrow	0, V
CARDINALIDAE	CARDINALS & GROSBEAKS	
Passerina caerulea salicaria	blue grosbeak	0
Passerina amoena	lazuli bunting	0, V
ICTERIDAE	BLACKBIRDS & NEW WORLD ORIOLES	· · · ·
Icterus cucullatus nelsoni	hooded oriole	0, V
Sturnella neglecta	western meadowlark	0, V
FRINGILLIDAE	FINCHES	,
Spinus [=Carduelis] psaltria hesperophilus	lesser goldfinch	0, V
Haemorhous [=Carpodacus] mexicanus frontalis	house finch	O, V, N
(I) = Introduced species	, ,	
<b>Evidence of Occurrence</b> O = Observed		
V = Vocalization		
v – vocalization		

N = Nest

# **Observed Use Area A**

Observed Use Area A includes gnatcatcher detections between April 5 and May 23, 2017 and represents the main area used by one breeding pair of gnatcatchers. On April 5, one male gnatcatcher with breeding plumage was observed and heard calling in the northern portion of the use area. On April 27, a pair of gnatcatchers with the male in breeding plumage was observed, and on May 23, a gnatcatcher vocalization was detected in the western portion of the use area.

Vegetation within and adjacent to Observed Use Area A is composed of maritime succulent scrub on a south-facing slope (Photograph 1). The maritime succulent scrub in this area is dominated by coast cholla, waterjacket, California box-thorn, cliff spurge, and jojoba with shrub cover at or above 75 percent.

Ms. Stacey Love Page 6 August 3, 2017

# **Observed Use Area B**

Observed Use Area B includes gnatcatcher detections between April 5 and May 23, 2017, and represents the main area used by one breeding pair of gnatcatchers. On April 5, a possible nest swap was observed, when a male in breeding plumage was first observed traveling quietly and low in the shrubs. Shortly thereafter, the male ducked down into the vegetation and was replaced by a female who quietly flew off to the west. On April 27, the pair was again detected foraging just east of the possible nest location. On May 4, an incidental gnatcatcher detection (vocalization) was recorded within this use area during another biological survey conducted for this project. On May 23, a male in breeding plumage, likely belonging to this pair, was observed twice traveling to and from the adjacent north-facing slope east of the mapped use area, once chasing a juvenile gnatcatcher and once engaging in an apparent territorial dispute with another mature male from Observed Use Area C (described below).

Vegetation within Observed Use Area B comprises dense maritime succulent scrub, with 80 percent or greater vegetation cover, on a moderate to steep south-facing slope (Photograph 2). Dominant shrub species include San Diego bur-sage, coast cholla, jojoba, cliff spurge, San Diego viguiera, and big saltbush (*Atriplex lentiformis*). Dirt roads bound this use area to the north, west, and south, and one old overgrown road cut intersects this use area in the eastern portion. The old road cut is overgrown with scattered native shrubs and non-native annuals, including garland daisy, tocalote (*Centaurea melitensis*), and black mustard (*Brassica nigra*).

# **Observed Use Area C**

Observed Use Area C includes gnatcatcher detections between April 27 and May 23, 2017, and represents the main area used by one breeding pair of gnatcatchers. On April 27, a pair of gnatcatchers was observed using the eastern portion of this use area. The male, in breeding plumage, was calling and observed carrying nest material. On May 23, a male in breeding plumage was observed foraging at the western tip of this use area and then traveling uphill toward the central portion of this use area. A male in breeding plumage, assumed to be the same individual, was later in the same day observed twice outside the northern edge of this use area, once chasing a juvenile to the east and once engaging in an apparent territorial dispute with the mature male from Observed Use Area B (described above).

Vegetation within this use area is composed of maritime succulent scrub with 60 percent or greater vegetation cover on south- and west-facing slopes (Photograph 3). Dominant shrub species include San Diego bur-sage, jojoba, San Diego viguiera, cliff spurge, California buckwheat, and California sagebrush. Non-native annuals, including garland daisy and non-native grasses, are also common and occur in scattered patches, typically adjacent to old road cuts and other areas that show sign of previous human disturbance.

# **Observed Use Areas D, E, F, and G**

Observed Use Areas D, E, F, and G represent a minimum of two and maximum of four breeding pairs. Although distinct use areas seemed apparent, two of these use areas overlapped. In addition, only the presence of two mature males in this vicinity could be confirmed at any one time. Each use area is described in detail below.

# Observed Use Area D

Observed Use Area D includes gnatcatcher detections from April 4 and 5, 2017. On April 4, a gnatcatcher was detected incidentally in the western portion of the use area during another biological survey conducted for this project. On April 5, a gnatcatcher pair was detected. The male, in breeding plumage, was observed and heard calling, while the female remained quiet.

Vegetation within Observed Use Area D comprises maritime succulent scrub on a southwest-facing slope (Photograph 4). Dominant shrub species include San Diego bur-sage, California sagebrush, San Diego viguiera, and California buckwheat; other common shrubs include broom baccharis, lemonade berry, and

Ms. Stacey Love Page 7 August 3, 2017

jojoba. Vegetation cover is generally 60 percent or greater, with scattered unvegetated erosional rills and patches of open soil with cryptogammic crust. Shrub height is typically two to three feet with an occasional jojoba reaching five feet.

#### Observed Use Area E

Observed Use Area E includes gnatcatcher detections from May 23, 2017. On this day, a pair was observed foraging together throughout this use area, and a third individual (likely juvenile) was later observed at the western edge of this use area.

Vegetation within Observed Use Area E comprises maritime succulent scrub on a moderate south-facing slope (no photograph available). The dominant native shrub species is San Diego bur-sage, and other common plant species include jojoba, fascicled tarweed (*Deinandra fasciculata*), and black mustard.

#### Observed Use Area F

Observed Use Area F includes gnatcatcher detections from February 9, April 5, and April 27, 2017. The February 9 detection was incidental during another biological survey conducted for the same project. On April 5, a pair of gnatcatchers was heard calling and observed moving throughout the central and eastern portions of the use area. On April 27, a pair was again observed in the central portion of the use area at the same time a separate pair was observed in Observed Use Area G, described below.

Observed Use Area F includes two separate stands of maritime succulent scrub, with disturbed land between (Photograph 5). The maritime succulent scrub supports a mix of California buckwheat, jojoba, San Diego bur-sage, San Diego viguiera, and cliff spurge with shrub cover at or above 50 percent. At the time of the surveys, the disturbed land supported a dense stand of garland daisy, which reached an average height of four to five feet, and a mostly unvegetated dirt road.

#### **Observed** Use Area G

Observed Use Area G includes gnatcatcher detections from April 27 and May 23, 2017. On April 27, a family group of gnatcatchers with two fledglings was observed. The mature male was initially observed carrying food. The mature male and female were then observed foraging together, and the two juveniles were observed shortly thereafter. As mentioned above, while this family group was being observed, the presence of a separate gnatcatcher pair was confirmed in Observed Use Area F. On May 23, a mature male was observed chasing two juveniles eastward from Observed Use Area G.

Vegetation within Observed Use Area G comprises maritime succulent scrub on a gradual south- to southeast-facing slope (Photograph 6). The scrub in this area is dominated by San Diego bur-sage; other common shrub species include San Diego viguiera and jojoba. Vegetation cover is generally 60 percent or greater with average shrub height at two to three feet.

#### **Observed Use Areas H and I**

Observed Use Areas H and I represent a minimum of one and maximum of two breeding pairs. Although distinct use areas seemed apparent, only the presence of one mature male in this vicinity could be confirmed at any one time. Each use area is described in detail below.

#### Observed Use Area H

Observed Use Area H includes gnatcatcher detections from April 27 and May 23, 2017. On April 27, a family group of gnatcatchers with three juveniles was observed. On May 23, one male in breeding plumage and two individual gnatcatchers lacking a black cap were observed on a south-facing slope within tall stands of garland daisy. All flew to the east, and after a few moments, one uncapped individual was again observed at

Ms. Stacey Love Page 8 August 3, 2017

the southwestern tip of this use area. Based on behavior, it is likely that the two uncapped individuals were juvenile and were being chased from their natal territory or from a neighboring pair's territory.

Vegetation within Observed Use Area H comprises disturbed maritime succulent scrub and disturbed land (Photograph 7). This use area straddles a shallow drainage, with a south-facing slope in the northern portion. Tall (five to six feet high), dense stands of garland daisy occur around patches of two- to three-foot high jojoba and San Diego bur-sage.

# **Observed** Use Area I

Observed Use Area I includes gnatcatcher detections from focused surveys conducted on April 5 and May 23, 2017, and an incidental observation from March 28, 2017.

On March 28 and April 5, one male in breeding plumage was observed and heard calling on the west-facing slope in this use area. On May 23, a male in breeding plumage was initially detected perching in a Peruvian pepper tree (*Schinus molle*) and black mustard stalks at the northeastern tip of this use area. This individual then flew down the south-facing slope and westward, to the west-facing portion of the manufactured slope.

Vegetation within Observed Use Area I comprises maritime succulent scrub and disturbed maritime succulent scrub on south- and west-facing slopes (Photograph 8). San Diego bur-sage and jojoba are dominant shrub species. Other common perennial plant species include broom baccharis, cliff spurge, coast prickly pear, California buckwheat, and California sagebrush, with patches of coast cholla. Vegetation cover is 60 percent or greater with shrub height typically between two and four feet.

# **Other Gnatcatcher Detections**

The majority of the detections shown as points on Figure 3 likely represent individual gnatcatchers already represented by the mapped observed use areas discussed above, with the addition of one likely pair in the northwestern corner of the survey area and one possible pair in the southeastern corner. Many of the point detections on Figure 3 represent juvenile dispersal as well as outlying locations where adult males were observed chasing juveniles beyond what appeared to be their typical use area or territory. Other detections may represent expansions of the mapped observed use areas but could not be directly tied to any one use area, as the individuals' movement could not be sufficiently tracked. In the northwestern corner of the survey area, although the individual(s) were not observed, gnatcatchers were repeatedly detected by call in this area throughout the survey period, and no movement between these locations and the next closest use area was observed. Therefore, the presence of an additional breeding pair is likely. In the southeastern corner of the survey area, only one vocal gnatcatcher detection was recorded on April 5, 2017. However, the distance of this detection from the next closest mapped gnatcatcher locations and the timing of this detection in the breeding season suggest the potential presence of another pair.

# **Summary of Gnatcatcher Detections**

Based on the gnatcatcher detections discussed above, a minimum of six and maximum of 11 breeding pairs is estimated to occupy the survey area. The majority of the Diegan coastal sage scrub, disturbed Diegan coastal sage scrub, maritime succulent scrub, and disturbed maritime succulent scrub within the survey area is considered suitable breeding habitat for gnatcatcher. The only exception is some portions of the disturbed Diegan coastal sage scrub in the westernmost portion of the survey area, as the shrub density and height are lower than are typically preferred for nesting by this species. The entirety of the Diegan coastal sage scrub, disturbed Diegan coastal sage scrub, maritime succulent scrub, and disturbed maritime succulent scrub, as well as the disturbed land and mule fat scrub, also provide suitable foraging habitat and habitat for dispersal of juveniles. Data for these occurrences were submitted to the California Natural Diversity Database on July 13, 2017 via email.

Ms. Stacey Love Page 9 August 3, 2017

#### **Other Sensitive Avian Species Observations**

The following six additional sensitive avian species were detected within or adjacent to the survey area during focused coastal California gnatcatcher surveys: northern harrier (*Circus cyaneus*; California Department of Fish and Wildlife [CDFW] Species of Special Concern [SSC]), least Bell's vireo (*Vireo bellii pusillus*; federally and state endangered, CDFW SSC), coastal cactus wren (*Campylorhynchus brunneicapillus sandiegensis*; CDFW SSC), yellow warbler (*Setophaga* [=*Dendroica*] *petechia*; CDFW SSC), Virginia's warbler (*Oreothlypis virginiae*; CDFW Watch List), and southern California rufous-crowned sparrow (*Aimophila ruficeps canescens*; CDFW Watch List). Focused surveys for least Bell's vireo and coastal cactus wren are being or were completed for this project in 2017. In addition, a biological technical report will be prepared for this project following completion of 2017 biological surveys. Therefore, this report focuses only on detections of coastal California gnatcatcher, and all other sensitive species observations will be addressed in the associated survey reports and/or biological technical report. Data for these additional sensitive species occurrences will be submitted to the California Natural Diversity Database concurrent with completion of the biological technical report.

I certify that the information in this survey report and attached exhibits fully and accurately represents my work. Please contact me at bogg@reconenvironmental.com with any questions regarding this survey.

Sincerely,

senna

<u>8/3/2017</u> Date

Brenna Ogg Senior Biologist USFWS Permit Number TE-134338-3 CDFW Scientific Collecting Permit SC-9997

<u>8/3/2017</u> Date

Diana Saucedo Biologist USFWS Permit Number TE-221287-1 CDFW Scientific Collecting Permit SC-006138

8/3/2017 Darin Busby Date

Principal Biologist USFWS Permit Number TE-115373-3 CDFW Scientific Collecting Permit SC-006243

BAO:jg

cc: Darren Genova, City of San Diego Gretchen Eichar, City of San Diego Esther Burkett, California Department of Fish and Wildlife

#### **REFERENCES CITED**

#### American Ornithologists' Union

2015 Checklist of North and Middle American Birds. 7th ed. of the Check-list of North American Birds and its supplements through the 56th, accessed 10/23/2015, http://checklist.aou.org/taxa/. July.

#### Oberbauer, T., J. Buegge, and M. Kelly

2008 Draft Vegetation Communities of San Diego County Based on "Preliminary Descriptions of the Terrestrial Natural Communities of California" prepared by Robert F. Holland, Ph.D. for State of California, The Resources Agency, Department of Fish and Game. March.

#### San Diego, City of

2012 San Diego Municipal Code. Land Development Manual. Biology Guidelines. Adopted September 28, 1999. Amended April.

#### Unitt, P. A.

- 2004 San Diego County Bird Atlas. San Diego Natural History Museum, Ibis Publishing Company. San Diego, California. October.
- U.S. Fish and Wildlife Service (USFWS)
  - 1997 Coastal California Gnatcatcher (*Polioptila californica californica*) Presence/Absence Survey Protocol. July 28.
- U.S. Geological Survey (USGS)

1996 Imperial Beach Quadrangle 7.5-Minute Topographic Map.



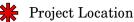
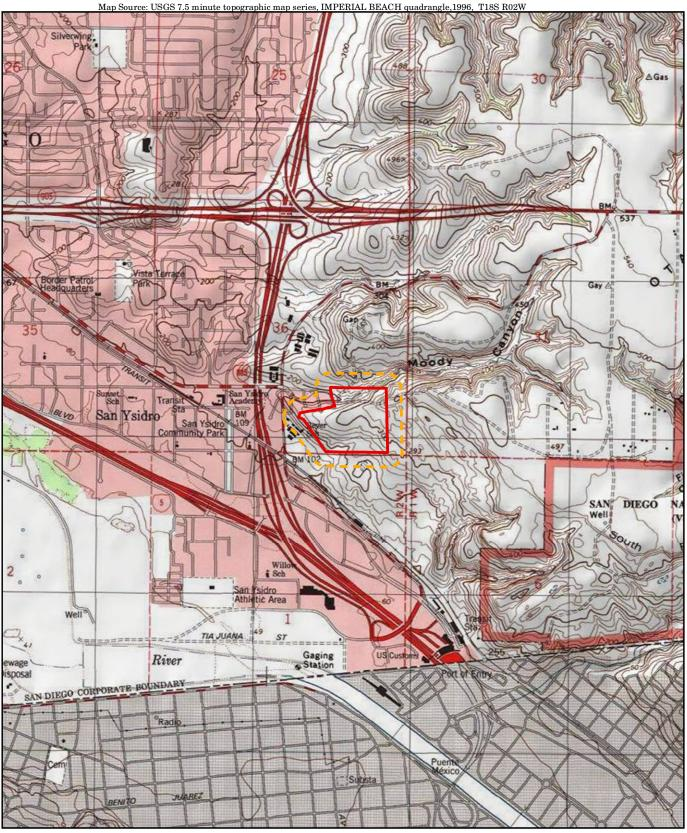


FIGURE 1 Regional Location



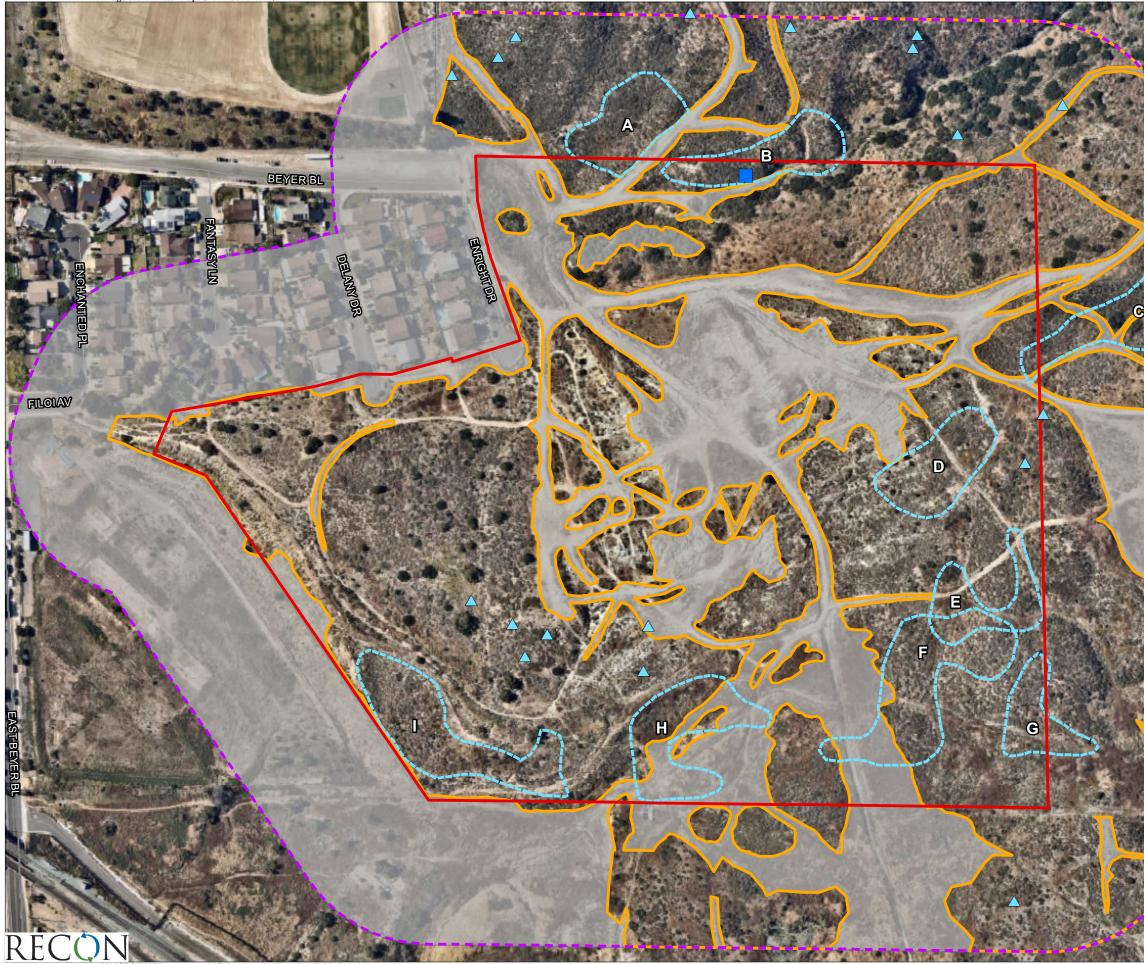


Project Boundary

# FIGURE 2

RECON M:\JOBS5\8359\common\_gis\Fig2\_cagnpost17.mxd 6/23/2017 sab

Project Location on USGS Map





300-ft Buffer

- Gnatcatcher Suitable
- Not Gnatcatcher Suitable Nesting Habitat
- Gnatcatcher Observed Use Area
- $\triangle$  Gnatcatcher Detection
  - Possible Gnatcatcher Nest



# FIGURE 3

Coastal California Gnatcatcher 2017 Survey Area and Results



PHOTOGRAPH 1 Vegetation in Observed Use Area A, Facing North



PHOTOGRAPH 2 Vegetation in Observed Use Area B, Facing Northeast





PHOTOGRAPH 3 Vegetation in Observed Use Area C, Facing Northeast





PHOTOGRAPH 4 Vegetation in Observed Use Area D, Facing North



PHOTOGRAPH 5 Vegetation in Observed Use Area F, Facing West





PHOTOGRAPH 6 Vegetation in Observed Use Area G, Facing Northwest





PHOTOGRAPH 7 Vegetation in Observed Use Area H, Facing North



PHOTOGRAPH 8 Vegetation in Observed Use Area I, Facing North



# RECON

Enhancement and Restoration of Maritime Succulent Scrub as Habitat for Western Burrowing Owl and Beach Goldenaster for the Beyer Park Development Project San Diego, California

Prepared for City of San Diego Public Works Department 525 B Street, Suite 750 MS 908A San Diego, CA 92101

Prepared by RECON Environmental, Inc. 1927 Fifth Avenue San Diego, CA 92101 P 619.308.9333

RECON Number 8359-1 November 26, 2019

Myn Olson

Meagan Olson, Restoration Ecologist

#### TABLE OF CONTENTS

Acro	nyms		iii
1.0	Intro	oduction	1
	1.1	Project Location	1
	1.2	Mitigation Requirements	1
2.0	Exis	ting Conditions	11
	2.1	Physical Characteristics	11
	2.2	Biological Conditions	14
	2.3	Rationale for Expecting Success	14
	2.4	Responsible Parties	22
3.0	Imp	ementation Plan	24
	3.1	Preliminary Design and Engineering	25
	3.2	Pre-Construction Activities	26
	3.3	Site Preparation Activities	30
	3.4	Installation Activities	31
	3.5	As-Built Reporting	34
	3.6	120-day Plant Establishment Period	34
4.0	Mair	ntenance Plan	34
1.0	man		01
5.0		ogical Performance Standards	
			36
	Ecol	ogical Performance Standards Maritime Succulent Scrub Restoration Vegetation Performance	<b> 36</b> 37
	<b>Ecol</b> 5.1	ogical Performance Standards Maritime Succulent Scrub Restoration Vegetation Performance Standards	<b> 36</b> 37 38
	<b>Ecol</b> 5.1 5.2	ogical Performance Standards Maritime Succulent Scrub Restoration Vegetation Performance Standards Enhancement Areas Vegetation Performance Standards	<b> 36</b> 37 38 39
	Ecol 5.1 5.2 5.3	ogical Performance Standards Maritime Succulent Scrub Restoration Vegetation Performance Standards Enhancement Areas Vegetation Performance Standards Beach Goldenaster Performance Standards	36 37 38 39 39
	Ecol 5.1 5.2 5.3 5.4 5.5	ogical Performance Standards Maritime Succulent Scrub Restoration Vegetation Performance Standards Enhancement Areas Vegetation Performance Standards Beach Goldenaster Performance Standards Burrowing Owl Performance Standards	36 37 38 39 39 39
5.0	Ecol 5.1 5.2 5.3 5.4 5.5	ogical Performance Standards Maritime Succulent Scrub Restoration Vegetation Performance Standards Enhancement Areas Vegetation Performance Standards Beach Goldenaster Performance Standards Burrowing Owl Performance Standards Photographic Documentation	36 37 38 39 39 39 39 40
5.0	Ecol 5.1 5.2 5.3 5.4 5.5 Mon	ogical Performance Standards Maritime Succulent Scrub Restoration Vegetation Performance Standards Enhancement Areas Vegetation Performance Standards Beach Goldenaster Performance Standards Burrowing Owl Performance Standards Photographic Documentation itoring Requirements	36 37 38 39 39 39 39 39 40 40
5.0	Ecol 5.1 5.2 5.3 5.4 5.5 Mon 6.1	ogical Performance Standards Maritime Succulent Scrub Restoration Vegetation Performance Standards Enhancement Areas Vegetation Performance Standards Beach Goldenaster Performance Standards Burrowing Owl Performance Standards Photographic Documentation itoring Requirements Maritime Succulent Scrub Vegetation Monitoring	36 37 38 39 39 39 39 39 40 41
5.0	Ecol 5.1 5.2 5.3 5.4 5.5 Mon 6.1 6.2	ogical Performance Standards Maritime Succulent Scrub Restoration Vegetation Performance Standards Enhancement Areas Vegetation Performance Standards Beach Goldenaster Performance Standards Burrowing Owl Performance Standards Photographic Documentation <b>itoring Requirements</b> Maritime Succulent Scrub Vegetation Monitoring Beach Goldenaster Monitoring	36 37 38 39 39 39 39 40 41 41
5.0	Ecol 5.1 5.2 5.3 5.4 5.5 Mon 6.1 6.2 6.3 6.4	ogical Performance Standards Maritime Succulent Scrub Restoration Vegetation Performance Standards Enhancement Areas Vegetation Performance Standards Beach Goldenaster Performance Standards Burrowing Owl Performance Standards Photographic Documentation itoring Requirements Maritime Succulent Scrub Vegetation Monitoring Beach Goldenaster Monitoring Burrowing Owl Monitoring	36 37 38 39 39 39 39 39 40 41 41 41
5.0	Ecol 5.1 5.2 5.3 5.4 5.5 Mon 6.1 6.2 6.3 6.4 Long	ogical Performance Standards Maritime Succulent Scrub Restoration Vegetation Performance Standards Enhancement Areas Vegetation Performance Standards Beach Goldenaster Performance Standards Burrowing Owl Performance Standards Photographic Documentation itoring Requirements Maritime Succulent Scrub Vegetation Monitoring Beach Goldenaster Monitoring Burrowing Owl Monitoring Reporting	36 37 38 39 39 39 39 40 41 41 41 41
5.0 6.0 7.0	Ecol 5.1 5.2 5.3 5.4 5.5 Mon 6.1 6.2 6.3 6.4 Long Adap	ogical Performance Standards         Maritime Succulent Scrub Restoration Vegetation Performance         Standards         Enhancement Areas Vegetation Performance Standards         Beach Goldenaster Performance Standards         Burrowing Owl Performance Standards         Photographic Documentation         itoring Requirements         Maritime Succulent Scrub Vegetation Monitoring         Beach Goldenaster Monitoring         Beach Goldenaster Monitoring         Burrowing Owl Monitoring	36 37 38 39 39 39 39 40 41 41 41 41 42 42

#### TABLE OF CONTENTS (cont.)

#### FIGURES

Regional Location	2
Project Location on USGS Map	
Project Location on City 800' Map	4
Project Location on Aerial Photograph	
Existing Biological Resources	.12
Project Location on Soils Map	.13
Project Location and Suitable Burrowing Owl Habitat	.19
Proposed Mitigation Design	.20
Artificial Burrowing Owl Burrow Plan	.29
	Project Location on City 800' Map Project Location on Aerial Photograph Existing Biological Resources Project Location on Soils Map Project Location and Suitable Burrowing Owl Habitat Proposed Mitigation Design

#### TABLES

1:	Direct Impacts to Vegetation and Associated Mitigation	7
2:	Mitigation Summary	8
3:	Required and Proposed Mitigation for Burrowing Owl Impacts	8
4:	Area Specific Management Directives	9
5:	Restoration Implementation Activities Schedule	26
6:	Container Stock for the Maritime Succulent Scrub Restoration	33
7:	Seed Mix for the Maritime Succulent Scrub Restoration	33
8:	Restoration Maintenance Schedule	36
9:	Vegetation Performance Standards <sup>1</sup> (percent)	37
10:	Enhancement Areas Vegetation Performance Standards (percent)	39
11:	Monitoring Schedule	40

#### PHOTOGRAPHS

1:	Existing On-site Low-growing, Open Maritime Succulent Scrub Habitat to be	
	Enhanced as Suitable Burrowing Owl Habitat, Central Portion of the	
	Mitigation Site, Facing West, May 2019	15
2:	Existing On-site Disturbed Maritime Succulent Scrub Habitat to be Enhanced	
	to Suitable Burrowing Owl Habitat, Central Portion of the Site Facing South,	
	May 2019	15
3:	Trail Planned for Closure, Northern Portion of the Mitigation Site, Facing East,	
	May 2019	16
4:	Proposed Burrowing Owl Burrow Location, Facing Northeast, May 2019	16
5:	Proposed Beach Goldenaster Mitigation Location, Facing Southeast, May 2019	17

## Acronyms

CDFW	California Department of Fish and Wildlife
City	City of San Diego
DSD	Development Services Department
MHPA	Multi-Habitat Planning Area
MMC	Mitigation Monitoring Coordination
MSCP	Multiple Species Conservation Program
PEP	Plant Establishment Period
Plan	mitigation and restoration plan
PWD	Public Works Department
SDZ ICR	San Diego Zoo Institute for Conservation Research
USFWS	U.S. Fish and Wildlife Service
USGS	U.S. Geological Survey

## 1.0 Introduction

The purpose of this mitigation and restoration plan (Plan) is to provide a guide for measures to mitigate for impacts to maritime succulent scrub and Diegan coastal sage scrub habitats during the construction of Bever Park. Mitigation for both vegetation communities will be accomplished through the enhancement of adjacent maritime succulent scrub and disturbed maritime succulent scrub, and the restoration of disturbed areas to maritime succulent scrub. Occupied habitat for western burrowing owl and beach goldenaster individuals will be impacted during construction. This Plan will also serve as the mitigation plan for both western burrowing owl (Athene cunicularia hypugaea) and beach goldenaster (*Heterotheca sessiliflora* ssp. sessiliflora). As a result, artificial burrows for western burrowing owls will be installed and enhancement and restoration of maritime succulent scrub determined to be occupied by western burrowing owl will be executed so that the mitigation areas will also serve as appropriate western burrowing owl habitat. The enhancement and restoration will also include installation of beach goldenaster individuals. This Plan includes a discussion of existing conditions, an implementation and maintenance plan, ecological performance standards, monitoring requirements, and details for long-term and adaptive management.

## 1.1 **Project Location**

The mitigation site is located on undeveloped City of San Diego (City) park land, southeast of the eastern terminus of Beyer Boulevard in the community of San Ysidro, city of San Diego (Figures 1–3). The mitigation site (site) is located immediately east of the Beyer Park development footprint. The mitigation site is found in the southeast quarter of Section 36, Township 18 South, Range 02 West, of the U.S. Geological Survey (USGS) 7.5-minute topographic map, Imperial Beach quadrangle (see Figure 2; USGS 1996). The mitigation site totals 14.12 acres and is situated on two parcels: Assessor Parcel Numbers 6380707100 and 6381701900 (Figure 4).

The mitigation site is situated within the City's Multiple Species Conservation Program (MSCP) Subarea Plan boundary. The majority of the site is located within the City's Multi-Habitat Planning Area (MHPA) boundary (see Figure 4).

### **1.2 Mitigation Requirements**

The City proposes the Beyer Park Development Project (project), which entails development and operation of a new community park with turf sports fields, picnic/gathering spaces, trails, a children's play area, a skate park, a fitness area, a half basketball court, a dog park, a comfort station, and other associated amenities and facilities. Additional details of the park are included in the Biological Technical Report (RECON 2019).



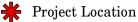
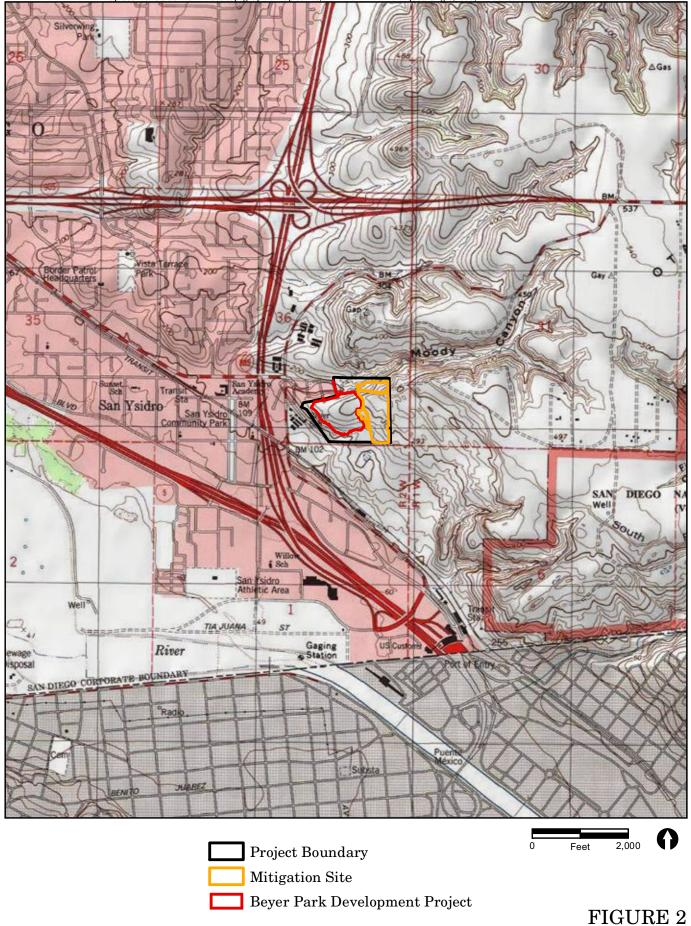
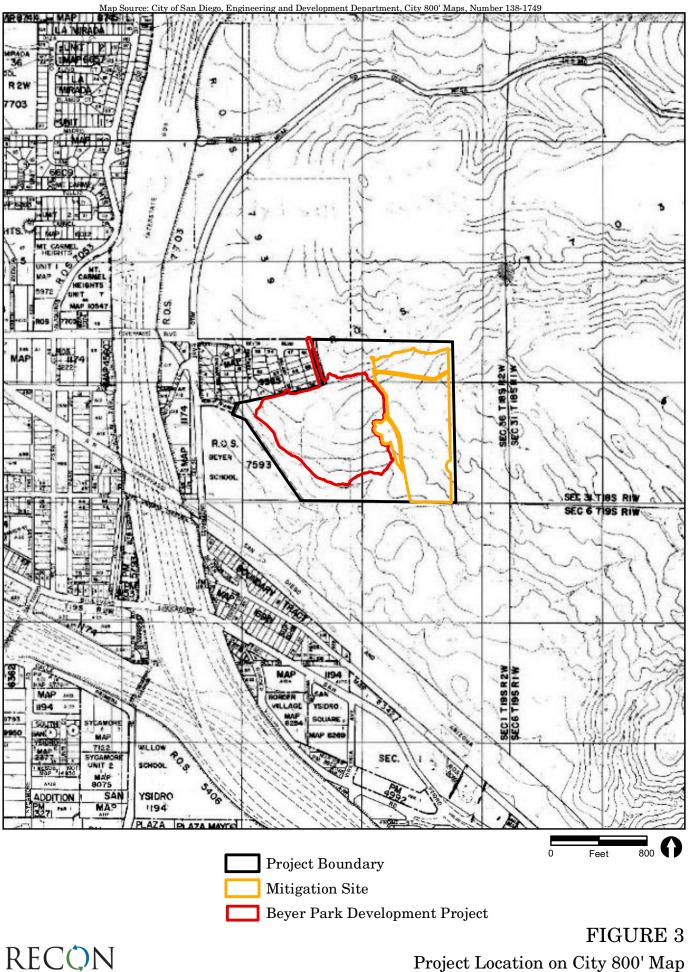


FIGURE 1 Regional Location



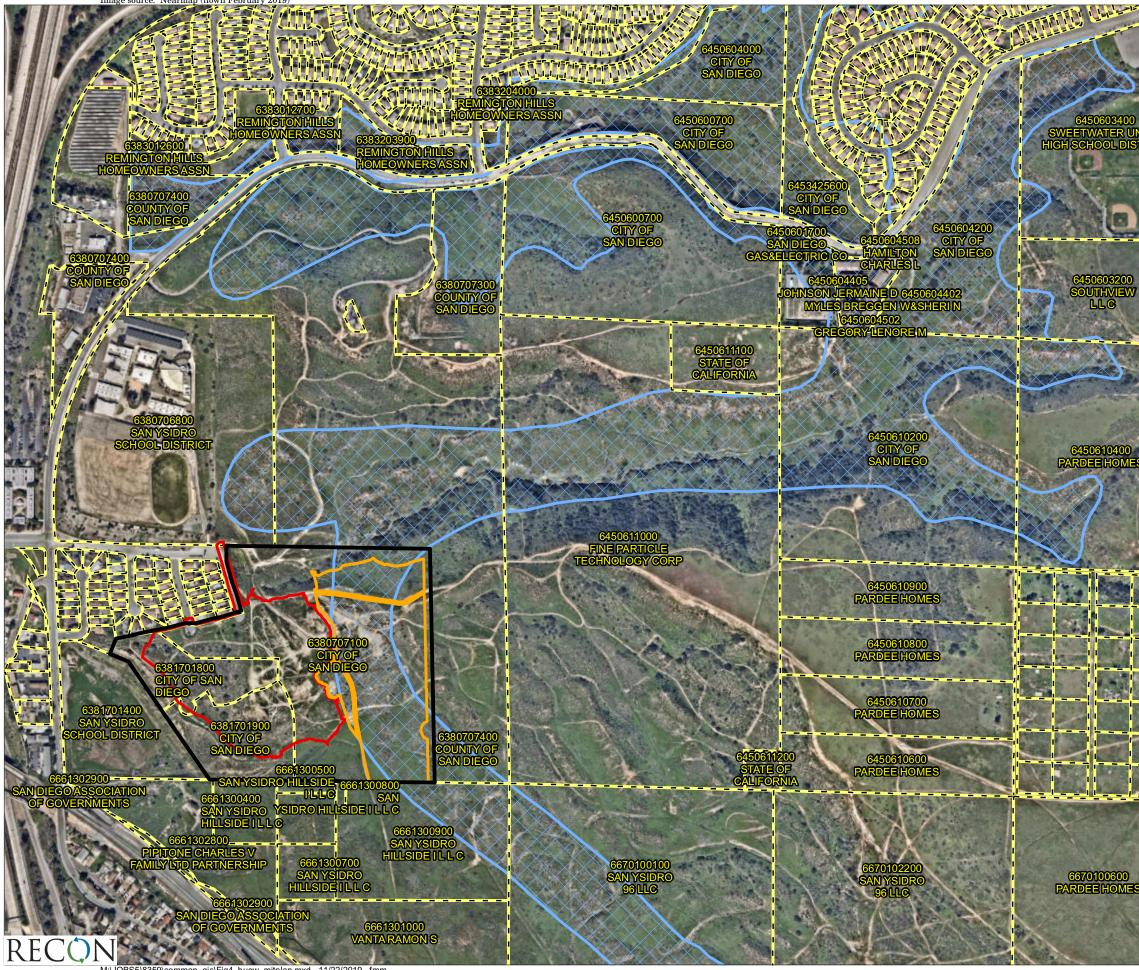


RECON M:\JOBS5\8359\common\_gis\Fig2\_buow\_mitplan.mxd 11/22/2019 fmm Project Location on USGS Map



M:\JOBS5\8359\common\_gis\Fig3\_buow\_mitplan.mxd 11/22/2019 fmm

Project Location on City 800' Map





Project Boundary Beyer Park Development Project Mitigation Site Parcels City of San Diego MHPA



FIGURE 4 Project Location on Aerial Photograph The project would result in direct impacts to 0.91 acre of maritime succulent scrub (Tier I), 4.86 acres of disturbed maritime succulent scrub (Tier I), 1.41 acres of Diegan coastal sage scrub (Tier II), and 4.29 acres of disturbed Diegan coastal sage scrub (Tier II; Table 1). These impacts would be mitigated through on-site mitigation: restoration of 3.70 acres of disturbed land and enhancement of 10.42 acres of maritime succulent scrub and disturbed maritime succulent scrub, for a total of 14.12 acres (Table 2).

Portions of the habitat that will be impacted by park construction have been determined to be occupied by burrowing owl and beach goldenaster individuals. Approximately 13.55 acres of occupied burrowing owl habitat (Table 3) will be impacted and requires mitigation of 10.42 acres of occupied burrowing owl habitat per mitigation requirements in Table 3 in the City's Land Development Code – Biology Guidelines (City of San Diego 2018a). The maritime succulent scrub that will be enhanced and restored for Tier I and II mitigation is also occupied burrowing owl habitat. Therefore, mitigation for occupied habitat will occur within the maritime succulent scrub enhancement/restoration areas described above. Up to 25 beach goldenaster individuals will be impacted and will be mitigated in-kind within the restoration area.

The mitigation for impacts to Tier I (maritime succulent scrub) and Tier II (Diegan coastal sage scrub) sensitive vegetation communities will be met through enhancement and restoration of maritime succulent scrub, a Tier I community. In addition, enhancement and restoring maritime succulent scrub habitat will also meet mitigation requirements for the following two sensitive species: western burrowing owl and beach goldenaster. The mitigation area encompasses the area within the MHPA but also incorporates adjacent lands outside of the MHPA to the east and southwest.

		Direct Imp		Table 1 tion and Associ	ated Mitigation			
	Direct Impacts		on Ratios		tigation (acres)			
Vegetation Community by	to Vegetation- Outside MHPA	Inside the	Outside	Preserved Inside the	Preserved Outside the	Proposed Enhancement	Proposed Restoration	Total Proposed Mitigation
City of San Diego Tier	(acres)	MHPA	the MHPA	MHPA	MHPA	(acres)	(acres)	(acres)
Tier I		I	L L					
Maritime succulent scrub	0.91	1:1		0.91	0	0.91	0	0.91
Disturbed maritime succulent scrub	4.86	1:1		4.86	0	4.86	0	4.86
Subtotal (Tier I)	5.77			5.77	0	5.77	0	5.77
Tier II <sup>1</sup>			<u>_</u>					
Diegan coastal sage scrub	1.41	1:1		1.41	0	$1.41^{1}$		1.41
Disturbed Diagon accestel acro		1:1				0.60	0	
Disturbed Diegan coastal sage scrub	4.29		1.5:1	0.60	5.54	2.64	0	6.14
serub			1.5:1				$2.90^{2}$	
Subtotal (Tier II)	5.70			2.01	5.54	$4.65^{1}$	$2.90^{2}$	7.55
Tier IV								
Disturbed land	5.05	0:1	0:1	0	0	0	0.80	0.80
Ornamental plantings	0	0:1	0:1	0	0	0	0	0
Other Land Cover Types								
Urban/Developed Land	0.64	0:1	0:1	0	0	0	0	0
Subtotal (Tier IV)	5.69			0	0	0	0	0
Subtotal (All Tiers)	17.16			7.78	5.54	10.42	3.70	0
Total	17.16			15	3.32	10.42	3.70 <sup>3</sup>	14.12

<sup>2</sup>Restoration of Tier I maritime succulent scrub habitat will be accomplished through conversion of disturbed lands.

<sup>3</sup>An additional 0.8 acre of disturbed land will be restored in anticipation that some of the edge areas near the trails and roads may not achieve success criteria. Total mitigation will be 14.12 acres.

Table 2 Mitigation Summary	
	Fulfillment of Mitigation
Mitigation Method	(acre) <sup>1</sup>
Restoration <sup>1</sup>	2.90
$Enhancement^2$	10.42
Additional restoration of disturbed land <sup>3</sup>	0.80
TOTAL	14.12
<sup>1</sup> Restoration will consist of converting disturbed lands to Tier I maritime	e succulent scrub appropriate for

<sup>1</sup>Restoration will consist of converting disturbed lands to Tier I maritime succulent scrub appropriate for burrowing owl foraging and nesting. Restoration and enhancement acreages combined meet the required mitigation for impacts to Tier I and Tier II habitats.

<sup>2</sup>Enhancement will be focused on improving maritime succulent scrub appropriate for burrowing owl foraging and nesting. Restoration and enhancement acreages combined meet the required mitigation for impacts to Tier I and Tier II habitats.

<sup>3</sup>An additional 0.80 acre of disturbed land will be restored in anticipation that some of the edge areas near the trails and road may not achieve success criteria. Total mitigation will be 14.12.

wing Owl n Ratio <sup>1</sup> Dutside the MHPA	Required Occupied Ha	Amount of abitat to Fulfill on (acres) <sup>2</sup> Outside the MHPA
Outside the	Occupied Ha Mitigati Inside the	abitat to Fulfill on (acres) <sup>2</sup> Outside the
Outside the	Mitigati Inside the	on (acres)² Outside the
2:1	0.20	0
2:1	3.91	0
1.5:1	0.18	0
1.5:1	0.60	5.53
	I	
0:1	0	0
0:1	0	0
0:1	0	0
	10	0.42
	2:1 1.5:1 1.5:1 0:1 0:1 0:1	2:1     3.91       1.5:1     0.18       1.5:1     0.60       0:1     0       0:1     0       0:1     0

<sup>1</sup>Mitigation ratios are consistent with Table 3 of the Land Development Code Biology Guidelines.

<sup>2</sup>10.42 acres of occupied habitat is required for mitigation. Any areas successfully preserved in excess of the required amount may be utilized by the City for burrowing owl mitigation.

During the biological surveys, it was determined that the project site had potential to support burrowing owl. This required that the guidelines outlined in the MSCP Subarea Plan Area Specific Management Directives be implemented (Appendix A of City of San Diego 1997). Table 4 and the section below outline those requirements and how this Plan will address those requirements.

	Table 4
	Specific Management Directives
Area Specific Management Directives of the MSCP Subarea Plan	Proposed Action of Mitigation Plan
Conditions: During the environmental analysis of proposed projects, burrowing owl surveys (using appropriate protocols) must be conducted in suitable habitat to determine if this species is present and the location of active burrows.	During the habitat assessment it was determined that appropriate habitat was present within the project site due to the open nature of the vegetative structure, amount of disturbance, and presence of fossorial mammal burrows. The habitat mapped as suitable/occupied for the species is composed of open, low-growing maritime succulent scrub with patches of bare ground. In March and April of 2017, surveys were conducted in accordance with California Department of Fish and Wildlife (CDFW) breeding season survey guidelines (CDFW 2012). Burrowing owl sightings occurred on three separate occasions, four potential burrows were observed within the project site and one active burrow was observed east of the park development footprint, within the central west edge of the mitigation site. Burrowing owl sightings may represent the same individual. Based on the data, it is expected that at least one burrowing owl may utilize the site for wintering or transient stopovers during the wintering/non-breeding season (RECON 2017). The project site and active burrow are outside but adjacent to the MHPA. The proposed mitigation is partially within the MHPA.
If burrowing owls are detected, the following mitigation measures must be implemented: within the MHPA, impacts must be avoided; outside of the MHPA, impacts to the species must be avoided to the maximum extent practicable;	Construction of the park will impact 13.55 acres of occupied habitat outside of the MHPA.
any impacted individuals must be relocated out of the impact area using passive or active methodologies approved by the wildlife agencies;	Burrow exclusion and closure procedures are documented in this Plan in the event that potential burrows are observed within the mitigation site prior to park construction and restoration implementation. Pre-activity surveys will be conducted to determine the status of the burrowing owl on-site so that appropriate measures can be put in place. Passive methodologies will be employed to relocate the burrowing owl, if present, using a combination of burrow exclusion and creation of artificial burrows within the adjacent land preserved for burrowing owl mitigation.
mitigation for impacts to occupied habitat (at the Subarea Plan specified ratio) must be through the conservation of occupied burrowing owl habitat or conservation of lands appropriate for restoration, management and enhancement of burrowing owl nesting and foraging requirements.	This Plan outlines the enhancement and restoration of occupied habitat through the creation of artificial burrows to encourage nesting and enhancement and restoration of foraging habitat through vegetation management. In addition, the amount of enhancement and restoration of occupied habitat is done at the mitigation ratios set forth for the underlying sensitive vegetation and are shown in Table 1.
Management plans/directives must include: enhancement of known, historical and potential burrowing owl habitat;	The area to be enhanced/restored has been established as occupied habitat through several observations of a single burrowing owl and a potential active burrow during breeding season protocol surveys within the last three years. This Plan details how the habitat will be preserved and enhanced to support burrowing owl in the future, including the installation of an artificial burrowing owl cluster in suitable habitat away from park operations.
management for ground squirrels (the primary excavator of burrowing owl burrows).	Ground squirrels are present within the mitigation site in high quantities. Ground squirrel populations will be documented during annual assessment to ensure that there is not any drastic change in population.

	Table 4			
Area Specific Management Directives				
Area Specific Management Directives				
of the MSCP Subarea Plan	Proposed Action of Mitigation Plan			
Enhancement measures may include	Three artificial burrows are planned for installation per this Plan.			
creation of artificial burrows and	Enhancement of disturbed maritime succulent scrub, enhancement			
vegetation management to enhance	of existing maritime succulent scrub, and species-specific restoration			
foraging habitat.	(for burrowing owl) of disturbed habitat to maritime succulent scrub are outlined in this Plan to enhance foraging habitat.			
Management plans must also include: monitoring of burrowing owl nest sites to determine use and nesting success;	A single burrowing owl was observed on-site during the breeding season protocol surveys completed in support of the biological technical report. No pairs or nesting was observed. However, this Plan requires monitoring for burrowing owl activity including nesting.			
predator control;	It has been recommended in the biological technical report that tall structures installed within the park (light poles, etc.) feature roosting deterrents so that new perching areas are not created for predators.			
establishing a 300 foot-wide impact	Passive methodologies will be employed to relocate any burrowing			
avoidance area (within the preserve)	owl, if present, using a combination of burrow exclusion and creation			
around occupied burrows.	of artificial burrows within the adjacent land preserved for			
	burrowing owl mitigation. Proposed artificial burrow sites are			
	planned for installation and will be located 300 feet or more from the			
	project boundary.			

The project would also result in impacts to 13.55 acres of burrowing owl occupied habitat. During surveys conducted in accordance with California Department of Fish and Wildlife (CDFW) breeding season survey guidelines (CDFW 2012), three burrowing owl observations occurred on separate occasions between March and April 2017 (these observations may represent the same individual). Based on the data, it is expected that at least one burrowing owl may utilize the site for wintering or transient stopovers during the wintering/non-breeding season (RECON 2017). The habitat mapped as suitable/occupied for the species is composed of open, low-growing maritime succulent scrub with patches of bare ground. Mitigation for these impacts would include installation of a cluster of three artificial burrows to provide suitable habitat for at least one pair of western burrowing owl, restoration and enhancement of 14.12 acres of open maritime succulent scrub habitat, and a five-year maintenance and monitoring program.

Lastly, there would be impacts to up to 25 beach goldenaster individuals and mitigation is required to reduce these impacts to less than significant. Impacts to beach goldenaster would be mitigated through on-site restoration. Only one individual was relocated during two site visits in spring 2019. A pre-construction survey will be conducted prior to project implementation which may result in a revision to the number of individuals mitigated.

Per the City MSCP Subarea Plan Appendix A, this Plan includes enhancement of known, historical, and potential burrowing owl habitat; management for ground squirrels; enhancement through artificial burrow installation and vegetation management; monitoring of burrowing owl use of the site during breeding and non-breeding seasons; and an implementation and maintenance plan designed to prevent predation of burrowing owls.

## 2.0 Existing Conditions

This section describes the existing physical and biological conditions of the areas within the proposed mitigation site and surrounding area. This includes a summary of land use, topographical features, soils, and hydrological features observed during biological surveys conducted between June 13, 2016, and August 7, 2017.

### 2.1 Physical Characteristics

### 2.1.1 Existing Land Use

The proposed mitigation site consists of undeveloped City land, with residential development approximately 500 feet to the northwest and County of San Diego (County) open space preserve to the east. The project footprint is west of the mitigation site. The mitigation site currently consists of maritime succulent scrub, disturbed maritime succulent scrub, and disturbed land (Figure 5). A large portion of the vegetation within the mitigation site has been subjected to recent and historic disturbance and unauthorized activity (e.g., off-highway vehicle use, pedestrian traffic, transient camps, trash dumping, and radio-controlled car running and course building).

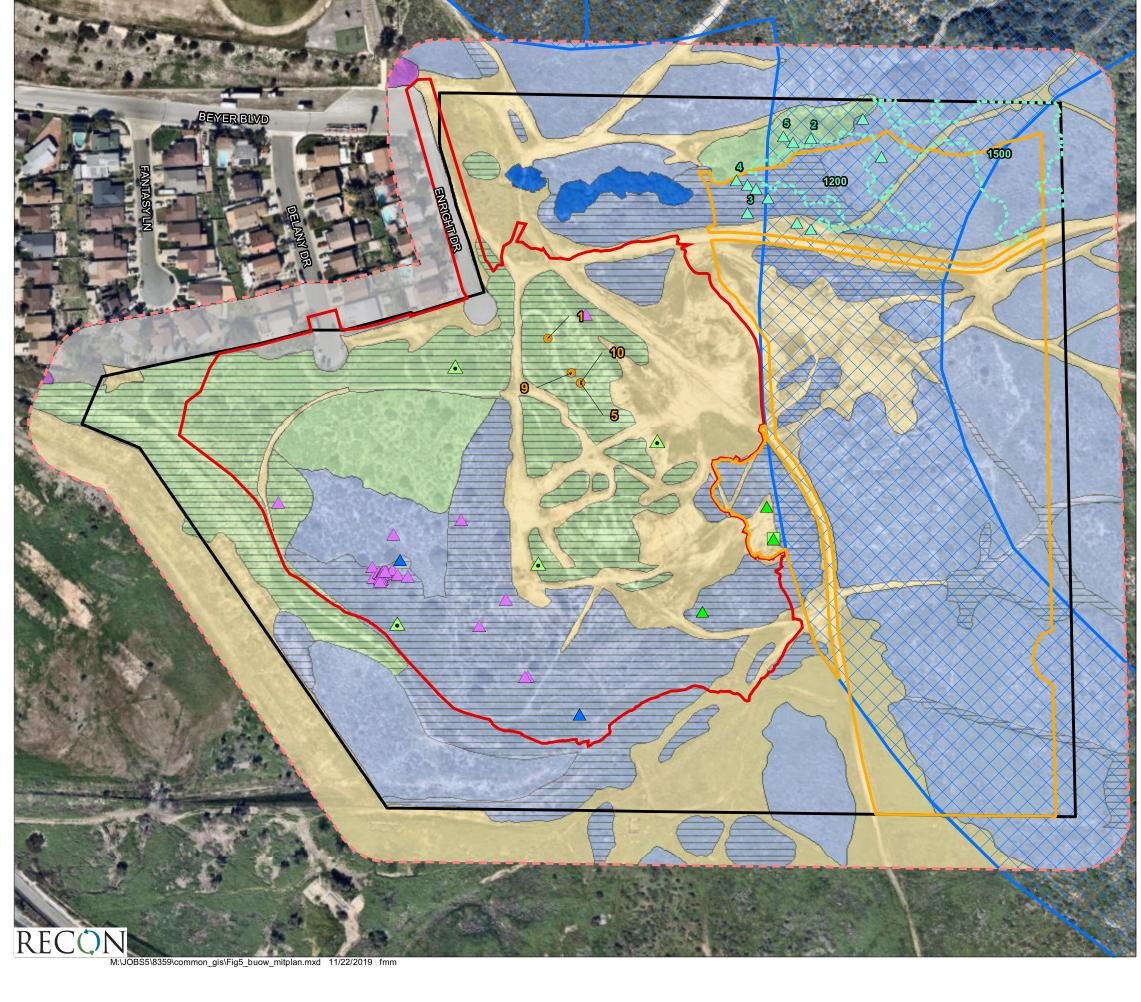
### 2.1.2 Topography and Soils

The mitigation site is characterized by north-, south-, and west-facing slopes with numerous wide, exposed terraces.

Two soil types occur within the mitigation site: Olivenhain cobbly loam, 9 to 30 percent slopes (ohE), in the south and Olivenhain cobbly loam, 30 to 50 percent slopes (ohF) in the north (Figure 6; U.S. Department of Agriculture 2017). Olivenhain cobbly loam soils formed in ancient cobbly and gravelly alluvium and are located on marine terraces and mesas. The topsoil is typically well-drained cobbly loam with a very cobbly clay subsoil. Low slopes tend to form mima mounds on the surface, whereas steeper areas are easy eroded and tend to form gullies and cut banks (Natural Resource Conservation Service 2015).

### 2.1.3 Hydrology

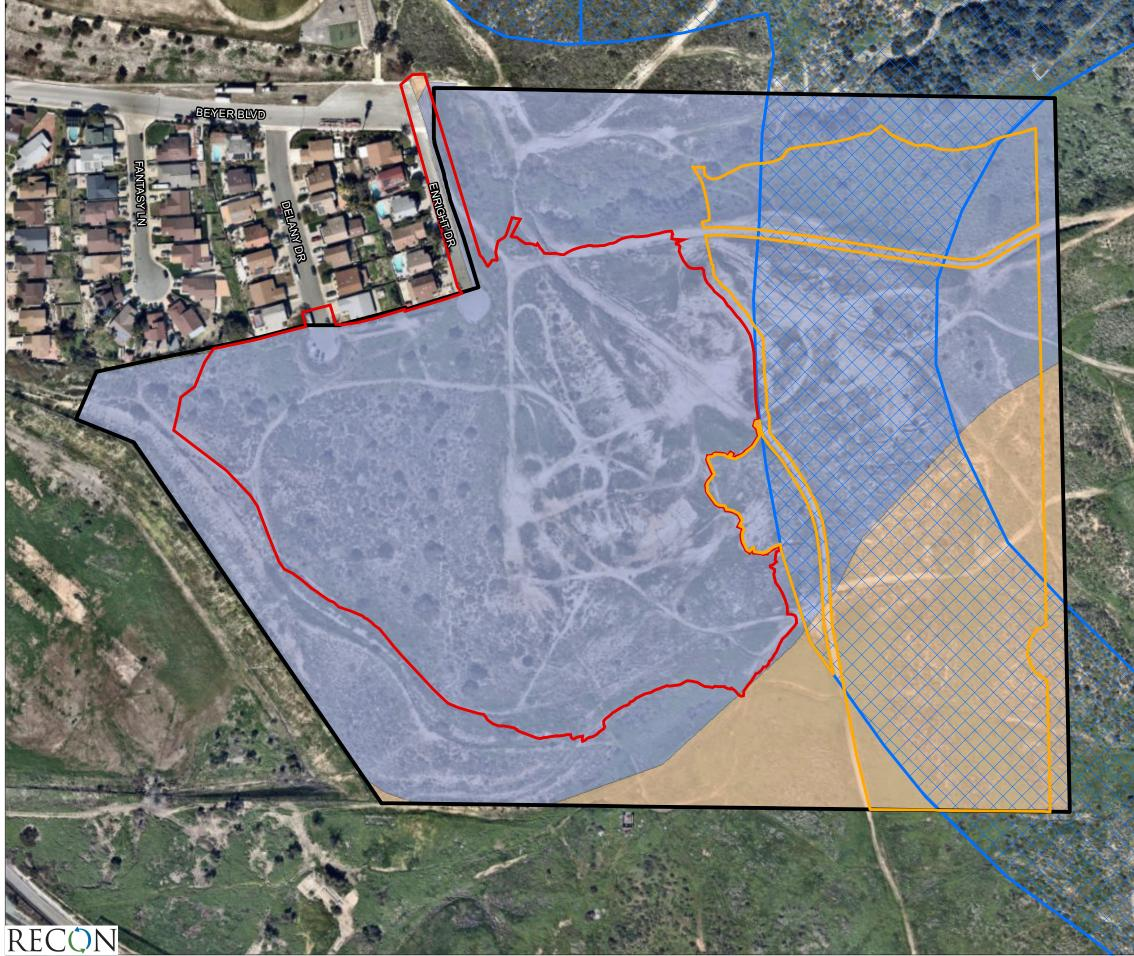
The mitigation site is located near the northern extent of the Tijuana River watershed. Moody Canyon, which contains an unnamed tributary of the Tijuana River, occurs just within the northern end of the mitigation site.



	Project Parcels Boundary
	Beyer Park Development Project
	Mitigation Site
	100-foot Survey Buffer
	City of San Diego MHPA
Vege	tation Communities/Land Cover Types
	Mule Fat Scrub
	Maritime Succulent Scrub
	Disturbed Maritime Succulent Scrub
	Disturbed Diegan Coastal Sage Scrub
	Diegan Coastal Sage Scrub
	Disturbed Land
	Ornamental
	Urban/Developed
Burr	owing Owl Observation
	Burrowing Owl with Active Burrow Observation
	Burrowing Owl Observation
	Potentially Suitable Burrow
MSC	P Covered Species
$\triangle$	Otay tarplant
Not N	ISCP Covered Species
•	Beach Goldenaster
Plant	ts Recommended for Salvage
$\land$	Fish-hook Cactus
	San Diego Barrel Cactus



FIGURE 5 Existing Biological Resources





Project Parcels Boundary Beyer Park Development Project Mitigation Site City of San Diego MHPA

#### Soil Classification

Olivenhain cobbly loam, 9-30 % slopes Olivenhain cobbly loam, 30-50 % slopes



### FIGURE 6 Project Location on Soils Map

### 2.2 Biological Conditions

There are three vegetation communities within the 14.12-acre mitigation site: maritime succulent scrub (8.30 acres), disturbed maritime succulent scrub (2.13 acres), and disturbed land (3.70 acres; see Figure 5).

Maritime succulent scrub is the dominant existing vegetation community within the mitigation site and is comprised of an open density of low growing shrubs. The maritime succulent scrub is dominated by San Diego bur-sage (*Ambrosia chenopodifolia*), jojoba (*Simmondsia chinensis*), cliff spurge (*Euphorbia misera*), coast prickly pear (*Opuntia littoralis*), California buckwheat (*Eriogonum fasciculatum*), San Diego viguiera (*Bahiopsis laciniata*), and California sagebrush (*Artemisia californica*). Otay tarplant (*Deinandra conjugens*) also occurs in the maritime succulent scrub found within the northern portion of the site. The species composition and general cover parameters in these undisturbed habitat areas was used as a guide in developing the restoration program throughout the mitigation site.

The disturbed maritime succulent scrub occurs throughout the mitigation site in areas that have been subjected to human-caused disturbance and non-native plant species invasion. The species composition is similar to the undisturbed stands of maritime succulent scrub. However, the overall vegetation density and height are lower, and there is a greater occurrence of non-native plant species including black mustard (*Brassica nigra*) and non-native grasses.

Disturbed land within the mitigation site consists of a complex of dirt roads and unauthorized pedestrian and off-road vehicle trails traversing the site, as well as a series of open areas characterized by exotic vegetation. The vegetated portions of disturbed land are dominated primarily by garland daisy (*Glebionis coronaria*) and Russian thistle (*Salsola tragus*), with scattered non-native grasses. The disturbed areas of the site also support evidence of fossorial mammal burrows.

### 2.3 Rationale for Expecting Success

### 2.3.1 Restoration Goals

The goals for this mitigation project are to restore, enhance, and maintain maritime succulent scrub habitat that is suitable for burrowing owl, beach goldenaster, and Otay tarplant (although mitigation for Otay tarplant is not a requirement of this project) (Photographs 1 through 5). Currently degraded areas will be improved through restoration to native maritime succulent scrub habitat suitable for burrowing owl foraging and nesting and beach goldenaster. Areas that currently support suitable burrowing owl habitat and Otay tarplant will be maintained to continue to support those species.



Existing On-site Low-growing, Open Maritime Succulent Scrub Habitat to be Enhanced as Suitable Burrowing Owl Habitat, Central Portion of the Mitigation Site, Facing West, May 2019



Existing On-site Disturbed Maritime Succulent Scrub Habitat to be Enhanced to Suitable Burrowing Owl Habitat, Central Portion of the Site Facing South, May 2019



PHOTOGRAPH 3 Trail Planned for Closure, Northern Portion of the Mitigation Site, Facing East, May 2019



PHOTOGRAPH 4 Proposed Burrowing Owl Burrow Location, Facing Northeast, May 2019





PHOTOGRAPH 5 Proposed Beach Goldenaster Mitigation Location, Facing Southeast, May 2019



The restoration activities aim to restore and enhance maritime succulent scrub habitat as one contiguous patch of suitable wildlife habitat that is adjacent to additional habitat on County preserved land. Currently the site supports areas suitable for burrowing owl, including low-growing shrubs and open ground, and evidence of ground squirrel activity. The methods described in this Plan are intended to further enhance these areas and restore additional areas to maritime succulent scrub habitat that is suitable as western burrowing owl habitat.

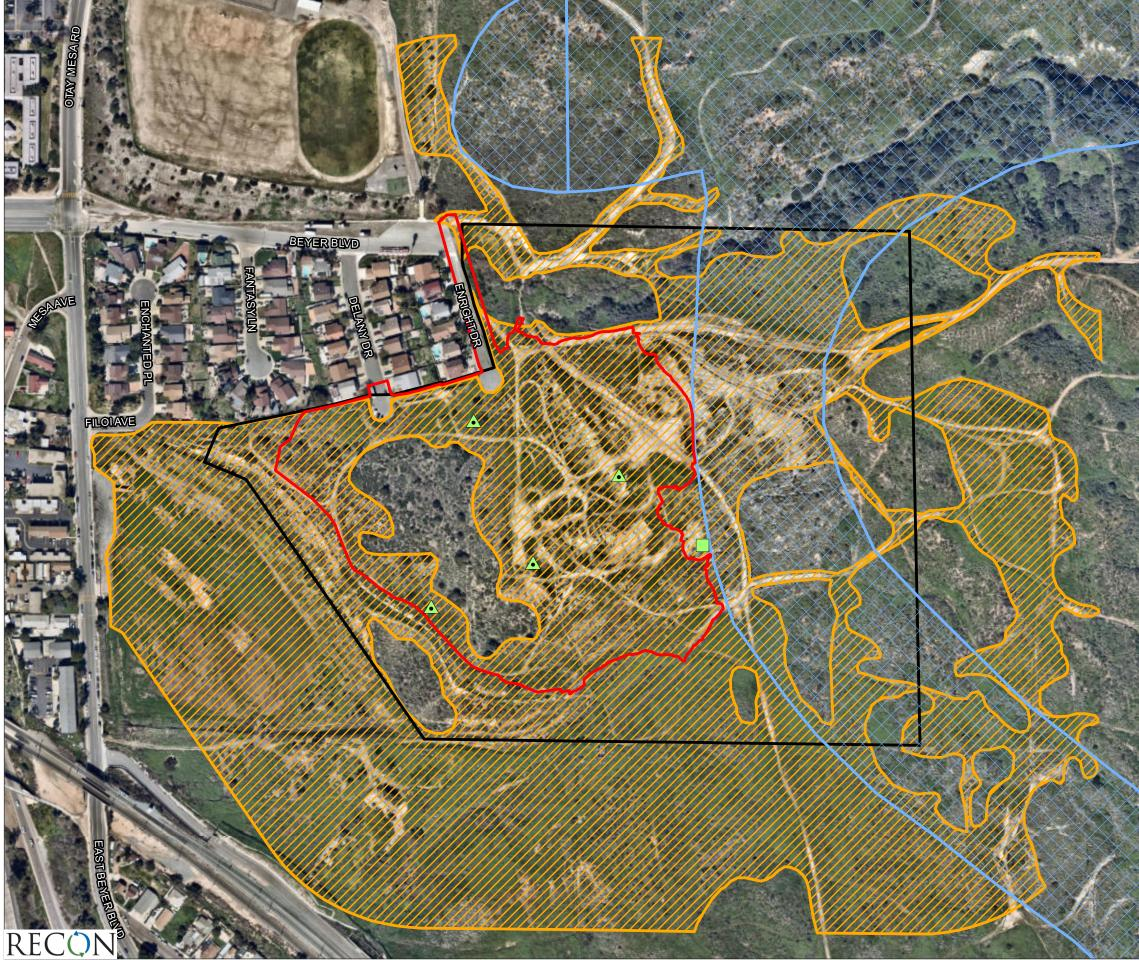
#### 2.3.2 Restoration Site Suitability

The proposed location of the mitigation site is immediately east of the project development site, dominated by existing maritime succulent scrub habitat, and within the area where western burrowing owls and burrows were observed during focused surveys and suitable habitat was mapped during the burrowing owl habitat assessment (Figure 7; RECON 2017). The beach goldenaster-designated restoration area was chosen based on the sandy, erodible soils found in this area, which are appropriate for beach goldenaster growth and establishment. The existing maritime succulent scrub habitat within the mitigation site is fragmented and contains evidence of anthropogenic impacts, through the presence of unauthorized trails used by pedestrians and vehicles. The restoration activities described in this Plan will remove the fragmentation and effects of the anthropogenic impacts to create one contiguous patch of maritime succulent scrub that is suitable for burrowing owl foraging and nesting. In addition, it is anticipated that restoration of the disturbed lands to native habitat and enhancement of the disturbed maritime succulent scrub will reduce the extent of non-native invasive plants and will increase the habitat quality of this vegetation community.

The proposed mitigation site is considered suitable maritime succulent scrub, burrowing owl, and beach goldenaster restoration; factors that support this assessment include:

- 1) located on City-owned lands within and adjacent to the MHPA;
- 2) current use of site by fossorial mammals;
- 3) adequate site access;
- 4) proximity to water source;
- 5) proximity to existing habitat east of the site with similar soils and topography;
- 6) presence of adjacent native scrub habitat;
- 7) avoidance of utility easements; and
- 8) outside any brush management zone.

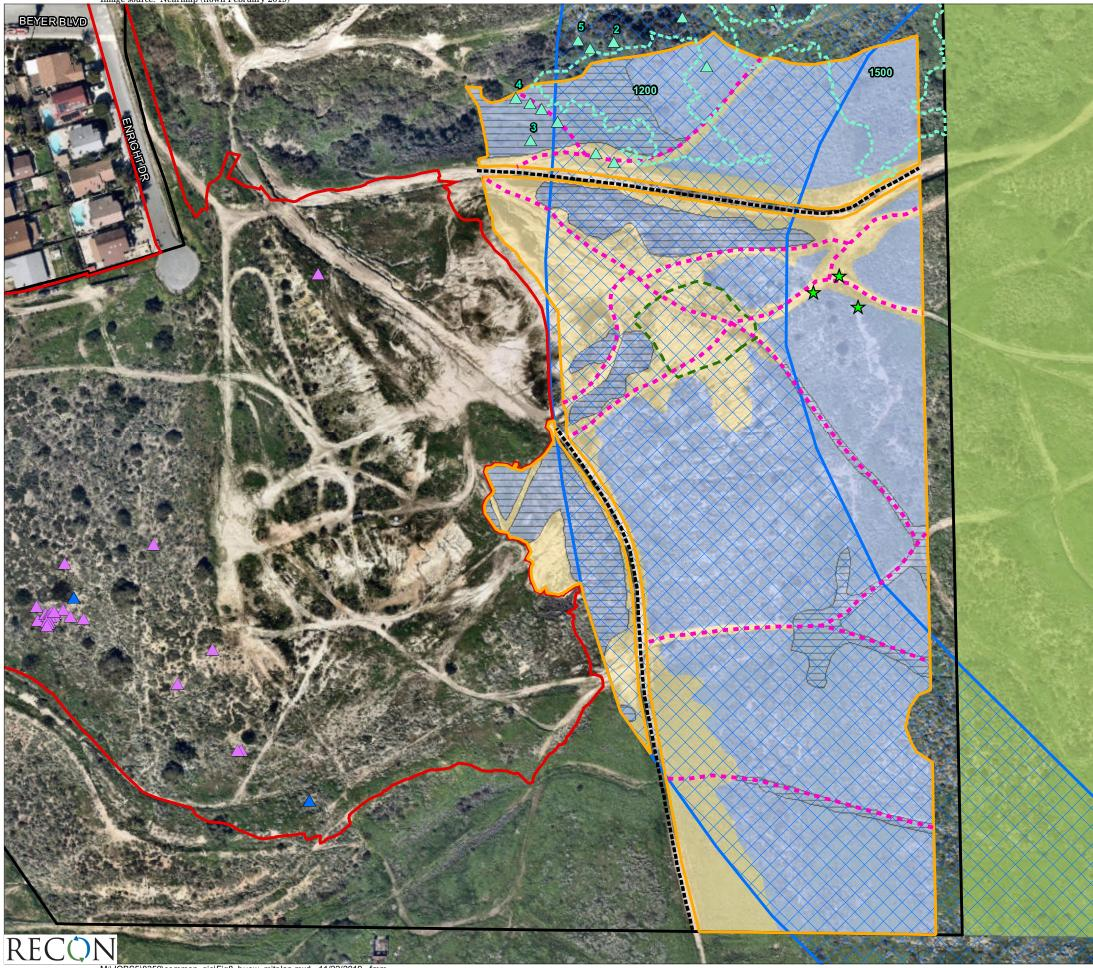
Existing utility access roads occur near the proposed mitigation site (Figure 8); these roads will facilitate both short- and long-term maintenance access for restoration activities while their location is also far enough away from proposed owl burrow locations that the occasional vehicular traffic will not pose a risk to owls or wildlife. Once restored, long-term maintenance and management of the site will be executed by the City's Parks and Recreation Department as part of their Open Space management program. No utility easements are present within the mitigation site (mitigation credit is not allowed within any easements) and potential future development in adjacent areas was taken into consideration when identifying the mitigation site.



Project Parcels Boundary Project Impact Area City of San Diego MHPA Western Burrowing Owl Suitable Habitat Burrowing Owl with Active Burrow Observation Potentially Suitable Burrow



FIGURE 7 Project Location and Suitable Burrowing Owl Habitat



M:\JOBS5\8359\common\_gis\Fig8\_buow\_mitplan.mxd 11/22/2019 fmm



Mitigation Site

Project Parcels Boundary

Beyer Park Development Project

City of San Diego MHPA

**County Preserve** 

#### **Sensitive Plant Species Observations**

🛆 🛛 Otay tarplant

#### **Plants Recommended for Salvage**

▲ Fish-hook Cactus

▲ San Diego Barrel Cactus

#### **Mitigation Design**

#### Enhancement

Existing Maritime Succulent Scrub Habitat

Existing Disturbed Maritime Succulent Scrub Habitat \_\_\_\_\_

#### **Restoration**

Existing Disturbed Land

#### **Mitigation Details**

- ----- Trails to Remain Open
- **••••** Trails to be Closed
- Proposed Artificial Owl Burrow Locations
   Proposed Beach Goldenaster Mitigation Location



FIGURE 8 Proposed Mitigation Design

#### 2.3.3 Restoration Viability

The viability of the proposed mitigation was assessed during the preparation of this Plan per the City's Land Development Code – Biology Guidelines (City of San Diego 2018a). The assessment included consideration of the site's connectivity to larger planned open space, the surrounding land uses, and sensitivity of maritime succulent scrub, western burrowing owl, and beach goldenaster to change. While the Beyer Park development will occur to the west of the mitigation site, land uses to the north, south, and east are largely planned as open space per the City's MHPA and County of San Diego preserve area (see Figure 4). The location of the restoration and enhancement adjacent to the larger open space preserve will reduce fragmentation of this sensitive vegetation community and increase viability and longevity of the habitat quality.

In preparing this Plan, the most current resources were utilized to develop a viable approach to mitigation for potential impacts to western burrowing owl. The San Diego Zoo Institute for Conservation Research (SDZ ICR) is a global leader in extinction research and their Recovery Ecology team works closely with local partners to help land managers protect western burrowing owl. Information regarding SDZ ICR's research can be found in their 2018 Project Report for burrowing owls (SDZ ICR 2018). The San Diego Natural History Museum's (SDNHM) research division, the Biodiversity Research Center of the Californias, is a leader in natural sciences for the scientific study of natural history, biological diversity, and evolution within southern California. Mr. Kevin Clark serves as the SDNHM's Director of Bioservices and has worked with burrowing owls conducting surveys and preparing management and mitigation plans for over 20 years.

The County of San Diego preserve area located immediately east of the mitigation site provides wildlife connectivity to the mitigation site and further suitable habitat for burrowing owls (Kevin Clark, pers. comm., May 15 and 29, 2019). Beyer Park will be located to the west; however, the proposed owl burrows were intentionally positioned towards the eastern side of the mitigation site, away from Beyer Park. Proposed burrow locations will provide a natural viewpoint for burrowing owls to observe foraging habitat within and adjacent to the mitigation site while the view of Beyer Park will be obstructed by natural topography. Burrow locations are located within or adjacent to disturbed land to avoid impacts to existing native vegetation during mound creation.

The design of Beyer Park includes several modifications to preserve the adjacent mitigation site as suitable for burrowing owl. Modifications include a single row of tall shrubs along the park's eastern perimeter to obstruct view of the park by owls and the installation of perch exclusion devices on light posts.

Burrowing owl site fidelity was considered when assessing sensitivity of burrowing owls to change. The mitigation site includes the one active owl burrow previously observed and is within 1,000 feet of the potentially suitable burrows that were observed during focused surveys and the burrowing owl habitat assessment (RECON 2017). Burrowing owls that may return to the area can readily locate the mitigation site due to its proximity to the impacted active and potential burrows. The pre-existing land use of the impact area and

mitigation site included burrowing owl foraging with no documentation of breeding. The mitigation site was designed to encourage additional use of the site for winter foraging and breeding with the inclusion of artificial owl burrows.

The artificial owl burrows recommended for installation are based on the most recent plans created by the SDZ ICR (2017). The placement of the artificial burrows within the mitigation site was determined based on the recommendations included in the SDZ ICR's Burrowing Owl Conservation and Management Plan for San Diego County (SDZ ICR 2017) and through on-site consultation with Mr. Clark of the SDNHM. Proposed artificial burrow locations are based on their location away from large populations of coast cholla (*Cylindropuntia prolifera*), which have been known to be used by wood rats to exclude owls from burrows, and from the proposed park to avoid inadvertent harassment of owls by park use.

## 2.4 **Responsible Parties**

### 2.4.1 Project Proponent and Financial Responsibility

The project proponent (City Public Works Department [PWD]) will be responsible for retaining (1) a qualified Restoration Specialist with over five years of experience monitoring habitat restoration to oversee the entire installation and monitoring of the mitigation program in coordination with City Development Services Department (DSD) staff and (2) a qualified installation/maintenance contractor with expertise in restoration of native habitat and artificial owl burrow installation and maintenance. Contact information for the City's PWD Project Manager is provided below:

Contact:	Ms. Maya Mazon
	City of San Diego
	Public Works Department
	525 B Street, Suite 750
	San Diego, CA 92101
	Office: 619-533-4620

The City PWD will be responsible for financing the installation, five-year maintenance program, and biological monitor of the proposed mitigation described in this Plan.

### 2.4.2 Responsible Agencies

The City DSD will be responsible for issuing any necessary permits and reviewing and approving this Plan.

Contact: Mr. Mark Brunette City of San Diego Development Services Department 1222 First Avenue, MS 301 San Diego, CA 92101-4101 Office: 858-654-4237 Due to the location of the mitigation site on City-owned preserve lands, the City's Parks and Recreation Department will be responsible for overseeing the establishment and development of habitat during the five-year maintenance and monitoring period and beyond. The primary avenue for the City's participation is through the permitting process; reviewing and commenting on this Plan, the construction documents, and subsequent annual reports; and inspecting and commenting on significant milestones involved in the implementation of this Plan.

Contact: Ms. Gina Washington City of San Diego Parks and Recreation Department Office: 858-538-8066 gwashington@sandiego.gov

#### 2.4.3 Restoration Specialist

Overall supervision of the installation and maintenance of this restoration effort will be the responsibility of a Restoration Specialist with at least five years of maritime succulent scrub restoration and artificial burrowing owl burrow installation. The Restoration Specialist will oversee the efforts of the installation/maintenance contractor for the life of the restoration. Specifically, the Restoration Specialist will educate all participants about restoration goals and requirements; inspect plant material; directly oversee planting, seeding, weeding, installation of artificial owl burrows, and other maintenance activities; and other maintenance activities; and conduct regular monitoring as well as annual assessments of the restoration effort. The Restoration Specialist will provide the PWD Project Manager and contractor with a written monitoring memo, including a list of items in need of attention. The Restoration Specialist will prepare and submit required reports annually.

#### 2.4.4 Installation/Maintenance Contractor

The City PWD Project Manager will hire a qualified restoration contractor, i.e., artificial burrowing owl burrow installation, sensitive plant species restoration, and native and nonnative plant identification. The contractor will be a firm holding a valid C-27 Landscape Contracting License from the State of California, a valid Pest Control Business License, and a Qualified Applicator Certificate or Qualified Applicator License, with Category B, that will allow them to perform the required work for this restoration effort. The PWD Project Manager may change contractors at their discretion.

During the installation, the contractor will be responsible for initial weed control/dethatching, irrigation installation (if applicable), implementation of grow/kill cycles, mound creation, artificial burrow installation, barrier installation, and planting and seeding, as well as maintenance of the restoration site during the 120-day Plant Establishment Period (PEP) and five-year maintenance period.

Following installation, the contractor will submit marked up as-builts for all activities that occurred during implementation to the PWD Project Manager. The contractor will be held responsible for meeting the success criteria specified for the PEP until formal sign-off of the PEP has been obtained from the Restoration Specialist, PWD Project Manager, and City DSD staff.

Following formal sign-off of the PEP, the contractor will maintain the restoration areas for five years. During this period, the contractor will service the entire mitigation site according to the maintenance schedule (Section 4.0, below). Service will include, but not be limited to, weed control, irrigation maintenance, trash removal, watering, dead plant replacement, re-seeding, and pest and disease management. All activities conducted will be seasonally appropriate and approved by the Restoration Specialist and PWD Project Manager. The contractor will meet with the Restoration Specialist and PWD Project Manager at the site when requested and will perform all checklist items in a timely manner as directed.

### 2.4.5 Burrowing Owl Biologist

A qualified biologist with experience monitoring and surveying for burrowing owls will be required if work occurs during burrowing owl breeding season (February 1–August 31). The biologist will determine if burrowing owls are present and, if present, will work with restoration crews to direct work in a manner that avoids impacts to burrowing owls.

### 2.4.6 Native Plant Nursery

Seed collection and bulking, plant salvage and storage, and container plant propagation will be conducted by a nursery that specializes in native plants and contract seed collection and growing. The nursery will be responsible for providing brief updates on the progress of plant salvage, seed collection, and bulking activities to the Restoration Specialist and City PWD Biologist.

## 3.0 Implementation Plan

This section describes the design of the proposed mitigation and how it will be implemented. Implementation of the mitigation efforts would be conducted under the direction of the qualified habitat Restoration Specialist with close coordination with the City PWD Biologist and shall adhere to appropriate standards stated in the current City's "Whitebook" edition (City of San Diego 2018b or updated, as relevant). Seed collection should commence at least two seasons prior to the initiation of project impacts. All other mitigation activities would commence the first summer-fall season prior to, or concurrently with, construction. Activities that take place during the burrowing owl breeding season (February 1–August 31) would require the presence of a burrowing owl monitor. The timing of artificial burrow installation and burrowing owl exclusion would be closely timed with construction activities, coordinated with the City, and will include the surveys outlined in the Biological Technical Report (RECON 2019). The proposed mitigation design is shown on Figure 8.

## 3.1 Preliminary Design and Engineering

Mitigation would occur adjacent to the project site within the City-owned parcel. Mitigation would consist of improvements to maritime succulent scrub habitat through restoration and enhancement efforts. Restoration will occur on approximately 3.70 acres of disturbed lands. Disturbed land will be restored to maritime succulent scrub suitable for burrowing owl foraging and nesting through weed maintenance, container plant installation, and seeding. Decompaction of disturbed areas that are currently unauthorized trails or roads will occur, as needed. Enhancement will occur for approximately 2.13 acres of disturbed maritime succulent scrub. Disturbed maritime succulent scrub will be enhanced to maritime succulent scrub through weed maintenance. It is not anticipated that installation of container plants and/or seed will be necessary for the disturbed maritime succulent scrub areas. Approximately 8.30 acres of existing maritime succulent scrub will be further enhanced through minor weed maintenance only. All areas should be maintained as suitable burrowing owl habitat throughout the five-year maintenance and monitoring period, as described in Section 4.0. A figure depicting the suitable habitat present adjacent to the project site can be found in Figure 7. Areas not mapped as suitable habitat will be enhanced to create foraging habitat for burrowing owl. A figure depicting the mitigation site boundaries, and the enhancement and restoration areas can be found in Figure 8.

To further enhance the mitigation area, artificial owl burrows will be installed, existing Otay tarplant populations will be preserved, and an area that supports beach goldenaster will be created (see Figure 8).

Within the mitigation site, a cluster of three artificial owl burrows would be constructed and installed to provide habitat to support one breeding pair of western burrowing owls using the most up-to-date research. The site would support 14.12 acres of suitable western burrowing owl/maritime succulent habitat restored through dethatching, weed maintenance, native plant installation and hand seeding, barrier construction, and continued maintenance and monitoring. Otay tarplant will be preserved by ensuring that the population will not be disturbed during enhancement and restoration activities. Beach goldenaster would be restored through seed collection, container plant installation, and seed bulking and dispersal. Implementation activities are described in Sections 3.3 and 3.4 and ongoing maintenance and monitoring activities are discussed in Section 4.0. For beach goldenaster, a pre-construction survey will be conducted to determine the number of individuals present at the time of the proposed project. Impacted beach goldenaster individuals will be mitigated in-kind through restoration. The results of this preconstruction survey may inform the number of beach goldenaster to planted.

If owl exclusion activities take place within burrowing owl breeding season (February 1 to August 31), additional precautions may be required and will be determined through discussion with the City PWD Biologist. Table 5 presents the order of occurrence for the

proposed restoration activities and the months in which they are to occur but does not denote frequency.

R	estor	ation	Imnler	Tabl nenta	le 5 tion Ac	etiviti	es Scł	nedule				
Order of Occurrence	Jan	Feb <sup>1</sup>	Mar <sup>1</sup>	Apr <sup>1</sup>	May <sup>1</sup>	Jun <sup>1</sup>	Jul <sup>1</sup>	Aug <sup>1</sup>	Sep	Oct	Nov	Dec
			Pre	e-Cons	tructio	n						
1. Plant Salvage	Х	Х	Х	Х	Х	Х	Х	Х	Х	Х	Х	Х
2. Beach Goldenaster								Х	х	х	х	
Seed Collection								Λ	л	л	л	
3. Beach Goldenaster									х	х	х	х
Bulking									Λ	л	Л	Λ
4. Mound Creation <sup>2</sup>									Х	Х		
5. Artificial Owl Burrow										х	х	
Installation <sup>2</sup>										л	л	
6. BUOW Exclusion/									х	х	х	
Passive Relocation <sup>2,3</sup>									А	л	Л	
7. Burrowing Owl		Х	x	x	Х	Х	Х	Х				
Relocation <sup>3</sup>		Λ	Λ	Λ								
			Sit	te Prep	aratio	1			•			
8. Barrier/Signage											Х	Х
9. Dethatching						Х	Х	Х				
10. Irrigation System									Х	х		
Installation <sup>3</sup>									А	л		
11. Grow/Kill Cycle	Х	Х	Х	Х	Х							
			•	Install	ation			•				
12. Plant Installation	Х	Х									Х	Х
13. Seeding	Х	Х										Х
<sup>1</sup> BUOW breeding season												
<sup>2</sup> Activities must occur pric	or to an	y grour	nd distu	rbance o	or vegeta	ation re	moval					
<sup>3</sup> If needed												

## **3.2 Pre-Construction Activities**

Required pre-construction activities include native plant salvage; beach goldenaster survey, seed collection, bulking, and plant propagation; mound creation; artificial owl burrow installation; trail decompaction; and burrowing owl exclusion. These activities would occur prior to the start of the construction of Beyer Park, in particular, mound creation and owl burrow installation must occur prior to construction to avoid potential significant impacts to burrowing owls. Restoration activities should occur in the order included in the following sections, although seasonal variability should be taken into consideration and the contractor's best professional judgment should be applied. Some activities may be conducted concurrently. The timing of all activities should be closely coordinated with the City PWD Biologist and Wildlife Agencies.

### 3.2.1 Native Plant Salvage

Native species indicative of maritime succulent scrub occurring within the impact area appropriate for salvage would be collected prior to construction activities (see Figure 5). Anticipated species to be salvaged include coast barrel cactus (*Ferocactus viridescens*) and fish-hook cactus (*Mammillaria dioica*). All plants would be salvaged from the ground using

hand tools to remove the plant and root ball and the same methods would be applied for both species. The plants would be bare rooted, root trimmed, and the plants stored under shade cloth for one to three weeks, depending on weather conditions and season, to allow roots to callus. This will prevent to and encourage protective callus development on freshly exposed surfaces. Once the roots have callused, the barrel cactus and fish-hook cactus would be transplanted either within the mitigation site or into containers to be cared for at a local native plant nursery until the mitigation site is ready for plant installation. If plants require care for longer than six months, the nursery would provide quarterly (every three months) progress updates with photos to document plant health. Brief updates would be provided to the Restoration Specialist and City PWD Biologist.

### 3.2.2 Beach Goldenaster Seed Collection and Propagation

Beach goldenaster seed would be collected from the existing plant populations found within the impact area once the plants have set seed, likely between August and November but may vary based on seasonal weather patterns. Collected seed would be taken to an approved native plant nursery, rough cleaned, and stored until the fall. In the fall, when temperatures cool and conditions begin to favor native perennial plant germination, the seed would be sown into flats to germinate over the winter for container plant propagation and seed bulking. Individuals would be properly cared for through flowering and seed set and seed would be collected and rough cleaned. The bulking process would continue until adequate seed quantities are obtained to meet the project requirements, which may require several seasons (at least two) of bulking. In addition, 30 beach goldenaster container plants would be produced for installation within the mitigation site. The nursery would provide quarterly (every 3 months) progress updates with photos to document progress of the bulking activities to the Restoration Specialist and City PWD biologist.

#### 3.2.3 Barriers

Concurrent with mound creation, temporary barriers will be installed at all unauthorized access point into the mitigation site to prevent unauthorized trespassing by people and vehicles. Barriers will not be installed at locations that will prohibit entrance into the site by maintenance or water trucks for the purposes of maintaining the mitigation site. Particular attention will be given to prohibit entrance into the site from the east and south by off-road vehicles. It is recommended that physical barriers (such as k-rails, orange environmental fencing, rocks, etc.) be installed if their removal at the end of the mitigation would not cause damage to native vegetation or owl burrows, as directed by the City PWD Biologist. Once grading is complete, signs would be installed to provide notice that the area is an ecological preserve, notify that trespassing is prohibited, and cite penalties for trespass violation including liability for repair of any damage to soil or biological resources within the barrier. Signs in both Spanish and English will be mounted at approximately 200-foot intervals around the mitigation site on metal t-posts or similar.

The mitigation site will be permanently fenced with three wire cable fencing or equivalent along the perimeter of the mitigation site. Vegetation will be strategically placed along the trails and at other strategic locations, to prevent unauthorized entry and to minimize vandalism. Protection of the mitigation site from human disturbance is essential for success. Of particular importance is protection of the mitigation site from pedestrians and off-road vehicles. Any permanent fencing would be installed in consultation with the City.

### 3.2.4 Mound Creation

Mound creation at the site would be implemented to create suitable topography for owl burrows. Mounds would be approximately 3 feet high to allow space for the burrow installation and to provide the owls a higher elevation relative to the surroundings for perching.

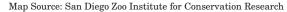
The mound creation would be conducted under the direction of the Restoration Specialist. Care would be taken during grading to avoid impacts to existing native plants. Areas that are to remain unaffected by mound creation activities would be marked prior to implementation. Grading and creation of the mounds would be done in a manner that removes or erases unauthorized trails and soil work will be done strategically to help visibly blend the unauthorized trails within the mitigation site in the approximate locations shown on Figure 8. The grading would be implemented using a small bulldozer. The equipment operator would also be experienced in habitat restoration work. The appropriate BMPs will be installed per the standards included in the current City's "Whitebook", as needed.

### 3.2.5 Trail Decompaction

Concurrent with mound creation, trails to be closed will be decompacted, as needed. Areas where soil has become compacted from off-road-vehicle activity that may inhibit the planting and establishment of container plants will be targeted for decompaction. Trail decompaction would be conducted under the direction of the qualified restoration specialist. Trail decompaction activities will be conducted in a manner that does not result in impacts to adjacent native vegetation or soil crusts. Trail decompaction will be accomplished using a small bulldozer with ripping tines, or similar. The appropriate BMPs will be installed per the standards included in the current City's "Whitebook", as needed.

#### 3.2.6 Owl Burrow Installation

Artificial owl burrows would be installed within the created mounds in the approximate locations shown on Figure 8. Burrows would be built and installed per the drawings shown in Figure 9. Figure 9 includes the artificial burrowing owl burrow design developed and modified by the SDZ ICR (SDZ ICR 2018). The artificial owl burrows would be constructed with wood boxes and plastic corrugated pipe and installed within the created mounds. Owl burrows would be installed per Figure 9 and in a manner that supports western burrowing owl use of the mounds, including but not limited to installing burrow entrances in appropriate locations for owl perching and installing entrances at angles that preclude rain runoff from entering burrows.



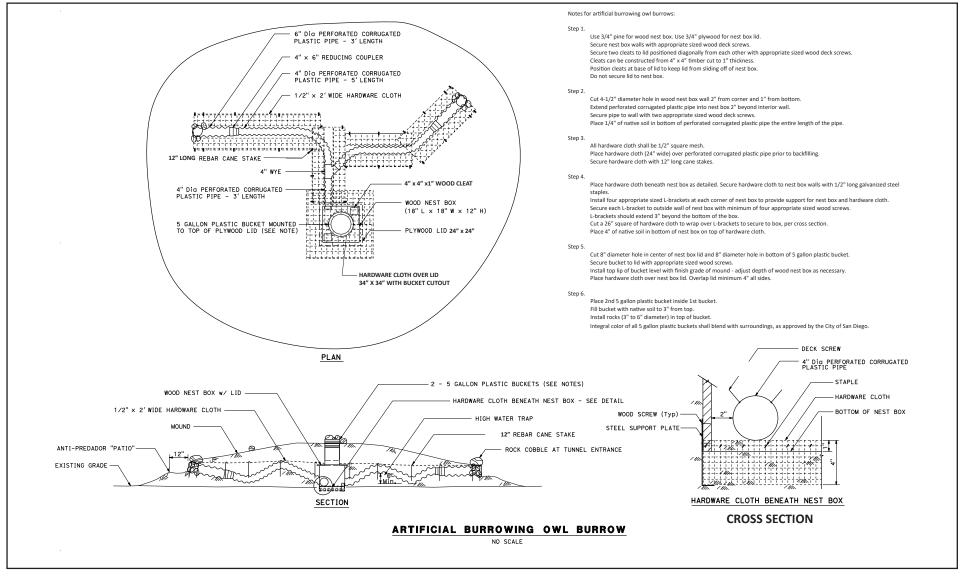


FIGURE 9 Artificial Burrowing Owl Burrow Plan

### 3.2.7 Burrowing Owl Exclusion

If burrowing owls are found on the site during the pre-construction surveys, any potentially impacted burrowing owl individuals must be relocated out of the impact area using passive or active methodologies approved by the Wildlife Agencies. Burrow exclusion is a method of passive relocation that precludes owls from re-entering burrows that they have exited. The method outlined below includes an approach recommended by the SDZ ICR and requires installing one-way doors at all burrow entrances to evict owls from burrows that may be impacted during construction and encourage them to move into the nearby artificial burrows. Burrowing owl exclusion would take place after the installation of the artificial burrows and outside of burrowing owl breeding season (February 1 to August 31). The following guidelines conform to the Staff Report on Burrowing Owl Mitigation (CDFW 2012).

Prior to exclusion, all potential burrows would be scoped and exclusionary, one-way doors installed. Exclusion should take place during the early morning or late afternoon hours when owls are typically active outside of their burrows. Exclusionary doors would be left in place for three or more days and burrows should be scope twice daily during the early morning or late afternoon hours after exclusionary door installation to ensure that owls have vacated the burrows. Once it has been determined through scoping and monitoring that owls are no longer occupying the burrow, the burrow would be collapsed using heavy equipment or hand tools.

For this mitigation project, it is anticipated that active burrowing owl relocation will not be required if project activities are timed appropriately. If active burrowing owl relocation is required, these activities will be determined through discussion with the City PWD Biologist.

## **3.3 Site Preparation Activities**

Required site preparation activities include barrier installation, weed dethatching, irrigation system installation, and a grow-kill cycle. Site preparation activities would occur prior to or concurrent with the start of the construction of Beyer Park. Site preparation activities should occur in order listed in the following sections, although seasonal variability should be taken into consideration, the contractor's best professional judgment should be applied, and some activities may be conducted concurrently.

### 3.3.1 Dethatching

Prior to mound creation and outside of the burrowing owl breeding season (February 1 through August 30), crews familiar with native and non-native plants would remove the accumulated weedy thatch throughout the site using line trimmers and rakes.

Areas of black mustard and garland daisy within the restoration and enhancement areas, in particular, would be targeted for dethatching as these areas inhibit owl activity due to the tall structure of these species. Cut material would be raked into piles, removed from the site, and taken to a landfill or put into a green waste dumpster for disposal. Removal of the thatch aides in creating space for mounds, preparing the site for container plant installation and hand seeding, and reducing future weed growth that may inhibit use of the site by burrowing owls.

#### 3.3.2 Irrigation System Installation

A temporary aboveground irrigation system will be installed within areas planned to receive container plants in the disturbed maritime succulent scrub (enhancement areas/ trail closure areas) and disturbed areas (restoration areas) at the restoration contractor's discretion and with the approval of the City PWD Biologist. The irrigation system would be field fit to ensure adequate irrigation coverage to all installed container plants. In particular, the beach goldenaster mitigation area will be on a separate station to allow for this area to be irrigated at the specific duration and frequency as required to maintain the species without impacting the establishment of other vegetation as these plants may require longer periods of dry-out between watering events compared to other planted species. If a point of connection to a reliable water source is not available at the time of mitigation implementation, a water truck will be utilized to provide supplemental irrigation to container plants.

### 3.3.3 Grow-Kill Cycle

After installation of the irrigation system, the stations located within the disturbed areas would run for a period of approximately 30 days. At the end of the 30-day period, all weeds would be sprayed with the appropriate herbicide. Weeds would continue to be treated with herbicide every two weeks until weed germination is no longer observed to ensure adequate suppression of the weed seed bank. This process typically requires three rounds of herbicide treatment.

If an irrigation system is not installed and there is time available within the project schedule, a grow-kill cycle would be performed through one rain season. Weeds would be allowed to germinate from natural rainfall and killed once they reach the appropriate size (less than 6 inches in height and/or prior to setting seed) for herbicide treatment (City of San Diego 2018b). Supplemental water would not be applied. All weeds would be treated before flowering and setting seed.

## 3.4 Installation Activities

Required installation activities include maritime succulent scrub and beach goldenaster plant and seed installation. Installation activities would occur after site preparation activities are complete, although seasonal variability should be taken into consideration, the contractor's best professional judgment should be applied, and some activities may be conducted concurrently. Planting and seeding will occur in areas shown on Figure 8 as disturbed maritime succulent scrub, disturbed land, trails to be closed, and the beach goldenaster mitigation location.

### 3.4.1 Plant and Seed Installation

The maritime succulent scrub habitat would be planted after the installation of the owl burrows and after the first significant rain of the rain season. See Table 5 for the seeding and planting schedule. The mitigation site currently supports maritime succulent scrub, disturbed maritime succulent scrub, and disturbed habitats. Plant and seed installation will occur within the disturbed habitat areas, including within trails to closed. The restoration of native plant communities at the site would be based on a principle of re-establishing suitable soil conditions (i.e., mycorrhizal fungi); reintroduction of native shrub and herbaceous species; and native seed banks suitable for western burrowing owl foraging habitat.

Approximately 3.69 acres would be restored from disturbed habitat to maritime succulent scrub suitable for burrowing owl foraging through container plant installation and seeding.

The 2.13 acres of disturbed maritime succulent scrub and 8.30 acres of maritime succulent scrub to be enhanced on-site should not require container plant or seed installation but will be further enhanced by minor weed maintenance. All areas should be maintained as suitable burrowing owl habitat throughout the five-year maintenance and monitoring period, as described in Section 4.0.

The restoration techniques would include installing container stock grown from a local seed source and hand-broadcasting locally collected seed. All seed used for plant propagation would be collected from the vicinity of the mitigation site where feasible and as approved by the City PWD Biologist. All planting will be installed in a way that mimics natural plant distribution. Only lower growing species would be installed within 50 feet of the installed artificial owl burrows (see Figure 8).

The reestablishment of a fully diverse native community would rely on appropriate initial conditions and intensive weed control efforts. The container plant palette and seed mix for the maritime succulent scrub restoration that supports burrowing owl are listed in Tables 6 and 7. All plant material salvaged from the impact area shall be installed within the mitigation site.

The plant palette was designed to mimic the plant composition and structure of the current on-site maritime succulent scrub.

Table 6           Container Stock for the Maritime Succulent Scrub Restoration					
			Number		
Scientific Name	Common Name	Size	per Acre <sup>1</sup>		
Agave shawii	Shaw's agave	Rose-pot	50		
Artemisia californica <sup>2</sup>	California sagebrush	1-gallon	50		
Ambrosia chenopodiifolia	San Diego bur-sage	Rose-pot	80		
Bahiopsis laciniata <sup>2</sup>	San Diego sunflower (viguiera)	1-gallon	50		
Bergerocactus emoryi	Golden cereus	1-gallon	60		
Distichlis spicata	Salt grass	Rose-pot	150		
Echinocereus engelmannii	Strawberry hedgehog cactus	1-gallon	60		
Eriogonum fasciculatum <sup>2</sup>	California buckwheat	1-gallon	70		
Euphorbia misera <sup>2</sup>	Cliff spurge	1-gallon	40		
Opuntia littoralis <sup>2</sup>	Coast prickly pear cactus	1-gallon or cuttings	60		
Simmondsia chinensis <sup>2</sup>	Jojoba	1-gallon	80		
		TOTAL	750		

<sup>1</sup>Approximate number per acre to be adjusted for areas within existing native target vegetation. <sup>2</sup>Not to be installed within 50 feet of artificial owl burrows.

Table 7           Seed Mix for the Maritime Succulent Scrub Restoration						
		Pounds				
Scientific Name	Common Name	per Acre				
Acmispon glaber	Deerweed	1.0				
Ambrosia chenopodiifolia	San Diego bur-sage	1.0				
Eriophyllum confertiflorum	Golden yarrow	2.0				
Heterotheca sessiliflora ssp. sessiliflora	Beach goldenaster	TBD				
Lasthenia californica	California goldfields	4.0				
Plantago erecta	Dot seed plantain	4.0				
TOTAL 12.0						
TBD = to be determined based on seed collec	tion and bulking quantities	as discussed				
in Section 3.3.2.						

### 3.4.2 Beach Goldenaster Planting and Seed Dispersal

The 30 one-gallon beach goldenaster plants would be installed within the designated area within the maritime succulent scrub habitat. The designated area would be clearly marked with snow fencing to ensure protection of the plants. Fencing would be removed after Year 3 to prevent the establishment of visible boundaries between the beach goldenaster area and the maritime succulent scrub. Maintenance measures for this area will follow those outlined for the maritime succulent scrub but particular care (i.e., additional watering and weeding) may be required to maintain at least 25 individuals at the end of the mitigation (or fewer if this number is adjusted based on the results of the pre-construction survey). Beach goldenaster seed would also be distributed by hand within the designated beach goldenaster area and throughout the mitigation site in the areas identified in Figure 8. Seed would be scheduled for distribution in the fall/winter sometime following the first significant rain event of the season and immediately prior to a forecasted rain event (not more than 48 hours). The area would be lightly raked and the seed dispersed by hand.

# 3.5 As-Built Reporting

At the completion of implementation, the installation will be approved by the City DSD and PWD Biologist. The installation/maintenance contractor shall submit an as-built report that documents implementation activities and the dates they were completed. The report will include but not be limited to dates of on-site work, location of artificial owl burrows, location of the beach goldenaster designated area, final maritime succulent scrub plant and seed lists and quantities, and modifications to the mitigation site design that occurred through consultation with the Restoration Specialist and City PWD Project Manager. The report may be a brief letter report with photos of the final site design and figures with locations of site elements.

# 3.6 120-day Plant Establishment Period

The 120-day Plant Establishment Period (PEP) would begin once the implementation activities are approved by the City, likely once all container plants and native seed have been installed. The PEP shall last for 120 calendar days and shall consist of all maintenance activities and methods discussed in Section 4.0. Regular (at least once per week) qualitative monitoring will be conducted to assess native container plant establishment and non-native weed germination and make recommendations for maintenance activities, as needed. At the end of the PEP, any dead container plants would be replaced in kind and the site would be free of non-native weed species. Year 1 would begin after successful completion of the PEP and any required remedial container plant installation has been completed. At the completion of the PEP, the Restoration Specialist will prepare a letter report for submittal to the City to document activities conducted during the PEP and the site progress towards final success criteria.

# 4.0 Maintenance Plan

Regular maintenance of the mitigation site would be required during the five-year maintenance period to establish native container plants and control non-native weeds and will be conducted throughout the entire mitigation site. The need for weeding is expected to decrease substantially by the end of the maintenance period provided successful habitat restoration has been achieved. Weeding activities would include herbicide application, line trimming, and hand pulling, depending on the species and phenology of the weed encountered and their location within the mitigation site. Maintenance activities would also include watering of planted container stock, re-planting and re-seeding of native species, repair of fencing and signage, and trash removal. Maintenance activities would be performed consistent with the following and per the schedule in Table 8:

• All herbicide and pesticide use will be under the direction of a licensed qualified applicator and will be applied by personnel trained to apply herbicide. All weeding personnel will be educated and experienced to distinguish between native and non-native species to ensure that local native plants are not inadvertently killed.

- Appropriate herbicides will be applied on all areas that have been dethatched. Herbicide will only be applied when wind speed is low and spray nozzles will be of a design to maximize the size of droplets. A wind speed of less than 5 miles per hour is recommended, however, best professional judgment should be exercised when spraying weeds to reduce the potential for drift of herbicide to non-target plants. Application of herbicide will not occur if rain is projected within 24 hours of the scheduled application.
- Weeds will be treated once they reach the appropriate size (less than 6 inches in height and/or prior to setting seed) for herbicide treatment (City of San Diego 2018b).
- A 10-foot buffer will be maintained between concentrations of any sensitive plant species during herbicide application.
- Weeds would only be removed by hand from within the beach goldenaster designated mitigation area.
- A 10-foot-wide weed maintenance buffer from the mitigation site boundary will be established around the mitigation site. The buffer will be maintained for non-native weeds to prevent the encroachment of weeds into the mitigation site.
- Watering of container plants would be conducted via an irrigation system, if installed, or water truck and hoses. Water would be done in a manner to mimic natural rainfall, at a frequency and duration to encourage deep root establishment, and prevent runoff.
- Artificial owl burrows would be checked and maintained annually. Burrows damaged by predators would be repaired immediately if unoccupied or, if occupied, outside the burrowing owl breeding season (February 1–August 30). At the end of each breeding season, the nest boxes and burrow entrances would be checked for debris or damage and necessary maintenance or repairs would be made.
- Replacement of container plants would be conducted, as needed. All dead plants will be replaced during years 1 and 2 after initial plant installation, unless their function has been replaced by natural recruitment.
- All fencing and signs would be checked and repaired as necessary.
- Trash in the mitigation areas would be removed as necessary.
- After completion of the PEP, mitigation areas would be qualitatively monitored once a week by the restoration ecologist for the first two months, once every other week for the next four months, and monthly thereafter during the growing season (December to May). Monitoring will include, but not be limited to, assessment of container plant health, native seed germination, weed presence, and unauthorized trespassing. Monitoring results will be used to determine the timing and frequency of maintenance activities.

- At the completion of the five-year maintenance period and prior to final sign-off, foot paths and access routes that may have developed within the site during maintenance and monitoring would be vertically mulched with brush and prickly pear cactus pads. This is only required in areas where the footpaths may encourage trespassing. If trespassing has not been problematic in these areas, no vertical mulching is required.
- Other site problems such as vehicle damage and erosion would be reported to the City Project Biologist with recommendations for remedial measures.

Table 8 Restoration Maintenance Schedule							
Task	Year 1	Year 2	Year 3	Year 4	Year 5		
Weed Control (Herbicide Treatment)	$Monthly^1$	6 times per	4 times	4 times	3 times		
	-	year <sup>1</sup>	per year <sup>1</sup>	per year	per year		
Watering	As needed	As needed	As needed				
Supplemental Upland Planting/Seeding	Fall/Winter	Fall/Winter					
Beach Goldenaster Seeding	Winter	Winter	Winter				
Artificial burrow maintenance	As needed	As needed	As needed	As needed	As needed		
Trash Removal	As needed	As needed	As needed	As needed	As needed		
Barrier/Sign Maintenance	As needed	As needed	As needed	As needed	As needed		
Footpath Vertical Mulching					As needed		
<sup>1</sup> Minimum frequency							

# **5.0 Ecological Performance Standards**

The performance standards used to determine successful mitigation will include the achievement of standards for maritime succulent scrub vegetation, beach goldenaster establishment, and suitable western burrowing owl habitat establishment. The achievement of these standards will be measured by native and non-native cover, plant species richness, burrowing owl use, and beach goldenaster presence. The performance standards discussed below have been developed to provide evidence that the restoration of the mitigation site has been successful at mitigating for beach goldenaster impacts and replacing and improving habitat for western burrowing owl breeding and foraging.

The target values for the maritime succulent scrub would ultimately be based on values appropriate to support owl foraging. In addition, the enhanced and restored areas on-site shall blend with the preserved areas on-site. An appropriate reference site will be determined by the Restoration Specialist in coordination with the City PWD Biologist. High quality maritime succulent scrub habitat appropriate for burrowing owl with the same southwestern exposure and soils is located adjacent to the mitigation area and can be used as a reference site.

Performance standards for enhancement areas (see Figure 8) will focus on control of nonnative species. The goals will be for the maritime succulent scrub and disturbed maritime succulent scrub within the enhancement area to seamlessly blend together and to provide habitat for western burrowing owl. The performance standards for the restoration areas (see Figure 8) will focus on control of non-native species and obtaining native maritime succulent scrub cover appropriate for this vegetation community and western burrowing owl.

Each of the specified performance standards will be evaluated following the completion of seasonal field monitoring to determine if the final performance standards have been met and to assess the likelihood that any particular standard will ever be met (taking into account the seasonal conditions). The final assessment of success shall be based on the combined performance over the monitoring period and an analysis of the trends established.

# 5.1 Maritime Succulent Scrub Restoration Vegetation Performance Standards

The performance standards for the maritime succulent scrub habitat are based on establishing vegetation within the disturbed areas that replicate the open nature of the existing maritime succulent scrub habitat on-site and as compared to an appropriate reference site. In addition, absolute performance standards have been established for container plant survivorship, species richness, and weed abundance. As the maritime succulent scrub habitat will also serve as western burrowing owl foraging habitat, total native coverage should be appropriate to support burrowing owl use of the site. Absolute approximate yearly target values for the performance standards cover and species richness of maritime succulent scrub habitat that provides suitable burrowing owl habitat are presented in Table 9.

Table 9       Vegetation Performance Standards <sup>1</sup> (percent)					
	Native Shrub	Native Herbaceous	Species		
Year	Species Cover	Species Cover	$ m Richness^2$	Non-native Species Cover	
1	10	5	12	<ul> <li>&lt;5</li> <li>0 Cal-IPC high or moderate species</li> <li>0 perennial species</li> </ul>	
2	20	10	13	<ul> <li>&lt;5</li> <li>0 Cal-IPC high or moderate species</li> <li>0 perennial species</li> </ul>	
3	30	15	14	<ul> <li>&lt;5</li> <li>0 Cal-IPC high or moderate species</li> <li>0 perennial species</li> </ul>	
4	40	20	15	<ul> <li>&lt;5</li> <li>0 Cal-IPC high or moderate species</li> <li>0 perennial species</li> </ul>	
5	40	20 asive Plant Council	15	<ul> <li>&lt;5</li> <li>0 Cal-IPC high or moderate species</li> <li>0 perennial species</li> </ul>	

<sup>1</sup>Alternatively quantitative values may be compared to a reference site

<sup>2</sup>Number of different species

### 5.1.1 Plant Survivorship, Vegetation Cover, and Species Richness Performance Standards

In addition to the performance standards included in Table 8, the standards listed below will also be evaluated and applied to the mitigation site. The mitigation site will be compared to an appropriate reference site with the potential to support burrowing owl as approved by the City PWD Biologist. The plant survivorship, vegetation cover, and species richness performance standards are as follows:

- Container plant survival shall be 80 percent of the initial plantings for year 1. After year 1, all dead plants will be replaced unless their function has been replaced by natural recruitment.
- At the end of the five-year monitoring program, the mitigation site will be compared to the reference site. The mitigation site will support 80 percent of the native shrub cover, native herbaceous cover, and native species richness as compared to the same values observed and recorded at the reference site during the same monitoring year.
- At the end of the monitoring program, restored burrowing owl foraging habitat will visibly blend in with the existing maritime succulent scrub habitat on-site and will not contain vegetative cover that precludes owl foraging.

### 5.1.2 Non-native Species Tolerance Performance Standard

The relative cover of all non-native species within the mitigation site will not exceed an absolute value of 5 percent and no California Invasive Plant Council List High or Moderate rated species will be present at the end of the five-year monitoring period. In addition, no non-native perennial species will be present.

### 5.2 Enhancement Areas Vegetation Performance Standards

The performance standards for the maritime succulent scrub enhancement areas will focus on the control of non-native species. The relative cover of all non-native species within the mitigation site will not exceed an absolute value of 5 percent and no California Invasive Plant Council List High or Moderate rated species will be present at the end of the five-year monitoring period. In addition, no non-native perennial species will be present (Table 10).

Table 10 Enhancement Areas Vegetation Performance Standards (percent)					
Year	Non-native Species Cover				
1	<ul> <li>&lt;5</li> <li>0 Cal-IPC high or moderate species</li> <li>0 perennial species</li> </ul>				
2	<ul> <li>&lt;5</li> <li>0 Cal-IPC high or moderate species</li> <li>0 perennial species</li> </ul>				
3	<ul> <li>&lt;5</li> <li>0 Cal-IPC high or moderate species</li> <li>0 perennial species</li> </ul>				
4	<ul> <li>&lt;5</li> <li>0 Cal-IPC high or moderate species</li> <li>0 perennial species</li> </ul>				
5	<ul> <li>&lt;5</li> <li>0 Cal-IPC high or moderate species</li> <li>0 perennial species</li> </ul>				
Cal-IPC = California	a Invasive Plant Council				

# 5.3 Beach Goldenaster Performance Standards

At the end of the five-year monitoring period, a minimum of 25 beach goldenaster individuals should be present within the mitigation site. This number may be adjusted based on the results of the pre-construction survey. The 25 individuals can be present within the designated beach goldenaster area, individuals that germinated from seed distributed throughout the mitigation site, or from a combination of the two. In addition, during at least two of the monitoring years, a minimum of 25 individuals must have been observed setting seed. At least one of these years must occur outside of the years when supplemental watering is being applied to the plants (i.e., Years 4 or 5).

# 5.4 Burrowing Owl Performance Standards

At the end of the five-year monitoring period, western burrowing owls should be observed utilizing the mitigation site during two of the five monitoring years during either breeding or non-breeding season. Burrowing owl presence may be confirmed through focused nonprotocol burrowing owl surveys or through incidental observations that may occur during routine qualitative and quantitative monitoring.

### 5.5 Photographic Documentation

A minimum of fifteen permanent photo points will be established within the mitigation site prior to the start of restoration activities. Representative photographs will be taken at the completion of implementation, completion of the PEP, and annually to visually document the progress of vegetation cover development over the monitoring period.

# 6.0 Monitoring Requirements

A minimum commitment of five years of monitoring of the mitigation site will be completed. Biological monitoring for performance standard goals will include vegetation monitoring, complete flora and fauna inventories, and photographic documentation. The monitoring schedule is presented in Table 11.

Table 11 Monitoring Schedule						
Task	Year 1	Year 2	Year 3	Year 4	Year 5	
Qualitative Monitoring	Once weekly for first 2 months; Once every other week for months 2–6; Monthly thereafter during the growing season (December-May)	Every other week during the growing season	Monthly during the growing season	Monthly during the growing season	Monthly during the growing season	
Beach Goldenaster Monitoring	months 2-6		Monthly during the growing season	Monthly during the growing season	Monthly during the growing season	
Photograph Documentation	As-needed	Spring	Spring	Spring	Spring	
Vegetation Monitoring (Quantitative)	Spring	Spring	Spring	Spring	Spring	
<sup>1</sup> Time dependent on	rainfall.					

# 6.1 Maritime Succulent Scrub Vegetation Monitoring

It is anticipated that maritime succulent scrub habitat would become established within the five-year monitoring period, although full maturation of the community may take longer. Overall native cover (i.e., shrubs, herbaceous species) and species richness would be evaluated for the mitigation site and compared to the same data collected for the reference site. For the enhancement areas, overall non-native cover would be evaluated and compared to the reference site.

The native and non-native vegetation cover in the mitigation and reference sites would be measured using ocular estimates and line-intercept sampling method. Transects should be separated by restoration areas and enhancement areas. The line-intercept method involves the establishment of randomly placed transects to gather data to estimate native vegetation cover (i.e., shrub and herbaceous). Approximately two 10-meter transects will be sampled per acre with a representative number of transects placed in restored and enhanced areas. Plant species and growth form will be noted at every 0.5 meter. Vegetation coverage of the mitigation site should be similar to the reference site at the end of the five-year monitoring period. Species richness would be determined by lists of all plant species present within the mitigation site.

The presence of non-native weed species would be monitored in the mitigation site. Information collected during qualitative monitoring visits would be used to schedule the maintenance crews to conduct weed maintenance activities. Ocular estimates and transect data would be used to quantify coverage of non-native species and compare to performance standards.

In addition, the mitigation site as a whole should blend together at the end of the monitoring period. The mitigation site should look like one contiguous patch of native vegetation.

# 6.2 Beach Goldenaster Monitoring

Counts of beach goldenaster individuals would be conducted annually throughout the mitigation site during the blooming period for this species, approximately March through June. The timing of these counts would be adjusted based on seasonal weather patterns and qualitative monitoring of the species phenology for that year. Total individuals at each stage of phenology would be recorded; seedling, vegetative, flowering, seeding. Counts would be separated into individuals observed in the beach goldenaster planting areas and other areas of the mitigation site.

# 6.3 Burrowing Owl Monitoring

Monitoring for western burrowing owl would be conducted by a biologist familiar with the behavior and natural history of the burrowing owl and consist of four surveys during each monitoring year, three surveys conducted during the non-breeding season (September 1 through January 31) and one conducted during the breeding season (February 1 through August 31) with at least two months between each survey. Surveys would be conducted in the morning or late afternoon when owls are active outside their burrows and timed with weeding activities and beach goldenaster monitoring.

Owl observance shall be marked in the field and approximately locations shall be included in annual reports. In addition, fossorial mammal activity shall be recorded during burrowing owl surveys and a description of their activity would be included in the annual reports.

# 6.4 Reporting

Annual reports that assess both the attainment of yearly interim and progress toward the final performance standards for the site would be submitted to the City PWD Biologist and Project Manager for dispersal to the appropriate stakeholders by December 1 of each year. The reports would also summarize the mitigation project's compliance with all applicable mitigation measures and permit conditions. A list of wildlife species observed using the mitigation site would be prepared and included in the annual reports. Species lists would be

compiled annually. A final monitoring report would be prepared and submitted to Wildlife Agencies for use in the notification of completion and final acceptance of the mitigation effort.

# 7.0 Long-term Management

The mitigation site mostly lies within the City MSCP's MHPA. After the successful restoration of maritime succulent scrub and beach goldenaster habitat suitable for western burrowing owl foraging and nesting, the site will be managed pursuant to the guidelines of the City MSCP. The site will be preserved in perpetuity as part of the City MSCP Program. Prior to the issuance of any construction permits or beginning any construction-related activity on-site, the City would provide the location of mitigation lands to the satisfaction of MSCP and the Wildlife Agencies.

The MSCP provides the requirements of the long-term management of the mitigation site with respect to ownership, long-term maintenance requirements (i.e., planting, weed control, barriers-fencing, lighting, drainage, signage-public information and education, trach removal), funding, prohibitions, corrective measures for unforeseen circumstances, monitoring, and responsible parties (i.e., City of San Diego).

In addition, long-term maintenance and monitoring of the approved mitigation land shall be conducted in accordance with the MSCP program by the City Parks and Recreation department. Funding for maintenance would occur through the operating budget for the management of Park and Recreation Open Space lands.

# 8.0 Adaptive Management Plan

An adaptive management approach would be implemented for the mitigation site in the event that the areas of the site are not attaining the desired habitat values and functions. Adaptive management is defined, for the purposes of this mitigation project, as a flexible, iterative approach to the long-term management of biological resources that is directed over time by the results of ongoing monitoring activities and direct observation of environmental stressors that are producing adverse results within the mitigation site. Effects of any catastrophic events that affect the mitigation would receive prompt and appropriate corrective actions.

Adaptive management measures to be implemented would include the utilization of qualitative data gathered in the field throughout the five-year monitoring period to assess the health and vigor of newly established habitat within the mitigation site. Following an event that causes damage to all or part of the mitigation sites, this data will be used in part to drive management considerations for the repair of the damaged areas. Achieving the key goals of the mitigation program and establishing self-sustaining native habitats will be the focus of all adaptive management decisions. Adaptive measures may include owl burrow repair, remedial plant installation, collection and dispersal of beach goldenaster seed, reseeding of native shrubs and annuals, additional weed control efforts, and others deemed appropriate through consultation with the City and Wildlife Agencies. Plant and seed installation may occur within the disturbed maritime succulent scrub areas as a measure to deter non-native cover and/or fill in bare areas as determined by the Restoration Specialist with approval of the PWD Project Manager.

If an interim performance standard is not met for any of the criteria in any year, or if the final performance standards are not met, the City will prepare an analysis of the cause(s) of failure and, if deemed necessary by the Wildlife Agencies, propose remedial actions for approval. If the site has not met a performance standard during the initial five-year period, the maintenance and monitoring obligations will continue until the Agencies deem the restoration successful or contingency measures are implemented. Restoration will not be deemed successful until at least two years after any contingency measures are implemented, as determined by the Wildlife Agencies.

# 9.0 Notification of Completion

If the final success criteria have been met at the end of the five-year monitoring program, notification of these events would be provided with the fifth-year report. If the final success criteria have not been met by the end of the five-year monitoring program, the fifth-year report would discuss the possible reasons and recommendations for remedial measures to cause the site to meet the criteria. If the mitigation site has not met the performance standards, the City's maintenance and monitoring obligations will continue, until the City Mitigation Monitoring Coordination (MMC) and PWD deem the mitigation program as successful or contingency measures must be implemented (see Section 8.0, Adaptive Management Plan).

Following achievement of the final success criteria and receipt of the final annual report to the City MMC and PWD, the City MMC will provide written approval of the completion of the mitigation effort.

# **10.0 References Cited**

California Department of Fish and Wildlife (CDFW)

2012 Staff Report on Burrowing Owl Mitigation. State of California. Natural Resources Agency, Department of Fish and Game. March 7.

**RECON Environmental, Inc. (RECON)** 

- 2017 Results of the 2017 Burrowing Owl Breeding Season Surveys for the Beyer Park Development Project. September 13.
- 2019 Biological Resources Report for the Beyer Park Development Project, San Diego, CA. WBS#S-00752.02.02. November.

San Diego, City of

- 1997 City of San Diego Multiple Species Conservation Plan (MSCP) Subarea Plan. March.
- 2017 Final City of San Diego Vernal Pool Habitat Conservation Plan. October.
- 2018a San Diego Municipal Code: Land Development Code, Biology Guidelines. February.
- 2018b The "Whitebook". Standard Specifications for Public Works Construction.
- San Diego Zoo Institute for Conservation Research (SDZ ICR)
  - 2017 Burrowing Owl Conservation and Management Plan for San Diego County. San Diego, CA.
  - 2018 2018 Project Report: Advancing Burrowing Owl Conservation in San Diego County through Mitigation Measures using Science and Adaptive Management. December.

U.S. Department of Agriculture (USDA)

1973 Soil Survey, San Diego Area, California. Edited by Roy H. Bowman. Soil Conservation Service and Forest Service. December.

# RECON

#### An Employee-Owned Company

September 15, 2017

Ms. Stacey Love Recovery Permit Coordinator Carlsbad Fish and Wildlife Office 2177 Salk Avenue, Suite 250 Carlsbad, CA 92008

Reference: Results of the 2017 Least Bell's Vireo Presence/Absence Survey for the Beyer Park Development Project (RECON Number 8359)

Dear Ms. Love:

This letter is to notify the U.S. Fish and Wildlife Service (USFWS) of the results of the 2017 focused presence/absence survey for the federally and state endangered least Bell's vireo (*Vireo bellii pusillus*; vireo) conducted for the City of San Diego's Beyer Park Development Project (project). The survey methods, area, and results are discussed in detail below. Although vireo were detected within the project survey area, nesting activity was not confirmed on-site.

The project site is located on undeveloped City of San Diego park land, southeast of the eastern terminus of Beyer Boulevard in the community of San Ysidro in the city of San Diego (Figure 1). The project site is found in the southeast quarter of Section 36, Township 18 South, Range 02 West, of the U.S. Geological Survey 7.5-minute topographic map, Imperial Beach quadrangle (Figure 2; U.S. Geological Survey 1996). The project site comprises Assessor's Parcel Numbers (APNs) 63817018, 63817019, and 63807071. The surrounding 300-foot buffer (excluding developed areas) includes portions of APNs 63807068, 63807074, 66613009, 66613004, 66613028, 63817014, and 63828017; as well as the entirety of 66613005 and 66613008.

The project site is situated within the City of San Diego Multiple Species Conservation Program (MSCP) Subarea Plan boundary. An aerial view of the project site is shown on Figure 3.

The project site includes 44 acres with approximately 12.6 acres considered usable for the proposed recreational park. The proposed park may include lighted multi-purpose sports fields, a skate park, a lighted basketball court, children's play areas, a comfort station/concession building, picnic facilities including picnic shelter, viewpoints/overlooks and interpretive signage, bicycle paths and racks, nature trails, parking areas, walkways, security lighting, and landscaping. The project is currently in the conceptual design and preliminary environmental review phase.

#### SURVEY METHODS

Prior to initiating the focused surveys, RECON Environmental, Inc. (RECON) biologists Brenna Ogg and JR Sundberg conducted a biological constraints survey of the project site in June 2016. Using vegetation mapping completed as part of the constraints survey and aerial imagery, potentially suitable habitat for vireo within the project site and surrounding 300-foot buffer was identified. During the focused survey visits, species composition, height, and density of the vegetation within the suitable habitat areas were further assessed for their potential to support vireo.

RECON biologists Brenna Ogg and Diana Saucedo and Busby Biological Services, Inc. (BBS) biologists Darin Busby and Garrett Huffman conducted eight survey visits to 0.4 acre of habitat considered suitable for Ms. Stacey Love Page 2 September 15, 2017

vireo (see Figure 3) within the project site. No suitable habitat for vireo was mapped within the 300-foot buffer surrounding the project site. In accordance with USFWS survey guidelines for this species (USFWS 2001), the biologists conducted each survey between dawn and 11:00 a.m. and avoided periods of excessive or abnormal cold, heat, wind, rain, or other inclement weather conditions. A total of 5 hours and 55 minutes of field effort was devoted to the survey. The surveying biologist(s) compiled lists of wildlife species detected and recorded the location of any observed sensitive wildlife species on a one-inch-equals-150-feet aerial map or using a hand-held global positioning system unit. The survey visit numbers, dates, personnel, times, and weather conditions are provided in Table 1. As shown in Table 1, weather conditions were fair, and air temperatures were mild during all survey visits and are not expected to have reduced the likelihood of detection of the species.

Sur	Table 1 Survey Dates, Personnel, Times, and Weather Conditions for 2017 Vireo Surveys						
Survey				Acres Surveyed			
Number	Date	Surveyor	Times	per Hour	Weather Conditions		
1	4/13/2017	G. Huffman	06:00–07:30	0.3	50–53°F, 40-100% cloud cover, wind 2–6 mph		
2	4/27/2017	B. Ogg	06:15-07:00	0.5	60–61°F, 100% cloud cover, wind 0–2 mph		
3	5/11/2017	D. Saucedo	08:45-09:00	1.6	63°F, 10% cloud cover, wind 0–1 mph		
4	5/23/2017	D. Busby	06:00-06:45	0.5	62–64°F, 100% cloud cover, wind 0–2 mph		
5	6/8/2017	B. Ogg	09:10-10:00	0.5	68–69°F, 100% clearing to 15% cloud cover (marine layer), wind 0–4 mph		
6	6/22/2017	B. Ogg	09:50-10:30	0.6	73–75°F, 90% clearing to 40% cloud cover (marine layer), wind 0–6 mph		
7	7/6/2017	B. Ogg	08:50-09:20	0.8	76–77°F, clear sky, wind 0–5 mph		
8	7/18/2017	B. Ogg	08:15–08:55	0.6	74–77°F, 90% clearing to 30% cloud cover (marine layer), wind 0–4 mph		

°F = degrees Fahrenheit; % = percent; mph = miles per hour.

#### SURVEY AREA

The undeveloped northern and eastern portions of the project site and surrounding 300-foot buffer are largely characterized by steep north-, south-, and west-facing slopes, with Moody Canyon running east-west through the northern part of the survey area. The southern and western portions transition into multiple terraces with a steep manufactured slope and graded field (previous school site) along the western edge. A large portion of the vegetation within the project site has been subjected to recent and historic disturbance and unauthorized activity (e.g., off-highway vehicle use, pedestrian traffic, transient camps).

Vegetation communities/land cover types that occur within the project site and surrounding 300-foot buffer include Diegan coastal sage scrub, disturbed Diegan coastal sage scrub, maritime succulent scrub, disturbed maritime succulent scrub, mule fat scrub, non-native grassland, disturbed land, and urban/developed land. Vegetation communities and land cover types are characterized in accordance with Oberbauer et al. (2008) and the City of San Diego Biology Guidelines (City of San Diego 2012).

The survey area for vireo totals approximately 0.4 acre and includes all potentially suitable vireo habitat within the project site and surrounding 300-foot buffer (see Figure 3). Habitat considered suitable for vireo includes the mule fat scrub and a small patch of disturbed Diegan coastal sage scrub. This vegetation is described below.

Ms. Stacey Love Page 3 September 15, 2017

The mule fat scrub occurs within the western and lower portion of Moody Canyon within the project site. The vegetation is dominated by mule fat (*Baccharis salicifolia*; Photograph 1) with two willow trees at the western edge, adjacent to a dirt path (Photograph 2). The vegetation is moderately dense with the mule fat reaching approximately 15 feet in height and the taller of the two willow trees reaching approximately 25 feet in height.

The disturbed Diegan coastal sage scrub that was included in the vireo survey occurs in a swale at the northwestern edge of the project boundary and shows sign of previous and ongoing disturbance from unauthorized pedestrian activity and dumping. This portion of the disturbed Diegan coastal sage scrub comprises a dense patch of the invasive plant species tamarisk (*Tamarix ramosissima*), which reaches approximately 20 feet in height (Photograph 3).

#### SURVEY RESULTS

#### Least Bell's Vireo Detections

One vireo was observed during the fourth survey visit on May 23, 2017, and one incidental vireo detection was recorded during an earlier, separate biological survey conducted by Mr. Huffman on March 29, 2017. The point location shown on Figure 3 within the 300-foot buffer represents the March detection, and the point location within the project boundary represents the May detection. On March 29, 2017, one individual vireo was detected by vocalization only and was mapped in a section of Moody Canyon that lies just outside and upstream of the northern limit of the project boundary, and supports upland vegetation. On May 23, 2017, an individual male was detected, singing frequently, traveling throughout the mule fat scrub in a lower portion of Moody Canyon, and observed carrying food while traveling to a castor bean (*Ricinus communis*) plant within the canyon. Although the carrying of food suggests the possible presence of an active nest, no female vireo or vireo nest was detected during this visit. In addition, no vireo were detected during any of the other seven focused survey visits, or during any of the other biological survey visits conducted by RECON and BBS during the 2017 season.

Data for the vireo occurrences were submitted to the California Natural Diversity Database on September 15, 2017 via email.

#### Least Bell's Vireo Predator Detections

The following wildlife species that are considered predators of vireo were detected during focused or other biological surveys conducted on-site: coyote (*Canis latrans*), Cooper's hawk (*Accipiter cooperii*), greater roadrunner (*Geococcyx californianus*), California scrub-jay (*Aphelocoma californica*), and American crow (*Corvus brachyrhynchos hesperis*) (Brown 1993, USFWS 1998). No brown-headed cowbirds (*Molothrus ater*), known brood parasites, were detected on site. Coyote was only detected by vocalization and sign such as tracks and scat. None were directly observed during focused vireo surveys. Cooper's hawk was only observed during one of the focused survey visits. California scrub-jays were frequently detected on-site, and American crows were frequently observed flying overhead. A complete list of avian species detected during the focused vireo surveys is provided in Table 2.

#### Ms. Stacey Love Page 4 September 15, 2017

	Avian Species Observed	Evidence or
Scientific Name	Common Name	Occurrence
ODONTOPHORIDAE	New World Quail	00041101100
Callipepla californica californica	California quail	0, V
ARDEIDAE	HERONS & BITTERNS	
Ardea herodias	great blue heron	O (flyover)
ACCIPITRIDAE	HAWKS, KITES, & EAGLES	0 (1190701)
Accipiter cooperii	Cooper's hawk	0
Buteo jamaicensis	red-tailed hawk	0, V
Buteo lineatus elegans	red-shouldered hawk	0, V
Circus cyaneus hudsonius	northern harrier	0, 1
FALCONIDAE	FALCONS & CARACARAS	
Falco sparverius sparverius	American kestrel	0
Columbidae	PIGEONS & DOVES	0
Columba livia	rock dove (I)	0
Streptopelia decaocto	Eurasian collared-dove (I)	0, V
Zenaida macroura marginella	mourning dove	0, V 0, V
CUCULIDAE	CUCKOOS & ROADRUNNERS	0, v
Geococcyx californianus	greater roadrunner	0
CAPRIMULGIDAE	GOATSUCKERS	0
Chordeiles acutipennis texensis	lesser nighthawk	0
APODIDAE	SWIFTS	0
Aeronautes saxatalis	white-throated swift	0, V
TROCHILIDAE	HUMMINGBIRDS	0, v
		O V
Calypte anna	Anna's hummingbird	0, V 0, V
Calypte costae	Costa's hummingbird	
Selasphorus rufus	rufous hummingbird	0, V
Selasphorus sasin	Allen's hummingbird	0, V
PICIDAE	WOODPECKERS & SAPSUCKERS	
Picoides nuttallii	Nuttall's woodpecker	V
TYRANNIDAE	TYRANT FLYCATCHERS	
Empidonax difficilis	Pacific-slope flycatcher	V
Myiarchus cinerascens cinerascens	ash-throated flycatcher	0, V
Sayornis nigricans semiatra	black phoebe	0, V
Sayornis saya	Say's phoebe	0, V
Tyrannus verticalis	western kingbird	0
Tyrannus vociferans vociferans	Cassin's kingbird	0, V
VIREONIDAE	VIREOS	
Vireo bellii pusillus	least Bell's vireo	0, V
CORVIDAE	CROWS, JAYS, & MAGPIES	
Aphelocoma californica	California scrub-jay	0, V
Corvus brachyrhynchos hesperis	American crow	0, V
Corvus corax clarionensis	common raven	0, V
ALAUDIDAE	LARKS	
Eremophila alpestris actia	California horned lark	0
HIRUNDINIDAE	SWALLOWS	
Petrochelidon pyrrhonota tachina	cliff swallow	V
Stelgidopteryx serripennis	northern rough-winged swallow	0, V
AEGITHALIDAE	BUSHTIT	
Psaltriparus minimus melanurus	bushtit	0, V
TROGLODYTIDAE	WRENS	
Thryomanes bewickii	Bewick's wren	0, V
SYLVIIDAE	GNATCATCHERS	,
Polioptila californica californica	coastal California gnatcatcher	0, V
TIMALIIDAE	BABBLERS	~ , .
Chamaea fasciata henshawi	wrentit	0, V

	Table 2				
Avian Species Observed					
		Evidence of			
Scientific Name	Common Name	Occurrence			
MIMIDAE	MOCKINGBIRDS & THRASHERS				
Mimus polyglottos polyglottos	northern mockingbird	0, V			
Toxostoma redivivum redivivum	California thrasher	0, V			
STURNIDAE	STARLINGS & MYNAS				
Sturnus vulgaris	European starling (I)	0, V			
PTILOGONATIDAE	SILKY FLYCATCHERS				
Phainopepla nitens lepida	phainopepla	V			
PARULIDAE	WOOD WARBLERS				
Setophaga [=Dendroica] petechia	yellow warbler	0, V			
Oreothlypis [=Vermivora] celata	orange-crowned warbler	V			
Cardellina [=Wilsonia] pusilla	Wilson's warbler	0, V			
Emberizidae	EMBERIZIDS				
Aimophila ruficeps canescens	southern California rufous-crowned sparrow	V			
Melospiza melodia	song sparrow	0, V			
Melozone [=Pipilo] crissalis	California towhee	0, V			
Pipilo maculatus	spotted towhee	0, V			
Zonotrichia leucophrys	white-crowned sparrow	0, V			
CARDINALIDAE	CARDINALS & GROSBEAKS				
Passerina amoena	lazuli bunting	0, V			
ICTERIDAE	BLACKBIRDS & NEW WORLD ORIOLES				
Icterus cucultatus nelsoni	hooded oriole	0, V			
FRINGILLIDAE	FINCHES				
Spinus [=Carduelis] psaltria hesperophilus	lesser goldfinch	0, V			
Haemorhous [=Carpodacus] mexicanus frontalis	house finch	O, V, N			
Nomenclature from American Ornithologists' Unio	on 2015 and Unitt 2004.				
(I) = Introduced species					
Evidence of Occurrence					
O = Observed					
V = Vocalization					
N = Nest					

#### **Other Sensitive Avian Species Observations**

The following six additional sensitive avian species were detected within or adjacent to the survey area during focused coastal California gnatcatcher surveys: Cooper's hawk (California Department of Fish and Wildlife [CDFW] Watch List [WL]), northern harrier (*Circus cyaneus*; CDFW Species of Special Concern [SSC]), California horned lark (*Eremophila alpestris actia*; CDFW WL), coastal California gnatcatcher (*Polioptila californica californica*; federally threatened, CDFW SSC), yellow warbler (*Setophaga* [=*Dendroica*] *petechia*; CDFW SSC), and southern California rufous-crowned sparrow (*Aimophila ruficeps canescens*; CDFW WL). Focused surveys for coastal California gnatcatcher were completed for this project in 2017, with a report provided under separate cover. In addition, a biological technical report will be prepared for this project following completion of 2017 biological surveys. Therefore, all other sensitive species observations will be addressed in the associated survey reports and/or biological technical report. Data for these additional sensitive species occurrences were or will be submitted to the California Natural Diversity Database concurrent with completion of the focused survey reports or biological technical report.

#### DISCUSSION OF SURVEY RESULTS

Least Bell's vireo was detected on two occasions within the mule fat scrub in Moody Canyon (northern portion of the project site), and at a minimum, appears to be using this habitat during migration. Although the mule fat scrub and the tamarisk-dominated patch of disturbed Diegan coastal sage scrub may provide suitable breeding habitat for this species, no on-site breeding or nesting was confirmed during the 2017 focused surveys.

Ms. Stacey Love Page 6 September 15, 2017

The March detection coincides with the typical arrival time of vireo to their breeding grounds in southern California (USFWS 1998; Unitt 2004), indicating this individual could have been passing through during migration to its established territory or in search of a new territory.

Least Bell's vireo males tend to be vocal. Therefore, the lack of detection between March and May could indicate that the May detection was from an unpaired mature male still looking to establish a territory or dispersal of an early-season fledgling. Although fledglings generally remain within or in close proximity to their natal territory for most of the season, immatures more than 30 days out of the nest may move over wide areas (Brown 1993). The initial dispersal distance of a juvenile vireo from its natal site has at least been documented at 1.6 kilometers (approximately 1 mile) by the time a second brood has fledged (USFWS 1998, Gray and Greaves 1984 as cited in Brown 1993). Furthermore, fledglings have been known to produce adult-like songs (Brown 1993). A section of the Tijuana River that has been known to support breeding vireo since at least 1978 (CDFW 2017), which comes within two miles of the project site, may be a source of dispersing juveniles.

I certify that the information in this survey report and attached exhibits fully and accurately represents my work. Please contact me at bogg@reconenvironmental.com with any questions regarding this survey.

Sincerely,

Brenna

Brenna Ogg, Senior Biologist CDFW Scientific Collecting Permit SC-9997

Diana Saucedo, Biologist CDFW Scientific Collecting Permit SC-006138

Darin Busby, Principal Biologist Principal Biologist CDFW Scientific Collecting Permit SC-006243

Garrett Huffman, Biologist CDFW Scientific Collecting Permit SC-12948

BAO:jg

cc: Darren Genova, City of San Diego Juan Baligad, City of San Diego Carly Gagen-Cheeney, City of San Diego Esther Burkett, California Department of Fish and Wildlife

9/15/2017 Date

9/15/2017

9/15/2017

9/15/2017

Date

Date

Date

#### **REFERENCES CITED**

#### American Ornithologists' Union

2015 Checklist of North and Middle American Birds. 7th ed. of the Check-list of North American Birds and its supplements through the 56th, accessed 10/23/2015, http://checklist.aou.org/taxa/. July.

#### Brown, B. T.

- 1993 Bell's Vireo. *In* The Birds of North America, No. 36 (A. Poole, P. Stettenheim, and F. Gill, Eds.). Philadelphia: The Academy of Natural Sciences; Washington, DC: The American Ornithologists' Union.
- California Department of Fish and Wildlife (CDFW), Biogeographic Data Branch.
  - 2017 California Natural Diversity Database. Downloaded July 1.

#### Oberbauer, T., J. Buegge, and M. Kelly

2008 Draft Vegetation Communities of San Diego County Based on "Preliminary Descriptions of the Terrestrial Natural Communities of California" prepared by Robert F. Holland, Ph.D. for State of California, The Resources Agency, Department of Fish and Game. March.

#### San Diego, City of

2012 San Diego Municipal Code. Land Development Manual. Biology Guidelines. Adopted September 28, 1999. Amended April.

#### Unitt, P. A.

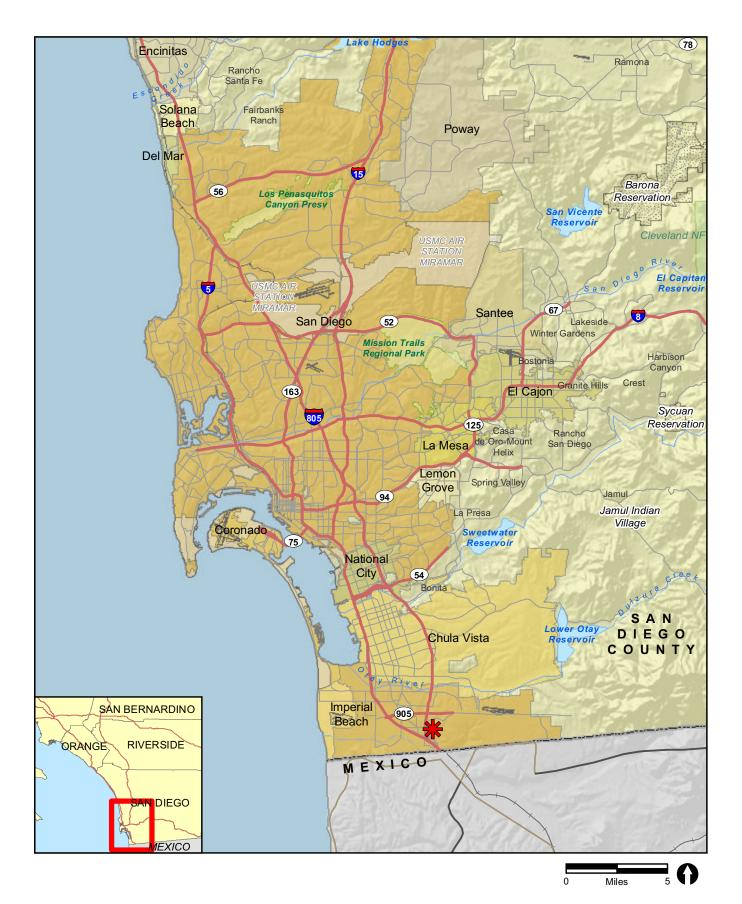
2004 San Diego County Bird Atlas. San Diego Natural History Museum, Ibis Publishing Company. San Diego, California. October.

#### U.S. Fish and Wildlife Service (USFWS)

- 1998 Draft Recovery Plan for the Least Bell's Vireo. USFWS, Portland, OR. 139 pp.
- 2001 Least Bell's Vireo Survey Guidelines. January 19.

#### U.S. Geological Survey (USGS)

1996 Imperial Beach Quadrangle 7.5-Minute Topographic Map.



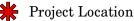
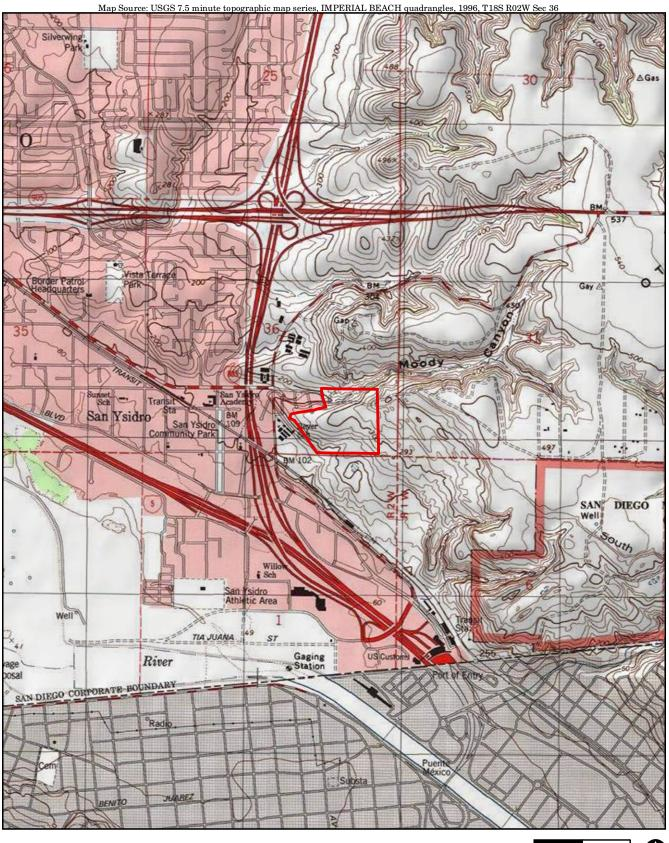
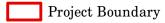


FIGURE 1 Regional Location



2,000 Feet 0



RECON M:\JOBS5\8359\common\_gis\fig2\_NCS.mxd 6/23/2017 sab

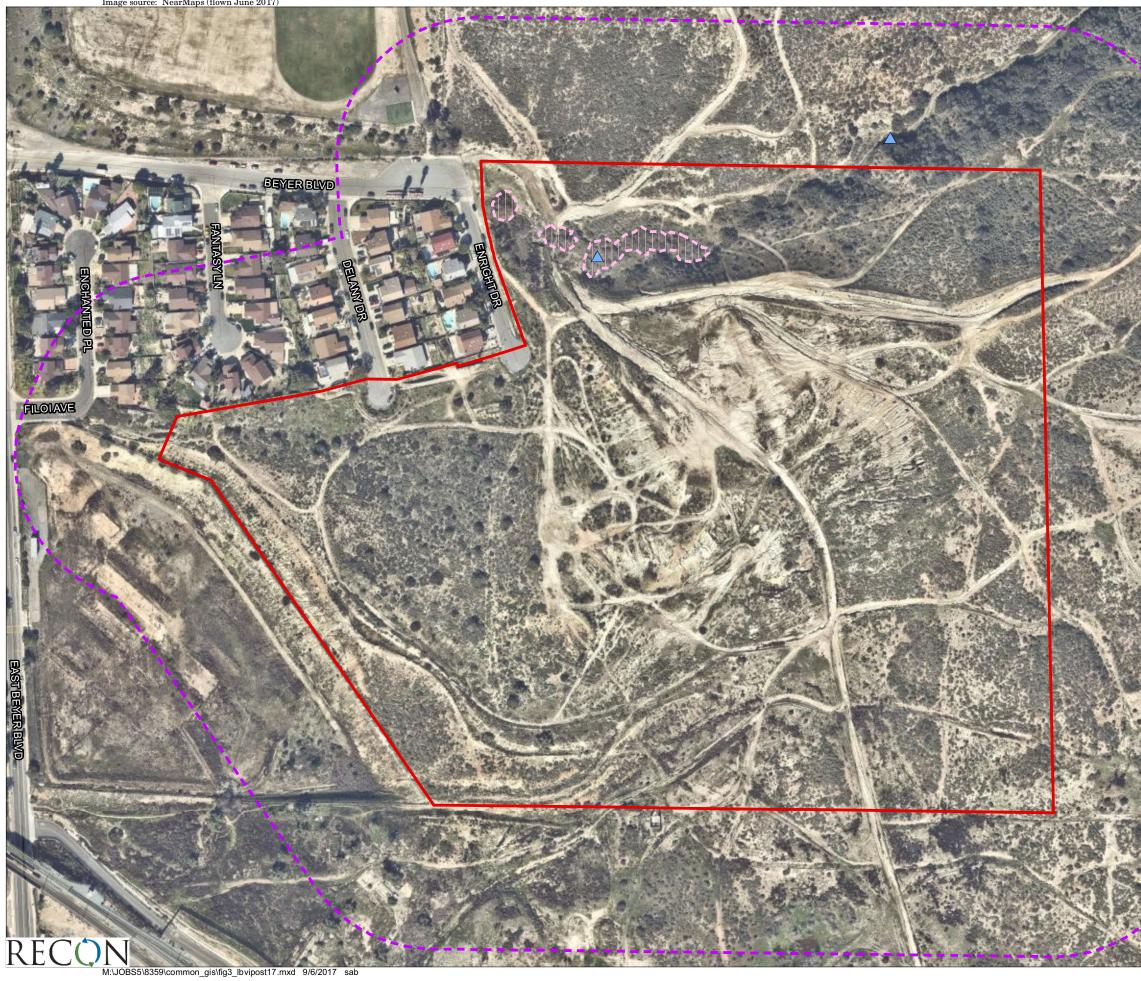
Man

Source

USGS

minute topographic map series.

FIGURE 2 Project Location on USGS Map





Project Boundary 300-ft Buffer Least Bell's Vireo Survey Area ▲ Least Bell's Vireo Observation



FIGURE 3 Least Bell's Vireo 2017 Survey Area and Results



PHOTOGRAPH 1 Mule Fat Scrub along Bottom of Moody Canyon, Facing South. Taken June 22, 2017



PHOTOGRAPH 2 Mule Fat Scrub along Bottom of Moody Canyon, Facing Southwest. Taken June 22, 2017





PHOTOGRAPH 3 Tamarisk-dominated Disturbed Diegan Coastal Sage Scrub within Swale at West End of Moody Canyon, Facing West. Taken June 22, 2017.



RECON

#### An Employee-Owned Company

June 7, 2017

Ms. Stacey Love Recovery Permits Coordinator U.S. Fish and Wildlife Service 2177 Salk Avenue, Suite 250 Carlsbad, CA 92008

Reference: Post-survey Report for 2016–2017 Wet Season Fairy Shrimp Surveys for the Beyer Park Development Project, San Diego, California (RECON Number 8359)


Dear Ms. Love:

This letter summarizes the results of 2016–2017 wet season surveys for listed fairy shrimp species for the Beyer Park Development Project. This City of San Diego project is located in the community of San Ysidro in the City of San Diego, California (Figures 1, 2, 3, and 4). The project site is found in the southeast quarter of Section 36, Township 18 South, Range 02 West, on the U.S. Geological Survey (USGS) 7.5-minute topographical maps, Imperial Beach, California quadrangle (see Figure 2; USGS 1996). The project site comprises the entirety of Assessor's Parcel Numbers 63817018, 63817019, and 63807071 (see "project boundary" on Figure 4). While less than half of the combined total area of these parcels is proposed for development as part of this project, the entire parcels (43.86 acres) were surveyed for ponded depressions. A total of 17 ponded depressions were observed within the project boundary and were included in the wet season fairy shrimp surveys (Figure 5).

#### **Existing Conditions**

The Beyer Park Development Project is located on undeveloped City park land, southeast of the eastern terminus of Beyer Boulevard. The project is located on the western end of the Otay Mesa terrace. The northern and eastern portions of the project site are largely characterized by steep north-, south-, and west-facing slopes, with Moody Canyon running east-west through the northern part of the project site. The southern and western portions transition into multiple terraces with a steep manufactured slope along the western edge. A large portion of the vegetation within the survey area has been subjected to recent and historic disturbance and unauthorized activity (e.g., off-highway vehicle use, pedestrian traffic, transient camps).

Vegetation occurring within the immediate vicinity of the surveyed ponded depressions consists of disturbed Diegan coastal sage scrub and disturbed land, with ponded depressions 2 through 12 and 15 through 17 occurring within tire tracks. Ponded depression 1 is an artificial ditch within disturbed Diegan coastal sage scrub, which occurs between an old dirt road bed and the top of a manufactured slope. Ponded depressions 13 and 14 occur within disturbed land and a pedestrian path. Scattered plant species occurring in and/or immediately adjacent to the ponded depressions include broom baccharis (*Baccharis sarothroides*), curly dock (*Rumex crispus*), and San Diego bur-sage (*Ambrosia chenopodiifolia*).




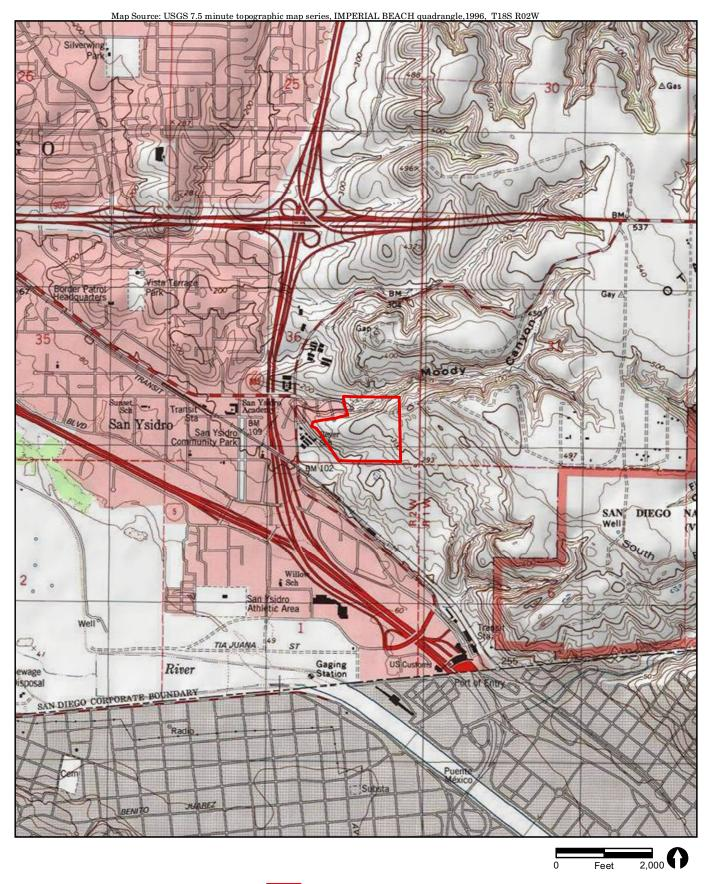
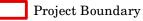


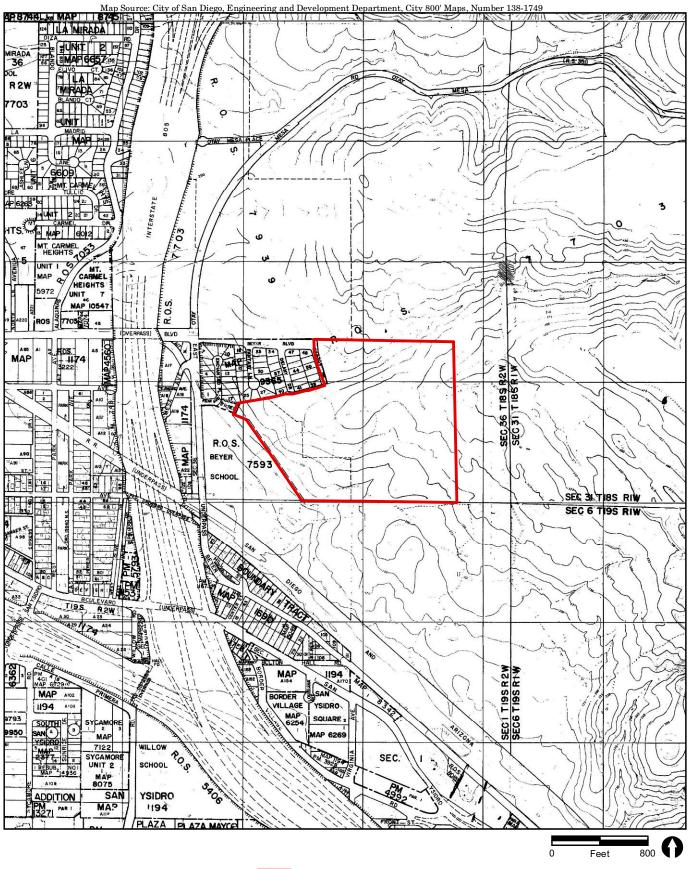
FIGURE 1 Regional Location





RECON M:\JOBS5\8359\common\_gis\Fig2\_arc.mxd 1/3/2017 sab FIGURE 2

Project Location on USGS Map



Project Boundary

RECON M:\JOBS5\8359\common\_gis\Fig3\_arc.mxd 1/3/2017 sab FIGURE 3 Project Location on City 800' Map





Project Boundary



### FIGURE 4

Project Location on Aerial Photograph





Project Boundary Ponded Depressions



FIGURE 5 Location of Ponded Depressions Ms. Stacey Love Page 7 June 7, 2017

#### 2016–2017 Season Rainfall

Total rainfall during the 2016–2017 wet season was above average throughout San Diego County (National Weather Service 2017a). As of May 9, 2017, the weather station at Brown Field Station, the closest available station, reported a season-to-date (October 1, 2016–May 9, 2017) total of 14.69 inches of rainfall (National Weather Service 2017b), whereas normal (i.e., 1981–2010 average) rainfall for the same time period is 12.37 inches (National Climatic Data Center 2017). A summary of rainfall totals by rain event for Brown Field Station is provided in Table 1 below.

Table 1						
<b>Rain Events Recorded During the</b>						
2016–2017 Wet Season at	Brown Field Station					
	Rainfall					
Rain Event Date(s)	(inches)					
10/24/2016	Trace					
10/30/2016-10/31/2016	0.01					
11/20/2016-11/21/2016	0.51					
11/26/2016-11/28/2016	0.44					
12/1/2016	0.01					
12/15/2016-12/16/2016	0.98					
12/20/2016-12/24/2016	2.19					
12/30/2016-1/2/2017	1.02					
1/5/2017	0.19					
1/9/2017	0.06					
1/11/2017-1/14/2017	1.17					
1/18/2017-1/24/2017	2.52					
2/6/2017-2/7/2017	0.19					
2/11/2017	0.03					
2/17/2017-2/19/2017	1.62					
2/22/2017	Trace					
2/26/2017-2/28/2017	2.34					
3/5/2017	0.01					
3/21/2017-3/23/2017	0.08					
3/25/2017-3/26/2017	Trace					
5/6/2017-5/9/2017	1.32					
Total 14.69						
SOURCE: National Weather Se	SOURCE: National Weather Service 2017b					

#### **Survey Methods**

Fourteen site visits were conducted by RECON biologist Kayo Valenti (permit number TE-797665) or Busby Biological Services, Inc. biologists Erik LaCoste (permit number TE-115373-3.2) or Darin Busby (permit number TE-115373-3), between December 29, 2016 and May 11, 2017 (Table 2). Surveys were initiated following receipt of notice to proceed from the City of San Diego on December 20, 2016, and authorization from U.S. Fish and Wildlife Service (USFWS) on December 22, 2016. Following this latter date, in accordance with the USFWS *Survey Guidelines for the Listed Large Branchiopods* (USFWS 2015), each visit took place within one week following a substantial rain event and continued on a weekly basis until the features were dry. During each wet season survey conducted, sampling for vernal pool branchiopods occurred at depressions that had held water for more than 7 days. However, with USFWS's approval, once the presence of a listed vernal pool branchiopod species was confirmed, sampling of that feature was temporarily suspended until the duration of ponding reached 48 days or more. The final two visits were conducted on March 29, 2017 by Erik LaCoste and on May 11, 2017 by RECON biologist Brian Parker to check the depressions for ponding following the last two rain events of the season.

Table 2           2016–2017 Survey Dates, Personnel, Times, and Conditions					
	_010		r Park Development Project		
Date	Personnel	Time	Weather Conditions	Ponding Notes	
12/29/2016	Kayo Valenti	09:00-11:30	69–78°F air temperature, 0–5 percent cloud cover, 2–8 mile-per-hour winds	1, 3, 4, and 5 ponded	
1/5/2017	Kayo Valenti	09:30 - 12:40	58–59°F air temperature, 100 percent cloud cover and raining, 0–6 mile-per-hour winds	1, 3, 4, 5, 6, 7, 8, and 9 ponded	
1/12/2017	Kayo Valenti	11:00-12:25	60–61°F air temperature, 100 percent cloud cover, 2–10 mile-per-hour winds	3, 5, 8, 9, 10, 11, and 12 ponded	
1/19/2017	Erik LaCoste	13:25-15:00	61–63°F air temperature, 15-30 percent cloud cover, 1–4 mile-per-hour winds	1, 3, 4, 5, 6, 7, 8, 9, 10, 11, and 12 ponded	
1/26/2017	Erik LaCoste	08:30-11:30	62°F air temperature, 0 percent cloud cover, 0–2 mile-per-hour winds	1, 2, 3, 4, 5, 6, 7, 8, 9, 10, 11, 12, 13, 14, 15, 16, and 17 ponded	
2/2/2017	Erik LaCoste	09:00-10:30	64–66°F air temperature, 10–20 percent cloud cover, 1–4 mile-per-hour winds	1, 3, 4, and 8 ponded	
2/9/2017	Erik LaCoste	09:15-10:00	69–70°F air temperature, 10 percent cloud cover, 1–4 mile-per-hour winds	3 ponded	
2/16/2017	Darin Busby	12:10-13:45	64°F air temperature, 30–80 percent cloud cover, 3–5 mile-per-hour winds	No ponding	
2/23/2017	Erik LaCoste	08:30-10:00	60°F air temperature, 25 percent cloud cover, 2–4 mile-per-hour winds	1, 3, 5, 8, and 9 ponded	
3/2/2017	Erik LaCoste	12:15-14:00	70–72°F air temperature, no cloud cover, 3–6 mile-per-hour winds	1, 2, 3, 4, 5, 6, 7, 8, 9, 10, 11, 16, and 17 ponded	
3/9/2017	Erik LaCoste	10:30-11:00	70–72°F air temperature, 5 percent cloud cover, 1–5 mile-per-hour winds	1, 3, 5, and 8 ponded	
3/15/2017	Erik LaCoste	08:15-09:30	68–74°F air temperature, 10 percent cloud cover, 0–2 mile-per-hour winds	No ponding	
3/29/2017	Erik LaCoste	N/C	N/C	No ponding	
5/11/2017	Brian Parker	N/C	N/C	No ponding	
N/C = Not col	lected; °F = degrees	s Fahrenheit			

#### Survey Results

#### Hydrology

During the 2016–2017 wet season surveys, all ponded depressions observed within the project were mapped with a sub-meter-accurate global positioning system unit once the depression was observed to be ponded (see Figure 5). All ponded depressions were mapped by January 26, 2017. Depression 3 dried once but was inundated for the longest duration during the wet season surveys, for a minimum of 42 days. Depressions 5 and 8 were inundated for a minimum of 28 days; depression 9 for a minimum of 21 days; depressions 1, 4, 10, 11, and 12 for a minimum of 14 days; and depressions 6 and 7 for a minimum of 7 days. A total of two ponding periods were observed for depressions 2, 16, and 17, while depressions 13, 14, and 15 only experienced one period of ponding. All mapped depressions held water for a minimum period of 7 days. As of March 15, 2017, all depressions were observed to have been dry for more than 7 days. Photographs of all ponded depressions, including two general landscape views of the site, are provided as Attachment 1.

Ms. Stacey Love Page 9 June 7, 2017

Photographs taken on May 23, 2017, show some of the previously ponded depressions in a dry state, as the photographs were taken after the wet season.

#### Fairy Shrimp and Other Aquatic Wildlife Species Observed

One federally endangered vernal pool branchiopod species – San Diego fairy shrimp – was observed during the 2016–2017 wet season in one of the 17 ponded depressions within the project boundary. No other aquatic wildlife species were observed in any of the ponded depressions. Mature male and gravid female San Diego fairy shrimp were observed in ponded depression 1 on January 5, 2017, with the total number of individuals present estimated in the 10s. During this survey the maximum water depth for this feature was measured at 8 centimeters, and water temperature was 56 degrees Fahrenheit. Three males and one female voucher were collected and will be accessioned and hand-delivered to the Natural History Museum of Los Angeles County. USFWS was notified of the occurrence, and on January 11, 2017 approval was obtained to temporarily suspend surveys at ponded depression 1 until the feature held water for at least 48 days (Attachment 2). This amount of time would allow for detection of Riverside fairy shrimp (*Streptocephalus woottoni*) if present. Ponded depression 1 did not hold water for 48 consecutive days; therefore, further surveys were not conducted at this depression.

A summary of the wet season survey results is provided in Table 3 below. Field notes are provided as Attachment 3. Data for the San Diego fairy shrimp occurrence were submitted to the California Natural Diversity Database via email on April 20, 2017.

	Table 3 2016–2017 Wet Season Survey Results for the Beyer Park Development Project						
Ponded Depression	Description	Maximum Observed Depth (centimeters)	Water Temperature (degrees Fahrenheit)	Survey Results			
1	Artificial ditch within disturbed Diegan coastal sage scrub	12.25	56–57	San Diego fairy shrimp observed			
2	Disturbed land with tire tracks in bare ground	10	48-83	No vernal pool branchiopods observed			
3	Disturbed land with tire tracks	13	55–75	No vernal pool branchiopods observed			
4	Disturbed land with tire tracks in bare ground	20	54-69	No vernal pool branchiopods observed			
5	Disturbed land with tire tracks in bare ground	15	53–75	No vernal pool branchiopods observed			
6	Disturbed land with tire tracks in bare ground	12	53–78	No vernal pool branchiopods observed			
7	Disturbed land with tire tracks in bare ground	12	53–78	No vernal pool branchiopods observed			
8	Disturbed land with tire tracks in bare ground	15	53–76	No vernal pool branchiopods observed			
9	Disturbed land with tire tracks in bare ground	10	56-74	No vernal pool branchiopods observed			
10	Disturbed land with tire tracks in bare ground	6	61–71	No vernal pool branchiopods observed			
11	Disturbed land with tire tracks in bare ground	10	56-74	No vernal pool branchiopods observed			
12	Disturbed land with tire tracks in bare ground	7	57	No vernal pool branchiopods observed			
13	Disturbed land with foot traffic	10	53	No vernal pool branchiopods observed			
14	Disturbed land with foot traffic	12	51	No vernal pool branchiopods observed			
15	Disturbed land with tire tracks in bare ground	6	65	No vernal pool branchiopods observed			
16	Disturbed land with tire tracks in bare ground	8	58-61	No vernal pool branchiopods observed			
17	Disturbed land with tire tracks in bare ground	8	56-64	No vernal pool branchiopods observed			

Ms. Stacey Love Page 10 June 7, 2017

If you have any questions concerning the contents of this letter, please do not hesitate to contact me by phone at (619) 308-9333, extension 112, or by e-mail at kvalenti@reconenvironmental.com.

Sincerely,

Valenti

Kayo Valenti Biologist USFWS Permit TE-797665

cc: Darren Genova, City of San Diego Gretchen Eichar, City of San Diego Justin Garcia, California Department of Fish and Wildlife

KOV:eab

Attachment 1: Photographs Attachment 2: USFWS Authorization for Revised Survey Methods Attachment 3: Field Notes

#### **References Cited**

National Climatic Data Center

2017 1981 to 2010 Annual Climate Normals: Campo, Oceanside Airport, Ramona Airport, Rancho Bernardo, and San Diego Brown Field Stations. Retrieved from https://www.ncdc.noaa.gov/cdoweb/datatools/normal.

National Weather Service

2017a Season-to-Date Precipitation for Selected Stations: San Diego Lindbergh Field Station. Retrieved from http://www.wrh.noaa.gov/sgx/display\_text.php?product=LAXWRKPCP&title=Seasonal%20Rainfall

- 2017b Preliminary Monthly Climate Data for San Diego Brown Field Station. Retrieved from http://w2.weather.gov/climate/index.php?wfo=sgx on May 30, 2017.
- U.S. Fish and Wildlife Service (USFWS)

2015 Survey Guidelines for the Listed Large Branchiopods. May 31.

U.S. Geological Survey (USGS)

1996 Imperial Beach Quadrangle 7.5-Minute Topographic Map.

Ms. Stacey Love Page 11 June 7, 2017

I certify that the information in this survey report and attached exhibit fully and accurately represents my work.

alenti

<u>April 17, 2017</u>

Kayo Valenti Permit Number TE-797665

Date Date

<u>April 17, 2017</u> Date

Erik LaCoste Permit Number TE-115373-3.2

<u>April 17, 2017</u> Date

Darin Busby Permit Number TE-11537<del>3-3</del>

# ATTACHMENTS

# **ATTACHMENT 1**

Photographs



PHOTOGRAPH 1 Ponded Depression 1, Facing North-northwest, Taken on December 29, 2016



PHOTOGRAPH 2 Ponded Depression 2, Facing West, Taken on December 29, 2016

RECON



PHOTOGRAPH 3 Ponded Depression 3, Facing East, Taken on December 29, 2016



PHOTOGRAPH 4 Ponded Depression 4, Facing East, Taken on December 29, 2016

RECON



PHOTOGRAPH 5 Ponded Depression 5, Facing West, Taken on December 29, 2016



PHOTOGRAPH 6 Ponded Depression 6, Facing Northwest, Taken on May 23, 2017





PHOTOGRAPH 7 Ponded Depression 7, Facing Northeast, Taken on January 9, 2017



PHOTOGRAPH 8 Ponded Depression 8, Facing Southwest, Taken on January 9, 2017





PHOTOGRAPH 9 Ponded Depression 9, Facing South, Taken on May 23, 2017



PHOTOGRAPH 10 Ponded Depression 10, Facing Northeast, Taken on January 9, 2017





PHOTOGRAPH 11 Ponded Depression 11, Facing South, Taken on May 23, 2017



PHOTOGRAPH 12 Ponded Depression 12, Facing South, Taken on May 23, 2017

RECON



PHOTOGRAPH 13 Ponded Depression 13, Facing Northeast, Taken on May 23, 2017



PHOTOGRAPH 14 Ponded Depression 14, Facing South, Taken on May 23, 2017



RECON



PHOTOGRAPH 15 Ponded Depression 15, Facing West, Taken on May 23, 2017



PHOTOGRAPH 16 Ponded Depression 16, Facing Southwest, Taken on May 23, 2017





PHOTOGRAPH 17 Ponded Depression 17, Facing South, Taken on May 23, 2017



PHOTOGRAPH 18 General Site Landscape, Facing East, Taken on December 29, 2016





PHOTOGRAPH 19 General Site Landscape, Facing West, Taken on December 29, 2016



# **ATTACHMENT 2**

**USFWS** Authorization for Revised Survey Methods

From:	Zoutendyk, David <david_zoutendyk@fws.gov></david_zoutendyk@fws.gov>
Sent:	Wednesday, January 11, 2017 10:42 AM
To:	Brenna Ogg
Cc:	stacey_love@fws.gov; susan_wynn@fws.gov; patrick_gower@fws.gov;
	doreen_stadtlander@fws.gov; Kayo Valenti
Subject:	Re: Notification of San Diego Fairy Shrimp Presence - Beyer Park (RECON #8359)

Brenna,

We are ok with your proposal to temporarily cease sampling, monitor the duration of ponding at this feature, and reinitiate sampling only if the duration of ponding reaches 48 or more days.

Have you found any more ponding on site? thx

David

David A. Zoutendyk Division Chief U.S. Fish and Wildlife Service 2177 Salk Avenue Carlsbad, CA 92008 (760) 431-9440x222 (P) (760) 431-5901 (F) David Zoutendyk@fws.gov

On Wed, Jan 11, 2017 at 10:17 AM, Brenna Ogg <<u>bogg@reconenvironmental.com</u>> wrote:

Good morning,

I am just following up on my previous email and request.

Please let us know if we have your approval to either cease the current wet season survey or implement revised survey methods for the one depression in which we have identified San Diego fairy shrimp (see email below).

Thank you,

Brenna

From: Brenna Ogg
Sent: Friday, January 06, 2017 3:14 PM
To: 'stacey\_love@fws.gov'
Cc: Eichar, Gretchen (<u>GEichar@sandiego.gov</u>); Genova, Darren (<u>DGenova@sandiego.gov</u>); Kayo Valenti
Subject: Notification of San Diego Fairy Shrimp Presence (RECON #8359)

Good afternoon,

This is to notify you that we have confirmed presence of San Diego fairy shrimp (*Branchinecta sandiegonensis*) at a previously undocumented site – the western of the two depressions mapped in the attached pre-survey notification. Three male and one female vouchers have been collected.

At this time, we would like to request to cease surveys for this particular feature. Alternatively, at a minimum, we would like to request revised survey methods for this feature. Specifically, we could temporarily cease sampling, monitor the duration of ponding at this feature, and reinitiate sampling only if the duration of ponding reaches 48 or more days. Although based on the current water depth we do not expect Riverside fairy shrimp (*Streptocephalus woottoni*) to occur at this feature, this would ensure we have sampled at a time when that species has had sufficient time to reach maturity.

Please let us know whether we have your approval to cease the wet season survey or implement revised methods for this feature. Our next survey is scheduled for January 12, 2017.

If there is an alternate contact at USFWS that I need to notify, please let me know. The survey guidelines do not list an email address for this notification.

Thank you,

Brenna A. Ogg **RECON Environmental, Inc.** P 619-308-9333 ext. 118 F 619-308-9334

From: Stacey Higgins
Sent: Thursday, December 22, 2016 3:38 PM
To: 'stacey\_love@fws.gov'; 'DGenova@sandiego.gov'; 'GEichar@sandiego.gov'
Cc: Brenna Ogg
Subject: Pre-Survey Notification of Wet Season Fairy Shrimp Surveys for the Beyer Park Development Project – Request for Waiver of 15-day Notification (RECON Number 8359)

Per Brenna's request, attached is a PDF of the above-referenced letter. Please contact Brenna if you have any comments or questions.

Stacey Higgins Senior Production Specialist

## **RECON Environmental, Inc.**

1927 Fifth Avenue San Diego, CA 92101 P (619) 308-9333 x127 F (619) 308-9334

An Employee-Owned Company

Follow us on Facebook | LinkedIn | Twitter

# **ATTACHMENT 3**

**Field Notes** 

		Devel	opment		unity.	J. 17 U	1.e.Z.	Quad:	Imp	eria	Be	lach		nship	18.	2	Rang	02 We	St 36
Date: 12/29/(6	Time: 9'a		Kayo We	Ua len ather Co	h/- ndition	<u>t e. 7</u> 1 <b>s:</b> 0°	9766 6 clo.	55 2-8,	nph.	69°	/En	0: ]) <sup>*</sup>	30 M	m	78	» - 2	-8~,	on,5% (	clad
	UTM	Tem		Depth (		Sur Ar	face ea x m)		Crust	1					sects	,			Notes / Vouche information
Feature ID #	(Northing, Easting, Datum) WGS BU	Air	Water	Average	Est. Max.	Present	Est. Max.	Anostracans	Notostracans	Copepods	Ostracods	Cladocera	Coleoptera	Hemiptera	Diptera Culicidae	Diptera Chironomidae	Platyhelminths (flatworms)	Habitat Condition	
(WestPoor))	3602015.87, 115496408.82 3602174.56	69°	570	6	12.25	Mai	ped Mit Grs											0	Clear water, 8:14 bottom WP
(East Poil)	3602179,56 115496817.59 3602075.06,	74"	Research and address	Satu (ade	d —												- AND THE OWNER OF T		
)	115 496540.25 3602060.53	74,	59'	2	4.75	EX	ent											TT	Murky Weiter Swronded by B.
	115 496568.90 3602083.41	76°	640	2	4.0		pped									******		JT	Clear Water LOAM soils Murky water
5	115 496538,52	78°	62°	3	5.0		p p.e.											TT	Los n soils
																		41411-1411-1412-1412-141-1-1-1-1-1-1-1-1	

For habitat conditions use two letter abbreviation as follows: NP = Natural Pool, CP = Constructed Pool; UD = undisturbed, D = disturbed: with TT = tire tracks, T = trash, P = plowed; G = grazed, UG = ungrazed by: C = cattle, H = horses, S = sheep; AB = Algal blooms present. (Estimate grazing regime by height of grasses and forbs and density of hoof prints) LG = light grazing, MG = moderate grazing, HG = heavy grazing.

Date: 1/5/17	Time: 9:3	0 km	We	ather Co	nditior	79760 18: 100	"loclas	dui s	58°;	2-6	omp	<u>~</u>	12'	40p	M : 5	9°F;	100% c	(a) d; 0-2	mph: Raining
1	UTM	Temp		Depth (		Ar	face ea ĸ m)	)	Crusta						sects		inths ns)		Notes / Vouche information
Feature ID #	(Northing, Easting, Datum)	Air	Water	Average	Est. Max.	() Present	βEst. Max.	Anostracans	Notostracans	Copepods	Ostracods	Cladocera	Coleoptera	Hemiptera	Diptera Culicidae	Diptera Chironomidae	Platyhelminths (flatworms)	Habitat Condition	
1	See	28	5°	4	8	7×1.5	7×2.5	PRSAD	ravid f 10	नि		والمراجع والمراجع والمراجع			a thirt i studio dan tao sadanan	*****	-	D-Mar Dirit R	d. Romer & Race
2_	#1	58	NC	Satura	Ocm t-eet				unid Shen in the state of the internal descent	*****						angena ginapan jinina apar		++	Varcher 45
3		56	SA	6	8	6x2	6×4	August 100 hours - 110 and 111 and 111	*****									0-17.	Shaving training
Ч		58	NL	1.5	2.5	3.5×1.5	442		••••••••••••••••••••••••••••••••••••••		• • • • • • • • • • • • • • • • • • •				falagen genneget i tit staar j	·		イヤ	NO PAUNTIS
5	Y	28	56°	5	7	3 X1.5	3×3											TT	Morky water Spring tails
6	3602105.42	2.0	56°	Y	6.5	3x1.2	3×1.8										-	TT	Murky Water Spring tails, Do
7	3602100.36 115 496557.68	58	560	2	5	K1.8	2.7×12	<b>V</b> airnaac <sub>iopo</sub> <sub>200</sub> 000 ambalanta	ر مەرك <sup>ى ر</sup> اغان مەرمەر بىر مەركەر يەرە	- Johnson and Station and Stationard		randa al commonle de la common d				a stigned block have been the to be block	· indestation	TT	clear water, silty both spring tails
8	3602092.97 118 496538.33	59	56°	2	5	1.8×1	1,8×1,5	galacie a contra constante e constante	and a state of the			- toda a ta	Carried Street S	- progeting in the second second second	-23-6200791-17-770000000-00000		o helenousella	TT	Mukywater Spring talk
9	3602081.33 115 496522.57	59	56°	5	7.5	2.4×1.5	2.4×2.1						******	. Vichamb Consequences			<ul> <li>4 Statistical (Statistical Statistical St</li></ul>	TT	Muriy water Springtall
				• • • • • • • • • • • • • • • • • • •															

by: C = cattle, H = horses, S = sheep; AB = Algal blooms present. (Estimate grazing regime by height of grasses and forbs and density of hoof prints) LG = light grazing, MG = moderate grazing, HG = heavy grazing.

Photos taken \$ labeled

Tem iz 60 60° 60°	( <b>3°</b> ) qu ( <b>3°</b> ) qu Mater 	Depth Average J.o Ocm	Est. Max.	Sur A Dresent Dresent	no di	Anostracans	Crust Notostracans			Cladocera		Ins	ects	Diptera Chironomidae	inths ns)		Notes / Vouc information
00 00 90 90 90 90	NC NC	0 cm 4.0	0cm		-	Anostracans	Notostracans	Copepods	Ostracods	Cladocera	Coleoptera	Hemiptera	Diptera Culicidae	Diptera Chironomidae	Platyhelm (flatworr	Habitat Con	
60°	NC 61°	4.0		5.6m <sup>2</sup>													
60°	° 61°	4.0		5.602				1									
	NC	0			2:4.	Non	e —					***************************************		· · · · · · · · · · · · · · · · · · ·	·	TT/D	Spring territs (Learwe
1000		UCM		-				Notime (1999) Of chappe			and a second second second			a douard the glassification of a constraint of the second s	MARSON PRODUCTION	and the second	
	60°	3	6.5	3,7m²	2.4 X3.0	None	2	·	- And the second se							Π	springton i d Claim a d
65	NC	Ocm					Barrar aujas suor, medormel d'Arr	a parata ana ana ana ana ana ana ana ana ana	urbanan analasi si sanaan d	-				-Oliver-typesticity.com/special-			
	t		LIna	1.27	1.2X	N. 1 7			1000000-0000-000000 y	MANGONOGIIIANNO II		1999-1993-1993-1993-1993-1993-1993-1993				and the second sec	sprights pre
	ALL		6		1.5×	hoi	<u>e</u>									TT	Sprighils pro Clear with TUNDIC W Springte
5 600	612	2	3	1.4m2		NG	<u>~~</u> -	en personale and the second								TT	Clear worth
60	NC		2.5	0.3/1.5	0,341,5	NC.	10000000000000000000000000000000000000									TT	Rear Wate. 18 the Days Turked water
	NC	2	2.5	0.600.6	0,610,6	NC										TT	15-4in Ju
-																	-
	$(OO)^{2}$	$(O)^{\circ} NC$ $(O)^{\circ} (O)^{\circ}$	$\begin{array}{c ccccccccccccccccccccccccccccccccccc$	$\begin{array}{c ccccccccccccccccccccccccccccccccccc$	$\begin{array}{c ccccccccccccccccccccccccccccccccccc$	$\begin{array}{c ccccccccccccccccccccccccccccccccccc$	$\begin{array}{c c c c c c c c c c c c c c c c c c c $	$\begin{array}{c ccccccccccccccccccccccccccccccccccc$	$ \begin{array}{c} (60^{\circ} \ Nc \ Ocm \\ 60^{\circ} \ (61^{\circ} \ 2cm \ Hcm \ 1.2Y \ 1.2X \\ 1.8 \ 3.0 \ Ncm \\ 8.0 \ Ncm \\ 60^{\circ} \ (61^{\circ} \ 2cm \ Hcm \ 1.8 \ 3.0 \ Ncm \\ 1.8 \ Ncm \ 1.8 \ Ncm \\ 1.8 \ Ncm \ 1.8 \ Ncm$	$\begin{array}{c ccccccccccccccccccccccccccccccccccc$	$\begin{array}{c c c c c c c c c c c c c c c c c c c $						

ON Jan 9, 2017 Feature # 1, 2,84 were not Ponded Feature # 10 was mapped on Jan 9, 2017

r Project I	Name: 🕬 ermit Num	EZ PA	IRK D	Vildlife S       Ø/       Co	unty:	SANZ	)iè60	Quad:	Imi	ZJIA	i be	each	Tov	vnship	): 185		Range		Section
/19/2017	Time: 1:2	5 Pm	We	ather Co	ndition	-	3215 3 F	1-2	mPh	3	0%	Han	240	lou	05 . /	En0 3:0	OPIN	LeIF 2	1-4 15% clu
	UTM	Temp	o (°C)	Depth (	cm)	Surl Ar (m )	face ea		Crusta						sects				Notes / Voucher information
ure ID #	(Northing, Easting, Datum)	Air	Water	Average	Est. Max.	Present	Est. Max.	Anostracans	Notostracans	Copepods	Ostracods	Cladocera	Coleoptera	Hemiptera	Diptera Culicidae	Diptera Chironomidae	Platyhelminths (flatworms)	Habitat Condition	
2		43	DR.4			с ем											>	DITT	bry
6		63	69	2.5cm			See Previou	s No										D,T, TT	Mirky water
7		43	68	3.0 cm	See Previor	6.4	See Pleuine	NO								a		D,T	Mirky water
B		63	67	3.5cm	Sec Previous		See Previous	NO									A	D,T	Mirky Water
9		63	67	4.5cm	/1	6.0	11	NO						4120-14-9			à	D,TT	Misky water
12		63	-	0.5 cm	4	0.2	11	No									~>	D,TT	MIRKY Water
11		63	66	2.0cm	28	3,6	11	NO									3	DITT	Mirky water
5		63	63	4,5 cm	(/	15.0	11	NO	e	·							-7	D, TY	mirke water
3		63	63	3D cm	11	20.0	n	NO							-			D, 77,7	- Minky water
4		62	46	3.5 cm	11	27.5	11	NO							a (		7	D,TT	Mirky wheter
10		61	66	115 cm	11	3.0	11	NO									->	D,TT	Mirky water
/																	-		STILL PONDED

ill in abbreviated names of Anostracans and Notostracans, for all others indicate presence with a check mark. Anostracan and Notostracan Abbreviations: Use first two letters of genus and species name C = Linderiella occidentalis, BRLI = BranchInecta lindahii). :at conditions use two letter abbreviation as follows: NP = Natural Pool, CP = Constructed Pool; UD = undisturbed, D = disturbed: with TT = the tracks, T = trash, P = plowed; G = grazed, UG = ungrazed

:at conditions use two letter abbreviation as follows: NP = Natural Pool, CP = Constructed Pool; UD = undisturbed, D = disturbed: with TT = the tracks, T = trash, P = plowed; G = grazed, UG = ungrazed :attle, H = horses, S = sheep; AB = Algal blooms present.

e grazing regime by height of grasses and forbs and density of hoof prints) LG = light grazing, MG = moderate grazing, HG = heavy grazing.

Page 1 of Z

Apper	ndix 1. U.	S. Fisl	h and	Wildlife S	Servic	e – Da	ita Sh	eet foi	r Wet	Seas	son	Sum	vevs	For	Liste	ed La	rae E	Branchio	pods	
r Project	Name: Bey	per Par	K DEI	/. Co	unty:	San Die		Quad:						vnship	185		Range	e: 62w	Section:	
EYOR / P	ermit Num	iber:		K LACO.				>3 - 3	3,2											
1/26/17	Time: Oe	330	We	ather Co	ndition				Alth	PT	60	/	ehr.	> 11	30	١	- ZM	ph o	To clouds.	
	UTM	Tem	p (°C)	Depth	(cm)	Surl Ar (m >			Crusta	acean	is /			Ins	sects		iinths ns)	Idition	Notes / Voucher information	
ture ID #	(Northing, Easting, Datum)	Air	Water	Average	Est. Max.	Present	Est. Max.	Anostracans	Notostracans	Copepods	Ostracods	Cladocera	Coleoptera	Hemiptera	Diptera Culicidae	Diptera Chironomidae	Platyhelminths (flatworms)	Habitat Condition		
2		62	43	3.0 01	10.0	a4.0	15×20	DNS							a an		$\rightarrow$	TT	New Innunda	tion -D.N.S.
13	see Trimble	62	53	2.5 cm	10.0	4.0	3,0	DNG	_								10	D. Foot. Traffic	New Feature	
14	September	43.	51	2.5 Cm	12.0	2.0	6.0	DNS	-						And Telephone and the second	Commission of the American	>	D, Root. Faffic	New Feature	L.
Le		64	53	4.0 cm	120	4×2 8,0	9.0	NO					a a se a	hanning a states	and all provided as	ACT OF AND DRAWING	~ ?	D, TT	No Life	
7+00		64	53	2.5 cm	12.0	24.0	6+5 30.0	NO							and a second second at		$\geq$	DITT	NO LIFE	
00		64	53	4.0 cm	13.0	312	7.0	No									~>	D,TT	NO LIFE.	
		64	56.	30	0.0	2×2 4.0	4.0	No									->	D, TT	NO LITER.	
12		44	57	3.0	7.0	0.541	0.5	No								a sector and a Colorador		DIT	Nolike	
9		44	57	3.5	9.0	3×4 12.0	14.0	NO	Name of Concession, Name		1997 - 1997		All Section Statements	Constant of Constant	Martine and a second second	daman kana kana kana kata kata kata kata ka	~7	D,FF	No Life.	
5		64	53	5.0.	12.0	5+3,0	15.0	No									>	DTT	Some KIND OF WOOD White, 1.00Cm Long.	2hr
3.		64	55	2.5	8.0	1×82 400	400,0	No	Mage residence of the second				and the second	en gant tall a same	n-ora societates	and a state of the second s	-7	DTT	NOLIPE	
Mar 4		64	54	6.5 cm	20.0	19×4 76.0	86.0	NO									3	D,TT	NOLAE	
10		65	61	2.0	6.0	225	12.0	No									-7	DITT.	Hardigrade	(water benrs
15	Sternisle	45	65	1,5	6.D	1,0×0,9	5.0	DN4										-D.TT	an in an	

ill in abbreviated names of Anostracans and Notostracans, for all others indicate presence with a check mark. Anostracan and Notostracan Abbreviations: Use first two letters of genus and species name )C = Linderiella occidentalis, BRLI = Branchinecta lindahli).

:at conditions use two letter abbreviation as follows: NP = Natural Pool, CP = Constructed Pool; UD = undisturbed, D = disturbed: with TT = tire tracks, T = trash, P = plowed; G = grazed, UG = ungrazed attle, H = horses, S = sheep; AB = Algal blooms present.

B grazing regime by height of grasses and forbs and density of hoof prints) LG = light grazing, MG = moderate grazing, HG = heavy grazing.

Feature 13 - new ponded area. Feature 14 - new ponded area - 23. Feature 15 - New PONDED WREA

DNS= DID not Survey

Apper	ndix 1. U.	S. Fish	n and N	<b>Vildlife</b>	Servic	e – Da	ita Sh	eet for	Wet	Seas	son	Surv	veys	For	Liste	d La	rge B	ranchio	pods
or Project	Name: Be	yer PA	rk Dei	J Co	unty:			Quad:					Tow	/nship	:		Range	:	Section:
EYOR / P	ermit Num	ber:	Brik	LALOS	b-e :	TB-11	537	3-3.7											
1/26/17	Time:		We	ather Co	nditior	ns:													
	UTM	Temp	o (°C)	Depth	(cm)	Ar	face ea x m)		Crusta	acean	S			In	sects		iinths ms)	Idition	Notes / Voucher information
ture ID #	(Northing, Easting, Datum)	Air	Water	Average	Est. Max.	Present	Est. Max.	Anostracans	Notostracans	Copepods	Ostracods	Cladocera	Coleoptera	Hemiptera	Diptera Culicidae	Diptera Chironomidae	Platyhelminths (flatworms)	Habitat Condition	
14	See Trimple	66	5%	4.0	8,0	30	12.5 kg 40	DNS									C	= D,TT	New Feature
17	See Trimsle	hee.	50	4.5	3.0	2014	90.	DNS				20072300040700044				and a strength of the second	~>	DIT	New Feature
															*********		·		

ill in abbreviated names of Anostracans and Notostracans, for all others indicate presence with a check mark. Anostracan and Notostracan Abbreviations: Use first two letters of genus and species name C = Linderiella occidentalis, BRLI = Branchinecta lindahli).

:at conditions use two letter abbreviation as follows: NP = Natural Pool, CP = Constructed Pool; UD = undisturbed, D = disturbed: with TT = tire tracks, T = trash, P = plowed; G = grazed, UG = ungrazed :attle, H = horses, S = sheep; AB = Algal blooms present.

grazing regime by height of grasses and forbs and density of hoof prints) LG = light grazing, MG = moderate grazing, HG = heavy grazing.

16, 17 = New Features -

DNS= DID not Sample.

Page OFZ

r Project	Name: <sub>Fey</sub> ermit Num	KerPavl	KDEV E	RIK U	unty:		-	Quad:	1711百	TAL	Beae	L	Tov	vnship	"/85		Range	62W	Section:
12/17	Time: 0		We	ather Co	nditior	<u>c 1</u> 1s: 64	F/1-	2mp4/	20%	do	uds	11	10:3	30	661	2 2.	4,	10% cl	levels-
ขะงไ <i>รามขะเหมือสมมองคม</i> ากก <i>าร</i> จะจะ	UTM	Temp	o (°C)	Depth	(cm)	Suri Ari (m >	ea		Crust	acear	s				sects				Notes / Voucher information
ure ID #	(Northing, Easting, Datum)	Air	Water	Average	Est. Max.	Present	Est. Max.	Anostracans	Notostracans	Copepods	Ostracods	Cladocera	Coleoptera	Hemiptera	Diptera Culicidae	Diptera Chironomidae	Platyhelminths (flatworms)	Habitat Condition	
2	Dry.	64		na adara da ang sa	an a	Andreastande	a <b>An C</b> haire	an a	etter sonderste	en an	e Time Prices	anara)	at some me	enia sterio	an a	20170.0°030*		DTF	Dry-
13	Dry	44	-	nation for the second	entranear por taki tekn	and the second states of the	annes e Million	and comparative states	the result of the second s	e politiciane d	an management	tario 20075	and the state of the	372-5-0-2142.8-9e	WITH COMPANY	a la sur la caractería	an an the second se	UN	Dry
14	Dry	64	allow, or which a	ananta a <mark>utorat</mark> i di 1919 a.a.	ana ang panasa sa	a's an is Maintain (a 1994)	antan a manana	in the grant of the light of the second s	anan sa	agenera avalta	Participation of the state	NCROTHERNAL	an a	Second States	kan salamat Nati Anta	o maconini crasuni	and the	UD	Duy
6	Dry	64	Landon Magazith	kalindettiinedalline <sup>ts</sup> toorjattatiinee	and an electric state	and the second	National Statements	ang tao	مىلغاندىكەن <u>ت</u> ارىمۇ «تۈركىزىن	tunga serinta a st	washiringi	e descharzen	na ang ma	escentrations.	artuitestestest	and some state of the source o	~~>>	D,TT,T	MUD ONLY
7	DM	64	WARDWICH WARD	اری کورو کردو کردو اور می ورو و می ورو و می ورو و می ورو و می مرکز کردو کردو کردو کردو می ورو و می و می و می و می و می و می و		characteric table as t	<sup>Walaba</sup> dh waa	and and an and the second of a	angga a an a mahang	aranan sa ka	narwesterant of	anta l'Estatoria	CALIFORNIA LA COMPANY	(helder) - tradi <sub>de</sub> ring pr	an terreserie feature	a 3000000000000000000000000000000000000	and the second	り,17	MUD only
3	-	1e-1	567	1.25 cm	13	0.5	7.0	*Wanners & Barrada et an 197			CTC AND	ptor, (1000-04,07)	ana		aanaa isi waxaa aha	CONTRACTOR OF	~~~>	DITT	YEM MIRKY NO
ι	DIN	64	Manufacture and Annual State	and the second se		an Charlenger and an		one estation character	articular (magnetic	C POPULATION DE PLOT	and the second second	wa wa kata		Seal (12 era bei line	eachaire cuire tha shin	a kan serangan seban kan seban Seban kan seban kan s	~~~~~~~~~~~~~~~~~~~~~~~~~~~~~~~~~~~~~~~	D,TT	Der
12	Dry	44	Phathaconality	and an and the second	and second second	an a	to Sille Land MAR	and when the supervised	anon tabahan sa	and an an easy	Printerson	5.495-525-694-5	antinantina	and for same	ka ka mangangain	alanan matta	~~~~~~~~~~~~~~~~~~~~~~~~~~~~~~~~~~~~~~~	DITT	D14
9	Diry	44	Name of Street, or other	and boy and a state of the stat	No. of Contract of	n al ha tanan ayar, dariya kanga	andre an an Islanda		epurce inclusion of the test	encounter con	1.34477 1.75.0446(1)(1)	ennergi johe dat te	art, manie (de Pol	and the second second	terioscialis. Autoritari	e electrolic e se castal	>	D, Tr	muo only
5	Dry	64	press (q.a.).di	and an and a second state of the second state of	Standard program de concerta las Segun	a antipas any and a second	and the state of the state	Scorence and the	New Yorks	and the second second	ne sjoner forstande	neerenant	overstand	tan serana se	فالتهدية ورفع يستحسب	a kanadis Menalikan		D, TT	mub only
3	-	Cech	56P	3.0	8.0	4 x2 8,0	40,0	-									-7	D,TT,T	Very mirka, No L
.4		45	57F	2.5	20	912.5	85.0	-		-	1997 - Sant L. Prop. 19	nin a der linde sind i der der		المالحة معد معدوم	and the second second	Christophinisterio	-7	D,TT	MIRKY, NO LIFE
10	Dry	64	Sal Constant Andrews	paganan at some song paga	a Sina Walata Sinda Kardi	$= e^{i \frac{1}{2} \left[ \frac{1}{2} + \frac{1}{2} \left[ \frac{1}{2} + \frac{1}{2} \left[ \frac{1}{2} \left[ \frac{1}{2} \left[ \frac{1}{2} + \frac{1}{2} \left[ \frac{1}{2} \left[ \frac{1}{2} + \frac{1}{2} \right] \right] \right] + \frac{1}{2} \left[ \frac{1}{2} \left[ \frac{1}{2} \left[ \frac{1}{2} \left[ \frac{1}{2} + \frac{1}{2} \right] \right] \right] + \frac{1}{2} \left[ \frac{1}{2} \left[ \frac{1}{2} \left[ \frac{1}{2} \left[ \frac{1}{2} + \frac{1}{2} \right] \right] \right] + \frac{1}{2} \left[ \frac{1}{2} \left[ \frac{1}{2} \left[ \frac{1}{2} \left[ \frac{1}{2} + \frac{1}{2} \right] \right] \right] + \frac{1}{2} \left[ \frac{1}{2} \left[ \frac{1}{2} \left[ \frac{1}{2} \left[ \frac{1}{2} + \frac{1}{2} \right] \right] \right] + \frac{1}{2} \left[ \frac{1}{2} \left[ \frac{1}{2} \left[ \frac{1}{2} \left[ \frac{1}{2} + \frac{1}{2} \right] \right] \right] + \frac{1}{2} \left[ \frac{1}{2} \left[ \frac{1}{2} \left[ \frac{1}{2} \left[ \frac{1}{2} \left[ \frac{1}{2} \left[ \frac{1}{2} + \frac{1}{2} \right] \right] \right] \right] + \frac{1}{2} \left[ \frac{1}{2} \left[ \frac{1}{2} \left[ \frac{1}{2} \left[ \frac{1}{2} \left[ \frac{1}{2} \left[ \frac{1}{2} + \frac{1}{2} \right] \right] \right] \right] + \frac{1}{2} \left[ \frac{1}{2} \left[ \frac{1}{2} \left[ \frac{1}{2} \left[ \frac{1}{2} \left[ \frac{1}{2} \left[ \frac{1}{2} \right] \right] \right] \right] + \frac{1}{2} \left[ \frac{1}{2} \left$	alasie strates in	1575 P <sup>2</sup> 9172.a <sup>m</sup> (2.585 24.786)	ang sa ang sa	ll ar sesessitere	epine Antoniola	264CMP201		annes tasanis	the Costal and entropy	and more particular	www.com	D,TT	mui) only
15	DM	64		and the second		Contraction of the Owner of the	an a		ويوسوسوه فاستناع فالمراجع	Reserved to 2019	n Miller and Miscari	enna util scutti	ant second at the gap	لا يَدْهَيْنَ إِسْرَاحَةُ	a an	Contract Controls	antistes App	D. TT .	

ill in abbreviated names of Anostracans and Notostracans, for all others indicate presence with a check mark. Anostracan and Notostracan Abbreviations: Use first two letters of genus and species name )C = Linderiella occidentalis, BRLI = Branchinecta lindahli).

:at conditions use two letter abbreviation as follows: NP = Natural Pool, CP = Constructed Pool; UD = undisturbed, D = disturbed: with TT = tire tracks, T = trash, P = plowed; G = grazed, UG = ungrazed :attle, H = horses, S = sheep; AB = Algal blooms present.

grazing regime by height of grasses and forbs and density of hoof prints) LG = light grazing, MG = moderate grazing, HG = heavy grazing.

Page 2 & Z

Appen	dix 1. U.	S. Fish	and V	Vildlife S	Servic	e – Da	ta Sł	neet for	Wet	Seas	son	Sur	veys	For	Liste	d La	rge E	ranchio	pods
r Project	Name: Bo	ter PAUL	k Dev	Co	unty:			Quad:					Tov	vnship	):		Range	);	Section:
'EYOR / P	ermit Num	ber:														201002			
2/2/17	Time:		We	ather Co	ndition	IS:													
	UTM	Temp	(°C)	Depth	(cm)	Surf Arc (m >			Crusta	acean	S			In	sects		ninths ms)	Idition	Notes / Voucher information
ture ID #	(Northing, Easting, Datum)	Air	Water	Average	Est. Max.	Present	Est. Max.	Anostracans	Notostracans	Copepods	Ostracods	Cladocera	Coleoptera	Hemiptera	Diptera Culicidae	Diptera Chironomidae	Platyhelminths (flatworms)	Habitat Condition	
16	Dry	65		and the second	ورجا ليستر المحاول والمحاول والمحاول والمحاول والمحاول والمحاول والمحاول والمحاول والمحاول والمحاول و			to a second case property constitution	and the second			Constant Sectors	enter a thi canadra ata	ar bertaanster, praam	an a' san an tao an	e an he i seannaí agus a	7	DITT	MUD
17	Drij	65							(a., a and it is a second of				and interview of the		the and a second se	an a		D,TT	MUD.
(	still v	ery in	INDA	ΈÙ															
		2																	
BARREN ALL ACCOUNTS OF ALL ACCOUNTS																			

ill in abbreviated names of Anostracans and Notostracans, for all others indicate presence with a check mark. Anostracan and Notostracan Abbreviations: Use first two letters of genus and species name )C = Linderiella occidentalis, BRLI = Branchinecta lindahli). :at conditions use two letter abbreviation as follows: NP = Natural Pool, CP = Constructed Pool; UD = undisturbed, D = disturbed: with TT = tire tracks, T = trash, P = plowed; G = grazed, UG = ungrazed

attle, H = horses, S = sheep; AB = Algal blooms present.

a grazing regime by height of grasses and forbs and density of hoof prints) LG = light grazing, MG = moderate grazing, HG = heavy grazing.

Appen	dix 1. U.S	3. Fish	and W	/ildlife S	Service	e - Dat	a She	et for	Wet	Seas	son s	5urv	eys	ror	Liste	d Lai	Range:	ranchio		
Project	Name: Bey	er Phril	LDEV	Co	unty:	SD		Quad:	Frut	EN14	L Be	ach	1000	/	Liste B5			GZW	36	
EYOR / P	ermit Num	ber:	ERIK	LACOS	ste -	TP-11		3-3:	2	6					10	702				
2/9/17	Time: 9	15	Wea	ather Co	ndition	s: 60	ÎF	2-4	10	20	/ 0	000	Avv	∧ ,	10-1	0	1-2	0%	clouds.	
4-47	UTM	Temp	(°C)	Depth	(cm)	Surfa Are (m x	a		Crusta	acean	S			In	sects		ninths ms)	ndition	Notes / Voucher information	
re ID #	(Northing, Easting, Datum)	Air	Water	Average	Est. Max.	Present	Est. Max.	Anostracans	Notostracans	Copepods	Ostracods	Cladocera	Coleoptera	Hemiptera	Diptera Culicidae	Diptera Chironomidae	Platyhelminths (flatworms)	Habitat Condition		
l	Drey																	DIF	DRy.	
13	11																			
14	1]													<u> </u>						
10	t/																			
7	11									ļ	ļ			ļ						
00	[]																			
] [	U İ									<b>_</b>				-						
12	11																			
9	11		ļ																	
53	11					1 A J N 15	Fil												Tarbigrades - wa	ter Beur
3		GF	(elet	2.5	7.0	3×0.25	Red	, NG					-					D, 17	In a grant a	-
Ą	ιſ				_								-							-
10	ιl				_						-	-	-	-						-
15	( <i>l</i>														1				enus and species name	-

C = Linderiella occidentalis, BRL) = Branchinecta lindahli). at conditions use two letter abbreviation as follows: NP = Natural Pool, CP = Constructed Pool; UD = undisturbed, D = disturbed: with TT = tire tracks, T = trash, P = plowed; G = grazed, UG = ungrazed attle, H = horses, S = sheep; AB = Algal blooms present. grazing regime by height of grasses and forbs and density of hoof prints) LG = light grazing, MG = moderate grazing, HG = heavy grazing.

Y

· Project	ndix 1. U.S Name: Bey	o. risi		Co	unty:	<u>e - De</u>		Quad:	aver	0000	5011		Tov	vnship	):	in Ci	Range:	CHIGIN	Section:	
EYOR / F	Permit Num	ber:	Dri	KLAG	oste								- <b>I</b>							
2/9/17	Time:		We	ather Co	ndition	s:														
	UTM	Temp	o (°C)	Depth	(cm)		face ea k m)		Crusta	acear	S			In	sects		iinths ms)	Idition	Notes / Voucher information	
ire ID #	(Northing, Easting, Datum)	Air	Water	Average	Est. Max.	Present	Est. Max.	Anostracans	Notostracans	Copepods	Ostracods	Cladocera	Coleoptera	Hemiptera	Diptera Culicidae	Diptera Chironomidae	Platyhelminths (flatworms)	Habitat Condition		
16	DRY					-														
17	tl																			
	DR-1-																		Dry Far First for DECEMBER	nt S
																14				]
																				]
																				1
														1						1
					-															1

III in abbreviated names of Anostracans and Notostracans, for all others indicate presence with a check mark. Anostracan and Notostracan Abbreviations: Use first two letters of genus and species name )C = Linderiella occidentalis, BRLI = Branchinecta lindahli).

at conditions use two letter abbreviation as follows: NP = Natural Pool, CP = Constructed Pool; UD = undisturbed, D = disturbed: with TT = tire tracks, T = trash, P = plowed; G = grazed, UG = ungrazed attle, H = horses, S = sheep; AB = Algal blooms present.

3 grazing regime by height of grasses and forbs and density of hoof prints) LG = light grazing, MG = moderate grazing, HG = heavy grazing.

Sheet 1 of 2

Appen	dix 1. U.	S. F	ish	and	Wildli	fe S	Serv	ice	-	Dat	a	She	et	for	Wet	Sea	son	Sur	veys	Fo	Liste	ed La	rge	Bra	anchio	pods
Site or Project	Name: Be	Yer	- f	ark		Co	unty	:	5	D	)	(	Qua	d:	Im	perig	17	Racl	To	wnshi	"185		Ran	ge:	2 W	Section: 36
SURVEYOR / P	ermit Num	ber	:	Dar	in B	ust	DY	4	E	1	15	37	13-	3		1										
Date: 2/16/17	Time: 12:	10		We	ather	Co	nditi	ons	s: 6	;4 F	13	æ5	imp	h,	304	cloud	s, Ø	preci	è/	end	13:4	5,6	YF,	80	1% clave	5, P precip
	UTM	Te	emp	(°C)	De	pth	(cm)			Are m x	а				Crusta	acear	IS			In	sects		hinths	0	Idition	Notes / Voucher information
Feature ID #	(Northing, Easting, Datum)	Air		Water	Average	0	Est. Max.		Present		Fet Max		Anostracans		Notostracans	Copepods	Ostracods	Cladocera	Coleoptera	Hemiptera	Diptera Culicidae	Diptera Chironomidae	Platyhelm	(ndtwol	Habitat Condition	
1		6	4	N/A	N	A	Seen	rs?	N/	A	er a	ents.	N/	1										-	$\rightarrow$	Muddy, no ponding- No evidence of shring
2				1			1				1		)													DRY
3																										Modely, no pending- No evidence of shrimp
4													1													DRY
5														Π												DRY
6																										DRY
7																										ORY
8																										DRY
9																										DRY
10								Π																		DRY
11								Π																		DRY
12								Π																		DRY
13		Π												,												DRY
14		V		J		V		V	1		1	/	1	/												DRY
Notes: Fill in abbreviate						for all	othen	s ind	icate	e pres	send	æ wi	th a c	heck	k mark.	Anostr	acana	and No	tostra	can Ab	breviatio	ns: Use	first to	wo le	tters of ge	nus and species name

(e.g., LIOC = Linderiella occidentalis, BRLI = Branchinecta lindahli). For habitat conditions use two letter abbreviation as follows: NP = Natural Pool, CP = Constructed Pool; UD = undisturbed, D = disturbed: with TT = tire tracks, T = trash, P = plowed; G = grazed, UG = ungrazed by: C = cattle, H = horses, S = sheep; AB = Algal blooms present.

(Estimate grazing regime by height of grasses and forbs and density of hoof prints) LG = light grazing, MG = moderate grazing, HG = heavy grazing.

\* CAGN Vocalizing: 32.55809, -117.03615

Sheet Zof Z

1

Appen	dix 1. U.	S. Fish	and V	Vildlife \$	Servic	e – Da	ta Sh	eet for	Wet	Seas	son	Surv	/eys	For	Liste	d La	rge B	Branchio	pods	
Site or Project	dix 1. U. Name: 8	eyer	Park	Co	unty:	5.0		Quad:	Impe	ml	Seal	ch	Tow	vnship	185		Range	: 62u	S	ection: 36
SURVEYOR / P	ermit Num	ber:	Darin	Busby	(TE	115	373-	3)	1											
Date: 2/16/17	Time:		Wea	ather Co	ndition	s:		/												
	UTM	Temp	o (°C)	Depth	(cm)	Ar	face ea k m)		Crusta	acean	IS			In	sects		ninths ms)	ndition		/ Voucher mation
Feature ID #	(Northing, Easting, Datum)	Air	Water	Average	Est. Max.	Present	Est. Max.	Anostracans	Notostracans	Copepods	Ostracods	Cladocera	Coleoptera	Hemiptera	Diptera Culicidae	Diptera Chironomidae	Platyhelminths (flatworms)	Habitat Condition		
15		64	NA	N/A	ye of	N/A	presob	N/A				_				_	->		DRY	1
16					Ň		1	1											Muddyno Ne evider	pondung. Le of shring
17			Ŵ	$\downarrow$	V	¥	1	$\downarrow$											11	(ľ
		1																		
					÷'															
																				-
										1.1										
Notes: Fill in abbreviate (e.g., LIOC = Linderiella For babitat conditions is	occidentalis, BR	RLI = Bran	chinecta li	ndahli).																

Istructed Pool, OD unuistui u duka, i u di 511, r by: C = cattle, H = horses, S = sheep; AB = Algal blooms present. (Estimate grazing regime by height of grasses and forbs and density of hoof prints) LG = light grazing, MG = moderate grazing, HG = heavy grazing.

A	-R*- 4 18			A		,														7
Appen or Project	idix 1. U. Name: Be	JANI PA	n and y		servic ounty:	<u>e – Da</u> SD.	ata Sh	eet fo Quad:	IMP.S	Sea	son	Sur		Nnshi		ed La	rge E Rang	Branchic e: 42w	Section:	-
EYOR / P	ermit Nur	iber:	Brik	LACOS			537			1<(146-	Deal	ch			10	5		4200	36	-
2/23/17	Construction of the local data and the local data a	30 A	We	ather Co	ndition	is: 6	OF 1	2-4 m	iph	25%	5 de	N	1							
	UTM		p (°C)	Depth		Sur Ar	face ea x m)		Crust			in and		In	sects		inths ns)	dition	Notes / Voucher information	
ure ID #	(Northing, Easting, Datum)	Air	Water	Average	Est. Max.	Present	Est. Max.	Anostracans	Notostracans	Copepods	Ostracods	Cladocera	Coleoptera	Hemiptera	Diptera Culicidae	Diptera Chironomidae	Platyhelminths (flatworms)	Habitat Condition	An	
2		60	DRY		-										the Management of the Owner, Care		2	DTT	MOIST WEET Soil - No	o Shanding wat
13			MUD														$\rightarrow$		MOIST Soil OI	rly
14			muD													a and a second second	-		moist soil 6nd	P
Ce			MUD												Allow on all the second second second		~>	DITT	moist soil on	V
7			MUD													-	~>	DITT	MOIST Soil onl	× .
0		61	59	2.0 cm	4.5	1.0 11	8.0 M	-								·····	>	DITT	Recent Fill, So	na ll
(			MUI)								-						->	DT7	MOIST MUD	1
12			Dry															DTT	Dry	
9		61	50	1.0 cm	2.0 cm	2.0 m2	10 M					-					$\rightarrow$	DTT	recently DRIV	en through .
5		61	58	Biocon	9.000	JAPM	16 Mt	-										DIT	MIVKY -	
3		Ce l	55	4.0 cm	13,000	$12 M^{2}$	2002	-									->	DIT	clear water	
4			Dry						_								7	D,TT	DRY.	
D			MUD	Constant and a												-	>	DIT	MUD	
15			Dry														->	DTT	DRY	
Il in abbreviated	names of Anos	stracans a	nd Notostr	acans, for all	others in	dicate pre	esence wi	th a chec	k mark.	Anostr	acan a	ind No	tostrac	an Ab	breviatio	ns: Use	first two	letters of a	nus and species name	1

C = Linderiella occidentalis, BRLI = Branchinecta lindahli). at conditions use two letter abbreviation as follows: NP = Natural Pool, CP = Constructed Pool; UD = undisturbed, D = disturbed: with TT = tire tracks, T = trash, P = plowed; G = grazed, UG = ungrazed attle, H = horses, S = sheep; AB = Algal blooms present. 3 grazing regime by height of grasses and forbs and density of hoof prints) LG = light grazing, MG = moderate grazing, HG = heavy grazing.

Project	ndix 1. U. Name: Bey	er Zri	K HE	U. Ce	ounty:			Quad					Tov	vnshij	):		Rang	9:	Section:
EYOR / P	ermit Num	ber:	- 1/-	<u>_</u>				******									L		
2/23/17	Time:		We	ather Co	onditior	ns:													
	UTM	Tem	p (°C)	Depth	(cm)	Ar	face rea x m)		Crust	acear	າຣ			In	sects		inths ns)	dition	Notes / Voucher information
ure ID #	(Northing, Easting, Datum)	Air	Water	Average	Est. Max.	Present	Est. Max.	Anostracans	Notostracans	Copepods	Ostracods	Cladocera	Coleoptera	Hemiptera	Diptera Culicidae	Diptera Chironomidae	Platyhelminths (flatworms)	Habitat Condition	
14			MUD		-												$\rightarrow$	DIT	
17			MUD	-													->	DIT	
1		60	56	5 cm	10 cm.	60 m <sup>71</sup>	100 mP										~	2,	Filleo AbAIN Re (17,2/18,2/19
																	· ·		

at conditions use two letter abbreviation as follows: NP = Natural Pool, CP = Constructed Pool; UD = undisturbed, D = disturbed: with TT = tire tracks, T = trash, P = plowed; G = grazed, UG = ungrazed attle, H = horses, S = sheep; AB = Algal blooms present. 3 grazing regime by height of grasses and forbs and density of hoof prints) LG = light grazing, MG = moderate grazing, HG = heavy grazing.

Dage 122

2001 CO. CO. CO. CO.	r Project	ndix 1. U. Name: Keys	er par	K DEV	Co	unty:	SD	. (	Quad:				2011 C. 199	Tow	nship	185		Range	ezw	Section:
		Permit Num		ERIK	LACOSTE	TE.		173-			-								~	
ate:	3217	Time: 12	15	We	ather Co	nditior	is: 7	07	3-6M	Ph D	701	2:	00	72	P.F	3-6	mpf	~ 0'	70	
		UTM	Tem	p (°C)	Depth	(cm)	Ar	face rea x m)		Crust	acean	IS			Ins	sects		iinths ns)	dition	Notes / Vouche information
	ure ID #	(Northing, Easting, Datum)	Air	Water	Average	Est. Max.	Present	Est. Max.	Anostracans	Notostracans	Copepods	Ostracods	Cladocera	Coleoptera	Hemiptera	Diptera Culicidae	Diptera Chironomidae	Platyhelminths (flatworms)	Habitat Condition	
and a second	N/R		Fo	83	1.0 UM	10°cm	1.0 M	30 m	*								-	$\geq$	D, TT	heavy new Disturbance
3	VII	Dry																		MUDDY only
4	N/	DVM																		murby och
D	7		71	78	2.5 cm	10°cm	6ªm	A A								anana		>	DIT	very mirky.
7	8		71	78	3.5 cm	8 cm	子的	rt.										->	DTT	Very mirky
8	VA		11	74	4.5 cm	1500	, h	7¢m	-									->	D,TT.	Very Mirky
11	Stree		71	74	215 cm	10 cm	0.25 m											~	DTT	Vory Mitlen "
12	GU GU	Dry					(BMA)	HEMA												Dry.
9	1B		71	74	2.5 cm	10 cm	6Pm	14m										$\rightarrow$	D,TT	Very Mirley
5	R.		TI	70	4.5 cm	15cm	17	山							and the second second	and the second second second	10 Million Parent Balance	~~>	D,TT	Very MIRKY
3	W		71	13	3.0 CM	1 . /	10 <sup>4</sup> m											P	P,T,	mirky
4	VID		1	69	4.0 cm	15cm	204	85 m	-									- 7	DITT	Verymirky
0	W		72	171	1.0 cm	1,	1 th											->	DIT	Semi Clear
16	We	DIX																		MUD

Notes: Fill in abbreviated names of Anostracans and Notostracans, for all others indicate presence with a check mark. Anostracan and Notostracan Abbreviations: Use first two letters of genus and species name

(e.g., LIOC = Linderiella occidentalis, BRLI = Branchinecta lindahii). For habitat conditions use two letter abbreviation as follows: NP = Natural Pool, CP = Constructed Pool; UD = undisturbed, D = disturbed: with TT = tire tracks, T = trash, P = plowed; G = grazed, UG = ungrazed by: C = cattle, H = horses, S = sheep; AB = Algal blooms present.

(Estimate grazing regime by height of grasses and forbs and density of hoof prints) LG = light grazing, MG = moderate grazing, HG = heavy grazing.

1.1.1	14
-------	----

Apper te or Project	ndix 1. U.s Name: Ru	5. Fish	and v	Co	unty:	<u>e 1. d</u>	La SI	Quad:	Ander			afis. Alise a	Tow	nship	:		Range	•:	Section:
URVEYOR / F	Permit Num	ber:																	
ate: 3/2/817	Time:		We	ather Cor	ndition	s:													and a state of the second state
)[2]8(1	UTM	Temp	o (°C)	Depth (	cm)	Ar	face ea k m)		Crusta	acean	s			Ins	sects		ninths ms)	ndition	Notes / Voucher information
Feature ID #	(Northing, Easting, Datum)	Air	Water	Average	Est. Max.	Present	Est. Max.	Anostracans	Notostracans	Copepods	Ostracods	Cladocera	Coleoptera	Hemiptera	Diptera Culicidae	Diptera Chironomidae	Platyhelminths (flatworms)	Habitat Condition	Shuper D Clear auterz about miorz Howing wat
16 11		-	(01	1.0	5.0	1.5 m	40 0	1						_			7	DITT	Clear avater2
		1	64	2.5 cm	7.0	25 m	904	s m -									>	DITT	allow MINE
17 1	Still hol	Diac	wat	1															HOWing wat
	>111 10	ping	War	<u>e'e.</u>															
																	1		
																1			
						•										+			
																	_		
******																_			
																	_		

(e.g., LIOC = Linderiella occidentalis, BRLI = Branchinecta lindahli). For habitat conditions use two letter abbreviation as follows: NP = Natural Pool, CP = Constructed Pool; UD = undisturbed, D = disturbed: with TT = tire tracks, T = trash, P = plowed; G = grazed, UG = ungrazed by: C = cattle, H = horses, S = sheep; AB = Algal blooms present. (Estimate grazing regime by height of grasses and forbs and density of hoof prints) LG = light grazing, MG = moderate grazing, HG = heavy grazing.

Appen	dix 1. U.	S. Fish	and V	Vildling S	ierv.ci		ta She	et for	Wet	Seas	ion .	ŝurv	Tow	For	Liste	d La	rge B Range	ranchio	pods Section:
Site or Project	Name: Bey	or PAUK	Der		unty:	S-R		Quad:	Impo	rial	1320	uch			100			62 W	36
SURVEYOR / P	ermit Num	ber:	Brik	LACOS		ASS	isteo	BY	An	Drech	NK	<u>, ort</u>		BB		then a	ファビ	12	507
Date: 3/9/17	Time: 10	30	vvea	ather Co		[(	1	3.5n	nth,	5 10	clau	ds	.		00	Ge !	124	1-2 :	
	UTM	Temp	o (°C)	Depth (	(cm)	Surl Ar (m :	ea		Crusta	acean	IS			In	sects		ninths ms)	ndition	Notes / Voucher information
Feature ID #	(Northing, Easting, Datum)	Air	Water	Average	Est. Max.	Present	Est. Max.	Anostracans	Notostracans	Copepods	Ostracods	Cladocera	Coleoptera	Hemiptera	Diptera Culicidae	Diptera Chironomidae	Platyhelminths (flatworms)	Habitat Condition	
8		70	76	2,0 cm	Wy No.	0.250		* *****						A CONTRACTOR OF A CONTRACT		en a constante	~	P, TT	Now TT,
5		70	75	2.0cm		1.0 m	NO CHANGE NO										$ \rightarrow $	D, TT	DEEPER MAX
3		70	75	3.5cm	NO	1.5°m	CHANGE				1				17-30 CML 2142-LEN 9-10			DITT	Algae, mosquito larvae
	Still	holisi	ing li	later	, s	ļ												 	
(e.g., LIOC = Linderiel For habitat conditions by: C = cattle, H = hor	la occidentalis, E use two letter ab ses, S = sheep; . ma by beight of .	BRLI = <i>Bra</i> breviation AB = Algai	as follows blooms p	: NP = Natu resent. d density of	ral Pool, hoof prin	CP = Cor	structed I	Pool; UD ng, MG =	= undistu • moderat	urbed, I	D = dis	sturbed	: with <sup>-</sup>	TT = ti	bbreviati re tracks	ons: Us , T = tra	e first tw sh, P = ∣	o letters of g olowed; G =	enus and species name grazed, UG = ungrazed
Dry Ba	Sins' W	22,2	, 0,	7 9	10 1	1011	-113	23	115										

191						_								gian	1 1 4				to o do
Appen Site or Project	dix 1. U. Name: <sub>Bey</sub>	S. Fish	and V	Vildli/e 2 Co	<u>àerv.c</u> unty:	<u>eLa</u> 5D.	ta Sh	Quad:	Impe	Seas	Bea	sum	Tow	ror nship	Liste S	a La	Range	ranchic :: 62w	Section:
SURVEYOR / P	ermit Num	ber:	DRI	KIDIOS	ste	TE,-	1153	73-3	.2										
Date: 3/15/17	Time: 8:	15	We	ather Co	nditior	IS: 68	F ,0-	I mph, l'	ob do	uds	02	130	741	= ].	2	10%	dovds		
	UTM	Temp		Depth			ace ea		Crust						sects		inths ns)		Notes / Voucher information
Feature ID #	(Northing, Easting, Datum)	Air	Water	Average	Est. Max.	Present	Est. Max.	Anostracans	Notostracans	Copepods	Ostracods	Cladocera	Coleoptera	Hemiptera	Diptera Culicidae	Diptera Chironomidae	Platyhelminths (flatworms)	Habitat Condition	
All BASINS																			
Dry																			
BASIN 2-DW																			
								_											
					-														
								_											
Notes: Fill in abbreviate	d names of Anor	stracans a	Ind Notost	racans, for a	Il others i	ndicate pr	esence	with a che	ck mark.	Anost	racan	and No	otostra	can At	breviatio	ons: Us	e first two	o letters of g	genus and species name

(e.g., LIOC = Linderiella occidentalis, BRLI = Branchinecta lindahli). For habitat conditions use two letter abbreviation as follows: NP = Natural Pool, CP = Constructed Pool; UD = undisturbed, D = disturbed: with TT = tire tracks, T = trash, P = plowed; G = grazed, UG = ungrazed by: C = cattle, H = horses, S = sheep; AB = Algal blooms present. (Estimate grazing regime by height of grasses and forbs and density of hoof prints) LG = light grazing, MG = moderate grazing, HG = heavy grazing.

# RECON

An Employee-Owned Company

October 25, 2017

Ms. Stacey Love Carlsbad Fish and Wildlife Office 2177 Salk Avenue, Suite 250 Carlsbad, CA 92008

Reference: Results of the 2017 Dry Season Fairy Shrimp Survey for the Beyer Park Development Project in the City of San Diego, California (RECON Number 8359)

Dear Ms. Love:

This letter is to provide you with the results of the dry season survey for fairy shrimp conducted in 2017 in 16 depressions located within the Beyer Park Development Project parcels (Assessor's Parcel Numbers 63817018, 63817019, and 63807071). The survey area is located in the communities of San Ysidro and Otay Mesa, in undeveloped City of San Diego park land, southeast of the eastern terminus of Beyer Boulevard in the city of San Diego, California (Figure 1). The project site is found in the southeast quarter of Section 36, Township 18 South, Range 02 West, of the U.S. Geological Survey 7.5-minute topographic map, Imperial Beach quadrangle (see Figure 1; U.S. Geological Survey 1996).

## Background

U.S. Fish and Wildlife Service (USFWS) protocol wet season surveys for listed vernal pool branchiopod species, including federally endangered San Diego fairy shrimp (*Branchinecta sandiegonensis*) and Riverside fairy shrimp (*Streptocephalus woottonii*), were conducted during the 2016–2017 wet season for a total of 17 ponded depressions that were observed within the 44-acre project boundary shown on Figure 2. Detailed methods and results of the wet season surveys can be found in the Post-survey Report for 2016–2017 Wet Season Fairy Shrimp Surveys for the Beyer Park Development Project (RECON 2017). In summary, survey methods were conducted in accordance with the USFWS *Survey Guidelines for the Listed Large Branchiopods* (USFWS 2015). During the course of the 2016–2017 wet season protocol surveys, one federally endangered vernal pool branchiopod species–San Diego fairy shrimp–was observed in one of the 17 ponded depressions. As the presence of San Diego fairy shrimp was confirmed in ponded depression 1 during wet season surveys and Riverside fairy shrimp is not expected to occur due to insufficient duration of ponding, USFWS approved exclusion of ponded depression 1 from dry season sampling (Attachment 1).

## **Existing Conditions**

The Beyer Park Development Project is located on undeveloped City park land, southeast of the eastern terminus of Beyer Boulevard. The project is located on the western end of the Otay Mesa terrace. The northern and eastern portions of the project site are largely characterized by steep north-, south-, and west-facing slopes, with Moody Canyon running east-west through the northern part of the project site. The southern and western portions transition into multiple terraces with a steep manufactured slope along the western edge. A large portion of the vegetation within the survey area has been subjected to recent and historic disturbance and unauthorized activity (e.g., off-highway vehicle use, pedestrian traffic, transient camps).

Vegetation occurring within the immediate vicinity of the surveyed depressions consists of disturbed Diegan coastal sage scrub and disturbed land, with depressions 2 through 12 and 15 through 17 occurring within tire tracks. Depression 1 is an artificial ditch within disturbed Diegan coastal sage scrub, which occurs between an old dirt road bed and the top of a manufactured slope. Depressions 13 and 14 occur within

Ms. Stacey Love Page 2 October 25, 2017

disturbed land and a pedestrian path. Scattered plant species occurring in and/or immediately adjacent to the depressions include broom baccharis (*Baccharis sarothroides*), curly dock (*Rumex crispus*), and San Diego bur-sage (*Ambrosia chenopodiifolia*). See Figure 2 for locations of the surveyed depressions, each of which ponded during the 2016–2017 wet season. Photographs of the depressions can be found in the Post-survey Report for 2016–2017 Wet Season Fairy Shrimp Surveys for the Beyer Park Development Project (RECON 2017).

#### Methods

Soil samples for the dry season survey were collected by RECON biologist Kayo Valenti (TE-797665-9) on August 7, 2017, with the assistance of RECON biologists Andrew Smisek, J.R. Sundberg, and Mandy Weston, each under supervision. The survey was conducted between 8:45 a.m. and 10:30 a.m., with air temperatures between 70 and 74 degrees Fahrenheit, 0- to 4-mile-per-hour winds, and 100 clearing to 20 percent cloud cover. The 16 depressions were sampled in accordance with the current USFWS *Survey Guidelines for the Large Listed Branchiopods* (USFWS 2015). As mentioned above, depression 1 was excluded from the dry season survey (see Attachment 1). The approximate size of each depression sampled, number of samples collected per depression, and total approximate volume of soil collected per depression is presented in Table 1. Equipment used during sampling was disinfected between depression complexes or isolated depressions. No more than 10 percent of the sampled feature's surface area was disturbed. Therefore, at depressions that were 2.1 square meters in size or smaller, only one sample was collected from the deepest spot of the depression. At depressions that included multiple sample collections, the sampled locations were scattered to achieve a variety of locations within the depression, and included at least one sample from the deepest spot.

Summar	Ta y of Depression S	ble 1 Size and San	ples Collected
		Number of	Total Approximate
Depression	Depression Size	Samples	Volume Collected
Number	(Square Meters)	Collected	(Milliliters)
2	1	1*	50
3	7.9	10	1000
4	8.5	10	1000
5	3.2	4	400
6	3.7	5	500
7	2.1	1*	50
8	1.1	1*	50
9	1.8	1*	50
10	3.4	4	400
11	0.9	1*	50
12	< 0.9	1*	50
13	2.1	1*	50
14	<2.1	1*	50
15	5	7	700
16	21.3	10	1000
17	59.5	25	<2,500
*Where only 1 spot of the dep	sample was required ression.	, collection was	made in the deepest

Soil samples were shipped to ECORP Consulting, Inc. (ECORP; permit number TE-012973-11) for analysis. The methods used for processing and analyzing the samples are summarized in the attached memorandum dated October 10, 2017 (Attachment 2).

Ms. Stacey Love Page 3 October 25, 2017

#### Results

No eggs of large branchiopod species were found in any of the 16 sampled depressions (i.e., depressions 2 through 17). The only invertebrate taxa observed in the soil samples included flatworms (*Turbellaria* sp.), water mites (*Hydracarina* sp.), roundworms (*Nematoda* sp.), and springtails (*Collembola* sp.). The memorandum from ECORP detailing these results is included as Attachment 2.

I certify that the information in this survey report and attached exhibits fully and accurately represents my work. If you have any questions, please contact me at 619-308-9333 ext. 112.

Sincerely,

Jalenti 1 Jayo

Kayo Valenti Biologist USFWS Permit TE-797665-9

Attachments

cc: Darren Genova, City of San Diego Juan Baligad, City of San Diego Carly Gagen-Cheeney, City of San Diego Justin Garcia, California Department of Fish and Wildlife Ms. Stacey Love Page 4 October 25, 2017

#### **References Cited**

RECON Environmental, Inc. (RECON)

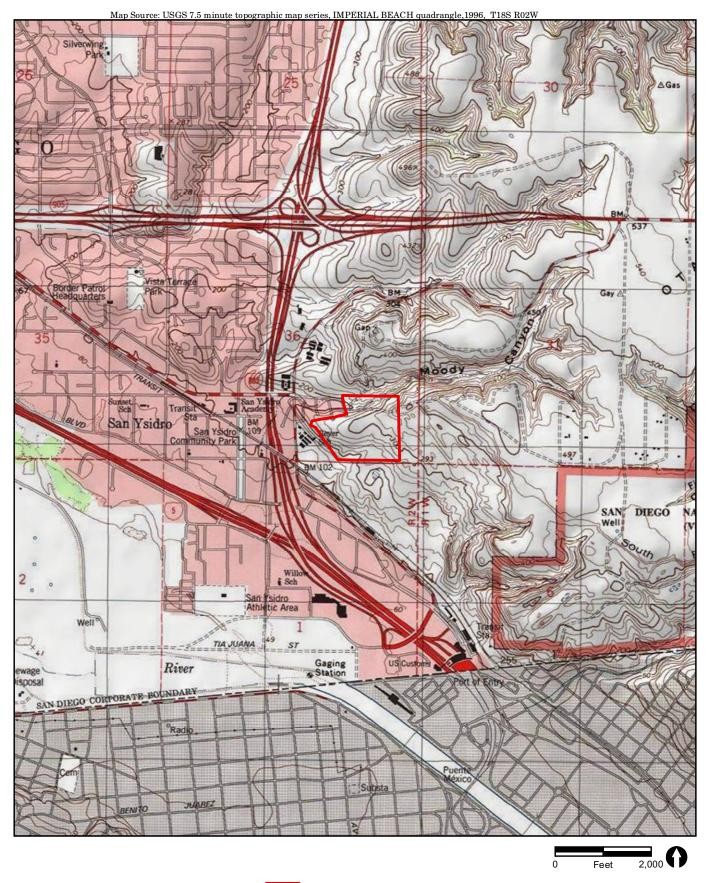
2017 Post-survey Report for 2016–2017 Wet Season Fairy Shrimp Surveys for the Beyer Park Development Project. June 7.

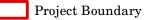
U.S. Fish and Wildlife Service (USFWS)

2015 Survey Guidelines for the Listed Large Branchiopods. May 31.

U.S. Geological Survey (USGS)

1996 Imperial Beach Quadrangle 7.5-Minute Topographic Map.

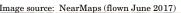




## FIGURE 1

Project Location on USGS Map

RECON M:\JOBS5\8359\common\_gis\Fig1\_shmpPreDry.mxd 7/14/2017 sab





\\Serverfs01\gis\JOBS5\8359\common\_gis\Fig2\_shmpPreDry.mxd 7/14/2017 sab



Project Boundary Ponded Depressions



FIGURE 2 Location of Ponded Depressions

## ATTACHMENTS

# **ATTACHMENT 1**

# RECON

#### An Employee-Owned Company

July 17, 2017

Ms. Stacey Love Recovery Permits Coordinator Carlsbad Fish and Wildlife Office 2177 Salk Avenue, Suite 250 Carlsbad, CA 92008

Reference: Pre-survey Notification of Dry Season Fairy Shrimp Survey for the Beyer Park Development Project (RECON Number 8359)

Dear Ms. Love:

This letter is to notify the U.S. Fish and Wildlife Service (USFWS) of our intent to conduct a dry season survey for sensitive vernal pool branchiopods, including San Diego fairy shrimp (*Branchinecta sandiegonensis*) and Riverside fairy shrimp (*Streptocephalus woottonii*). Surveys will be conducted within the proposed Beyer Park Development Project site, located in the communities of San Ysidro and Otay Mesa in the city of San Diego, California (Figures 1 and 2). Survey results will be used to assess potential project impacts and identify appropriate avoidance, minimization, and/or mitigation measures. With your authorization, we propose to conduct the survey on August 7, 2017.

Although the project site does not include any previously known vernal pool complexes, a total of 17 ponded depressions were observed and surveyed for fairy shrimp within the project boundary during the 2016–2017 wet season (RECON 2017). One federally endangered vernal pool branchiopod species-San Diego fairy shrimp-was observed during the 2016–2017 wet season surveys within ponded depression 1 (see Figure 2). During the 2016–2017 wet season, the longest continuous inundation period observed for ponded depression 1 was approximately 14 days, which was not long enough to allow for detection of Riverside fairy shrimp, if present. As the total rainfall recorded during the 2016-2017 wet season was above average in the vicinity of the project site and throughout San Diego County, the inundation periods observed in 2016-2017 are likely to represent longer durations than are typically experienced on site. As the observed ponding in an above-average rainfall year was not sufficient to support Riverside fairy shrimp, it is unlikely that this ponded depression provides a favorable environment for this species. As the presence of San Diego Fairy shrimp has been confirmed in ponded depression 1 during wet season surveys and Riverside fairy shrimp is not expected to occur, we propose that ponded depression 1 be excluded from dry season sampling. The remaining 16 ponded depressions will be sampled in accordance with the current USFWS Survey Guidelines for the Large Listed Branchiopods (USFWS 2015). The dry season survey will be conducted by Kayo Valenti (TE-797665-9). Other biologists under supervision may include Andrew Smisek and Mandy Weston.

Name of project:	Beyer Park Development Project
Location:	The 44-acre project site is located on undeveloped City of San Diego park land, southeast of the eastern terminus of Beyer Boulevard in the city of San Diego. The project site is found in the southeast quarter of Section 36, Township 18 South, Range 02 West, of the U.S. Geological Survey 7.5-minute topographic map, Imperial Beach quadrangle (see Figure 1; U.S. Geological Survey 1996).
Survey Area/Acreage:	The areas to be surveyed comprise 16 depressions (ponded depression 2 through 17) observed during wet season fairy shrimp surveys (RECON 2017; see Figure 2).
Assessor's Parcel Numbers (APN):	The survey area comprises APNs 63817018, 63817019, and 63807071.
1927	Fifth Avenue, San Diego, CA 92101   619.308.9333   reconenvironmental.com SAN DIEGO   CENTRAL COAST   BERKELEY   TUCSON

Ms. Stacey Love Page 2 July 17, 2017

A post-survey report detailing the results of this season's survey will be submitted to the USFWS within 90 days after completion of the analysis of dry season soil samples.

If you have any questions concerning the contents of this pre-survey notification letter, please contact me at (619) 308-9333 x112, or by e-mail at kvalenti@reconenvironmental.com.

Sincerely, alenti aur Kayo Valenti Biologist

TE-797665-9

cc: Darren Genova, City of San Diego Gretchen Eichar, City of San Diego Justin Garcia, California Department of Fish and Wildlife

#### **References Cited**

**RECON Environmental, Inc. (RECON)** 


2017 Post-survey Report for 2016–2017 Wet Season Fairy Shrimp Surveys for the Beyer Park Development Project. June 7.


U.S. Fish and Wildlife Service

2015 Survey Guidelines for the Large Listed Branchiopods. May 31.

U.S. Geological Survey

1996 Imperial Beach Quadrangle 7.5-Minute Topographic Map.






## FIGURE 1

Project Location on USGS Map

RECON M:\JOBS5\8359\common\_gis\Fig1\_shmpPreDry.mxd 7/14/2017 sab





\\Serverfs01\gis\JOBS5\8359\common\_gis\Fig2\_shmpPreDry.mxd 7/14/2017 sab



Project Boundary Ponded Depressions



FIGURE 2 Location of Ponded Depressions

#### Brenna Ogg

From:	Jennifer Gutierrez
Sent:	Tuesday, July 18, 2017 8:02 AM
То:	Kayo Valenti; Brenna Ogg
Subject:	FW: Pre-survey Notification of Dry Season Fairy Shrimp Survey for the Beyer Park
	Development Project (RECON Number 8359)

Please see below.

From: Gower, Patrick [mailto:patrick gower@fws.gov]
Sent: Tuesday, July 18, 2017 8:01 AM
To: Jennifer Gutierrez
Cc: Zoutendyk, David; Stacey Love
Subject: Pre-survey Notification of Dry Season Fairy Shrimp Survey for the Beyer Park Development Project (RECON Number 8359)

Thank you for the notification. Please consider this email our approval for you to commence dry season surveys for listed large branchiopods at this location using proposed methods described in the notification.

Please send your survey report (hard copy at minimum) to Stacey Love.

## Patrick Gower

Fish and Wildlife Biologist Carlsbad Fish and Wildlife Office (760) 431-9440 ext 352

## **ATTACHMENT 2**



## **MEMORANDUM**

TO:	Ms. Brenna Ogg, Senior Biologist, RECON Environmental, Inc.
FROM:	Mr. Peter Balfour, Vice President, ECORP Consulting, Inc.
DATE:	October 10, 2017
RE:	Beyer Park; San Diego, California - Dry Season Survey Analysis Results- Report (2017)

At the request of RECON Environmental, Inc. (RECON), ECORP Consulting, Inc. analyzed soil samples as part of an assessment-level dry season survey for federally-listed large branchiopod species at the Beyer Park Development Project, located in San Diego, California. RECON and ECORP received authorization to collect dry season soil samples via emails from the U.S. Fish and Wildlife Service (USFWS) dated July 18, 2017 (RECON Number 8359) and September 5, 2017 (Attachment A). The purpose of the investigation was to determine the presence of eggs of large branchiopod species (fairy shrimp) listed as threatened or endangered under the federal Endangered Species Act (ESA) (e.g., San Diego fairy shrimp [*Branchinecta sandiegoensis*] and Riverside fairy shrimp [*Streptocephalus woottoni*]). The soils were collected and analyzed under the authority of USFWS Recovery Permit No. TE-797665-9 (Kayo Valenti) and TE-012973-11(ECORP), respectively.

#### **METHODS**

Soil samples were processed following methods outlined in the Guidelines (USFWS 2015). In ECORP's laboratory, a brine solution was prepared by mixing table salt (NaCl) with lukewarm tap water in a large container. The soil material collected from each aquatic feature was placed into the brine solution, and worked by hand to break down soil structure. The organic material rising to the top of the brine solution was poured onto either a 710- or 600-micron-diameter pore-size sieve stacked atop a 150-micron-diameter pore-size sieve. The soil material was processed through the top sieve by flushing it with lukewarm tap water while gently rubbing it with a soft-bristle brush. The organic material retained from the 150-micron-diameter pore-size sieve was then rinsed gently with lukewarm tap water, and then removed and thinly distributed into plastic petri dishes.

Under the supervision of permitted biologist Peter Balfour, all sieved fractions were microscopically inspected for the presence of large branchiopod eggs. Evidence of other aquatic invertebrates encountered was also noted on the lab data sheet.

#### RESULTS

ECORP processed soil samples from a total of 16 aquatic features. No large branchiopods eggs were found. Other invertebrate taxa observed in the soil samples included micro-Turbellaria, Hydracarina, Nematoda, and Collembola. A data sheet is attached as Attachment B.

If you have any questions, please let me know. Thank you.

"We certify that the information in this survey report and attached exhibits fully and accurately represents our work."

mai

10 October 2017

Peter Balfour

Date

10 October 2017

Daniel Wong

Date

### REFERENCES

U.S. Fish and Wildlife Service (USFWS). 2015. Survey guidelines for the listed large branchiopods. 24 pp. Dated: 31 May 2015.

## LIST OF ATTACHMENTS

Attachment A – U.S. Fish and Wildlife Service Authorization

Attachment B – Dry Season Data Sheet

## ATTACHMENT A

U.S. Fish and Wildlife Service Authorization

#### Laura Hesse

From:	Peter Balfour
Sent:	Wednesday, September 20, 2017 10:07 AM
To:	Daniel Wong
Subject:	FW: Pre-survey Notification of Dry Season Fairy Shrimp Survey for the Beyer Park Development Project (RECON Number 8359)
Follow Up Flag:	Follow up
Flag Status:	Flagged

## Peter Balfour

Vice President



Ph: 916-782-9100 Fax: 916-782-9134

From: Love, Stacey [mailto:stacey\_love@fws.gov]
Sent: Tuesday, September 05, 2017 10:40 AM
To: Brenna Ogg
Cc: patrick\_gower@fws.gov; david\_zoutendyk@fws.gov; Kayo Valenti; Peter Balfour
Subject: Re: Pre-survey Notification of Dry Season Fairy Shrimp Survey for the Beyer Park Development Project (RECON Number 8359)

Hi Brenna,

Thank you. I have confirmed that ECORP is authorized to conduct these activities and consider this to be their notification. To clarify regarding our approval, we only require it for the sampling in the field.

Regards, Stacey

On Tue, Sep 5, 2017 at 9:55 AM, Brenna Ogg < bogg@reconenvironmental.com > wrote:

Good morning,

We are just following up on our dry season collections for Beyer Park. We have transferred the samples to ECORP (permit number TE 012973-11) for lab analysis. Samples will be returned to us when the lab analysis is complete.

Please confirm receipt of this email and authorization to proceed.

Thank you,

Brenna A. Ogg

Senior Biologist **RECON Environmental, Inc.** 

1927 Fifth Avenue, San Diego, CA 92101 P 619-308-9333 ext. 118 F 619-308-9334

C 619-301-7137

From: Jennifer Gutierrez
Sent: Tuesday, July 18, 2017 8:02 AM
To: Kayo Valenti; Brenna Ogg
Subject: FW: Pre-survey Notification of Dry Season Fairy Shrimp Survey for the Beyer Park Development Project (RECON Number 8359)

Please see below.

From: Gower, Patrick [mailto:patrick\_gower@fws.gov]
Sent: Tuesday, July 18, 2017 8:01 AM
To: Jennifer Gutierrez
Cc: Zoutendyk, David; Stacey Love
Subject: Pre-survey Notification of Dry Season Fairy Shrimp Survey for the Beyer Park Development Project (RECON Number 8359)

Thank you for the notification. Please consider this email our approval for you to commence dry season surveys for listed large branchiopods at this location using proposed methods described in the notification.

Please send your survey report (hard copy at minimum) to Stacey Love.

Patrick Gower

Fish and Wildlife Biologist

Carlsbad Fish and Wildlife Office

(760) 431-9440 ext 352

**Stacey Love** Recovery Permit Coordinator Carlsbad Fish and Wildlife Office (incl. Palm Springs suboffice)

U.S. Fish and Wildlife Service 2177 Salk Avenue, Ste. 250 Carlsbad, CA 92008 (760) 431-9440 x 263 <u>stacey\_love@fws.gov</u> <u>CFWO Recovery Permits web page</u>

Permittees: Please include your permit number in all correspondence and reporting, thank you.

## ATTACHMENT B

Dry Season Data Sheet

roject Nam	: Blyes	Park				Permitted E	Biologist:	Refer B	alfour		[	Project Numb	er:		
	Sample				Micro-		Ostracods			Large Branc	hiopod Eggs				
Pool No.	Processing Personnel	Date Collected	Date Viewed	Insect Exo Skeletons	Turbellaria	Cladocera Ephippia	Live/ Carapaces	Copepods Live	Branchinecta sp.	Lepidurus packardi	Linderiella occidentalis	Eulimnadia diversa	Hydracarina Live	Nematoda	Collembc
	Woney	8/1/2017	9/21/17	X	2110/09010	mproppid	eurupacee			paonaran	Cooldontano	diversa			X
201-2	10	1	1	X									X		X
601-4				X									X		$\square$
-5				X									X		X
				X									$\sim$		$\perp X$
7-100				4									X		
sol-8				X									1		$\mid X$
				X			-						X		$\mid \times$
201-10				$\rightarrow$									$- \times$		$\vdash X$
001-11				$\vdash X$											
001-12				$\rightarrow$											
001-10				$\overline{}$	X								$\sim$		$\overline{\sim}$
20114 201-15 201-16 201-17													$\rightarrow$	$\sim$	$\widehat{\mathbf{x}}$
01-16				X									$\overline{\mathbf{x}}$		
		1	N.										X		$ \downarrow \checkmark $
90(- L L			19									4	·····		
															ň 12
													,		
															ļ
		~													
															l
				1 2 2									22	\$ 10	

۰,

31 51

# RECON

#### An Employee-Owned Company

July 17, 2017

Ms. Stacey Love Recovery Permits Coordinator Carlsbad Fish and Wildlife Office 2177 Salk Avenue, Suite 250 Carlsbad, CA 92008

Reference: Pre-survey Notification of Dry Season Fairy Shrimp Survey for the Beyer Park Development Project (RECON Number 8359)

Dear Ms. Love:

This letter is to notify the U.S. Fish and Wildlife Service (USFWS) of our intent to conduct a dry season survey for sensitive vernal pool branchiopods, including San Diego fairy shrimp (*Branchinecta sandiegonensis*) and Riverside fairy shrimp (*Streptocephalus woottonii*). Surveys will be conducted within the proposed Beyer Park Development Project site, located in the communities of San Ysidro and Otay Mesa in the city of San Diego, California (Figures 1 and 2). Survey results will be used to assess potential project impacts and identify appropriate avoidance, minimization, and/or mitigation measures. With your authorization, we propose to conduct the survey on August 7, 2017.

Although the project site does not include any previously known vernal pool complexes, a total of 17 ponded depressions were observed and surveyed for fairy shrimp within the project boundary during the 2016–2017 wet season (RECON 2017). One federally endangered vernal pool branchiopod species-San Diego fairy shrimp-was observed during the 2016–2017 wet season surveys within ponded depression 1 (see Figure 2). During the 2016–2017 wet season, the longest continuous inundation period observed for ponded depression 1 was approximately 14 days, which was not long enough to allow for detection of Riverside fairy shrimp, if present. As the total rainfall recorded during the 2016-2017 wet season was above average in the vicinity of the project site and throughout San Diego County, the inundation periods observed in 2016-2017 are likely to represent longer durations than are typically experienced on site. As the observed ponding in an above-average rainfall year was not sufficient to support Riverside fairy shrimp, it is unlikely that this ponded depression provides a favorable environment for this species. As the presence of San Diego Fairy shrimp has been confirmed in ponded depression 1 during wet season surveys and Riverside fairy shrimp is not expected to occur, we propose that ponded depression 1 be excluded from dry season sampling. The remaining 16 ponded depressions will be sampled in accordance with the current USFWS Survey Guidelines for the Large Listed Branchiopods (USFWS 2015). The dry season survey will be conducted by Kayo Valenti (TE-797665-9). Other biologists under supervision may include Andrew Smisek and Mandy Weston.

Name of project:	Beyer Park Development Project
Location:	The 44-acre project site is located on undeveloped City of San Diego park land, southeast of the eastern terminus of Beyer Boulevard in the city of San Diego. The project site is found in the southeast quarter of Section 36, Township 18 South, Range 02 West, of the U.S. Geological Survey 7.5-minute topographic map, Imperial Beach quadrangle (see Figure 1; U.S. Geological Survey 1996).
Survey Area/Acreage:	The areas to be surveyed comprise 16 depressions (ponded depression 2 through 17) observed during wet season fairy shrimp surveys (RECON 2017; see Figure 2).
Assessor's Parcel Numbers (APN):	The survey area comprises APNs 63817018, 63817019, and 63807071.
1927	Fifth Avenue, San Diego, CA 92101   619.308.9333   reconenvironmental.com SAN DIEGO   CENTRAL COAST   BERKELEY   TUCSON

Ms. Stacey Love Page 2 July 17, 2017

A post-survey report detailing the results of this season's survey will be submitted to the USFWS within 90 days after completion of the analysis of dry season soil samples.

If you have any questions concerning the contents of this pre-survey notification letter, please contact me at (619) 308-9333 x112, or by e-mail at kvalenti@reconenvironmental.com.

Sincerely, alenti aur Kayo Valenti Biologist

TE-797665-9

cc: Darren Genova, City of San Diego Gretchen Eichar, City of San Diego Justin Garcia, California Department of Fish and Wildlife

#### **References Cited**

**RECON Environmental, Inc. (RECON)** 

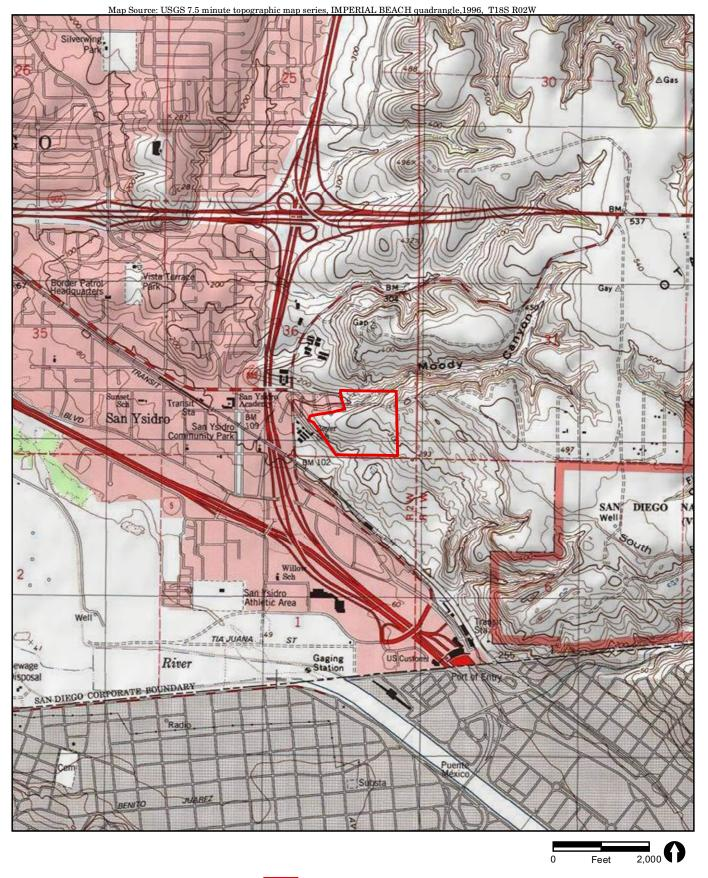
2017 Post-survey Report for 2016–2017 Wet Season Fairy Shrimp Surveys for the Beyer Park Development Project. June 7.

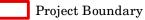
U.S. Fish and Wildlife Service

2015 Survey Guidelines for the Large Listed Branchiopods. May 31.

U.S. Geological Survey

1996 Imperial Beach Quadrangle 7.5-Minute Topographic Map.



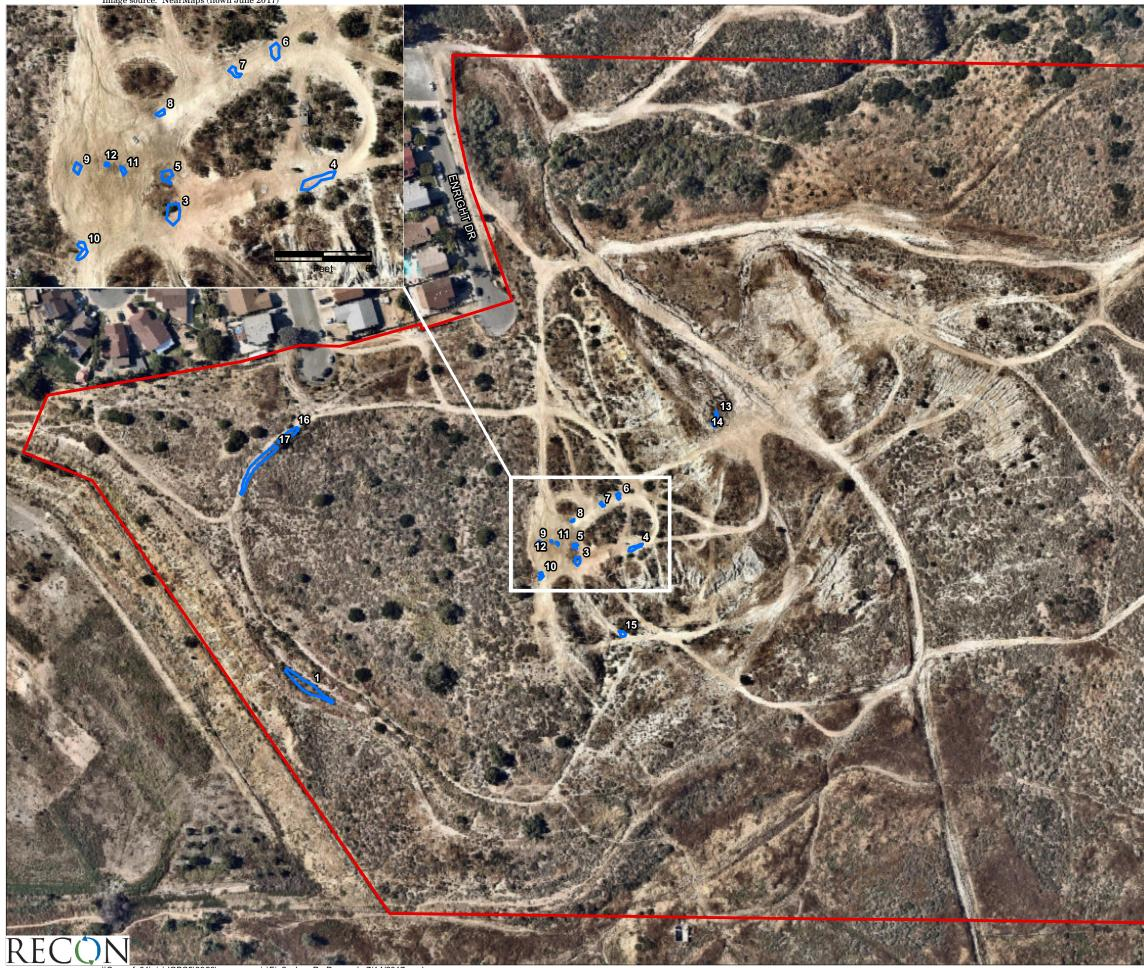


## FIGURE 1

Project Location on USGS Map

RECON M:\JOBS5\8359\common\_gis\Fig1\_shmpPreDry.mxd 7/14/2017 sab







Project Boundary Ponded Depressions



FIGURE 2 Location of Ponded Depressions

# RECON

Biological Resources Report for the Beyer Park Development Project, San Diego, California WBS# S-00752.02.02

Prepared for Mr. Darren Genova City of San Diego Public Works - Engineering 525 B Street, Suite 750, MS 908A San Diego, CA 92101

Prepared by RECON Environmental, Inc. 1927 Fifth Avenue San Diego, CA 92101 P 619.308.9333

RECON Number 8359/8359.1 November 26, 2019

Wendy Loeffler Environmental Project Director, Biology

## TABLE OF CONTENTS

Acro	nyms	and Abbreviationsi	v
Mana	ageme	ent Summary	1
1.0	Intro	oduction	2
	1.1	Project Location	2
	1.2	Project Description	7
2.0	Meth	ods and Survey Limitations	9
	2.1	Literature Review	9
	2.2	Biological Constraints Study1	1
	2.3	Rare Plants Survey1	2
	2.4	Fairy Shrimp Surveys1	2
	2.5	Quino Checkerspot Butterfly Survey1	3
	2.6	Coastal California Gnatcatcher Survey1	4
	2.7	Coastal Cactus Wren Surveys	4
	2.8	Least Bell's Vireo Survey1	6
	2.9	Burrowing Owl Surveys1	6
	2.10	Jurisdictional Wetland/Waters Survey1	7
3.0	Surv	ey Results/Existing Conditions1	7
	3.1	Physical Characteristics1	8
	3.2	Biological Resources	0
	3.3	Sensitive Biological Resources	1
4.0	MSC	P Consistency Analysis	1
	4.1	Southern Area Multi-Habitat Planning Area Guidelines	1
	4.2	General Planning Policies and Design Guidelines	2
	4.3	Multi-Habitat Planning Area Land Use Adjacency Guidelines	4
5.0	Proj	ect Impact Analysis6	7
	5.1	Impacts to Sensitive Vegetation Communities	
	5.2	Impacts to Sensitive Plant Species	9
	5.3	Impacts to Sensitive Wildlife Species	
	5.4	Impacts to Wildlife Corridors	3
	5.5	Impacts to Jurisdictional Wetlands and Waters	
6.0	Mitig	gation and Monitoring Recommendations84	4
	6.1	Mitigation and Monitoring Recommendations for General Biological Resources	
	6.2	Mitigation and Monitoring Recommendations for Sensitive Vegetation Communities	
	6.3	Mitigation and Monitoring Recommendations for Sensitive Plant Species9	

## TABLE OF CONTENTS (cont.)

6.4	Mitigation and Monitoring Recommendations for Sensitive Wildlife Species	3
6.5	Mitigation and Monitoring Recommendations for Jurisdictional Wetlands and Waters	
Refe	rences Cited	

#### FIGURES

7.0

1:	Regional Location	3
2:	Project Location on USGS Map	4
3:	Project Location on City 800' Map	5
4:	Project Location and MSCP Preserve Area on Aerial Photograph	6
5:	Draft Site Plan for Beyer Park	8
6:	Project Location on Soils Map	19
7a:	Existing Biological Resources -Vegetation Communities/Land Cover Types	21
7b:	Existing Biological Resources - Sensitive Plant Species	36
7c:	Existing Biological Resources - Sensitive Animal Species	44
8a:	Jurisdictional Waters - ACOE Waters of the U.S.	58
8b:	Jurisdictional Waters - CDFW and RWQCB Waters of the State	59
8c:	Jurisdictional Waters - City of San Diego Wetlands	60
9:	Project Location and Modeled Noise Contours in Relation to Suitable Habitat	76
10:	Proposed Mitigation Design	88

### TABLES

1:	Biological Survey Schedule Summary	10
2:	Vegetation Communities/Land Cover Types within the Survey Area	20
3:	Sensitive Plant Species Observed within the Project Parcels	35
4:	Existing Jurisdictional Areas within the Project Parcels and Surrounding	
	100-foot Buffer	61
5:	Direct Project Impacts to Vegetation Communities/Land Cover Types	68
6:	Direct Project Impacts to Sensitive Plant Species	69
7:	Direct Impacts to Vegetation and Associated Mitigation	
8:	Mitigation Summary	90
9:	Required and Proposed Mitigation for Burrowing Owl	91

## TABLE OF CONTENTS (cont.)

#### PHOTOGRAPHS

1:	Maritime Succulent Scrub (Foreground), Mule Fat Scrub (Center), and Disturbed Maritime Succulent Scrub (Background) in Northern Portion	
	of the Project Parcels, Facing South, Taken June 13, 2016	23
2:	Maritime Succulent Scrub (Foreground), Mule Fat Scrub (Center), and	
2.	Disturbed and Developed Land (Background) in Northern Portion of	
	the Project Parcels, Facing Southwest, Taken June 22, 2017	23
3:	Maritime Succulent Scrub in the Northern Portion of the Survey Area,	
	Facing North, Taken February 9, 2017	24
4:	Maritime Succulent Scrub in the Eastern Portion of the Survey Area,	
	Facing North, Taken April 6, 2017	24
5:	Maritime Succulent Scrub in the Southwestern Portion of the Survey Area,	
	Facing West, Taken June 13, 2016	25
6:	Disturbed Maritime Succulent Scrub (Foreground) and Maritime Succulent	
	Scrub in the West-Central Portion of the Project Parcels, Facing West,	
	Taken December 29 , 2016	25
7:	Diegan Coastal Sage Scrub in the Western Portion of the Project Parcels,	
	Facing Northwest, Taken May 10, 2017	25
8:	Diegan Coastal Sage Scrub in the Western Portion of the Project Parcels,	
	Facing North, Taken April 6, 2017	25
9:	Pockets of Disturbed Diegan Coastal Sage Scrub within the Central	
	Survey Area, Facing East, Taken December 29, 2016	28
10:	Disturbed Land within the Central Survey Area, Facing Northeast,	
	Taken January 9, 2017	28
11:	Disturbed Land within the Central Survey Area, Facing West,	
	Taken January 9, 2017	29
12:	Maritime Succulent Scrub (Foreground) and Disturbed Land (Background)	
	within the Southern Survey Area, Facing Southwest, Taken April 6, 2017	29

#### ATTACHMENTS

- 1: Plant Species Observed
- 2: Wildlife Species Observed
- 3: Sensitive Plant Species Observed or with the Potential to Occur
- 4: Sensitive Wildlife Species Occurring or with the Potential to Occur

# **Acronyms and Abbreviations**

ACOE	U.S. Army Corps of Engineers
ADD	Administrator Deputy Director
APN	Assessor's Parcel Number
BBS	Busby Biological Services
BCME	Biological Construction Mitigation/Monitoring Exhibit
BLA	Boundary Line Adjustment
BMPs	Best Management Practices
Cal-IPC	California Invasive Plant Council
CD	construction document
CDFW	California Department of Fish and Wildlife
CEQA	California Environmental Quality Act
CFGC	California Fish and Game Code
CFR	Code of Federal Regulations
City	City of San Diego
CNDDB	California Natural Diversity Database
CNPS CRPR	California Native Plant Society California Rare Plant Rank
CSVR	Consultant Site Visit Record
CWA	Clean Water Act
dB(A) ESA	A-weighted decibels Endangered Species Act
ESA ESL	
GPS	Environmentally Sensitive Lands
LDC	Global Positioning System Land Development Code
LUAG	Land Use Adjacency Guidelines
MBTA	Migratory Bird Treaty Act
MHPA	Migratory Bird Treaty Act Multi-Habitat Planning Area
MMC	Mitigation Monitoring Coordination
MSCP	Multiple Species Conservation Program
OHV	off-highway vehicle
RWQCB	Regional Water Quality Control Board
SANDAG	San Diego Association of Governments
SDNHM	San Diego Natural History Museum
USDA	U.S. Department of Agriculture
USFWS	U.S. Fish and Wildlife Service
USGS	U.S. Geological Survey
VPHCP	City of San Diego Vernal Pool Habitat Conservation Plan
VIII()I	Ony of San Diego verhal i our frashat Ourservation I fall

# **Management Summary**

The City of San Diego (City) proposes the Beyer Park Development Project (project), which entails development and operation of a new community park with turf sports fields, picnic/gathering spaces, trails, a children's play area, a skate park, a fitness area, a half basketball court, a dog park, a comfort station, and other associated amenities and facilities. The project is located on three City-owned parcels (i.e., project parcels), southeast of the eastern terminus of Beyer Boulevard in the community of San Ysidro in the city of San Diego.

The following eight vegetation communities or land cover types were mapped within the project parcels and surrounding 100-foot buffer: mule fat scrub, maritime succulent scrub, disturbed maritime succulent scrub, Diegan coastal sage scrub, disturbed Diegan coastal sage scrub, disturbed land, ornamental plantings, and urban/developed. The project would result in direct impacts to 11.47 acres of sensitive vegetation communities, including 0.91 acre of maritime succulent scrub (Tier I), 4.86 acres of disturbed maritime succulent scrub (Tier I), 1.41 acres of Diegan coastal sage scrub (Tier II), and 4.29 acres of disturbed Diegan coastal sage scrub (Tier II). These impacts would be mitigated through enhancement of 10.42 of maritime succulent scrub and disturbed maritime succulent scrub and restoration of 3.70 acres of disturbed land in the eastern project parcel, which includes both Multi-Habitat Planning Area (MHPA) and non-MHPA lands. A total of 13.55 acres of occupied western burrowing owl habitat will be directly impacted and will require mitigation at the same ratios as required for impacts to the underlying sensitive vegetation communities.

Thirteen sensitive plant species were observed within the project parcels. The project would directly impact the following eight sensitive plant species: San Diego barrel cactus *(Ferocactus viridescens)*, beach goldenaster *(Heterotheca sessiliflora ssp. sessiliflora)*, south coast saltscale *(Atriplex pacifica)*, San Diego bur-sage *(Ambrosia chenopodiifolia)*, Palmer's grapplinghook *(Harpagonella palmeri)*, California box-thorn *(Lycium californicum)*, small-flowered microseris *(Microseris douglasii var. platycarpha)*, and San Diego County viguiera *(Bahiopsis laciniata)*. Direct impacts to beach goldenaster would be considered significant and would be mitigated through restoration of beach goldenaster within the project parcels. Indirect impacts to the sensitive plant species would be minimized and/or avoided by implementation of MHPA land use adjacency guidelines and would not be significant.

Thirteen sensitive wildlife species were observed within or adjacent to the project parcels, and four additional sensitive wildlife species were identified as having a high or moderate potential to occur. The project would result in significant direct impacts to western burrowing owl. Direct impacts to western burrowing owl and its habitat would be mitigated through preparation and/or implementation of a habitat restoration plan to preserve occupied habitat which will include a burrowing owl mitigation plan, a burrow exclusion plan, pre-construction surveys, grading restrictions, and construction monitoring. Indirect construction-related impacts to San Diego fairy shrimp would be avoided through implementation of avoidance measures and minimization measures in compliance with the City's Vernal Pool Habitat Conservation Plan. These measures would reduce the level of impact to less than significant.

Indirect noise impacts to least Bell's vireo, California coastal gnatcatcher, and coastal cactus wren would be mitigated through implementation of noise attenuation measures and/or noise monitoring, if construction occurs during the nesting season.

Within the project parcels, jurisdictional wetlands and waters were delineated in Moody Canyon and a small depression near the western edge of the project parcels. These include 0.07 acre of U.S. Army Corps of Engineers non-wetland waters of the U.S./California Department of Fish and Wildlife (CDFW) streambed/Regional Water Quality Control Board (RWQCB) unvegetated streambed in Moody Canyon, 0.36 acre of CDFW riparian habitat/City Wetlands in Moody Canyon, and 0.02 acre of RWQCB isolated waters within the small depression. No direct impacts to jurisdictional wetlands or waters are proposed as part of the project.

The project has been designed in conformance with the MHPA Land Use Adjacency Guidelines pertaining to drainage, lighting, noise, invasive plants, and grading/land development, as described in Section 1.4.3 of the City's MSCP Subarea Plan.

# **1.0 Introduction**

The purpose of this biological resources report is to (1) document the existing biological conditions within the project survey area; (2) evaluate the survey area and the vicinity for the potential to support sensitive biological resources, including Environmentally Sensitive Lands (ESL); (3) provide an impact analysis based on the potential impacts associated with the proposed project; and (4) provide a discussion of potential avoidance, minimization, and mitigation measures that may be required to reduce potential impacts to sensitive biological resources to below a level of significance.

## 1.1 **Project Location**

The project site is located on undeveloped City of San Diego (City) park land, southeast of the eastern terminus of Beyer Boulevard in the community of San Ysidro, city of San Diego (Figures 1–3). The project site is found in the southeast quarter of Section 36, Township 18 South, Range 02 West, of the U.S. Geological Survey (USGS) 7.5-minute topographic map, Imperial Beach quadrangle (Figure 2; USGS 1996). The project site is situated on three parcels, Assessor's Parcel Numbers (APNs) 6381701800, 6381701900, and 6380707100, referred to hereafter as the "project parcels," which total 43.9 acres (Figure 4). Excluding developed areas, the surrounding 500-foot (approximate 150-meter) buffer, which accounts for all biological survey areas used for this report, includes portions of APNs 63807068, 63807074, 64506110, 66701001, 66613009, 66613007, 66613028, 63817014, and 63828017; as well as the entirety of APNs 66613006, 66613005, 66613004, and 66613008 (see Figure 4). An aerial view of the project parcels is also provided on Figure 4.




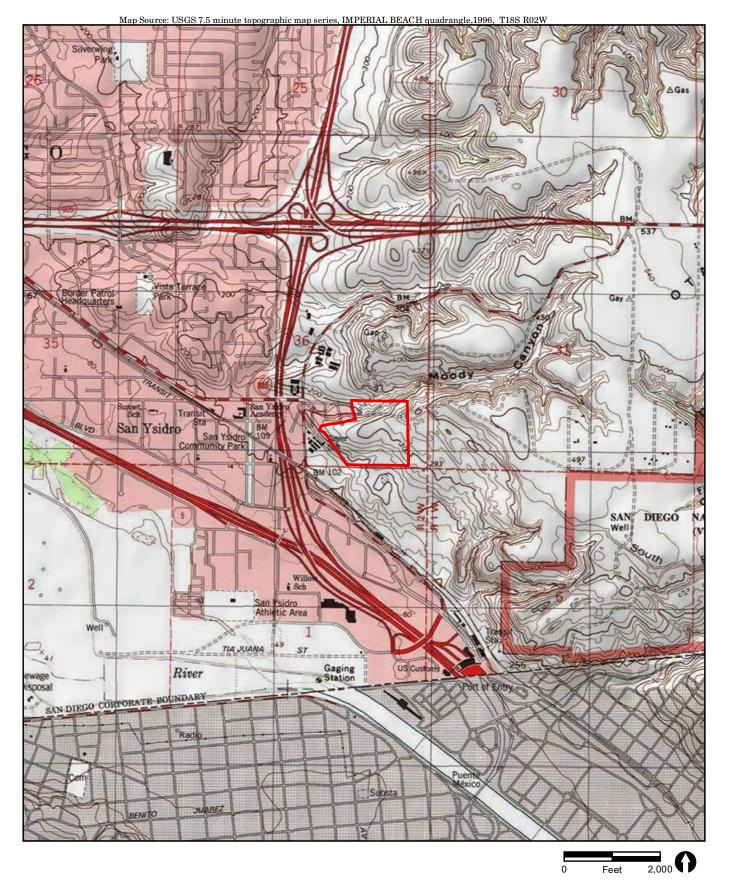


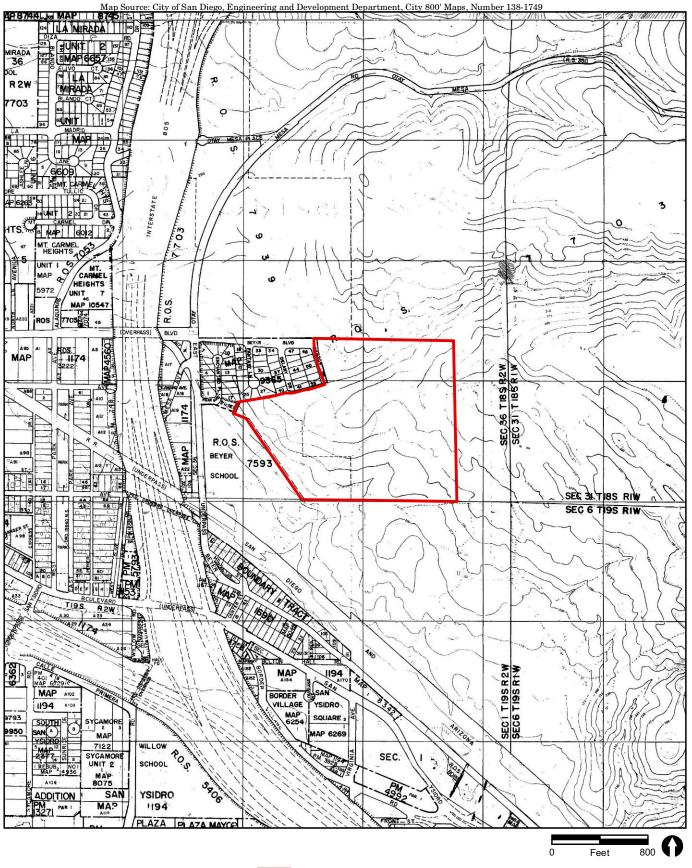
FIGURE 1 Regional Location



Project Parcels Boundary

## FIGURE 2

Project Location on USGS Map



Project Parcels Boundary

FIGURE 3 Project Location on City 800' Map

RECON \\serverfs01\gis\JOBS5\8359\common\_gis\Fig3\_biot.mxd 12/14/2017 sab





Project Parcels Boundary Project Impact Area MSCP Habitrak Lands 100-foot Survey Buffer 300-foot Survey Buffer 500-foot (approximate 1 150-meter) Survey Buffer Parcels City of San Diego MHPA **County Preserve** 



FIGURE 4 Project Location and MSCP Preserve Area on Aerial Photograph The project parcels are situated within the City's Multiple Species Conservation Program (MSCP) Subarea Plan boundary. Portions of the eastern project parcel are located within the City's Multi-Habitat Planning Area (MHPA) boundary (see Figure 4).

# **1.2 Project Description**

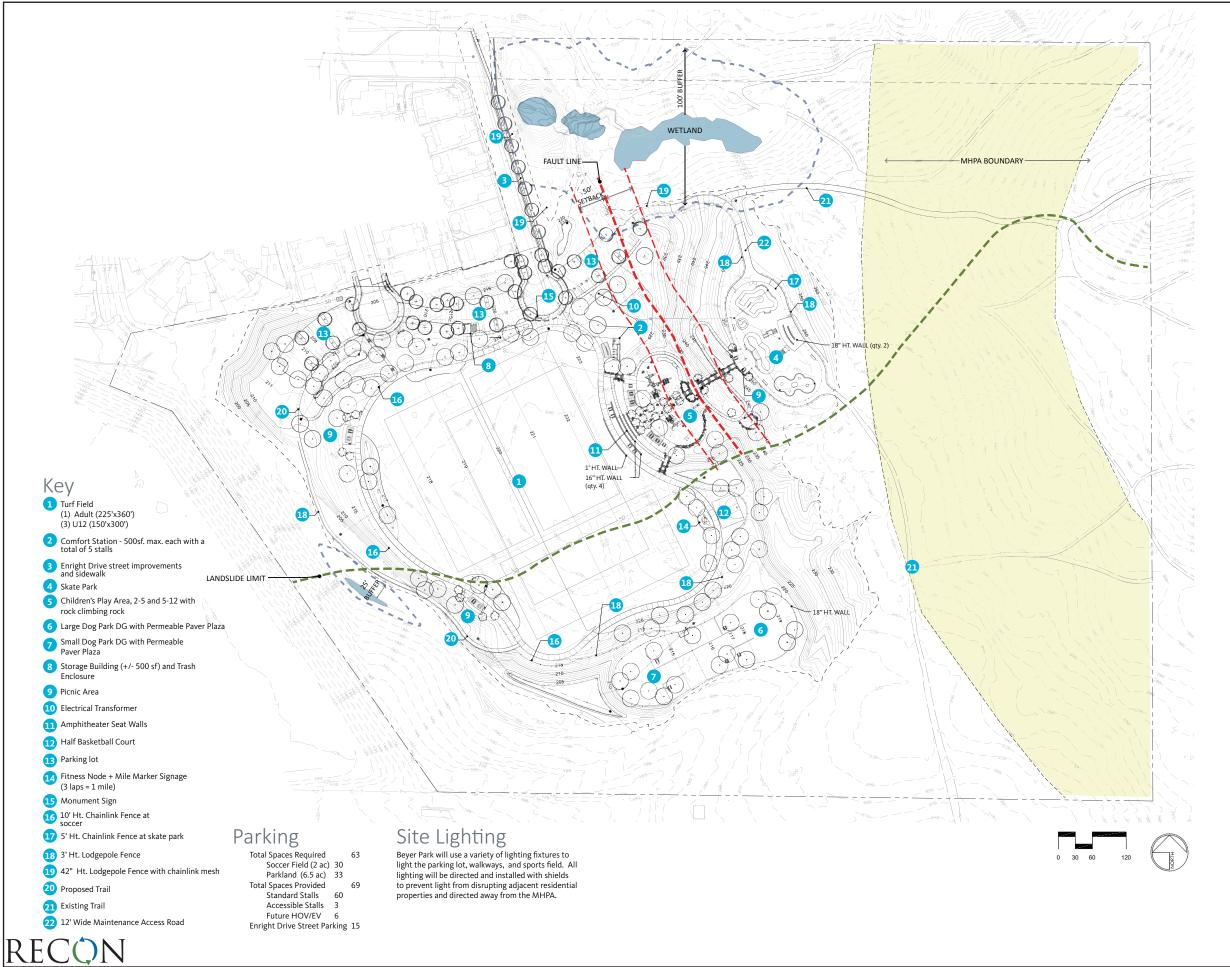
The project proposes to construct a community park, approximately 15 acres in size, in the community of San Ysidro. The park will consist of lighted turf sports fields, picnic/gathering spaces, concrete walkways, trails, and landscaped areas, along with a children's play area, skate park, fitness area, half basketball court, dog park, comfort station, storage building, parking, and biofiltration Best Management Practices (BMPs), i.e., planted storm water treatment basins and underground detention system (Figure 5). The park will be open to the public 24 hours a day with the exception of the skate park, which will be closed by locked gate between dusk and dawn. Access to the project site will be from Beyer Boulevard via Enright Drive and Delany Drive, which are existing cul-de-sacs. The parking lot will intersect the existing southern end of Delany Drive and a new extended cul-de-sac at the south end of Enright Drive. The east side of Enright Drive will be improved with a new sidewalk, fencing, and landscaping.

Overall, the park will include a mix of surfaces including concrete, pavement, permeable pavers, decomposed granite, and planted areas. The dog park, located at the southern end of the park, will be part decomposed granite and part permeable pavers. Concrete will be used for the skate park and central walkways. Trails will be constructed with a decomposed granite trailbed. Landscaped areas (except the turf sports fields) and storm water treatment basins will be planted with a mix of native and non-invasive ornamental species, with only native plantings where the park transitions into the surrounding natural vegetation.

The storm water treatment basins will have four discharge points along the perimeter of the park. The storm water treatment basins west of the dog park will outfall to the south. The basins in the northeastern portion of the park will outfall to the north, just south of Moody Canyon. The basin at the west edge of the turf field will outfall to the west, and the basin in the northwest portion of the park will tie into an existing concrete brow ditch along the northwestern edge of the park.

Fencing will be installed around the majority of the park perimeter and within the park to demarcate use areas. Five-foot-high chain-link fencing will also be installed around the skate park perimeter. Ten-foot-high chain-link fence will be installed around the north, south, and west sides of the turf sports fields, and three-and-one-half-foot-high fencing will be installed around the dog park. Three-foot-high lodge-pole fencing will be installed along trails, and two connections to existing trails, which are consistent with the trail alignments identified in the Otay Mesa Community Plan, will be provided.

Directed and/or shielded lighting will be installed at the sports fields, along concrete walkways, and at the parking lots. The skate park will not be lighted.



## FIGURE 5

Draft Site Plan for Beyer Park

The estimated duration of construction is two years. Construction equipment will likely include but not be limited to the following: grader, dozer, two excavators, two backhoes, two scrapers, pickup trucks, generators, and power and manual hand tools.

This project proposes on-site mitigation within and adjacent to the MHPA that occurs within the project parcels; on-site mitigation is discussed in detail in Section 6.0 of this report.

# 2.0 Methods and Survey Limitations

Biological resource data for the project was obtained from a combination of literature review, general biological survey (i.e., biological constraints survey), and focused biological surveys. Focused surveys were conducted for the following resources/species: rare plants, fairy shrimp, Quino checkerspot butterfly (*Euphydryas editha quino*; Quino), coastal California gnatcatcher (*Polioptila californica californica*), coastal cactus wren (*Campylorhynchus brunneicapillus sandiegensis*), least Bell's vireo (*Vireo bellii pusillus*), western burrowing owl (*Athene cunicularia hypugaea*), and jurisdictional wetland/waters (Table 1). The literature review and survey methods are discussed further below.

The biological surveys were conducted at appropriate times of year to detect presence/absence of target species. However, surveys were limited by temporal factors, as all surveys were conducted during the day. Nocturnal animals were only detected by sign such as tracks, scat, and/or burrows.

Zoological nomenclature for birds is in accordance with the American Ornithologists' Union Checklist (2015) and Unitt (2004); for mammals with Baker et al. (2003); for amphibians and reptiles with Crother et al. (2012); and for invertebrates with San Diego Natural History Museum (SDNHM; 2002), Evans (2007), and Eriksen and Belk 1999. Floral nomenclature for common plants follows Baldwin (2012) as updated by the Jepson Online Interchange (University of California 2017) and for sensitive plants the California Native Plant Society online database (CNPS 2017). If a plant's common name was not provided in these resources, common names were obtained from Rebman and Simpson (2014), or the U.S. Department of Agriculture (USDA) maintained database (USDA 2013) or the Sunset Western Garden Book (Brenzel 2001) for ornamental/horticultural plants.

# 2.1 Literature Review

RECON conducted an analysis of existing sensitive species data recorded within one mile of the project site. This analysis included searches of the California Natural Diversity Database (CNDDB; California Department of Fish and Wildlife [CDFW] 2017a), the All Species Occurrences Database (U.S. Fish and Wildlife Service [USFWS] 2017), and SanBIOS (County of San Diego 2017). Additional maps, imagery, and databases reviewed included U.S. Geological Survey topographic maps (USGS 1997), soils survey maps (San Diego Association of Governments [SANDAG] 1995, USDA 2017), online aerial satellite imagery (Google Earth 2018), the Consortium of California Herbaria (2018), and the Amphibian and Reptile Atlas of Peninsular California (SDNHM 2017).

Table 1			
D (	Biological Survey Schee		
Date	Survey Type and Number	Surveyor(s)	
6/13/2016	Biological Constraints	B. Ogg, JR Sundberg	
12/29/2016	FS Wet 1	K. Valenti	
1/5/2017	FS Wet 2	K. Valenti	
1/9/2017	Wetland/Waters Delineation	JR Sundberg	
1/12/2017	FS Wet 3	K. Valenti	
1/19/2017	FS Wet 4	E. LaCoste	
1/26/2017	FS Wet 5	E. LaCoste	
2/2/2017	FS Wet 6	E. LaCoste	
2/9/2017	FS Wet 7	E. LaCoste	
	QCB Site Assessment	B. Ogg	
2/16/2017	FS Wet 8	D. Busby	
2/21/2017	QCB 1	B. Parker	
2/23/2017	FS Wet 9	E. LaCoste	
3/1/2017	QCB 2	B. Parker	
3/2/2017	FS Wet 10	E. LaCoste	
3/6/2017, 3/9/2017	BUOW Habitat Assessment	E. LaCoste, D. Busby, A. Kort	
2/0/2017	QCB 3	B. Parker, D. Saucedo	
3/9/2017	FS Wet 11	E. LaCoste	
3/14/2017	QCB 4	B. Parker	
3/15/2017	FS Wet 12	E. LaCoste	
3/21/2017	QCB 5	B. Parker, D. Saucedo	
3/28/2017	QCB 6	D. Saucedo, A. Fromer	
	FS Wet 13 (hydrology check only)	E. LaCoste	
3/29/2017	CACW Habitat Assessment	E. LaCoste, G. Huffman	
	BUOW 1	E. LaCoste, G. Huffman	
4/4/2017	QCB 7	D. Saucedo, A. Fromer	
	CAGN 1	B. Ogg, D. Saucedo	
4/5/2017	CACW 1	B. Ogg, D. Saucedo	
4/6/2017	Rare Plants 1	A. Smisek, JR Sundberg	
4/11/2017	QCB 8	B. Parker, D. Saucedo	
	CACW 2	E. LaCoste	
4/13/2017	LBVI 1	G. Huffman	
4/18/2017	QCB 9	B. Parker	
4/24/2017	QCB 10	B. Parker, D. Saucedo	
4/24/2011	CAGN 2	B. Ogg, D. Saucedo	
4/27/2017	CACW 3	B. Ogg, D. Saucedo B. Ogg, D. Saucedo	
4/2//2017	LBVI 2	B. Ogg	
5/1/2017	QCB 11	B. Parker, D. Saucedo	
	BUOW 2		
5/4/2017	Rare Plants 2	B. Ogg, D. Saucedo	
5/10/2017		A. Smisek, JR Sundberg	
F/11/001F	FS Wet 14 (hydrology check only)	B. Parker	
5/11/2017	QCB 12	B. Parker, D. Saucedo	
	LBVI 3	D. Saucedo	
5/23/2017	CAGN 3	B. Ogg, D. Busby, K. Valenti	
	LBVI 4	D. Busby	
5/30/2017	Rare Plants 3	A. Smisek, JR Sundberg	
6/8/2017	LBVI 5 BUOW 3	B. Ogg B. Ogg, K. Valenti	
6/22/2017	LBVI 6	B. Ogg	
	LBVI 7	B. Ogg	
7/6/2017	BUOW 4	B. Ogg, S. Vargas	
7/18/2017	LBVI 8	B. Ogg	
		K. Valenti, A. Smisek, JR Sundberg,	
8/7/2017	FS Dry	M. Weston	

Table 1				
Biological Survey Schedule Summary				
Date	Survey Type and Number	Surveyor(s)		
5/15/19	Update BUOW habitat assessment	W. Loeffler, M. Olson, K. Clark,		
	and relocate beach goldenaster*	M. Mazon, S. Paver, D. Genova		
6/18/19	Beach goldenaster reconnaissance	R. West		
FS = fairy shrimp; QCB = Quino checkerspot butterfly; BUOW = western burrowing owl;				
CACW = coastal cactus wren; CAGN = coastal California gnatcatcher; LBVI = least Bell's vireo.				
*Site conditions were verified as unchanged except that beach goldenaster populations could not be				
relocated.				

RECON also conducted a review of existing literature relevant to the biological resources known from the vicinity of the project site. Site-specific literature reviewed included, but was not limited to, the following:

- Biological Constraints Analysis for the Beyer Athletic Field Proposed Project Area (Tierra Environmental Services 2007);
- Biological Technical Report for the Beyer Hills Project (RECON 2001); and
- Year 5 Annual Report for Dennery Canyon Vernal Pool, Coastal Sage Scrub, and Mule Fat Scrub Restoration and Preservation Plan (RECON 2005).

Additional species not found during the records search were assessed if the range for that species extended into the project site and habitat conditions within the project site were potentially suitable for that species. Determination of the potential occurrence for sensitive species was based upon known ranges and habitat preferences for the species (Jennings and Hayes 1994; Unitt 2004; CDFW 2017a; California Native Plant Society [CNPS] 2017; Reiser 2001; Tremor et al. 2017; Western Bat Working Group 2017; Harvey et al. 2011).

# 2.2 Biological Constraints Study

Biological surveys began with a biological constraints study to inventory plant and wildlife species, map vegetation, document potential jurisdictional wetland/water features, assess the suitability of habitat for special-status species identified as having potential to occur based on the literature review discussed above, and provide biological constraints for preliminary project design. The survey area for this constraints study was defined as all land within the project parcels and the surrounding 100-foot buffer, which total 58.2 acres.

RECON biologists Brenna Ogg and JR Sundberg conducted the biological constraints survey on June 13, 2016 between 08:00 and 12:30. Weather conditions during the survey consisted of 100 percent cloud cover clearing to five percent, calm to 13-mile-per-hour winds, and air temperatures between 68 and 78 degrees Fahrenheit. Ms. Ogg and Mr. Sundberg conducted the biological survey on foot, mapped vegetation communities and land cover types on a 1 inch equals 150 feet scale aerial photograph (flown July 2016) of the survey area, with the aid of a sub-meter-accurate global positioning system (GPS) unit.

Dominant plant species within each vegetation community were noted, and sensitive plant species, wildlife species, and potentially jurisdictional wetland/water locations were

hand-mapped or recorded using GPS. Vegetation community classifications follow Holland (1986) as modified by Oberbauer et al. (2008). However, in this report, "disturbed habitat" as defined by Oberbauer is classified as "disturbed land" for consistency with the Biology Guidelines (City of San Diego 2012). Digital photographs of representative areas were taken during the reconnaissance survey.

# 2.3 Rare Plants Survey

Prior to scheduling the focused rare plant surveys, an analysis of the rare plant species with potential to occur within the project parcels was done as part of the literature review described above.

RECON biologists Andrew Smisek and JR Sundberg conducted a total of three rare plant surveys within the 43.9-acre project parcels in spring/summer 2017 (see Table 1). Surveys were conducted between 09:00 and 16:30, and an approximate total of 17 hours was devoted to these surveys. The known blooming periods for potentially occurring species were taken into account when scheduling the focused rare plant surveys so that the detectability of these species was maximized. Additionally, timing was adjusted to account for the observed phenology of target species, such as Otay tarplant (*Deinandra conjugens*), which was provided by biologists conducting other focused biological surveys on site during spring and summer of 2017.

The survey area for the focused rare plant surveys was limited to the project parcels. The project parcels were traversed on foot during the surveys, with a focus on different portions of the site during each survey depending on the blooming status of the rare plant species present. Some portions of the site, such as the southwestern corner, contained steep slopes and dense vegetation, which slightly decreased the ability to detect small, inconspicuous species in those areas. Surveyors recorded the location of all rare plant species when encountered via a combination of hand-mapping on an aerial map and using a sub-meter accurate handheld Trimble® GeoXH unit. In addition, a species list of all plants observed was compiled during the course of the survey.

On May 15, 2019, RECON staff, Wendy Loeffler and Meagan Olson, Kevin Clark from the San Diego Natural History Museum, and Maya Mazon, Sean Paver, and Darren Genova, from the City of San Diego met on-site to discuss project mitigation, and included an attempt to re-locate individuals of beach goldenaster (*Heterotheca sessiliflora* ssp. *sessiliflora*). In addition, RECON staff Ryan West conducted a follow-up reconnaissance of the beach goldenaster locations on June 18, 2019 to inform discussions regarding mitigation and seed collection.

# 2.4 Fairy Shrimp Surveys

Although the project parcels neither support nor are adjacent to any known vernal pool complexes, areas showing sign of ponding were observed during the biological constraints survey. Therefore, focused fairy shrimp surveys were recommended.

A total of 17 ponded depressions were surveyed by RECON biologist Kayo Valenti and Busby Biological Services, Inc. (BBS) biologists Erik LaCoste and Darin Busby between December 29, 2016 and May 11, 2017 (see Table 1). Following survey authorization from the City and USFWS, in accordance with the USFWS Survey Guidelines for the Listed Large Branchiopods (USFWS 2015), each visit took place within one week following a substantial rain event and continued on a weekly basis until the features were dry. During each wet season survey conducted, sampling for vernal pool branchiopods occurred at depressions that had held water for more than 7 days. However, with USFWS's approval, once the presence of a listed vernal pool branchiopod species was confirmed, sampling of that feature was temporarily suspended until the duration of ponding reached 48 days or more in order to allow for development and detection of the other potentially occurring listed fairy shrimp species, Riverside fairy shrimp (*Streptocephalus woottoni*), if present. Complete survey methods are provided in *Post-survey Report for 2016-2017 Wet Season Fairy Shrimp Surveys for the Beyer Park Development Project, San Diego, California* (RECON 2017a).

Soil samples for the dry season survey were collected by RECON biologist Kayo Valenti on August 7, 2017, with the assistance of RECON biologists Andrew Smisek, JR Sundberg, and Mandy Weston, each under supervision. Sixteen of the 17 depressions were sampled in accordance with the current USFWS Survey Guidelines for the Large Listed Branchiopods (USFWS 2015). With USFWS authorization, one depression with positive listed vernal pool branchiopod observation was excluded from the dry season survey. Equipment used during sampling was disinfected between depression complexes or isolated depressions. No more than 10 percent of the sampled feature's surface area was disturbed. Soil samples were shipped to ECORP Consulting, Inc. for analysis. Complete survey methods are provided in *Results of the 2017 Dry Season Fairy Shrimp Survey for the Beyer Park Development Project in the City of San Diego, California* (RECON 2017b).

# 2.5 Quino Checkerspot Butterfly Survey

The project site is within Quino Survey Area as designated by the USFWS survey guidelines (USFWS 2014). Therefore, RECON biologist Brenna Ogg conducted a site assessment within the project parcels and surrounding 100-foot buffer on February 9, 2017, to identify suitable Quino checkerspot butterfly survey areas, as defined in the USFWS survey guidelines and the recovery plan (USFWS 2014 and 2003, respectively). Suitable Quino survey areas and populations of larval host plants were mapped in the field, using either a sub-meter accuracy GPS unit or by hand on a one-inch-equals-200-feet color aerial photograph of the site flown in July 2016.

Presence/absence adult flight season surveys for Quino were conducted in accordance the Quino Checkerspot Butterfly Survey Guidelines (USFWS 2014) by RECON biologists Brian Parker, Alex Fromer, and Diana Saucedo. Weekly surveys were conducted starting the third week of February 2017. As no Quino were observed, surveys continued weekly until the end of the season, which is defined as the second Saturday in May (see Table 1).

At the start of the survey period, right-of-entry had not been provided for any off-site properties. On March 3, 2017 (prior to Survey 3), right-of-entry was provided for the County of San Diego's Furby–North Preserve parcel; however, right-of-entry was not granted for any other adjacent parcels, which are all private property. Thus, for Surveys 1 and 2, the survey area consisted of 43.5 acres of suitable Quino habitat within the 44-acre project site, and thereafter, the survey area increased to 48.6 acres of suitable habitat within the project site and surrounding 100-foot buffer to the north and east. All potentially suitable Quino habitat was surveyed while walking at a slow pace, and all butterfly species and blooming plant species were noted during each visit. Complete survey methods are provided in *Results of the 2017 Quino Checkerspot Butterfly Presence/Absence Survey for the Beyer Park Development Project* (RECON 2017c).

# 2.6 Coastal California Gnatcatcher Survey

Using vegetation mapping completed as part of the constraints survey and aerial imagery, potentially suitable habitat for coastal California gnatcatcher within the project parcels and a surrounding 300-foot buffer was identified. During the focused survey visits, species composition, height, and density of the vegetation communities within the suitable habitat areas were further assessed for their potential to support the species.

RECON biologists Brenna Ogg and Diana Saucedo and BBS biologist Darin Busby conducted three survey visits to 52.4 acres of habitat considered suitable for coastal California gnatcatcher within the project parcels and a surrounding 300-foot buffer (see Table 1). RECON biologist Kayo Valenti assisted under supervision during one of the survey visits. In accordance with USFWS protocol survey guidelines for this species (USFWS 1997a), the surveying biologists walked all accessible portions of suitable habitat and periodically used taped gnatcatcher vocalizations in an attempt to elicit initial calls. However, the areas within the 300-foot buffer south and west of the project parcels could not be directly accessed; therefore, these areas were surveyed by using binoculars and listening from the edge of the project parcels. An approximate total of 24.5 hours of field effort was devoted to the survey. The surveying biologists compiled lists of wildlife species detected and recorded the location of any observed sensitive wildlife species on a one-inch-equals-150-feet aerial map or using a hand-held global positioning system unit.

Per the protocol survey guidelines (USFWS 1997a), three survey visits were conducted for coastal California gnatcatcher. Because the project area is within the City MSCP Subarea Plan boundary, the survey area is considered part of an active Natural Community Conservation Planning area. The three surveys were conducted a minimum of seven days apart. Complete survey methods are provided in *Results of the 2017 Coastal California Gnatcatcher Presence/Absence Survey for the Beyer Park Development Project* (RECON 2017d).

# 2.7 Coastal Cactus Wren Surveys

Using vegetation mapping completed as part of the constraints survey and aerial imagery, potentially suitable habitat for coastal cactus wren within the project parcels and

surrounding 300-foot buffer was identified. On March 29, 2017, between the hours of 09:45 and 10:30, BBS biologists Erik LaCoste and Garrett Huffman further evaluated and mapped this potentially suitable cactus wren habitat. Each stand of suitable habitat was characterized using the "Classification of Cactus Resources" section from the San Diego County Coastal Cactus Wren Volunteer Training Manual (Coastal Cactus Wren Network 2012) as a guide, as well as personal knowledge and experience with the species. In accordance with the manual, the suitable habitat was categorized in one of four ways:

- Cactus Scrub Type 1: highest quality, greater than 1 contiguous acre with greater than 20 percent cactus coverage, generally greater than 1 meter tall;
- Cactus Scrub Type 2: cactus scrub greater than 1 acre with well-developed cactus patches but contains less than 1 contiguous acre of cactus with greater than 20 percent cactus coverage, generally greater than 1 meter tall;
- Cactus Scrub Type 3: cactus scrub that covers less than 1 acre and includes at least 1 cactus plant greater than 1 meter tall; or
- Cactus Scrub Type 4: cactus scrub that covers less than 1 acre and no cactus plant greater than 1 meter tall.

Cactus scrub was further characterized by the presence or absence of cholla and the maturity of the cholla on site, as follows:

- Cholla Type 1: high quality, at least one cholla cluster is fully developed, standing greater than 1.3 meters tall, in good health with extensive branching;
- Cholla Type 2: medium quality, at least one plant or cluster greater than 1 meter tall, with branching capable of holding a nest; or
- Cholla Type 3: poor quality, cholla plant greater than 1 meter tall, but no plant or cluster appears to have branching extensive enough to hold a nest.

RECON biologists Brenna Ogg and Diana Saucedo and BBS biologist Erik LaCoste conducted three survey visits to 7.1 acres of habitat considered suitable for coastal cactus wren within the project parcels and a surrounding 300-foot buffer based on the habitat assessment described above (see Table 1). In accordance with the "Methods for Surveying for Cactus Wren Presence or Absence" (Coastal Cactus Wren Network 2012), the surveying biologists conducted surveys between March 1 and June 30, during morning hours, and in fair weather. Surveys were conducted on April 5, 13, and 27, 2017, between 06:00 and 12:00 and with air temperatures between 50 and 70 degrees Fahrenheit, wind speeds between 0 and 6 miles per hour, and cloud cover between 0 and 100 percent. Only one short period of light drizzle occurred during the latter portion of the third survey.

The biologists walked all accessible portions of suitable nesting habitat, at a minimum, walking the perimeter of each stand of habitat. The biologists searched for cactus wrens and their nests, spending at least 10 minutes at each stand of suitable habitat and "pish"ing in an attempt to elicit responses. An approximate total of 3.2 hours of field effort was devoted to the survey. The surveying biologists compiled lists of wildlife species

detected and recorded the location of any observed sensitive wildlife species and cactus wren nests on a one-inch-equals-150-feet aerial map or using a hand-held GPS unit.

# 2.8 Least Bell's Vireo Survey

Using vegetation mapping completed as part of the constraints survey and aerial imagery, potentially suitable habitat for least Bell's vireo was identified within the project parcels and surrounding 300-foot buffer. The habitat assessment was further refined during the focused survey visits, based on species composition, height, and density of the vegetation within the suitable habitat areas.

RECON biologists Brenna Ogg and Diana Saucedo and BBS biologists Darin Busby and Garrett Huffman conducted eight survey visits to 0.4 acre of habitat considered suitable for vireo within the project parcels (see Table 1). No suitable habitat for vireo was mapped within a 300-foot buffer surrounding the project parcels. In accordance with USFWS survey guidelines for this species (USFWS 2001), the biologists conducted each survey between dawn and 11:00 and avoided periods of excessive or abnormal cold, heat, wind, rain, or other inclement weather conditions. A total of 5 hours and 55 minutes of field effort was devoted to the survey. The surveying biologists compiled lists of wildlife species detected and recorded the location of any observed sensitive wildlife species on a one-inch-equals-150-feet aerial map or using a hand-held GPS unit. Complete survey methods are provided in *Results of the 2017 Least Bell's Vireo Presence/Absence Survey for the Beyer Park Development Project* (RECON 2017e).

# 2.9 Burrowing Owl Surveys

Using vegetation mapping completed as part of the constraints study and aerial imagery, 127.4 acres of potentially suitable habitat for burrowing owl within the project parcels and surrounding 150-meter buffer was identified. BBS biologists Erik LaCoste, Darin Busby, and Andrew Kort conducted a focused burrowing owl habitat assessment on March 6 and 9, 2017 (see Table 1; BBS 2017).

Based on the habitat assessment results, RECON biologists Brenna Ogg, Diana Saucedo, Kayo Valenti, and Sonya Vargas, and BBS biologists Erik LaCoste and Garrett Huffman conducted four survey visits to 68.9 acres of habitat considered suitable for burrowing owl within the habitat assessment area (see Table 1). In accordance with CDFW breeding season survey guidelines for this species (CDFW 2012), each survey was conducted between morning civil twilight and 10:00, and the surveying biologists walked line transects within all accessible portions of suitable habitat, stopping at the start of each transect and approximately every 100 meters to scan the survey area with binoculars. Transects were typically spaced approximately 15 to 20 meters apart, as much of the suitable habitat areas support open and low-growing vegetation, allowing for good visibility. Transect spacing was narrowed in areas of denser and/or taller vegetation.

Direct access was only available to 37.6 acres of the survey area, which included the project parcels and one adjacent parcel, APN 63807074, in the 150-meter buffer. Therefore, all

remaining areas within the 150-meter buffer were surveyed only by using binoculars from the outside boundaries of the project parcels. Topography and low-lying vegetation allowed for good visibility and survey coverage in the western 150-meter buffer. However, due to the presence of dense stands of garland daisy (*Glebionis coronaria*), visibility in some of the buffer area in the southeast portion of the survey area was partially obstructed.

An approximate total of 30 hours and 25 minutes of field effort was devoted to the breeding season surveys. The surveying biologists recorded any burrowing owl and other sensitive wildlife species observations, active owl burrows, and potentially suitable burrows and compiled lists of wildlife species detected. Locations of sensitive species were recorded on a one-inch-equals-150-feet aerial map or using a hand-held GPS unit. Complete survey methods are provided in *Results of the 2017 Burrowing Owl Breeding Season Surveys for the Beyer Park Development Project* (RECON 2017f).

On May 15, 2019, RECON staff, Wendy Loeffler and Meagan Olson, Kevin Clark from the San Diego Natural History Museum, and Maya Mazon, Sean Paver, and Darren Genova, from the City of San Diego met on-site to discuss project mitigation, beach goldenaster relocation, and habitat suitability for burrowing owl within the proposed mitigation area. This included an updated survey to verify the boundaries of the burrowing owl suitable habitat. The location of the beach goldenaster could not be relocated, otherwise, it was confirmed that site conditions had not changed from previous surveys.

# 2.10 Jurisdictional Wetland/Waters Survey

A routine jurisdictional wetland/waters delineation, following the guidelines set forth by the U.S. Army Corps of Engineers (ACOE; 1987, 2008), was performed to gather field data at potential jurisdictional waters in the survey area. The survey area is defined as the project parcels (APNs 63817018, 63817019, and 63807071) and surrounding 100-foot buffer, which total 58.2 acres. RECON biologist J.R. Sundberg conducted the routine delineation fieldwork on January 9, 2017 (see Table 1). Prior to conducting the delineation, aerial photographs and USGS topographic maps of the site were examined. Once on-site, the potential federal, state, and City jurisdictional areas were examined to determine the presence and extent of any jurisdictional waters. Complete survey methods are provided in *Jurisdictional Waters/Wetland Delineation Report for the Beyer Park Development Project, San Diego, California* (RECON 2017g).

# 3.0 Survey Results/Existing Conditions

This section describes the existing physical and biological conditions of the project parcels and surrounding area. This includes a summary of land use, topographical features, soils, and hydrological features observed during biological surveys conducted between June 13, 2016, and August 7, 2017.

# **3.1** Physical Characteristics

# 3.1.1 Existing Land Use

The project parcels consist of undeveloped City park land, with residential development immediately adjacent to the northwest, a graded but currently undeveloped field (i.e., previous school site) to the west, and undeveloped land to the north, south, and east. A large portion of the vegetation within the project parcels has been subjected to recent and historic disturbance and unauthorized activity (e.g., off-highway vehicle [OHV] use, pedestrian traffic, transient camps, radio controlled [RC] car running and course building).

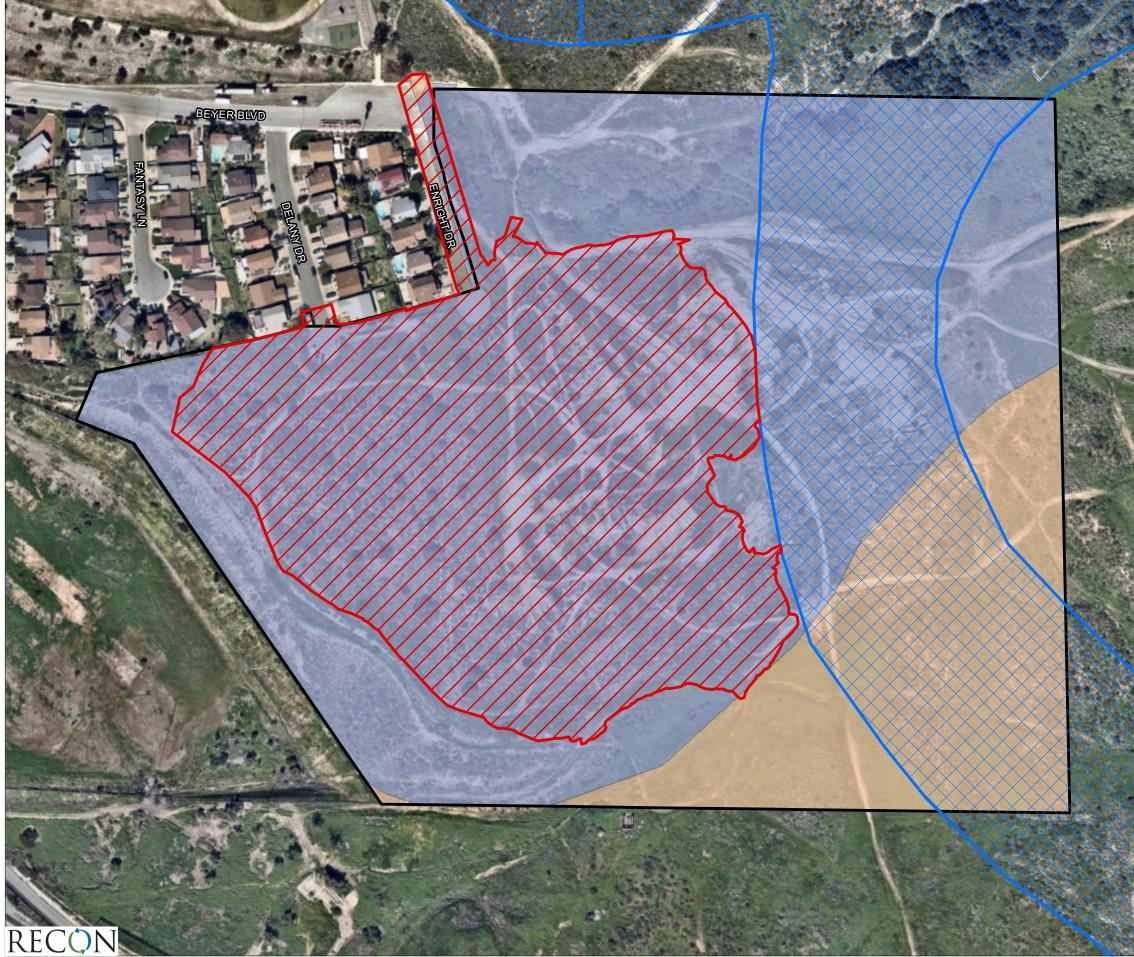
# 3.1.2 Topography and Soils

Elevations within the project parcels range from 120 feet above mean sea level in a drainage in the northwestern portion of the northern parcel to 396 feet above mean sea level on a hill in the eastern portion of the survey area. The northern and eastern portions of the project parcels are characterized by two large hills, separated by Moody Canyon, which runs east-west through the northern portion of the northern parcel. The steep north-, south-, and west-facing slopes associated with these hills transition in the south and west into multiple terraces, with a steep manufactured slope along the western edge.

Two soil types occur within the project parcels: Olivenhain cobbly loam, 9 to 30 percent slopes (ohE), in the southeastern corner and Olivenhain cobbly loam, 30 to 50 percent slopes (ohF) in the majority of the site (Figure 6; USDA 2017). Olivenhain cobbly loam soils formed in ancient cobbly and gravelly alluvium and are located on marine terraces and mesas. The topsoil is typically well-drained cobbly loam with a very cobbly clay subsoil. Low slopes tend to form mima mounds on the surface, whereas steeper areas are easy eroded and tend to form gullies and cut banks. Olivenhain cobbly loam soils are on the hydric soil list with potential wetlands forming in depressions (Natural Resource Conservation Service 2015).

# 3.1.3 Hydrology

The project parcels are located near the northern extent of the Tijuana River watershed. Moody Canyon, which contains an unnamed tributary of the Tijuana River, occurs in the northern project parcel. Within this area, the tributary exists as a natural bottom channel and exits the survey area through a three-foot-diameter culvert. It then flows approximately one half-mile southwest through storm water channels into the Tijuana River. The Tijuana River flows approximately five miles westward before emptying into the Pacific Ocean, a Traditional Navigable Waterway.



M:\JOBS5\8359\common\_gis\Fig6\_biot.mxd 11/21/2019 fmm



Project Parcels Boundary Project Impact Area City of San Diego MHPA

### Soil Classification

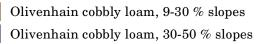




FIGURE 6 Project Location on Soils Map Although the terraces on either side of the ephemeral stream channel in Moody Canyon may flood during peak flow, water does not likely reside long enough to develop hydric soils or primary hydrologic indicators. Hydrology indicators commonly observed in the areas along the ephemeral stream channel of the unnamed tributary included riverine sediment deposits and riverine drift deposits. Despite the wetland/waters delineation survey's being conducted after significant rainfall, primary hydrologic indicators such as saturation or surface water were not observed. Rainfall at Brown Field (approximately three miles east) was 217 percent above the normal of 1.92 inches during December 2016, with 4.17 inches observed (NWS 2017).

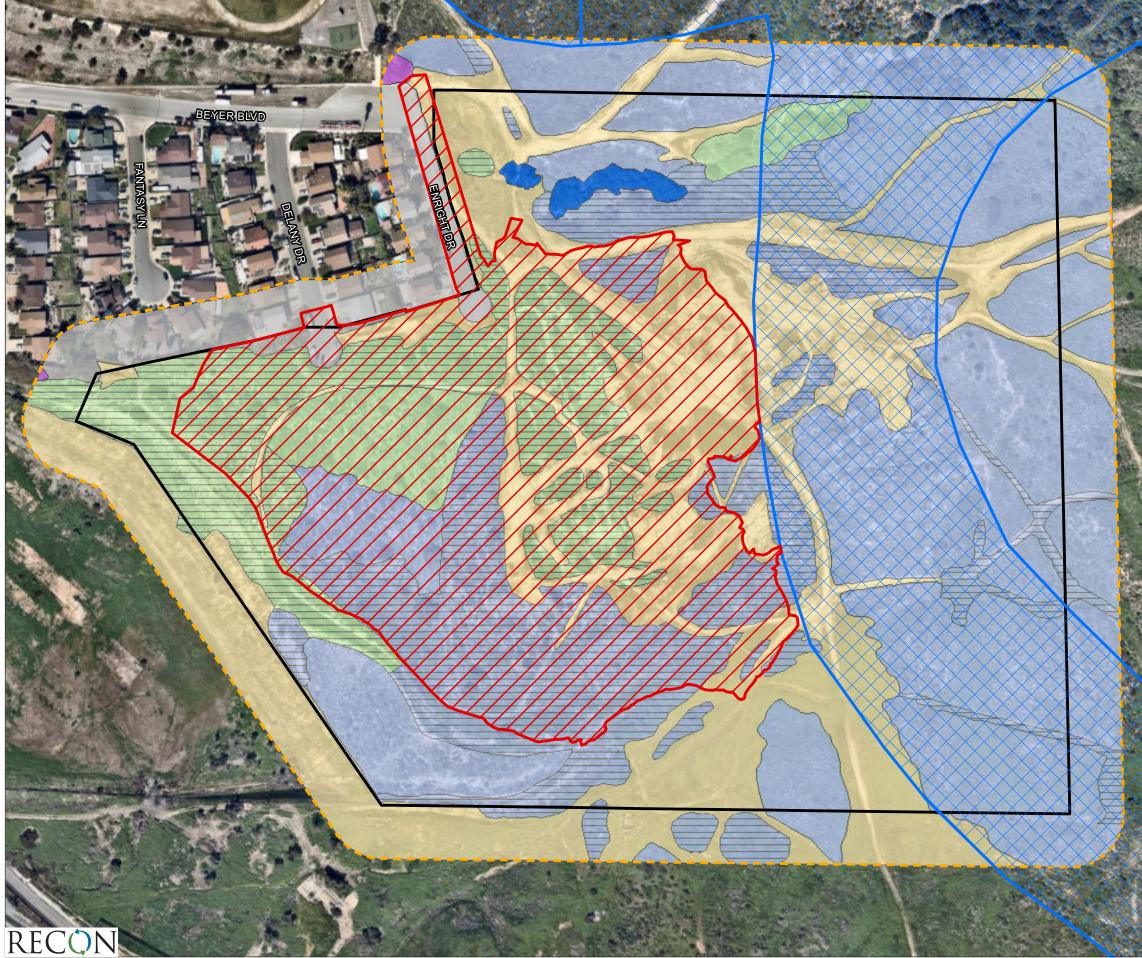
One small depression was observed within disturbed coastal sage scrub near the western edge of the project parcels. This area is dominated by broom baccharis (*Baccharis sarothroides*; facultative upland [FACU] species), mule fat (*Baccharis salicifolia*; facultative [FAC] species), and curly dock (*Rumex crispus*; FAC). This area is problematic as recent years of drought may have shifted the vegetation to a more upland species composition. Recent inundation and scour has also affected the herbaceous plant stratum, eliminating the smaller species.

# **3.2 Biological Resources**

### **3.2.1 Botanical Resources**

The following eight vegetation communities or land cover types were mapped within the survey area (i.e., project parcels and surrounding 100-foot buffer): mule fat scrub, maritime succulent scrub, disturbed maritime succulent scrub, Diegan coastal sage scrub, disturbed land, ornamental plantings, and urban/developed (Figure 7a). These vegetation communities and land cover types, along with their corresponding City Tier, Holland/Oberbauer code, and acreage within the project parcels, are summarized in Table 2 below. A brief description of each community is also provided below.

Table 2					
Vegetation Communities/Land Cover Types within the Survey Area					
		Survey Area (Acres)*,**			
Community or Type	City of San Diego	Inside	Outside		
(Holland Code as modified by Oberbauer)	Tier	MHPA <sup>†</sup>	$MHPA^{\dagger}$	Total	
Mule fat scrub (63310)	N/A - wetland	_	0.32	0.32	
Maritime succulent scrub (32400)	Ι	9.68	9.98	19.67	
Disturbed maritime succulent scrub (32400)	Ι	1.75	8.16	9.90	
Diegan coastal sage scrub (32510)	II	0.32	1.62	1.94	
Disturbed Diegan coastal sage scrub (32510)	II	_	6.15	6.15	
Disturbed land (11300)	IV	3.15	14.39	17.53	
Ornamental plantings (11000)	IV	_	0.06	0.06	
Urban/developed land (12000) N/A – 2.66 2			2.66		
Total		14.90	43.33	58.23	
N/A = not applicable; MHPA = Multi-Habitat Planning Area					
*Survey area includes the project parcels and surrounding 100-feet.					
**Discrepancies in totals are due to rounding.					
<sup>†</sup> Prior to changes proposed as part of MHPA Boundary Line Adjustment.					



M:\JOBS5\8359\common\_gis\Fig7a\_biot.mxd 11/21/2019 fmm



Project Parcels Boundary Project Impact Area City of San Diego MHPA 100-foot Survey Buffer

 Vegetation Communities/Land Cover Types

 Mule Fat Scrub

 Maritime Succulent Scrub

 Disturbed Maritime Succulent Scrub

Disturbed Diegan Coastal Sage Scrub

Diegan Coastal Sage Scrub

Disturbed Land

Ornamental

Urban/Developed



FIGURE 7a Existing Biological Resources -Vegetation Communities/Land Cover Types A total of 161 plant species was observed within the project parcels and surrounding 100-foot buffer, with 106 species (66 percent) considered native and the remaining 55 species (34 percent) considered non-native and/or naturalized into the area. Dominant plant species are discussed by vegetation community below, and a complete list of plant species detected is included as Attachment 1.

### 3.2.1.1 Mule Fat Scrub

Mule fat scrub occurs within the western and lower portion of Moody Canyon within the northern project parcel. The vegetation is dominated by mule fat with two willow trees at the western edge, adjacent to a dirt path (Photographs 1 and 2). The vegetation is moderately dense with the mule fat reaching approximately 15 feet in height and the taller of the two willow trees reaching approximately 25 feet in height.

### 3.2.1.2 Maritime Succulent Scrub

Maritime succulent scrub is the dominant vegetation community within the project parcels and surrounding 100-foot buffer. In the northwestern portion of the project parcels, the maritime succulent scrub is dominated by coast cholla (*Cylindropuntia prolifera*) with waterjacket (*Lycium andersonii*), California box-thorn (*L. californicum*), cliff spurge (*Euphorbia misera*), and jojoba (*Simmondsia chinensis*) occurring as common species (see Photographs 1 and 3). The combined vegetative cover of cactus and shrub species is at or above 75 percent, and typical shrub height is between two and four feet. Throughout the remainder of the maritime succulent scrub in the survey area, the coast cholla occurs in scattered patches; common shrub species include San Diego bur-sage (*Ambrosia chenopodiifolia*), jojoba, cliff spurge, coast prickly pear (*Opuntia littoralis*), California buckwheat (*Eriogonum fasciculatum*), San Diego viguiera (*Bahiopsis laciniata*), California sagebrush (*Artemisia californica*), and fish-hook cactus (*Mammillaria dioica*) (Photographs 4-6).

### 3.2.1.3 Disturbed Maritime Succulent Scrub

The disturbed maritime succulent scrub occurs throughout the project parcels and surrounding 100-foot buffer in areas that have been subjected to human-caused disturbance and non-native plant species invasion (see Photograph 6). The species composition is similar to the undisturbed stands of maritime succulent scrub. However, the overall vegetation density and height are lower, and there is a greater occurrence of non-native plant species including acacia, fountain grass (*Pennisetum setaceum*), garland daisy, and non-native grasses. These areas are also fragmented and contain evidence of anthropogenic impacts, through the presence of unauthorized trails used by pedestrians and vehicles.



PHOTOGRAPH 1

Maritime Succulent Scrub (Foreground), Mule Fat Scrub (Center), and Disturbed Maritime Succulent Scrub (Background) in Northern Portion of the Project Parcels, Facing South, Taken June 13, 2016



#### PHOTOGRAPH 2

Maritime Succulent Scrub (Foreground), Mule Fat Scrub (Center), and Disturbed and Developed Land (Background) in Northern Portion of the Project Parcels, Facing Southwest, Taken June 22, 2017

08/30/18





PHOTOGRAPH 3 Maritime Succulent Scrub in the Northern Portion of the Survey Area, Facing North, Taken February 9, 2017




PHOTOGRAPH 4 Maritime Succulent Scrub in the Eastern Portion of the Survey Area, Facing North, Taken April 6, 2017





PHOTOGRAPH 5 Maritime Succulent Scrub in the Southwestern Portion of the Survey Area, Facing West, Taken June 13, 2016



### PHOTOGRAPH 6

Disturbed Maritime Succulent Scrub (Foreground) and Maritime Succulent Scrub in the West-Central Portion of the Project Parcels, Facing West, Taken December 29, 2016



### 3.2.1.4 Diegan Coastal Sage Scrub

Diegan coastal sage scrub is present in the western portion of the project parcels and in a small portion of Moody Canyon in the northern portion of the project parcels and surrounding 100-foot buffer. In the western stands, the Diegan coastal sage scrub comprises a mix of California buckwheat, California sagebrush, broom baccharis, and laurel sumac (*Malosma laurina*) (Photographs 7 and 8). Vegetation cover is generally above 70 percent, and typical shrub height is between two and four feet with the occasional taller laurel sumac and broom baccharis. The Diegan coastal sage scrub that occurs along Moody Canyon in the northern portion of the survey area is taller, denser, and dominated by lemonade berry (*Rhus integrifolia*).

### 3.2.1.5 Disturbed Diegan Coastal Sage Scrub

Disturbed Diegan coastal sage scrub occurs along the manufactured slope at the western edge of the project parcels and surrounding 100-foot buffer, in a swale at the northwestern edge of the project parcels, and in other scattered areas that show sign of previous humancaused soil disturbance and ongoing disturbance from unauthorized pedestrian activity, OHV activity, and dumping (Photograph 9). The species composition is similar to that of the undisturbed stands of Diegan coastal sage scrub. However, the overall vegetation density and height are lower, and/or there is a greater occurrence of non-native plant species including acacia (*Acacia* sp.), saltcedar (*Tamarix ramosissima*), tree tobacco (*Nicotiana glauca*), castor bean (*Ricinus communis*), and non-native grasses.

### 3.2.1.6 Disturbed Land

Disturbed land within the project parcels consists of a complex of dirt roads (Photographs 10 and 11) and unauthorized pedestrian and off-road vehicle trails traversing the site, as well as a series of open areas characterized by exotic vegetation. Disturbed land within the surrounding 100-foot buffer also includes the manufactured slope and previously graded field associated with the former site of Beyer Elementary School. The vegetated portions of disturbed land are dominated primarily by garland daisy (Photograph 12) and Russian thistle (*Salsola tragus*), with scattered non-native grasses. A large saltcedar is present in a terminal depression at the west end of Moody Canyon in the western portion of the northern project parcel.

### 3.2.1.7 Ornamental Plantings


Ornamental plantings occur in the northwestern corner of the 100-foot buffer surrounding the project parcels. The vegetation comprises planted eucalyptus (*Eucalyptus* spp.) trees adjacent to Beyer Boulevard and appears to be associated with the San Ysidro Middle School site development.

### 3.2.1.8 Urban/Developed Land

Urban/developed land occurs along the northwestern edge of the project parcels and includes paved streets adjacent to residential development (see Photograph 2).



PHOTOGRAPH 7 Diegan Coastal Sage Scrub in the Western Portion of the Project Parcels, Facing Northwest, Taken May 10, 2017



PHOTOGRAPH 8 Diegan Coastal Sage Scrub in the Western Portion of the Project Parcels, Facing North, Taken April 6, 2017





PHOTOGRAPH 9 Pockets of Disturbed Diegan Coastal Sage Scrub within the Central Survey Area, Facing East, Taken December 29, 2016



PHOTOGRAPH 10 Disturbed Land within the Central Survey Area, Facing Northeast, Taken January 9, 2017





PHOTOGRAPH 11 Disturbed Land within the Central Survey Area, Facing West, Taken January 9, 2017



PHOTOGRAPH 12 Maritime Succulent Scrub (Foreground) and Disturbed Land (Background) within the Southern Survey Area, Facing Southwest, Taken April 6, 2017



### **3.2.2 Zoological Resources**

A total of 109 animal species were detected within the project parcels and surrounding areas, including 38 invertebrates, four reptiles, 60 birds, and seven mammals. The common animal species observed on site are summarized below. A complete list of animal species detected during general and focused biological surveys conducted in 2016 and 2017 is included as Attachment 2. Sensitive animal species observed are discussed in Section 3.3.4.

### **3.2.2.1 Invertebrates**

Invertebrate species common to urban, scrub, grassland, and riparian communities are expected to be the most common species within the project parcels. A total of 38 invertebrate species were recorded during the 2016 and 2017 biological surveys. These include, but are not limited to, common insects such as Argentine ant (*Linepithema humile*), mosquito (*Culex* sp.), darkling beetle (not identified to species), tarantula hawk (*Pepsis* sp.), and cicada (*Hadoa* sp.); one arachnid, California trapdoor spider (*Bothriocyrtum californicum*); 30 butterfly or moth species, most common of which were cabbage white (*Pieris rapae*), Pacific Sara orangetip (*Anthocharis sara sara*), and funereal duskywing (*Erynnis funeralis*); and one aquatic crustacean, San Diego fairy shrimp (*Branchinecta sandiegonensis*). As San Diego fairy shrimp is a sensitive species, it is discussed further in Section 3.3.4 below.

### 3.2.2.2 Amphibians and Reptiles

Reptile species observed during the 2016 and 2017 biological surveys are typical of urban areas and native scrub habitats in San Diego. The following four species were observed: western fence lizard (*Sceloporus occidentalis*), common side-blotched lizard (*Uta stansburiana*), and Belding's orange-throated whiptail (*Aspidoscelis hyperythra beldingi*), and southern Pacific rattlesnake (*Crotalus oreganus helleri*). No amphibians were detected during field surveys. As Belding's orange-throated whiptail is a sensitive species, it is discussed further in Section 3.3.4 below.

### 3.2.2.3 Birds

Many avian species detected during the 2016 and 2017 biological surveys are typical of urban areas, native scrub habitat, open grassland and/or fields, or riparian habitat. A total of 60 avian species were detected. The most commonly observed species within the project parcels include Anna's hummingbird (*Calypte anna*), house finch (*Haemorhous mexicanus frontalis*), California towhee (*Melozone crissalis*), northern mockingbird (*Mimus polyglottos polyglottos*), mourning dove (*Zenaida macroura marginella*), Cassin's kingbird (*Tyrannus vociferans vociferans*), California scrub-jay (*Aphelocoma californica*), bushtit (*Psaltriparus minimus melanurus*), Bewick's wren (*Thryomanes bewickii*), coastal California gnatcatcher, and lesser goldfinch (*Spinus psaltria hesperophilus*). As coastal California gnatcatcher is a sensitive species, it is discussed further in Section 3.3.4 below.

### 3.2.2.4 Mammals

The mammal species detected during the 2016 and 2017 biological surveys are typical of urban-wildland interface areas, native scrub habitat, and/or open grassland and/or fields. The following seven mammal species were detected during the 2016 and 2017 biological surveys: desert cottontail (*Sylvilagus audubonii*), San Diego black-tailed jackrabbit (*Lepus californicus bennettii*), California ground squirrel (*Spermophilus beecheyi*), kangaroo rat (*Dipodomys* sp.), woodrat (*Neotoma* sp.), coyote (*Canis latrans*), and bobcat (*Lynx rufus*). As San Diego black-tailed jackrabbit is a sensitive species, it is discussed further in Section 3.3.4 below.

# 3.3 Sensitive Biological Resources

### 3.3.1 Regulatory Setting

### **3.3.1.1 Regulatory Framework**

Various federal, state, and/or local regulations or policies apply to biological resources on or adjacent to the project parcels and are summarized below. Compliance with all state and federal laws, including the Migratory Bird Treaty Act (MBTA) and California Fish and Game Code (CFGC), is anticipated.

#### a. Federal Regulations

The Rivers and Harbors Act of 1899 and the Clean Water Act (CWA) regulate project activities within non-marine navigable waters and/or waters of the U.S. The discharge of any pollutant from a point source into navigable waters is illegal unless a permit under the CWA's provisions is acquired. Permitting for projects that include both permanent and temporary dredging and filling in wetlands and waters of the U.S. is overseen by the ACOE under Section 404 of the CWA. Projects can be permitted on an individual basis or be covered by one of several approved nationwide or regional general permits.

The federal Endangered Species Act (ESA) provides the legal framework for the listing and protection of species (and their habitats) that are identified as being endangered or threatened with extinction. Actions that jeopardize endangered or threatened species and the habitats upon which they rely are considered 'take' under the ESA. Section 9(a) of the ESA defines 'take' as "to harass, harm, pursue, hunt, shoot, wound, kill, trap, capture, or collect, or attempt to engage in any such conduct." The ESA is administered by the USFWS.

The MBTA (16 United States Code 703 et seq.) is a federal statute that implements treaties with several countries on the conservation and protection of migratory birds. The number of bird species covered by the MBTA is extensive and is listed at 50 Code of Federal Regulations (CFR) 10.13. The regulatory definition of "migratory bird" is broad, and includes any mutation or hybrid of a listed species and any part, egg, or nest of such birds (50 CFR 10.12). The MBTA, which is enforced by USFWS, makes it unlawful "by any means or in any manner, to pursue, hunt, take, capture, [or] kill" any migratory bird, or attempt

such actions, except as permitted by regulation. The take, possession, import, export, transport, sale, purchase, barter, or offering of these activities is prohibited, except under a valid permit or as permitted in the implementing regulations (50 CFR 21.11). Pursuant to U.S. Department of the Interior Memorandum M-37050, the federal Migratory Bird Treaty Act is no longer interpreted to cover incidental take of migratory birds (U.S. Department of the Interior 2017). Therefore, impacts that are incidental to implementation of an otherwise lawful project would not be considered significant.

#### **b.** State Regulations

The California Environmental Quality Act (CEQA) requires an environmental review for projects with potentially adverse impacts on the environment. Adverse environmental impacts are typically mitigated in accordance with state laws and regulations.

The California ESA is similar to the federal ESA in that it provides the legal framework for the listing and protection of species (and their habitats) that are identified as being endangered or threatened with extinction.

Section 3503 of the CFGC states that it is "unlawful to take, possess, or needlessly destroy the nest or eggs of any bird, except as otherwise provided by this code or any regulation made pursuant thereto," and Section 3503.5 states that it is "unlawful to take, possess, or destroy any birds of prey or to take, possess, or destroy the nest or eggs of any such bird" unless authorized (State of California 1991).

The CFGC (Sections 1600 through 1603) regulates project activities within wetlands and riparian habitats. The CDFW can issue a Streambed Alteration Agreement for projects affecting riparian and wetland habitats.

Project activities that fill or dredge within wetland waters of the U.S. and waters of the U.S. as well as wetland waters of the state and waters of the state, including isolated waters such as vernal pools and other waters showing lack of connectivity to a Traditional Navigable Waters, require a Water Quality Certification by the California Regional Water Quality Control Board (RWQCB) under Section 401 of the CWA and Section 13000 et seq. of the California Water Code under the Porter-Cologne Water Quality Control Act.

#### c. Local Regulations

One of the primary objectives of the City's MSCP Subarea Plan is to identify and maintain a preserve system, which allows for animals and plants to exist at both the local and regional levels. The MSCP has identified large blocks of native habitat having the ability to support a diversity of plant and animal life known as "core biological resource areas." "Linkages" between these core areas provide for wildlife movement. These lands have been determined to provide the necessary habitat quality, quantity, and connectivity to sustain the unique biodiversity of the San Diego region. Input from responsible agencies and other interested participants resulted in creation of the City's MHPA. The MHPA is the area within which the permanent MSCP preserve would be assembled and managed for its biological resources. The City's Biology Guidelines (2012) were formulated to aid in the implementation and interpretation of the ESL Regulations, San Diego Land Development Code (LDC), Chapter 14, Division 1, Section 143.0101. Section III of the Guidelines (Biological Impact Analysis and Mitigation Procedures) also serves as standards for the determination of impacts and mitigation under CEQA. The ESL defines sensitive biological resources as those lands included within the MHPA as identified in the City's MSCP Subarea Plan (City of San Diego1997), and other lands outside of the MHPA that contain wetlands; vegetation communities classifiable as Tier I (rare uplands), II (uncommon uplands), IIIA (common uplands) or IIIB (common uplands); habitat for rare, endangered, or threatened species; or narrow endemic species.

The City of San Diego Vernal Pool Habitat Conservation Plan (VPHCP; City of San Diego 2017) provides a regulatory framework to protect, enhance, and restore vernal pool resources in specific areas within the City's jurisdiction, while improving and streamlining the environmental permitting process for impacts to threatened and endangered species associated with vernal pools. The VPHCP is a conservation plan for vernal pools and seven threatened and endangered species that do not have federal coverage under the City's MSCP Subarea Plan, including five plant and two crustacean species. The VPHCP expands the City's existing MHPA established in the MSCP Subarea Plan to conserve additional lands with vernal pools that are occupied with the vernal pool covered species. Implementation of the VPHCP occurs through permanent protection of existing City-owned land for the conservation of vernal pools, conservation of private lands through the development entitlement process, the permanent management and monitoring of these lands, and annual reporting to the Wildlife Agencies that accounts for all take authorized, conservation achieved, and compliance and effectiveness monitoring. While the City Biology Guidelines generally require the presence of a vernal pool indicator plant species for a depression to be considered a "vernal pool," the VPHCP applies to human-made seasonally flooded depressions if they contain one or more VPHCP covered plant or wildlife species (City of San Diego 2017).

### 3.3.1.2 Sensitivity Criteria

Sensitive vegetation communities are vegetation assemblages, associations, or subassociations that have cumulative losses throughout the region, have relatively limited distribution, support or potentially support sensitive species, have particular value to other wildlife, or have a combination of these characteristics. Typically, sensitive vegetation communities are considered sensitive whether or not they have been disturbed. Sensitive vegetation communities are regulated by various local, state, and federal resource agencies. For purposes of this report, sensitive vegetation communities include all wetland communities and upland communities identified as Tier I, II, IIIA, or IIIB by the City (2012).

In accordance with the ESL Regulations, lands within the MHPA and habitat for sensitive species will also be considered sensitive biological resources.

For purposes of this report and in accordance with the City Guidelines for Conducting Biology Surveys (City of San Diego 2002), plant and wildlife species will be considered sensitive if they are: (1) listed by state or federal agencies as rare, threatened, or endangered or are proposed for listing; (2) designated by the City as a narrow endemic species (City of San Diego 1997, 2012); (3) covered species under the MSCP or VPHCP; (4) given a California Rare Plant Rank (CRPR) 1B (considered endangered throughout its range), 2 (considered endangered in California but more common elsewhere), 3 (more information about the plant's distribution and rarity needed), or 4 (plants of limited distribution) in the CNPS *Inventory of Rare and Endangered Vascular Plants of California* (2017); (5) considered rare, endangered, or threatened by CDFW (2017b–e); or (6) identified by another recognized conservation or scientific group as being depleted, potentially depleted, declining, rare, critical, endemic, endangered, or threatened.

## 3.3.2 Sensitive Vegetation Communities

Pursuant to the City's Biology Guidelines, five sensitive vegetation communities occur within the project parcels. Mule fat scrub is considered a wetland habitat (i.e., riparian scrub). Maritime succulent scrub and disturbed maritime succulent scrub are considered Tier 1 (rare uplands) habitats, and Diegan coastal sage scrub and disturbed Diegan coastal sage scrub are considered Tier II (uncommon uplands) habitats. These are described in detail in Section 3.2.1.

# 3.3.3 Sensitive Plant Species

The following 13 sensitive plant species were observed during the focused rare plant surveys and other biological surveys conducted in 2016 and 2017 for this project: San Diego bur-sage (Ambrosia chenopodiifolia), south coast saltscale (Atriplex pacifica), San Diego County viguiera (Bahiopsis laciniata), seaside cistanthe (Cistanthe maritima), snake cholla (Cylindropuntia californica var. californica), Otay tarplant, cliff spurge, San Diego barrel cactus (Ferocactus viridescens), Palmer's grapplinghook (Harpagonella palmeri), beach goldenaster (Heterotheca sessiliflora ssp. sessiliflora), California box-thorn (Lycium californicum), small-flowered microseris (Microseris douglasii var. platycarpha), and ashy spike-moss (Selaginella cinerascens) (Figure 7b; Table 3). One of these species, Otay tarplant, is listed as federally-threatened, state-endangered, and a narrow endemic species under the MSCP. A second species, snake cholla, is also an MSCP covered narrow endemic species, and a third species, San Diego barrel cactus, is an MSCP covered species. The remaining 10 sensitive plant species are not federally or state listed, nor are they covered by the MSCP. However, they have a CRPR assigned by CNPS. The status and rank of each sensitive plant species observed and the estimated number of individuals within the project parcels are presented in Table 3. Descriptions of the sensitive plant species observed are provided below.

Attachment 3 summarizes these species and the other potentially occurring sensitive plant species that were assessed based on species locations records, habitat suitability, and soil preferences. No additional species have been identified as having a moderate or high potential to occur within the project parcels; although some additional sensitive plant species have a low potential to occur in the survey area.

Table 3Sensitive Plant Species Observed within the Project Parcels					
		Federal/ State			Estimated Number of
Scientific Name	Common Name	Listing	CRPR	MSCP	Individuals
Ambrosia chenopodiifolia	San Diego bur-sage	_/_	2B.1		16,500
Atriplex pacifica	south coast saltscale	_/_	1B.2	_	153
Bahiopsis laciniata	San Diego County viguiera	_/_	4.3	_	600
Cistanthe maritima	seaside cistanthe	_/_	4.2	_	78
Cylindropuntia californica var. californica	snake cholla	_/_	1B.1	NE, MSCP	8
Deinandra conjugens	Otay tarplant	FT/CE	1B.1	NE, MSCP	2,700
Euphorbia misera	cliff spurge	_/_	2B.2	_	129
Ferocactus viridescens	San Diego barrel cactus	_/_	2B.1	MSCP	9
Harpagonella palmeri	Palmer's grapplinghook	_/_	4.2	Ι	12
Heterotheca sessiliflora ssp. sessiliflora	beach goldenaster	_/_	1B.1	_	25
Lycium californicum	California box-thorn	_/_	4.2	_	23
Microseris douglasii var. platycarpha	small-flowered microseris	_/_	4.2	_	20
Selaginella cinerascens	ashy spike-moss	_/_	4.1	_	30 square feet

#### STATUS CODES

FT = Federally listed threatened

CE = State listed endangered

MSCP = Multiple Species Conservation Program covered species

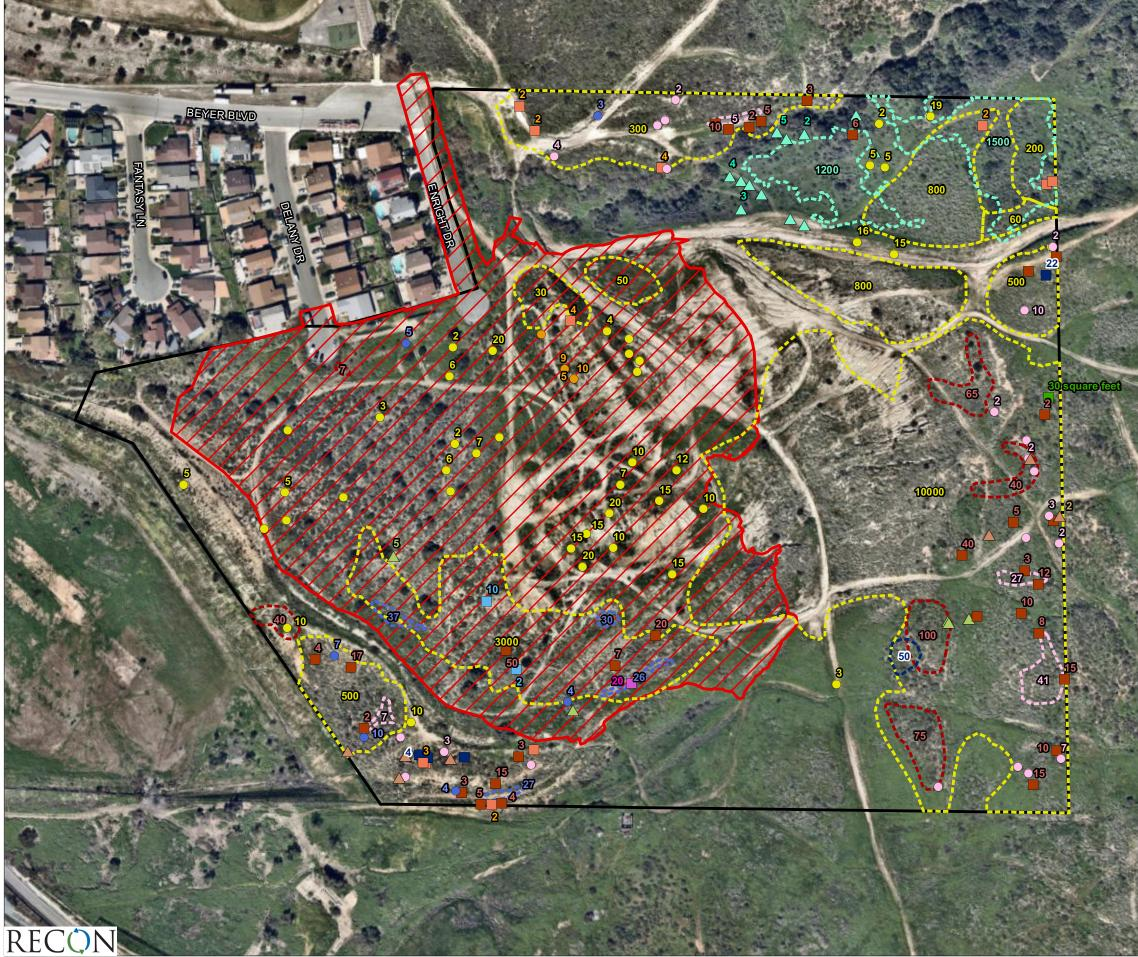
NE = City of San Diego MSCP Narrow Endemic species

#### California Rare Plant Ranks (CRPR)

- 1B = Species rare, threatened, or endangered in California and elsewhere. These species are eligible for state listing.
- 2B = Species rare, threatened, or endangered in California but more common elsewhere. These species are eligible for state listing.
- 4 = A watch list of species of limited distribution. These species need to be monitored for changes in the status of their populations.

#### Threat Ranks

- 0.1 = Seriously threatened in California (over 80% of occurrences threatened / high degree and immediacy of threat)
- 0.2 = Moderately threatened in California (20-80% occurrences threatened / moderate degree and immediacy of threat)
- 0.3 = Not very threatened in California (<20% of occurrences threatened / low degree and immediacy of threat or no current threats known)





- ▲ Otay tarplant
- ▲ Snake cholla
- ▲ San Diego barrel cactus

#### **Not MSCP Covered Species**

	•
0	
57	0
C	
77	

X

Beach goldenaster

 $South \ coast \ saltscale$ 

- San Diego bur-sage
- Cliff spurge
- Ashy spike-moss

Small-flowered microseris

- California box-thorn
- Palmer's grapplinghook
- Seaside cistanthe

San Diego County viguiera

Count of Individuals

Note: Each point represents one individual unless otherwise noted.



# FIGURE 7b

Existing Biological Resources -Sensitive Plant Species

### 3.3.3.1 Sensitive Plant Species Observed

#### a. San Diego Bur-sage

San Diego bur-sage is a CRPR 2B.1 species (CNPS 2017). This perennial shrub in the sunflower family (Asteraceae) has hairy grayish leaves and flowers from April to June. Its range is restricted to extreme southern San Diego County, near Otay Mesa, and northern Baja California, Mexico. It is generally found in dry, fairly open, Diegan coastal sage scrub below 600 feet elevation, where it often grows in association with low-growing California sagebrush and black sage (*Salvia mellifera*). It has been found on Olivenhain cobbly loam soil and is declining in the United States with the development of western Otay Mesa (Reiser 2001).

San Diego bur-sage occurs throughout most of the project parcels. It occurs as the dominant plant species within much of the maritime succulent scrub and is scattered within the Diegan coastal sage scrub. This species also occasionally occurs within disturbed areas, such as roads and trails on-site. An estimate of 16,500 San Diego bur-sage individuals occur within the project parcels. Due to the abundance of this species on-site, this population total was calculated by estimating the density of individuals in each observed stand and extrapolating using the acreage of each stand of vegetation.

### b. South Coast Saltscale

South coast saltscale is a CRPR 1B.2 species (CNPS 2017). It is a prostrate annual herb in the goosefoot family (Chenopodiaceae) that forms tangled masses up to three feet in diameter and produces inconspicuous flowers between March and October. This species is distributed along the coast from Los Angeles south to Baja California and on the Channel Islands, with disjunct populations in Arizona and Sonora, Mexico (CNPS 2017). It is found below 300 feet elevation, in coastal bluff scrub, coastal dunes, and coastal scrub; it can also occur in alkaline playas in the desert (CNPS 2017). In San Diego County, it typically grows in dry, often mildly disturbed sites in open Diegan coastal sage scrub; host soils include Linne clay loam and Huerhuero-urban land (Reiser 2001). Many populations are imperiled by foot traffic and/or development (Reiser 2001).

South coast saltscale occurs mostly toward the southern portion of the project parcels with one occurrence of three individuals occurring in the northern portion of the site. On-site, this species occurs in groups within previously disturbed areas such as old roads and areas that appear to be subjected to ongoing erosion. These areas are mapped as maritime succulent scrub and disturbed habitat. A total of 153 individuals were mapped within the project parcels. This total was calculated by counting all individuals found while traversing the project parcels during each rare plant survey. Additional individuals may occur within the project parcels, as this is a somewhat inconspicuous species. However, this total of 153 individuals likely closely represents the population within the project parcels.

#### c. San Diego County Viguiera

San Diego County viguiera is a CRPR 4.2 species (CNPS 2017). This shrub in the sunflower family (Asteracae) has shiny, resinous leaves and showy yellow flowers that bloom from February to August (University of California 2017; Munz 1974). Its range extends from Sonora and Baja California, Mexico northward into San Diego and Orange County (CNPS 2017), although the population in Orange County may not be native (Reiser 2001). In San Diego County it is rare north of Highway 78, becoming increasingly common to the south, until it is the dominant shrub in coastal sage scrub in non-coastal southern San Diego County (Reiser 2001). San Diego County viguiera occurs on dry, shrubby slopes in Diegan coastal sage scrub and chaparral habitats between 200 and 2,500 feet elevation. Overall, this species is in decline due to development. However, there are many areas containing substantial populations (Reiser 2001).

San Diego viguiera occurs in many areas of the project parcels. The species occurs both as scattered individuals and in groups within maritime succulent scrub and Diegan coastal sage scrub. Central portions of the site that appear to undergo a high amount of disturbance were not found to contain this species. Approximately 600 individuals were mapped within the project parcels. This population total was calculated by counting individuals where they occurred in small numbers and estimating the number of individuals where they occurred in large groups. For large groups, the number of individuals was calculated by estimating the density within an area and extrapolating using the area of each group. This population estimate likely closely represents the population of this species within the project parcels.

#### d. Seaside Cistanthe

Seaside cistanthe is a CRPR 4.2 species (CNPS 2017). This low, spreading, succulent annual herb in the purslane family (Portulacaeae) flowers from March through May (Munz 1974). Its range extends along the coast from Santa Barbara County southward into Baja California and onto the Channel Islands (CNPS 2017). It is typically found on sandy bluffs and openings in coastal sage scrub flats near the beach. It has been mapped on Gaviota fine sandy loam and Terrace Escarpment soils (Reiser 2001). Seaside cistanthe is severely declining in mainland southern California, and is approaching extirpation in San Diego County and Orange County. The decline of this species is attributed primarily to loss of habitat via residential coastal development (Reiser 2001).

Seaside cistanthe occurs in groups in three areas of the project parcels within maritime succulent scrub. On-site, groups of this species generally occur on undisturbed south-facing slopes. A total of 78 individuals were mapped within the project parcels. This total was calculated by counting all individuals found while traversing the project parcels during each survey and should be an accurate representation of the population within the project parcels.

#### e. Snake Cholla

Snake cholla is a CRPR 1B.1 species (CNPS 2017) and is a covered species and narrow endemic species under the MSCP Subarea Plan (City of San Diego 1997). It is generally a prostrate cactus (Cactaceae family) that may grow up to 9 feet and blooms with yellow or green-yellow flowers in April and May. This variety grows only in southern San Diego County and Baja California, with the northernmost known location in Florida Canyon in Balboa Park (Reiser 2001). Snake cholla occurs in coastal sage scrub and chaparral habitats between 100 and 500 feet elevation (CNPS 2017), most often on dry hillsides. It is associated with Huerhuero loam, Gaviota fine sandy loam, and Redding cobbly loam soils (Reiser 2001). Snake cholla is substantially declining in San Diego County and imperiled by development (Reiser 2001).

A total of 8 individual snake cholla plants was mapped in the southern and eastern portions of the project parcels within undisturbed maritime succulent scrub. However, additional individuals may occur within the undisturbed maritime succulent scrub, where the high density of cactus species and/or the steepness of the slopes did not allow for 100 percent visual coverage during surveys.

### f. Otay Tarplant

Otay tarplant is listed as a California endangered species and a federally threatened species (CDFW 2017b and c). It is a CRPR 1B.1 species (CNPS 2017) and is a covered species and narrow endemic species under the City's MCSP Subarea Plan (City of San Diego 1997). This small, aromatic annual herb in the sunflower family (Asteraceae) produces mostly solitary yellow flower heads in May and June (Munz 1974). It ranges from southwestern San Diego County into Baja California, in open coastal sage scrub and grassland habitats below 1,000 feet (CNPS 2017). It typically occurs in herbaceous plant communities on slopes and mesas with expansive clay soils, and may occur in non-native grasslands and fallow agricultural fields where clay soils are present (Reiser 2001). Otay tarplant is considered to be declining. Residential and commercial development and highway construction have led to this decline (Reiser 2001).

Otay tarplant occurs in the northern portion of the project parcels on a north-facing slope in areas mapped as maritime succulent scrub and Diegan coastal sage scrub. These areas contain more annual plant cover, including non-native grasses and forbs, compared to other areas of maritime succulent scrub and Diegan coastal sage scrub on-site. Here, Otay tarplant appears to be more concentrated in areas that have previously been disturbed, such as lightly used trails and a previously graded road. Areas that specifically contain a high density of black mustard (*Brassica nigra*) have very few Otay tarplant individuals. Approximately 2,700 individuals were mapped within the project parcels. This population total was calculated by counting individuals where they occurred in small numbers and by estimating the number of individuals was calculated by estimating the density within an area and extrapolating using the area of each group. This population estimate should be an accurate representation of the population of this species within the project parcels.

However, as the expression of this annual species is influenced by rainfall and weather conditions, the population size within the project parcels may fluctuate year to year.

#### g. Cliff Spurge

Cliff spurge is a CRPR 2B.2 species (CNPS 2017). Cliff spurge is a spiny, low-growing shrub in the spurge family (Euphorbiaceae) that grows to about three feet tall and may flower from December to August. It is found along the coast from Orange County south to Baja California and in the Channel Islands, with a disjunct population in the Sonoran desert near the community of Whitewater, Riverside County. It typically occurs in coastal bluff scrub or maritime succulent scrub below 1,700 feet (CNPS 2017). The largest populations in San Diego County are found on Point Loma and Otay Mesa, with occurrences as far north as Carlsbad (Reiser 2001). Soil series associated with this species include Olivenhain cobbly loam and Gaviota fine sandy loam (Reiser 2001). Cliff spurge is declining with the development of the Otay Mesa (Reiser 2001).

Cliff spurge occurs in the southern, eastern, and northern portions of the project parcels within maritime succulent scrub. It was observed occurring in higher numbers on southfacing slopes and areas with little disturbance. However, some individuals within the northern portion of the site occur along existing dirt roads. A total of 129 individuals was mapped within the project parcels. All individuals observed during the surveys were recorded and counted. However, additional individuals may occur within the undisturbed maritime succulent scrub, where the high density of cactus species and/or the steepness of the slopes did not allow for 100 percent visual coverage during surveys.

#### h. San Diego Barrel Cactus

San Diego barrel cactus is a CRPR 2B.1 species (CNPS 2017) and is a covered species under the City's MSCP Subarea Plan (City of San Diego 1997). This globular succulent in the cactus family (Cactaceae) usually grows up to eight inches tall, with some individuals growing to 18 inches, and flowers in May and June (Baldwin et al. 2012). It is found only in coastal San Diego County and Baja California, Mexico. Although found as far north as Oceanside coastally and Poway inland, the largest populations of San Diego barrel cactus occur in Otay Mesa, Otay Valley, Point Loma, and Marine Corps Air Station Miramar (Reiser 2001). This species generally occurs in sandy, rocky or dry hills of coastal sage scrub, grassland, chaparral, and vernal pool habitats below 500 feet elevation (University of California 2017, Munz 1974). It is typically found in soil types such as San Miguel-Exchequer rocky silt loams and Redding gravelly loams and is associated with species such as variegated dudleya (*Dudleya variegata*), foothill needle grass (*Stipa lepida*), and California sagebrush (Reiser 2001). It is the only barrel cactus found in coastal areas. San Diego cactus is threatened by urbanization, off-road vehicles, and collecting (Baldwin et al. 2012).

San Diego cactus occurs grouped in three different areas within the southern half of the project parcels, all mapped as maritime succulent scrub. The locales where this species occurs show sign of very little soil disturbance. A total of 9 individuals was mapped within the project parcels. However, additional individuals may occur within the undisturbed

maritime succulent scrub, where the high density of cactus species and/or the steepness of the slopes did not allow for 100 percent visual coverage during surveys.

#### i. Palmer's Grapplinghook

Palmer's grapplinghook is a CRPR 4.2 species (CNPS 2017). This small herbaceous annual in the borage family (Boraginaceae) flowers from March to May, then produces spiny nutlets that look like tiny grapplinghooks. Palmer's grapplinghook is found in Los Angeles, Orange, Riverside, and San Diego Counties, and Santa Catalina Island in California; Arizona; and Baja California and Sonora, Mexico (CNPS 2017). It may be found in grasslands, coastal sage scrub, and chaparral habitats below 3,100 feet (CNPS 2017); but in San Diego, it is typically found in open grassy slopes or open coastal sage scrub habitat on clay soils. As of 2001, the largest known population in San Diego County was on Table Mountain near Jacumba, with smaller populations scattered near the coast (Reiser 2001). This inconspicuous plant can most reliably be identified in late spring or early summer, when its distinctive fruit can be observed. Palmer's grapplinghook populations are in decline in southern California, likely due to urban development and agricultural discing (Reiser 2001).

A total of 12 Palmer's grapplinghook was observed in the south-central portion of the project parcels in an area mapped as maritime succulent scrub. Ten individuals were found grouped together in an area that supported mostly undisturbed soil crusts, and two individuals were observed nearby in a similarly undisturbed area. As most individuals observed had begun to desiccate by the time of the first rare plant survey on April 6, 2017, the number of individuals observed may be an underrepresentation of the population within the project parcels. In addition, as the expression of this annual species is influenced by rainfall and weather conditions, the population size within the project parcels may fluctuate year to year.

#### j. Beach Goldenaster

Beach goldenaster is a CRPR 1B.1 species (CNPS 2017). This herbaceous perennial in the sunflower family (Asteraceae) grows from 7 to 50 inches in height and ranges from decumbent to erect in habit (Baldwin et al. 2012). It is found along the coast mostly in San Diego County and Baja California below 200 feet with a presumed extant population occurring in Los Angeles County (CNPS 2017). This species is found on coastal dunes and in sandy locales of coastal sage scrub and in Del Mar has soils mapped as Terrace Escarpment (Reiser 2001). San Diego County populations of beach goldenaster are nearly extirpated due to developmental impacts to habitat immediately adjacent to southland beaches (Reiser 2001).

Beach goldenaster was found in a central portion of the project parcels within especially sandy locales. This area is mapped as disturbed Diegan coastal sage scrub and occurs between a number of trails. The sandy, loose soil here is likely a result of both human disturbance and erosion of a nearby slope. A total of 25 individuals was mapped within the project parcels. This total was calculated by counting all individuals found while traversing the project parcels during each survey and should be an accurate representation of the population within the project parcels.

During the May 15 and June 18, 2019 site visits, only one beach goldenaster individual was relocated.

## k. California Box-thorn

California box-thorn is a CRPR 4.2 species (CNPS 2017). This shrub in the nightshade family (Solanaceae) has stiff, spiny branches, small fleshy leaves, and white, purple-tinged flowers that bloom from March to July (Munz 1974). California box-thorn is distributed coastally, on the Channel Islands and from Los Angeles County south to Baja California, Mexico (Munz 1974; University of California 2017). The general habitat for this species is coastal bluff scrub and coastal sage scrub below 500 feet elevation; in San Diego County it occupies a band in upper coastal salt marshes and on bluffs (Reiser 2001). California box-thorn is severely declining with coastal development in San Diego County (Reiser 2001).

California box-thorn occurs in northern and southern portions of the project parcels in areas mapped as maritime succulent scrub. Individuals were generally scattered among more dominant species of this habitat, such as San Diego bur-sage. A total of 23 individuals was mapped within the survey area. All individuals observed during the surveys were recorded. However, additional individuals may occur within the undisturbed maritime succulent scrub, where the high density of cactus species and/or the steepness of the slopes did not allow for 100 percent visual coverage during surveys.

## I. Small-flowered Microseris

Small-flowered microseris is a CRPR 4.2 species (CNPS 2017). This annual herb in the sunflower family (Asteraceae) grows from one to ten inches tall and produces yellow or white flowers in March and April. A subspecies of the more widespread Douglas' microseris (*M. douglasii*), small-flowered microseris is only found in Los Angeles, Orange, Riverside, and San Diego counties and the southern Channel Islands and into Baja California (CNPS 2017). Small-flowered microseris occur in grasslands, cismontane woodland, coastal scrub, and vernal pool habitats (CNPS 2017); more specifically, in San Diego County it typically occurs on clay lenses among native bunchgrasses, on the edge of vernal pools, or in openings in sage scrub (Reiser 2001). This species is presumed to be severely declining in southern California owing to urban development (Reiser 2001).

Small-flowered microseris was observed in one location within the project parcels in an area mapped as disturbed maritime succulent scrub. Approximately 20 individuals were recorded within the project parcels. Where this species was detected, it is generally flat and appeared to have been previously graded and/or used as a road, resulting in decreased vegetation cover. Similar conditions occur in other portions of the survey area, but no other occurrences of this species were detected. This species was detected during the survey on April 6, 2017, and had mostly set seed and begun to desiccate by this date. Therefore, there is a potential for low numbers of this species to have gone undetected in other areas of the project parcels.

#### m. Ashy Spike-moss

Ashy spike-moss is a CRPR 4.1 species (CNPS 2017). This plant is a perennial, rhizomatous herb composed of a loose tangle of prostrate runners pale green in color and aging tan to white. This species is distributed mostly in San Diego County and northern Baja California below 1,800 feet in elevation (Baldwin et al. 2012). It is found at many sites in San Diego County, primarily south of Highway 78, on the periphery of the city of San Diego, and in the Marine Corps Air Station (MCAS) Miramar, where it can be the dominant ground cover (Reiser 2001). It occurs in sunny spots or under shrubs within chaparral and coastal sage scrub (Baldwin et al. 2012; CNPS 2017), and on many soil types (Reiser 2001). This species is a good indicator of site degradation, as it rarely inhabits disturbed soils. Ashy spike-moss is substantially declining due to urban expansion along the coast. However, it can be found in abundance in protected areas (Reiser 2001).

Ashy spike-moss was detected in the east-central portion of the site in undisturbed areas between shrubs within maritime succulent scrub. It occurred as many small mats in close proximity to each other and thus recorded as a single point. The number of individuals of this species is difficult to count without disturbing and likely destroying the individuals. Therefore, the square footage of this mat-forming species was recorded. Approximately 30 square feet of ashy spike-moss were mapped within the project parcels.

## 3.3.4 Sensitive Wildlife Species

The following 13 sensitive wildlife species were observed during the general and focused biological surveys conducted in 2016 and 2017 for this project: San Diego fairy shrimp, Belding's orange-throated whiptail, Cooper's hawk (*Accipiter cooperii*), northern harrier (*Circus cyaneus hudsonius*), prairie falcon (*Falco mexicanus*), western burrowing owl, least Bell's vireo, California horned lark (*Eremophila alpestris actia*), coastal cactus wren, coastal California gnatcatcher, yellow warbler (*Setophaga petechia*), southern California rufous-crowned sparrow (*Aimophila ruficeps canescens*), and San Diego black-tailed jackrabbit (Figure 7c). Three of these species, San Diego fairy shrimp, least Bell's vireo, and coastal California gnatcatcher, are federally listed as threatened or endangered. Cooper's hawk, prairie falcon, and California horned lark, southern California rufous-crowned sparrow are CDFW watch list species. Belding's orange-throated whiptail, northern harrier, western burrowing owl, coastal cactus wren, yellow warbler, and San Diego black-tailed jackrabbit are CDFW species of special concern. All but five species–San Diego fairy shrimp, prairie falcon, California horned lark, yellow warbler, and San Diego black-tailed jackrabbit–are covered by the MSCP. San Diego fairy shrimp is a covered species under the VPHCP.

Based on an assessment of species location records and habitat suitability, the following four additional sensitive wildlife species were identified as having a high or moderate potential to occur: Baja California coachwhip (*Coluber fuliginosus*), northwestern San Diego pocket mouse (*Chaetodipus fallax fallax*), San Diego desert woodrat (*Neotoma lepida intermedia*), and southern mule deer (*Odocoileus hemionus fuliginata*). Descriptions of the observed and potentially occurring sensitive wildlife species are provided below and in Attachment 4.



Project Parcels Boundary Project Impact Area Wildlife Survey Buffers 100-foot Survey Buffer 300-foot Survey Buffer 500-foot (approximate 150-meter) Buffer Sensitive Wildlife Species Observations MSCP Covered

- Belding's Orange-throated Whiptail
- ▲ Coastal Cactus Wren
- Coastal Cactus Wren Nest
- ▲ Least Bell's Vireo
- $\triangle$  Northern Harrier
- Western Burrowing Owl
- Burrowing Owl with Active Burrow
- ▲ Suitable Burrow for Western Burrowing Owl
- Southern California Rufous-crowned Sparrow
- ▲ Coastal California Gnatcatcher
- Coastal California Gnatcatcher Nest
- Gnatcatcher Observed Use Area

#### **VPHCP Covered**

- San Diego Fairy Shrimp
- Watershed for San Diego Fairy
- Shrimp Occupied Depression

#### Not MSCP or VPHCP Covered

- San Diego Black-tailed Jackrabbit
- $\Diamond$
- Yellow Warbler



## FIGURE 7c

Existing Biological Resources -Sensitive Animal Species However, the following three observed sensitive species are only addressed in Attachment 4, as none of these species is expected to breed or roost or nest on-site: California gull (*Larus californicus*), Virginia's warbler (*Oreothlypis virginiae*), and great blue heron (*Ardea herodias*).

## 3.3.4.1 Sensitive Wildlife Species Observed

## a. San Diego Fairy Shrimp

San Diego fairy shrimp is federally listed as endangered and is a covered species under the VPHCP (CDFW 2017d and e, City 2002). This fairy shrimp occurs in limited populations in Santa Barbara and Orange Counties and in San Diego County from San Marcos and Ramona south to Otay Mesa and into northwestern Baja California, Mexico, at Valle de Las Palmas (USFWS 1997b). The majority of San Diego fairy shrimp populations are located San Diego County. San Diego fairy shrimp are restricted to vernal pools and prefer cool water temperatures. This species can also be found in ditches and road ruts that are located in degraded vernal pool habitat. Fairy shrimp remain dormant in cysts until pools fill during the rainy season. Nauplii emerge from cysts and develop into adults sometime between mid-December and early May (Eriksen and Belk 1999). Development takes between 10 to 20 days and is dependent on water temperature. Primary threats to this species are habitat destruction and fragmentation, alterations of wetland hydrology, off-road vehicle activity, and grazing (USFWS 1997b).

As discussed in the wet season fairy shrimp survey report (RECON 2017a), San Diego fairy shrimp was observed on January 5, 2017, in only one of the 17 depressions observed holding water within the project parcels during the 2016-2017 wet season. Mature male and gravid female San Diego fairy shrimp were observed, with the total number of individuals present estimated in the 10s. The depression containing these individuals is an artificial ditch within disturbed Diegan coastal sage scrub, which occurs between an old dirt road bed and the top of a manufactured slope.

The remaining 16 depressions that were negative for fairy shrimp during the 2016-2017 wet season were subsequently surveyed for San Diego fairy shrimp using dry season survey protocol (RECON 2017b). As no San Diego fairy shrimp were detected in these 16 depressions, this species not expected to occur in any other areas of the project parcels.

## b. Belding's Orange-throated Whiptail

Belding's orange-throated whiptail is a CDFW species of special concern and an MSCP covered species (CDFW 2017d; City of San Diego 1997). This species ranges from the coast to the Peninsular mountain ranges from Orange and southwestern San Bernardino counties to the tip of Baja California, Mexico (Stebbins 2003). It occurs in a variety of habitats and is most common in sandy areas of low, open sage scrub or chaparral, particularly where there is California buckwheat, sage (*Salvia* spp.), or chamise (*Adenostoma fasciculatum*; Lemm 2006). This species feeds primarily on the western subterranean termite (*Reticulitermes hesperus*) (Bostic 1966). It is active during spring and

summer, but is largely dormant during the fall and winter, when temperatures drop (Jennings and Hayes 1994). Breeding occurs from May through July. The decline of this species is attributed to habitat loss and fragmentation (McGurty 1980).

Belding's orange-throated whiptail was observed on multiple survey days in the northern and western portions of the project parcels. Adults and juveniles were observed, typically foraging in open areas of the maritime succulent scrub and disturbed Diegan coastal sage scrub. The maritime succulent scrub and Diegan coastal sage scrub (undisturbed and disturbed) throughout the project parcels provide suitable habitat for this species.

## c. Cooper's Hawk

The Cooper's hawk is a CDFW watch list species (nesting) and an MSCP covered species (CDFW 2017d, City 1997). The Cooper's hawk's year-round range extends throughout most of the U.S. Its wintering range extends south to Central America, and its breeding range extends north to southern Canada (Rosenfeld and Bielefeldt 1993). Breeding birds are widespread over San Diego County's coastal slope and most abundant in lowland and foothill canyons and in urban areas. It is a common breeder in both oak and willow riparian woodlands and urban environments, with eucalyptus trees used nearly as often as oaks (Unitt 2004). Additionally, this species has been known to nest within planted trees including pine, redwood, and avocado (Unitt 2004). Breeding occurs from March to June, and nests are typically located high in the tree but under the canopy. This hawk forages primarily on medium-sized birds but is also known to eat small mammals such as chipmunks and other rodents (Rosenfeld and Bielefeldt 1993). Although urbanization and loss of habitat have contributed to the decline of this species, the Cooper's hawk acclimation to city living over the last 20 years has generously increased their numbers (Unitt 2004).

Cooper's hawk was only observed during one of the focused least Bell's vireo survey visits. This species may forage within the project parcels, as potentially suitable nest sites (e.g., mature eucalyptus trees and other ornamental tree species) are available in the development immediately northwest of the project parcels. However, this species is not expected to nest within the project parcels due to the lack of mature trees for nest sites.

## d. Northern Harrier

The northern harrier is a CDFW species of special concern (nesting) and an MSCP covered species (CDFW 2017d; City of San DIego 1997). In San Diego County, the northern harrier is found year-round but is more abundant and widespread as a winter visitor than a breeding bird (Unitt 2004). Wintering birds, as well as breeding birds, are numerous in the coastal lowlands, whereas at higher elevations—such as near Lake Henshaw and Lake Cuyamaca—this species' presence is scarce. The northern harrier commonly nests on the ground in dense vegetation along the edge of marshes, grasslands, in fields, or in areas of sparse shrubs (MacWhirter and Bildstein 1996). This species' breeding habitat is characterized by tall, dense vegetation, which provides the needed concealment for their nests (Dechant et al. 2003; Unitt 2004). The largest concentration of breeding in San Diego County is within the Tijuana River Valley and estuary (Unitt 2004). Northern harriers also

rely on grasslands for foraging grounds, as well as agricultural fields, and coastal marshes (MacWhirter and Bildstein 1996). The harrier's numbers vary greatly with rainfall, which controls the abundance of their prey. The largest threat to breeding harriers is loss of breeding and foraging habitats due to urbanization, human disturbance, and agricultural practices (Shuford and Gardali 2008).

A pair of northern harriers and individual northern harriers (likely part of the pair) were observed repeatedly flying over the project parcels, foraging, and occasionally perching atop some small dirt mounds and along the dirt roads within the central and northern portions of the project parcels. Although northern harriers were repeat visitors, no sign of nesting was observed on-site. Within the project parcels, the areas of disturbed land that are dominated by garland daisy (mostly in the southeastern section of the parcels) may provide suitable dense vegetation to serve as nesting habitat for this species. All undeveloped portions of the project parcels provide suitable foraging habitat for this species.

## e. Prairie Falcon

Prairie falcon is a CDFW watch list species (CDFW 2017d). The prairie falcon is a permanent resident within the inland areas of San Diego County, which include Borrego Valley and locations such as Warner, Santa Ysabel, Santa Maria Valley, and Otay Mesa, where large grasslands occur. This species' primary foraging habitat includes open perennial and annual grasslands, savannahs, rangeland, agricultural fields, and desert scrub areas (Unitt 2004). Ground squirrels (Spermophilus spp.) make up the bulk of the prairie falcon's diet, but they will also prey on small birds such as horned lark (Eremophila alpestris) and western meadowlark (Sturnella neglecta), especially during the winter (Steenhof 2013). This species nests directly on cliff ledges or bluffs, without building a nest, and occasionally in rock crevices that are near suitable foraging habitat. However, they are also known to reuse old raven or eagle nests. The prairie falcon will forage as far away as 20 to 25 miles from their nesting site in the Anza–Borrego Desert, where the density of prey can be low (Unitt 2004). This species tends to stay inland, with the Tijuana River Valley being the only coastal location where it is known to occur regularly (Unitt 2004). Threats to prairie falcon populations in San Diego County include human disturbance near nest sites and the loss of foraging habitat (Unitt 2004). Urbanization of foraging habitats within the desert badlands has resulted from agricultural encroachment, livestock-grazing, energy development activities, off-road vehicle use, and military training (Steenhof 2013).

Prairie falcon was only observed twice during all biological surveys conducted by RECON and BBS for this project. Each observation consisted of a fly-over. The project parcels provide suitable foraging habitat and abundant prey items (i.e., California ground squirrels). However, this species is not anticipated to nest within the project parcels due to the lack of suitable cliff ledges or bluffs. Only the tall eucalyptus or other ornamental tree species within the adjacent development have the potential to provide marginally suitable nesting habitat, as prairie falcon have been known to reuse stick nests of hawks or ravens (Unitt 2004).

## f. Western Burrowing Owl

Western burrowing owl is a CDFW species of special concern and an MSCP covered species (CDFW 2017d, City 1997). Western burrowing owl is primarily restricted to the western United States and Mexico. A year-round resident in San Diego County, breeding western burrowing owls remain in only five primary areas in San Diego County including Otay Mesa, Imperial Beach, North Island Naval Air Station, Warner Valley, and Borrego Valley (Unitt 2004). Habitat for the western burrowing owl includes dry, open, short-grass areas with level to gentle topography and well-drained soils (CDFW 2012). These areas are also often associated with burrowing mammals (Haug et al. 1993). The burrowing owl is diurnal and perches during daylight at the entrance to its burrow or on low posts. Nesting occurs from March through August. Burrowing owls form a pair-bond for more than one year and exhibit high site fidelity, reusing the same burrow year after year (Haug et al. 1993). The female remains inside the burrow during most of the egg laying and incubation period and is fed by the male throughout brooding. Western burrowing owls are opportunistic feeders, consuming a diet that includes arthropods, small mammals, and birds, and occasionally amphibians and reptiles (Haug et al. 1993). Urbanization has greatly reduced the amount of suitable habitat for this species, thereby leading to the decline in the San Diego population (Lincher and Bloom 2007). Other contributions to the decline of this species include the poisoning of squirrels and prairie dogs, road and ditch maintenance, and collisions with automobiles (CDFW 2012).

As described in the burrowing owl breeding season survey report (RECON 2017f), one burrowing owl observation was recorded within the project parcels during focused breeding season surveys conducted between March 29 and July 6, 2017. During the first survey (March 29), one adult burrowing owl was observed using a burrow within the east-central portion of the project parcels. The owl was flushed during the survey, and a pellet was observed near the entrance of the burrow, indicating the burrow was occupied (see Figure 7c). Additionally, a single adult burrowing owl was observed incidentally in the same general area during two of the quino checkerspot butterfly surveys conducted by RECON on March 9 and April 4, 2017 (see Figure 7c). No additional owl observations were made during the remaining focused surveys or incidentally during other surveys conducted onsite. The area in the immediate vicinity of the burrowing owl observations consists of a gentle southwest-facing slope with bare soil that has eroded over time and formed many shallow to deep rills and cuts. This area lies at the edge of the central portion of the project parcels and supports a mix of open disturbed land, disturbed maritime succulent scrub, and Diegan coastal sage scrub. It has been subjected to ongoing human disturbance, such as OHV use, remote-controlled car use and course building, and pedestrian activity. Specifically, the area immediately adjacent to the observed burrow location contains a remote-controlled car course with small wooden bridges, pin flags, and sign of ongoing use.

These burrowing owl observations suggest that the central portion of the survey area is being used by a minimum of one burrowing owl as wintering habitat. The last burrowing owl observation on-site was early in the breeding season, April 4, and no burrowing owl observations were made during the remainder of the focused surveys. There was no sign of breeding burrowing owl observed on-site. This apparent use of the site correlates well with the observed changes in vegetation throughout the seasons. Although the central portion of the survey area maintains open habitat conditions throughout the year, the dominance of garland daisy in the disturbed land in the southeastern portion of the survey area causes substantial seasonal changes in the habitat's structure. Areas dominated by garland daisy can be functionally similar to short-grass vegetation when the garland daisy plants have died back and deteriorated, typically from late summer through winter. However, these areas quickly change to dense, tall vegetation as new garland daisy plants sprout and reach full maturity, typically during spring and early summer. Especially in years with average or above-average rainfall, this may result in a decrease in suitability of the habitat for foraging burrowing owl during much of the breeding season.

## g. Least Bell's Vireo

Least Bell's vireo is federally and state listed as endangered and an MSCP covered species (CDFW 2017d and e; City of San Diego 1997). Its historical breeding range once extended from northwestern Baja California, Mexico, to interior northern California, as far north as the city of Red Bluff in Tehama County, California (Franzreb 1989). The species is associated with riparian habitats, including cottonwood-willow woodlands and forests, oak woodlands, and mule fat scrub, and requires dense canopy for foraging and a dense understory for nesting (Unitt 2004; USFWS 1998). Least Bell's vireos migrate to San Diego County arriving at the breeding grounds in mid-March and remain until September or October. Populations are concentrated in the coastal lowlands of the county and are scattered within the foothills (Unitt 2004). Populations of least Bell's vireo have declined drastically due to extensive loss of riparian habitat from urban development, including flood control and damming, introduction of non-native invasive plant species such as giant reed (Arundo donax) and saltcedar, and nest parasitism by brown-headed cowbird (Molothrus ater) (USFWS 2009). The population has increased as a result of extensive brown-headed cowbird trapping programs and restoration of riparian woodland habitat (Unitt 2004).

As discussed in the least Bell's vireo survey report (RECON 2017e), one vireo was observed within the project parcels during a protocol survey visit on May 23, 2017, and one incidental vireo detection was recorded during an earlier, separate biological survey on March 29, 2017. The point location shown on Figure 7c within the 300-foot buffer represents the March detection, and the point location within the project parcels represents the May detection. No vireo were detected during any of the other seven focused survey visits, or during any of the other biological survey visits conducted by RECON and BBS during the 2017 season.

At a minimum, least Bell's vireo appears to be using the mule fat scrub in Moody Canyon (northern portion of the project parcels) during migration. Although the mule fat scrub and the tamarisk-dominated patch of disturbed Diegan coastal sage scrub may provide suitable breeding habitat for this species, no on-site breeding or nesting was confirmed during the 2017 focused surveys. The March detection coincides with the typical arrival time of vireo to their breeding grounds in southern California (USFWS 1998; Unitt 2004), indicating this individual could have been passing through during migration to its established territory or in search of a new territory.

Least Bell's vireo males tend to be vocal. Therefore, the lack of detection between March and May could indicate that the May detection was from an unpaired mature male still looking to establish a territory or dispersal of an early-season fledgling. Although fledglings generally remain within or in close proximity to their natal territory for most of the season, immatures more than 30 days out of the nest may move over wide areas (Brown 1993). The initial dispersal distance of a juvenile vireo from its natal site has at least been documented at 1.6 kilometers (approximately 1 mile) by the time a second brood has fledged (USFWS 1998; Gray and Greaves 1984 as cited in Brown 1993). Furthermore, fledglings have been known to produce adult-like songs (Brown 1993). A section of the Tijuana River that has been known to support breeding vireo since at least 1978 (CDFW 2017a), which comes within two miles of the project parcels, may be a source of dispersing juveniles.

## h. California Horned Lark

California horned lark is a CDFW watch list species (CDFW 2017d). This coastal subspecies' year-round range is fragmented in San Diego County and includes the coastal strand, arid grasslands, and sandy desert floors in Anza-Borrego Desert (Unitt 2004). Plowed fields, graded lands, and other disturbed areas attract the California horned lark. One of these habitats is the coastal strand that encompasses salt flats around lagoons and fills in Mission and San Diego bays. The coastal mesas and inland valleys, such as Warner Valley, also provide pockets of sparsely vegetated habitats suitable for this species. Substantial numbers are also found in the upper basin of Lake Cuyamaca and Santa Maria Valley (Ramona grasslands). California horned larks are typically not found in chaparral (Unitt 2004; Zeiner et al. 1988-1990). Breeding occurs during the months of March through July with peak activity occurring in May, and nests are made on the ground. California horned larks forage by walking on the ground and consume a diet of spiders, insects, snails, buds, berries, and seeds from grasses, weeds, and forbs (Zeiner et al. 1988-1990). Horned larks usually forage in flocks except during nesting. Decline of this species is attributed to general loss of habitat, urbanization, and habitat fragmentation (Unitt 2004).

California horned lark was observed only once during biological surveys conducted in 2016 and 2017, on April 13, 2017. Although no nesting activity was observed, the open areas of disturbed land within the central portion of the project parcels provide suitable nesting habitat for this species. However, the suitability of this habitat may be negatively affected by the frequent pedestrian and off-road vehicle activity.

## i. Coastal Cactus Wren

Coastal cactus wren is a CDFW species of concern and an MSCP covered species (CDFW 2017d, City 1997). This subspecies ranges from southern Orange County through San Diego County into extreme northwestern Baja California (Hamilton et al. 2011). Shuford and Gardali (2008) summarize that in San Diego County the coastal cactus wren is concentrated in four core regions: southern Camp Pendleton/Fallbrook Naval Weapons

Station, Lake Hodges/San Pasqual, Lake Jennings, and Sweetwater/Otay (extending from Dictionary Hill on the north to Otay Mesa on the south, from Euclid Avenue on the west to Upper and Lower Otay Lakes on the east). However, the Lake Jennings area suffered in the 2003 Cedar Fire destroying most of the occupied habitat. Year-round residents, coastal cactus wrens inhabit coastal sage and maritime succulent scrub containing thickets of coastal cholla and two species of prickly pear, coast prickly pear and chaparral prickly pear (Opuntia oricola) (Rea and Weaver 1990). Coastal cactus wrens build their nests in the cacti at a height of approximately three feet (Solek and Szijj 2004), and males often build multiple nests throughout the year to be used for roosting by adults and fledglings, and nesting for subsequent broods (Unitt 2004). This species is considered a shrubbery skulker, foraging for insects primarily on open areas on the ground or low in the vegetation. In high temperatures, the coastal cactus wren prefers to forage under the canopy of shrubs (Solek and Szijj 2004). The primary cause for the decline of this species is degradation and loss of breeding habitat to urbanization. Human-caused disturbance, such as increased fire frequency and intensity, is also problematic for this species. Cactus wren require cacti at least 3 feet in height for nesting, and cactus recovery after a fire can be slow (Solek and Sziji 2004).

Coastal cactus wren was observed on April 5 and 13, 2017, in cactus-dominated maritime succulent scrub in the survey buffer north of the project parcels during the first and second focused survey visits for this species and was again incidentally observed in the same general area on May 23, 2017. On April 5, one coastal cactus wren was observed pulling nesting material from an old nest, carrying the material north to another cactus, vocalizing quietly, and foraging in low within the vegetation. On April 13, an individual coastal cactus wren was observed in very close proximity to the previous observation, but no nest was detected. On May 23, coastal cactus wren was again observed traveling within the same stand of maritime succulent scrub. On this visit, a possible coastal cactus wren nest was observed within a mature coast cholla, approximately 200 feet northwest of the first observation.

The coastal cactus wren observations described above took place in the most extensive stand of cactus-dominated maritime succulent scrub habitat that occurs in the project parcels and 300-foot survey buffer. Habitat in this area can be classified as high quality cactus scrub (i.e., Cactus Scrub Type 1 and Cholla Type 1 [Coastal Cactus Wren Network 2012]). This area is dominated by coast cholla, with many individuals greater than 1.3 meters tall. Cholla in this area appears to occupy at least 50 percent of the total shrub cover. Other representative plant species in this patch include jojoba and San Diego bursage.

The remaining patches of cactus-dominated maritime succulent scrub in other portions of the project parcels and 300-foot survey buffer, can be classified as lower quality cactus scrub (i.e., Cactus Scrub Type 3 or Type 4, and Cholla Type 2 or 3 [Coastal Cactus Wren Network 2012]), as these areas have small cactus scrub patches less than an acre in size, with few individual coast cholla or snake cholla that are widely spaced in each patch. The cholla in each of these areas comprises less than 20 percent of the total scrub cover. Other representative plant species in these patches include jojoba, San Diego bur-sage, California buckwheat, cliff spurge, and coast prickly pear. Each of these areas would have a low potential for cactus wren occupancy. However, because the project area and buffer are in close proximity to the large expanse of high quality cactus scrub habitat in the northern area of the project and buffer area, each of these areas has potential to support the species.

#### j. Coastal California Gnatcatcher

Coastal California gnatcatcher is federally listed as threatened, a CDFW species of special concern, and an MSCP covered species (CDFW 2017d and e; City of San Diego 1997). Coastal California gnatcatcher is a non-migratory, resident species found on the coastal slopes of southern California ranging from Ventura County southward through Los Angeles, Orange, Riverside, and San Diego counties into Baja California, Mexico (Atwood and Bontrager 2001; USFWS 2010). In San Diego County the eastern limits of the coastal scrub vegetation communities used by the gnatcatcher are largely bound by mountainous areas and colder winters (Unitt 2004). Coastal California gnatcatchers typically occur in or near mature coastal sage scrub habitat (Atwood and Bontrager 2001). This vegetation generally comprises low (less than three feet in height) shrub and sub-shrub species. Gnatcatchers defend breeding territories ranging in size from two to 14 acres (USFWS 2010). This species' ideal host shrub for nesting is California sagebrush, but it is also found nesting in California buckwheat, common encelia (Encelia californica), and broom baccharis (Unitt 2004). Other habitats used by coastal California gnatcatcher include chaparral, grassland, and riparian scrub; disturbed habitats are used where they occur adjacent to sage scrub (Atwood and Bontrager 2001). The primary cause of decline in the coastal California gnatcatcher population is habitat loss and degradation from urban and agricultural development, wildfires, and grazing. Gnatcatcher populations in areas near agriculture or livestock may also be more susceptible to brood parasitism (Atwood and Bontrager 2001).

As discussed in the coastal California gnatcatcher survey report (RECON 2017d), a minimum of six and maximum of 11 breeding pairs of coastal California gnatcatcher is estimated to occupy the survey area. The majority of the Diegan coastal sage scrub, disturbed Diegan coastal sage scrub, maritime succulent scrub, and disturbed maritime succulent scrub within the survey area is considered suitable breeding habitat for gnatcatcher. The only exception is some portions of the disturbed Diegan coastal sage scrub in the westernmost portion of the survey area, as the shrub density and height are lower than are typically preferred for nesting by this species. The entirety of the Diegan coastal sage scrub, disturbed Diegan coastal sage scrub, maritime succulent scrub, and disturbed maritime succulent scrub, as well as the disturbed land and mule fat scrub, also provide suitable foraging habitat and habitat for dispersal of juveniles.

## k. Yellow Warbler

Yellow warbler is a CDFW species of special concern (CDFW 2017d). Yellow warblers commonly breed in San Diego County and are considered to be a rare winter visitor (Unitt 2004). This species is an obligate riparian species, nesting and foraging almost exclusively in mature riparian corridors on the coastal slopes and within the desert in San Felipe

Valley (Unitt 2004). Shuford and Gardali (2008) describe yellow warblers as showing a high degree of site fidelity, with 60 to 64.5 percent of males and 32 to 44 percent of females returning to their previous year's territory. They are often observed in riparian habitat where surface water is evident, although it is not necessary. Nesting occurs from April through early August (Unitt 2004), and nests are typically three to five feet from the ground (Lowther et al. 1999). This species is declining due to the loss of riparian habitat and as a result of nest parasitism by brown-headed cowbirds (Unitt 2004; Zeiner et al. 2005).

One yellow warbler was observed traveling through the northern portion of the project parcels on May 23, 2017. This individual was first detected, singing, in one of the willow trees in the mule fat scrub; it then quickly flew off site to a small group of eucalyptus trees just outside the northwest corner of the project parcels. This species was not detected during any other general or focused biological survey conducted by RECON or BBS during 2016 and 2017. Therefore, yellow warbler is only expected to use the mule fat scrub within the project parcels during migration or dispersal. The project parcels do not contain mature riparian woodland or forest to provide suitable nesting habitat for this species.

## 1. Southern California Rufous-crowned Sparrow

Southern California rufous-crowned sparrow is a CDFW watch list species and an MSCP covered species (CDFW 2017d; City of San Diego 1997). This subspecies of rufous-crowned sparrow is a San Diego County resident which ranges throughout southern California from Los Angeles County to Baja California, Mexico (Collins 1999). Southern California rufous-crowned sparrows are found in sage scrub, broken or burned chaparral habitats, and grasslands with scattered shrubs. The species exhibits a strong preference for moderate to steep, south-facing, dry, rocky slopes with a 50 percent cover of low shrubs (Unitt 2004; Collins 1999). Breeding occurs from March through June, and pair-bonds are formed that may last year-round (Collins 1999). Loss of habitat due to urbanization and habitat fragmentation has decreased the amount of suitable habitat for southern California rufous-crowned sparrows (Unitt 2004).

Southern California rufous-crowned sparrow was detected during multiple surveys in 2016 and 2017. Each detection was within maritime succulent scrub near the eastern edge of the project parcels. The open stands of Diegan coastal sage scrub and maritime succulent scrub on south-facing slopes in the western, southern, and eastern portions of the project parcels provide potentially suitable nesting habitat for this species. Due to the repeated detection of this species and presence of suitable habitat, this species may nest within the eastern portion of the project parcels.

## m. San Diego Black-tailed Jackrabbit

San Diego black-tailed jackrabbit is CDFW species of special concern (CDFW 2017d). It ranges from near Mount Pinos (at the Kern-Ventura county line) southward and west of the Peninsular Range into Baja California, Mexico (Hall 1981). This species can be found throughout southern California, with the exception of high-altitude mountains. It occupies

open or semi-open habitats, such as coastal sage scrub and open chaparral areas. Forested and thick, closed-canopy chaparral regions are not suitable (Bond 1977; Tremor et al. 2017). San Diego black-tailed jackrabbit breeds throughout the year, with the greatest number of births occurring from April through May. This species is strictly herbivorous, preferring habitat with ample forage such as grasses and forbs. Declines in San Diego black-tailed jackrabbit populations are due to a decline in and fragmentation of suitable habitat as a result of urban development, shooting, and depredations of dogs (Tremor et al. 2017).

San Diego black-tailed jackrabbit was frequently observed in the eastern portion of the project parcels, and observed in the southwestern portion of the project parcels on one occasion. The detections typically consisted of individuals foraging or flushing from the vegetation, although one group of three was observed foraging and traveling together at the eastern edge of the project parcels on June 8, 2017. The entirety of the project parcels provides suitable habitat for this species, as the majority of the habitat is open or patchy in density and connected to a large expanse of undeveloped land to the east.

## 3.3.4.2 Sensitive Wildlife Species with Moderate to High Potential to Occur

## a. Baja California Coachwhip

Baja California coachwhip is a CDFW species of special concern (CDFW 2017d). The range of this species extends throughout most of Baja California, Mexico and north into southwestern San Diego County (Stebbins 2003). Records of this species have been recorded only as far north as approximately 7 miles of the U.S.–Mexico International Border (Fisher and Case 1997). Within its range, this fast-moving diurnal snake may be found in many types of arid lands, such as desert, grassland, scrubland, woodland, and farmland. As with other coachwhip species, mating is generally thought to occur in April and May with eggs being laid in June and July (Zeiner et al. 1998). Its diet includes small mammals, birds, bird eggs, lizards, snakes, amphibians, and carrion (Zeiner et al. 1998). A potential threat to this species is being struck by vehicles due to the tendency of this snake to eat road-killed carrion.

Although only one 1941 CNDDB record of this species exists from Otay Mesa (CDFW 2017a), this species was observed in 2017 within one mile northeast of the project parcels (SDNHM 2017). This species has a high potential to occur within the project parcels due to the proximity of a recent reported occurrence and the presence of potentially suitable scrub and grassy areas. However, based on the lack of detection during 2017 biological surveys, this species likely occurs in low numbers if present within the project parcels.

## b. Northwestern San Diego Pocket Mouse

Northwestern San Diego pocket mouse is a CDFW species of special concern (CDFW 2017d). It ranges from Los Angeles County and extreme southern San Bernardino County southward into west-central Baja California, Mexico (Hall 1981). In San Diego County, northwestern San Diego pocket mouse is known from Del Mar, Dulzura, Jacumba, Lake

Hodges, Pala, San Diego, and San Marcos (Bond 1977). Habitat for this species is most often sparse or disturbed coastal sage scrub or grasslands with sandy soils. Breeding occurs from March to May. The northwestern San Diego pocket mouse diet consists of seeds from forbs, shrubs, and grasses (Brylski 1983). Threats to this species include degradation of habitat and loss of habitat from development.

This species has been observed previously within two miles northeast of the project parcels (RECON 2005). Coastal sage scrub on site may provide suitable habitat; however, frequent disturbance within the project parcels may reduce habitat value for this species. Therefore, this species has a moderate potential to occur within the project parcels.

## c. San Diego Desert Woodrat

The San Diego desert woodrat is a CDFW species of special concern (CDFW 2017d). Although this species has been reclassified as *Neotoma bryanti intermedia*, a species distinct from *N. lepida* (Patton et al. 2007 in Tremor et al. 2017), terminology used in this report remains consistent with the CDFW Special Animals List. Its range extends through coastal areas from the San Francisco Bay well into Baja California, inland to the desert slopes of the Transverse and Peninsular ranges (Tremor et al. 2017). The San Diego desert woodrat occurs in a variety of habitats including coastal sage scrub, chaparral, pinyon-juniper woodland, and desert scrub with a preference for rock outcrops (Bond 1977, Tremor et al. 2017). The middens (nests) of this species are small and typically found in yuccas, at the base of shrubs and cacti, or in talus or rock outcrops (Tremor et al. 2017). Middens can be occupied by multiple generations and have been documented as old as 200 to 400 years of age. The breeding season for the San Diego desert woodrat is from October to May. Their diet consists of a variety of plant species and many parts of the plant including buds, fruits, seeds, bark, leaves, and young shoots (Brylski 1983). Threats to this species include habitat degradation and loss of habitat.

This species has been observed previously within two miles northeast of the project parcels (RECON 2005), and a woodrat midden was observed within the project parcels during the 2016 and 2017 biological surveys. Although the project parcels lack large rock outcrops preferred by this species for midden sites, the parcels provide suitable scrub habitat with cactus stands. Therefore, this species has a moderate potential to occur within the project parcels.

## d. Southern Mule Deer

Southern mule deer is an MSCP covered species (City of San Diego 1997). Southern mule deer are presently widespread throughout undeveloped portions of San Diego County, ranging from Marine Corps Base Camp Pendleton to the Laguna Mountains, Sweetwater River, and Otay Lakes at elevations of 400 to 3,600 feet (Bleich and Holl 1982). Resident and migratory populations are present throughout California. This species requires relatively large, undisturbed tracts of chaparral, coastal sage scrub, and mixed grassland/shrub habitats. Breeding usually occurs between November and February, with the fawning period between June and August. The diet of the southern mule deer consists of forbs, grasses, and nuts. Although the species is not threatened with extinction within its

range, urbanization and habitat fragmentation could result in local extirpation without appropriate conservation measures.

The project site is located at the western end of a large swath of suitable habitat. Frequent human disturbance may reduce habitat value, but this species has a moderate potential to occasionally use the project site for foraging.

## 3.3.4.3 Sensitive Wildlife Species with Low Potential to Occur

Additional sensitive wildlife species that have a low potential or are not expected to occur within the project parcels are addressed in Attachment 4. One of these species, the federally endangered Quino checkerspot butterfly, is also addressed below to summarize focused surveys that were conducted for the species.

## a. Quino Checkerspot Butterfly

Quino checkerspot butterfly is federally listed as endangered (USFWS 1997c). The Quino checkerspot butterfly's historic range includes the coastal plain and inland valleys of southern California from the Santa Monica Mountains south to northern Baja California, Mexico. Currently, the species is known from southern San Diego County and southwestern Riverside County. Quino checkerspot butterflies occur at several locations from Otay Mesa and Jacumba in southern San Diego County to Oak Grove on the northeast slopes of Cleveland National Forest, as well as near Murrieta and Temecula and eastward to Hemet and Anza in Riverside County (Faulkner and Klein 2012; USFWS 1997c). The distribution of Quino checkerspot butterflies is primarily defined by the distribution of its principal larval host plant, dot-seed plantain (Plantago erecta). However, female Quino checkerspot butterflies have also been observed depositing eggs on woolly plantain (P. patagonica), white snapdragon (Antirrhinum coulterianum), thread-leaved bird's beak (Cordylanthus rigidus), purple owl's clover (*Castilleja exserta*), and Chinese houses (*Collinsia heterophylla*) (Faulkner and Klein 2012, USFWS 2009a). Food sources for this butterfly vary from lowgrowing annuals including popcorn flowers (*Plagiobothrys* and *Cryptantha* sp.), lomatium (Lomatium sp.), goldenstar (Bloomeria sp.), varrow (Achillea millefolium), fiddleneck (Amsinckia sp.), goldfields (Lasthenia sp.), gilia (Gilia sp.), and onion (Allium sp.) to perennial shrubs such as California buckwheat and sugar bush (Rhus ovata). The adult flight period typically occurs between March and May, although adults have been known to emerge as early as January and as late as April, depending on elevation, winter rains, and temperatures (Faulkner and Klein 2012). The primary threats to this species include habitat loss and habitat type conversion, resulting from urban and agricultural development. Non-native plant invasion, off-road-vehicle use, nitrogen deposition from internal combustion engines, grazing and fire management practices, and introduced exotic invertebrates (i.e., earwigs and pillbugs) also threaten this species.

As discussed in the Quino checkerspot butterfly survey report (RECON 2017c), suitable habitat for Quino checkerspot butterfly was mapped within the project parcels. However, no Quino checkerspot butterflies were observed within the project parcels during the 2017 presence/absence surveys. Although not currently occupying the site, this species has a low potential to occur within the project parcels in the future due to the presence of suitable habitat. One larval host plant species, dot-seed plantain, was observed in patches ranging

in size from approximately 50 to over 1,000 individuals throughout the project parcels and surrounding 100-foot buffer. Most of these patches were located within maritime succulent scrub on the hills in the central and eastern portion of the survey area; however, three small patches were found in disturbed Diegan coastal sage scrub in the western portion of the survey area. Generally, the dot-seed plantain was found in openings in scrub habitats, in areas with moderate native wildflower cover. Despite the many signs of disturbance, the survey area supports a substantial number of potential nectar sources, including known nectar sources such as *Allium*, *Amsinckia*, *Cryptantha*, *Dichelostemma*, *Eriogonum*, *Lasthenia*, *Linanthus*, and *Plagiobothrys* species.

## 3.3.5 Wildlife Movement Corridors

The project parcels occur at the western edge of a large expanse of undeveloped land on Otay Mesa. Therefore, the project parcels provide for local movement of terrestrial wildlife among stands of habitat to the north, east, and south. However, with urban residential development, commercial development, Interstate 805, and Interstate 5 interrupting any direct connection to the Tijuana River valley to the west, the project parcels do not function as a true wildlife movement corridor. The project parcels contribute to stepping-stone connections for avian and other winged species, as is evident by observations of migratory bird species such as least Bell's vireo and yellow warbler along Moody Canyon, and contributes to available habitat for terrestrial animals. However, the project parcels do not serve as a regional connection for large terrestrial wildlife.

## **3.3.6 Jurisdictional Wetlands and Waters**

As discussed in the jurisdictional waters/wetland delineation report (RECON 2017g), jurisdictional wetlands and waters within the project parcels and surrounding 100-foot buffer are restricted to Moody Canyon and the small depression near the western edge of the project parcels. As shown in Table 4 below and on Figure 8a, a total of 0.07 acre of non-wetland waters of the U.S. was delineated within Moody Canyon. The CDFW jurisdictional area consists of 0.07 acre of streambed and 0.36 acre of riparian habitat, totaling 0.43 acre, within Moody Canyon (Figure 8b). RWQCB jurisdiction totals 0.09 acre including 0.07 acre of unvegetated streambed in Moody Canyon and 0.02 acre of isolated wetland within the small depression (see Figure 8b). The City wetlands include 0.36 acre of vegetated riparian habitat within Moody Canyon (Figure 8c).



M:\JOBS5\8359\common\_gis\Fig8a\_biot.mxd 11/21/2019 fmm



Project Parcels Boundary Project Impact Area 100-foot Survey Buffer ACOE Non-wetland Waters of the U.S. (0.07 ac, 954 ft) Sample Point



FIGURE 8a Jurisdictional Waters -ACOE Waters of the U.S.



M:\JOBS5\8359\common\_gis\Fig8b\_biot.mxd 11/21/2019 fmm



Project Parcels Boundary
Project Impact Area
100-foot Survey Buffer
CDFW Riparian Only (0.36 ac)
CDFW and RWQCB Streambed (0.07 ac)
RWQCB Isolated Waters (0.02 ac)
Sample Point



FIGURE 8b Jurisdictional Waters - CDFW and RWQCB Waters of the State



M:\JOBS5\8359\common\_gis\Fig8c\_biot.mxd 11/21/2019 fmm



Project Parcels Boundary Project Impact Area 100-foot Survey Buffer City of San Diego Wetland (0.36 ac) Sample Point 100-foot Wetlands Avoidance Buffer



FIGURE 8c Jurisdictional Waters -City of San Diego Wetlands

Table 4 Existing Jurisdictional Areas within the Project Parcels and Surrounding 100-foot Buffer				
	Total			
Jurisdictional Areas	(acres)			
ACOE Jurisdictional Areas				
Non-wetland Waters of the U.S.	0.07			
ACOE Total Jurisdiction (404)	0.07			
CDFW				
Streambed	0.07			
Riparian Habitat <sup>2</sup>	0.36			
CDFW Total Jurisdictional Areas (1602) <sup>1</sup>	0.43			
RWQCB				
Streambed	0.07			
State Wetlands (Isolated)	0.02			
<b>RWQCB Total Jurisdictional Areas (401)</b> <sup>1</sup>	0.09			
City of San Diego Wetlands	0.36			
<sup>1</sup> CDFW/RWQCB area of jurisdiction includes all ACOE jurisdictional waters.				
<sup>2</sup> Streambed area not included in the riparian habitat, so that no area is counted twice for the same jurisdiction.				

In accordance with the City Biology Guidelines (2012), seasonally flooded depressions that are human-made and lack any vernal pool indicator plant species are typically not considered vernal pools by the City. However, these depressions may contain wildlife, such as San Diego fairy shrimp, associated with vernal pools, and the proximity of source populations can allow very ephemeral features such as road ruts to have this indicator in wet years. The small depression mentioned above in the western portion of the project parcels was shown to support San Diego fairy shrimp, but no vernal pool indicator plant species were observed. The vegetation was considered problematic due to recent years of drought, was dominated by facultative species, and would at best be considered marginally hydrophytic. The remaining 16 depressions that ponded during the 2016-2017 wet season generally lacked vegetation of any kind and did not contain wildlife associated with vernal pools. In addition, no natural vernal pool complexes were observed within the project parcels. Therefore, these depressions are not considered vernal pools in accordance with the City's Biology Guidelines (2012).

# 4.0 MSCP Consistency Analysis

This section discusses project consistency with Sections 1.2.1, 1.4.2, and 1.4.3 of the City's MSCP Subarea Plan (City of San Diego 1997).

## 4.1 Southern Area Multi-Habitat Planning Area Guidelines

MHPA guidelines for the Southern Area (i.e., Otay Mesa and Otay River Valley) of the City's MSCP Subarea Plan Boundary are provided in Section 1.2.1 of the City's MSCP

Subarea Plan. Each guideline that is relevant to the location and type of project being proposed is listed below, followed by an analysis of the project's consistency with that guideline.

1. Maintain and/or provide trail access for Border Patrol use around the rim of canyons, where feasible. Motorized off-road vehicle use in the MHPA should be prohibited except by Border Patrol, MHPA (Preserve) managers, or emergency vehicles.

The project proposes no change in the footprint of the main existing trails that fall within the MHPA on the project parcels, with the exception of the closure of a few smaller trails within the habitat restoration area, and introduces no new access points for off-road vehicle use in the MHPA. Therefore, the project is consistent with this guideline.

## 4.2 General Planning Policies and Design Guidelines

General planning policies and design guidelines for projects within or adjacent to the MHPA are provided in Section 1.4.2 of the City's MSCP Subarea Plan. Each guideline that is relevant to the location and type of project being proposed is listed below, followed by an analysis of the project's consistency with that guideline.

## 4.2.1 Fencing, Lighting, and Signage

1. Fencing or other barriers will be used where it is determined to be the best method to achieve conservation goals and adjacent land uses compatible with the MHPA. For example, use... natural rocks/boulders or split rail fencing to direct public access to appropriate locations, and chain link to provide added protection of certain sensitive species or habitats (e.g., vernal pools).

The majority of the project boundary will be delineated with three-foot-high lodge-pole fencing. Select areas adjacent to the MHPA will have higher or reinforced fencing to deter access into the MHPA. The skate park, which is the closest park component to the MHPA, will have a five-foot-high chain-link fence. The maintenance road south of the off-site wetland will have a 3.5-foot-tall lodge-pole fence with chain-link mesh. Educational signage will be installed along the edges of the park to emphasize the importance of using established trails. It is anticipated that trespass into the MHPA for off-leash dog use may be an issue with the increased use of the area as a park; therefore, a dog park has been included in the park design to discourage trespass into the MHPA. In addition, the park design also includes trails within the park which will feature education signage about the adjacent sensitive resources to deter trespass.

# 2. Lighting shall be designed to avoid intrusion into the MHPA and effects on wildlife.

Lighting adjacent to the MHPA will be directed away/shielded from the MHPA and be subject to City Outdoor Lighting Regulations per LDC Section 142.0740. As no lighting will be installed for the skate park, the closest lighting source to the MHPA will be at the sports field. The lighting design for the sports field is designed to only light the field and will be shielded to prevent overspill. In addition, the sports field is more than 600 feet from the MHPA boundary with a 40-foot elevation change, which will facilitate dissipation and reduction of light overspill. A lighting study will be prepared during the construction plan phase to ensure that lighting will not have significant adverse effects on sensitive resources within the MHPA.

#### 3. Signage will be limited to access and litter control and educational purposes.

The project signage will be limited to access, litter control, and educational purposes. The following signs are examples of the types of signage that are included in the project:

- Information signs where on-site trails connect with approved existing off-site trails.
- Information signs prohibiting trespass into habitat restoration areas.
- Educational signage along the edges of the park to emphasize the importance of using established trails for maintaining sensitive resources.
- Educational signage about the adjacent sensitive resources.

## 4.2.2 Materials Storage

# 1. Prohibit storage of materials (e.g. hazardous or toxic, chemicals, equipment, etc.) within the MHPA and ensure appropriate storage per applicable regulations in any area that may impact the MHPA, especially do to potential leakage.

Within the project impact area (i.e., park boundary), the project would incorporate measures to reduce impacts caused by the application and/or drainage of chemicals or project generated by-products such as pesticides, herbicides, and other substances that are potentially toxic or could impact native habitats/flora/fauna (including water) into the MHPA. BMPs will be implemented during construction to prevent constructionrelated toxins (i.e., vehicle fluids, concrete wash water) from leaving the immediate project impact area. While pesticides and herbicides may be used within the park boundary, the irrigation systems associated with landscaped areas and turf fields will be designed to be low volume, to be temporary when possible, and to prevent runoff. Any incidental irrigation runoff or storm water runoff would be detained and treated on-site via storm water treatment basins before being released outside the park boundary. No storm water treatment basins outfall upstream of or directly into the MHPA and will be directed away from the vernal depression as directed in the VPHCP.

## 4.3 Multi-Habitat Planning Area Land Use Adjacency Guidelines

Projects that impact or potentially impact land within the MHPA are required to address Land Use Adjacency Guidelines (LUAG) as described in Section 1.4.3 of the City MSCP Subarea Plan (City of San Diego 1997). These Land Use Adjacency Guidelines are designed to minimize direct and indirect impacts within the MHPA associated with drainage, toxics, lighting, noise, barriers, invasive, brush management, and grading/land development. Each guideline is summarized below, along with a discussion of the project's conformance with each guideline, corresponding project design features, and whether additional measures are required to ensure conformance.

## 4.3.1 Drainage

All new and proposed parking lots and developed areas in and adjacent to the preserve must not drain directly into the MHPA. All developed and paved areas must prevent the release of toxins, chemicals, petroleum products, exotic plant materials, and other elements that might degrade or harm the natural environment or ecosystem processes within the MHPA.

The project has been designed in conformance with this guideline. BMPs will be implemented during construction to prevent off-site runoff or sedimentation. The irrigation systems will be designed to be low volume, to be temporary when possible (i.e., within revegetation areas), and to prevent runoff. All runoff would be detained and treated on-site via storm water treatment basins with energy dissipaters before being released outside the park boundary. No storm water treatment basins outfall upstream of or directly into the MHPA.

## 4.3.2 Toxics

Land uses, such as recreation, urban landscaping, and agriculture, that use chemicals or generate by-products, such as manure, that are potentially toxic or impactive to wildlife, sensitive species, habitat, or water quality need to incorporate measures to reduce impacts caused by application or drainage of such materials into the MHPA.

Within the project impact area (i.e., park boundary), the project would incorporate measures to reduce impacts caused by the application and/or drainage of chemicals or project-generated by-products such as pesticides, herbicides, and other substances that are potentially toxic or could impact native habitats/flora/fauna (including water) into the MHPA. BMPs will be implemented during construction to prevent construction-related toxins (i.e., vehicle fluids, concrete wash water) from leaving the immediate project impact area. While pesticides and herbicides may be used within the park boundary, the irrigation systems associated with landscaped areas and turf fields will be designed to be low volume, to be temporary when possible, and to prevent runoff. Any incidental irrigation runoff or storm water runoff would be detained and treated on-site through biofiltration via storm water treatment basins before being released outside the park boundary. No storm water treatment basins outfall upstream of or directly into the MHPA.

dispensers and trash cans have been incorporated into the park design to deter accumulation of pet waste.

## 4.3.3 Lighting

Lighting of all developed areas within and adjacent to the MHPA should be directed away from the MHPA. Where necessary, development should provide adequate shielding with non-invasive plant materials (preferably native), berming, and/or other methods to protect the MHPA and sensitive species from night lighting.

The project has been designed in conformance with this guideline. No night-time lighting is proposed during construction, and night-time lighting for park operations would be shielded and/or directed to avoid or minimize spillage into adjacent habitat areas. The proposed topography of the park, the existing topography of the undeveloped project parcels, and the proposed landscaping, will provide additional shielding between the areas anticipated to have the brightest and tallest lighting fixtures (i.e., the turf fields) and the MHPA. No lighting in proposed in the skate park, which is the closest active use area to the MHPA within the park boundary. A light study will be prepared during the construction plan phase to ensure light overspill is minimized.

## 4.3.4 Noise

Uses in or adjacent to the MHPA should be designed to minimize noise impacts. Berms or walls should be constructed adjacent to commercial areas, recreational areas, and other uses that may introduce noises that could impact or interfere with wildlife utilization of the MHPA. Excessively noisy uses or activities adjacent to breeding areas must incorporate noise reduction measures and be curtailed during the breeding season of sensitive species. Adequate noise reduction measures should also be incorporated for the remainder of the year.

A noise study was conducted to ensure park operations would not result in excessive noise entering the MHPA (GEPermit 2019). The noise study was based on the worst-case scenario modeled 60 A-weighed decibels dB(A) one-hour equivalent noise level ( $L_{eq}$ ) noise contour. A receiver placed at the edge of the MHPA east of the skate park, was modelled at 59.8 dB(A), thus the noise study determined that park operations noise would not exceed 60 dB(A) within the MHPA.

Based on the noise modelled provided by GEPermit (2019), RECON modeled the worstcase-scenario 60 dB(A)  $L_{eq}$  noise contours for park construction, which shows the 60 dB(A)  $L_{eq}$  noise contour extending into the MHPA. The potential impact from construction noise to sensitive species within the MHPA is discussed in Section 5.3 and recommended measures for reducing the level of this impact are discussed in Section 6.0.

## 4.3.5 Barriers

New development within or adjacent to the MHPA may be required to provide barriers (e.g., non-invasive vegetation, rocks/boulders, fences, walls, and/or signage) along the MHPA boundaries to direct public access to appropriate locations and reduce domestic animal predation. Access to the MHPA, if any, should be directed to minimize impacts and reduce impacts associated with domestic pet predation.

The majority of the project boundary will be delineated by the installation of three-foot-high lodge-pole fencing. In select areas that are adjacent to sensitive resources, taller and more reinforced fencing will be installed. A five-foot-high chain-link fence will be installed at the skate park, which is the park feature closest to the MHPA. A 3.5-foot-tall lodge-pole fence with chain-link mesh will be installed along the 12-foot-wide maintenance road that is located south of the off-site wetland. Trespass into the MHPA will be deterred by the use of signage to direct the public to the authorized trails, prohibit access into habitat restoration areas, and educate the public about adjacent sensitive resources. An on-site dog park has been included to encourage the public to utilize this park asset instead of trespass into the MHPA, which is anticipated to minimize impacts associated with domestic pet predation.

## 4.3.6 Invasive Plants

No invasive plant species shall be introduced into areas adjacent to the MHPA.

The project has been designed in conformance with this guideline. The planting palette for project landscaping on the perimeter slopes will not include any invasive plant species that are identified on the California Invasive Plant Council (Cal-IPC) Invasive Plant Inventory Database (Cal-IPC 2018) or in Section 1.3 of the City's Landscape Standards (City of San Diego 2009). The turf fields include two species—Bermuda grass (*Cynodon dactylon*) and rye (*Lolium* sp.)—that are listed as posing a "moderate" threat to California's natural areas by Cal-IPC. However, the location of these species is buffered from the MHPA by accent plantings and slopes/perimeter landscapes, which comprise mostly native species and native cultivars and lack invasive species, as well as the natural undeveloped slopes that occur east of the park boundary.

## 4.3.7 Brush Management

New development located adjacent to the MHPA must be set back to incorporate Zone 1 brush management areas on the development pad and outside of the MHPA. Zone 2 may be located in the MHPA except where narrow wildlife corridors require it to be located outside the MHPA. Vegetation clearing shall be done consistent with City standards and shall avoid/minimize impacts to covered species to the maximum extent possible.

This guideline does not apply to the project, as no habitable structures are proposed.

## 4.3.8 Grading/Land Development

Manufactured slopes associated with site development shall be included with the development footprint for projects within or adjacent to the MHPA.

The project has been designed in conformance with this guideline. All grading and manufactured slopes are included in the project impact area and are, therefore, included in the impacts assessment in this report.

## 5.0 Project Impact Analysis

The project proposes direct impacts to 16.73 acres within the project parcels and 0.43 acre just outside the project parcels along Enright Drive and Delany Drive as a result of park construction. Indirect impacts may also occur as a result of park construction and operations. The following sections analyze the direct, indirect, and cumulative impacts to sensitive biological resources that may result from this project.

## 5.1 Impacts to Sensitive Vegetation Communities

The project has potential to impact five sensitive vegetation communities and occupied burrowing owl habitat occurring within the project parcels. These potential direct, indirect, and cumulative impacts are discussed in this section.

## 5.1.1 Direct Impacts to Sensitive Vegetation Communities

## 5.1.1.1 Direct Impacts to Tier I and Tier II Communities

The proposed project would result in direct impacts to 11.47 acres of sensitive vegetation communities, comprising 0.91 acre of maritime succulent scrub (Tier I), 4.86 acres of disturbed maritime succulent scrub (Tier I), 1.41 acres of Diegan coastal sage scrub (Tier II), and 4.29 acres of disturbed Diegan coastal sage scrub (Tier II) (Table 5; see Figure 7a).

Impacts to Tier I and Tier II communities would be considered significant and require mitigation. Impacts to disturbed land, ornamental plantings, and urban/developed land are not considered significant and would not require mitigation.

Table 5Direct Project Impacts to Vegetation Communities/Land Cover Types							
Community or Type	City of San Diego	Direct Impacts in					
(Holland Code as modified by Oberbauer)	Tier	Acres Outside MHPA					
Mule fat scrub (63310)	N/A - wetland	_					
Maritime succulent scrub (32400)	Ι	0.91					
Disturbed maritime succulent scrub (32400)	Ι	4.86					
Diegan coastal sage scrub (32510)	II	1.41					
Disturbed Diegan coastal sage scrub (32510)	II	4.29					
Disturbed land (11300)	IV	5.05					
Ornamental plantings (11000)	IV	_					
Urban/developed land (12000)	N/A	0.64					
Total Direct Project Impact		17.16					
N/A = not applicable	• 						

## 5.1.1.2 Direct Impacts to Occupied Burrowing Owl Habitat

Occupied burrowing owl habitat is also considered a sensitive biological resource under ESL as it "supports plant or animal species which have been listed or proposed for listing by the federal or state government as rare, endangered, or threatened ("listed species")" according to the City's Biology Guidelines. A total of 13.55 acres of occupied habitat will be directly impacted by the project and will require mitigation.

## 5.1.2 Indirect Impacts to Sensitive Vegetation Communities

Park operation may also result in indirect impacts to the Tier I and Tier II communities listed above through existing trail access. Measures outlined for compliance with the MHPA LUAG (see Section 4.3) will minimize and/or avoid impacts; therefore, impacts would be less than significant.

## 5.1.3 Cumulative Impacts to Sensitive Vegetation Communities

The MSCP was designed to compensate for the regional loss of biological resources throughout the region. Projects that conform with the MSCP as specified by the Subarea Plan, and implementing ordinances, (i.e. Biology Guidelines and ESL Regulations) are not expected to result in a significant cumulative impact to vegetation communities identified as Tier I through IV. Therefore, with implementation of habitat-based mitigation required by the City Biology Guidelines (2012), no cumulative impacts to Tier I or II vegetation communities are anticipated to occur.

Impacts to occupied burrowing owl habitat are anticipated in the MSCP Subarea Plan, which specifies habitat preservation and in some cases habitat enhancement to ensure that there is no significant cumulative impact. Therefore, with implementation of mitigation measures required by the MSCP Subarea Plan, no cumulative impacts to occupied burrowing owl habitat are anticipated to occur.

## 5.2 Impacts to Sensitive Plant Species

The project has potential to impact to 13 sensitive plant species occurring within the project parcels. These potential direct, indirect, and cumulative impacts are discussed for each species in this section.

## 5.2.1 Direct Impacts to Sensitive Plant Species

The project would result in direct impacts to eight sensitive plant species. No federally listed, state listed, or narrow endemic plant species would be directly impacted. The direct project impact area includes the full project construction footprint and areas proposed for hardscape, trails, turf, and planted areas (including native and ornamental vegetation).

The estimated total number of impacted plants for each species is provided in Table 6. Where observed population size was estimated using area and density (in place of exact point counts), the number of impacted individuals was estimated by calculating the percent of the polygon (i.e. area) impacted and multiplying that percentage by the total number of individuals represented by that polygon. The project impact area in relation to the sensitive plant species locations is shown on Figure 7b. Impacts to each species are discussed further below.

Table 6								
Direct Project Impacts to Sensitive Plant Species								
			Sensitive Plant Species Individuals					
			Directly	Observed	Percent of			
		Sensitivity	Impacted	in Project	Population			
Scientific Name	Common Name	Listing(s)	by Project	Parcels	Impacted*			
Ambrosia chenopodiifolia	San Diego bur-sage	2B.1	3,940	16,500	24%			
Atriplex pacifica	south coast saltscale	1B.2	102	153	67%			
Bahiopsis laciniata	San Diego County viguiera	4.3	84	600	14%			
Cistanthe maritima	seaside cistanthe	4.2	_	78	-			
Cylindropuntia californica var. californica	snake cholla	1B.1, NE, MSCP	_	8	_			
Deinandra conjugens	Otay tarplant	FT, CE, 1B.1, NE, MSCP	_	2,700	_			
Euphorbia misera	cliff spurge	2B.2	_	129	_			
Ferocactus viridescens	San Diego barrel cactus	2B.1, MSCP	6	9	67%			
Harpagonella palmeri	Palmer's grapplinghook	4.2	12	12	100%			
Heterotheca sessiliflora ssp. sessiliflora	beach goldenaster	1B.1	25	25	100%			
Lycium californicum	California box-thorn	4.2	4	23	17%			
Microseris douglasii var. platycarpha	small-flowered microseris	4.2	20	20	100%			
Selaginella cinerascens	ashy spike-moss	4.1	_	30 square feet	_			
Note: See Table 3 for Status Codes, California Rare Plant Ranks, and Threat Ranks definitions. * Percent of population = number directly impacted divided by number within project parcels								

## 5.2.1.1 Direct Impacts to MSCP Covered Plant Species

One MSCP covered plant species, San Diego barrel cactus, would be directly impacted by the proposed project. The other two MSCP covered plant species, Otay tarplant and snake cholla, that were observed within the project parcels occur outside the project impact area and are not anticipated to be directly impacted by the project.

#### a. Direct Impacts to San Diego Barrel Cactus

Approximately 67 percent (six of nine individuals) of the population of San Diego barrel cactus mapped within the project parcels would be directly impacted by the proposed project. This percentage of the population impacted likely represents a maximum, as the lack of 100 percent visual coverage during focused surveys may have prevented detection of additional individuals in suitable habitat areas within the project parcels and outside the project footprint. The nine individual San Diego barrel cacti mapped within the project parcels are a small subset of the larger population of this species that remains extant in Otay Mesa. While the population of this species in Otay Mesa has been declining over the years (Reiser 2001; CDFW 2017a), impacts to the relatively small on-site population is not expected to threaten the regional long-term survival of this species. In addition, salvage of San Diego barrel cactus individuals within the project footprint is recommended as part of the on-site restoration efforts. Therefore, the proposed impacts would be considered less than significant and require no mitigation.

## 5.2.1.2 Direct Impacts to Sensitive Non-Covered Plant Species

The following seven sensitive species not covered by the MSCP or VPHCP and would be directly impacted by the proposed project:

- beach goldenaster,
- south coast saltscale,
- San Diego bur-sage,
- Palmer's grapplinghook,
- California box-thorn,
- small-flowered microseris, and
- San Diego County viguiera.

The remaining species, cliff spurge, ashy spike-moss, and seaside cistanthe, that were observed within the project parcels but outside the project impact area are not anticipated to be directly impacted by the project.

## a. Direct Impacts to Beach Goldenaster

One hundred percent of the 25 beach goldenaster individuals mapped within the project parcels would be directly impacted by the project. CNPS identifies beach goldenaster as rare, threatened, or endangered in California and elsewhere; eligible for state listing; and seriously threatened in California. A few occurrences of this species have been reported along the Tijuana River Valley west of Interstate 805 (CDFW 2017a, SDNHM 2018, Consortium of California Herbaria 2018). However, no other populations of beach goldenaster have been reported east of Interstate 805 on Otay Mesa (CDFW 2017a; SDNHM 2018). This species' known range is limited to coastal habitat in southern California, and Reiser (2001) recommends protection of all San Diego County populations due to its nearly being extirpated in this county. As the proposed project would remove an apparently isolated population of a species that has a limited range and appears to be in substantial decline, the impact would potentially threaten the local and regional long-term survival of the species and, therefore, be considered significant and require mitigation.

#### **b.** Direct Impacts to South Coast Saltscale

Approximately 67 percent of the 153 south coast saltscale individuals mapped within the project parcels would be directly impacted by the project. CNPS identifies south coast saltscale as rare, threatened, or endangered in California and elsewhere; eligible for state listing; and moderately threatened in California. Two other presumed extant populations of this species have been reported to CNDDB within one mile of the project parcels on Otay Mesa, with one occurrence on an adjacent County of San Diego preserve. The proposed project would not impact the entire population within the project parcels, and the species is known from multiple locations in Otay Mesa. Therefore, the project impacts are not likely to threaten the regional long-term survival of this species, would be considered less than significant, and would require no mitigation.

#### c. Direct Impacts to San Diego Bur-sage

Approximately 24 percent of the estimated 16,500 San Diego bur-sage individuals mapped within the project parcels would be directly impacted by the project. CNPS identifies this species as rare, threatened, or endangered in California but more common elsewhere; eligible for state listing; and seriously threatened in California. Multiple presumed extant San Diego bur-sage populations have been reported to CNDDB within one mile of the project parcels on Otay Mesa, where it is often reported in large numbers or as "common" (CDFW 2017a; SDNHM 2018). San Diego bur-sage is also a common species within the project parcels. Therefore, the impact to an approximate quarter of the population within the project impacts is not likely to threaten the regional long-term survival of this species, would be considered less than significant, and would require no mitigation.

#### d. Direct Impacts to Palmer's Grapplinghook, California Box-thorn, and Small-flowered Microseris

One hundred percent of the Palmer's grapplinghook population, 17 percent of the 23 California box-thorn individuals, and 100 percent of the small-flowered microseris population within the project parcels would be directly impacted by the project. CNPS identifies these species as watch-list species of limited distribution that are moderately threatened in California. No other populations of Palmer's grapplinghook have been reported to SDNHM within one mile of the project parcels in Otay Mesa, but this species is known to occur on eastern and upper Otay Mesa and in generally widespread throughout

coastal and cismontane San Diego County (SDNHM 2018, Reiser 2001). California box-thorn is listed as present alongside multiple sensitive species occurrences in the CNDDB records within one mile of the project parcels in Otay Mesa. No other populations of small-flowered microseris have been reported to SDNHM within one mile of the project parcels in Otay Mesa, but this species has been reported on Otay Mesa and has a somewhat widespread distribution throughout coastal and cismontane San Diego County (SDNHM 2018, Reiser 2001). The impacts to Palmer's grapplinghook, California box-thorn, and small-flowered microseris are not expected to threaten the regional long-term survival of these species. Therefore, the proposed impacts would be less than significant and require no mitigation.

#### e. Direct Impacts to San Diego County Viguiera

Approximately 14 percent of the estimated 600 San Diego County viguiera individuals mapped within the project parcels would be directly impacted by the project. CNPS considers this species to be a watch-list species of limited distribution that is not very threatened in California. Multiple occurrences of this species have been reported on western Otay Mesa, and it occurs as a somewhat common species within the project parcels (SDNHM 2018). This species is still found at hundreds of locations throughout San Diego County (Reiser 2001, SDNHM 2018). As this species remains a wide-ranging species in San Diego County and often occurs as a common and abundant species where found, the proposed impacts are not anticipated to threaten the regional long-term survival of the species. Therefore, project impacts would be considered less than significant and require no mitigation.

## 5.2.2 Indirect Impacts to Sensitive Plant Species

Potential indirect impacts to the 13 sensitive plant species that occur within the project parcels are discussed in this section.

## 5.2.2.1 Indirect Impacts to MSCP Covered Plant Species

Project construction is not anticipated to result in a significant indirect impact to the MSCP covered plant species, Otay tarplant, snake cholla, and San Diego barrel cactus, which occur outside the project impact area within the project parcels.

Within the project site, adherence to construction BMPs (e.g., dust control, use of erosion control devices) is anticipated to prevent indirect impacts from generation and deposition of dust during construction activities. Park operation may result in indirect impacts to the three MSCP covered plant species listed above. By increasing visitation to the project site via creation of a community park and providing a formalized connection to existing, unauthorized trails outside the park boundary, the project has potential to result in an increase in pedestrian activity on and adjacent to existing paths, thereby increasing the potential for trampling and/or collection of the species and soil compaction where the species occur. However, project design components included to comply with MHPA LUAG will minimize and/or prevent indirect impacts from off-trail trespass, including fencing and

signage protecting habitat restoration and sensitive resource/open space areas and directing foot traffic to authorized trails. Therefore, indirect impacts to MSCP covered plant species would be considered less than significant and would not require mitigation.

## 5.2.2.2 Indirect Impacts to Sensitive Non-Covered Plant Species

Project construction is not anticipated to result in a significant indirect impact to the following seven sensitive plant species that are not covered by the MSCP or VPHCP and occur within the project parcels, outside the project impact area:

- San Diego bur-sage,
- south coast saltscale,
- San Diego County viguiera,
- seaside cistanthe,
- cliff spurge,
- California box-thorn, and
- ashy spike-moss.

Within the project site, adherence to BMPs (e.g., dust control, use of erosion control devices) is anticipated to prevent indirect impacts from generation and deposition of dust during construction activities.

Park operation may result in indirect impacts to the seven non-covered plant species listed above. By increasing visitation to the project site via creation of a community park and providing a formalized connection to existing, unauthorized trails outside the park boundary, the project has potential to result in an increase in pedestrian activity on and adjacent to existing paths, thereby increasing the potential for trampling and/or collection of the species and soil compaction where the species occur. However, project design components included to comply with MHPA LUAG will minimize and/or prevent indirect impacts from off-trail trespass, including fencing and signage protecting habitat restoration and sensitive resource/open space areas and directing foot traffic to authorized trails. Therefore, indirect impacts to non-covered plant species would be considered less than significant and would not require mitigation.

## 5.2.3 Cumulative Impacts to Sensitive Plant Species

The project's conformance with the MSCP is expected to prevent any cumulative impacts to MSCP covered plant species, which include San Diego barrel cactus, snake cholla, and Otay tarplant.

Adherence to the MSCP does not directly address cumulative impacts to non-MSCP covered species. However, as discussed above, the anticipated direct and indirect impacts to most of the sensitive species observed on site are less than significant and not expected to threaten survival of the local or regional populations. Therefore, no significant cumulative impact is anticipated to the following species: San Diego bur-sage, south coast saltscale, San Diego

County viguiera, seaside cistanthe, cliff spurge, Palmer's grapplinghook, California boxthorn, small-flowered microseris, and ashy spike-moss.

As significant direct impacts are anticipated to occur to beach goldenaster, the impacts would also contribute to a cumulatively significant impact to this species. Mitigation would be required to reduce the impact to a level of less than significant.

## 5.3 Impacts to Sensitive Wildlife Species

The project has potential to impact to 17 sensitive wildlife species occurring within the project parcels. These potential direct, indirect, and cumulative impacts are discussed for each species in this section.

## 5.3.1 Direct Impacts to Sensitive Wildlife Species

Potential direct impacts to sensitive wildlife species that occur or have a moderate to high potential to occur within the project impact area are discussed in this section. Direct impacts would result from incidental mortality and habitat removal within the project construction footprint, including areas proposed for hardscape, trails, turf, and planted areas (including native and non-native vegetation). The project impact area in relation to the observed sensitive wildlife species locations is shown on Figure 7c.

## 5.3.1.1 Direct Impacts to MSCP Covered Wildlife Species

The following MSCP covered wildlife species would potentially be directly impacted by the proposed project:

- Belding's orange-throated whiptail,
- Northern harrier,
- Western burrowing owl,
- Coastal cactus wren,
- Coastal California gnatcatcher,
- Southern California rufous-crowned sparrow, and
- Southern mule deer.

Each species is discussed in detail below. No direct impacts are anticipated to occur to Cooper's hawk or least Bell's vireo, as no removal of suitable habitat for these species is proposed as part of the project, and no suitable nesting habitat for Cooper's hawk occurs within the MHPA within 300 feet of the project site.

## a. Direct Impacts to Belding's Orange-throated Whiptail

Belding's orange-throated whiptail was recorded within and adjacent to the project impact area. Therefore, the project has potential to result in direct impacts to this species through incidental mortality during construction activities (e.g., vehicle strike) and removal of approximately 11 acres of suitable habitat for this species. However, the suitable habitat within the project impact area comprises a small fraction of the habitat available to this species both at a local level (on Otay Mesa) and on a regional scale. In addition, this species is considered adequately covered by the MSCP with habitat conserved in the MHPA. Therefore, potential direct impacts to this species would be considered less than significant, and no species-specific mitigation would be required.

## **b.** Direct Impacts to Northern Harrier

Northern harrier was observed foraging over the project impact area and utilizing open areas at the edge of or adjacent to the project impact area. Although no nesting was observed within the project impact area during 2017 surveys, this species has potential to nest within the very southern edge of the project impact area, where seasonally dense stands of garland daisy may provide sufficient cover for a nest site. As there are no direct impacts proposed to potential nesting habitat within the MHPA and since standard avoidance and minimization measures will be implemented, there are no anticipated direct impacts to this species.

#### c. Direct Impacts to Western Burrowing Owl

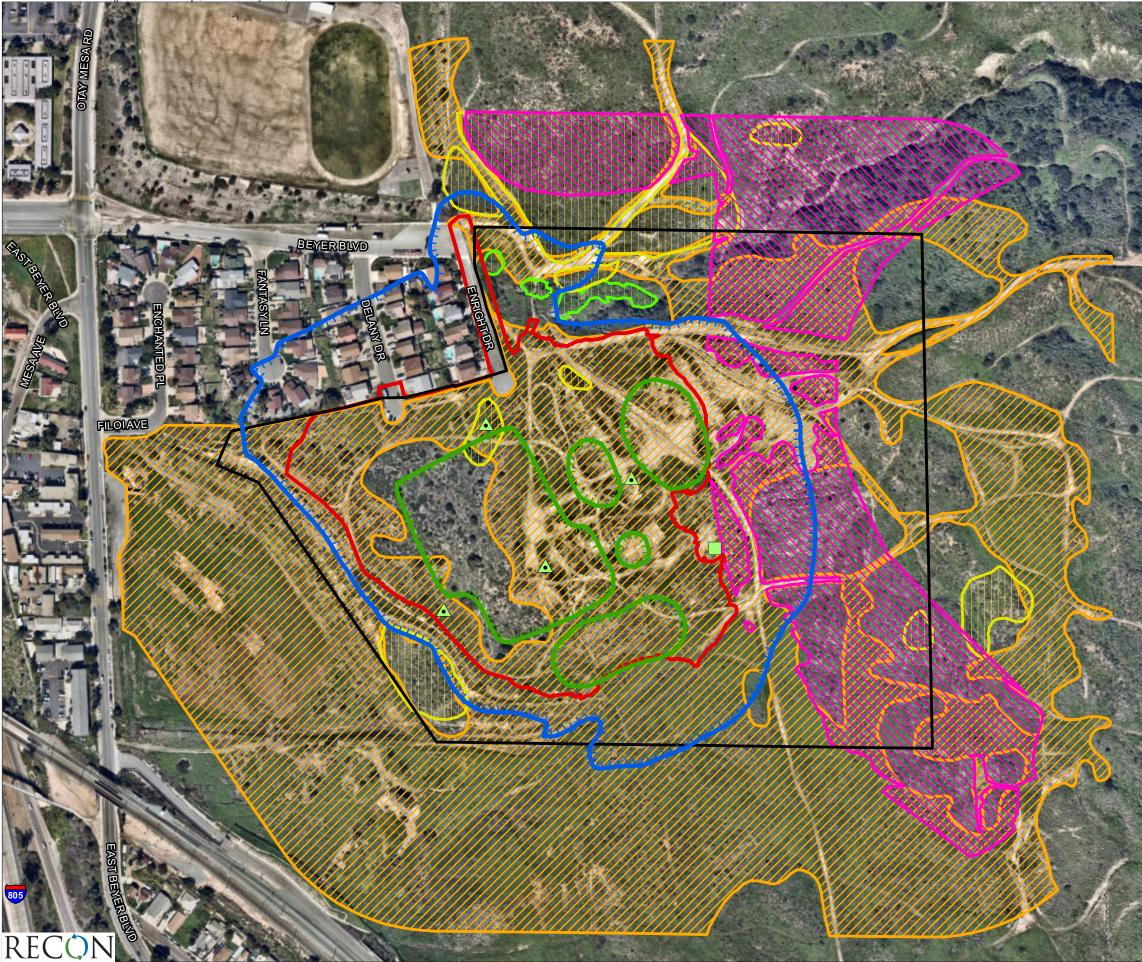
Based on 2017 breeding season surveys, suitable habitat within the project parcels and project impact area is considered occupied by western burrowing owl. An approximate total of 13.55 acres of occupied western burrowing owl habitat and at least four potentially suitable burrows would be directly impacted by the project (Figure 9). Direct removal of the one burrow documented as occupied outside the project impact area is not proposed. However, the project impact area comes within 25 to 50 feet south and west of the occupied burrow location and would result in a substantial change in topography of the site. This is expected to decrease the suitability of the burrow site for the species. These direct impacts to western burrowing owl occupied habitat, potential burrows, and occupied burrow would be considered significant and require mitigation.

## d. Direct Impacts to Coastal Cactus Wren

This species was not detected on-site during the 2017 surveys. However, since this species was observed outside of the project boundary and low- and moderate-quality habitat is present this species has potential to be present on-site. Standard avoidance and minimization measures will be implemented; therefore, there are no anticipated direct impacts to this species.

## e. Direct Impacts to Coastal California Gnatcatcher

The project impact area is occupied; although this species is adequately covered under the MSCP Subarea Plan and there are no restrictions to impacts to occupied habitat outside of the MHPA.





Project Parcels Boundary Project Impact Area Western Burrowing Owl Suitable Habitat Suitable Burrow for Western Burrowing Owl Burrowing Owl with Active Burrow Coastal Cactus Wren Suitable Habitat Least Bell's Vireo Suitable Habitat Suitable Coastal California Gnatcatcher Habitat within MHPA Modeled 60 dB(A) Leq Noise Contours

Park Operations

Park Construction



FIGURE 9

Project Location and Modeled Noise Contours in Relation to Suitable Habitat

#### f. Direct Impacts to Southern California Rufous-crowned Sparrow

The project impact area would directly impact suitable foraging and nesting habitat for southern California rufous-crowned sparrow; however, the most suitable habitat within the project parcels is being avoided by the project. This is a covered species under the MSCP Subarea Plan and any impacts to individuals would not be expected to reduce the population of this species regionally to a level less than self-sustaining. This would be considered less than significant and require no species-specific mitigation measures.

## g. Direct Impacts to Southern Mule Deer

Based on 2017 survey results, the project impact area has potential to support southern mule deer. As individuals of this species are mobile as juveniles and adults, direct impacts to individuals during construction activities (i.e., clearing, grubbing, grading) are unlikely as biological monitoring will be occurring during construction and adherence to BMPs (e.g., covering of open trenches or holes) during construction will be required which is anticipated to avoid wildlife entrapment. In addition, the project would not limit any established habitat linkages and will result in an increase in habitat quality in the adjacent MHPA through restoration. Therefore, the impacts would be considered less than significant and require no species-specific mitigation measures.

## 5.3.1.2 Direct Impacts to VPHCP Covered Wildlife Species

The project has been designed to avoid direct impacts to the artificial ditch that supports San Diego fairy shrimp and the immediate surrounding watershed in the western portion of the project parcels (see Figure 7c). Therefore, no direct impacts are anticipated to occur to San Diego fairy shrimp, as no direct removal of habitat occupied by this species is proposed as part of the project.

## 5.3.1.3 Direct Impacts to Sensitive Non-Covered Wildlife Species

The following sensitive wildlife species not covered by the MSCP or VPHCP may be directly impacted by the proposed project:

- Baja California coachwhip,
- Prairie falcon,
- California horned lark,
- San Diego black-tailed jackrabbit,
- Northwestern San Diego pocket mouse, and
- San Diego desert woodrat.

Each species is discussed in detail below. No direct impacts are anticipated to occur to yellow warbler, as no removal of suitable habitat for this species is proposed as part of the project.

# a. Direct Impacts to Baja California Coachwhip

Baja California coachwhip has potential to occur in the project impact area. Therefore, the project has potential to result in direct impacts to this species through incidental mortality during construction activities (e.g., vehicle/equipment strike) and removal of approximately 11 acres of suitable habitat. However, based on the lack of observations of this species during 2017 biological surveys, if this species is present within the project impact area, it likely occurs in low numbers. In addition, the suitable habitat within the project impact area area comprises a small fraction of the habitat available to this species both at a local level (on Otay Mesa) and on a regional scale, and preservation of habitat within the eastern project parcel would help offset impacts to this species. Therefore, direct impacts to this species would be considered less than significant, and no species-specific mitigation would be required.

## b. Direct Impacts to Prairie Falcon

Prairie falcon was observed flying over the project parcels but is not anticipated to nest within the project impact area. Therefore, direct impacts would result from removal of approximately 13 acres of suitable, open foraging habitat. However, the suitable habitat within the project impact area comprises a small fraction of the habitat available to this species both at a local level (on Otay Mesa) and on a regional scale, and preservation of habitat within the eastern project parcel would help offset impacts to this species. The proposed reduction in foraging habitat would be considered less than significant, and no species-specific mitigation would be required.

## c. Direct Impacts to California Horned Lark

As the project impact area provides suitable nesting and foraging habitat for California horned lark, the project has potential to result in direct impacts to active nests if construction activities (i.e., clearing, grubbing, grading) occur during this species' nesting season of March 15 to July 31 (Unitt 2004). Direct impacts would also result from removal of available foraging and nesting habitat, which is largely restricted to the disturbed land and disturbed stands of native vegetation in the central portion of the project parcels. However, not all suitable habitat will be removed as part of the project. Therefore, avoidance measures would be required to prevent direct impacts to active nests, but the direct impacts to foraging habitat and suitable nesting habitat would be considered less than significant and require no species-specific mitigation measures.

## d. Direct Impacts to San Diego Black-tailed Jackrabbit

Based on 2017 survey results, the project impact area is known to support San Diego blacktailed jackrabbit. As individuals of this species are mobile as juveniles and adults, direct impacts to individuals during construction activities (i.e., clearing, grubbing, grading) is unlikely. The project would reduce the acreage of available habitat for this species; however, it is not anticipated to adversely affect wildlife movement or connectivity between adjacent expanses of suitable habitat. Therefore, the impacts would be considered less than significant and require no species-specific mitigation measures.

### e. Direct Impacts to Northwestern San Diego Pocket Mouse and San Diego Desert Woodrat

Northwestern San Diego pocket mouse and San Diego desert woodrat have potential to occur in the project impact area. Therefore, the project has potential to result in direct impacts to these species through incidental mortality during construction activities including clearing, grubbing, and grading. Direct impacts would also result from removal of approximately 17 acres of suitable habitat. However, the suitable habitat within the project impact area comprises a small fraction of the habitat available to these species both at a local level (on Otay Mesa) and on a regional scale, and preservation of habitat within the eastern project parcel would help offset impacts to this species. As these are wide-ranging species in San Diego County, direct impacts to these species would be considered less than significant. No species-specific mitigation would be required.

# 5.3.2 Indirect Impacts to Sensitive Wildlife Species

Potential indirect impacts to the 17 sensitive wildlife species that occur or have a moderate to high potential to occur within the project parcels are discussed in this section.

# 5.3.2.1 Indirect Impacts to MSCP Covered Wildlife Species

The project has the potential to indirectly impact the following MSCP covered wildlife species:

- Belding's orange-throated whiptail,
- Cooper's hawk,
- Northern harrier,
- Western burrowing owl,
- Least Bell's vireo,
- Coastal cactus wren,
- Coastal California gnatcatcher,
- Southern California rufous-crowned sparrow, and
- Southern mule deer.

No night-time lighting is proposed during construction, and night-time lighting for park operations would be shielded and/or directed to avoid or minimize spillage into adjacent habitat areas, in compliance with MHPA LUAG. As the project is proposed adjacent to development, the project would result in an increase in night-time lighting in an area that is already subjected to some level of edge effects from night-time lighting. The proposed topography of the park, the existing topography of the undeveloped project parcels, and the proposed landscaping, will provide additional shielding between the sports fields and the riparian area where migratory bird species such as least Bell's vireo were observed. Therefore, potential indirect impacts to wildlife species from night-time lighting are anticipated to be less than significant.

## a. Indirect Impacts to Belding's Orange-throated Whiptail and Southern Mule Deer

Indirect impacts from construction activities to Belding's orange-throated whiptail and southern mule deer are anticipated to be less than significant with adherence to proper BMPs. Adherence to the MHPA LUAG is anticipated to minimize potential edge effects related to park operation to a level of less than significant.

## b. Indirect Impacts to Cooper's Hawk

No indirect noise impacts are anticipated to occur to Cooper's hawk as a result of construction activities and park operation. Within 300 feet of the project impact area, suitable nesting habitat for this species only occurs outside the MHPA within or immediately adjacent to existing developed areas and roads. In accordance with the City's Biology Guidelines (and required conditions of the Incidental Take Authorization to consider the species adequately conserved under the MSCP), a 300-foot impact avoidance area is only required for this species' nesting sites that occur inside the MHPA. Therefore, potential indirect noise impacts to nesting Cooper's hawk would require no avoidance, minimization, or mitigation measures.

# c. Indirect Impacts to Northern Harrier

Indirect noise impacts to nesting northern harriers may occur if the species nests within the adjacent MHPA and construction activities are conducted during this species' nesting season of April 1 through July 31 (Unitt 2004) and active nests are identified within a 900-foot impact avoidance area inside the MHPA, in accordance with the City's Biology Guidelines (and required conditions of the Incidental Take Authorization to consider the species adequately conserved under the MSCP). Impacts to active nests within the MHPA and within the projected area that falls within the noise contour that exceeds 60 dB(A)  $L_{eq}$  could be considered significant and require mitigation.

# d. Indirect Impacts to Western Burrowing Owl

Due to the proximity of the occupied western burrowing owl burrow to the project impact area, indirect noise impacts to western burrowing owl may occur if construction activities are conducted during this species' nesting season of February 1 through August 31. Construction noise modeling shows the occupied burrow location would likely be subjected to noise levels above 60 dB(A)  $L_{eq}$  (hourly noise equivalent of 60 dB(A) or less) (see Figure 9). Therefore, potential indirect construction noise impacts to western burrowing owl would require avoidance, minimization, or mitigation measures. Based on noise modeling conducted by GEPermit (2019), the occupied burrow site occurs outside the 60 dB(A)  $L_{eq}$ noise contour for park operations. Therefore, no indirect noise impacts are anticipated to occur to the occupied burrow site as a result of park operations.

## e. Indirect Impacts to Least Bell's Vireo and Coastal Cactus Wren

Indirect impacts to least Bell's vireo and coastal cactus wren may occur if construction activities are conducted during these species' nesting seasons of March 15 to September 15 and February 15 to August 15, respectively. Based on noise modeling conducted by GEPermit (2019), suitable habitat for both species occurs outside the 60 dB(A)  $L_{eq}$  noise contour for park operations. Therefore, park operations would not result in indirect noise impacts to nesting least Bell's vireo or coastal cactus wren (see Figure 9). However, worst-case-scenario construction noise modeling shows that the suitable least Bell's vireo and coastal cactus wren habitats fall partially within the 60 dB(A)  $L_{eq}$  noise contour for project construction (see Figure 9). Therefore, indirect construction noise impacts to least Bell's vireo and coastal cactus wren would require avoidance, minimization, or mitigation measures.

## f. Indirect Impacts to Coastal California Gnatcatcher

Indirect impacts to coastal California gnatcatcher may result from construction activities based on worst-case-scenario construction noise modeling. Indirect noise impacts to nesting coastal California gnatcatchers may occur if construction activities are conducted during this species' nesting season of March 1 to August 15. Indirect impacts to nesting coastal California gnatcatchers outside the MHPA would require no avoidance, minimization, or mitigation measures. However, indirect noise impacts to nesting coastal California gnatcatchers within the MHPA would require avoidance, minimization, or mitigation measures.

## g. Indirect Impacts to Southern California Rufous-crowned Sparrow

Indirect impacts to nesting southern California rufous-crowned sparrow may occur if construction activities are conducted during this species' nesting season of March 15 to July 31 (Unitt 2004). However, the most suitable habitat within the project parcels is located in the eastern portion of the project parcels, where noise impacts from project construction and operations are anticipated to have no substantial effect. Therefore, no species-specific avoidance, minimization, or mitigation measures would be required.

# 5.3.2.2 Indirect Impacts to VPHCP Covered Wildlife Species

The project has been designed to avoid direct impacts to the immediate watershed of the artificial ditch that supports San Diego fairy shrimp in the western portion of the project parcels (see Figure 7c), and adherence to BMPs during construction is anticipated to avoid indirect impacts from construction-related runoff or sedimentation. The Project design is consistent with the VPHCP in that drainage from the site has been directed away from the San Diego Fairy shrimp habitat and into a storm water filtration basin. To ensure that construction-related impacts are avoided, implementation of avoidance and minimization measures in accordance with the VPHCP would be required.

# 5.3.2.3 Indirect Impacts to Sensitive Non-Covered Wildlife Species

The project has the potential to indirectly impact the following sensitive wildlife species not covered by the MSCP or VPHCP:

- Baja California coachwhip,
- Prairie falcon,
- California horned lark,
- Yellow warbler,
- San Diego black-tailed jackrabbit,
- northwestern San Diego pocket mouse, and
- San Diego desert woodrat.

No night-time lighting is proposed during construction, and night-time lighting for park operations would be shielded and/or directed to avoid or minimize spillage into adjacent habitat areas. As the project is proposed adjacent to development, the project would result in an increase in night-time lighting in an area that is already subjected to some level of edge effects from night-time lighting. The proposed topography of the park, the existing topography of the undeveloped project parcels, and the proposed landscaping, will provide additional shielding between the sports fields and the riparian area where migratory bird species such as yellow warbler were observed. Therefore, potential indirect impacts to wildlife species from night-time lighting are anticipated to be less than significant. Remaining potential indirect impacts are discussed by species below.

## a. Indirect Impacts to Baja California Coachwhip, San Diego Black-tailed Jackrabbit, Northwestern San Diego Pocket Mouse, and San Diego Desert Woodrat

Indirect impacts from construction and operation activities to Baja California coachwhip, San Diego black-tailed jackrabbit, northwestern San Diego pocket mouse, and San Diego desert woodrat are anticipated to be less than significant with adherence to proper BMPs and compliance with MHPA LUAG.

# b. Indirect Impacts to Prairie Falcon and Yellow Warbler

No indirect noise impacts are anticipated to occur to nesting prairie falcon or yellow warbler, as these species are not expected to nest within or adjacent to the project parcels. Therefore, no species-specific avoidance, minimization, or mitigation would be required.

# c. Indirect Impacts to California Horned Lark

Indirect noise impacts to California horned lark may occur if the species nests adjacent to the project parcels during construction; however, these impacts are not expected to have a substantial effect. This would be a less than significant impact and no species-specific avoidance, minimization, or mitigation measures would be required.

# 5.3.3 Cumulative Impacts to Sensitive Wildlife Species

# 5.3.3.1 Cumulative Impacts to MSCP and VPHCP Covered Wildlife Species

The project's conformance with the MHPA LUAG, MSCP, and VPHCP is expected to prevent any cumulative impacts to MSCP and VPHCP covered wildlife species, which include San Diego fairy shrimp, Belding's orange-throated whiptail, Cooper's hawk, northern harrier, western burrowing owl, least Bell's vireo, coastal cactus wren, coastal California gnatcatcher, southern California rufous-crowned sparrow, and southern mule deer.

# 5.3.3.2 Cumulative Impacts to Sensitive Non-Covered Wildlife Species

Adherence to the MSCP does not directly address cumulative impacts to non-MSCP covered species. However, as discussed above, the anticipated direct and indirect impacts to the sensitive wildlife species observed on-site are less than significant and not expected to threaten survival of the local or regional populations. Therefore, no significant cumulative impact is anticipated to the following species: Baja California coachwhip, prairie falcon, California horned lark, yellow warbler, San Diego black-tailed jackrabbit, northwestern San Diego pocket mouse, and San Diego desert woodrat.

# 5.4 Impacts to Wildlife Corridors

No significant direct or indirect impacts to wildlife movement are expected to occur from implementation of the proposed project, as the project parcels do not function as a true wildlife movement corridor. MHPA will be maintained in the eastern project parcel, providing continued opportunities for localized movement of wildlife.

# 5.5 Impacts to Jurisdictional Wetlands and Waters

Jurisdictional wetland/waters within the project parcels are restricted to Moody Canyon and the small depression near the western edge of the project parcels. No direct impacts to these jurisdictional wetlands or waters are anticipated as a result of the project (see Figures 8a–c), and implementation of BMPs during construction is anticipated to avoid indirect impacts from construction-related runoff and/or sedimentation.

The project has been designed to avoid direct impacts to the immediate watershed of the RWQCB isolated waters in the western portion of the project parcels, and the project maintains a 100-foot avoidance buffer around the majority of the CDFW riparian habitat/City wetlands that occur in Moody Canyon in the northern portion of the project parcels (see Figures 8b and 8c). Only a small amount of encroachment into the avoidance

buffer for the Moody Canyon wetlands occurs to the south, where trail improvements and planting are proposed, and to the west, where the existing developed conditions do not allow for a 100-foot buffer. The proposed encroachment into the southern 100-foot avoidance buffer does include grading but mostly comprises areas proposed for native plantings. This would likely improve the conditions of this portion of the buffer, as the current conditions include a mix of disturbed native vegetation and eroding soils. Similarly, although the western encroachment includes minor widening of impermeable surfaces (i.e., addition of a sidewalk adjacent to Enright Drive), the associated proposed plantings would likely improve conditions within this portion of the buffer. Current conditions in this area include disturbed, weedy vegetation, which appears to be regularly clear-cut by adjacent homeowners and, therefore, susceptible to erosion. Runoff will be redirected to permanent BMPs, and native/ornamental vegetation will be planted to prevent erosion. Non-native species will be removed, and a chain-link fence will be installed to deter illegal dumping and trespass. Therefore, the proposed changes are anticipated to maintain or improve the existing functions and values of the wetlands within Moody Canyon.

# 6.0 Mitigation and Monitoring Recommendations

Potential impacts to biological resources were evaluated through review of the project's consistency with the City's ESL Regulations and Biology Guidelines, as well as the MSCP Subarea Plan and VPHCP. Mitigation is required for project impacts to sensitive biological resources that are considered significant under CEQA (City of San Diego 2011).

Prior to the issuance of any grading permit, the City Manager (or appointed designee) shall verify that the following construction-related project requirements regarding biological resources are shown on the construction plans.

# 6.1 Mitigation and Monitoring Recommendations for General Biological Resources

As currently designed, the proposed project has the potential to result in significant direct and indirect impacts to sensitive biological resources. The following general City standard mitigation for biological resource protection during construction shall be included in the environmental document:

### **BIO-1.** General Measures Prior to Construction

A. **Biologist Verification** – The owner/permittee shall provide a letter to the City's Mitigation Monitoring Coordination (MMC) section stating that a Project Biologist (Qualified Biologist), as defined in the City of San Diego's Biological Guidelines (2012), has been retained to implement the project's biological monitoring program. The letter

shall include the names and contact information of all persons involved in the biological monitoring of the project.

- B. **Pre-construction Meeting** The Qualified Biologist shall attend the pre-construction meeting, discuss the project's biological monitoring program, and arrange to perform any follow up mitigation measures and reporting including site-specific monitoring, restoration or revegetation, and additional fauna/flora surveys/salvage.
- C. **Biological Documents** The Qualified Biologist shall submit all required documentation to MMC verifying that any special mitigation reports including but not limited to, maps, plans, surveys, survey timelines, or buffers are completed or scheduled per City Biology Guidelines, MSCP, ESL Ordinance, project permit conditions; CEQA; endangered species acts (ESAs); and/or other local, state or federal requirements.
- D. Biological Construction Mitigation/Monitoring Exhibit (BCME) The Qualified Biologist shall present a Biological Construction Mitigation/Monitoring Exhibit (BCME) which includes the biological documents in C, above. In addition, include: restoration/revegetation plans, plant salvage/relocation requirements (e.g., coastal cactus wren plant salvage, burrowing owl exclusions, etc.), avian or other wildlife surveys/survey schedules (including general avian nesting), timing of surveys, wetland buffers, avian construction avoidance areas/noise buffers/barriers, other impact avoidance areas, and any subsequent requirements determined by the Qualified Biologist and the City Administrator Deputy Director (ADD)/MMC. The BCME shall include a site plan, written and graphic depiction of the project's biological mitigation/monitoring program, and a schedule. The BCME shall be approved by MMC and referenced in the construction documents.
- E. Avian Protection Requirements To avoid direct impacts to avian species identified as a listed, candidate, sensitive, or special status species in the MSCP, removal of habitat that supports active nests in the proposed area of disturbance should occur outside the breeding season for these species (February 1 to September 15). If removal of habitat in the proposed area of disturbance must occur during the breeding season, the Qualified Biologist shall conduct a pre-construction survey to determine the presence or absence of nesting birds on the proposed area of disturbance. The pre-construction survey shall be conducted within 10 calendar days prior to the start of construction activities (including removal of vegetation). The applicant shall submit the results of the pre-construction survey to City Development Services Department for review and approval prior to initiating any construction activities. If nesting birds are detected, a letter report or mitigation plan in conformance with the City's Biology Guidelines and applicable state and federal law (i.e., appropriate follow up surveys, monitoring schedules, construction and noise barriers/buffers, etc.) shall be prepared and include proposed measures to be implemented to ensure that take of birds or eggs or disturbance of breeding activities is avoided. The report or mitigation plan shall be submitted to the City for review and approval and implemented to the satisfaction of the City. The City's MMC Section and Qualified Biologist shall verify and approve that

all measures identified in the report or mitigation plan are in place prior to and/or during construction.

- F. **Resource Delineation** Prior to construction activities, the Qualified Biologist shall supervise the placement of orange construction fencing or equivalent along the limits of disturbance adjacent to sensitive biological habitats and verify compliance with any other project conditions as shown on the BCME. This phase shall include flagging plant specimens and delimiting buffers to protect sensitive biological resources (e.g., habitats/flora & fauna species, including nesting birds) during construction. Appropriate steps/care should be taken to minimize attraction of nest predators to the site.
- G. Education Prior to commencement of construction activities, the Qualified Biologist shall meet with the owner/permittee or designee and the construction crew and conduct an on-site educational session regarding the need to avoid impacts outside of the approved construction area and to protect sensitive flora and fauna (e.g., explain avian and wetland buffers, and clarify acceptable access routes/methods and staging areas).

### **BIO-2.** General Measures During Construction

- A. **Monitoring** All construction (including access/staging areas) shall be restricted to areas previously identified, proposed for development/staging, or previously disturbed as shown on "Exhibit A" and/or the BCME. The Qualified Biologist shall monitor construction activities as needed to ensure that construction activities do not encroach into biologically sensitive areas, or cause other similar damage, and that the work plan has been amended to accommodate any sensitive species located during the preconstruction surveys. In addition, the Qualified Biologist shall document field activity via the Consultant Site Visit Record (CSVR). The CSVR shall be e-mailed to MMC on the 1st day of monitoring, the 1st week of each month, the last day of monitoring, and immediately in the case of any undocumented condition or discovery.
- B. Subsequent Resource Identification The Qualified Biologist shall note/act to prevent any new disturbances to habitat, flora, and/or fauna onsite (e.g., flag plant specimens for avoidance during access). If active nests or other previously unknown sensitive resources are detected, all project activities that directly impact the resource shall be delayed until species specific local, state or federal regulations have been determined and applied by the Qualified Biologist.

### **BIO-3.** Post-construction General Measures

A. In the event that impacts exceed previously allowed amounts, additional impacts shall be mitigated in accordance with City Biology Guidelines, ESL and MSCP, CEQA, and other applicable local, state and federal law. The Qualified Biologist shall submit a final BCME/report to the satisfaction of the City ADD/MMC within 30 days of construction completion.

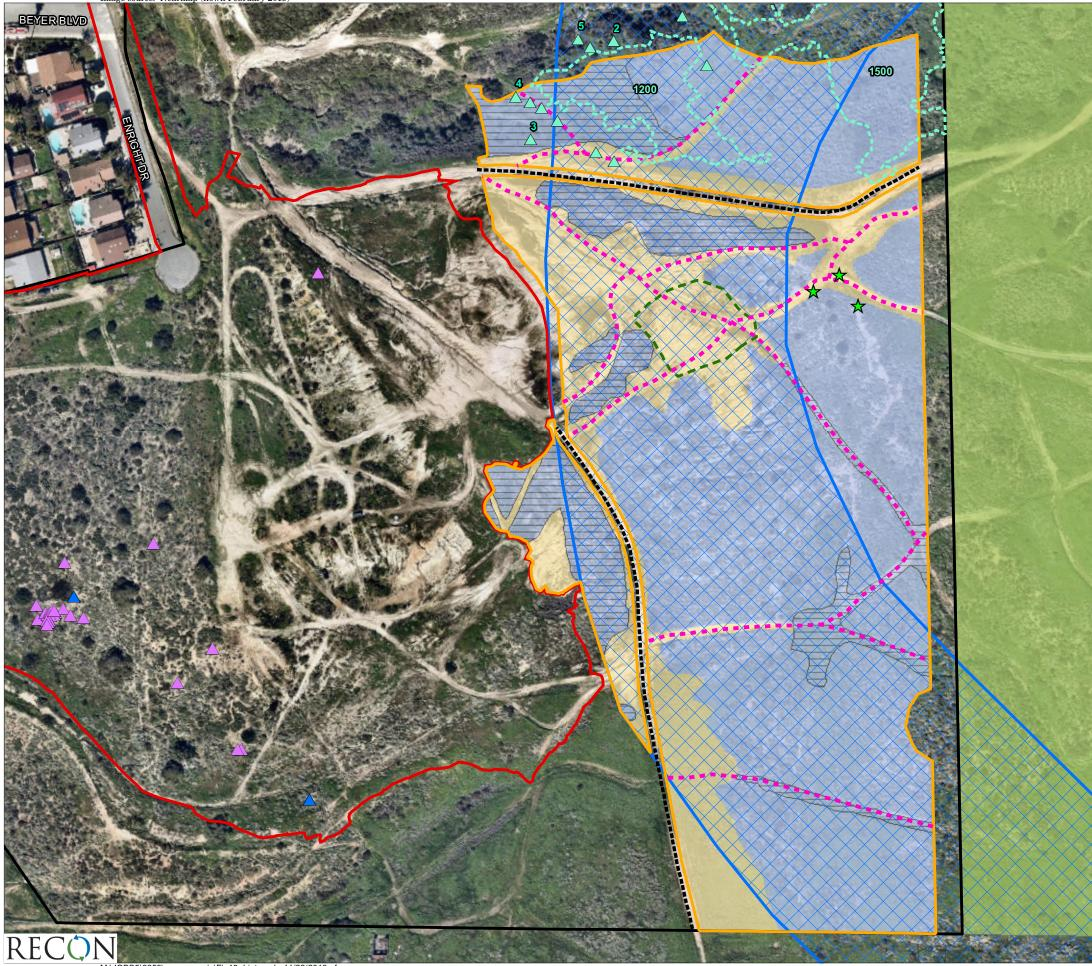
# 6.2 Mitigation and Monitoring Recommendations for Sensitive Vegetation Communities

Mitigation for impacts to sensitive species will be fulfilled through a combination of habitat preservation, habitat enhancement, and habitat restoration. A 14.12-acre area comprising MHPA lands and adjacent open space lands outside the MHPA has been delineated to meet the mitigation requirements for sensitive vegetation impact. Figure 10 shows the location of the proposed on-site mitigation areas.

The following measures are proposed to fulfill habitat-based mitigation requirements:

### **BIO-4.** Habitat-based Mitigation

A. On-site Restoration – To fulfill the project's mitigation requirements for impacts to Tier I and Tier II vegetation (i.e., maritime succulent scrub, disturbed maritime succulent scrub, Diegan coastal sage scrub, and disturbed Diegan coastal sage scrub), a total of 13.32 acres of mitigation is required. The following mitigation program is proposed: 6.25 acres of maritime succulent scrub and 1.54 acre of disturbed maritime succulent scrub shall be enhanced in the MHPA portion of the eastern project parcel; 2.05 acres of maritime succulent scrub and 0.59 acre of disturbed maritime succulent scrub will be enhanced outside of the MHPA; and a total of 3.70 acres of disturbed lands, both inside and outside the MHPA will be restored to maritime succulent scrub, for a total of 14.12 acres of enhancement and restoration of Tier I vegetation. Table 7 provides a breakdown of mitigation requirements and Table 8 provides a summary. A Mitigation and Restoration Plan detailing the proposed enhancement and restoration has been developed (RECON 2019).





Mitigation Site

Project Parcels Boundary

Beyer Park Development Project

City of San Diego MHPA

**County Preserve** 

### **Sensitive Plant Species Observations**

🛆 🛛 Otay tarplant

### **Plants Recommended for Salvage**

▲ Fish-hook Cactus

▲ San Diego Barrel Cactus

### **Mitigation Design**

### Enhancement

Existing Maritime Succulent Scrub Habitat

Existing Disturbed Maritime Succulent Scrub Habitat \_\_\_\_\_

### Restoration

Existing Disturbed Land

### **Mitigation Details**

- Trails to Remain Open
- **••••** Trails to be Closed
- Proposed Artificial Owl Burrow Locations
   Proposed Beach Goldenaster Mitigation Location



FIGURE 10 Proposed Mitigation Design

	Dimen	T	Table		- ] M:+:+:			
	Direct Impacts	et Impacts to Vegetation a Mitigation Ratios		Required Mitigation (acres)				
Vegetation Community by City of San Diego Tier	to Vegetation Outside MHPA (acres)	Inside the MHPA	Outside the MHPA	Preserved Inside the MHPA	Preserved Outside the MHPA	Proposed Enhancement (acres)	Proposed Restoration (acres)	Total Proposed Mitigation (acres)
Tier I		L	1	1	L			
Maritime succulent scrub	0.91	1:1		0.91	0	0.91	0	0.91
Disturbed maritime succulent scrub	4.86	1:1		4.86	0	4.86	0	4.86
Subtotal (Tier I)	5.77			5.77	0	5.77	0	5.77
Tier II <sup>1</sup>								
Diegan coastal sage scrub	1.41	1:1		1.41	0	$1.41^{1}$		1.41
Disturbed Diegan coastal sage scrub	4.29	1:1	$\frac{1.5:1}{1.5:1}$	0.60	5.54	0.60 2.64	$0 \\ 0 \\ 2.90^2$	6.14
Subtotal (Tier II)	5.70			2.01	5.54	$4.65^{1}$	$2.90^{2}$	7.55
Tier IV								
Disturbed land	5.05	0:1	0:1	0	0	0	0.80	0.80
Ornamental plantings	0	0:1	0:1	0	0	0	0	0
Other Land Cover Types		L						
Urban/Developed Land	0.64	0:1	0:1	0	0	0	0	0
Subtotal (Tier IV)	5.69			0	0	0	0	0
Subtotal (All Tiers)	17.16			7.78	5.54	10.42	3.70	0
Total	17.16			13.32		10.42	3.70 <sup>3</sup>	14.12

<sup>2</sup>Restoration of Tier I maritime succulent scrub habitat will be accomplished through conversion of disturbed lands.

<sup>3</sup>An additional 0.8 acre of disturbed land will be restored in anticipation that some of the edge areas near the trails and roads may not achieve success criteria. Total mitigation will be 14.12 acres.

Table 8       Mitigation Summary								
	Fulfillment of Vegetation Mitigation							
Mitigation Method	(acres)							
Restoration <sup>1</sup>	2.90							
$Enhancement^2$	10.42							
Additional restoration of disturbed land <sup>3</sup>	0.80							
Total	14.12							
<sup>1</sup> Restoration will consist of converting disturbed lands to Tier I maritime succulent scrub appropriate for burrowing owl foraging and nesting. Restoration and enhancement acreages combined meet the required mitigation for impacts to Tier I and Tier II habitats. <sup>2</sup> Enhancement will be focused on improving maritime succulent scrub appropriate for burrowing owl foraging and nesting. Restoration and enhancement acreages combined meet the required mitigation for impacts to Tier I and Tier II habitats. <sup>3</sup> An additional 0.80 acres of disturbed land will be restored in anticipation that some of the edge areas near the trails and roads may not achieve success criteria. Total mitigation will be 14.12 acres.								

This plan also documents the requirements for a 5-year maintenance and monitoring period and includes plant salvage of sensitive succulent species and seeding of beach goldenaster with the ultimate goal of creating habitat suitable for burrowing owl. Currently the maritime succulent scrub within the proposed mitigation area is fragmented and contains evidence of anthropogenic impacts, through the presence of unauthorized trails used by pedestrians and vehicles. The proposed restoration and enhancement activities will remove the fragmentation and effects of the anthropogenic impacts to create one contiguous patch of maritime succulent scrub. It is anticipated that restoration of the disturbed lands to native habitat and enhancement of the disturbed maritime succulent scrub to reduce the extent of non-native invasive plants will increase the habitat quality and resiliency of the maritime succulent scrub. In addition, the County of San Diego preserve area located immediately east of the mitigation site provides connectivity to natural open space further increasing the postrestoration quality.

B. **Preservation of Occupied Burrowing Owl Habitat** – In accordance with the City's Biology Guidelines, mitigation for impacts to occupied burrowing owl habitat must be through the conservation of occupied burrowing owl habitat or conservation of lands appropriate for restoration, management, and enhancement of burrowing owl nesting and foraging requirements.

A Conceptual Burrowing Owl Mitigation Plan is included as a component of the project Mitigation and Restoration Plan and was prepared in accordance with the CDFW 2012 Staff Report or the most recent state and/or federal protocols/guidance for approval by MSCP and the Wildlife Agencies (RECON 2019). A total of 13.55 acres of occupied habitat will be impacted by the project and will require 10.42 acres of mitigation per Table 3 of the Land Development Code Biology Guidelines. The plan includes on-site mitigation for the loss of 10.42 acres of suitable occupied burrowing owl habitat based on the ratios presented for the impacts to the underlying vegetation communities through preservation of occupied habitat within the adjacent maritime succulent scrub. Table 9 presents the breakdown of these mitigation requirements. The quality of preserved suitable occupied burrowing owl habitat must be comparable to or better than the habitat being impacted, otherwise enhancement of the habitat may be included as an aspect of the mitigation plan. The land to be preserved has been established to be occupied by burrowing owl (RECON 2017f) and supports fossorial mammals. The occupied habitat is maritime succulent scrub which will be enhanced/restored for impacts to vegetation as outlined in section A and the restoration design will ensure that the habitat remains appropriate for western burrowing owl. A map showing the proposed areas for artificial burrow construction can be found in Figure 10. The site will be preserved in perpetuity as part of the City MSCP Program. Prior to the issuance of any construction permits or beginning any construction-related activity on-site, the City shall provide the location of mitigation lands to the satisfaction of MSCP and the Wildlife Agencies.

In addition, long-term maintenance and monitoring of the approved mitigation land shall be conducted in accordance with the MSCP program by the City Parks and Recreation department. Funding for maintenance would occur through the operating budget for the management of Park and Recreation Open Space lands.

Table 9Required and Proposed Mitigation for Burrowing Owl Impacts										
	Direct Impacts to Occupied BUOW Habitat	Mitigati	on Ratio <sup>1</sup>	Required Amount of Occupied Habitat to Fulfill Mitigation (acres) <sup>2</sup>						
Vegetation Community by City of San Diego Tier	Outside MHPA (acres)	Inside the MHPA	Outside the MHPA	Inside the MHPA	Outside the MHPA					
Tier I										
Maritime succulent scrub	0.20	1:1	2:1	0.2	0					
Disturbed maritime succulent scrub	3.91	1:1	2:1	3.91	0					
Tier II										
Diegan coastal sage scrub	0.18	1:1	1.5:1	0.18	0					
Disturbed Diegan coastal sage scrub	4.28	1:1	1.5:1	0.6	5.53					
Tier IV										
Disturbed land	4.89	0:1	0:1	0	0					
Ornamental plantings	0	0:1	0:1	0	0					
<b>Other Land Cover Types</b>										
Urban/Developed Land	0.09	0:1	0:1	0	0					
TOTAL	13.55			10.42						
<sup>1</sup> Mitigation ratios are consistent with Table 3 of the Land Development Code Biology Guidelines <sup>2</sup> 10.42 acres of occupied habitat is required for mitigation. Any areas successfully preserved in excess of the required amount may be utilized by the City for BUOW mitigation.										

# 6.3 Mitigation and Monitoring Recommendations for Sensitive Plant Species

Recommended measures to avoid, minimize, and/or mitigate significant project impacts to sensitive plant species are provided in this section.

Although the proposed direct impacts to San Diego barrel cactus, south coast saltscale, San Diego bur-sage, San Diego County viguiera, and California box-thorn are less than significant, these species, along with one common species, fish-hook cactus, are recommended for use in the plant palette for the native "Slopes and Perimeter Landscapes" that are proposed within the park boundary (see Figure 5). These native planting areas are included in the project impact area, are not proposed as part of mitigation, but are intended to provide a transition between the developed park and the existing adjacent native vegetation.

The mitigation plan includes provisions for the salvage and translocation of San Diego barrel cactus and fish-hook cactus (see Figure 10) (RECON 2019). As south coast saltscale, San Diego bur-sage, and San Diego County viguiera can be readily grown from seed (Reiser 2001; Ryan West, RECON Native Plants General Manager, pers. comm., August 13, 2018), these species are recommended for inclusion via seed collection from the local area and dispersal and/or propagation. As seed is difficult to collect in substantial quantities from California box-thorn due to competition with birds (Ryan West, personal communication, August 13, 2018), small individuals of this species, if present, are recommended for salvage and translocation.

As direct impacts to beach goldenaster would be considered significant, the following on-site mitigation is recommended to reduce the impact to less than significant:

BIO-5. Beach Goldenaster Restoration – A pre-construction survey will be conducted to determine the number of individuals present at the time of the proposed project. Impacted beach goldenaster individuals will be mitigated in-kind through restoration. The results of this pre-construction survey may inform the number of beach goldenaster to planted. A potential restoration area has been identified based on this species' preferred habitat conditions within the MHPA (see Figure 10). For restoration of this species, the following steps are recommended: seed collection from the on-site population, bulking of seed in an approved nursery, installation of container plants, hand-seeding within the restoration area during the appropriate time of year, installation of site protection, and implementation of a maintenance and monitoring program. The restoration Plan (RECON 2019) and will be maintained and monitored for a 60-month period or until success standards are obtained.

# 6.4 Mitigation and Monitoring Recommendations for Sensitive Wildlife Species

Recommended measures to avoid, minimize, and/or mitigate significant project impacts to sensitive wildlife species are provided in this section.

Adherence to measure BIO-1 above is anticipated to avoid direct impacts to nesting birds (including coastal cactus wren, coastal California gnatcatcher, southern California rufouscrowned sparrow, and California horned lark) in the project impact area.

Compliance with the City's MHPA LUAG will reduce the potential for indirect impacts from edge-effects (e.g., habitat degradation) to sensitive wildlife species including Belding's orange-throated whiptail, Baja California coachwhip, San Diego black-tailed jackrabbit, northwestern San Diego pocket mouse, and San Diego desert woodrat.

Additional species-specific recommended measures to avoid, minimize, or mitigate for potentially significant direct and/or indirect impacts to western burrowing owl, coastal California gnatcatcher, least Bell's vireo, and coastal cactus wren are detailed below.

# 6.4.1 Mitigation and Monitoring Recommendations for Western Burrowing Owl

The following measures are recommended to mitigate for direct and indirect impacts to burrowing owl:

### BIO-6. Burrowing Owl Measures Prior to Permit or Notice to Proceed Issuance

- A. As this project has been determined to be BUOW occupied or to have BUOW occupation potential, the Applicant Department or Permit Holder shall submit evidence to the ADD of Entitlements verifying that a Biologist possessing qualifications pursuant "Staff Report on Burrowing Owl Mitigation, State of California Natural Resources Agency Department of Fish and Game. March 7, 2012 (hereafter referred as CDFG 2012, Staff Report), has been retained to implement a burrowing owl construction impact avoidance program.
- B. The qualified BUOW biologist (or their designated biological representative) shall attend the pre-construction meeting to inform construction personnel about the City's BUOW requirements and subsequent survey schedule.

### BIO-7. Burrowing Owl Measures Prior to Construction

A. The Applicant Department or Permit Holder and Qualified Biologist must ensure that initial pre-construction/take avoidance surveys of the project "site" are completed between 14 and 30 days before initial construction activities, including brushing, clearing, grubbing, or grading of the project site; regardless of the time of the year. "Site" means the project site and the area within a radius of 300 feet of the project site. The report shall be submitted and approved by the Wildlife Agencies and/or City MSCP staff prior to construction or BUOW eviction(s) and shall include maps of the project site and BUOW locations on aerial photos.

- B. The pre-construction survey shall follow the methods described in CDFG 2012, Staff Report -Appendix D (please note, in 2013, CDFG became California Department of Fish and Wildlife or CDFW).
- C. 24 hours prior to commencement of ground disturbing activities, the Qualified Biologist shall verify results of preconstruction/take avoidance surveys. Verification shall be provided to the City's Mitigation Monitoring and Coordination (MMC) and EPS Section. If results of the preconstruction surveys have changed and BUOW are present in areas not previously identified, immediate notification to the City and WA's shall be provided prior to ground disturbing activities.

### BIO-8. Burrowing Owl Measures During Construction

- A. Post Construction: Best Management Practices shall be employed as BUOWs are known to use open pipes, culverts, excavated holes, and other burrow-like structures at construction sites. Legally permitted active construction projects which are BUOW occupied and have followed all protocol in this mitigation section, or sites within 300 feet of occupied BUOW areas, should undertake measures to discourage BUOWs from recolonizing previously occupied areas or colonizing new portions of the site. Such measures include, but are not limited to, ensuring that the ends of all pipes and culverts are covered when they are not being worked on, and covering rubble piles, dirt piles, ditches, and berms.
- B. **On-going BUOW Detection** If BUOWs or active burrows are not detected during the pre-construction surveys, Section "A" below shall be followed. If BUOWs or burrows are detected during the pre-construction surveys, Section "B" shall be followed. NEITHER THE MSCP SUBAREA PLAN NOR THIS MITIGATION SECTION ALLOWS FOR ANY BUOWs TO BE INJURED OR KILLED OUTSIDE **OR** WITHIN THE MHPA; in addition, IMPACTS TO BUOWs WITHIN THE MHPA MUST BE AVOIDED.
  - 1. Post Survey Follow Up if Burrowing Owls and/or Signs of Active Natural or Artificial Burrows Are Not Detected During the Initial Pre-Construction Survey - Monitoring the site for new burrows is required using CDFW Staff Report 2012 Appendix D methods for the period following the initial pre-construction survey, until construction is scheduled to be complete and is complete (NOTE -Using a projected completion date (that is amended if needed) will allow development of a monitoring schedule).
    - a. If no active burrows are found but BUOWs are observed to occasionally (1-3 sightings) use the site for roosting or foraging, they should be allowed to do so with no changes in the construction or construction schedule.

- b. If no active burrows are found but BUOWs are observed during follow up monitoring to repeatedly (4 or more sightings) use the site for roosting or foraging, the City's Mitigation Monitoring and Coordination (MMC) Section and Environmental and Permitting Support Section (EPS) of Public Works shall be notified and any portion of the site where owls have been sites and that has not been graded or otherwise disturbed shall be avoided until further notice.
- c. If a BUOW begins using a burrow on the site at any time after the initial preconstruction survey, procedures described in Section B must be followed.
- d. Any actions other than these require the approval of the City and the Wildlife Agencies.
- C. Post Survey Follow Up if Burrowing Owls and/or Active Natural or Artificial Burrows are detected during the Initial Pre-Construction Survey - Monitoring the site for new burrows is required using Appendix D CDFG 2012, Staff Report for the period following the initial pre-construction survey, until construction is scheduled to be complete and is complete (NOTE - Using a projected completion date (that is amended if needed) will allow development of a monitoring schedule which adheres to the required number of surveys in the detection protocol).
  - 1. This section (B) applies only to sites (including biologically defined territory) wholly outside of the MHPA all direct and indirect impacts to BUOWs within the MHPA <u>SHALL</u> be avoided.
  - 2. If one or more BUOWs are using any burrows (including pipes, culverts, debris piles *etc.*) on or within 300 feet of the proposed construction area, the City's MMC and EPS Sections shall be contacted. The City's MMC Section shall contact the Wildlife Agencies regarding eviction/collapsing burrows and enlist appropriate City biologist for on-going coordination with the Wildlife Agencies and the qualified consulting BUOW biologist. No construction shall occur within 300 feet of an active burrow without written concurrence from the Wildlife Agencies. This distance may increase or decrease, depending on the burrow's location in relation to the site's topography, and other physical and biological characteristics.
    - a. **Outside the Breeding Season** If the BUOW is using a burrow on site outside the breeding season (i.e. September 1 – January 31), the BUOW may be evicted after the qualified BUOW biologist has determined via fiber optic camera or other appropriate device, that no eggs, young, or adults are in the burrow and written concurrence from the Wildlife Agencies for eviction is obtained prior to implementation.
    - b. **During Breeding Season** If a BUOW is using a burrow on-site during the breeding season (February 1–August 31), construction shall not occur within 300 feet of the burrow until the young have fledged and are no longer dependent on the burrow, at which time the BUOWs can be evicted. Eviction requires written concurrence from the Wildlife Agencies prior to implementation.

- 3. **Survey Reporting During Construction -** Details of construction surveys and evictions (if applicable) carried out shall be immediately (within 5 working days or sooner) reported to the City's MMC and EPS Section and the Wildlife Agencies and must be provided in writing (as by e-mail) and acknowledged to have been received by the required Agencies and DSD Staff member(s).
  - a. Details of the all surveys and actions undertaken on-site with respect to BUOWs (i.e. occupation, eviction, locations etc.) shall be reported to the City's MMC and EPS Section and the Wildlife Agencies within 21 days post-construction and prior to the release of any grading bonds. This report must include summaries off all previous reports for the site; and maps of the project site and BUOW locations on aerial photos.

# 6.4.2 Mitigation and Monitoring Recommendations for Northern Harrier

If active nests of the northern harrier are detected in the MHPA within 900-feet of the edge of construction during the pre-construction survey (see measure BIO-1), the following mitigation measure would be required to reduce the indirect impact from construction noise to less than significant.

**BIO-9.** If any active nests of the northern harrier are identified in the MHPA within 900-feet of construction, an impact avoidance buffer is required to be established until the young are independent of the nest. Construction activities are expected to result in noise levels exceeding 60 dB(A)  $L_{eq}$  within the adjacent MHPA lands. Prior to the commencement of any construction activities during the breeding season, areas restricted from such activities shall be staked or fenced under the supervision of a Qualified Biologist; <u>OR</u>

At least two weeks prior to the commencement of construction activities, under the direction of a Qualified Acoustician, noise attenuation measures (e.g., berms, walls) shall be implemented to ensure that noise levels resulting from construction activities will not exceed 60 dB(A)  $L_{eq}$  within the northern harrier 900-foot nest avoidance area. Concurrent with the commencement of construction activities and the construction of necessary attenuation facilities, noise monitoring\* shall be conducted at the edge of the occupied habitat area to ensure that noise levels do not exceed 60 dB(A)  $L_{eq}$ . If the noise attenuation techniques implemented are determined to be inadequate by the Qualified Acoustician or Biologist, then the associated construction activities shall cease until such time that adequate noise attenuation is achieved or until the end of the breeding season (August 16).

\*Construction noise monitoring shall continue to be monitored at least twice weekly on varying days, or more frequently depending on the construction activity, to verify that noise levels at the edge of occupied habitat are maintained below 60 dB(A)  $L_{eq}$  or to the ambient noise level if it already exceeds 60 dB(A)  $L_{eq}$ . If not, other measures shall be implemented in consultation with the biologist and the City Manager, as necessary, to reduce noise levels to below 60 dB(A)  $L_{eq}$  or to the ambient noise level if it already exceeds 60 dB(A)  $L_{eq}$ . Such measures may include, but are not limited to, limitations on the placement of construction equipment and the simultaneous use of equipment.

# 6.4.3 Mitigation and Monitoring Recommendations for Coastal California Gnatcatcher

If nesting coastal California gnatcatcher is detected in the MHPA within the 60 dB(A) noise contour (see Figure 9) during the pre-construction survey (see measure BIO-1), the following mitigation measure would be required to reduce the indirect impact from construction noise to less than significant.

**BIO-10.** Noise Restrictions for Coastal California Gnatcatcher – Between March 1 and August 15, no construction activities shall occur where construction activities would result in noise levels exceeding 60 dB(A) Leq at the edge of gnatcatcheroccupied MHPA habitat. Prior to the commencement of any construction activities during the breeding season, areas restricted from such activities shall be staked or fenced under the supervision of a Qualified Biologist; <u>OR</u>

> At least two weeks prior to the commencement of construction activities, under the direction of a Qualified Acoustician, noise attenuation measures (e.g., berms, walls) shall be implemented to ensure that noise levels resulting from construction activities will not exceed 60 dB(A)  $L_{eq}$  at the edge of MHPA-habitat occupied by coastal California gnatcatcher. Concurrent with the commencement of construction activities and the construction of necessary attenuation facilities, noise monitoring\* shall be conducted at the edge of the occupied habitat area to ensure that noise levels do not exceed 60 dB(A)  $L_{eq}$ . If the noise attenuation techniques implemented are determined to be inadequate by the Qualified Acoustician or Biologist, then the associated construction activities shall cease until such time that adequate noise attenuation is achieved or until the end of the breeding season (August 16).

> \*Construction noise monitoring shall continue to be monitored at least twice weekly on varying days, or more frequently depending on the construction activity, to verify that noise levels at the edge of occupied habitat are maintained below 60 dB(A)  $L_{eq}$  or to the ambient noise level if it already exceeds 60 dB(A)  $L_{eq}$ . If not, other measures shall be implemented in consultation with the biologist and the City Manager, as necessary, to reduce noise levels to below 60 dB(A)  $L_{eq}$  or to the ambient noise level if it already exceeds 60 dB(A)  $L_{eq}$  or to the ambient noise level if it already exceeds 60 dB(A)  $L_{eq}$  or to the ambient noise level if it already exceeds 60 dB(A)  $L_{eq}$  or to the ambient noise level if it already exceeds 60 dB(A)  $L_{eq}$ . Such measures may include, but are not limited to, limitations on the placement of construction equipment and the simultaneous use of equipment.

# 6.4.4 Mitigation and Monitoring Recommendations for Least Bell's Vireo

The following measures are recommended to avoid indirect impacts to least Bell's vireo:

### BIO-11. Noise Restrictions for Least Bell's Vireo

- A. Between March 15 and September 15, no construction activities shall occur within any portion of the site where construction activities would result in noise levels exceeding 60 dB(A) L<sub>eq</sub> (hourly noise equivalent of 60 A-weighted decibels [dB(A)] or less) at the edge of occupied least Bell's vireo habitat. Prior to the commencement of any construction activities during the breeding season, areas restricted from such activities shall be staked or fenced under the supervision of a Qualified Biologist; OR
- B. At least two weeks prior to the commencement of construct ion activities, under the direction of a Qualified Acoustician, noise attenuation measures (e.g., berms, walls) shall be implemented to ensure that noise levels resulting from construction activities will not exceed 60 dB(A) L<sub>eq</sub> at the edge of habitat occupied by least Bell's vireo. Concurrent with the commencement of construction activities and the construction of necessary attenuation facilities, noise monitoring\* shall be conducted at the edge of the occupied habitat area to ensure that noise levels do not exceed 60 dB(A) L<sub>eq</sub>. If the noise attenuation techniques implemented are determined to be inadequate by the Qualified Acoustician or Biologist, then the associated construction activities shall cease until such time that adequate noise attenuation is achieved or until the end of the breeding season (September 16).

\* Construction noise monitoring shall continue to be monitored at least twice weekly on varying days, or more frequently depending on the construction activity, to verify that noise levels at the edge of occupied habitat are maintained below 60 dB(A)  $L_{eq}$  or to the ambient noise level if it already exceeds 60 dB(A)  $L_{eq}$ . If not, other measures shall be implemented in consultation with the biologist and the City Manager, as necessary, to reduce noise levels to below 60 dB(A)  $L_{eq}$  or to the ambient noise level if it already exceeds 60 dB(A)  $L_{eq}$  or to the ambient noise level if it already the biologist and the City Manager, as necessary, to reduce noise levels to below 60 dB(A)  $L_{eq}$  or to the ambient noise level if it already exceeds 60 dB(A)  $L_{eq}$ . Such measures may include, but are not limited to, limitations on the placement of construction equipment and the simultaneous use of equipment.

# 6.4.5 Mitigation and Monitoring Recommendations for Coastal Cactus Wren

If nesting coastal cactus wren is detected within the project impact area during the preconstruction survey (see measure BIO-1), the following mitigation measure would be required to reduce the impact to less than significant.

**BIO-12.** Coastal Cactus Wren Habitat Restoration – Direct impacts to occupied habitat shall be mitigated at a ratio of 1:1. In accordance with the City's Biology Guidelines, restoration of impacted coastal cactus wren habitat shall include

salvage and transplantation of the following species if present: snake cholla, coast cholla, live-forevers (*Dudleya* spp.), San Diego barrel cactus, fish-hook cactus, coast prickly pear, chaparral prickly pear, chaparral candle (*Hesperoyucca whipplei*), and Mojave yucca (*Yucca schidigera*) to an on-site or off-site restoration site or a receiver site approved by the City.

The following mitigation measure is recommended to avoid indirect impacts to coastal cactus wren:

**BIO-13.** Noise Restrictions for Coastal Cactus Wren – Between February 15 and August 15, no construction activities shall occur within any portion of the site where construction activities would result in noise levels exceeding 60 dB(A)  $L_{eq}$  at the edge of occupied coastal cactus wren habitat. Prior to the commencement of any construction activities during the breeding season, areas restricted from such activities shall be staked or fenced under the supervision of a Qualified Biologist; <u>OR</u>

At least two weeks prior to the commencement of construct ion activities, under the direction of a Qualified Acoustician, noise attenuation measures (e.g., berms, walls) shall be implemented to ensure that noise levels resulting from construction activities will not exceed 60 dB(A)  $L_{eq}$  at the edge of habitat occupied by coastal cactus wren. Concurrent with the commencement of construction activities and the construction of necessary attenuation facilities, noise monitoring\* shall be conducted at the edge of the occupied habitat area to ensure that noise levels do not exceed 60 dB(A)  $L_{eq}$ . If the noise attenuation techniques implemented are determined to be inadequate by the Qualified Acoustician or Biologist, then the associated construction activities shall cease until such time that adequate noise attenuation is achieved or until the end of the breeding season (August 16).

\* Construction noise monitoring shall continue to be monitored at least twice weekly on varying days, or more frequently depending on the construction activity, to verify that noise levels at the edge of occupied habitat are maintained below 60 dB(A)  $L_{eq}$  or to the ambient noise level if it already exceeds 60 dB(A)  $L_{eq}$ . If not, other measures shall be implemented in consultation with the biologist and the City Manager, as necessary, to reduce noise levels to below 60 dB(A)  $L_{eq}$  or to the ambient noise level if it already exceeds 60 dB(A)  $L_{eq}$  or to the ambient noise level if it already exceeds 60 dB(A)  $L_{eq}$  or to the ambient noise level if it already exceeds 60 dB(A)  $L_{eq}$  or to the ambient noise level if it already exceeds 60 dB(A)  $L_{eq}$ . Such measures may include, but are not limited to, limitations on the placement of construction equipment and the simultaneous use of equipment.

# 6.4.6 Mitigation and Monitoring Recommendations for San Diego Fairy Shrimp

The following avoidance and minimization measures are recommended to avoid indirect construction-related and park operations-related impacts to San Diego fairy shrimp consistent with the City's VPHCP Section 5.2.1:

### BIO-14. San Diego Fairy Shrimp Measures Prior to Construction

A. Temporary fencing (with silt barriers) shall be installed along the limits of project impacts (including construction staging areas and access routes) to prevent impacts to San Diego fairy shrimp-occupied habitat and prevent the spread of silt from the construction zone into adjacent habitat. Fencing shall be installed in a manner that does not impact the habitat or watershed to be avoided. Final construction plans shall include photographs that show the fenced limits of impact and all areas of San Diego fairy shrimp habitat to be impacted or avoided. If work inadvertently occurs beyond the fenced or demarcated limits of impact, all work shall cease until the problem has been remedied to the satisfaction of the City. Temporary construction fencing shall be removed upon project completion.

### BIO-15. San Diego Fairy Shrimp Measures During Construction

- A. Impacts from fugitive dust that may occur during construction grading shall be avoided and minimized through watering and other appropriate measures.
- B. A qualified monitoring biologist that has been approved by the City shall be on-site during project construction activities to ensure compliance with all mitigation measures identified in the environmental document. The biologist shall be knowledgeable of vernal pool species biology and ecology. The biologist shall perform the following duties:
  - Oversee installation of and inspect the fencing and erosion control measures within or upslope of vernal pool restoration and/or preservation areas a minimum of once per week and daily during all rain events to ensure that any breaks in the fence or erosion control measures are repaired immediately.
  - Periodically monitor the work area to ensure that work activities do not generate excessive amounts of dust.
  - Train all contractors and construction personnel on the biological resources associated with this project and ensure that training is implemented by construction personnel. At a minimum, training shall include (1) the purpose for resource protection; (2) a description of the vernal pool species and their habitat(s); (3) the conservation measures that must be implemented during project construction to conserve the vernal pool species, including strictly limiting activities, and vehicles, equipment, and construction materials to the fenced project footprint to avoid sensitive resource areas in the field (i.e., avoided areas delineated on maps or on the project site by fencing); (4) environmentally responsible construction practices as outlined in measures C, D, and E, below; (5) the protocol to resolve conflicts that

may arise at any time during the construction process; and (6) the general provisions of the project's mitigation monitoring and reporting program, the need to adhere to the provisions of the ESA, and the penalties associated with violating the ESA.

- Halt work, if necessary, and confer with the City to ensure the proper implementation of species and habitat protection measures. The biologist shall report any violation to the City within 24 hours of its occurrence.
- Submit regular (e.g., weekly) letter reports to the City during project construction and a final report following completion of construction. The final report shall include as-built construction drawings with an overlay of habitat that was impacted and avoided, photographs of habitat areas that were avoided, and other relevant summary information documenting that authorized impacts were not exceeded and that general compliance with all conservation measures was achieved.
- C. The following conditions shall be implemented during project construction:
  - Employees shall strictly limit their activities, vehicles, equipment, and construction materials to the fenced project footprint.
  - The project site shall be kept as clean of debris as possible. All food-related trash items shall be enclosed in sealed containers and regularly removed from the site.
  - Disposal or temporary placement of excess fill, brush, or other debris shall be limited to areas within the fenced project footprint.
- D. All equipment maintenance, staging, and dispensing of fuel, oil, coolant, or any other such activities shall occur in designated areas within the fenced project impact limits. These designated areas shall be located in previously compacted and disturbed areas to the maximum extent practicable in such a manner as to prevent any runoff from entering the vernal pools or their watersheds, and shall be shown on the construction plans. Fueling of equipment shall take place within existing paved areas greater than 100 feet from the vernal pools or their watersheds. Contractor equipment shall be checked for leaks prior to operation and repaired as necessary. A spill kit for each piece of construction equipment shall be on-site and must be used in the event of a spill. "No fueling zones" shall be designated on construction plans.
- E. Grading activities immediately adjacent to vernal pools shall be timed to avoid wet weather to minimize potential impacts (e.g., siltation) to the vernal pools unless the area to be graded is at an elevation below the pools. To achieve this goal, grading adjacent to avoided pools shall comply with the following:
  - Grading shall occur only when the soil is dry to the touch both at the surface and 1 inch below. A visual check for color differences (i.e., darker soil indicating moisture) in the soil between the surface and 1 inch below indicates whether the soil is dry.
  - After a rain of greater than 0.2 inch, grading shall occur only after the soil surface has dried sufficiently as described above, and no sooner than 2 days (48 hours) after the rain event ends.

- To prevent erosion and siltation from storm water runoff due to unexpected rains, best management practices (i.e., silt fences) shall be implemented as needed during grading.
- If rain occurs during grading, work shall stop and resume only after soils are dry, as described above.
- Grading shall be done in a manner to prevent runoff from entering preserved vernal pools.
- If necessary, water spraying shall be conducted at a level sufficient to control fugitive dust but not to cause runoff into vernal pools.
- If mechanized grading is necessary, grading shall be performed in a manner to minimize soil compaction (i.e., use the smallest type of equipment needed to feasibly accomplish the work).
- F. Permanent protective fencing along any interface with developed areas and/or use other measures approved by the City to deter human and pet entrance into on- or off-site habitat shall be installed. Fencing shall be shown on the development plans and should have no gates (accept to allow access for maintenance and monitoring of the biological conservation easement areas) and be designed to prevent intrusion by pets. Signage for the biological conservation easement area shall be posted and maintained at conspicuous locations. The requirement for fencing and/or other preventative measures shall be included in the project's mitigation program.
- **BIO-16.** Post-construction San Diego Fairy Shrimp Monitoring The San Diego fairy shrimp population that occurs in the artificial ditch in the western portion of the project parcels shall be monitored on an annual basis for a minimum period of five years. A qualified biologist holding a valid USFWS Section 10(a)(1)(A) Recovery Permit shall conduct wet season surveys in accordance with the current USFWS Survey Guidelines for the Large Listed Branchiopods (dated November 13, 2017 at the time of preparation of this report) with the following amendment: once mature San Diego fairy shrimp have been detected in any one survey period, sampling for the species shall cease; site visits shall continue following the survey schedule identified in the guidelines only to collect hydrological data. Photo-points shall also be established to capture the occupied depression's inlet(s) and outlet(s). At a minimum, photographs will be taken annually at each photo-point.

# 6.5 Mitigation and Monitoring Recommendations for Jurisdictional Wetlands and Waters

No direct impacts are anticipated to occur to jurisdictional wetlands or waters. Therefore, no mitigation or resource agency permitting would be required.

# 7.0 References Cited

American Ornithologists' Union

2015 Checklist of North and Middle American Birds. 7th ed. of the Check-list of North American Birds and its supplements through the 56th, accessed 10/23/2015, http://checklist.aou.org/taxa/. July.

Atwood, Jonathan L. and David R. Bontrager

2001 California Gnatcatcher (*Polioptila californica*). The Birds of North America Online (A. Poole, Ed.). Ithaca: Cornell Lab of Ornithology. Accessed on November 12, 2013 at the Birds of North America Online Database: http://bna.birds.cornell.edu/bna/species/574.

Baker, R. J., Lisa C. Bradley, Robert D. Bradley, Jerry W. Dragoo, Mark D. Engstrom, Robert S. Hoffman, Cheri A. Jones, Fiona Reid, Dale W. Rice, and Clyde Jones

2003 Revised Checklist of North American Mammals North of Mexico. Occasional Papers, Museum of Texas Tech University No. 229. December.

Baldwin, B. G., D. Goldman, D. J. Keil, R. Patterson, T. J. Rosatti, and D. Wilken (Editors)

- 2012 The Jepson Manual: Vascular Plants of California. Second edition, thoroughly revised and expanded. University of California Press, Berkeley, Los Angeles, and London. January.
- Bleich, V. C., and S. A. Holl
  - 1982 Management of Chaparral Habitat for Mule Deer and Mountain Sheep in Southern California. In Proceedings of the Symposium on Dynamics and Management of Mediterranean-type Ecosystems, technical coordinators C. E. Conrad and W. C. Oechel, pp. 247-254. June 22-26, 1981, San Diego, CA. General Technical Report PSW-58. Pacific Southwest Forest and Range Experiment Station, Forest Service, U.S. Department of Agriculture, Berkeley.

Bond, Suzanne I.

1977 An Annotated List of the Mammals of San Diego County, California. San Diego Society of Natural History Transactions 18(14):229-248.

### Bostic, D.L.

1966 Food and Feeding Behavior of the Lizard, Cnemidophorus hyperythrus beldingi. Southwest Naturalist 11: 275-289.

Brenzel, K. N.

2001 Sunset Western Garden Book. Sunset Publishing. Menlo Park, California.

Brown, B. T.

1993 Bell's Vireo. *In* The Birds of North America, No. 36 (A. Poole, P. Stettenheim, and F. Gill, Eds.). Philadelphia: The Academy of Natural Sciences; Washington, DC: The American Ornithologists' Union.

Brylski, P.

1983 California Habitat Relationships System, California Department of Fish and Game, California Interagency Wildlife Task Group. Available from www.dfg.ca.gov/whdab/html/M094.html (copyright 2003).

### Busby Biological Services (BBS)

2017 2017 Burrowing Owl Habitat Assessment Summary Report for the Beyer Park Development Project, City of San Diego, California. April 24.

### BWE

2018a Preliminary Drainage Study for Beyer Park, San Diego, CA 92173. August.

2018b Priority Development Project (PDP) Storm Water Quality Management Plan (SWQMP), Beyer Park. Prepared for Schmidt Design Group, Inc. August 21.

### California, State of

1991 Fish and Game Code of California.

### California Department of Fish and Wildlife (CDFW)

- 2012 Staff Report on Burrowing Owl Mitigation. State of California. Natural Resources Agency, Department of Fish and Game. March 7.
- 2017a Natural Diversity Data Base. Nongame-Heritage Program, California Department of Fish and Wildlife, Sacramento. Accessed March. RareFind Version 5.2.14.
- 2017b Special Vascular Plants, Bryophytes, and Lichens List. Quarterly Publication. Natural Diversity Database. October.
- 2017c State and Federally Listed Endangered, Threatened, and Rare Plants of California. Natural Diversity Database. October.
- 2017d Special Animals List. Periodic Publication. 65 pp. Natural Diversity Database. October.
- 2017e State & Federally Listed Endangered & Threatened Animals of California. Natural Diversity Database. October.

### California Native Plant Society (CNPS)

2017 Inventory of Rare and Endangered Plants of California (online edition, v8-02). Sacramento, CA. Accessed December 2017. Available at http://www.rareplants.cnps.org

### Coastal Cactus Wren Network

2012 San Diego County Coastal Cactus Wren Volunteer Training Manual.

Collins, Paul W.

1999 Rufous-crowned Sparrow (*Aimophila ruficeps*). The Birds of North America Online (A. Poole, Ed.). Ithaca: Cornell Lab of Ornithology. Accessed on November 11, 2013 at the Birds of North America Online Database: http://bna.birds.cornell.edu/bna/species/472.

Consortium of California Herbaria

2018 Data provided by the participants of the Consortium of California Herbaria (ucjeps.berkeley.edu/consortium/). Accessed January and August 2018.

Crother, B. I., J. Boundy, J. A. Campbell, K. De Quieroz, D. Frost, D. M. Green, R. Highton, J. B. Iverson, R. W. McDiarmid, P. A. Meylan, T. W. Reeder, M. E. Seidel, S. G. Tilley, D. B. Wake, F. T. Burbrink, F. Kraus, J. R. Mendelson III, and R. A. Pyron

2012 Scientific and Standard English Names of Amphibians and Reptiles of North America North of Mexico, with comments regarding confidence in our understanding. Seventh edition. Society for the Study of Amphibian and Reptiles. Herpetological Circular No. 39. August.

Dechant, J. A., M. L. Sondreal, D. H. Johnson, L. D. Igl, C. M. Goldade, M. P. Nenneman, and B. R. Euliss

2003 Effects of Management Practices on Grassland Birds: Northern Harrier. Northern Prairie Wildlife Research Center, Jamestown, ND. 15 pages. Northern Prairie Wildlife Research Center Online. http://www.npwrc.usgs.gov/resource/literatr/ grasbird/noha/noha.htm (Version 12AUG2004).

Eriksen, C., and D. Belk

1999 Fairy Shrimps of California's Puddles, Pools, and Playas. Mad River Press, Eureka, CA.

Evans, Arthur V.

2008 Field Guide to Insects and Spiders of North America. Sterling Publishing Company, New York.

Faulkner David K. and Michael W. Klein

2012 Sensitive Butterflies of San Diego County. San Diego's Sensitive Butterflies – A Workshop Focusing on Nine Local Species. December.

Fisher, Robert N. and Case, Ted J.

1997 A Field Guide to the Reptiles and Amphibians of Coastal Southern California. University of California San Diego. Department of Biology.

Franzreb, K. B.

1989 Ecology and Conservation of the Endangered Least Bell's Vireo. U.S. Department of the Interior, Fish and Wildlife Service. Washington D.C. Biological Report 89(1). GEPermit

- 2019 Noise Technical Report Beyer Community Park San Diego, California. Prepared for the City of San Diego, Public Works Department. April.
- Google Earth Pro V 7.3.2.5487
  - 2018 32.556218, -117.035895, elevation 0 meters. DigitalGlobe 2018. U.S. Geological Survey. USDA Farm Service Agency. Google 2018, INEGI 2018. Imagery Dates between 1/26/2000 and 3/22/2016. Viewed between September 2017 and July 2018.

Hall, E. Raymond

1981 The Mammals of North America. 2nd ed. 2 vols. John Wiley & Sons, New York.

- Hamilton, Robert A., Glenn A. Proudfoot, Dawn A. Sherry, and Steve Johnson
  - 2011 Cactus Wren (*Campylorhynchus brunneicapillus*). The Birds of North America Online (A. Poole, Ed.). Ithaca: Cornell Lab of Ornithology. Accessed on November 12, 2013 at the Birds of North America Online Database: http://bna.birds.cornell.edu/bna/species/558.

Harvey, Michael J., J. Scott Altenbach, and Troy L. Best,

- 2011 Bats of the united States and Canada. The Johns Hopkins University Press. Baltimore, MD.
- Haug, E. A., B. A. Millsap, and M. S. Martell
  - 1993 Burrowing Owl. The Birds of North America, No. 61. Edited by A. Poole and F. Gill.
- Holland, Robert F.
  - 1986 Preliminary Descriptions of the Terrestrial Natural Communities of California. Nongame Heritage Program, California Department of Fish and Game. October.

Jennings, M. R. and M. P. Hayes.

1994 Amphibian and Reptile Species of Special Concern in California. Final report submitted to the California Department of Fish and Game, Inland Fisheries Division, Rancho Cordova, CA. Contract number 8023.

### Lemm, J.M.

2006 Field guide to amphibians and reptiles of the San Diego Region. University of California Press.

Lincher, Jeffrey L. and Peter H. Bloom

- 2007 The Status of the Burrowing Owl in San Diego County, California. The Institute of Bird Populations, Proceedings of the California Burrowing Owl Symposium.
- Lowther, P. E., C. Celada, N. K. Klein, C. C. Rimmer, and D. A. Spector
- 1999 Yellow Warbler (*Dendroica petechia*). In The Birds of North America, no. 454, edited by A. Poole and F. Gill. The Birds of North America, Inc., Philadelphia.

MacWhirter, Bruce and Keith L. Bildstein

- 1996 Northern Harrier (*Circus cyaneus*), Birds of North America, no. 210, edited by A. Poole. The Birds of North America, Inc., Philadelphia.
- McGurty, B. M.
  - 1980 Preliminary Review of the Status of the San Diego Horned Lizard, *Phrynosoma* coronatum blainvillei, and the Orange-throated Whiptail, *Cnemidophorus hyperythrus beldingi*. Report for the California Department of Fish and Game, Inland Fisheries Division, Rancho Cordova, California, under Contract.

Munz, P. A.

- 1974 A Flora of Southern California. University of California Press, Berkeley.
- Natural Resource Conservation Service (NRCS)
  - 2015 Hydric Soils of California. Revised December 15.

### National Weather Service (NWS)

- 2017 Local Climate Data Obtained from: http://w2.weather.gov/climate/xmacis. php?wfo=sgx. Accessed January 26, 2017.
- Oberbauer, T., J. Buegge, and M. Kelly
  - 2008 Draft Vegetation Communities of San Diego County Based on "Preliminary Descriptions of the Terrestrial Natural Communities of California" prepared by Robert F. Holland, Ph.D. for State of California, The Resources Agency, Department of Fish and Game. March.

#### Rea, Amadeo M. and Kenneth L. Weaver

- 1990 The Taxonomy, Distribution, and Status of Coastal California Cactus Wrens. Western Birds vol. 21 #3, 81-126.
- Rebman, J. P., and M. G. Simpson
- 2014 Checklist of the Vascular Plants of San Diego County, 5<sup>th</sup> edition. San Diego Natural History Museum.
- **RECON Environmental, Inc. (RECON)** 
  - 2001 Biological Technical Report for the Beyer Hills Project. Prepared for Dr. Gerald Handler. October 8.
  - 2005 Year 5 Annual Report for Dennery Canyon Vernal Pool, Coastal Sage Scrub, and Mule Fat Scrub Restoration and Preservation Plan. Prepared for Hewitt & O'Neil. RECON 2512X. September 7.
  - 2017a Post-survey Report for 2016-2017 Wet Season Fairy Shrimp Surveys for the Beyer Park Development Project, San Diego, California. RECON Number 8359. June 7.
  - 2017b Results of the 2017 Dry Season Fairy Shrimp Survey for the Beyer Park Development Project in the City of San Diego, California. RECON Number 8359. October 25.

- 2017c Results of the 2017 Quino Checkerspot Butterfly Presence/Absence Survey for the Beyer Park Development Project. RECON Number 8359. July 17.
- 2017d Results of the 2017 Coastal California Gnatcatcher Presence/Absence Survey for the Beyer Park Development Project. RECON Number 8359. August 3.
- 2017e Results of the 2017 Least Bell's Vireo Presence/Absence Survey for the Beyer Park Development Project. RECON Number 8359. September 15.
- 2017f Results of the 2017 Burrowing Owl Breeding Season Surveys for the Beyer Park Development Project. RECON Number 8359. September 13.
- 2017g Jurisdictional Waters/Wetland Delineation Report for the Beyer Park Development Project, San Diego, California. RECON Number 8359. March 20.
- 2019 Enhancement and Restoration of Maritime Succulent Scrub as Habitat for Western Burrowing Owl and Beach Goldenaster for the Beyer Park Development Project, San Diego, California. October 11.

#### Reiser, C. H.

2001 Rare Plants of San Diego County. Aquafir Press, Imperial Beach, CA.

- Rosenfield, R.N. and J. Bielefeldt
  - 1993 Cooper's Hawk (*Accipiter cooperii*). In The Birds of North America, no. 75, edited by A. Poole and F. Gill. The Birds of North America, Inc., Philadelphia.

#### San Diego Association of Governments (SANDAG)

1995 Soil Series GIS Data. Data digitized from USDA-1973. Soil Survey, San Diego area. Obtained from http://www.sandag.org/resources/maps\_and\_gis/gis\_ downloads/senlu.asp.

#### San Diego, City of (City)

- 2002 City of San Diego Guidelines for Conducting Biology Surveys. October 1998. Revised July.
- 2009 San Diego Municipal Code. Land Development Code. Landscape Standards. Adopted November 19, 1997. Revised November 27.
- 2011 California Environmental Quality Act Significance Determination Thresholds. Prepared by the City of San Diego Development Services, Land Development Review Division. January.
- 2012 San Diego Municipal Code. Land Development Manual. Biology Guidelines. Adopted September 28, 1999. Amended April.
- 2017 Final City of San Diego Vernal Pool Habitat Conservation Plan. October.

San Diego, County of

1998 Final Multiple Species Conservation Program Plan. August.

2017 SanBIOS points. SanGIS Data Warehouse. San Diego Geographic Information Source – JPA. Modified from the Biological Observation Database. Department of Planning and Land Use. Accessed May. Available at http://www.sangis.org/ download/index.html.

### San Diego Natural History Museum (SDNHM)

- 2002 Butterflies of San Diego County, prepared by Michael Klein. Revised September 2002. http://www.sdnhm.org/science/entomology/projects/checklist-of-butterflies-of-san-diego-county/.
- 2017 Amphibian and Reptile Atlas of Peninsular California. Accessed at http://herpatlas.sdnhm.org/.
- 2018 San Diego County Plant Atlas. SDNHM Department of Botany. Accessed at http://www.sdplantatlas.org/ in August.
- Shuford, W. D. and T. Gardali, editors
  - 2008 California Bird Species of Special Concern: A ranked assessment of species, subspecies, and distinct populations of birds of immediate conservation concern in California. Studies of Western Birds 1. Western Field Ornithologists, Camarillo, California, and California Department of Fish and Game, Sacramento.
- Solek, C. and L. Szijj
  - 2004 Cactus Wren (*Campylorhynchus brunneicapillus*). In The Coastal Scrub and Chaparral Bird Conservation Plan: A Strategy for Protecting and Managing Coastal Scrub and Chaparral Habitats and Associated Birds in California. California Partners in Flight. Accessed on September 24, 2013 at http://www.prbo.org/calpif/htmldocs/scrub.html.

#### Stebbins, R. C.

2003 A Field Guide to Western Reptiles and Amphibians. 3rd ed. Houghton Mifflin, Boston, Massachusetts.

### Steenhof, Karen

2013 Prairie Falcon (*Falco mexicanus*), version 2.0. In The Birds of North America (P. G. Rodewald, editor). Cornell Lab of Ornithology, Ithaca, New York, USA. Accessed on January 22, 2018 at the Birds of North America Online: https://doi.org/10.2173/bna.346.

### Tierra Environmental Services

2007 Biological Constraints Analysis for the Beyer Athletic Field Proposed Project Area. January 24. Tremor, S., D. Stokes, W. Spencer, J. Diffendorfer, H. Thomas, S. Chivers, P. Unitt (Editors)

- 2017 San Diego County Mammal Atlas. San Diego Natural History Museum, San Diego, California. August.
- U.S. Army Corps of Engineers (ACOE)
  - 1987 Corps of Engineers Wetlands Delineation Manual. Technical Report Y-87-1, Department of the Army. January.
  - 2008 Regional Supplement to the Corps of Engineers Wetland Delineation Manual: Arid West Region. Prepared by U.S. Army Engineer Research and Development Center. December.
- U.S. Department of Agriculture
  - 2013 Plants Database. Accessed from http://plants.usda.gov.
  - 2017 Official Soil Series Descriptions. Soil Survey Staff, Natural Resources Conservation Service. Available at: http://soils.usda.gov/technical/classification/ osd/index.html. Accessed March.
- U.S. Department of the Interior
  - 2017 Memorandum M-37050. "The Migratory Bird Treaty Act Does Not Prohibit Incidental Take". December 22.
- U.S. Fish and Wildlife Service (USFWS)
  - 1997a Coastal California Gnatcatcher (*Polioptila californica californica*) Presence/Absence Survey Protocol. July 28.
  - 1997b Endangered and Threatened Wildlife and Plants; Determination of Endangered Status for the San Diego Fairy Shrimp. Federal Register 62(22):4925-4939, February 3.
  - 1997c Endangered and Threatened Wildlife and Plants; Determination of Endangered Status for the Laguna Mountains Skipper and Quino Checkerspot Butterfly. Federal Register 62(11):2313-2322, January 16.
  - 1998 Draft Recovery Plan for Least Bell's Vireo. U.S. Fish and Wildlife Service, Portland, OR. 139pp.
  - 2001 Least Bell's Vireo Survey Guidelines. January 19.
  - 2003 Recovery Plan for the Quino Checkerspot Butterfly (*Euphydryas editha quino*). Portland, Oregon.
  - 2009 Spotlight Species Action Plan for Least Bell's vireo (Vireo bellii pusillus) (2010-2014). September.
  - 2010 Coastal California gnatcatcher (*Polioptila californica californica*) 5-year Review: Summary and Evaluation U.S. Fish and Wildlife Service. September.

- 2014 Quino Checkerspot Butterfly Survey Guidelines. December 15.
- 2015 Survey Guidelines for the Listed Large Branchiopods. May 31.
- 2017 All Species Occurrences Database. Accessed at https://www.fws.gov/carlsbad/GIS/CFWOGIS.html.
- U.S. Geological Survey (USGS)

1996 Imperial Beach Quadrangle 7.5-Minute Topographic Map.

Unitt, P. A.

2004 San Diego County Bird Atlas. San Diego Natural History Museum, Ibis Publishing Company. San Diego, California. October.

University of California

2017 Jepson eFlora. The Regents of the University of California. Available at http://ucjeps.berkeley.edu/eflora/. Accessed December 2017.

Western Bat Working Group

2017 Species accounts from http://wbwg.org/western-bat-species/. Accessed December 14.

Zeiner, D. C., W. F. Laudenslayer, Jr., K. E. Mayer, and M. White

- 1988 Coachwhip (*Masticophis flagellum*). California's Wildlife. Vol. I. California Department of Fish and Game, Sacramento, California.
  - 1988-1990 Horned lark (*Eremophila alpestris*). California's Wildlife. Vol. I-III. California Department of Fish and Game, Sacramento, California.

1988 - 1990

(2005) Yellow Warbler (Dendroica petechia). California's Wildlife. Vol. I-III. California Department of Fish and Game, Sacramento, California. First published 1988-1990. Updated by California Wildlife Habitat Relationships Program Staff, August 2005.

# ATTACHMENTS

# ATTACHMENT 1

Plant Species Observed

	chment 1 cies Observed		
Scientific Name	Common Name	Vegetation Communities	Origin
LYC	COPODS		
SELAGINELLACEAE	SPIKE-MOSS FAMILY		
Selaginella cinerascens A.A. Eaton	ashy spike-moss	MSS	Ν
ANGIOSPERMS: MA	GNOLIIDS-PIPERALES		
SAURURACEAE	LIZARD'S TAIL FAMILY		
Anemopsis californica (Nutt.) Hook. & Arn.	yerba mansa	MFS	Ν
ANGIOSPER	MS: MONOCOTS		
AGAVACEAE	AGAVE FAMILY		
Agave americana L.	American century plant	DCSS	Ι
Chlorogalum parviflorum S. Watson	small-flower soap-plant, amole	MSS	Ν
Hesperoyucca [=Yucca] whipplei (Torr.) Trel.	chaparral candle	MSS	N
Yucca schidigera Ortgies	Mojave yucca	DL	N
ALLIACEAE	<b>ONION FAMILY</b>		
Allium sp.	onion, garlic	MSS	Ν
ARECACEAE	PALM FAMILY		
Phoenix canariensis Chabaud	Canary Island palm	DEV	Ι
Washingtonia robusta H. Wendl.	Mexican fan palm	DEV	Ι
IRIDACEAE	IRIS FAMILY		
Sisyrinchium bellum S. Watson	western blue-eyed grass	MSS	Ν
LILIACEAE	LILY FAMILY		
Calochortus splendens Benth.	splendid mariposa lily	MSS	N
POACEAE (GRAMINEAE)	GRASS FAMILY		
Avena barbata Pott ex Link	slender wild oat	MSS	Ι
Brachypodium distachyon (L.) P. Beauv.	purple falsebrome	DL, MSS	Ι
Bromus diandrus Roth	ripgut grass	DL	Ι
Bromus madritensis L. ssp. rubens (L.) Husn.	red brome	DL, MSS	Ι
Festuca [=Vulpia] myuros L.	rattail sixweeks grass	MSS	Ι
Festuca perennis (L.) Columbus & J.P. Sm. [=Lolium multiflorum	rye grass	DL	Ι
and Lolium perenne]			

	hment 1 ies Observed		
Scientific Name	Common Name	Vegetation Communities	Origin
Hordeum murinum L.	wall barley	DL	I
Lamarckia aurea (L.) Moench	golden-top	DL	I
Muhlenbergia microsperma (DC.) Kunth	littleseed muhly	MSS	N I
Pennisetum setaceum (Forssk.) Chiov.	crimson fountain grass	MSS	I
Schismus barbatus (L.) Thell.	Mediterranean schismus	MSS	I
Stipa [=Nassella] lepida Hitchc.	foothill needle grass	MSS	N N
Stipa [=Nassella] pulchra Hitchc.	purple needle grass	MSS	N
		MOD	11
THEMIDACEAE	BRODIAEA FAMILY	MSS	NT
Bloomeria crocea (Torr.) Coville	common goldenstar		N N
Dichelostemma capitatum (Benth.) Alph. Wood	blue dicks	CSS, DMSS, MSS	N
ANGIOSPE	RMS: DICOTS		
Adoxaceae	Adoxa Family		
Sambucus nigra L. ssp. caerulea (Raf.) Bolli [=Sambucus mexicana]	blue elderberry	MFS	N
AIZOACEAE	FIG-MARIGOLD FAMILY		
Mesembryanthemum crystallinum L.	crystalline iceplant	DL	Ι
Mesembryanthemum nodiflorum L.	slender-leaved iceplant	DL	Ι
Tetragonia tetragonioides (Pall.) Kuntze	New Zealand spinach	MFS	Ι
ANACARDIACEAE	SUMAC OR CASHEW FAMILY		
Malosma laurina Nutt. ex Abrams	laurel sumac	MSS	N
Rhus integrifolia (Nutt.) Benth. & Hook. f. ex Rothr.	lemonade berry	MSS, DL	N
Schinus molle L.	Peruvian pepper tree	DL	Ι
APIACEAE (UMBELLIFERAE)	CARROT FAMILY		
Apiastrum angustifolium Nutt.	mock-parsley	MSS	N
Bowlesia incana Ruiz & Pav.	American bowlesia	MFS	N
Daucus pusillus Michx.	rattlesnake weed	MSS	N
Foeniculum vulgare Mill.	fennel	DL	Ι
ASTERACEAE	SUNFLOWER FAMILY		
Amblyopappus pusillus Hook. & Arn.	pineapple weed	MSS, DL	N
Ambrosia chenopodiifolia (Benth.) Payne	San Diego bur-sage	DCSS, MSS, DL	N
Ambrosia confertiflora DC.	weak-leaf bur-sage	MFS	N
Artemisia californica Less.	California sagebrush	MSS, DL, MFS	N
Baccharis salicifolia (Ruiz & Pav.) Pers. ssp. salicifolia	mule fat, seep-willow	DCSS, MFS	N

	chment 1		
Plant Spec	cies Observed	Vegetation	
Scientific Name	Common Name	Communities	Origin
Baccharis sarothroides A. Gray	broom baccharis	DCSS, MSS,	N
Ducchuris survini viues A. dray	broom baccharis	MFS	IN
Bahiopsis [=Viguiera] laciniata (A. Gray) E.E. Schilling & Panero	San Diego viguiera, San Diego County	MSS, DMSS,	N
Demopsis [ Viguera] actinidata (n. Gray) L.L. benning & Fanero	viguiera	DCSS, DL	11
Centaurea melitensis L.	tocalote, Maltese star-thistle	DL, MSS	Ι
Chaenactis artemisiifolia (Harv. & A. Gray) A. Gray	white pincushion	DCSS	N
Corethrogyne filaginifolia [= all previously known Lessingia	California-aster	DL	N
<i>filaginifolia</i> varieties in California] (Hook. & Arn.) Nutt.			
Deinandra [=Hemizonia] conjugens (D.D. Keck) B.G. Baldwin	Otay tarplant	DMSS, MSS, DL	N
Deinandra [=Hemizonia] fasciculata (DC.) Greene	fascicled tarweed	DMSS, MSS	N
Encelia californica Nutt.	California encelia	MSS	N
Eriophyllum confertiflorum (DC.) A. Gray var. confertiflorum	long-stem golden-yarrow	CSS, MSS	N
Glebionis coronaria (L.) Spach [=Chrysanthemum coronarium]	garland, crown daisy	DL, MSS, MFS	Ι
Hazardia squarrosa (Hook. & Arn.) Greene	saw-toothed goldenbush	CSS	N
Helminthotheca [=Picris] echioides (L.) Holub	bristly ox-tongue	DL	Ι
Heterotheca grandiflora Nutt.	telegraph weed	MSS	N
Heterotheca [=Chrysopsis] sessiliflora (Nutt.) Shinners	beach, false goldenaster	DCSS	N
ssp. sessiliflora			
Hypochaeris glabra L.	smooth cat's-ear	MSS	Ι
Isocoma menziesii (Hook. & Arn.) G.L. Nesom	coastal goldenbush	MSS, DCSS	N
Lactuca serriola L.	prickly lettuce	DL	Ι
Lasthenia gracilis (DC.) Greene [L. californica Lindley, misapplied	common goldfields	MSS	Ν
in San Diego County]			
Logfia [=Filago] gallica (L.) Coss. & Germ.	daggerleaf cottonrose	CSS, DCSS, MSS	Ι
Microseris douglasii (DC.) Sch. Bip. var. platycarpha (A. Gray)	small-flowered microseris	DMSS	Ν
K.L. Chambers			
Oncosiphon piluliferum (L. f.) Källersjö	stinknet, globe chamomile	MSS, DL	Ι
Pseudognaphalium beneolens [=Gnaphalium canescens	fragrant everlasting	MSS, DMSS, DL	Ν
ssp. beneolens] (Davidson) Anderb.			
Pseudognaphalium biolettii Anderb. [=Gnaphalium bicolor]	bicolor cudweed	DCSS, DL	Ν
Pseudognaphalium [=Gnaphalium] californicum (DC.) Anderb.	California everlasting, green everlasting	MSS	Ν
Pseudognaphalium canescens [=Gnaphalium canescens ssp. canescens] (DC.) Anderb.	everlasting cudweed	MSS	N

Attachment 1 Plant Species Observed			
		Vegetation	
Scientific Name	Common Name	Communities	Origin
Pseudognaphalium [=Gnaphalium] luteoalbum (L.) Hilliard & B.L. Burtt	everlasting cudweed	MSS, DL	Ι
Pseudognaphalium microcephalum [=Gnaphalium canescens ssp. microcephalum] (Nutt.) Anderb.	white everlasting	MSS	N
Sonchus asper (L.) Hill ssp. asper	prickly sow thistle	DL, MFS	Ι
Sonchus oleraceus L.	common sow thistle	DL	Ι
Stephanomeria sp.	wreath-plant	MSS	N
Uropappus lindleyi (DC.) Nutt.	silver puffs	MSS	N
BORAGINACEAE	BORAGE FAMILY		
Amsinckia intermedia Fisch. & C. A. Mey.	common fiddleneck	MSS	N
Amsinckia menziesii (Lehm.) A. Nelson & J.F. Macbr.	common fiddleneck, small-flowered fiddleneck, rancher's fireweed	MSS	N
Cryptantha sp.	cryptantha	MFS, CSS, MSS, DL	N
Emmenanthe penduliflora Benth.	whispering bells	CSS	N
<i>Eucrypta chrysanthemifolia</i> (Benth.) Greene	eucrypta	MFS	N
Harpagonella palmeri A. Gray	Palmer's grapplinghook	DMSS, MSS	N
Heliotropium curassavicum L. var. oculatum (A. Heller) I. M. Johnst. ex Tidestr.	seaside heliotrope, alkali heliotrope	MFS	N
Nemophila menziesii Hook. & Arn. var. menziesii	Menzies' baby blue-eyes	MSS	N
Pectocarya sp.	pectocarya	MSS	N
Phacelia cicutaria Greene var. hispida (A. Gray) J.T. Howell	caterpillar phacelia	MSS	Ν
Phacelia grandiflora (Benth.) A. Gray	giant-flowered phacelia	MSS	N
BRASSICACEAE (CRUCIFERAE)	MUSTARD FAMILY		
Brassica nigra (L.) W.D.J. Koch	black mustard	MSS, DL, MFS	Ι
Brassica tournefortii Gouan	Sahara mustard	MSS	Ι
Hirschfeldia incana (L.) LagrFossat	short-pod mustard	DCSS, DMSS, DL	Ι
Lepidium nitidum Nutt.	shining peppergrass	DMSS, DL, MSS	N
Sisymbrium irio L.	London rocket	DL	Ι
CACTACEAE	CACTUS FAMILY		
Cylindropuntia californica (Torr. & A. Gray) F.M. Knuth var. californica	snake cholla	MSS, DL	N
Cylindropuntia [=Opuntia] prolifera (Engelm.) F.M. Knuth	coast cholla	MSS	N

Attachment 1 Plant Species Observed			
		Vegetation	
Scientific Name	Common Name	Communities	Origin
Ferocactus viridescens (Torr. & A. Gray) Britton & Rose	San Diego barrel cactus, coast barrel cactus	MSS, DMSS	N
Mammillaria dioica K. Brandegee	fish-hook cactus	MSS, DMSS	N
Opuntia littoralis (Engelm.) Cockerell.	coast prickly-pear, shore cactus	MSS	N
CARYOPHYLLACEAE	PINK FAMILY		
Cerastium glomeratum Thuill.	sticky mouse-ear chickweed	MSS	Ι
Silene gallica L.	small-flower catchfly, windmill pink	DCSS, DL	Ι
CHENOPODIACEAE	GOOSEFOOT FAMILY		
Atriplex canescens (Pursh) Nutt.	four-wing saltbush, shad-scale	MFS	N
Atriplex pacifica A. Nelson	south coast saltscale, south coast saltbush	MSS	N
Chenopodium murale L.	nettle-leaf goosefoot	DL	Ι
Salsola tragus L.	Russian thistle, tumbleweed	DL, MSS	Ι
CLEOMACEAE	Spiderflower Family		
Peritoma [=Isomeris] arborea (Nutt.) H. H. Iltis	bladderpod	MSS, MFS	N
Convolvulaceae	MORNING-GLORY FAMILY		
Calystegia macrostegia (Greene) Brummitt	morning-glory	MSS	N
CRASSULACEAE	STONECROP FAMILY		
Crassula connata (Ruiz & Pav.) A. Berger	pygmy-weed	MSS, DL	N
Crassula ovata (Mill.) Druce	jade plant	DCSS	Ι
Dudleya pulverulenta (Nutt.) Britton & Rose	chalk lettuce, chalk dudleya	MSS	N
CUCURBITACEAE	Gourd Family		
Marah macrocarpa (Greene) Greene	wild cucumber	MFS, MSS	N
EUPHORBIACEAE	Spurge Family		
Euphorbia misera Benth.	cliff spurge	MSS	N
Euphorbia peplus L.	petty spurge	MSS	Ι
Ricinus communis L.	castor bean	DCSS, DL, MFS	Ι
FABACEAE (LEGUMINOSAE)	LEGUME FAMILY		
Acacia sp.	acacia	MSS	Ι
Acmispon glaber (Vogel) Brouillet [=Lotus scoparius]	deerweed, California broom	MSS, CSS	N
Acmispon maritimus (Torr. & A. Gray) D.D. Sokoloff var. maritimus [=Lotus salsuginosus var. salsuginosus]	alkali lotus	MSS	N

	hment 1 cies Observed		
Scientific Name	Common Name	Vegetation Communities	Origin
Acmispon micranthus (Torr. & A. Gray) Brouillet [=Lotus hamatus]	grab lotus	MSS	N
Acmispon strigosus (Nutt.) Brouillet [=Lotus strigosus]	bishop's lotus, strigose lotus	MSS	N
Astragalus trichopodus (Nutt.) A. Gray var. lonchus (M.E. Jones) Barneby	ocean locoweed	MSS, DL	Ν
Lupinus hirsutissimus Benth.	stinging lupine	MSS	N
Lupinus succulentus Douglas ex K. Koch	arroyo lupine	MSS	Ν
Lupinus truncatus Nutt.	collar lupine	DCSS	Ν
Medicago polymorpha L.	California burclover	DL	Ι
Melilotus sp.	sweetclover	MSS	Ι
Melilotus indicus (L.) All.	sourclover	DL	Ι
GERANIACEAE	GERANIUM FAMILY		
Erodium botrys (Cav.) Bertol.	long-beak filaree	DL, DCSS	Ι
Erodium cicutarium (L.) L'Hér. ex Aiton	redstem filaree	MSS	Ι
LAMIACEAE	MINT FAMILY		
Marrubium vulgare L.	horehound	DL, MFS	Ι
Salvia columbariae Benth.	chia	MSS	N
MALVACEAE	MALLOW FAMILY		
Malva parviflora L.	cheeseweed, little mallow	DL	Ι
Montiaceae	Montia Family		
Calandrinia menziesii [replaced C. ciliata] (Hook.) Torr. & A. Gray	red maids	MSS	N
Cistanthe maritima [=Calandrinia maritima] (Nutt.) Hershk.	seaside cistanthe, seaside calandrinia	MSS	Ν
Claytonia perfoliata Donn ex Willd.	miner's lettuce	MSS	N
Myrsinaceae	Myrsine Family		
Lysimachia [=Anagallis] arvensis (L.) U. Manns & Anderb.	scarlet pimpernel	MSS, MFS	Ι
NYCTAGINACEAE	FOUR O'CLOCK FAMILY		
Mirabilis laevis [=Mirabilis californica] (Benth.) Curran var. crassifolia (Choisy) Spellenb.	wishbone bush	MSS	N
ONAGRACEAE	<b>EVENING-PRIMROSE FAMILY</b>		
Camissoniopsis [=Camissonia] bistorta (Torr. & A. Gray) W.L. Wagner & Hoch	California sun cup	MSS	Ν
Clarkia purpurea (Curtis) A. Nelson & J.F. Macbr. ssp. quadrivulnera (Douglas ex Lindl.) H. Lewis & M. Lewis	four-spot	MSS	Ν

	hment 1 ies Observed		
Scientific Name	Common Name	Vegetation Communities	Origin
OXALIDACEAE	Oxalis Family		
Oxalis pes-caprae L.	Bermuda buttercup	DL	Ι
PAPAVERACEAE	POPPY FAMILY		
Papaver heterophyllum (Benth.) Greene [=Stylomecon heterophylla]	wind poppy	CSS	N
PHYTOLACCACEAE	Pokeweed Family		
Phytolacca americana L.	pokeweed, pokeberry, pigeonberry	DCSS	Ι
PLANTAGINACEAE	PLANTAIN FAMILY		
Antirrhinum nuttallianum Benth. ex A. DC.	Nuttall's snapdragon	MSS	N
Nuttallanthus texanus (Scheele) D.A. Sutton [= Linaria canadensis]	blue toadflax	CSS	Ν
Plantago coronopus L.	cut-leaf plantain	DCSS	Ι
Plantago erecta E. Morris	dot-seed plantain	DMSS, DL, MSS	Ν
POLEMONIACEAE	Phlox Family		
Linanthus dianthiflorus (Benth.) Greene	farinose ground pink	MSS	N
POLYGONACEAE	BUCKWHEAT FAMILY		
Eriogonum fasciculatum Benth. var. fasciculatum	coast California buckwheat	MSS, DCSS, DL	N
Rumex crispus L.	curly dock	DCSS	Ι
RANUNCULACEAE	BUTTERCUP FAMILY		
Clematis pauciflora Nutt.	southern California clematis, few- flowered clematis	MFS	N
Delphinium parryi A. Gray	blue larkspur	MSS, DCSS	N
RESEDACEAE	MIGNONETTE FAMILY		
Oligomeris linifolia (Vahl ex Hornem.) J.F. Macbr.	narrow-leaf oligomeris	MSS	N
RHAMNACEAE	BUCKTHORN FAMILY		
Rhamnus crocea Nutt.	spiny redberry	MSS	N
ROSACEAE	Rose Family		
Chamaebatia australis (Brandegee) Abrams	southern mountain misery	MSS	N
RUBIACEAE	MADDER FAMILY		
Galium aparine L.	goose grass, stickywilly	MFS	N
SALICACEAE	WILLOW FAMILY		
Salix gooddingii C.R. Ball.	Goodding's black willow	MFS	Ν

		hment 1		
Scientific Name	Plant Spec	ies Observed Common Name	Vegetation Communities	Origin
SIMMONDSIACEAE		Jojoba Family		
Simmondsia chinensis (Link) C.K. Schneid.		jojoba, goatnut	MSS, DL	Ν
SOLANACEAE		NIGHTSHADE FAMILY		
Datura wrightii Regel		western Jimson weed	DCSS	N
Lycium andersonii A. Gray		waterjacket	MSS	N
Lycium californicum Nutt.		California box-thorn, California lycium	MSS	N
Nicotiana glauca Graham		tree tobacco	DCSS, DL	Ι
Solanum americanum Mill.		white nightshade	MFS	N
TAMARICACEAE		TAMARISK FAMILY		
Tamarix ramosissima Ledeb.		saltcedar	DCSS, DL, MFS	Ι
URTICACEAE		NETTLE FAMILY		
Parietaria hespera Hinton var. californica Hinton		California pellitory	MSS, MFS	N
Urtica urens L.		dwarf nettle	MFS	Ι
VERBENACEAE		VERVAIN FAMILY		
Verbena menthifolia Benth.		mint-leaf vervain	MFS, MSS	N
VITACEAE		GRAPE FAMILY		
Vitis girdiana Munson		desert wild grape	MFS	Ν
VEGETATION COMMUNITIES CSS = Diegan coastal sage scrub DCSS = disturbed Diegan coastal sage scrub DEV = urban/developed DL = disturbed land DMSS= disturbed maritime succulent scrub MSS = maritime succulent scrub MFS = mule fat scrub	ORIGI N = I =	N Native to locality Introduced species from outside locality		

# **ATTACHMENT 2**

Wildlife Species Observed

Attachment 2 Wildlife Species Observed			
Scientific Name	Common Name	Occupied Habitat	Evidence of Occurrence
<b>INVERTEBRATES</b> (Nomenclature for fa Diego Natural History Museum 2002)	airy shrimp from Eriksen and Belk 1999; for spiders	and insects from Evans 2008; for bu	tterflies from San
BRANCHINECTIDAE	FAIRY SHRIMP		
Branchinecta sandiegonensis	San Diego fairy shrimp	DCSS	0
Collembola	SPRINGTAILS AND ALLIES		
Not identified to species	springtail	DCSS	0
CULICIDAE	Mosquitos		
Culex sp.	mosquito	DCSS	0
Formicidae	Ants		
Linepithema humile	Argentine ant (I)	DL, DCSS	0
TENEBRIONIDAE	DARKLING BEETLES		
Not identified to species	darkling beetle	MSS	0
CICADIDAE	CICADAS		
Hadoa sp.	cicada	CSS, MSS	0
CTENIZIDAE	TRAPDOOR SPIDERS		
Bothriocyrtum californicum	California trapdoor spider	MSS	В
Pompilidae	SPIDER WASPS		
Pepsis sp.	tarantula hawk	MSS	0
HESPERIIDAE	SKIPPERS		
Erynnis funeralis	funereal duskywing	CSS, DL	0
Hylephila phyleus muertovalle	fiery skipper	DL	0
Pyrgus communis	common checkered skipper	DMSS, DL	0
PAPILIONIDAE	PARNASSIANS & SWALLOWTAILS		
Papilio eurymedon	pale swallowtail	MSS, DMSS, DL	0
Papilio zelicaon	anise swallowtail	MSS	0
Papilio cresphontes	giant swallowtail	DL	0
PIERIDAE	WHITES & SULPHURS		
Anthocharis cethura	desert [=Felder's] orangetip	MSS, DMSS	0
Anthocharis sara sara	Pacific Sara orangetip	MSS, DMSS, CSS, DL	0

Attachment 2 Wildlife Species Observed			
Scientific Name	Common Name	Occupied Habitat	Evidence of Occurrence
Colias eurytheme	orange [=alfalfa] sulphur	MSS, DMSS, DL	0
Pontia protodice	checkered [=common] white	DCSS, DL	0
Pontia sisymbrii	spring [=California] white	MSS, DMSS, CSS, DCSS, DL	0
Pieris rapae	cabbage white (I)	MSS, DMSS, CSS, DCSS, DL	0
Lycaenidae	BLUES, COPPERS, & HAIRSTREAKS		
Brephidium exile	western pygmy-blue	DCSS, DL	0
Callophrys augustinus	brown elfin	MSS	0
Everes amyntula	western tailed-blue	DMSS, DCSS, DL	0
Glaucopsyche lygdamus australis	southern [=silvery] blue	MSS, DMSS, DL	0
Icaricia acmon acmon	Acmon blue	CSS, DCSS	0
Leptotes marina	marine blue	CSS, DCSS	0
Strymon melinus pudica	gray [=common] hairstreak	MSS, CSS, DCSS	0
RIODINIDAE	METALMARKS		
Apodemia mormo virgulti	Behr's metalmark	MSS, CSS, DCSS,	0
NYMPHALIDAE	BRUSH-FOOTED BUTTERFLIES		
Chlosyne gabbii	Gabb's checkerspot	MSS	0
Coenonympha california california	common California ringlet	MSS	0
Danaus plexippus	monarch	DEV, DL	0
Junonia coenia grisea	common buckeye	MSS, DMSS, DL	0
Limenitis lorquini	Lorquin's admiral	MSS	0
Nymphalis antiopa	mourning cloak	MSS, DMSS, MFS	0
Vanessa annabella	west coast lady	MSS, DMSS, DL	0
Vanessa atalanta rubria	red admiral	MSS	0
Vanessa cardui	painted lady	MSS, DMSS	0
SPHINGIDAE	HAWK MOTHS		
Hyles lineta	white-lined sphinx moth	CSS, DCSS, MSS, DMSS	0
<b>REPTILES</b> (Nomenclature from Crother e	t al. 2012)		
Phrynosomatidae	SPINY LIZARDS		
Sceloporus occidentalis	western fence lizard	DCSS, DL	0
Uta stansburiana	common side-blotched lizard	DCSS, DL	0

	Attachment 2 Wildlife Species Observed		
	Common Name		Evidence of
Scientific Name		Occupied Habitat	Occurrence
TEIIDAE	WHIPTAIL LIZARDS		
Aspidoscelis hyperythra beldingi	Belding's orange-throated whiptail	MSS	0
CROTALIDAE	RATTLESNAKES		
Crotalus oreganus helleri	southern Pacific rattlesnake	MSS	0
BIRDS (Nomenclature from American Or	nithologists' Union 2015 and Unitt 2004)		
Odontophoridae	NEW WORLD QUAIL		
Callipepla californica californica	California quail	MSS	0, V
ARDEIDAE	HERONS & BITTERNS		
Ardea herodias	great blue heron	F	0
ACCIPITRIDAE	HAWKS, KITES, & EAGLES		
Accipiter cooperii	Cooper's hawk	F, DEV	0
Buteo jamaicensis	red-tailed hawk	F	0
Buteo lineatus elegans	red-shouldered hawk	DEV	V
Circus cyaneus hudsonius	northern harrier	F, DMSS	0
FALCONIDAE	FALCONS & CARACARAS		
Falco mexicanus	prairie falcon	F	0
Falco sparverius sparverius	American kestrel	DCSS	0
CHARADRIIDAE	LAPWINGS & PLOVERS		
Charadrius vociferus vociferus	killdeer	DCSS, DMSS, DL	V
LARIDAE	Gulls, Terns, & Skimmers		
Larus californicus	California gull	F	0
COLUMBIDAE	PIGEONS & DOVES		
Columba livia	rock dove (I)	DEV	0
Streptopelia decaocto	Eurasian collared-dove (I)	DEV	0, V
Zenaida macroura marginella	mourning dove	CSS, DCSS, MSS, DMSS	0, V
CUCULIDAE	CUCKOOS & ROADRUNNERS		
Geococcyx californianus	greater roadrunner	MSS	0
STRIGIDAE	TYPICAL OWLS		
Athene cunicularia hypugaea	western burrowing owl	DL, DMSS	O, B

Attachment 2 Wildlife Species Observed			
Scientific Name	Common Name	Occupied Habitat	Evidence of Occurrence
CAPRIMULGIDAE	GOATSUCKERS		
Chordeiles acutipennis texensis	lesser nighthawk	DCSS	0
Apodidae	SWIFTS		
Aeronautes saxatalis	white-throated swift	F	V
TROCHILIDAE	HUMMINGBIRDS		
Calypte anna	Anna's hummingbird	CSS, DCSS, MSS, DMSS, DL, DEV	0, V
Calypte costae	Costa's hummingbird	DMSS	0, V
Selasphorus rufus	rufous hummingbird	DCSS, DL	0, V
Selasphorus sasin	Allen's hummingbird	MFS, DL	0, V
PICIDAE	WOODPECKERS & SAPSUCKERS		
Picoides nuttallii	Nuttall's woodpecker	MFS, DEV	V
TYRANNIDAE	TYRANT FLYCATCHERS		
Empidonax difficilis	Pacific-slope flycatcher	MSS	V
Myiarchus cinerascens cinerascens	ash-throated flycatcher	MSS, DMSS	0, V
Sayornis nigricans semiatra	black phoebe	DEV	0, V
Sayornis saya	Say's phoebe	DCSS	0, V
Tyrannus verticalis	western kingbird	DMSS	0
Tyrannus vociferans vociferans	Cassin's kingbird	DEV	V
VIREONIDAE	VIREOS		
Vireo bellii pusillus	least Bell's vireo	MFS	0, V
Corvidae	CROWS, JAYS, & MAGPIES		
Aphelocoma californica	California scrub-jay	DCSS, DEV	0, V
Corvus brachyrhynchos hesperis	American crow	F, DEV, DCSS	0, V
Corvus corax clarionensis	common raven	F	0
ALAUDIDAE	LARKS		
Eremophila alpestris actia	California horned lark	DL	0
HIRUNDINIDAE	SWALLOWS		
Petrochelidon pyrrhonota tachina	cliff swallow	F	V
Stelgidopteryx serripennis	northern rough-winged swallow	F	0, V

Attachment 2 Wildlife Species Observed						
Scientific Name	Common Name	Operational Hashing	Evidence of			
		Occupied Habitat	Occurrence			
AEGITHALIDAE	BUSHTIT		0.11			
Psaltriparus minimus melanurus	bushtit	CSS, MSS	0, V			
TROGLODYTIDAE	WRENS					
Campylorhynchus brunneicapillus sandiegensis	coastal cactus wren	MSS	0, V			
Salpinctes obsoletus obsoletus	rock wren	DL	0, V			
Thryomanes bewickii	Bewick's wren	CSS, DCSS, MSS, DMSS	0, V			
Sylviidae	GNATCATCHERS					
Polioptila californica californica	coastal California gnatcatcher	CSS, DCSS, MSS, DMSS, DL	0, V			
TIMALIIDAE	BABBLERS					
Chamaea fasciata henshawi	wrentit	CSS, MSS, DMSS	V			
MIMIDAE	Mockingbirds & Thrashers					
Mimus polyglottos polyglottos	northern mockingbird	CSS, DCSS, MSS, DMSS, DEV, DL	0, V			
Toxostoma redivivum redivivum	California thrasher	MSS	0, V			
STURNIDAE	STARLINGS & MYNAS					
Sturnus vulgaris	European starling (I)	DEV	0, V			
PTILOGONATIDAE	SILKY FLYCATCHERS					
Phainopepla nitens lepida	phainopepla	MSS	V			
PARULIDAE	WOOD WARBLERS					
Setophaga [=Dendroica] petechia	yellow warbler	MFS	0, V			
Oreothlypis [=Vermivora] celata	orange-crowned warbler	CSS, DCSS, DMSS	V			
Oreothlypis [=Vermivora] virginiae	Virginia's warbler	DCSS	0			
Cardellina [=Wilsonia] pusilla	Wilson's warbler	CSS, MFS	0, V			
Emberizidae	Emberizids					
Aimophila ruficeps canescens	southern California rufous-crowned sparrow	MSS	V			
Melospiza melodia	song sparrow	DCSS, DMSS	0, V			
Melozone [=Pipilo] crissalis	California towhee	CSS, DCSS, DMSS, DEV	0, V			
Pipilo maculatus	spotted towhee	MSS	V			
Zonotrichia leucophrys	white-crowned sparrow	CSS, DCSS, DMSS	0, V			
CARDINALIDAE	CARDINALS & GROSBEAKS					
Passerina caerulea salicaria	blue grosbeak	MFS	0			

	Attachment 2 Wildlife Species Observed		
Scientific Name	Common Name	Occupied Habitat	Evidence of Occurrence
Passerina amoena	lazuli bunting	DMSS, CSS	0, V
ICTERIDAE	BLACKBIRDS & NEW WORLD ORIOLES		
Icterus cucullatus nelsoni	hooded oriole	DEV	V
Sturnella neglecta	western meadowlark	DL	0, V
FRINGILLIDAE	FINCHES		,
Spinus [=Carduelis] psaltria hesperophilus	lesser goldfinch	DEV	V
Haemorhous [=Carpodacus] mexicanus frontalis	house finch	CSS, DCSS, MSS, DEV	O, V, N
MAMMALS (Nomenclature from Baker et al. 200	)3)		
LEPORIDAE	RABBITS & HARES		
Lepus californicus bennettii	San Diego black-tailed jackrabbit	DMSS, DL	0
Sylvilagus audubonii	desert cottontail	DMSS, DL	0
SCIURIDAE	SQUIRRELS & CHIPMUNKS		
Spermophilus beecheyi	California ground squirrel	CSS, DCSS, MSS, DMSS, DL	O, V, B
HETEROMYIDAE	POCKET MICE & KANGAROO RATS		
Dipodomys sp.	kangaroo rat	DCSS	B, T
Muridae	MICE & RATS		
Neotoma sp.	woodrat	DMSS	М
CANIDAE	CANIDS		
Canis latrans	coyote	MFS, DL	V, T, C
FELIDAE	CATS		
Lynx rufus	bobcat	CSS	S
<ul> <li>(I) = Introduced species</li> <li>HABITATS</li> <li>CSS = Diegan coastal sage scrub</li> <li>DCSS = disturbed Diegan coastal sage scrub</li> <li>DEV = urban/developed</li> <li>DL = disturbed land</li> <li>DMSS= disturbed maritime succulent scrub</li> <li>F = flying overhead</li> <li>MSS = maritime succulent scrub</li> </ul>	$\begin{array}{rcl} \textbf{EVIDENCE OF OC} \\ \textbf{B} & = & \textbf{burrow} \\ \textbf{C} & = & \textbf{carcass} \\ \textbf{M} & = & \textbf{midden} \\ \textbf{N} & = & \textbf{nest} \\ \textbf{O} & = & \textbf{observed} \\ \textbf{S} & = & \textbf{scat} \\ \textbf{T} & = & \textbf{track} \\ \textbf{V} & = & \textbf{vocalization} \end{array}$		

MFS = mule fat scrub

## Beyer Park Development Project Page 2-6

## **ATTACHMENT 3**

Sensitive Plant Species Observed or with the Potential to Occur

	S <u>en</u>	Attachment 3 sitive Plant Species Observed or with	n the Potential	to Occur
Species' <i>Scientific Name</i> Common Name	Listing Status	Habitat Requirements/ Blooming Period	Detected/ Potential to Occur On Site	Basis for Determination of Occurrence Potential
	L.	BRYOPHYTES		
POTTIACEAE				
Triquetrella californica coastal triquetrella	1B.2	Moss; coastal bluff scrub, coastal sage scrub; elevation below 350 feet. Known in California from fewer than 10 coastal occurrences in San Diego, Contra Costa, Del Norte, Mendocino, Marin, San Francisco, San Mateo, and Sonoma counties. Additional populations in Oregon.	L	Although potentially suitable habitat occurs on-site, this species was not observed. Surveys were conducted during times when this species would have been apparent if present.
SPHAEROCARPACEAE				
<i>Geothallus tuberosus</i> Campbell's liverwort	1B.1	Ephemeral liverwort; mesic coastal sage scrub, vernal pools; elevation below 2,000 feet. California endemic. Known from San Diego and Riverside counties. Recently reported from Camp Pendleton, likely extirpated elsewhere in urbanized San Diego County.	N	This species was not observed during focused rare plant surveys. No natural vernal pool habitat was observed within the project parcels. Although the site contains scattered man-made depressions that support ephemeral ponding, they undergo frequent disturbance and do not support plant species adapted for vernal pools. Additionally, the site contains very few suitably mesic areas. Any potentially suitable locales appear to be disturbed by human traffic and/or invaded by non-native plant species.
Sphaerocarpos drewei bottle liverwort	1B.1	Ephemeral liverwort; openings in chaparral and coastal sage scrub; elevation 300–2,000 feet. California endemic. Known from San Diego and Riverside counties.	N	This species was not observed during focused rare plant surveys. The site contains very few suitably mesic areas which are preferred by this species. Any potentially suitable locales appear to be disturbed by human traffic and/or invaded by non-native plant species.

	Sen	Attachment 3 sitive Plant Species Observed or with	the Potential	to Occur
Species' <i>Scientific Name</i> Common Name	Listing Status	Habitat Requirements/ Blooming Period	Detected/ Potential to Occur On Site	Basis for Determination of Occurrence Potential
		LYCOPODS		
SELAGINELLACEAE SPIKE-	Moss Famii	Х		
Selaginella cinerascens ashy spike-moss	4.1	Perennial rhizomatous herb; chaparral, coastal scrub; elevation 65– 2,100 feet.	0	This species was observed in an approximate 30-square-foot area in undisturbed maritime succulent scrub in an east-central portion of the project parcels.
		FERNS	1	
ASPLENIACEAE SPLEEN	WORT FAMI	LY		
Asplenium vespertinum western spleenwort	4.2	Perennial herb; chaparral, cismontane woodland, coastal sage scrub; rocky habitat; blooms February–June; elevation 500–3,300 feet.	N	The project parcels lack suitably mesic areas and are outside the known range of this species. Additionally, surveys were done at times when this species likely would have been apparent if present, but it was not observed.
<b>OPHIOGLOSSACEAE</b> ADDER	's Tongue H	AMILY		
<i>Ophioglossum californicum</i> California adder's-tongue	4.2	Perennial herb; chaparral, vernal pools, valley and foothill grasslands; blooms December–May; elevation 200–1,000 feet.	N	The project parcels lack chaparral, vernal pool, or grasslands habitat on-site. The man- made depressions on-site undergo frequent disturbance and do not support plant species adapted for vernal pools. Additionally, surveys were done at times when this species would have been apparent if present, but it was not observed.
		ANGIOSPERMS: DIC	OTS	
CHENOPODIACEAE GOOSE	FOOT FAMIL	Y		
Aphanisma blitoides aphanisma	1B.2 NE MSCP	Annual herb; coastal bluff scrub, coastal sage scrub; sandy soils; blooms March–June; elevation less than 1,000 feet.	Ν	This species has only been recorded at the immediate coast. Surveys were done at times when this species likely would have been apparent if present, but it was not observed.

	Sen	Attachment 3 sitive Plant Species Observed or with	the Potential	to Occur
Species' <i>Scientific Name</i> Common Name	Listing Status	Habitat Requirements/ Blooming Period	Detected/ Potential to Occur On Site	Basis for Determination of Occurrence Potential
Atriplex coulteri Coulter's saltbush	1B.2	Perennial herb; coastal bluff scrub, coastal dunes, coastal sage scrub, valley and foothill grasslands; alkaline or clay soil; blooms March–October; elevation less than 1,500 feet.	L	Although potentially suitable habitat occurs on-site, surveys were conducted during times when this species would have been apparent if present, but it was not observed.
Atriplex pacifica south coast saltbush	1B.2	Annual herb; coastal bluff scrub, coastal dunes, coastal sage scrub, playas; blooms March–October; elevation less than 500 feet.	0	This species was observed mainly in southwestern portions of the project parcels, often in eroded areas associated with disturbance from vehicle activity. Three individuals were observed in the northern portion of the project parcels. In total, approximately 153 individuals were recorded within the project parcels.
APIACEAE CARROT	FAMILY		-	
<i>Eryngium aristulatum</i> var. <i>parishii</i> San Diego button-celery	CE/FE 1B.1 NE VPHCP	Biennial/perennial herb; vernal pools, mesic areas of coastal sage scrub and grasslands, blooms April–June; elevation less than 2,000 feet. Known from San Diego and Riverside counties. Additional populations occur in Baja California, Mexico.	N	Although there are recent records within 0.5 mile east of the site (CDFW 2017a), the locations contain mostly intact vernal pool complexes. No natural vernal pool habitat was observed within the project parcels. The project parcels contain scattered man-made depressions that support ephemeral ponding, but they are subject to regular disturbance by off-road vehicle and bicycle use. This disturbance has likely eliminated the presence of vernal pool plant species, including this species. In addition, surveys were conducted at a time when this species likely would have been apparent if present but was not observed.

	Son	Attachment 3 sitive Plant Species Observed or with	the Detential	to Occur
Species' <i>Scientific Name</i> Common Name	Listing Status	Habitat Requirements/ Blooming Period	Detected/ Potential to Occur On Site	Basis for Determination of Occurrence Potential
ASTERACEAE SUNFLO	OWER FAMIL	Y		
Ambrosia chenopodiifolia San Diego bur-sage	2B.1	Perennial shrub; coastal sage scrub; cobbly loam soils; blooms April–June; elevation 150–500 feet. Known in California from fewer than 15 occurrences all of which are in San Diego County. Additional populations in Baja California, Mexico.	0	This species was observed in most portions of the project parcels, including areas that appear to have been disturbed by vehicle activity, and often occurs as a dominant component of maritime succulent scrub. It is estimated that approximately 16,500 individuals were observed within the project parcels.
Ambrosia monogyra [=Hymenoclea monogyra] singlewhorl burrobrush	2B.2	Perennial shrub; sandy, chaparral, Sonoran desert scrub; blooms August– November; elevation 30–1,650 feet.	N	Although a record occurs within 1 mile of the project parcels (CDFW 2017a), the parcels lack sandy chaparral or riparian habitat. Additionally, this is a conspicuous perennial species that would have been apparent if present and was not observed.
<i>Ambrosia pumila</i> San Diego ambrosia	FE 1B.1 NE MSCP	Perennial herb (rhizomatous); chaparral, coastal sage scrub, valley and foothill grasslands, creek beds, vernal pools, often in disturbed areas; blooms May–September; elevation less than 1,400 feet. Many occurrences extirpated in San Diego County.	L	Potentially suitable habitat occurs within the northern portion of the project parcels, and recent records occur within 0.5 mile of the site (CDFW 2017a). However, the records indicate that they could have been misidentified. Additionally, surveys were conducted when this species likely would have been apparent if present, but it was not observed.
Artemisia palmeri San Diego sagewort	4.2	Perennial deciduous shrub; coastal sage scrub, chaparral, riparian, mesic, sandy areas; blooms May–September; elevation less than 3,000 feet.	N	Potentially suitable habitat occurs along Moody Canyon in the northern portion of the project parcels. However, this is a conspicuous species that would have been apparent during the surveys if present and was not observed.

	Sen	Attachment 3 sitive Plant Species Observed or with	n the Potential	to Occur
Species' <i>Scientific Name</i> Common Name	Listing Status	Habitat Requirements/ Blooming Period	Detected/ Potential to Occur On Site	Basis for Determination of Occurrence Potential
Baccharis vanessae Encinitas baccharis [=Encinitas coyote brush]	CE/FT 1B.1 NE MSCP	Perennial deciduous shrub; chaparral; maritime; sandstone; blooms August– November; elevation less than 2,500 feet. San Diego County endemic. Known from fewer than 20 occurrences. Extirpated from Encinitas area.	N	This species was not observed during focused rare plant surveys. The project parcels lack sandstone soils and are outside the typical range for this species.
Bahiopsis [=Viguiera] laciniata San Diego viguiera [=San Diego County viguiera]	4.3	Perennial shrub; chaparral, coastal sage scrub; blooms February–June; elevation less than 2,500 feet.	0	This species was observed in many portions of the project parcels, especially in the eastern portion. It is estimated that approximately 600 individuals occur within the project parcels.
Deinandra [=Hemizonia] conjugens Otay tarplant	CE/FT 1B.1 NE MSCP	Annual herb; clayey soils of coastal scrub openings, valley and foothill grassland; blooms April–June, elevation less than 1,000 feet.	0	This species was observed on the north-facing slope south of Moody Canyon in the northern portion of the project parcels. On-site, this species was associated with areas of open scrub, particularly in areas previously disturbed by vehicle activity. It was often found with non-native grasses and other native annuals but mostly excluded from areas dominated by mustards or containing a high density of shrubs. Approximately 2,700 individuals were observed within the project parcels.
Ericameria palmeri var. palmeri [=E. palmeri ssp. palmeri] Palmer's goldenbush [=Palmer's ericameria]	1B.1 MSCP	Perennial evergreen shrub; chaparral coastal sage scrub, typically in mesic areas; blooms July–November; elevation less than 2,000 feet. Known in California from sixteen occurrences all of which are in San Diego County. Additional populations in Baja California, Mexico.	Ν	This is a conspicuous perennial species that would have been apparent during the surveys if present but was not observed.

	Sen	Attachment 3 sitive Plant Species Observed or with	n the Potential	to Occur
Species' <i>Scientific Name</i> Common Name	Listing Status	Habitat Requirements/ Blooming Period	Detected/ Potential to Occur On Site	Basis for Determination of Occurrence Potential
Heterotheca sessiliflora ssp. sessiliflora beach goldenaster	1B.1	Perennial herb; chaparral (coastal), coastal dunes, coastal scrub; blooms March–December; elevation less than 4,000 feet. Known in California from 12 occurrences presumed to be extant in San Diego County. Additional populations occur in Baja California, Mexico.	0	A total of 25 individuals of this species was recorded in sandy locales within disturbed coastal sage scrub in a central portion of the project parcels. During recent site visits on 5/15/19 and 6/18/19, only 1 beach goldenaster individual was relocated.
Holocarpha virgata ssp. elongata graceful tarplant	4.2	Annual herb; coastal sage scrub, cismontane woodland, valley and foothill grasslands, chaparral; blooms July–November; elevation 200–3,600 feet. California endemic. Known from San Diego, Riverside, and Orange counties.	L	Potentially suitable habitat occurs within the project parcels. However, surveys were conducted when this species likely would have been apparent in a vegetative form if present, but it was not observed.
Isocoma menziesii var. decumbens decumbent goldenbush	1B.2	Perennial shrub; chaparral, coastal sage scrub; sandy soils, often in disturbed areas; blooms April– November; elevation less than 500 feet.	N	Potentially suitable habitat occurs within the project parcels. However, this is a perennial species that would have been apparent if present and was not observed.
<i>Iva hayesiana</i> San Diego marsh-elder	2B.2	Perennial herb; marshes and swamps, playas, riparian areas; blooms April– September; elevation below 1,700 feet.	N	One record of this species from 1894 is attributed to "San Ysidro" (CDFW 2017a). Potentially suitable riparian areas occur within the northern portion of the project parcels. However, this is a conspicuous perennial species that would have been apparent during the surveys if present and was not observed.

	Sen	Attachment 3 sitive Plant Species Observed or with	the Potential	to Occur
Species' <i>Scientific Name</i> Common Name	Listing Status	Habitat Requirements/ Blooming Period	Detected/ Potential to Occur On Site	Basis for Determination of Occurrence Potential
<i>Microseris douglasii</i> ssp. <i>platycarpha</i> small-flowered microseris	4.2	Annual herb; Clay lenses on perennial grasslands, vernal pools, openings in coastal sage scrub; blooms March– May; elevation 50–3,500 feet.	0	Approximately 20 individuals of this species were observed in one location in a south- central portion of the project parcels in association with an area of disturbance due to vehicle activity.
Pentachaeta aurea ssp. aurea golden-ray pentachaeta	4.2	Annual herb; cismontane woodland, coastal sage scrub, lower montane coniferous forest, perennial grasslands; blooms March–July; elevation 260–6,100 feet.	L	The project parcels provide few marginally suitable mesic, grassy areas within coastal sage scrub. Additionally, surveys were conducted when this species would have been apparent if present, but it was not observed.
Senecio aphanactis chaparral ragwort [=rayless ragwort and groundsel]	2B.2	Annual herb; chaparral, cismontane woodland, coastal sage scrub; blooms January–April; elevation less than 2,700 feet.	L	Potentially suitable habitat occurs within the project parcels. However, surveys were conducted when this species would have been apparent if present, and it was not observed. Additionally, the closest known population occurs approximately 7 miles east of the project parcels (Consortium of California Herbaria 2018).
Xanthisma junceum [=Machaeranthera juncea] rush-like bristleweed	4.3	Perennial herb; chaparral, coastal sage scrub; blooms June–January; elevation 800–3,300 feet.	N	Although potentially suitable habitat occurs within the project parcels, the parcels are outside the known range of this species. Additionally, this is a perennial species that would have been apparent if present and was not observed.
BORAGINACEAE BORAGE	FAMILY			
<i>Harpagonella palmeri</i> Palmer's grapplinghook	4.2	Annual herb; chaparral, coastal sage scrub, valley and foothill grasslands; clay soils; blooms March–May; elevation less than 3,200 feet. Inconspicuous and easily overlooked.	0	A total of 12 individuals of this species was recorded in two locations in the south-central portion of the project parcels in disturbed maritime succulent scrub.

	Sen	Attachment 3 sitive Plant Species Observed or with	the Poten <u>tial</u>	to Occur
Species' <i>Scientific Name</i> Common Name	Listing Status	Habitat Requirements/ Blooming Period	Detected/ Potential to Occur On Site	Basis for Determination of Occurrence Potential
Nama stenocarpum mud nama	2B.2	Annual/perennial herb; marshes and swamps, lake margins, riverbanks; blooms January–July; elevation less than 1,700 feet.	N	The project parcels lack suitable habitat for this species. The nearest record is from an unknown location on Otay Mesa (CDFW 2017a).
BRASSICACEAE MUSTA	RD FAMILY			
<i>Lepidium virginicum</i> var. <i>robinsonii</i> Robinson's peppergrass	4.3	Annual herb; coastal sage scrub, chaparral; blooms January–July; elevation less than 2,900 feet.	L	Potentially suitable habitat occurs within the project parcels. However, surveys were conducted when this species likely would have been apparent if present, but it was not observed. Additionally, the closest known population occurs approximately 7 miles east on Otay Mountain (Consortium of California Herbaria 2018).
CACTACEAE CACTU	S FAMILY			
Bergerocactus emoryi golden-spined cereus	2B.2	Perennial stem succulent; closed-cone coniferous forest, chaparral, coastal sage scrub; sandy soils; blooms May– June; elevation less than 1,300 feet.	N	The nearest record for this species occurs approximately 1 mile north of the project parcels (CDFW 2017a). However, this is a perennial species that likely would have been apparent if present and was not observed.
Cylindropuntia californica var. californica [=Opuntia parryi var. serpentina] snake cholla	1B.1 NE MSCP	Perennial stem succulent; chaparral, coastal sage scrub; blooms April–May; elevation 100–500 feet.	0	A total of 8 individuals of this species was recorded in the southwestern and eastern portions of the project parcels, generally in association with undisturbed maritime succulent scrub.
Ferocactus viridescens San Diego barrel cactus	2B.1 MSCP	Perennial stem succulent; chaparral, coastal sage scrub, valley and foothill grasslands, vernal pools; blooms May– June; elevation less than 1,500 feet.	0	A total of 9 individuals was recorded in the southeastern portion of the project parcels in maritime succulent scrub.

	Sen	Attachment 3 sitive Plant Species Observed or with	the Potential	to Occur
Species' <i>Scientific Name</i> Common Name	Listing Status	Habitat Requirements/ Blooming Period	Detected/ Potential to Occur On Site	Basis for Determination of Occurrence Potential
CONVOLVULACEAE MORNIN	G-GLORY F	'AMILY		
Convolvulus simulans small-flowered morning glory	4.2	Annual herb; openings in chaparral, coastal sage scrub, valley and foothill grasslands; clay substrate; blooms March–July; elevation less than 2,300 feet.	L	The project parcels may provide suitable soil for this species, as it often occurs alongside Otay tarplant. However, as surveys were conducted during this species' growing period, this species likely would have been apparent if present but was not observed.
Dichondra occidentalis western dichondra	4.2	Perennial herb (rhizomatous); chaparral, cismontane woodland, coastal sage scrub, valley and foothill grasslands; blooms March–July; elevation less than 200–1,650 feet.	L	A record of this species occurs within approximately 1,000 feet of the project parcels (Consortium of California Herbaria 2018), and potentially suitable habitat occurs on-site. However, this species likely would have been apparent during the surveys if present and was not observed.
CRASSULACEAE STONEC	ROP FAMIL	Y		
Dudleya brevifolia [=D. blochmaniae ssp. brevifolia] short-leaved dudleya [short- leaved live-forever]	CE 1B.1 NE MSCP	Perennial herb; southern maritime chaparral, coastal sage scrub on Torrey sandstone; blooms in April; elevation less than 1,000 feet. San Diego County endemic. Known from fewer than five occurrences in the Del Mar and La Jolla areas.	N	This species was not observed during focused rare plant surveys, and the project parcels lack suitable Torrey sandstone soils.
Dudleya variegata variegated dudleya	1B.2 NE MSCP	Perennial herb; openings in chaparral, coastal sage scrub, grasslands, vernal pools; blooms May–June; elevation less than 1,900 feet.	L	Recent records of this species occur within less than 1 mile of the project parcels (CDFW 2017a). However, surveys were conducted during the blooming period of this species. Therefore, it likely would have been apparent if present but was not observed.

	Sen	Attachment 3 sitive Plant Species Observed or with	the Potential	to Occur
Species' <i>Scientific Name</i> Common Name	Listing Status	Habitat Requirements/ Blooming Period	Detected/ Potential to Occur On Site	Basis for Determination of Occurrence Potential
EUPHORBIACEAE SPURG	E FAMILY			
Euphorbia misera cliff spurge	2B.2	Shrub; coastal sage scrub, maritime succulent scrub, coastal bluff scrub; blooms December–August; elevation less than 2,000 feet.	0	A total of 129 individuals of this species was recorded in the southwestern, eastern, and northern portions of the project parcels, generally in association with undisturbed maritime succulent scrub.
FABACEAE LEGUM	IE FAMILY			
<i>Astragalus deanei</i> Dean's milkvetch	1B.1	Perennial herb; chaparral, coastal sage scrub, riparian, blooms February–May, elevation 250–2,300 feet. San Diego County endemic. Known from fewer than 15 occurrences within tributaries to Otay and Sweetwater rivers.	N	Potentially suitable habitat occurs within the project parcels. However, this species likely would have been apparent if present and was not observed.
Astragalus tener var. titi coastal dunes milkvetch	CE/FE 1B.1 NE MSCP	Annual herb; coastal bluff scrub, coastal dunes, sandy soils, mesic coastal prairie; blooms March–May; elevation less than 200 feet. California endemic. Known from fewer than 10 occurrences in San Diego (presumed extirpated), Los Angeles (presumed extirpated), and Monterey counties.	N	The project parcels lack suitable coastal dune or bluff habitat.
FAGACEAEOAK FA	AMILY			
<i>Quercus dumosa</i> Nuttall's scrub oak	1B.1	Perennial evergreen shrub; closed- cone coniferous forest, coastal chaparral, coastal sage scrub; sandy and clay loam soils; blooms February– March; elevation less than 1,300 feet.	N	Records of this species occur within 2 miles of the site (CDFW 2017a). However, this large perennial would have been apparent during the surveys if present and was not observed.

Attachment 3 Sensitive Plant Species Observed or with the Potential to Occur						
Species' <i>Scientific Name</i> Common Name	Listing Status	Habitat Requirements/ Blooming Period	Detected/ Potential to Occur On Site	Basis for Determination of Occurrence Potential		
GERANIACEAE GERANI	UM FAMILY					
California macrophylla round-leaved filaree	1B.2	Annual herb; cismontane woodland, grassland; clay soils; blooms March– May; elevation less than 4,000 feet.	L	The project parcels lack suitable friable clay soil. Additionally, this species likely would have been apparent during the surveys if present and was not observed.		
LAMIACEAE MINT FA	AMILY					
Acanthomintha ilicifolia San Diego thornmint	CE/FT 1B.1 NE MSCP	Annual herb; chaparral, coastal sage scrub, and grasslands; friable or broken clay soils; blooms April–June; elevation less than 3,200 feet.	N	The project parcels lack suitable friable clay soil. Additionally, as surveys were conducted during this species' blooming period, this species likely would have been apparent if present but was not observed.		
Pogogyne abramsii San Diego mesa mint	CE/FE 1B.1 NE VPHCP	Annual herb; vernal pools; blooms April–July; elevation 300–700 feet. San Diego County endemic.	N	This species was not observed during focused rare plant surveys, and the project parcels are outside the known range of this species.		
Pogogyne nudiuscula Otay mesa mint	CE/FE 1B.1 NE VPHCP	Annual herb; vernal pools; blooms May–July; elevation 300–820 feet. In California, known from approximately 10 occurrences in Otay Mesa in San Diego County. Additional populations occur in Baja California, Mexico.	N	Although there are recent records within 0.5 mile east of the project parcels (CDFW 2017a), the locations contain mostly intact vernal pool complexes. No natural vernal pool habitat was observed within the project parcels. The project parcels contain scattered man-made depressions that support ephemeral ponding; however, they are subject to regular disturbance by off-road vehicle and bicycle use. This disturbance has likely eliminated the presence of vernal pool plant species, including this species. In addition, surveys were conducted during this species' blooming period. Therefore, this species likely would have been apparent if present but was not observed.		

	Sen	Attachment 3 sitive Plant Species Observed or with	the Potential	to Occur
Species' <i>Scientific Name</i> Common Name	Listing Status	Habitat Requirements/ Blooming Period	Detected/ Potential to Occur On Site	Basis for Determination of Occurrence Potential
MONTIACEAE MONTIA	FAMILY			
<i>Calandrinia breweri</i> Brewer's calandrinia	4.2	Annual herb; chaparral and coastal sage scrub; sandy or loamy soils, disturbed sites and burns; blooms March–June; elevation less than 4,000 feet.	L	Although the project parcels contain coastal sage scrub, no areas appear to have burned recently which is the preferred condition for this species. Additionally, this species likely would have been apparent during the surveys if present and was not observed.
Cistanthe [=Calandrinia] maritima seaside cistanthe	4.2	Annual herb; coastal bluff scrub, coastal sage scrub, valley and foothill grassland; blooms February–August; elevation less than 1,000 feet.	0	This species was observed in small groups in the southwestern, southeastern, and northeastern portions of the project parcels, often occurring on open, south-facing slopes. A total of 78 individuals was recorded within the project parcels.
<b>ONAGRACEAE</b> EVENIN	G-PRIMROS	E FAMILY		
Camissoniopsis [=Camissonia] lewisii Lewis's evening primrose	3	Annual herb; coastal bluff scrub, cismontane woodland, coastal dunes, coastal sage scrub, valley and foothill grasslands; sandy or clay soils; blooms March–July; elevation less than 1,000 feet.	N	The project parcels lack coastal habitats preferred by this species.
OROBANCHACEAE BROOM	RAPE FAM	ILY		
Dicranostegia orcuttiana [=Cordylanthus orcuttianus] Orcutt's bird's-beak	2B.1 MSCP	Annual herb (hemiparasitic); coastal sage scrub; blooms March–September; elevation less than 1,200 feet.	L	A recent record was recorded approximately 2 miles north of the project parcels along the Otay River (CDFW 2017a), and suitable habitat occurs along Moody Canyon within the northern portion of the project parcels. However, this species likely would have been apparent during the surveys if present and was not observed.

	S <u>en</u>	Attachment 3 sitive Plant Species Observed or with	n the Poten <u>tial</u>	to Occur
Species' <i>Scientific Name</i> Common Name	Listing Status	Habitat Requirements/ Blooming Period	Detected/ Potential to Occur On Site	Basis for Determination of Occurrence Potential
Stemodia durantifolia purple stemodia	2B.1	Perennial herb; Sonoran desert scrub, mesic; sandy soils; blooms January– December; elevation 600–1,000 feet.	N	Although Moody Canyon, which occurs in the northern portion of the project parcels, could provide potentially suitable habitat for this species, the site is slightly out of the known range of this species with the nearest known records occurring on Otay Mountain (Reiser 2001). Additionally, surveys were conducted during this species' blooming period. Therefore, this species likely would have been apparent during the surveys if present but was not observed.
	FAMILY			
Navarretia fossalis spreading navarretia [=prostrate navarretia]	FT 1B.1 NE VPHCP	Annual herb; vernal pools, marshes and swamps, chenopod scrub; blooms April–June; elevation 100–4,300 feet.	N	Although there are recent records within 0.5 mile east of the project parcels (CDFW 2017a), the locations contain mostly intact vernal pool complexes. No natural vernal pools were observed within the project parcels. The project parcels contain scattered man-made depressions that support ephemeral ponding, but they are subject to regular disturbance by off-road vehicle and bicycle use. This disturbance has likely eliminated or precluded the presence of vernal pool plant species, including this species. In addition, surveys were conducted during this species' blooming period. Therefore, this species likely would have been apparent if present but was not observed.

	Son	Attachment 3 sitive Plant Species Observed or with	, the Potential	to Occur
Species' Scientific Name         Listing           Common Name         Status		Habitat Requirements/ Blooming Period	Detected/ Potential to Occur On Site	Basis for Determination of Occurrence Potential
POLYGONACEAE BUCKW	неат <b>F</b> аміі	X		
Chorizanthe polygonoides var. longispina long-spined spineflower	1B.2	Annual herb; clay soils; openings in chaparral, coastal sage scrub, near vernal pools and montane meadows, April–July; elevation 100–5,000 feet.	N	The project parcels lack undisturbed open areas with clay soil. The scattered man-made depressions on-site appear to undergo regular disturbance and do not support plant species adapted for vernal pools. Additionally, surveys were conducted during this species' blooming period. Therefore, this species likely would have been apparent during the surveys if present but was not observed.
Mucronea californica [=Chorizanthe californica var. suksdorfiï] California spineflower	4.2	Annual herb; coastal sage scrub, chaparral, dunes, grasslands, cismontane woodlands, very sandy microhabitats; blooms March–August; elevation less than 4,600 feet. California endemic. Known from San Diego, Riverside, Los Angeles, Santa Barbara, San Bernardino, San Luis Obispo, Ventura, Kern, and Monterey counties.	N	Although small portions of the project parcels contain sandy soil, these areas are highly disturbed and unlikely to support this species. Additionally, this species is only known from the immediate coast in San Diego County and would have been apparent during the surveys if present.
Nemacaulis denudata var. gracilis slender woolly-heads	2B.2	Annual herb; coastal and desert dunes, Sonoran desert scrub; blooms March–May; elevation 170–1,300 feet.	N	One record from 1903 documents this species in the vicinity of San Ysidro and the Tijuana River (CDFW 2017a). The project parcels lack suitable coastal dune or desert scrub habitat. In addition, surveys were conducted during this species' blooming period. Therefore, this species likely would have been apparent if present but was not observed.

		Sens	Attachment 3 sitive Plant Species Observed or with	n the Potential	to Occur
Species' Scientific Name Listing Common Name Status		0	Habitat Requirements/ Blooming Period	Detected/ Potential to Occur On Site	Basis for Determination of Occurrence Potential
RANUNCULACEAE	BUTTERC	UP FAMIL	Y		
<i>Myosurus minimus</i> little mousetail		3.1	Annual herb; vernal pools, perennial grasslands; blooms March–June; elevation 70–2,100 feet.	N	Although there are recent records within 0.5 mile east of the project parcels (CDFW 2017a), the locations contain mostly intact vernal pool complexes. No vernal pools were observed within the project parcels. The project parcels contain scattered man-made depressions that support ephemeral ponding, but they are subject to regular disturbance by off-road vehicle and bicycle use. This disturbance has likely eliminated or precluded the presence of vernal pool plant species, including this species. As surveys were conducted during this species' blooming period, it likely would have been apparent if present but was not observed.
RHAMNACEAE	BUCKTHO	ORN FAMIL	Y		
Adolphia californica California adolphia		2B.1	Perennial deciduous shrub; Diegan coastal sage scrub and chaparral; clay soils; blooms December–May; elevation 100–2,500 feet.	N	Records of this species occur within 0.5 mile of the project parcels (CDFW 2017a), and the parcels provide potentially suitable habitat. However, this perennial shrub likely would have been apparent during the surveys if present and was not observed.

	Sen	Attachment 3 sitive Plant Species Observed or with	n the Potential	to Occur
Species' <i>Scientific Name</i> Common Name	Listing Status	Habitat Requirements/ Blooming Period	Detected/ Potential to Occur On Site	Basis for Determination of Occurrence Potential
ROSACEAE ROSE I	FAMILY			
<i>Rosa minutifolia</i> small-leaved rose	CE 2B.1 MSCP	Perennial deciduous shrub; coastal sage scrub; blooms January–June; elevation 500–550 feet. Known in the U.S. from only one occurrence on Otay Mesa in San Diego county. This entire occurrence was transplanted to a new preserved location on Otay Mesa for mitigation in 1997. Additional populations occur in Baja California, Mexico.	N	This woody shrub would have been apparent during the surveys if present and was not observed.
<i>Lycium californicum</i> California box-thorn	4.2	Perennial shrub; coastal bluff scrub, coastal sage scrub; blooms March– August; elevation less than 500 feet.	0	A total of 23 individuals of this species was recorded in the southwestern, northwestern, northeastern, and central portions of the project parcels, mostly in association with undisturbed maritime succulent scrub.
		ANGIOSPERMS: MONO	COTS	
AGAVACEAE AGAVE	FAMILY			
<i>Agave shawii</i> var. <i>shawii</i> Shaw's agave	2B.1 NE MSCP	Perennial leaf succulent; coastal bluff scrub, coastal sage scrub, maritime succulent scrub; blooms September– May; elevation less than 400 feet.	N	This conspicuous perennial species likely would have been apparent during the surveys if present and was not observed.
POACEAE GRASS	FAMILY			
Hordeum intercedens bobtail barley [=vernal barley]	3.2	Annual herb; coastal dunes, coastal sage scrub, valley and foothill grasslands, vernal pools; blooms March–June; elevation less than 3,300 feet.	N	The project parcels lack vernal pools, which are a preferred habitat of this species. The scattered man-made depressions on-site undergo regular disturbance and do not support plant species adapted to vernal pools. Additionally, surveys were done at times when this species would have been apparent, and it was not observed.

	Sen	Attachment 3 sitive Plant Species Observed or with	n the Potential	to Occur
Species' <i>Scientific Name</i> Common Name	Listing Status	Habitat Requirements/ Blooming Period	Detected/ Potential to Occur On Site	Basis for Determination of Occurrence Potential
Orcuttia californica California Orcutt grass	CE/FE 1B.1 NE VPHCP	Annual herb; vernal pools; blooms April–August; elevation 50–2,200 feet.	N	Although there are recent records within 0.5 mile east of the project parcels (CDFW 2017a), the locations contain mostly intact vernal pool complexes. No vernal pools were observed within the project parcels. The project parcels contain scattered man-made depressions that support ephemeral ponding, but they are subject to regular disturbance by off-road vehicle and bicycle use. This disturbance has likely eliminated or precluded the presence of vernal pool plant species, including this species.
Stipa diegoensis [=Achnatherum diegoense] San Diego needle grass	4.2	Perennial herb; rocky soils, chaparral, coastal sage scrub, often near streams; blooms February–June; elevation less than 2,600 feet.	N	Recent records of this species occur within approximately 1,000 feet of the site (Consortium of California Herbaria 2018), and the site contains suitable coastal sage scrub near a water channel. However, this perennial species would have been apparent during the surveys if present and was not observed.
THEMIDACEAE BRODI	AEA FAMILY			
Bloomeria [=Muilla] clevelandii San Diego goldenstar	1B.1 MSCP	Perennial herb (bulbiferous); chaparral, coastal sage scrub, valley and foothill grassland, vernal pools; clay soils; blooms May; elevation 170– 1,500 feet.	N	As surveys were conducted during the blooming period for this species, it likely would have been apparent if present.
<i>Brodiaea orcuttii</i> Orcutt's brodiaea	1B.1 MSCP	Perennial herb (bulbiferous); closed cone coniferous forest, chaparral, meadows and seeps, valley and foothill grassland, vernal pools; mesic, clay soil; blooms May–July; elevation less than 5,600 feet.	N	As surveys were conducted during the blooming period for this species, it likely would have been apparent if present.

## **Attachment 3 Sensitive Plant Species**

### **Observed or with the Potential for Occurrence**

### STATUS CODES

3

4

## FEDERAL CANDIDATES AND LISTED PLANTS

#### FE = Federally listed endangered

 $\mathbf{FT}$ = Federally listed threatened

## CALIFORNIA NATIVE PLANT SOCIETY (CNPS): CALIFORNIA RARE PLANT RANKS (CRPR)

- = Species rare, threatened, or endangered in California and elsewhere. These species are eligible for state listing. 1B
- 2B= Species rare, threatened, or endangered in California but more common elsewhere. These species are eligible for state listing.
  - = Species for which more information is needed. Distribution, endangerment, and/or taxonomic information is needed.
  - = A watch list of species of limited distribution. These species need to be monitored for changes in the status of their populations.
- .1 = Species seriously threatened in California (over 80% of occurrences threatened; high degree and immediacy of threat).
- .2 = Species fairly threatened in California (20-80% occurrences threatened; moderate degree and immediacy of threat).
- .3 Species not very threatened in California (<20% of occurrences threatened; low degree and immediacy of threat or no current threats known). =

## **CITY OF SAN DIEGO**

- NE = Narrow endemic
- MSCP = Multiple Species Conservation Program covered species
- VPHCP = Vernal Pool Habitat Conservation Plan covered species

## DETECTED/POTENTIAL TO OCCUR

- 0 = observed
- Ν = not expected
- $\mathbf{L}$ = low potential
- Μ = moderate potential
- Η = high potential

STATE LISTED PLANTS CE = State listed endangered

## **ATTACHMENT 4**

## Sensitive Wildlife Species Occurring or with the Potential to Occur

Q		Attachment 4 Species Occurring or With (	he Detential to (	
Sensi		Species Occurring or with t	Detected/	Jeeur
Species' Common Name/ Scientific Name	Listing Status	Habitat Preference/ Requirements	Potential to Occur On Site	Basis for Determination of Occurrence Potential
INVERTEBRATES (1	Jomenclature f	rom Eriksen and Belk 1999; S	an Diego Natural I	History Museum 2002)
BRANCHINECTIDAE FAIRY SHRIMP				
Vernal pool fairy shrimp Branchinecta lynchi	FT	Vernal pools.	N	This species was not detected during focused surveys conducted during the 2016-2017 wet season or 2017 dry season.
San Diego fairy shrimp Branchinecta sandiegonensis	FE, VPHCP, *	Vernal pools.	0	This species has been reported previously within 1 mile of the project parcels (CDFW 2017a, USFWS 2017) and was observed within an artificial ditch in a stand of disturbed Diegan coastal sage scrub near the western edge of the project parcels.
STREPTOCEPHALIDAE FAIRY SHRIMP				
Riverside fairy shrimp Streptocephalus woottoni	FE, VPHCP, *	Vernal pools.	N	This species has been reported previously within 1 mile of the project parcels (CDFW 2017a). However, this species was not detected during focused branchiopod surveys conducted during the 2016-2017 wet season or dry season sampling conducted in 2017. In addition, as the observed on-site ponding duration in an above-average rainfall year (2016- 2017) was not sufficient to support this species, it is unlikely that any of the depressions within the project parcels provide a favorable environment for this species.

Attachment 4 Sensitive Wildlife Species Occurring or With the Potential to Occur					
-	ommon Name/ ific Name	Listing Status	Habitat Preference/ Requirements	Detected/ Potential to Occur On Site	Basis for Determination of Occurrence Potential
HESPERIIDAE	SKIPPERS				
Harbison dun skippe Euphyes vestris ha		*	Woodland meadows, bogs, grasslands. Host plant <i>Carex spissa</i> . Adult emergence late May–early July.	N	No suitable habitat or host plant occurs on the subject parcels.
LYCAENIDAE	BLUES, COPPERS	, & HAIRSTREA	KS		
Hermes copper Lycaena hermes		FC, *	Chaparral and coastal sage scrub where host plant <i>Rhamnus crocea</i> occurs. Adult emergence late May to July.	N	One individual <i>Rhamnus crocea</i> was observed in maritime succulent scrub; however, this plant species is not present in sufficient numbers to support a population of Hermes copper.
Nymphalidae	BRUSH-FOOTED B	UTTERFLIES			
Quino checkerspot Euphydryas editho	ı quino	FE	Open, dry areas in foothills, mesas, lake margins. Larval host plant <i>Plantago erecta</i> . Adult emergence mid-January through April.	L	This species has been observed previously within 2 miles of the project parcels (RECON 2005), and suitable habitat with larval host plant dot-seed plantain was observed within the project parcels. However, this species was not observed during presence/absence Quino checkerspot butterfly surveys conducted in 2017.

	Sensitiv	ve Wildlife S	Attachment 4 Species Occurring or With t	he Potential to (	Decur
Species' Con Scientifi		Listing Status AMPHIBIA	Habitat Preference/ Requirements NS (Nomenclature from Croth	Detected/ Potential to Occur On Site her et al. 2012)	Basis for Determination of Occurrence Potential
PELOBATIDAE	SPADEFOOT TOADS				
Western spadefoot Spea hammondii		SSC	Vernal pools, floodplains, and alkali flats within areas of open vegetation.	L	This species has been reported previously within 1 mile of the project parcels (County of San Diego 2017). Although the project parcels contain scattered depressions that provide ephemeral water sources for breeding, no tadpoles were observed on-site during 2016-2017 wet season fairy shrimp surveys, which were conducted in an above-average rainfall year.
		REPTILE	<b>ES</b> (Nomenclature from Crothe	er et al. 2012)	
San Diego banded gecl Coleonyx variegatus		SSC	Granite and rocky outcrops in coastal sage scrub and chaparral. Most often found in coastal foothills between 500 and 3,000 feet in elevation.	N	Although the project parcels contain coastal sage scrub, no suitable rocky outcrops are present.

	Attachment 4 Sensitive Wildlife Species Occurring or With the Potential to Occur					
Species' Com Scientific	e Name	Listing Status	Habitat Preference/ Requirements	Detected/ Potential to Occur On Site	Basis for Determination of Occurrence Potential	
IGUANIDAE Coast horned lizard Phrynosoma blainvill coastal population]	IGUANID LIZARDS	SSC, MSCP, *	Chaparral, coastal sage scrub with fine, loose soil. Partially dependent on harvester ants for forage.	L	Moderately suitable habitat is present within the project parcels, and a large expanse of highly suitable habitat occurs off-site to the east. This species has been reported previously within 1 mile north of the project parcels (CDFW 2017a). However, no harvester ants (a primary food source for this species) were observed within the project parcels. In addition, the high number of biological surveys conducted in spring and summer of 2017 for this project would have likely resulted in a detection of this species, if present.	
SCINCIDAE	Skinks				procenti	
Coronado skink Plestiodon [=Eumeces interparietalis	s] skiltonianus	SSC	Grasslands, open woodlands and forest, broken chaparral. Rocky habitats near streams.	L	This species has been observed previously within 2 miles northeast of the project parcels adjacent to Dennery Canyon (RECON 2005). However, potentially suitable habitats within the project parcels are somewhat splintered and disturbed.	
TEIIDAE	WHIPTAIL LIZARDS					
Belding's orange-throat Aspidoscelis hyperyth		SSC, MSCP	Chaparral, coastal sage scrub with coarse sandy soils and scattered brush.	0	This species has been reported previously within 1 mile of the project parcels (CDFW 2017a) and was repeatedly observed within the project parcels.	

		Attachment 4		
Sens	sitive Wildlife S	Species Occurring or With t		Decur
Species' Common Name/ Scientific Name	Listing Status	Habitat Preference/ Requirements	Detected/ Potential to Occur On Site	Basis for Determination of Occurrence Potential
Coastal whiptail Aspidoscelis tigris stejnegeri	SSC	Coastal sage scrub, chaparral, woodlands, and streamsides where plants are sparsely distributed.	L	Suitable coastal sage scrub habitat with a mix of shrubby and open areas occurs within the project parcels. However, this species was not observed during 2016 or 2017 surveys. The nearest record of this species is on eastern Otay Mesa, approximately 7.6 miles to the east (CDFW 2017a).
BOIDAE BOAS				
Rosy boa Lichanura trivirgata roseofusca	*	Coastal sage scrub, chaparral in inland and desert locales with rocky soils.	L	Only one record of this species occurs within the vicinity of the project parcels: a 1923 collection specimen found "1 mi S of San Ysidro" (County of San Diego 2017). Moderately suitable habitat occurs in the subject parcels; however, the high level of disturbance from recreational users and off-highway vehicle access greatly reduces the habitat value.
COLUBRIDAE COLUBRID SNAK				
California glossy snake Arizona elegans occidentalis	SSC	Occurs in desert and other arid habitats, particularly where sandy substrates are present. In western San Diego County, one population is known from El Monte Valley.	N	Only one record of this species occurs in the project vicinity: a 1916 record from near present-day Interstate 5 at the international border (CDFW 2017a). This species is not presently known from this part of the San Diego County.

0		Attachment 4	h - D-44-14- (	
Sensiti	ve wiidlife s	Species Occurring or With t	Detected/	Jecur
Species' Common Name/ Scientific Name	Listing Status	Habitat Preference/ Requirements	Potential to Occur On Site	Basis for Determination of Occurrence Potential
Baja California coachwhip Coluber fuliginosus	SSC	In California restricted to southern San Diego County, where it is known from grassland and coastal sage scrub.	Н	Although only one 1941 CNDDB record of this species exists from Otay Mesa (CDFW 2017a), this species was observed in 2017 within one mile northeast of the project parcels (San Diego Natural History Museum 2017). Potentially suitable coastal sage scrub and grassy areas are present within the project parcels, including the project impact area.
San Diego ring-necked snake Diadophis punctatus similis	*	Rocky areas in wet locales, such as swamps, damp forests, or riparian woodlands.	L	This species is known from a 1939 collection specimen from San Ysidro, although no detailed information exists (County of San Diego 2017). Riparian areas are extremely limited and largely unsuitable within the project parcels.
Coast patch-nosed snake Salvadora hexalepis virgultea	SSC	Grasslands, chaparral, sagebrush, desert scrub. Found in sandy and rocky areas.	L	Marginally suitable habitat is present within the coastal sage scrub and maritime succulent scrub; however, current and historic disturbance have significantly reduced the habitat quality.
CROTALIDAE RATTLESNAKES				
Red diamond rattlesnake <i>Crotalus ruber</i>	SSC	Desert scrub and riparian, coastal sage scrub, open chaparral, grassland, and agricultural fields. Typically found in areas with large rock piles or outcrops.	L	Moderately suitable habitat for this species is present within the coastal sage scrub and maritime succulent scrub. However, current and historic disturbance have significantly reduced the habitat quality, and no large rock outcrops are present on-site.

Sensi	vive Wildlife S	Attachment 4 pecies Occurring or With t	he Potential to C	Decur
Species' Common Name/ Scientific Name	Listing Status	Habitat Preference/ Requirements	Detected/ Potential to Occur On Site	Basis for Determination of Occurrence Potential
BIRDS (N	lomenclature fr	om American Ornithologists'	Union 2015 and Ur	nitt 2004)
ARDEIDAE HERONS & BITTER	INS			
Great blue heron (rookery site) Ardea herodias	*	Bays, lagoons, ponds, lakes. Non-breeding year-round visitor, some localized breeding.	O (fly-over) N (nesting)	This species was observed flying over the project parcels, and this species may rarely utilize the site for foraging. However, no suitable nesting habitat is present within the project parcels.
ACCIPITRIDAE HAWKS, KITES, &	EAGLES			
Cooper's hawk (nesting) Accipiter cooperii	WL, MSCP	Mature forest, open woodlands, wood edges, river groves. Parks and residential areas.	0	This species was observed during one survey visit in 2017. This species may forage within the project parcels, as potentially suitable nest sites (e.g., mature eucalyptus trees and other ornamental tree species) are available in the adjacent development. However, the project parcels lack suitable mature trees for nest sites.
Sharp-shinned hawk (nesting) Accipiter striatus velox	WL	Open deciduous woodlands, forests, edges, parks, residential areas. Migrant and winter visitor.	L (foraging) N (nesting)	The project parcels provide potentially suitable foraging grounds for this uncommon winter visitor.
Ferruginous hawk (wintering) Buteo regalis	WL, MSCP	Require large foraging areas. Grasslands, agricultural fields. Uncommon winter resident.	L (foraging) N (nesting)	The project parcels provide potentially suitable foraging grounds for this uncommon winter visitor.
Northern harrier (nesting) Circus cyaneus hudsonius	SSC, MSCP	Coastal lowland, marshes, grassland, agricultural fields. Migrant and winter resident, rare summer resident.	0	This species was observed repeatedly flying over and foraging within the project parcels. The project parcels provide potentially suitable nesting habitat.

Ser	sitive Wildlife	Attachment 4 Species Occurring or With t	he Potential to (	Decur
Species' Common Name/	Listing	Habitat Preference/	Detected/ Potential to	Basis for Determination of Occurrence
Scientific Name	Status	Requirements	Occur On Site	Potential
White-tailed kite (nesting) Elanus leucurus	CFP, *	Nest in riparian woodland, oaks, sycamores. Forage in open, grassy areas. Year-round resident.	M (foraging) N (nesting)	This species has been observed previously within 2 miles northeast of the project parcels (RECON 2005). The project parcels provide potentially suitable foraging habitat but lack suitable nest sites such as oaks or other mature trees with dense canopy.
FALCONIDAEFALCONS & CA	RACARAS			
Merlin Falco columbarius	WL	Rare winter visitor. Grasslands, agricultural fields, occasionally mud flats.	L (foraging) N (nesting)	The project parcels provide potentially suitable foraging grounds for this rare winter visitor.
Prairie falcon (nesting) Falco mexicanus	WL	Grassland, agricultural fields, desert scrub. Uncommon winter resident. Rare breeding resident.	O (fly-over) L (nesting)	This species was observed flying over the project parcels on two occasions. The project parcels provide suitable foraging habitat and abundant prey items (i.e., California ground squirrels). However, the project parcels lack suitable cliff ledges or bluffs for nesting. Only the tall ornamental tree species within the adjacent development have potential to provide nesting habitat, as this species has been known to reuse stick nests of hawks or ravens (Unitt 2004).
LARIDAE GULLS, TERNS,				
California gull (nesting colony) Larus californicus	WL	Common in San Diego County as a winter species, coastal waters, lakes, ponds, garbage dumps.	O (fly-over) N (nesting)	This species was observed flying over the project parcels and may occasionally visit the site to forage. However, the project parcels provide no suitable nesting habitat, and this species is only a winter visitor to San Diego County.

	Attachment 4 Sensitive Wildlife Species Occurring or With the Potential to Occur					
	ommon Name/ .ific Name	Listing Status	Habitat Preference/ Requirements	Detected/ Potential to Occur On Site	Basis for Determination of Occurrence Potential	
STRIGIDAE	TYPICAL OWLS					
Western burrowing o Athene cuniculario		SSC, MSCP	Grassland, agricultural land, coastal dunes. Require rodent burrows. Declining resident.	0	This species has previously been reported within 1 mile of the project parcels (County of San Diego 2017) and was observed within the central portion of the project parcels. Suitable breeding habitat occurs within the project parcels. However, based on 2017 breeding season survey results, this species currently appears to be utilizing the site as wintering habitat.	
LANIIDAE	SHRIKES					
Loggerhead shrike Lanius ludovician	us	SSC	Open foraging areas near scattered bushes and low trees.	L	This species has been observed previously within 2 miles northeast of the project parcels (RECON 2005). The project parcels, including the project impact area, provide potentially suitable nesting and foraging habitat due to the presence of dense thickets of thorny shrubs and cactus for nesting and adjacent open habitat for foraging. However, this species was not observed during the 2016 and 2017 surveys.	

		Attachment 4		
Sensi	tive Wildlife S	Species Occurring or With		Decur
Species' Common Name/ Scientific Name	Listing Status	Habitat Preference/ Requirements	Detected/ Potential to Occur On Site	Basis for Determination of Occurrence Potential
VIREONIDAE VIREOS				
Least Bell's vireo (nesting) Vireo bellii pusillus	FE, CE, MSCP	Willow riparian woodlands. Summer resident.	0	This species has previously been reported within 1 mile of the project parcels (CDFW 2017a) and was observed only once within project parcels during focused surveys and once incidentally during general surveys in the adjacent survey buffer. Marginally suitable breeding habitat (riparian vegetation) occurs within Moody Canyon, located in the northern portion of the project parcels; outside of the project impact area. However, based on 2017 focused survey results, this species only appears to be utilizing the site during migration.
ALAUDIDAE LARKS				
California horned lark Eremophila alpestris actia	WL	Sandy shores, mesas, disturbed areas, grasslands, agricultural lands, sparse creosote bush scrub.	0	This species was observed on one occasion foraging within disturbed land in the project parcels. The open areas of disturbed land within the central portion of the project parcels and project impact area provide potentially suitable nesting habitat for this species. However, the suitability of this habitat may be negatively affected by the common occurrence of pedestrian and off-road vehicle activity.

Attachment 4 Sensitive Wildlife Species Occurring or With the Potential to Occur						
Species' Common Name/ Scientific Name	Listing Status	Habitat Preference/ Requirements	Detected/ Potential to Occur On Site	Basis for Determination of Occurrence Potential		
TROGLODYTIDAE WRENS						
Coastal cactus wren Campylorhynchus brunneicapillus sandiegensis	SSC, MSCP, *	Maritime succulent scrub, coastal sage scrub with <i>Opuntia</i> thickets. Rare localized resident.	М	This species has previously been reported within 1 mile of the project parcels (CDFW 2017a, County of San Diego 2017) and was observed in the adjacent survey buffer north of the project parcels boundary during focused cactus wren surveys. The maritime succulent scrub at the northern edge of the project parcels supports cactus patches suitable for nesting; however, only the cactus-dominated stands of maritime succulent scrub within the southeastern and southwestern portion of the project impact area have potentia to support this species.		
Sylviidae Gnatcatchers						
Coastal California gnatcatcher Polioptila californica californica	FT, SSC, MSCP	Coastal sage scrub, maritime succulent scrub. Resident.	0	This species has previously been reported within 1 mile of the project parcels (CDFW 2017a, County of San Diego 2017, USFWS 2017) and was frequently observed during general and focused surveys within suitable habitat throughout the project parcels. Based on 2017 focused survey results, the project parcels and surrounding 300-foot buffer support a minimum of six nesting pairs; however, while the project impact area supports suitable coastal sage scrub habitat, the primary use areas were located outside of the project impact area.		

Sensiti	Attachment 4 Sensitive Wildlife Species Occurring or With the Potential to Occur						
Species' Common Name/ Scientific Name	Listing Status	Habitat Preference/ Requirements	Detected/ Potential to Occur On Site	Basis for Determination of Occurrence Potential			
PARULIDAE WOOD WARBLERS							
Yellow warbler (nesting) Setophaga [=Dendroica] petechia	SSC	Breeding restricted to riparian woodland. Spring and fall migrant, localized summer resident, rare winter visitor.	O N (nesting)	This species was observed on one occasion moving west through the mule fat scrub in the northern portion of the project parcels and the ornamental trees just northwest of the project parcels.			
Yellow-breasted chat (nesting) Icteria virens auricollis	SSC	Dense riparian woodland. Localized summer resident.	N	No suitable dense riparian habitats occur within the project parcels, and this species was not detected during focused surveys for least bell's vireo.			
Virginia's warbler (nesting) Oreothlypis virginiae	WL	Great Basin and Rocky Mountains, rare vagrant to coastal southern California	O N (nesting)	This species was observed on one occasion in the disturbed land in the southern portion of the project parcels. This species is a rare vagrant in San Diego County and is not expected to nest within the project parcels.			
EMBERIZIDAE EMBERIZIDS							
Southern California rufous-crowned sparrow Aimophila ruficeps canescens	WL, MSCP	Coastal sage scrub, chaparral, grassland. Resident.	Η	This species has been reported previously within one mile of the project parcels (County of San Diego 2017) and was repeatedly detected within maritime succulent scrub in the survey buffer adjacent to the eastern boundary of the project parcels. The open stands of Diegan coastal sage scrub and maritime succulent scrub on south-facing slopes in the western, southern, and eastern portions of the project parcels, including the project impact area, provide potentially suitable nesting habitat for this species.			

Sensiti	ive Wildlife S	Attachment 4 Species Occurring or With t	he Potential to C	Decur
Species' Common Name/ Scientific Name Grasshopper sparrow (nesting) Ammodramus savannarum perpallidus	Listing Status SSC	Habitat Preference/ Requirements Tall grass areas. Localized summer resident, rare in	Detected/ Potential to Occur On Site N	Basis for Determination of Occurrence Potential Suitable tall grasslands do not occur within the project parcels due to the
Bell's sage sparrow Artemisiospiza [=Amphispiza] belli belli	WL	winter. Chaparral, coastal sage scrub. Localized resident.	L	invasion of non-native annual species such as garland daisy. This species has been reported previously within one mile of the project parcels (County of San Diego 2017). The open stands of maritime succulent scrub within and adjacent to the project parcels provide potentially suitable nesting habitat. However, the suitability of this habitat may be negatively affected by the common occurrence of
	MAMMA	LS (Nomenclature from Baker	r et al. 2003)	pedestrian and off-road vehicle activity.
VESPERTILIONIDAE VESPER BATS				
Pallid bat Antrozous pallidus	SSC	Deserts, canyons, and grasslands below 6,000 feet. Coniferous forests above 6,000 feet. Most abundant in desert habitats. Day and night roosts are located in crevices in rock outcrops, caves, mines, and trees. Tree roosts are primarily in cavities on redwoods, sequoias, oaks, riparian trees, and fruit trees, as well under exfoliating bark.	Ν	No suitable roosting habitat is present within the project parcels. Arthropods are present for foraging, but much of the habitat has been historically degraded by human activities. Lack of permanent water source on site further reduces habitat quality.

Sonsi	tivo Wildlifo (	Attachment 4 Species Occurring or With t	he Potential to (	)eeur
Sensi		Species Occurring or with t	Detected/	
Species' Common Name/ Scientific Name	Listing Status	Habitat Preference/ Requirements	Potential to Occur On Site	Basis for Determination of Occurrence Potential
Pale big-eared bat Corynorhinus townsendii pallescens	SSC	Caves, mines, buildings. Found in a variety of habitats, arid and mesic. Individual or colonial. Extremely sensitive to disturbance	N	Suitable roosting habitat is not present within the project parcels, and suitable foraging habitat is limited.
Townsend's western big-eared bat Corynorhinus townsendii townsendii	SSC	Day roosts in small groups, primarily in caves and mines. Very sensitive to human disturbance and may abandon roosts following human disruption. Night roosts may occur in caves, mines, or buildings. Found in a variety of habitats, arid and mesic. Primarily feeds on moths.	Ν	No caves or mines are present on site. Little potential foraging habitat is present on site that would be expected to attract this species. Foraging more likely to occur in longer-standing water that attracts a high density of moths and other invertebrates.
Spotted bat Euderma maculatum	SSC	Wide range of habitats, including desert scrubs, sub-alpine meadows, conifer forest, pinon- juniper woodland, canyon bottoms, riparian habitats, and pastures. Most often found in rough, rocky, semiarid, or arid terrain. Presence strongly tied to prominent rock features for roosting. Known from only four records in San Diego County.	N	This species is mostly reported from the eastern half of California. No suitable prominent rock features are present on- site.

Song	itiwo Wildlife G	Attachment 4 Species Occurring or With t	ha Datantial to (	
Sens		species Occurring or with t	Detected/	
Species' Common Name/ Scientific Name	Listing Status	Habitat Preference/ Requirements	Potential to Occur On Site	Basis for Determination of Occurrence Potential
Western red bat Lasiurus blossevillii	SSC	Generally associated with riparian habitats, especially willows, cottonwoods, and sycamores. Roosts alone in foliage of trees and large shrubs in habitats bordering forests, rivers, cultivated fields, and urban areas.	N	Marginally suitable trees for roosting are present in the landscaped areas of the adjacent residences and at the school to the north; however, no suitable roosting trees are present on-site. The San Diego Natural History Museum has a 1946 record of this species from approximately 0.4 mile southwest of the project site, but there no other records in the vicinity (County of San Diego 2017).
Yuma myotis Myotis yumanensis	*	Occurs in all Pacific states, and extends east to extreme western Montana and central Texas. Found in riparian, scrublands, deserts, and forests, where there is a permanent water source.	N	SanBIOS has a 1994 record of this species from approximately 0.5 mile southwest of the project parcels (County of San Diego 2017); however, no suitable roosting or foraging habitat occurs within the project site.
MOLOSSIDAE FREE-TAILED BA	rs			
Western mastiff bat Eumops perotis californicus	SSC	Occurs in desert scrub, chaparral, oak woodland, ponderosa pine and mixed conifer forests, and meadows. Strongly tied to areas with cliffs and other significant rock features for roosting.	N	No suitable roosting habitat is present within the project parcels, and suitable roosting habitat is limited.
Pocketed free-tailed bat Nyctinomops femorosaccus	SSC	Normally roost in crevice in rocks, slopes, cliffs. Lower elevations in San Diego and Imperial Counties. Colonial. Leave roosts well after dark.	N	No suitable roosting habitat is present within the project parcels, and suitable foraging habitat is limited.

9		Attachment 4 Species Occurring or With t	h - Dotoutiol to (	)
Sensiti		species Occurring or with t	Detected/	Jeeur
Species' Common Name/ Scientific Name	Listing Status	Habitat Preference/ Requirements	Potential to Occur On Site	Basis for Determination of Occurrence Potential
Big free-tailed bat Nyctinomops macrotis	SSC	Rugged, rocky terrain. Roost in crevices, buildings, caves, tree holes. Forages over stock ponds and other water bodies. Very rare in San Diego County. Colonial. Migratory.	N	No suitable roosting habitat is present within the project parcels, and suitable foraging habitat is absent.
LEPORIDAE RABBITS & HARES				
San Diego black-tailed jackrabbit Lepus californicus bennettii	SSC	Open areas of scrub, grasslands, agricultural fields.	0	This species was observed numerous times within the project parcels. The project parcels provides suitable habitat for this species, as the majority of the habitat is open or patchy in density and connected to a large expanse of undeveloped land to the east.
HETEROMYIDAE POCKET MICE & KA	NGAROO RAT	S		
Dulzura pocket mouse Chaetodipus californicus femoralis	SSC	Occurs along the edges of chaparral, sage scrub, and grassland in areas with gravelly soil and sunny openings. Most common in inland valleys and foothills throughout San Diego County and on the coast in North County. Less common on the coast in the southern part of the county.	N	While sage scrub with sunny opening occurs on site, suitable gravelly soil is absent.


		Attachment 4		
Sensit	ive Wildlife S	species Occurring or With t		Decur
Species' Common Name/ Scientific Name	Listing Status	Habitat Preference/ Requirements	Detected/ Potential to Occur On Site	Basis for Determination of Occurrence Potential
Northwestern San Diego pocket mouse Chaetodipus fallax fallax	SSC	Found throughout San Diego County, with the exception of flat lowlands in Anza Borrego Desert. Prefers shrubby habitats with loose and sandy soils, often with rock outcrops.	М	This species has been observed previously within 2 miles northeast of the project parcels (RECON 2005). Coastal sage scrub on-site, including the project impact area, is suitable, though frequent disturbance within the project parcels may reduce habitat value for this species.
Stephens' kangaroo rat Dipodomys stephensi	FE, CT	Grassland, open areas. Within San Diego County, known from several scattered locations in the northern portion of the County.	N	There are no records of this species in the southern portion of San Diego County. Suitable level grassland habitat is not present within the project parcels.
Pacific pocket mouse Perognathus longimembris pacificus	FE, SSC	Open coastal sage scrub; fine, alluvial sands near ocean. Within San Diego County, known primarily from several locations on Camp Pendleton. Historic population from the Tijuana River Valley is believed extirpated.	N	Potentially suitable habitat is present within the project parcels. However, the extant populations of this species in San Diego County are limited to northern, coastal sites (Tremor et al. 2017).

			Attachment 4		
	Sens	itive Wildlife S	Species Occurring or With t		Occur
<b>-</b>	s' Common Name/ ientific Name	Listing Status	Habitat Preference/ Requirements	Detected/ Potential to Occur On Site	Basis for Determination of Occurrence Potential
MURIDAE	OLD WORLD MIC	e & Rats			
San Diego desert Neotoma lepida		SSC	Coastal sage scrub and chaparral, where there are large rock outcrops. Middens generally made within rocky ledges or large cracks, or beneath large shrubs or cactus. Widespread throughout San Diego County, though more common in the eastern portion of the county, where habitat is less disturbed.	М	This species has been observed previously within 2 miles northeast of the project parcels (RECON 2005). Although the project parcels lack large rock outcrops preferred by this species for midden sites, the parcels provide suitable scrub habitat with cactus stands, within the project impact area.
Southern grasshopper mouse Onychomys torridus ramona		SSC	Found in grasslands or open coastal sage scrub west of the mountains, or in alluvial fans or desert scrub east of the mountains.	N	Open coastal sage scrub is present within the project parcels; however, coastal records of this species (including in the Tijuana river valley) are from populations believed to be extirpated (Tremor et al. 2017).
MUSTELIDAE	WEASELS, OTTER	RS, & BADGERS			
American badger <i>Taxidea taxus</i>		SSC, MSCP,	Grasslands, Sonoran desert scrub. Generally only occurs in large areas of undeveloped land,	N	The project parcels are located adjacent to a large developed area, and habitat on-site is too frequently disturbed to be suitable for this species.

	Sen	sitive Wildl <u>ife S</u>	Attachment 4 Species Occurring or With t	he Potential <u>to (</u>	Decur
	Common Name/ entific Name	Listing Status	: Habitat Preference/	Detected/ Potential to Occur On Site	Basis for Determination of Occurrenc Potential
FELIDAE	CATS				
Mountain lion Puma concolor		CFP, MSCP	Widespread; occurs in many habitats, provided there is sufficient cover. Found primarily in undeveloped areas, as well as less-densely populated rural communities and suburbs. Generally avoids areas of dense urban development.	L	Mule deer, this species' preferred prey, have moderate potential to occur (see below), and the project parcels occur at the western edge of a large expanse of undeveloped land. However, the project parcels do not provide regional connectivity. In addition, due to the project parcels' adjacency to urban development, they are subjected to frequent human disturbance, which may deter this species from using the site.
CERVIDAE	DEER				
Southern mule dee Odocoileus hemi		MSCP	Many habitats.	М	The project parcels are located at the western end of a large swath of suitable habitat. Frequent human disturbance may reduce habitat value, but this species may be expected to occasionally use the project site, including the project impact area for foraging.

			Attachment 4		
	Sensiti	ve Wildlife Sr	pecies Occurring or With		Occur
	Species' Common Name/ Scientific Name	Listing Status	Habitat Preference/ Requirements	Detected/ Potential to Occur On Site	Basis for Determination of Occurrence Potential
	<ul> <li>to support proposals to list as endange</li> <li>California Department of Fish and Wi</li> <li>City and County of San Diego Multiph</li> <li>P = City of San Diego Vernal Pool Habitat</li> <li>Proposed as endangered by the state of</li> <li>Taxa listed with an asterisk fall into of</li> <li>Taxa considered endangered or random transition of the state of the s</li></ul>	vernment Galifornia alifornia Idlife species of s which the U.S. I ered or threatene Idlife watch list e Species Conser Conservation P of California ne or more of the e under Section y restricted in di uy be peripheral	Fish and Wildlife Service has o ed; development and publication species vation Program covered species lan e following categories: 15380(d) of CEQA guidelines stribution, or declining throug to the major portion of a taxon	n of proposed rules for s hout their range 's range but which are	ation on biological vulnerability and threat(s) these taxa are anticipated) threatened with extirpation within California , riparian, old growth forests, desert aquatic
ETE(	CTED/POTENTIAL TO OCCUR				
=	observed				
[ = ]	not expected				
_ = M =	low potential moderate potential				

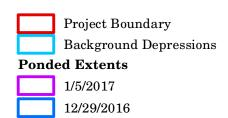
M = moderate potenH = high potential



Beyer Park Development Project 2017 Burrowing Owl and Least Bell's Vireo Survey Locations on USGS Map

RECON M:\JOBS5\8359\common\_gis\Fig1\_buowlbvi.mxd 1/17/2017 sab







### FIGURE B

Beyer Park Development Project 2016-2017 Wet Season Fairy Shrimp Survey Location on Aerial Photograph

# RECON

Enhancement and Restoration of Maritime Succulent Scrub as Habitat for Western Burrowing Owl and Beach Goldenaster for the Beyer Park Development Project San Diego, California

Prepared for City of San Diego Public Works Department 525 B Street, Suite 750 MS 908A San Diego, CA 92101

Prepared by RECON Environmental, Inc. 1927 Fifth Avenue San Diego, CA 92101 P 619.308.9333

RECON Number 8359-1 November 26, 2019

Myn Olson

Meagan Olson, Restoration Ecologist

### TABLE OF CONTENTS

Acro	nyms		iii
1.0	Intro	oduction	1
	1.1	Project Location	1
	1.2	Mitigation Requirements	1
2.0	Exis	ting Conditions	11
	2.1	Physical Characteristics	11
	2.2	Biological Conditions	14
	2.3	Rationale for Expecting Success	14
	2.4	Responsible Parties	22
3.0	Imp	ementation Plan	24
	3.1	Preliminary Design and Engineering	25
	3.2	Pre-Construction Activities	26
	3.3	Site Preparation Activities	30
	3.4	Installation Activities	31
	3.5	As-Built Reporting	34
	3.6	120-day Plant Establishment Period	34
4.0	Mair	ntenance Plan	34
1.0	man		01
5.0		ogical Performance Standards	
			36
	Ecol	ogical Performance Standards Maritime Succulent Scrub Restoration Vegetation Performance	<b> 36</b> 37
	<b>Ecol</b> 5.1	ogical Performance Standards Maritime Succulent Scrub Restoration Vegetation Performance Standards	<b> 36</b> 37 38
	<b>Ecol</b> 5.1 5.2	ogical Performance Standards Maritime Succulent Scrub Restoration Vegetation Performance Standards Enhancement Areas Vegetation Performance Standards	<b> 36</b> 37 38 39
	Ecol 5.1 5.2 5.3	ogical Performance Standards Maritime Succulent Scrub Restoration Vegetation Performance Standards Enhancement Areas Vegetation Performance Standards Beach Goldenaster Performance Standards	36 37 38 39 39
	Ecol 5.1 5.2 5.3 5.4 5.5	ogical Performance Standards Maritime Succulent Scrub Restoration Vegetation Performance Standards Enhancement Areas Vegetation Performance Standards Beach Goldenaster Performance Standards Burrowing Owl Performance Standards	36 37 38 39 39 39
5.0	Ecol 5.1 5.2 5.3 5.4 5.5	ogical Performance Standards Maritime Succulent Scrub Restoration Vegetation Performance Standards Enhancement Areas Vegetation Performance Standards Beach Goldenaster Performance Standards Burrowing Owl Performance Standards Photographic Documentation	36 37 38 39 39 39 39 40
5.0	Ecol 5.1 5.2 5.3 5.4 5.5 Mon	ogical Performance Standards Maritime Succulent Scrub Restoration Vegetation Performance Standards Enhancement Areas Vegetation Performance Standards Beach Goldenaster Performance Standards Burrowing Owl Performance Standards Photographic Documentation itoring Requirements	36 37 38 39 39 39 39 39 40 40
5.0	Ecol 5.1 5.2 5.3 5.4 5.5 Mon 6.1	ogical Performance Standards Maritime Succulent Scrub Restoration Vegetation Performance Standards Enhancement Areas Vegetation Performance Standards Beach Goldenaster Performance Standards Burrowing Owl Performance Standards Photographic Documentation itoring Requirements Maritime Succulent Scrub Vegetation Monitoring	36 37 38 39 39 39 39 39 40 41
5.0	Ecol 5.1 5.2 5.3 5.4 5.5 Mon 6.1 6.2	ogical Performance Standards Maritime Succulent Scrub Restoration Vegetation Performance Standards Enhancement Areas Vegetation Performance Standards Beach Goldenaster Performance Standards Burrowing Owl Performance Standards Photographic Documentation <b>itoring Requirements</b> Maritime Succulent Scrub Vegetation Monitoring Beach Goldenaster Monitoring	36 37 38 39 39 39 39 40 41 41
5.0	Ecol 5.1 5.2 5.3 5.4 5.5 Mon 6.1 6.2 6.3 6.4	ogical Performance Standards Maritime Succulent Scrub Restoration Vegetation Performance Standards Enhancement Areas Vegetation Performance Standards Beach Goldenaster Performance Standards Burrowing Owl Performance Standards Photographic Documentation itoring Requirements Maritime Succulent Scrub Vegetation Monitoring Beach Goldenaster Monitoring Burrowing Owl Monitoring	36 37 38 39 39 39 39 39 40 41 41 41
5.0	Ecol 5.1 5.2 5.3 5.4 5.5 Mon 6.1 6.2 6.3 6.4 Long	ogical Performance Standards Maritime Succulent Scrub Restoration Vegetation Performance Standards Enhancement Areas Vegetation Performance Standards Beach Goldenaster Performance Standards Burrowing Owl Performance Standards Photographic Documentation itoring Requirements Maritime Succulent Scrub Vegetation Monitoring Beach Goldenaster Monitoring Burrowing Owl Monitoring Reporting	36 37 38 39 39 39 39 40 41 41 41 41
5.0 6.0 7.0	Ecol 5.1 5.2 5.3 5.4 5.5 Mon 6.1 6.2 6.3 6.4 Long Adap	ogical Performance Standards         Maritime Succulent Scrub Restoration Vegetation Performance         Standards         Enhancement Areas Vegetation Performance Standards         Beach Goldenaster Performance Standards         Burrowing Owl Performance Standards         Photographic Documentation         itoring Requirements         Maritime Succulent Scrub Vegetation Monitoring         Beach Goldenaster Monitoring         Beach Goldenaster Monitoring         Burrowing Owl Monitoring	36 37 38 39 39 39 39 40 41 41 41 41 42 42

#### TABLE OF CONTENTS (cont.)

#### FIGURES

Regional Location	2
Project Location on USGS Map	
Project Location on City 800' Map	4
Project Location on Aerial Photograph	
Existing Biological Resources	.12
Project Location on Soils Map	.13
Project Location and Suitable Burrowing Owl Habitat	.19
Proposed Mitigation Design	.20
Artificial Burrowing Owl Burrow Plan	.29
	Project Location on City 800' Map Project Location on Aerial Photograph Existing Biological Resources Project Location on Soils Map Project Location and Suitable Burrowing Owl Habitat Proposed Mitigation Design

#### TABLES

1:	Direct Impacts to Vegetation and Associated Mitigation	7
2:	Mitigation Summary	8
3:	Required and Proposed Mitigation for Burrowing Owl Impacts	8
4:	Area Specific Management Directives	9
5:	Restoration Implementation Activities Schedule	26
6:	Container Stock for the Maritime Succulent Scrub Restoration	33
7:	Seed Mix for the Maritime Succulent Scrub Restoration	33
8:	Restoration Maintenance Schedule	36
9:	Vegetation Performance Standards <sup>1</sup> (percent)	37
10:	Enhancement Areas Vegetation Performance Standards (percent)	39
11:	Monitoring Schedule	40

#### PHOTOGRAPHS

1:	Existing On-site Low-growing, Open Maritime Succulent Scrub Habitat to be	
	Enhanced as Suitable Burrowing Owl Habitat, Central Portion of the	
	Mitigation Site, Facing West, May 2019	15
2:	Existing On-site Disturbed Maritime Succulent Scrub Habitat to be Enhanced	
	to Suitable Burrowing Owl Habitat, Central Portion of the Site Facing South,	
	May 2019	15
3:	Trail Planned for Closure, Northern Portion of the Mitigation Site, Facing East,	
	May 2019	16
4:	Proposed Burrowing Owl Burrow Location, Facing Northeast, May 2019	16
5:	Proposed Beach Goldenaster Mitigation Location, Facing Southeast, May 2019	17

## Acronyms

CDFW	California Department of Fish and Wildlife
City	City of San Diego
DSD	Development Services Department
MHPA	Multi-Habitat Planning Area
MMC	Mitigation Monitoring Coordination
MSCP	Multiple Species Conservation Program
PEP	Plant Establishment Period
Plan	mitigation and restoration plan
PWD	Public Works Department
SDZ ICR	San Diego Zoo Institute for Conservation Research
USFWS	U.S. Fish and Wildlife Service
USGS	U.S. Geological Survey

## 1.0 Introduction

The purpose of this mitigation and restoration plan (Plan) is to provide a guide for measures to mitigate for impacts to maritime succulent scrub and Diegan coastal sage scrub habitats during the construction of Bever Park. Mitigation for both vegetation communities will be accomplished through the enhancement of adjacent maritime succulent scrub and disturbed maritime succulent scrub, and the restoration of disturbed areas to maritime succulent scrub. Occupied habitat for western burrowing owl and beach goldenaster individuals will be impacted during construction. This Plan will also serve as the mitigation plan for both western burrowing owl (Athene cunicularia hypugaea) and beach goldenaster (*Heterotheca sessiliflora* ssp. sessiliflora). As a result, artificial burrows for western burrowing owls will be installed and enhancement and restoration of maritime succulent scrub determined to be occupied by western burrowing owl will be executed so that the mitigation areas will also serve as appropriate western burrowing owl habitat. The enhancement and restoration will also include installation of beach goldenaster individuals. This Plan includes a discussion of existing conditions, an implementation and maintenance plan, ecological performance standards, monitoring requirements, and details for long-term and adaptive management.

## 1.1 **Project Location**

The mitigation site is located on undeveloped City of San Diego (City) park land, southeast of the eastern terminus of Beyer Boulevard in the community of San Ysidro, city of San Diego (Figures 1–3). The mitigation site (site) is located immediately east of the Beyer Park development footprint. The mitigation site is found in the southeast quarter of Section 36, Township 18 South, Range 02 West, of the U.S. Geological Survey (USGS) 7.5-minute topographic map, Imperial Beach quadrangle (see Figure 2; USGS 1996). The mitigation site totals 14.12 acres and is situated on two parcels: Assessor Parcel Numbers 6380707100 and 6381701900 (Figure 4).

The mitigation site is situated within the City's Multiple Species Conservation Program (MSCP) Subarea Plan boundary. The majority of the site is located within the City's Multi-Habitat Planning Area (MHPA) boundary (see Figure 4).

## **1.2 Mitigation Requirements**

The City proposes the Beyer Park Development Project (project), which entails development and operation of a new community park with turf sports fields, picnic/gathering spaces, trails, a children's play area, a skate park, a fitness area, a half basketball court, a dog park, a comfort station, and other associated amenities and facilities. Additional details of the park are included in the Biological Technical Report (RECON 2019).








FIGURE 1 Regional Location






RECON M:\JOBS5\8359\common\_gis\Fig2\_buow\_mitplan.mxd 11/22/2019 fmm Project Location on USGS Map



M:\JOBS5\8359\common\_gis\Fig3\_buow\_mitplan.mxd 11/22/2019 fmm

Project Location on City 800' Map





Project Boundary Beyer Park Development Project Mitigation Site Parcels City of San Diego MHPA



FIGURE 4 Project Location on Aerial Photograph The project would result in direct impacts to 0.91 acre of maritime succulent scrub (Tier I), 4.86 acres of disturbed maritime succulent scrub (Tier I), 1.41 acres of Diegan coastal sage scrub (Tier II), and 4.29 acres of disturbed Diegan coastal sage scrub (Tier II; Table 1). These impacts would be mitigated through on-site mitigation: restoration of 3.70 acres of disturbed land and enhancement of 10.42 acres of maritime succulent scrub and disturbed maritime succulent scrub, for a total of 14.12 acres (Table 2).

Portions of the habitat that will be impacted by park construction have been determined to be occupied by burrowing owl and beach goldenaster individuals. Approximately 13.55 acres of occupied burrowing owl habitat (Table 3) will be impacted and requires mitigation of 10.42 acres of occupied burrowing owl habitat per mitigation requirements in Table 3 in the City's Land Development Code – Biology Guidelines (City of San Diego 2018a). The maritime succulent scrub that will be enhanced and restored for Tier I and II mitigation is also occupied burrowing owl habitat. Therefore, mitigation for occupied habitat will occur within the maritime succulent scrub enhancement/restoration areas described above. Up to 25 beach goldenaster individuals will be impacted and will be mitigated in-kind within the restoration area.

The mitigation for impacts to Tier I (maritime succulent scrub) and Tier II (Diegan coastal sage scrub) sensitive vegetation communities will be met through enhancement and restoration of maritime succulent scrub, a Tier I community. In addition, enhancement and restoring maritime succulent scrub habitat will also meet mitigation requirements for the following two sensitive species: western burrowing owl and beach goldenaster. The mitigation area encompasses the area within the MHPA but also incorporates adjacent lands outside of the MHPA to the east and southwest.

		Direct Imp		Table 1 tion and Associ	ated Mitigation			
	Direct Impacts Mitigation Ratios		Required Mitigation (acres)					
Vegetation Community by	to Vegetation- Outside MHPA	Inside the	Outside	Preserved Inside the	Preserved Outside the	Proposed Enhancement	Proposed Restoration	Total Proposed Mitigation
City of San Diego Tier	(acres)	MHPA	the MHPA	MHPA	MHPA	(acres)	(acres)	(acres)
Tier I			L L				· · · · ·	
Maritime succulent scrub	0.91	1:1		0.91	0	0.91	0	0.91
Disturbed maritime succulent scrub	4.86	1:1		4.86	0	4.86	0	4.86
Subtotal (Tier I)	5.77			5.77	0	5.77	0	5.77
Tier II <sup>1</sup>		L	<b>L</b>					
Diegan coastal sage scrub	1.41	1:1		1.41	0	$1.41^{1}$		1.41
Disturbed Diegan coastal sage scrub		1:1				0.60	0	
	4.29		1.5:1	0.60	5.54	2.64	0	6.14
			1.5:1				$2.90^{2}$	
Subtotal (Tier II)	5.70			2.01	5.54	$4.65^{1}$	$2.90^{2}$	7.55
Tier IV								
Disturbed land	5.05	0:1	0:1	0	0	0	0.80	0.80
Ornamental plantings	0	0:1	0:1	0	0	0	0	0
Other Land Cover Types								
Urban/Developed Land	0.64	0:1	0:1	0	0	0	0	0
Subtotal (Tier IV)	5.69			0	0	0	0	0
Subtotal (All Tiers)	17.16			7.78	5.54	10.42	3.70	0
Total	17.16			15	3.32	10.42	$3.70^{3}$	14.12

<sup>2</sup>Restoration of Tier I maritime succulent scrub habitat will be accomplished through conversion of disturbed lands.

<sup>3</sup>An additional 0.8 acre of disturbed land will be restored in anticipation that some of the edge areas near the trails and roads may not achieve success criteria. Total mitigation will be 14.12 acres.

Table 2 Mitigation Summary			
	Fulfillment of Mitigation		
Mitigation Method	(acre) <sup>1</sup>		
Restoration <sup>1</sup>	2.90		
$Enhancement^2$	10.42		
Additional restoration of disturbed land <sup>3</sup>	0.80		
TOTAL	14.12		
<sup>1</sup> Restoration will consist of converting disturbed lands to Tier I maritime	e succulent scrub appropriate for		

<sup>1</sup>Restoration will consist of converting disturbed lands to Tier I maritime succulent scrub appropriate for burrowing owl foraging and nesting. Restoration and enhancement acreages combined meet the required mitigation for impacts to Tier I and Tier II habitats.

<sup>2</sup>Enhancement will be focused on improving maritime succulent scrub appropriate for burrowing owl foraging and nesting. Restoration and enhancement acreages combined meet the required mitigation for impacts to Tier I and Tier II habitats.

<sup>3</sup>An additional 0.80 acre of disturbed land will be restored in anticipation that some of the edge areas near the trails and road may not achieve success criteria. Total mitigation will be 14.12.

	Table	e 3			
Required and Proposed Mitigation for Burrowing Owl Impacts					
	Dimest Imments to			-	l Amount of abitat to Fulfill
	Direct Impacts to Occupied BUOW	Mitigat	ion Ratio <sup>1</sup>		on (acres) <sup>2</sup>
Vegetation Community by City of San Diego Tier	Habitat- Outside MHPA (acres)	Inside the MHPA	Outside the MHPA	Inside the MHPA	Outside the MHPA
Tier I					
Maritime succulent scrub	0.20	1:1	2:1	0.20	0
Disturbed maritime succulent					
scrub	3.91	1:1	2:1	3.91	0
Tier II					
Diegan coastal sage scrub	0.18	1:1	1.5:1	0.18	0
Disturbed Diegan coastal sage	4.28	1:1	1.5:1	0.60	5.53
Tier IV	l	L	L	I.	I
Disturbed land	4.89	0:1	0:1	0	0
Ornamental plantings	0	0:1	0:1	0	0
Other Land Cover Types					
Urban/Developed Land	0.09	0:1	0:1	0	0
TOTAL	13.55			1	0.42
<sup>1</sup> Mitigation ratios are consistent w	ith Table 3 of the Land I	Jovalanmont	Code Biology	Guidolinos	

<sup>1</sup>Mitigation ratios are consistent with Table 3 of the Land Development Code Biology Guidelines.

<sup>2</sup>10.42 acres of occupied habitat is required for mitigation. Any areas successfully preserved in excess of the required amount may be utilized by the City for burrowing owl mitigation.

During the biological surveys, it was determined that the project site had potential to support burrowing owl. This required that the guidelines outlined in the MSCP Subarea Plan Area Specific Management Directives be implemented (Appendix A of City of San Diego 1997). Table 4 and the section below outline those requirements and how this Plan will address those requirements.

	Table 4
	Specific Management Directives
Area Specific Management Directives of the MSCP Subarea Plan	Proposed Action of Mitigation Plan
Conditions: During the environmental analysis of proposed projects, burrowing owl surveys (using appropriate protocols) must be conducted in suitable habitat to determine if this species is present and the location of active burrows.	During the habitat assessment it was determined that appropriate habitat was present within the project site due to the open nature of the vegetative structure, amount of disturbance, and presence of fossorial mammal burrows. The habitat mapped as suitable/occupied for the species is composed of open, low-growing maritime succulent scrub with patches of bare ground. In March and April of 2017, surveys were conducted in accordance with California Department of Fish and Wildlife (CDFW) breeding season survey guidelines (CDFW 2012). Burrowing owl sightings occurred on three separate occasions, four potential burrows were observed within the project site and one active burrow was observed east of the park development footprint, within the central west edge of the mitigation site. Burrowing owl sightings may represent the same individual. Based on the data, it is expected that at least one burrowing owl may utilize the site for wintering or transient stopovers during the wintering/non-breeding season (RECON 2017). The project site and active burrow are outside but adjacent to the MHPA. The proposed mitigation is partially within the MHPA.
If burrowing owls are detected, the following mitigation measures must be implemented: within the MHPA, impacts must be avoided; outside of the MHPA, impacts to the species must be avoided to the maximum extent practicable;	Construction of the park will impact 13.55 acres of occupied habitat outside of the MHPA.
any impacted individuals must be relocated out of the impact area using passive or active methodologies approved by the wildlife agencies;	Burrow exclusion and closure procedures are documented in this Plan in the event that potential burrows are observed within the mitigation site prior to park construction and restoration implementation. Pre-activity surveys will be conducted to determine the status of the burrowing owl on-site so that appropriate measures can be put in place. Passive methodologies will be employed to relocate the burrowing owl, if present, using a combination of burrow exclusion and creation of artificial burrows within the adjacent land preserved for burrowing owl mitigation.
mitigation for impacts to occupied habitat (at the Subarea Plan specified ratio) must be through the conservation of occupied burrowing owl habitat or conservation of lands appropriate for restoration, management and enhancement of burrowing owl nesting and foraging requirements.	This Plan outlines the enhancement and restoration of occupied habitat through the creation of artificial burrows to encourage nesting and enhancement and restoration of foraging habitat through vegetation management. In addition, the amount of enhancement and restoration of occupied habitat is done at the mitigation ratios set forth for the underlying sensitive vegetation and are shown in Table 1.
Management plans/directives must include: enhancement of known, historical and potential burrowing owl habitat;	The area to be enhanced/restored has been established as occupied habitat through several observations of a single burrowing owl and a potential active burrow during breeding season protocol surveys within the last three years. This Plan details how the habitat will be preserved and enhanced to support burrowing owl in the future, including the installation of an artificial burrowing owl cluster in suitable habitat away from park operations.
management for ground squirrels (the primary excavator of burrowing owl burrows).	Ground squirrels are present within the mitigation site in high quantities. Ground squirrel populations will be documented during annual assessment to ensure that there is not any drastic change in population.

Table 4			
Area Specific Management Directives			
Area Specific Management Directives			
of the MSCP Subarea Plan	Proposed Action of Mitigation Plan		
Enhancement measures may include	Three artificial burrows are planned for installation per this Plan.		
creation of artificial burrows and	Enhancement of disturbed maritime succulent scrub, enhancement		
vegetation management to enhance	of existing maritime succulent scrub, and species-specific restoration		
foraging habitat.	(for burrowing owl) of disturbed habitat to maritime succulent scrub are outlined in this Plan to enhance foraging habitat.		
Management plans must also include: monitoring of burrowing owl nest sites to determine use and nesting success;	A single burrowing owl was observed on-site during the breeding season protocol surveys completed in support of the biological technical report. No pairs or nesting was observed. However, this Plan requires monitoring for burrowing owl activity including nesting.		
predator control;	It has been recommended in the biological technical report that tall structures installed within the park (light poles, etc.) feature roosting deterrents so that new perching areas are not created for predators.		
establishing a 300 foot-wide impact avoidance area (within the preserve) around occupied burrows.	Passive methodologies will be employed to relocate any burrowing owl, if present, using a combination of burrow exclusion and creation of artificial burrows within the adjacent land preserved for burrowing owl mitigation. Proposed artificial burrow sites are		
	planned for installation and will be located 300 feet or more from the project boundary.		

The project would also result in impacts to 13.55 acres of burrowing owl occupied habitat. During surveys conducted in accordance with California Department of Fish and Wildlife (CDFW) breeding season survey guidelines (CDFW 2012), three burrowing owl observations occurred on separate occasions between March and April 2017 (these observations may represent the same individual). Based on the data, it is expected that at least one burrowing owl may utilize the site for wintering or transient stopovers during the wintering/non-breeding season (RECON 2017). The habitat mapped as suitable/occupied for the species is composed of open, low-growing maritime succulent scrub with patches of bare ground. Mitigation for these impacts would include installation of a cluster of three artificial burrows to provide suitable habitat for at least one pair of western burrowing owl, restoration and enhancement of 14.12 acres of open maritime succulent scrub habitat, and a five-year maintenance and monitoring program.

Lastly, there would be impacts to up to 25 beach goldenaster individuals and mitigation is required to reduce these impacts to less than significant. Impacts to beach goldenaster would be mitigated through on-site restoration. Only one individual was relocated during two site visits in spring 2019. A pre-construction survey will be conducted prior to project implementation which may result in a revision to the number of individuals mitigated.

Per the City MSCP Subarea Plan Appendix A, this Plan includes enhancement of known, historical, and potential burrowing owl habitat; management for ground squirrels; enhancement through artificial burrow installation and vegetation management; monitoring of burrowing owl use of the site during breeding and non-breeding seasons; and an implementation and maintenance plan designed to prevent predation of burrowing owls.

## 2.0 Existing Conditions

This section describes the existing physical and biological conditions of the areas within the proposed mitigation site and surrounding area. This includes a summary of land use, topographical features, soils, and hydrological features observed during biological surveys conducted between June 13, 2016, and August 7, 2017.

## 2.1 Physical Characteristics

## 2.1.1 Existing Land Use

The proposed mitigation site consists of undeveloped City land, with residential development approximately 500 feet to the northwest and County of San Diego (County) open space preserve to the east. The project footprint is west of the mitigation site. The mitigation site currently consists of maritime succulent scrub, disturbed maritime succulent scrub, and disturbed land (Figure 5). A large portion of the vegetation within the mitigation site has been subjected to recent and historic disturbance and unauthorized activity (e.g., off-highway vehicle use, pedestrian traffic, transient camps, trash dumping, and radio-controlled car running and course building).


## 2.1.2 Topography and Soils

The mitigation site is characterized by north-, south-, and west-facing slopes with numerous wide, exposed terraces.

Two soil types occur within the mitigation site: Olivenhain cobbly loam, 9 to 30 percent slopes (ohE), in the south and Olivenhain cobbly loam, 30 to 50 percent slopes (ohF) in the north (Figure 6; U.S. Department of Agriculture 2017). Olivenhain cobbly loam soils formed in ancient cobbly and gravelly alluvium and are located on marine terraces and mesas. The topsoil is typically well-drained cobbly loam with a very cobbly clay subsoil. Low slopes tend to form mima mounds on the surface, whereas steeper areas are easy eroded and tend to form gullies and cut banks (Natural Resource Conservation Service 2015).

## 2.1.3 Hydrology


The mitigation site is located near the northern extent of the Tijuana River watershed. Moody Canyon, which contains an unnamed tributary of the Tijuana River, occurs just within the northern end of the mitigation site.



	Project Parcels Boundary
	Beyer Park Development Project
	Mitigation Site
	100-foot Survey Buffer
	City of San Diego MHPA
Vege	tation Communities/Land Cover Types
	Mule Fat Scrub
	Maritime Succulent Scrub
	Disturbed Maritime Succulent Scrub
	Disturbed Diegan Coastal Sage Scrub
	Diegan Coastal Sage Scrub
	Disturbed Land
	Ornamental
	Urban/Developed
Burr	owing Owl Observation
	Burrowing Owl with Active Burrow Observation
	Burrowing Owl Observation
	Potentially Suitable Burrow
MSC	P Covered Species
$\triangle$	Otay tarplant
Not N	ISCP Covered Species
•	Beach Goldenaster
Plant	ts Recommended for Salvage
$\land$	Fish-hook Cactus
	San Diego Barrel Cactus



FIGURE 5 Existing Biological Resources





Project Parcels Boundary Beyer Park Development Project Mitigation Site City of San Diego MHPA

#### Soil Classification

Olivenhain cobbly loam, 9-30 % slopes Olivenhain cobbly loam, 30-50 % slopes



### FIGURE 6 Project Location on Soils Map

### 2.2 Biological Conditions

There are three vegetation communities within the 14.12-acre mitigation site: maritime succulent scrub (8.30 acres), disturbed maritime succulent scrub (2.13 acres), and disturbed land (3.70 acres; see Figure 5).

Maritime succulent scrub is the dominant existing vegetation community within the mitigation site and is comprised of an open density of low growing shrubs. The maritime succulent scrub is dominated by San Diego bur-sage (*Ambrosia chenopodifolia*), jojoba (*Simmondsia chinensis*), cliff spurge (*Euphorbia misera*), coast prickly pear (*Opuntia littoralis*), California buckwheat (*Eriogonum fasciculatum*), San Diego viguiera (*Bahiopsis laciniata*), and California sagebrush (*Artemisia californica*). Otay tarplant (*Deinandra conjugens*) also occurs in the maritime succulent scrub found within the northern portion of the site. The species composition and general cover parameters in these undisturbed habitat areas was used as a guide in developing the restoration program throughout the mitigation site.

The disturbed maritime succulent scrub occurs throughout the mitigation site in areas that have been subjected to human-caused disturbance and non-native plant species invasion. The species composition is similar to the undisturbed stands of maritime succulent scrub. However, the overall vegetation density and height are lower, and there is a greater occurrence of non-native plant species including black mustard (*Brassica nigra*) and non-native grasses.

Disturbed land within the mitigation site consists of a complex of dirt roads and unauthorized pedestrian and off-road vehicle trails traversing the site, as well as a series of open areas characterized by exotic vegetation. The vegetated portions of disturbed land are dominated primarily by garland daisy (*Glebionis coronaria*) and Russian thistle (*Salsola tragus*), with scattered non-native grasses. The disturbed areas of the site also support evidence of fossorial mammal burrows.

### 2.3 Rationale for Expecting Success

### 2.3.1 Restoration Goals

The goals for this mitigation project are to restore, enhance, and maintain maritime succulent scrub habitat that is suitable for burrowing owl, beach goldenaster, and Otay tarplant (although mitigation for Otay tarplant is not a requirement of this project) (Photographs 1 through 5). Currently degraded areas will be improved through restoration to native maritime succulent scrub habitat suitable for burrowing owl foraging and nesting and beach goldenaster. Areas that currently support suitable burrowing owl habitat and Otay tarplant will be maintained to continue to support those species.



Existing On-site Low-growing, Open Maritime Succulent Scrub Habitat to be Enhanced as Suitable Burrowing Owl Habitat, Central Portion of the Mitigation Site, Facing West, May 2019



Existing On-site Disturbed Maritime Succulent Scrub Habitat to be Enhanced to Suitable Burrowing Owl Habitat, Central Portion of the Site Facing South, May 2019



PHOTOGRAPH 3 Trail Planned for Closure, Northern Portion of the Mitigation Site, Facing East, May 2019



PHOTOGRAPH 4 Proposed Burrowing Owl Burrow Location, Facing Northeast, May 2019





PHOTOGRAPH 5 Proposed Beach Goldenaster Mitigation Location, Facing Southeast, May 2019



The restoration activities aim to restore and enhance maritime succulent scrub habitat as one contiguous patch of suitable wildlife habitat that is adjacent to additional habitat on County preserved land. Currently the site supports areas suitable for burrowing owl, including low-growing shrubs and open ground, and evidence of ground squirrel activity. The methods described in this Plan are intended to further enhance these areas and restore additional areas to maritime succulent scrub habitat that is suitable as western burrowing owl habitat.


#### 2.3.2 Restoration Site Suitability

The proposed location of the mitigation site is immediately east of the project development site, dominated by existing maritime succulent scrub habitat, and within the area where western burrowing owls and burrows were observed during focused surveys and suitable habitat was mapped during the burrowing owl habitat assessment (Figure 7; RECON 2017). The beach goldenaster-designated restoration area was chosen based on the sandy, erodible soils found in this area, which are appropriate for beach goldenaster growth and establishment. The existing maritime succulent scrub habitat within the mitigation site is fragmented and contains evidence of anthropogenic impacts, through the presence of unauthorized trails used by pedestrians and vehicles. The restoration activities described in this Plan will remove the fragmentation and effects of the anthropogenic impacts to create one contiguous patch of maritime succulent scrub that is suitable for burrowing owl foraging and nesting. In addition, it is anticipated that restoration of the disturbed lands to native habitat and enhancement of the disturbed maritime succulent scrub will reduce the extent of non-native invasive plants and will increase the habitat quality of this vegetation community.

The proposed mitigation site is considered suitable maritime succulent scrub, burrowing owl, and beach goldenaster restoration; factors that support this assessment include:

- 1) located on City-owned lands within and adjacent to the MHPA;
- 2) current use of site by fossorial mammals;
- 3) adequate site access;
- 4) proximity to water source;
- 5) proximity to existing habitat east of the site with similar soils and topography;
- 6) presence of adjacent native scrub habitat;
- 7) avoidance of utility easements; and
- 8) outside any brush management zone.


Existing utility access roads occur near the proposed mitigation site (Figure 8); these roads will facilitate both short- and long-term maintenance access for restoration activities while their location is also far enough away from proposed owl burrow locations that the occasional vehicular traffic will not pose a risk to owls or wildlife. Once restored, long-term maintenance and management of the site will be executed by the City's Parks and Recreation Department as part of their Open Space management program. No utility easements are present within the mitigation site (mitigation credit is not allowed within any easements) and potential future development in adjacent areas was taken into consideration when identifying the mitigation site.



Project Parcels Boundary Project Impact Area City of San Diego MHPA Western Burrowing Owl Suitable Habitat Burrowing Owl with Active Burrow Observation Potentially Suitable Burrow



FIGURE 7 Project Location and Suitable Burrowing Owl Habitat



M:\JOBS5\8359\common\_gis\Fig8\_buow\_mitplan.mxd 11/22/2019 fmm



Mitigation Site

Project Parcels Boundary

Beyer Park Development Project

City of San Diego MHPA

**County Preserve** 

#### **Sensitive Plant Species Observations**

🛆 🛛 Otay tarplant

#### **Plants Recommended for Salvage**

▲ Fish-hook Cactus

▲ San Diego Barrel Cactus

#### **Mitigation Design**

#### Enhancement

Existing Maritime Succulent Scrub Habitat

Existing Disturbed Maritime Succulent Scrub Habitat \_\_\_\_\_

#### **Restoration**

Existing Disturbed Land

#### **Mitigation Details**

- ----- Trails to Remain Open
- **••••** Trails to be Closed
- Proposed Artificial Owl Burrow Locations
   Proposed Beach Goldenaster Mitigation Location



FIGURE 8 Proposed Mitigation Design

#### 2.3.3 Restoration Viability

The viability of the proposed mitigation was assessed during the preparation of this Plan per the City's Land Development Code – Biology Guidelines (City of San Diego 2018a). The assessment included consideration of the site's connectivity to larger planned open space, the surrounding land uses, and sensitivity of maritime succulent scrub, western burrowing owl, and beach goldenaster to change. While the Beyer Park development will occur to the west of the mitigation site, land uses to the north, south, and east are largely planned as open space per the City's MHPA and County of San Diego preserve area (see Figure 4). The location of the restoration and enhancement adjacent to the larger open space preserve will reduce fragmentation of this sensitive vegetation community and increase viability and longevity of the habitat quality.

In preparing this Plan, the most current resources were utilized to develop a viable approach to mitigation for potential impacts to western burrowing owl. The San Diego Zoo Institute for Conservation Research (SDZ ICR) is a global leader in extinction research and their Recovery Ecology team works closely with local partners to help land managers protect western burrowing owl. Information regarding SDZ ICR's research can be found in their 2018 Project Report for burrowing owls (SDZ ICR 2018). The San Diego Natural History Museum's (SDNHM) research division, the Biodiversity Research Center of the Californias, is a leader in natural sciences for the scientific study of natural history, biological diversity, and evolution within southern California. Mr. Kevin Clark serves as the SDNHM's Director of Bioservices and has worked with burrowing owls conducting surveys and preparing management and mitigation plans for over 20 years.

The County of San Diego preserve area located immediately east of the mitigation site provides wildlife connectivity to the mitigation site and further suitable habitat for burrowing owls (Kevin Clark, pers. comm., May 15 and 29, 2019). Beyer Park will be located to the west; however, the proposed owl burrows were intentionally positioned towards the eastern side of the mitigation site, away from Beyer Park. Proposed burrow locations will provide a natural viewpoint for burrowing owls to observe foraging habitat within and adjacent to the mitigation site while the view of Beyer Park will be obstructed by natural topography. Burrow locations are located within or adjacent to disturbed land to avoid impacts to existing native vegetation during mound creation.

The design of Beyer Park includes several modifications to preserve the adjacent mitigation site as suitable for burrowing owl. Modifications include a single row of tall shrubs along the park's eastern perimeter to obstruct view of the park by owls and the installation of perch exclusion devices on light posts.

Burrowing owl site fidelity was considered when assessing sensitivity of burrowing owls to change. The mitigation site includes the one active owl burrow previously observed and is within 1,000 feet of the potentially suitable burrows that were observed during focused surveys and the burrowing owl habitat assessment (RECON 2017). Burrowing owls that may return to the area can readily locate the mitigation site due to its proximity to the impacted active and potential burrows. The pre-existing land use of the impact area and

mitigation site included burrowing owl foraging with no documentation of breeding. The mitigation site was designed to encourage additional use of the site for winter foraging and breeding with the inclusion of artificial owl burrows.

The artificial owl burrows recommended for installation are based on the most recent plans created by the SDZ ICR (2017). The placement of the artificial burrows within the mitigation site was determined based on the recommendations included in the SDZ ICR's Burrowing Owl Conservation and Management Plan for San Diego County (SDZ ICR 2017) and through on-site consultation with Mr. Clark of the SDNHM. Proposed artificial burrow locations are based on their location away from large populations of coast cholla (*Cylindropuntia prolifera*), which have been known to be used by wood rats to exclude owls from burrows, and from the proposed park to avoid inadvertent harassment of owls by park use.

## 2.4 **Responsible Parties**

### 2.4.1 Project Proponent and Financial Responsibility

The project proponent (City Public Works Department [PWD]) will be responsible for retaining (1) a qualified Restoration Specialist with over five years of experience monitoring habitat restoration to oversee the entire installation and monitoring of the mitigation program in coordination with City Development Services Department (DSD) staff and (2) a qualified installation/maintenance contractor with expertise in restoration of native habitat and artificial owl burrow installation and maintenance. Contact information for the City's PWD Project Manager is provided below:

Contact:	Ms. Maya Mazon
	City of San Diego
	Public Works Department
	525 B Street, Suite 750
	San Diego, CA 92101
	Office: 619-533-4620

The City PWD will be responsible for financing the installation, five-year maintenance program, and biological monitor of the proposed mitigation described in this Plan.

### 2.4.2 Responsible Agencies

The City DSD will be responsible for issuing any necessary permits and reviewing and approving this Plan.

Contact: Mr. Mark Brunette City of San Diego Development Services Department 1222 First Avenue, MS 301 San Diego, CA 92101-4101 Office: 858-654-4237 Due to the location of the mitigation site on City-owned preserve lands, the City's Parks and Recreation Department will be responsible for overseeing the establishment and development of habitat during the five-year maintenance and monitoring period and beyond. The primary avenue for the City's participation is through the permitting process; reviewing and commenting on this Plan, the construction documents, and subsequent annual reports; and inspecting and commenting on significant milestones involved in the implementation of this Plan.

Contact: Ms. Gina Washington City of San Diego Parks and Recreation Department Office: 858-538-8066 gwashington@sandiego.gov

#### 2.4.3 Restoration Specialist

Overall supervision of the installation and maintenance of this restoration effort will be the responsibility of a Restoration Specialist with at least five years of maritime succulent scrub restoration and artificial burrowing owl burrow installation. The Restoration Specialist will oversee the efforts of the installation/maintenance contractor for the life of the restoration. Specifically, the Restoration Specialist will educate all participants about restoration goals and requirements; inspect plant material; directly oversee planting, seeding, weeding, installation of artificial owl burrows, and other maintenance activities; and other maintenance activities; and conduct regular monitoring as well as annual assessments of the restoration effort. The Restoration Specialist will provide the PWD Project Manager and contractor with a written monitoring memo, including a list of items in need of attention. The Restoration Specialist will prepare and submit required reports annually.

#### 2.4.4 Installation/Maintenance Contractor

The City PWD Project Manager will hire a qualified restoration contractor, i.e., artificial burrowing owl burrow installation, sensitive plant species restoration, and native and nonnative plant identification. The contractor will be a firm holding a valid C-27 Landscape Contracting License from the State of California, a valid Pest Control Business License, and a Qualified Applicator Certificate or Qualified Applicator License, with Category B, that will allow them to perform the required work for this restoration effort. The PWD Project Manager may change contractors at their discretion.

During the installation, the contractor will be responsible for initial weed control/dethatching, irrigation installation (if applicable), implementation of grow/kill cycles, mound creation, artificial burrow installation, barrier installation, and planting and seeding, as well as maintenance of the restoration site during the 120-day Plant Establishment Period (PEP) and five-year maintenance period.

Following installation, the contractor will submit marked up as-builts for all activities that occurred during implementation to the PWD Project Manager. The contractor will be held responsible for meeting the success criteria specified for the PEP until formal sign-off of the PEP has been obtained from the Restoration Specialist, PWD Project Manager, and City DSD staff.

Following formal sign-off of the PEP, the contractor will maintain the restoration areas for five years. During this period, the contractor will service the entire mitigation site according to the maintenance schedule (Section 4.0, below). Service will include, but not be limited to, weed control, irrigation maintenance, trash removal, watering, dead plant replacement, re-seeding, and pest and disease management. All activities conducted will be seasonally appropriate and approved by the Restoration Specialist and PWD Project Manager. The contractor will meet with the Restoration Specialist and PWD Project Manager at the site when requested and will perform all checklist items in a timely manner as directed.

### 2.4.5 Burrowing Owl Biologist

A qualified biologist with experience monitoring and surveying for burrowing owls will be required if work occurs during burrowing owl breeding season (February 1–August 31). The biologist will determine if burrowing owls are present and, if present, will work with restoration crews to direct work in a manner that avoids impacts to burrowing owls.

### 2.4.6 Native Plant Nursery

Seed collection and bulking, plant salvage and storage, and container plant propagation will be conducted by a nursery that specializes in native plants and contract seed collection and growing. The nursery will be responsible for providing brief updates on the progress of plant salvage, seed collection, and bulking activities to the Restoration Specialist and City PWD Biologist.

# 3.0 Implementation Plan

This section describes the design of the proposed mitigation and how it will be implemented. Implementation of the mitigation efforts would be conducted under the direction of the qualified habitat Restoration Specialist with close coordination with the City PWD Biologist and shall adhere to appropriate standards stated in the current City's "Whitebook" edition (City of San Diego 2018b or updated, as relevant). Seed collection should commence at least two seasons prior to the initiation of project impacts. All other mitigation activities would commence the first summer-fall season prior to, or concurrently with, construction. Activities that take place during the burrowing owl breeding season (February 1–August 31) would require the presence of a burrowing owl monitor. The timing of artificial burrow installation and burrowing owl exclusion would be closely timed with construction activities, coordinated with the City, and will include the surveys outlined in the Biological Technical Report (RECON 2019). The proposed mitigation design is shown on Figure 8.

## 3.1 Preliminary Design and Engineering

Mitigation would occur adjacent to the project site within the City-owned parcel. Mitigation would consist of improvements to maritime succulent scrub habitat through restoration and enhancement efforts. Restoration will occur on approximately 3.70 acres of disturbed lands. Disturbed land will be restored to maritime succulent scrub suitable for burrowing owl foraging and nesting through weed maintenance, container plant installation, and seeding. Decompaction of disturbed areas that are currently unauthorized trails or roads will occur, as needed. Enhancement will occur for approximately 2.13 acres of disturbed maritime succulent scrub. Disturbed maritime succulent scrub will be enhanced to maritime succulent scrub through weed maintenance. It is not anticipated that installation of container plants and/or seed will be necessary for the disturbed maritime succulent scrub areas. Approximately 8.30 acres of existing maritime succulent scrub will be further enhanced through minor weed maintenance only. All areas should be maintained as suitable burrowing owl habitat throughout the five-year maintenance and monitoring period, as described in Section 4.0. A figure depicting the suitable habitat present adjacent to the project site can be found in Figure 7. Areas not mapped as suitable habitat will be enhanced to create foraging habitat for burrowing owl. A figure depicting the mitigation site boundaries, and the enhancement and restoration areas can be found in Figure 8.

To further enhance the mitigation area, artificial owl burrows will be installed, existing Otay tarplant populations will be preserved, and an area that supports beach goldenaster will be created (see Figure 8).

Within the mitigation site, a cluster of three artificial owl burrows would be constructed and installed to provide habitat to support one breeding pair of western burrowing owls using the most up-to-date research. The site would support 14.12 acres of suitable western burrowing owl/maritime succulent habitat restored through dethatching, weed maintenance, native plant installation and hand seeding, barrier construction, and continued maintenance and monitoring. Otay tarplant will be preserved by ensuring that the population will not be disturbed during enhancement and restoration activities. Beach goldenaster would be restored through seed collection, container plant installation, and seed bulking and dispersal. Implementation activities are described in Sections 3.3 and 3.4 and ongoing maintenance and monitoring activities are discussed in Section 4.0. For beach goldenaster, a pre-construction survey will be conducted to determine the number of individuals present at the time of the proposed project. Impacted beach goldenaster individuals will be mitigated in-kind through restoration. The results of this preconstruction survey may inform the number of beach goldenaster to planted.

If owl exclusion activities take place within burrowing owl breeding season (February 1 to August 31), additional precautions may be required and will be determined through discussion with the City PWD Biologist. Table 5 presents the order of occurrence for the

proposed restoration activities and the months in which they are to occur but does not denote frequency.

R	estor	ation	Imnler	Tabl nenta	le 5 tion Ac	etiviti	es Scł	nedule				
Order of Occurrence	Jan	Feb <sup>1</sup>	Mar <sup>1</sup>	$Apr^1$	May <sup>1</sup>	Jun <sup>1</sup>	Jul <sup>1</sup>	Aug <sup>1</sup>	Sep	Oct	Nov	Dec
Pre-Construction												
1. Plant Salvage	Х	Х	Х	Х	Х	Х	Х	Х	Х	Х	Х	Х
2. Beach Goldenaster								Х	х	х	х	
Seed Collection								л	л	л	л	
3. Beach Goldenaster									х	х	х	х
Bulking									Λ	л	Л	Λ
4. Mound Creation <sup>2</sup>									Х	Х		
5. Artificial Owl Burrow										х	х	
Installation <sup>2</sup>										л	л	
6. BUOW Exclusion/									х	х	х	
Passive Relocation <sup>2,3</sup>									Λ	л	Л	
7. Burrowing Owl		Х	x	x	x	Х	x	x				
Relocation <sup>3</sup>		Λ	Λ	Λ	Л	Λ	А	Λ				
			Sit	te Prep	aratio	1			•			
8. Barrier/Signage											Х	Х
9. Dethatching						Х	Х	Х				
10. Irrigation System									Х	х		
Installation <sup>3</sup>									А	л		
11. Grow/Kill Cycle	Х	Х	Х	Х	Х							
			-	Install	ation			-				
12. Plant Installation	Х	Х									Х	Х
13. Seeding	Х	Х										Х
<sup>1</sup> BUOW breeding season												
<sup>2</sup> Activities must occur pric	or to an	y grour	nd distu	rbance o	or vegeta	ation re	moval					
<sup>3</sup> If needed												

## **3.2 Pre-Construction Activities**

Required pre-construction activities include native plant salvage; beach goldenaster survey, seed collection, bulking, and plant propagation; mound creation; artificial owl burrow installation; trail decompaction; and burrowing owl exclusion. These activities would occur prior to the start of the construction of Beyer Park, in particular, mound creation and owl burrow installation must occur prior to construction to avoid potential significant impacts to burrowing owls. Restoration activities should occur in the order included in the following sections, although seasonal variability should be taken into consideration and the contractor's best professional judgment should be applied. Some activities may be conducted concurrently. The timing of all activities should be closely coordinated with the City PWD Biologist and Wildlife Agencies.

### 3.2.1 Native Plant Salvage

Native species indicative of maritime succulent scrub occurring within the impact area appropriate for salvage would be collected prior to construction activities (see Figure 5). Anticipated species to be salvaged include coast barrel cactus (*Ferocactus viridescens*) and fish-hook cactus (*Mammillaria dioica*). All plants would be salvaged from the ground using

hand tools to remove the plant and root ball and the same methods would be applied for both species. The plants would be bare rooted, root trimmed, and the plants stored under shade cloth for one to three weeks, depending on weather conditions and season, to allow roots to callus. This will prevent to and encourage protective callus development on freshly exposed surfaces. Once the roots have callused, the barrel cactus and fish-hook cactus would be transplanted either within the mitigation site or into containers to be cared for at a local native plant nursery until the mitigation site is ready for plant installation. If plants require care for longer than six months, the nursery would provide quarterly (every three months) progress updates with photos to document plant health. Brief updates would be provided to the Restoration Specialist and City PWD Biologist.

### 3.2.2 Beach Goldenaster Seed Collection and Propagation

Beach goldenaster seed would be collected from the existing plant populations found within the impact area once the plants have set seed, likely between August and November but may vary based on seasonal weather patterns. Collected seed would be taken to an approved native plant nursery, rough cleaned, and stored until the fall. In the fall, when temperatures cool and conditions begin to favor native perennial plant germination, the seed would be sown into flats to germinate over the winter for container plant propagation and seed bulking. Individuals would be properly cared for through flowering and seed set and seed would be collected and rough cleaned. The bulking process would continue until adequate seed quantities are obtained to meet the project requirements, which may require several seasons (at least two) of bulking. In addition, 30 beach goldenaster container plants would be produced for installation within the mitigation site. The nursery would provide quarterly (every 3 months) progress updates with photos to document progress of the bulking activities to the Restoration Specialist and City PWD biologist.

#### 3.2.3 Barriers

Concurrent with mound creation, temporary barriers will be installed at all unauthorized access point into the mitigation site to prevent unauthorized trespassing by people and vehicles. Barriers will not be installed at locations that will prohibit entrance into the site by maintenance or water trucks for the purposes of maintaining the mitigation site. Particular attention will be given to prohibit entrance into the site from the east and south by off-road vehicles. It is recommended that physical barriers (such as k-rails, orange environmental fencing, rocks, etc.) be installed if their removal at the end of the mitigation would not cause damage to native vegetation or owl burrows, as directed by the City PWD Biologist. Once grading is complete, signs would be installed to provide notice that the area is an ecological preserve, notify that trespassing is prohibited, and cite penalties for trespass violation including liability for repair of any damage to soil or biological resources within the barrier. Signs in both Spanish and English will be mounted at approximately 200-foot intervals around the mitigation site on metal t-posts or similar.

The mitigation site will be permanently fenced with three wire cable fencing or equivalent along the perimeter of the mitigation site. Vegetation will be strategically placed along the trails and at other strategic locations, to prevent unauthorized entry and to minimize vandalism. Protection of the mitigation site from human disturbance is essential for success. Of particular importance is protection of the mitigation site from pedestrians and off-road vehicles. Any permanent fencing would be installed in consultation with the City.

### 3.2.4 Mound Creation

Mound creation at the site would be implemented to create suitable topography for owl burrows. Mounds would be approximately 3 feet high to allow space for the burrow installation and to provide the owls a higher elevation relative to the surroundings for perching.


The mound creation would be conducted under the direction of the Restoration Specialist. Care would be taken during grading to avoid impacts to existing native plants. Areas that are to remain unaffected by mound creation activities would be marked prior to implementation. Grading and creation of the mounds would be done in a manner that removes or erases unauthorized trails and soil work will be done strategically to help visibly blend the unauthorized trails within the mitigation site in the approximate locations shown on Figure 8. The grading would be implemented using a small bulldozer. The equipment operator would also be experienced in habitat restoration work. The appropriate BMPs will be installed per the standards included in the current City's "Whitebook", as needed.

### 3.2.5 Trail Decompaction

Concurrent with mound creation, trails to be closed will be decompacted, as needed. Areas where soil has become compacted from off-road-vehicle activity that may inhibit the planting and establishment of container plants will be targeted for decompaction. Trail decompaction would be conducted under the direction of the qualified restoration specialist. Trail decompaction activities will be conducted in a manner that does not result in impacts to adjacent native vegetation or soil crusts. Trail decompaction will be accomplished using a small bulldozer with ripping tines, or similar. The appropriate BMPs will be installed per the standards included in the current City's "Whitebook", as needed.

#### 3.2.6 Owl Burrow Installation

Artificial owl burrows would be installed within the created mounds in the approximate locations shown on Figure 8. Burrows would be built and installed per the drawings shown in Figure 9. Figure 9 includes the artificial burrowing owl burrow design developed and modified by the SDZ ICR (SDZ ICR 2018). The artificial owl burrows would be constructed with wood boxes and plastic corrugated pipe and installed within the created mounds. Owl burrows would be installed per Figure 9 and in a manner that supports western burrowing owl use of the mounds, including but not limited to installing burrow entrances in appropriate locations for owl perching and installing entrances at angles that preclude rain runoff from entering burrows.






FIGURE 9 Artificial Burrowing Owl Burrow Plan

### 3.2.7 Burrowing Owl Exclusion

If burrowing owls are found on the site during the pre-construction surveys, any potentially impacted burrowing owl individuals must be relocated out of the impact area using passive or active methodologies approved by the Wildlife Agencies. Burrow exclusion is a method of passive relocation that precludes owls from re-entering burrows that they have exited. The method outlined below includes an approach recommended by the SDZ ICR and requires installing one-way doors at all burrow entrances to evict owls from burrows that may be impacted during construction and encourage them to move into the nearby artificial burrows. Burrowing owl exclusion would take place after the installation of the artificial burrows and outside of burrowing owl breeding season (February 1 to August 31). The following guidelines conform to the Staff Report on Burrowing Owl Mitigation (CDFW 2012).

Prior to exclusion, all potential burrows would be scoped and exclusionary, one-way doors installed. Exclusion should take place during the early morning or late afternoon hours when owls are typically active outside of their burrows. Exclusionary doors would be left in place for three or more days and burrows should be scope twice daily during the early morning or late afternoon hours after exclusionary door installation to ensure that owls have vacated the burrows. Once it has been determined through scoping and monitoring that owls are no longer occupying the burrow, the burrow would be collapsed using heavy equipment or hand tools.

For this mitigation project, it is anticipated that active burrowing owl relocation will not be required if project activities are timed appropriately. If active burrowing owl relocation is required, these activities will be determined through discussion with the City PWD Biologist.

## **3.3 Site Preparation Activities**

Required site preparation activities include barrier installation, weed dethatching, irrigation system installation, and a grow-kill cycle. Site preparation activities would occur prior to or concurrent with the start of the construction of Beyer Park. Site preparation activities should occur in order listed in the following sections, although seasonal variability should be taken into consideration, the contractor's best professional judgment should be applied, and some activities may be conducted concurrently.

### 3.3.1 Dethatching

Prior to mound creation and outside of the burrowing owl breeding season (February 1 through August 30), crews familiar with native and non-native plants would remove the accumulated weedy thatch throughout the site using line trimmers and rakes.

Areas of black mustard and garland daisy within the restoration and enhancement areas, in particular, would be targeted for dethatching as these areas inhibit owl activity due to the tall structure of these species. Cut material would be raked into piles, removed from the site, and taken to a landfill or put into a green waste dumpster for disposal. Removal of the thatch aides in creating space for mounds, preparing the site for container plant installation and hand seeding, and reducing future weed growth that may inhibit use of the site by burrowing owls.

#### 3.3.2 Irrigation System Installation

A temporary aboveground irrigation system will be installed within areas planned to receive container plants in the disturbed maritime succulent scrub (enhancement areas/ trail closure areas) and disturbed areas (restoration areas) at the restoration contractor's discretion and with the approval of the City PWD Biologist. The irrigation system would be field fit to ensure adequate irrigation coverage to all installed container plants. In particular, the beach goldenaster mitigation area will be on a separate station to allow for this area to be irrigated at the specific duration and frequency as required to maintain the species without impacting the establishment of other vegetation as these plants may require longer periods of dry-out between watering events compared to other planted species. If a point of connection to a reliable water source is not available at the time of mitigation implementation, a water truck will be utilized to provide supplemental irrigation to container plants.

### 3.3.3 Grow-Kill Cycle

After installation of the irrigation system, the stations located within the disturbed areas would run for a period of approximately 30 days. At the end of the 30-day period, all weeds would be sprayed with the appropriate herbicide. Weeds would continue to be treated with herbicide every two weeks until weed germination is no longer observed to ensure adequate suppression of the weed seed bank. This process typically requires three rounds of herbicide treatment.

If an irrigation system is not installed and there is time available within the project schedule, a grow-kill cycle would be performed through one rain season. Weeds would be allowed to germinate from natural rainfall and killed once they reach the appropriate size (less than 6 inches in height and/or prior to setting seed) for herbicide treatment (City of San Diego 2018b). Supplemental water would not be applied. All weeds would be treated before flowering and setting seed.

## 3.4 Installation Activities

Required installation activities include maritime succulent scrub and beach goldenaster plant and seed installation. Installation activities would occur after site preparation activities are complete, although seasonal variability should be taken into consideration, the contractor's best professional judgment should be applied, and some activities may be conducted concurrently. Planting and seeding will occur in areas shown on Figure 8 as disturbed maritime succulent scrub, disturbed land, trails to be closed, and the beach goldenaster mitigation location.

### 3.4.1 Plant and Seed Installation

The maritime succulent scrub habitat would be planted after the installation of the owl burrows and after the first significant rain of the rain season. See Table 5 for the seeding and planting schedule. The mitigation site currently supports maritime succulent scrub, disturbed maritime succulent scrub, and disturbed habitats. Plant and seed installation will occur within the disturbed habitat areas, including within trails to closed. The restoration of native plant communities at the site would be based on a principle of re-establishing suitable soil conditions (i.e., mycorrhizal fungi); reintroduction of native shrub and herbaceous species; and native seed banks suitable for western burrowing owl foraging habitat.

Approximately 3.69 acres would be restored from disturbed habitat to maritime succulent scrub suitable for burrowing owl foraging through container plant installation and seeding.

The 2.13 acres of disturbed maritime succulent scrub and 8.30 acres of maritime succulent scrub to be enhanced on-site should not require container plant or seed installation but will be further enhanced by minor weed maintenance. All areas should be maintained as suitable burrowing owl habitat throughout the five-year maintenance and monitoring period, as described in Section 4.0.

The restoration techniques would include installing container stock grown from a local seed source and hand-broadcasting locally collected seed. All seed used for plant propagation would be collected from the vicinity of the mitigation site where feasible and as approved by the City PWD Biologist. All planting will be installed in a way that mimics natural plant distribution. Only lower growing species would be installed within 50 feet of the installed artificial owl burrows (see Figure 8).

The reestablishment of a fully diverse native community would rely on appropriate initial conditions and intensive weed control efforts. The container plant palette and seed mix for the maritime succulent scrub restoration that supports burrowing owl are listed in Tables 6 and 7. All plant material salvaged from the impact area shall be installed within the mitigation site.

The plant palette was designed to mimic the plant composition and structure of the current on-site maritime succulent scrub.

Table 6 Container Stock for the Maritime Succulent Scrub Restoration							
			Number				
Scientific Name	Common Name	Size	per Acre <sup>1</sup>				
Agave shawii	Shaw's agave	Rose-pot	50				
Artemisia californica <sup>2</sup>	California sagebrush	1-gallon	50				
Ambrosia chenopodiifolia	San Diego bur-sage	Rose-pot	80				
Bahiopsis laciniata <sup>2</sup>	San Diego sunflower (viguiera)	1-gallon	50				
Bergerocactus emoryi	Golden cereus	1-gallon	60				
Distichlis spicata	Salt grass	Rose-pot	150				
Echinocereus engelmannii	Strawberry hedgehog cactus	1-gallon	60				
Eriogonum fasciculatum <sup>2</sup>	California buckwheat	1-gallon	70				
Euphorbia misera <sup>2</sup>	Cliff spurge	1-gallon	40				
Opuntia littoralis <sup>2</sup>	Coast prickly pear cactus	1-gallon or cuttings	60				
Simmondsia chinensis <sup>2</sup>	Jojoba	1-gallon	80				
	·	TOTAL	750				

<sup>1</sup>Approximate number per acre to be adjusted for areas within existing native target vegetation. <sup>2</sup>Not to be installed within 50 feet of artificial owl burrows.

Table 7           Seed Mix for the Maritime Succulent Scrub Restoration								
Pounds								
Scientific Name	Common Name	per Acre						
Acmispon glaber	Deerweed	1.0						
Ambrosia chenopodiifolia	San Diego bur-sage	1.0						
Eriophyllum confertiflorum	Golden yarrow	2.0						
Heterotheca sessiliflora ssp. sessiliflora	Beach goldenaster	TBD						
Lasthenia californica	California goldfields	4.0						
Plantago erecta	Dot seed plantain	4.0						
TOTAL 12.0								
TBD = to be determined based on seed collection and bulking quantities as discussed								
in Section 3.3.2.								

#### 3.4.2 Beach Goldenaster Planting and Seed Dispersal

The 30 one-gallon beach goldenaster plants would be installed within the designated area within the maritime succulent scrub habitat. The designated area would be clearly marked with snow fencing to ensure protection of the plants. Fencing would be removed after Year 3 to prevent the establishment of visible boundaries between the beach goldenaster area and the maritime succulent scrub. Maintenance measures for this area will follow those outlined for the maritime succulent scrub but particular care (i.e., additional watering and weeding) may be required to maintain at least 25 individuals at the end of the mitigation (or fewer if this number is adjusted based on the results of the pre-construction survey). Beach goldenaster seed would also be distributed by hand within the designated beach goldenaster area and throughout the mitigation site in the areas identified in Figure 8. Seed would be scheduled for distribution in the fall/winter sometime following the first significant rain event of the season and immediately prior to a forecasted rain event (not more than 48 hours). The area would be lightly raked and the seed dispersed by hand.

### 3.5 As-Built Reporting

At the completion of implementation, the installation will be approved by the City DSD and PWD Biologist. The installation/maintenance contractor shall submit an as-built report that documents implementation activities and the dates they were completed. The report will include but not be limited to dates of on-site work, location of artificial owl burrows, location of the beach goldenaster designated area, final maritime succulent scrub plant and seed lists and quantities, and modifications to the mitigation site design that occurred through consultation with the Restoration Specialist and City PWD Project Manager. The report may be a brief letter report with photos of the final site design and figures with locations of site elements.

### 3.6 120-day Plant Establishment Period

The 120-day Plant Establishment Period (PEP) would begin once the implementation activities are approved by the City, likely once all container plants and native seed have been installed. The PEP shall last for 120 calendar days and shall consist of all maintenance activities and methods discussed in Section 4.0. Regular (at least once per week) qualitative monitoring will be conducted to assess native container plant establishment and non-native weed germination and make recommendations for maintenance activities, as needed. At the end of the PEP, any dead container plants would be replaced in kind and the site would be free of non-native weed species. Year 1 would begin after successful completion of the PEP and any required remedial container plant installation has been completed. At the completion of the PEP, the Restoration Specialist will prepare a letter report for submittal to the City to document activities conducted during the PEP and the site progress towards final success criteria.

# 4.0 Maintenance Plan

Regular maintenance of the mitigation site would be required during the five-year maintenance period to establish native container plants and control non-native weeds and will be conducted throughout the entire mitigation site. The need for weeding is expected to decrease substantially by the end of the maintenance period provided successful habitat restoration has been achieved. Weeding activities would include herbicide application, line trimming, and hand pulling, depending on the species and phenology of the weed encountered and their location within the mitigation site. Maintenance activities would also include watering of planted container stock, re-planting and re-seeding of native species, repair of fencing and signage, and trash removal. Maintenance activities would be performed consistent with the following and per the schedule in Table 8:

• All herbicide and pesticide use will be under the direction of a licensed qualified applicator and will be applied by personnel trained to apply herbicide. All weeding personnel will be educated and experienced to distinguish between native and non-native species to ensure that local native plants are not inadvertently killed.

- Appropriate herbicides will be applied on all areas that have been dethatched. Herbicide will only be applied when wind speed is low and spray nozzles will be of a design to maximize the size of droplets. A wind speed of less than 5 miles per hour is recommended, however, best professional judgment should be exercised when spraying weeds to reduce the potential for drift of herbicide to non-target plants. Application of herbicide will not occur if rain is projected within 24 hours of the scheduled application.
- Weeds will be treated once they reach the appropriate size (less than 6 inches in height and/or prior to setting seed) for herbicide treatment (City of San Diego 2018b).
- A 10-foot buffer will be maintained between concentrations of any sensitive plant species during herbicide application.
- Weeds would only be removed by hand from within the beach goldenaster designated mitigation area.
- A 10-foot-wide weed maintenance buffer from the mitigation site boundary will be established around the mitigation site. The buffer will be maintained for non-native weeds to prevent the encroachment of weeds into the mitigation site.
- Watering of container plants would be conducted via an irrigation system, if installed, or water truck and hoses. Water would be done in a manner to mimic natural rainfall, at a frequency and duration to encourage deep root establishment, and prevent runoff.
- Artificial owl burrows would be checked and maintained annually. Burrows damaged by predators would be repaired immediately if unoccupied or, if occupied, outside the burrowing owl breeding season (February 1–August 30). At the end of each breeding season, the nest boxes and burrow entrances would be checked for debris or damage and necessary maintenance or repairs would be made.
- Replacement of container plants would be conducted, as needed. All dead plants will be replaced during years 1 and 2 after initial plant installation, unless their function has been replaced by natural recruitment.
- All fencing and signs would be checked and repaired as necessary.
- Trash in the mitigation areas would be removed as necessary.
- After completion of the PEP, mitigation areas would be qualitatively monitored once a week by the restoration ecologist for the first two months, once every other week for the next four months, and monthly thereafter during the growing season (December to May). Monitoring will include, but not be limited to, assessment of container plant health, native seed germination, weed presence, and unauthorized trespassing. Monitoring results will be used to determine the timing and frequency of maintenance activities.

- At the completion of the five-year maintenance period and prior to final sign-off, foot paths and access routes that may have developed within the site during maintenance and monitoring would be vertically mulched with brush and prickly pear cactus pads. This is only required in areas where the footpaths may encourage trespassing. If trespassing has not been problematic in these areas, no vertical mulching is required.
- Other site problems such as vehicle damage and erosion would be reported to the City Project Biologist with recommendations for remedial measures.

Table 8 Restoration Maintenance Schedule									
Task	Year 1	Year 2	Year 3	Year 4	Year 5				
Weed Control (Herbicide Treatment)	$Monthly^1$	6 times per	4 times	4 times	3 times				
	-	year <sup>1</sup>	per year <sup>1</sup>	per year	per year				
Watering	As needed	As needed	As needed						
Supplemental Upland Planting/Seeding	Fall/Winter	Fall/Winter							
Beach Goldenaster Seeding	Winter	Winter	Winter						
Artificial burrow maintenance	As needed	As needed	As needed	As needed	As needed				
Trash Removal	As needed	As needed	As needed	As needed	As needed				
Barrier/Sign Maintenance	As needed	As needed	As needed	As needed	As needed				
Footpath Vertical Mulching					As needed				
<sup>1</sup> Minimum frequency									

# **5.0 Ecological Performance Standards**

The performance standards used to determine successful mitigation will include the achievement of standards for maritime succulent scrub vegetation, beach goldenaster establishment, and suitable western burrowing owl habitat establishment. The achievement of these standards will be measured by native and non-native cover, plant species richness, burrowing owl use, and beach goldenaster presence. The performance standards discussed below have been developed to provide evidence that the restoration of the mitigation site has been successful at mitigating for beach goldenaster impacts and replacing and improving habitat for western burrowing owl breeding and foraging.

The target values for the maritime succulent scrub would ultimately be based on values appropriate to support owl foraging. In addition, the enhanced and restored areas on-site shall blend with the preserved areas on-site. An appropriate reference site will be determined by the Restoration Specialist in coordination with the City PWD Biologist. High quality maritime succulent scrub habitat appropriate for burrowing owl with the same southwestern exposure and soils is located adjacent to the mitigation area and can be used as a reference site.

Performance standards for enhancement areas (see Figure 8) will focus on control of nonnative species. The goals will be for the maritime succulent scrub and disturbed maritime succulent scrub within the enhancement area to seamlessly blend together and to provide habitat for western burrowing owl. The performance standards for the restoration areas (see Figure 8) will focus on control of non-native species and obtaining native maritime succulent scrub cover appropriate for this vegetation community and western burrowing owl.

Each of the specified performance standards will be evaluated following the completion of seasonal field monitoring to determine if the final performance standards have been met and to assess the likelihood that any particular standard will ever be met (taking into account the seasonal conditions). The final assessment of success shall be based on the combined performance over the monitoring period and an analysis of the trends established.

### 5.1 Maritime Succulent Scrub Restoration Vegetation Performance Standards

The performance standards for the maritime succulent scrub habitat are based on establishing vegetation within the disturbed areas that replicate the open nature of the existing maritime succulent scrub habitat on-site and as compared to an appropriate reference site. In addition, absolute performance standards have been established for container plant survivorship, species richness, and weed abundance. As the maritime succulent scrub habitat will also serve as western burrowing owl foraging habitat, total native coverage should be appropriate to support burrowing owl use of the site. Absolute approximate yearly target values for the performance standards cover and species richness of maritime succulent scrub habitat that provides suitable burrowing owl habitat are presented in Table 9.

Table 9         Vegetation Performance Standards1         (percent)								
	Native Shrub	Native Herbaceous	Species					
Year	Species Cover	Species Cover	$ m Richness^2$	Non-native Species Cover				
1	10	5	12	<ul> <li>&lt;5</li> <li>0 Cal-IPC high or moderate species</li> <li>0 perennial species</li> </ul>				
2	20	10	13	<ul> <li>&lt;5</li> <li>0 Cal-IPC high or moderate species</li> <li>0 perennial species</li> </ul>				
3	30	15	14	<ul> <li>&lt;5</li> <li>0 Cal-IPC high or moderate species</li> <li>0 perennial species</li> </ul>				
4	40	20	15	<ul> <li>&lt;5</li> <li>0 Cal-IPC high or moderate species</li> <li>0 perennial species</li> </ul>				
5	40	20 asive Plant Council	15	<ul> <li>&lt;5</li> <li>0 Cal-IPC high or moderate species</li> <li>0 perennial species</li> </ul>				

<sup>1</sup>Alternatively quantitative values may be compared to a reference site

<sup>2</sup>Number of different species

#### 5.1.1 Plant Survivorship, Vegetation Cover, and Species Richness Performance Standards

In addition to the performance standards included in Table 8, the standards listed below will also be evaluated and applied to the mitigation site. The mitigation site will be compared to an appropriate reference site with the potential to support burrowing owl as approved by the City PWD Biologist. The plant survivorship, vegetation cover, and species richness performance standards are as follows:

- Container plant survival shall be 80 percent of the initial plantings for year 1. After year 1, all dead plants will be replaced unless their function has been replaced by natural recruitment.
- At the end of the five-year monitoring program, the mitigation site will be compared to the reference site. The mitigation site will support 80 percent of the native shrub cover, native herbaceous cover, and native species richness as compared to the same values observed and recorded at the reference site during the same monitoring year.
- At the end of the monitoring program, restored burrowing owl foraging habitat will visibly blend in with the existing maritime succulent scrub habitat on-site and will not contain vegetative cover that precludes owl foraging.

#### 5.1.2 Non-native Species Tolerance Performance Standard

The relative cover of all non-native species within the mitigation site will not exceed an absolute value of 5 percent and no California Invasive Plant Council List High or Moderate rated species will be present at the end of the five-year monitoring period. In addition, no non-native perennial species will be present.

### 5.2 Enhancement Areas Vegetation Performance Standards

The performance standards for the maritime succulent scrub enhancement areas will focus on the control of non-native species. The relative cover of all non-native species within the mitigation site will not exceed an absolute value of 5 percent and no California Invasive Plant Council List High or Moderate rated species will be present at the end of the five-year monitoring period. In addition, no non-native perennial species will be present (Table 10).

Table 10 Enhancement Areas Vegetation Performance Standards (percent)									
Year Non-native Species Cover									
1	<ul> <li>&lt;5</li> <li>0 Cal-IPC high or moderate species</li> <li>0 perennial species</li> </ul>								
<ul> <li>e o perennial species</li> <li>e &lt;5</li> <li>2</li> <li>0 Cal-IPC high or moderate species</li> <li>0 perennial species</li> </ul>									
<ul> <li>o performal species</li> <li>&lt;5</li> <li>0 Cal-IPC high or moderate species</li> <li>0 perennial species</li> </ul>									
4	<ul> <li>&lt;5</li> <li>0 Cal-IPC high or moderate species</li> <li>0 perennial species</li> </ul>								
5	<ul> <li>&lt;5</li> <li>0 Cal-IPC high or moderate species</li> <li>0 perennial species</li> </ul>								
Cal-IPC = California Invasive Plant Council									

### 5.3 Beach Goldenaster Performance Standards

At the end of the five-year monitoring period, a minimum of 25 beach goldenaster individuals should be present within the mitigation site. This number may be adjusted based on the results of the pre-construction survey. The 25 individuals can be present within the designated beach goldenaster area, individuals that germinated from seed distributed throughout the mitigation site, or from a combination of the two. In addition, during at least two of the monitoring years, a minimum of 25 individuals must have been observed setting seed. At least one of these years must occur outside of the years when supplemental watering is being applied to the plants (i.e., Years 4 or 5).

### 5.4 Burrowing Owl Performance Standards

At the end of the five-year monitoring period, western burrowing owls should be observed utilizing the mitigation site during two of the five monitoring years during either breeding or non-breeding season. Burrowing owl presence may be confirmed through focused nonprotocol burrowing owl surveys or through incidental observations that may occur during routine qualitative and quantitative monitoring.

### 5.5 Photographic Documentation

A minimum of fifteen permanent photo points will be established within the mitigation site prior to the start of restoration activities. Representative photographs will be taken at the completion of implementation, completion of the PEP, and annually to visually document the progress of vegetation cover development over the monitoring period.

# 6.0 Monitoring Requirements

A minimum commitment of five years of monitoring of the mitigation site will be completed. Biological monitoring for performance standard goals will include vegetation monitoring, complete flora and fauna inventories, and photographic documentation. The monitoring schedule is presented in Table 11.

Table 11 Monitoring Schedule									
Task	Year 1	Year 2	Year 3	Year 4	Year 5				
Qualitative Monitoring	Once weekly for first 2 months; Once every other week for months 2–6; Monthly thereafter during the growing season (December-May)	Every other week during the growing season	Monthly during the growing season	Monthly during the growing season	Monthly during the growing season				
Beach Goldenaster Monitoring	Once weekly for first 2 months; Once every other week for months 2–6; Monthly thereafter during the growing season (December-May)	Every other week during the growing season	Monthly during the growing season	Monthly during the growing season	Monthly during the growing season				
Photograph Documentation	As-needed	Spring	Spring	Spring	Spring				
Vegetation Monitoring (Quantitative)	Spring	Spring	Spring	Spring	Spring				
<sup>1</sup> Time dependent on	<sup>1</sup> Time dependent on rainfall.								

### 6.1 Maritime Succulent Scrub Vegetation Monitoring

It is anticipated that maritime succulent scrub habitat would become established within the five-year monitoring period, although full maturation of the community may take longer. Overall native cover (i.e., shrubs, herbaceous species) and species richness would be evaluated for the mitigation site and compared to the same data collected for the reference site. For the enhancement areas, overall non-native cover would be evaluated and compared to the reference site.

The native and non-native vegetation cover in the mitigation and reference sites would be measured using ocular estimates and line-intercept sampling method. Transects should be separated by restoration areas and enhancement areas. The line-intercept method involves the establishment of randomly placed transects to gather data to estimate native vegetation cover (i.e., shrub and herbaceous). Approximately two 10-meter transects will be sampled per acre with a representative number of transects placed in restored and enhanced areas. Plant species and growth form will be noted at every 0.5 meter. Vegetation coverage of the mitigation site should be similar to the reference site at the end of the five-year monitoring period. Species richness would be determined by lists of all plant species present within the mitigation site.

The presence of non-native weed species would be monitored in the mitigation site. Information collected during qualitative monitoring visits would be used to schedule the maintenance crews to conduct weed maintenance activities. Ocular estimates and transect data would be used to quantify coverage of non-native species and compare to performance standards.

In addition, the mitigation site as a whole should blend together at the end of the monitoring period. The mitigation site should look like one contiguous patch of native vegetation.

### 6.2 Beach Goldenaster Monitoring

Counts of beach goldenaster individuals would be conducted annually throughout the mitigation site during the blooming period for this species, approximately March through June. The timing of these counts would be adjusted based on seasonal weather patterns and qualitative monitoring of the species phenology for that year. Total individuals at each stage of phenology would be recorded; seedling, vegetative, flowering, seeding. Counts would be separated into individuals observed in the beach goldenaster planting areas and other areas of the mitigation site.

### 6.3 Burrowing Owl Monitoring

Monitoring for western burrowing owl would be conducted by a biologist familiar with the behavior and natural history of the burrowing owl and consist of four surveys during each monitoring year, three surveys conducted during the non-breeding season (September 1 through January 31) and one conducted during the breeding season (February 1 through August 31) with at least two months between each survey. Surveys would be conducted in the morning or late afternoon when owls are active outside their burrows and timed with weeding activities and beach goldenaster monitoring.

Owl observance shall be marked in the field and approximately locations shall be included in annual reports. In addition, fossorial mammal activity shall be recorded during burrowing owl surveys and a description of their activity would be included in the annual reports.

### 6.4 Reporting

Annual reports that assess both the attainment of yearly interim and progress toward the final performance standards for the site would be submitted to the City PWD Biologist and Project Manager for dispersal to the appropriate stakeholders by December 1 of each year. The reports would also summarize the mitigation project's compliance with all applicable mitigation measures and permit conditions. A list of wildlife species observed using the mitigation site would be prepared and included in the annual reports. Species lists would be

compiled annually. A final monitoring report would be prepared and submitted to Wildlife Agencies for use in the notification of completion and final acceptance of the mitigation effort.

## 7.0 Long-term Management

The mitigation site mostly lies within the City MSCP's MHPA. After the successful restoration of maritime succulent scrub and beach goldenaster habitat suitable for western burrowing owl foraging and nesting, the site will be managed pursuant to the guidelines of the City MSCP. The site will be preserved in perpetuity as part of the City MSCP Program. Prior to the issuance of any construction permits or beginning any construction-related activity on-site, the City would provide the location of mitigation lands to the satisfaction of MSCP and the Wildlife Agencies.

The MSCP provides the requirements of the long-term management of the mitigation site with respect to ownership, long-term maintenance requirements (i.e., planting, weed control, barriers-fencing, lighting, drainage, signage-public information and education, trach removal), funding, prohibitions, corrective measures for unforeseen circumstances, monitoring, and responsible parties (i.e., City of San Diego).

In addition, long-term maintenance and monitoring of the approved mitigation land shall be conducted in accordance with the MSCP program by the City Parks and Recreation department. Funding for maintenance would occur through the operating budget for the management of Park and Recreation Open Space lands.

# 8.0 Adaptive Management Plan

An adaptive management approach would be implemented for the mitigation site in the event that the areas of the site are not attaining the desired habitat values and functions. Adaptive management is defined, for the purposes of this mitigation project, as a flexible, iterative approach to the long-term management of biological resources that is directed over time by the results of ongoing monitoring activities and direct observation of environmental stressors that are producing adverse results within the mitigation site. Effects of any catastrophic events that affect the mitigation would receive prompt and appropriate corrective actions.

Adaptive management measures to be implemented would include the utilization of qualitative data gathered in the field throughout the five-year monitoring period to assess the health and vigor of newly established habitat within the mitigation site. Following an event that causes damage to all or part of the mitigation sites, this data will be used in part to drive management considerations for the repair of the damaged areas. Achieving the key goals of the mitigation program and establishing self-sustaining native habitats will be the focus of all adaptive management decisions. Adaptive measures may include owl burrow repair, remedial plant installation, collection and dispersal of beach goldenaster seed, reseeding of native shrubs and annuals, additional weed control efforts, and others deemed appropriate through consultation with the City and Wildlife Agencies. Plant and seed installation may occur within the disturbed maritime succulent scrub areas as a measure to deter non-native cover and/or fill in bare areas as determined by the Restoration Specialist with approval of the PWD Project Manager.

If an interim performance standard is not met for any of the criteria in any year, or if the final performance standards are not met, the City will prepare an analysis of the cause(s) of failure and, if deemed necessary by the Wildlife Agencies, propose remedial actions for approval. If the site has not met a performance standard during the initial five-year period, the maintenance and monitoring obligations will continue until the Agencies deem the restoration successful or contingency measures are implemented. Restoration will not be deemed successful until at least two years after any contingency measures are implemented, as determined by the Wildlife Agencies.

# 9.0 Notification of Completion

If the final success criteria have been met at the end of the five-year monitoring program, notification of these events would be provided with the fifth-year report. If the final success criteria have not been met by the end of the five-year monitoring program, the fifth-year report would discuss the possible reasons and recommendations for remedial measures to cause the site to meet the criteria. If the mitigation site has not met the performance standards, the City's maintenance and monitoring obligations will continue, until the City Mitigation Monitoring Coordination (MMC) and PWD deem the mitigation program as successful or contingency measures must be implemented (see Section 8.0, Adaptive Management Plan).

Following achievement of the final success criteria and receipt of the final annual report to the City MMC and PWD, the City MMC will provide written approval of the completion of the mitigation effort.

# **10.0 References Cited**

California Department of Fish and Wildlife (CDFW)

2012 Staff Report on Burrowing Owl Mitigation. State of California. Natural Resources Agency, Department of Fish and Game. March 7.

**RECON Environmental, Inc. (RECON)** 

- 2017 Results of the 2017 Burrowing Owl Breeding Season Surveys for the Beyer Park Development Project. September 13.
- 2019 Biological Resources Report for the Beyer Park Development Project, San Diego, CA. WBS#S-00752.02.02. November.

San Diego, City of

- 1997 City of San Diego Multiple Species Conservation Plan (MSCP) Subarea Plan. March.
- 2017 Final City of San Diego Vernal Pool Habitat Conservation Plan. October.
- 2018a San Diego Municipal Code: Land Development Code, Biology Guidelines. February.
- 2018b The "Whitebook". Standard Specifications for Public Works Construction.
- San Diego Zoo Institute for Conservation Research (SDZ ICR)
  - 2017 Burrowing Owl Conservation and Management Plan for San Diego County. San Diego, CA.
  - 2018 2018 Project Report: Advancing Burrowing Owl Conservation in San Diego County through Mitigation Measures using Science and Adaptive Management. December.

U.S. Department of Agriculture (USDA)

1973 Soil Survey, San Diego Area, California. Edited by Roy H. Bowman. Soil Conservation Service and Forest Service. December. RECON

#### An Employee-Owned Company

August 23, 2017

Ms. Esther Burkett California Department of Fish and Wildlife Wildlife Branch – Nongame Wildlife 1812 9<sup>th</sup> Street Sacramento, CA 95811

#### Reference: Results of the 2017 Burrowing Owl Breeding Season Surveys for the Beyer Park Development Project (RECON Number 8359)

Dear Ms. Burkett:

This letter is to notify the California Department of Fish and Wildlife (CDFW) of the results of the 2017 breeding season surveys for burrowing owl (*Athene cunicularia*), a CDFW Species of Special Concern, conducted for the City of San Diego's Beyer Park Development Project (project). A burrowing owl species description, survey area conditions, survey methods, and results are discussed in detail below. Burrowing owl was detected within the project survey area during 2017 focused breeding season surveys.


The project site is located on undeveloped City of San Diego park land, southeast of the eastern terminus of Beyer Boulevard in the community of San Ysidro in the city of San Diego (Figure 1). The project site is found in the southeast quarter of Section 36, Township 18 South, Range 02 West, of the U.S. Geological Survey 7.5-minute topographic map, Imperial Beach quadrangle (Figure 2; U.S. Geological Survey 1996). The project site comprises Assessor's Parcel Numbers (APNs) 63817018, 63817019, and 63807071. The surrounding 150-meter buffer (excluding developed areas) includes portions of APNs 63807068, 63807074, 64506110, 66701001, 66613009, 66613007, 66613028, 63817014, and 63828017; as well as the entirety of APNs 66613006, 66613005, 66613004, and 66613008.

The project site is situated within the City of San Diego Multiple Species Conservation Program (MSCP) Subarea Plan boundary. An aerial view of the project area is shown on Figure 3.

The project site includes 44 acres with approximately 12.6 acres considered usable for the proposed recreational park. The proposed park may include lighted multi-purpose sports fields, a skate park, a lighted basketball court, children's play areas, a comfort station/concession building, picnic facilities including a picnic shelter, viewpoints/overlooks and interpretive signage, bicycle paths and racks, nature trails, parking areas, walkways, security lighting, and landscaping. The project is currently in the conceptual design and preliminary environmental review phase.

#### BURROWING OWL SPECIES DESCRIPTION

The burrowing owl is a CDFW Species of Special Concern, and western burrowing owl (*A. c. hypugaea*), the western subspecies, is covered by the County of San Diego Multiple Species Conservation Program. This subspecies is primarily restricted to the western United States and Mexico. A year-round resident in San Diego County, breeding burrowing owls remain in only five primary areas in San Diego County, including Otay Mesa, Imperial Beach, Naval Air Station North Island, Warner Valley, and Borrego Valley (Unitt 2004). The closest reported occurrence to the survey area is on Otay Mesa approximately one mile to the southeast, and it dates back to 1994 (CDFW 2017; County of San Diego 2017).







FIGURE 1 Regional Location




Project Boundary Burrowing Owl Habitat Assessment Area (150-meter buffer)

FIGURE 2

RECON M:\JOBS5\8359\common\_gis\fig2\_buowpost17.mxd 7/19/2017 sab

Project Location on USGS Map





Project Boundary Parcel Boundaries Burrowing Owl Habitat Assessment Area (150-meter buffer) Burrowing Owl Suitable Habitat Not Suitable Habitat Burrowing Owl and Active Burrow Observation Burrowing Owl Observation Potentially Suitable Burrow



FIGURE 3 Burrowing Owl 2017 Breeding Season Survey Area and Results Ms. Esther Burkett Page 5 August 23, 2017

Habitat for the burrowing owl includes dry, open areas of short grass with level to gentle topography and well-drained soils (CDFW 2012). These areas are also often associated with fossorial mammals, such as California ground squirrel (*Spermophilus beecheyi*) (Haug et al. 1993). Burrowing owls are known to use multiple burrows, which include nesting burrows and "satellite" burrows. "Satellite" burrows are non-nesting burrows used to seek protection from predators and for roosting during the non-breeding season (CDFW 2012).

The burrowing owl is diurnal and typically perches during daylight at the entrance to its burrow or on adjacent structures, such as low posts. Nesting occurs from March through August. Burrowing owls form a pair bond for more than one year and exhibit high site fidelity, reusing the same burrow and/or nesting areas year after year (Haug et al. 1993). The female remains inside the burrow during most of the egg laying and incubation period and is fed by the male throughout brooding. Burrowing owls are opportunistic feeders, eating arthropods, small mammals and birds, and occasionally amphibians and reptiles (Haug et al. 1993).

Urbanization has greatly reduced the amount of suitable habitat for this species. Other contributions to the decline of this species include the poisoning of squirrels and prairie dogs, road and ditch maintenance, and collisions with automobiles (CDFW 2012).

# SITE DESCRIPTION AND HABITAT ASSESSMENT SUMMARY

Prior to initiating the focused surveys, RECON Environmental, Inc. (RECON) biologists Brenna Ogg and JR Sundberg conducted a biological constraints survey of the project site in June 2016. Using vegetation mapping completed as part of the constraints survey and aerial imagery, potentially suitable habitat for burrowing owl within the project site and surrounding 150-meter buffer was identified. Based on these constraints survey results, Busby Biological Services, Inc. (BBS) biologists Erik LaCoste, Darin Busby, and Andrew Kort conducted a focused burrowing owl habitat assessment on 127.4 acres within the project area and surrounding 150-meter buffer on March 6 and 9, 2017 (BBS 2017).

The assessment area contains varied topography that generally increases in elevation from the southwest to the northeast, ranging from flat, tiered areas in the central and western portions to undulating hills and steep canyon slopes in the northern, eastern, southern, and western portions. Two soil types occur within the assessment area: Olivenhain cobbly loam, 9 to 30 percent slopes (ohE) in the east and south, and Olivenhain cobbly loam, 30 to 50 percent slopes (ohF) in the north and west (USDA 2017). Urban/developed land occurs in the northwestern portion of the assessment area. Vegetation communities within the assessment area include maritime succulent scrub, disturbed maritime succulent scrub, coastal sage scrub, disturbed coastal sage scrub, disturbed land (i.e., disturbed habitat), mule fat scrub, and non-native grassland. Per the CDFW guidelines, vegetation community classifications should follow Sawyer et al. (2009). However, Holland classifications (1986) as modified by Oberbauer et al. (2008) and the City of San Diego Biology Guidelines (City of San Diego 2012) were used to remain consistent with the City's reporting requirements. A large portion of the assessment area has been subjected to recent and historic disturbance and impacts from unauthorized access.

As detailed in the habitat assessment summary report (BBS 2017), approximately 68.9 acres of the 127.4acre assessment area contain potentially suitable habitat for breeding, resident, and migrant wintering burrowing owl. The potentially suitable habitat areas range from having low to high potential to support burrowing owl, and in general contain low to moderate shrub density, friable soils, few to numerous fossorial mammal burrows and debris piles, open to moderately open foraging habitat, and potentially suitable topography and hydrological features.

The majority of the areas that have a low potential to support burrowing owls occur in the northern undeveloped portions of the assessment area. These areas contain steep slopes, moderately dense vegetation, narrow dirt roads surrounded by dense vegetation, few to no fossorial mammal burrows, and/or little to no adjacent foraging habitat.

Ms. Esther Burkett Page 6 August 23, 2017

The majority of the areas that were identified as having a moderate potential to support burrowing owls occur in the southern and eastern portions of the project site and survey buffer. These areas contain gentle to moderate slopes, friable soils, and few fossorial mammal burrows; and at the time of the habitat assessment, these areas supported open to moderately dense vegetation, narrow dirt roads surrounded by moderately dense vegetation, and/or a moderate amount of open foraging habitat. However, when the season progressed into spring, the suitability of these areas for burrowing owl decreased, as the garland daisy (*Glebionis coronaria*) became a dominant species, forming dense stands, reaching four to six feet in height and, in turn, obstructing visibility at or close to ground level. Photographs 1, 2, and 3 show the progression of this plant from early March to July in the southeastern portion of the survey area.

The majority of the areas that have a high potential to support burrowing owls occur in the central and western portions of the project site and survey buffer. These areas contain flat to gentle slopes, open vegetation, friable soils, numerous fossorial mammal burrows, and/or large, open foraging areas.

Burrows from fossorial mammals and debris piles that have potential to be used by burrowing owl for nesting, roosting, and cover are scattered in low density throughout the assessment area. In addition, areas of eroded and friable soils that have a potential to support fossorial mammals occur along road banks, slopes, and drainages within areas of little to no vegetation.

# **BREEDING SEASON SURVEY METHODS**


RECON biologists Brenna Ogg, Diana Saucedo, Kayo Valenti, and Sonya Vargas, and Busby Biological Services, Inc. biologists Erik LaCoste and Garrett Huffman conducted four survey visits to 68.9 acres of habitat considered suitable for burrowing owl (see Burrowing Owl Suitable Habitat on Figure 3) within the habitat assessment area. In accordance with CDFW breeding season survey guidelines for this species (CDFW 2012), each survey was conducted between morning civil twilight and 10:00 A.M., and the surveying biologists walked line transects within all accessible portions of suitable habitat, stopping at the start of each transect and approximately every 100 meters to scan the survey area with binoculars. Transects were typically spaced approximately 15 to 20 meters apart, as much of the suitable habitat areas support open and low-growing vegetation, allowing for good visibility. Transect spacing was narrowed in areas of denser and/or taller vegetation.

Direct access was only available to 37.6 acres of the survey area, which included the project boundary and one parcel, APN 63807074, in the 150-meter buffer. Therefore, all remaining areas within the 150-meter buffer were surveyed only by using binoculars from the edge of the project boundary. Topography and low-lying vegetation allowed for good visibility and survey coverage in the western 150-meter buffer. However, due to the presence of dense stands of garland daisy, visibility in some of the buffer area in the southeast portion of the survey area was partially obstructed, as shown in Photograph 3.

An approximate total of 30 hours and 25 minutes of field effort was devoted to the breeding season surveys. The surveying biologist(s) recorded any burrowing owl and other sensitive wildlife species observations, active owl burrows, and potentially suitable burrows and compiled lists of wildlife species detected. Locations of sensitive species were recorded on a one-inch-equals-150-feet aerial map or using a hand-held global positioning system unit. The survey visit numbers, dates, personnel, times, and weather conditions are provided in Table 1. As shown in Table 1, weather conditions were fair, and air temperatures were mild during all survey visits and are not expected to have negatively affected burrowing owl activity or the survey results. Each survey included periods with air temperatures above 68 degrees Fahrenheit and cloud cover below 75 percent, and all surveys were conducted when winds were below 12 miles per hour.



PHOTOGRAPH 1 Habitat in Southeastern Portion of Project Site, Facing West. Taken March 6, 2017. Compare to Photograph 2.



PHOTOGRAPH 2 Habitat in Southeastern Portion of Project Site, Facing West. Taken April 6, 2017. Compare to Photograph 1.





PHOTOGRAPH 3 Garland Daisy-dominated Vegetation in Southeast Corner of Survey Area, Facing South-southeast. Taken July 6, 2017.



Table 1 Survey Dates, Personnel, Times, and Weather Conditions for 2017 Burrowing Owl Breeding Season Surveys						
Survey				Acres Surveyed		
Number	Date	Surveyors	Times	per Hour	Weather Conditions	
1	3/29/2017	E. LaCoste G. Huffman	06:15–09:45 A.M.	9.8	54–74°F, clear sky, wind 1–8 mph	
2	5/4/2017	B. Ogg	05:40-09:30 а.м.	9.0	64–76°F, 100% clearing to 0% cloud cover (marine	
		D. Saucedo			layer), wind 0–6 mph	
3	6/8/2017	B. Ogg	05:20-09:10 а.м.	8.0	65–69°F, 100% clearing to 15% cloud cover (marine	
0	0/0/2011	K. Valenti	05:15–10:00 A.M.	0.0	layer), wind 0–4 mph	
4		B. Ogg	05:30–08:50 A.M.		68–77°F, 100% clearing to	
	7/6/2017	S. Vargas	05:30-09:20 а.м.	9.6	0% cloud cover (marine layer), wind 0–5 mph	

°F = degrees Fahrenheit; % = percent; mph = miles per hour.

Each of the surveying biologists' qualifications are summarized below.

Ms. Ogg has over 11 years of experience conducting general biological surveys, constraints analyses, and impact assessments; environmental compliance monitoring; habitat restoration; mitigation implementation and monitoring; and focused surveys for sensitive floral and faunal species – including coastal California gnatcatcher (*Polioptila californica californica*) and least Bell's vireo (*Vireo bellii pusillus*) – in a variety of habitats in southern California. Ms. Ogg has years of experience conducting habitat assessments and focused breeding and non-breeding season surveys for burrowing owl, as well as construction monitoring for avoidance of impacts to this species. Ms. Ogg's experience with burrowing owl includes projects in San Diego, Imperial, and Riverside counties in California, and Yuma County in Arizona.

Mr. LaCoste has worked as a wildlife biologist in southern California for the past 20 years. He has worked with both federally and state-listed plant and wildlife species; conducted focused, protocol-level surveys for state and federally listed coastal California gnatcatcher and southwestern willow flycatcher (*Empidonax traillii extimus*); and performed focused, protocol-level presence/absence surveys, habitat assessments, and biological monitoring for many other federally and state-listed sensitive wildlife species including burrowing owl and least Bell's vireo. He has conducted burrowing owl habitat assessments, surveys, and monitoring on projects throughout San Diego and Imperial counties.

Mr. Huffman has worked as a field biologist in southern California for approximately eight years, specializing in avian surveys. Relevant work has included conducting presence/absence surveys for burrowing owl and serving as a construction monitor to establish appropriate buffers to prevent negative impacts to nesting birds. Mr. Huffman has worked on projects in San Diego, Imperial, Riverside, and San Bernardino counties that have required these specific services and/or burrowing owl experience.

Ms. Saucedo has over 18 years of biological and natural resource management experience, with over 10 years in southern California with emphasis on general and focused sensitive plant and wildlife species surveys, vegetation mapping, habitat assessments, evaluation of impacts to sensitive species, and preparation of biological technical reports and environmental impact statements. She has conducted habitat assessments and presence/absence surveys for a variety of wildlife species including burrowing owl and coastal California gnatcatcher. Burrowing owl survey experience includes projects on the Santa Ana River and El Sobrante Landfill and Open Space Preserve in Riverside County; transmission line projects in Imperial County; and various projects within San Diego County including Otay Mesa, Kearny Mesa, and Marine Corps Air Station (MCAS) Miramar.

Ms. Esther Burkett Page 10 August 23, 2017

Ms. Valenti has over 11 years of experience as a biologist in southern California, has participated in the San Diego Audubon Society Introductory Birding Course in 2012, and has conducted numerous focused bird surveys since early 2011. Ms. Valenti has conducted general and focused biological surveys; habitat assessments and focused presence/absence surveys for upland and riparian bird species, including coastal California gnatcatcher (under supervision) and least Bell's vireo; environmental compliance monitoring; and habitat restoration implementation and monitoring. Ms. Valenti's experience with burrowing owl includes construction monitoring for avoidance of impacts to this species on projects near Calexico, California, and Yuma, Arizona.

Ms. Vargas is a restoration biologist with two years of experience in southern California. She performs sensitive bird surveys, nesting bird surveys, non-native weed species surveys, sensitive plant species surveys, and vegetation transect monitoring. Ms. Vargas has conducted several burrowing owl surveys in Riverside and Imperial counties. In addition, she has conducted several nest surveys for various construction projects in San Diego County.

# BREEDING SEASON SURVEY RESULTS

# **Burrowing Owl Observations**

A minimum of one burrowing owl was observed within the project site during focused breeding season surveys. Specifically, one adult burrowing owl was observed during the first focused breeding season survey on March 29, 2017, and was using a burrow within the east-central portion of the project site. One adult burrowing owl was also observed incidentally in the same general area during two separate biological surveys conducted by RECON on March 9 and April 4, 2017. These burrowing owl observations are shown as point locations on Figure 3 and may represent the same individual. No burrowing owls or sign of active burrows were observed at these locations during the second through fourth focused surveys or during any other biological surveys conducted between April 5 and May 23, 2017.


The area in the immediate vicinity of the burrowing owl observations consists of a gentle southwest-facing slope with bare soil that has eroded over time and formed many shallow to deep rills and cuts. The burrow associated with the burrowing owl observation on March 29, 2017, is shown in Photograph 4. This area lies at the edge of the central portion of the project site and supports a mix of open disturbed land, disturbed maritime succulent scrub, and Diegan coastal sage scrub. It has been subjected to ongoing human disturbance, such as off-road vehicle use, radio control car use, and pedestrian activity. Specifically, the area immediately adjacent to the observed burrow location contains a radio-control car course with small wooden bridges, pin flags, and sign of ongoing use.

California ground squirrel is present throughout the survey area, and multiple potentially suitable (greater than 11 centimeters in diameter) burrows were observed during the focused surveys, as shown on Figure 3. However, no burrowing owl sign (e.g., cast pellets, prey remains, molted feathers, excrement at burrow entrances) or burrowing owl individuals were observed at or adjacent to any other burrow locations within the survey area.

Data for the burrowing owl occurrences were submitted to the California Natural Diversity Database on August 23, 2017 via email.

# **Burrowing Owl Predator Observations**

The following wildlife species that are considered predators of burrowing owls were detected during focused or other biological surveys conducted on-site: coyote (*Canis latrans*), bobcat (*Lynx rufus*), northern harrier (*Circus cyaneus hudsonius*), red-tailed hawk (*Buteo jamaicensis*), and prairie falcon (*Falco mexicanus*). Coyote and bobcat were only detected by vocalization and sign such as tracks and scat. None were directly observed during focused burrowing owl surveys. A pair of northern harrier was observed repeatedly throughout the central portion of the survey area, foraging and occasionally perching atop some small dirt



PHOTOGRAPH 4 Active Burrowing Owl Burrow, Taken March 29, 2017



Ms. Esther Burkett Page 12 August 23, 2017

mounds within a few hundred feet of the burrowing owl observation locations. However, when observed during the focused burrowing owl surveys, these individual northern harriers would only utilize the site temporarily. Although northern harriers were repeat visitors, their presence was not constant, and no sign of nesting was observed on-site. Red-tailed hawks were also observed on multiple occasions. Individuals were typically observed flying high overhead or foraging within and perching atop a chain-link fence in the western portion of the survey area, over 1,000 feet from the active burrow location. Prairie falcon was only observed twice during all biological surveys conducted thus far by RECON for this project, each time flying overhead. No sign of predation on burrowing owl was observed on-site. A complete list of avian species detected during the surveys is provided in Table 2.

Table 2				
£	Avian Species Observed	Evidence of		
Scientific Name	Common Name	Occurrence		
Odontophoridae	NEW WORLD QUAIL			
Callipepla californica californica	California quail	0, V		
ACCIPITRIDAE	HAWKS, KITES, & EAGLES	,		
Buteo jamaicensis	red-tailed hawk	0, V		
Circus cyaneus hudsonius	northern harrier	0		
FALCONIDAE	FALCONS & CARACARAS			
Falco mexicanus	prairie falcon	0		
LARIDAE	Gulls, Terns, & Skimmers			
Larus californicus	California gull	0		
Columbidae	PIGEONS & DOVES			
Columba livia	rock dove (I)	0		
Streptopelia decaocto	Eurasian collared-dove (I)	0, V		
Zenaida macroura marginella	mourning dove	0, V		
STRIGIDAE	Typical Owls			
Athene cunicularia hypugaea	western burrowing owl	O, B		
Apodidae	SWIFTS			
Aeronautes saxatalis	white-throated swift	0, V		
TROCHILIDAE	HUMMINGBIRDS			
Calypte anna	Anna's hummingbird	0, V		
Tyrannidae	TYRANT FLYCATCHERS			
Empidonax difficilis	Pacific-slope flycatcher	V		
Myiarchus cinerascens cinerascens	ash-throated flycatcher	0, V		
Sayornis nigricans semiatra	black phoebe	0, V		
Sayornis saya	Say's phoebe	0, V		
Tyrannus verticalis	western kingbird	0		
Tyrannus vociferans vociferans	Cassin's kingbird	0, V		
VIREONIDAE	VIREOS			
Vireo bellii pusillus	least Bell's vireo	0, V		
CORVIDAE	CROWS, JAYS, & MAGPIES			
Aphelocoma californica	California scrub-jay	O, V		
Corvus brachyrhynchos hesperis	American crow	0, V		
Corvus corax clarionensis	common raven	0, V		
HIRUNDINIDAE	SWALLOWS			
Petrochelidon pyrrhonota tachina	cliff swallow	V		
Stelgidopteryx serripennis	northern rough-winged swallow	O, V		
AEGITHALIDAE	BUSHTIT			
Psaltriparus minimus melanurus	bushtit	0, V		
TROGLODYTIDAE	WRENS			
Salpinctes obsoletus obsoletus	rock wren	0, V		

	Table 2	
Avian	Species Observed	Evidence of
Scientific Name	Common Name	Occurrence
Thryomanes bewickii	Bewick's wren	0, V
SYLVIIDAE	GNATCATCHERS	
Polioptila californica californica	coastal California gnatcatcher	0, V
TIMALIIDAE	BABBLERS	
Chamaea fasciata henshawi	wrentit	0, V
MIMIDAE	MOCKINGBIRDS & THRASHERS	
Mimus polyglottos polyglottos	northern mockingbird	0, V
Toxostoma redivivum redivivum	California thrasher	0, V
STURNIDAE	STARLINGS & MYNAS	
Sturnus vulgaris	European starling (I)	0, V
PTILOGONATIDAE	SILKY FLYCATCHERS	
Phainopepla nitens lepida	phainopepla	V
PARULIDAE	WOOD WARBLERS	
Oreothlypis [=Vermivora] celata	orange-crowned warbler	V
EMBERIZIDAE	EMBERIZIDS	
Melospiza melodia	song sparrow	0, V
Melozone [=Pipilo] crissalis	California towhee	0, V
Pipilo maculatus	spotted towhee	0, V
Zonotrichia leucophrys	white-crowned sparrow	0, V
CARDINALIDAE	CARDINALS & GROSBEAKS	
Passerina amoena	lazuli bunting	0, V
ICTERIDAE	BLACKBIRDS & NEW WORLD ORIOLES	
Icterus cucultatus nelsoni	hooded oriole	0, V
Sturnella neglecta	western meadowlark	0, V
FRINGILLIDAE	FINCHES	
Spinus [=Carduelis] psaltria hesperophilus	lesser goldfinch	0, V
Haemorhous [=Carpodacus] mexicanus frontalis	house finch	O, V, N
Nomenclature from American Ornithologists' Uni	on 2015 and Unitt 2004.	
(I) = Introduced species		
Evidence of Occurrence		
B = Burrow		
O = Observed		
V = Vocalization N = Nest		

# **Other Sensitive Avian Species Observations**

The following four additional sensitive avian species were detected within or adjacent to the survey area during focused burrowing owl surveys: northern harrier (CDFW Species of Special Concern [SSC]), prairie falcon (CDFW Watch List), least Bell's vireo (federally and state endangered, CDFW SSC), and coastal California gnatcatcher (federally threatened, CDFW SSC). Focused surveys for least Bell's vireo and coastal California gnatcatcher were completed for this project in 2017. In addition, a biological technical report will be prepared for this project following completion of 2017 biological surveys. Therefore, all other sensitive species observations will be addressed in detail in the associated survey reports and/or biological technical report. Data for these additional sensitive species occurrences were or will be submitted to the California Natural Diversity Database concurrent with completion of the focused survey reports or biological technical report.

# DISCUSSION OF SURVEY RESULTS AND AVOIDANCE AND MITIGATION REQUIREMENTS

The burrowing owl observations described above suggest that the central portion of the survey area is being used by a minimum of one burrowing owl as wintering habitat. The latest burrowing owl observation on-site was early in the breeding season, and no sign of breeding burrowing owl was observed on-site. This apparent use of the site correlates well with the observed changes in vegetation throughout the seasons. Although the central portion of the survey area maintains open habitat conditions throughout the year, the dominance of garland daisy in the disturbed land in the southeastern portion of the survey area causes substantial seasonal changes in the habitat's structure. Areas dominated by garland daisy can be functionally similar to short-grass vegetation when the garland daisy plants have died back and deteriorated, typically from late summer through winter. However, these areas quickly change to dense, tall vegetation as new garland daisy plants sprout and reach full maturity, typically during spring and early summer. This results in a decrease in suitability of the habitat for foraging burrowing owl during much of the breeding season.

Due to the positive survey results during breeding season surveys, no non-breeding season surveys are planned for this project. Take avoidance (pre-construction) focused surveys for this species will be required at least 14 days prior to ground disturbance to detect the presence of burrowing owls and inform necessary take avoidance actions (CDFW 2012). Within the Multi-habitat Planning Area (MHPA), impact to this species must be avoided. Outside the MHPA, impacts to this species must be avoided to the maximum extent practicable. In accordance with the coverage conditions in the City of San Diego MSCP Subarea Plan, any impacted individuals must be relocated out of the impact area using passive or active methodologies approved by the wildlife agencies, and habitat-based mitigation will be required for impacts to occupied habitat. Any avoidance, minimization, or mitigation measures will be developed in accordance with the CDFW Staff Report on Burrowing Owl Mitigation (2012) and require approval from the wildlife agencies.

We certify that the information in this survey report and attached exhibits fully and accurately represents our work. Please contact Ms. Ogg at 619-308-9333 extension 118 or bogg@reconenvironmental.com with any questions regarding this survey.

8/23/2017

Date

Sincerely,

Frence of

Brenna Ogg Senior Biologist CDFW Scientific Collecting Permit SC-9997

8/23/2017

Date

Erik LaCoste Senior Biologist CDFW Scientific Collecting Permit SC-9735

Ms. Esther Burkett Page 15 August 23, 2017

Cans

<u>8/23/2017</u> Date

Garrett Huffman Biologist CDFW Scientific Collecting Permit SC-12948

<u>8/23/2017</u> Date

Diana Saucedo Biologist CDFW Scientific Collecting Permit SC-006138

alenti

I (2)8/23/2017Kayo ValentiDateBiologistDateCDFW Scientific Collecting Permit SC-11672

Mon

Sonya Vargas Biologist 8/23/2017

Date

BAO:eab

cc: Darren Genova, City of San Diego Gretchen Eichar, City of San Diego Ms. Esther Burkett Page 16 August 23, 2017

#### **REFERENCES CITED**

#### American Ornithologists' Union

- 2015 Checklist of North and Middle American Birds. 7th ed. of the Check-list of North American Birds and its supplements through the 56th, accessed 10/23/2015, http://checklist.aou.org/taxa/. July.
- **Busby Biological Services (BBS)** 
  - 2017 2017 Burrowing Owl Habitat Assessment Summary Report for the Beyer Park Development Project, City of San Diego, California. April 24.

California Department of Fish and Wildlife (CDFW)

- 2012 Staff Report on Burrowing Owl Mitigation. State of California. Natural Resources Agency, Department of Fish and Game. March 7.
- 2017 Natural Diversity Data Base. Nongame-Heritage Program, California Department of Fish and Wildlife, Sacramento. Accessed March.
- Haug, E. A., B. A. Millsap, and M. S. Martell
  - 1993 Burrowing Owl. The Birds of North America, No. 61. Edited by A. Poole and F. Gill.

#### Holland, Robert F.

1986 Preliminary Descriptions of the Terrestrial Natural Communities of California. Nongame Heritage Program, California Department of Fish and Game. October.

Oberbauer, T., J. Buegge, and M. Kelly

2008 Draft Vegetation Communities of San Diego County Based on "Preliminary Descriptions of the Terrestrial Natural Communities of California" prepared by Robert F. Holland, Ph.D. for State of California, The Resources Agency, Department of Fish and Game. March.

#### San Diego, City of

2012 San Diego Municipal Code. Land Development Manual. Biology Guidelines. Adopted September 28, 1999. Amended April.

#### San Diego, County of

2017 SanBIOS GIS Database. Available at: http://www.sangis.org/. Accessed March 2017.

#### Sawyer, J. O., T. Keeler-Wolf, and J. M. Evens

2009 A Manual of California Vegetation. Second Edition. California Native Plant Society. Sacramento, California, USA.

#### Unitt, P. A.

2004 San Diego County Bird Atlas. San Diego Natural History Museum, Ibis Publishing Company. San Diego, California. October.

#### U.S. Department of Agriculture

2017 Official Soil Series Descriptions. Soil Survey Staff, Natural Resources Conservation Service. Available at: http://soils.usda.gov/technical/classification/osd/index.html. Accessed March.

#### U.S. Geological Survey (USGS)

1996 Imperial Beach Quadrangle 7.5-Minute Topographic Map.

RECON

# An Employee-Owned Company

August 3, 2017

Ms. Stacey Love Recovery Permit Coordinator Carlsbad Fish and Wildlife Office 2177 Salk Avenue, Suite 250 Carlsbad, CA 92008

Reference: Results of the 2017 Coastal California Gnatcatcher Presence/Absence Survey for the Beyer Park Development Project (RECON Number 8359)

Dear Ms. Love:

This letter is to notify the U.S. Fish and Wildlife Service (USFWS) of the results of the 2017 focused presence/absence survey for the federally threatened coastal California gnatcatcher (*Polioptila californica californica*; gnatcatcher) conducted for the City of San Diego's Beyer Park Development Project (project). The survey methods, survey area conditions, and results are discussed in detail below. Gnatcatchers were detected within the project survey area during each survey visit.

The 44-acre project site is located on undeveloped City of San Diego park land, southeast of the eastern terminus of Beyer Boulevard in the community of San Ysidro in the city of San Diego (Figure 1). The project site is found in the southeast quarter of Section 36, Township 18 South, Range 02 West, of the U.S. Geological Survey 7.5-minute topographic map, Imperial Beach quadrangle (Figure 2; U.S. Geological Survey 1996). The project site comprises Assessor's Parcel Numbers (APNs) 63817018, 63817019, and 63807071. The surrounding 300-foot buffer (excluding developed areas) includes portions of APNs 63807068, 63807074, 66613009, 66613006, 66613004, 66613028, 63817014, and 63828017; as well as the entirety of 66613005 and 66613008.

The project site is situated within the boundary of the City of San Diego Multiple Species Conservation Program (MSCP) Subarea Plan boundary. An aerial view of the project area is shown on Figure 3.

The project site includes 44 acres with approximately 12.6 acres considered usable acres for the proposed recreational park. The proposed park may include lighted multi-purpose sports fields, a skate park, a lighted basketball court, children's play areas, a comfort station/concession building, picnic facilities including picnic shelter, viewpoints/overlooks and interpretive signage, bicycle paths and racks, nature trails, parking areas, walkways, security lighting, and landscaping. The project is currently in the conceptual design and preliminary environmental review phase.

# SURVEY METHODS

Prior to initiating the focused surveys, RECON Environmental, Inc. (RECON) biologists Brenna Ogg and JR Sundberg conducted a biological constraints survey of the project site in June 2016. Using vegetation mapping completed as part of the constraints survey and aerial imagery, potentially suitable habitat for gnatcatcher within the project site and surrounding 300-foot buffer was identified. During the focused survey visits, species composition, height, and density of the vegetation communities within the suitable habitat areas were further assessed for their potential to support gnatcatcher.

RECON biologists Brenna Ogg and Diana Saucedo and Busby Biological Services, Inc. biologist Darin Busby conducted three survey visits to 52.4 acres of habitat considered suitable for gnatcatcher (Figure 3) within

Ms. Stacey Love Page 2 August 3, 2017

the project site and surrounding 300-foot buffer. RECON biologist Kayo Valenti assisted under supervision during one of the survey visits. In accordance with USFWS protocol survey guidelines for this species (USFWS 1997), the surveying biologists walked all accessible portions of suitable habitat and periodically used taped gnatcatcher vocalizations in an attempt to elicit initial calls. However, the areas within the 300-foot buffer south and west of the project boundary could not be directly accessed; therefore, these areas were surveyed by using binoculars and listening from the edge of the project boundary. In addition, the biologists used taped vocalizations very infrequently due to the prevalence of northern mockingbird (*Mimus polyglottos polyglottos*)—a potential avian nest predator—throughout the survey area. Use of any taped vocalizations was suspended when potential nest predators were detected in the vicinity. An approximate total of 24.5 hours of field effort was devoted to the survey. The surveying biologist(s) compiled lists of wildlife species detected and recorded the location of any observed sensitive wildlife species on a one-inchequals-150-feet aerial map or using a hand-held global positioning system unit. The survey visit numbers, dates, personnel, times, and weather conditions are provided in Table 1. Ms. Ogg is authorized to conduct presence/absence gnatcatcher surveys under USFWS 10(a)(1)(A) permit TE-134338-3. Ms. Saucedo is authorized under permit TE-221287-1, and Mr. Busby is authorized under permit TE-115373-3.

Survey Dates, Personnel, Times, and Weather Conditions for 2017 Gnatcatcher Surveys						
Survey				Acres Surveyed		
Number	Date	Surveyors	Times	per Hour	Weather Conditions	
1	4/5/2017	B. Ogg	06:30-11:40*	0.0	50–78°F, clear sky,	
1	4/5/2017	D. Saucedo	06:30-10:30*	6.8	wind 0–9 mph	
	4/27/2017		07:00-09:10,		60–70°F, 100% cloud	
		7 B. Ogg D. Saucedo	09:30-10:20,		cover, wind 0–6 mph	
2			10:50-11:20	7.3		
			07:15-08:50,			
			09:15 - 11:20			
		B. Ogg, K. Valenti	06:00-11:10		62–69°F, 100%	
3	5/23/2017	D. Busby	06:45-11:10	5.5	clearing to 40% cloue cover (marine layer) wind 0–8 mph	

\*A total of 25 minutes of these survey periods was devoted to a focused coastal cactus wren survey.

Per the protocol survey guidelines (USFWS 1997), three survey visits were conducted for gnatcatcher. Because the project area is within the City of San Diego MSCP Subarea Plan boundary, the survey area is considered part of an active Natural Community Conservation Planning area. The three surveys were conducted a minimum of seven days apart.

# SURVEY AREA

The northern and eastern portions of the survey area are largely characterized by steep north-, south-, and west-facing slopes, with Moody Canyon running east-west through the northern part of the survey area. The southern and western portions transition into multiple terraces with a steep manufactured slope and graded field (previous school site) along the western edge. A large portion of the vegetation within the survey area has been subjected to recent and historic disturbance and unauthorized activity (e.g., off-highway vehicle use, pedestrian traffic, transient camps).

Vegetation communities/land cover types that occur within the project area and surrounding 300-foot buffer include Diegan coastal sage scrub, disturbed Diegan coastal sage scrub, maritime succulent scrub, disturbed maritime succulent scrub, mule fat scrub, non-native grassland, disturbed land, and urban/developed land.

Ms. Stacey Love Page 3 August 3, 2017

Vegetation communities and land cover types are characterized in accordance with Oberbauer et al. (2008) and the City of San Diego Biology Guidelines (City of San Diego 2012). The survey area for gnatcatcher totals approximately 52.4 acres and includes all potentially suitable gnatcatcher habitat within the project area and surrounding 300-foot buffer (see Figure 3). Habitat considered suitable for gnatcatcher includes the Diegan coastal sage scrub, disturbed Diegan coastal sage scrub, maritime succulent scrub, and disturbed maritime succulent scrub. These vegetation communities are described below.

Diegan coastal sage scrub is present within the western portion of the survey area, largely within the project boundary, and a small portion of Moody Canyon in the northern portion of the survey area. In the western stands, the Diegan coastal sage scrub comprises a mix of California buckwheat (*Eriogonum fasciculatum*), California sagebrush (*Artemisia californica*), broom baccharis (*Baccharis sarothroides*), and laurel sumac (*Malosma laurina*). Vegetation cover is generally above 70 percent, and typical shrub height is between two and four feet with the occasional taller laurel sumac and broom baccharis. The Diegan coastal sage scrub that occurs along Moody Canyon in the northern portion of the survey area is taller, denser, and dominated by lemonade berry (*Rhus integrifolia*).

The disturbed Diegan coastal sage scrub occurs along the manufactured slope at the edge of the project boundary, in a swale at the northwestern edge of the project boundary, and in other scattered areas that show sign of previous human-caused soil disturbance and ongoing disturbance from unauthorized pedestrian activity and dumping. The species composition is similar to the undisturbed stands of Diegan coastal sage scrub. However, the overall vegetation density and height are lower, and there is a greater occurrence of non-native plant species including acacia (*Acacia* sp.), tamarisk (*Tamarix ramosissima*), tree tobacco (*Nicotiana glauca*), castor bean (*Ricinus communis*), and non-native grasses.

Maritime succulent scrub is the dominant vegetation community within the survey area. In the northwestern portion of the survey area, the maritime succulent scrub is dominated by coast cholla (*Cylindropuntia prolifera*) with waterjacket (*Lycium andersonii*), California box-thorn (*L. californicum*), cliff spurge (*Euphorbia misera*), and jojoba (*Simmondsia chinensis*) occurring as common species. The combined vegetative cover of cactus and shrub species is at or above 75 percent and typical shrub height is between two and four feet. Throughout the remainder of the maritime succulent scrub in the survey area, the coast cholla occurs in scattered patches, and dominant species include San Diego bur-sage (*Ambrosia chenopodiifolia*), jojoba, cliff spurge, coast prickly pear (*Opuntia littoralis*), California buckwheat, San Diego viguiera (*Bahiopsis laciniata*), California sagebrush, and fish-hook cactus (*Mammillaria dioica*).

Similar to the disturbed Diegan coastal sage scrub, the disturbed maritime succulent scrub occurs in areas that have been subjected to human-caused disturbance and non-native plant species invasion. The species composition is similar to the undisturbed stands of maritime succulent scrub. However, the overall vegetation density and height are lower, and there is a greater occurrence of non-native plant species including acacia, fountain grass (*Pennisetum setaceum*), garland daisy (*Glebionis coronaria*), and non-native grasses.

# SURVEY RESULTS

Multiple gnatcatcher detections were recorded within the survey area during each of the three 2017 focused survey visits, and additional incidental observations were recorded during concurrent biological surveys conducted between February 9 and May 23, 2017. Each gnatcatcher observation point shown on Figure 3 represents one detection event, whereas each Observed Use Area represents a compilation of multiple detections. The total number of points is not intended to represent the total number of gnatcatchers present within the survey area; however, the total number of Observed Use Areas represents an estimate of the total number of breeding pairs present within the survey area. For purposes of this report, each Observed Use Area has been labeled with a letter (A through I) and is described below. A complete list of avian species detected during the surveys is provided in Table 2.

Table 2         Avian Species Observed					
Scientific Name	Common Name	Evidence of Occurrence			
BIRDS (Nomenclature from American Ornitholo	Č				
Odontophoridae	NEW WORLD QUAIL				
Callipepla californica californica	California quail	0, V			
ACCIPITRIDAE	HAWKS, KITES, & EAGLES				
Buteo jamaicensis	red-tailed hawk	0, V			
Circus cyaneus hudsonius	northern harrier	0			
FALCONIDAE	FALCONS & CARACARAS				
Falco sparverius sparverius	American kestrel	0			
CHARADRIIDAE	LAPWINGS & PLOVERS				
Charadrius vociferus vociferus	killdeer	O, V			
COLUMBIDAE	PIGEONS & DOVES				
Columba livia	rock dove (I)	0			
Streptopelia decaocto	Eurasian collared-dove (I)	0, V			
Zenaida macroura marginella	mourning dove	0, V			
CUCULIDAE	CUCKOOS & ROADRUNNERS	,			
Geococcyx californianus	greater roadrunner	0			
CAPRIMULGIDAE	GOATSUCKERS				
Chordeiles acutipennis texensis	lesser nighthawk	0			
•		0			
APODIDAE Aeronautes saxatalis	Swifts           white-throated swift	O V			
_		0, V			
TROCHILIDAE	HUMMINGBIRDS	0.11			
Calypte anna	Anna's hummingbird	0, V			
Calypte costae	Costa's hummingbird	0, V			
TYRANNIDAE	TYRANT FLYCATCHERS				
Empidonax difficilis	Pacific-slope flycatcher	V			
Myiarchus cinerascens cinerascens	ash-throated flycatcher	0, V			
Sayornis nigricans semiatra Sayornis saya	black phoebe Say's phoebe	O, V O, V			
Tyrannus vociferans vociferans	Cassin's kingbird	0, V 0, V			
× · · · ·		0, v			
VIREONIDAE	VIREOS	0.17			
Vireo bellii pusillus	least Bell's vireo	O, V			
CORVIDAE	CROWS, JAYS, & MAGPIES				
Aphelocoma californica	California scrub-jay	0, V			
Corvus brachyrhynchos hesperis	American crow	0, V			
Corvus corax clarionensis	common raven	0, V			
HIRUNDINIDAE	SWALLOWS				
Petrochelidon pyrrhonota tachina	cliff swallow	V			
Stelgidopteryx serripennis	northern rough-winged swallow	0, V			
AEGITHALIDAE	BUSHTIT				
Psaltriparus minimus melanurus	bushtit	0, V			
TROGLODYTIDAE	WRENS				
Campylorhynchus brunneicapillus sandiegensis	coastal cactus wren	0, V			
Salpinctes obsoletus obsoletus	rock wren	0, V			
Thryomanes bewickii	Bewick's wren	0, V			
Sylviidae	GNATCATCHERS				
Polioptila californica californica	coastal California gnatcatcher	0, V			
TIMALIIDAE	BABBLERS				
Chamaea fasciata henshawi	wrentit	0, V			

Table 2         Avian Species Observed					
Scientific Name	Common Name	Evidence of Occurrence			
Mimidae	Mockingbirds & Thrashers				
Mimus polyglottos polyglottos	northern mockingbird	0, V			
Toxostoma redivivum redivivum	California thrasher	0, V			
STURNIDAE	STARLINGS & MYNAS	-, .			
Sturnus vulgaris	European starling (I)	0, V			
		0, V			
PTILOGONATIDAE	SILKY FLYCATCHERS	17			
Phainopepla nitens lepida	phainopepla	V			
PARULIDAE	WOOD WARBLERS				
Setophaga [=Dendroica] coronata	yellow-rumped warbler	0			
Setophaga [=Dendroica] petechia	yellow warbler	0, V			
Oreothlypis [=Vermivora] celata	orange-crowned warbler	V			
Oreothlypis [=Vermivora] virginiae	Virginia's warbler	0			
Cardellina [=Wilsonia] pusilla	Wilson's warbler	0, V			
EMBERIZIDAE	EMBERIZIDS				
Aimophila ruficeps canescens	southern California rufous-crowned sparrow	V			
Melospiza melodia	song sparrow	0, V			
Melozone [=Pipilo] crissalis	California towhee	0, V			
Pipilo maculatus	spotted towhee	0, V			
Zonotrichia leucophrys	white-crowned sparrow	0, V			
CARDINALIDAE	CARDINALS & GROSBEAKS				
Passerina caerulea salicaria	blue grosbeak	0			
Passerina amoena	lazuli bunting	0, V			
ICTERIDAE	BLACKBIRDS & NEW WORLD ORIOLES	· ·			
Icterus cucullatus nelsoni	hooded oriole	0, V			
Sturnella neglecta	western meadowlark	0, V			
FRINGILLIDAE	FINCHES	,			
Spinus [=Carduelis] psaltria hesperophilus	lesser goldfinch	0, V			
Haemorhous [=Carpodacus] mexicanus frontalis	house finch	O, V, N			
(I) = Introduced species					
<b>Evidence of Occurrence</b> O = Observed					
V = Vocalization					
v – vocalization					

N = Nest

# **Observed Use Area A**

Observed Use Area A includes gnatcatcher detections between April 5 and May 23, 2017 and represents the main area used by one breeding pair of gnatcatchers. On April 5, one male gnatcatcher with breeding plumage was observed and heard calling in the northern portion of the use area. On April 27, a pair of gnatcatchers with the male in breeding plumage was observed, and on May 23, a gnatcatcher vocalization was detected in the western portion of the use area.

Vegetation within and adjacent to Observed Use Area A is composed of maritime succulent scrub on a south-facing slope (Photograph 1). The maritime succulent scrub in this area is dominated by coast cholla, waterjacket, California box-thorn, cliff spurge, and jojoba with shrub cover at or above 75 percent.

Ms. Stacey Love Page 6 August 3, 2017

# **Observed Use Area B**

Observed Use Area B includes gnatcatcher detections between April 5 and May 23, 2017, and represents the main area used by one breeding pair of gnatcatchers. On April 5, a possible nest swap was observed, when a male in breeding plumage was first observed traveling quietly and low in the shrubs. Shortly thereafter, the male ducked down into the vegetation and was replaced by a female who quietly flew off to the west. On April 27, the pair was again detected foraging just east of the possible nest location. On May 4, an incidental gnatcatcher detection (vocalization) was recorded within this use area during another biological survey conducted for this project. On May 23, a male in breeding plumage, likely belonging to this pair, was observed twice traveling to and from the adjacent north-facing slope east of the mapped use area, once chasing a juvenile gnatcatcher and once engaging in an apparent territorial dispute with another mature male from Observed Use Area C (described below).

Vegetation within Observed Use Area B comprises dense maritime succulent scrub, with 80 percent or greater vegetation cover, on a moderate to steep south-facing slope (Photograph 2). Dominant shrub species include San Diego bur-sage, coast cholla, jojoba, cliff spurge, San Diego viguiera, and big saltbush (*Atriplex lentiformis*). Dirt roads bound this use area to the north, west, and south, and one old overgrown road cut intersects this use area in the eastern portion. The old road cut is overgrown with scattered native shrubs and non-native annuals, including garland daisy, tocalote (*Centaurea melitensis*), and black mustard (*Brassica nigra*).

# **Observed Use Area C**

Observed Use Area C includes gnatcatcher detections between April 27 and May 23, 2017, and represents the main area used by one breeding pair of gnatcatchers. On April 27, a pair of gnatcatchers was observed using the eastern portion of this use area. The male, in breeding plumage, was calling and observed carrying nest material. On May 23, a male in breeding plumage was observed foraging at the western tip of this use area and then traveling uphill toward the central portion of this use area. A male in breeding plumage, assumed to be the same individual, was later in the same day observed twice outside the northern edge of this use area, once chasing a juvenile to the east and once engaging in an apparent territorial dispute with the mature male from Observed Use Area B (described above).

Vegetation within this use area is composed of maritime succulent scrub with 60 percent or greater vegetation cover on south- and west-facing slopes (Photograph 3). Dominant shrub species include San Diego bur-sage, jojoba, San Diego viguiera, cliff spurge, California buckwheat, and California sagebrush. Non-native annuals, including garland daisy and non-native grasses, are also common and occur in scattered patches, typically adjacent to old road cuts and other areas that show sign of previous human disturbance.

# **Observed Use Areas D, E, F, and G**

Observed Use Areas D, E, F, and G represent a minimum of two and maximum of four breeding pairs. Although distinct use areas seemed apparent, two of these use areas overlapped. In addition, only the presence of two mature males in this vicinity could be confirmed at any one time. Each use area is described in detail below.

# Observed Use Area D

Observed Use Area D includes gnatcatcher detections from April 4 and 5, 2017. On April 4, a gnatcatcher was detected incidentally in the western portion of the use area during another biological survey conducted for this project. On April 5, a gnatcatcher pair was detected. The male, in breeding plumage, was observed and heard calling, while the female remained quiet.

Vegetation within Observed Use Area D comprises maritime succulent scrub on a southwest-facing slope (Photograph 4). Dominant shrub species include San Diego bur-sage, California sagebrush, San Diego viguiera, and California buckwheat; other common shrubs include broom baccharis, lemonade berry, and

Ms. Stacey Love Page 7 August 3, 2017

jojoba. Vegetation cover is generally 60 percent or greater, with scattered unvegetated erosional rills and patches of open soil with cryptogammic crust. Shrub height is typically two to three feet with an occasional jojoba reaching five feet.

# Observed Use Area E

Observed Use Area E includes gnatcatcher detections from May 23, 2017. On this day, a pair was observed foraging together throughout this use area, and a third individual (likely juvenile) was later observed at the western edge of this use area.

Vegetation within Observed Use Area E comprises maritime succulent scrub on a moderate south-facing slope (no photograph available). The dominant native shrub species is San Diego bur-sage, and other common plant species include jojoba, fascicled tarweed (*Deinandra fasciculata*), and black mustard.

## Observed Use Area F

Observed Use Area F includes gnatcatcher detections from February 9, April 5, and April 27, 2017. The February 9 detection was incidental during another biological survey conducted for the same project. On April 5, a pair of gnatcatchers was heard calling and observed moving throughout the central and eastern portions of the use area. On April 27, a pair was again observed in the central portion of the use area at the same time a separate pair was observed in Observed Use Area G, described below.

Observed Use Area F includes two separate stands of maritime succulent scrub, with disturbed land between (Photograph 5). The maritime succulent scrub supports a mix of California buckwheat, jojoba, San Diego bur-sage, San Diego viguiera, and cliff spurge with shrub cover at or above 50 percent. At the time of the surveys, the disturbed land supported a dense stand of garland daisy, which reached an average height of four to five feet, and a mostly unvegetated dirt road.

#### **Observed** Use Area G

Observed Use Area G includes gnatcatcher detections from April 27 and May 23, 2017. On April 27, a family group of gnatcatchers with two fledglings was observed. The mature male was initially observed carrying food. The mature male and female were then observed foraging together, and the two juveniles were observed shortly thereafter. As mentioned above, while this family group was being observed, the presence of a separate gnatcatcher pair was confirmed in Observed Use Area F. On May 23, a mature male was observed chasing two juveniles eastward from Observed Use Area G.

Vegetation within Observed Use Area G comprises maritime succulent scrub on a gradual south- to southeast-facing slope (Photograph 6). The scrub in this area is dominated by San Diego bur-sage; other common shrub species include San Diego viguiera and jojoba. Vegetation cover is generally 60 percent or greater with average shrub height at two to three feet.

#### **Observed Use Areas H and I**

Observed Use Areas H and I represent a minimum of one and maximum of two breeding pairs. Although distinct use areas seemed apparent, only the presence of one mature male in this vicinity could be confirmed at any one time. Each use area is described in detail below.

#### Observed Use Area H

Observed Use Area H includes gnatcatcher detections from April 27 and May 23, 2017. On April 27, a family group of gnatcatchers with three juveniles was observed. On May 23, one male in breeding plumage and two individual gnatcatchers lacking a black cap were observed on a south-facing slope within tall stands of garland daisy. All flew to the east, and after a few moments, one uncapped individual was again observed at

Ms. Stacey Love Page 8 August 3, 2017

the southwestern tip of this use area. Based on behavior, it is likely that the two uncapped individuals were juvenile and were being chased from their natal territory or from a neighboring pair's territory.

Vegetation within Observed Use Area H comprises disturbed maritime succulent scrub and disturbed land (Photograph 7). This use area straddles a shallow drainage, with a south-facing slope in the northern portion. Tall (five to six feet high), dense stands of garland daisy occur around patches of two- to three-foot high jojoba and San Diego bur-sage.

# **Observed** Use Area I

Observed Use Area I includes gnatcatcher detections from focused surveys conducted on April 5 and May 23, 2017, and an incidental observation from March 28, 2017.

On March 28 and April 5, one male in breeding plumage was observed and heard calling on the west-facing slope in this use area. On May 23, a male in breeding plumage was initially detected perching in a Peruvian pepper tree (*Schinus molle*) and black mustard stalks at the northeastern tip of this use area. This individual then flew down the south-facing slope and westward, to the west-facing portion of the manufactured slope.

Vegetation within Observed Use Area I comprises maritime succulent scrub and disturbed maritime succulent scrub on south- and west-facing slopes (Photograph 8). San Diego bur-sage and jojoba are dominant shrub species. Other common perennial plant species include broom baccharis, cliff spurge, coast prickly pear, California buckwheat, and California sagebrush, with patches of coast cholla. Vegetation cover is 60 percent or greater with shrub height typically between two and four feet.

# **Other Gnatcatcher Detections**

The majority of the detections shown as points on Figure 3 likely represent individual gnatcatchers already represented by the mapped observed use areas discussed above, with the addition of one likely pair in the northwestern corner of the survey area and one possible pair in the southeastern corner. Many of the point detections on Figure 3 represent juvenile dispersal as well as outlying locations where adult males were observed chasing juveniles beyond what appeared to be their typical use area or territory. Other detections may represent expansions of the mapped observed use areas but could not be directly tied to any one use area, as the individuals' movement could not be sufficiently tracked. In the northwestern corner of the survey area, although the individual(s) were not observed, gnatcatchers were repeatedly detected by call in this area throughout the survey period, and no movement between these locations and the next closest use area was observed. Therefore, the presence of an additional breeding pair is likely. In the southeastern corner of the survey area, only one vocal gnatcatcher detection was recorded on April 5, 2017. However, the distance of this detection from the next closest mapped gnatcatcher locations and the timing of this detection in the breeding season suggest the potential presence of another pair.

# **Summary of Gnatcatcher Detections**

Based on the gnatcatcher detections discussed above, a minimum of six and maximum of 11 breeding pairs is estimated to occupy the survey area. The majority of the Diegan coastal sage scrub, disturbed Diegan coastal sage scrub, maritime succulent scrub, and disturbed maritime succulent scrub within the survey area is considered suitable breeding habitat for gnatcatcher. The only exception is some portions of the disturbed Diegan coastal sage scrub in the westernmost portion of the survey area, as the shrub density and height are lower than are typically preferred for nesting by this species. The entirety of the Diegan coastal sage scrub, disturbed Diegan coastal sage scrub, maritime succulent scrub, and disturbed maritime succulent scrub, as well as the disturbed land and mule fat scrub, also provide suitable foraging habitat and habitat for dispersal of juveniles. Data for these occurrences were submitted to the California Natural Diversity Database on July 13, 2017 via email.

Ms. Stacey Love Page 9 August 3, 2017

# **Other Sensitive Avian Species Observations**

The following six additional sensitive avian species were detected within or adjacent to the survey area during focused coastal California gnatcatcher surveys: northern harrier (*Circus cyaneus*; California Department of Fish and Wildlife [CDFW] Species of Special Concern [SSC]), least Bell's vireo (*Vireo bellii pusillus*; federally and state endangered, CDFW SSC), coastal cactus wren (*Campylorhynchus brunneicapillus sandiegensis*; CDFW SSC), yellow warbler (*Setophaga* [=*Dendroica*] *petechia*; CDFW SSC), Virginia's warbler (*Oreothlypis virginiae*; CDFW Watch List), and southern California rufous-crowned sparrow (*Aimophila ruficeps canescens*; CDFW Watch List). Focused surveys for least Bell's vireo and coastal cactus wren are being or were completed for this project in 2017. In addition, a biological technical report will be prepared for this project following completion of 2017 biological surveys. Therefore, this report focuses only on detections of coastal California gnatcatcher, and all other sensitive species observations will be addressed in the associated survey reports and/or biological technical report. Data for these additional sensitive species occurrences will be submitted to the California Natural Diversity Database concurrent with completion of the biological technical report.

I certify that the information in this survey report and attached exhibits fully and accurately represents my work. Please contact me at bogg@reconenvironmental.com with any questions regarding this survey.

Sincerely,

senna

<u>8/3/2017</u> Date

Brenna Ogg Senior Biologist USFWS Permit Number TE-134338-3 CDFW Scientific Collecting Permit SC-9997

<u>8/3/2017</u> Date

Diana Saucedo Biologist USFWS Permit Number TE-221287-1 CDFW Scientific Collecting Permit SC-006138

8/3/2017 Darin Busby Date

Principal Biologist USFWS Permit Number TE-115373-3 CDFW Scientific Collecting Permit SC-006243

BAO:jg

cc: Darren Genova, City of San Diego Gretchen Eichar, City of San Diego Esther Burkett, California Department of Fish and Wildlife

## **REFERENCES CITED**

#### American Ornithologists' Union

2015 Checklist of North and Middle American Birds. 7th ed. of the Check-list of North American Birds and its supplements through the 56th, accessed 10/23/2015, http://checklist.aou.org/taxa/. July.

#### Oberbauer, T., J. Buegge, and M. Kelly

2008 Draft Vegetation Communities of San Diego County Based on "Preliminary Descriptions of the Terrestrial Natural Communities of California" prepared by Robert F. Holland, Ph.D. for State of California, The Resources Agency, Department of Fish and Game. March.

#### San Diego, City of

2012 San Diego Municipal Code. Land Development Manual. Biology Guidelines. Adopted September 28, 1999. Amended April.

#### Unitt, P. A.

- 2004 San Diego County Bird Atlas. San Diego Natural History Museum, Ibis Publishing Company. San Diego, California. October.
- U.S. Fish and Wildlife Service (USFWS)
  - 1997 Coastal California Gnatcatcher (*Polioptila californica californica*) Presence/Absence Survey Protocol. July 28.
- U.S. Geological Survey (USGS)

1996 Imperial Beach Quadrangle 7.5-Minute Topographic Map.







FIGURE 1 Regional Location






Project Boundary

# FIGURE 2

RECON M:\JOBS5\8359\common\_gis\Fig2\_cagnpost17.mxd 6/23/2017 sab

Project Location on USGS Map





300-ft Buffer

- Gnatcatcher Suitable
- Not Gnatcatcher Suitable Nesting Habitat
- Gnatcatcher Observed Use Area
- $\triangle$  Gnatcatcher Detection
  - Possible Gnatcatcher Nest



# FIGURE 3

Coastal California Gnatcatcher 2017 Survey Area and Results



PHOTOGRAPH 1 Vegetation in Observed Use Area A, Facing North



PHOTOGRAPH 2 Vegetation in Observed Use Area B, Facing Northeast





PHOTOGRAPH 3 Vegetation in Observed Use Area C, Facing Northeast





PHOTOGRAPH 4 Vegetation in Observed Use Area D, Facing North



PHOTOGRAPH 5 Vegetation in Observed Use Area F, Facing West





PHOTOGRAPH 6 Vegetation in Observed Use Area G, Facing Northwest





PHOTOGRAPH 7 Vegetation in Observed Use Area H, Facing North



PHOTOGRAPH 8 Vegetation in Observed Use Area I, Facing North



# RECON

# An Employee-Owned Company

September 15, 2017

Ms. Stacey Love Recovery Permit Coordinator Carlsbad Fish and Wildlife Office 2177 Salk Avenue, Suite 250 Carlsbad, CA 92008

Reference: Results of the 2017 Least Bell's Vireo Presence/Absence Survey for the Beyer Park Development Project (RECON Number 8359)

Dear Ms. Love:

This letter is to notify the U.S. Fish and Wildlife Service (USFWS) of the results of the 2017 focused presence/absence survey for the federally and state endangered least Bell's vireo (*Vireo bellii pusillus*; vireo) conducted for the City of San Diego's Beyer Park Development Project (project). The survey methods, area, and results are discussed in detail below. Although vireo were detected within the project survey area, nesting activity was not confirmed on-site.

The project site is located on undeveloped City of San Diego park land, southeast of the eastern terminus of Beyer Boulevard in the community of San Ysidro in the city of San Diego (Figure 1). The project site is found in the southeast quarter of Section 36, Township 18 South, Range 02 West, of the U.S. Geological Survey 7.5-minute topographic map, Imperial Beach quadrangle (Figure 2; U.S. Geological Survey 1996). The project site comprises Assessor's Parcel Numbers (APNs) 63817018, 63817019, and 63807071. The surrounding 300-foot buffer (excluding developed areas) includes portions of APNs 63807068, 63807074, 66613009, 66613004, 66613028, 63817014, and 63828017; as well as the entirety of 66613005 and 66613008.

The project site is situated within the City of San Diego Multiple Species Conservation Program (MSCP) Subarea Plan boundary. An aerial view of the project site is shown on Figure 3.

The project site includes 44 acres with approximately 12.6 acres considered usable for the proposed recreational park. The proposed park may include lighted multi-purpose sports fields, a skate park, a lighted basketball court, children's play areas, a comfort station/concession building, picnic facilities including picnic shelter, viewpoints/overlooks and interpretive signage, bicycle paths and racks, nature trails, parking areas, walkways, security lighting, and landscaping. The project is currently in the conceptual design and preliminary environmental review phase.

# SURVEY METHODS

Prior to initiating the focused surveys, RECON Environmental, Inc. (RECON) biologists Brenna Ogg and JR Sundberg conducted a biological constraints survey of the project site in June 2016. Using vegetation mapping completed as part of the constraints survey and aerial imagery, potentially suitable habitat for vireo within the project site and surrounding 300-foot buffer was identified. During the focused survey visits, species composition, height, and density of the vegetation within the suitable habitat areas were further assessed for their potential to support vireo.

RECON biologists Brenna Ogg and Diana Saucedo and Busby Biological Services, Inc. (BBS) biologists Darin Busby and Garrett Huffman conducted eight survey visits to 0.4 acre of habitat considered suitable for Ms. Stacey Love Page 2 September 15, 2017

vireo (see Figure 3) within the project site. No suitable habitat for vireo was mapped within the 300-foot buffer surrounding the project site. In accordance with USFWS survey guidelines for this species (USFWS 2001), the biologists conducted each survey between dawn and 11:00 a.m. and avoided periods of excessive or abnormal cold, heat, wind, rain, or other inclement weather conditions. A total of 5 hours and 55 minutes of field effort was devoted to the survey. The surveying biologist(s) compiled lists of wildlife species detected and recorded the location of any observed sensitive wildlife species on a one-inch-equals-150-feet aerial map or using a hand-held global positioning system unit. The survey visit numbers, dates, personnel, times, and weather conditions are provided in Table 1. As shown in Table 1, weather conditions were fair, and air temperatures were mild during all survey visits and are not expected to have reduced the likelihood of detection of the species.

Table 1 Survey Dates, Personnel, Times, and Weather Conditions for 2017 Vireo Surveys						
Survey				Acres Surveyed		
Number	Date	Surveyor	Times	per Hour	Weather Conditions	
1	4/13/2017	G. Huffman	06:00–07:30	0.3	50–53°F, 40-100% cloud cover, wind 2–6 mph	
2	4/27/2017	B. Ogg	06:15-07:00	0.5	60–61°F, 100% cloud cover, wind 0–2 mph	
3	5/11/2017	D. Saucedo	08:45-09:00	1.6	63°F, 10% cloud cover, wind 0–1 mph	
4	5/23/2017	D. Busby	06:00-06:45	0.5	62–64°F, 100% cloud cover, wind 0–2 mph	
5	6/8/2017	B. Ogg	09:10-10:00	0.5	68–69°F, 100% clearing to 15% cloud cover (marine layer), wind 0–4 mph	
6	6/22/2017	B. Ogg	09:50-10:30	0.6	73–75°F, 90% clearing to 40% cloud cover (marine layer), wind 0–6 mph	
7	7/6/2017	B. Ogg	08:50-09:20	0.8	76–77°F, clear sky, wind 0–5 mph	
8	7/18/2017	B. Ogg	08:15–08:55	0.6	74–77°F, 90% clearing to 30% cloud cover (marine layer), wind 0–4 mph	

°F = degrees Fahrenheit; % = percent; mph = miles per hour.

#### SURVEY AREA

The undeveloped northern and eastern portions of the project site and surrounding 300-foot buffer are largely characterized by steep north-, south-, and west-facing slopes, with Moody Canyon running east-west through the northern part of the survey area. The southern and western portions transition into multiple terraces with a steep manufactured slope and graded field (previous school site) along the western edge. A large portion of the vegetation within the project site has been subjected to recent and historic disturbance and unauthorized activity (e.g., off-highway vehicle use, pedestrian traffic, transient camps).

Vegetation communities/land cover types that occur within the project site and surrounding 300-foot buffer include Diegan coastal sage scrub, disturbed Diegan coastal sage scrub, maritime succulent scrub, disturbed maritime succulent scrub, mule fat scrub, non-native grassland, disturbed land, and urban/developed land. Vegetation communities and land cover types are characterized in accordance with Oberbauer et al. (2008) and the City of San Diego Biology Guidelines (City of San Diego 2012).

The survey area for vireo totals approximately 0.4 acre and includes all potentially suitable vireo habitat within the project site and surrounding 300-foot buffer (see Figure 3). Habitat considered suitable for vireo includes the mule fat scrub and a small patch of disturbed Diegan coastal sage scrub. This vegetation is described below.

Ms. Stacey Love Page 3 September 15, 2017

The mule fat scrub occurs within the western and lower portion of Moody Canyon within the project site. The vegetation is dominated by mule fat (*Baccharis salicifolia*; Photograph 1) with two willow trees at the western edge, adjacent to a dirt path (Photograph 2). The vegetation is moderately dense with the mule fat reaching approximately 15 feet in height and the taller of the two willow trees reaching approximately 25 feet in height.

The disturbed Diegan coastal sage scrub that was included in the vireo survey occurs in a swale at the northwestern edge of the project boundary and shows sign of previous and ongoing disturbance from unauthorized pedestrian activity and dumping. This portion of the disturbed Diegan coastal sage scrub comprises a dense patch of the invasive plant species tamarisk (*Tamarix ramosissima*), which reaches approximately 20 feet in height (Photograph 3).

# SURVEY RESULTS

# Least Bell's Vireo Detections

One vireo was observed during the fourth survey visit on May 23, 2017, and one incidental vireo detection was recorded during an earlier, separate biological survey conducted by Mr. Huffman on March 29, 2017. The point location shown on Figure 3 within the 300-foot buffer represents the March detection, and the point location within the project boundary represents the May detection. On March 29, 2017, one individual vireo was detected by vocalization only and was mapped in a section of Moody Canyon that lies just outside and upstream of the northern limit of the project boundary, and supports upland vegetation. On May 23, 2017, an individual male was detected, singing frequently, traveling throughout the mule fat scrub in a lower portion of Moody Canyon, and observed carrying food while traveling to a castor bean (*Ricinus communis*) plant within the canyon. Although the carrying of food suggests the possible presence of an active nest, no female vireo or vireo nest was detected during this visit. In addition, no vireo were detected during any of the other seven focused survey visits, or during any of the other biological survey visits conducted by RECON and BBS during the 2017 season.

Data for the vireo occurrences were submitted to the California Natural Diversity Database on September 15, 2017 via email.

# Least Bell's Vireo Predator Detections

The following wildlife species that are considered predators of vireo were detected during focused or other biological surveys conducted on-site: coyote (*Canis latrans*), Cooper's hawk (*Accipiter cooperii*), greater roadrunner (*Geococcyx californianus*), California scrub-jay (*Aphelocoma californica*), and American crow (*Corvus brachyrhynchos hesperis*) (Brown 1993, USFWS 1998). No brown-headed cowbirds (*Molothrus ater*), known brood parasites, were detected on site. Coyote was only detected by vocalization and sign such as tracks and scat. None were directly observed during focused vireo surveys. Cooper's hawk was only observed during one of the focused survey visits. California scrub-jays were frequently detected on-site, and American crows were frequently observed flying overhead. A complete list of avian species detected during the focused vireo surveys is provided in Table 2.

# Ms. Stacey Love Page 4 September 15, 2017

	Avian Species Observed	Evidence or
Scientific Name	Common Name	Occurrence
ODONTOPHORIDAE	New World Quail	
Callipepla californica californica	California quail	0, V
ARDEIDAE	HERONS & BITTERNS	0, ,
Ardea herodias	great blue heron	O (flyover)
ACCIPITRIDAE	HAWKS, KITES, & EAGLES	
Accipiter cooperii	Cooper's hawk	0
Buteo jamaicensis	red-tailed hawk	0, V
Buteo lineatus elegans	red-shouldered hawk	0, V
Circus cyaneus hudsonius	northern harrier	0
FALCONIDAE	FALCONS & CARACARAS	
Falco sparverius sparverius	American kestrel	0
Columbidae	PIGEONS & DOVES	0
Columba livia	rock dove (I)	0
Streptopelia decaocto	Eurasian collared-dove (I)	0, V
Zenaida macroura marginella	mourning dove	0, V
CUCULIDAE	CUCKOOS & ROADRUNNERS	O, v
Geococcyx californianus	greater roadrunner	0
CAPRIMULGIDAE	GOATSUCKERS	0
Chordeiles acutipennis texensis	lesser nighthawk	0
APODIDAE	SWIFTS	0
Aeronautes saxatalis	white-throated swift	0, V
TROCHILIDAE	HUMMINGBIRDS	0, 1
		0 V
Calypte anna	Anna's hummingbird	0, V 0, V
Calypte costae	Costa's hummingbird	
Selasphorus rufus	rufous hummingbird	0, V
Selasphorus sasin	Allen's hummingbird	0, V
PICIDAE	WOODPECKERS & SAPSUCKERS	
Picoides nuttallii	Nuttall's woodpecker	V
TYRANNIDAE	TYRANT FLYCATCHERS	
Empidonax difficilis	Pacific-slope flycatcher	V
Myiarchus cinerascens cinerascens	ash-throated flycatcher	0, V
Sayornis nigricans semiatra	black phoebe	0, V
Sayornis saya	Say's phoebe	0, V
Tyrannus verticalis	western kingbird	0
Tyrannus vociferans vociferans	Cassin's kingbird	0, V
VIREONIDAE	VIREOS	
Vireo bellii pusillus	least Bell's vireo	O, V
CORVIDAE	CROWS, JAYS, & MAGPIES	
Aphelocoma californica	California scrub-jay	0, V
Corvus brachyrhynchos hesperis	American crow	0, V
Corvus corax clarionensis	common raven	0, V
ALAUDIDAE	LARKS	
Eremophila alpestris actia	California horned lark	0
HIRUNDINIDAE	SWALLOWS	
Petrochelidon pyrrhonota tachina	cliff swallow	V
Stelgidopteryx serripennis	northern rough-winged swallow	0, V
AEGITHALIDAE	BUSHTIT	
Psaltriparus minimus melanurus	bushtit	0, V
TROGLODYTIDAE	WRENS	
Thryomanes bewickii	Bewick's wren	0, V
SYLVIIDAE	GNATCATCHERS	
Polioptila californica californica	coastal California gnatcatcher	0, V
TIMALIIDAE	BABBLERS	, ,
Chamaea fasciata henshawi	wrentit	0, V

	Table 2	
Avian S	Species Observed	
		Evidence of
Scientific Name	Common Name	Occurrence
MIMIDAE	Mockingbirds & Thrashers	
Mimus polyglottos polyglottos	northern mockingbird	0, V
Toxostoma redivivum redivivum	California thrasher	0, V
STURNIDAE	STARLINGS & MYNAS	
Sturnus vulgaris	European starling (I)	0, V
PTILOGONATIDAE	SILKY FLYCATCHERS	
Phainopepla nitens lepida	phainopepla	V
PARULIDAE	WOOD WARBLERS	
Setophaga [=Dendroica] petechia	yellow warbler	0, V
Oreothlypis [=Vermivora] celata	orange-crowned warbler	V
Cardellina [=Wilsonia] pusilla	Wilson's warbler	0, V
Emberizidae	EMBERIZIDS	
Aimophila ruficeps canescens	southern California rufous-crowned sparrow	V
Melospiza melodia	song sparrow	0, V
Melozone [=Pipilo] crissalis	California towhee	0, V
Pipilo maculatus	spotted towhee	0, V
Zonotrichia leucophrys	white-crowned sparrow	0, V
CARDINALIDAE	CARDINALS & GROSBEAKS	
Passerina amoena	lazuli bunting	0, V
ICTERIDAE	BLACKBIRDS & NEW WORLD ORIOLES	
Icterus cucultatus nelsoni	hooded oriole	0, V
FRINGILLIDAE	FINCHES	
Spinus [=Carduelis] psaltria hesperophilus	lesser goldfinch	0, V
Haemorhous [=Carpodacus] mexicanus frontalis	house finch	O, V, N
Nomenclature from American Ornithologists' Unio	on 2015 and Unitt 2004.	
(I) = Introduced species		
Evidence of Occurrence		
O = Observed		
V = Vocalization		
N = Nest		

# **Other Sensitive Avian Species Observations**

The following six additional sensitive avian species were detected within or adjacent to the survey area during focused coastal California gnatcatcher surveys: Cooper's hawk (California Department of Fish and Wildlife [CDFW] Watch List [WL]), northern harrier (*Circus cyaneus*; CDFW Species of Special Concern [SSC]), California horned lark (*Eremophila alpestris actia*; CDFW WL), coastal California gnatcatcher (*Polioptila californica californica*; federally threatened, CDFW SSC), yellow warbler (*Setophaga* [=*Dendroica*] *petechia*; CDFW SSC), and southern California rufous-crowned sparrow (*Aimophila ruficeps canescens*; CDFW WL). Focused surveys for coastal California gnatcatcher were completed for this project in 2017, with a report provided under separate cover. In addition, a biological technical report will be prepared for this project following completion of 2017 biological surveys. Therefore, all other sensitive species observations will be addressed in the associated survey reports and/or biological technical report. Data for these additional sensitive species occurrences were or will be submitted to the California Natural Diversity Database concurrent with completion of the focused survey reports or biological technical report.

# DISCUSSION OF SURVEY RESULTS

Least Bell's vireo was detected on two occasions within the mule fat scrub in Moody Canyon (northern portion of the project site), and at a minimum, appears to be using this habitat during migration. Although the mule fat scrub and the tamarisk-dominated patch of disturbed Diegan coastal sage scrub may provide suitable breeding habitat for this species, no on-site breeding or nesting was confirmed during the 2017 focused surveys.

Ms. Stacey Love Page 6 September 15, 2017

The March detection coincides with the typical arrival time of vireo to their breeding grounds in southern California (USFWS 1998; Unitt 2004), indicating this individual could have been passing through during migration to its established territory or in search of a new territory.

Least Bell's vireo males tend to be vocal. Therefore, the lack of detection between March and May could indicate that the May detection was from an unpaired mature male still looking to establish a territory or dispersal of an early-season fledgling. Although fledglings generally remain within or in close proximity to their natal territory for most of the season, immatures more than 30 days out of the nest may move over wide areas (Brown 1993). The initial dispersal distance of a juvenile vireo from its natal site has at least been documented at 1.6 kilometers (approximately 1 mile) by the time a second brood has fledged (USFWS 1998, Gray and Greaves 1984 as cited in Brown 1993). Furthermore, fledglings have been known to produce adult-like songs (Brown 1993). A section of the Tijuana River that has been known to support breeding vireo since at least 1978 (CDFW 2017), which comes within two miles of the project site, may be a source of dispersing juveniles.

I certify that the information in this survey report and attached exhibits fully and accurately represents my work. Please contact me at bogg@reconenvironmental.com with any questions regarding this survey.

Sincerely,

Brenna

Brenna Ogg, Senior Biologist CDFW Scientific Collecting Permit SC-9997

Diana Saucedo, Biologist CDFW Scientific Collecting Permit SC-006138

Darin Busby, Principal Biologist Principal Biologist CDFW Scientific Collecting Permit SC-006243

Garrett Huffman, Biologist CDFW Scientific Collecting Permit SC-12948

BAO:jg

cc: Darren Genova, City of San Diego Juan Baligad, City of San Diego Carly Gagen-Cheeney, City of San Diego Esther Burkett, California Department of Fish and Wildlife

9/15/2017 Date

9/15/2017

9/15/2017

9/15/2017

Date

Date

Date

## **REFERENCES CITED**

### American Ornithologists' Union

2015 Checklist of North and Middle American Birds. 7th ed. of the Check-list of North American Birds and its supplements through the 56th, accessed 10/23/2015, http://checklist.aou.org/taxa/. July.

## Brown, B. T.

- 1993 Bell's Vireo. *In* The Birds of North America, No. 36 (A. Poole, P. Stettenheim, and F. Gill, Eds.). Philadelphia: The Academy of Natural Sciences; Washington, DC: The American Ornithologists' Union.
- California Department of Fish and Wildlife (CDFW), Biogeographic Data Branch.
  - 2017 California Natural Diversity Database. Downloaded July 1.

### Oberbauer, T., J. Buegge, and M. Kelly

2008 Draft Vegetation Communities of San Diego County Based on "Preliminary Descriptions of the Terrestrial Natural Communities of California" prepared by Robert F. Holland, Ph.D. for State of California, The Resources Agency, Department of Fish and Game. March.

### San Diego, City of

2012 San Diego Municipal Code. Land Development Manual. Biology Guidelines. Adopted September 28, 1999. Amended April.

### Unitt, P. A.


2004 San Diego County Bird Atlas. San Diego Natural History Museum, Ibis Publishing Company. San Diego, California. October.

## U.S. Fish and Wildlife Service (USFWS)

- 1998 Draft Recovery Plan for the Least Bell's Vireo. USFWS, Portland, OR. 139 pp.
- 2001 Least Bell's Vireo Survey Guidelines. January 19.

### U.S. Geological Survey (USGS)

1996 Imperial Beach Quadrangle 7.5-Minute Topographic Map.








FIGURE 1 Regional Location



2,000 Feet 0



RECON M:\JOBS5\8359\common\_gis\fig2\_NCS.mxd 6/23/2017 sab


Man

Source

USGS

minute topographic map series.

FIGURE 2 Project Location on USGS Map





Project Boundary 300-ft Buffer Least Bell's Vireo Survey Area ▲ Least Bell's Vireo Observation



FIGURE 3 Least Bell's Vireo 2017 Survey Area and Results



PHOTOGRAPH 1 Mule Fat Scrub along Bottom of Moody Canyon, Facing South. Taken June 22, 2017



PHOTOGRAPH 2 Mule Fat Scrub along Bottom of Moody Canyon, Facing Southwest. Taken June 22, 2017





PHOTOGRAPH 3 Tamarisk-dominated Disturbed Diegan Coastal Sage Scrub within Swale at West End of Moody Canyon, Facing West. Taken June 22, 2017.



RECON

# An Employee-Owned Company

July 17, 2017

Ms. Stacey Love Recovery Permit Coordinator U.S. Fish and Wildlife Service 2177 Salk Avenue, Suite 250 Carlsbad, CA 92008

# Reference: Results of the 2017 Quino Checkerspot Butterfly Presence/Absence Survey for the Beyer Park Development Project (RECON Number 8359)

Dear Ms. Love:

This letter is to notify the U.S. Fish and Wildlife Service (USFWS) of the results of the 2017 focused presence/absence survey for the federally endangered Quino checkerspot butterfly (*Euphydryas editha quino*; QCB) conducted for the City of San Diego's Beyer Park Development Project (project). The survey methods, site assessment, and survey results are discussed in detail below. No QCB were detected within the project survey area during 2017 presence/absence surveys.

The 44-acre project site is located east and southeast of the eastern terminus of Beyer Boulevard in the community of San Ysidro in the City of San Diego, California (Figures 1, 2, and 3). The project site is found in the southeast quarter of Section 36, Township 18 South, Range 02 West, of the U.S. Geological Survey 7.5-minute topographic map, Imperial Beach quadrangle (see Figure 2; U.S. Geological Survey [USGS] 1996). The project site comprises Assessor's Parcel Numbers (APNs) 63817018, 63817019, and 63807071.

USFWS recommends that site assessments be conducted for all projects within the QCB's potential range (USFWS 2014) to determine if a site contains areas where QCB surveys are recommended. Areas excluded from surveys include orchards, developed areas, infill parcels, active agricultural fields, and areas of closed canopy woody vegetation, such as dense forest, riparian vegetation, and shrublands (USFWS 2014). The project site is within QCB Survey Area as designated by the USFWS survey guidelines (USFWS 2014) and supports vegetation recommended for QCB surveys by USFWS.

Prior to March 3, 2017, right of entry had not been granted for any off-site land within the 100-foot survey buffer. Thus, at the time of the site assessment and first two focused surveys, only areas within the project boundary were accessible. The survey area was expanded to include the majority of the 100-foot buffer to the north and east (i.e., adjacent portions of the County of San Diego's Furby–North Preserve) on March 3, 2017, when right of entry was granted for that parcel.

# **QCB Biology**

QCB, a member the brush-footed butterfly family (Nymphalidae), was federally listed as endangered in January 1997 (USFWS 1997). It is one of 12 subspecies of the *Euphydryas editha* checkerspot and was formerly known as *E. e. wrightii*.

Historically, QCB ranged from Los Angeles and western San Bernardino counties; south through Orange, western Riverside, and San Diego counties; and into northern Baja California, Mexico. As of 2010, QCB were known to occur in portions of southwestern Riverside County, southern San Diego County, and northern Baja California (Faulkner and Klein 2010). Both the larval and adult stages have specific habitat requirements, and habitat loss and degradation are considered the cause of the dramatic decline in the




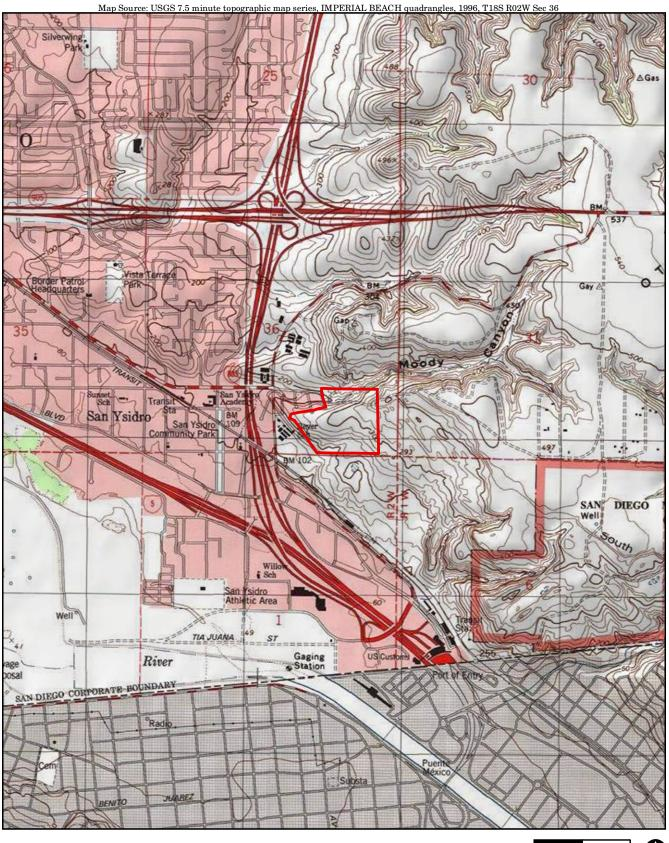
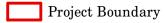


FIGURE 1 Regional Location



2,000 Feet 0



RECON M:\JOBS5\8359\common\_gis\fig2\_NCS.mxd 6/23/2017 sab

Man

Source

USGS

minute topographic map series.

FIGURE 2 Project Location on USGS Map



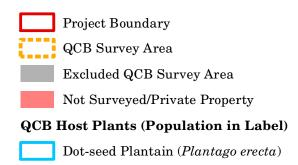




FIGURE 3 Habitat Assessment and Survey Area Ms. Stacey Love Page 5 July 17, 2017

species. These habitats have been impacted due to development, invasive non-native vegetation, overgrazing, poorly planned fire management practices, extreme adverse weather, over-collection by butterfly collectors, and off-road vehicles (USFWS 1997).

The QCB's distribution is defined primarily by that of its primary larval host plant, dot-seed plantain (Plantago erecta). Female QCBs have also been observed depositing eggs on woolly plantain (Plantago patagonica), white snapdragon (Antirrhinum coulterianum), thread-leaved bird's-beak (Cordylanthus rigidus), purple owl's clover (Castilleja exserta), and Chinese houses (Collinsia sp.) (USFWS 2014; Faulkner and Klein 2010). Adults use a variety of low-growing annuals that bloom during the QCB flight period as nectar sources, including goldfields (Lasthenia spp.), popcornflower (Cryptantha and Plagiobothrys spp.), gilia (Gilia spp.), ground-pink (Linanthus dianthiflorus), chia (Salvia columbariae), wild onion (Allium spp.), lomatium (Lomatium spp.), goldenstar (Bloomeria and Muilla spp.), and varrow (Achillea millefolium) (USFWS 2002; Faulkner and Klein 2010). Some native perennials, including California buckwheat (Eriogonum fasciculatum), sugar bush (Rhus ovata), and skunk bush (Rhus aromatica), are also utilized (Faulkner and Klein 2010). QCB will use a variety of sparsely vegetated habitats, including open coastal sage scrub and chaparral, vernal pool complexes, oak woodland, and desert pinyon-juniper woodland. Densely vegetated areas and extensive open grasslands are not known to support QCB (Mattoni et al. 1997). Quino checkerspot butterfly exhibits a preference for low-growing vegetation interspersed with barren spots, as its thermodynamic needs require it to avoid shaded areas and flight below the canopy level (Osborne and Redak 2000; USFWS 2002).

Typically, there is one adult generation of QCB per year, with a four- to six-week flight period beginning between mid-February and early March and continuing through May (Faulkner and Klein 2010), although the timing of the flight period can vary considerably from year to year depending on rainfall and temperature patterns. Adult life span averages 10 to 14 days, and emergence is staggered (USFWS 2002). The full life cycle of a QCB includes egg, larva, pupa, and adult – with larval stages divided into five to seven instars. Adult QCBs spend their time searching for mates, feeding on nectar, defending territories, basking in the sun, and in the case of females, searching for sites to deposit eggs (USFWS 2002).

# Methods

# Site Assessment Methods

RECON biologist Brenna Ogg conducted a site assessment within the project boundary on February 9, 2017, to identify suitable QCB survey areas, as defined in the USFWS survey guidelines and the recovery plan (USFWS 2014 and 2003, respectively). Ms. Ogg is authorized to conduct presence/absence QCB surveys under USFWS 10(a)(1)(A) permit TE 134338-3. Suitable QCB survey areas and populations of larval host plants were mapped in the field, using either a sub-meter accuracy global positioning system unit or by hand on a one-inch-equals-200-feet color aerial photograph of the site flown in July 2016.

At the time of the site assessment, right of entry had not been granted for any of the off-site properties within the 100-foot survey buffer. Habitat suitability of these off-site properties was assessed from the edge of the project boundary where visual line-of-sight was possible and by interpretation of aerial photography where it was not (i.e., the top and east-facing portions of hills to the east of the project site).

Right of entry was granted to the County's Furby–North Preserve parcel (APN 639-070-74) on March 3, 2017, allowing for direct access to the majority of the 100-foot buffer to the north and east. During the first subsequent focused survey (i.e., on March 9, 2017), the habitat suitability determinations made during the initial site assessment were confirmed for all areas within this portion of the off-site survey buffer.

# Presence/Absence Survey Methods

Presence/absence adult flight season surveys for QCB were conducted in accordance the Quino Checkerspot Butterfly Survey Guidelines (USFWS 2014) by RECON biologists Brian Parker and Alex Fromer under Ms. Stacey Love Page 6 July 17, 2017

USFWS 10(a)(1)(A) permit TE 797665 and Diana Saucedo under USFWS 10(a)(1)(A) permit TE 221287-1. Weekly surveys were conducted starting the third week of February 2017. As no QCBs were observed, surveys continued weekly until the end of the season, which is defined as the second Saturday in May (Table 1).

201	7 QCB Surve	ey Dates, Pers		ns, and Acres Surveyed p	
			Beginning Time and	Ending Time and	Acres/
Date	Survey	Personnel	Conditions	Conditions	Hour
02/9/17	SA	BAO	11:15 А.М.	4:10 р.м.	n/a
02/21/17	QCB #1	BDP	9:00 a.m.; 64° F;	2:15 p.m.; 71° F;	
	-		winds 0-2 mph	winds 4-8 mph	8.3
			0% cloud cover	50% cloud cover	
03/1/17	QCB #2	BDP	9:30 A.M.; 62° F;	2:40 p.m.; 70° F;	
			winds 4-6 mph	winds 6-7 mph	8.4
			0% cloud cover	0% cloud cover	
03/09/17	QCB #3	BDP	9:15 A.M.; 74° F;	2:00 p.m.; 73° F;	
		DGS	winds 0 mph;	winds 8-10 mph;	5.1
			5% cloud cover	0% cloud cover	
03/14/17	QCB #4	BDP	9:30 a.m.; 73° F;	3:00 p.m.; 76° F;	
			winds 1–3 mph;	winds 8-10 mph;	8.8
			25% cloud cover	10% cloud cover	
03/21/17	QCB #5	BDP	9:25 A.M.; 62° F;	1:00 p.m.; 72° F;	
		DGS	winds 3-5 mph;	winds 4-6 mph;	6.9
			5% cloud cover	15% cloud cover	
03/28/17	QCB #6	DGS	10:00 A.M.; 68° F;	2:00 p.m.; 74° F;	
		APF	winds 0-1 mph;	winds 4-6 mph;	6.1
			0% cloud cover	0% cloud cover	
04/04/17	QCB #7	DGS	10:00 A.M.; 65° F;	1:40 p.m.; 68° F;	
		APF	winds 1-3 mph;	winds 4-6 mph;	6.6
			0% cloud cover	00% cloud cover	
04/11/17	QCB #8	BDP	9:50 A.M.; 63° F;	1:55 p.m.; 72° F;	
		DGS	winds 0-1 mph;	winds 4-7 mph;	6.0
			0% cloud cover	0% cloud cover	
04/18/15	QCB #9	BDP	9:25 A.M.; 73° F;	2:45 p.m.; 77° F;	
			winds 5-7 mph;	winds 4-8 mph;	9.1
		DDD	50% cloud cover	5% cloud cover	
04/24/15	QCB #10	BDP	10:00 A.M.; 71° F;	1:25 p.m.; 73° F;	
		DGS	winds 3-6 mph;	winds 5-70 mph;	7.1
o <b>F</b> /1 /2 <b>F</b>	0.000 //11	DDD	75% cloud cover	60% cloud cover	
05/1/17	QCB #11	BDP	9:00 A.M.; 72° F;	12:25 P.M.; 78° F;	
			winds 5-7 mph;	winds 6-8 mph;	
		DCC	0% cloud cover	0% cloud cover	7.7
		DGS	9:30 A.M.; 74° F;	12:25 P.M.; 78° F;	
			winds 5-7 mph;	winds 6-8 mph;	
05/11/17	OCD #19	PDD	0% cloud cover	0% cloud cover	
05/11/17	QCB #12	BDP	8:40 A.M.; 64° F;	12:00 P.M.; 73° F;	
			winds 0-2 mph;	winds 8-12 mph;	
		DCS	25% cloud cover	35% cloud cover	7.7
		DGS	9:00 A.M.; 63° F;	12:00 P.M.; 73° F;	
			winds 0-1 mph;	winds 8-12 mph;	
$QA = Q_{i+1}$	Aggggggggggggt	$CB = O_{1}$	10% cloud cover	35% cloud cover	
5A – Site I	assessment; G	иор – Quino ch	eckerspot butterfly		

Ms. Stacey Love Page 7 July 17, 2017

At the start of the survey period, right of entry had not been provided for any off-site properties. On March 3, 2017 (prior to Survey 3), right of entry was provided for the County of San Diego's Furby–North Preserve parcel; however, right of entry was not granted for any other adjacent parcels, which are all private property. Thus, for Surveys 1 and 2, the survey area consisted of 43.5 acres of suitable QCB habitat within the 44-acre project site, and thereafter, the survey area increased to 48.6 acres of suitable habitat within the project site and surrounding 100-foot buffer to the north and east. All potentially suitable QCB habitat was surveyed while walking at a slow pace, and all butterfly species and blooming plant species were noted during each visit. Field notes are provided in Attachment 1.

# Results

# Site Assessment

Within the QCB survey area, elevations range from 120 feet above mean sea level in a drainage in the northwestern portion of the survey area to 396 feet above mean sea level on a hill in the eastern portion of the survey area. The northern and eastern portions of the survey area are characterized by two large hills, separated by Moody Canyon, which runs east-west through the northern portion of the survey area. The steep north-, south-, and west-facing slopes associated with these hills transition in the south and west into multiple terraces, with a steep manufactured slope along the western edge. A large portion of the vegetation within the survey area has been subjected to recent and historic disturbance and unauthorized activity (e.g., off-highway vehicle use, pedestrian traffic, transient camps).

Vegetation communities/land cover types (following Holland 1986 as updated by Oberbauer et al. [2008] and City of San Diego [2012]) within the survey area include Diegan coastal sage scrub (including disturbed), maritime succulent scrub (including disturbed), disturbed land, and urban/developed land. The total area of suitable QCB habitat within the survey area, including habitat within the off-site Furby–North Preserve, is approximately 48.6 acres (see Figure 3); this includes all Diegan coastal sage scrub, the majority of the maritime succulent scrub, and disturbed land on-site. Areas excluded from the QCB survey include a dense patch of cactus-dominated maritime succulent scrub on a south-facing slope in the northern portion of the site, a closed-canopy patch of mule fat scrub in the northwestern portion of the site, and all urban/developed areas. Vegetation communities included in the survey area are described in detail below.

Diegan coastal sage scrub is present in the western portion of the survey area and in a small portion of Moody Canyon in the northern portion of the survey area. In the western stands, the Diegan coastal sage scrub comprises a mix of California buckwheat, California sagebrush (*Artemisia californica*), broom baccharis (*Baccharis sarothroides*), and laurel sumac (*Malosma laurina*). Vegetation cover is generally above 70 percent, and typical shrub height is between two and four feet with the occasional taller laurel sumac and broom baccharis. The Diegan coastal sage scrub that occurs along Moody Canyon in the northern portion of the survey area is taller, denser, and dominated by lemonade berry (*Rhus integrifolia*).

Disturbed Diegan coastal sage scrub occurs along the manufactured slope at the edge of the project boundary, in a swale at the northwestern edge of the project boundary, and in other scattered areas that show sign of previous human-caused soil disturbance and ongoing disturbance from unauthorized pedestrian activity and dumping. The species composition is similar to the undisturbed stands of Diegan coastal sage scrub. However, the overall vegetation density and height are lower, and there is a greater occurrence of non-native plant species including acacia (*Acacia* sp.), saltcedar (*Tamarix ramosissima*), tree tobacco (*Nicotiana glauca*), castor bean (*Ricinus communis*), and non-native grasses.

Maritime succulent scrub is the dominant vegetation community within the survey area. In the northwestern portion of the survey area, the maritime succulent scrub is dominated by coast cholla (*Cylindropuntia prolifera*) with waterjacket (*Lycium andersonii*), California box-thorn (*L. californicum*), cliff spurge (*Euphorbia misera*), and jojoba (*Simmondsia chinensis*) occurring as common species. The combined vegetative cover of cactus and shrub species is at or above 75 percent, and typical shrub height is between two and four feet. Throughout the remainder of the maritime succulent scrub in the survey area, the coast

Ms. Stacey Love Page 8 July 17, 2017

cholla occurs in scattered patches; common shrub species include San Diego bur-sage (*Ambrosia chenopodiifolia*), jojoba, cliff spurge, coast prickly pear (*Opuntia littoralis*), California buckwheat, San Diego viguiera (*Bahiopsis laciniata*), California sagebrush, and fish-hook cactus (*Mammillaria dioica*).

Similar to the disturbed Diegan coastal sage scrub, the disturbed maritime succulent scrub occurs in areas that have been subjected to human-caused disturbance and non-native plant species invasion. The species composition is similar to the undisturbed stands of maritime succulent scrub. However, the overall vegetation density and height are lower, and there is a greater occurrence of non-native plant species including acacia, fountain grass (*Pennisetum setaceum*), garland daisy (*Glebionis coronaria*), and non-native grasses.

Disturbed land consists of a complex of dirt roads and unauthorized off-road vehicle trails traversing the site, as well as a series of open areas characterized by exotic vegetation. The vegetated portions of disturbed land are dominated primarily by garland daisy and Russian thistle (*Salsola tragus*), with scattered non-native grasses. A large saltcedar is present in a terminal depression at the west end of Moody Canyon in the western portion of the site.

## Presence/Absence Surveys

One larval host plant species, dot-seed plantain, was observed in patches ranging in size from approximately 50 to over 1,000 individuals throughout the survey area (see Figure 3). Most of these patches were located within maritime succulent scrub on the hills in the central and eastern portion of the survey area; however, three small patches were found in disturbed Diegan coastal sage scrub in the western portion of the survey area. Generally, the dot-seed plantain was found in openings in scrub habitats, in areas with moderate native wildflower cover. Despite the many signs of disturbance, the survey area supports a substantial number of potential nectar sources, including known nectar sources such as *Allium*, *Amsinckia*, *Cryptantha*, *Dichelostemma*, *Eriogonum*, *Lasthenia*, *Linanthus*, and *Plagiobothrys* species. A list of flowering plants observed during the protocol surveys is presented in Table 2.

Table 2Flowering Plants within the Survey Area				
Scientific Name	Common Name			
Acmispon strigosus	bishop's lotus			
Allium haematochiton	red-skin onion			
Ambrosia chenopodiifolia	San Diego bur-sage			
Amsinckia menziesii	rancher's fiddleneck			
Bahiopsis laciniata	San Diego viguiera			
Brassica nigra	black mustard			
Camissoniopsis bistorta	California sun cup			
Cryptantha sp.	cryptantha			
Daucus pusillus	rattlesnake weed			
Deinandra conjugens	Otay tarplant			
Deinandra fasciculate	fascicled tarweed			
Delphinium parryi	blue larkspur			
Dichelostemma capitatum	blue dicks			
Encelia californica	California encelia			
Erodium cicutarium	red-stem filaree			
Eriogonum fasciculatum	California buckwheat			
Eriophyllum confertiflorum var. confertiflorum	long-stem golden-yarrow			
Glebionis coronaria	garland daisy			
Hirschfeldia incana	short-pod mustard			
Lasthenia gracilis	common goldfields			
Linanthus dianthiflorus	farinose ground pink			

Table 2				
Flowering Plants within the Survey Area				
Scientific Name	Common Name			
Logfia gallica	daggerleaf cottonrose			
Lupinus truncatus	collar lupine			
Mammillaria dioica	fish-hook cactus			
Medicago polymorpha	California burclover			
Melilotus sp.	sweet clover			
Mesembryanthemum crystallinum	crystalline iceplant			
Nemophila menziesii	Menzies' baby blue-eyes			
Nuttallanthus texanus	blue toadflax			
Oncosiphon piluliferum	stinknet			
Oxalis sp.	oxalis			
Papaver heterophyllum	wind poppy			
Pectocarya sp.	pectocarya			
Peritoma arborea	bladderpod			
Phacelia cicutaria	caterpillar phacelia			
Phacelia grandiflora	giant-flowered phacelia			
Plantago erecta	dot-seed plantain			
Plagiobothrys sp.	popcornflower			
Pseudognaphalium biolettii	bicolor cudweed			
Sonchus asper	prickly sow thistle			
Verbena menthifolia	mint-leaf vervain			

A total of 1,360 butterfly observations, representing a minimum of 27 butterfly species, were recorded during the 2017 presence/absence surveys; however, QCB was not detected (Table 3). Habitat within the survey area was generally suitable for QCB despite the high level of human-caused disturbance in some areas. The most common species observed was cabbage white (*Pieris rapae*), which generally increased in numbers throughout the survey period. Pacific Sara orangetip (*Anthocharis sara sara*) was also very abundant in the survey area, and showed a peak population in Weeks 7 and 8. Other common butterflies included funereal duskywing (*Erynnis funeralis*), which was present in moderate numbers throughout the survey period, western tailed blue (*Everes amyntula*), which was most common in the middle portion of the survey period, and western pygmy blue (*Brephidium exile*), which peaked in Weeks 8 and 9.

If you have any questions, please feel free to contact me at bparker@reconenvironmental.com or at 619.308.9333 extension 109.

Sincerely,

Brian Parker Biologist/Associate Project Manager

BDP:eab

cc: Darren Genova, City of San Diego Gretchen Eichar, City of San Diego Justin Garcia, California Department of Fish and Wildlife

		Tabl				•							
	Butterflies Observ	ed wi	ithin t	he Su	rvey .			NT 1					
							T	Numb	1		10		10
Scientific Name	Common Name	1	2	3	4	5	6	7	8	9	10	11	12
N/A	unidentified white	1		1	3	2	6	12					8
N/A	unidentified blue							8					
Anthocharis cethura	desert orangetip						5	15	3				
Anthocharis sara sara	Pacific Sara orangetip		3	8	4	11	34	37	37	33	23	7	1
Apodemia mormo virgulti	Behr's metalmark			1		5	8	7	18	9	7	3	4
Brephidium exile	western pygmy blue			7	5	8	8	2	13	12	9	25	16
Callophrys augustinus	brown elfin					2							
Chlosyne gabbii	Gabb's checkerspot							1					
Coenonympha california california	common California ringlet		1										
Colias eurytheme	orange sulphur											10	6
Colias sp.	unidentified sulphur										2	3	3
Danaus plexippus	monarch					1							
Erynnis funeralis	funereal duskywing			12	5	21	18	9	12	7	9	6	16
Everes amyntula	western tailed-blue								27	24	22	20	19
Glaucopsyche lygdamus australis	southern blue	1				4	7	22		4			
Hylephila phyleus muertovalle	fiery skipper												1
Icaricia acmon	Acmon blue	1	4				1			2	13	5	1
Junonia coenia grisea	common buckeye								1	2		1	1
Leptotes marina	marine blue								1	3	8	4	
Limenitis lorguini	Lorquin's admiral					1							
Nymphalis antiopa	mourning cloak		1									2	4
Papilio eurymedon	pale swallowtail												5
Papilio zelicaon	anise swallowtail	1		2	1	1		2	3	3	3	10	21
Pieris rapae	cabbage white			1	4	12	20	37	31	32	35	98	97
Pontia sisymbrii	spring white								7	3	2	2	47
Pyrgus communis	checkered skipper								-			1	4
Strymon melinus	gray hairstreak			1		2	1		2		5	5	
Vanessa sp.	unidentified lady			-			3						2
Vanessa annabella	west coast lady			4	3	5	1	1	2	3	5	3	4
Vanessa atalanta rubria	red admiral			-		Ŭ	2	-	-		<u> </u>	3	9
Vanessa ardui	painted lady		2	10	3	4	8	2			1		
	TOTAL	4	11	47	28	79	121	155	157	137	144	208	269

Ms. Stacey Love Page 11 July 17, 2017

# Certification

I certify that the information in this survey report and attached exhibits fully and accurately represent my work.

Date: July 17, 2017

Signed:

Brian Parker, Biologist/Associate Project Manager USFWS Permit #TE 797665 Report Author and Surveyor

Other Surveyors:

h Tu

Signed:

Alexander Fromer, Biologist USFWS Permit #TE 797665

Signed:

Diana Saucedo, Biologist USFWS Permit #TE 221287-1

Brenna

Signed:

Brenna Ogg, Senior Biologist USFWS Permit #TE 134338-3

Ms. Stacey Love Page 12 July 17, 2017

### **References Cited**

#### Faulkner, David K. and Michael W. Klein

2010 Sensitive Butterflies of San Diego County, California. A Workshop Focusing on Nine Local Species.

#### Holland, R. F.

- 1986 Preliminary Descriptions of the Terrestrial Natural Communities of California. Nongame-Heritage Program, California Department of Fish and Game. October.
- Mattoni, R., G. F. Pratt, T. R. Longcore, J. F. Emmel, and J. N. George
  - 1997 The Endangered Quino Checkerspot Butterfly, *Euphydryas editha quino* (Lepidoptera: Nymphalidae). *Journal of Research on the Lepidoptera* 34: 99-118.

#### Oberbauer, T.

- 2008 Terrestrial Vegetation Communities in San Diego County Based on Holland's Descriptions. San Diego Association of Governments, San Diego. March.
- Osborne, K. H., and R. A. Redak
  - 2000 Microhabitat Conditions Associated with the Distribution of Post-Diapause Larvae of *Euphydryas* editha quino (Behr) (Lepidoptera: Nymphalidae). Annals of the Entomological Society of America 93:110-114.

#### San Diego, City of

2012 San Diego Municipal Code. Land Development Manual. Biology Guidelines. Adopted September 28, 1999. Amended April.

#### U.S. Fish and Wildlife Service (USFWS)

- 1997 Endangered and Threatened Wildlife and Plants; Determination of Endangered Status for the Laguna Mountains Skipper and Quino Checkerspot Butterfly. *Federal Register* 62(11):2313-2322, January 16.
- 2002 Endangered and Threatened Wildlife and Plants; Designation of Critical Habitat for the Quino Checkerspot Butterfly (*Euphydryas editha quino*); Final Rule. *Federal Register* 67(72):18355-18395, April 15.
- 2003 Recovery Plan for the Quino Checkerspot Butterfly (Euphydryas editha quino). Portland, Oregon.
- 2014 Quino Checkerspot Butterfly Survey Guidelines. December 15.

U.S. Geological Survey (USGS)

<sup>1996</sup> Imperial Beach Quadrangle 7.5-Minute Topographic Map.

# **ATTACHMENT 1**

Date 2/2//7Time\_ 0960/14/15 Weather 64 Location 8359 71 QCB#/ 0% 50% 4.8 5.0 angsenth Mal Par Dicapo Picklowed Sch BAR BRA Nig Der FAS Cen me Anise Jujeba Sonchus Bace Some Sisy more Acmon UNK Ero Cico Gracon Southan Blue Arter Lepidium Logy kepter PLAEREO Cyl pro CHLORGalm Cucamp non my cry Fer Log Gal Atriples Mallan Crypta Misery Jade Plant Cla Per Medicage ERS BOT NAS -Ope lit ERI FIS (stand .) (nother Aque forn .KZ Ams men Astrocales Poor ERIO CENF \$ Browns Nicgla tember -Bch lac 1612 206. Salta tenniseten TAM PAR Rulon ET Foe Vul Mammaler elwin. Ene CAL = Cam issoniops is FERVIR An me Hor Inc. Pecto cango ROAD CAPI the Rain .

Ho the Weather 0930 Date 3 117 Time Location beyen Park QCB \$2 6-7 4-6 0/0 Notes Son Asp " Atriplex Butterflus Shen OT DIC CAP. Mes 12 Chrysjenth JON OLE Bra Nig SASTRA Acmon : HIRINC UPA COO LINDIA " Cylopu (An Ams Mor Chiller Mourn Clock " VOJOBA LepNit Epo CK Plago . Brylet CON ME LA PER-Lac Ser ENelipe RICCOM SCHBAR. CHIA Frever ARTCAN BASA Areinepsis BMP March Avena BAHLAC Medicage O'XALIS" Motorcycle + SUV RW INT LogbAr BacSAR Rasel Astragelio ERITAS NICELA Fer Vir MamDR bendegraf h Agar sp. Fancio Derfas Carm 1550 uspen Contra Was fol FCMRUT

P

Date 3/9/17 Time Weather \_\_\_\_\_\_ Location Bayer femb 048 \$3 0915 1400 74 730 5% a Oloce Plants Owph 8-10mgh BaNg 12:03=2780 mes 1 Ungsont Die CAR : Sch for promad CABBW " Cyl Cel Hirline Ams MEN" Son ASP PL L' BAH LAZ Mar Vul Rowint Thes cm Rygm Bt? Plague . Der for bac gal the cro Pse (Light) Wht " WCL " Mison For VUI Jelota Astronaho Cen nel FDW :: Avera. bac sar Behr MM Atryles Ric Com Anise SI" Bro Pir. Mam Do And Cal Cam BLON 69515 Dis cu Phaelie (or (sr) Nichca Crypt " Liphis Log GAL EALPAS, Solanum (bish) Sal ka Leparts met Ind Marma Lamarika Horpson Clayfor OXA Res. C EROBOT CERCOD Filed San de Rite in the Rain

8359 QCB=#3 1215 79 4-6 200 73 7-10 RGMY BLUE FUN DISKY MING SHRA ORANZETIP WEST COAST LAPY GRAYHAIRSTREAK PAINTED LADY ATVISE SMALLOWTAL		109/17 P GS GS GS GS GS GS GS GS GS GS	3 03/09/17 SM CSS -SS -threadorer SB -threads human foot mathic, ensin trash. - New PT M GR
SPIHNX MOTH II	WILDLIFE IN GRRO CAGNI+		

1500 Weather 0930 Location Berger 76 73 2-19 1-3 Notes No% 750/1 Amsine bie " Plagio 4 Cry Chaenactio SARA : SALCO White :. Dic CAP . FUN DW 1; Lin Dr. Pha Cic CABBW :: Pygny BI: Plantage Camesomopsis LUPINUS SKIMM ERIFAS PL :-ANISE " Rite in the Rain

Date 3 2 Time Weather 0725 13 05 Location Seyer HJ 62° 5761 10-15 Plents Butte Gle COF Sel fra Lou Rygmy :- Unid W: Lolium Jojoba. pres 1 SARA OF 1: mesory Jucket bac sol Southan B. Lup sue Bautor Banig CABBW : Behri: Cyl cal Cennel FON DW ET BMP Schbar WCL " Fre vul 1/2 580 Nicgh Pse cal Bro dia Log gal Jal yo Eri Jas Pra (tou?) Emm Rn Rumex Renset Bra (tou?) Boosson Opy Lit 150 Men Rucon Mehlots Astragales Lamarchie Liverwat Sel Cen Layoul Articles Delispic Plays Mir ar Acomyla Sch Mol Minory Alaere Lup (long) Atriplex Rhoint CRY lor Ans Men . Son de lectocarju telmth, Phacis Manneton Cor Fil Cracon Aorden De for Son ASP Cheeper Mallar MAMDio DICCAP Shipul Acao LepNIT Avena Buh la- par Pus CaMISS\_ Rite in the Rain

8359 QCB 5: BEYER BLVD 03/21/17	03/21/17 QCB5:8359
9:25 62°F 6-1 50/0 CC B:05 72°F 4-6,89 10-1570 CC	host piants nectar plants
monarin	Piaere (FB) Annsi int (FB) prev. distance in Bras. nig. FB
pehrsmetalmank II Sava orangetip ###1 pignmy blue ##	Driffer Chyptantina FB NNG NN-Forbs Piagoo FB DESS habitat Ero cic FB
Cabbage unite ###### WC Lary NI	Nemophila FB Phac FB
Funerial Linsky wing THT HIT III Anise swallowtail I Longuints admiral. I	Mellind FB Alli hema FB (F3) X Las cal (SB)/44 dia
painted lady IIII brownelfin II grey hawstreak II	Lucehrybip (SB) CSS habitat
Gouthern blue III	Emme pendivarp. (SB) Crypto chists w Craccon Cryp. Sp. Scapplant Explore
Northeast side 10:45 6697 0-low BF activity 0-1 mpn 670a	Bahippsis lac (SB) Papa hete (FB)
South west side 12:00 150F 4mpn, 6mpn gust 0-low BF act.	Incidential milal, fe (sensitive) CAUK CAUK CAAN CAAN Guaploic (FB)

PROJECT NAME (JN XXXX) QCB Focused Surveys YEAR Date: 3/23/17 Grid/Map #: \_\_\_\_\_\_ Survey Week #: \_\_\_\_\_

Starting conditions: 7	Time:	10:10	Temp (oF): _	65	Cloud Cover:	0%	Wind Speed: _	0-1 n PH
Ending Conditions:	Time: _	2:00	Temp (oF):	74	Cloud Cover:	~`.	Wind Speed:	4-6-16-08

Butterflies Observed	# Obs (general tally)	Host & Potential Nectar Plants	Phenology*
SARA'S O.T.	HTILHTI	Plantago erecta (Observed: 6/N)	FB
LADY SP.	(1)	Castilleja exserta (Observed: Y / N)	
PYGNY BLUE	uu-	Plantago patag. (Observed: Y / N)	
BEHRY MM	11	Antirrhinum coult. (Observed: Y / N)	
WHITE JP.	HATI	Cordylanthus rig. (Observed: Y / N)	
DUSKY SP.	Ĩ.v.	Collinsia heter. (Observed: Y / N)	
S. BLYE	UHT .	Lasthenia gracilis (Observed: Y / N)	
W.C. BADY	(	Layia sp. (Observed: Y / N)	
ANZSE ST.	1	Cryptantha sp. (Observed: (?)/ N)	FB
PAINTED MOY	(	Allium sp. (Observed: 🕅 N)	PB
		Linanthus dianth. (Observed: Ø/ N)	FB
		PSEUDOGNA	FB
		LOT 500	÷\$
		FILAGO	FØ
		ERI FAT	573
		LUPINE	<del>F</del> B
		CRYSANTHEMYM	FB
		BAHIOPSIS	FB
		DICHELOSTEMA	FB
		AMJINICIA	FB
		NUT TEX	FF
		ALLENC CAL	FN
	1		
L	l	(DD) deep	L

\*Notes regarding if vegetative (V), starting to bloom (SB), full bloom (FB), fruits and flowers (FF), post-bloom (PB), dessicated (D)

General Notes (include any details on QCB observed and photographs taken as appropriate):

prove de la costat	359 405#6	BEYER 032817,
10:00 her 01 10 032817		DGS/APF
10.00 00 F OTMON OFOCC	nost plant	necta plant
10:00 68°F O-Imph 0% occ 14:00 74°F 4-6, 98 070 CC		A A A A A A A A A A A A A A A A A A A
	Pla ere (7B)	annisanthanum sp.
Safety quart 11:45-12:15 onsite in habita	almost drying up.	
	GPS may and O NUM	Madi pali
Cabbage white HETTHETT	comer of site	Evacie
readmiral 1	Crypto crusts pres	
Sara orangetio the tit tit u	Cras con	Actic
santalaay Htt 11	openizatches in Var	Acmo a lab
pigmy blue III	Shrubs W/ NING SPAN	
behris metal mark titt 1	DUMP BY INNU SPETY	
fanonal Juskywing till till till	Pla ere genescenta	Banillac Inc. cal-
descritoranactio Htt	19 ere senschief	avy pich capi
Southern Litre 11	Coart re of site	
	7 N-Frangslope	N-facing Hillside
	habitat	4in diam (PB)
	EMCE MSS	Las cal (FB)
Storkes and share a start of the store of th		Crypto crusts in CSS
1 0 4 9 ( se the second s	PCSS	Chaccon open
		Dichonp sparke
CALLER SECTOR CONTRACTOR CONTRACTOR	Have pr m mapped	Leofia Plaere
	Acar Place bop.	AMSK.
A AD	near encampment	

PROJECT NAME (JN XXXX) QCB Focused Surveys YEAR

 Name: ALEX FROMER
 BEJER FARL

 Date: 4/4/17
 Grid/Map #: \_\_\_\_\_\_\_

Starting conditions: Time: 10:15	_Temp (oF): <u>65</u>	Cloud Cover: <5 ¿	Wind Speed: <del>I _ 3</del>
Ending Conditions: Time: 1332	_Temp (oF): <u>6                                   </u>	_ Cloud Cover: <u> </u>	Wind Speed: <u>3 - 5 -</u>

Butterflies Observed	# Obs (general tally)	Host & Potential Nectar Plants	Phenology*
CAB. WHITE	111	Plantago erecta (Observed: $\mathcal{Q}$ / N)	FF
SARA'S OT.	UHT HIT HIT	Castilleja exserta (Observed: Y / N)	
BLUE SP.	HTTI	Plantago patag. (Observed: Y / N)	
WHITE SP.	UTI UTI	Antirrhinum coult. (Observed: Y / N)	
W.C. LADY	5	Cordylanthus rig. (Observed: Y / N)	
BEAR'S M.M.	111	Collinsia heter. (Observed: Y / N)	
PYGMY BLUE	UH1	Lasthenia gracilis (Observed: (?)/ N)	FB
DES. OT	11	Layia sp. (Observed: Y / N)	
SOUTH BLUE	1)([	Cryptantha sp. (Observed (Y) N)	FB
DUSKY SP.	î	Allium sp. (Observed: 1/ N)	FF
		Linanthus dianth. (Observed (Y)/ N)	FB
		BAHZOPSIS	Fß
		BLUE DICKES	FB
		AMSENICIA	FB
	L 18		

\*Notes regarding if vegetative (V), starting to bloom (SB), full bloom (FB), fruits and flowers (FF), post-bloom (PB), dessicated (D)

General Notes (include any details on QCB observed and photographs taken as appropriate):

040417 GLBH 7, BEYERBLUD DUS, APF	SASA CAN # NA DAS BAD
TRICIN	Host plant Flowering Mectansp.
10:00 65°F 1-3mpn 0 70 cc	
13:40 68°F 4-6mph 0% cc	Platere - Flowenna Chrysomhemum FB
Do ere (FB) Shrusen hamen sp.	and fruiting - Medi poly PB
amore since in the Participant	Some senescent. Acmo a lab PB
BUTTERFLIES AND MATH & BORNAND 210	Same near anaph cal 53
COMENCE ATEN FLORING MAN	encomponent - Balhi laci FB
Sava ovarigetip 111 till till till till	West side pape Dich capi FB
Funenal duskyming Hill 11	Brang BB
Cabbage white	Satherin pop also pha gra. HB
Southern blue the the the the	-Fruiting & Flowering . Finc call FB
Pigmy blue II	Almost abscured by forus. FB
Behrismetalmark IIII	Lepidium avoto Sam: SB
Amseswallowtain 11	Crust + Cradona. In dia +B
Desort granget ip tilletty 11	Deinandra sp. now regelative Northern Dop:
Gabbischrikers pot 1	floring a frating
painted lary and 11 and and	Eastern pep: new pept? mapped and and
1998 Marte Consta 191 CSS	Sun flowering (510 pl.) Senescent in
1255 - Gideron Open	old road-
Deligner Sparce	
Sphinx moth titt	Note: Lupines Setting seed.
Lind Places bog. AMSN:	Southern Pacific rathlesmarke.
Mean curcal provent	Punkte BUOW GLED
	CAGN(D) CAME (V) - NOMO(O, BAD 4(5/17)
	Visual on Person (07) anno ed in person
	- /

Date 4/11/17 Time 0950 1335 Weather Location 5359 Beyer 3 63 5% Notes 6-1 Salfol Corongino Procepte Stinkine Ercic Rygm B Behr De Astroyales nel ind Sottlem B B ; WB Cabbage M A :.. Pse len Buckeye (5) Acm6k Dat wri Gray HS Spr Whitag L: ERI FAS HIFINC Marine B. WCL ; Branka SARA X .. Cen nel Cam issoring ANISE : DIC CAP Phalic SAH GK Ams men WP Hir Lup ?\* Cry starth Calandon -Son ASP Acn StR

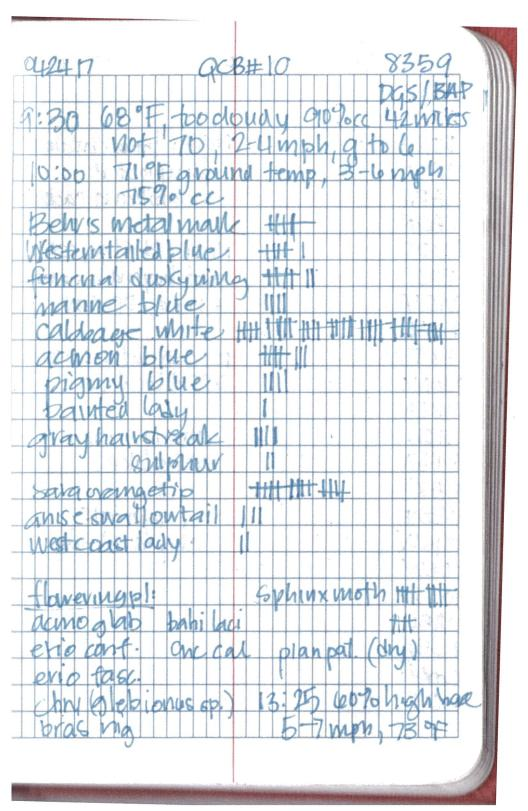
Rito in the Rain

NU127 MUDDIT	QUATE
CHIIT BEYER BLVD EYGEN	
the second	Flowering plants Nectar plante
09:50 63°F 0% oc 0-1mph	
09:50 63°F 0% cc 0-1mph 13:35 72°F 0% cc 4-7 mph	Chryson Thoman FB/PB Lasth cal FB
MEME AND BROK WING AND	
MALEN SILLING CONTRACT AND AND A STATE	Meder Pozy PB Lindia FB
BUTTERFLIES	Astraghus PB
	anapteolu PB
Calabra a state the week ut	Acrive grade FB/PB
Cabbage white till till fill 11	Evio Fase SB
ABBAMILATIONALIA MAN	Bahilaci FB
Pistoly b(ue ++++ 1)	Amsu inter FB
Antse swallowtail 1	Lub FB
Behrs metalmane 1111	Dich cap FB SMCM
Gara orangetip ++++++++++	Sani FB
Functial dukkyining TIT HH-11	Crypton Thasp. FB, Bloomeria clevelandii
functial duckyining TITT HH- II Wanter And And And Willittet Western tailed	Cryptorna marsp. 1 pz. O too merra creveramana
marine blue till blue	
Gray hairstreak 1	
Descr orangetip III	Food plant
Spring white III	
	Plaere FF (North facing slope only)
	Secenescent in voad
MOTH	308
	NOTE: Noxious weed: Oncosuption
Capping moth -III-	STINKNET PULULIFERUM

Date 4) 19/17 Time\_ Location beyend 9 Weather 5-7 Notes 1230.770 4.6 20% Glebionius ENCCAL Bra Nig lestone FUNDWES CABBATS DI X 12 . SAL (DL Mr-Lie HA Cic. WTBLE DAT: Cen Mel Pyging B. DS: BROCIC mel IND South B :: Buckeye ? Comusionspis SAEA OF XXXX Aom GLA MARINEB :. ERI Con Behr MMIS Er fis ACMON . Dic Cap Wal :. SPA W 20 Der FAS insptastle BAN LAK Q. Anise Ster Lin Dia . PlaFer Den Pusi Las Cal. Pseudo . Lupin the BLO CRO Rite in the Rain

Date 24/7 Time Weather 000 Location Buyer Park 75% Notes (mpath Paen Con Ben Fr Crypten The Den Fers WTBA 1-MARINE CABB W A Enclas Bra Ny Bah Lac ACMON 1: Behr : FUNDN: ien mel Pygm 1: Geocie Bladdenpood GRAY HS Kem Mic SAR ADI TI Aem Gla Die CAF " Ana Apri Pha Cic SPRW ! Sinkret wer: Kelena Sal Col Ams May

Rito in the Rain



:225 Date 5/1/17 Time\_ 0980 Weather Location Bayer Park GeB# 720 0-0 Notes Del Par Amples ANISE ST WK L FARA FAS Pygmy B 1 : " Glebionis Der Fas V.SKIP " Cen Mel (Acm gk) Marine B : Cable V X X X X X: Camosson 10ps 15 GRAY Its: Den PUS ACMON :: Hirlpe Bah Lac Behr MM: Amb pus SPRW : ERO CIC Mourning Cloak L Bra Nia Sulfur a: Phacic WCL .. Gyptenth ANS& STAND Red Admiral: Verbena Sara OT W ERICON Buckeye Stinknet FUN DW DICCAP Ana Afr Der con sryht Pupe/reddish form Mescry Rita: HaR:

IC				L'OT	IT IT	PAU -	
8350		QLB	411		Dr.		
Quan		que	++-11		DEOLIT :		
0930	74	57	10701	ic.	HAS BAD	blooming spp-	
1230	78	6-8	0700	6			
						En Fas	
						Chrisantheman	
						Live inca	
western	tailed	blue	+++++++++++++++++++++++++++++++++++++++			Branip	
manin	epine		1			Bahi lac	
pigny	blue		-+++-++++			Delp parr	
Cabba grow h	lac taxib	NHE	1111-111-11			Perin cong	Pulled Stuketout
gray V	alvstr	cak			HT-111 .	. Ene cont.	topp of huld above
funenal	Jusky	Mng -	11)1		Y		mean gate only
behvisy			1				hear gate onli- Eastside
Grang	esup		1111-1111				- Herner
noumi	ngcioc	ak	1				
Anise SV	vallowt	all	111				
ved ad	miral						otherspp
							Gouthern pacific vat
1.1.1.1.1.1.1							Western fence liz
							CAGN-W-Slope
							Family coming the
							south side

Date 5 11-17 Time Weather 0840 1200 640 Location 8359 DCB #12 250/6 35% 0-2 g-12mph Notes Glebion's. Dat Wri UNE W AT Buckeye Lady 5ro Cr Air INC FUNDWAT Ery FAS WTBKA ATRIPLOX CABBWX BAL Com 12501 10psix Pygmy BZZ Sehr MM Cen Mel Cal Mae Sulfor: Der Es Red Admirel : ! Ben Lac Capptenthe Phone Cit Lady" Mourn CLR. SPR WS: Anise ST :: WEL Orany Silfer" Rite in the Rain

HA I TO CUTY MINE POT PPAY SUMME HMANIT 8359 LBV#2(2) QCBH12 8359 11May17 Beyertaik 63°F O-Imph/0/0cc 440 mark 35/04. 0900 O-IMPH OPace 63°F 0845 1200 0-1mp1 10 7000 63°F 2990 WSJA No LBVI observed COHA HOFI Spring white the the the the the the the the NOMO 11/1 RTHA patesnallowail the ANHO checkered white 1111 LEGO funerial dusky wing tit SAPH mourning doal 111 BUPH CATO Cava grangetip redacmiral +111+ BEUUR BUSH No host plant Nange Silfer - +++ RSHA prarry plue ### 11 065: MODO plooming: navafordates OCIMA pahilaci Guitar CAGNER phac gran acmon plue Amor west coastlady III GPTO Flery skipper

#### An Employee-Owned Company

December 22, 2016

Ms. Stacey Love Recovery Permits Coordinator Carlsbad Fish and Wildlife Office 2177 Salk Avenue, Suite 250 Carlsbad, CA 92008

#### Reference: Pre-Survey Notification of Wet Season Fairy Shrimp Surveys for the Beyer Park Development Project – **Request for Waiver of 15-day Notification** (RECON Number 8359)

Dear Ms. Love:

This letter is to notify the U.S. Fish and Wildlife Service (USFWS) of our intent to conduct wet season surveys for sensitive vernal pool branchiopods, including San Diego fairy shrimp (*Branchinecta sandiegonensis*) and Riverside fairy shrimp (*Streptocephalus woottonii*). Surveys will be conducted within the proposed Beyer Park Development Project site, located in the communities of San Ysidro and Otay Mesa in the city of San Diego, California (Figures 1 and 2). Survey results will be used to assess potential project impacts and identify appropriate avoidance, minimization, and/or mitigation measures. As multiple substantial (greater than 0.50 inch) rain events have already occurred this season, resulting in ponding within known vernal pool complexes in San Diego County, we are requesting a waiver of the 15-day notification. With your authorization, we propose to conduct the first survey on December 29, 2016.

Although the project site does not include any known vernal pool complexes, during a previous biological survey, two depressions with signs of ponding were observed within the project site. The surveys will focus on these two depressions. However, if other ponded depressions are observed within the project site during the course of the surveys, these depressions may be included. Brenna Ogg (TE-134338-3) will serve as the lead biologist/surveyor. Other surveyors may include Kayo Valenti, Anna Bennett, and Wendy Loeffler (TE-797665-9); Darin Busby (TE-115393-3); Melissa Busby (TE-080779-2); and Erik LaCoste (TE-027736-5). However, personnel conducting these surveys are subject to change based on staff availability. Any changes or adjustments to staff would be reported in the post-survey report. Surveys will be conducted according to the current USFWS Survey Guidelines for the Large Listed Branchiopods (USFWS 2015).

Name of project:	Beyer Park Development Project
Location:	The 44-acre project site is located on undeveloped City of San Diego park land, southeast of the eastern terminus of Beyer Boulevard in the city of San Diego. The project site is found in the southeast quarter of Section 36, Township 18 South, Range 02 West, of the U.S. Geological Survey 7.5-minute topographic map, Imperial Beach quadrangle (see Figure 1; U.S. Geological Survey 1996).
Survey Area/Acreage:	The areas to be surveyed comprise two depressions observed during a biological survey conducted on June 13, 2016 (see Figure 2). The actual survey area will be documented in the post-survey report.
Assessor's Parcel Numbers (APN):	The survey area comprises APNs 63817018, 63817019, and 63807071.

Ms. Stacey Love Page 2 December 22, 2016

A post-survey report detailing the results of this season's survey will be submitted to the USFWS within 90 days of survey completion.

If you have any questions concerning the contents of this pre-survey notification letter, please contact me at (619) 308-9333 x118, or by e-mail at bogg@reconenvironmental.com.

Sincerely,

Brenna for

Brenna Ogg Senior Biologist TE-134338-3

BAO:sh

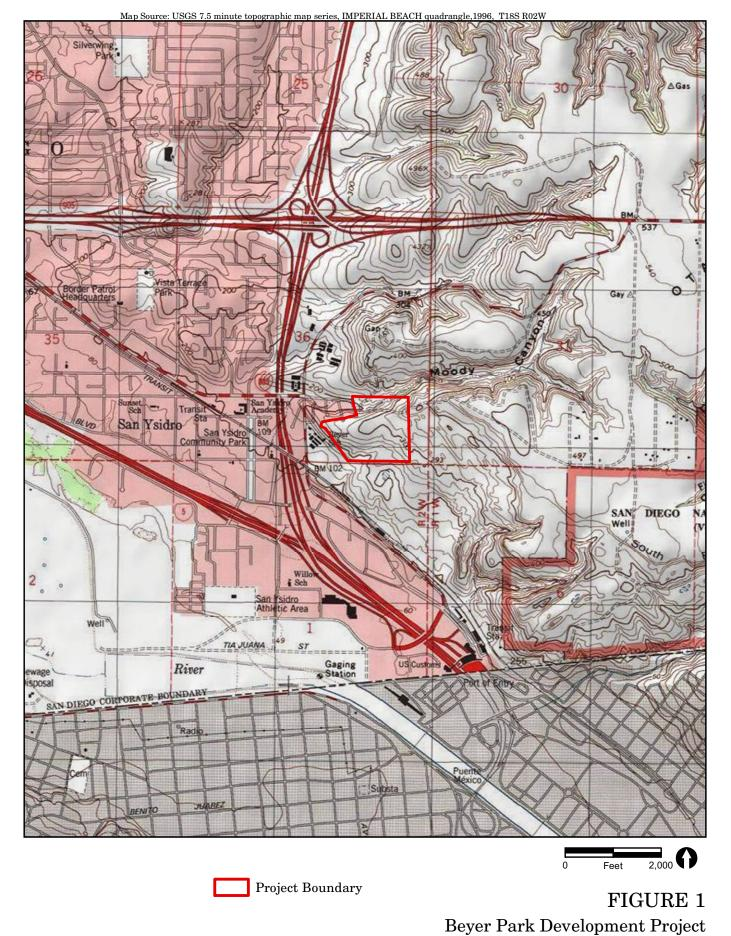
cc: Darren Genova, City of San Diego Gretchen Eichar, City of San Diego

#### **References Cited**

U.S. Fish and Wildlife Service

2015 Survey Guidelines for the Large Listed Branchiopods. May 31.

U.S. Geological Survey



RECON M:JOBS5\8359\common\_gis\Fig1\_psvy.mxd 12/21/2016 sab





Project Boundary Depressions to be Surveyed



### FIGURE 2

Beyer Park Development Project 2016-2017 Wet Season Fairy Shrimp Survey Location on Aerial Photograph

#### An Employee-Owned Company

January 17, 2017

Ms. Christine Beck California Department of Fish and Wildlife Christine.Beck@wildlife.ca.gov

Reference: Regional Office Notification of Burrowing Owl and Least Bell's Vireo Presence/Absence Surveys for the Beyer Park Development Project (RECON Number 8359)

Dear Ms. Beck:

As required by our Scientific Collecting Permits, this letter is to notify the California Department of Fish and Wildlife (CDFW) of our intent to conduct a habitat assessment and breeding season survey for the CDFW species of special concern burrowing owl (*Athene cunicularia*) and presence/absence surveys for the federally and state listed as endangered and CDFW species of special concern least Bell's vireo (*Vireo bellii pusillus*) within the proposed Beyer Park Development Project (Project) site. The Project site is located in the communities of San Ysidro and Otay Mesa in the city of San Diego, California (Figure 1). Survey results will be used to assess potential project impacts and identify appropriate avoidance, minimization, and/or mitigation measures.

Surveys will be conducted according to the California Department of Fish and Wildlife *Staff Report on Burrowing Owl Mitigation* (CDFW 2012) and USFWS *Least Bell's Vireo Survey Guidelines* (USFWS 2001). Brenna Ogg (SC-9997) will serve as the lead biologist/surveyor. Other RECON Environmental, Inc. biologists/surveyors may include Beth Procsal (SC-10557), Erin McKinney (SC-11526), Brian Parker (SC-4448), Wendy Loeffler (SC-6264), Alex Fromer (SC-11525), and Kayo Valenti (SC-11672).

Name of project:	Beyer Park Development Project
Location:	The 44-acre project site is located on undeveloped City of San Diego park land, southeast of the eastern terminus of Beyer Boulevard in the city of San Diego. The project site is found in the southeast quarter of Section 36, Township 18 South, Range 02 West, of the U.S. Geological Survey 7.5-minute topographic map, Imperial Beach quadrangle (see Figure 1; U.S. Geological Survey 1996).
Survey Area:	The areas to be surveyed comprise suitable habitat within the project site and surrounding 300-foot buffer for least Bell's vireo and surrounding 150- meter (approx. 500-foot) buffer (see Figure 1). The actual survey area will be documented in the post-survey report.

Ms. Christine Beck Page 2 January 17, 2017

A post-survey report detailing the results of this season's survey will be submitted to the CDFW within 45 days of survey completion.

If you have any questions concerning the contents of this pre-survey notification letter, please contact me at (619) 308-9333, extension 118, or by e-mail at bogg@reconenvironmental.com.

Sincerely,

Brenna ICh

Brenna Ogg Senior Biologist SC-9997

BAO:sh

cc: Darren Genova, City of San Diego Gretchen Eichar, City of San Diego

#### **References Cited**

- California Department of Fish and Wildlife 2012 Staff Report on Burrowing Owl Mitigation. March 7.
- U.S. Fish and Wildlife Service
  - 2001 Least Bell's Vireo Survey Guidelines. January 19.

U.S. Geological Survey

#### An Employee-Owned Company

January 12, 2017

Ms. Stacey Love Recovery Permit Coordinator Carlsbad Fish and Wildlife Office 2177 Salk Avenue, Suite 250 Carlsbad, CA 92008

Reference: Pre-Survey Notification of Coastal California Gnatcatcher Presence/Absence Survey for the Beyer Park Development Project (RECON Number 8359)

Dear Ms. Love:

This letter is to notify the U.S. Fish and Wildlife Service (USFWS) of our intent to conduct a presence/absence survey for the federally listed as threatened coastal California gnatcatcher (*Polioptila californica californica*) within the proposed Beyer Park Development Project (Project) site. The Project site is located in the communities of San Ysidro and Otay Mesa in the city of San Diego, California (Figures 1 and 2). Survey results will be used to assess potential project impacts and identify appropriate avoidance, minimization, and/or mitigation measures.

Surveys will be conducted according to the current *Coastal California Gnatcatcher (Polioptila californica californica) Presence/Absence Survey Guidelines* (USFWS 1997). Brenna Ogg (TE-134338-3) will serve as the lead biologist/surveyor. Other surveyors may include Beth Procsal, Erin McKinney, and Wendy Loeffler (TE-797665-9); Darin Busby (TE-115393-3); Melissa Busby (TE-080779-2); Erik LaCoste (TE-027736-5); Crysta Dickson (TE-067347-5); Gretchen Cummings (TE-031850-4); Monica Alfaro (TE-051242-2); and Garrett Huffman (TE-20185A-1). As the Project site is within an active Natural Community Conservation Planning area, we propose to conduct three survey visits between February 15 and August 30, 2017. Personnel conducting these surveys and the exact survey schedule are to be determined based on staff availability and weather conditions, but each surveyor will possess a valid USFWS permit. The final schedule and staffing will be reported in the post-survey report.

Name of project:	Beyer Park Development Project
Location:	The 44-acre project site is located on undeveloped City of San Diego park land, southeast of the eastern terminus of Beyer Boulevard in the city of San Diego. The project site is found in the southeast quarter of Section 36, Township 18 South, Range 02 West, of the U.S. Geological Survey 7.5-minute topographic map, Imperial Beach quadrangle (see Figure 1; U.S. Geological Survey 1996).
Survey Area/Acreage:	Based on preliminary vegetation mapping conducted in June 2016, the areas to be surveyed comprise approximately 62 acres of habitat within the project site and surrounding 300-foot buffer (see Figure 2). The actual survey area will be documented in the post-survey report.
Assessor's Parcel Numbers (APN):	The project site comprises APNs 63817018, 63817019, and 63807071. The surrounding 300-foot buffer (excluding developed areas) includes portions of APNs 63807068, 63807074, 66613009, 66613006, 66613004, 66613028, 63817014, and 63828017; and the entirety of 66613005 and 66613008.

Ms. Stacey Love Page 2 January 12, 2017

A post-survey report detailing the results of this season's survey will be submitted to the USFWS within 45 days of survey completion.

If you have any questions concerning the contents of this pre-survey notification letter, please contact me at (619) 308-9333, extension 118, or by e-mail at bogg@reconenvironmental.com.

Sincerely,

Brenna for

Brenna Ogg Senior Biologist TE-134338-3, SC-9997

#### BAO:jg

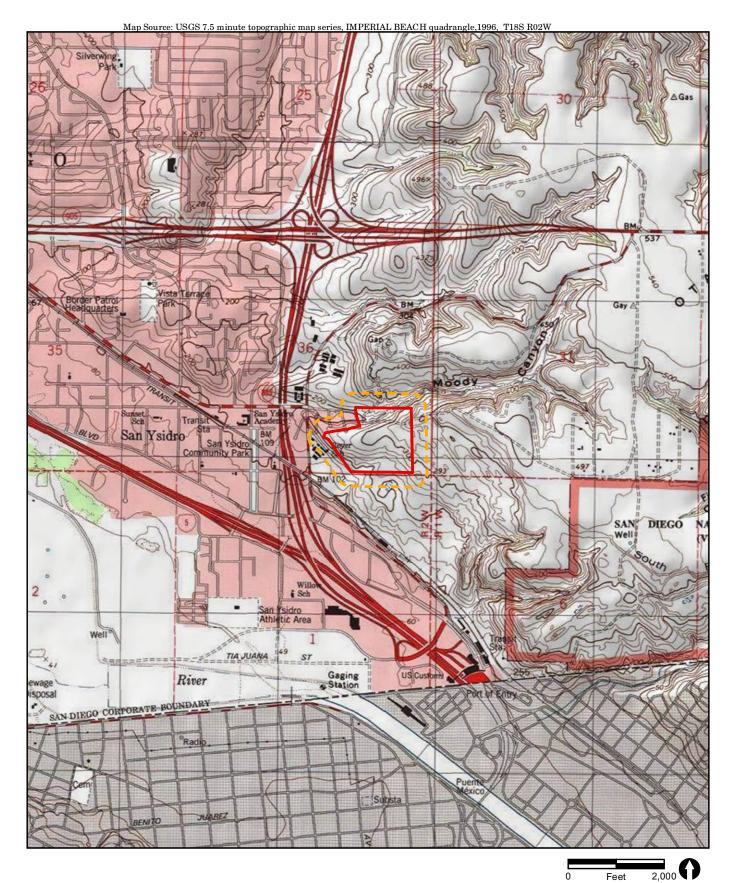
cc: Darren Genova, City of San Diego Gretchen Eichar, City of San Diego Christine Beck, California Department of Fish and Wildlife

#### **References Cited**

U.S. Fish and Wildlife Service

1997 Coastal California Gnatcatcher (*Polioptila californica californica*) Presence/Absence Survey Guidelines. February 28.

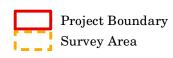
U.S. Geological Survey



Project Boundary Survey Area

FIGURE 1 Beyer Park Development Project 2017 Coastal California Gnatcatcher Survey Location on USGS Map







### FIGURE 2

Beyer Park Development Project 2017 Coastal California Gnatcatcher Survey Location on Aerial Photograph

#### An Employee-Owned Company

December 22, 2016

Ms. Stacey Love Recovery Permits Coordinator Carlsbad Fish and Wildlife Office 2177 Salk Avenue, Suite 250 Carlsbad, CA 92008

#### Reference: Pre-Survey Notification of Wet Season Fairy Shrimp Surveys for the Beyer Park Development Project – **Request for Waiver of 15-day Notification** (RECON Number 8359)

Dear Ms. Love:

This letter is to notify the U.S. Fish and Wildlife Service (USFWS) of our intent to conduct wet season surveys for sensitive vernal pool branchiopods, including San Diego fairy shrimp (*Branchinecta sandiegonensis*) and Riverside fairy shrimp (*Streptocephalus woottonii*). Surveys will be conducted within the proposed Beyer Park Development Project site, located in the communities of San Ysidro and Otay Mesa in the city of San Diego, California (Figures 1 and 2). Survey results will be used to assess potential project impacts and identify appropriate avoidance, minimization, and/or mitigation measures. As multiple substantial (greater than 0.50 inch) rain events have already occurred this season, resulting in ponding within known vernal pool complexes in San Diego County, we are requesting a waiver of the 15-day notification. With your authorization, we propose to conduct the first survey on December 29, 2016.

Although the project site does not include any known vernal pool complexes, during a previous biological survey, two depressions with signs of ponding were observed within the project site. The surveys will focus on these two depressions. However, if other ponded depressions are observed within the project site during the course of the surveys, these depressions may be included. Brenna Ogg (TE-134338-3) will serve as the lead biologist/surveyor. Other surveyors may include Kayo Valenti, Anna Bennett, and Wendy Loeffler (TE-797665-9); Darin Busby (TE-115393-3); Melissa Busby (TE-080779-2); and Erik LaCoste (TE-027736-5). However, personnel conducting these surveys are subject to change based on staff availability. Any changes or adjustments to staff would be reported in the post-survey report. Surveys will be conducted according to the current USFWS Survey Guidelines for the Large Listed Branchiopods (USFWS 2015).

Name of project:	Beyer Park Development Project
Location:	The 44-acre project site is located on undeveloped City of San Diego park land, southeast of the eastern terminus of Beyer Boulevard in the city of San Diego. The project site is found in the southeast quarter of Section 36, Township 18 South, Range 02 West, of the U.S. Geological Survey 7.5-minute topographic map, Imperial Beach quadrangle (see Figure 1; U.S. Geological Survey 1996).
Survey Area/Acreage:	The areas to be surveyed comprise two depressions observed during a biological survey conducted on June 13, 2016 (see Figure 2). The actual survey area will be documented in the post-survey report.
Assessor's Parcel Numbers (APN):	The survey area comprises APNs 63817018, 63817019, and 63807071.

Ms. Stacey Love Page 2 December 22, 2016

A post-survey report detailing the results of this season's survey will be submitted to the USFWS within 90 days of survey completion.

If you have any questions concerning the contents of this pre-survey notification letter, please contact me at (619) 308-9333 x118, or by e-mail at bogg@reconenvironmental.com.

Sincerely,

Brenna for

Brenna Ogg Senior Biologist TE-134338-3

BAO:sh


cc: Darren Genova, City of San Diego Gretchen Eichar, City of San Diego

#### **References Cited**

U.S. Fish and Wildlife Service

2015 Survey Guidelines for the Large Listed Branchiopods. May 31.

U.S. Geological Survey



RECON M:JOBS5\8359\common\_gis\Fig1\_psvy.mxd 12/21/2016 sab





Project Boundary Depressions to be Surveyed



### FIGURE 2

Beyer Park Development Project 2016-2017 Wet Season Fairy Shrimp Survey Location on Aerial Photograph

#### An Employee-Owned Company

January 12, 2017

Ms. Stacey Love Recovery Permit Coordinator Carlsbad Fish and Wildlife Office 2177 Salk Avenue, Suite 250 Carlsbad, CA 92008

Reference: Pre-Survey Notification of Quino Checkerspot Butterfly Presence/Absence Survey for the Beyer Park Development Project (RECON Number 8359)

Dear Ms. Love:

This letter is to notify the U.S. Fish and Wildlife Service (USFWS) of our intent to conduct a presence/absence survey for the federally listed as endangered Quino checkerspot butterfly (*Euphydryas editha quino*) within the proposed Beyer Park Development Project (project) site. The project site is located in the communities of San Ysidro and Otay Mesa in the city of San Diego, California (Figures 1 and 2). Survey results will be used to assess potential project impacts and identify appropriate avoidance, minimization, and/or mitigation measures.

The site assessment and surveys will be conducted according to current *Quino Checkerspot Butterfly Survey Guidelines* (USFWS 2014). Brenna Ogg (TE-134338-3) will serve as the lead biologist/surveyor. Other surveyors may include Brian Parker, Alex Fromer, Anna Leavitt, Erin McKinney, Jeannine Ross, and Wendy Loeffler (TE-797665-9); Darin Busby (TE-115393-3); Melissa Busby (TE-080779-2); Erik LaCoste (TE-027736-5); Crysta Dickson (TE-067347-5); Gretchen Cummings (TE-031850-4); Monica Alfaro (TE-051242-2); and Garrett Huffman (TE-20185A-1). We propose to conduct the habitat assessment during the week of February 6, 2017, and to begin weekly surveys during the week of February 13, 2017. Personnel conducting these surveys and the survey schedule are subject to change based on staff availability and weather conditions, but all surveyors will possess valid permits. Any changes or adjustments to staff would be reported in the post-survey report.

Name of project:	Beyer Park Development Project
Location:	The 44-acre project site is located on undeveloped City of San Diego park land, southeast of the eastern terminus of Beyer Boulevard in the city of San Diego. The project site is found in the southeast quarter of Section 36, Township 18 South, Range 02 West, of the U.S. Geological Survey 7.5-minute topographic map, Imperial Beach quadrangle (see Figure 1; U.S. Geological Survey 1996).
Survey Area/Acreage:	Based on preliminary vegetation mapping conducted in June 2016, the areas to be surveyed comprise approximately 55 acres of habitat within the project site and surrounding 100-foot buffer (see Figure 2). The actual survey area will be documented in the post-survey report.
Assessor's Parcel Numbers (APN):	The project site comprises APNs 63817018, 63817019, and 63807071. The surrounding 100-foot buffer (excluding developed areas) includes portions of APNs 63807068, 63807074, 66613009, 66613006, 66613004, 66613028, 63817014, 63828017, and 66613008; and the entirety of 66613005.

Ms. Stacey Love Page 2 January 12, 2017

A post-survey report detailing the results of this season's survey will be submitted to the USFWS within 45 days of survey completion.

If you have any questions concerning the contents of this pre-survey notification letter, please contact me at (619) 308-9333, extension 118, or by e-mail at bogg@reconenvironmental.com.

Sincerely,

Brenna LA

Brenna Ogg Senior Biologist TE-134338-3, SC-9997

#### BAO:jg

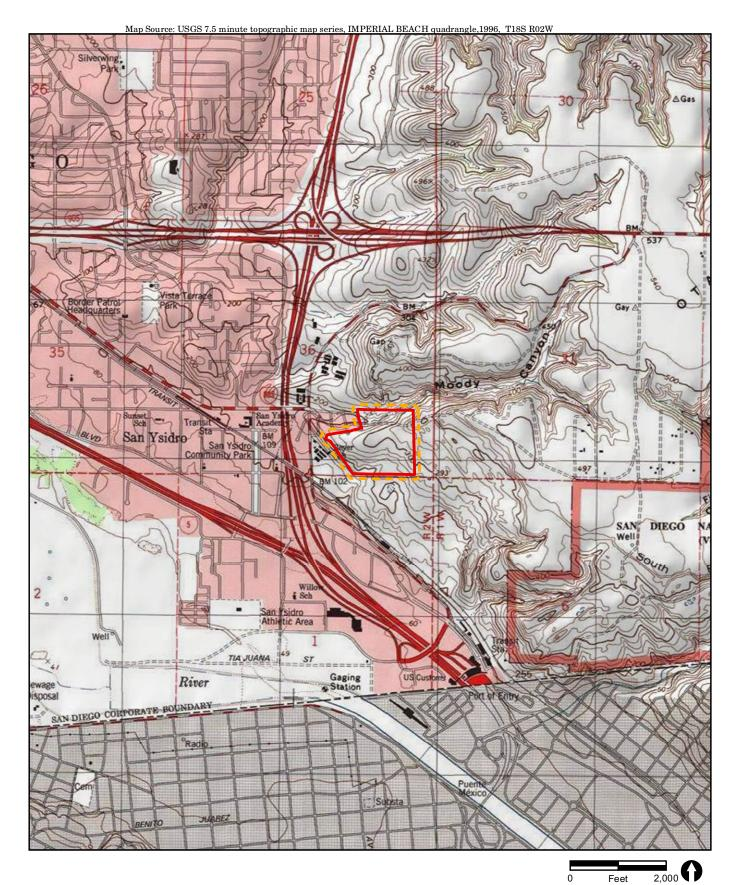
cc: Darren Genova, City of San Diego Gretchen Eichar, City of San Diego

#### **References Cited**

U.S. Fish and Wildlife Service

2014 Quino Checkerspot Butterfly Survey Guidelines. December 15.

U.S. Geological Survey

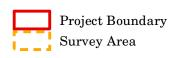


Project Boundary Survey Area

FIGURE 1 Beyer Park Development Project 2017 Quino Checkerspot Butterfly Survey Location on USGS Map

RECON M:\JOBS5\8359\common\_gis\Fig1\_qcbpsrvy.mxd 1/9/2017 sab







### FIGURE 2

Beyer Park Development Project 2017 Quino Checkerspot Butterfly Survey Location on Aerial Photograph

An Employee-Owned Company

October 25, 2017

Ms. Stacey Love Carlsbad Fish and Wildlife Office 2177 Salk Avenue, Suite 250 Carlsbad, CA 92008

Reference: Results of the 2017 Dry Season Fairy Shrimp Survey for the Beyer Park Development Project in the City of San Diego, California (RECON Number 8359)

Dear Ms. Love:

This letter is to provide you with the results of the dry season survey for fairy shrimp conducted in 2017 in 16 depressions located within the Beyer Park Development Project parcels (Assessor's Parcel Numbers 63817018, 63817019, and 63807071). The survey area is located in the communities of San Ysidro and Otay Mesa, in undeveloped City of San Diego park land, southeast of the eastern terminus of Beyer Boulevard in the city of San Diego, California (Figure 1). The project site is found in the southeast quarter of Section 36, Township 18 South, Range 02 West, of the U.S. Geological Survey 7.5-minute topographic map, Imperial Beach quadrangle (see Figure 1; U.S. Geological Survey 1996).

#### Background

U.S. Fish and Wildlife Service (USFWS) protocol wet season surveys for listed vernal pool branchiopod species, including federally endangered San Diego fairy shrimp (*Branchinecta sandiegonensis*) and Riverside fairy shrimp (*Streptocephalus woottonii*), were conducted during the 2016–2017 wet season for a total of 17 ponded depressions that were observed within the 44-acre project boundary shown on Figure 2. Detailed methods and results of the wet season surveys can be found in the Post-survey Report for 2016–2017 Wet Season Fairy Shrimp Surveys for the Beyer Park Development Project (RECON 2017). In summary, survey methods were conducted in accordance with the USFWS *Survey Guidelines for the Listed Large Branchiopods* (USFWS 2015). During the course of the 2016–2017 wet season protocol surveys, one federally endangered vernal pool branchiopod species–San Diego fairy shrimp–was observed in one of the 17 ponded depressions. As the presence of San Diego fairy shrimp was confirmed in ponded depression 1 during wet season surveys and Riverside fairy shrimp is not expected to occur due to insufficient duration of ponding, USFWS approved exclusion of ponded depression 1 from dry season sampling (Attachment 1).

#### **Existing Conditions**

The Beyer Park Development Project is located on undeveloped City park land, southeast of the eastern terminus of Beyer Boulevard. The project is located on the western end of the Otay Mesa terrace. The northern and eastern portions of the project site are largely characterized by steep north-, south-, and west-facing slopes, with Moody Canyon running east-west through the northern part of the project site. The southern and western portions transition into multiple terraces with a steep manufactured slope along the western edge. A large portion of the vegetation within the survey area has been subjected to recent and historic disturbance and unauthorized activity (e.g., off-highway vehicle use, pedestrian traffic, transient camps).

Vegetation occurring within the immediate vicinity of the surveyed depressions consists of disturbed Diegan coastal sage scrub and disturbed land, with depressions 2 through 12 and 15 through 17 occurring within tire tracks. Depression 1 is an artificial ditch within disturbed Diegan coastal sage scrub, which occurs between an old dirt road bed and the top of a manufactured slope. Depressions 13 and 14 occur within

Ms. Stacey Love Page 2 October 25, 2017

disturbed land and a pedestrian path. Scattered plant species occurring in and/or immediately adjacent to the depressions include broom baccharis (*Baccharis sarothroides*), curly dock (*Rumex crispus*), and San Diego bur-sage (*Ambrosia chenopodiifolia*). See Figure 2 for locations of the surveyed depressions, each of which ponded during the 2016–2017 wet season. Photographs of the depressions can be found in the Post-survey Report for 2016–2017 Wet Season Fairy Shrimp Surveys for the Beyer Park Development Project (RECON 2017).

#### Methods

Soil samples for the dry season survey were collected by RECON biologist Kayo Valenti (TE-797665-9) on August 7, 2017, with the assistance of RECON biologists Andrew Smisek, J.R. Sundberg, and Mandy Weston, each under supervision. The survey was conducted between 8:45 a.m. and 10:30 a.m., with air temperatures between 70 and 74 degrees Fahrenheit, 0- to 4-mile-per-hour winds, and 100 clearing to 20 percent cloud cover. The 16 depressions were sampled in accordance with the current USFWS *Survey Guidelines for the Large Listed Branchiopods* (USFWS 2015). As mentioned above, depression 1 was excluded from the dry season survey (see Attachment 1). The approximate size of each depression sampled, number of samples collected per depression, and total approximate volume of soil collected per depression is presented in Table 1. Equipment used during sampling was disinfected between depression complexes or isolated depressions. No more than 10 percent of the sampled feature's surface area was disturbed. Therefore, at depressions that were 2.1 square meters in size or smaller, only one sample was collected from the deepest spot of the depression. At depressions that included multiple sample collections, the sampled locations were scattered to achieve a variety of locations within the depression, and included at least one sample from the deepest spot.

Table 1Summary of Depression Size and Samples Collected			
		Number of	Total Approximate
Depression	Depression Size	Samples	Volume Collected
Number	(Square Meters)	Collected	(Milliliters)
2	1	1*	50
3	7.9	10	1000
4	8.5	10	1000
5	3.2	4	400
6	3.7	5	500
7	2.1	1*	50
8	1.1	1*	50
9	1.8	1*	50
10	3.4	4	400
11	0.9	1*	50
12	< 0.9	1*	50
13	2.1	1*	50
14	<2.1	1*	50
15	5	7	700
16	21.3	10	1000
17	59.5	25	<2,500
*Where only 1 sample was required, collection was made in the deepest spot of the depression.			

Soil samples were shipped to ECORP Consulting, Inc. (ECORP; permit number TE-012973-11) for analysis. The methods used for processing and analyzing the samples are summarized in the attached memorandum dated October 10, 2017 (Attachment 2).

Ms. Stacey Love Page 3 October 25, 2017

#### Results

No eggs of large branchiopod species were found in any of the 16 sampled depressions (i.e., depressions 2 through 17). The only invertebrate taxa observed in the soil samples included flatworms (*Turbellaria* sp.), water mites (*Hydracarina* sp.), roundworms (*Nematoda* sp.), and springtails (*Collembola* sp.). The memorandum from ECORP detailing these results is included as Attachment 2.

I certify that the information in this survey report and attached exhibits fully and accurately represents my work. If you have any questions, please contact me at 619-308-9333 ext. 112.

Sincerely,

Jalenti 1 Jayo

Kayo Valenti Biologist USFWS Permit TE-797665-9

Attachments

cc: Darren Genova, City of San Diego Juan Baligad, City of San Diego Carly Gagen-Cheeney, City of San Diego Justin Garcia, California Department of Fish and Wildlife Ms. Stacey Love Page 4 October 25, 2017

#### **References Cited**


RECON Environmental, Inc. (RECON)


2017 Post-survey Report for 2016–2017 Wet Season Fairy Shrimp Surveys for the Beyer Park Development Project. June 7.

U.S. Fish and Wildlife Service (USFWS)

2015 Survey Guidelines for the Listed Large Branchiopods. May 31.

U.S. Geological Survey (USGS)






### FIGURE 1

Project Location on USGS Map

RECON M:\JOBS5\8359\common\_gis\Fig1\_shmpPreDry.mxd 7/14/2017 sab





\\Serverfs01\gis\JOBS5\8359\common\_gis\Fig2\_shmpPreDry.mxd 7/14/2017 sab



Project Boundary Ponded Depressions



FIGURE 2 Location of Ponded Depressions

## ATTACHMENTS

## **ATTACHMENT 1**

#### An Employee-Owned Company

July 17, 2017

Ms. Stacey Love Recovery Permits Coordinator Carlsbad Fish and Wildlife Office 2177 Salk Avenue, Suite 250 Carlsbad, CA 92008

Reference: Pre-survey Notification of Dry Season Fairy Shrimp Survey for the Beyer Park Development Project (RECON Number 8359)

Dear Ms. Love:

This letter is to notify the U.S. Fish and Wildlife Service (USFWS) of our intent to conduct a dry season survey for sensitive vernal pool branchiopods, including San Diego fairy shrimp (*Branchinecta sandiegonensis*) and Riverside fairy shrimp (*Streptocephalus woottonii*). Surveys will be conducted within the proposed Beyer Park Development Project site, located in the communities of San Ysidro and Otay Mesa in the city of San Diego, California (Figures 1 and 2). Survey results will be used to assess potential project impacts and identify appropriate avoidance, minimization, and/or mitigation measures. With your authorization, we propose to conduct the survey on August 7, 2017.

Although the project site does not include any previously known vernal pool complexes, a total of 17 ponded depressions were observed and surveyed for fairy shrimp within the project boundary during the 2016–2017 wet season (RECON 2017). One federally endangered vernal pool branchiopod species-San Diego fairy shrimp-was observed during the 2016–2017 wet season surveys within ponded depression 1 (see Figure 2). During the 2016–2017 wet season, the longest continuous inundation period observed for ponded depression 1 was approximately 14 days, which was not long enough to allow for detection of Riverside fairy shrimp, if present. As the total rainfall recorded during the 2016-2017 wet season was above average in the vicinity of the project site and throughout San Diego County, the inundation periods observed in 2016-2017 are likely to represent longer durations than are typically experienced on site. As the observed ponding in an above-average rainfall year was not sufficient to support Riverside fairy shrimp, it is unlikely that this ponded depression provides a favorable environment for this species. As the presence of San Diego Fairy shrimp has been confirmed in ponded depression 1 during wet season surveys and Riverside fairy shrimp is not expected to occur, we propose that ponded depression 1 be excluded from dry season sampling. The remaining 16 ponded depressions will be sampled in accordance with the current USFWS Survey Guidelines for the Large Listed Branchiopods (USFWS 2015). The dry season survey will be conducted by Kayo Valenti (TE-797665-9). Other biologists under supervision may include Andrew Smisek and Mandy Weston.

Name of project:	Beyer Park Development Project
Location:	The 44-acre project site is located on undeveloped City of San Diego park land, southeast of the eastern terminus of Beyer Boulevard in the city of San Diego. The project site is found in the southeast quarter of Section 36, Township 18 South, Range 02 West, of the U.S. Geological Survey 7.5-minute topographic map, Imperial Beach quadrangle (see Figure 1; U.S. Geological Survey 1996).
Survey Area/Acreage:	The areas to be surveyed comprise 16 depressions (ponded depression 2 through 17) observed during wet season fairy shrimp surveys (RECON 2017; see Figure 2).
Assessor's Parcel Numbers (APN):	The survey area comprises APNs 63817018, 63817019, and 63807071.
1927	Fifth Avenue, San Diego, CA 92101   619.308.9333   reconenvironmental.com SAN DIEGO   CENTRAL COAST   BERKELEY   TUCSON

Ms. Stacey Love Page 2 July 17, 2017

A post-survey report detailing the results of this season's survey will be submitted to the USFWS within 90 days after completion of the analysis of dry season soil samples.

If you have any questions concerning the contents of this pre-survey notification letter, please contact me at (619) 308-9333 x112, or by e-mail at kvalenti@reconenvironmental.com.

Sincerely, alenti aur Kayo Valenti Biologist

TE-797665-9

cc: Darren Genova, City of San Diego Gretchen Eichar, City of San Diego Justin Garcia, California Department of Fish and Wildlife

#### **References Cited**


**RECON Environmental, Inc. (RECON)** 


2017 Post-survey Report for 2016–2017 Wet Season Fairy Shrimp Surveys for the Beyer Park Development Project. June 7.

U.S. Fish and Wildlife Service

2015 Survey Guidelines for the Large Listed Branchiopods. May 31.

U.S. Geological Survey






### FIGURE 1

Project Location on USGS Map

RECON M:\JOBS5\8359\common\_gis\Fig1\_shmpPreDry.mxd 7/14/2017 sab





\\Serverfs01\gis\JOBS5\8359\common\_gis\Fig2\_shmpPreDry.mxd 7/14/2017 sab



Project Boundary Ponded Depressions



FIGURE 2 Location of Ponded Depressions

#### Brenna Ogg

From:	Jennifer Gutierrez
Sent:	Tuesday, July 18, 2017 8:02 AM
То:	Kayo Valenti; Brenna Ogg
Subject:	FW: Pre-survey Notification of Dry Season Fairy Shrimp Survey for the Beyer Park
	Development Project (RECON Number 8359)

Please see below.

From: Gower, Patrick [mailto:patrick gower@fws.gov]
Sent: Tuesday, July 18, 2017 8:01 AM
To: Jennifer Gutierrez
Cc: Zoutendyk, David; Stacey Love
Subject: Pre-survey Notification of Dry Season Fairy Shrimp Survey for the Beyer Park Development Project (RECON Number 8359)

Thank you for the notification. Please consider this email our approval for you to commence dry season surveys for listed large branchiopods at this location using proposed methods described in the notification.

Please send your survey report (hard copy at minimum) to Stacey Love.

### Patrick Gower

Fish and Wildlife Biologist Carlsbad Fish and Wildlife Office (760) 431-9440 ext 352

## **ATTACHMENT 2**



### **MEMORANDUM**

TO:	Ms. Brenna Ogg, Senior Biologist, RECON Environmental, Inc.
FROM:	Mr. Peter Balfour, Vice President, ECORP Consulting, Inc.
DATE:	October 10, 2017
RE:	Beyer Park; San Diego, California - Dry Season Survey Analysis Results- Report (2017)

At the request of RECON Environmental, Inc. (RECON), ECORP Consulting, Inc. analyzed soil samples as part of an assessment-level dry season survey for federally-listed large branchiopod species at the Beyer Park Development Project, located in San Diego, California. RECON and ECORP received authorization to collect dry season soil samples via emails from the U.S. Fish and Wildlife Service (USFWS) dated July 18, 2017 (RECON Number 8359) and September 5, 2017 (Attachment A). The purpose of the investigation was to determine the presence of eggs of large branchiopod species (fairy shrimp) listed as threatened or endangered under the federal Endangered Species Act (ESA) (e.g., San Diego fairy shrimp [*Branchinecta sandiegoensis*] and Riverside fairy shrimp [*Streptocephalus woottoni*]). The soils were collected and analyzed under the authority of USFWS Recovery Permit No. TE-797665-9 (Kayo Valenti) and TE-012973-11(ECORP), respectively.

#### **METHODS**

Soil samples were processed following methods outlined in the Guidelines (USFWS 2015). In ECORP's laboratory, a brine solution was prepared by mixing table salt (NaCl) with lukewarm tap water in a large container. The soil material collected from each aquatic feature was placed into the brine solution, and worked by hand to break down soil structure. The organic material rising to the top of the brine solution was poured onto either a 710- or 600-micron-diameter pore-size sieve stacked atop a 150-micron-diameter pore-size sieve. The soil material was processed through the top sieve by flushing it with lukewarm tap water while gently rubbing it with a soft-bristle brush. The organic material retained from the 150-micron-diameter pore-size sieve was then rinsed gently with lukewarm tap water, and then removed and thinly distributed into plastic petri dishes.

Under the supervision of permitted biologist Peter Balfour, all sieved fractions were microscopically inspected for the presence of large branchiopod eggs. Evidence of other aquatic invertebrates encountered was also noted on the lab data sheet.

#### RESULTS

ECORP processed soil samples from a total of 16 aquatic features. No large branchiopods eggs were found. Other invertebrate taxa observed in the soil samples included micro-Turbellaria, Hydracarina, Nematoda, and Collembola. A data sheet is attached as Attachment B.

If you have any questions, please let me know. Thank you.

"We certify that the information in this survey report and attached exhibits fully and accurately represents our work."

mai

10 October 2017

Peter Balfour

Date

10 October 2017

Daniel Wong

Date

### REFERENCES

U.S. Fish and Wildlife Service (USFWS). 2015. Survey guidelines for the listed large branchiopods. 24 pp. Dated: 31 May 2015.

### LIST OF ATTACHMENTS

Attachment A – U.S. Fish and Wildlife Service Authorization

Attachment B – Dry Season Data Sheet

## ATTACHMENT A

U.S. Fish and Wildlife Service Authorization

#### Laura Hesse

From:	Peter Balfour
Sent:	Wednesday, September 20, 2017 10:07 AM
To:	Daniel Wong
Subject:	FW: Pre-survey Notification of Dry Season Fairy Shrimp Survey for the Beyer Park Development Project (RECON Number 8359)
Follow Up Flag:	Follow up
Flag Status:	Flagged

## Peter Balfour

Vice President



Ph: 916-782-9100 Fax: 916-782-9134

From: Love, Stacey [mailto:stacey\_love@fws.gov]
Sent: Tuesday, September 05, 2017 10:40 AM
To: Brenna Ogg
Cc: patrick\_gower@fws.gov; david\_zoutendyk@fws.gov; Kayo Valenti; Peter Balfour
Subject: Re: Pre-survey Notification of Dry Season Fairy Shrimp Survey for the Beyer Park Development Project (RECON Number 8359)

Hi Brenna,

Thank you. I have confirmed that ECORP is authorized to conduct these activities and consider this to be their notification. To clarify regarding our approval, we only require it for the sampling in the field.

Regards, Stacey

On Tue, Sep 5, 2017 at 9:55 AM, Brenna Ogg < bogg@reconenvironmental.com > wrote:

Good morning,

We are just following up on our dry season collections for Beyer Park. We have transferred the samples to ECORP (permit number TE 012973-11) for lab analysis. Samples will be returned to us when the lab analysis is complete.

Please confirm receipt of this email and authorization to proceed.

Thank you,

Brenna A. Ogg

Senior Biologist **RECON Environmental, Inc.** 

1927 Fifth Avenue, San Diego, CA 92101 P 619-308-9333 ext. 118 F 619-308-9334

C 619-301-7137

From: Jennifer Gutierrez
Sent: Tuesday, July 18, 2017 8:02 AM
To: Kayo Valenti; Brenna Ogg
Subject: FW: Pre-survey Notification of Dry Season Fairy Shrimp Survey for the Beyer Park Development Project (RECON Number 8359)

Please see below.

From: Gower, Patrick [mailto:patrick\_gower@fws.gov]
Sent: Tuesday, July 18, 2017 8:01 AM
To: Jennifer Gutierrez
Cc: Zoutendyk, David; Stacey Love
Subject: Pre-survey Notification of Dry Season Fairy Shrimp Survey for the Beyer Park Development Project (RECON Number 8359)

Thank you for the notification. Please consider this email our approval for you to commence dry season surveys for listed large branchiopods at this location using proposed methods described in the notification.

Please send your survey report (hard copy at minimum) to Stacey Love.

Patrick Gower

Fish and Wildlife Biologist

Carlsbad Fish and Wildlife Office

(760) 431-9440 ext 352

**Stacey Love** Recovery Permit Coordinator Carlsbad Fish and Wildlife Office (incl. Palm Springs suboffice)

U.S. Fish and Wildlife Service 2177 Salk Avenue, Ste. 250 Carlsbad, CA 92008 (760) 431-9440 x 263 <u>stacey\_love@fws.gov</u> <u>CFWO Recovery Permits web page</u>

Permittees: Please include your permit number in all correspondence and reporting, thank you.

## ATTACHMENT B

Dry Season Data Sheet

roject Nam	e: Blyes	Park				Permitted E	Biologist:	Refer B	alfour			Project Numb	er:		
	Sample			1	Micro-		Ostracods			Large Branc	hiopod Eggs		[		
Pool No.	Processing	Date Collected	Date Viewed	Insect Exo Skeletons	Turbellaria	Cladocera Ephippia	Live/ Carapaces	Copepods Live	Branchinecta sp.	Lepidurus packardi	Linderiella occidentalis	Eulimnadia diversa	Hydracarina Live	Nematoda	Collembo
	Woncz	8/1/2017		X					001	partara					X
601-2 601-3	10		1	X									X		X
601-4				X									X		
-5				X									X		X
				X									$\sim$		X
7-100				14											X
8-10				X											X
				X									X		$\mid \times$
001-10				$\rightarrow$											
00[-1]				$\vdash X -$									X		
001-12				$\rightarrow$											X
114				<del>V</del>	X								X		$\overline{\times}$
301-15				$\overline{\mathbf{x}}$									$\overline{\mathbf{x}}$	$\mathbf{\mathbf{\vee}}$	X
20114 201-15 201-16 201-17				X									X		X
2-17		J	V	V									X		Ý
												et			
															2
		~													
													2	S 10	

۰,

31 51

# RECON

#### An Employee-Owned Company

January 12, 2017

Ms. Stacey Love Recovery Permit Coordinator Carlsbad Fish and Wildlife Office 2177 Salk Avenue, Suite 250 Carlsbad, CA 92008

Reference: Pre-Survey Notification of Coastal California Gnatcatcher Presence/Absence Survey for the Beyer Park Development Project (RECON Number 8359)

Dear Ms. Love:

This letter is to notify the U.S. Fish and Wildlife Service (USFWS) of our intent to conduct a presence/absence survey for the federally listed as threatened coastal California gnatcatcher (*Polioptila californica californica*) within the proposed Beyer Park Development Project (Project) site. The Project site is located in the communities of San Ysidro and Otay Mesa in the city of San Diego, California (Figures 1 and 2). Survey results will be used to assess potential project impacts and identify appropriate avoidance, minimization, and/or mitigation measures.

Surveys will be conducted according to the current *Coastal California Gnatcatcher (Polioptila californica californica) Presence/Absence Survey Guidelines* (USFWS 1997). Brenna Ogg (TE-134338-3) will serve as the lead biologist/surveyor. Other surveyors may include Beth Procsal, Erin McKinney, and Wendy Loeffler (TE-797665-9); Darin Busby (TE-115393-3); Melissa Busby (TE-080779-2); Erik LaCoste (TE-027736-5); Crysta Dickson (TE-067347-5); Gretchen Cummings (TE-031850-4); Monica Alfaro (TE-051242-2); and Garrett Huffman (TE-20185A-1). As the Project site is within an active Natural Community Conservation Planning area, we propose to conduct three survey visits between February 15 and August 30, 2017. Personnel conducting these surveys and the exact survey schedule are to be determined based on staff availability and weather conditions, but each surveyor will possess a valid USFWS permit. The final schedule and staffing will be reported in the post-survey report.

Name of project:	Beyer Park Development Project
Location:	The 44-acre project site is located on undeveloped City of San Diego park land, southeast of the eastern terminus of Beyer Boulevard in the city of San Diego. The project site is found in the southeast quarter of Section 36, Township 18 South, Range 02 West, of the U.S. Geological Survey 7.5-minute topographic map, Imperial Beach quadrangle (see Figure 1; U.S. Geological Survey 1996).
Survey Area/Acreage:	Based on preliminary vegetation mapping conducted in June 2016, the areas to be surveyed comprise approximately 62 acres of habitat within the project site and surrounding 300-foot buffer (see Figure 2). The actual survey area will be documented in the post-survey report.
Assessor's Parcel Numbers (APN):	The project site comprises APNs 63817018, 63817019, and 63807071. The surrounding 300-foot buffer (excluding developed areas) includes portions of APNs 63807068, 63807074, 66613009, 66613006, 66613004, 66613028, 63817014, and 63828017; and the entirety of 66613005 and 66613008.

Ms. Stacey Love Page 2 January 12, 2017

A post-survey report detailing the results of this season's survey will be submitted to the USFWS within 45 days of survey completion.

If you have any questions concerning the contents of this pre-survey notification letter, please contact me at (619) 308-9333, extension 118, or by e-mail at bogg@reconenvironmental.com.

Sincerely,

Brenna for

Brenna Ogg Senior Biologist TE-134338-3, SC-9997

#### BAO:jg

cc: Darren Genova, City of San Diego Gretchen Eichar, City of San Diego Christine Beck, California Department of Fish and Wildlife


#### **References Cited**

U.S. Fish and Wildlife Service

1997 Coastal California Gnatcatcher (*Polioptila californica californica*) Presence/Absence Survey Guidelines. February 28.

U.S. Geological Survey

1996 Imperial Beach Quadrangle 7.5-Minute Topographic Map.




Project Boundary Survey Area

FIGURE 1 Beyer Park Development Project 2017 Coastal California Gnatcatcher Survey Location on USGS Map

RECON M:\JOBS5\8359\common\_gis\Fig1\_cagnpsrvy.mxd 1/9/2017 sab







## FIGURE 2

Beyer Park Development Project 2017 Coastal California Gnatcatcher Survey Location on Aerial Photograph

# RECON

#### An Employee-Owned Company

July 17, 2017

Ms. Stacey Love Recovery Permits Coordinator Carlsbad Fish and Wildlife Office 2177 Salk Avenue, Suite 250 Carlsbad, CA 92008

Reference: Pre-survey Notification of Dry Season Fairy Shrimp Survey for the Beyer Park Development Project (RECON Number 8359)

Dear Ms. Love:

This letter is to notify the U.S. Fish and Wildlife Service (USFWS) of our intent to conduct a dry season survey for sensitive vernal pool branchiopods, including San Diego fairy shrimp (*Branchinecta sandiegonensis*) and Riverside fairy shrimp (*Streptocephalus woottonii*). Surveys will be conducted within the proposed Beyer Park Development Project site, located in the communities of San Ysidro and Otay Mesa in the city of San Diego, California (Figures 1 and 2). Survey results will be used to assess potential project impacts and identify appropriate avoidance, minimization, and/or mitigation measures. With your authorization, we propose to conduct the survey on August 7, 2017.

Although the project site does not include any previously known vernal pool complexes, a total of 17 ponded depressions were observed and surveyed for fairy shrimp within the project boundary during the 2016–2017 wet season (RECON 2017). One federally endangered vernal pool branchiopod species-San Diego fairy shrimp-was observed during the 2016–2017 wet season surveys within ponded depression 1 (see Figure 2). During the 2016–2017 wet season, the longest continuous inundation period observed for ponded depression 1 was approximately 14 days, which was not long enough to allow for detection of Riverside fairy shrimp, if present. As the total rainfall recorded during the 2016-2017 wet season was above average in the vicinity of the project site and throughout San Diego County, the inundation periods observed in 2016-2017 are likely to represent longer durations than are typically experienced on site. As the observed ponding in an above-average rainfall year was not sufficient to support Riverside fairy shrimp, it is unlikely that this ponded depression provides a favorable environment for this species. As the presence of San Diego Fairy shrimp has been confirmed in ponded depression 1 during wet season surveys and Riverside fairy shrimp is not expected to occur, we propose that ponded depression 1 be excluded from dry season sampling. The remaining 16 ponded depressions will be sampled in accordance with the current USFWS Survey Guidelines for the Large Listed Branchiopods (USFWS 2015). The dry season survey will be conducted by Kayo Valenti (TE-797665-9). Other biologists under supervision may include Andrew Smisek and Mandy Weston.

Name of project:	Beyer Park Development Project
Location:	The 44-acre project site is located on undeveloped City of San Diego park land, southeast of the eastern terminus of Beyer Boulevard in the city of San Diego. The project site is found in the southeast quarter of Section 36, Township 18 South, Range 02 West, of the U.S. Geological Survey 7.5-minute topographic map, Imperial Beach quadrangle (see Figure 1; U.S. Geological Survey 1996).
Survey Area/Acreage:	The areas to be surveyed comprise 16 depressions (ponded depression 2 through 17) observed during wet season fairy shrimp surveys (RECON 2017; see Figure 2).
Assessor's Parcel Numbers (APN):	The survey area comprises APNs 63817018, 63817019, and 63807071.
1927	Fifth Avenue, San Diego, CA 92101   619.308.9333   reconenvironmental.com SAN DIEGO   CENTRAL COAST   BERKELEY   TUCSON

Ms. Stacey Love Page 2 July 17, 2017

A post-survey report detailing the results of this season's survey will be submitted to the USFWS within 90 days after completion of the analysis of dry season soil samples.

If you have any questions concerning the contents of this pre-survey notification letter, please contact me at (619) 308-9333 x112, or by e-mail at kvalenti@reconenvironmental.com.

Sincerely, alenti aur Kayo Valenti Biologist

TE-797665-9

cc: Darren Genova, City of San Diego Gretchen Eichar, City of San Diego Justin Garcia, California Department of Fish and Wildlife

#### **References Cited**

**RECON Environmental, Inc. (RECON)** 


2017 Post-survey Report for 2016–2017 Wet Season Fairy Shrimp Surveys for the Beyer Park Development Project. June 7.


U.S. Fish and Wildlife Service

2015 Survey Guidelines for the Large Listed Branchiopods. May 31.

U.S. Geological Survey

1996 Imperial Beach Quadrangle 7.5-Minute Topographic Map.






## FIGURE 1

Project Location on USGS Map

RECON M:\JOBS5\8359\common\_gis\Fig1\_shmpPreDry.mxd 7/14/2017 sab







Project Boundary Ponded Depressions



FIGURE 2 Location of Ponded Depressions

# RECON

#### An Employee-Owned Company

January 12, 2017

Ms. Stacey Love Recovery Permit Coordinator Carlsbad Fish and Wildlife Office 2177 Salk Avenue, Suite 250 Carlsbad, CA 92008

Reference: Pre-Survey Notification of Quino Checkerspot Butterfly Presence/Absence Survey for the Beyer Park Development Project (RECON Number 8359)

Dear Ms. Love:

This letter is to notify the U.S. Fish and Wildlife Service (USFWS) of our intent to conduct a presence/absence survey for the federally listed as endangered Quino checkerspot butterfly (*Euphydryas editha quino*) within the proposed Beyer Park Development Project (project) site. The project site is located in the communities of San Ysidro and Otay Mesa in the city of San Diego, California (Figures 1 and 2). Survey results will be used to assess potential project impacts and identify appropriate avoidance, minimization, and/or mitigation measures.

The site assessment and surveys will be conducted according to current *Quino Checkerspot Butterfly Survey Guidelines* (USFWS 2014). Brenna Ogg (TE-134338-3) will serve as the lead biologist/surveyor. Other surveyors may include Brian Parker, Alex Fromer, Anna Leavitt, Erin McKinney, Jeannine Ross, and Wendy Loeffler (TE-797665-9); Darin Busby (TE-115393-3); Melissa Busby (TE-080779-2); Erik LaCoste (TE-027736-5); Crysta Dickson (TE-067347-5); Gretchen Cummings (TE-031850-4); Monica Alfaro (TE-051242-2); and Garrett Huffman (TE-20185A-1). We propose to conduct the habitat assessment during the week of February 6, 2017, and to begin weekly surveys during the week of February 13, 2017. Personnel conducting these surveys and the survey schedule are subject to change based on staff availability and weather conditions, but all surveyors will possess valid permits. Any changes or adjustments to staff would be reported in the post-survey report.

Name of project:	Beyer Park Development Project
Location:	The 44-acre project site is located on undeveloped City of San Diego park land, southeast of the eastern terminus of Beyer Boulevard in the city of San Diego. The project site is found in the southeast quarter of Section 36, Township 18 South, Range 02 West, of the U.S. Geological Survey 7.5-minute topographic map, Imperial Beach quadrangle (see Figure 1; U.S. Geological Survey 1996).
Survey Area/Acreage:	Based on preliminary vegetation mapping conducted in June 2016, the areas to be surveyed comprise approximately 55 acres of habitat within the project site and surrounding 100-foot buffer (see Figure 2). The actual survey area will be documented in the post-survey report.
Assessor's Parcel Numbers (APN):	The project site comprises APNs 63817018, 63817019, and 63807071. The surrounding 100-foot buffer (excluding developed areas) includes portions of APNs 63807068, 63807074, 66613009, 66613006, 66613004, 66613028, 63817014, 63828017, and 66613008; and the entirety of 66613005.

Ms. Stacey Love Page 2 January 12, 2017

A post-survey report detailing the results of this season's survey will be submitted to the USFWS within 45 days of survey completion.

If you have any questions concerning the contents of this pre-survey notification letter, please contact me at (619) 308-9333, extension 118, or by e-mail at bogg@reconenvironmental.com.

Sincerely,

Brenna LA

Brenna Ogg Senior Biologist TE-134338-3, SC-9997

#### BAO:jg

cc: Darren Genova, City of San Diego Gretchen Eichar, City of San Diego

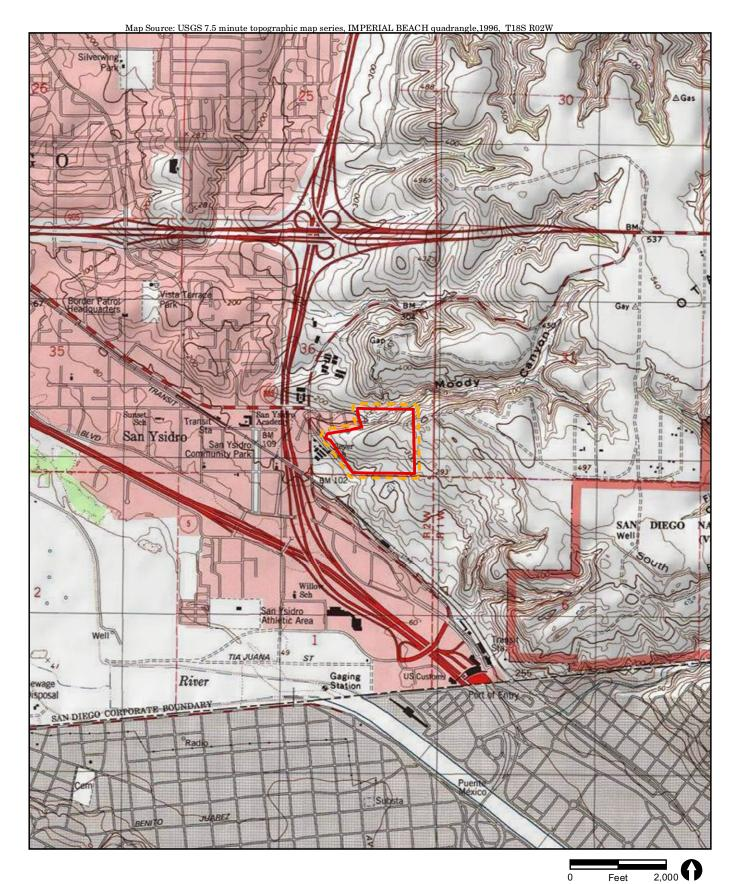
#### **References Cited**

U.S. Fish and Wildlife Service

2014 Quino Checkerspot Butterfly Survey Guidelines. December 15.

U.S. Geological Survey

1996 Imperial Beach Quadrangle 7.5-Minute Topographic Map.




Project Boundary Survey Area

FIGURE 1 Beyer Park Development Project 2017 Quino Checkerspot Butterfly Survey Location on USGS Map

RECON M:\JOBS5\8359\common\_gis\Fig1\_qcbpsrvy.mxd 1/9/2017 sab







## FIGURE 2

Beyer Park Development Project 2017 Quino Checkerspot Butterfly Survey Location on Aerial Photograph

# RECON

#### An Employee-Owned Company

December 22, 2016

Ms. Stacey Love Recovery Permits Coordinator Carlsbad Fish and Wildlife Office 2177 Salk Avenue, Suite 250 Carlsbad, CA 92008

#### Reference: Pre-Survey Notification of Wet Season Fairy Shrimp Surveys for the Beyer Park Development Project – **Request for Waiver of 15-day Notification** (RECON Number 8359)

Dear Ms. Love:

This letter is to notify the U.S. Fish and Wildlife Service (USFWS) of our intent to conduct wet season surveys for sensitive vernal pool branchiopods, including San Diego fairy shrimp (*Branchinecta sandiegonensis*) and Riverside fairy shrimp (*Streptocephalus woottonii*). Surveys will be conducted within the proposed Beyer Park Development Project site, located in the communities of San Ysidro and Otay Mesa in the city of San Diego, California (Figures 1 and 2). Survey results will be used to assess potential project impacts and identify appropriate avoidance, minimization, and/or mitigation measures. As multiple substantial (greater than 0.50 inch) rain events have already occurred this season, resulting in ponding within known vernal pool complexes in San Diego County, we are requesting a waiver of the 15-day notification. With your authorization, we propose to conduct the first survey on December 29, 2016.

Although the project site does not include any known vernal pool complexes, during a previous biological survey, two depressions with signs of ponding were observed within the project site. The surveys will focus on these two depressions. However, if other ponded depressions are observed within the project site during the course of the surveys, these depressions may be included. Brenna Ogg (TE-134338-3) will serve as the lead biologist/surveyor. Other surveyors may include Kayo Valenti, Anna Bennett, and Wendy Loeffler (TE-797665-9); Darin Busby (TE-115393-3); Melissa Busby (TE-080779-2); and Erik LaCoste (TE-027736-5). However, personnel conducting these surveys are subject to change based on staff availability. Any changes or adjustments to staff would be reported in the post-survey report. Surveys will be conducted according to the current USFWS Survey Guidelines for the Large Listed Branchiopods (USFWS 2015).

Name of project:	Beyer Park Development Project
Location:	The 44-acre project site is located on undeveloped City of San Diego park land, southeast of the eastern terminus of Beyer Boulevard in the city of San Diego. The project site is found in the southeast quarter of Section 36, Township 18 South, Range 02 West, of the U.S. Geological Survey 7.5-minute topographic map, Imperial Beach quadrangle (see Figure 1; U.S. Geological Survey 1996).
Survey Area/Acreage:	The areas to be surveyed comprise two depressions observed during a biological survey conducted on June 13, 2016 (see Figure 2). The actual survey area will be documented in the post-survey report.
Assessor's Parcel Numbers (APN):	The survey area comprises APNs 63817018, 63817019, and 63807071.

Ms. Stacey Love Page 2 December 22, 2016

A post-survey report detailing the results of this season's survey will be submitted to the USFWS within 90 days of survey completion.

If you have any questions concerning the contents of this pre-survey notification letter, please contact me at (619) 308-9333 x118, or by e-mail at bogg@reconenvironmental.com.

Sincerely,

Brenna for

Brenna Ogg Senior Biologist TE-134338-3

BAO:sh

cc: Darren Genova, City of San Diego Gretchen Eichar, City of San Diego


#### **References Cited**

U.S. Fish and Wildlife Service

2015 Survey Guidelines for the Large Listed Branchiopods. May 31.

U.S. Geological Survey

1996 Imperial Beach Quadrangle 7.5-Minute Topographic Map.



RECON M:JOBS5\8359\common\_gis\Fig1\_psvy.mxd 12/21/2016 sab





Project Boundary Depressions to be Surveyed



### FIGURE 2

Beyer Park Development Project 2016-2017 Wet Season Fairy Shrimp Survey Location on Aerial Photograph RECON

#### An Employee-Owned Company

July 17, 2017

Ms. Stacey Love Recovery Permit Coordinator U.S. Fish and Wildlife Service 2177 Salk Avenue, Suite 250 Carlsbad, CA 92008

## Reference: Results of the 2017 Quino Checkerspot Butterfly Presence/Absence Survey for the Beyer Park Development Project (RECON Number 8359)

Dear Ms. Love:

This letter is to notify the U.S. Fish and Wildlife Service (USFWS) of the results of the 2017 focused presence/absence survey for the federally endangered Quino checkerspot butterfly (*Euphydryas editha quino*; QCB) conducted for the City of San Diego's Beyer Park Development Project (project). The survey methods, site assessment, and survey results are discussed in detail below. No QCB were detected within the project survey area during 2017 presence/absence surveys.

The 44-acre project site is located east and southeast of the eastern terminus of Beyer Boulevard in the community of San Ysidro in the City of San Diego, California (Figures 1, 2, and 3). The project site is found in the southeast quarter of Section 36, Township 18 South, Range 02 West, of the U.S. Geological Survey 7.5-minute topographic map, Imperial Beach quadrangle (see Figure 2; U.S. Geological Survey [USGS] 1996). The project site comprises Assessor's Parcel Numbers (APNs) 63817018, 63817019, and 63807071.

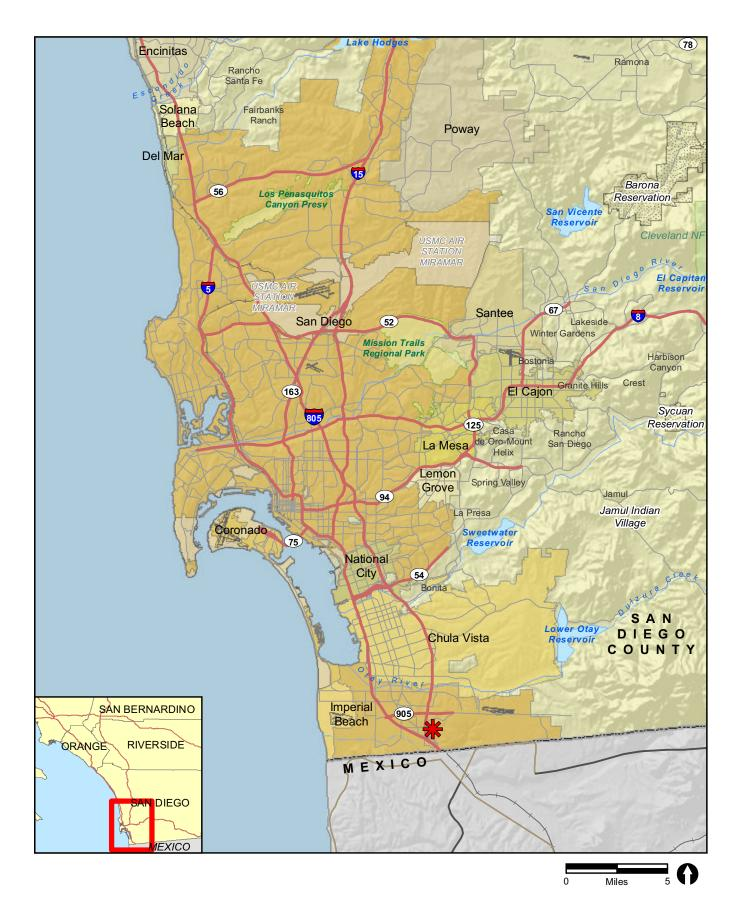
USFWS recommends that site assessments be conducted for all projects within the QCB's potential range (USFWS 2014) to determine if a site contains areas where QCB surveys are recommended. Areas excluded from surveys include orchards, developed areas, infill parcels, active agricultural fields, and areas of closed canopy woody vegetation, such as dense forest, riparian vegetation, and shrublands (USFWS 2014). The project site is within QCB Survey Area as designated by the USFWS survey guidelines (USFWS 2014) and supports vegetation recommended for QCB surveys by USFWS.

Prior to March 3, 2017, right of entry had not been granted for any off-site land within the 100-foot survey buffer. Thus, at the time of the site assessment and first two focused surveys, only areas within the project boundary were accessible. The survey area was expanded to include the majority of the 100-foot buffer to the north and east (i.e., adjacent portions of the County of San Diego's Furby–North Preserve) on March 3, 2017, when right of entry was granted for that parcel.

#### **QCB Biology**

QCB, a member the brush-footed butterfly family (Nymphalidae), was federally listed as endangered in January 1997 (USFWS 1997). It is one of 12 subspecies of the *Euphydryas editha* checkerspot and was formerly known as *E. e. wrightii*.

Historically, QCB ranged from Los Angeles and western San Bernardino counties; south through Orange, western Riverside, and San Diego counties; and into northern Baja California, Mexico. As of 2010, QCB were known to occur in portions of southwestern Riverside County, southern San Diego County, and northern Baja California (Faulkner and Klein 2010). Both the larval and adult stages have specific habitat requirements, and habitat loss and degradation are considered the cause of the dramatic decline in the



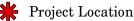




FIGURE 1 Regional Location



2,000 Feet 0



RECON M:\JOBS5\8359\common\_gis\fig2\_NCS.mxd 6/23/2017 sab

Man

Source

USGS

minute topographic map series.

FIGURE 2 Project Location on USGS Map








FIGURE 3 Habitat Assessment and Survey Area Ms. Stacey Love Page 5 July 17, 2017

species. These habitats have been impacted due to development, invasive non-native vegetation, overgrazing, poorly planned fire management practices, extreme adverse weather, over-collection by butterfly collectors, and off-road vehicles (USFWS 1997).

The QCB's distribution is defined primarily by that of its primary larval host plant, dot-seed plantain (Plantago erecta). Female QCBs have also been observed depositing eggs on woolly plantain (Plantago patagonica), white snapdragon (Antirrhinum coulterianum), thread-leaved bird's-beak (Cordylanthus rigidus), purple owl's clover (Castilleja exserta), and Chinese houses (Collinsia sp.) (USFWS 2014; Faulkner and Klein 2010). Adults use a variety of low-growing annuals that bloom during the QCB flight period as nectar sources, including goldfields (Lasthenia spp.), popcornflower (Cryptantha and Plagiobothrys spp.), gilia (Gilia spp.), ground-pink (Linanthus dianthiflorus), chia (Salvia columbariae), wild onion (Allium spp.), lomatium (Lomatium spp.), goldenstar (Bloomeria and Muilla spp.), and varrow (Achillea millefolium) (USFWS 2002; Faulkner and Klein 2010). Some native perennials, including California buckwheat (Eriogonum fasciculatum), sugar bush (Rhus ovata), and skunk bush (Rhus aromatica), are also utilized (Faulkner and Klein 2010). QCB will use a variety of sparsely vegetated habitats, including open coastal sage scrub and chaparral, vernal pool complexes, oak woodland, and desert pinyon-juniper woodland. Densely vegetated areas and extensive open grasslands are not known to support QCB (Mattoni et al. 1997). Quino checkerspot butterfly exhibits a preference for low-growing vegetation interspersed with barren spots, as its thermodynamic needs require it to avoid shaded areas and flight below the canopy level (Osborne and Redak 2000; USFWS 2002).

Typically, there is one adult generation of QCB per year, with a four- to six-week flight period beginning between mid-February and early March and continuing through May (Faulkner and Klein 2010), although the timing of the flight period can vary considerably from year to year depending on rainfall and temperature patterns. Adult life span averages 10 to 14 days, and emergence is staggered (USFWS 2002). The full life cycle of a QCB includes egg, larva, pupa, and adult – with larval stages divided into five to seven instars. Adult QCBs spend their time searching for mates, feeding on nectar, defending territories, basking in the sun, and in the case of females, searching for sites to deposit eggs (USFWS 2002).

#### Methods

#### Site Assessment Methods

RECON biologist Brenna Ogg conducted a site assessment within the project boundary on February 9, 2017, to identify suitable QCB survey areas, as defined in the USFWS survey guidelines and the recovery plan (USFWS 2014 and 2003, respectively). Ms. Ogg is authorized to conduct presence/absence QCB surveys under USFWS 10(a)(1)(A) permit TE 134338-3. Suitable QCB survey areas and populations of larval host plants were mapped in the field, using either a sub-meter accuracy global positioning system unit or by hand on a one-inch-equals-200-feet color aerial photograph of the site flown in July 2016.

At the time of the site assessment, right of entry had not been granted for any of the off-site properties within the 100-foot survey buffer. Habitat suitability of these off-site properties was assessed from the edge of the project boundary where visual line-of-sight was possible and by interpretation of aerial photography where it was not (i.e., the top and east-facing portions of hills to the east of the project site).

Right of entry was granted to the County's Furby–North Preserve parcel (APN 639-070-74) on March 3, 2017, allowing for direct access to the majority of the 100-foot buffer to the north and east. During the first subsequent focused survey (i.e., on March 9, 2017), the habitat suitability determinations made during the initial site assessment were confirmed for all areas within this portion of the off-site survey buffer.

#### Presence/Absence Survey Methods

Presence/absence adult flight season surveys for QCB were conducted in accordance the Quino Checkerspot Butterfly Survey Guidelines (USFWS 2014) by RECON biologists Brian Parker and Alex Fromer under Ms. Stacey Love Page 6 July 17, 2017

USFWS 10(a)(1)(A) permit TE 797665 and Diana Saucedo under USFWS 10(a)(1)(A) permit TE 221287-1. Weekly surveys were conducted starting the third week of February 2017. As no QCBs were observed, surveys continued weekly until the end of the season, which is defined as the second Saturday in May (Table 1).

201	7 QCB Surve	ey Dates, Pers	Table 1 onnel, Times, Condition	ns, and Acres Surveyed p	er Hour
			Beginning Time and	Ending Time and	Acres/
Date	Survey	Personnel	Conditions	Conditions	Hour
02/9/17	SA	BAO	11:15 А.М.	4:10 р.м.	n/a
02/21/17	QCB #1	BDP	9:00 A.M.; 64° F;	2:15 p.m.; 71° F;	
	·		winds 0-2 mph	winds 4-8 mph	8.3
			0% cloud cover	50% cloud cover	
03/1/17	QCB #2	BDP	9:30 a.m.; 62° F;	2:40 p.m.; 70° F;	
	·		winds 4-6 mph	winds 6-7 mph	8.4
			0% cloud cover	0% cloud cover	
03/09/17	QCB #3	BDP	9:15 a.m.; 74° F;	2:00 p.m.; 73° F;	
	·	DGS	winds 0 mph;	winds 8-10 mph;	5.1
			5% cloud cover	0% cloud cover	
03/14/17	QCB #4	BDP	9:30 A.M.; 73° F;	3:00 P.M.; 76° F;	
-	Ĩ		winds 1–3 mph;	winds 8-10 mph;	8.8
			25% cloud cover	10% cloud cover	
03/21/17	QCB #5	BDP	9:25 A.M.; 62° F;	1:00 P.M.; 72° F;	
	-u	DGS	winds 3-5 mph;	winds 4-6 mph;	6.9
			5% cloud cover	15% cloud cover	
03/28/17	QCB #6	DGS	10:00 A.M.; 68° F;	2:00 p.m.; 74° F;	
	- <b>U</b>	APF	winds 0-1 mph;	winds 4-6 mph;	6.1
			0% cloud cover	0% cloud cover	
04/04/17	QCB #7	DGS	10:00 A.M.; 65° F;	1:40 p.m.; 68° F;	
	- <b>U</b>	APF	winds 1-3 mph;	winds 4-6 mph;	6.6
			0% cloud cover	00% cloud cover	
04/11/17	QCB #8	BDP	9:50 A.M.; 63° F;	1:55 P.M.; 72° F;	
		DGS	winds 0-1 mph;	winds 4-7 mph;	6.0
			0% cloud cover	0% cloud cover	
04/18/15	QCB #9	BDP	9:25 A.M.; 73° F;	2:45 p.m.; 77° F;	
			winds 5-7 mph;	winds 4-8 mph;	9.1
			50% cloud cover	5% cloud cover	
04/24/15	QCB #10	BDP	10:00 A.M.; 71° F;	1:25 p.m.; 73° F;	
		DGS	winds 3-6 mph;	winds 5-70 mph;	7.1
			75% cloud cover	60% cloud cover	
05/1/17	QCB #11	BDP	9:00 A.M.; 72° F;	12:25 P.M.; 78° F;	
			winds 5-7 mph;	winds 6-8 mph;	
			0% cloud cover	0% cloud cover	
		DGS	9:30 A.M.; 74° F;	12:25 P.M.; 78° F;	7.7
			winds 5-7 mph;	winds 6-8 mph;	
			0% cloud cover	0% cloud cover	
05/11/17	QCB #12	BDP	8:40 A.M.; 64° F;	12:00 P.M.; 73° F;	
			winds 0-2 mph;	winds 8-12 mph;	
			25% cloud cover	35% cloud cover	
		DGS	9:00 A.M.; 63° F;	12:00 P.M.; 73° F;	7.7
		200	winds 0-1 mph;	winds 8-12 mph;	
			10% cloud cover	35% cloud cover	
SA = Site	Assessment; G	CB = Quino ch	eckerspot butterfly		
1 1	<b>E</b> 1 1 1		l; mph = miles per hour		

Ms. Stacey Love Page 7 July 17, 2017

At the start of the survey period, right of entry had not been provided for any off-site properties. On March 3, 2017 (prior to Survey 3), right of entry was provided for the County of San Diego's Furby–North Preserve parcel; however, right of entry was not granted for any other adjacent parcels, which are all private property. Thus, for Surveys 1 and 2, the survey area consisted of 43.5 acres of suitable QCB habitat within the 44-acre project site, and thereafter, the survey area increased to 48.6 acres of suitable habitat within the project site and surrounding 100-foot buffer to the north and east. All potentially suitable QCB habitat was surveyed while walking at a slow pace, and all butterfly species and blooming plant species were noted during each visit. Field notes are provided in Attachment 1.

#### Results

#### Site Assessment

Within the QCB survey area, elevations range from 120 feet above mean sea level in a drainage in the northwestern portion of the survey area to 396 feet above mean sea level on a hill in the eastern portion of the survey area. The northern and eastern portions of the survey area are characterized by two large hills, separated by Moody Canyon, which runs east-west through the northern portion of the survey area. The steep north-, south-, and west-facing slopes associated with these hills transition in the south and west into multiple terraces, with a steep manufactured slope along the western edge. A large portion of the vegetation within the survey area has been subjected to recent and historic disturbance and unauthorized activity (e.g., off-highway vehicle use, pedestrian traffic, transient camps).

Vegetation communities/land cover types (following Holland 1986 as updated by Oberbauer et al. [2008] and City of San Diego [2012]) within the survey area include Diegan coastal sage scrub (including disturbed), maritime succulent scrub (including disturbed), disturbed land, and urban/developed land. The total area of suitable QCB habitat within the survey area, including habitat within the off-site Furby–North Preserve, is approximately 48.6 acres (see Figure 3); this includes all Diegan coastal sage scrub, the majority of the maritime succulent scrub, and disturbed land on-site. Areas excluded from the QCB survey include a dense patch of cactus-dominated maritime succulent scrub on a south-facing slope in the northern portion of the site, a closed-canopy patch of mule fat scrub in the northwestern portion of the site, and all urban/developed areas. Vegetation communities included in the survey area are described in detail below.

Diegan coastal sage scrub is present in the western portion of the survey area and in a small portion of Moody Canyon in the northern portion of the survey area. In the western stands, the Diegan coastal sage scrub comprises a mix of California buckwheat, California sagebrush (*Artemisia californica*), broom baccharis (*Baccharis sarothroides*), and laurel sumac (*Malosma laurina*). Vegetation cover is generally above 70 percent, and typical shrub height is between two and four feet with the occasional taller laurel sumac and broom baccharis. The Diegan coastal sage scrub that occurs along Moody Canyon in the northern portion of the survey area is taller, denser, and dominated by lemonade berry (*Rhus integrifolia*).

Disturbed Diegan coastal sage scrub occurs along the manufactured slope at the edge of the project boundary, in a swale at the northwestern edge of the project boundary, and in other scattered areas that show sign of previous human-caused soil disturbance and ongoing disturbance from unauthorized pedestrian activity and dumping. The species composition is similar to the undisturbed stands of Diegan coastal sage scrub. However, the overall vegetation density and height are lower, and there is a greater occurrence of non-native plant species including acacia (*Acacia* sp.), saltcedar (*Tamarix ramosissima*), tree tobacco (*Nicotiana glauca*), castor bean (*Ricinus communis*), and non-native grasses.

Maritime succulent scrub is the dominant vegetation community within the survey area. In the northwestern portion of the survey area, the maritime succulent scrub is dominated by coast cholla (*Cylindropuntia prolifera*) with waterjacket (*Lycium andersonii*), California box-thorn (*L. californicum*), cliff spurge (*Euphorbia misera*), and jojoba (*Simmondsia chinensis*) occurring as common species. The combined vegetative cover of cactus and shrub species is at or above 75 percent, and typical shrub height is between two and four feet. Throughout the remainder of the maritime succulent scrub in the survey area, the coast

Ms. Stacey Love Page 8 July 17, 2017

cholla occurs in scattered patches; common shrub species include San Diego bur-sage (*Ambrosia chenopodiifolia*), jojoba, cliff spurge, coast prickly pear (*Opuntia littoralis*), California buckwheat, San Diego viguiera (*Bahiopsis laciniata*), California sagebrush, and fish-hook cactus (*Mammillaria dioica*).

Similar to the disturbed Diegan coastal sage scrub, the disturbed maritime succulent scrub occurs in areas that have been subjected to human-caused disturbance and non-native plant species invasion. The species composition is similar to the undisturbed stands of maritime succulent scrub. However, the overall vegetation density and height are lower, and there is a greater occurrence of non-native plant species including acacia, fountain grass (*Pennisetum setaceum*), garland daisy (*Glebionis coronaria*), and non-native grasses.

Disturbed land consists of a complex of dirt roads and unauthorized off-road vehicle trails traversing the site, as well as a series of open areas characterized by exotic vegetation. The vegetated portions of disturbed land are dominated primarily by garland daisy and Russian thistle (*Salsola tragus*), with scattered non-native grasses. A large saltcedar is present in a terminal depression at the west end of Moody Canyon in the western portion of the site.

#### Presence/Absence Surveys

One larval host plant species, dot-seed plantain, was observed in patches ranging in size from approximately 50 to over 1,000 individuals throughout the survey area (see Figure 3). Most of these patches were located within maritime succulent scrub on the hills in the central and eastern portion of the survey area; however, three small patches were found in disturbed Diegan coastal sage scrub in the western portion of the survey area. Generally, the dot-seed plantain was found in openings in scrub habitats, in areas with moderate native wildflower cover. Despite the many signs of disturbance, the survey area supports a substantial number of potential nectar sources, including known nectar sources such as *Allium*, *Amsinckia*, *Cryptantha*, *Dichelostemma*, *Eriogonum*, *Lasthenia*, *Linanthus*, and *Plagiobothrys* species. A list of flowering plants observed during the protocol surveys is presented in Table 2.

Table 2 Flowering Plants within	Table 2Flowering Plants within the Survey Area							
Scientific Name	Common Name							
Acmispon strigosus	bishop's lotus							
Allium haematochiton	red-skin onion							
Ambrosia chenopodiifolia	San Diego bur-sage							
Amsinckia menziesii	rancher's fiddleneck							
Bahiopsis laciniata	San Diego viguiera							
Brassica nigra	black mustard							
Camissoniopsis bistorta	California sun cup							
Cryptantha sp.	cryptantha							
Daucus pusillus	rattlesnake weed							
Deinandra conjugens	Otay tarplant							
Deinandra fasciculate	fascicled tarweed							
Delphinium parryi	blue larkspur							
Dichelostemma capitatum	blue dicks							
Encelia californica	California encelia							
Erodium cicutarium	red-stem filaree							
Eriogonum fasciculatum	California buckwheat							
Eriophyllum confertiflorum var. confertiflorum	long-stem golden-yarrow							
Glebionis coronaria	garland daisy							
Hirschfeldia incana	short-pod mustard							
Lasthenia gracilis	common goldfields							
Linanthus dianthiflorus	farinose ground pink							

Table 2							
Flowering Plants within t	the Survey Area						
Scientific Name	Common Name						
Logfia gallica	daggerleaf cottonrose						
Lupinus truncatus	collar lupine						
Mammillaria dioica	fish-hook cactus						
Medicago polymorpha	California burclover						
Melilotus sp.	sweet clover						
Mesembryanthemum crystallinum	crystalline iceplant						
Nemophila menziesii	Menzies' baby blue-eyes						
Nuttallanthus texanus	blue toadflax						
Oncosiphon piluliferum	stinknet						
Oxalis sp.	oxalis						
Papaver heterophyllum	wind poppy						
Pectocarya sp.	pectocarya						
Peritoma arborea	bladderpod						
Phacelia cicutaria	caterpillar phacelia						
Phacelia grandiflora	giant-flowered phacelia						
Plantago erecta	dot-seed plantain						
Plagiobothrys sp.	popcornflower						
Pseudognaphalium biolettii	bicolor cudweed						
Sonchus asper	prickly sow thistle						
Verbena menthifolia	mint-leaf vervain						

A total of 1,360 butterfly observations, representing a minimum of 27 butterfly species, were recorded during the 2017 presence/absence surveys; however, QCB was not detected (Table 3). Habitat within the survey area was generally suitable for QCB despite the high level of human-caused disturbance in some areas. The most common species observed was cabbage white (*Pieris rapae*), which generally increased in numbers throughout the survey period. Pacific Sara orangetip (*Anthocharis sara sara*) was also very abundant in the survey area, and showed a peak population in Weeks 7 and 8. Other common butterflies included funereal duskywing (*Erynnis funeralis*), which was present in moderate numbers throughout the survey period, western tailed blue (*Everes amyntula*), which was most common in the middle portion of the survey period, and western pygmy blue (*Brephidium exile*), which peaked in Weeks 8 and 9.

If you have any questions, please feel free to contact me at bparker@reconenvironmental.com or at 619.308.9333 extension 109.

Sincerely,

Brian Parker Biologist/Associate Project Manager

BDP:eab

cc: Darren Genova, City of San Diego Gretchen Eichar, City of San Diego Justin Garcia, California Department of Fish and Wildlife

		Table				•							
Butterflies Observed within the Survey Area Survey Number													
Scientific Name	Common Name	1	2	3	4		6	$\frac{1}{7}$	er 8	9	10	11	12
N/A	unidentified white	1	<u> </u>	1	3	2	6	12	0	9	10		8
N/A	unidentified blue			1	0	<u></u>	0	8					0
Anthocharis cethura	desert orangetip	+					5	15	3				+
Anthocharis sara sara	Pacific Sara orangetip	+	3	8	4	11	34	37	$\frac{3}{37}$	33	23	7	1
	Behr's metalmark		5		4	5	8 8	57	18	- 33 - 9	$\frac{25}{7}$	3	
Apodemia mormo virgulti		+		1	~								4
Brephidium exile	western pygmy blue			7	5	8	8	2	13	12	9	25	16
Callophrys augustinus	brown elfin					2							
Chlosyne gabbii	Gabb's checkerspot							1					
Coenonympha california california	common California ringlet		1										
Colias eurytheme	orange sulphur	<u> </u>										10	6
Colias sp.	unidentified sulphur										2	3	3
Danaus plexippus	monarch					1							
Erynnis funeralis	funereal duskywing			12	5	21	18	9	12	7	9	6	16
Everes amyntula	western tailed-blue								27	24	22	20	19
Glaucopsyche lygdamus australis	southern blue	1				4	7	22		4			
Hylephila phyleus muertovalle	fiery skipper												1
Icaricia acmon	Acmon blue	1	4				1			2	13	5	1
Junonia coenia grisea	common buckeye								1	2		1	1
Leptotes marina	marine blue								1	3	8	4	
Limenitis lorguini	Lorquin's admiral					1							
Nymphalis antiopa	mourning cloak		1									2	4
Papilio eurymedon	pale swallowtail	-											5
Papilio zelicaon	anise swallowtail	1		2	1	1		2	3	3	3	10	21
Pieris rapae	cabbage white			1	4	12	20	37	31	32	35	98	97
Pontia sisymbrii	spring white								7	3	2	2	47
Pyrgus communis	checkered skipper									-		1	4
Strymon melinus	gray hairstreak			1		2			2		5	5	
Vanessa sp.	unidentified lady	1		+ <b>·</b>		-	3		-				2
Vanessa annabella	west coast lady			4	3	5	1	1	2	3	5	3	4
Vanessa atalanta rubria	red admiral	+		-		Ŭ	2	-	-		Ŭ	3	9
Vanessa cardui	painted lady	+	2	10	3	4	8	2			1	0	
	TOTAL	4	11	47	28	<sup>4</sup> 79	121	155	157	137	144	208	269

Ms. Stacey Love Page 11 July 17, 2017

# Certification

I certify that the information in this survey report and attached exhibits fully and accurately represent my work.

Date: July 17, 2017

Signed:

Brian Parker, Biologist/Associate Project Manager USFWS Permit #TE 797665 Report Author and Surveyor

Other Surveyors:

h Tu

Signed:

Alexander Fromer, Biologist USFWS Permit #TE 797665

Signed:

Diana Saucedo, Biologist USFWS Permit #TE 221287-1

Brenna

Signed:

Brenna Ogg, Senior Biologist USFWS Permit #TE 134338-3

Ms. Stacey Love Page 12 July 17, 2017

# **References Cited**

### Faulkner, David K. and Michael W. Klein

2010 Sensitive Butterflies of San Diego County, California. A Workshop Focusing on Nine Local Species.

## Holland, R. F.

- 1986 Preliminary Descriptions of the Terrestrial Natural Communities of California. Nongame-Heritage Program, California Department of Fish and Game. October.
- Mattoni, R., G. F. Pratt, T. R. Longcore, J. F. Emmel, and J. N. George
  - 1997 The Endangered Quino Checkerspot Butterfly, *Euphydryas editha quino* (Lepidoptera: Nymphalidae). *Journal of Research on the Lepidoptera* 34: 99-118.

#### Oberbauer, T.

- 2008 Terrestrial Vegetation Communities in San Diego County Based on Holland's Descriptions. San Diego Association of Governments, San Diego. March.
- Osborne, K. H., and R. A. Redak
  - 2000 Microhabitat Conditions Associated with the Distribution of Post-Diapause Larvae of *Euphydryas* editha quino (Behr) (Lepidoptera: Nymphalidae). Annals of the Entomological Society of America 93:110-114.

## San Diego, City of

2012 San Diego Municipal Code. Land Development Manual. Biology Guidelines. Adopted September 28, 1999. Amended April.

#### U.S. Fish and Wildlife Service (USFWS)

- 1997 Endangered and Threatened Wildlife and Plants; Determination of Endangered Status for the Laguna Mountains Skipper and Quino Checkerspot Butterfly. *Federal Register* 62(11):2313-2322, January 16.
- 2002 Endangered and Threatened Wildlife and Plants; Designation of Critical Habitat for the Quino Checkerspot Butterfly (*Euphydryas editha quino*); Final Rule. *Federal Register* 67(72):18355-18395, April 15.
- 2003 Recovery Plan for the Quino Checkerspot Butterfly (Euphydryas editha quino). Portland, Oregon.
- 2014 Quino Checkerspot Butterfly Survey Guidelines. December 15.

U.S. Geological Survey (USGS)

<sup>1996</sup> Imperial Beach Quadrangle 7.5-Minute Topographic Map.

# **ATTACHMENT 1**

Date 2/2//7Time\_ 0960/14/15 Weather 64 Location 8359 71 QCB#/ 0% 50% 4.8 5.0 angsenth Mal Par Dicapo Picklowed Sch BAR BRA Nig Der FAS Cen me Anise Jujeba Sonchus Bace Some Sisy more Acmon UNK Ero Cico Gracon Southan Blue Arter Lepidium Logy kepter PLAEREO Cyl pro CHLORGalm Cucamp non my cry Fer Log Gal Atriples Mallan Crypta Misery Jade Plant Cla Per Medicage ERS BOT NAS -Ope lit ERI FIS (stand .) (nother Aque forn .KZ Ams men Astrogales Por ERIOCENF \$ Browns Nicgla tember -Bch lac 1612 206. Salta tenniseten TAM PAR Rulon ET Foe Vul Mammaler elwin. Ene CAL = Cam issoniops is FERVIR An me Hor Inc. Pecto cango ROAD CAPI the Rain .

Ho the Weather 0930 Date 3 117 Time Location beyen Park QCB \$2 6-7 4-6 0/0 Notes Son Asp " Atriplex Butterflus Shen OT DIC CAP. Mes 12 Chrysjenth JON OLE Bra Nig SASTRA Acmon : HIRINC UPA COO LINDIA " Cylopu (An Ams Mor Chiller Mourn Clock " VOJOBA LepNit Epo CK Plago . Brylet CON ME LA PER-Lac Ser ENelipe RICCOM SCHBAR. CHIA Frever ARTCAN BASA Areinepsis BMP March Avena BAHLAC Medicage O'XALIS" Motorcycle + SUV RW INT LogbAr BacSAR Rasel Astragelio ERITAS NICELA Fer Vir MamDR bendegraf h Agar sp. Fancio Derfas Carm 1550 uspen Contra Was fol FCMRUT

P

Date 3/9/17 Time Weather \_\_\_\_\_\_ Location Bayer femb 048 \$3 0915 1400 74 730 5% a Oloce Plants Owph 8-10mgh BaNg 12:03=2780 mes 1 Ungsont Die CAR : Sch for promad CABBW " Cyl Cel Hirline Ams MEN" Son ASP PL L' BAH LAZ Mar Vul Rowint Thes cm Rygm Bt? Plague . Der for bac gal the cro Pse (Light) Wht " WCL " Mison For VUI Jelota Astronaho Cen nel FDW :: Avera. bac sar Behr MM Atryles Ric Com Anise SI" Bro Pir. Mam Do And Cal Cam BLON 69515 Dis cu Phaelie (or (sr) Nichca Crypt " Liphis Log GAL EALPAS, Solanum (bish) Sal ka Leparts met Ind Marma Lamarika Horpson Clayfor OXA Res. C EROBOT CERCOD Filed San de Rite in the Rain

8359 QCB=#3 12:15 79 4-6 2:00 73 7-10 RGMY BLUE FUN DISKY MING SHRA ORANZETIP WEST COAST LAPY GRAYHAIRSTEEAK PAINTED LADY MISE SMAUDWTAIL	03/09/17 5°/0 cc 30P 5070 cc DGS Smmy III HIII III III III III III	8359 QCB # 3 03/09/17 Astragallys #8 CSS Mallotus SB Jotus Scephnus #3 Anaphalium #3 phintago ercecta 8 Anaphalium #3 phintago ercecta 8 Charson SB 50 plants Charson B + 50 pla
SPIHNX MOTH II	WILDLIFE INC- GRRO CAGN+	

1500 Weather 0930 Location Berger 76 73 2-19 1-3 Notes No% 750/1 Amsine bie " Plagio 4 Cry Chaenactio SARA : SALCO White :. Dic CAP . FUN DW 1; Lin Dr. Pha Cic CABBW :: Pygny BI: Plantage Camesomopsis LUPINUS SKIMM ERIFAS PL :-ANISE " Rite in the Rain

Date 3 2 Time Weather 0725 13 05 Location Seyer HJ 62° 5761 10-15 Plents Butte Gle COF Sel fra Lou Pygmy :- Unid W: Lolium Jojoba. pres 1 SARA OF 1: mesory Jucket bac sol Southan B. Lup sue Bautor Banig CABBW: Behri: Cyl cal Cennel FON DW ET BMP Schbar WCL " Fre vul 1/2 580 Nicgh Pse cal Bro dia Log gal Jal yo Eri Jas Pra (tou?) Emm Rn Rumex Renset Bra (tou?) Boosson Opy Lit 150 Men Rucon Mehlots Astragales Lamarchie Liverwat Sel Cen Layoul Articles Delispic Plays Mir ar Acomyla Sch Mol Minory Alaere Lup (long) Atriplex Rhoint CRY lor Ans Men . Son de lectocarju telmth, Phacis Manneton Cor Fil Cracon Aorden De for Son ASP Cheeper Mallar MAMDio DICCAP Shipul Acao LepNIT Avena Buh la- par Pus CaMISS\_ Rite in the Rain

8359 QCB 5: BEYER BLVD 03/21/17	03/21/17 QCB5:8359
9:25 62°F 6-1 50/0 CC B:05 72°F 4-6,89 10-1500 CC	host piants nectar plants
monarin	Piaere (FB) Annsi int (FB) prev. distance in Bras. nig. FB
pehrismetalmank II Sava brangetip ###1 pignmy blue ##	Driffer Chyptantina FB NNG NN-Forbs Piagoo FB DESS habitat Ero cic FB
Cabbage unite ###### WC Lary NI	Nemophila FB Phac FB
Functial Linsky wing THT HIT III Anise swallowtail I Longuists admiral. I	Mellind FB Alli hema FB (F3) X Las cal (SB)/44 dia
painted lady IIII brownelfin II grey halvstreak II	Lucehrybip (SB) CSS habitat
Gouthern blue III	Emme pendivarp. (SB) Crypto chists w Craccon Cryp. Sp. Scapplant Explore
Northeast side 10:45 6677 0-low BF activity 0-1 mpn 670a	Bahippsis lac (SB) Papa hete (FB)
South west side 12:00 150F 4mpn, 6mpn gust 0-low BF act.	Incidential milal, fe (sensitive) CAUK CAUK CAAN CAAN Guaploic (FB)

PROJECT NAME (JN XXXX) QCB Focused Surveys YEAR Date: 3/23/17 Grid/Map #: \_\_\_\_\_\_ Survey Week #: \_\_\_\_\_

Starting conditions: 7	Time:	10:10	Temp (oF): _	65	Cloud Cover:	0%	Wind Speed: _	0-1 n PH
Ending Conditions:	Time: _	2:00	Temp (oF):	74	Cloud Cover:	~`.	Wind Speed:	4-6-16-08

Butterflies Observed	# Obs (general tally)	Host & Potential Nectar Plants	Phenology*
SARA'S O.T.	HTILHTI	Plantago erecta (Observed: 6/N)	FB
LADY SP.	(1)	Castilleja exserta (Observed: Y / N)	
PYGNY BLUE	uu -	Plantago patag. (Observed: Y / N)	
BEHRY MM	11	Antirrhinum coult. (Observed: Y / N)	
WHITE JP.	HATI	Cordylanthus rig. (Observed: Y / N)	
DUSKY SP.	Ĩ.v.	Collinsia heter. (Observed: Y / N)	
S. BLYE	UHT .	Lasthenia gracilis (Observed: Y / N)	
W.C. BADY	(	Layia sp. (Observed: Y / N)	
ANZSE ST.	1	Cryptantha sp. (Observed: () N)	FB
PAINTED MOY	(	Allium sp. (Observed: 🌒 N)	PB
		Linanthus dianth. (Observed: Ø/ N)	FB
		PSEUDOGNA	FB
		LOT JOD	÷\$
		FILAGO	FØ
		ERT FAT	573
		LUPINE	<del>F</del> B
		CRYSANTHEMYM	FB
		BAHIOPSIS	FB
		DICHELOSTEMA	FB
		AMJINICIA	FB
		NUT TEX	FF
		ALLENC CAL	FTJ
	·····		1
		( ) (DD) deer	

\*Notes regarding if vegetative (V), starting to bloom (SB), full bloom (FB), fruits and flowers (FF), post-bloom (PB), dessicated (D)

General Notes (include any details on QCB observed and photographs taken as appropriate):

prove destruction the the	359 400#6	BEYER 032817,
10:00 4800 01 10 082817		DGS APF
D. CO OF OTMON OFOC	nost plant	necter plant
10:00 68°F O-Imph 0% occ 14:00 74°F 4-6, 98 070 CC		
	Pla ere (7B)	annisanthanum sp.
Safety audit 11:45-12:15 onsite inhabita	almost drying up.	
	GPS mapped @ NIM	Madi Dali
Cabbage white HETTHETT	connerofsite	Erocic
readmiral 1	Crypto crusts pres	
Sara orangetio the tit tit III	Cras con	Actic -
santed a v Htt 11	open patches in kar	Acmo alah
pigmy blue III	Shrubs W/ NING SPAN	
behris metalmark titl	DUMP DVI INNU SPOTS	
fanonal duskywing till tit tit	Pla ere genescenta	Bahilac Inc. cal-
descritorangetio Htt	19 ere senscenia	AVY PICA CAPI
Southern Life II	e can the of site	
	7 N-Frang slope	N-Facing Hillside
	habitat	4in dian (PB)
	SMC= MSS	Las cal (FB)
No Kas an and a state of the st	(55)	Crypto cousts in CSS
1 0 4 9 ( se the second s	PCSS	Chaccon open
		Dichonp sparke
TALLE GEOLES CLARKER AND ALLE CALLER CALLER	Have on m mapped	Laofia Plaere
	Acar Place bop.	Amsk.
h and h and h and h and h	near encampment	

PROJECT NAME (JN XXXX) QCB Focused Surveys YEAR

 Name: ALEX FROMER
 BEJER FARL

 Date: 4/4/17
 Grid/Map #: \_\_\_\_\_\_\_

Starting conditions: Time: 10:15	_ Temp (oF): <u>65</u>	_ Cloud Cover: <u>&lt;5                                   </u>	_ Wind Speed:
Ending Conditions: Time: 1330	Temp (oF): <u>6                                   </u>	_ Cloud Cover: ది సి	_ Wind Speed: <u>3 - 5 -</u>

Butterflies Observed	# Obs (general tally)	Host & Potential Nectar Plants	Phenology*
CAB. WHITE	111	Plantago erecta (Observed: $\mathcal{Q}$ / N)	FF
SARA'S OT.	UHT HIT HIT	Castilleja exserta (Observed: Y / N)	
BLUE SP.	HTTI	Plantago patag. (Observed: Y / N)	
WHITE SP.	UTI UTI	Antirrhinum coult. (Observed: Y / N)	
W.C. LADY	5	Cordylanthus rig. (Observed: Y / N)	
BEAR'S M.M.	111	Collinsia heter. (Observed: Y / N)	
PYGMY BLUE	UH1	Lasthenia gracilis (Observed: (?)/ N)	FB
DES. OT	11	Layia sp. (Observed: Y / N)	
SOUTH BLUE	1)([	Cryptantha sp. (Observed (Y) N)	FB
DUSKY SP.	î	Allium sp. (Observed: 1/ N)	FF
		Linanthus dianth. (Observed (Y)/ N)	FB
		BAHZOPSIS	Fß
		BLUE DICKES	FB
		AMSENICIA	FB
	L 18		

\*Notes regarding if vegetative (V), starting to bloom (SB), full bloom (FB), fruits and flowers (FF), post-bloom (PB), dessicated (D)

General Notes (include any details on QCB observed and photographs taken as appropriate):

040417 GLBH 7, BEYERBLUD PGS, APF	SALAND CHAN HILL DAS BHD
TRACIN	Host plant Flowering Mectansp.
10:00 65°F 1-3mpn 0 70 cc	
13:40 68°F 4-6mph 0% cc	Platere- Flowenna Chryson hemin FB
Do ere (FB) Mussen hamen sp.	and fruiting - Mai poly PB
and anot since with the fit induces	Some represent. Acmo glab PB
BUTTERFLIES AND MATH O BOOMS 200	Same near anaph cal 53
COMET ON FATER FLOREN NON ON	encomponent - Balhi laci +B
Sava ovarigetip ++++++++++++++++++++++++++++++++++++	West side page Dich capi FB
Funenal duskyming Hill 11	Brang
Cabbage white	Southenn pope also pha ava. FB
Southern blue the the the	-Prusting & Fishering - Fuccal FB
Pigmy blue II	Almost abscured by Dows. FB
Behrismetalmark IIII	Lepidium apto Sam: SB
Amsesmallowtaie 11	Crust + CracCona. In dia FB
Desort granget ip till till III	Deinandira sp. now regelative Northern Dop:
Gabbischeikers pot 1	flowerup a freating
painted lary 201 11 2011 2011	Eastern pep: new pep ?? mapped don and
1446 Martin Carleto Consta 194 C25	Son flowering (510 pl.) Senescent in
Mag . Gaccon neer	old road-
Del an spale	Vissions
Sphinx moth titt book and a solution	Note: Lupines setting seed.
What Plates bog. AMSN.	Southern pacific rattlesmake.
Mean chicash phent	PUMICE BUOW GERD
	CAGNOD CAME (V) - NOMO(0, BAD 4/5/17)
	Visual on Actor (07) anno ed in paper.
	- /

Date 4/11/17 Time 0950 1335 Weather Location 5359 Beyer 3 63 5% Notes 6-1 Salfol Corongino Procepte Stinkine Ercic Rygm B Behr De Astroyales nel ind Sottlem B B ; WB Cabbage M A :.. Pse len Buckeye (5) Acm6k Dat wri Gray HS Spr Whitag L: ERI FAS HIFINC Marine B. WCL ; Branka SARA X .. Cen nel Cam issoring ANISE : DIC CAP Phalic SAH GK Ams men WP Hir Lup ?\* Cry starth Calandon -Son ASP Acn StR


Rito in the Rain

NULLAN THE ALL MUD, PIT	QUATE
CHI17 BEYER BLVD ENGEN	
1019 1019 BUSS WALL STORE OF THE	Flowering plants Nectar plants
09:50 63°F 0% 0-1mm	Toward g promis
09:50 63°F 0% cc 0-1mph 13:35 72°F 0% cc 4-7 mph	
121 0/var 4/ mph	ChrysonThoman FB/PB Lasthcal FB
	Medi pozy PB Lindia FB
RITTERTURE	Astraa aus PB
BUTTERFLIES	Gnablealy PB
A CARLE IN A CILCULATION AND A CILCULATION	Active glats FB/FAB
Cabbage white till till till till	Evio fasc SB
AMPANIAA NANGAANA MAA	ک کا
Pistory blue tit 1)	
Anse swallowtail 1	Amsu inte FB
	Lup FB
	Dich cap FB
Sava orangetip Htt HI-AI-HAP M	Sani FB
Tuschal duskyining TIT HH-11	Cryptonthasp. FB Bloomeria clevelandi
functial duckyining TITT HH- II Wanter And Andrea Willitt Western tailed	2. Cip cea,
marine blue till blue	
gray hairstreak 1	
Descr orangetip III	Food prant
Spring white III	
	Placere FF (North Facing slope only)
Theorem and the second se	Seconescrant in road
NA0001	4806
MOTT	NOTE: Noxidus weed: Oncosuphon
Corphink moth -III-	STINIKNET pululiferum
	DINNER PLANTER CAN

Date 4) 19/17 Time\_ Location beyend 9 Weather 5-7 Notes 1230.770 4.6 20% Glebionius ENCCAL Bra Nig lestone FUNDWES CABBATS DI X 12 . SAL (DL Mr-Lie HA Cic. WTBLE DAT: Cen Mel Pyging B. DS: BROCIC mel IND South B :: Buckeye ? Comusionspis SAEA OF XXXX Aom GLA MARINEB : ERI Con Behr MMIS Er fis ACMON . Dic Cap Wal :. SPA W 20 Der FAS insptastle BAN LAK Q. Anise Ster Lin Dia . PlaFer Den Pusi Las Cal. Pseudo . Lupin the BLO CRO Rite in the Rain

Date 24/7 Time Weather 000 Location Buyer Park 75% Notes (mpath Paen Con Ben Fr Crypten The Den Fers WTBA 1-MARINE CABB W A Enclas Bra Ny Bah Lac ACMON 1: Behr : FUNDN: ien mel Pygm 1: Geocie Bladdenpood GRAY HS Kem Mic SAR ADI TI Aem Gla Die CAF " Ana Apri Pha Cic SPRW ! Sinkret wer: Kelena Sal Col Ams May

Rito in the Rain



:225 Date 5/1/17 Time\_ 0980 Weather Location Bayer Park GeB# 720 0-0 Notes Del Par Amples ANISE ST WK L FARA FAS Pygmy B 1 : " Glebionis Der Fas V.SKIP " Cen Mel (Acm gk) Marine B : Cable V X X X X X: Camosson 10ps 15 GRAY 145:0 Den PUS ACMON :: Hirlpe Bah Lac Behr MM: Amb pus SPRW : ERO CIC Mourning Cloak L Bra Nia Sulfur a: Phacic WCL .. Gyptenth ANS& STAND Red Admiral : Verbena Sara OT W ERICON Buckeye Stinknet FUN DW DICCAP Ana Afr Der con sryht Pupe/reddish form Mescry Rita: HaR:

IC				L'OT	IT IT	PAU -	
8350		QLB	411		Dr.		
Quan		que	++-11		DEOLIT :		
0930	74	57	10701	ic.	HAS BAD	blooming spp-	
1230	78	6-8	0700	6			
						En Fas	
						Chrisantheman	
						Live inca	
western	tailed	blue	+++++++++++++++++++++++++++++++++++++++			Branip	
manin	epine		1			Bahi lac	
pigny	blue		-+++-++++			Delp parr	
Cabba grow h	lac taxib	NHE	1111-111-11			Perin cong	Pulled Stuketout
gray V	alvstr	cak			HT-111 .	. Ene cont.	topp of huld above
funenal	Jusky	Mng -	11)1		V		mean gate only
behvisy			1				hear gate onli- Eastside
Grang	esup		1111-1111				- Herner
noumi	ngcioc	ak	1		1		
Anise SV	vallowt	all	111				
ved ad	miral						otherspp
							Gouthern pacific vat
1.1.1.1.1.1.1							Western fence liz
							CAGN-W-Slope
							Family coming the
							south side

Date 5 11-17 Time Weather 0840 1200 640 Location 8359 DCB #12 250/6 35% 0-2 g-12mph Notes Glebion's. Dat Wri UNE W AT Buckeye Lady 5rock Air INC FUNDWAT Ery FAS WTBKA ATRIPLOX CABBWX BAL Com 12501 10psix Pygmy BZZ Sehr MM Cen Mel Cal Mae Sulfor: Der Es Bed Admirel : ! Ben Lac Capptenthe Phone Cit Lady" Mourn CLR. SPR WS: Anise ST :: WEL Orany Silfer" Rite in the Rain

HA I TOU CUAY MINE POT PPAY SUMME HMANIT 8359 LBV#2(2) QCBH12 8359 11May17 Beyertaik 63°F O-Imph/0/0cc 440 mark 35/04. 0900 O-IMPH OPace 63°F 0845 1200 0-1mp1 10 7000 63°F 2990 WSJA No LBVI observed COHA HOFI Spring white the the the the the the the the NOMO 11/1 RTHA patesnallowail the ANHO checkered white 1111 LEGO funerial dusky wing tit SAPH mourning doal 111 BUPH anise swallowtail ## +## +## 11 CATO Cava grangetip redacmiral +111+ BEUUR BUSH No host plant Nange Silfer - +++ RSHA prarry plue ### 11 065: MODO plooming: navafordates OCIMA pahilaci Guitar CAGNER phac gran acmon plue Amor west coastlady III GPTO Flery skipper