FOURTH ADDENDUM TO THE

FINAL ENVIRONMENTAL IMPACT REPORT (FEIR) FOR THE SAN DIEGO DOWTOWN COMMUNITY PLAN, CENTRE CITY PLANNED DISTRICT ORDINANCE, AND REDEVELOPMENT PLAN FOR THE CENTRE CITY PROJECT AREA (STATE CLEARINGHOUSE NUMBER 2003041001, REVISED MARCH 2006)

FOR THE PROPOSED

SAN DIEGO CIVIC CENTER COMPLEX PROJECT

June 2010

Prepared for: Centre City Development Corporation

401 B Street, Suite 400 San Diego, CA 92101

Prepared by: ICF International

9775 Businesspark Avenue, Suite 200

San Diego, CA 92131

TABLE OF CONTENTS

<u>Sect</u>	<u>ion</u>		<u>Page</u>
1.0	INTRO	DDUCTION	1
	1.1	Purpose	1
	1.2	Background	1
	1.3	CEQA Requirements	1
	1.4	Previous Environmental Documents Incorporated by Reference	2
	1.5	Project Description	
	1.6	Summary of Environmental Impacts and Explanation of the	
		Decision not to prepare a Supplemental or Subsequent EIR	6
	1.7	Conclusion	6
2.0	ENVIF	RONMENTAL SECONDARY STUDY CHECKLIST	9
	2.1	AESTHETICS/VISUAL QUALITY	11
	2.2	AGRICULTURAL RESOURCES	12
	2.3	AIR QUALITY	13
	2.4	BIOLOGICAL RESOURCES	16
	2.5	GEOLOGY AND SOILS	17
	2.6	GREENHOUSE GAS EMISSIONS	18
	2.7	HAZARDS AND HAZARDOUS MATERIALS	23
	2.8	HISTORICAL RESOURCES	26
	2.9	HYDROLOGY AND WATER QUALITY	32
	2.10	LAND USE AND PLANNING	35
	2.11	MINERAL RESOURCES	38
	2.12	NOISE	38
	2.13	POPULATION AND HOUSING	40
	2.14	PUBLIC SERVICES AND UTILITIES	40
	2.15	PARKS AND RECREATIONAL FACILITIES	47
	2.16	TRANSPORTATION/TRAFFIC	
	2.17	MANDATORY FINDINGS OF SIGNIFICANCE	52

Appendices

- A Mitigation Monitoring and Reporting Program (MMRP)
- B Greenhouse Gas and Climate Change Analysis
- C Phase I Environmental Site Assessment
- D Historical Resources Technical Report
- E Water Demand Study
- F Traffic Impact Memorandum

Addendum to the Downtown Community Plan	i	June 2010
FEIR for the Civic Center Complex Project		

Figures

- 1 Location Map
- 2 Vicinity Map
- 3 Site Plan
- 4 First Floor Plan
- 5 Second Floor Plan
- 6 Third Floor Plan
- 7 Tenth Floor Plan
- 8 East Elevation
- 9 South Elevation
- 10 West Elevation
- 11 North Elevation

1.0 INTRODUCTION

This Addendum to the San Diego Downtown Community Plan Final Environmental Impact Report (FEIR) SCH No. 2003041001, prepared for the Redevelopment Agency of the City of San Diego, has been prepared in accordance with the California Environmental Quality Act (CEQA) Guidelines Section 15164. This Addendum updates the FEIR which was certified on February 28, 2006. The FEIR is available to the public for review at the offices of the Centre City Development Corporation (CCDC) located at 401 B Street, Suite 400, San Diego, CA 92101. This document was circulated for a public review period beginning May 05, 2010 and ending May 19, 2010. No public comments were received during the public review period.

1.1 Purpose

The purpose of this Addendum is to evaluate the potential environmental effects from implementation of the San Diego Civic Center Complex project (the "project" or "proposed project"), which comprises a new civic center and mixed-use complex. The proposed project presents new information that was not known at the time of the San Diego Downtown Community Plan FEIR was prepared. Section 15164(a) of the California Environmental Quality Act ("CEQA") Guidelines provides that the lead agency shall prepare an addendum to a previously certified environmental impact report ("EIR") if some changes or additions are necessary but none of the conditions described in CEQA Guidelines Sections 15162-15163 calling for preparation of a Supplemental or Subsequent EIR have occurred. This Addendum conclusively demonstrates that none of the conditions described in CEQA Guidelines Section 15162-15163 have occurred.

1.2 Background

On February 28, 2006, the San Diego City Council adopted the Downtown Community Plan, the 10th Amendment to the Redevelopment Plan for the Centre City Redevelopment Project, and amendments to the Centre City Planned District Ordinance (PDO), the framework for downtown land development. At the time of adoption, it was anticipated that it would be necessary to amend these documents to make a variety of refinements based on the lessons learned in implementation of the new programs and policies. As such, these documents were amended in July of 2007 per the 11th Amendment to the Redevelopment Plan for the Centre City Redevelopment Project and amendments to the Downtown Community Plan and Centre City PDO. The Downtown Community Plan and Centre City and Marina PDOs were further amended in April 2010 to enhance historic preservation policies, provide consistent parking regulations, and to allow additional land uses in the Residential Emphasis land use districts.

1.3 CEQA Requirements

Pursuant to Section 15164(a) of the CEQA Guidelines, the lead agency shall prepare an Addendum to a previously certified EIR "if some changes or additions are necessary, but none of the conditions described in Sections 15162-15163 calling for preparation of

Addendum to the Downtown Community Plan	1	June 2010
FEIR for the Civic Center Complex Project		

a subsequent or supplemental EIR have occurred". These sections of the CEQA Guidelines would require a Subsequent or Supplemental EIR if any of the following conditions apply:

- Substantial changes are proposed in the project which will require major revisions of the previous EIR due to the involvement of new significant environmental effects or a substantial increase in the severity of previously identified significant effects;
- Substantial changes occur with respect to the circumstances under which the
 project is undertaken which will require major revisions of the previous EIR due to the
 involvement of new significant environmental effects or a substantial increase in the
 severity of previously identified significant effects; or
- New information of substantial importance, which was not known and could not have been known with the exercise of reasonable diligence at the time the previous EIR was certified as complete, shows any of the following:
 - o The project will have one or more significant effects not discussed in the previous EIR:
 - Significant effects previously examined will be substantially more severe than shown in the previous EIR;
 - Mitigation measures or alternatives previously found not to be feasible would in fact be feasible, and would substantially reduce one or more significant effects of the project, but the project proponents decline to adopt the mitigation measure or alternative; or
 - o Mitigation measures or alternatives which are considerably different from those analyzed in the previous EIR would substantially reduce one or more significant effects on the environment, but the project proponents decline to adopt the mitigation measure or alternative.

In the event that none of the aforementioned conditions are met, Section 15164(a) states that a Subsequent or Supplemental EIR is not required. Rather, an agency can:

- Decide that no further environmental documentation is necessary; or
- Require that an addendum be prepared.

Based on the results of the Environmental Secondary Study Checklist prepared for the proposed project, none of the situations described in CEQA Sections 15162-15163 apply. Therefore, the decision was made to prepare an Addendum (see further discussion in Section 1.6).

1.4 Previous Environmental Documents Incorporated by Reference

Consistent with Section 15150 of the CEQA Guidelines, the following documents were used in the Preparation of this Addendum and are incorporated herein by reference:

Final Environmental Impact Report (FEIR) for the San Diego Downtown Community Plan, Centre City Planned District Ordinance, and 10th Amendment to the Redevelopment Plan for the Centre City Project (State Clearinghouse Number 2003041001, certified by the Redevelopment

Addendum to the Downtown Community Plan	2	June 2010
FEIR for the Civic Center Complex Project		

Agency (Resolution No. R-04001) and the City Council (Resolution No. R-301265) on March 14, 2006.

Addendum to the FEIR for the 11th Amendment to the Redevelopment Plan for the Centre City Redevelopment Project, Amendments to the San Diego Downtown Community Plan, Centre City Planned District Ordinance, Marina Planned District Ordinance, and Mitigation, Monitoring and Reporting Program of the FEIR for the San Diego Downtown Community Plan, Centre City Planned District Ordinance, and the Redevelopment Plan for the Centre City Redevelopment Project certified by the Redevelopment Agency by Resolution R-04193 and by the City Council by R-302932 on July 31, 2007.

Second Addendum to the FEIR for the proposed amendments to the San Diego Downtown Community Plan, Centre City Planned District Ordinance, Marina Planned District Ordinance, and Mitigation Monitoring and Reporting Program certified by the Redevelopment Agency by Resolution R-04508 on April 21, 2010.

Third Addendum to the FEIR for the Residential Emphasis District Amendments to the Centre City Planned District Ordinance certified by the Redevelopment Agency by Resolution R-04510 on April 21, 2010.

1.5 Project Description

Project Location:

The proposed project is located within the San Diego Civic Center in the Core Redevelopment District of the Expansion Sub Area of the Centre City Redevelopment Project, downtown San Diego (**Figure 1**). The Centre City Redevelopment planning area includes approximately 1,500 acres of the metropolitan core of San Diego, bounded by Interstate 5 on the north and east and San Diego Bay on the south and southwest. Centre City is located 15 miles north of the United States International Border with Mexico.

Project Setting:

The FEIR for the San Diego Downtown Community Plan, Centre City Planned District Ordinance, and Redevelopment Plan for the Centre City Project Area describes the existing setting of Centre City including the Core Redevelopment District. This description is hereby incorporated by reference. Located in the highly urbanized Centre City environment, the project site would occupy the southwestern segment of the four blocks bounded by Third Avenue to the east, First Avenue to the west, A Street to the north, and C Street to the south. The project site is currently occupied by a two-story, 158,000 square-foot meeting and conference venue, known as the San Diego Community Concourse, and a 13-story, 189,000 square-foot office building, known as the City Administration Building. The Community Concourse and City Administration Building were constructed in the mid-1960s and are known to contain hazardous materials, including asbestos-containing materials. Both facilities are proposed by the project to be remediated of any hazardous materials and demolished in compliance

Addendum to the Downtown Community Plan	3	June 2010
FEIR for the Civic Center Complex Project		

with existing laws and regulations including rules of the San Diego Air Pollution Control District (SDAPCD). After remediation and demolition of the Community Concourse building, the site would be excavated and a new City Hall would be constructed in its place. The City Administration building would then be remediated and demolished and replaced by new plaza area.

Directly north of the project site is an 11-story above-grade parking structure, known as the Evans Jones Parkade (Parkade). The Parkade provides weekday employee and public parking for the adjacent City office facilities and is planned to remain in place to provide parking for the proposed project. The Parkade is currently attached to the Community Concourse by a second level terrace walkway and removal of this building would include removal of this walkway and minor repairs on the Parkade's southern façade.

As shown in **Figure 2**, the project vicinity includes a high concentration of multi-story office buildings. The project site is surrounded by older single- and multi- story commercial buildings to the south along C Street. The San Diego Metropolitan Transit System (MTS) Orange Line trolley runs along C Street from One America Plaza, through the Civic Center to San Diego City College. One- to three-story office buildings are present to the north along A Street, and open public parking lots are located north of A Street, west of First Avenue, and east of Third Avenue. The City Operations Building is located west of the project site, adjacent the Evan Jones Parkade. Two older, multistory commercial buildings are also located west of the project site, and at the southwest corner of A Street and Third Avenue is a 14-story commercial office building. East of the project site, along Third Avenue, is the Civic Center Plaza building and the San Diego Civic Theatre.

Proposed Project:

The City of San Diego proposes a redevelopment project to provide a new City Hall facility. The new City Hall is proposed to consolidate nearly all current downtown City employees, currently spread among various buildings through lease agreements, into one new facility. The project includes the development of a 19-story (approximately 300 feet tall) 551,794 gross square foot (gsf) office tower and 16,087 gsf of ground floor Adjacent to the tower is an approximate one-acre public plaza comprised of hardscape and landscape elements. The plaza is currently estimated to contain approximately 4,000 square feet of landscaped areas, including planters along B and C streets. Figure 3 depicts the site plan for the project. Figure 4 shows the ground floor uses of the office tower consisting of the lobby, retail space, loading area, and the City Hall's "One Stop Customer Service Center" which would facilitate and support the public's interaction with the City. Figure 5 illustrates the second floor of the office tower including the council chambers, conference rooms, committee rooms, break rooms, restrooms, and foyer. Figure 6 represents the third floor of the office tower including the district council suites and reception area. The third through 19th floor would be used entirely for office space. Figure 7 shows how the office space would potentially be laid out on the tenth floor.

Located below grade, under the office tower and plaza, the project proposes to include two levels of underground parking containing approximately 461 vehicles, but

Addendum to the Downtown Community Plan	4	June 2010
FEIR for the Civic Center Complex Project		

may be increased to approximately 840 stalls through the use of mechanical or robotic parking.

Figures 8 through **11** depict the building elevations. The proposed City Hall building is designed with an aluminum frame glass curtain wall, which is highlighted with touches of stainless steel metal panels. The curtain wall is comprised of 40% clear vision glass, 30% spandrel, and 20% fritted vision glass. The building base would be a combination of concrete and stone with polished and honed finishes. The Council Chambers is proposed to contain wood exterior cladding and colored glass accents. As a project feature, local materials would be used to minimize the adverse effects associated with the harvest, manufacture, transportation and installation of materials.

The proposed project would include design features to reduce energy use. Metal sunshades with photovoltaic cells would be incorporated into the south, east, and west facades with low-e coatings to be used on all glazing at the east, south and west to reduce solar heat gain from the direct sunlight. The faceted building façade allows for glazing tuned to the particular needs related to each orientation to optimize energy performance. East and west facades would employ an approach of reduced amounts of glazing and vertical external shading devices. These western shading devices would incorporate solar panels where appropriate. Due to the south facing building facades exposure to higher sun angles, horizontal external shading devices would be incorporated to eliminate most of the direct sunlight prior to entering the building. Such exterior shading devices on these building facades would allow diffused light into the building to maximize visual and thermal comfort.

Sustainability elements are included with the objective of achieving LEED Gold or Platinum certification. The design of the Civic Center Complex places the building to the north and east on the block, thereby creating open spaces to optimize access to southern exposure, light and warmth, for both the building and the open spaces. The building floor plates are kept narrow with the intent of increasing occupant access to daylight and views.

Project-related energy targets include:

- Performing 38% better than LEED Silver minimum efficiency according to LEED NC v2.2
- Having 75% of domestic hot water demand to be met with the solar thermal system
- Offsetting electricity consumption through the incorporation of solar power (photovoltaics)
- Extending the viability of the downtown district's chilled water loop for use by the rest of the community by tapping cooling energy in off-peak night hours
- Including additional LEED credits available under the proposed changes for LEED 2009. The project expects to achieve the full number of energy credits available in the rating system.

Strategies also include maximizing use of district resources such as thermal storage, hydronic heating and cooling, solar thermal panels to supply domestic hot water, lighting sensors that operate lighting and solar shading, natural ventilation, as well as recapture of wastewater for reuse within the development and surrounding sites. Water

Addendum to the Downtown Community Plan	5	June 2010
FEIR for the Civic Center Complex Project		

strategies include a goal of net-zero water use through implementation of water conservation measures and cost-effective use of alternative water resources. This includes reclaiming wastewater to be reused in non-potable applications; meeting and exceeding the City of San Diego's 2003 sustainable buildings policy through the use of cost-effective technologies.

In addition, the San Diego Civic Center Complex proposes a partnership with NRG Energy Inc. (NRG), the downtown district chilled water system operator. The two fold plan is; 1) to connect to the existing NRG chilled water network adjacent to the development site, and 2) provide a satellite NRG chilled / hot water plant to be located on the premises.

The project is located in the Public/Civic land use designation, which provides a center for government, civic, cultural, educational, and other public uses. The project is designed per the Centre City PDO requirements, which allow for a maximum Base Floor Area Ratio (FAR) of 10.0 (Minimum 6.0). The project proposes a FAR of 9.6.

Mitigation Monitoring and Reporting Program:

As described in the Environmental Secondary Study Checklist and summarized in attached **Appendix A**, the following mitigation measures included in the Mitigation Monitoring and Reporting Program (MMRP) found in volume 1.B.2 of the FEIR will be implemented by the proposed project:

AQ-B.1-1; HIST-A.1-1; HIST-A.1-3; HIST-B.1-1; PAL-A.1-1

1.6 Summary of Environmental Impacts and Explanation of the Decision not to prepare a Supplemental or Subsequent EIR

Based on the analysis in the Environmental Secondary Study Checklist (see Section 2.0) prepared as part of this Addendum, the proposed project would not result in any new significant impacts not discussed in the FEIR, or result in any substantial increases in the severity of impacts identified by the FEIR. In addition, no new information of substantial importance has become available since the FEIR was prepared regarding new significant impacts, or feasibility of mitigation measures or alternatives. Therefore, none of the situations described in CEQA Sections 15162-15163 apply.

1.7 Conclusion

In summary, the analysis concludes that none of the conditions described in Sections 15162-15163 of the CEQA Guidelines have occurred; therefore, preparation of a Subsequent or Supplemental EIR is not appropriate. Thus, this Addendum to the Downtown Community Plan FEIR has been prepared in accordance with Section 15164 of the CEQA Guidelines. The proposed project does not introduce new significant environmental effects, exacerbate previously identified significant effects, make previously infeasible mitigation measures or alternatives feasible, or require adoption of additional mitigation measures or alternatives to reduce a newly identified significant impact.

Addendum to the Downtown Community Plan	6	June 2010
FEIR for the Civic Center Complex Project		

The Centre City Development Corporation (CCDC), the implementing body for the Redevelopment Agency of the City of San Diego, administered the preparation of this Addendum. 6/16/10 Date Signature of Lead Agency Representative

Addendum to the Downtown Community Plan	7	June 2010
FEIR for the Civic Center Complex Project		

Signature of Preparer

June 16, 2010

Date

This page intentionally left blank.

2.0 ENVIRONMENTAL SECONDARY STUDY CHECKLIST

This environmental checklist evaluates the potential environmental effects of the proposed project consistent with the significance thresholds and analysis methods contained in the FEIR for the San Diego Downtown Community Plan, Centre City Planned District Ordinance (PDO), and Redevelopment Plan for the Centre City Project Area. The following table indicates how the impacts of the proposed activity relate to the conclusions of the FEIR. As a result, the impacts are classified into one of the following categories:

- Significant and Not Mitigated (SNM)
- Significant but Mitigated (SM)
- Not Significant (NS)

In accordance with Sections 15168 and 15180 of the CEQA Guidelines, the potential impacts associated with future development within the Centre City Redevelopment Project are addressed in the Final Environmental Impact Report (FEIR) prepared for the San Diego Downtown Community Plan, Centre City Planned District Ordinance and 10th Amendment to the Redevelopment Plan for the Centre City Redevelopment Project, which was certified on March 14, 2006 and the subsequent Addenda certified in 2007 and 2010 cited earlier. These previous documents address the potential effects of future development within the Centre City Redevelopment Project based on buildout forecasts projected from the land use designations, density bonus, and other policies and regulations governing development intensity and density.

Based on this analysis, the FEIR and Addenda concluded that development would result in significant impacts related to the following issues (mitigation and type of impact shown in parentheses):

Significant but Mitigated Impacts:

- Air Quality: Construction Emissions (AQ-B.1) (D)
- Paleontology: Impacts to Significant Paleontological Resources (PAL-A.1) (D/C)

Consistent with the FEIR analysis, the following issue areas have been identified as Significant and Not Mitigated even with inclusion of the proposed mitigation measures, where feasible:

Significant and Not Mitigated Impacts:

- Air Quality: Mobile Source Emissions (AQ-A.1) (C)
- Historical Resources: Architectural (HIST-A.1) (D/C)
- Historical Resources: Archeological (HIST-B.1) (D/C)
- Water Quality: Urban Runoff (WQ-A.1) (C)

Addendum to the Downtown Community Plan	9	June 2010
FEIR for the Civic Center Complex Project		

- Land Use: Physical Changes Related to Transient Activity (LU-B.6) (C)
- Noise: Exterior Traffic Level Increase on Grid Streets (NOI-A.1) (C)
- Noise: Exterior Traffic Noise in Residential Development (NOI-C.1) (C)
- <u>Traffic: Impact on Surrounding Streets (TRF-A.1) (C)</u>
- <u>Traffic: Impact on Freeway Ramps and Segments (TRF-A.2) (C)</u>
- Parking: Excessive Parking Demand (TRF-D.1) (C)

In certifying the FEIR and approving the San Diego Downtown Community Plan, Planned District Ordinance and 10th Amendment to the Redevelopment Plan, the San Diego City Council and Redevelopment Agency adopted a Statement of Overriding Considerations which determined that the unmitigated impacts were acceptable in light of economic, legal, social, technological or other factors including the following.

Overriding Considerations:

- Implement Downtown's Role As Primary Urban Center
- Relieve Growth Pressure On Outlying Communities
- Organize Balanced Mix Of Uses Around Neighborhood Centers
- <u>Maximize Employment</u>
- Capitalize On Transit Opportunities

	Significant And Not Mitigated (SNM)		lot But ted Mitigated		Not Significant (NS)	
Issues and Supporting Information	Direct (D)	Cumulative (C)	Direct (D)	Cumulative (C)	Direct (D)	Cumulative (C)
2.1 AESTHETICS/VISUAL QUALITY						
(a) Substantially disturb a scenic resource, vista or view from a public viewing area, including a State scenic highway or view corridor designated by the San Diego Downtown Community Plan? Views of scenic resources such as San Diego Bay, San Diego-Coronado Bay Bridge, Point Loma, Coronado, Petco Park and the downtown skyline are afforded by the public viewing areas within and around the downtown and along view corridor streets within the planning area. Additionally, Highway 163 is a State Scenic Highway entering downtown at 10th Avenue. The proposed project would be a 19-story (approximately 300-foot tall) high-rise (The Uniform Building Code designates buildings higher than 75 feet as high-rise) building in the Civic/Core District. The project would not be located on a street designated as a view corridor by the San Diego Downtown Community Plan. Therefore the architectural features of the proposed project would not substantially disturb views of the San Diego Bay, San Diego-Coronado Bay Bridge, Point Loma, Coronado, Petco Park and the downtown skyline from public viewing areas. Moreover, Highway 163 is not in close proximity to the proposed project and therefore would not impact this scenic resource. Therefore, significant impacts associated with these resources would not occur.					X	X

Addendum to the Downtown Community Plan	11	June 2010
FEIR for the Civic Center Complex Project		

	Significant And Not Mitigated (SNM)		B Mitig	ficant ut jated M)	Signi	ot ficant
Issues and Supporting Information	Direct (D)	Cumulative (C)	Direct (D)	Cumulative (C)	Direct (D)	Cumulative (C)
(b) Substantially incompatible with the bulk, scale, color and/or design of surrounding development? The bulk, scale, and design of the proposed project would be compatible with the existing and planned development of the surrounding area (Civic/Core District). As downtown's business district, there is an existing high density of high-rise and large-scale buildings. As stated in the FEIR, further development of such structures would not be out of context in this neighborhood. Therefore, project-level and cumulative impacts associated with this issue would not occur.					X	X
(c) Substantially affect daytime or nighttime views in the area due to lighting? The proposed project would not involve a substantial amount of exterior lighting or include materials that would generate substantial glare. The City's Light Pollution Law (Municipal Code Section 101.1300 et seq.) protects nighttime views (e.g., astronomical activities) and light-sensitive land uses from excessive light generation from development in the downtown area. Therefore, the proposed project's required conformance with these regulations would ensure that direct and cumulative impacts associated with this issue are not significant.					X	X
2.2 AGRICULTURAL RESOURCES						
(a) Convert Prime Farmland, Unique Farmland, or Farmland of Statewide Importance (Farmland) to non-agricultural use? Centre City is an urban downtown environment that does not contain land designated as prime					X	X

Addendum to the Downtown Community Plan	12	June 2010
FEIR for the Civic Center Complex Project		

	Significant And Not Mitigated (SNM)		B Mitig	ficant ut jated M)	Signi	lot ficant IS)
Issues and Supporting Information	Direct (D)	Cumulative (C)	Direct (D)	Cumulative (C)	Direct (D)	Cumulative (C)
agricultural soils by the Soils Conservation Service, nor does it contain prime farmlands designated by the California Department of Conservation. Therefore, no impact to agricultural resources would occur.						
(b) Conflict with existing zoning for agricultural use, or a Williamson Act contract? The area does not contain, nor is it near land zoned for agricultural use or land subject to a Williamson Act Contract pursuant to Section 512101 of the California Government Code. Therefore, impacts resulting from conflicts with existing zoning for agricultural use or a Williamson Act Contract would not occur.					X	X
2.3 AIR QUALITY						
(a) Conflict with or obstruct implementation of an applicable air quality plan, including the County's Regional Air Quality Strategies or the State Implementation Plan? The proposed project is consistent with the Public/Civic land use designation of the San Diego Downtown Community Plan and Centre City PDO, the land use policies and regulations of which are in accordance with those of the Regional Air Quality Strategy (RAQS). Thus, the proposed project would not conflict with, but would help implement, the RAQS with its compact, high intensity land use. No impact to the applicable air quality plan would occur.					X	X
(b) Expose sensitive receptors to substantial air contaminants including, but not limited to, criteria pollutants, smoke, soot, grime, toxic fumes and substances, particulate matter, or any other emissions that may endanger			Х			X

Addendum to the Downtown Community Plan	13	June 2010
FEIR for the Civic Center Complex Project		

	Significant And Not Mitigated (SNM)		B Mitig	ficant ut jated M)	Signi	ot ficant IS)
Issues and Supporting Information	Direct (D)	Cumulative (C)	Direct (D)	Cumulative (C)	Direct (D)	Cumulative (C)
human health? The proposed project could involve the exposure of sensitive receptors to substantial air contaminants during short-term construction activities and over the long-term operation of the project. The potential for short-term, temporary impacts to sensitive receptors during construction activities would be mitigated to below a level of significance through compliance with the City's mandatory standard dust control measures and the dust control and construction equipment emission reduction measures required by FEIR Mitigation Measure AQ-B.1-1 (see Appendix A). The proposed project could involve the exposure of sensitive receptors to air contaminants over the long-term operation of the project, such as carbon monoxide exposure (commonly referred to as CO "hot spots") due to traffic congestion near the project site. However, the FEIR concluded that development within the downtown would not expose sensitive receptors to significant levels of any of the substantial air contaminants. Since the land use designation of the proposed development does not differ from the land use designation assumed in the FEIR analysis, the project would not expose sensitive receptors to substantial air contaminants beyond the level assumed by the FEIR. Additionally, the proposed project is not located close enough to any industrial activities to be impacted by any emissions potentially associated with such activities. Therefore, impacts associated with this issue would not						

Addendum to the Downtown Community Plan	14	June 2010
FEIR for the Civic Center Complex Project		

	Significant And Not Mitigated (SNM)		B Mitig	ficant ut jated M)	Signi	ot ficant IS)
Issues and Supporting Information	Direct (D)	Cumulative (C)	Direct (D)	Cumulative (C)	Direct (D)	Cumulative (C)
be significant. Project impacts associated with the generation of substantial air contaminants are discussed below in 3.c.						
(c) Generate substantial air contaminants including, but not limited to, criteria pollutants, smoke, soot, grime, toxic fumes and substances, particulate matter, or any other emissions that may endanger human health? Implementation of the proposed project could result in potentially adverse air quality impacts related to the following air emission generators: construction and mobile-sources. Site preparation activities and construction of the proposed project would involve short-term, potentially adverse impacts associated with the creation of dust and the generation of construction equipment emissions. The clearing, grading, excavation and construction activities associated with the proposed project would result in dust and equipment emissions that, when considered together, could endanger human health. Implementation of FEIR Mitigation Measure AQ-B.1-1 (see Appendix A) would reduce dust and construction equipment emissions generated during construction of the proposed project to a level below significance.		X	X			
The air emissions generated by automobile trips associated with the proposed project would not exceed air quality significance standards established by the San Diego Air Pollution Control District. However, the project's mobile source emissions, in combination with dust generated during the construction of the project, would contribute						

Addendum to the Downtown Community Plan
FFIR for the Civic Center Complex Project

	Signifi And Mitiga (SN	Not ated	B Mitig	ficant ut gated M)	Signi	ot ficant IS)
Issues and Supporting Information	Direct (D)	Cumulative (C)	Direct (D)	Cumulative (C)	Direct (D)	Cumulative (C)
to the significant and unmitigated cumulative impact to air quality identified in the FEIR. The proposed project does not propose any uses that would significantly increase stationary-source emissions in the downtown planning area; therefore, impacts from stationary sources would be not significant.						
2.4 BIOLOGICAL RESOURCES						
(a) Substantially effect, either directly or through habitat modifications, any species identified as a candidate, sensitive, or special status species in local or regional plans, policies, or regulations, or by local, state or federal agencies? Due to the highly urbanized nature of the downtown area, there are no sensitive plant or animal species, habitats, or wildlife migration corridors within the area. In addition, the ornamental trees and landscaping included in the proposed project are considered of no significant value to the native wildlife in their proposed location. Therefore, no impact associated with this issue could occur.					X	X
(b) Have a substantial adverse effect on any riparian habitat or other sensitive natural community identified in local or regional plans, policies, and regulations by local, state or federal agencies? As identified in the FEIR, the San Diego Downtown Community Plan area is not within a subregion of the San Diego County Multiple Species Conservation Program (MSCP). Therefore, impacts associated with substantial adverse effects on riparian habitat or other sensitive natural					X	X

Addendum to the Downtown Community Plan	16	June 2010
FEIR for the Civic Center Complex Project		

	Significant And Not Mitigated (SNM)		B Mitig	ficant ut jated M)	Signi	lot ficant
Issues and Supporting Information	Direct (D)	Cumulative (C)	Direct (D)	Cumulative (C)	Direct (D)	Cumulative (C)
communities identified in local or regional plans, policies, and regulations by local, state or federal agencies would not occur.						
2.5 GEOLOGY AND SOILS						
(a) Substantial health and safety risk associated with seismic or geologic hazards? The proposed project site is in a seismically active region. There are no known active or potentially active faults located on the project site. However, the project site is located within a block of the San Diego Fault and within the Rose Canyon Fault Zone, which is designated as an Earthquake Fault Zone by the California Department of Mines and Geology. A seismic event on this fault could cause significant ground-shaking on the proposed project site. Although the potential for geologic hazards (landslides, liquefaction, slope failure, and seismically-induced settlement) is considered					X	X
low due to the site's moderate to non-expansive geologic structure, such hazards could nevertheless occur. Conformance with, and implementation of, all seismic-safety development requirements, including all applicable requirements of the Alquist-Priolo Zone Act, the seismic design requirements of the International Building Code (IBC), the City of San Diego Notification of Geologic Hazard procedures, and all other applicable requirements would ensure that the potential impacts associated with seismic and geologic hazards are not significant.						

Addendum to the Downtown Community Plan	17	June 2010
FEIR for the Civic Center Complex Project		

	Signifi And Mitiga (SN	Not ated	B Mitig	ficant ut gated M)	Signi	ot ficant JS)
Issues and Supporting Information	Direct (D)	Cumulative (C)	Direct (D)	Cumulative (C)	Direct (D)	Cumulative (C)
2.6 GREENHOUSE GAS EMISSIONS						
(a)Generate greenhouse gas emissions, either directly or indirectly, that may have a significant impact on the environment? California's Assembly Bill (AB) 32, the Global Warming Solutions Act of 2006, codified the State's greenhouse gas (GHG) emissions target by requiring the State's GHG emissions to be reduced to 1990 levels by 2020. To achieve these GHG reductions outlined in AB 32, there will have to be widespread reductions of GHG emissions across the California economy. Some of the reductions will come in the form of changes in vehicle emissions and mileage, changes in the sources of electricity, and increases in energy efficiency by existing facilities as well as other measures. The remainder of the necessary GHG reductions will come from requiring new facility development to have lower carbon intensity than "Business-as-Usual" (BAU), or existing, conditions. In addition, State Senate Bill (SB) 97 directed the Office of Planning and Research (OPR) to adopt CEQA Guidelines concerning the effects and mitigation of GHG emissions. The new CEQA Guidelines became effective in March 2010. The new CEQA Guidelines require either a quantitative or qualitative discussion of the amount of GHG emissions that would result from the project, determination if those emissions would result in a significant impact on the environment, and identification of feasible mitigation measures to reduce GHG emissions if a significant impact is found.					X	X

Addendum to the Downtown Community Plan	18	June 2010
FEIR for the Civic Center Complex Project		

	Signifi And Mitiga (SN	Not ated	B Mitig	ficant ut jated M)	Signi	ot ficant IS)
Issues and Supporting Information	Direct (D)	Cumulative (C)	Direct (D)	Cumulative (C)	Direct (D)	Cumulative (C)
According to the new CEQA Guidelines, the lead agency may provide a quantitative or qualitative means of analysis when analyzing GHG emissions. In this case, the significance of the proposed Project can be evaluated in terms of how the project would increase or reduce GHG emissions compared to the existing environmental setting as well as if the project would result in emissions consistent with the broad economy-wide goals reflected in AB 32.						
The existing setting is that the City employees currently occupy the 347,000 square foot (SF) Civic Center Complex as well as other leased space near the project site. Existing GHG emissions include emissions associated with employee and public commutes to these locations, business travel between the different offices, the building energy emissions associated with electricity and natural gas consumption, the waste generated in these offices that is landfilled (resulting in methane gas emissions), the water consumed in these offices (and the energy emissions associated with water transport), and the wastewater from these offices treated at local wastewater treatment facilities (and the associated electricity and methane emissions).						
With the construction of the new Civic Center, City functions would be consolidated compared to the existing setting. The leased commercial office space would then be available for other commercial use. In the short run, some of the leased space may						

Addendum to the Downtown Community Plan	19	June 2010
FEIR for the Civic Center Complex Project		

	Signifi And Mitiga (SN	Not ated	B Mitig	ficant ut gated M)	Signi	ot ficant IS)
Issues and Supporting Information	Direct (D)	Cumulative (C)	Direct (D)	Cumulative (C)	Direct (D)	Cumulative (C)
remain vacant; during this interim period, the project will not result in an increase in GHG emissions and may actually reduce GHG emissions relative to the baseline conditions. In the long run, the previously occupied commercial office space will be occupied by commercial uses and much of the profile of baseline GHG emissions will return as it relates to those uses. Thus, in the long-run, when examining the City of San Diego as a whole, the GHG emissions of the Civic Center will result in an increase of GHG emissions as it will facilitate growth in leased commercial use over time.						
Construction and operation of the redeveloped and expanded San Diego Civic Center Complex would result in GHG emissions. The redeveloped and expanded Civic Center Complex would consolidate nearly all current downtown City employees into one facility. Project construction and operation would include numerous sustainability features, including recycling of construction debris, the use of local and resource-efficient materials, building and water efficiency measures, on-site renewable energy, and on-site wastewater treatment for landscaping water use, among others. Taken together, these measures would help the facility achieve LEED Gold or Platinum certification. The building, while being expanded, would reduce per-capita consumption of resources related to City functions, as the new facility will be far more efficient than the dispersed current facilities utilized by City departments. The project						

Addendum to the Downtown Community Plan	20
FEIR for the Civic Center Complex Project	

	Signifi And Mitiga (SN	Not ated	B Mitig	ficant ut jated M)	Signi	ot ficant JS)
Issues and Supporting Information	Direct (D)	Cumulative (C)	Direct (D)	Cumulative (C)	Direct (D)	Cumulative (C)
itself would not create more City employees, but would instead transfer employees that currently occupy office space in other downtown buildings. In addition, as a LEED Gold or LEED Platinum municipal building, the Project would set precedence for resource efficiency, not only for City operations but for all future downtown development.						
The proposed project would result in approximately 12,610 metric tons of carbon dioxide equivalent (MTCO2e) per year, which is approximately 38% less than the BAU scenario (20,341 MTCO2e) (see Appendix B). As noted above, relative to baseline, the project will in time result in an increase in GHG emissions as the formerly occupied commercial space is occupied by new commercial/office uses and the baseline GHG emissions of the formerly leased space returns. Thus, the "new" emissions of the new Civic Center Complex must be evaluated for whether they are consistent with overall AB 32 goals of increasing efficiency over time. AB 32, at a state level, calls for a reduction of emissions in 2020 by approximately 29 percent compared to a "Business as Usual" case. The Civic Center Complex, through the design features noted above, would substantially improve on the 29 percent reduction level, as mentioned above, by reducing electricity and natural gas use, by consolidating functions into a single building (avoiding travel between office locations), by being located in the heart of downtown San Diego with probably the greatest access to transit in all of San Diego County, by						

Addendum to the Downtown Community Plan	2
FEIR for the Civic Center Complex Project	

	Signifi And Mitiga (SN	Not ated	B Mitig	ficant ut gated M)	Signi	lot ficant NS)
Issues and Supporting Information	Direct (D)	Cumulative (C)	Direct (D)	Cumulative (C)	Direct (D)	Cumulative (C)
saving on water, by using renewable materials in construction and by recycling construction debris.						
Thus, by design the proposed project would be consistent with the goals of recent statewide GHG legislation, which aims to reduce statewide GHG emissions. For example, the project incorporates project features included in Senate Bill (SB) 375, which aims to reduce GHG emissions by promoting resource-efficient infill development near existing mass transit facilities. In addition, the project would aid in the achievement of the goals of AB 32, in that the project would increase the overall efficiency of GHG emissions at the project site. GHG emissions and their impact on global climate change are discussed in the context of projected California emissions in the absence of any GHG reducing activities (BAU) and in the context of already adopted state measures that will act to reduce GHG emissions in the future. As such, although the project would increase emissions compared to baseline, it can be concluded that the project would result in a decrease in emissions compared to BAU conditions at a level exceeding that necessary on state level to meet AB 32 goals and would thus not result in significant GHG emissions. Therefore, this impact is considered less than significant.						

	Signifi And Mitiga (SN	Not ated	B Mitig	ficant ut jated M)	Signi	ot ficant JS)
Issues and Supporting Information	Direct (D)	Cumulative (C)	Direct (D)	Cumulative (C)	Direct (D)	Cumulative (C)
(b)Conflict with any applicable plan, policy, or regulation of an agency adopted for the purpose of reducing the emissions of greenhouse gas? As stated under 2.6(a), operation of the proposed Project would be consistent with statewide plans, policies, and regulations adopted for the purpose of reducing GHG emissions. The resource-efficient, infill, and transit-proximity aspects of the project would be consistent with the language and direction of SB 375 and AB 32. In addition, the project would be consistent with current City of San Diego programs and policies, including the Sustainability Community Program and Climate Protection Action Plan, which aim to reduce GHG emission from City operations through building efficiency retrofits, incorporation of solar energy systems, and water conservation. As such, the project would not conflict with any State and local plan, policy or regulation, adopted for the purpose of reducing GHG emissions. Therefore, this impact is considered less than significant.					X	X
2.7 HAZARDS AND HAZARDOUS MATERIALS						
(a) Substantial health and safety risk related to onsite hazardous materials? The FEIR states that contact with, or exposure to, hazardous building materials, soil and ground water contaminated with hazardous materials, or other hazardous materials could adversely affect human health and safety during short-term construction or long-term operation of a development. The site is currently occupied by two buildings, both constructed					X	X

Addendum to the Downtown Community Plan	23	June 2010
FEIR for the Civic Center Complex Project		

	Significant And Not Mitigated (SNM)		And Not Mitigated		B Mitig	ficant ut jated M)	Signi	ot ficant IS)
Issues and Supporting Information	Direct (D)	Cumulative (C)	Direct (D)	Cumulative (C)	Direct (D)	Cumulative (C)		
in the mid-1960s and known to contain hazardous materials including asbestoscontaining materials. The buildings also contain large basement areas, used for storage and facility maintenance, and the central plant which provides power, heating and cooling to the entire complex. The buildings are to be remediated of any hazardous materials and demolished. The proposed project is subject to federal, state, and local agency regulations for the handling of hazardous building materials and waste. Compliance with all applicable requirements of the County of San Diego Department of Environmental Health and federal, state, and local regulations for the handling of hazardous building materials and wastes would ensure that potential health and safety impacts caused by exposure to onsite hazardous materials are not significant during short-term, construction activities. In addition, herbicides and fertilizers associated with the landscaping of the project could pose a significant health risk over the long-term operation of the project. However, the proposed project's adherence to existing mandatory federal, state, and local regulations controlling these materials would ensure that long-term health and safety impacts associated with onsite hazardous materials over the long-term operation of the project are not significant.								
(b) Be located on or within 2,000 feet of a site that is included on a list of hazardous materials sites compiled pursuant to Government Code § 65962.5 and, as a result,					X	X		

Addendum to the Downtown Community Plan	24	June 2010
FEIR for the Civic Center Complex Project		

	Significant And Not Mitigated (SNM)		B Mitig	ficant ut gated M)	Signi	ot ficant IS)
Issues and Supporting Information	Direct (D)	Cumulative (C)	Direct (D)	Cumulative (C)	Direct (D)	Cumulative (C)
would it create a significant hazard to the public or the environment? The proposed project is not located on the State of California Hazardous Waste and Substances Sites List. However, as indicated by the Phase I Environmental Site Assessment report prepared for the site by SCS Engineers in 2010 (Appendix C), a number of facilities store or use hazardous materials, generate hazardous wastes, or have leaking underground storage tanks within the site vicinity. Due to the nature of historic and current land uses located throughout the downtown planning area, there is a high potential for encountering hazardous material sites identified on registers compiled pursuant to Government Code § 65962.5. However, the FEIR states that significant impacts to human health and the environment regarding hazardous waste sites would be avoided through compliance with mandatory federal, state, and local regulations and no mitigation measures would be required.						
(c) Substantial safety risk to operations at San Diego International Airport? The proposed project is within the boundaries of the Airport Influence Area of the Airport Land Use Compatibility Plan (ALUCP) for San Diego International Airport (SDIA). The project is subject to FAA determination of no hazard to air navigation prior to issuance of any development permit. Therefore, impacts associated with this issue are not anticipated to occur.					X	X

Addendum to the Downtown Community Plan	25	June 2010
FEIR for the Civic Center Complex Project		

	Significant And Not Mitigated (SNM)		And Not But Mitigated Mitigated			ot ficant JS)
Issues and Supporting Information	Direct (D)	Cumulative (C)	Direct (D)	Cumulative (C)	Direct (D)	Cumulative (C)
(d) Substantially impair implementation of an adopted emergency response plan or emergency evacuation plan? The project does not propose any features that would affect an emergency response or evacuation plan. Therefore, no impact associated with this issue is anticipated.					X	X
2.8 HISTORICAL RESOURCES						
(a) Substantially impact a significant historical resource, as defined in § 15064.5? A Historical Resources Technical Report was prepared by ICF International to evaluate a grouping of resources in and around the project area for National Register of Historical Resources (NRHP), California Register of Historical Resources (CRHR), and San Diego Historical Landmark listing. Four buildings were evaluated as part of the San Diego Community Concourse including the City of San Diego Administration Building (City Hall), San Diego Convention and Performing Arts Center (itself commonly called the San Diego Concourse), the San Diego Civic Theatre, and the Community Concourse Parking Garage (commonly known as the Evan V. Jones Parkade). In addition, two nearby resources that were constructed after the Community Concourse were also evaluated. These include the City Operations Building and the Bow Wave Fountain, located just above the original Community Concourse plaza. (For more detailed description, refer to Appendix D, Historical Resources Technical Report).	X	X				

Addendum to the Downtown Community Plan	26	June 2010
FEIR for the Civic Center Complex Project		

	Significant And Not Mitigated (SNM)		B Mitig	ficant ut jated M)	Signi	lot ficant IS)
Issues and Supporting Information	Direct (D)	Cumulative (C)	Direct (D)	Cumulative (C)	Direct (D)	Cumulative (C)
report prepared for this project, the San Diego Community Concourse, which includes the four buildings as listed above, are all historical resources for CEQA purposes. For their collective contribution in spearheading a revitalization of downtown San Diego and for their association with the group San Diegans, Inc., the buildings and features constructed as part of the Community Concourse appear to be eligible under San Diego Historical Landmark Criterion A ("Exemplifies or reflects special elements of the city's, community's, or neighborhood's historical, archeological, cultural, social, economic, political, aesthetic, engineering, landscaping, or architectural development") and city Criterion B ("Is identified with persons or events significant in local, state, or national history"). The Community Concourse as a complex possesses a period of significance of 1964 to 1965.						
Within the Community Concourse, the San Diego Civic Theatre and Community Concourse Parking Garage appear to be eligible under city Criterion C ("Embodies distinctive characteristics of a style, type, period, or method of construction or is a valuable example of the use of indigenous materials or craftsmanship"). Additionally, the garage is eligible under city Criterion D ("Is representative of the notable work of a master builder, designer, architect, engineer, landscape architect, interior designer, artist, or craftsman"). For possessing a variety of design features and elements that are						

Addendum to the Downtown Community Plan	
FEIR for the Civic Center Complex Project	

	Significant And Not Mitigated (SNM)		B Mitig	ficant ut jated M)	Not Significant (NS)		
Issues and Supporting Information	Direct (D)	Cumulative (C)	Direct (D)	Cumulative (C)	Direct (D)	Cumulative (C)	
sensitively handled and uncommon on the vernacular parking structure building type, the resource appears to be CRHR eligible under Criterion 3 ("The resource embodies the distinctive characteristics of a type, period, region, or method of construction or represents the work of an important creative individual or possesses high artistic values").							
The proposed project would entail demolishing two buildings within the Community Concourse boundary, the City Administration Building and the San Diego Convention and Performing Arts Center. Demolition of contributing elements of the historical resource would result in a significant effect under Section 15064.5 (b) (2)(C) of the State CEQA Guidelines.							
The Community Concourse Parking Garage would not be demolished; however, the garage would be altered on the south elevation's second level terrace walkway. The garage was determined to be eligible individually as a San Diego Historical Landmark and CRHR eligible and therefore is considered a historical resource for the purposes of CEQA. Alteration of a historical resource in a way that materially affects the physical characteristics that convey its significance in an adverse manner could be a significant effect under Section 15064.5 (b) (2)(A) of the State CEQA Guidelines.							
The Bow Wave Fountain would not be demolished and will be preserved in place. The fountain was determined to be eligible individually as a San Diego Historical							

Addendum to the Downtown Community Plan	28	June 2010
FEIR for the Civic Center Complex Project		

	Significant And Not Mitigated (SNM)		And Not But Mitigated Mitigated		Not Significant (NS)		
Issues and Supporting Information	Direct (D)	Cumulative (C)	Direct (D)	Cumulative (C)	Direct (D)	Cumulative (C)	
Landmark and CRHR eligible and therefore is considered a historical resource for the purposes of CEQA. The proposed project would not cause a significant effect to the fountain because it would not be demolished or materially altered in an adverse manner.							
Because the two buildings within the Community Concourse boundary, the City Administration Building and the San Diego Convention and Performing Arts Center, are scheduled for demolition, and the parking garage would be altered on the south elevation's second level terrace walkway, implementation of Mitigation Measures HIST-A.1-1 and HIST-A.1-3, as applicable to Local Criteria A and B structures (City Administrative Building and San Diego Convention and Performing Arts Center respectively) and as applicable to Local Criteria C and CRHR eligible under Criterion 3 (Community Concourse Parking Garage) is required.							
Consistent with the conclusions of the FEIR, implementation of this mitigation measure and any conditions of approval stemming from them (as may be ultimately approved through applicable City review procedures in accordance with Chapters 11-14 of the City's Land Development Code) would not be sufficient to reduce the identified impacts associated with the loss of these Local Register historic resources in conjunction with an unknown number of similar resources within the Downtown area to below a level of significance. Therefore, consistent with the analysis of the FEIR, the proposed project							

Addendum to the Downtown Community Plan	29
FFIR for the Civic Center Complex Project	

	Significant And Not Mitigated (SNM)		B Mitig	ficant ut jated M)	Not Significant (NS)	
Issues and Supporting Information	Direct (D)	Cumulative (C)	Direct (D)	Cumulative (C)	Direct (D)	Cumulative (C)
would contribute to significant impacts associated with this issue.						
The City Council adopted a Statement of Overriding Considerations for this potential significant impact identified in the FEIR, thereby acknowledging that the benefits of implementing the Downtown Community Plan outweigh the potential for impacts resulting from such actions (refer to P.9 of this Addendum). Because of the adoption of Overriding Considerations for this impact, there is no further environmental review required for the proposed demolition of the City Administration Building and the San Diego Convention and Performing Arts Center if the applicable City procedures are followed as outlined in Chapters 11-14 of the City's Land Development Code and conditions are applied to the project as outlined in Mitigation Measures HIST-A.1-1 and HIST-A.1-3 (see Appendix A).						
(b) Substantially impact a significant archaeological resource pursuant to § 15064.5, including the disturbance of human remains interred outside of formal cemeteries? The likelihood of encountering archaeological resources is greatest for projects that include grading and/or excavation of areas on which past grading and/or excavation activities have been minimal (e.g., surface parking lots). Since archaeological resources have been found within inches of the ground surface in the downtown planning area, even minimal grading activities can impact these resources. In addition, the likelihood of	X	X				

Addendum to the Downtown Community Plan	30	June 2010
FEIR for the Civic Center Complex Project		

	Significant And Not Mitigated (SNM)		B Mitig	ficant ut jated M)	NOI Significant	
Issues and Supporting Information	Direct (D)	Cumulative (C)	Direct (D)	Cumulative (C)	Direct (D)	Cumulative (C)
encountering subsurface human remains during construction and excavation activities, although considered low in the downtown area, is possible. Thus, the excavation, demolition, and surface clearance activities associated with development of the proposed project (two levels underground) could have potentially adverse impacts to archaeological resources, including buried human remains. Implementation of FEIR Mitigation Measure HIST-B.1-1, (see Appendix A) would minimize, but not fully mitigate, these potential impacts. Since the potential for archaeological resources and human remains on the proposed project site cannot be confirmed until grading is conducted, the exact nature and extent of impacts associated with the proposed project cannot be predicted. Consequently, the required mitigation may or may not be sufficient to reduce these direct project-level impacts to below a level of significance. Therefore, project-level impacts associated with this issue remain potentially significant and not fully mitigated, and consistent with the analysis of the FEIR. Furthermore, project-level significant impacts to important archaeological resources would contribute to the potentially significant and unmitigated cumulative impacts identified in the FEIR.						
(c) Substantially impact a unique paleontological resource or site or unique geologic feature? The proposed project site is underlain by the Bay Point Formation, which has high paleontological resource			X	X		

Addendum to the Downtown Community Plan	31	June 2010
FEIR for the Civic Center Complex Project		

	Significant And Not Mitigated (SNM)		B Mitig	ficant ut jated M)	Not Significant (NS)	
Issues and Supporting Information	Direct (D)	Cumulative (C)	Direct (D)	Cumulative (C)	Direct (D)	Cumulative (C)
potential. The FEIR concludes that development would have potentially adverse impacts to paleontological resources if grading and/or excavation activities are conducted beyond a depth of 1-3 feet. The project's proposal for two levels of subterranean parking would involve excavation beyond the FEIR standard, resulting in potentially significant impacts to paleontological resources. However, implementation of FEIR Mitigation Measure PAL-A.1-1 (see Appendix A) would ensure that the proposed project's potentially direct impacts to paleontological resources are not significant. Furthermore, the project would not impact any resources outside of the project site. The mitigation measures for direct impacts fully mitigate for paleontological impacts, therefore, the project's contribution to cumulative impacts to paleontological resources would be significant but mitigated because the same measures that mitigate direct impacts would also mitigate for any cumulative impacts.						
2.9 HYDROLOGY AND WATER QUALITY						
(a) Substantially degrade groundwater or surface water quality? The project proposes soil excavation at a depth that may surpass known groundwater levels, which would indicate that groundwater dewatering might be required. Compliance with the requirements of either (1) the San Diego Regional Water Quality Control Board under a National Pollution Discharge Elimination system general permit for construction dewatering (if dewatering is discharged to		X			X	

Addendum to the Downtown Community Plan	32	June 2010
FEIR for the Civic Center Complex Project		

	Signifi And Mitiga (SN	Not ated	B Mitig	ficant ut jated M)	Signi	ot ficant IS)
Issues and Supporting Information	Direct (D)	Cumulative (C)	Direct (D)	Cumulative (C)	Direct (D)	Cumulative (C)
surface waters), or (2) the City of San Diego Public Utilities, Water and Wastewater Department (if dewatering is discharged into the City's sanitary sewer system under the Industrial Waste Pretreatment Program), and (3) the mandatory requirements controlling the treatment and disposal of contaminated dewatered groundwater would ensure that potential impacts associated with construction dewatering and the handling of contaminated groundwater are not significant. In addition, Best Management Practices (BMPs) required as part of the local Storm Water Pollution Prevention Plan (SWPPP) would ensure that short-term water quality impacts during construction are not significant. The proposed project would result in hard structure areas and other impervious surfaces that would generate urban runoff with the potential to degrade groundwater or surface water quality. However, implementation of BMPs required by the local Standard Urban Stormwater Mitigation Program (SUSMP) and Stormwater Standards would reduce the project's long-term impacts. Thus, adherence to the state and local water quality controls would ensure that direct impacts to groundwater and surface water quality would not be significant. Despite not resulting in direct impacts to water quality, the FEIR found that the urban runoff generated by the cumulative development in the downtown would contribute to the existing significant cumulative impact to the water quality of						

Addendum to the Downtown Community Plan	33	
FEIR for the Civic Center Complex Project		İ

	Signifi And Mitig	Not ated	B Mitig	ficant ut jated M)	Signi	lot ficant NS)
Issues and Supporting Information	Direct (D)	Cumulative (C)	Direct (D)	Cumulative (C)	Direct (D)	Cumulative (C)
San Diego Bay. No mitigation other than adherence to existing regulations has been identified in the FEIR to feasibly reduce this cumulative impact to below a level of significance. Consistent with the FEIR, the project's contribution to the cumulative water quality impact will remain significant and unmitigated.						
(b) Substantially increase impervious surfaces and associated runoff flow rates or volumes? The proposed project site is currently developed and covered with impervious surfaces. Implementation of the proposed project would result in impervious surfaces similar to those that exist onsite. Therefore, the proposed project would not substantially increase the runoff volume entering the storm drain system. Therefore, impacts associated with this issue are not significant. (Impacts associated with the quality of urban runoff are analyzed in Section 8.a.)					X	X
(c) Substantially impede or redirect flows within a 100-year flood hazard area? The project site is not located within a 100-year floodplain. Similarly, the proposed project would not affect offsite flood hazard areas, as no 100-year floodplains are located downstream. Therefore, impacts associated with these issues are not significant.					X	X
(d) Substantially increase erosion and sedimentation? The project site is currently developed with impervious surfaces. The hydrology of the proposed site would not be substantially altered by implementation of the proposed project as the site would maintain a					X	X

Addendum to the Downtown Community Plan	34	June 2010
FEIR for the Civic Center Complex Project		

	Signifi And Mitiga (SN	Not ated	B Mitig	ficant ut gated M)	Signi	ot ficant IS)
Issues and Supporting Information	Direct (D)	Cumulative (C)	Direct (D)	Cumulative (C)	Direct (D)	Cumulative (C)
similar quantity of impervious surfaces and, therefore, the proposed project would not substantially increase the long-term potential for erosion and sedimentation. However, the potential for erosion and sedimentation could increase during the short-term during site preparation, excavation, and other construction activities. The proposed project's compliance with regulations mandating the preparation and implementation of a SWPPP would ensure that impacts associated with erosion and sedimentation are not significant.						
2.10 LAND USE AND PLANNING						
(a) Physically divide an established community? The proposed project does not propose any features or structures that would physically divide an establishment community. Impacts associated with this issue would not occur.					X	X
(b) Substantially conflict with the City's General Plan and Progress Guide, Downtown Community Plan or other applicable land use plan, policy, or regulation? The project site is located within the Civic/Core District of the Centre City Planned District under the San Diego Downtown Community Plan. The project site is within the Centre City PDO designated Public/Civic Land Use District. The Public/Civic Use Land Use District provides a center for government, civic, cultural, educational, and other public uses. The Centre City PDO permits a base					X	X
minimum Floor Area Ratio (FAR) of 6.0 on the project site and a maximum FAR of 10.0. In conformance with PDO requirements, the						

Addendum to the Downtown Community Plan	35	June 2010
FEIR for the Civic Center Complex Project		

	Signifi And Mitiga (SN	Not ated	B Mitig	ficant ut jated M)	Signi	ot ficant IS)
Issues and Supporting Information	Direct (D)	Cumulative (C)	Direct (D)	Cumulative (C)	Direct (D)	Cumulative (C)
project proposes a FAR of 9.6.						
As discussed in 7.c, the proposed project is within the jurisdiction of the Airport Land Use Compatibility Plan (ALUCP) for San Diego International Airport (SDIA) and is subject to FAA determination of no hazard to air navigation prior to issuance of any development permit. In addition, the proposed project would not conflict with other applicable land use plans, policies, or regulations. The proposed project complies with the goals and requirements of the San Diego Downtown Community Plan, and meets all applicable standards of the PDO. Therefore, no significant direct or cumulative impacts associated with an adopted land use plan would occur.						
(c) Substantial incompatibility with surrounding land uses? Sources of land use incompatibility include lighting, shading, industrial activities, and noise. The proposed project would not result in, or be subject to, adverse impacts due to substantially incompatible land uses. Compliance with the City's Light Pollution Ordinance would ensure that land use incompatibility impacts related to the proposed project's emitting of, and exposure to, lighting are not significant. In addition, the FEIR concludes that existing mandatory regulations addressing land use compatibility with industrial activities would ensure that people served by the proposed project are not subject to potential land use incompatibilities (potential land use incompatibilities resulting from hazardous materials and air emissions are evaluated					X	X

Addendum to the Downtown Community Plan
FFIR for the Civic Center Complex Project

	Signifi And Mitiga (SN	Not ated	B Mitig	ficant ut jated M)	Signi	ot ficant IS)
Issues and Supporting Information	Direct (D)	Cumulative (C)	Direct (D)	Cumulative (C)	Direct (D)	Cumulative (C)
elsewhere in this Addendum). Similarly, the project site is not directly adjacent to any major planned neighborhood parks that could be significantly impacted by shading from the project. Potentially significant impacts associated with the project's incompatibility with traffic noise on adjacent grid streets are discussed in Sections 11.b and 11.c. No impacts associated with incompatibility with surrounding land use would occur.						
(d) Substantially impact surrounding communities due to sanitation and litter problems generated by transients displaced by downtown development? Although not expected to be a substantial direct impact of the project because substantial numbers of transients are not known to congregate onsite, the project, in tandem with other downtown redevelopment activities, would have a significant cumulative impact on surrounding communities resulting from sanitation problems and litter generation by transients who are displaced from downtown into surrounding canyons and vacant land as discussed in the FEIR. Continued support of Homeless Outreach Teams (HOTs) and similar transient outreach efforts will reduce, but not fully mitigate, the adverse impacts to surrounding neighborhoods caused by the transient relocation. Therefore, the proposed project would result in cumulatively significant and not fully mitigated impacts to surrounding neighborhoods.		X			X	

Addendum to the Downtown Community Plan	37	June 2010
FEIR for the Civic Center Complex Project		

	Signifi And Mitiga (SN	Not ated	B Mitig	ficant ut jated M)	Signi	ot ficant IS)
Issues and Supporting Information	Direct (D)	Cumulative (C)	Direct (D)	Cumulative (C)	Direct (D)	Cumulative (C)
2.11 MINERAL RESOURCES						
(a) Substantially reduce the availability of important mineral resources? The FEIR states that the viable extraction of mineral resources is limited in the Centre City due to its urbanized nature and the fact that the area is not designated as having high mineral resource potential. Therefore, no impact associated with this issue would occur.					X	X
2.12 NOISE						
(a) Substantial noise generation? The proposed project would not result in substantial noise generation from any stationary sources over the long-term. Short-term construction noise impacts would be avoided by adherence to construction noise limitations imposed by the City's Noise Abatement and Control Ordinance. In addition, the proposed project is consistent with the land use designation for this site in the Downtown Community Plan. Therefore, as significant noise impacts were not identified in the Downtown Community Plan, the proposed project is not expected to result in substantial noise increases. Thus, no significant impact related to noise generation would be associated with the proposed project. However, the project would, in combination with other development in the downtown, contribute to the cumulatively significant traffic noise increases on nine street segments. This impact is consistent with the analysis of the FEIR and considered cumulatively significant and not mitigated.		X			X	

Addendum to the Downtown Community Plan	38
FEIR for the Civic Center Complex Project	

June 2010

	Significant And Not Mitigated (SNM)		B Mitig	Significant But Mitigated (SM)		ot ficant IS)
Issues and Supporting Information	Direct (D)	Cumulative (C)	Direct (D)	Cumulative (C)	Direct (D)	Cumulative (C)
(b) Substantial exposure of required outdoor residential open spaces or public parks and plazas to noise levels (e.g. exposure to levels exceeding 65 dBA CNEL)? The proposed redevelopment is a public/civic use project by the PDO, and the common outdoor space proposed by the project is not required by the PDO. Therefore, substantial exposure of required residential open spaces to noise levels exceeding the 65 dB (A) CNEL standard would not occur; project-level and cumulative impacts associated with this issue are not significant. As detailed in response 11 (a) above, the proposed project would not result in direct significant noise impacts due to generation of vehicular traffic. Thus, direct significant noise impacts to outdoor spaces at adjacent existing or future residential units would not occur. However, the project would, in combination with other development in the downtown, contribute to cumulatively significant traffic noise increases. This cumulative noise effect could adversely affect residential outdoor spaces. This impact is consistent with the analysis of the FEIR and considered cumulatively significant and not mitigated.		X			X	
(c) Substantial interior noise within habitable rooms (e.g. levels in excess of 45 dBA CNEL)? Project impacts associated with substantial interior noise within habitable rooms would not occur since the proposed project does not include habitable rooms.					X	X

Addendum to the Downtown Community Plan	39	June 2010
FEIR for the Civic Center Complex Project		

	Significant And Not Mitigated (SNM)		B Mitig	ficant ut jated M)	Not Significant (NS)	
Issues and Supporting Information	Direct (D)	Cumulative (C)	Direct (D)	Cumulative (C)	Direct (D)	Cumulative (C)
2.13 POPULATION AND HOUSING						
(a) Substantially induce population growth in an area? The proposed project is consistent in land use with the San Diego Downtown Community Plan. Adverse physical changes associated with the population growth generated by the proposed project would be consistent with the assumptions analyzed throughout the FEIR. Therefore, project-level and cumulative impacts associated with this issue are not significant.					X	X
(b) Substantial displacement of existing housing units or people? No housing units currently exist on the project site. Therefore, project-level and cumulative impacts associated with this issue would not occur.					X	X
2.14 PUBLIC SERVICES AND UTILITIES						
(a) Substantial adverse physical impacts associated with the provision of new schools? The FEIR concludes that the additional student population anticipated at build out of the downtown area would require the construction of at least one additional school. In and of itself, the proposed project, an official government building, would not generate students and would not warrant construction of a new school facility. However, the project would contribute, in combination with other development in downtown to the need for at least one additional school in downtown, consistent with the analysis of the FEIR. Nevertheless, as indicated in the FEIR, the specific future location of a new school is unknown at present time. Pursuant to					X	X

Addendum to the Downtown Community Plan	40	June 2010
FEIR for the Civic Center Complex Project		

	Significant And Not Mitigated (SNM)		And No Mitigate		B Mitig	ficant ut jated M)	Signi	ot ficant IS)
Issues and Supporting Information	Direct (D)	Cumulative (C)	Direct (D)	Cumulative (C)	Direct (D)	Cumulative (C)		
Section 15145 of the California Environmental Quality Act (CEQA), analysis of the physical changes in the downtown planning area, which may occur from future construction of schools, would be speculative and no further analysis of their impacts is required. However, construction of new schools would be subject to CEQA. Environmental documentation prepared pursuant to CEQA would identify potentially significant impacts and appropriate mitigation measures.								
(b) Substantial adverse physical impacts associated with the provision of new libraries? The FEIR concludes that, cumulatively, development in the downtown would generate the need for a new Main Library and possibly several smaller libraries within the downtown. In and of itself, the proposed project would not generate additional demand necessitating the construction of new library facilities. However, the proposed project would contribute to the cumulative need for new library facilities in the downtown identified in the FEIR. Nevertheless, the specific future location of these facilities (except the Main Library) is unknown at present time. Pursuant to Section15145 of the California Environmental Quality Act (CEQA), analysis of the physical changes in the downtown planning area, which may occur from future construction of these public facilities, would be speculative and no further analysis of their impacts is required (The environmental impacts of the Main Library were analyzed in a Mitigated Negative Declaration prepared					X	X		

Addendum to the Downtown Community Plan	41	June 2010
FEIR for the Civic Center Complex Project		

	Significant And Not Mitigated (SNM)		B Mitig	ficant ut jated M)	Signi	ot ficant IS)
Issues and Supporting Information	Direct (D)	Cumulative (C)	Direct (D)	Cumulative (C)	Direct (D)	Cumulative (C)
by the City of San Diego). Environmental documentation prepared pursuant to CEQA would identify potentially significant impacts and appropriate mitigation measures.						
(c) Substantial adverse physical impacts associated with the provision of new fire protection/emergency facilities? The FEIR does not conclude that the cumulative development of the downtown would generate additional demand necessitating the construction of new fire protection/emergency facilities. Since the land use designation of the proposed development is consistent with the land use designation assumed in the FEIR analysis, the project would not generate a level of demand for fire protection/emergency facilities beyond the level assumed by the FEIR. However, the FEIR reports that the San Diego Fire Department is in need of securing sites for two new fire stations in the downtown area. Pursuant to Section 15145 of the California Environmental Quality Act (CEQA), analysis of the physical changes in the downtown planning area that may occur from future construction of potential fire station facilities would be speculative and no further analysis of the impact is required. However, one site has been identified at the southeast corner of Pacific Highway and Cedar Street, and a Secondary Study has been prepared for the Fire Station No. 2 project. The construction of additional facilities would be subject to CEQA. Environmental documentation prepared pursuant to CEQA would identify					X	X

Addendum to the Downtown Community Plan	42	
FEIR for the Civic Center Complex Project		

	Significant And Not Mitigated (SNM)		And Not Mitigated		And Not Mitigated		B Mitig	ficant ut jated M)	Signi	lot ficant IS)
Issues and Supporting Information	Direct (D)	Cumulative (C)	Direct (D)	Cumulative (C)	Direct (D)	Cumulative (C)				
significant impacts and appropriate mitigation measures.										
(d) Substantial adverse physical impacts associated with the provision of new law enforcement facilities? The FEIR analyzes impacts to law enforcement service resulting from the cumulative development of the downtown and concludes the construction of new law enforcement facilities would not be required. Since the land use designation of the proposed development is consistent with the land use designation assumed in the FEIR analysis, the project would not generate a level of demand for law enforcement facilities beyond the level assumed by the FEIR. However, the need for a new facility could be identified in the future. Pursuant to Section15145 of the California Environmental Quality Act (CEQA), analysis of the physical changes in the downtown planning area that may occur from the future construction of law enforcement facilities would be speculative and no future analysis of their impacts would be required. However, construction of new law enforcement facilities would be subject to CEQA. Environmental documentation prepared pursuant to CEQA would identify potentially significant impacts and appropriate mitigation measures.					X	X				
(e) Substantial adverse physical impacts associated with the provision of new water transmission or treatment facilities? A Water Supply Assessment prepared by the City of San Diego Public Utilities, Water and Wastewater Department on May 3, 2010					X	X				

Addendum to the Downtown Community Plan	43	June 2010
FEIR for the Civic Center Complex Project		

	Significant And Not Mitigated (SNM)		d Not But gated Mitigated		Not Significant (NS)	
Issues and Supporting Information	Direct (D)	Cumulative (C)	Direct (D)	Cumulative (C)	Direct (D)	Cumulative (C)
states that the project can be served by existing supplies and facilities under the 2005 Urban Water Management Plan (UWMP) for the City of San Diego based on a Water Demand Study (included as Appendix E). The Water Demand Study shows water use for the project by calculating existing demand, proposed demand, and proposed demand less the existing demand with Leadership in Energy and Environmental Design (LEED) demand reductions included. Existing demand in gallons per day (gpd) for the existing use on the project site is calculated to be approximately 15,456 or (0.015) million gallons per day (mgd). Proposed gpd calculated for the project resulted in approximately 31,945 or (0.032) million gallons per day. However, this increase does not take into account LEED water efficiencies which the proposed facilities would use to conserve water. The LEED Reduction Factors include 50% for landscaping such as drip irrigation, 40% for waterless urinals, dual flush toilets and low flow faucets, and 25% for gray water use on landscaping. However, feasibility of the project implementing the use of gray water is unknown at this time. Implementation of these LEED conservation measures would reduce water use of the proposed project to 13,000 gpd or (0.013) mgd, which would result in an increase of water use on the site of 0.004 mgd. In addition, there may be opportunity of additional savings through the use of cooling tower water and agreements with NRG Energy Inc. who provide cooling tower water services. Therefore, potential						

Addendum to the Downtown Community Plan	44
FFIR for the Civic Center Complex Project	

	Significant And Not Mitigated (SNM)		B Mitig	ficant ut gated M)	Signi	ot ficant IS)
Issues and Supporting Information	Direct (D)	Cumulative (C)	Direct (D)	Cumulative (C)	Direct (D)	Cumulative (C)
direct impacts would not be significant. Buildout of the 2006 Downtown Community Plan would generate 4.2% more water demand than planned for in the adopted 2005 UWMP. The proposed project would contribute to this cumulative water supply impact. However, the San Diego County Water Authority has clearly stated in its 2005 UWMP that additional supplies are available through its Metropolitan Water District of Southern California (MWD) purchasing agreements should any of the member agencies demand water in excess of planned supplies. Additionally, the project water demand (an increase of only 0.004 mgd) is not a considerable contribution to the cumulative impact. Therefore, the project's contribution to this cumulative impact would not be significant.						
(f) Substantial adverse physical impacts associated with the provision of new storm water facilities? The FEIR concludes that the cumulative development of the downtown would not impact the existing downtown storm drain system. Since implementation of the proposed project would result in an amount of impervious surfaces similar to the existing use of the site, the amount of runoff volume entering the storm drain system would not create demand for new storm water facilities. Direct and cumulative impacts associated with this issue are not considered significant.					X	X
(g) Substantial adverse physical impacts associated with the provision of new					X	X

Addendum to the Downtown Community Plan	45	June 2010
FEIR for the Civic Center Complex Project		

	Signifi And Mitiga (SN	Not ated	B Mitig	ficant ut jated M)	Signi	ot ficant IS)
Issues and Supporting Information	Direct (D)	Cumulative (C)	Direct (D)	Cumulative (C)	Direct (D)	Cumulative (C)
wastewater transmission or treatment facilities? The FEIR concludes that new wastewater treatment facilities would not be required to address the cumulative development of the downtown. In addition, sewer improvements that may be needed to serve the proposed project are categorically exempt from environmental review under CEQA as stated in the FEIR. Therefore, impacts associated with this issue would not be significant.						
(h) Substantial adverse physical impacts associated with the provision of new landfill facilities? The FEIR concludes that cumulative development within the downtown would increase the amount of solid waste to the Miramar Landfill and contribute to the eventual need for an alternative landfill. Although the proposed project would generate a higher level of solid waste than the existing use of the site, implementation of a mandatory Waste Management Plan and compliance with the applicable provisions of the San Diego Municipal Code would ensure that both short-term and long-term project-level impacts are not significant. However, the project would contribute, in combination with other development activities in downtown, to the cumulative increase in the generation of solid waste sent to Miramar Landfill and the eventual need for a new landfill as identified in the FEIR. The location and size of a new landfill is unknown at this time. Pursuant to Section15145 of the California Environmental Quality Act (CEQA),					X	X

Addendum to the Downtown Community Plan	46	June 2010
FEIR for the Civic Center Complex Project		

	Significant Significant And Not But Mitigated Mitigated (SNM) (SM)			Not Significant (NS)		
Issues and Supporting Information	Direct (D)	Cumulative (C)	Direct (D)	Cumulative (C)	Direct (D)	Cumulative (C)
analysis from the physical changes that may occur from future construction of landfills would be speculative and no further analysis of their impacts is required. However, construction or expansion of a landfill would be subject to CEQA. Environmental documentation prepared pursuant to CEQA would identify potentially significant impacts of the proposed project and appropriate mitigation measures. Therefore, cumulative impacts of the proposed project are also considered not significant.						
2.15 PARKS AND RECREATIONAL FACILITIES						
(a) Substantial increase in the use of existing neighborhood and regional parks or other recreational facilities such that substantial physical deterioration of the facility would occur or be accelerated? The FEIR discusses impacts to parks and recreational facilities and the maintenance thereof and concludes that buildout of the Downtown Community Plan would not result in significant impacts associated with this issue. Since the land use designation of the proposed development does not differ from the land use designation assumed in the FEIR analysis, the project would not generate a level of demand for parks and recreational facilities beyond the level assumed by the FEIR. Therefore, substantial deterioration of existing neighborhood or regional parks would not occur or be substantially accelerated as a result of the proposed project. No significant impacts with this issue would occur.					X	X

Addendum to the Downtown Community Plan	47	June 2010
FEIR for the Civic Center Complex Project		

	And Mitig	Significant And Not Mitigated (SNM)		And Not But Mitigated Mitigated			Significan		
Issues and Supporting Information	Direct (D)	Cumulative (C)	Direct (D)	Cumulative (C)	Direct (D)	Cumulative (C)			
2.16 TRANSPORTATION/TRAFFIC									
(a) Cause the LOS on a roadway segment or intersection to drop below LOS E? Based on Centre City Cumulative Traffic Generation Rates contained in the May 2003 San Diego Municipal Code Trip Generation Manual, the worst-case scenario for automobile trips by the project is 2,338 Average Daily Trips (ADT) based on a trip generation rate of 10 ADT per 1,000 square feet of government office (total of 2,048 ADT) and 18 ADT per 1,000 square feet of retail space (total of 290 ADT) for the proposed project (Fehr and Peers Traffic Memorandum, Appendix F). Anticipated traffic generation does not exceed the 2,400 ADT threshold used for determining the need for a traffic study established in the FEIR, therefore the project is not considered a large project that would generate significant automobile trips. With buildout of the Downtown Community Plan, a total of 62 intersections are anticipated to operate at LOS F. The proposed project's direct impacts on downtown roadway segments or intersections would not be significant; however, the traffic generated by the proposed project would, in combination with the traffic generated by other downtown development, contribute to the significant cumulative traffic impacts projected in the FEIR to occur on a number of downtown roadway segments and intersections, and streets within neighborhoods surrounding the Plan area at buildout of the downtown. The FEIR includes mitigation measures to address		X			X				

Addendum to the Downtown Community Plan
FFIR for the Civic Center Complex Project

	Signifi And Mitiga (SN	Not ated	B Mitig	ficant ut jated M)	Signi	ot ficant IS)
Issues and Supporting Information	Direct (D)	Cumulative (C)	Direct (D)	Cumulative (C)	Direct (D)	Cumulative (C)
these impacts, but the identified measures may or may not be able to fully mitigate these cumulative impacts due to constraints imposed by bicycle and pedestrian activities and the land uses adjacent to affected roadways. These mitigation measures are not the responsibility of the proposed project, and are therefore not included in Appendix A. Therefore, consistent with the analysis of the FEIR, the proposed project would contribute to significant cumulative impacts associated with this issue.						
(b) Cause the LOS on a freeway segment to drop below LOS E or cause a ramp delay in excess of 15 minutes? The FEIR concludes that development within the downtown will result in significant cumulative impacts to freeway segments and ramps serving the downtown planning area. Since the land use designation of the proposed development is consistent with the land use designation assumed in the FEIR analysis, the proposed development would contribute on a cumulative-level to the substandard LOS F identified in the FEIR on all freeway segments in the downtown area and several ramps serving the downtown. TRF-A.2.1-1 would reduce these impacts to the extent feasible, but not to below the level of significance. This mitigation measure is not the responsibility of the proposed project, and therefore is not included in Appendix A. The FEIR concludes that the uncertainty associated with implementing freeway improvements and limitations in increasing ramp capacity limits the feasibility of fully		X			X	

Addendum to the Downtown Community Plan	49	June 2010
FEIR for the Civic Center Complex Project		

	And Mitig	Significant And Not Mitigated (SNM)		ficant ut gated M)	Signi	ot ficant IS)
Issues and Supporting Information	Direct (D)	Cumulative (C)	Direct (D)	Cumulative (C)	Direct (D)	Cumulative (C)
mitigating impacts to these facilities. Thus, the proposed project's cumulative-level impacts to freeways would remain significant and unavoidable, consistent with the analysis of the FEIR. The proposed project would not have a direct impact on freeway segments and ramps.						
(c) Create an average demand for parking that would exceed the average available supply? The proposed project is considered mixed-use (office and retail) per the Centre City PDO. The Centre City PDO requires a minimum of 1.5 off-street parking spaces per 1,000 square feet and is exempt from retail parking requirements since the retail space would total less than 30,000 square feet. The project would result in the need for a minimum of 828 parking spaces. The Evan Jones Parkade, located adjacent to the project site, is an approximate 1,100 stall above-grade parking structure that currently provides parking for the existing City buildings proposed by the project for demolition. This parking structure would continue to provide parking for the new City Hall facility. In addition, implementation of the project would include two levels of subterranean parking providing approximately 461 parking spaces that may be increased through the use of mechanical or robotic parking to approximately 840. Therefore, with parking provided by the proposed underground parking garage and the Evan Jones Parkade, the proposed project would not result in a significant direct impact on downtown parking.		X			X	

Addendum to the Downtown Community Plan	50	June 2010
FEIR for the Civic Center Complex Project		

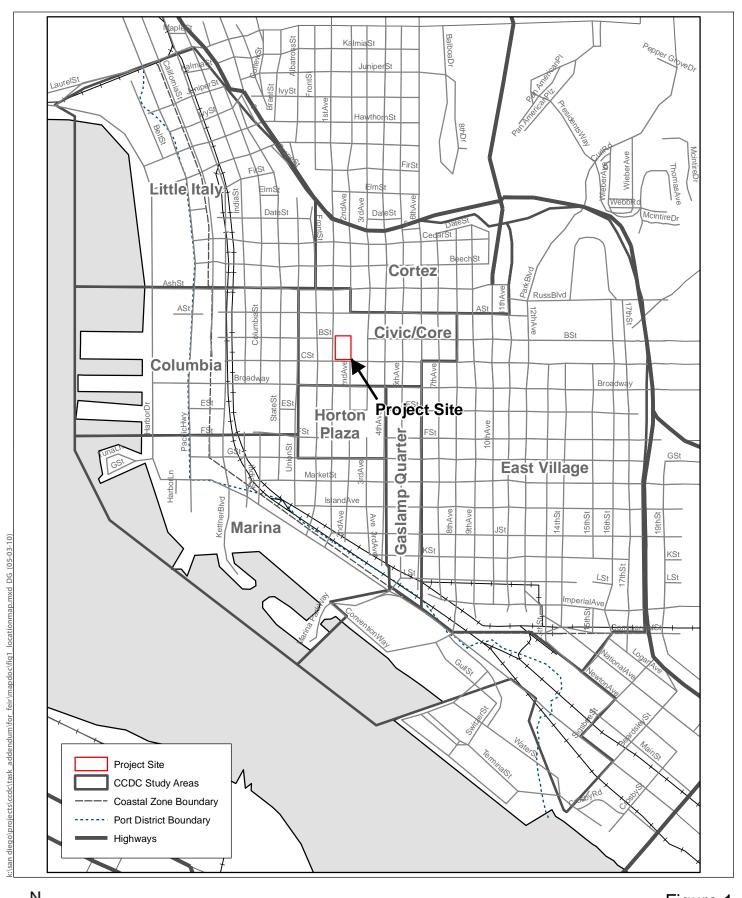
	Significant And Not Mitigated (SNM)		And Not But Mitigated Mitigated		Not Significant (NS)	
Issues and Supporting Information	Direct (D)	Cumulative (C)	Direct (D)	Cumulative (C)	Direct (D)	Cumulative (C)
However, demand generated by cumulative downtown development would exceed the amount of parking provided by such development in accordance with the PDO. Implementation of FEIR Mitigation Measure TRF-D.1-1 would reduce, but not fully mitigate, the significant cumulative impact of excessive parking demand (this mitigation measure is not the responsibility of the proposed project, and therefore is not included in Appendix A). Therefore, the proposed project would contribute to the cumulatively significant and not mitigated shortfall in parking supply anticipated to occur throughout the downtown by the FEIR.						
(d) Substantially discourage the use of alternative modes of transportation or cause transit service capacity to be exceeded? The proposed project does not include any features that would discourage the use of alternatives modes of transportation. In addition, the project site is located adjacent to an existing light-rail trolley station on C Street and there is regular bus service adjacent to the project site on A Street and First Avenue, and elsewhere in the Civic/Core District. The project's proximity to several existing and planned community serving uses, including nearby shopping and recreational activities, also encourages walking. Additionally, as stated in the FEIR, SANDAG has indicated that transit facilities should be sufficient to serve the downtown population without exceeding capacity.					X	X

Addendum to the Downtown Community Plan	51	June 2010
FEIR for the Civic Center Complex Project		

	Signifi And Mitiga (SN	Not ated	B Mitig	Significant But Mitigated (SM)		ot ficant IS)
Issues and Supporting Information	Direct (D)	Cumulative (C)	Direct (D)	Cumulative (C)	Direct (D)	Cumulative (C)
2.17 MANDATORY FINDINGS OF SIGNIFICANCE						
(a) Does the project have the potential to degrade the quality of the environment, substantially reduce the habitat of a fish or wildlife species, cause a fish or wildlife population to drop below self-sustaining levels, threaten to eliminate a plant or animal community, reduce the number or restrict the range of a rare or endangered plant or animal or eliminate important examples of the major periods of California history or prehistory? As indicated in the FEIR, due to the highly urbanized nature of the downtown area, no sensitive plant or animal species, habitats, or wildlife migration corridors are located in the Centre City area. However, the project does have potential to eliminate important examples of major periods of California history or prehistory at the project level. No other aspects of the project would substantially degrade the environment. Cumulative impacts described in the subsection 16.b below.	X	X				
(b) Does the project have impacts that are individually limited, but cumulatively considerable? ("Cumulatively considerable" means that the incremental effects of a project are considerable when viewed in connection with the effects of past projects, the effects of other current projects, and the effects of probable future projects)? As acknowledged in the FEIR, implementation of the Downtown Community Plan, PDO, and Redevelopment Plan will result in cumulative impacts associated with: air quality, historical resources, paleontological		X				

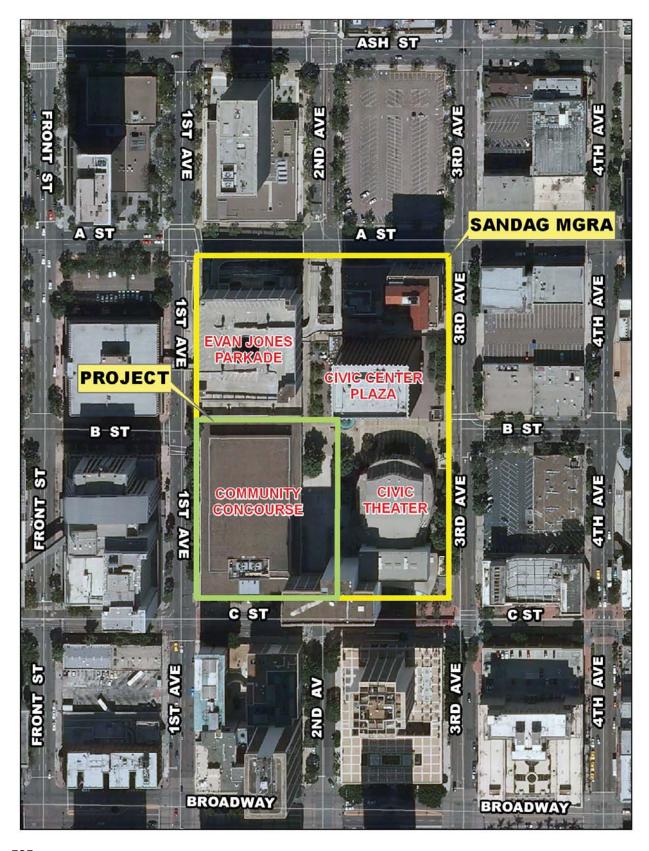
Addendum to the Downtown Community Plan	52	June 2010
FEIR for the Civic Center Complex Project		

	Signifi And Mitiga (SN	Not ated	Significant But Mitigated (SM)		Not Significant (NS)	
Issues and Supporting Information	Direct (D)	Cumulative (C)	Direct (D)	Cumulative (C)	Direct (D)	Cumulative (C)
resources, physical changes associated with transient activities, noise, traffic, parking, and water quality. This project will contribute to those impacts. Implementation of the mitigation measures identified in the FEIR would reduce some significant impacts; however, the impacts would remain significant and unavoidable. Cumulative impacts would not be greater than those identified in the FEIR.						
(c) Does the project have environmental effects that will cause substantial adverse effects on human beings, either directly or indirectly? As described elsewhere in this study, the proposed project would result in significant and unmitigated impacts. Those impacts associated with air and noise could have substantial adverse effects on human beings. However, these impacts would be no greater than those assumed in the FEIR. Implementation of the mitigation measures identified in the FEIR would mitigate many, but not all, of the significant impacts.	X	X				



Civic Center Complex Project CCDC Addendum to FEIR

Figure 1 Location Map



Source: ZGF



N NO SCALE

Civic Center Complex Project CCDC Addendum to FEIR

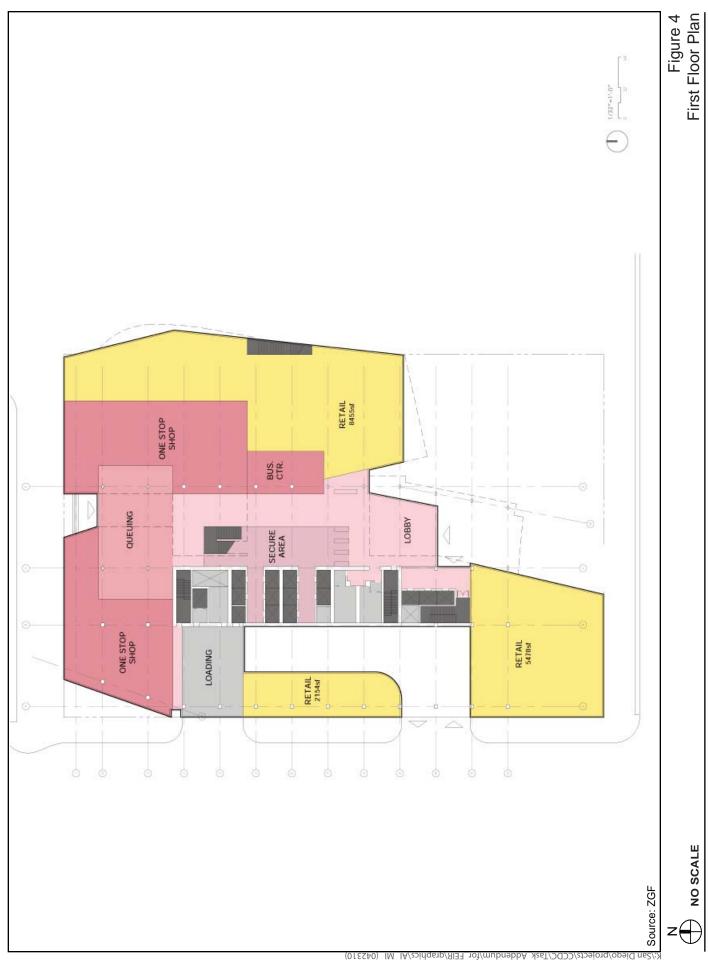


Figure 4
First Floor Plan
June 2010

Civic Center Complex Project CCDC Addendum to FEIR

Civic Center Complex Project CCDC Addendum to FEIR


June 2010

Civic Center Complex Project CCDC Addendum to FEIR

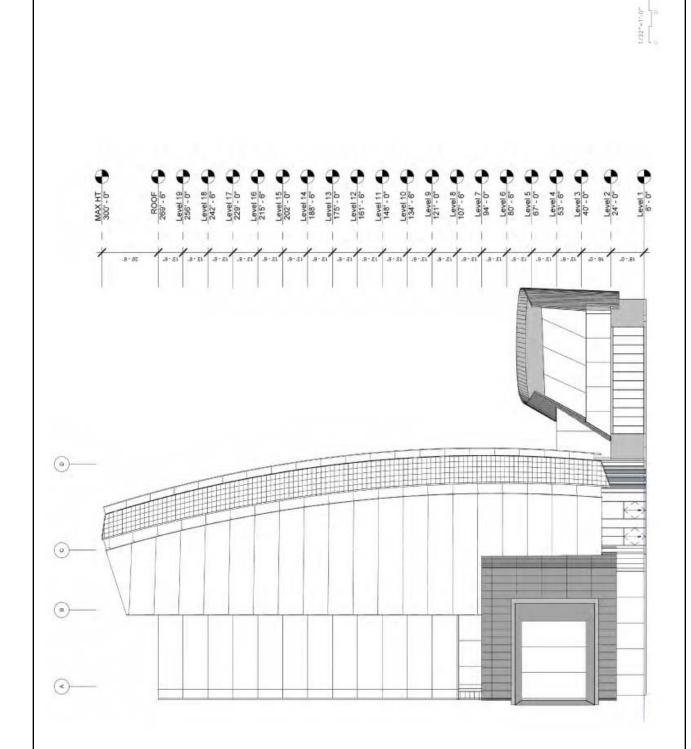
June 2010



Civic Center Complex Project CCDC Addendum to FEIR



N No scale
Civic Center Complex Project
CCDC Addendum to FEIR

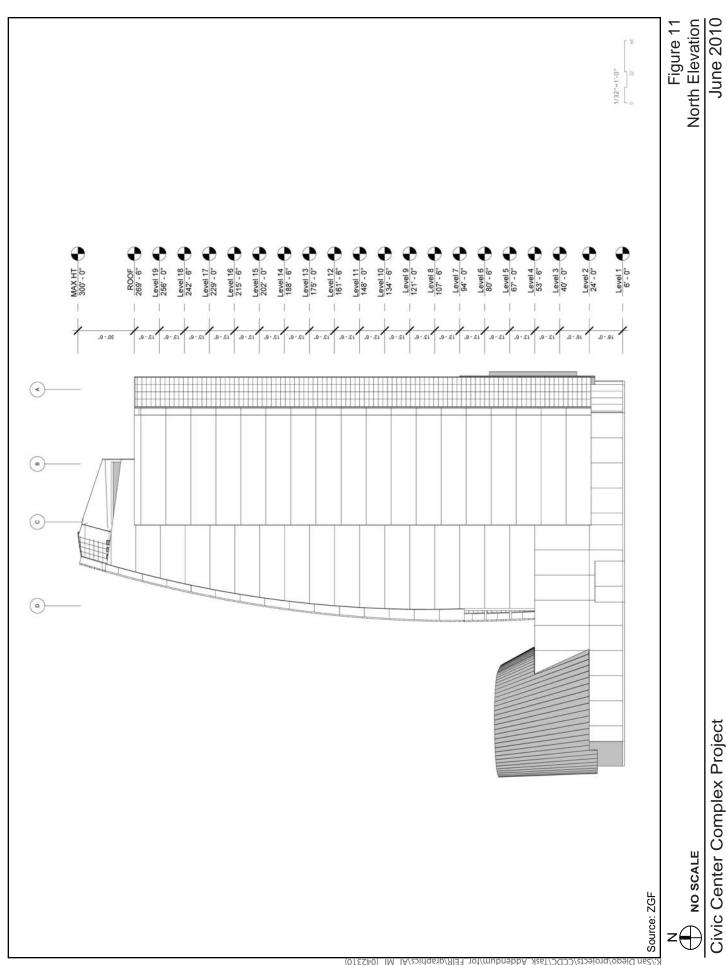


NO SCALE

N No scale
Civic Center Complex Project
CCDC Addendum to FEIR

S./San Dieqo/projects/CCDC/Task Addendum/for FEIR/qraphics/AI III (04231)

Oolge
C./San Dieqo/projects/CCDC/Task Addendum/for FEIR/qraphics/AI III (04231)



SIGNIFICANT IMPACT(S)	MITIGATION MEASURE(S)	IMPLEMENTATION TIME FRAME	IMPLEMENTATION RESPONSIBILITY	VERIFICATION RESPONSIBILITY			
AIR QUALITY (AQ)							
Impact AQ-B.1: Dust and construction equipment engine emissions generated during grading and demolition would impact local and regional air quality. (Direct and Cumulative)	 Mitigation Measure AQ-B.1-1: Prior to approval of a Grading or Demolition Permit, the City shall confirm that the following conditions have been applied, as appropriate: Exposed soil areas shall be watered twice per day. On windy days or when fugitive dust can be observed leaving the development site, additional applications of water shall be applied as necessary to prevent visible dust plumes from leaving the development site. When wind velocities are forecast to exceed 25 miles per hour, all ground disturbing activities shall be halted until winds that are forecast to abate below this threshold. 	Prior to Demolition or Grading Permit (Design)	Developer	City			
	 Dust suppression techniques shall be implemented including, but not limited to, the following: Portions of the construction site to remain inactive longer than a period of three months shall be seeded and watered until grass cover is grown or otherwise stabilized in a manner acceptable to the CCDC. On-site access points shall be paved as soon as feasible or watered periodically or otherwise stabilized. Material transported offsite shall be either sufficiently watered or securely covered to prevent excessive amounts of dust. The area disturbed by clearing, grading, earthmoving, or excavation operations shall be minimized at all times. Vehicles on the construction site shall travel at speeds less than 15 miles per hour. Material stockpiles subject to wind erosion during construction activities, which will not be utilized within three days, shall be covered with plastic, an alternative cover deemed equivalent to plastic, or sprayed with a nontoxic chemical stabilizer. Where vehicles leave the construction site and enter adjacent public streets, the streets shall be swept daily or washed down at the end of the work day to remove soil tracked onto the paved surface. Any visible track-out extending for more than fifty (50) feet from the access point 						

SIGNIFICANT IMPACT(S)	MITIGATION MEASURE(S)	IMPLEMENTATION TIME FRAME	IMPLEMENTATION RESPONSIBILITY	VERIFICATION RESPONSIBILITY
	shall be swept or washed within thirty (30) minutes of deposition.			
	6. All diesel-powered vehicles and equipment shall be properly operated and maintained.			
	7. All diesel-powered vehicles and gasoline-powered equipment shall be turned off when not in use for more than five minutes, as required by state law.			
	8. The construction contractor shall utilize electric or natural gas-powered equipment in lieu of gasoline or diesel-powered engines, where feasible.			
	9. As much as possible, the construction contractor shall time the construction activities so as not to interfere with peak hour traffic. In order to minimize obstruction of through traffic lanes adjacent to the site, a flag-person shall be retained to maintain safety adjacent to existing roadways, if necessary.			
	10. The construction contractor shall support and encourage ridesharing and transit incentives for the construction crew.			
	11. Low VOC coatings shall be used as required by SDAPCD Rule 67. Spray equipment with high transfer efficiency, such as the high volume-low pressure (HPLV) spray method, or manual coatings application such as paint brush hand roller, trowel, spatula, dauber, rag, or sponge, shall be used to reduce VOC emissions, where feasible.			
	12. If construction equipment powered by alternative fuel sources (LPG/CNG) is available at comparable cost, the developer shall specify that such equipment be used during all construction activities on the development site.			
	13. The developer shall require the use of particulate filters on diesel construction equipment if use of such filters is demonstrated to be cost-competitive for use on this development.			
	14. During demolition activities, safety measures as required by City/County/State for removal of toxic or hazardous materials shall be utilized.			
	15. Rubble piles shall be maintained in a damp state to minimize dust generation.			
	16. During finish work, low-VOC paints and efficient transfer systems shall be utilized, to the extent possible.			
	17. If alternative-fueled and/or particulate filter-equipped construction			

SIGNIFICANT IMPACT(S)	MITIGATION MEASURE(S)	IMPLEMENTATION TIME FRAME	IMPLEMENTATION RESPONSIBILITY	VERIFICATION RESPONSIBILITY
	equipment is not feasible, construction equipment shall use the newest, least-polluting equipment, whenever possible.			
HISTORICAL RESOURCES (HIST)				
Impact HIST-A.1: Future development in downtown could impact architectural resources. (Direct and Cumulative)	 Mitigation Measure HIST-A.1-1: For construction or development permits that may impact potentially historical resources which are 45 years of age or older and which have not been evaluated for local, state and federal historic significance, a site specific survey shall be required in accordance with the Historical Resources Regulations in the Land Development Code. Based on the survey and the best information available, City Staff to the Historical Resources Board (HRB) shall determine whether historical resources exist, whether potential historical resource(s) is/are eligible for designation as designated historical resource(s) by the HRB, and the precise location of the resource(s). The identified historical resource(s) may be nominated for HRB designation as a result of the survey pursuant to Chapter 12, Article 3, Division 2, Designation of Historical Resource procedures, of the Land Development Code. All applications for construction and development permits where historical resources are present on the site shall be evaluated by City Staff to the HRB pursuant to Chapter 14, Article 3, Division 2, Historical Resources Regulations of the Land Development Code. National Register-Listed/Eligible, California Register-Listed/Eligible Resources: Resources listed in or formally determined eligible for the National Register or California Register and resources identified as contributing within a National or California Register District, shall be retained onsite and any improvements, renovation, rehabilitation and/or adaptive reuse of the property shall ensure its preservation and be consistent with the Secretary of the Interior's Standards for the Treatment of Historic Properties (1995) and the associated Guidelines. San Diego Register-Listed Resources: Resources listed in the San Diego Register of historical Resources, or determined to be a contributor to a San Diego Register District, shall, whenever possible, be retained on-site. Partial retention, relocation,	Prior to Development Permit (Design) Prior to Demolition, Grading, and/or Building Permit (Design) Prior to Certificate of Occupancy (Implementation)	Developer	CCDC/City

SIGNIFICANT IMPACT(S)	MITIGATION MEASURE(S)	IMPLEMENTATION TIME FRAME	IMPLEMENTATION RESPONSIBILITY	VERIFICATION RESPONSIBILITY
	Mitigation Measure HIST-A.1-3: If a designated or potential historical resource ("historical resource") as defined in the Land Development Code would be demolished, the following measure shall be implemented in accordance with Chapter 14, Article 3, Division 2, Historical Resources Regulations of the Land Development Code.			
	 I. Prior to Issuance of a Demolition Permit A. A Documentation Program (DP) shall be submitted to City Staff to the Historic Resources Board (HRB) ("City Staff") for review and approval and shall include the following: 1. Photo Documentation (a) Documentation shall include professional quality photo documentation of the structure prior to demolition with 35mm black and white photographs, 4x6 standard format, taken of all four elevations and close-ups of select architectural elements, such as, but not limited to, roof/wall junctions, window treatments, decorative hardware. Photographs shall be of archival quality and easily reproducible. (b) Xerox copies or CD of the photographs shall be submitted for archival storage with the City of San Diego Historical Resources Board and the CCDC Project file. One set of original photographs and negatives shall be submitted for archival storage with the California Room of the City of San Diego Public Library, the San Diego Historical Society and/or other relative historical society or group(s). 2. Required drawings (a) Measured drawings of the building's exterior elevations depicting existing conditions or other relevant features shall be produced from recorded, accurate measurements. If portions of the building are not accessible for measurement, or cannot be reproduced from historic sources, they should not be drawn, but clearly labeled as not accessible. Drawings produced in ink on translucent material or archivally stable material (blueline drawings are acceptable). Standard drawing sizes are 19" x 24" or 24" x 36", standard scale is 1/4" = 1 foot. (b) One set of measured drawings shall be submitted for 			

SIGNIFICANT IMPACT(S)	MITIGATION MEASURE(S)	IMPLEMENTATION TIME FRAME	IMPLEMENTATION RESPONSIBILITY	VERIFICATION RESPONSIBILITY
Impact HIST-B.1: Development in downtown could impact significant buried archaeological resources. (Direct and Cumulative)	archival storage with the City of San Diego His torical Resources Board, the CCDC Project file, the South Coastal Information Center, the California Room of the City of San Diego Public Library, the San Diego Historical Society and/or other historical society or group(s). B. Prior to the first Precon Meeting, City Staff shall verify that the DP has been approved. C. In addition to the Documentation Program, the Applicant shall comply with any other conditions contained in the Site Development Permit pursuant to Chapter 14, Article 3, Division 2, Historical Resources Regulations of the Land Development Code. Mitigation Measure HIST-B.1-1: If the potential exists for direct and/or indirect impacts to significant buried archaeological resources, the following measures shall be implemented in coordination with a Development Services Department designee and/or City Staff to the Historic Resources Board (HRB) ("City Staff") in accordance with Chapter 14, Article 3, Division 2, Historical Resources Regulations of the Land Development Code. Prior to issuance of any permit that could directly affect an archaeological resource, City Staff shall assure that all elements of the MMRP are performed in accordance with all applicable City regulations and guidelines by an Archaeologist meeting the qualifications specified in Appendix B of the San Diego Land Development Code, Historical Resources Guidelines. City Staff shall also require that the following steps be taken to determine: (1) the presence of archaeological resources and (2) the appropriate mitigation for any significant resources which may be impacted by a development activity. Sites may include residential and commercial properties, privies, trash pits, building foundations, and industrial features representing the contributions of people from diverse socio-economic and ethnic backgrounds. Sites may also include resources which also meet the definition of historical resources or unique archaeological resources under CEQA or the SDMC shall be treated in accordanc	Prior to Demolition or Grading Permit (Design) Prior to Certificate of Occupancy (Implementation)	Developer	CCDC
	resources shall be prepared to the satisfaction of City Staff as part of an			

Environmental Secondary Study for any activity which involves excavation or building demolition. The initial evaluation shall be guided by an appropriate level research design in accordance with the City's Land Development Code. Historical Resources Guidelines. The person completing the initial review shall meet the qualification requirements as set forth in the Historical Resources Guidelines and shall be approved by City Staff. The initial evaluation shall consist, at a minimum, of a review of the following historical sources: The 1876 Bird's Eye View of San Diego, all Samborn Fire Insurance Company maps, appropriate City directories and maps that identify historical properties or archaeological sites, and a records search at the South Coastal Information Center for archaeological resources located within the property boundaries. Historical and existing land uses shall also be reviewed to assess the potential presence of significant prehistoric and historic archaeological resources. The person completing the initial review shall also consult with and consider input from local individuals and groups with expertise in the historical resources of the San Diego area. These experts may include the University of California, San Diego area. These experts may include the University of California, San Diego area. These experts may include the University of California, San Diego area. These experts may include the University of California, San Diego state University, San Diego Museum of Man, Save Our Heige Organization (SOHO), local historical and archaeological groups, the Native American Heritage Commission (NAHC). designated community planning groups, and other individuals or groups that may have specific knowledge of the area. Consultation with these or other individuals and groups shall occur as early as possible in the evaluation process. When the initial evaluation indicates that important archaeological sites may be present on a project site but hiterpresence cannot be confirmed prior to construction or demoli	SIGNIFICANT IMPACT(S)	MITIGATION MEASURE(S)	IMPLEMENTATION TIME FRAME	IMPLEMENTATION RESPONSIBILITY	VERIFICATION RESPONSIBILITY
No further action is required if the initial evaluation demonstrates there is no potential for subsurface resources. The results of this research shall be summarized in the Secondary Study. Step 2-Testing		or building demolition. The initial evaluation shall be guided by an appropriate level research design in accordance with the City's Land Development Code, Historical Resources Guidelines. The person completing the initial review shall meet the qualification requirements as set forth in the Historical Resources Guidelines and shall be approved by City Staff. The initial evaluation shall consist, at a minimum, of a review of the following historical sources: The 1876 Bird's Eye View of San Diego, all Sanborn Fire Insurance Company maps, appropriate City directories and maps that identify historical properties or archaeological sites, and a records search at the South Coastal Information Center for archaeological resources located within the property boundaries. Historical and existing land uses shall also be reviewed to assess the potential presence of significant prehistoric and historic archaeological resources. The person completing the initial review shall also consult with and consider input from local individuals and groups with expertise in the historical resources of the San Diego area. These experts may include the University of California, San Diego State University, San Diego Museum of Man, Save Our Heritage Organization (SOHO), local historical and archaeological groups, the Native American Heritage Commission (NAHC), designated community planning groups, and other individuals or groups that may have specific knowledge of the area. Consultation with these or other individuals and groups shall occur as early as possible in the evaluation process. When the initial evaluation indicates that important archaeological sites may be present on a project site but their presence cannot be confirmed prior to construction or demolition due to obstructions or spatially limited testing and data recovery, the applicant shall prepare and implement an archaeological monitoring program as a condition of development approval to the satisfaction of City Staff. If the NAHC Sacred Lands File search is positive for Native			

SIGNIFICANT IMPACT(S)	MITIGATION MEASURE(S)	IMPLEMENTATION TIME FRAME	IMPLEMENTATION RESPONSIBILITY	VERIFICATION RESPONSIBILITY
	A testing program is required if the initial evaluation demonstrates that there is a potential for subsurface resources. The testing program shall be conducted during the hazardous materials remediation or following the removal of any structure or surface covering which may be underlain by potential resources. The removal of these structures shall be conducted in a manner which minimizes disturbance of underlying soil. This shall entail a separate phase of investigations from any mitigation monitoring during construction.			
	The testing program shall be performed by a qualified Historical Archaeologist meeting the qualifications specified in Appendix B of the San Diego Land Development Code, Historical Resources Guidelines. The Historical Archaeologist must be approved by City Staff prior to commencement. Before commencing the testing, a treatment plan shall be submitted for City Staff approval that reviews the initial evaluation results and includes a research design. The research design shall be prepared in accordance with the City's Historical Resources Guidelines and include a discussion of field methods, research questions against which discoveries shall be evaluated for significance, collection strategy, laboratory and analytical approaches, and curation arrangements. All tasks shall be in conformity with best practices in the field of historic urban archaeology. A recommended approach for historic urban sites is at a minimum fills and debris along interior lot lines or other areas indicated on Sanborn maps.			
	Security measures such as a locked fence or surveillance shall be taken to prevent looting or vandalism of archaeological resources as soon as demolition is complete or paved surfaces are removed. These measures shall be maintained during archaeological field investigations. It is recommended that exposed features be covered with steel plates or fill dirt when not being investigated.			
	The results of the testing phase shall be submitted in writing to City Staff and shall include the research design, testing results, significance evaluation, and recommendations for further treatment. Final determination of significance shall be made in consultation with City Staff, and with the Native American community, if the finds are prehistoric. If no significant resources are found and site conditions are such that there is no potential for further discoveries, then no further action is required. If no significant resources are found but results of the initial evaluation and testing phase indicates there is still a			

SIGNIFICANT IMPACT(S)	MITIGATION MEASURE(S)	IMPLEMENTATION TIME FRAME	IMPLEMENTATION RESPONSIBILITY	VERIFICATION RESPONSIBILITY
	potential for resources to be present in portions of the property that could not be tested, then mitigation monitoring is required and shall be conducted in accordance with the provisions set forth in Step 4 - Monitoring. If significant resources are discovered during the testing program, then data recovery in accordance with Step 3 shall be undertaken prior to construction. If the existence or probable likelihood of Native American human remains or associated grave goods area discovered through the testing program, the Qualified Archaeologist shall stop work in the area, notify the City Building Inspector, City staff, and immediately implement the procedures set forth in CEQA Guidelines Section 15064.5 and the California Public Resources Code (PRC) Section 5097.98 for discovery of human remains. This procedure is further detailed in the Mitigation, Monitoring and Reporting Program (Step 4). City Staff must concur with evaluation results before the next steps can proceed.			
	Step 3-Data Recovery For any site determined to be significant, a Research Design and Data Recovery Program (RDDRP) shall be prepared in accordance with the City's Historical Resources Guidelines, approved by City Staff, and carried out to mitigate impacts before any activity is conducted which could potentially disturb significant resources. The archaeologist shall notify City Staff of the date upon which data recovery will commence ten (10) working days in advance.			
	All cultural materials collected shall be cleaned, catalogued and permanently curated with an appropriate institution. Native American burial resources shall be treated in the manner agreed to by the Native American representative or be reinterred on the site in an area not subject to further disturbance in accordance with CEQA section 15164.5 and the Public Resources Code section 5097.98. All artifacts shall be analyzed to identify function and chronology as they relate to the history of the area. Faunal material shall be identified as to species and specialty studies shall be completed, as appropriate. All newly discovered archaeological sites shall be recorded with the South Coastal Information Center at San Diego State University. Any human bones and associated grave goods of Native American origin encountered during Step 2-Testing, shall, upon consultation, be turned over to the appropriate Native American representative(s) for treatment in accordance with state regulations as further outlined under Step 4-Monitoring (Section IV. Discovery of Human Remains).			

SIGNIFICANT IMPACT(S)	MITIGATION MEASURE(S)	IMPLEMENTATION TIME FRAME	IMPLEMENTATION RESPONSIBILITY	VERIFICATION RESPONSIBILITY
	A draft Data Recovery Report shall be submitted to City Staff within twelve months of the commencement of the data recovery. Data Recovery Reports shall describe the research design or questions, historic context of the finds, field results, analysis of artifacts, and conclusions. Appropriate figures, maps and tables shall accompany the text. The report shall also include a catalogue of all finds and a description of curation arrangements at an approved facility, and a general statement indicting the disposition of any human remains encountered during the data recovery effort (please note that the location of reinternment and/or repatriation is confidential and not subject to public disclosure in accordance with state law). Finalization of draft reports shall be subject to City Staff review.			
	Step 4 – Monitoring If no significant resources are encountered, but results of the initial evaluation and testing phase indicates there is still a potential for resources to be present in portions of the property that could not be tested, then mitigation monitoring is required and shall be conducted in accordance with the following provisions and components:			
	 I. Prior to Permit Issuance A. Construction Plan Check 1. Prior to Notice to Proceed (NTP) for any construction permits, including but not limited to, the first Grading Permit, Demolition Permits and Building Permits, but prior to the first Precon Meeting, whichever is applicable, City Staff shall verify that the requirements for Archaeological Monitoring and Native American monitoring, where the project may impact Native American resources, have been noted on the appropriate construction documents. B. Letters of Qualification have been submitted to City Staff 1. The applicant shall submit a letter of verification to City Staff identifying the Principal Investigator (PI) for the project and the names of all persons involved in the archaeological monitoring program, as defined in the City of San Diego Historical Resources Guidelines (HRG). If applicable, individuals involved in the archaeological monitoring program must have completed the 40-hour HAZWOPER 			

SIGNIFICANT IMPACT(S)	MITIGATION MEASURE(S)	IMPLEMENTATION TIME FRAME	IMPLEMENTATION RESPONSIBILITY	VERIFICATION RESPONSIBILITY
	 City Staff will provide a letter to the applicant confirming that the qualifications of the PI and all persons involved in the archaeological monitoring of the project meet the qualifications established in the HRG. Prior to the start of work, the applicant must obtain written approval from City Staff for any personnel changes associated with the monitoring program. 			
	 II. Prior to Start of Construction A. Verification of Records Search 1. The PI shall provide verification to City Staff that a site-specific records search (1/4 mile radius) has been completed. Verification includes, but is not limited to a copy of a confirmation letter from South Coastal Information Center, or, if the search was in-house, a letter of verification from the PI stating that the search was completed. 2. The letter shall introduce any pertinent information concerning expectations and probabilities of discovery during trenching and/or grading activities. 3. The PI may submit a detailed letter to City Staff requesting a reduction to the ¼ mile radius. B. PI Shall Attend Precon Meetings 1. Prior to beginning any work that requires monitoring, the Applicant shall arrange a Precon Meeting that shall include the PI, Native American consultant/monitor (where Native American resources may be impacted), Construction Manager (CM) and/or Grading Contractor, Resident Engineer (RE), the Native American representative(s) (where Native American resources may be impacted). Building Inspector (BI), if appropriate, and City Staff. The qualified Archaeologist and the Native American consultant/monitor shall attend any grading/excavation related Precon Meetings to make comments and/or suggestions concerning the Archaeological Monitoring program with the Construction Manager and/or Grading Contractor. (a) If the PI is unable to attend the Precon Meeting, the Applicant shall schedule a focused Precon Meeting with City Staff, the PI, RE, CM or BI, if appropriate, prior to the start of any work that requires monitoring. 2. Archaeological Monitoring Plan (AMP) 			

SIGNIFICANT IMPACT(S)	MITIGATION MEASURE(S)	IMPLEMENTATION TIME FRAME	IMPLEMENTATION RESPONSIBILITY	VERIFICATION RESPONSIBILITY
	 (a) Prior to the start of any work that requires monitoring, the PI shall submit an Archaeological Monitoring Plan (with verification that the AMP has been reviewed and approved by the Native American consultant/monitor when NA resources may be impacted) which describes how the monitoring would be accomplished for approval by City Staff and the Native American monitor. The AMP shall include an Archaeological Monitoring Exhibit (AME) based on the appropriate construction documents (reduced to 11x17) to City Staff identifying the areas to be monitored including the delineation of grading/excavation limits. (b) The AME shall be based on the results of a site-specific records search as well as information regarding existing known soil conditions (native or formation). (c) Prior to the start of any work, the PI shall also submit a construction schedule to City Staff through the RE indicating when and where monitoring will occur. (d) The PI may submit a detailed letter toCity Staff prior to the start of work or during construction requesting a modification to the monitoring program. This request shall be based on relevant information such as review of final construction documents which indicate site conditions such as depth of excavation and/or site graded to bedrock, etc., which may reduce or increase the potential for resources to be present. 			
	III. During Construction A. Monitor(s) Shall be Present During Grading/Excavation/Trenching 1. The Archaeological monitor shall be present full-time during all soil disturbing and grading/excavation /trenching activities which could result in impacts to archaeological resources as identified on the AME. The Construction Manager is responsible for notifying the RE, PI, and City Staff of changes to any construction activities. 2. The Native American consultant/monitor shall determine the extent of their presence during soil disturbing and grading/excavation/trenching activities based on the AME, and provide that information to the PI and City Staff. If prehistoric resources are encountered during the Native			

SIGNIFICANT IMPACT(S)	MITIGATION MEASURE(S)	IMPLEMENTATION TIME FRAME	IMPLEMENTATION RESPONSIBILITY	VERIFICATION RESPONSIBILITY
	American consultant/monitor's absence, work shall stop and the Discovery Notification Processes detailed in Sections III.B-C, and IVA-D. shall commence. 3. The archeological and Native American consultant/monitor shall document field activity via the Consultant Site Visit Record (CSVR). The CSVR's shall be faxed by the CM to the RE the first day of monitoring, the last day of monitoring, monthly (Notification of Monitoring Completion), and in the case of ANY discoveries. The RE shall forward copies to City Staff. 4. The PI may submit a detailed letter to City Staff during construction requesting a modification to the monitoring program when a field condition such as modern disturbance post-dating the previous grading/trenching activities, presence of fossil formations, or when native soils are encountered that may reduce or increase the potential for resources to be present.			
	 B. Discovery Notification Process 1. In the event of a discovery, the Archaeological Monitor shall direct the contractor to temporarily divert all soil disturbing activities, including but not limited to, digging, trenching, excavating, or grading activities in the area of discovery and in the area reasonably suspected to overlay adjacent resources and immediately notify the RE or BI, as appropriate. 			
	 The Monitor shall immediately notify the PI (unless Monitor is the PI) of the discovery. The PI shall immediately notify City Staff by phone of the discovery, and shall also submit written documentation to City Staff within 24 hours by fax or email with photos of the resource in context, if possible. No soil shall be exported off-site until a determination can be made regarding the significance of the resource specifically if Native American resources are encountered. 			
	 C. Determination of Significance 1. The PI and Native American consultant/monitor, where Native American resources are discovered, shall evaluate the significance of the resource. If Human Remains are involved, 			

SIGNIFICANT IMPACT(S)	MITIGATION MEASURE(S)	IMPLEMENTATION TIME FRAME	IMPLEMENTATION RESPONSIBILITY	VERIFICATION RESPONSIBILITY
	follow protocol in Section IV below. (a) The PI shall immediately notify City Staff by phone to discuss significance determination and shall also submit a letter to City Staff indicating whether additional mitigation is required. (b) If the resource is significant, the PI shall submit an Archaeological Data Recovery Program (ADRP) which has been reviewed by the Native American consultant/monitor when applicable, and obtain written approval from City Staff and the Native American representative(s), if applicable. Impacts to significant resources must be mitigated before ground disturbing activities in the area of discovery will be allowed to resume. (c) If the resource is not significant, the PI shall submit a letter to City Staff indicating that artifacts will be collected, curated, and documented in the Final Monitoring Report. The letter shall also indicate that that no further work is required.			
	IV. Discovery of Human Remains If human remains are discovered, work shall halt in that area and no soil shall be exported off-site until a determination can be made regarding the provenance of the human remains; and the following procedures set forth in CEQA Section 15064.5(e), the California Public Resources Code (Sec. 5097.98) and State Health and Safety Code (Sec. 7050.5) shall be undertaken: A. Notification 1. Archaeological Monitor shall notify the RE or BI as appropriate, City Staff, and the PI, if the Monitor is not qualified as a PI. City Staff will notify the appropriate Senior Planner in the Environmental Analysis Section (EAS) of the Development Services Department to assist with the discovery process. 2. The PI shall notify the Medical Examiner after consultation with the RE, either in person or via telephone. B. Isolate discovery site 1. Work shall be directed away from the location of the discovery and any nearby area reasonably suspected to overlay adjacent human remains until a determination can be			

SIGNIFICANT IMPACT(S)	MITIGATION MEASURE(S)	IMPLEMENTATION TIME FRAME	IMPLEMENTATION RESPONSIBILITY	VERIFICATION RESPONSIBILITY
	made by the Medical Examiner in consultation with the PI concerning the provenance of the remains. 2. The Medical Examiner, in consultation with the PI, will determine the need for a field examination to determine the provenance. 3. If a field examination is not warranted, the Medical Examiner will determine with input from the PI, if the remains are or are most likely to be of Native American origin. C. If Human Remains are determined to be Native American 1. The Medical Examiner will notify the Native American Heritage Commission (NAHC) within 24 hours. By law, ONLY the Medical Examiner can make this call. 2. NAHC will immediately identify the person or persons determined to be the Most Likely Descendent (MLD) and provide contact information. 3. The MLD will contact the PI within 24 hours or sooner after the Medical Examiner has completed coordination, to begin the consultation process in accordance with CEQA Section 15064.5(e) and the California Public Resources and Health & Safety Codes. 4. The MLD will have 48 hours to make recommendations to the property owner or representative, for the treatment or disposition with proper dignity, of the human remains and associated grave goods. 5. Disposition of Native American Human Remains will be determined between the MLD and the PI, and if: (a) The NAHC is unable to identify the MLD, OR the MLD failed to make a recommendation within 48 hours after being notified by the Commission; OR; (b) The landowner or authorized representative rejects the recommendation of the MLD and mediation in accordance with PRC 5097.94 (k) by the NAHC fails to provide recommendation of the MLD and mediation in accordance with PRC 5097.94 (k) by the NAHC fails to provide representative rejects the recommendation of the MLD and mediation in accordance with PRC 5097.94 (k) by the NAHC fails to require recommendation of the MLD and mediation in accordance with PRC 5097.94 (k) by the NAHC fails to require recommendation of the MLD and mediation in the property of the property of the	TIME I KAME	RESPONSIBILITY	RESPONSIBILITY
	provide measures acceptable to the landowner, THEN, (c) In order to protect these sites, the Landowner shall do one or more of the following: (1) Record the site with the NAHC; (2) Record an open space or conservation easement on the site; (3) Record a document with the County.			

SIGNIFICANT IMPACT(S)	MITIGATION MEASURE(S)	IMPLEMENTATION TIME FRAME	IMPLEMENTATION RESPONSIBILITY	VERIFICATION RESPONSIBILITY
	 6. Upon the discovery of multiple Native American human remains during a ground disturbing land development activity, the landowner may agree that additional conferral with descendants is necessary to consider culturally appropriate treatment of multiple Native American human remains. Culturally appropriate treatment of such a discovery may be ascertained from review of the site utilizing cultural and archaeological standards. Where the parties are unable to agree on the appropriate treatment measures the human remains and buried with Native American human remains shall be reinterred with appropriate dignity, pursuant to Section 5.c., above. D. If Human Remains are not Native American 1. The PI shall contact the Medical Examiner and notify them of the historic era context of the burial. 2. The Medical Examiner will determine the appropriate course of action with the PI and City staff (PRC 5097.98). 3. If the remains are of historic origin, they shall be appropriately removed and conveyed to the San Diego Museum of Man for analysis. The decision for internment of the human remains shall be made in consultation with City Staff, the applicant/landowner and the San Diego Museum of Man. 			
	 V. Night and/or Weekend Work A. If night and/or work is included in the contract 1. When night and/or weekend work is included in the contract package, the extent and timing shall be presented and discussed at the Precon Meeting. 2. The following procedures shall be followed. (a) No Discoveries In the event that no discoveries were encountered during night and/or weekend work, the PI shall record the information on the CSVR and submit to City Staff via fax by 8 am of the next business day. (b) Discoveries All discoveries shall be processed and documented using the existing procedures detailed in Sections III - During Construction, and IV - Discovery of Human Remains. Discovery of human remains shall always be treated as a 			

SIGNIFICANT IMPACT(S)	MITIGATION MEASURE(S)	IMPLEMENTATION TIME FRAME	IMPLEMENTATION RESPONSIBILITY	VERIFICATION RESPONSIBILITY
	significant discovery. (c) Potentially Significant Discoveries If the PI determines that a potentially significant discovery has been made, the procedures detailed under Section III - During Construction and IV-Discovery of Human Remains shall be followed. (d) The PI shall immediately contact City Staff, or by 8 am of the next business day to report and discuss the findings as indicated in Section III-B, unless other specific arrangements have been made. B. If night and/or weekend work becomes necessary during the course of construction 1. The Construction Manager shall notify the RE, or BI, as appropriate, a minimum of 24 hours before the work is to begin. 2. The RE, or BI, as appropriate, shall notify City Staff immediately. C. All other procedures described above shall apply, as appropriate. VI. Post Construction A. Submittal of Draft Monitoring Report 1. The PI shall submit two copies of the Draft Monitoring Report (even if negative) prepared in accordance with the Historical Resources Guidelines and Appendices which describes the results, analysis, and conclusions of all phases of the Archaeological Monitoring Program (with appropriate graphics) to City Staff, for review and approval within 90 days following the completion of monitoring. (a) For significant archaeological resources encountered during monitoring, the Archaeological Data Recovery Program shall be included in the Draft Monitoring Report. (b) Recording sites with State of California Department of Parks and Recreation The PI shall be responsible for recording (on the appropriate State of California Department of Parks and Recreation forms-DPR 523 A/B) any significant or potentially significant resources encountered during the Archaeological Monitoring Program in accordance with the City's Historical Resources Guidelines, and submittal			

SIGNIFICANT IMPACT(S)	MITIGATION MEASURE(S)	IMPLEMENTATION TIME FRAME	IMPLEMENTATION RESPONSIBILITY	VERIFICATION RESPONSIBILITY
	of such forms to the South Coastal Information Center with the Final Monitoring Report. 2. City Staff shall return the Draft Monitoring Report to the PI for revision or, for preparation of the Final Report.			
	The PI shall submit revised Draft Monitoring Report to City Staff for approval.			
	 City Staff shall provide written verification to the PI of the approved report. City Staff shall notify the RE or BI, as appropriate, of receipt of all Draft Monitoring Report submittals and approvals. Handling of Artifacts and Submittal of Collections Management 			
	Plan, if applicable 1. The PI shall be responsible for ensuring that all cultural remains collected are cleaned and catalogued. 2. The PI shall be responsible for ensuring that all artifacts are analyzed to identify function and chronology as they relate to the history of the area; that faunal material is identified as to species; and that specialty studies are completed, as			
	appropriate. 3. The PI shall submit a Collections Management Plan to City Staff for review and approval for any project which results in a substantial collection of historical artifacts.			
	C. Curation of artifacts: Accession Agreement and Acceptance Verification 1. The PI shall be responsible for ensuring that all artifacts associated with the survey, testing and/or data recovery for this project are permanently curated with an appropriate institution. This shall be completed in consultation with City Staff and the Native American representative, as applicable. 2. The PI shall include the Acceptance Verification from the curation institution in the Final Monitoring Report submitted to the RE or BI andCity Staff. 3. When applicable to the situation, the PI shall include written verification from the Native American consultant/monitor indicating that Native American resources were treated in accordance with state law and/or applicable agreements. If the resources were reinterred, verification shall be provided to			

SIGNIFICANT IMPACT(S)	MITIGATION MEASURE(S)	IMPLEMENTATION TIME FRAME	IMPLEMENTATION RESPONSIBILITY	VERIFICATION RESPONSIBILITY
	further disturbance in accordance with section IV – Discovery of Human Remains, subsection 5.(d). D. Final Monitoring Report(s) 1. The PI shall submit one copy of the approved Final Monitoring Report to the RE or BI as appropriate, and one copy to City Staff (even if negative), within 90 days after notification from City Staff that the draft report has been approved. 2. The RE shall, in no case, issue the Notice of Completion until receiving a copy of the approved Final Monitoring Report from- City Staff which includes the Acceptance Verification from the curation institution.			
PALEONTOLOGICAL RESOURCES (I	PAL)			
Impact PAL-A.1: Excavation in geologic formations with a moderate to high potential for paleontological resources could have an significant impact on these resources, if present. (Direct and Cumulative)	Mitigation Measure PAL-A.1-1: In the event the Secondary Study indicates the potential for significant paleontological resources, the following measures shall be implemented as determined appropriate by CCDC. I. Prior to Permit Issuance A. Construction Plan Check 1. Prior to Notice to Proceed (NTP) for any construction permits, including but not limited to, the first Grading Permit, Demolition Permits and Building Permits, but prior to the first preconstruction meeting, whichever is applicable. Centre City Development Corporation (CCDC) shall verify that the requirements for Paleontological Monitoring have been noted on the appropriate construction documents. B. Letters of Qualification have been submitted to CCDC 1. The applicant shall submit a letter of verification to CCDC identifying the Principal Investigator (PI) for the project and the names of all persons involved in the paleontological monitoring program, as defined in the City of San Diego Paleontology Guidelines. 2. CCDC will provide a letter to the applicant confirming the qualifications of the PI and all persons involved in the paleontological monitoring of the project. 3. Prior to the start of work, the applicant shall obtain approval from CCDC for any personnel changes associated with the monitoring	Prior to Demolition, Grading or Building Permit (Design) Prior to Certificate of Occupancy (Implementation)	Developer	CCDC/City

SIGNIFICANT IMPACT(S)	MITIGATION MEASURE(S)	IMPLEMENTATION TIME FRAME	IMPLEMENTATION RESPONSIBILITY	VERIFICATION RESPONSIBILITY
	program.			
	 II. Prior to Start of Construction A. Verification of Records Search 1. The PI shall provide verification to CCDC that a site-specific records search has been completed. Verification includes, but is not limited to a copy of a confirmation letter from San Diego Natural History Museum, other institution or, if the search was in-house, a letter of verification from the PI stating that the search was completed. 2. The letter shall introduce any pertinent information concerning expectations and probabilities of discovery during trenching and/or grading activities. 			
	 B. PI Shall Attend Precon Meetings 1. Prior to beginning any work that requires monitoring, the Applicant shall arrange a Precon Meeting that shall include the PI, Construction Manager (CM) and/or Grading Contractor, Resident Engineer (RE), Building Inspector (BI), if appropriate, and CCDC. The qualified paleontologist shall attend any grading/excavation related Precon Meetings to make comments and/or suggestions concerning the Paleontological Monitoring program with the Construction Manager and/or Grading Contractor. a. If the PI is unable to attend the Precon Meeting, the Applicant shall schedule a focused Precon Meeting with CCDC, the PI, RE, CM or BI, if appropriate, prior to the start of any work that requires monitoring. 			
	 Identify Areas to be Monitored Prior to the start of any work that requires monitoring, the PI shall submit a Paleontological Monitoring Exhibit (PME) based on the appropriate construction documents (reduced to 11x17) to CCDC identifying the areas to be monitored including the delineation of grading/excavation limits. The PME shall be based on the results of a site specific records search as well as information regarding existing known soil conditions (native or formation). When Monitoring Will Occur Prior to the start of any work, the PI shall also submit a construction schedule to CCDC through the RE indicating 			

SIGNIFICANT IMPACT(S)	MITIGATION MEASURE(S)	IMPLEMENTATION TIME FRAME	IMPLEMENTATION RESPONSIBILITY	VERIFICATION RESPONSIBILITY
	when and where monitoring will occur. b. The PI may submit a detailed letter to CCDC prior to the start of work or during construction requesting a modification to the monitoring program. This request shall be based on relevant information such as review of final construction documents which indicate conditions such as depth of excavation and/or site graded to bedrock, presence or absence of fossil resources, etc., which may reduce or increase the potential for resources to be present.			
	 III. During Construction A. Monitor Shall be Present During Grading/Excavation/Trenching 1. The monitor shall be present full-time during grading/excavation/trenching activities as identified on the PME that could result in impacts to formations with high and moderate resource sensitivity. The Construction Manager is responsible for notifying the RE, PI, and CCDC of changes to any construction activities. 2. The monitor shall document field activity via the Consultant Site Visit Record (CSVR). The CSVR's shall be faxed by the CM to the RE the first day of monitoring, the last day of monitoring, monthly (Notification of Monitoring Completion), and in the case of any discoveries. The RE shall forward copies to CCDC. 3. The PI may submit a detailed letter to CCDC during construction requesting a modification to the monitoring program when a field condition such as trenching activities that do not encounter formational soils as previously assumed, and/or when unique/unusual fossils are encountered, which may reduce or increase the potential for resources to be present. B. Discovery Notification Process In the event of a discovery, the Paleontological Monitor shall direct the contractor to temporarily divert trenching activities in the area of discovery and immediately notify the RE or BI, as appropriate. The Monitor shall immediately notify CCDC by phone of the discovery, and shall also submit written documentation to CCDC within 24 hours by fax or email with photos of the resource in context, if possible. 			

SIGNIFICANT IMPACT(S)	MITIGATION MEASURE(S)	IMPLEMENTATION TIME FRAME	IMPLEMENTATION RESPONSIBILITY	VERIFICATION RESPONSIBILITY
	 C. Determination of Significance 1. The PI shall evaluate the significance of the resource. a. The PI shall immediately notify CCDC by phone to discuss significance determination and shall also submit a letter to CCDC indicating whether additional mitigation is required. The determination of significance for fossil discoveries shall be at the discretion of the PI. b. If the resource is significant, the PI shall submit a Paleontological Recovery Program (PRP) and obtain written approval from CCDC. Impacts to significant resources must be mitigated before ground disturbing activities in the area of discovery will be allowed to resume. c. If resource is not significant (e.g., small pieces of broken common shell fragments or other scattered common fossils) the PI shall notify the RE, or BI as appropriate, that a non-significant discovery has been made. The Paleontologist shall continue to monitor the area without notification to CCDC unless a significant resource is encountered. d. The PI shall submit a letter to CCDC indicating that fossil resources will be collected, curated, and documented in the Final Monitoring Report. The letter shall also indicate that no further work is required. 			
	 IV. Night Work A. If night work is included in the contract 1. When night work is included in the contract package, the extent and timing shall be presented and discussed at the precon meeting. 2. The following procedures shall be followed. a. No Discoveries (1) In the event that no discoveries were encountered during night work, The PI shall record the information on the CSVR and submit to CCDC via fax by 9am the following morning, if possible. b. Discoveries (1) All discoveries shall be processed and documented using the existing procedures detailed in Sections III - During Construction. c. Potentially Significant Discoveries (1) If the PI determines that a potentially significant 			

SIGNIFICANT IMPACT(S)	MITIGATION MEASURE(S)	IMPLEMENTATION TIME FRAME	IMPLEMENTATION RESPONSIBILITY	VERIFICATION RESPONSIBILITY
	discovery has been made, the procedures detailed under Section III - During Construction shall be followed. d. The PI shall immediately contact CCDC, or by 8AM the following morning to report and discuss the findings as indicated in Section III-B, unless other specific arrangements have been made. B. If night work becomes necessary during the course of construction 1. The Construction Manager shall notify the RE, or BI, as appropriate, a minimum of 24 hours before the work is to begin. 2. The RE, or BI, as appropriate, shall notify CCDC immediately. C. All other procedures described above shall apply, as appropriate.			
	 VI. Post Construction A. Submittal of Draft Monitoring Report 1. The PI shall submit two copies of the Draft Monitoring Report (even if negative) which describes the results, analysis, and conclusions of all phases of the Paleontological Monitoring Program (with appropriate graphics) to CCDC for review and approval within 90 days following the completion of monitoring, a. For significant paleontological resources encountered during monitoring, the Paleontological Recovery Program shall be included in the Draft Monitoring Report. b. Recording Sites with the San Diego Natural History Museum (1) The PI shall be responsible for recording (on the appropriate forms) any significant or potentially significant fossil resources encountered during the Paleontological Monitoring Program in accordance with the City's Paleontological Guidelines, and submittal of such forms to the San Diego Natural History Museum with the Final Monitoring Report. CCDC shall return the Draft Monitoring Report to the PI for revision or, for preparation of the Final Report. The PI shall submit revised Draft Monitoring Report to CCDC for approval. CCDC shall provide written verification to the PI of the approved report. CCDC shall notify the RE or BI, as appropriate, of receipt of all Draft Monitoring Report submittals and approvals. 			

SIGNIFICANT IMPACT(S)	MITIGATION MEASURE(S)	IMPLEMENTATION TIME FRAME	IMPLEMENTATION RESPONSIBILITY	VERIFICATION RESPONSIBILITY
	 B. Handling of Fossil Remains The PI shall be responsible for ensuring that all fossil remains collected are cleaned and catalogued. The PI shall be responsible for ensuring that all fossil remains are analyzed to identify function and chronology as they relate to the geologic history of the area; that faunal material is identified as to species; and that specialty studies are completed, as appropriate			

SIGNIFICANT IMPACT(S)	MITIGATION MEASURE(S) IMPLEMENTATION TIME FRAME	IMPLEMENTATION RESPONSIBILITY	VERIFICATION RESPONSIBILITY
AIR QUALITY (AQ)			
Impact AQ-B.1: Dust and construction equipment engine emissions generated during grading and demolition would impact local and regional air quality. (Direct)	Mitigation Measure AQ-B.1-1: Prior to approval of a Grading or Demolition Permit, the City shall confirm that the following conditions have been applied, as appropriate: 1. Exposed soil areas shall be watered twice per day. On windy days or when fugitive dust can be observed leaving the development site,	Developer	City
	additional applications of water shall be applied as necessary to prevent visible dust plumes from leaving the development site. When wind velocities are forecast to exceed 25 miles per hour, all ground disturbing activities shall be halted until winds that are forecast to abate below this threshold.		
	2. Dust suppression techniques shall be implemented including, but not limited to, the following:		
	a. Portions of the construction site to remain inactive longer than a period of three months shall be seeded and watered until grass cover is grown or otherwise stabilized in a manner acceptable to the CCDC.		
	 On-site access points shall be paved as soon as feasible or watered periodically or otherwise stabilized. 		
	c. Material transported offsite shall be either sufficiently watered or securely covered to prevent excessive amounts of dust.		
	d. The area disturbed by clearing, grading, earthmoving, or excavation operations shall be minimized at all times.		
	3. Vehicles on the construction site shall travel at speeds less than 15 miles per hour.		
	4. Material stockpiles subject to wind erosion during construction activities, which will not be utilized within three days, shall be covered with plastic, an alternative cover deemed equivalent to plastic, or sprayed with a nontoxic chemical stabilizer.		
	5. Where vehicles leave the construction site and enter adjacent public streets, the streets shall be swept daily or washed down at the end of the work day to remove soil tracked onto the paved surface. Any visible		

SIGNIFICANT IMPACT(S)	MITIGATION MEASURE(S)	IMPLEMENTATION TIME FRAME	IMPLEMENTATION RESPONSIBILITY	VERIFICATION RESPONSIBILITY
	track-out extending for more than fifty (50) feet from the access point shall be swept or washed within thirty (30) minutes of deposition.			
	6. All diesel-powered vehicles and equipment shall be properly operated and maintained.			
	7. All diesel-powered vehicles and gasoline-powered equipment shall be turned off when not in use for more than five minutes, as required by state law.			
	8. The construction contractor shall utilize electric or natural gas-powered equipment in lieu of gasoline or diesel-powered engines, where feasible.			
	9. As much as possible, the construction contractor shall time the construction activities so as not to interfere with peak hour traffic. In order to minimize obstruction of through traffic lanes adjacent to the site, a flag-person shall be retained to maintain safety adjacent to existing roadways, if necessary.			
	10. The construction contractor shall support and encourage ridesharing and transit incentives for the construction crew.			
	11. Low VOC coatings shall be used as required by SDAPCD Rule 67. Spray equipment with high transfer efficiency, such as the high volume-low pressure (HPLV) spray method, or manual coatings application such as paint brush hand roller, trowel, spatula, dauber, rag, or sponge, shall be used to reduce VOC emissions, where feasible.			
	12. If construction equipment powered by alternative fuel sources (LPG/CNG) is available at comparable cost, the developer shall specify that such equipment be used during all construction activities on the development site.			
	13. The developer shall require the use of particulate filters on diesel construction equipment if use of such filters is demonstrated to be cost-competitive for use on this development.			
	14. During demolition activities, safety measures as required by City/County/State for removal of toxic or hazardous materials shall be utilized.			
	15. Rubble piles shall be maintained in a damp state to minimize dust generation.			
	16. During finish work, low-VOC paints and efficient transfer systems shall be utilized, to the extent possible.			

SIGNIFICANT IMPACT(S)	MITIGATION MEASURE(S)	IMPLEMENTATION TIME FRAME	IMPLEMENTATION RESPONSIBILITY	VERIFICATION RESPONSIBILITY
	17. If alternative-fueled and/or particulate filter-equipped construction equipment is not feasible, construction equipment shall use the newest, least-polluting equipment, whenever possible.			
HISTORICAL RESOURCES (HIST)				
Impact HIST-A.1: Future development in downtown could impact architectural resources. (Direct and Cumulative)	 Mitigation Measure HIST-A.1-1: For historic resources which are 45 years of age or older and which have not been evaluated for local, state and federal historic significance, CCDC shall consult with HRB to determine whether the resources is significant pursuant to CEQA. For resources that have been formally determined to be significant under federal, state or local criteria, the following actions shall be carried out under direction of CCDC in consultation with HRB, as appropriate. National Register-Listed/Eligible, California Register-Listed/Eligible Resources: Resources listed on or formally determined eligible for the National Register or California Register and structures identified as contributing structures within a National or California Register District, shall be retained onsite and any improvements, renovation, rehabilitation and/or adaptive reuse of the property shall ensure its preservation according to the Secretary of the Interior's Standards for Rehabilitation of Historic Buildings and Guidelines for Rehabilitation of Historic Buildings. San Diego Register-Listed Resources: Any development that proposes to remove or significantly alter one of these historical resources shall comply with Chapter 14, Article 3, Division 2 of the San Diego Municipal Code which regulates Historical Resources. 	Prior to Development Permit (Design) Prior to Demolition, Grading, and/or Building Permit (Design) Prior to Certificate of Occupancy (Implementation)	Developer	CCDC/City
Impact HIST-B.1: Development in downtown could impact significant buried archaeological resources. (Direct and Cumulative)	Mitigation Measure HIST-B.1-1: If the potential exists for archaeological resources, the following measures shall be implemented. I. Prior to Permit Issuance A. Construction Plan Check 1. Prior to Notice to Proceed (NTP) for any construction permits, including but not limited to, the first Grading Permit, Demolition Permits and Building Permits, but prior to the first preconstruction meeting, whichever is applicable, the Centre City Development Corporation (CCDC) shall verify that the requirements for Archaeological Monitoring and Native	Prior to Demolition or Grading Permit (Design) Prior to Certificate of Occupancy (Implementation)	Developer	CCDC

SIGNIFICANT IMPACT(S)	MITIGATION MEASURE(S)	IMPLEMENTATION TIME FRAME	IMPLEMENTATION RESPONSIBILITY	VERIFICATION RESPONSIBILITY
	American monitoring, if applicable, have been noted on the appropriate construction documents. B. Letters of Qualification have been submitted to CCDC 1. The applicant shall submit a letter of verification to CCDC identifying the Principal Investigator (PI) for the project and the names of all persons involved in the archaeological monitoring program, as defined in the City of San Diego Historical Resources Guidelines (HRG). If applicable, individuals involved in the archaeological monitoring program must have completed the 40-hour HAZWOPER training with certification documentation. 2. CCDC will provide a letter to the applicant confirming the qualifications of the PI and all persons involved in the archaeological monitoring of the project. 3. Prior to the start of work, the applicant must obtain approval from CCDC for any personnel changes associated with the monitoring program.			
	 II. Prior to Start of Construction A. Verification of Records Search 1. The PI shall provide verification to CCDC that a site-specific records search (1/4 mile radius) has been completed. Verification includes, but is not limited to a copy of a confirmation letter from South Coast Information Center, or, if the search was in-house, a letter of verification from the PI stating that the search was completed. 2. The letter shall introduce any pertinent information concerning expectations and probabilities of discovery during trenching and/or grading activities. 3. The PI may submit a detailed letter to CCDC requesting a reduction to the ¼ mile radius. B. PI Shall Attend Precon Meetings 1. Prior to beginning any work that requires monitoring, the Applicant shall arrange a Precon Meeting that shall include the PI, Construction Manager (CM) and/or Grading Contractor, Resident Engineer (RE), Building Inspector (BI), if appropriate, and CCDC. The qualified Archaeologist shall attend any grading/excavation related Precon Meetings to make comments and/or suggestions concerning the Archaeological Monitoring program with the Construction 			

SIGNIFICANT IMPACT(S)	MITIGATION MEASURE(S)	IMPLEMENTATION TIME FRAME	IMPLEMENTATION RESPONSIBILITY	VERIFICATION RESPONSIBILITY
	Manager and/or Grading Contractor. (a) If the PI is unable to attend the Precon Meeting, the Applicant shall schedule a focused Precon Meeting with CCDC, the PI, RE, CM or BI, if appropriate, prior to the start of any work that requires monitoring. 2. Archaeological Monitoring Plan (AMP) (a) Prior to the start of any work that requires monitoring, the PI shall submit an Archaeological Monitoring Plan which describes how the monitoring would be accomplished for approval by CCDC. The AMP shall include an Archaeological Monitoring Exhibit (AME) based on the appropriate construction documents (reduced to 11x17) to CCDC identifying the areas to be monitored including the delineation of grading/excavation limits. (b) The AME shall be based on the results of a site-specific records search as well as information regarding existing known soil conditions (native or formation). (c) Prior to the start of any work, the PI shall also submit a construction schedule to CCDC through the RE indicating when and where monitoring will occur. (d) The PI may submit a detailed letter to CCDC prior to the start of work or during construction requesting a modification to the monitoring program. This request shall be based on relevant information such as review of final construction documents which indicate site conditions such as depth of excavation and/or site graded to bedrock, etc., which may reduce or increase the potential for resources to be present.			
	III. During Construction A. Monitor Shall be Present During Grading/Excavation/Trenching 1. The monitor shall be present full-time during soil remediation and grading/excavation/trenching activities which could result in impacts to archaeological resources as identified on the AME. The Construction Manager is responsible for notifying the RE, PI, and CCDC of changes to any construction activities. 2. The monitor shall document field activity via the Consultant Site Visit Record (CSVR). The CSVR's shall be faxed by the			

SIGNIFICANT IMPACT(S)	MITIGATION MEASURE(S)	IMPLEMENTATION TIME FRAME	IMPLEMENTATION RESPONSIBILITY	VERIFICATION RESPONSIBILITY
	CM to the RE the first day of monitoring, the last day of monitoring, monthly (Notification of Monitoring Completion), and in the case of ANY discoveries. The RE shall forward copies to CCDC. 3. The PI may submit a detailed letter to CCDC during construction requesting a modification to the monitoring program when a field condition such as modern disturbance post-dating the previous grading/trenching activities, presence of fossil formations, or when native soils are encountered may reduce or increase the potential for resources to be present. B. Discovery Notification Process 1. In the event of a discovery, the Archaeological Monitor shall direct the contractor to temporarily divert trenching activities in the area of discovery and immediately notify the RE or BI, as appropriate.			
	 The Monitor shall immediately notify the PI (unless Monitor is the PI) of the discovery. The PI shall immediately notify CCDC by phone of the discovery, and shall also submit written documentation to CCDC within 24 hours by fax or email with photos of the resource in context, if possible. Determination of Significance The PI and Native American representative, if applicable, shall evaluate the significance of the resource. If Human Remains are involved, follow protocol in Section IV below. (a) The PI shall immediately notify CCDC by phone to discuss significance determination and shall also submit a letter to CCDC indicating whether additional mitigation is required. (b) If the resource is significant, the PI shall submit an Archaeological Data Recovery Program (ADRP) and obtain written approval from CCDC. Impacts to significant resources must be mitigated before ground disturbing activities in the area of discovery will be allowed to resume. (c) If resource is not significant, the PI shall submit a letter to CCDC indicating that artifacts will be collected, curated, and documented in the Final Monitoring Report. The letter shall also indicate that that no further work is 			

SIGNIFICANT IMPACT(S)	MITIGATION MEASURE(S)	IMPLEMENTATION TIME FRAME	IMPLEMENTATION RESPONSIBILITY	VERIFICATION RESPONSIBILITY
	required.			
	 IV. Discovery of Human Remains If human remains are discovered, work shall halt in that area and the following procedures set forth in the California Public Resources Code (Sec. 5097.98) and State Health and Safety Code (Sec. 7050.5) shall be undertaken: A. Notification 1. Archaeological Monitor shall notify the RE or BI as appropriate, CCDC, and the PI, if the Monitor is not qualified as a PI. 2. The PI shall notify the Medical Examiner after consultation with the RE, either in person or via telephone. B. Isolate discovery site 1. Work shall be directed away from the location of the discovery and any nearby area reasonably suspected to overlay adjacent human remains until a determination can be made by the Medical Examiner in consultation with the PI concerning the provenience of the remains. 2. The Medical Examiner, in consultation with the PI, shall determine the need for a field examination to determine the provenience. 3. If a field examination is not warranted, the Medical Examiner shall determine with input from the PI, if the remains are or are most likely to be of Native American origin. C. If Human Remains are determined to be Native American Heritage Commission (NAHC). By law, only the Medical Examiner can make this call. 2. The NAHC shall contact the PI within 24 hours or sooner, after Medical Examiner has completed coordination. 3. NAHC shall identify the person or persons determined to be the Most Likely Descendent (MLD) and provide contact information. 4. The PI shall coordinate with the MLD for additional consultation. 5. Disposition of Native American Human Remains shall be determined between the MLD and the PI, if: (a) The NAHC is unable to identify the MLD, OR the MLD failed to make a recommendation within 24 hours after 			

SIGNIFICANT IMPACT(S)	MITIGATION MEASURE(S)	IMPLEMENTATION TIME FRAME	IMPLEMENTATION RESPONSIBILITY	VERIFICATION RESPONSIBILITY
	being notified by the Commission; OR; (b) The landowner or authorized representative rejects the recommendation of the MLD and mediation in accordance with PRC 5097.94 (k) by the NAHC fails to provide measures acceptable to the landowner. D. If Human Remains are not Native American 1. The PI shall contact the Medical Examiner and notify them of the historic era context of the burial. 2. The Medical Examiner will determine the appropriate course of action with the PI and City staff (PRC 5097.98). 3. If the remains are of historic origin, they shall be appropriately removed and conveyed to the Museum of Man for analysis. The decision for internment of the human remains shall be made in consultation with CCDC, the applicant/landowner and the Museum of Man.			
	 V. Night Work A. If night work is included in the contract 1. When night work is included in the contract package, the extent and timing shall be presented and discussed at the precon meeting. 2. The following procedures shall be followed. (a) No Discoveries In the event that no discoveries were encountered during night work, the PI shall record the information on the CSVR and submit to CCDC via fax by 9am the following morning, if possible. (b) Discoveries All discoveries shall be processed and documented using the existing procedures detailed in Sections III - During Construction, and IV - Discovery of Human Remains. (c) Potentially Significant Discoveries If the PI determines that a potentially significant discovery has been made, the procedures detailed under Section III - During Construction shall be followed. The PI shall immediately contact CCDC, or by 8AM the following morning to report and discuss the findings as indicated in Section III-B, unless other specific arrangements have been made. B. If night work becomes necessary during the course of construction 			

SIGNIFICANT IMPACT(S)	MITIGATION MEASURE(S)	IMPLEMENTATION TIME FRAME	IMPLEMENTATION RESPONSIBILITY	VERIFICATION RESPONSIBILITY
	The Construction Manager shall notify the RE, or BI, as appropriate, a minimum of 24 hours before the work is to begin. The RE, or BI, as appropriate, shall notify CCDC immediately. All other procedures described above shall apply, as appropriate.			
	 VI. Post Construction A. Submittal of Draft Monitoring Report The PI shall submit two copies of the Draft Monitoring Report (even if negative) which describes the results, analysis, and conclusions of all phases of the Archaeological Monitoring Program (with appropriate graphics) to CCDC for review and approval within 90 days following the completion of monitoring, (a) For significant archaeological resources encountered during monitoring, the Archaeological Data Recovery Program shall be included in the Draft Monitoring Report. (b) Recording sites with State of California Department of Parks and Recreation			
	 The PI shall submit revised Draft Monitoring Report to CCDC for approval. CCDC shall provide written verification to the PI of the approved report. CCDC shall notify the RE or BI, as appropriate, of receipt of all Draft Monitoring Report submittals and approvals. Handling of Artifacts and Submittal of Collections Management 			

SIGNIFICANT IMPACT(S)	MITIGATION MEASURE(S)	IMPLEMENTATION TIME FRAME	IMPLEMENTATION RESPONSIBILITY	VERIFICATION RESPONSIBILITY
	 The PI shall be responsible for ensuring that all cultural remains collected are cleaned and catalogued. The PI shall be responsible for ensuring that all artifacts are analyzed to identify function and chronology as they relate to the history of the area; that faunal material is identified as to species; and that specialty studies are completed, as appropriate. The PI shall submit a Collections Management Plan to CCDC for review and approval for any project which results in a substantial collection of historical artifacts. Curation of artifacts: Accession Agreement and Acceptance Verification The PI shall be responsible for ensuring that all artifacts associated with the survey, testing and/or data recovery for this project are permanently curated with an appropriate institution. This shall be completed in consultation with CCDC and the Native American representative, as applicable. The PI shall include the Acceptance Verification from the curation institution in the Final Monitoring Report submitted to the RE or BI and CCDC. Final Monitoring Report(s) The PI shall submit one copy of the approved Final Monitoring Report to the RE or BI as appropriate, and one copy to CCDC (even if negative), within 90 days after notification from CCDC that the draft report has been approved. The RE shall, in no case, issue the Notice of Completion until receiving a copy of the approved Final Monitoring Report from CCDC which includes the Acceptance Verification from the curation institution. 			
PALEONTOLOGICAL RESOURCES (I	PAL)			
Impact PAL-A.1: Excavation in geologic formations with a moderate to high potential for paleontological resources could have an	Mitigation Measure PAL-A.1-1: In the event the Secondary Study indicates the potential for significant paleontological resources, the following measures shall be implemented as determined appropriate by CCDC.	Prior to Demolition, Grading or Building Permit (Design)	Developer	CCDC/City
significant impact on these resources, if present. (Direct and Cumulative)	 I. Prior to Permit Issuance A. Construction Plan Check 1. Prior to Notice to Proceed (NTP) for any construction permits, 	Prior to Certificate of Occupancy (Implementation)		

SIGNIFICANT IMPACT(S)	MITIGATION MEASURE(S)	IMPLEMENTATION TIME FRAME	IMPLEMENTATION RESPONSIBILITY	VERIFICATION RESPONSIBILITY
	including but not limited to, the first Grading Permit, Demolition Permits and Building Permits, but prior to the first preconstruction meeting, whichever is applicable. Centre City Development Corporation (CCDC) shall verify that the requirements for Paleontological Monitoring have been noted on the appropriate construction documents. B. Letters of Qualification have been submitted to CCDC 1. The applicant shall submit a letter of verification to CCDC identifying the Principal Investigator (PI) for the project and the names of all persons involved in the paleontological monitoring program, as defined in the City of San Diego Paleontology Guidelines. 2. CCDC will provide a letter to the applicant confirming the qualifications of the PI and all persons involved in the paleontological monitoring of the project. 3. Prior to the start of work, the applicant shall obtain approval from CCDC for any personnel changes associated with the monitoring program.			
	 II. Prior to Start of Construction A. Verification of Records Search 1. The PI shall provide verification to CCDC that a site-specific records search has been completed. Verification includes, but is not limited to a copy of a confirmation letter from San Diego Natural History Museum, other institution or, if the search was in-house, a letter of verification from the PI stating that the search was completed. 2. The letter shall introduce any pertinent information concerning expectations and probabilities of discovery during trenching and/or grading activities. 			
	B. PI Shall Attend Precon Meetings 1. Prior to beginning any work that requires monitoring, the Applicant shall arrange a Precon Meeting that shall include the PI, Construction Manager (CM) and/or Grading Contractor, Resident Engineer (RE), Building Inspector (BI), if appropriate, and CCDC. The qualified paleontologist shall attend any grading/excavation related Precon Meetings to make comments and/or suggestions concerning the Paleontological Monitoring program with the Construction Manager and/or Grading			

SIGNIFICANT IMPACT(S)	MITIGATION MEASURE(S)	IMPLEMENTATION TIME FRAME	IMPLEMENTATION RESPONSIBILITY	VERIFICATION RESPONSIBILITY
	Contractor. a. If the PI is unable to attend the Precon Meeting, the Applicant shall schedule a focused Precon Meeting with CCDC, the PI, RE, CM or BI, if appropriate, prior to the start of any work that requires monitoring. 2. Identify Areas to be Monitored a. Prior to the start of any work that requires monitoring, the PI shall submit a Paleontological Monitoring Exhibit (PME) based on the appropriate construction documents (reduced to 11x17) to CCDC identifying the areas to be monitored including the delineation of grading/excavation limits. The PME shall be based on the results of a site specific records search as well as information regarding existing known soil conditions (native or formation). 3. When Monitoring Will Occur a. Prior to the start of any work, the PI shall also submit a construction schedule to CCDC through the RE indicating when and where monitoring will occur. b. The PI may submit a detailed letter to CCDC prior to the start of work or during construction requesting a modification to the monitoring program. This request shall be based on relevant information such as review of final construction documents which indicate conditions such as depth of excavation and/or site graded to bedrock, presence or absence of fossil resources, etc., which may reduce or increase the potential for resources to be present.			
	 III. During Construction A. Monitor Shall be Present During Grading/Excavation/Trenching 1. The monitor shall be present full-time during grading/excavation/trenching activities as identified on the PME that could result in impacts to formations with high and moderate resource sensitivity. The Construction Manager is responsible for notifying the RE, PI, and CCDC of changes to any construction activities. 2. The monitor shall document field activity via the Consultant Site Visit Record (CSVR). The CSVR's shall be faxed by the CM to the RE the first day of monitoring, the last day of monitoring, monthly (Notification of Monitoring Completion), and in the case of any discoveries. The RE shall forward copies to CCDC. 			

SIGNIFICANT IMPACT(S)	MITIGATION MEASURE(S)	IMPLEMENTATION TIME FRAME	IMPLEMENTATION RESPONSIBILITY	VERIFICATION RESPONSIBILITY
	 The PI may submit a detailed letter to CCDC during construction requesting a modification to the monitoring program when a field condition such as trenching activities that do not encounter formational soils as previously assumed, and/or when unique/unusual fossils are encountered, which may reduce or increase the potential for resources to be present. B. Discovery Notification Process In the event of a discovery, the Paleontological Monitor shall direct the contractor to temporarily divert trenching activities in the area of discovery and immediately notify the RE or BI, as appropriate. The Monitor shall immediately notify the PI (unless Monitor is the PI) of the discovery. The PI shall immediately notify CCDC by phone of the discovery, and shall also submit written documentation to CCDC within 24 hours by fax or email with photos of the resource in context, if possible. Determination of Significance The PI shall evaluate the significance of the resource. The PI shall immediately notify CCDC by phone to discuss significance determination and shall also submit a letter to CCDC indicating whether additional mitigation is required. The determination of significance for fossil discoveries shall be at the discretion of the PI. If the resource is significant, the PI shall submit a Paleontological Recovery Program (PRP) and obtain written approval from CCDC. Impacts to significant resources must be mitigated before ground disturbing activities in the area of discovery will be allowed to resume. If resource is not significant (e.g., small pieces of broken common shell fragments or other scattered common fossils) the PI shall notify the RE, or BI as appropriate, that a non-significant discovery has been made. The Paleontologist shall continue to monitor the area without notification to CCDC unless a significant resource is encountered. The PI shall submit a letter to CCDC indica			

SIGNIFICANT IMPACT(S)	MITIGATION MEASURE(S)	IMPLEMENTATION TIME FRAME	IMPLEMENTATION RESPONSIBILITY	VERIFICATION RESPONSIBILITY
	 IV. Night Work A. If night work is included in the contract 1. When night work is included in the contract package, the extent and timing shall be presented and discussed at the precon meeting. 2. The following procedures shall be followed. a. No Discoveries (1) In the event that no discoveries were encountered during night work, The PI shall record the information on the CSVR and submit to CCDC via fax by 9am the following morning, if possible. b. Discoveries (1) All discoveries shall be processed and documented using the existing procedures detailed in Sections III - During Construction. c. Potentially Significant Discoveries (1) If the PI determines that a potentially significant discovery has been made, the procedures detailed under Section III - During Construction shall be followed. d. The PI shall immediately contact CCDC, or by 8AM the following morning to report and discuss the findings as indicated in Section III-B, unless other specific arrangements have been made. B. If night work becomes necessary during the course of construction 1. The Construction Manager shall notify the RE, or BI, as appropriate, a minimum of 24 hours before the work is to begin. 2. The RE, or BI, as appropriate, shall notify CCDC immediately. C. All other procedures described above shall apply, as appropriate. 			
	VI. Post Construction A. Submittal of Draft Monitoring Report 1. The PI shall submit two copies of the Draft Monitoring Report (even if negative) which describes the results, analysis, and conclusions of all phases of the Paleontological Monitoring Program (with appropriate graphics) to CCDC for review and approval within 90 days following the completion of monitoring, a. For significant paleontological resources encountered during monitoring, the Paleontological Recovery Program shall be included in the Draft Monitoring Report. b. Recording Sites with the San Diego Natural History			

SIGNIFICANT IMPACT(S)	MITIGATION MEASURE(S)	IMPLEMENTATION TIME FRAME	IMPLEMENTATION RESPONSIBILITY	VERIFICATION RESPONSIBILITY
	Museum (1) The PI shall be responsible for recording (on the appropriate forms) any significant or potentially significant fossil resources encountered during the Paleontological Monitoring Program in accordance with the City's Paleontological Guidelines, and submittal of such forms to the San Diego Natural History Museum with the Final Monitoring Report. 2. CCDC shall return the Draft Monitoring Report to the PI for revision or, for preparation of the Final Report. 3. The PI shall submit revised Draft Monitoring Report to CCDC for approval. 4. CCDC shall provide written verification to the PI of the approved report. 5. CCDC shall provide written verification to the PI of the approved report. 6. CCDC shall notify the RE or BI, as appropriate, of receipt of all Draft Monitoring Report submittals and approvals. 8. Handling of Fossil Remains 1. The PI shall be responsible for ensuring that all fossil remains collected are cleaned and catalogued. 2. The PI shall be responsible for ensuring that all fossil remains are analyzed to identify function and chronology as they relate to the geologic history of the area; that faunal material is identified as to species; and that specialty studies are completed, as appropriate C. Curation of fossil remains: Deed of Gift and Acceptance Verification 1. The PI shall be responsible for ensuring that all fossil remains associated with the monitoring for this project are permanently curated with an appropriate institution. 2. The PI shall include the Acceptance Verification from the curation institution in the Final Monitoring Report submitted to the RE or BI and CCDC. D. Final Monitoring Report(s) 1. The PI shall submit two copies of the Final Monitoring Report to CCDC (even if negative), within 90 days after notification from CCDC that the draft report has been approved. 2. The RE shall, in no case, issue the Notice of Completion until receiving a copy of the approved Final Monitoring Report from CCDC which includes the Acceptance Verification from the curation ins			

SIGNIFICANT IMPACT(S)	MITIGATION MEASURE(S)	IMPLEMENTATION TIME FRAME	IMPLEMENTATION RESPONSIBILITY	VERIFICATION RESPONSIBILITY

Greenhouse Gas Analysis for the San Diego Civic Center Project

Prepared for:

Mr. Jeff Graham
Centre City Development Corporation
401 B Street, Suite 400
San Diego, CA 92101

Prepared by:



9775 Businesspark Avenue Suite 200 San Diego, CA 92131

April 2010

Contents

	Page
Executive Summary	1
Introduction	2
Project Site Location	2
Development Description	2
Existing Conditions	3
Greenhouse Effect and Climate Change	3
Greenhouse Gases	4
Background Greenhouse Gas Emissions	6
Climate Change Impacts on California	8
Applicable Laws and Regulations	9
Federal	9
California	10
Local	13
Thresholds of Significance	13
Methodology	14
Impact Analysis	17
References	19

i

Appendices

- a. URBEMIS 2007 Modeling Output Sheets
- b. Energy Emissions Worksheet

Tables

	Page
Table 1. Lifetimes, Global Warming Potentials, and Abundances of Several Significant Greenho	use
Gases	5
Table 2. City of San Diego Greenhouse Gas Emission Inventory and Reduction Goals	17
Table 3. Estimate of Onsite Operational Greenhouse Gas Emissions	17

Acronyms and Abbreviations

AB Assembly Bill

BACMs best available control measures

BAU business as usual

CAA federal Clean Air Act

CAFE corporate average fuel economy

CalEPA California Environmental Protection Agency

CAPCOA California Air Pollution Control Officers Association

CARB California Air Resources Board

CAT Climate Action Team
CCAA California Clean Air Act

CCR California Code of Regulations
CEC California Energy Commission

CEQA California Environmental Quality Act

CCP Cities for Climate Protection

CH₄ methane

CO₂e carbon dioxide equivalent

CPUC California Public Utilities Commission

EPA U.S. Environmental Protection Agency

GHG greenhouse gas

GWP global warming potential

HC hydrocarbons

HDV Heavy Duty Vehicle
HFCs hydrofluorocarbons

ICLEI International Council for Local Environmental Initiatives

IOUs investor-owned utilities

kWh kilowatt-hours

LCFS Low Carbon Fuel Standard

LEDs light emitting diodes

LEED Leadership in Energy and Environmental Design

LOS level of service

MMT million metric tons

mpg miles per gallon

MPO Metropolitan Planning Organization

MSW municipal solid waste

MWh megawatt-hours

N₂O nitrous oxide

O₃ ozone

OAL Office of Administrative Law
OPR Office of Planning and Research

PFC perfluorocarbons ppm parts per million

RPS Renewable Portfolio Standard RTP Regional Transportation Plan

SANDAG San Diego Association of Governments

SB Senate Bill

SF₆ sulfur hexafluoride

TRUs Transport Refrigeration Units

VMT vehicle miles traveled

Executive Summary

The proposed project calls for the construction of a new city hall with ground-floor retail spaces. The site of the proposed project is currently occupied by the San Diego Convention and Performing Arts Center, a meeting and conference venue; the Community Concourse plaza; and the City of San Diego Administration Building that houses city administrative and legislative functions. The 158,000-square-foot meeting and conference venue and the 189,000-square-foot office building would be demolished and replaced with a 551,794 square-foot office tower and 16,087 square-feet of ground level retail. No changes would be made to the other structures on-site.

This report provides an analysis of potential greenhouse gas (GHG) impacts related to the proposed project as they related to the new CEQA Guidelines, which become effective in March 2010. The proposed project would not result in significant impact on the environment, as the new Civic Center would result in substantially fewer emissions than would likely occur if the project was not built. Specifically, the project:

- Would generate GHG emissions directly and indirectly, but those emissions would not have a significant impact on the environment because they would be substantially less than would likely occur if the project was not built.
- Would not conflict with any applicable plan, policy, or regulation of an agency adopted for the purpose of reducing GHG emissions.
- Would not expose property and persons to the physical effects of climate change, including but not limited to flooding, public health, wildfire risk, or other impacts resulting from climate change.

Introduction

The new State CEQA Guidelines, which became effective in March 2010, require a discussion of the significance of impacts from greenhouse gas (GHG) emissions on the environment. Specifically, Section 15064.4(a) states that "a lead agency should make a good-faith effort, based on available information, to describe, calculate or estimate the amount of greenhouse gas emissions resulting from a project."

The analysis below provides the context necessary to determine the potential impacts of GHG emissions from the proposed redevelopment of the San Diego Civic Center Project (proposed project). This analysis describes the potential impacts resulting from construction and operation of the project, including a description of the greenhouse effect and climate change, regulations applicable to GHG emissions and climate change, and a discussion of the global, national, statewide, and local GHG emission inventories. This analysis also includes an inventory of the project's GHG emissions and a discussion of the project's contribution to cumulative GHG emissions and climate change. The analysis also includes a discussion of the potential impacts of climate change on the project.

Project Site Location

The project is located within the City of San Diego. The proposed project would occupy a three-square block within the Civic Core Redevelopment District of the Expansion Sub Area of the Centre City Redevelopment Project, downtown San Diego. The Centre City Redevelopment planning area includes approximately 1,500 acres of the metropolitan core of San Diego, bounded by Interstate 5 on the north and east and San Diego Bay on the south and southwest. The project site is located in the north-central portion of this planning area, west of the San Diego Civic Theatre and bounded by First and Third avenues, and A and C streets.

The area surrounding the project site is accessible via multiple modes of transportation. The area surrounding the project site is easily walkable and accessible via mass transit, as the C Street trolley station, which is served by both blue and orange trolley lines, is directly adjacent to the project site. In addition, the project site is surrounded by a mixture of land uses, including both residential and commercial.

Development Description

The Civic Center Complex project proposes to replace the existing 158,000-square-foot meeting and conference venue and the 189,000-square-foot office building with a new 551,794 square-foot office tower and 16.087 square-feet of ground level retail. The new City Hall is proposed to consolidate nearly all current downtown City employees into one new facility.

Project Design Features

The project would include a multitude of strategies that are consistent with the Leadership in Energy and Environmental Design (LEED) certification system. LEED is a voluntary certification program for buildings, and promotes sustainability in key areas, including sustainable sites, water efficiency, energy and atmosphere, indoor air quality, and others. The proposed project includes

various sustainability elements that would be implemented with the objective of achieving at a minimum LEED Gold and potentially LEED Platinum certification. Energy targets include:

- Performing 38% better than LEED Silver minimum efficiency;
- Having 75% of domestic hot water demand to be met with the solar thermal system;
- Offsetting electricity consumption through the incorporation of solar power (photovoltaics);
- Extending the viability of the downtown district's chilled water loop for use by the rest of the community by tapping cooling energy in off-peak night hours; and
- Including additional LEED credits available under the proposed changes for LEED 2009. The project expects to achieve the full number of energy credits available in the rating system.

The design of the Civic Center Complex places the building to the north and east on the block, thereby creating open spaces to optimize access to southern exposure, light and warmth, for both the building and the open spaces. The building floor plates are kept narrow with the intent of increasing occupant access to daylighting and views. Strategies also include maximizing use of district resources such as thermal storage, hydronic heating and cooling, solar thermal panels to supply domestic hot water, lighting sensors that operate lighting and solar shading, natural ventilation, as well as recapture of wastewater for reuse within the development and surrounding sites. Water strategies include a goal of net-zero water use through implementation of water conservation measures and cost-effective use of alternative water resources. This includes reclaiming wastewater to be reused in non-potable applications; meeting and exceeding the City of San Diego's 2003 sustainable buildings policy through the use of cost-effective technologies.

In addition, the Civic Center Complex proposes a partnership with NRG Energy Inc. (NRG), the downtown district chilled water system operator. The two fold plan is; 1) to connect to the existing NRG chilled water network adjacent to the development site, and 2) provide a satellite NRG chilled / hot water plant to be located on the premises (Gerdling Edlen 2008).

Existing Conditions

Greenhouse Effect and Climate Change

According to the United States Environmental Protection Agency (USEPA), a GHG is any gas that absorbs infrared radiation in the atmosphere. This absorption traps heat within the atmosphere, maintaining Earth's surface temperature at a level higher than would be the case in the absence of GHGs. GHGs include water vapor, carbon dioxide (CO_2), methane (CO_4), nitrous oxide (CO_4), halogenated chlorofluorocarbons (HCFCs), ozone (CO_4), perfluorinated carbons (PFCs), and hydrofluorocarbons (HFCs). Naturally occurring GHGs include water vapor, CO_4 , $CO_$

Since the industrial revolution (approximately 1800), the concentration of CO_2 in the Earth's atmosphere has increased from 270 parts per million (ppm) to roughly 379 ppm. Atmospheric concentrations of CH_4 and N_2O have similarly increased since the beginning of the industrial age

(IPCC 2007c). Over this same time period, global average surface temperature has increased by 0.6° C, global average sea level has increased by nearly 60 millimeters (mm), and northern hemisphere snow cover (data available since 1920) has decreased by nearly 3 million square kilometers (IPCC 2007c). These recently recorded changes can be attributed with a high degree of certainty to increased concentrations of GHGs in the atmosphere (IPCC 2007c). Sinks of CO_2^1 (which remove, rather than emit, CO_2), include uptake by vegetation and dissolution into the ocean. Global GHG emissions greatly exceed the removal capacity of natural sinks. As a result, concentrations of GHGs in the atmosphere are increasing (California Energy Commission 2006).

Increasing levels of GHGs in the atmosphere result in an increase in the temperature of the Earth's lower atmosphere, a phenomenon which is commonly referred to as *global warming*. Warming of the Earth's lower atmosphere induces a suite of additional changes including changes in: global precipitation patterns; ocean circulation, temperature, and acidity; global mean sea level; species distribution and diversity; and the timing of biological processes. These large-scale changes are collectively referred to as *climate change*.

The Intergovernmental Panel on Climate Change (IPCC) has been established by the World Meteorological Organization and United Nations Environment Programme to assess scientific, technical, and socioeconomic information relevant to the understanding of climate change, its potential impacts, and options for adaptation and mitigation. As the leading authority on climate change science, their best estimates are that the average global temperature rise between 2000 and 2100 could range from 0.6°C (assuming no increase in GHG emissions above 2000 levels) to 4.0°C (assuming substantial increase in GHG emissions) (IPCC 2007b). Large increases in global temperatures could have massive deleterious impacts on the natural and human environments.

GHGs are global pollutants, unlike criteria air pollutants (such as ozone precursors) and toxic air contaminants (TACs). Criteria air pollutants, such as O_3 precursors and TACs, are pollutants solely of regional and local concern, and local concentrations respond to locally implemented control measures. The long atmospheric lifetimes of GHGs allow them to be transported long distances from sources and to become well-mixed, unlike criteria air pollutants, which typically exhibit strong concentration gradients away from point sources.

Greenhouse Gases

The GHGs listed by the IPCC (CO₂, CH₄, N₂O, HFCs, PFCs, and sulfur hexafluoride [SF₆]) are documented in this section, in order of abundance in the atmosphere. California law and the State CEQA Guidelines contain a similar definition of GHGs (Health and Safety Code 38505(g); 14 CCR 15364.5). Water vapor, although the most abundant GHG, is not included in this list because natural concentrations and fluctuations far outweigh anthropogenic influences. The sources and sinks of each of these gases are also discussed in detail.

To simplify reporting and analysis of GHGs, methods have been set forth to describe emissions of GHGs in terms of a single gas, CO_2 . Generally, GHG emissions are quantified in terms of metric tons of carbon dioxide equivalents (CO_2 e) emitted per year. GHGs are compared in terms of their respective global warming potentials (GWP), that is, the warming capacity per molecule given an atmospheric lifetime of 100 years. The IPCC defines the GWP of various GHG emissions on a normalized scale that

 $^{^{1}}$ A CO₂ sink is a resource that absorbs CO₂ from the atmosphere. The classic example of a sink is a forest in which vegetation absorbs CO₂ and produces oxygen through photosynthesis.

recasts all GHG emissions in terms of CO_2e , which compares the gas in question to that of the same mass of CO_2 (CO_2 has a GWP of 1 by definition).

The atmospheric residence time of a gas, or lifetime, is equal to the total atmospheric abundance of the gas divided by its rate of removal. The atmospheric residence time of a gas is, in effect, a half-life measurement of how long a gas is expected to persist in the atmosphere when taking into account removal mechanisms such as chemical transformation and deposition. Table 1 lists the GWP of each GHG, its lifetime, and abundance in the atmosphere in parts per trillion (ppt), parts per billion (ppb) or parts per million (ppm).

Table 1. Lifetimes, Global Warming Potentials, and Abundances of Several Significant Greenhouse Gases

Gas	Global Warming Potential (100 years)	Lifetime (years)	2005 Atmospheric Abundance (ppm)
CO ₂	1	50-200	379
CH_4	21	9–15	1.7
N_2O	310	120	0.32
HFC-23	11,700	264	1.8 x 10 ⁻⁵
HFC-134a	1,300	14.6	3.5x 10 ⁻⁵
HFC-152a	140	1.5	3.9x10 ⁻⁶
CF ₄	6,500	50,000	7.4x10 ⁻⁵
C_2F_6	9,200	10,000	2.9x10 ⁻⁶
SF ₆	23,900	3,200	5.6x10 ⁻⁶

Notes: CF_4 and C_2F_6 are PFCs. The GWP values presented above are based on the IPCC Second Assessment Report (SAR) and United Nations Framework Convention on Climate Change (UNFCCC) reporting guidelines (IPCC 1996; UNFCCC 2006). Although the IPCC Fourth Assessment Report (AR4) presents different GWP estimates, the current inventory standard relies on SAR GWPs to comply with reporting standards and consistency with regional and national inventories (EPA 2009).

Sources: IPCC 2007a.

Carbon Dioxide

 CO_2 is the most important anthropogenic GHG and accounts for more than 75% of all anthropogenic GHG emissions. Its long atmospheric lifetime (on the order of decades to centuries) ensures that atmospheric concentrations of CO_2 will remain elevated for decades after GHG mitigation efforts to reduce GHG concentrations are promulgated (IPCC 2007b).

Primary sources of anthropogenic CO_2 in the atmosphere are the burning of fossil fuels (including motor vehicles), gas flaring, cement production, and land use changes, including deforestation. CO_2 emissions due to the burning of fossil fuels represent nearly 60% of total GHG emissions worldwide, of which approximately 23% is from the transportation sector. In California the percentage of transportation-related CO_2 emissions is approximately 39%. CO_2 emissions resulting from deforestation are the second largest source of GHGs worldwide (17%) (CEC 2006).

Methane

CH₄, the main component of natural gas, is the second most abundant GHG and has a GWP of 21 (IPCC 1996). Anthropogenic emissions of CH₄ are the result of growing rice, raising cattle, combusting natural gas, and mining coal (NOAA 2005). Atmospheric CH₄ has increased from a preindustrial concentration of 715 ppb to 1,775 ppb in 2005 (IPCC 2007a).

Nitrous Oxide

 N_2O is a powerful GHG, with a GWP of 310. Anthropogenic sources of N_2O include agricultural processes, nylon production, fuel-fired power plants, nitric acid production, and vehicle emissions. N_2O also is used in rocket engines, racecars, and as an aerosol spray propellant. More than 70% of U.S. N_2O emissions are related to agricultural soil management practices, particularly fertilizer application. N_2O concentrations in the atmosphere have increased from pre-industrial levels of 270 ppb to 319 ppb in 2005, an 18% increase (IPCC 2007a).

Hydrofluorocarbons

HFCs are human-made chemicals used in commercial, industrial, and consumer products and have high GWPs (EPA 2006). HFCs generally are used as substitutes for ozone-depleting substances (ODS) in automobile air conditioners and refrigerants. The most abundant HFCs are HFC-134a (35 ppt), HFC-23 (17.5 ppt), and HFC-152a (3.9 ppt). Concentrations of HFCs have risen from zero to current levels.

Perfluorocarbons

The most abundant PFCs are CF_4 (PFC-14) and C_2F_6 (PFC-116). These human-made chemicals are emitted largely from aluminum production and semiconductor manufacturing processes. PFCs are extremely stable compounds that are destroyed only by very high-energy ultraviolet rays, which results in the very long lifetimes of these chemicals, as shown in Table 1. Although not listed in Table 1 due to their low abundance, many other PFCs are common and considered in GHG inventories.

Sulfur Hexafluoride

SF₆, another human-made chemical, is used as an electrical insulating fluid for power distribution equipment, in the magnesium industry, and in semiconductor manufacturing; and also as a trace chemical for the study of oceanic and atmospheric processes (EPA 2006).

In 1998, atmospheric concentrations of SF_6 were 4.2 ppt and are steadily increasing in the atmosphere. SF_6 is the most powerful of the GHGs listed in IPCC studies, with a GWP of 23,900 (IPCC 1996).

Background Greenhouse Gas Emissions

In the 2007 IPCC Synthesis Report, global anthropogenic GHG emissions were estimated to be 49,000 million metric tons of CO_2e in 2004, which is 24% greater than 1990 emissions levels. CO_2 contributed to 76.7% of total emissions; CH_4 accounted for 14.3%; N_2O contributed 7.9% of total emissions and fluorinated gases (HFCs, PFCs, and SF₆) contributed to the remaining 1.1% of global emissions in 2004. Energy supply was the sector responsible for the greatest amount of GHG

emissions (25.9%), followed by industry (19.4%), forestry (17.4%), agriculture (13.5%), and transport (13.1%) (IPCC 2007b).

The U.S. Environmental Protection Agency (EPA) estimates that total U.S. GHG emissions for 2008 amounted to 6,956.8 million metric tons of CO_2e , which is 14% greater than 1990 levels. However, GHG emissions declined from 2007 to 2008. U.S. GHG emissions were responsible for 14.4% of global GHG emissions in 2004 (Intergovernmental Panel on Climate Change 2007b; EPA 2009). The largest contributors to U.S. GHG emissions in 2008 were electricity generation (34.2%), transportation (27.9%), and the industrial sector (19.4%) (EPA 2009).

In December 2006, the CEC published the *Inventory of California Greenhouse Gas Emissions and Sinks:* 1990 to 2004. This report indicates that California is the second largest emitter of GHGs in the United States next to Texas. Worldwide, California is the 12th to 16th largest emitter of CO₂ (CEC 2006), and is responsible for approximately 2% of the world's CO₂ emissions (CEC 2006). When considering fossil fuel emissions at the individual person level, California is second lowest in the nation in per capita CO₂ emissions. Between 1990 and 2000, California's population grew by 4.1 million people, and during the 1990 to 2003 period, California's gross state product grew by 83% (in dollars, not adjusted for inflation). However, California's greenhouse gas emissions grew by only 12% between 1990 and 2003. The report concludes that California's ability to slow the rate of growth of greenhouse gas emissions is largely due to the success of its energy efficiency, renewable energy programs, and commitment to clean air and clean energy. In fact, the state's programs and commitments lowered its greenhouse gas emissions rate of growth by more than half of what it would have been otherwise (CEC 2006).

The CEC updated the GHG inventory in 2009 to include GHG emissions for the year 2006. Transportation is responsible for 39% of the state's GHG emissions, followed by electricity generation (22%), the industrial sector (21%), agriculture and forestry (5%), and other sources (12%) (CEC 2009a). Emissions of CO_2 and N_2O are byproducts of fossil fuel combustion and other sources. Methane, a highly potent GHG, results from off-gassing associated with agricultural practices and landfills, among other sources. Sinks of CO_2 include uptake by vegetation and dissolution into the ocean. California GHG emissions in 2006 totaled approximately 479.8 million metric tons (MMT) CO_2 e, a decrease of approximately 2.55 MMT CO_2 e over 2004 GHG emissions.

City of San Diego Greenhouse Gas Inventory

As shown in Table 2, the City of San Diego emitted approximately 15.5 million tons of GHGs in 1990 (City of San Diego 2005). Of this, only 0.2 million tons was the result of the City government's operations. The majority is generated from the community as a whole. These emissions levels were previously projected to result in an increase to 22.5 million tons per year by 2010. By adopting a goal of 15% reduction of baseline (1990) levels, the City hoped to reduce emissions to 13.2 million tons per year by 2010. There is no recent year inventory of City emissions.

The City has identified actions to achieve a 15% reduction goal compared to 1990 levels. These actions include transportation, energy efficiency and renewable energy, waste reduction and recycling, urban heat island policy, and environmentally preferable purchasing for City purchases. The Climate Protection Action Plan also directs the City to collaborate with other cities through ICLEI, increase outreach and education, and document and report progress to decision makers and the public (City of San Diego 2005).

Table 2. City of San Diego Greenhouse Gas Emission Inventory and Reduction Goals.

Milestone	Tons of GHG/year
1990 Baseline	15,547,000
2010 "No Action" Projection (BAU)	22,517,000
2010 Projection (Goal)	13,215,000
Difference Between BAU and Goal	9,302,000
Reduction Achieved from 1990 – 2003	3,814,000*
Remaining Reduction Needed by 2010	5,488,000

^{*}The cumulative reductions from 1990-2003 have eliminated the listed tonnage of GHG and thus can be assumed to prevent this same amount from accumulating on a per year basis going forward.

Climate Change Impacts on California

Increases in the globally averaged atmospheric concentration of GHGs will cause the lower atmosphere to warm, in turn inducing a myriad of changes to the global climate system. These large scale changes will have unique and potentially severe impacts in the western United States, California, and the region surrounding the city. Current research efforts coordinated through the California Air Resources Board (CARB), California Energy Commission (CEC), California EPA (Cal/EPA), the University of California (UC) system, and others are examining the specific changes to California's climate that will occur as the Earth's surface warms.

The best available climate models indicate that climate change could impact the natural environment in California in the following ways, among others. A growing body of scientific evidence is showing that many of these predicted changes are already underway (CNRA 2009, CEC 2009b).

- rising sea levels along the California coastline, particularly in San Francisco Bay and the San Joaquin Delta caused by ocean expansion and glacier melt;
- extreme-heat conditions, such as heat waves and very high temperatures, which could last longer and become more frequent;
- an increase in heat-related human deaths, infectious diseases, and a higher risk of respiratory problems caused by deteriorating air quality;
- reduced snow pack and stream flow in the Sierra Nevada mountains, affecting winter recreation and water supplies;
- potential increase in the severity and historical pattern of winter storms, affecting peak stream flows and flooding;
- changes in growing season conditions that could affect California agriculture, causing variations in crop quality and yield; and
- changes in distribution of plant and wildlife species brought about by changes in temperature, competition from colonizing species, changes in hydrologic cycles, changes in sea levels, and other climate-related effects.

Source: City of San Diego 2005.

These alterations of California's climate and ecosystems are occurring at a time when California's population is expected to increase from 34 million to 59 million by 2040 (CEC 2006). As such, the number of people potentially affected by climate change, as well as the amount of anthropogenic GHG emissions, is expected to significantly increase. Similar changes would occur in other parts of the world, with regional variations in vulnerabilities and affected resources.

Applicable Laws and Regulations

Federal

Although there is currently no federal overarching law or policy related to climate change or the regulation of GHGs, recent activity, suggests that regulation may be forthcoming. Foremost among recent developments has been the U.S. Supreme Court's decision in *Massachusetts v. EPA* and the USEPA's recent findings on GHGs which are described below. Despite these findings, the future of GHG regulations at the federal level is still uncertain. EPA regulation may be pre-empted by congressional action if a climate change/energy bill is passed by Congress. The following summarizes recent legal cases, legislation, and policies related to climate change and GHG regulation at the federal level.

Massachusetts et al. v. U.S. Environmental Protection Agency (2007)

Twelve U.S. states and cities including California, in conjunction with several environmental organizations, sued to force the EPA to regulate GHGs as a pollutant pursuant to the CAA in *Massachusetts et al. v. Environmental Protection Agency 549 US 497* (2007). The court ruled that the plaintiffs had standing to sue, GHGs fit within the CAA's definition of a pollutant, and the EPA's reasons for not regulating GHGs were insufficiently grounded in the CAA.

Energy Independence and Security Act of 2007

The Energy Independence and Security Act of 2007 mandates a host of actions that would aid in the reduction of GHG emissions. These actions include (but are not limited to): fuel economy standard of 35 miles per gallon (mpg) by 2020; improved energy efficiency in lighting and appliances; and investments in efficiency and renewable energy use.

Update to Corporate Average Fuel Economy Standards (2009)

The new Corporate Average Fuel Economy (CAFE) standards incorporate stricter fuel economy standards promulgated by the State of California into one uniform standard. Additionally, automakers are required to cut GHG emissions in new vehicles by roughly 25% by 2016. Rule-making to adopt these new standards is still in process and thus they are not yet in effect. When the national program takes effect, California has committed to allowing automakers who show compliance with the national program to also be deemed in compliance with state requirements. (EPA 2010).

EPA Rule: Mandatory Reporting of GHGs (2009)

Under the rule, suppliers of fossil fuels or industrial GHGs, manufacturers of vehicles and engines, and facilities that emit 25,000 metric tons or more per year of GHGs are required to report annual

emissions to the EPA. The first annual reports for the largest emitting facilities, covering calendar year 2010, will be submitted to the EPA in 2011. The mandatory reporting rule does not limit GHG emissions but establishes a standard framework for emissions reporting and tracking of large emitters (EPA 2010).

EPA "Endangerment Finding" and "Cause or Contribute Finding" (2009)

In its "Endangerment Finding," the Administrator of the EPA found that GHG, as described above, in the atmosphere threaten the public health and welfare of current and future generations. The Administrator also found that the combined emissions of these well-mixed GHGs from new motor vehicles and new motor vehicle engines contribute to the GHG pollution that threatens public health and welfare. Although the Finding of Endangerment does not place requirements on industry, it is an important step in the EPA's process to develop regulation. This action is a prerequisite to finalizing the EPA's proposed GHG emission standards for light-duty vehicles, which were jointly proposed by EPA and the Department of Transportation's National Highway Safety Administration on September 15, 2009 (EPA 2010).

In its "Cause or Contribute Finding" the Administrator found that the combined emissions of these well-mixed GHG from new motor vehicles and new motor vehicle engines contribute to the GHG pollution that threatens public health and welfare (EPA 2010).

California

The State of California has adopted legislation, and regulatory agencies have enacted policies, addressing various aspects of climate change and GHG emissions mitigation. Much of this legislation and policy activity is not directed at citizens or jurisdictions but rather establishes a broad framework for the state's long-term GHG mitigation and climate change adaptation program. The Governor has also issued several executive orders related to the state's evolving climate change policy.

Assembly Bill 32 (2006)—The California Global Warming Solutions Act.

AB 32 codified the state's GHG emissions target by requiring that the state's global warming emissions be reduced to 1990 levels by 2020. Since being adopted, the CARB, CEC, CPUC, and Building Standards Commission have been developing regulations that will help meet the goals of AB 32 and EO S-03-05. The Scoping Plan for AB32 identifies specific measures and actions to reduce GHG emissions to 1990 levels by 2020, and requires CARB and other state agencies to develop and enforce regulations and other initiatives for reducing GHGs (CARB 2008c).

Assembly Bill 1493—Pavley Rule

Known as "Pavley I," Assembly Bill (AB) 1493 standards are the nation's first GHG standards for automobiles. AB 1493 requires CARB to adopt vehicle standards that will lower GHG emissions from new light duty autos to the maximum extent feasible beginning in 2009. Additional strengthening of the Pavley standards (Pavley II) has been proposed for vehicle model years 2017–2020. Together, the two standards are expected to increase average fuel economy to roughly 43 mpg by 2020 and reduce GHG emissions from the transportation sector in California by approximately 14%. In June 2009, the EPA granted California's waiver request enabling the state to enforce its GHG emissions

standards for new motor vehicles beginning with the current model year. The new federal CAFE standards, described above, are the analogous national policy.

Executive Order S-03-05 (2005)

Executive Order (EO) S-03-05 established the following GHG emission reduction targets for California's state agencies:

- by 2010, reduce GHG emissions to 2000 levels;
- by 2020, reduce GHG emissions to 1990 levels; and
- by 2050, reduce GHG emissions to 80% below 1990 levels.

Executive orders are binding only on state agencies. Accordingly, EO S-03-05 will guide state agencies' efforts to control and regulate GHG emissions but will have no direct binding effect on local efforts. The Secretary of Cal/EPA is required to report to the Governor and state legislature biannually on the impacts of global warming on California, mitigation and adaptation plans, and progress made toward reducing GHG emissions to meet the targets established in this executive order.

Senate Bills 1078/107 and Executive Order S-14-08—Renewable Portfolio Standard

Senate Bills (SB) 1078 and 107, California's Renewable Portfolio Standard (RPS), obligates investor-owned utilities (IOUs), energy service providers (ESPs), and Community Choice Aggregations (CCAs) to procure an additional 1% of retail sales per year from eligible renewable sources until 20% is reached, no later than 2010. The California Public Utilities Commission (CPUC) and CEC are jointly responsible for implementing the program. EO S-14-08 set forth a longer range target of procuring 33% of retail sales by 2020.

Senate Bill 97, Chapter 185, Statutes of 2007

SB 97 of 2007 requires that Office of Planning and Research (OPR) to prepare guidelines to submit to the California Resources Agency regarding feasible mitigation of GHG emissions or the effects of GHG emissions as required by CEQA. The Natural Resources Agency adopted Amendments to the CEQA Guidelines for GHG emissions on December 30, 2009. On February 16, 2010, the Office of Administrative Law approved the Amendments, and filed them with the Secretary of State for inclusion in the California Code of Regulations. The Amendments became effective on March 18, 2010 (CNRA 2010).

Executive Order S-01-07, Low Carbon Fuel Standard

EO S-01-07 essentially mandates the following: (1) that a statewide goal be established to reduce the carbon intensity of California's transportation fuels by at least 10% by 2020, and (2) that a Low Carbon Fuel Standard (LCFS) for transportation fuels be established in California.

Senate Bill 375—Sustainable Communities Strategy, Chapter 728, Statues of 2008

SB 375 provides for a new planning process that coordinates land use planning, regional transportation plans, and funding priorities in order to help California meet the GHG reduction goals established in AB 32. SB 375 requires regional transportation plans, developed by metropolitan planning organizations (MPOs) relevant to the project area, including SANDAG, to incorporate a "sustainable communities strategy" (SCS) in their Regional Transportation Plans (RTPs). The goal of the SCS is to reduce regional VMT through land use planning and consequent transportation patterns. The CARB will set regional GHG reduction targets that will focus each SCS. The regional targets are scheduled to be released by the CARB in September 2010. SB 375 also includes provisions for streamlined CEQA review for some infill projects such as transit-oriented development. However, those provisions will not become effective until an SCS is adopted. SANDAG has not yet developed an SCS and is not expected to adopt an RTP incorporating an SCS until the next RTP update in 2011.

California Energy Efficiency Standards for Residential and Non-Residential Buildings (Title 24)

Energy Conservation Standards for new residential and nonresidential buildings were adopted by the California Energy Resources Conservation and Development Commission in June 1977 and most recently revised in 2008 (24 CCR 6). Title 24 requires that building shells and building components be designed to conserve energy. The standards are updated periodically to allow consideration and possible incorporation of new energy efficiency technologies and methods. This program has been partially responsible for keeping California's per capita energy use approximately constant over the past 30 years.

On July 17, 2008, the California Building Standards Commission adopted the nation's first green building standards. The California Green Building Standards Code (proposed Part 11, Title 24) was adopted as part of the California Building Standards Code (24 CCR). Part 11 establishes voluntary standards that will become mandatory in the 2010 edition of the code, including planning and design for sustainable site development, energy efficiency (in excess of the California Energy Code requirements), water conservation, material conservation, and internal air contaminants.

Assembly Bill 939, Titles 14, 17, and 27, Chapter 1095, Statutes of 1989

GHG emissions from landfills are regulated under AB 939, Titles 14 and 27. AB 939 mandated local jurisdictions to meet waste diversion goals of 25% by 1995 and 50% by 2000. In addition, AB 939 established an integrated statewide system for compliance and program implementation. Titles 14 and 27 contain detailed rules on daily operations, handling of specific waste types, monitoring, closure, and record-keeping.

At its June 25, 2009, public hearing, the CARB approved for adoption CCR, Title 17, article 4, subarticle 6, sections 95460 to 95476, Methane Emissions from Municipal Solid Waste Landfills. This regulation is a discrete early action GHG reduction measure, as described in the California Global Warming Solutions Act of 2006 (AB 32; Stats. 2006, chapter 488). It will reduce methane emissions from landfills primarily by requiring owners and operators of certain uncontrolled landfills to install gas collection and control systems, and by requiring existing and newly installed gas collection and control systems to operate optimally.

CARB Local Government Operations Protocol

On September 25, 2008, the Local Government Operations Protocol (LGOP) was adopted by the CARB. The protocol, prepared by the CARB, California Climate Action Registry, ICLEI, and the Climate Registry, provides methods and techniques for the preparation of GHG emissions inventories for local government municipal operations. The adopted protocol does not contain recommendations for GHG reductions by local governments (CARB 2008d).

Local

City of San Diego

The City of San Diego has taken steps to address climate change impacts at a local level. In 2002, the City Council adopted the San Diego Sustainable Community Program. This program established the partnership with the Cities for Climate Protection (CCP) Campaign, which is a program administered by the International Council for Local Environmental Initiatives (ICLEI). The Sustainable Community Program, adopted in 2005, established a GHG reduction goal of 15 percent below 1990 levels by the year 2010. City has continued to reduce its share of GHG emissions through fuel efficiency, energy conservation, the use of renewable energy, and the use of methane gas (biogas) to generate electricity. In addition, the City's most recent General Plan includes various policies that address conservation with the goal of reducing GHG emissions by increased energy efficiency, increase the use of alternative forms of transportation, among others (City of San Diego 2008).

The City has also adopted a LEED Silver building standard for large municipal buildings and remodels. In addition, in April 2010, the City unveiled a new program, called "Centre City Green". This program includes new, incentive-based, "green" building measures that will help new and existing buildings to use less water and less energy, reduce automobile demand, and provide healthy indoor and outdoor spaces for people. Potential incentives include increased building density, faster permitting, development code variances, support of "green team" specialists, and public recognition. The program also includes new lighting strategies for the Centre City and a pilot program to create new "green" streets throughout downtown (CCDC 2010).

In addition, the City has adopted an interim threshold to determine whether a GHG analysis will be required for projects subject to CEQA analysis. The threshold is based on the analysis presented in the recent California Air Pollution Control Officers Association (CAPCOA) report entitled "CEQA & Climate Change". The 900 metric ton screening threshold was adopted for the interim, as it serves as a conservative threshold for requiring further analysis and mitigation. If proposed projects would exceed the 900 metric ton figure then a significant environmental impact may occur. To reduce potential impacts to below a level of significance, proposed projects must show a 30% reduction to the 2020 business-as-usual model, which is consistent with the broad economy-wide goals reflected in AB 32 (City of San Diego 2010).

Thresholds of Significance

The California Resources Agency, with input from OPR and the public, recently adopted revisions to the State CEQA Guidelines that address GHG impacts in the context of CEQA documents. While the new State CEQA Guidelines, which became effective in March 2010, do not specifically establish significance thresholds, they do describe some of the factors that agencies should consider in

determining whether GHG impacts are significant. Specifically, a Lead Agency should consider the following factors, among others, when assessing the significance of GHG emissions:

- the extent to which a project may increase or reduce GHG emissions as compared to the existing environment;
- whether the project emissions exceed a threshold of significance that the lead agency determines applies to the project; and
- the extent to which the project complies with regulations or requirements adopted to implement a statewide, regional or local plan for GHG reduction or mitigation.

Based on the first of these three factors, and in the absence of regulatory standards for GHG emissions, lead agencies should undertake a project-by-project analysis to determine the GHG impacts of the project and whether such impacts are cumulatively considerable. Based on the second of the above factors, the project emissions should be compared to an established threshold of significance that the lead agency determines to be applicable to the project. On a state level, AB 32 identified that an acceptable level of GHG emissions in California in 2020 is 427 MMTCO₂e, which is the same as the 1990 GHG emissions level. This target level is approximately 15% less than current GHG emissions and about 29% less than projected 2020 BAU conditions. As such, for the purpose of this evaluation, to reduce potential impacts to below a level of significance, proposed projects must show a 30% reduction to the 2020 business-as-usual model, which is consistent with the state-wide goals of AB 32.

Additionally, a lead agency should consider whether climate change would significantly impact the proposed project. In conducting such an evaluation, the agency should focus on the long-term impacts of the project that are more likely to experience the effects of climate change in the future.

In summary, the project would result in a cumulatively significant contribution to climate change if it would:

- Generate GHG emissions, either directly or indirectly, that may have a significant impact on the environment.
- Conflict with any applicable plan, policy, or regulation of an agency adopted for the purpose of reducing GHG emissions.
- Expose property and persons to the physical effects of climate change, including but not limited to flooding, public health, wildfire risk, or other impacts resulting from climate change.

Methodology

Individual projects, when considered in isolation, are not responsible for anthropogenic climate change, since an individual project's emissions are insufficient to change the radiative balance of the atmosphere. However, even small emissions from a single source contribute to the global GHG emissions total. Because climate change is the result of GHG emissions, and GHGs are emitted by innumerable sources worldwide, global climate change is a significant cumulative impact of human development and activity. Thus, the discussion below references analysis of cumulative contributions to a significant global impact. In addition, the below analysis treats all project emissions as "new", if they represent an increase over the baseline of the existing use of the project site.

The OPR Technical Advisory states "lead agencies must describe the existing environmental conditions or setting, without the project, which normally constitutes the baseline physical conditions for determining whether a project's impacts are significant" (OPR 2008). The existing setting is that City employees currently occupy 347,000 square feet (SF) of office space at the Civic Center Complex. Existing GHG emissions occur from emissions associated with employee and public commutes, business travel between the different office location within the City, the building energy emissions associated with electricity and natural gas consumption, the waste generated in these offices that is landfilled (resulting in methane gas emissions), the water consumed in these offices (and the energy emissions associated with water transport), and the wastewater from these offices treated at local wastewater treatment facilities (and the associated electricity and methane emissions).

Implementation of the proposed project would result in the existing 347,000 SF Civic Center being replaced by a larger, 551,794 SF, LEED-certified facility. This new facility would include various sustainability measures, as discussed above under the *Development Description*. Implementation of the proposed project would result in GHG emissions as a result of short-term construction and long-term operations. Long-term sources of GHG emissions would be similar to the existing setting, and would result from emissions associated with employee and public commutes, building energy use, solid waste and wastewater generated, and from water consumed in these offices.

In order to determine if a project's emissions are cumulatively considerable, the emissions generated from the project were compared to a business-as-usual (BAU) scenario. As defined in the CAPCOA white paper, BAU is "the projection of GHG emissions at a future date based on current technologies and regulatory requirements in absence of other reductions". In effect, BAU defines the CEOA future "No Project" scenario (CAPCOA 2008). With respects to this analysis, BAU is defined as the existing Civic Center Complex operating in the year 2020, which is the assumed buildout year of the proposed project. In addition, BAU assumes that more commercial/office space would be needed downtown to house future employees and retail space, equivalent to the difference between the existing and proposed land uses. Therefore, the current facility is 347,000 SF of office, and the new facility would be approximately 551,794 SF of office and 16,087 SF of retail space. Thus, a difference of approximately 204,794 SF of office and 16,087 SF of retail that would be needed in the future to house employees and retail. In addition, the BAU approach assumes that future commercial/office space would be in an average facility, and the average commercial/office space is assumed to be neither infill nor energy efficient beyond current regulations. This approach allows for an apples-toapples approach, comparing the emissions from the proposed project to emissions that would potentially occur without the proposed project, assuming the same amount of office and retail space.

Emissions from each of the project scenarios (baseline, BAU, and with project) were calculated using the following methodology. The URBEMIS 2007 (version 9.2.4) model was used to calculate emissions from motor vehicle trips (CARB 2007). Daily trip rates for both the existing and with project scenarios were obtained from the traffic engineer (Fehr & Peers 2010).

Given the design features that are inherent to the project site, the following measures were applied in URBEMIS to reduce vehicle and vehicle miles traveled (VMT) from both the existing and with project scenarios to reflect the favorable downtown location relative to transit and alternate transportation opportunities:

Baseline employment of 660 for the existing and 2,420 for the with-project scenario;

- Presence of local-serving retail;
- 150 daily rail/trolley stops per day (every 15 minutes for each the Blue and Orange lines, from 4:30am to midnight every day);
- 50 intersection per square mile; and
- 75 percent of sidewalks within ½ mile of the project site with sidewalks on both sides.

As mentioned in the preceding paragraphs, the BAU scenario assumes that future leased space would be occupied within the City. URBEMIS was used to calculate motor vehicle emissions for a standard office land use using the default URBEMIS default trip rate. The trip reductions displayed above were not applied to this "office" land use, as discussed above, as the standard office space could occur anywhere within the City of San Diego and is not assumed to necessarily be downtown or near transit.

GHG emissions generated from electricity consumption for each scenario were calculated according to the methodology in the CCAR General Reporting Protocol (2009). Electricity and natural gas consumption for the baseline and BAU cases were calculated based on consumption rates in presented in the Commercial Buildings Energy Consumption Survey (EIA 2008). To calculate emissions from energy consumption, total energy consumption was multiplied by emission factors presented in the CCAR General Reporting Protocol (2009) for California. Electricity and natural gas consumption for the new building were calculated by estimating the amount of reductions of energy use associated with the new building design.

GHG Emissions for each scenario were the sum of emissions emanating from motor vehicle travel, electricity consumption, and natural gas consumption. Emissions are presented in metric tons per year, consistent with statewide reporting requirements. Other potential sources of emissions (wastewater, water, and solid waste) were not included in this study because it was assumed that the consumption of water and generation of wastewater and solid waste would not change considerable between the BAU and with project scenarios. This is likely a conservative assumption in that the project proposes various water efficiency measures that would likely reduce emissions associated with water and wastewater transport over BAU, thereby further reducing the net-decrease in emissions associated with the project.

In determining the significance of the project, the net change in GHG emissions associated with the project were compared to BAU emissions, and the statewide goal of 30% below BAU threshold was used. In addition, to provide a proper context for the overall efficiency of the project, an efficiency metric was also applied to the project in terms of GHG emissions per City employee, and how these emissions compare to the overall efficiency goals of AB 32. Both CAPCOA and the BAAQMD use a metric known as the "service-population" efficiency threshold. The "service population" is defined as the total number of residents and employees. At a state level, considering the AB 32 reduction goal for 2020 and the projected population in 2020, the AB 32 goal is equivalent to approximately 4.6 MTCO₂e per service population (CAPCOA 2008, BAAQMD 2009). With respects to the proposed project, if GHG emissions would be more efficient (i.e. less emissions per service population) than the statewide equivalent, then the project can be deemed to not result in GHG emissions that would have a significant on the environment. These results are presented below.

Impact Analysis

Would redevelopment of the City of San Diego Civic Center generate GHG emissions, either directly or indirectly, that may have a significant impact on the environment or conflict with the goals of AB 32?

Implementation of the proposed project would consolidate employees into a highly- efficient LEED certified facility, leading to an overall reduction in GHG emissions compared to the BAU scenario. While the project would result in GHG emission that would exceed the baseline emissions, the baseline scenario accounts for a smaller Civic Center Complex that currently does not have adequate space for downtown City employees.

As shown in Table 3, implementation of the proposed project would result in emissions that are approximately 35% below BAU, which exceeds the 30% below BAU goal of AB 32. In addition, the proposed project would help to achieve the goals of AB 32 by increasing the overall efficiency of GHG emissions per job, resulting in approximately 3.0 MTCO₂e per employee at project buildout. Thus, the project would result in emissions that are more efficient than both the BAU and baseline scenarios as well as the statewide goal of $4.6 \, \text{MTCO}_2\text{e}$ per service population.

Based on these preliminary emission calculations, the impacts caused by emissions from the proposed project are considered to be less than significant and the cumulative contribution of the project to climate change would be less than significant and no mitigation would be required.

Table 3. Estimate of Annual Greenhouse Gas Emissions (MTCO₂e)

Sector	Existing (Baseline)	BAU 2020 (No-Project	With Project 2020
Mobile Source	2,923	7,120	4,892
Electricity	2,198	3,291	1,935
Natural Gas	550	842	511
Total	5,671	11,230	7,321
Number of Employees	660	2,420	2,420
MTCO ₂ e per job	8.6	4.7	3.0
M . IDDEMIC LOUC : :	1 1 1 1		.1 4 1:

Note: URBEMIS and GHG emissions calculation worksheets are provided in the Appendix A and B to this report, respectively.

In addition, the above analysis does not take into account already adopted state measures that would further reduce GHG emissions from motor vehicles and energy use, including AB 1493(Pavley), the LCFS, and RPS, among others. GHG emissions associated with the proposed project presented above do not include reductions as a result of these statewide measures because they were not necessary to show compliance with AB 32.

Expose property and persons to the physical effects of climate change, including but not limited to flooding, public health, wildfire risk, or other impacts resulting from climate change.

The new CEQA Guidelines also require a discussion of the potential increased exposure to the potential adverse effects of global warming as identified in AB 32. As noted earlier, climate change impacts in California include, but are not limited to: sea level rise; extreme heat events; increase in infectious diseases and respiratory illnesses; and reduced snowpack and water supplies.

The project site is not estimated to be inundated by a predicted rise of up to 1.4 meters in sea level rise by 2100 (California Climate Change Center 2009). The project is in the middle of the urban core and thus is not subject to immediate wildfire risks.

While regional water supplies are subject to potential future climate change effects that could affect both local and distant water supplies, the project includes various efficiency measures, which will help to reduce per-capita water demand, thus helping to alleviate demand for scarce statewide water resources.

There are a range of other potential effects of climate change to which the citizens of San Diego may be subject to including increased temperatures and heat stress days, for example, but the new Civic Center will not exacerbate those potential effects nor create a particular hazard to those potential effects. Thus, the project would not result in a significant exposure of property or persons to the potential effects of climate change. This impact is considered to be less than significant, and no mitigation would be required.

References

- Bay Area Air Quality Management District (BAAQMD). 2009. California Environmental Quality Act Guidelines Update: Proposed Thresholds of Significance. December. Available: http://baaqmd.gov/Divisions/Planning-and-Research/CEQA-GUIDELINES.aspx.
- California Air Pollution Control Officers Association (CAPCOA). 2008. CEQA and Climate Change. Available: http://www.capcoa.org/. January.
- California Air Resources Board (ARB). 2007. URBEMIS2007 model. Available: http://www.urbemis.com/>.
- ——. 2008b. Comparison of Greenhouse Gas Reductions for the United States and Canada Under ARB GHG Regulations and Proposed Federal 2011-2015 Model Year Fuel Economy Standards. Available: http://www.arb.ca.gov/cc/ccms/ccms.htm. May.
- ——. 2008c. Climate Change Proposed Scoping Plan. Available: http://www.arb.ca.gov/cc/scopingplan/document/scopingplandocument.htm. October.
- ——. 2008d. Local Government Operations Protocol for the Quantification and Reporting of Greenhouse Gas Emissions Inventories, Version 1.0. Developed in partnership by California Air Resources Board, California Climate Action Registry, ICLEI – Local Governments for Sustainability, The Climate Registry, September 2008. Available: http://www.arb.ca.gov/cc/protocols/localgov/pubs/final_lgo_protocol_2008-09-25.pdf. Accessed: November 2009.
- California Climate Action Registry (CCAR). 2009. General Reporting Protocol, Version 3.1. Reporting Entity-Wide Greenhouse Gas Emissions. January.
- California Climate Change Center. 2009. The Impacts of Sea-Level Rise on the California Coast. Prepared by the Pacific Institute. CEC-500-2009-024-D. March.
- California Energy Commission (CEC). 2009a. Greenhouse Gas Inventory Data 2000 to 2006. Available: http://www.arb.ca.gov/cc/inventory/data/data.htm. Accessed: April 2010.
- ——. 2009b. *The Future Is Now: An Update on Climate Change Science Impacts and Response Options For California* (CEC-500-2008-071.) May. Available: http://www.energy.ca.gov/publications/searchReports.php>. Accessed: April, 2010
- ——. 2006. Inventory of California Greenhouse Gas Emissions and Sinks 1990 to 2004. (CEC-600-2006-013-SF.) December. Available: http://www.energy.ca.gov/2006publicastions/CEC-600-2006-013/CEC-600-2006-013-SF.PDF.
- California Natural Resources Agency (CNRA). 2010. Adopted Text of the CEQA Guideline Amendments. Available: http://ceres.ca.gov/ceqa/guidelines/. Accessed: April 2010.
- ———. 2009. 2009 California Climate Adaptation Strategy A Report to the Governor of the State of California in Response to Executive Order S-13-2008. December 2, 2009. Available: http://www.climatechange.ca.gov/adaptation/. Accessed: April, 2010.

- Centre City Development Corporation (CCDC). 2010. Mayor Sanders Unveils" Green" Building *Program for Downtown San Diego.* Available: <ttp://www.ccdc.com/index.cfm/fuseaction/news.NewsDetail/newsID/410>. April.
- City of San Diego. 2010. Memorandum: Addressing Greenhouse Gas Emissions from Projects subject to CEQA. March 2010.
- ———. 2008. City of San Diego General Plan Update. Available: http://www.sandiego.gov/planning/genplan/peir.shtml. March.
- ——. 2005. City of San Diego Climate Protection Action Plan. July. Available: http://www.sandiego.gov/environmental-services/sustainable/pdf/action-plan-07-05.pdf>.
- Energy Information Administration (EIA). 2008. Commercial Building Energy Consumption Survey. Available: http://www.eia.doe.gov/emeu/cbecs/contents.html. Accessed: April 2010.
- Fehr & Peers. 2010. Civic Center Traffic Assessment. April.
- Gerdling Elen. 2008. Development Proposal: Centre City Development Corporation New San Diego Civic Center Complex. July 18.
- Intergovernmental Panel on Climate Change. 2007a. Changes in Atmospheric Constituents and in Radiative Forcing. In: Climate Change 2007: The Physical Science Basis (Working Group 1 Fourth Assessment Report.) February. Available: http://www.ipcc.ch/SPM2feb07.pdf. Accessed: April 2010.
- ———. 2007b. In: Climate Change 2007: The Physical Science Basis. Contribution of Working Group I to the Fourth Assessment Report of the Intergovernmental Panel on Climate Change [Solomon, S., D. Qin, M. Manning (eds.)].
- National Oceanic and Atmospheric Administration. 2005. Greenhouse Gases: Frequently Asked Questions. Available: http://lwf.ncdc.noaa.gov/oa/climate/gases.html>. Accessed: April 2010.
- Office of Planning and Research (OPR). 2009. Adopted CEQA Guideline Amendments for Greenhouse Gas Emissions. Available: http://www.opr.ca.gov/index.php?a=ceqa/index.html. Accessed: April 2010.
- ———. 2008. CEQA and Climate Change: Addressing Climate Change Through California Environmental Quality Act (CEQA) Review - Technical Advisory. Available: http://opr.ca.gov/index.php?a=ceqa/index.html. Accessed: April 2010.
- United States Department of State. 2007. Fourth Climate Action Report (CAR) Final. Available: http://www.state.gov/g/oes/rls/rpts/car/>.
- United States Environmental Protection Agency (EPA). 2010. U.S. Climate Policy and Actions. Available: http://www.epa.gov/climatechange/policy/index.htm. Last Updated: October 14, 2009. Accessed: April 2010.
- ———. 2009. Inventory of U.S. Greenhouse Gas Emissions and Sinks: 1990-2007. Available: http://www.epa.gov/climatechange/emissions/usinventoryreport.html. Accessed: April 2010.

Appendix A **URBEMIS2007 Modeling Output Sheets**

Page: 1

4/27/2010 7:39:00 AM

Urbemis 2007 Version 9.2.4

Combined Annual Emissions Reports (Tons/Year)

File Name: G:\San Diego\10_Staff\Air Quality Staff\San Diego Civic Center\GHG Calcs\URBEMIS runs\basline2010_with reductions.urb924

Project Name: Civic Center - Baseline Project Location: South Coast AQMD

On-Road Vehicle Emissions Based on: Version: Emfac2007 V2.3 Nov 1 2006

Off-Road Vehicle Emissions Based on: OFFROAD2007

Summary Report:

	ROG	<u>NOx</u>	<u>CO</u>	<u>SO2</u>	<u>PM10</u>	PM2.5	<u>CO2</u>		
TOTALS (tons/year, unmitigated)									
OPERATIONAL (VEHICLE) EMISSION ESTIMATES									
	ROG	<u>NOx</u>	CO	<u>SO2</u>	<u>PM10</u>	PM2.5	<u>CO2</u>		
TOTALS (tons/year, unmitigated)	4.08	4.56	37.95	0.03	5.98	1.17	3,483.82		
TOTALS (tons/year, mitigated)	3.80	4.22	35.10	0.03	5.53	1.08	3,221.75		
Percent Reduction	6.86	7.46	7.51	0.00	7.53	7.69	7.52		
SUM OF AREA SOURCE AND OPERATIONAL EMISSION ESTIMATES									
	ROG	<u>NOx</u>	<u>CO</u>	<u>SO2</u>	<u>PM10</u>	PM2.5	<u>CO2</u>		
TOTALS (tons/year, unmitigated)	4.08	4.56	37.95	0.03	5.98	1.17	3,483.82		
Both Area and Operational Mitigation must be turned on to get a combined mitigated total.									

Page: 2 4/27/2010 7:39:00 AM

Operational Unmitigated Detail Report:

OPERATIONAL EMISSION ESTIMATES Annual Tons Per Year, Unmitigated

<u>Source</u>	ROG	NOX	CO	SO2	PM10	PM25
Government (civic center)	4.08	4.56	37.95	0.03	5.98	1.17
TOTALS (tons/year, unmitigated)	4.08	4.56	37.95	0.03	5.98	1.17
Operational Mitigated Detail Report:						
, , ,						
OPERATIONAL EMISSION ESTIMATES	S Annual Tons Per Yo	ear, Mitigated				
<u>Source</u>	ROG	NOX	CO	SO2	PM10	PM25
Government (civic center)	3.80	4.22	35.10	0.03	5.53	1.08
TOTALS (tons/year_mitigated)	3.80	4 22	35 10	0.03	5.53	1.08

Operational Settings:

Includes correction for passby trips

Does not include double counting adjustment for internal trips

Analysis Year: 2010 Season: Annual

Emfac: Version: Emfac2007 V2.3 Nov 1 2006

Summary of Land Uses

Land Use Type	Acreage	Trip Rate	Unit Type	No. Units	Total Trips	Total VMT
Government (civic center)		10.00	1000 sq ft	347.00	3,470.00	18,936.08
					3,470.00	18,936.08

Page: 3 4/27/2010 7:39:00 AM

Vehicle Fleet Mix									
Vehicle Type	Percent Type	Non-Catalyst	Catalyst	Diesel					
Light Auto	51.7	1.2	98.6	0.2					
Light Truck < 3750 lbs	7.3	2.7	94.6	2.7					
Light Truck 3751-5750 lbs	22.9	0.4	99.6	0.0					
Med Truck 5751-8500 lbs	10.6	0.9	99.1	0.0					
Lite-Heavy Truck 8501-10,000 lbs	1.6	0.0	81.2	18.8					
Lite-Heavy Truck 10,001-14,000 lbs	0.5	0.0	60.0	40.0					
Med-Heavy Truck 14,001-33,000 lbs	0.9	0.0	22.2	77.8					
Heavy-Heavy Truck 33,001-60,000 lbs	0.5	0.0	0.0	100.0					
Other Bus	0.1	0.0	0.0	100.0					
Urban Bus	0.1	0.0	0.0	100.0					
Motorcycle	2.8	67.9	32.1	0.0					
School Bus	0.1	0.0	0.0	100.0					
Motor Home	0.9	0.0	88.9	11.1					

		Residential			Commercial			
	Home-Work	Home-Shop	Home-Other	Commute	Non-Work	Customer		
Urban Trip Length (miles)	12.7	7.0	9.5	13.3	7.4	8.9		
Rural Trip Length (miles)	17.6	12.1	14.9	15.4	9.6	12.6		
Trip speeds (mph)	30.0	30.0	30.0	30.0	30.0	30.0		
% of Trips - Residential	32.9	18.0	49.1					

Page: 4

4/27/2010 7:39:00 AM

Travel Conditions

	Residential			Commercial		
	Home-Work	Home-Shop	Home-Other	Commute	Non-Work	Customer
% of Trips - Commercial (by land use)						
Government (civic center)				10.0	5.0	85.0

Page: 1

4/27/2010 7:37:24 AM

Urbemis 2007 Version 9.2.4

Combined Annual Emissions Reports (Tons/Year)

File Name: G:\San Diego\10_Staff\Air Quality Staff\San Diego Civic Center\GHG Calcs\URBEMIS runs\Project_with reductions.urb924

Project Name: Civic Center - Project Project Location: South Coast AQMD

On-Road Vehicle Emissions Based on: Version: Emfac2007 V2.3 Nov 1 2006

Off-Road Vehicle Emissions Based on: OFFROAD2007

Summary Report:

OPERATIONAL (VEHICLE) EMISSION ESTIMATES

	ROG	<u>NOx</u>	<u>CO</u>	<u>SO2</u>	<u>PM10</u>	<u>PM2.5</u>	<u>CO2</u>	
TOTALS (tons/year, unmitigated)	3.58	3.45	30.86	0.06	9.94	1.94	5,830.15	
TOTALS (tons/year, mitigated)	3.34	3.20	28.54	0.05	9.20	1.79	5,391.57	
Percent Reduction	6.70	7.25	7.52	16.67	7.44	7.73	7.52	
SUM OF AREA SOURCE AND OPERATIONAL EMISSION ESTIMATES								
	<u>ROG</u>	<u>NOx</u>	CO	<u>SO2</u>	<u>PM10</u>	PM2.5	<u>CO2</u>	
TOTALS (tons/year, unmitigated)	3.58	3.45	30.86	0.06	9.94	1.94	5,830.15	

Both Area and Operational Mitigation must be turned on to get a combined mitigated total.

Page: 2 4/27/2010 7:37:24 AM

Operational Unmitigated Detail Report:

OPERATIONAL EMISSION ESTIMATES Annual Tons Per Year, Unmitigated

<u>Source</u>	ROG	NOX	CO	SO2	PM10	PM25	CO2
Strip mall	0.16	0.16	1.41	0.00	0.45	0.09	264.84
Government (civic center)	3.42	3.29	29.45	0.06	9.49	1.85	5,565.31
TOTALS (tons/year, unmitigated)	3.58	3.45	30.86	0.06	9.94	1.94	5,830.15

Operational Mitigated Detail Report:

OPERATIONAL EMISSION ESTIMATES Annual Tons Per Year, Mitigated

<u>Source</u>	ROG	NOX	CO	SO2	PM10	PM25	CO2
Strip mall	0.15	0.15	1.30	0.00	0.42	0.08	244.91
Government (civic center)	3.19	3.05	27.24	0.05	8.78	1.71	5,146.66
TOTALS (tons/year, mitigated)	3.34	3.20	28.54	0.05	9.20	1.79	5,391.57

Operational Settings:

Includes correction for passby trips

Does not include double counting adjustment for internal trips

Analysis Year: 2020 Season: Annual

Emfac: Version: Emfac2007 V2.3 Nov 1 2006

Summary of Land Uses

Land Use Type	Acreage	Trip Rate	Unit Type	No. Units	Total Trips	Total VMT
Strip mall		18.00	1000 sq ft	16.09	289.62	1,433.22
Government (civic center)		10.00	1000 sq ft	551.79	5,517.90	30,111.65
					5,807.52	31,544.87

Page: 3
4/27/2010 7:37:24 AM

Vehicle Fleet Mix								
Vehicle Type	Percent Type	Non-Catalyst	Catalyst	Diesel				
Light Auto	50.6	0.0	100.0	0.0				
Light Truck < 3750 lbs	7.2	0.0	98.6	1.4				
Light Truck 3751-5750 lbs	23.3	0.0	100.0	0.0				
Med Truck 5751-8500 lbs	11.0	0.0	100.0	0.0				
Lite-Heavy Truck 8501-10,000 lbs	1.7	0.0	82.4	17.6				
Lite-Heavy Truck 10,001-14,000 lbs	0.5	0.0	60.0	40.0				
Med-Heavy Truck 14,001-33,000 lbs	1.0	0.0	20.0	80.0				
Heavy-Heavy Truck 33,001-60,000 lbs	0.6	0.0	0.0	100.0				
Other Bus	0.1	0.0	0.0	100.0				
Urban Bus	0.1	0.0	0.0	100.0				
Motorcycle	2.9	41.4	58.6	0.0				
School Bus	0.1	0.0	0.0	100.0				
Motor Home	0.9	0.0	88.9	11.1				

Travel Conditions

		Residential		Commercial			
	Home-Work	Home-Shop	Home-Other	Commute	Non-Work	Customer	
Urban Trip Length (miles)	12.7	7.0	9.5	13.3	7.4	8.9	
Rural Trip Length (miles)	17.6	12.1	14.9	15.4	9.6	12.6	
Trip speeds (mph)	30.0	30.0	30.0	30.0	30.0	30.0	
% of Trips - Residential	32.9	18.0	49.1				

Page: 4

4/27/2010 7:37:24 AM

Travel Conditions

	Residential			Commercial		
	Home-Work	Home-Shop	Home-Other	Commute	Non-Work	Customer
% of Trips - Commercial (by land use)						
Strip mall				2.0	1.0	97.0
Government (civic center)				10.0	5.0	85.0

Page: 1

4/27/2010 7:39:54 AM

Urbemis 2007 Version 9.2.4

Combined Annual Emissions Reports (Tons/Year)

File Name: G:\San Diego\10_Staff\Air Quality Staff\San Diego Civic Center\GHG Calcs\URBEMIS runs\Leased Space.urb924

Project Name: Civic Center - Leased Space

Project Location: South Coast AQMD

On-Road Vehicle Emissions Based on: Version: Emfac2007 V2.3 Nov 1 2006

Off-Road Vehicle Emissions Based on: OFFROAD2007

Summary Report:

AREA SOURCE EMISSION ESTIMATES

	ROG	<u>NOx</u>	<u>CO</u>	<u>SO2</u>	<u>PM10</u>	<u>PM2.5</u>	<u>CO2</u>	
TOTALS (tons/year, unmitigated)	0.30	0.30	0.80	0.00	0.00	0.00	345.74	
OPERATIONAL (VEHICLE) EMISSION ESTIMATES								
	ROG	<u>NOx</u>	<u>CO</u>	<u>SO2</u>	<u>PM10</u>	PM2.5	<u>CO2</u>	
TOTALS (tons/year, unmitigated)	2.27	2.61	23.73	0.05	7.91	1.54	4,627.45	
SUM OF AREA SOURCE AND OPERATIONAL EMISSION ESTIMATES								
	<u>ROG</u>	<u>NOx</u>	<u>CO</u>	<u>SO2</u>	<u>PM10</u>	PM2.5	<u>CO2</u>	
TOTALS (tons/year, unmitigated)	2.57	2.91	24.53	0.05	7.91	1.54	4,973.19	

Page: 2

4/27/2010 7:39:54 AM

Area Source Unmitigated Detail Report:

AREA SOURCE EMISSION ESTIMATES Annual Tons Per Year, Unmitigated

<u>Source</u>	ROG	<u>NOx</u>	<u>CO</u>	<u>SO2</u>	<u>PM10</u>	PM2.5	<u>CO2</u>
Natural Gas	0.02	0.29	0.24	0.00	0.00	0.00	344.71
Hearth	0.00	0.00	0.00	0.00	0.00	0.00	0.00
Landscape	0.04	0.01	0.56	0.00	0.00	0.00	1.03
Consumer Products	0.00						
Architectural Coatings	0.24						
TOTALS (tons/year, unmitigated)	0.30	0.30	0.80	0.00	0.00	0.00	345.74

Area Source Changes to Defaults

Operational Unmitigated Detail Report:

OPERATIONAL EMISSION ESTIMATES Annual Tons Per Year, Unmitigated

<u>Source</u>	ROG	NOX	CO	SO2	PM10	PM25	CO2
Strip mall	0.36	0.37	3.32	0.01	1.06	0.21	623.93
Office park	1.91	2.24	20.41	0.04	6.85	1.33	4,003.52
TOTALS (tons/year, unr	mitigated) 2.27	2.61	23.73	0.05	7.91	1.54	4,627.45

Operational Settings:

Includes correction for passby trips

Does not include double counting adjustment for internal trips

Analysis Year: 2020 Season: Annual

Page: 3 4/27/2010 7:39:54 AM

Motor Home

Emfac: Version: Emfac2007 V2.3 Nov 1 2006

Summar	v of	Land	Uses

Land Use Type	Acreage	Trip Rate	Unit Type	No. Units	Total Trips	Total VMT
Strip mall	, 13. 22.30	42.94	1000 sq ft	15.89	682.32	3,376.52
Office park		11.42	1000 sq ft	213.06	2,433.15	21,719.17
,			·		3,115.47	25,095.69
		Vehicle Fleet M	<u>lix</u>			
Vehicle Type	Percent	Туре	Non-Cataly	rst .	Catalyst	Diesel
Light Auto		50.6	C	.0	100.0	0.0
Light Truck < 3750 lbs		7.2	C	.0	98.6	1.4
Light Truck 3751-5750 lbs		23.3	C	.0	100.0	0.0
Med Truck 5751-8500 lbs		11.0	C	.0	100.0	0.0
Lite-Heavy Truck 8501-10,000 lbs		1.7	C	.0	82.4	17.6
Lite-Heavy Truck 10,001-14,000 lbs		0.5	C	.0	60.0	40.0
Med-Heavy Truck 14,001-33,000 lbs		1.0	C	.0	20.0	80.0
Heavy-Heavy Truck 33,001-60,000 lbs		0.6	C	0.0	0.0	100.0
Other Bus		0.1	C	0.0	0.0	100.0
Urban Bus		0.1	C	.0	0.0	100.0
Motorcycle		2.9	41	.4	58.6	0.0
School Bus		0.1	O	.0	0.0	100.0

0.9

0.0

88.9

11.1

Page: 4 4/27/2010 7:39:54 AM

Travel Conditions

	Residential			Commercial		
	Home-Work	Home-Shop	Home-Other	Commute	Non-Work	Customer
Urban Trip Length (miles)	12.7	7.0	9.5	13.3	7.4	8.9
Rural Trip Length (miles)	17.6	12.1	14.9	15.4	9.6	12.6
Trip speeds (mph)	30.0	30.0	30.0	30.0	30.0	30.0
% of Trips - Residential	32.9	18.0	49.1			
% of Trips - Commercial (by land use)						
Strip mall				2.0	1.0	97.0
Office park				48.0	24.0	28.0

Appendix B **Energy Emissions Worksheet**

	(Electricity Consumption a Units	Project	Existing (Baseline)	Leased Space
Floor Space	Square feet (office)	560,006	347,000	213,006
Floor Space	Square feet (retail)	15,888	0	15,888
Employees	Employees	2,420	660	1,760
1 3, 33	Electricity C			,
Electricity Demand (office)	Kwh/sf/year (1)	14.6	19.2	14.6
Electricity Demand (retail)	Kwh/sf/year (1)	12.9	12.9	12.9
Electricity Demand	Mwh/year	8,381	6.662	3,315
CO2 Emissions	lb/Mwh (2)	724.12	724.12	724.12
CO2 Emissions	metric tons/year	2752.8	2188.3	1088.8
NO2 Emissions	lb/Mwh (2)	0.0081	0.0081	0.0081
	metric tons			
NO2 Emissions	CO2 equivalent/year (3)	9.5	7.6	3.8
CH4 Emissions	Ib/Mwh (2)	0.0302	0.0302	0.0302
	metric tons			
CH4 Emissions	CO2 equivalent (3)	2.4	1.9	1.0
	metric tons			
Subtotal	CO2 equivalent/year	2,765	2,198	1,094
	Project 30% below T24	1,935		.,
	Natural Gas (
Natural Gas Demand (office)	Cubic feet/sf (1)	23	29	23
Natural Gas Demand (retail)	Cubic feet/sf (1)	27.7	27.7	27.7
Natural Gas Demand	Mmbtu/year	13,720	10,365	5,499
CO2 Emissions	kg/MMbtu (2)	53.06	53.06	53.06
CO2 Emissions	metric tons/year	728.0	550.0	291.8
NO2 Emissions	kg/MMbtu (2)	0.0001	0.0001	0.0001
	metric tons	0.000.	0.000.	0.000.
NO2 Emissions	CO2 equivalent/year (3)	0.4	0.0	0.0
CH4 Emissions	kg/MMbtu (2)	0.005	0.005	0.005
GITT Ethiodictic	metric tons	0.000	0.000	0.000
CH4 Emissions	CO2 equivalent/year (3)	1.5	0.0	0.0
GITT ETHIOGRAPIO	metric tons	1.0	0.0	0.0
Subtotal	CO2 equivalent/year	730	550	292
Cubiciai	Project 30% below T24	511	1 555	202
	Buildin			
	metric tons	g rotar	Т	
TOTAL	CO2 equivalent/year	3,495	2,748	1,385
	metric tons	0, 100	_,: :0	.,
TOTAL	CO2 equivalent/year/job	1.4	4.2	0.8
	metric tons		 	0.0
If Reduced by 30% from BAU	CO2 equivalent/year	2,446	1,923	970
	metric tons	_,	.,,,,,	<u> </u>
f Reduced by 30% from BAU	CO2 equivalent/year/job	1.0	2.9	0.6
	Mass Threshold (metric tons			0.0
CAPCOA	CO2e)	900.0	900.0	900.0
0,11 00,1	Service Population	000.0	000.0	000.0
	Threshold (metric tons			

CAPCOA CO2e/SP) 4.6 4.6 4.6

(1) From U.S. Department of Energy, 2003 Commercial Buildings Energy Consumption Survey: Consumption and Expenditure Tables. December 2006. Electricity and natural gas consumption factor for office space. Likely overstates demand as building survey was of existing buildings and new building electricity and natural gas consumption likely to be less than existing average consumption.

⁽³⁾ CO2 equivalent calculated from Global Warming Potentials of 310 for NO2 and 21 for CH4 from California Climate Action Registry, General Climate Action Registry general Reporting Protocol: Repating Entity-Wide GreenhouseGas Emissions, Version 3.1. January 2009.

Conversion factors	
Lb to metric ton	0.000453592
cubic feet to MMbtu	0.00103

⁽²⁾ From California Climate Action Registry, General Climate Action Registry General Reporting Protocol: Repeating Entity-Wide GreenhouseGas Emissions, Version 3.1. January 2009.

Phase I Environmental Site Assessment





Assessor Parcel Number 533-433-28 (With the Exception of the Civic Theater Portion of the Parcel Adjacent to Third Avenue) 1222 1st Avenue and 202 C Street San Diego, California

Presented to:

CENTRE CITY DEVELOPMENT CORPORATION

401 B Street, Suite 400 San Diego, California 92101 (619) 235-2200

Presented by:

SCS ENGINEERS

8799 Balboa Avenue, Suite 290 San Diego, California 92123 (858) 571-5500

February 9, 2010 Project Number: 01206548.00

Offices Nationwide www.scsengineers.com

February 9, 2010

Project Number: 01206548.00

Mr. David Allsbrook, Vice President Centre City Development Corporation 401 B Street, Suite 400 San Diego, California 92101

Subject: Phase I Environmental Site Assessment (Assessment)

Site: Assessor Parcel Number (APN) 533-433-28 (with the Exception of the Civic

Theater Portion of the Parcel Adjacent to Third Avenue)

1222 1st Avenue and 202 C Street

San Diego, California

Dear Mr. Allsbrook:

SCS Engineers (SCS) is pleased to present this report (Report) of the Assessment of the above-described Site. This Report summarizes the results of the Assessment that was conducted in order to evaluate the Site's current environmental conditions. The work described in this Report was performed by SCS in general accordance with Exhibit 00 and the Centre City Development Corporation Agreement for Environmental Site Assessment Consulting Service with SCS Engineers (Contract) between SCS and Centre City Development Corporation (Client). The Exhibit and Contract were fully executed on January 8, 2010.

Because your full understanding of the Assessment is important to us, SCS recommends that you read the Report in its entirety. However, if time does not allow you a complete reading, summaries may be found in text boxes at the end of each section (pages 15, 16, 28, and 52 to 55), our conclusions and recommendations may be found on pages 55 to 58, and a summary of the conclusions and recommendations are also included in the Summary Table of Known and Suspected Recognized Environmental Conditions included after the figures. A glossary of terms commonly used in environmental assessment is also provided as an appendix to this Report.

SCS enjoyed working with you on this project. Providing economic environmental solutions to meet your needs is more than our goal—it is our mission and the measure of our success. If we may assist you in any way, now or in the future, please do not hesitate to call our office at (858) 571-5500.

Sincerely,

HILLILL

Harry K. Bishop, PE Project Professional SCS ENGINEERS Daniel E. Johnson Vice President

SCS ENGINEERS

Ryan T. Marcos, CAC Project Manager

SCS ENGINEERS

HKB

Enclosures

Table of Contents

Sec	tion	Page
1	Background	1
2	Standards Background	1
3	Objective	3
4	Scope of Services	3
	Site Reconnaissance	3
	General Information	
	Site Buildings	
	Site GroundsParioleum Products	
	Hazardous Wastes	
	Indications of Releases of Hazardous Materials/Wastes or Petroleum Products	
	On-Site Utilities	8
	Site Research	-
	DEH File Review	
	DEH File Reviews for Site ActivitiesUST Removal Case at Site	
	Fire Department Records Review	
	Building Department Records Review	
	Environmental Liens	13
	Interviews	14
	User Requirements	15
	Data Gaps in Connection With Current Site Land Use	15
	Topography, Soil, Geology, Hydrogeology and Water Quality Survey	16
	Topography	
	Soil Survey	
	Geology Hydrogeology	
	Water Quality Survey	
	Site Vicinity Reconnaissance and Off-Site Source Survey	
	Current Site Vicinity Conditions	
	Environmental FirstSearch™ Site Assessment Report	
	Known, Reported, or Suspected Releases within the Site Vicinity	
	Permitted Hazardous Materials/Waste Facilities within the Site Vicinity Additional SCS Research	
	Additional SCS Research	
	Adjacent USTs	
	Open LUST Case	27
	California Division of Oil and Gas	28
	Data Gaps in Connection With Off-Site Sources	28
	Historical Land Use Review	
	Historical Site Land Use	
	Historical Aerial Photographs	29

Historical City Directory Review Historical Site Vicinity Land Use Data Gaps in Connection With the Historical Site Land Use Conclusions and Recommendations	
Historical Site Vicinity Land Use Data Gaps in Connection With the Historical Site Land Use 5 Conclusions and Recommendations	
5 Conclusions and Recommendations	
6 Report Usage and Future Site Conditions	52
·	55
7 Libelih and Chatamana	58
/ Likelinood Statements	59
8 Special Contractual Conditions Between User and Environmental Professional	59
9 Endnotes	40

List of Figures

Figure 1. 4-Way Site Location Map Figure 2. Site and Site Vicinity Plan Figure 3. Photographic Plates

List of Tables

Table 1. Summary Table of Known or Suspected Recognized Environmental Conditions

Appendices

1 BACKGROUND

SCS understands that the Site consists of approximately 8.18 acres land (less the Civic Theater portion) with a reported APN of 533-433-28 and reported addresses of 1222 1st Avenue and 202 C Street, San Diego, California. SCS understands that this Assessment is being requested in connection with the possible redevelopment of the Site, including offices, residential uses and retail. The building or excavation plans were not reviewed as part of our Assessment.

Please note that based on the convention promulgated in the city directories, addresses in this Report located west of 1st Avenue will be listed as West (e.g., West A Street). Addresses located east of 1st Avenue will be listed without a direction designation (e.g. A Street).

The Site reportedly consists of three city blocks and a portion of a forth city block as follows:

Block	Description
A	Bounded to west and east by Front and 1st Avenue (historically Streets) and to the north and
Α	south by West A and West B Street
	Bounded to west and east by 1st and 2nd Avenue (historically Streets) and to the north and
В	south by A and B Street. Please note that B Street between 1st and 3rd Avenue and 2nd
	Avenue between A and C Street were closed as a part of the current Site development.
	Bounded to west and east by 1st and 2nd Avenue (historically Streets) and to the north and
С	south by B and C Street. As noted above, B Street between 1st and 3rd Avenue and 2nd
	Avenue between A and C Street were closed as a part of the current Site development.
D	A portion of the block historically bounded to west and east by 2 nd and 3 rd Avenue
	(historically Streets) and to the north and south by the San Diego Civic Theater and C Street

The Site is reportedly developed with four building as follows:

Building/ Block	Description
Α	City Operations Building (offices and fire station) (1222 1st Avenue)
В	Parking garage
С	Plaza Hall (Golden Hall)
D	City Administration Building (offices) (202 C Street)

Please see the Historical City Directories Review section for a listing of interpreted current and historical Site addresses.

A review of an Environmental FirstSearch Report indicated that a number of facilities store or use hazardous materials, generate hazardous wastes, or have leaking underground storage tanks in the Site vicinity. Please note that relevant facilities were investigated as part of this Assessment.

2 STANDARDS BACKGROUND

This Assessment was conducted in general accordance with the following:

- Environmental Protection Agency (EPA), 40 CFR Part 312, Standards and Practices for All Appropriate Inquiries; Final Rule (AAI).
- American Society for Testing and Materials (ASTM) Standard Practice for Phase I Environmental Site Assessment Process E1527-05.
- The scope, conditions, and limitations of our Contract.

The Client understands that the above-referenced EPA and ASTM standards were not developed to identify all environmental risk to property. The standards were developed to allow a user (Client) to qualify for the innocent purchaser defense, bona fide prospective purchaser defense, and contiguous property owner defense to the Comprehensive Environmental Response, Compensation, and Liability Act of 1980 (CERCLA, a.k.a Superfund) liability. This Assessment is intended to constitute an appropriate inquiry into the previous ownership and uses of the property consistent with good commercial or customary practice, as part of the due diligence process required by CERCLA, the Superfund Amendments and Reauthorization Act of 1986 (SARA), and the Small Business Liability Relief and Brownfields Revitalization Act of 2002 (Acts).

Please note that this Assessment may initially qualify the Client for a CERCLA defense; however, after purchase, there may be "continuing obligations" that must be implemented in order to preserve this defense through the term of property ownership. There may be additional requirements under state law that also apply. The Client should contact qualified legal counsel regarding matters of liability, interpretation of the Acts, and potential continuing obligations. While it is outside the scope of this Assessment, SCS would be pleased to work with your legal counsel to develop and implement a strategy to preserve your CERCLA liability defenses through the term of your ownership.

This Assessment focused on potential sources of hazardous substances and petroleum products that could be considered a *recognized environmental condition*^{1,2} and liability due to their presence in significant concentrations (e.g., above acceptable limits set by the federal, state, or local government) or due to the potential for exposure and risk due to contaminant migration and complete exposure pathways (e.g., soil vapor inhalation or groundwater ingestion). Materials that contain substances that are not currently deemed hazardous by the United States Environmental Protection Agency (U.S. EPA) or the California EPA (Cal-EPA) were not considered as part of this Assessment.

Unless specifically included in SCS's scope of services, building materials such as asbestos, lead-based paint, lead in drinking water, urea formaldehyde, and pressure-treated lumber are not

Phase I Environmental Site Assessment 2

¹ Recognized environmental conditions, as defined by ASTM, include the presence or likely presence of hazardous substances or petroleum products on a property that indicate an existing release, a past release, or a material threat of release of any hazardous substances or petroleum products into structures on the property or into the ground, groundwater, or surface water on the property. However, the term is not intended to include *de minimis* conditions. A condition considered *de minimis* is not a recognized environmental condition.

² *De minimis condition*. An environmental condition that does not generally present a material risk of harm to the public health or the environment and that generally would not be subject to an enforcement action if brought to the attention of appropriate governmental agencies.

considered in this Report, nor are building issues such as fire safety, indoor air quality, mold, or similar matters. SCS did not evaluate the Site for compliance with land use, zoning, wetlands, or similar laws. This Assessment also excludes regulatory compliance, cultural and historic resources, industrial hygiene, health and safety, ecological resources, endangered species, and high-voltage power lines. This Report is not intended to be an environmental compliance audit.

Hazardous substances occurring naturally in plants, soils, and rocks (e.g., heavy metals, naturally occurring asbestos, or radon) are not typically considered in these investigations. Similarly, construction debris (e.g., discarded concrete, asphalt) is not considered, unless obvious indications suggest that hazardous substances are likely to be present in significant concentrations or likely to migrate.

An evaluation of business environmental risk associated with a parcel of commercial real estate may necessitate investigation beyond that included herein.

3 OBJECTIVE

The objective of the scope of services was to assess the likelihood³ that recognized environmental conditions are present at the Site as a result of the current or historical Site land use or from a known and reported off-Site source.

4 SCOPE OF SERVICES

The scope of services designed and conducted to meet the objective was as follows:

- Site Reconnaissance, Site Research, Interviews, and User Requirements
- Topography, Geology, Soils, Hydrogeology, and Water Quality Survey
- Site Vicinity Reconnaissance and Off-Site Source Survey
- Historical Site and Site Vicinity Land Use Review
- Identification of Data Gaps
- Data Evaluation, Figure Preparation, and Assessment Report Preparation

SITE RECONNAISSANCE

On November 17, 2009, SCS personnel conducted a Site reconnaissance to observe and document existing Site conditions. The general Site location is shown in Figure 1 and a Site and Site vicinity plan is shown in Figure 2. Selected color photographs of the Site are presented as Figures 3a through 3s.

_

³ Statements of "likelihood" are made in this Report, based on the professional judgment of SCS. A description of likelihood statements, as made in this Report, is included on page 59.

The Site buildings were observed and the Site grounds and Site perimeters were systematically traversed on foot during the Site reconnaissance. Ms. Mary Lou Houghton, City of San Diego Property Agent, arranged for the Site reconnaissance. Mr. Glen Simpson, City of San Diego Building Maintenance Supervisor; Mr. Erick Erickson, Assistant Facility Service Manager; and Mr. Brad Morrison, Assistant Engineering Manager, accompanied SCS personnel, provided access to the observed features, and answered questions posed by SCS personnel. Access to the Golden Hall stage (Building C) and parking structure (Building B) elevator rooms (Building C) was not available during the Site reconnaissance.

General Information

The following table summarizes general information in connection with the Site:

Assessor's Parcel Number (APN)	533-433-28
Reported Address	1222 1 st Avenue and 202 C Street, San Diego, California
Reported Area	8.18 acres land (less the Civic Theater portion)
Site Land Use	City of San Diego city hall, city operations, fire station, public meeting hall, and parking
Occupant	City of San Diego
Figure Reference	Figures 3a-1, 3a-2, 3b-1, 3b-2, and 3c-1

Site Buildings

The following table summarizes information in connection with the Site buildings:

Number of Buildings	Four
Interpreted Construction Date	Building A - 1964 Building B - 1964 Building C - 1964 Building D - 1964
Number of Stories	Building A — Five Building B - Twelve parking levels Building C - Two Building D — Thirteen
Construction Type	Building A - Steel-frame, concrete and glass walls, concrete foundation Building B - Steel-frame, concrete walls, concrete foundation Building C - Steel-frame, concrete and glass walls, concrete foundation Building D - Steel-frame, concrete and glass walls, concrete foundation
Figure Reference	Figures 3a-1, 3a-2, 3b-1, 3b-2, 3c-1, and 3h-2

Block A

Block A was observed to be occupied by five-story office (Operations Building) building (Building A) containing various city departments (e.g., building, planning, and engineering)

(Figures 3c-2) and a fire station (Figure 3d-1). Building A was observed to be served by three cable-operated passenger elevators near the center of the building and a hydraulic freight elevator adjacent to the north perimeter of the building (Please see the Hydraulic Elevator section below for a discussion of this elevator). A diesel fuel dispenser was observed adjacent to the north wall of the fire station (Figure 3d-2). A 6,000-gallon diesel fuel underground storage tank (UST) was reportedly located beneath the sidewalk adjacent (west) to the fire station. A fill port for this UST was observed in the sidewalk (Figure 3e-1). A possible groundwater monitoring well was observed in the sidewalk adjacent (south) of the current UST fill port (Figure 3e-2). This well was reported not to be associated with a reported removal of former USTs (discussed in the Interview sections below).

An emergency response facility (Figure 3f-1) was observed to be located in the basement of Building A. Also located in the basement of Building A was an emergency diesel generator (Figure 3f-2). The source of fuel for the emergency generator was reported to be the fire department UST discussed above. A 373-gallon electrical transformer (Figure 3g-1) was also observed in the basement of Building A. The electrical transformer was reportedly installed when the Site building was constructed (circa 1964). A stormwater lift station was also observed in the Building A basement (Figure 3g-2). A blueprint machine was reportedly located in the building basement. The blueprint machine was reportedly removed approximately 10 years ago and the room is currently used for equipment (cabinets) storage. No obvious indication of releases (staining) was observed on the floor of the former blueprint equipment room.

Block B

Block B was observed to be occupied by a twelve-level parking garage (Building B) (Figure 3h-1). Four cable-operated elevators were observed in the southeast portion of the building. As noted above, access to the elevator room was not available at the time of the Site reconnaissance.

Block C

Block C was observed to be occupied by the two-story Plaza Hall (Golden Hall) building (Building C). This building was observed to include offices, an auditorium/stage (Figure 3i-1), storage rooms, and a printing shop (Figure 3i-2). As noted in the Interview section below, the printing shop reportedly began operation approximately 4 to 5 years ago. Storage rooms and heating/cooling equipment were observed in the basement of Building C (Figure 3j-1). Four hydraulic elevators were observed in Building C (Figure 31-2) (please see the Hydraulic Elevator section below for a discussion of these elevators). Heating and cooling equipment was observed to be located on the roof and in the basement of Building C (Figures 3i-2 and 3j-1).

Block D

Block D was observed to be occupied by the San Diego City Administration Building (City Hall) (Building D). The building was observed to be occupied by city offices, including the Mayor's office and the City Council Chambers (Figure 3k-1). The building was observed to be served by four cable-operated elevators. A typical view of the elevator room is shown in Figure 3k-1.

Print Shop

As noted above, a print shop was observed in Building C. Based on the length of time the shop has operated (4 to 5 years), the type of cleaning solvents used (hydrocarbon), and the absence of any obvious releases, there is a low likelihood that a recognized environmental condition exists at the Site.

Hydraulically Operated Elevators

Hydraulically-operated elevators were observed at various locations (Buildings A and C). The elevators were reportedly serviced by Elevator Service Company under the direction of the Plant Engineer (Mr. Manny Mojica). The elevator rooms were inspected and observed to be occupied only by elevator equipment (Figure 3j-2). No obvious indications of releases of elevator fluid (hydraulic oil containing polychlorinated biphenyls [PCBs]) (e.g. staining or free oil) were observed in the elevator rooms. A record of elevator operations is reportedly kept by Mr. Mojica. Mr. Mojica reported that hydraulic oil had never been added to the elevator systems and no indications of a release had ever been noted. Access to elevator shaft/pit was not available at the time of our Site reconnaissance. Therefore, SCS could not access the potential for releases or the condition of the concrete at the bottom of the shaft/pits. However, as noted above, based on an interview with the Plant Engineer, there is no obvious evidence of releases of hydraulic fluid and the concrete at the base of the shaft/pits are in good condition.

Site Grounds

Block A

The north portion of the Block A was observed to be paved with asphalt and used for parking. The entire block was observed to be surrounded by concrete sidewalks.

Block B

The north perimeter of Block B was observed to contain a landscape area between the sidewalk and A Street. Concrete sidewalks were observed on the west perimeter of Block B and a paved pedestrian walkway was observed on the east perimeter of Block B. Block B was observed to be connected to the third floor of Block A by a pedestrian walkway which spans 1st Avenue.

Block C

The east perimeter of Block C was observed to be occupied by a paved pedestrian walkway and plaza. The south and west perimeters of Block C were observed to be occupied by concrete paved sidewalks.

Block D

The north perimeter of Block D was observed to be occupied by a paved pedestrian walkway and plaza. The east perimeter of Block D was observed to be occupied by the Civic Theater. The

south perimeter of Block D was observed to be occupied by concrete paved sidewalk and a San Diego Trolley station. The west perimeter of Block D was observed to be occupied by Block C

Hazardous Materials/Petroleum Products

Hazardous materials and petroleum products observed to be used or stored at the Site included the following:

Hazardous Materials/Petroleum Products	Storage Location	Approximate Amount
Janitorial supplies (disinfectants and detergent cleaners)	Janitorial closets in Buildings A, C, and D (Figure 3m-1)	Small retail quantities (SRQs) ⁴
Gasoline	Building A (fire station) (Figure m-2)	Five 5-gallon containers
Spray paint cans, lubricating oil, cleaners (WD-40)	Building A (fire station)/Building C (printing shop)	SRQs
Acetone	Building C (printing shop)	Four 2-gallon containers
Inks	Building C (printing shop) (Figure 3n-2)	Forty one-pint containers
Naphthalene	Building C (printing shop) (Figure 3n-1)	Five 5-gallon containers
Lubrication oil	Building C basement	Nine 5-gallon containers
Poly(maleicacid) (water treatment)	Building C basement (Figure 3o-1)	50 gallons
Amines (water treatment)	Building C basement (Figure 3o-1)	25 gallons
Polysulfite (water treatment)	Building C basement (Figure 3o-1)	25 gallons
Microbiocide (water treatment)	Building C basement (Figure 3o-1)	Four 5-gallon containers
Hydraulic fluid	Elevator rooms in Building A and C	20 to 30 gallons per elevator
Diesel fuel	UST adjacent to Building A	6,000 gallons

Hazardous Wastes

Hazardous wastes observed to be generated at the Site included the following:

Hazardous	s Materials/Petroleum Products	Storage Location	Approximate Amount
Infectious wo	iste	Building A (fire station)	20 pounds

⁴ Quantities of hazardous materials in containers of 5 gallons or less, and less than 50 gallons in aggregate.

Indications of Releases of Hazardous Materials/Wastes or Petroleum Products

The following table summarizes the various indications of releases of hazardous materials/wastes or petroleum products that were noted during the Site reconnaissance and the likelihood⁵ that these interpreted releases may have impacted the subsurface at the Site, and whether or not the release is considered to be a recognized environmental condition or a *de minimis*⁶ condition as defined by ASTM.

Location	Material/Waste	Indications of Release	Likelihood of Significant Subsurface Impact	REC or de minimis
Building A and B parking	Lubricating oil	Staining to asphalt and concrete pavement	Low	de minimis

The minor surficial staining (interpreted to be from automotive lubricants) to paved surfaces of the Site is considered likely to be *de minimis* as defined by ASTM.

On-Site Utilities

Gas and Electricity	Reported to be San Diego Gas and Electric	
High-Power Transmission Lines None observed at or adjacent to the Site		
Storm Drains	Parking areas (Blocks A, B, and C)	
Source of Heating and Cooling	Reported to be San Diego Gas and Electric	
Potable Water Source	Reported to be supplied by the City of San Diego Metropolitan	
	Water District	
Wastewater Conveyance	Reported to be operated by the City of San Diego Metropolitan	
	Wastewater Department	

Two San Diego Gas and Electric (SDG&E) electrical transformers were observed to be located in the basement of Building A. SDG&E has been contacted regarding the possibility of polychlorinated biphenyls (PCBs) being present in transformers purchased by them. SDG&E reported that it has never specified PCBs in its transformers. A copy of a letter from SDG&E explaining this and its PCB testing policy is included in the Appendix. No obvious indications of leaks such as stained concrete were noted near the transformers. As noted in the Interview section below, the Site contact (Mr. Simpson) stated that he has contacted SDG&E in connection with the possible presence of PCBs in the transformer fluid and that SDG&E had never analyzed the transformer fluid for PCBs.

⁵ The likelihood that a release of hazardous material/waste or petroleum product has impacted the subsurface is based on one or more of the following: SCS experience with similar releases; the chemical properties of the substance released; the amount and/or frequency of the release; and, the presence or absence of potential pathways to the subsurface.

⁶ Releases that have impacted the subsurface may still be considered a *de minimis* condition if they do not present a material risk of harm to the public health or the environment and that generally would not be subject to an enforcement action if brought to the attention of appropriate governmental agencies.

With the possible exception of the inground stormwater lift sump and a diesel UST (discussed above) no obvious indications of wells, cisterns, pits, sumps, dry wells, or bulk storage tanks were observed at the Site.

SITE RESEARCH

DEH File Review

The DEH was contactedⁱⁱ and the file for the Site was reviewed. Information from the DEH file and from SCS's in-house HE-17 database is summarized below and copies are included in the Appendix.

DEH File Reviews for Site Activities

The following tables summarize Compliance Inspection Reports (CIR) dates, hazardous materials and petroleum products reported to be used and stored at the Site, hazardous wastes reported to be generated at the Site, and violations of the hazardous waste control law.

DEH File No. 121379 - San Diego City Fire Station (1222 1st Avenue)

Compliance Inspection Reports (CIRs)

Date	Violations
1989	Recording keeping, waste container not properly labeled
1990	Recording keeping, waste container not properly labeled and not kept closed, diesel fuel in UST fill port, disposal or of hazardous waste to an unauthorized point
1992	UST integrity test results not provided
1993	Record keeping
1994	Record keeping, UST leak detector does not meet performance standards, annual integrity test not conducted, inventory reconciliation not properly implemented
1995	UST pump dispenser meter not calibrated annually as required, inventory reconciliation not performed, UST release detection method does not meet performance standards
1996	UST monitoring/maintenance/calibration records not maintained, UST release detection method does not meet performance standards, inventory reconciliation not properly implemented, facility did not properly report/investigate unauthorized release
1997	Tank owner failed to conduct annual integrity test as required, owner has not tested the pressurized product line leak detection device as required, facility has not complied with proper closure requirements for abandoned UST, hazardous waste containers not properly labeled
2001	Monitoring procedures for UST has not been prepared and implemented, response plan for release into secondary containment not available, facility did not properly report/investigate unauthorized release
2002	UST interstitial space monitoring system not functional, spill container/overfill prevention system not properly installed/maintained, waste disposal receipts file not maintained
2005	Diesel fuel and debris in UST spill container, diesel fuel and water in UST spill sump, diesel dispenser meter leaking into dispenser

Date	Violations	
2006	UST operating permit not available, facility did not properly report/investigate unauthorized releases, diesel leaking into under dispenser containment (UDC), UST piping severely corroded	
2007	Diesel released into fill sump, fill sump sensor not properly placed	
2008	Spill container not in good condition or liquid free, spill containment testing not yet performed	

Based on the review of the HE-17 database for the Site, the following hazardous materials or petroleum products were reported to have been historically stored and/or used at the Site.

Hazardous Materials	Maximum Quantity	Annual Quantity
Diesel	6,000	Not listed
Compressed Gas	600 cubic feet	1,200 cubic feet

Based on the review of the HE-17 database for the Site, the following hazardous wastes were reported to have been historically generated at the Site.

Hazardous Waste	Maximum Quantity	Annual Quantity
Infectious waste	20 pounds	240 pounds
Waste oil	55 gallons	220 gallons

Based on readily available information, SCS is unable to assess the significance of the unauthorized disposal violation noted in the 1990 CIR. The 2006 and 2007 CIRs reported diesel fuel leaking into a containment and fill sump.

Based on the reported releases in connection with the UST system at the Site, there is a potential that a recognized environmental condition may exists at the Site. In addition, SCS understands that the Site may be redeveloped. If this UST is removed in connection with redevelopment, there is a potential that diesel-bearing soil may be encountered during redevelopment Based on the lack of data and SCS's experience, we recommend that the Client determine if the UST has had releases. In addition, based on their interpreted location (adjacent to Building A), SCS recommends the collection of soil samples (to determine if a release has occurred) and soil vapor samples (to determine the potential for health risk due to possible vapor intrusion into Building A).

UST Removal Case at Site

DEH File Number: 121379 San Diego Fire Station Number 1 - 1222 1st Street

A 3,000-gallon gasoline and a 3,000-gallon diesel UST were reportedly removed from the Site in April 1999. A third 16,000-gallon diesel UST at the Site was reportedly closed in-place at the same time. Soil samples were reportedly collected from the 3,000-gallon UST excavations and from the north and south ends of the 16,000-gallon UST. Total petroleum hydrocarbon (diesel range) concentrations in all the collected soil samples were reported to be not detected above the

laboratory detection limit (ND). A 6,000-gallon diesel UST was reported to have been subsequently installed at the Site.

Based on the available data, including the absence of constituents of concern (CoCs) in soil samples collected from the UST excavations and SCS's experience, there is a low likelihood that a recognized environment condition exists at the Site as a result of the known and reported removed or closed-in-place USTs at the Site.

Fire Department Records Review

The City of San Diego Fire Department (SDFD) was contacted regarding hazardous materials/waste or UST records for the current and historical Site addresses. As of the date of this report, the SDFD reportedly has found files for two addresses (1207 Front Street and 139 A Street). However, copies of the files have not been provided.

Building Department Records Review

The City of San Diego Building Department (SDBD) records were reviewed for the current and historical Site addresses and are summarized in the table below. ^{iv} Copies of the SDBD records for the Site are included in the Appendix. Facilities interpreted to use or store hazardous materials or petroleum products and/or generate hazardous wastes are indicated in bold print.

Address	Permit Number	Date Approved	Permit Type	Owner/Applicant
			Block A	
120 W B Street	04613	1955	Neon sign	National Auto Glass
140 W B Street	10070	1955	Electrical service	Tufford Motor Co.
140 W B Street	00242	1955	Electrical service	Tufford Motor Co
140 W B Street	00242	1958	Electrical service	Tufford Motor Co
140 W B Street	24411	1958	Electrical service	Tufford Motor Co
140 W B Street	26171	1958	Electrical service	Tufford Motor Co
140 W B Street	45949	1958	Electrical service	Tufford Motor Co
140 W B Street	10667	1959	Electrical service	Midas Muffler
140 W B Street	11291	1959	Electrical service	Midas Muffler
140 W B Street	45949	1961	Electrical service	Wilson Bail Bond
1271 Front Street	0975	1956	Electrical service	Marvin Brown
1207 Front Street	11304	1959	Electrical service	Midas Muffler
1202 1st Avenue	53893	1955	Electrical Service	Ryon
1202 1st Avenue	014087	1959	Electrical Service	Ondo
1242 1st Avenue	6655	1955	Plumbing Service	Zwiener Electrical Co.
1242 1 st Avenue	66990	1957	Electrical Service	Zwiener Electrical Co.

Address	Permit Number	Date Approved	Permit Type	Owner/Applicant
1242 1st Avenue	70334	1964	Electrical Service	City of San Diego
1264 1st Avenue	25544	1956	Electrical Service	Log Hut
			Block B	
124 B Street	51785	1955	Electrical service	El Serape
132 B Street	91292	1957	Refrigeration service	B&B Café
132 B Street	123592	1958	Refrigeration service	B&B Café
134 B Street	46609	1955	Electrical service	Jack's Place
134 B Street	62041	1955	Electrical service	Jack's Place
134 B Street	97928	1957	Electrical service	Jack's Place
136 B Street	45307	1955	Electrical service	Jack's Place
140 B Street	45307	1955	Electrical service	Jack's Place
140 B Street	11106	1959	Electrical service	Philpot
1244 2 nd Avenue	23507	1954	Electrical service	Brown (deli)
1243 1 st Avenue	31410	1960	Refrigeration service	Brown's Deli
1245 1st Avenue	49654	1955	Electrical service	Evan Jones
1265 1st Avenue	07764	1965	Electrical service	City Center Parking
			Block C	
1125 1st Avenue	26623	None	Electrical service	Nelson-Thomas
1125 1st Avenue	72725	1957	Electrical service	Nelson-Thomas
1165 1st Avenue	13982	1955	Electrical service	Trevelin Oldsmobile
1165 1st Avenue	79030	1957	Electrical service	Sunset Motors Import
1165 1st Avenue	87645	1957	Electrical service	Brown
1165 1st Avenue	97352	1957	Electrical service	Sunset Motors Import
1165 1st Avenue	104186	1957	Electrical service	Sunset Motors Import
1165 1st Avenue	02149	1958	Electrical service	Sunset Motors Import
1165 1st Avenue	08858	1958	Electrical service	Sunset Motors Import
1165 1st Avenue	26415	1960	Electrical service	Sunset Motors Import
208 C Street	21461	1954	Electrical service	Parron Hall Company
208 C Street	22154	1954	Electrical service	Parron Hall Company
208 C Street	99224	19 <i>57</i>	Electrical service	Parron Hall Company
150 C Street	78939	1964	Electrical service	SD Community Concourse
202 C Street	24141	1966	Electrical service	SD Community Concourse
202 C Street	47930	1966	Electrical service	SD Community Concourse

Address	Permit Number	Date Approved	Permit Type	Owner/Applicant
202 C Street	44053	1966	Electrical service	SD Community Concourse
202 C Street	44055	1966	Electrical service	SD Community Concourse
202 C Street	44057	1966	Electrical service	SD Community Concourse
202 C Street	18361	1970	Electrical service	SD Community Concourse
202 C Street	97447	1970	Electrical service	SD Community Concourse
202 C Street	74363	1973	Electrical service	SD Community Concourse
202 C Street	85925	1974	Electrical service	SD Community Concourse
202 C Street	85926	1974	Electrical service	SD Community Concourse
202 C Street	97447	1974	Electrical service	SD Community Concourse
202 C Street	51885	1975	Electrical service	SD Community Concourse
202 C Street	57190	1975	Electrical service	SD Community Concourse
202 C Street	57953	1975	Electrical service	SD Community Concourse
202 C Street	70681	1976	Electrical service	SD Community Concourse
202 C Street	81419	1976	Electrical service	SD Community Concourse
202 C Street	11274	1976	Electrical service	SD Community Concourse
202 C Street	15280	1976	Electrical service	SD Community Concourse
202 C Street	15281	1976	Electrical service	SD Community Concourse
202 C Street	47840	1977	Electrical service	SD Community Concourse
202 C Street	61889	1979	Electrical service	SD Community Concourse
202 C Street	32044	1985	Electrical service	SD Community Concourse
Block D				
202 C Street	12394	1974	Plumbing service	City of San Diego
202 C Street	5943-87	1987	Electrical service	City of San Diego
202 C Street	1163-90	1990	Electrical service	City of San Diego
202 C Street	5622-90	1990	Electrical service	City of San Diego

The historical facilities listed above, which were interpreted to use or store hazardous materials or petroleum products and/or generate hazardous wastes, are discussed in the Historical Site Land Use section below.

Environmental Liens

An Environmental Lien Search was requested from Nationwide Environmental Title Research (NETR). NETR reported that no environmental liens and no other activity and use limitations (AULs) were found for the Site. A copy of the NETR report is included in the Appendix.

INTERVIEWS

The above-referenced EPA and ASTM standards require that attempts be made to conduct interviews with past and present owners and occupants of the Site to obtain information indicating recognized environmental conditions in connection with the Site. As part of this Assessment, the following contacts were either interviewed or attempts were made to conduct interviews.

Contact	Affiliation to Site	Description
Ms. Mary Lou Houghton	City of San Diego Property Agent	Discussed below
Mr. Glen Simpson	City of San Diego Building Maintenance Supervisor	Discussed below
Mr. Erick Erickson	Assistant Facility Service Manager	Discussed below
Mr. Brad Morrison	Assistant Engineering Manager	Discussed below
Mr. Manny Mojica	Plant Engineer	Discussed below
Mr. Craig Fergusson	City of San Diego	Discussed below

Ms. Houghton stated that the City of San Diego redeveloped the Site in circa 1964 and that its use had not changed since its redevelopment.

Mr. Simpson stated that with the possible exception of diesel fuel for fire engine and emergency generator use (stored in an underground storage tank [UST]), cooling tower treatment chemicals, janitorial cleaners, and printing inks and cleaners, hazardous materials or petroleum products were not used or stored at the Site. Mr. Simpson stated that the printing shop located in Building C was installed approximately 4 to 5 year ago. Mr. Simpson stated that he had contacted SDG&E in connection with the possible presence of PCBs in the transformer fluid and that SDG&E reported that it had never analyzed the transformer fluid for PCBs

Mr. Erickson stated that cooling towers associated with the Site's heating, air conditioning and ventilation (HVAC) system were installed in circa 1964 and, with the exception of a currently unused boiler, have not changed since their installation.

Mr. Morrison stated that all cooling tower treatment chemicals are stored in a secure area of the Building C basement.

Mr. Mojica stated that all hydraulic elevators are service regularly and that addition of hydraulic fluid has not been required since their installation and that he was not aware of any hydraulic fluid release.

Mr. Fergusson was asked about the interpreted monitoring well located south of the current diesel UST. Mr. Fergusson stated that no monitoring wells were installed in connection with the current UST, reported removal of two USTs, and closure in place of another UST at the Site.

Information concerning previous Site owners and tenants was not provided by the Client. However SCS has compiled a list of historical Site tenants which are discussed in the Historical Site Land Use section below. Also, as noted in the Environmental Lien Section above, no environmental liens and no other activity and use limitations (AULs) were found for the Site. Based on the time from the Site redeveloped (early to mid 1960s), interviews with historical owners or tenants was not judged practicable and the information was not reasonably ascertainable.

USER REQUIREMENTS

In order to qualify for one of the landowner liability protections offered by the Small Business Liability Relief and Brownfields Revitalization Act of 2001 (discussed in the Background section above), 40 CFR Part 312 requires that the user (Client) provide the following information to the environmental professional. The following table summarizes the responses by the Client.

Question	Response
Have environmental cleanup liens been filed or recorded against the Site?	No
Are activity or land use limitations in place at the Site or have they been filed or recorded in the registry?	No
Does the user have specialized knowledge or experience in connection with the Site?	No
Does the purchase price being paid for the Site reasonably reflect the fair market value of the Site? (please note that the Site is reportedly being redeveloped, not sold)	N/A
Is the Client aware of commonly known or reasonably ascertainable information about the Site, which would indicate releases or threatened releases?	No
Are there obvious indications that point to the presence of contamination at the Site?	No

DATA GAPS IN CONNECTION WITH CURRENT SITE LAND USE

Based on observations and research, and with the possible exceptions below, there are no obvious indications of data gaps in connection with the current Site land use.

• The current Site owner is the City of San Diego. The names and contacts of previous Site owners/tenants were not provided and are not readily available. However SCS has compiled a list of historical Site tenants which are discussed in the Historical Site Land Use section below. Also, as noted in the Environmental Lien Section above, no environmental liens and no other activity and use limitations (AULs) were found for the Site.

Findings and Opinions—Current Site Land Use

Based on observations and research and with the possible exception below, there is a low likelihood that a recognized environmental condition exists at the Site as a result of the current Site land use.

Findings and Opinions—Current Site Land Use

As noted in the DEH File Review section above, a diesel fuel releases (e.g., disposal violation) from the UST adjacent to Building A (1222 1st Avenue) was reported. Based on the reported release in connection with the UST system, there is a potential that a recognized environmental condition may exists at the Site. In addition, SCS understands that the Site may be redeveloped. If this UST is removed in connection with redevelopment, there is a potential that diesel-bearing soil may be encountered during redevelopment. SCS recommends the collection of soil samples (to determine if a release has occurred). In addition, based on their interpreted location (adjacent to Building A), SCS recommends the collection of soil samples (to determine if a release has occurred) and soil vapor samples (to determine the potential for health risk due to possible vapor intrusion into Building A).

TOPOGRAPHY, SOIL, GEOLOGY, HYDROGEOLOGY AND WATER QUALITY SURVEY

Topography

A topographic map for the Site vicinity was reviewed and is summarized in the following table:

Reported Elevation	50 feet above mean sea level
Reported Slope Direction	Down to the southwest
Source	United States Geological Survey 7.5 Minute Topographic Map, Point Loma
	Quadrangle, California - San Diego County, 1977, photorevised 1982

Soil Survey

A soil survey for the Site vicinity was reviewed and is summarized in the following table:

Reported Soil Type	Fill soil	
Reported Description	Fill soil reportedly consisted of brown fine sand with trace of fine gravel	
	and silt.	
Source	Gradient Engineers, Inc. Phase II Environmental Site Assessment, Department of General Services, Union and A Street Service Station, 1251 Union Street, San Diego, California, dated February 2005) (discussed in the Additional SCS Research section below)	

Geology

A geological map for the Site vicinity was reviewed and is summarized in the following table:

Reported Formation	Quaternary Bay Point Formation
Reported Description	The Bay Point Formation is described as being marine and non-marine,
	poorly consolidated fine- and medium-grained, pale brown, fossiliferous
	sandstone. The Bay Point Formation overlies the San Diego Formation, which
	is described as being yellowish-brown, fine- to medium-grained, poorly
	indurated sandstone. Cobble conglomerate, thin beds of bentonite, marl,
	and brown mudstone further characterize the formation.

Source	Geologic Map of Landslide Hazards in the Point Loma Quadrangle, San
	Diego County, California, by Siang S. Tan, 1992, Landslide Hazard
	Identification Map Number 28, Plate 28B, California Division of Mines and
	Geology

Hydrogeology

Data regarding groundwater depth and flow direction for the Site were not readily available. Based on a review of the DEH files for adjacent facilities (discussed in the Additional SCS Research section below), the reported depth to groundwater in the site vicinity is 47 to 49 feet below grade and the groundwater flow direction is reported to be southwest.

Please note that many variables influence groundwater depth and flow direction, and the actual depth and flow direction at the Site may be different than presented in this section.

Water Quality Survey

The following table summarizes the reported water quality in the Site vicinity:

Reported Hydrologic Subarea	Lindberg (908.21)	
Reported Hydrologic Area	San Diego Mesa (908.20)	
Reported Hydrologic Unit	Pueblo San Diego (908.00)	
Reported Beneficial Use	No beneficial use and exempt from municipal use	
Source	RWQCB's "Comprehensive Water Quality Plan" (Plan) originally	
	adopted in 1974, Amendments to the Plan, adopted in May 1998 by	
	the RWQCB	

SITE VICINITY RECONNAISSANCE AND OFF-SITE SOURCE SURVEY

Current Site Vicinity Conditions

The following table summarizes land use and observations in the immediate Site vicinity. vi For the purpose of this Report, the immediate Site vicinity includes those properties judged to be adjacent⁷ to the Site.

Adjacent is defined by ASTM E1527-05 as any real property the border of which is contiguous or partially contiguous with that of the Site or would be contiguous or partially contiguous with that of the Site but for a street, road, or other public thoroughfare separating them.

Direction	Land Use	Comments	
North (Blocks A and B)	110 West A Street (Office Building) (commercial and financial offices) (Figure 3-o2) 101 Ash Street (Sempra Energy) (corporate offices) (Figure 3p-1)	No obvious indications of the use, storage, or generation of hazardous materials/wastes or petroleum products were observed; however, hazardous materials/wastes are judged likely to be present as discussed in the permits section below.	the use, storage, or generation of hazardous materials/wastes or
East (Blocks B, C, and D	201 A Street (Cortez Academy) (3q-1) 1200 2 nd Avenue (Office Building) (commercial, government, and financial offices) (Figure 3q-2) Civic Theater (Figure 3p-2)		
South (Blocks A, C, and D)	1173 Front Street (San Diego County Sheriff) (Figure 3r-1) 1055 1st Street (Bristol Court Hotel) (Figure 3r-2) 1010 2nd Avenue (Executive Complex) (parking) 1055 2nd Avenue (Westgate Hotel) San Diego Trolley Station (Figure 3s-1)		
Southwest (Block C)	100 West Broadway (Greyhound Bus Station)		
West (Blocks A and C)	Parking lot (County of San Diego Automotive Service Center/Department of General Services) (Figure 3s-2) Parking lot (San Diego County Court House) 110 West C Street (Chamber Building) (Figure 3r-1)		

Environmental FirstSearch™ Site Assessment Report

A Site Assessment Report^{vii} was prepared by the FirstSearch Technologies Corporation (FirstSearch) for the Site. Local, state, and federal regulatory databases were reviewed for the Site and for those facilities within up to 1 mile of the Site perimeter. The FirstSearch report was reported to have been prepared in general accordance with the ASTM standard for the regulatory database review for Phase I Environmental Site Assessments. The locations of the referenced facilities relative to the Site are shown on FirstSearch's "Map of Sites within One Mile," which is included in its report. A description of the various databases, as well as the date each database was most recently updated, is included in the FirstSearch report. The FirstSearch report is attached as an appendix to this Report.

Based on a review of the FirstSearch Report, the following table summarizes the facilities within the selected search circumferences, and whether the Site or a facility that was interpreted to be adjacent to the Site was listed on each database.

Federal or State Government Database	Search Radius	Number of Reported Facilities	On Site	Adjacent to the Site
National Priorities List (NPL)	1.00 mile	0	No	No
Comprehensive Environmental Response Compensation and Liability System (CERCLIS)	0.50 mile	0	No	No
No Further Remedial Action Planned (NFRAP)	0.50 mile	5	No	No
Resource Conservation and Recovery Act-Corrective	1.00 mile	1	No	No

Federal or State Government Database	Search Radius	Number of Reported Facilities	On Site	Adjacent to the Site
Action (RCRA COR ACT)				
RCRA Treatment and Disposal Facilities (RCRA TSD)	0.50 mile	0	No	No
RCRA Generators (RCRA GEN)	0.12 mile	12	No	Yes
RCRA no longer listed facilities (RCRA NLR)	0.12 mile	2	No	No
Federal Engineering and Institutional Controls (IC/EC)	0.25 mile	0	No	No
Emergency Response Notification System (ERNS)	0.12 mile	7	No	No
Tribal Lands	1.00 mile	0	No	No
State/Tribal Sites	1.00 mile	8	No	No
Spills-1990	0.12 mile	3	Yes	No
State/Tribal solid waste list (SWL)	0.50 mile	0	No	No
State/Tribal leaking underground storage tanks (LUST)	0.50 mile	218	Yes	No
State/Tribal underground/aboveground storage tanks (USTs/ASTs)	0.12 mile	34	Yes	No
State/Tribal deed-restriction site listing (EC/IC)	0.25 mile	0	No	No
State/Tribal voluntary cleanup program (VCP)	0.50 mile	0	No	No
State/Tribal Brownfields	0.50 mile	0	No	No
State Permits	0.12 mile	101	Yes	Yes
State Other	0.12 mile	1	No	No

The following sections discuss facilities identified on the regulatory database within the required search radii. The tables in the following sections summarize the following information: facility name, address, distance and direction from the Site, status, the likelihood that the facility has resulted in a recognized environmental condition at the Site, and the rationale for this judgment. The following table provides definitions for abbreviations found in the Rationale column in the tables below:

Abbreviation	Definition
S	Regulatory status (e.g., case closed)
CT	Case type (e.g., soil only)
D	Distance from Site
GWD	Reported depth to groundwater in the Site vicinity
GWF	Reported groundwater flow direction

Known, Reported, or Suspected Releases within the Site Vicinity

No Further Remedial Action Planned (NFRAP)

Four facilities (one listed twice), within 0.5 mile of the Site, were identified on the NFRAP database. These facilities are summarized in the following table:

Facility (Distance and Direction from Site)	Status	REC	Rationale*
Super Plating, Inc. (listed twice) 106 West Market Street (0.34 mile southwest)	Archived site, no further remediation action planned	Low	S, D, GWF
AABCO Incorporated 808 West Cedar Street (0.39 mile northwest)	Archived site, no further remediation action planned	Low	S, D, GWF
Pacific Soap Company 301 West Market Street (0.39 mile southwest)	Archived site, no further remediation action planned	Low	S, D, GWF
Pacific Airmotive 544 7 th Avenue (0.44 mile southeast)	Archived site, no further remediation action planned, low priority	Low	S, D, GWF

Notes:

REC: Likelihood that the facility has resulted in a recognized environmental condition at the Site.

*: Rationale abbreviation definitions are provided in the table at the beginning of this section above.

RCRA COR

One facility, within one mile of the Site, was identified on the RCRA COR database. This facility is summarized in the following table:

Facility (Distance and Direction from Site)	Status	REC	Rationale*
Solar Turbines Inc. 2200 Pacific Highway (0.71 mile northwest)	Stabilization measures implemented	Low	S, D, GWF

Notes:

REC: Likelihood that the facility has resulted in a recognized environmental condition at the Site.

*: Rationale abbreviation definitions are provided in the table at the beginning of this section above.

State Site

Eight facilities, within one mile of the Site, were identified on the State Sites database. These facilities are summarized in the following table:

Facility (Distance and Direction from Site)	Status	REC	Rationale*
Pacific Soap Company 301 West Market Street (0.39 mile southwest)	Referred to another agency (caustic spills)	Low	S, D, GWF
Pacific Airmotive 544 7th Avenue (0.44 mile southeast)	Preliminary assessment complete, no further action for DTSC	Low	S, D, GWF

Facility (Distance and Direction from Site)	Status	REC	Rationale*
San Diego High School 1405 Park Boulevard (0.51 mile northeast)	No action, for Calmortage only, school site	Low	S, CT, D
San Diego Plating 2060 India Street (0.57 mile northwest)	Preliminary assessment complete, no further action for DTSC	Low	S, D, GWF
Allied Tank Cleaning Corporation 1883 East Harbor Drive (0.60 mile northwest)	Preliminary assessment complete, no further action for DTSC (stained soil)	Low	S, CT, D, GWF
Campbell Industries 501 East Harbor Drive (0.64 mile southwest)	Preliminary assessment complete, no further action for DTSC	Low	S, D, GWF
Solar Turbines Inc. 2200 Pacific Highway (0.71 mile northwest)	Stabilization measures implemented	Low	S, D, GWF
St Paul Villa 2340 Fourth Avenue (0.76 mile northeast)	No action, for Calmortage only, residential care facility	Low	S, CT, D

Notes:

REC: Likelihood that the facility has resulted in a recognized environmental condition at the Site.

*: Rationale abbreviation definitions are provided in the table at the beginning of this section above.

ERNS

Seven facilities, within 0.12 mile of the Site, were identified on the ERNS database. These facilities are summarized in the following table:

Facility (Distance and Direction from Site)	Status	REC	Rationale*
San Diego Trolley 1 st and C Street (adjacent [south] to Site)	Case closed, surface spill of 5 gallons of gasoline in auto-trolley accident	Low	S, CT, D, GWF
Greyhound 100 West B Street (adjacent [southwest] to Site)	Case closed, diesel spill on paved surface	Low	S, CT, D, GWF
SDG&E 300 C Street (0.01 mile northeast)	Case closed, solid waste (asbestos) release	Low	S, CT
1350 Front Street (0.03 mile northwest)	Release of raw sewage to storm drain	Low	S, CT, GWF

Facility (Distance and Direction from Site)	Status	REC	Rationale*
Dry Cleaner 910 Broadway Circle (0.08 mile southeast)	Case closed, spill on paved surface	Low	S, CT, GWF
Unknown Broadway Pier (0.08 mile southeast)	Case closed, spill on marine vessel	Low	S, CT, GWF
SDG&E Substation (interpreted not to be located within the search radius)	Not within search radius	NA	NA

Notes:

REC: Likelihood that the facility has resulted in a recognized environmental condition at the Site.

*: Rationale abbreviation definitions are provided in the table at the beginning of this section above.

Spills

Three facilities, within 0.12 mile of the Site, were identified on the Spills database. These facilities are summarized in the following table:

Facility (Distance and Direction from Site)	Status	REC	Rationale*
San Diego City Fire Station 1222 1 st Street (Site)	Discussed in Additional SCS Resec	arch section	below.
Bank of America Plaza 450 B Street (0.09 mile northeast)	Closed in 1987	Low	S, D
County Courthouse 320 West Broadway (0.10 mile southwest)	PCB leak in 1950, remediation under VAP program	Low	S, CT, D, GWF

Notes:

REC: Likelihood that the facility has resulted in a recognized environmental condition at the Site.

*: Rationale abbreviation definitions are provided in the table at the beginning of this section above.

LUST and HE-17

These databases list facilities where a release, usually from a UST, is known to have occurred. The following table summarizes the unauthorized release cases listed in the FirstSearch report. Please note that some of the facilities may be listed more than once because different databases sometimes use different names/addresses for the responsible party. Also, please note that a single facility can have multiple releases that result in separate cases. For the purposes of this Assessment, multiple cases for a single property are considered as a single release location with the worst case (e.g., an open groundwater case with free product) taking precedence. In addition, for some facilities information provided by the different databases is contradictory. In such instances, the information reported for the HE-17 LUST database will be used as the current status of the case. This judgment is based on the fact that the DEH is the lead agency for the vast

majority of LUST cases in San Diego County, and the HE-17 database is generally the most current database of the two databases reviewed by FirstSearch.

Based on the project performance by the Lawrence Livermore National Laboratory (LLNL) for distribution and remediation of methyl tertiary butyl ether (MTBE) in groundwater, viii on the average, approximately 94 percent of the MTBE plumes studied in detail (as measured by MTBE in a concentration of 20 micrograms per liter [μ g/L] did not extend more than approximately 400 feet from the source, while approximately 89 percent of the benzene plumes (as measured by benzene in a concentration of 1 μ g/L) extended less than 400 feet. Therefore, the detailed review radius for open groundwater cases has been conservatively established by SCS at 0.20 mile (approximately 1,000 feet).

The following table summarizes the LUST cases identified on the regulatory database:

Number of Reported Facilities	218
Number of Reported Facilities Within 0.20 Mile	111
Actual Number of Facilities Within 0.20 Mile	37
Number of Facilities Within 0.20 Mile With Open LUST Cases	20
Number of Facilities Within 0.20 Mile With Open Groundwater LUST Cases	1

The DEH files for a facility with a reported LUST case (Greyhound Bus Station), which is located adjacent (southeast) to the Site, and a facility with a reported open groundwater LUST case (County of San Diego Downtown Service Station), which is located west to the Site were reviewed and are discussed in the Additional SCS Research section below. The remaining LUST cases do not meet the criteria for additional analysis (e.g. open groundwater LUST case within 0.20 mile of the Site), and no further evaluation of these LUST cases was conducted.

Permitted Hazardous Materials/Waste Facilities within the Site Vicinity

While there are facilities within the Site vicinity that are reported to be on the UST/AST, RCRA GEN, or the Permits databases (hazardous materials users, hazardous waste generators, and violations), inclusion in these databases is only an indication of the use or storage of hazardous materials, or the generation of hazardous waste and related violations. Only those facilities that were judged to be immediately adjacent to the Site are discussed in this Report. Information regarding the other facilities can be found in the FirstSearch report in the Appendix.

USTs and ASTs

Thirty-four facilities within 0.12 mile of the Site were reported to have or to historically have had USTs or ASTs. One facility (San Diego City Fire Station) (discussed in the Site Reconnaissance section above) was interpreted to be located at the Site and two facilities (County of San Diego General Services and The Executive Complex) (discussed in the Additional SCS Research section below) were interpreted to be located adjacent (south and southwest) to the Site. These facilities are discussed in the Permits section and/or Additional SCS Research section below. The remaining facilities were interpreted not to be located at or adjacent to the Site.

Waste Generators (RCRA GEN)

The RCRA GEN database list facilities that generate, store, and/or transport hazardous waste. A RCRA GEN facility is a facility that generates at least 100 kilograms (kg) per month of nonacutely hazardous waste. Fourteen facilities were listed on the RCRA GEN database. One of these facilities (US Navy American Marine Services) was interpreted to be located outside the search radius for this database. Two facilities (located at 110 West A Street and 101 Ash Street) were interpreted to be located adjacent to the Site and are discussed in the Permits section below. The remaining facilities were interpreted not to be located at or adjacent to the Site.

Permits/Others Database

One hundred and one facilities within 0.12 mile from the Site were reported by FirstSearch to be included in the Permits/Others database. These databases, maintained by the DEH and DTSC, are a listing of those facilities within the County that use, store, and/or generate hazardous materials/wastes. The database also includes those facilities that have had a known unauthorized release from a UST, which were evaluated in a prior section of this Report.

The regulatory files for facilities located at the Site were reviewed and discussed in the Site Reconnaissance section above. The regulatory files for the facilities located adjacent to the Site were reviewed and are discussed in the following table. The remaining facilities were interpreted not to be located at or adjacent to the Site.

Facility Address and File Number	Direction from Site	Hazardous Materials/Wastes	Violations
File Number: 207021 110 Plaza Street Inc. 110 West A Street	North	Sulfuric acid, Freon II, diesel fuel	Record keeping
File Number: 137804 Prism 110 West A Street	North	Sulfuric acid	Record keeping
File Number: 100568 AGL Investments, LP 110 West A Street	North	Sulfuric acid, Freon II, diesel fuel (AST)	Record keeping
File Number: 114851 Sempra Energy 101 Ash Street	North	Used batteries, acid and caustic waste, hydrocarbon/unspecified solvents, waste oil	Record keeping, incompatible waste not adequately separated
File Number: 110518 Downtown Chiropractic 110 West C Street	West	Photochemical waste	Record keeping
File Number: 150678 Larry Greenberg, DDS 110 West C Street	West	Infectious waste, sharps Infectious waste, general	Record keeping
File Number: 132345 County of San Diego General Services 1174 Front Street	West	Waste oil, inorganic solid waste	Record keeping, containers not kept closed or labels missing

Facility Address and File Number	Direction from Site	Hazardous Materials/Wastes	Violations
File Number: 126436 Westgate Hotel 1055 2 nd Avenue (also discussed in Additional SCS Research section below)	South	Compressed gases, caustic, boiler treatment chemicals, diesel fuel (ATS)	Record keeping, containers not properly labeled and not grounded
File Number: 134534 The Executive Complex 1010 2 nd Avenue (also discussed in Additional SCS Research section below)	South	Waste oil and mixed oil, asbestos containing waste	Record keeping, containers not properly labeled, facility has an abandoned UST
File Number: 126606 Greyhound Bus Station 120 Broadway (also discussed in Additional SCS Research section below)	Southwest	Waste oil, oil-water sludge, used oil filters, batteries, hydrocarbon solvents	Record keeping

With the possible exception of the Westgate Hotel, Executive Complex, and Greyhound Bus Station (discussed in the Additional SCS Research section below), based on the absence of reported disposal violations and/or releases and SCS's experience, there is a low likelihood that a recognized environmental condition exists at the Site as a result of the listing of these facilities on the Permits database.

Additional SCS Research

Adjacent LUST Case

DEH File Number: 126606 Greyhound Station - 120 West Broadway (located adjacent

[southwest] to the Site [Block C])

Two diesel USTs were reported closed in place at the facility in the late 1960s and were removed in 1989 (ERC Environmental and Energy Services Company [ERCE], *Closure Report for the Greyhound Bus Terminal, 120 West Broadway, San Diego, California*, dated December 1991). Soil samples were reportedly collected from the vicinity of the former UST and ERCE estimated that approximately 800 cubic yards of petroleum hydrocarbon-bearing soil was reportedly present at the facility. The facility was subsequently remediated and soil with a concentration of greater that 1,000 mg/kg were reportedly removed and transported off site for disposal. Soil borings to a depth of 20 feet below grade were reportedly drilled and no groundwater was reportedly encountered. A closure letter was issued by the DEH on May 26, 1992.

Based on the reported case status (closed), type of release (soil), material released (diesel), distance of the release from the Site (approximately 300 feet), location with respect to the reported groundwater flow direction (downgradient), and SCS's experience, there is a low likelihood that a recognized environment condition exists at the Site as a result of this known and reported release.

Adjacent USTs

DEH File Number: 126436 Westgate Hotel - 1055 2nd Avenue (located adjacent [south] to the Site [Block C])

A 5,000-gallon gasoline AST within a vault structure was reportedly closed in place and filled with concrete in 1987 (Santa Fe Soils, Inc. [SF Soils], *Westgate Hotel*, 1055 2nd Street, San Diego California, dated December 1987). Fuel hydrocarbons were reportedly not detected above the laboratory detection limit (ND) in soil samples collected adjacent to the AST. No groundwater was reportedly encountered at the maximum drilling depth (7 feet below grade). A no further action letter was issued by the DEH in January 1988.

Based on the reported case status (no further action), distance of the AST from the Site (approximately 130 feet), reported absence of constituents of concern (CoCs) in soil samples collected from the UST excavation, the location of the USTs with respect to the reported groundwater flow direction (downgradient), and SCS's experience, there is a low likelihood that a recognized environment condition exists at the Site as a result of the closed-in-place UST at this facility.

DEH File Number: 134534 The Executive Complex - 1010 2nd Avenue (located adjacent [south] to the Site [Block C])

A 1,000-gallon gasoline and a 550-gallon diesel UST were reportedly closed in place at the facility in January 1999 (Pacific Southwest Group, *Underground Storage Abandonment Report, 1010 2nd Avenue, San Diego, California*, dated January 1999). Prior to abandonment, two soil samples were reportedly collected from the vicinity of the USTs. No CoCs were reportedly present above the laboratory detection limit in the collected samples. A "Tank Closure Complete-No Further Action Required" report was issued by the DEH in February 1999.

Based on the reported case status (no further action), distance of the USTs from the Site (approximately 80 feet), reported absence of CoCs in soil samples collected from the vicinity of the USTs, the location of the USTs with respect to the reported groundwater flow direction (downgradient), and SCS's experience, there is a low likelihood that a recognized environment condition exists at the Site as a result of the known and reported closed-in-place USTs at this facility.

DEH File Number: 132345 County of San Diego/General Services - 1174 Front Street (located adjacent [southwest] to the Site [Block A])

A 10,000-gallon UST was reportedly removed from the facility in 1994. Total petroleum hydrocarbons (TPH) concentrations in soil samples collected from the former UST excavation was reported to be not detected above the laboratory detection limit (ND). A no further action letter was reportedly issued by the DEH in February 1995.

One 100-gallon UST and two buried 55-gallon drums were reportedly removed from the facility in April 1995. Soil samples were reportedly collected from the former UST excavation and analyzed for TPH and total recoverable petroleum hydrocarbons (TRPH). However, the

analytical results were not included in the DEH file for the facility. A no further action letter was reportedly issued by the DEH in May 1995.

Based on the reported case status (no further action), distance of the release from the Site (approximately 130 feet), reported or inferred absence of CoCs in soil samples collected from the UST excavations, and SCS's experience, there is a low likelihood that a recognized environment condition exists at the Site as a result of the known and reported removal of USTs from this facility.

Open LUST Case

DEH File Number: 114741 County of San Diego Downtown Service Station - 1251 Union Street (located 0.05 mile west of the Site)

Two 6,000-gallon gasoline USTs and one 300-gallon waste oil UST were reportedly removed from the Site in 1998 (Burns and McDonnell Waste Consultants, Inc. [BMWCI], *UST Closure Report, San Diego County Downtown Service Station, 1251 Union Street, San Diego, California*, dated November 1998). BMWCI reported that petroleum hydrocarbon-bearing soil was observed to a depth of 19.5 feet below grade in the gasoline UST excavation. Petroleum hydrocarbon-bearing soil was also reportedly observed to a depth of 10 feet below grade in the waste oil UST excavation. A total of 225 cubic yards of soil were reportedly removed from the former UST excavation and disposed off-site. BMWCI recommended a site assessment to determine the lateral and vertical extent of the petroleum hydrocarbon-bearing soil.

A Phase II Environmental Site Assessment was reportedly conducted by Gradient Engineers, Inc. (GEI) (GEI, *Phase II Environmental Site Assessment, Department of General Services, Union and A Street Service Station, 1251 Union Street, San Diego, California,* dated February 2005). Three monitoring wells were reportedly drilled at the facility. GEI reported that CoCs were not present in groundwater samples collected from the monitoring wells. Depth to groundwater was reported to be 47 to 49 feet below grade and the groundwater flow direction was reported to be to the southwest.

At the request of the DEH, a work plan was prepared by Ninyo & Moore (Ninyo & Moore, *Work Plan for County of San Diego Department of General Services, 1251 Union Street, San Diego, California*, dated July 2007) to evaluate groundwater flow direction, gradient, and quality by installing a additional groundwater monitoring well downgradient of the former gasoline UST. An additional objective was to delineate the vertical extent of the CoCs in the soil. No additional information regarding the proposed work plan was included in the file.

Based on the distance of the release from the Site (approximately 200 feet), reported absence of CoCs in groundwater samples collected from the vicinity of the former USTs, the location with respect to the reported groundwater flow direction (downgradient), and SCS's experience, there is a low likelihood that a recognized environment condition exists at the Site as a result of the known and reported release.

California Division of Oil and Gas

SCS personnel reviewed the California Division of Oil and Gas (DOG) Map regarding oil and gas well locations within 1 mile of the Site.^x There were no wells interpreted to be located within a 1-mile radius of the Site.

DATA GAPS IN CONNECTION WITH OFF-SITE SOURCES

Based on the Site vicinity reconnaissance and off-Site source survey, there are no obvious indications of data gaps in connection with off-Site sources.

Findings and Opinions—Off-Site Source Survey

Based on the off-Site source survey, several facilities in the Site vicinity were reported to have had releases of hazardous materials/waste or petroleum products. However, there is a low likelihood that a recognized environmental condition exists at the Site as a result of known and reported releases of hazardous materials/wastes or petroleum products from an off-Site source. This judgment is based on one or more of the following: reported regulatory status (e.g., case closed), media affected (e.g., soil contamination only), distance from the Site, reported depth to groundwater, direction from the Site with respect to reported groundwater flow direction, and information obtained through a review of County of San Diego Department of Environmental Health files.

HISTORICAL LAND USE REVIEW

In accordance with the ASTM Standard and AAI rule, numerous reasonably ascertainable standard historical information sources were reviewed, and an attempt was made to interpret the historical Site and Site vicinity land use back to the obvious first developed use of the Site. The following table summarizes the historical resources reviewed as part of this Assessment:

Resource	Location	Years Available
Aerial Photographs	FirstSearch, San Diego County Department of Cartographic Services, NETR Online http://www.historicaerials.com	1928, 1948, 1953, 1963, 1966, 1970, 1974, 1978, 1980, 1981, 1983, 1989, 1990-1991, 1995, 1999, 2002, 2003, 2005
City Directories	San Diego Central Library	1926, 1930, 1936, 1940, 1945, 1950, 1955, 1960, 1965, 1970, 1975, 1980, 1985, 1999, 2005, 2009
Sanborn Fire Insurance Maps	In-House Collection	1887, 1888, 1906, 1921, 1950, 1956, 1957, 1959, 1962, 1963, 1965, 1970, 1971
Topographic Maps	In-House Collection	1967 and 1942
Building Department Records	SDBD	1954 to 1990
Interviews	Not applicable	Please see Interview section above

Historical Site Land Use

The following table provides a chronology of the apparent historical Site land uses as interpreted from a review of information from the sources referenced:

Historical Aerial Photographs

Historical aerial photographs for the Site were reviewed and are summarized below.

Block A		
1928	The north portion of Block A was observed to be occupied by two buildings. The south portion of the Block was observed to be occupied by three buildings. The center portion of the block was observed to be occupied by three smaller buildings.	
1948- 1953	The east portion of Block A was observed to be occupied by four buildings. The west portion of Block A was observed to be occupied by two buildings.	
1963- 1966	The north portion of Block A was observed to be unoccupied and interpreted to be used as a parking lot. The remainder of the block was observed to occupied by a multi-story building (City Operations Building).	
1970- 1978	The north portion of Block A was observed to be unoccupied and interpreted to be used as a parking lot. The remainder of the block was observed to occupied by a multi-story building (City Operations Building).	
1980- 1983	The north portion of Block A was observed to be unoccupied and interpreted to be used as a parking lot. The remainder of the block was observed to occupied by a multi-story building (City Operations Building).	
1989- 1995	The north portion of Block A was observed to be unoccupied and interpreted to be used as a parking lot. The remainder of the block was observed to occupied by a multi-story building (City Operations Building).	
1999- 2005	The north portion of Block A was observed to be unoccupied and interpreted to be used as a parking lot. The remainder of the block was observed to occupied by a multi-story building (City Operations Building).	
	Block B	
1928	Buildings were observed at the northwest corner, the southern portion of the block and the east central portion of the Block, the northeast corner and the west central portion of the block was observed to be vacant.	
1948- 1953	The east portion of Block B was observed to be occupied by three buildings. The northeast portion of the Block (1st Avenue and West A Street) was observed to be occupied by two buildings. The southeast portion of the Block was observed to be occupied by a building.	
1963- 1966	Block B was observed to be occupied by a single structure (Parking Garage).	
1970- 1978	Block B was observed to be occupied by a single structure (Parking Garage).	
1980- 1983	Block B was observed to be occupied by a single structure (Parking Garage).	
1989- 1995	Block B was observed to be occupied by a single structure (Parking Garage).	

1999- 2005	Block B was observed to be occupied by a single structure (Parking Garage).
	Block C
1928	Block C was observed to be occupied by four of what appeared to be warehouse type buildings extending the width of the Block.
1948- 1953	Block C was observed to be occupied by one building (extending the width of the Block) adjacent to B Street and two buildings (extending the width of the block) adjacent to C Street). Three buildings were observed at the center of the Block (adjacent to 1st Avenue).
1963- 1966	The west portion of Block C was observed to be occupied by a single structure (Convention Center). The remainder of Block C was observed to an open area (pedestrian walkway and plaza).
1970- 1978	The west portion of Block C was observed to be occupied by a single structure (Convention Center). The remainder of Block C was observed to an open area (pedestrian walkway and plaza).
1980- 1983	The west portion of Block C was observed to be occupied by a single structure (Convention Center). The remainder of Block C was observed to an open area (pedestrian walkway and plaza).
1989- 1995	The west portion of Block C was observed to be occupied by a single structure (Convention Center). The remainder of Block C was observed to an open area (pedestrian walkway and plaza).
1999- 2005	The west portion of Block C was observed to be occupied by a single structure (Convention Center). The remainder of Block C was observed to an open area (pedestrian walkway and plaza).
	Block D
1928	Block D was observed to be occupied by a vacant lot (east) and one building (west).
1948- 1953	The west portion of Block D was observed to be occupied by one building. The remainder of Block D was observed to be vacant.
1963- 1966	Block D was observed to be occupied by a single structure (City Administration Building).
1970- 1978	Block D was observed to be occupied by a single structure (City Administration Building).
1980- 1983	Block D was observed to be occupied by a single structure (City Administration Building).
1989- 1995	Block D was observed to be occupied by a single structure (City Administration Building).
1999- 2005	Block D was observed to be occupied by a single structure (City Administration Building).

Historical Sanborn Fire Insurance Maps

Historical Sanborn fire insurance maps for the Site were reviewed and are summarized below. Site tenants interpreted to use or store hazardous materials or petroleum products and/or generate hazardous wastes are indicated in bold print.

Block A		
1887	The northern portion of Block A was reportedly occupied by a vacant lot (at Front Street and West A Street) and two SFRs and a vacant lot (adjacent to 1st Avenue). The southern portion of Block A was reportedly occupied by SFRs (with the exception of a vacant lot adjacent to West B Street and 1st Avenue. A windmill was reportedly located near the east perimeter of the lot at Front Street and West B Street.	
1888	The northern portion of Block A was reportedly occupied by a vacant lot (at Front Street and West A Street) and three SFRs and a boarding house (at 1st Street and West B Street). The southern portion of Block A was reportedly occupied by SFRs and a duplex (with the exception of a vacant lot adjacent to West B Street and 1st Avenue).	
1906	Block A was reportedly occupied by SFRs with the exception of vacant lots at Front Street and West A Street and 1st Avenue and West B Street), and a duplex to the east of the SFR at Front Street and West A Street.	
1921	Block A was reportedly occupied by a garage (Front & A) at Front Street and West A Street, a garage and automotive sales and service (Powell Motor Car Company) at Front Street and West B Street, store buildings at 1st Avenue and West A Street and a store and restaurant adjacent to the Powell Motor Car Company on West B Street. The remainder of Block A was reportedly occupied by SFRs and MFRs.	
1950	The east portion of Block A was reportedly occupied by an auto repair facility, an auto service facility, and an auto parts facility. The northeast portion of Block A (1st Avenue and West A Street) was reportedly occupied by an electrical supply house and a laundry. The southeast portion of Block A was reportedly occupied by stores (vending and glass shops) and a printer .	
1956	The east portion of Block A was reportedly occupied by an auto repair facility , an auto service facility , and an auto parts facility . The northeast portion of the Block (1st Avenue and West A Street) was reportedly occupied by six stores and a MFR, the east central portion of Block A was reportedly occupied by an electrical supply house (1242 1st Avenue). The southeast portion of the Block was reportedly occupied by stores (vending and glass shops) and a printer .	
1957	The east portion of Block A was reportedly occupied by an auto repair facility , an auto service facility , and an auto parts facility . The northeast portion of the Block (1st Avenue and West A Street) was reportedly occupied by six stores and a MFR, the east central portion of Block A was reportedly occupied by an electrical supply house (1242 1st Avenue). The southeast portion of the Block was reportedly occupied by stores, including a glass shop.	
1959	The east portion of Block A was reportedly occupied by two auto repair facilities (adjacent to West A Street and West B Street respectively), an auto service facility, and a private garage. The northeast portion of the Block (1st Avenue and West A Street) was reportedly occupied by six stores and a MFR, the east central portion of Block A was reportedly occupied by an electrical supply house (1242 1st Avenue), and the southeast portion of the Block was reportedly occupied by stores, including a glass shop.	
1962- 1963	The east portion of Block A was reportedly occupied by two auto repair facilities (adjacent to West A Street and West B Street respectively), an auto service facility, and a private garage . The northeast portion of the Block (1 st Avenue and West A Street) was reportedly occupied by a parking lot, the east central portion of Block A was reportedly occupied by an electrical supply house (1242 1 st Avenue) and the southeast portion of the Block was reportedly occupied by stores, including a glass shop.	

The east portion of Block A was reportedly occupied by two auto repair facilities (adjacent to West A Street and West B Street respectively), an auto service facility, and a private garage. The northesst portion of the Block (1" Avenue and West A Street) was reportedly occupied by a parking lot, the east central portion of Block A was reportedly occupied by an electrical supply house (1242 1" Avenue) and the southeast portion of the Block was reportedly occupied by stores, including a glass shop. The north portion of Block A was reportedly used for parking. The central and southern portion of Block A was reportedly used for parking. The central and southern portion of Block A was reportedly occupied by the City Operations Building. Block B The worth portion of Block B was reportedly used for parking. The central and southern portion of Block A was reportedly occupied (from north to south) by a SFR, a billiard parlor, a lot with a shed, and windmill. The eastern portion of Block B was reported to be vacant with the exception of a windmill adjacent to B Street. The western portion of Block B was reportedly occupied (from north to south) by a SFR, a billiard parlor, and a lot with a shed. The eastern portion of Block B was reported to be vacant with the exception of a windmill adjacent to B Street. Block B was reportedly occupied by SFRs/lodging houses with the exception of store at 1" Avenue and B Street. With the possible exception of a drug store (102 B Street) and stores at 1" Avenue and B Street, a plumbing shop at 1228 2"d Avenue, and a hotel (Harvard) at 2"d Avenue and B Street, a plumbing shop at 1228 2"d Avenue, and a store and a store, and a store, and a store, and a store, and a paseline and oil dispenser (139 A Street). The central portion of the Block was reportedly occupied by parking and a gaseline and oil dispenser (139 A Street). A lodging house, and appartments. With the possible exception of a drug store (102 B Street) and stores/restaurant at 1" Avenue and B Street). The north and centra		
1970 of Block A was reportedly occupied by the City Operations Building. The north portion of Block A was reportedly used for parking. The central and southern portion of Block A was reportedly occupied by the City Operations Building. Block B The western portion of Block B was reportedly occupied (from north to south) by a SFR, a billiard parlor, a lot with a shed, and windmill. The eastern portion of Block B was reported to be vacant with the exception of a windmill adjacent to B Street. The western portion of Block B was reportedly occupied (from north to south) by a SFR, a billiard parlor, and a lot with a shed. The eastern portion of Block B was reported to be vacant with the exception of a windmill adjacent to B Street. Block B was reportedly occupied by SFRs/lodging houses with the exception of store at 1st Avenue and B Street. With the possible exception of a drug store (102 B Street) and stores at 1st Avenue and B Street, a plumbing shop at 1228 2st Avenue, and a hotel (Harvard) at 2st Avenue and B Street), Block B was reportedly occupied by SFRs, lodging houses, and apartments. With the possible exception of a drug store (102 B Street) and stores/restaurant at 1st Avenue and B Street, automotive sales at 1235 1st Avenue, a gasoline service station at 2st Avenue, and A Street, a restaurant at 1244 2st Avenue, a store (1228 2st Avenue), a fire shop at 1220 2st Avenue, Block B was reportedly occupied by parking and a gasoline and oil dispenser (139 A Street). The central portion of the Block was reportedly occupied by parking and a gasoline and oil dispenser (139 A Street), and stores/restaurant were reportedly located at 1st Avenue and B Street. A tire store (1220 2st Avenue) and the Harvard Hotel were reportedly located at 2st Avenue, and a store and restaurant (adjacent to 2st Street). A lodging house (1219 1st Street), and stores/restaurant were reportedly located at 1st Avenue and B Street, and stores freaturant (adjacent to 2st Street). A lodging house (1219 1st Street), a drug store (102 B	1965	West A Street and West B Street respectively), an auto service facility, and a private garage. The northeast portion of the Block (1st Avenue and West A Street) was reportedly occupied by a parking lot, the east central portion of Block A was reportedly occupied by an electrical supply house (1242 1st Avenue) and the southeast portion of the Block was reportedly occupied by
Block B The western portion of Block B was reportedly occupied (from north to south) by a SFR, a billiard parlor, a lot with a shed, and windmill. The eastern portion of Block B was reported to be vacant with the exception of a windmill adjacent to B Street. The western portion of Block B was reportedly occupied (from north to south) by a SFR, a billiard parlor, and a lot with a shed. The eastern portion of Block B was reported to be vacant with the exception of a windmill adjacent to B Street. Block B was reportedly occupied by SFRs/lodging houses with the exception of store at 1 st Avenue and B Street. With the possible exception of a drug store (102 B Street) and stores at 1 st Avenue and B Street, a plumbing shop at 1228 2 nd Avenue, and a hotel (Harvard) at 2 nd Avenue and B street), Block B was reportedly occupied by SFRs, lodging houses, and apartments. With the possible exception of a drug store (102 B Street) and stores/restaurant at 1 st Avenue and B Street, automotive sales at 1235 1 st Avenue, a gasoline service station at 2 nd Avenue and A Street, a restaurant at 1244 2 nd Avenue, a store (1228 2 nd Avenue), a tire shop at 1220 2 nd Avenue, Block B was reportedly occupied by a lodging house and apartments. The north portion of Block B was reportedly occupied by parking and a gasoline and oil dispenser (139 A Street). The central portion of the Block was reportedly occupied by parking (adjacent to 1 st Street), and a store and restaurant (adjacent to 2 nd Street). A lodging house (1219 1 st Street), and a store and restaurant (adjacent to 2 nd Avenue). The central portion of the Block was reportedly occupied by parking (adjacent to 2 nd Avenue) and a store and restaurant (adjacent to 2 nd Avenue). The central portion of the Block was reportedly occupied by parking (adjacent to 1 st Street) and a store and restaurant (adjacent to 2 nd Avenue) and the Harvard Hotel were reportedly located at 2 nd Avenue). The central portion of the Block was reportedly occupied by parking (adj	1970	
The western portion of Block B was reportedly occupied (from north to south) by a SFR, a billiard parlor, a lot with a shed, and windmill. The eastern portion of Block B was reported to be vacant with the exception of a windmill adjacent to B Street. The western portion of Block B was reportedly occupied (from north to south) by a SFR, a billiard parlor, and a lot with a shed. The eastern portion of Block B was reported to be vacant with the exception of a windmill adjacent to B Street. Block B was reportedly occupied by SFRs/lodging houses with the exception of store at 1st Avenue and B Street. With the possible exception of a drug store (102 B Street) and stores at 1st Avenue and B Street, a plumbing shop at 1228 2nd Avenue, and a hotel (Harvard) at 2nd Avenue and B Street), Block B was reportedly occupied by SFRs, lodging houses, and apartments. With the possible exception of a drug store (102 B Street) and stores/restaurant at 1st Avenue and B Street, a utomotive sales at 1235 1st Avenue, a gasoline service station at 2nd Avenue and A Street, a restaurant at 124d 2nd Avenue, a store (1228 2nd Avenue), a tire shop at 1220 2nd Avenue, Block B was reportedly occupied by a lodging house and apartments. The north portion of Block B was reportedly occupied by parking and a gasoline and oil dispenser (139 A Street). The central portion of the Block was reportedly occupied by parking (adjacent to 1st Street), a drug store (102 B Street), and stores/restaurant were reportedly located at 1st Avenue and B Street. A tire store (1220 2nd Avenue) and the Harvard Hotel were reportedly located at 1st Avenue and B Street). A lodging house (1219 1st Street) and a store and restaurant (adjacent to 2nd Street), and two stores (1244 and 1228 2nd Avenue). The central portion of the Block was reportedly occupied by parking (adjacent to 1street) and a store and restaurant (adjacent to 2nd Street), and two stores (1244 and 1228 2nd Avenue). The central portion of the Block was reportedly occupied by parking (adjacent to 1stree	1971	
parlor, a lot with a shed, and windmill. The eastern portion of Block B was reported to be vacant with the exception of a windmill adjacent to B Street. The western portion of Block B was reportedly occupied (from north to south) by a SFR, a billiard parlor, and a lot with a shed. The eastern portion of Block B was reported to be vacant with the exception of a windmill adjacent to B Street. Block B was reportedly occupied by SFRs/lodging houses with the exception of store at 1st Avenue and B Street. With the possible exception of a drug store (102 B Street) and stores at 1st Avenue and B Street, a plumbing shop at 1228 2md Avenue, and a hotel (Harvard) at 2md Avenue and B street), Block B was reportedly occupied by SFRs, lodging houses, and apartments. With the possible exception of a drug store (102 B Street) and stores/restaurant at 1st Avenue and B Street, automotive sales at 1235 1st Avenue, a gasoline service station at 2md Avenue and A Street, a restaurant at 124d 2md Avenue, a store (1228 2md Avenue), a tire shop at 1220 2md Avenue, Block B was reportedly occupied by a lodging house and apartments. The north portion of Block B was reportedly occupied by parking and a gasoline and oil dispenser (139 A Street). The central portion of the Block was reportedly occupied by parking (adjacent to 1st Street), and a store and restaurant (adjacent to 2md Street). A lodging house (1219 1st Street), a drug store (102 B Street), and stores/restaurant were reportedly located at 1st Avenue and B Street. A tire store (1220 2md Avenue) and the Harvard Hotel were reportedly located at 2md Avenue and B Street), and two stores (1244 and 1228 2md Avenue). The central portion of the Block was reportedly occupied by parking (adjacent to 1st Street), and store sore and restaurant (adjacent to 2md Street), and two stores (1244 and 1228 2md Avenue). The central portion of the Block was reportedly occupied by parking (adjacent to 1street), and a store and restaurant (adjacent to 2md Avenue) and the Harvard Hotel were reported		Block B
parlor, and a lot with a shed. The eastern portion of Block B was reported to be vacant with the exception of a windmill adjacent to B Street. Block B was reportedly occupied by SFRs/lodging houses with the exception of store at 1st Avenue and B Street. With the possible exception of a drug store (102 B Street) and stores at 1st Avenue and B Street, a plumbing shop at 1228 2nd Avenue, and a hotel (Harvard) at 2nd Avenue and B Street), Block B was reportedly occupied by SFRs, lodging houses, and apartments. With the possible exception of a drug store (102 B Street) and stores/restaurant at 1st Avenue and B Street, a utomotive sales at 1235 1st Avenue, a gasoline service station at 2nd Avenue and B Street, a restaurant at 1244 2nd Avenue, a store (1228 2nd Avenue), a tire shop at 1220 2nd Avenue, Block B was reportedly occupied by a lodging house and apartments. The north portion of Block B was reportedly occupied by parking and a gasoline and oil dispenser (139 A Street). The central portion of the Block was reportedly occupied by parking (adjacent to 1st Street), ad a store (102 B Street), and stores/restaurant were reportedly located at 1st Avenue and B Street. A tire store (1220 2nd Avenue) and the Harvard Hotel were reportedly located at 2nd Avenue and B Street). The north and central portion of Block B was reportedly occupied by parking, a gasoline and oil dispenser (139 A Street), and two stores (1244 and 1228 2nd Avenue). The central portion of the Block was reportedly occupied by parking (adjacent to 1st Street), and stores/restaurant were reportedly located at 1st Avenue and B Street, and store and restaurant (adjacent to 2nd Avenue) and the Harvard Hotel were reportedly located at 2nd Avenue and B Street), and stores/restaurant were reportedly located at 1st Avenue and B Street. An auto parts store (1220 2nd Avenue) and the Harvard Hotel were reportedly located at 2nd Avenue). The central portion of the Block was reportedly occupied by parking (adjacent to 1st Street), and astore and restaurant (a	1887	parlor, a lot with a shed, and windmill. The eastern portion of Block B was reported to be vacant
Avenue and B Street. With the possible exception of a drug store (102 B Street) and stores at 1st Avenue and B Street, a plumbing shop at 1228 2nd Avenue, and a hotel (Harvard) at 2nd Avenue and B Street), Block B was reportedly occupied by SFRs, lodging houses, and apartments. With the possible exception of a drug store (102 B Street) and stores/restaurant at 1st Avenue and B Street, automotive sales at 1235 1st Avenue, a gasoline service station at 2nd Avenue and A Street, a restaurant at 1244 2nd Avenue, a store (1228 2nd Avenue), a tire shop at 1220 2nd Avenue, Block B was reportedly occupied by a lodging house and apartments. The north portion of Block B was reportedly occupied by parking and a gasoline and oil dispenser (139 A Street). The central portion of the Block was reportedly occupied by parking (adjacent to 1st Street), a drug store (102 B Street), and stores/restaurant were reportedly located at 1st Avenue and B Street. A tire store (1220 2nd Avenue) and the Harvard Hotel were reportedly located at 2nd Avenue and B Street). The north and central portion of Block B was reportedly occupied by parking, a gasoline and oil dispenser (139 A Street), and two stores (1244 and 1228 2nd Avenue). The central portion of the Block was reportedly occupied by parking (adjacent to 1st Street) and a store and restaurant (adjacent to 2nd Street). A lodging house (1219 1st Street), a drug store (102 B Street), and stores/restaurant were reportedly located at 1st Avenue and B Street. An auto parts store (1220 2nd Avenue) and the Harvard Hotel were reportedly occupied by parking, a gasoline and oil dispenser (139 A Street), and two stores (1244 and 1228 2nd Avenue). The central portion of the Block was reportedly occupied by parking (adjacent to 1st Street) and a store and restaurant (adjacent to 2nd Avenue) and the Harvard Hotel were reportedly occupied by parking, a gasoline and oil dispenser (139 A Street), and two stores (1244 and 1228 2nd Avenue). The central portion of the Block was reportedly occupied by p	1888	parlor, and a lot with a shed. The eastern portion of Block B was reported to be vacant with the
a plumbing shop at 1228 2nd Avenue, and a hotel (Harvard) at 2nd Avenue and B street), Block B was reportedly occupied by SFRs, lodging houses, and apartments. With the possible exception of a drug store (102 B Street) and stores/restaurant at 1st Avenue and B Street, automotive sales at 1235 1st Avenue, a gasoline service station at 2nd Avenue and A Street, a restaurant at 1244 2nd Avenue, a store (1228 2nd Avenue), a tire shop at 1220 2nd Avenue, Block B was reportedly occupied by a lodging house and apartments. The north portion of Block B was reportedly occupied by parking and a gasoline and oil dispenser (139 A Street). The central portion of the Block was reportedly occupied by parking (adjacent to 1st Street) and a store and restaurant (adjacent to 2nd Street). A lodging house (1219 1st Street), a drug store (102 B Street), and stores/restaurant were reportedly located at 1st Avenue and B Street. A tire store (1220 2nd Avenue) and the Harvard Hotel were reportedly located at 2nd Avenue and B Street). The north and central portion of Block B was reportedly occupied by parking, a gasoline and oil dispenser (139 A Street), and two stores (1244 and 1228 2nd Avenue). The central portion of the Block was reportedly occupied by parking (adjacent to 1st Street) and a store and restaurant (adjacent to 2nd Street). A lodging house (1219 1st Street), a drug store (102 B Street), and stores/restaurant were reportedly located at 1st Avenue and B Street. An auto parts store (1220 2nd Avenue) and the Harvard Hotel were reportedly located at 2nd Avenue and B Street). The north and central portion of Block B was reportedly occupied by parking, a gasoline and oil dispenser (139 A Street), and two stores (1244 and 1228 2nd Avenue). The central portion of the Block was reportedly occupied by parking (adjacent to 1st Street) and a store and restaurant (adjacent to 2nd Street). A lodging house (1219 1st Street), a drug store (102 B Street), and stores/restaurant were reportedly located at 1st Avenue and B Street. An auto	1906	
and B Street, automotive sales at 1235 1st Avenue, a gasoline service station at 2nd Avenue and A Street, a restaurant at 1244 2nd Avenue, a store (1228 2nd Avenue), a tire shop at 1220 2nd Avenue, Block B was reportedly occupied by a lodging house and apartments. The north portion of Block B was reportedly occupied by parking and a gasoline and oil dispenser (139 A Street). The central portion of the Block was reportedly occupied by parking (adjacent to 1st Street) and a store and restaurant (adjacent to 2nd Street). A lodging house (1219 1st Street), a drug store (102 B Street), and stores/restaurant were reportedly located at 1st Avenue and B Street. A tire store (1220 2nd Avenue) and the Harvard Hotel were reportedly located at 2nd Avenue and B Street). The north and central portion of Block B was reportedly occupied by parking, a gasoline and oil dispenser (139 A Street), and two stores (1244 and 1228 2nd Avenue). The central portion of the Block was reportedly occupied by parking (adjacent to 1st Street) and a store and restaurant (adjacent to 2nd Street). A lodging house (1219 1st Street), a drug store (102 B Street), and stores/restaurant were reportedly located at 1st Avenue and B Street. An auto parts store (1220 2nd Avenue) and the Harvard Hotel were reportedly located at 2nd Avenue and B Street). The north and central portion of Block B was reportedly occupied by parking, a gasoline and oil dispenser (139 A Street), and two stores (1244 and 1228 2nd Avenue). The central portion of the Block was reportedly occupied by parking (adjacent to 1st Street) and a store and restaurant (adjacent to 2nd Street). A lodging house (1219 1st Street), a drug store (102 B Street), and stores/restaurant were reportedly located at 1st Avenue and B Street. An auto parts store (1220 2nd Avenue) and the Harvard Hotel were reportedly located at 2nd Avenue and B Street).	1921	a plumbing shop at 1228 2 nd Avenue, and a hotel (Harvard) at 2 nd Avenue and B street), Block
dispenser (139 A Street). The central portion of the Block was reportedly occupied by parking (adjacent to 1st Street) and a store and restaurant (adjacent to 2nd Street). A lodging house (1219 1st Street), a drug store (102 B Street), and stores/restaurant were reportedly located at 1st Avenue and B Street. A tire store (1220 2nd Avenue) and the Harvard Hotel were reportedly located at 2nd Avenue and B Street). The north and central portion of Block B was reportedly occupied by parking, a gasoline and oil dispenser (139 A Street), and two stores (1244 and 1228 2nd Avenue). The central portion of the Block was reportedly occupied by parking (adjacent to 1st Street) and a store and restaurant (adjacent to 2nd Street). A lodging house (1219 1st Street), a drug store (102 B Street), and stores/restaurant were reportedly located at 1st Avenue and B Street. An auto parts store (1220 2nd Avenue) and the Harvard Hotel were reportedly located at 2nd Avenue and B Street). The north and central portion of Block B was reportedly occupied by parking, a gasoline and oil dispenser (139 A Street), and two stores (1244 and 1228 2nd Avenue). The central portion of the Block was reportedly occupied by parking (adjacent to 1st Street) and a store and restaurant (adjacent to 2nd Street). A lodging house (1219 1st Street), a drug store (102 B Street), and stores/restaurant were reportedly located at 1st Avenue and B Street. An auto parts store (1220 2nd Avenue) and the Harvard Hotel were reportedly located at 2nd Avenue and B Street).	1950	and B Street, automotive sales at 1235 1st Avenue, a gasoline service station at 2nd Avenue and A Street, a restaurant at 1244 2nd Avenue, a store (1228 2nd Avenue), a tire shop at 1220
dispenser (139 A Street), and two stores (1244 and 1228 2nd Avenue). The central portion of the Block was reportedly occupied by parking (adjacent to 1st Street) and a store and restaurant (adjacent to 2nd Street). A lodging house (1219 1st Street), a drug store (102 B Street), and stores/restaurant were reportedly located at 1st Avenue and B Street. An auto parts store (1220 2nd Avenue) and the Harvard Hotel were reportedly located at 2nd Avenue and B Street). The north and central portion of Block B was reportedly occupied by parking, a gasoline and oil dispenser (139 A Street), and two stores (1244 and 1228 2nd Avenue). The central portion of the Block was reportedly occupied by parking (adjacent to 1st Street) and a store and restaurant (adjacent to 2nd Street). A lodging house (1219 1st Street), a drug store (102 B Street), and stores/restaurant were reportedly located at 1st Avenue and B Street. An auto parts store (1220 2nd Avenue) and the Harvard Hotel were reportedly located at 2nd Avenue and B Street).	1956	dispenser (139 A Street). The central portion of the Block was reportedly occupied by parking (adjacent to 1st Street) and a store and restaurant (adjacent to 2nd Street). A lodging house (1219 1st Street), a drug store (102 B Street), and stores/restaurant were reportedly located at 1st Avenue and B Street. A tire store (1220 2nd Avenue) and the Harvard Hotel were reportedly
dispenser (139 A Street), and two stores (1244 and 1228 2nd Avenue). The central portion of the Block was reportedly occupied by parking (adjacent to 1st Street) and a store and restaurant (adjacent to 2nd Street). A lodging house (1219 1st Street), a drug store (102 B Street), and stores/restaurant were reportedly located at 1st Avenue and B Street. An auto parts store (1220 2nd Avenue) and the Harvard Hotel were reportedly located at 2nd Avenue and B Street).	1957	dispenser (139 A Street), and two stores (1244 and 1228 2 nd Avenue). The central portion of the Block was reportedly occupied by parking (adjacent to 1 st Street) and a store and restaurant (adjacent to 2 nd Street). A lodging house (1219 1 st Street), a drug store (102 B Street), and stores/restaurant were reportedly located at 1 st Avenue and B Street. An auto parts store
1963 Block B was reportedly vacant.		dispenser (139 A Street), and two stores (1244 and 1228 2nd Avenue). The central portion of the Block was reportedly occupied by parking (adjacent to 1st Street) and a store and restaurant (adjacent to 2nd Street). A lodging house (1219 1st Street), a drug store (102 B Street), and stores/restaurant were reportedly located at 1st Avenue and B Street. An auto parts store
	1963	Block B was reportedly vacant.

1965, 1970, and 1971	Block B was reportedly occupied by an open deck garage.	
	Block C	
1887	SFRs reportedly occupied the north and south portions of Block C with the center portion of Block C reportedly vacant. A windmill was reportedly located at the western perimeter of the northeast lot of Block C, near the southwest corner of the northwest lot of Block C, and in the southwest lot of Block C.	
1888	Block C was reported to be unchanged from 1887 except that a duplex and SFR was reportedly located in the west-center lot.	
1906	Block C was reported to be occupied by SFRs and MFRs.	
1921	Block C was reported to be occupied by three automotive sales stores, a tire store, and a battery store (adjacent to C Street), Smith Savoy Garage (1117 1st Avenue), Sherman's Garage (1125 1st Avenue), auto supply store (1128 2nd Avenue), auto sales and garage (1141 1st Avenue), Motor Inn Garage (1140 2nd Avenue), a duplex (1149 to 1151 1st Avenue), battery charging facility (1156 to 1160 2nd Avenue), auto supply store (1128 2nd Avenue), John Moynihan Garage and Chessman & Company Garage (adjacent to B Street).	
1950	Block C was reported to be occupied by a paint store and auto installation store (adjacent to C Street), automotive parking garage, auto rental and service (1140 2 nd Avenue), storage (1143 1 st Avenue), and a paint store (adjacent to B Street).	
1956	Block C was reported to be occupied by a paint store and auto equipment installation store (adjacent to C Street), automotive parking garage (1116 2 nd Avenue), a paint store and a garage (with gas and oil) (adjacent to B Street).	
1957	The southern portion of Block C was reported to be occupied by a paint store and auto installation store (adjacent to C Street) and an automotive parking garage (1116 2 nd Avenue). The central portion of Block C was reportedly to be occupied by two stores (adjacent to 1 st Avenue) and a parking lot (adjacent to 2 nd Avenue). The n orthern portion of Block C was reportedly occupied by a garage and automotive sales and repair facility (adjacent to B Street) and two stores.	
1959, 1962	The southern portion of Block C was reported to be occupied by a paint store and auto installation store (adjacent to C Street) and an automotive parking garage (1116 2 nd Avenue). The central portion of Block C was reportedly to be occupied by two stores (adjacent to 1 st Avenue) and a parking lot (adjacent to 2 nd Avenue). The northern portion of Block C was reportedly occupied by a garage and automotive sales and repair facility (adjacent to B Street) and two stores.	
1963	Block C reported to be vacant.	
1965, 1970, and 1971	Block C reported to be occupied by an auditorium, and loading docks.	
Block D		
1887	Block D was reportedly occupied by two SFRs.	
1888	Block D was reportedly occupied by three SFRs.	
1906	Block D was reported to be occupied by three SFRs.	

1921	Block D was reportedly occupied by an auto sales room , restaurant, store and hand printing sho p (2 nd Avenue and C Street), and Earl Anthony Garage (1121 2 nd Avenue).
1950	Block D was reported to be occupied by a paint store (adjacent to C Street), auto parts , installation and oil storage (1121 2 nd Avenue).
1956	Block D was reported to be occupied by a warehouse.
1957	Block D was reported to be occupied by a warehouse.
1959	Block D was reported to be occupied by a warehouse.
1963	Block D reported to be vacant.
1965, 1970, and 1971	Block D reported to be occupied by the city administration building.

Historical City Directory Review

Historical city directories were reviewed at the San Diego Central Library for the current and historically adjacent property addresses. Please note that prior to the early 1930s 1st, 2nd, and 3rd, Avenue were described as streets. However for consistency "Avenue" is used in this Report. Also, street addresses west of 1st Avenue are designated as "West" and street addressed east of 1st Avenue have no prefix (i.e., "east" A Street is designated A Street). Facilities interpreted to have likely store and used hazardous materials or petroleum products, had USTs, and/or generated hazardous waste are noted in bold text.

Year	Description		
	Block A 1201, 1207, 1217, 1225, 1229, 1231, 1239, 1243, 1249, 1251, 1253, 1251, 1255, 1271 Front		
1218, 12	1218, 1224, 1228, 1230, 1234, 1238, 1240, 1242, 1246, 1254, 1256, 1258, 1260, 1262, 1264 1st Street/Avenue		
100	101, 115, 117, 119, 149 West A Street 100, 102, 106, 108, 110, 112, 118, 120, 124, 130, 140, 148, 918, 934 West B Street		
	Lacy & Sartori (service station) (1207 Front Street), Dominick (shoe repair) (1239 Front Street), Thomas (grocery) (1271 Front Street)		
1926	Taylor (grocery) (1218 1 st Avenue), Curtis (paint) (1224 1 st Avenue), S&S Furniture (1240 1 st Avenue), Havens (locksmith) (1254 1 st Avenue), Los Angeles Times, (newspaper distributor) (1256 1 st Avenue), Turnell Tile Company (1258 1 st Avenue), Model Dye Works (cleaners) (1260 1 st Avenue), Hotel Wayne (1262 1 st Avenue), Willis (grocery) (1264 1 st Avenue)		
	Robins Rubber Company (102 West B Street), New Western Hotel (106 West B Street), Dickson (restaurant) (110 West B Street), Stevenson (barber) (112 West B Street), Reuther Automotive Equipment Company (120 West B Street), Automotive Glass Company (130 West B Street), Spinning (auto) (140 West B Street)		

Year	Description
1930	Auburn-San Diego (repair department) (1207 Front Street), Dominick (shoe repair) (1239 Front Street), Thomas (grocery) (1271 Front Street)
	Taylor (grocery) (1218 1st Avenue), Pohl (radios) (1222 1st Avenue), Ryan (tailor) (1224 1st Avenue), Richards (signs) (1230 1st Avenue), Havens (locksmith) (1254 1st Avenue), Harris (restaurant) (1256 1st Avenue), Turnell Tile Company (1258 1st Avenue), Model Dye Works (cleaners) (1260 1st Avenue), Hotel Wayne (1262 1st Avenue), Willis (grocery) (1264 1st Avenue)
	Davis (auto loans) (102 West B Street), New Western Hotel (106 West B Street), Stevenson (barber) (108 West B Street), Dickson (restaurant) (110 West B Street), Broach (auto glass) (130 West B Street), Auburn-San Diego (autos) (140 West B Street)
	Dominick (shoe repair) (1239 Front Street), Darby (auto repair) (1271 Front Street)
1936	Skuria (grocery) (1218 1 st Avenue), Pohl (radios) (1222 1 st Avenue), House (shoe repair) (1224 1 st Avenue), Richards (signs) (1230 1 st Avenue), Harris (restaurant) (1234 1 st Avenue) Havens (locksmith (1254 1 st Avenue), Holt (liquors) (1256 1 st Avenue), Hubbs (plumber) (1258 1 st Avenue), McFarquar (cleaners) (1260 1 st Avenue), Hotel Wayne (1262 1 st Avenue), Willis (grocery) (1264 1 st Avenue)
	Citizen's Thrift (loans) (100 West B Street), New Western Hotel (106 West B Street), Birdsall (printer) (108 West B Street), Beldeman (restaurant) (110 West B Street), Stevenson (barber) (112 West B Street), Auburn-Cord Sales and Service (140 West B Street)
	Thompson (auto repair) (1271 Front Street)
1940	Skuria (grocery) (1218 1st Avenue), House (shoe repair) (1224 1st Avenue), Johnson (hand laundry) (1230 1st Avenue), Chips Place (restaurant) (1234 1st Avenue) Havens (locksmith (1254 1st Avenue), Woodward (liquors) (1256 1st Avenue), Hubbs (plumber) (1258 1st Avenue), McFarquar (cleaners) (1260 1st Avenue), Hotel Wayne (1262 1st Avenue), Walls (grocery) (1264 1st Avenue)
	Citizen's Thrift (loans) (100 West B Street), New Western Hotel (106 West B Street), Campbell (tourist agent) (108 West B Street), Beldeman (restaurant) (110 West B Street), Stevenson (barber) (112 West B Street), Broach (auto glass) (130 West B Street), Auburn-Cord Sales and Service (140 West B Street)
1945	Kellar (real estate) (1202 1st Avenue), Pacific Watchmaker (1222 1st Avenue), House (shoe repair) (1224 1st Avenue), Lacy (hand laundry) (1230 1st Avenue), Hoffman (liquors) (1234 1st Avenue), Havens (locksmith (1254 1st Avenue), Seven Eleven Liquor Store (1256 1st Avenue), Hubbs (plumber) (1258 1st Avenue), McFarquar (cleaners) (1260 1st Avenue), Hotel Wayne (1262 1st Avenue), Bowen (grocery) (1264 1st Avenue)
	Brownback (antiques) (119 West A Street)
	New Western Hotel (106 West B Street), Auto Electric Shop (110 West B Street), Sellers (barber) (112 West B Street), California Plate & Glass (120 West B Street)

Year	Description
	Ondo (card room) (1202 1st Avenue), Pacific Watchmaker (1222 1st Avenue), House (shoe repair) (1224 1st Avenue), Yip Shee (hand laundry) (1230 1st Avenue), Valden (liquors) (1234 1st Avenue), Zwinder Electric (1242 1st Avenue), Stewart (delicatessen) (1256 1st Avenue), Castell (restaurant) (1260 1st Avenue), M&M Transfer (1262 1st Avenue), Matheson (liquors) (1264 1st Avenue)
1950	Tufford Autos (At Front)
	Owl Electric (117 West A Street), McFarquar (cleaners) (119 West A Street)
	American Cleaners (100 West B Street), New Western Hotel (106 West B Street), Mc Evoy (general contractor) (108 West B Street)
1955	Club Twelve (card room) (1202 1st Avenue), Stanford (manufacture's agent) (1218 1st Avenue), Pacific Watchmaker (1222 1st Avenue), Auto Code (driving school) (1224 1st Avenue), Huey (hand laundry) (1230 1st Avenue), Chip Place (tavern) (1234 1st Avenue), Zwinder Electric (1242 1st Avenue), Cohen (signs) (1252 1st Avenue), Twelve Fifty Four Grill (1254 1st Avenue), Lucky Liquor & Delicatessen (1256 1st Avenue), Log Hut Cafe (restaurant) (1260 1st Avenue), Hotel Wayne (1262 1st Avenue), The Log Hut (liquors) (1264 1st Avenue)
	Owl Electric (117 West A Street), McFarquar (cleaners) (119 West A Street)
	New Western Hotel (106 West B Street), Wolf-Brown Inc. (110 West B Street), National Auto Glass Company (120 West B Street), Tufford Autos (140 West B Street)
10/0	Quon Mane (wholesaler) (1218 1st Avenue), Pacific Watchmaker (1222 1st Avenue), Auto Code (driving school) (1224 1st Avenue), Zwinder Electric (1242 1st Avenue), Cohen (signs), Twelve Fifty Four Grill (1254 1st Avenue), Brown's Delicatessen (1256 1st Avenue), Huey (hand laundry) (1260 1st Avenue), Log Hut Cafe (restaurant) (1264 1st Avenue), Hotel Wayne (1262 1st Avenue), The Log Hut (liquors) (1264 1st Avenue)
1960	Owl Electric (117 West A Street)
	Quon Mane (wholesaler (100 West B Street), New Western Hotel (106 West B Street), Wolf-Brown Inc. (110 West B Street), National Auto Glass Company (120 West B Street), Midas Muffler Shop (140 West B Street)
	Vacant (1202 to 1224 1st Avenue), Service Auto Park (parking lot) (1292 1st Avenue)
1965	Roy's Garage (1243 Front Street)
	Vacant (100 and 106 to 108 West B Street)
1970- 2009	City Operations Building (1222 1st Avenue)

	ni i n		
	Block B 1201, 1219, 1221, 1235, 1263, 1st Street/Avenue		
	1210, 1220, 1228, 1234, 1242, 1248, 1250, 1260, 1272 2 nd Street/Avenue		
102	101, 121 123, 139, 143, 1021 A Street 2, 104, 106, 114, 116, 124, 126, 128, 132, 134, 136, 138, 140, 1002, 1008 B Street		
	Langham Hotel (1219 1st Avenue)		
	Harvard Garage (1220 2 nd Avenue), Julian (plumber) (1228 2 nd Avenue), Shannon (restaurant) (1244 2 nd Avenue)		
1926	Hunter (drugstore) (102 B Street), Langham Hotel (104 B Street), Bradt (tea and coffee) (106 B Street), Nackenhorst (shoe repair) 114 B Street), Frick (barber) (116 B Street), O'Brien (cigars) (118 B Street), Meil (tailor) (124 B Street), Hotel Harvard (128 B Street), Pacific Auto Financing (132 B Street), Hall (typewriters) (134 B Street), Auto Gear & Supply (136 B Street), Associated Tire Dealers (138 B Street), SD Auto Tire Company (140 B Street)		
	Lagrand Apartments (1219 1st Avenue)		
	Knight (garage) (1220 2 nd Avenue), Julian (plumber) (1228 2 nd Avenue)		
1930	Marr's Drug Store (102 B Street), Langham Hotel (104 B Street), Bradt (tea and coffee)/San Diego Fire Equipment Company (106 B Street), Blanken & Company (salvage store)/Lippe (grinder)/Radio Salvage Store (114 B Street), Frick (barber) (116 B Street), Hall & Frank (vending machine) (124 B Street), Hotel Harvard (128 B Street), Pacific Auto Financing (132 B Street), Hall's Typewriter Service (134 B Street), Hale (auto parts) (136 B Street)		
	Lagrand Apartments (1219 1st Avenue)		
	Cox (tires) (1220 2 nd Avenue), Car (signs) (1228 2 nd Avenue), Davis (manufacturer's agent) (1244 2 nd Avenue)		
1936	Switzer & Robinson Service Station (139 A Street)		
	Cloyd's Pharmacy (102 B Street), Langham Hotel (104 B Street), Bradt/San Diego Fire Equipment Company (106 B Street), Lippe (grinder) (114 B Street), Frick (barber) (116 B Street), Hall (vending machine) (124 B Street), On Lee (laundry (126 B Street, Hotel Harvard (128 B Street), Davis (cleaners) (136 B Street), Toledo Scales Company (140 B Street)		
	Lagrand Apartments (1219 1st Avenue)		
1940	Cox (tires) (1220 2 nd Avenue), Davis (wholesale radios) (1228 2 nd Avenue), Par-Associates (auto loans) (1244 2 nd Avenue)		
	Switzer & Robinson Service Station (139 A Street)		
	Harris (restaurant) (102 B Street), Langham Hotel (104 B Street), Bradt (fire equipment) (106 B Street), Lippe (grinder) (114 B Street), Myers (tailor) (124 B Street), On Lee (laundry) (126 B Street, Hotel Harvard (128 East B Street), Kitean (cleaners) (136 B Street), Toledo Scales Company (140 B Street)		

	Lagrand Apartments (1219 1st Avenue)
	Cox (tires) (1220 2 nd Avenue), Davis (wholesale radios) (1228 2 nd Avenue), Johnson (scales) (1244 2 nd Avenue)
1945	Miller Service Station (139 A Street)
	Harris (restaurant) (102 East B Street), Langham Hotel (104 East B Street), San Diego Fire Equipment Company (106 East B Street), Hill (grinder) (114 East B Street), Fedderson (photographer) (116 East B Street), E O'Keefe (restaurant) (124 East B Street), Hotel Harvard (128 East B Street)
	Lagrand Apartments (1219 1st Avenue), Kash Auto Park (1233 1st Avenue)
	Mc Farland Building Company (1218 2 nd Avenue), Mc Farland (autos) (1220 2 nd Avenue), Electronic Equipment Distributors (1228 2 nd Avenue)
1950	Robinson Service Station (139 A Street)
	Harris (restaurant) (102 B Street), Langham Hotel (104 B Street), Monk (barber) (116 B Street), E O'Keefe (restaurant) (124 B Street), Hotel Harvard (128 B Street), Rubin & Son (newspaper distributor) (130 B Street), Turrentine (restaurant) (132 B Street), Harvard Café (134 B Street), Electronic Equipment Distributor (140 B Street)
	Downtown Auto Park (1243 to 1263 1st Avenue)
	Mc Farland Garage (1218 to 1220 2 nd Avenue), Electronic Equipment Distributors (1228 2 nd Avenue, Sunshine Coffee Shop (1244 2 nd Avenue)
1955	Larry's Service Station (139 A Street)
	Tent Café (102 B Street), Langham Hotel (104 B Street), Tailor's Rummage Sale (106 B Street), Fisher (real estate) (116 B Street), Ted's Sandwich Shop (124 B Street), Hotel Harvard (128 B Street), Tex's Barber Shop (130 B Street), Harvard Café (134 B Street), Electronic Equipment Distributor (140 B Street)
	Ace Auto Park (12431st Avenue)
1960	Bill's Camera Repair (1244 2 nd Avenue)
	Ace Auto Park (135 A Street)
1970- 2009	Concourse Parking (1265 1st Avenue)

Block C 1111, 1117, 1125, 1133, 1141, 1145, 1149, 1151, 1155, 1165 1st Street/Avenue 1102, 1116, 1128, 1140, 1152, 1154, 1156, 1158, 1160, 1166 2nd Street/Avenue 101,115, 129 131, 147, 1031 B Street 102, 110, 120, 122, 124, 130, 132, 136, 140, 144, 146, 148, 150, 1008, 1022, 1042 C Street		
	Roy Snider Autos (1125 1st Avenue), Sunset Electric Company (manufacturing) (1141 1st Avenue), United Ignition & Battery (1151 1st Avenue), Kavanagh & Johnson (autos) (1165 1st Avenue)	
1926	Savoy Garage (1116 2 nd Avenue), Federal Auto Wrecking & Tire Works (1128 2 nd Avenue), Motor Inn Garage (1140 2 nd Avenue)	
	Morton Tire Store (102 C Street), International Sales Company (tire sales) (110 East C Street), General Ignition (148 East C Street)	
	Robert's Garage (1125 1st Avenue), Dunlop Tire and Rubber Company (1165 1st Avenue)	
1930	Savoy Garage (1116 2 nd Avenue), Federal Auto Wrecking & Tire Works (1128 2 nd Avenue), Cooper (auto repair) (1140 2 nd Avenue), Aldrich Used Cars/Short (auto repair) (1160 2 nd Avenue), Brown (autos) (1166 2 nd Avenue)	
	Porter & Hunter (tire sales) (110 C Street), Robinson Engineering, Inc. (tires) (120 C Street), Bagby Service Station (132 C Street)	
1936	Paul's Savoy Garage (1117 1st Avenue), Bartlett (machine shop)/DeLemos/Hill (auto repair) (1125 1st Avenue), Wright Sound Equipment (1141 1st Avenue), Lewis (auto repair) (1151 1st Avenue), Dunlop Tire and Rubber Company (1165 1st Avenue)	
	Paul's Savoy Garage (1116 2 nd Avenue), Hertz Drive-Ur-Self Station, Inc. (auto rental) (1140 2 nd Avenue), U.S. Grant Radio & Battery Company (1166 2 nd Avenue)	
	Inch Paint Store (102 C Street), Elliott (trucking)/Pickering (tires) (110 C Street), Pep Boys (144 C Street)	
1940	Hill (welder) (1125 1st Avenue), Wright Sound Equipment (1141 1st Avenue), Paul Clark (auto dealer) (1165 1st Avenue)	
	Dorman Hotel Supply Company (1116 2 nd Avenue), Edwards (auto park) (1132 2 nd Avenue), Hertz Drive-Ur-Self Station, Inc. (auto rental) (1140 2 nd Avenue), Goldstein (tire repair) (1160 2 nd Avenue), Ceazen Tire, Inc. (1166 2 nd Avenue)	
	Inch Paint Store (102 C Street), Pickering (tires) (110 C Street), De Lemos (auto repair) (130 C Street), Pep Boys (144 C Street)	

1945	Gray Line Taxi (1125 1st Avenue), Johnson Advertising (1141 1st Avenue), Borland (sign painter/ Gaynon (auto repair) (1151 1st Avenue)	
	Dorman Hotel Supply Company (1116 2 nd Avenue), Edwards (auto park) (1132 2 nd Avenue) Hertz Drive-Ur-Self Station, Inc. (auto rental) (1140 2 nd Avenue), Rubin (newspaper distributor) (1160 2 nd Avenue), Ceazen Tire, Inc. (1166 2 nd Avenue)	
	Standard Brand Paint (115 B Street)	
	Inch Paint Store (102 C Street), Demangos (liquor) (118 C Street), Malo (tailor) (120 C Street), Pep Boys (144 C Street)	
	Nelson-Thomas Company (office furniture) (1151 1st Avenue)	
1950	Pep Boys (auto supplies) (1116 2 nd Avenue), Dort (auto rental) (1140 2 nd Avenue), Nelson-Thomas (office furniture) (1160 2 nd Avenue), Cantor Brothers (electrical appliance) (1166 2 nd Avenue)	
	Standard Brand Paint (115 B Street)	
	Mount Palomar Paint (102 C Street), Martin (war surplus store) (120 C Street), Pep Boys (144 C Street)	
	Nelson-Thomas Company (office furniture) (1125 1st Avenue), Colonial Silver Shop (1141 1st Avenue), Nelson-Thomas Company (office furniture) (1151 1st Avenue)	
1955	Union Title Insurance and Trust (parking) (1140 2 nd Avenue), Clinton's Men's Store (1166 2 nd Avenue)	
	Standard Brand Paint (115 B Street)	
	Inch Paint Store (102 C Street), Pep Boys (144 C Street)	
	Nelson-Thomas Company (office furniture) (1125 1st Avenue), Colonial Silver Shop (1141 1st Avenue), Nelson-Thomas Company (office furniture) (1151 1st Avenue), Sunset Merchandise Imports (1165 1st Avenue)	
1960	Service Auto Parks (parking) (1140 2 nd Avenue), Clinton's Men's Store (1166 2 nd Avenue)	
	Standard Brand Paint (115 B Street)	
	Pep Boys (144 C Street)	
1965- 2009	San Diego City Auditorium/Convention Center (Golden Hall)	
	Block D 1121 2 nd Street/Avenue	
	200, 202, 208, 212, 214, 216, 218, 222, C Street	
1926	Moynihan (autos) (208 C Street), Coleman Mortgage Company (214 C Street), Effie (restaurant) (218 C Street), Hewins Rubber Company (tires) (222 C Street)	
1930	Hudson-Essex Agency (autos) (208 C Street), Barnet (restaurant) (218 C Street), Kerber (cigars) (222 C Street)	

1936	Paul Clark Autos (208 C Street), Hampton (restaurant) (218 C Street), Kerber (cigars) (222 C Street)	
1940	Western Auto Supply (208 C Street)	
1945	Western Auto Supply (208 C Street)	
1950	Western Auto Supply (208 C Street)	
1955	Barney & Barney (208 C Street)	
1960	Parron-Hall (office supplies) (208 C Street)	
1965- 2009	San Diego City Hall/Administration Building (202 C Street)	

A summary table of historical land uses and features of potential concern is presented below. This summary is based on the historical research described above.

Addresses	Dates	Tenants		
	Block A			
1207 Front Street	1921-1930, 1950	Service station/automotive repair		
1243 Front Street	1950-1965	Automotive repair		
1271 Front Street`	1936-1950	Automotive repair/sales and service		
1260 1st Avenue	1926-1945	Dry cleaning/dye works		
119 West A Street	1950-1955	Dry cleaning		
102 West B Street	1926, 1950-1965	Tire repair/automotive body shop		
108 West B Street	1936, 1950-1956	Printer		
120 West B Street	1926	Automotive services		
140 West B Street	1926-1960	Automotive sales and service/muffler shop		
		Block B		
139 A Street	1936-1962	Gasoline service station		
136 B Street	1926-1940	Tire store/Automotive parts/cleaners		
138 B Street	1926	Tire store		
140 B Street	1926	Tire sales		
1220 2 nd Avenue	1926-1962	Automotive repair/sales and service/tire sales		
1235 1st Avenue	1950	Automotive sales		
Block C				
115 B Street	1945-1960	Paint store		
102 C Street	1921-1955	Tire sales/paint store		
110 C Street	1921-1940	Tire sales		
120 C Street	1921-1930	Tire sales		
130 C Street	1921, 1940	Automotive repair		

Addresses	Dates	Tenants
132 C Street	1921-1930	Gasoline service station
144 C Street	1921-1960	Automotive repair
148 C Street	1921-1926	Automotive repair
1117 1st Avenue	1921-1936	Automotive garage
1125 1st Avenue	1921-1959	Automotive garage
1151 1st Avenue	1921-1945	Automotive garage
1165 1st Avenue	1921-1959	Automotive garage
1116 2 nd Avenue	1921-1959	Automotive garage
1128 2 nd Avenue	1921-1930	Auto supplies/automotive dismantling
1140 2 nd Avenue	1921-1950	Automotive garage/car rental
1160 2 nd Avenue	1921-1940	Automotive sales and service/tire repair
1166 2 nd Avenue	1921-1959	Automotive sales/repair/tire repair/gas and oil
Block D		
1121 2 nd Avenue	1921, 1950	Automotive repair
208 C Street	1926-1955	Automotive repair/Western Auto
222 C Street	1926	Tire sales/repair

Because many of the dates listed above are based on a limited selection of historical resources, they are considered to be approximations only; the actual beginning/ending dates for many of the Site uses listed above may have been earlier or later than indicated.

With the exceptions of the reported presence of gasoline service stations, automotive repair, automotive sales and service facilities, dry cleaning facilities and dye works, automotive dismantling, and burn ash and/or metal-bearing fill (discussed below), no obvious historical facilities, features of concern, or land uses indicative of the use, storage, or generation of hazardous materials/wastes or petroleum products were found in the historical resources reviewed.

Please note that extensive earth work, possibly including soil export, was done as part of the development of the Civic Center Complex. The nature and extent of these development activities and the mitigation or effect o release(s), if any, from historical land use is unknown. In addition, due to the Site's developed status, Phase II investigation to assess possible historical releases may not be practical (e.g., due to building footprint and foundations). In making our Phase II recommendations, we have not attempted to account for these issues, but have instead assumed they could be addressed during a subsequent design phase.

Historical Automotive Dismantling Activities

Automotive dismantling activities reportedly occurred at the Site from prior to 1926 to prior to 1936. Based on SCS's experience, auto dismantling and recycling operations, particularly those

on unpaved areas, which we believe may have been the case for the Site, frequently have releases to soil as a result of day-to-day operations. Releases and soil impacts from gasoline, oil, solvents, antifreeze, and metals are not uncommon. And, while heavy end petroleum and metals impacts of the upper several feet of soil are common, it is not unusual to see impacts to deeper soil horizons, and groundwater if it is shallow. These impacts are usually associated with more mobile constituents of concern such as gasoline and solvents. Regulatory records are not available for this time period and SCS is unable to assess the potential that releases have occurred and a recognized environmental condition is present at the Site. SCS recommends a Phase II investigation and/or soil vapor survey to assess the possible presence and extent of releases, if any, as a result of this land use.

Historical Gasoline Service Station/Automotive Repair/Automotive Sales and Service Facility

Based on a review of historical resources, several gasoline service stations, automotive repair shops, and automotive sales and service facilities were reported to have been located at or adjacent to the Site. Based on SCS's experience, features of potential concern (FOPCs) (e.g., inground hydraulic lifts, wastewater clarifiers systems, and USTs) were often installed at gasoline service stations and automotive sales and service/repair facilities. Solvents, including chlorinated solvents, were often used to degrease parts and in automotive painting/auto body repair. Based on the number of reported facilities and our experience, there is a moderate likelihood of a recognized environmental condition as a result of these historical land uses

To assess whether any FOPCs are present in association with the former gas station or automotive service activities, SCS's recommends a geophysical survey be conducted in an attempt to determine whether any inground structures, such as USTs or lifts, remain at the Site. A Phase II soil and soil vapor sampling is recommended assess the possible presence and extent of releases, if any, as a result of this land use. Additional detailed research at the San Diego Historical Society may help target these investigations.

Dry Cleaning Facilities and Dye Works

Based on a review of historical resources, dry cleaning facilities and dye works were reportedly located at the Site from prior to circa 1926 to circa 1955. No regulatory records were available for the dry cleaning, which would indicate the use of hazardous materials, generation of hazardous waste, or releases to the subsurface. However, based on SCS's experience, dry cleaning facilities use and store tetrachloroethylene (PCE) or other halogenated solvents, generate waste (such as still bottoms and used filters), and often experience releases (to the soil, soil vapor, and/or groundwater). Although, based on available data, there are no known and reported releases in connection with these facilities, in our experience, over time, halogenated solvents have the ability to permeate flooring and building foundations, entering the subsurface soils and potentially impacting groundwater. It is not known what time frame is required for this to occur. Many property owners and lenders have established a Phase II sampling "trigger" of 5 to 7 years (i.e., dry cleaning facilities in operation over 5 years are subject to Phase II subsurface testing for the presence of PCE), and in some cases, as little as two years. Dry cleaners are interpreted to have occupied the Site for approximately 30 years. SCS believes that if these facilities used PCE, there is a moderate to high likelihood of subsurface impacts (and related

recognized environmental conditions), given the tendency for PCE to migrate through flooring and building foundations.

SCS recommends the collection and analysis of soil and soil vapor samples for volatile organic compounds (VOCs). If VOCs are present in the shallow soil vapor, a health risk assessment should be performed to assess possible health risk for future building occupants. If extensive grading, soil excavation, or off-Site soil export will occur during the proposed redevelopment of the Site, we recommend the collection and analysis of soil samples for VOCs (e.g., to protect workers and to know if exported soil will have to be handled and disposed of as a hazardous waste).

Burn Ash and/or Metal-bearing Fill

Based on SCS's experience with properties in older neighborhoods of San Diego, there is the potential for burned or incinerated ash from "backyard" incinerators or "burn pits" or metalbearing fill material to be present or mixed with the soil. Burn ash and/or metal-bearing fill material may contain high concentrations of contaminants of concern, notably certain metals (e.g., copper, lead, zinc, mercury, and cadmium).

The City of San Diego Report on Refuse Dumps (City Planning Commission, City of San Diego, California, Report of Refuse Dumps, Document Number 306491, dated January 1938) was reviewed. The Site was not interpreted to be located in the vicinity of any of the listed facilities. However, this is a limited list of well-documented or major burn dump locations. More typical is the use of vacant and residential properties for this purpose. Based on our historical review, the Site was interpreted to be developed with a vacant land and single-family residences from circa prior to 1887 to 1921.

Please note that based on a review of the DEH files, a voluntary assistance program was reportedly completed for a facility located 0.18 mile northwest of the Site (1550 Front Street) after burn ash and/or metal-bearing fill were encountered during a Phase II Environmental Site Assessment. A total of 99 tons of lead and burn ash were reportedly removed from the facility.

The enforcement actions requiring the remediation of burn ash or metal-bearing fill material at a property are typically driven by redevelopment and/or excavation as well as potential exposure concerns, if present. The Site grounds were observed to be covered with Site buildings and pavement. If the soil beneath the Site did contain burn ash or metal-bearing fill material, SCS judges that under normal circumstances (i.e., no redevelopment or excavation), there are no complete exposure pathways for direct dermal contact with, or ingestion or inhalation of, burn ash or metal-bearing fill material (if present).

Based on SCS's experience, if burn ash is present in soil, the likelihood of an enforced remediation is low as long as the soil remains undisturbed. However, if the burn ash or metal-bearing fill material is present, it would typically be considered a waste management issue if disturbed or particularly if the soil is exported. Any such disturbed materials should be handled, possibly as a hazardous waste, in accordance with appropriate laws and regulations.

If the Site is ever redeveloped (i.e., including the excavation and export of soil), SCS recommends a trenching or drilling program including soil sampling be conducted to assess the presence and volume of impacted soil, if any. Such assessment would ideally involve sampling of the shallow subsurface soil at the Site and subsequent analysis for typical burn ash constituents. Note, to the extent a geotechnical or fault investigational program will be conducted at the Site, SCS has found that a burn ash and/or metal-bearing fill material investigations can be efficiently combined with trenching for geotechnical purposes.

Please note that these qualitative opinions are based on SCS's experience and professional judgment. Our confidence in these opinions is limited and actual Site conditions may be different. Should you desire a confirmation of, or a higher degree of confidence in, these opinions, subsurface assessment activities would be required (e.g., soil sampling and analysis).

For convenience, these features of potential concern have been summarized in an attachment included in the Appendix.

Historical Site Vicinity Land Use

The following table provides a chronology of the apparent historical Site vicinity land uses as interpreted from a review of information from the sources referenced. Facilities interpreted to have likely stored and used hazardous materials or petroleum products, and/or generated hazardous waste are noted in bold text.

Year	Description	
	Block A	
	1305 Front Street, 1302 1st Street, and 102 to 148 West A Street (North)	
1926	Model Machine Shop (130 West A Street)	
1930	Lee Autos (1302 1st Avenue)	
1936	Lee Autos (1302 1st Avenue), California Plate & Window Glass Company (120 West A Street)	
1940	Lee Autos (1302 1st Avenue), California Plate & Window Glass Company (120 West A Street)	
1945	University of California (1302 1st Avenue)	
1950	Lee Autos (1302 1st Avenue)	
1955	Lee Autos (1302 1st Avenue)	
1960	Lee Autos (1302 1st Avenue)	
1965	Lee Autos (1302 1st Avenue)	
1950	None	
1975- 2009	Bank of California Plaza/110 Building (110 West A Street)	
Block B (see Historical Site Land Use section above) (East)		
	1165 Front Street, 1172 1st Avenue, and 101 to 147 West B Street (South)	
1926	Gavin & Company (1165 Front Street)	

Year	Description		
1930	Gavin & Company (1165 Front Street)		
1936	Residential		
1940	California Department of Employment/San Diego County Probation Department (1165 Front Street), Gray (gasoline service station) (101 West B Street)		
1945	California Department of Employment/San Diego County Probation Department (1165 Front Street), Gray (gasoline service station) (101 West B Street)		
1950	California Department of Employment/San Diego County Probation Department (1165 Front Street), Barrett (gasoline service station) (101 West B Street)		
1955	California Department of Employment/San Diego County Probation Department (1165 Front Street), Cox (gasoline service station) (101 West B Street)		
1960	California Department of Employment/San Diego County Probation Department (1165 Front Street), Gray (gasoline service station) (101 West B Street)		
1965	Ace Auto Park) (101 West B Street), California Department of Employment/San Diego County Probation Department (145 West B Street)		
1970 to 2009	Charter Oil Building (110 West C Street)/San Diego County Sheriff (1173 Front Street)		
	1200 to 1268 Front Street, 201 West A Street, and 200, 212 West B Street (West)		
1926	Gavin & Company (1165 Front Street)		
1930	Sterne Auto Accessories (1220 Front Street), Crowder Carburetors/Electrical (1224 Front Street), Keeler Auto Specialties (1228 Front Street), May (gasoline service station) (212 West B Street)		
1936	Crowder (auto electrical) (1224 Front Street), Ceazan Tires, Ltd. (200 West B Street)		
1940	Robinson (kennels) (1260 Front Street), Hawkinson Nu-Tread Tires. (200 West B Street)		
1945	Skinner (tires) (1224 Front Street), Stutz Enterprises (office) (200 West B Street)		
1950	Motorville Used Cars (1250 to 1268 Front Street)		
1955	Hyster & Company (1220 Front Street), Gray (used cars) (1250 Front Street), San Diego Hydromantic Transmission (200 West B Street)		
1960	San Diego Hydromantic Transmission (200 West B Street)		
1965- 2009	Parking		
	Block B		
1303 1 st Street, 1304 2 nd Street, and 100 to 148 A Street (North)			
1926	Residential		
1930	Residential		
1936	Residential		
1940	Residential		
1945	Lenox & Kettenhofer (used cars) (122 A Street)		

Year	Description				
1945	Marassi Motors (used cars) (122 A Street)				
1950	Marassi Motors (used cars) (122 A Street)				
1955	Marassi Motors (used cars) (122 A Street)				
1960	None listed				
1965- 2009	SDG&E/Sempra (offices) (101 Ash Street)				
	201, 205, 223 A Street, 202 B Street, and 1201 to1251 2 nd Avenue (East)				
1926	Pickford Tires (202 B Street)				
1930	Scritchfield (gasoline service station) (1251 2 nd Avenue), Calencia Wrought Iron (201 A Street), Pickford-Baker Auto Supply (202 B Street)				
1936	Calencia Wrought Iron (201 A Street), Scherer (auto financing) (200 B Street)				
1940	Calencia Wrought Iron (201 A Street), General Paint Company (202 B Street)				
1945	Rowland (auto park) (205 A Street), General Paint Company (202 B Street)				
1950	Kelly (auto park) (205 A Street), King Paint Company (202 B Street)				
1955	Medico-Dental Auto Park (205 A Street), King Paint Company (202 B Street)				
1960	Security First National Bank (offices) (201 A Street), Service Auto Park (205 A Street)				
1965	Security First National Bank (offices) (201 A Street), Service Auto Park (205 A Street), Security Pacific Bank Building (offices) (233 A Street)				
1970	Security First National Bank (offices) (201 A Street), Service Auto Park (205 A Street), Center City Building (offices) (233 A Street)				
1975	Bank of Tokyo (offices) (201 A Street), Center City Building (233 A Street)				
1980	Bank of Tokyo (offices) (201 A Street), Center City Building (233 A Street)				
1985	Lloyds Bank (offices) (201 A Street), Center City Building (233 A Street)				
1990	Kelsey-Jenney College (education) (201 A Street), Center City Building (offices) (233 A Street)				
1994	Kelsey-Jenney College (education) (201 A Street), Center City Building (offices) (233 A Street)				
1999	Kelsey-Jenney College (education) (201 A Street), Center City Building (offices) (233 A Street)				
2005- 2009	Kelsey-Jenney College (education) (201 A Street), Center City Building (offices) (233 A Street)				
Block C (see Historical Site Land Use section above) (South)					
	Block A (see Historical Site Land Use section above) (West)				

Block C					
Block B (see Historical Site Land Use section above) (North)					
	201, 215 B Street and 1101 to 1171 2 nd Avenue (East)				
1926	Persian Drive Garage (1127 2 nd Avenue), Conniry Autos (1145 2 nd Avenue), Dick (auto radiators) (1159 2 nd Avenue), Standard Motor Parts Company (1171 2 nd Avenue) Lee Tire Company (215 B Street), Moynihan Autos (208 C street)				
1930	Trousdale Auto Repair (1127 2 nd Avenue), Dorney (cigars) (1131 2 nd Avenue), Phillips Public Address Systems (1143 2 nd Avenue), United Parcel Service (1145 2 nd Avenue), Hanks Investment Company (1159 2 nd Avenue), Motor Vehicle Publishing House (1163 2 nd Avenue) Christian Science Meeting Room (1169 2 nd Avenue), Naylor Financial (1171 2 nd Avenue) Valley Rubber Supply Company (215 B Street), Hudson-Essex Agency (208 C street)				
1936	San Diego Shopping News Company (1127 to 1129 2 nd Avenue), Dunlop Tire & Rubber Company (1143 2 nd Avenue), United Parcel Service (1145 2 nd Avenue), Hanks Investment Company (1159 2 nd Avenue), Jasper (publisher) (1163 2 nd Avenue) Farmers Automobile Insurance Company (1167 2 nd Avenue) Pacific Auto Finance Company (201 B Street), Paul Clark Autos (208 C street)				
1940	San Diego Progress Journal (1127 to 1129 2 nd Avenue), Mercalf (garage) (1145 2 nd Avenue), Simplex Motor Auto Parts (1159 2 nd Avenue), Jasper (mailing service) (1163 2 nd Avenue) Mitos (restaurant) (1167 2 nd Avenue) Vacant (201 B Street), Western Auto Supply (208 C street)				
1945	San Diego Daily Journal (1127 2 nd Avenue), Smith (restaurant supply) (1145 2 nd Avenue), Jasper Mailing Service (1163 2 nd Avenue), Virginia Cafe (restaurant) (1167 2 nd Avenue) Pohl (radio representative) (211 B Street), Western Auto Supply (208 C street)				
1950	Waiters and Bartenders Union (1127 2 nd Avenue), Economy Auto Parts (1129 2 nd Avenue), Smith & Company(restaurant supply) (1145 2 nd Avenue), Jasper Mailing Service (1163 2 nd Street) Home Financing (201 B Street), Western Auto Supply (208 C street)				
1955	Waiters and Bartenders Union (1127 2 nd Avenue), Smith & Company (shipping department) (1129 2 nd Avenue), Smith & Company (restaurant supply) (1145 2 nd Avenue), Jasper Mailing Service (1163 2 nd Avenue) Cogswell Insurance Agency (201 B Street), Barney & Barney Insurance (208 C street)				
1960	Bud's Gym (1127 2 nd Avenue), Harbor Reproduction, Inc. (lithography) (1129 2 nd Avenue), Hall Lock & Safe Company (1145 2 nd Avenue), Jasper Mailing Service (1163 2 nd Avenue) Cogswell Insurance Agency (201 B Street), Parron-Hall Corporation (office supplies) (208 C street)				
1965- 2009	San Diego Civic Theater				
	1069 1st Avenue, 1060/1090 2nd Avenue, 101 to 147 C Street (South)				
1926	Border Rubber Company (tires) (115 C Street), Menke (cigars) (123 C Street)				
1930	Van Fleet & Durkee (gasoline service station) (1057 1st Avenue), Dort (auto rentals) (1060 2nd Avenue) Coppens (cigars) (123 C Street)				

1936	Richfield Service Station (1057 1st Avenue), Dort (auto rentals) (1060 2nd Avenue) Palmer (beer) (109 C Street), Sullivan (liquors) (115 C Street), Scofield (civil engineer) (119 C Street)			
1940	Dort (used cars) (1060 2 nd Avenue) Dyer (restaurant) (101 to 109 C Street), McMahon (cigars) (115 C Street)			
1945	Associated Photographic Studios (1060 2 nd Avenue) Dyer (restaurant) (101 C Street), Morrison (liquors) (123 C Street)			
1950	Eddie, Inc. (liquor) (101 C Street)			
1955	Hutsel (real estate) (1070 2 nd Avenue), Eddie's Club (liquor) (101 C Street)			
1960	Service Auto Parks (101 C Street)			
1965	Service Auto Parks (101 C Street)			
1970	Westgate Life Insurance Company (1057 1st Avenue)			
1975	Vacant (1057 1st Avenue)			
1980	National University (1057 1st Avenue), Executive Travel (127 C Street)			
1985	Executive Hotel (1055 1st Avenue), Executive Travel (127 C Street)			
1990	Executive Hotel (1055 1st Avenue), C Street Salon (127 C Street)			
1995	Executive Hotel (1055 1st Avenue), C Street Salon I (127 C Street)			
1999- 2009	Bristol Court Hotel (1055 1st Avenue), C Street Salon (127 C Street)			
	102 to 110 West C Street, 1147 Front Street, 1104 to 1160 1st Avenue (West)			
1926	Forrest Auto Repair (1132 1st Avenue), De Lannoy Auto Repair (1134 1st Avenue), Brown Auto Repair (1144 1st Avenue), Dupree Garage (1152 1st Avenue)			
1930	Paul and Riley (auto repair) (1134 1st Avenue), Dupree Garage (1152 1st Avenue) Western Auto Supply Company (102 West C Street)			
1936	Carnes (auto repair) (1144 1st Avenue), Payne (auto repair) (1152 1st Avenue) Western Auto Supply Company (102 West C Street)			
1940	Anderson (auto repair) (1134 1st Avenue), Smith Hotel and Bar Supplies (1144 1st Avenue), Black (auto repair) (1152 1st Avenue) Paris Inn Cafe (102 West C Street)			
1945	Paris Inn Cafe (102 West C Street)			
1950	California Department of Employment (1144 1st Avenue), Abbott Supply Company (street poster service) (1148 1st Avenue), Brown Baker (1147 Front Street) Kennedy (restaurant) (102 West C Street)			
1955	California Department of Employment (1144 1st Avenue), Johnson (outdoor advertising) (1148 1st Avenue) Paris Inn (restaurant) (102 West C Street)			
1960	Standard Brands Paint Company 1150 1st Avenue)			
1965	Service Auto Park (1120 1st Avenue), Ace Parking) (101 West B Street)			
1970	Service Auto Park (1120 1st Avenue)			
1975	Service Auto Park (1120 1st Avenue)			

1000	Floring to Control B. (Liter /110 Mont C. Control)			
1980	Electronics Capital Building (110 West C Street)			
1985	Electronics Capital Building (110 West C Street)			
1990	Electronics Capital Building (110 West C Street)			
1995	Electronics Capital Building (110 West C Street)			
1999- 2009	Charter Oil Building (110 West C Street)/San Diego County Sheriff (1173 Front Street)			
	Block D			
	1121 to 1127 2 nd Avenue (North) (See Block C East)			
	1100 to 1012 3 rd Avenue and 226 to 250 C Street (East)			
1926	Lewis (restaurant) (1100 3 rd Avenue), Freeberg (cigars) (1112 3 rd Avenue) Savoy Theater (226 C Street)			
1930	Lewis (restaurant) (1100 3 rd Avenue), Freeberg (cigars) (1112 3 rd Avenue) Savoy Theater (226 C Street)			
1936	Freeberg (cigars) (1112 3 rd Avenue) Savoy Theater (226 C Street)			
1940	Rumble (cigars) (1112 3 rd Avenue) Savoy Theater (230 C Street)			
1945	Standard Service Station (250 C Street)			
1950	Standard Service Station (250 C Street)			
1955	Standard Service Station (248 C Street)			
1960	Standard Service Station (248 C Street)			
1965- 2009	San Diego Civic Theater			
	201 to 223 C Street, 1055 2 nd Avenue (South)			
1926	Perfect Tire Shop (211 C Street), Hammon (restaurant) (211 C Street)			
1930	San Diego Leather & Finding Company (211 C Street), Thatcher (cigars) (219 C Street, Vidal (tailor) (223 C Street)			
1936	Jorgenson (fruit) (211 C Street), Sellers (restaurant) (215 C Street), Meers (cigars) (219 C Street, Vidal (tailor) (223 C Street)			
1940	Balason (grocer) (211 C Street), Michelfilder (restaurant) (215 C Street), Lambru (cigars) (219 C Street, Vidal (tailor) (223 C Street)			
1945	Balason (grocer) (211 C Street), George's Cafe (restaurant) (215 C Street), Lambru (cigars) (219 C Street, Vidal (tailor) (223 C Street)			
1950	George's Cafe (restaurant) (215 C Street), Balason (grocer) (219 C Street, Glavas) (card room) (223 C Street)			
1955	G S Cafe (restaurant) (215 C Street), Uneda (market) (219 C Street), Tex's Card Room (223 C Street)			
1960	U.S. Marine Corps Recruiting Station (211 C Street), Tasty Food Cafe (restaurant) (215 C Street), Uneda (market) (219 C Street), LaMarr Card Room (223 C Street)			

Block C (see Historical Site Land Use section above) (West)				
1970- 2009	Little America Westgate Hotel (1055 2 nd Avenue)			
1965	Tasty Food Café (restaurant) (215 C Street), Uneda (market) (219 C Street)			

A summary table of historical Site vicinity land uses and features of potential concern is presented below. This summary is base on the historical research described above.

Addresses	Dates	Tenants
122 A Street	1945-1965	Used car sales
101 West B Street	1940-1960	Gasoline service station
202 B Street	1926-1955	Tire repair/automotive supply/paint store
102 West C Street	1926-1950	Automotive sales and service/Auto supply
250 C Street	1945-1960	Gasoline service station
1220-1224 Front Street	1930-1955	Automotive repair/sales and service Tire repair
1057 1st Avenue	1930-1936	Gasoline service station
1132-1134 1st Avenue	1926-1940	Automotive repair
1152 1st Avenue	1926-1940	Automotive repair
1302 1st Avenue	1930-1965	Automobile sales and service
1127 2 nd Avenue	1926-1930	Automotive repair
1143-1145 2 nd Avenue	1926-1940	Automotive sales and repair/tire repair

With the exceptions of the possible presence of burn ash and/or metal-bearing fill (discussed above), and historical facilities known to store/use hazardous materials or petroleum products and generate hazardous waste (e.g., gasoline service stations, automotive repair shops, automotive sales and service facilities, and paint stores), no obvious historical facilities, features of concern, or land uses indicative of the use, storage, or generation of hazardous materials/wastes or petroleum products were found in the historical resources reviewed.

<u>Historical Gasoline Service Station/Automotive Repair/Automotive Sales and Service Facility/Paint Store</u>

Based on a review of historical resources, a gasoline service station, automotive repair shops, automotive sales and service facilities, and paint stores were reported to have been located adjacent to the Site. Based on a review of other available sources (e.g., regulatory databases), no information was available in connection with the operations of these facilities. Based on the limited information available regarding possible releases from these facilities, SCS is unable to assess the likelihood that a recognized environmental condition exists at the Site as a result of the reported presence of historical gasoline service station, automotive repair shops, and automotive sales and service facilities adjacent to the Site. However, there is a potential that releases from

this facilities may have migrated onto the Site resulting in a potential historical recognized environmental condition at the Site.

For convenience, these features of potential concern have been summarized in an attachment (Summary Table of Known and Suspected Recognized Environmental Conditions) included in the Appendix.

As noted in the Historical Land Use section above, these qualitative opinions are based on SCS's experience and professional judgment. Our confidence in these opinions is limited and actual Site conditions may be different. Should you desire a confirmation of, or a higher degree of confidence in, these opinions, subsurface assessment activities would be required.

DATA GAPS IN CONNECTION WITH THE HISTORICAL SITE LAND USE

Readily available historical information was not available prior to 1921. Thus, we are unable to determine the Site usage from the date of first development as recommended by ASTM. Based on our experience and available historical information, the Site was interpreted to have possibly first been developed for residential use.

Findings and Opinions—Historical Site and Site Vicinity Land Use

Based on a review of historical resources and with the possible exceptions below, there is a low likelihood that a recognized environmental condition exists at the Site as a result of a release of hazardous materials/wastes or petroleum products from a known or interpreted historical Site or Site vicinity land use.

Please note that extensive earth work, possibly including soil export, was done as part of the development of the Civic Center Complex. The nature and extent of these development activities and the mitigation or effect o release(s), if any, from historical land use is unknown. In addition, due to the Site's developed status, Phase II investigation to assess possible historical releases may not be practical (e.g., due to building footprint and foundations). In making our Phase II recommendations, we have not attempted to account for these issues, but have instead assumed they could be addressed during a subsequent design phase.

Historical Automotive Dismantling Activities

Automotive dismantling activities reportedly occurred at the Site from prior to 1926 to prior to 1936. Based on SCS's experience, auto dismantling and recycling operations, particularly those on unpaved areas, which we believe may have been the case for the Site, frequently, have releases to soil as a result of day-to-day operations. Releases and soil impacts from gasoline, oil, solvents, antifreeze, and metals are not uncommon. And, while heavy end petroleum and metals impacts of the upper several feet of soil are common, it is not unusual to see impacts to deeper soil horizons, and groundwater if it is shallow. These impacts are usually associated with more mobile constituents of concern such as gasoline and solvents. Regulatory records are not available for this time period and SCS is unable to assess the potential that releases have

Findings and Opinions—Historical Site and Site Vicinity Land Use

occurred and a recognized environmental condition is present at the Site. SCS recommends a Phase II investigation and/or soil vapor survey to assess the possible presence and extent of releases, if any, as a result of this land use.

Historical Gasoline Service Station/Automotive Repair/Automotive Sales and Service Facility

Based on a review of historical resources, several gasoline service stations, automotive repair shops, and automotive sales and service facilities were reported to have been located at or adjacent to the Site. Based on SCS's experience, features of potential concern (FOPCs) (e.g., inground hydraulic lifts, wastewater clarifiers systems, and USTs) were often installed at gasoline service stations and automotive sales and service/repair facilities. Solvents, including chlorinated solvents, were often used to degrease parts and in automotive painting/auto body repair. Based on the number of reported facilities and our experience, there is a moderate likelihood of a recognized environmental condition as a result of these historical land uses

To assess whether any FOPCs are present in association with the former gas station or automotive service activities, SCS's recommends a geophysical survey be conducted in an attempt to determine whether any inground structures, such as USTs or lifts, remain at the Site. A Phase II soil and soil vapor sampling is recommended assess the possible presence and extent of releases, if any, as a result of this land use. Additional detailed research at the San Diego Historical Society may help target these investigations.

Dry Cleaning Facilities and Dye Works

Based on a review of historical resources, dry cleaning facilities and dye works were reportedly located at the Site from prior to circa 1926 to circa 1955. No regulatory records were available for the dry cleaning, which would indicate the use of hazardous materials, generation of hazardous waste, or releases to the subsurface. However, based on SCS's experience, dry cleaning facilities use and store tetrachloroethylene (PCE) or other halogenated solvents, generate waste (such as still bottoms and used filters), and often experience releases (to the soil, soil vapor, and/or groundwater). Although, based on available data, there are no known and reported releases in connection with these facilities, in our experience, over time, halogenated solvents have the ability to permeate flooring and building foundations, entering the subsurface soils and potentially impacting groundwater. It is not known what time frame is required for this to occur. Many property owners and lenders have established a Phase II sampling "trigger" of 5 to 7 years (i.e., dry cleaning facilities in operation over 5 years are subject to Phase II subsurface testing for the presence of PCE), and in some cases, as little as two years. Dry cleaners are interpreted to have occupied the Site for approximately 30 years. SCS believes that if these facilities used PCE, there is a moderate to high likelihood subsurface impacts and related recognized environmental conditions, given the tendency for PCE to migrate through flooring and building foundations.

SCS recommends the collection and analysis of soil vapor samples for volatile organic compounds (VOCs). If VOCs are present in the shallow soil vapor, a health risk assessment should be performed to assess possible health risk for future building occupants. If extensive

Findings and Opinions—Historical Site and Site Vicinity Land Use

grading, soil excavation, or off-Site soil export will occur during the proposed redevelopment of the Site, we recommend the collection and analysis of soil samples for VOCs (e.g., to protect workers and to know if exported soil will have to be handled and disposed of as a hazardous waste).

Burn Ash and/or Metal-bearing Fill

Based on SCS's experience with properties in older neighborhoods of San Diego, there is the potential for burned or incinerated ash from "backyard" incinerators or "burn pits" or metal-bearing fill material to be present or mixed with the soil. Burn ash and/or metal-bearing fill material may contain high concentrations of contaminants of concern, notably certain metals (e.g., copper, lead, zinc, mercury, and cadmium).

The Site was not interpreted to be located in the vicinity of any of the listed refuse dump. More typical is the use of vacant and residential properties for this purpose. Based on SCS's historical review, the Site was interpreted to be developed with a vacant land and single-family residences from circa prior to 1887 to 1921.

Please note that based on a review of the DEH files, a voluntary assistance program was reportedly completed for a facility located 0.18 mile northwest of the Site (1550 Front Street) after burn ash and/or metal-bearing fill were encountered during a Phase II Environmental Site Assessment. A total of 99 tons of lead and burn ash were reportedly removed from the facility.

The enforcement actions requiring the remediation of burn ash or metal-bearing fill material at a property are typically driven by redevelopment and/or excavation as well as potential exposure concerns, if present. The Site grounds were observed to be covered with Site buildings and pavement. If the soil beneath the Site did contain burn ash or metal-bearing fill material, SCS judges that under normal circumstances (i.e., no redevelopment or excavation), there are no complete exposure pathways for direct dermal contact with, or ingestion or inhalation of, burn ash or metal-bearing fill material (if present).

Based on SCS's experience, if burn ash is present in soil, the likelihood of an enforced remediation is low as long as the soil remains undisturbed. However, if the burn ash or metal-bearing fill material is present, it would typically be considered a waste management issue if disturbed or particularly if the soil is exported. Any such disturbed materials should be handled, possibly as a hazardous waste, in accordance with appropriate laws and regulations.

Based on the available data, SCS is unable to assess with confidence the likelihood that burn ash or metal-bearing fill material is present at the Site. However, we understand that the Site might be redeveloped including soil possible soil excavation.

If the Site is ever redeveloped (i.e., including the excavation and export of soil), SCS recommends a trenching or drilling program including soil sampling be conducted to assess the presence and volume of impacted soil, if any. Such assessment would ideally involve sampling

Findings and Opinions—Historical Site and Site Vicinity Land Use

of the shallow subsurface soil at the Site and subsequent analysis for typical burn ash constituents. Note, to the extent a geotechnical or fault investigational program will be conducted at the Site, SCS has found that a burn ash and/or metal-bearing fill material investigations can be efficiently combined with trenching for geotechnical purposes.

5 CONCLUSIONS AND RECOMMENDATIONS

This Assessment has been conducted by an environmental professional whose qualifications were made known to the Client. The conclusions and recommendations presented below are based on the review of readily available data obtained as part of this Assessment, current regulatory guidelines, the Site and Site vicinity reconnaissance, and SCS's experience.

SCS has performed a Phase I Environmental Site Assessment of Assessor Parcel Number (APN) 533-433-28 (with the Exception of the Civic Theater Portion of the Parcel Adjacent to Third Avenue,) 1222 1st Avenue and 202 C Street, San Diego, California in general conformance with the American Society for Testing and Materials (ASTM) Standard Practice for Phase I Environmental Site Assessment Process E 1527-05 and the Environmental Protection Agency (EPA), 40 CFR Part 312, Standards and Practices for All Appropriate Inquiries; Final Rule (AAI). Any exceptions to, or deletions from, the ASTM and AAI Scope of Work were previously described in this Report where applicable.

A summary of the conclusions and recommendations are also included in the Summary Table of Known and Suspected Recognized Environmental Conditions included in the report after the figures. Please note that extensive earth work, possibly including soil export, was done as part of the development of the Civic Center Complex. The nature and extent of these development activities and the mitigation or effect o release(s), if any, from historical land use is unknown. In addition, due to the Site's developed status, Phase II investigation to assess possible historical releases may not be practical (e.g., due to building footprint and foundations). In making our Phase II recommendations, we have not attempted to account for these issues, but have instead assumed they could be addressed during a subsequent design phase.

With the possible exceptions below, there is a low likelihood that recognized environmental conditions are present at the Site as a result of the current or historical Site land use or from a known and reported off-Site source.

Diesel Fuel Release

As noted in the DEH File Review section above, diesel fuel releases from the UST adjacent to Building A (1222 1st Avenue) was reported. Based on the reported releases in

Phase I Environmental Site Assessment 55

⁸ SCS declares that, to the best of our professional knowledge and belief, the reviewer meets the definition of Environmental Professional as defined in §312.10 of 40 CFR 312 and we have the specific qualifications based on education, training, and experience to assess a property of the nature, history, and setting of the subject property. We have developed and performed the All Appropriate Inquiries in conformance with the standards and practices set forth in 40 CFR Part 312. The qualifications of the report preparers are included in the Appendix.

connection with the UST system, there is a potential that a current recognized environmental condition may exists at the Site. In addition, SCS understands that the Site may be redeveloped. If this UST is removed in connection with redevelopment, there is a potential that diesel-bearing soil may be encountered during redevelopment. SCS recommends the collection of soil samples (to determine if a release has occurred). In addition, based on their interpreted location (adjacent to Building A), SCS recommends the collection of soil samples (to determine if a release has occurred) and soil vapor samples (to determine the potential for health risk due to possible vapor intrusion into Building A).

Historical Automotive Dismantling Activities

Automotive dismantling activities reportedly occurred at the Site from prior to 1926 to prior to 1936. Based on SCS's experience, auto dismantling and recycling operations, particularly those on unpaved areas, which we believe may have been the case for the Site, frequently, have releases to soil as a result of day-to-day operations. Releases and soil impacts from gasoline, oil, solvents, antifreeze, and metals are not uncommon. And, while heavy end petroleum and metals impacts of the upper several feet of soil are common, it is not unusual to see impacts to deeper soil horizons, and groundwater if it is shallow. These impacts are usually associated with more mobile constituents of concern such as gasoline and solvents. Regulatory records are not available for this time period and SCS is unable to assess the potential that releases have occurred and a recognized environmental condition is present at the Site. SCS recommends a Phase II investigation and/or soil vapor survey to assess the possible presence and extent of releases, if any, as a result of this land use.

Historical Gasoline Service Station/Automotive Repair/Automotive Sales and Service Facility

Based on a review of historical resources, several gasoline service stations, automotive repair shops, and automotive sales and service facilities were reported to have been located at or adjacent to the Site. Based on SCS's experience, features of potential concern (FOPCs) (e.g., inground hydraulic lifts, wastewater clarifiers systems, and USTs) were often installed at gasoline service stations and automotive sales and service/repair facilities. Solvents, including chlorinated solvents, were often used to degrease parts and in automotive painting/auto body repair. Based on the number of reported facilities and our experience, there is a moderate likelihood of a recognized environmental condition as a result of these historical land uses

To assess whether any FOPCs are present in association with the former gas station or automotive service activities, SCS's recommends a geophysical survey be conducted in an attempt to determine whether any inground structures, such as USTs or lifts, remain at the Site. A Phase II soil and soil vapor sampling is recommended assess the possible presence and extent of releases, if any, as a result of this land use. Additional detailed research at the San Diego Historical Society may help target these investigations.

Dry Cleaning Facilities and Dye Works

Based on a review of historical resources, dry cleaning facilities and dye works were reportedly located at the Site from prior to circa 1926 to circa 1955. No regulatory records were available for the dry cleaning, which would indicate the use of hazardous materials, generation of hazardous waste, or releases to the subsurface. However, based on SCS's experience, dry cleaning facilities use and store tetrachloroethylene (PCE) or other halogenated solvents, generate waste (such as still bottoms and used filters), and often experience releases (to the soil, soil vapor, and/or groundwater). Although, based on available data, there are no known and reported releases in connection with these facilities, in our experience, over time, halogenated solvents have the ability to permeate flooring and building foundations, entering the subsurface soils and potentially impacting groundwater. It is not known what time frame is required for this to occur. Many property owners and lenders have established a Phase II sampling "trigger" of 5 to 7 years (i.e., dry cleaning facilities in operation over 5 years are subject to Phase II subsurface testing for the presence of PCE), and in some cases, as little as two years. Dry cleaners are interpreted to have occupied the Site for approximately 30 years. SCS believes that if these facilities used PCE, there is a moderate to high likelihood subsurface impacts and related recognized environmental conditions, given the tendency for PCE to migrate through flooring and building foundations.

SCS recommends the collection and analysis of soil vapor samples for volatile organic compounds (VOCs). If VOCs are present in the shallow soil vapor, a health risk assessment should be performed to assess possible health risk for future building occupants. If extensive grading, soil excavation, or off-Site soil export will occur during the proposed redevelopment of the Site, we recommend the collection and analysis of soil samples for VOCs (e.g., to protect workers and to know if exported soil will have to be handled and disposed of as a hazardous waste).

Burn Ash and/or Metal-bearing Fill

Based on SCS's experience with properties in older neighborhoods of San Diego, there is the potential for burned or incinerated ash from "backyard" incinerators or "burn pits" or metal-bearing fill material to be present or mixed with the soil. Burn ash and/or metal-bearing fill material may contain high concentrations of contaminants of concern, notably certain metals (e.g., copper, lead, zinc, mercury, and cadmium).

The Site was not interpreted to be located in the vicinity of any of the listed refuse dump. More typical is the use of vacant and residential properties for this purpose. Based on SCS's historical review, the Site was interpreted to be developed with a vacant land and single-family residences from circa prior to 1887 to 1921.

Please note that based on a review of the DEH files, a voluntary assistance program was reportedly completed for a facility located 0.18 mile northwest of the Site (1550 Front Street) after burn ash and/or metal-bearing fill were encountered during a Phase II

Environmental Site Assessment. A total of 99 tons of lead and burn ash were reportedly removed from the facility.

The enforcement actions requiring the remediation of burn ash or metal-bearing fill material at a property are typically driven by redevelopment and/or excavation as well as potential exposure concerns, if present. The Site grounds were observed to be covered with Site buildings and pavement. If the soil beneath the Site did contain burn ash or metal-bearing fill material, SCS judges that under normal circumstances (i.e., no redevelopment or excavation), there are no complete exposure pathways for direct dermal contact with, or ingestion or inhalation of, burn ash or metal-bearing fill material (if present).

Based on SCS's experience, if burn ash is present in soil, the likelihood of an enforced remediation is low as long as the soil remains undisturbed. However, if the burn ash or metal-bearing fill material is present, it would typically be considered a waste management issue if disturbed or particularly if the soil is exported. Any such disturbed materials should be handled, possibly as a hazardous waste, in accordance with appropriate laws and regulations.

Based on the available data, SCS is unable to assess with confidence the likelihood that burn ash or metal-bearing fill material is present at the Site. However, we understand that the Site might be redeveloped including soil possible soil excavation.

If the Site is ever redeveloped (i.e., including the excavation and export of soil), SCS recommends a trenching or drilling program including soil sampling be conducted to assess the presence and volume of impacted soil, if any. Such assessment would ideally involve sampling of the shallow subsurface soil at the Site and subsequent analysis for typical burn ash constituents. Note, to the extent a geotechnical or fault investigational program will be conducted at the Site, SCS has found that a burn ash and/or metal-bearing fill material investigations can be efficiently combined with trenching or drilling for geotechnical purposes.

6 REPORT USAGE AND FUTURE SITE CONDITIONS

This Report is intended for the sole usage of the Client and other parties designated by SCS. The methodology used during this Assessment was in general conformance with the requirements of the Client and the specifications and limitations presented in the Agreement between the Client and SCS. This Report contains information from a variety of public and other sources, and SCS makes no representation or warranty about the accuracy, reliability, suitability, or completeness of the information. Any use of this Report, whether by the Client or by a third party, shall be subject to the provisions of the Agreement between the Client and SCS. Any misuse of or reliance upon the Report shall be without risk or liability to SCS.

Phase I Environmental Site Assessments are qualitative, not comprehensive, in nature and may not identify all environmental problems or eliminate all risk. For every property, but especially for properties in older downtown or urban areas, it is possible for there to be unknown,

unreported recognized environmental conditions, underground storage tanks, or other features of concern that might become apparent through demolition, construction, or excavation activities, etc. In addition, the scope of services for this project was limited to those items specifically named in the scope of services for this Report. Environmental issues not specifically addressed in the scope of services for this project are not included in this Report.

Land use, condition of the properties within the Site, and other factors may change over time. The information and conclusions of this Report are judged to be relevant at the time the work described in this Report was conducted. This Report should not be relied upon to represent future Site conditions unless a qualified consultant familiar with the practice of Phase I Environmental Site Assessments in San Diego County is consulted to assess the necessity of updating this Report.

The property owners at the Site are solely responsible for notifying all governmental agencies and the public of the existence, release, or disposal of any hazardous materials/wastes or petroleum products at the Site, whether before, during, or after the performance of SCS services. SCS assumes no responsibility or liability for any claim, loss of property value, damage, or injury that results from hazardous materials/wastes or petroleum products being present or encountered within the Site.

Although this Assessment has attempted to assess the likelihood that the Site has been impacted by a hazardous material/waste release, potential sources of impact may have escaped detection for reasons that include, but are not limited to: 1) inadequate or inaccurate information rightfully provided to SCS by third parties, such as public agencies and other outside sources; 2) the limited scope of this Assessment; and 3) the presence of undetected, unknown, or unreported environmental releases.

7 LIKELIHOOD STATEMENTS

Statements of "likelihood" have been made in this report. Likelihood statements are based on professional judgments of SCS. The term "likelihood," as used herein, pertains to the probability of a match between the prediction for an event and its actual occurrence. The likelihood statement assigns a measure for a "degree of belief" for the match between the prediction for the event and the actual occurrence of the event.

The likelihood statements in this Report are made qualitatively (expressed in words). The qualitative terms can be approximately related to quantitative percentages. The term "low likelihood" is used by SCS to approximate a percentage range of 10 to 20 percent; the term "moderate likelihood" refers to an approximate percentage range of 40 to 60 percent; and the term "high likelihood" refers to an approximate percentage range of 80 to 90 percent.

8 SPECIAL CONTRACTUAL CONDITIONS BETWEEN USER AND ENVIRONMENTAL PROFESSIONAL

There were no special contractual conditions between the user of this Assessment and the environmental professional, SCS.

9 ENDNOTES

ⁱ Site reconnaissance conducted by Harry Bishop and Cristobal Ramirez (SCS) on November 17, 2009.

ii Records request - County of San Diego Department of Environmental Health by Harry Bishop (SCS) on November 6, 2009.

iii Information provided by Client.

iv Information provided by Client.

^v Nationwide Environmental Title Research (NETR) report dated December 4, 2009.


vi Site vicinity reconnaissance conducted by Harry Bishop and Cristobal Ramirez (SCS) on November 17, 2009.

vii FirstSearch Technologies Corporation, 2009, Site Assessment Report: Unpublished report prepared for address 202 C Street, dated November 13, 2009.

viii Lawrence Livermore National Laboratory Report, Methyl Tertiary Butyl Ether (MTBE) Impacts to California Groundwater, dated March 25, 1999.

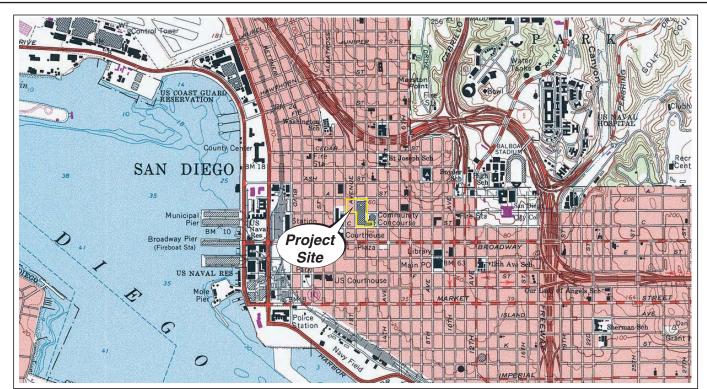
^{ix} Lawrence Livermore National Laboratory Report, Recommendations to Improve the Cleanup Process for California's Leaking Underground Fuel Tanks (LUFTs), dated October 16, 1995.

^x California Division of Oil and Gas (DOG) Regional Wildcat Map W1-7, September 19, 1998.





REGIONAL SITE LOCATION

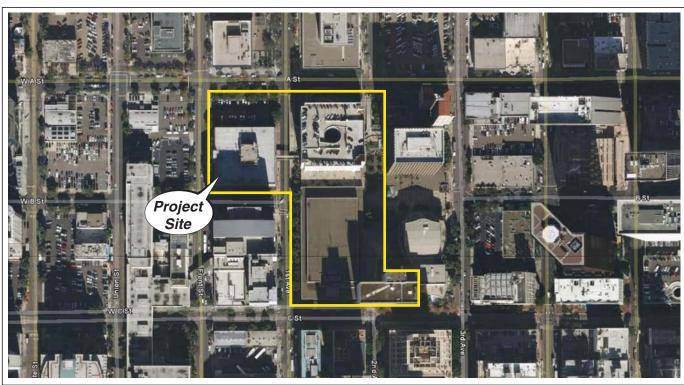


U.S.G.S. 7.5 Minute Quadrangle map Point Loma, California - 1977. Photo revised 1982.

North

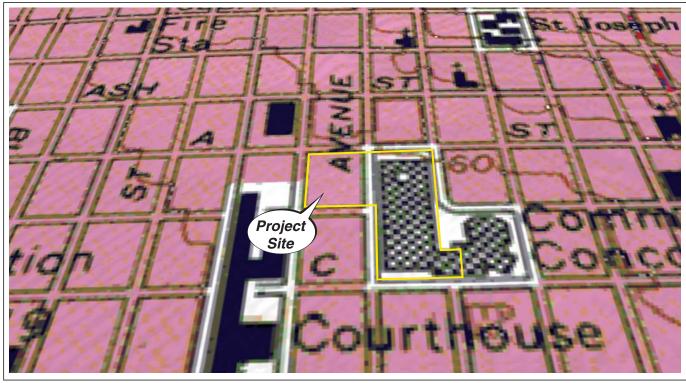
2-DIMENSIONAL SITE LOCATION





Google Earth Aerial Photograph San Diego, California - January 2008

SITE AERIAL PHOTOGRAPH



U.S.G.S. 7.5 Minute Quadrangle map Point Loma, California - 1977. Photo revised 1982.

3-DIMENSIONAL SITE LOCATION

SCS ENGINEERS

Environmental Consultants 8799 Balboa Avenue, Suite 290 San Diego, California 92123

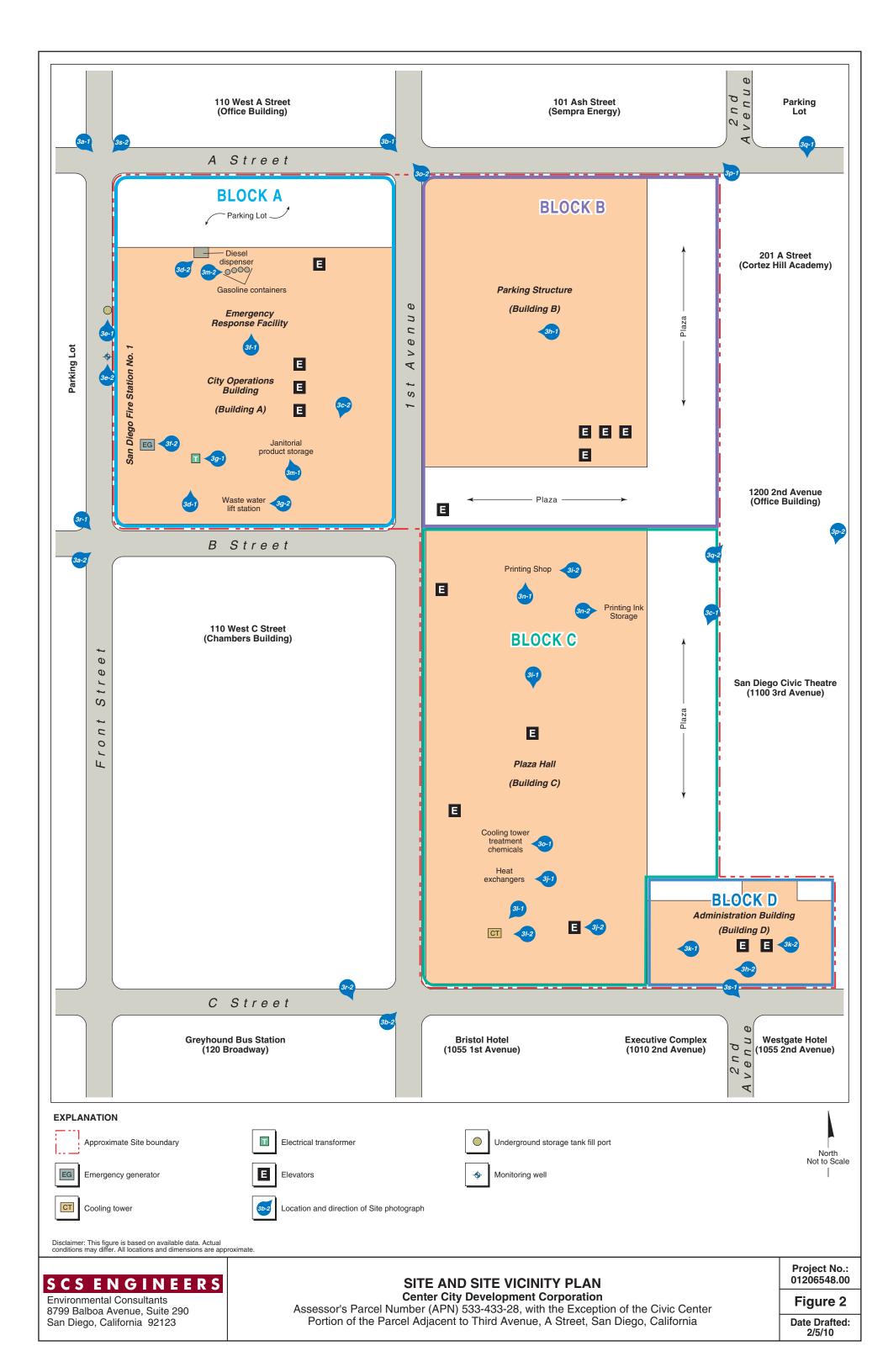
4-WAY SITE LOCATION MAP

Center City Development Corporation
Assessor's Parcel Number (APN) 533-433-28, with the Exception of the Civic Center Portion of the Parcel Adjacent to Third Avenue, A Street, San Diego, California

Project No.: 01206548.00

North (Not to scale)

Figure 1





1) View of Block A looking southeast.



2) View of Block A looking northeast.

Environmental Consultants 8799 Balboa Avenue, Suite 290 San Diego, California 92123

PHOTOGRAPHIC PLATE

Center City Development Corporation

Assessor's Parcel Number (APN) 533-433-28, with the Exception of the Civic Center Portion of the Parcel Adjacent to Third Avenue, A Street, San Diego, California

Project No.: 01206548.00

Figure 3a



1) View of Block B looking southeast.



2) View of Block C looking northeast.

Environmental Consultants 8799 Balboa Avenue, Suite 290 San Diego, California 92123

PHOTOGRAPHIC PLATE

Center City Development Corporation

Assessor's Parcel Number (APN) 533-433-28, with the Exception of the Civic Center Portion of the Parcel Adjacent to Third Avenue, A Street, San Diego, California

Project No.: 01206548.00

Figure 3b



1) View of Block C/D looking southwest.



2) View of typical office area (Building A).

Environmental Consultants 8799 Balboa Avenue, Suite 290 San Diego, California 92123

PHOTOGRAPHIC PLATE

Center City Development Corporation

Assessor's Parcel Number (APN) 533-433-28, with the Exception of the Civic Center Portion of the Parcel Adjacent to Third Avenue, A Street, San Diego, California

Project No.: 01206548.00

Figure 3c



1) Typical view of fire station (Building A).



2) View of diesel dispenser (Building A).

Environmental Consultants 8799 Balboa Avenue, Suite 290 San Diego, California 92123

PHOTOGRAPHIC PLATE

Center City Development Corporation

Assessor's Parcel Number (APN) 533-433-28, with the Exception of the Civic Center Portion of the Parcel Adjacent to Third Avenue, A Street, San Diego, California

Project No.: 01206548.00

Figure 3d



1) View of diesel underground storage tank fill port in sidewalk (Building A).



2) View of monitoring well in sidewalk (Building A).

Environmental Consultants 8799 Balboa Avenue, Suite 290 San Diego, California 92123

PHOTOGRAPHIC PLATE

Center City Development Corporation

Assessor's Parcel Number (APN) 533-433-28, with the Exception of the Civic Center Portion of the Parcel Adjacent to Third Avenue, A Street, San Diego, California

Project No.: 01206548.00

Figure 3e



1) Typical view of emergency response facility (Building A, basement).



2) View of emergency diesel generator (Building A, basement).

Environmental Consultants 8799 Balboa Avenue, Suite 290 San Diego, California 92123

PHOTOGRAPHIC PLATE Center City Development Corporation

Assessor's Parcel Number (APN) 533-433-28, with the Exception of the Civic Center Portion of the Parcel Adjacent to Third Avenue, A Street, San Diego, California

Project No.: 01206548.00

Figure 3f



1) Typical view of electrical transformer (Building A, basement).



2) View of waste water lift station (Building A, basement).

Environmental Consultants 8799 Balboa Avenue, Suite 290 San Diego, California 92123

PHOTOGRAPHIC PLATE Center City Development Corporation

Assessor's Parcel Number (APN) 533-433-28, with the Exception of the Civic Center Portion of the Parcel Adjacent to Third Avenue, A Street, San Diego, California

Project No.: 01206548.00

Figure 3g



1) Typical view of parking area (Building B).



2) Typical view of lobby (Building D).

Environmental Consultants 8799 Balboa Avenue, Suite 290 San Diego, California 92123

PHOTOGRAPHIC PLATE

Center City Development Corporation

Assessor's Parcel Number (APN) 533-433-28, with the Exception of the Civic Center Portion of the Parcel Adjacent to Third Avenue, A Street, San Diego, California

Project No.: 01206548.00

Figure 3h



1) Typical view of convention hall auditorium (Building C).



2) Typical view of printing facility (Building C).

Environmental Consultants 8799 Balboa Avenue, Suite 290 San Diego, California 92123

PHOTOGRAPHIC PLATE

Center City Development Corporation

Assessor's Parcel Number (APN) 533-433-28, with the Exception of the Civic Center Portion of the Parcel Adjacent to Third Avenue, A Street, San Diego, California

Project No.: 01206548.00

Figure 3i



1) Typical view of heating/cooling system (Building C, basement).



2) Typical view of elevator room (Building C, basement).

Environmental Consultants 8799 Balboa Avenue, Suite 290 San Diego, California 92123

PHOTOGRAPHIC PLATE

Center City Development Corporation


Assessor's Parcel Number (APN) 533-433-28, with the Exception of the Civic Center Portion of the Parcel Adjacent to Third Avenue, A Street, San Diego, California

Project No.: 01206548.00

Figure 3j



1) Typical view of council room (Building D).



2) Typical view of elevator room (Building D, roof).

Environmental Consultants 8799 Balboa Avenue, Suite 290 San Diego, California 92123

PHOTOGRAPHIC PLATE

Center City Development Corporation

Assessor's Parcel Number (APN) 533-433-28, with the Exception of the Civic Center Portion of the Parcel Adjacent to Third Avenue, A Street, San Diego, California

Project No.: 01206548.00

Figure 3k



1) Typical view of cooling tower (Building C, roof).



2) View of typical service elevator (Building C, basement).

Environmental Consultants 8799 Balboa Avenue, Suite 290 San Diego, California 92123

PHOTOGRAPHIC PLATE

Center City Development Corporation

Assessor's Parcel Number (APN) 533-433-28, with the Exception of the Civic Center Portion of the Parcel Adjacent to Third Avenue, A Street, San Diego, California

Project No.: 01206548.00

Figure 3I



1) Typical view of janitorial product storage (Building A, basement).



2) Typical view of gasoline containers (Building A, fire department).

Environmental Consultants 8799 Balboa Avenue, Suite 290 San Diego, California 92123

PHOTOGRAPHIC PLATE Center City Development Corporation

Assessor's Parcel Number (APN) 533-433-28, with the Exception of the Civic Center Portion of the Parcel Adjacent to Third Avenue, A Street, San Diego, California

Project No.: 01206548.00

Figure 3m



1) Typical view of printing cleaner storage (Building C).



2) Typical view of printing ink storage (Building C).

Environmental Consultants 8799 Balboa Avenue, Suite 290 San Diego, California 92123

PHOTOGRAPHIC PLATE Center City Development Corporation

Assessor's Parcel Number (APN) 533-433-28, with the Exception of the Civic Center Portion of the Parcel Adjacent to Third Avenue, A Street, San Diego, California

Project No.: 01206548.00

Figure 3n



1) Typical view of cooling tower treatment chemicals (Building C, basement).



2) View of the adjacent property to the north of the Site (Block A).

Environmental Consultants 8799 Balboa Avenue, Suite 290 San Diego, California 92123

PHOTOGRAPHIC PLATE Center City Development Corporation

Assessor's Parcel Number (APN) 533-433-28, with the Exception of the Civic Center Portion of the Parcel Adjacent to Third Avenue, A Street, San Diego, California

Project No.: 01206548.00

Figure 3o



1) View of the adjacent property to the north of the Site (Block B).



2) View of the adjacent property to the north of the Site (Block D) and east of the Site (Blockl C).

Environmental Consultants 8799 Balboa Avenue, Suite 290 San Diego, California 92123

PHOTOGRAPHIC PLATE Center City Development Corporation

Assessor's Parcel Number (APN) 533-433-28, with the Exception of the Civic Center Portion of the Parcel Adjacent to Third Avenue, A Street, San Diego, California

Project No.: 01206548.00

Figure 3p



1) View of the adjacent property to the east of the Site (Block B).



2) View of the adjacent property to the east of the Site (Block B) and northeast of the Site (Block C).

Environmental Consultants 8799 Balboa Avenue, Suite 290 San Diego, California 92123

PHOTOGRAPHIC PLATE Center City Development Corporation

Assessor's Parcel Number (APN) 533-433-28, with the Exception of the Civic Center Portion of the Parcel Adjacent to Third Avenue, A Street, San Diego, California

Project No.: 01206548.00

Figure 3q



1) View of the adjacent property to the south of the Site (Block A) and west of the Site (Block C).



2) View of the adjacent property to the south of the Site (Block C).

Environmental Consultants 8799 Balboa Avenue, Suite 290 San Diego, California 92123

PHOTOGRAPHIC PLATE Center City Development Corporation

Assessor's Parcel Number (APN) 533-433-28, with the Exception of the Civic Center Portion of the Parcel Adjacent to Third Avenue, A Street, San Diego, California

Project No.: 01206548.00

Figure 3r



1) View of the adjacent property to the south of the Site (Block D).



2) View of the adjacent property to the west of the Site (Block A).

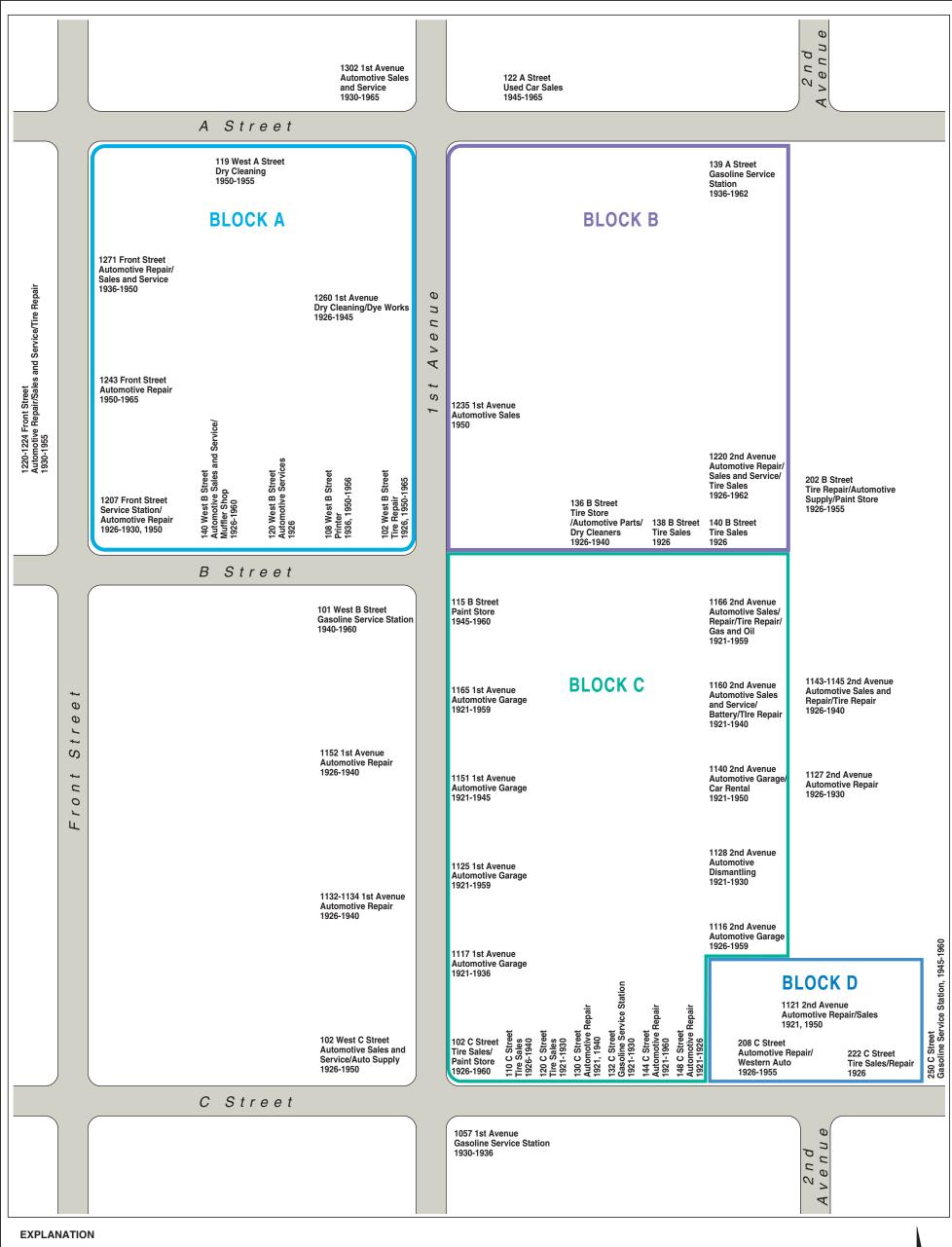
Environmental Consultants 8799 Balboa Avenue, Suite 290 San Diego, California 92123

PHOTOGRAPHIC PLATE Center City Development Corporation

Assessor's Parcel Number (APN) 533-433-28, with the Exception of the Civic Center Portion of the Parcel Adjacent to Third Avenue, A Street, San Diego, California

Project No.: 01206548.00

Figure 3s



Please note that the historical features of potential environmental concern were located on this figure based on a review of Sanborn Fire Insurance maps and interpreted locations based on facility and address listings in historical city directories. Since locations were provided by historical maps or interpreted by historical address listings, the facility locations depicted above may not be accurate and should be considered approximate.



Disclaimer: This figure is based on available data. Actual conditions may differ. All locations and dimensions are approximate.

S C S ENGINEERS

Environmental Consultants 8799 Balboa Avenue, Suite 290 San Diego, California 92123

HISTORICAL FEATURES OF POTENTIAL CONCERN

Center City Development Corporation

Assessor's Parcel Number (APN) 533-433-28, with the Exception of the Civic Center Portion of the Parcel Adjacent to Third Avenue, A Street, San Diego, California

Project No.: 01206548.00

Figure 4




TABLE 1 SUMMARY TABLE OF KNOWN OR SUSPECTED RECOGNIZED ENVIRONMENTAL CONDITIONS

The following table presents a summary of the recognized environmental conditions identified and discussed in this Report.

Issue		Potential Contaminant(s)/ Inground Structures	Likelihood of Recognized Environmental Condition (REC) or Historical REC (HREC)			Comment	Recommendation	
			Potential	Low	Moderate	High		
Possible release from adjacent to Building A	a current underground storage tank (UST) system (1222 1 st Street)	Contaminants: diesel fuel	✓				Based on the reported releases (e.g., disposal violation) in connection with the UST system, there is a potential that a current recognized environmental condition may exists at the Site. In addition, SCS understands that the Site may be redeveloped. If this UST is removed in connection with redevelopment, there is a potential that dieselbearing soil may be encountered during redevelopment.	SCS recommends the collection of soil samples (to determine if a release has occurred) and soil vapor samples (to determine the potential for health risk due to possible vapor intrusion into Building A).
	pps, painting and body shops, automotive sales and r shops were reportedly historically located at the Site 1950-1965 1936-1950 1926, 1950-1965 1926 1926-1960 1926-1960 1926-1960 1926-1940	Contaminants: gasoline, waste oil, solvents (petroleum and halogenated) Structures: USTs, inground lifts, inground clarifiers, parts cleaning units					Based on SCS's experience, features of potential concern (FOPCs) (e.g., inground hydraulic lifts, wastewater clarifiers systems, USTs, and parts cleaning units) were often installed at automotive sales and service/repair facilities/tire shops and solvents, including chlorinated solvents were often used to degrease parts and in automotive painting/auto body repair facilities	To assess whether any FOPCs are present in association with the former automotive service activities, SCS's recommends a geophysical survey be conducted in an attempt to determine whether any inground structures, such as USTs or lifts, remain at the Site. A Phase II soil and soil vapor sampling is recommended assess the possible presence and extent of releases, if any, as a result of this land use.
120 C Street 120 C Street 130 C Street 144 C Street 148 C Street 1117 1st Avenue 1125 1st Avenue 1151 1st Avenue 1165 1st Avenue 1116 2 nd Avenue 1140 2 nd Avenue 1160 2 nd Avenue 1160 2 nd Avenue	1920-1940 1921-1930 1921, 1940 1921-1960 1921-1926 1921-1959 1921-1959 1921-1959 1921-1959 1921-1950 1921-1940 1921-1959				✓			

Issue	Potential Contaminant(s)/ Inground Structures	Likelihood of Recognized Environmental Condition (REC) or Historical REC (HREC)				Comment	Recommendation
		Potential	Low	Moderate	High		
Block D 1121 2 nd Avenue 1921, 1950 208 C Street 1926-1955 222 C Street 1926							
Gasoline service stations were reportedly historically located at the Site as follows: 1207 Front Street 1926-1930, 1950 (Block A) 139 A Street 1936 -1962 (Block B) 132 C Street 1921-1930 (Block C) 1166 2 nd Avenue 1921-1959 (Block C) (gas and oil dispenser)	Contaminants: gasoline, waste oil, solvents (petroleum and halogenated) Structures: Underground storage tanks (USTs), inground lifts, inground clarifiers, parts cleaning units			√	√		To assess whether any FOPCs are present in association with the former gas station, SCS's recommends a geophysical survey be conducted in an attempt to determine whether any inground structures, such as USTs or lifts, remain at the Site. A Phase II soil and soil vapor sampling is recommended assess the possible presence and extent of releases, if any, as a result of this land use.
Facilities known to likely store and use solvents and generate solvent wastes (e.g., paint stores, printing shops, and dry cleaners) were reportedly historically located at the Site as follows: Block A	Contaminants: petroleum and halogenated solvents Structures: USTs			✓	✓	tetrachloroethylene [PCE] at dry cleaning facilities), generate halogenated waste (such as still bottoms and used filters), and often experience releases (to the soil, soil vapor, and/or groundwater). Although, based on available data, there are no known and reported releases in connection with these facilities, in our experience, over time, halogenated solvents have the ability to permeate flooring and building foundations, entering the subsurface soils and potentially impacting groundwater.	SCS recommends the collection and analysis of soil vapor samples for volatile organic compounds (VOCs). If VOCs are present in the shallow soil vapor, a health risk assessment should be performed to assess possible health risk for future building occupants. If extensive grading, soil excavation, or off-Site soil export will occur during the proposed redevelopment of the Site, we recommend the collection and analysis of soil samples for VOCs (e.g., to protect workers and to know if exported soil will have to be handled and disposed of as a hazardous waste).
Automotive dismantling activities reportedly occurred at 1128 2nd Avenue (Block C) from 1921-1930	Contaminants: gasoline, oil, solvents, antifreeze, and metals Structures: USTs	√					SCS recommends a Phase II investigation and/or soil vapor survey to assess the possible presence and extent of releases, if any, as a result of this land use.

Issue		Potential Contaminant(s)/ Inground Structures	Likelihood of Recognized Environmental Condition (REC) or Historical REC (HREC)				Comment	Recommendation
			Potential	Low	Moderate	High		
Diego, there is the potential for incinerators or "burn pits" or muth the soil. Burn ash and/or	with properties in older neighborhoods of San or burned or incinerated ash from "backyard" netal-bearing fill material to be present or mixed metal-bearing fill material may contain high ts of concern, notably certain metals (e.g., and cadmium).	Contaminants: Heavy metals (copper, lead, zinc, mercury, and cadmium)	/				It our understanding that the Site is to be redeveloped and as such, the burn ash or lead-bearing soil, if present, is a potential recognized environment condition and would typically be considered a waste management issue if disturbed or particularly if the soil is exported. Any such disturbed materials should be handled, possibly as a hazardous waste, in accordance with appropriate laws and regulations.	SCS recommends sampling for burn ash and/or metal-bearing fill CoCs if indications of burn ash and/or metal-bearing fill are encountered during redevelopment.
	comotive repair shops, automotive sales and ores were reported to have been located	Contaminants: gasoline, waste oil, solvents (petroleum and halogenated)					Constituents of concern (CoCs) interpreted to have been used/ generated at these facilities may have been historically released and migrated beneath the Site	SCS recommends the collection and analysis of soil vapor samples for volatile organic compounds (VOCs). If VOCs are present in the shallow soil
122 A Street 101 West B Street 202 B Street 102 West C Street 250 C Street 1220-1224 Front Street 1057 1st Avenue 1132-1134 1st Avenue 1152 1st Avenue 1302 1st Avenue 1127 2nd Avenue 1143-1145 2nd Avenue	1945-1965 1940-1960 1926-1955 1926-1950 1945-1960 1930-1955 1930-1936 1926-1940 1930-1965 1926-1930 1926-1940		✓					vapor, a health risk assessment should be performed to assess possible health risk for future building occupants.

Likelihood Statements

Statements of "likelihood" have been made in this report. Likelihood statements are based on professional judgments of SCS. The term "likelihood," as used herein, pertains to the probability of a match between the prediction for an event and its actual occurrence. The likelihood statement assigns a measure for a "degree of belief" for the match between the prediction for the event and the actual occurrence of the event.

The likelihood statements in this Report are made qualitatively (expressed in words). The qualitative terms can be approximately related to quantitative percentages. The term "low likelihood" is used by SCS to approximate a percentage range of 10 to 20 percent; the term "moderate likelihood" refers to an approximate percentage range of 40 to 60 percent; and the term "high likelihood" refers to an approximate percentage range of 80 to 90 percent.

Historical Resources Technical Report

San Diego Civic Center Project Historical Assessment 1222 1st Avenue, 1100–1200 3rd Avenue, and 150–202 C Street San Diego, California 92101

Prepared for:

Mr. Jeff Graham
Centre City Development Corporation
401 B Street, Suite 400
San Diego, CA 92101

Prepared by:



Daniel Paul and David Greenwood, Architectural Historians 811 West Seventh Street, Suite 800 Los Angeles, California 90017

April 2010

TABLE OF CONTENTS

Section	Page
Executive Summary	1
Introduction	
Significance Criteria—National Register of Historic Places	
Significance Criteria—California Register of Historical Resources	
Significance Criteria—San Diego Historical Landmark	
Report Organization	
Personnel	5
Project Setting	5
Project Area	5
Physical Project Setting	5
Project Vicinity	6
Historical Overview	
The Community Concourse in Context to 1960s Design Trends	6
Downtown San Diego and San Diegans, Inc	
The Work of Malcolm Leland	
Methods and Results	
Archival Research	
Field Survey	
Description of Surveyed Resources	
Community Concourse: Overview	
City of San Diego Administration Building	
San Diego Civic Theatre	
San Diego Convention and Performing Arts Center	
Community Concourse Parking Garage	
City Operations Building	
Significance Evaluations	
The Community Concourse	
City of San Diego Administration Building (City Hall)	
San Diego Convention and Performing Arts Center	
San Diego Civic Theatre	
The Bow Wave Fountain	
City Operations Building	
Findings and Conclusions	
Impacts Discussion Mitigation Measures	
Conclusion	
Bibliography	31

Appendices

Appendix A Building Development Information
Appendix B Ownership and Occupant Information

Appendix C Maps

Appendix D DPR 523 Inventory Forms: Primary, BSO, and Continuation Sheets

Appendix E Contemporary and Historic Photographs

Appendix F Research Articles

Appendix G Preparer's Qualifications

Acronyms

CEQA California Environmental Quality Act

CFR Code of Federal Regulations

CRHR California Register of Historical Resources
DPR California Department of Parks and Recreation

NRHP National Register of Historic Places SDDA San Diego Downtown Association

Executive Summary

The proposed project calls for the construction of a new city hall, a paseo, and adjacent commercial spaces. The site of the proposed project is currently occupied by the San Diego Convention and Performing Arts Center, a two-level 158,000-square-foot meeting and conference venue; the Community Concourse plaza; and the City of San Diego Administration Building, a 189,000-square-foot, 13-level office building that houses city administrative and legislative functions. Hazardous materials remediation work will occur at both buildings prior to demolition. The site, including the plaza, will be excavated, and a new city hall with below-grade parking, an office tower, and council chambers will be constructed. The Malcolm Leland-designed concrete friezes along the façade of the San Diego Convention and Performing Arts Center will be removed and preserved prior to building demolition. A new use and location (on site or off site) for the friezes will be determined at a future date.

This technical report is a historical resources evaluation of a grouping of resources in and around the San Diego Civic Center. This includes a program of buildings completed by 1965 known as the San Diego Community Concourse (Community Concourse). This grouping of resources is also known as the Charles C. Dail Concourse, in honor of former Mayor Charles C. Dail, who served from 1955 to 1963. The Community Concourse and its associated resources are being evaluated for National Register of Historic Places (NRHP), California Register of Historical Resources (CRHR), and San Diego Historical Landmark listing. The four buildings being evaluated as part of the Community Concourse include the City of San Diego Administration Building (City Hall), San Diego Convention and Performing Arts Center (itself commonly called the San Diego Concourse), the San Diego Civic Theatre, and the Community Concourse Parking Garage (commonly known as the Evan V. Jones Parkade). In addition, two nearby resources that were completed after the Community Concourse are being evaluated. These include the City Operations Building, and the Bow Wave Fountain, located just above the original Community Concourse plaza. ¹

Within the survey area, the resources listed below appear to possess historic significance and for CEQA purposes are considered historical resources:

■ For their collective contribution to spearheading a revitalization of downtown San Diego and their association with the group San Diegans, Inc., the buildings and features that make up the Community Concourse appear to be individually eligible under San Diego Historical Landmark Criterion A ("Exemplifies or reflects special elements of the city's, community's, or neighborhood's historical, archeological, cultural, social, economic, political, aesthetic, engineering, landscaping, or architectural development") and

¹ Although the Bow Wave Fountain is commonly perceived to be part of the original Community Concourse, the fountain was completed in 1972 in conjunction with the Security Pacific Bank tower directly north of it.

Criterion B ("Is identified with persons or events significant in local, state, or national history").

Additionally, for its distinctive form and for possessing expressionist design qualities that were commonly seen on 1960s-era theaters, the San Diego Civic Theatre is also eligible as a San Diego Historical Landmark under Criterion C ("Embodies distinctive characteristics of a style, type, period, or method of construction or is a valuable example of the use of indigenous materials or craftsmanship")

- For possessing distinctive design qualities, as applied to what is typically a perfunctory building type, the Community Concourse Parking Garage appears to be individually eligible under San Diego Historical Landmark Criterion C ("Embodies distinctive characteristics of a style, type, period, or method of construction or is a valuable example of the use of indigenous materials or craftsmanship"). For being a notable, representative work of the firm of Tucker, Sadler and Bennett, the garage is also eligible as a San Diego Historical Landmark under Criterion D ("Is representative of the notable work of a master builder, designer, architect, engineer, landscape architect, interior designer, artist, or craftsman"). Because of its level of design significance and the rarity of its design features, the garage is also eligible for the CRHR at the local level under Criterion 3 ("Embodies the distinctive characteristics of a type" and "possesses high artistic values").
- For its association with Malcolm Leland, a prolific and recognized Southern California artist and sculptor of the post—World War II era, the Bow Wave Fountain appears to be eligible under San Diego Historical Landmark Criterion D ("Is representative of the notable work of a master builder, designer, architect, engineer, landscape architect, interior designer, artist, or craftsman"). In addition, the Bow Wave Fountain appears to be CRHR eligible under Criterion 3 because it "represents the work of a master," the artist Malcolm Leland.

Introduction

This historical resources technical report evaluates the aforementioned properties according to NRHP criteria, subject to Section 106 of the National Historic Preservation Act (NHPA); CRHR criteria, subject to the California Environmental Quality Act (CEQA); and San Diego Historical Landmark criteria.

Significance Criteria—National Register of Historic Places

Cultural resource significance is evaluated in terms of eligibility for listing in the NRHP. The NRHP significance criteria applied to the cultural resources in this study are defined in 36 Code of Federal Regulations (CFR) 60.4 as follows:

The quality of significance in American history, architecture, archaeology, engineering, and culture is present in districts, sites, buildings, structures, and objects that possess integrity of location, design, setting, materials, workmanship, feeling, and association and (a) are associated with events that have made a significant

contribution to the broad patterns of our history; (b) are associated with the lives of persons significant in our past; (c) embody the distinctive characteristics of a type, period, or method of construction or represent the work of a master or possess high artistic values or represent a significant and distinguishable entity whose components may lack individual distinction; or (d) have yielded, or may be likely to yield, information important in prehistory or history.

For a property to convey its historical significance, it must retain integrity (i.e., the physical qualities or character-defining features that illustrate its significance under NRHP criteria must be intact). Integrity is judged on seven aspects: location, design, setting, workmanship, materials, feeling, and association. These seven factors can be grouped into three types of integrity considerations. Location and setting relate to the relationship between the property and its environment. Design, materials, and workmanship most often apply to historic buildings and relate to construction methods and architectural details. Feeling and association are the least objective criteria, pertaining to the overall ability of the property to convey a sense of the time and place in which it was constructed (U.S. Department of the Interior 1991).

Significance Criteria—California Register of Historical Resources

The State CEQA Guidelines describe three ways in which a property can qualify as a significant historical resource for the purposes of CEQA review: 1) The resource is listed in or determined eligible for listing in the CRHR; 2) the resource is included in a local register of historical resources, as defined in Section 5020.1(k) of the Public Resources Code or identified as significant in a historical resource survey meeting the requirements of Section 5024.1(g) of the Public Resources Code, unless the preponderance of evidence demonstrates that it is not historically or culturally significant; or 3) the lead agency determines the resource to be significant as supported by substantial evidence in light of the whole record (California Code of Regulations, Title 14, Division 6, Chapter 3, Section 15064.5).

The CRHR was created by the state legislature in 1992. It is intended to serve as an authoritative listing of historical and archaeological resources in California. Additionally, the eligibility criteria for the CRHR are intended to serve as the definitive criteria for assessing the significance of historical resources under CEQA, thereby establishing a consistent set of criteria for the evaluation process for all public agencies statewide. For a historical resource to be eligible for listing in CRHR, it must be significant at the local, state, or national level under one or more of the following four criteria:

- 1. The resource is associated with events that have made a significant contribution to the broad patterns of California's history and cultural heritage;
- 2. The resource is associated with the lives of persons who were important in our past;
- 3. The resource embodies the distinctive characteristics of a type, period, region, or method of construction or represents the work of an important creative individual or possesses high artistic values; or

4. The resource yields, has yielded, or may be likely to yield information important in prehistory or history.

Significance Criteria—San Diego Historical Landmark

To be designated as historically significant, the site in question must meet at least one of the following City of San Diego criteria:

- A. Exemplifies or reflects special elements of the city's, a community's, or a neighborhood's historical, archaeological, cultural, social, economic, political, aesthetic, engineering, landscaping, or architectural development;
- B. Is identified with persons or events significant in local, state, or national history;
- C. Embodies distinctive characteristics of a style, type, period, or method of construction or is a valuable example of the use of indigenous materials or craftsmanship;
- D. Is representative of the notable work of a master builder, designer, architect, engineer, landscape architect, interior designer, artist, or craftsman;
- E. Is listed or has been determined eligible by the National Park Service for listing on the National Register of Historic Places or is listed or has been determined eligible by the California State Office of Historic Preservation for listing on the California Register of Historical Resources; and
- F. Is a finite group of resources, related to one another in a clearly distinguishable way, or is a geographically definable area or neighborhood, containing improvements that have a special character, historical interest, or aesthetic value or represent one or more architectural periods or styles in the history and development of the city.

Report Organization

The following is a historical resources technical report for the San Diego Community Concourse and associated resources in the project area and the vicinity of the Community Concourse, which includes the City Operations Building and the Bow Wave Fountain. It begins by briefly describing the physical context of the Community Concourse and the other surveyed resources within the project area.

A large portion of this report is devoted to historic context. This context is divided into three separate theme categories that, together, cover three of the four NRHP and CRHR criteria; archeological resources (Criterion D/4) are not evaluated as part of this report. The first theme focuses on the Community Concourse in relation to design trends of the early 1960s. The next theme concerns downtown San Diego and the role of San Diegans, Inc. The third theme addresses the work of Malcolm Leland, the sculptor who designed the Bow Wave Fountain and contributed artistically to many of the Community Concourse buildings.

Next, the methodology for research and the field survey is explained, followed by a description of all surveyed resources, including the Community Concourse. Following

that are discussions of significance, or lack thereof, for various buildings and associated resources, including the Community Concourse. Finally, the Findings and Conclusions section includes a chart that lists the status code for each resource along with the potential impacts and their mitigation measures. Within the various appendices of the report are building permits, ownership and occupant information, maps, completed Department of Parks and Recreation (DPR) forms, and preparers' qualifications (see Appendices A through F).

Personnel

Daniel Paul, ICF architectural historian, conducted the field visit and research and prepared the context and DPR 523a forms for this project. David Greenwood, ICF architectural historian, was also part of the field visit and research and helped prepare the report. Elizabeth Hilton, ICF architectural historian, assisted in preparing the report.

Project Setting

Project Area

The project area is the San Diego Community Concourse, which is located in the center of downtown San Diego. There are five buildings and a fountain on the subject parcel (533-433-28-00), which has a lot area of 356,320.8 square feet and width of 1,000 feet. The legal description of the parcel is "ST CLDS & BLKS 13 THRU 15 & BLK 1."

The project area is bounded to the north by A Street, to the east by the Community Concourse Parking Garage (Evan V. Jones Parkade) between A Street and B Street, to the north by B Street from the garage to 3rd Avenue, to the east by 3rd Avenue between B Street and C Street, to the south by C Street between 1st Avenue and 3rd Avenue, and to the west by 1st Avenue. The project area also includes the City Operations Building, which is bounded by A Street, 1st Avenue, B Street, and Front Street. The downtown area is located within a grid plan. The square blocks of the downtown area are developed with commercial buildings.

Physical Project Setting

The setting for the Community Concourse is the high-density urban landscape of downtown San Diego, which is commonly known as "Centre City." The Community Concourse is southwest of Balboa Park and Interstate 5, southeast of Lindbergh Field, and east/northeast of San Diego Bay. Within the immediate vicinity is a high concentration of multi-story office buildings. There are also older single-story commercial buildings along C Street, west of 1st Avenue. The San Diego Metropolitan Transit System (MTS) Orange Line trolley runs along C Street from America Plaza, through the civic center, to San Diego City College. One- to three-story office buildings are present along A Street, and open public parking lots are located north of A Street, west of Front Street, and east of 3rd Avenue. Two older, multi-story commercial buildings are located near the project site, and at the southwest corner of A Street and 3rd Avenue is

a 14-story commercial office building that was constructed in 1929. A theater, constructed in 1926, is located at the northeast corner of C Street and 3rd Avenue.

Project Vicinity

The Community Concourse is bounded to the north by A Street, to the east by 3rd Avenue, to the south by C Street, and to the west by 1st Avenue. The Security Pacific Bank tower property, just north of the San Diego Civic Theatre, was not originally part of the Community Concourse and is not within the present survey area. In addition, the Bow Wave Fountain, within the project boundary, was not constructed in conjunction with the Community Concourse but was completed in 1972 with the Security Pacific Bank tower property. Resources within the survey area include the City of San Diego Administration Building (City Hall); San Diego Convention and Performing Arts Center; San Diego Civic Theatre; Community Concourse Parking Garage, commonly known as the Evan V. Jones Parkade; the Bow Wave Fountain; and all open-space plaza and landscape features that were originally associated with the Community Concourse. The City Operations Building, located at the northwest corner of B Street and 1st Avenue, is west of the Evan V. Jones Parkade and connected by a concrete skybridge. Historic photographs can be found in Appendix C.

Historical Overview

The Community Concourse in Context to 1960s Design Trends

The Community Concourse buildings, including the City Operations Building, which is part of this evaluation, appear to reflect the various design systems that were prominent in early 1960s. These trends include post—World War II modernism, as practiced by Mies van der Rohe; Brutalism; Expressionism; New Formalism; and what architect and writer Peter Blake called "Literal Functionalism." These various trends, and how the Community Concourse buildings correspond with them, are discussed below.

Architectural modernism in the 1960s, particularly the first half of the decade, was modernism in transition. As modernist principals and ideas became increasingly misappropriated over time, many architects began to question them. The International style originally called for an emphasis of volume over mass and asymmetrical compositions and moved away from the use of traditional ornament. By the post–World War II era, and especially through the early 1960s, modernism moved toward Literal Functionalism, buildings that superficially followed modernist principals, primarily through a desire to be cost efficient or to conform to "tasteful" orthodoxies. In cities, most often this involved the blind replication of flat-roofed, box-shaped towers with standard-issue curtain walls and open ground floors akin to the work completed in the United States during the postwar era by the German modernist and former Bauhaus instructor Mies van der Rohe. However, beginning in the 1950s, other modernists who

_

² Blake, Peter. 1964. Functionalism. In Gerd Hatje (ed.), *Encyclopedia of Modern Architecture*. New York: Harry N. Abrams, p. 113.

³ Hitchcock, Henry Russell, and Philip Johnson. 1995. *The International Style*. New York: W. W. Norton & Company, p. 29.

⁴ Blake, Functionalism, p. 113.

had been stalwart proponents of the International style, most notably the Swiss architect Le Corbusier, began to change course and design buildings with sculptural, shapely forms that often had symbolic connotations. This trend in architecture is referred to as Expressionism. Le Corbusier's best-known examples of such work include Ronchamp Cathedral in France, constructed in 1954, and a series of buildings in the City of Chandigarh, India, constructed between 1952 and 1959. Le Corbusier constructed the majority of these buildings using poured-in-place concrete. Often, this concrete was left unfinished; the imprints of wood planks used in the construction process of various building components remained. This style of building design was initially called "béton brut," a French term for "raw concrete." This combination of a new shapeliness of form and exposed concrete surfaces with a béton brut surface became the primary characteristics of Brutalism, a highly popular 1960s-era design motif.

Le Corbusier's Expressionism, in particular, influenced a group of Scandinavian modernists who were known for their openness to unorthodox designs, regardless of prevailing orthodoxy. Among these architects were Jorn Utzon, Alvar Aalto, and, the most prolific of the three, Eero Saarinen. As an example, Saarinen's 1962 TWA terminal at New York's JFK Airport is constructed of poured concrete with dramatic, sculptural curves. Its overall form represents a bird in flight, with outstretched wings and a beak that doubles as a porte-cochere. Saarinen's 1955 MIT chapel is a small, circular brick-clad building that is surrounded by reflecting pools. It opens to the sky through a large oculus, with a hanging blade sculpture by Henry Bertoia. Such buildings were far from the Literal Functionalism that was often seen in postwar American architecture.

Another significant design trend of the late 1950s and early 1960s was New Formalism, which attempted to reconcile modernism with Greek and Roman Classical architecture. The Classical language, as applied in New Formalism, did not replicate traditional decorations but presented familiar motifs such as stylized columns, elevated podiums, marble cladding, and a flat-roofed rectangular massing that was akin to ancient temples. At that time, the primary practitioners of New Formalism included Philip Johnson, Minoru Yamasaki, and Edward Durrell Stone. New Formalism was frequently used on civic and civic-cultural buildings of the 1960s. Its best-known example is the Lincoln Center for the Performing Arts (1962–1966), located in Manhattan. The Dorothy Chandler Pavilion in Los Angeles, completed in 1964 by architect Welton Becket, is probably the design system's most prominent Southern California example. 6

The various buildings of San Diego Civic Center exhibit a variety of features of the aforementioned design systems. However, for the majority of the buildings within the civic center, the distinctiveness with which these elements are conveyed is less than exceptional. The City of San Diego Administration Building is an intact but common example of an early 1960s-era tower that follows the Miesian model. Like similar towers of the early

Historical Resources Technical Report San Diego Civic Center Project

⁵ Rifkind, Carole. 2005. *A Field Guide to Contemporary American Architecture*. New York: Plume, pp. 114–115. Rifkind used the term "Modernist Classic" to describe what is more commonly referred to as New Formalism. Its features, as cited from Rifkin, are listed in the text.

⁶ Nichols Chris (ed.). 2003. *Built by Becket: A Centennial Celebration*. Los Angeles: The Modern Committee of the Los Angeles Conservancy.

1960s, the building, with its decorative concrete screen at its façade, mosaic detailing, and Malcolm Leland panel work at the rear elevation, possesses some expressionist qualities but is unwilling to break away from the ubiquitous flat-roofed box shape altogether. Ultimately, the tower reads as yet another example of Literal Functionalism.

Frank Hope's design for the San Diego Convention and Performing Arts Center presents the exposed concrete associated with Brutalism coupled with long, expansive colonnades that present a New Formalist quality to the building. The use of exposed concrete on the building appears to be a cost-saving measure rather than a significant work celebrating Brutalism. Many important examples of the Brutalist style feature specially treated concrete surfaces, either through raking, preserving a given wood imprint, or sometimes applying a hyper-refined smoothness to the surface. Examples of Brutalism deemed significant often include a dynamic play of solids and voids, as seen in Kahn's 1965 Salk Institute in La Jolla. Other notable examples, such as Hope's Jack Murphy Stadium (Qualcomm Stadium) in Mission Valley, incorporate a dynamic play of sculptural shapes and forms. The San Diego Convention and Performing Arts Center presents none of these qualities and is instead a long, continuous box with uniformly sandblasted concrete coupled with infilled bays of exposed concrete block. The New Formalist qualities of the San Diego Convention and Performing Arts Center include a long colonnade that covers a double-height loggia, which itself looks out onto a plaza. The arrangement is akin to the ancient Greek stoa, a long, colonnaded public building that faced an open plaza or marketplace within the agora—the public space of a given Greek city-state (polis). Yet, where better known examples of New Formalism incorporate elegant materials, smooth wall surfaces, and delicate details, the sandblasted, exposed concrete Brutalism of the San Diego Convention and Performing Arts Center instead detracts from its New Formalist qualities and, again, conveys the building as a budget project.

The San Diego Civic Theatre, by Ruocco, Kennedy & Rosser, features expressionist qualities, a significant design trend of 1960s-era civic theaters. The best-known examples of such theaters include the Sydney Opera House, by Jorn Utzon and others, 1957–1973, and the Berlin Philharmonic by Han Scahroun, 1963. Designed to symbolically reference billowing sails, the Sydney Opera House thoroughly annihilates the box shape, which, by the early 1960s, was seen as highly over used. The Berlin Philharmonic, with its roof of sweeping arcs and points, was designed to be as functional as possible for the acoustical experience.

Lloyd Ruocco, a significant master architect for San Diego, was proud of the fact that the San Diego Civic Theatre broke apart the box at a time when many new public buildings in San Diego were conforming to it. ⁹ Its oval façade is distinctive. The full-

⁷ Serriano, Pierluigi, and Julius Schulman. 2000. *Modernism Rediscovered*. Köln, Germany: Taschen, pp. 468–471.

⁸ Roth Leland. 2007. *Understanding Architecture: Its Elements, Meaning, and History*. Boulder, CO: Westview Press, pp. 221–222, 227.

⁹ Britton, James III. 1981. Ruocco Remembered: Designs that Compliment Nature's Eye. *San Diego Union Tribune*, June 21, p. F3.

height concrete fins with intriguing window slits of bronze glass, all with a variegated placement across the front of the building, add to the expressionist qualities of the building. Its concrete bricks are similar in texture to the rough brick material of Alvar Aalto's curving Baker Dormitories at MIT (1948), with a physical tactility that rebelled against prevailing Miesian trends of smooth steel and glass. However, similar to the San Diego Convention and Performing Arts Center, the San Diego Civic Theatre appears to key into certain Brutalist tendencies as a means to be cost efficient. The theater exudes this cost efficiency through a combination of exposed, albeit textured, concrete block; exposed concrete fins; sandblasted aggregate posts at the entry; and plain stucco volumes atop the building, at its rear, and on its dressing room component, all of which are highly visible from 3rd Avenue, C Street, or the plaza itself. The theater design was not Ruocco's alone but, instead, was done in concert with two other architects, with input from Community Concourse supervising architect Samuel Hamill. 10 James Britton II, a local architectural critic for the San Diego Union Tribune, referred to the building as "an average house, not the masterpiece that Ruocco dreamed of for San Diego."11

The one other building designed as part of the original Community Concourse complex is the one building with exceptional design significance. Completed by Tucker, Sadler & Bennett in 1964, the Community Concourse Parking Garage, commonly known as the Evan V. Jones Parkade, exhibits expressionist tendencies in ways that are relatively thoughtful and unique, particularly as they are applied to what is typically a perfunctory and vernacular building type (i.e., the parking garage). Although the exterior of the structure is relatively plain (a decorative screen intended for the building was never completed because of budget issues), ground-level and interior features appear to reference various works by Eero Saarinen. The auto ramps have a smooth, rounded, sculptural quality that is highly akin to the lines of Saarinen's previously mentioned TWA terminal. In the center of the building are four arches that encompass a circular core space that features a planter at the ground level. Eleven stories above the planter, the circular core opens to the sky with a large oculus. The scheme is highly similar to the interior space of Frank Lloyd Wright's Guggenheim Museum of 1959 or Saarinen's MIT chapel. In 1972, Tucker, Sadler & Bennett also completed the Security Pacific Bank tower near the northeast corner of the concourse property. In its dominant pillars and angled profiles, the building is highly similar to yet another expressionist design by Saarinen, his 1956 CBS Building in New York City.

Within the survey area of the proposed project, across from the parkade but connected by a skybridge, is the City Operations Building, completed by the firm of Hatch and Heimerdinger in 1971. Brutalist in style, the building possesses a tapered base with an abstract, textured design pattern within it. Vertical lines run up the building between hooded window bays and raked concrete spandrels. Yet, despite these features, the City

Historical Resources Technical Report San Diego Civic Center Project

¹⁰ Ibid.; Price, Margaret. 1983. *Transcript of an Interview with Samuel W. Hamill (1903–1989)*. San Diego, CA: San Diego Historical Society Oral History Program, March 4.

¹¹ Britton III, Ruocco Remembered, p. F3.

Operations Building does not appear to be a significant example of Brutalist architecture and is fundamentally a box with applied vertical lines that were, by then, associated with Literal Functionalism.

As was commonly practiced in other major cities during the early 1960s, the majority of the buildings within the Community Concourse appear to be using various design trends of the period as an excuse for cost efficiency rather than a reason to celebrate the unique philosophical ideas of a given design system. Overall, the design scheme is a safe, nochances design—perhaps necessarily so, not just for its small budget, but for its serious mission: to spearhead new development and therefore save Centre City at a time when it desperately needed such intervention. In this regard, the Community Concourse was successful and is therefore significant to San Diego history.

Downtown San Diego and San Diegans, Inc.

From the turn of the century through the 1920s, the 38-block area of downtown San Diego underwent a vigorous expansion, highlighted by the completion of the John D. Spreckels Building in 1927. The growth of downtown came to an abrupt halt in the early 1930s because of economic setbacks resulting from the Great Depression. While the San Diego region gained back much of its economic vitality by the 1950s, downtown continued to face economic neglect as developers and the business community turned their attention toward rapid suburbanization along the outskirts of the city. In the period between 1950 and 1957, the overall population of San Diego grew by 47.8%, while the downtown population declined by 8.6%. The growing fear of urban sprawl was coupled with a need to inject life into downtown. 12 As property values dropped in the area, city government and the San Diego Downtown Association (SDDA) were slow to respond to the needs of the decaying area and exhibited limited interest in urban renewal. 13

In 1959, without a concerted effort to revitalize downtown on the horizon, a group of San Diego businessmen and community leaders came together to form San Diegans, Inc., and aggressively address the area's economic issues. Prior to the efforts of San Diegans, Inc., a number of roadblocks hindered efforts to solve the problems that were facing downtown. The SDDA often turned its attention to improving downtown retail sales rather than defining a long-term vision for urban renewal and new development. The SDDA was also unable to craft a clear plan for revitalization because of competing interests of landowners and tenants within its membership. 14

In 1956, the SDDA established an ad hoc committee, chaired by a prominent downtown jeweler named Joseph E. Jessop Sr., to provide recommendations on how to infuse energy and growth into the area. Over the next 2 years, Jessop brought together a

¹⁴ Ibid.

¹² Pourade, Richard F. 1977. City of the Dream. La Jolla, CA: Copley, p. 188.

¹³ Hof, Reiner M. 1990. San Diegans, Inc.: The Formative Years, 1958–1963: The Redevelopment of Downtown San Diego. In The Journal of San Diego History, vol. 36, no.1, winter. Available: https://www.sandiegohistory.org/journal/90winter/sdinc.htm.

collection of downtown landowners and top business executives for six meetings that focused on a "plan of action" for downtown revitalization. The committee determined that it would need to form a new group with restrictive membership and a more focused approach to downtown renewal than the SDDA. In August of 1958, this offshoot of the SDDA took the name San Diegans, Inc., and formally incorporated as a nonprofit organization the following year. The two groups were able to coexist, with the SDDA interested in promoting retail sales for downtown businesses and San Diegans, Inc., interested in the construction of new buildings. ¹⁵

After studying urban renewal efforts of other cities, including Los Angeles, Baltimore, and Vancouver, San Diegans, Inc., introduced a three-stage program that would tackle economic deterioration in downtown through 1) the preparation of an economic study to help the city council create a general plan, 2) the development of a master plan for downtown, and 3) implementation of the general plan. San Diegans, Inc., then commissioned Western Real Estate Research Corporation to conduct an economic study of the downtown area that would provide clear direction for planning and redevelopment. The study recommended the development of apartment units, hotels, office space, and a convention center. ¹⁶ San Diegans, Inc., presented the study to the city, which, by 1960, persuaded government leaders to develop a master plan for central San Diego. Shortly thereafter, the city planning department unveiled plans for a Community Concourse, composed of a convention hall, city hall, and performing arts center within a four-block area of downtown. ¹⁷

The final Community Concourse project was the work of a consortium of San Diegobased architects, supervised by the architect Samuel Hamill. A significant local architect, Hamill had redesigned many of the Balboa Park Exposition buildings for cultural purposes and was the chief designer of the 1938 San Diego Civic Center. For the new Community Concourse, Hamill was not listed as architect on any building permits, though he did mention in an interview that he tried to unify the various architects and follow modernist ideas, which were popular in Europe. Hamill appears to have had more of a ministerial role, working as a coordinator between the various architects, San Diegans, Inc., and the other stakeholders.

Although the construction of the Community Concourse had the support of city government, funding for the project nearly fell through after voters rejected a bond measure that would have covered the cost of construction. The city was reluctant to seek federal assistance for the project because of red tape and imposed restrictions. As a result, San Diegans, Inc., began a fundraising campaign and successfully raised the \$1.6 million

¹⁵ Ibid.

¹⁶ Ibid.

¹⁷ Ruocco, Lloyd. 1962. Centre City...Heart or Only Center? In *Omniart Monthly*, January.

¹⁸ Price, *Transcript of an Interview with Samuel W. Hamill*. Hamill's exact quote is "I tried to unify [the architects] in pursuing a philosophy as followed by some of these foreigners who were then very popular. There was one man who invented this craze about form and function, form follows function, and the other one is less is more—all those silly things." Presumably, Hamill is referring to Mies van der Rohe.

needed for construction. The organization provided the money to the city as an outright gift on a 5-year pledge basis. The donations allowed the city council to move forward with construction of the Community Concourse. ¹⁹

Even before construction was completed in 1965, the Community Concourse served as a catalyst for other downtown construction projects. In anticipation of new development, private investment totaling \$38 million paid for the 20-story Home Federal building and two other skyscrapers. Although significant residential construction in downtown would not become a reality until the 1980s, San Diegans, Inc., continued to pursue development that would benefit not only downtown San Diego but also the region as a whole. In 1963, the National Municipal League awarded San Diego with the title of "All American City" for the quality and scope of its urban renewal program. Although the Community Concourse was called "the most conveniently located on the Pacific Coast and one of the most beautiful" by Guilford Whitney of the Community Concourse Advisory Board, there was some initial criticism of the project for its limited plaza and open space as well as its failure to standout as an architecturally striking civic monument. Despite some of these perceived shortcomings, the new configuration of public buildings completed a 40-year struggle to bring a convention hall to the area and, more importantly, played a vital role in the economic revival of downtown San Diego. ²¹

The Work of Malcolm Leland

A unifying feature of the Community Concourse is the continuous bands and friezes of the abstract concrete-panel design motif by artist and sculptor Malcolm Leland. In 1972, Leland also completed the Bow Wave Fountain, located in the upper portion of the plaza, and part of the Security Pacific Bank tower courtyard.

For his work, primarily in Southern California, Malcolm Leland has become a recognized name in the field of postwar-era architectural sculpture and sculpture in general. Leland studied art at the Yale School of Fine Arts, the University of Southern California, and the Jepson Art Institute. By the late 1950s, Leland was an art instructor at Chouinard Institute, which was a significant Los Angeles art school, known today as the Art Center College of Design in Pasadena, California. Early in his career, Leland was a ceramicist, creating vessels such as planters, garden sculptures, and bird shelters. This early 1950s work, based out of his El Segundo design studio, won Leland a Good Design Award from the New York Museum of Modern Art and garnered numerous articles in the press. Now, as then, these vessels, which have become recognized as collectable pieces of mid-century modern design, are still produced through the Los Angeles company Architectural Pottery. During the next phase of his career, Leland focused on the opportunities of architectural sculpture, an often affixed, decorative component of a given building that in its abstraction was ornamental but not traditional ornament. This work was developed at a time when strict modernist canons regarding ornament were beginning to loosen, and notably, it was developed on the West Coast,

¹⁹ Hof, San Diegans, Inc.

²⁰ Ibid., pp. 7–9.

²¹ Pourade, City of the Dream, pp. 214–215.

which did not possess the strict adherence to modernist dogmas of other parts of the country. Leland's first significant commission for his architectural sculpture designs came in 1957 when Richard Neutra hired him for his Los Angeles Hall of Records building. In consultation with Gladding McBean, a ceramics company, Leland developed an extruded, angled terracotta piece that could be repeated over the building's eight stories and anchored by metal hooks on steel rods. The affect was a modern-style screen, one that concealed the building's ventilation ducts yet, through its openings, allowed air to flow freely. ²²

Perhaps Leland's best-known applied sculpture design is the abstract pattern he created for the American Cement Company building on Wilshire Boulevard in Los Angeles, working with the architectural firm of DMJM from 1960 to 1962. In keeping with the theme of the business that was housed in the building, Leland developed a 10-foot-tall concrete X shape with a slightly biomorphic, bone-like character. Each of these X shapes was readily assembled into adjacent units to form a continuous all-over screen across the entirety of the 10-story building, minus the base. The nearby parking garage for the building features its own concrete screen with a protruding, narrow crest-like shape.

Leland's concrete work at the San Diego Civic Center is the primary and most significant unifying element of the various buildings, each of which was completed by a different architectural firm. Leland developed two separate but related versions of panels for the civic center complex. Inside the Evan V. Jones Parkade, Leland devised a shape that is essentially a slightly organic, imaginative form, a rounded square that is bisected by a vertical line that loosely conveys the effect of an elongated, four-point diamond, albeit with flat rather than pointed ends. The other panels that Leland designed across the complex are slightly larger in scale and symmetrical, with six vertical legs and an indented center, loosely echoing the curved square motif seen on the previously mentioned parking garage tiles. The crème-colored concrete tiles convey an abstract but safe design pattern, very much in keeping with 1960s design trends.

By the late 1960s and through the 1970s, Malcolm Leland contributed to or completed various standalone objects, such as the clock tower at Pomona College; the door and grillwork of the Millikan Memorial Library at the California Institute of Technology; a water sculpture at the University of Nevada, Reno; and a footbridge at the University of California, Los Angeles sculpture court, among other creations. In San Diego, Leland completed various exterior elements for the San Diego Museum of Art's west wing, the column appliqué and spandrel design on the California First Bank in downtown San Diego, and the copper façade of the J.C. Penney store in Mission Valley. In 1972, within the courtyard of the Community Concourse, Leland completed *Bow Wave*, a tall bronze and steel sculpture set within a circular pool. For this semi-abstract piece, Leland designed a nozzle that would provide fans of arcing water on either side of the sculpture

Historical Resources Technical Report San Diego Civic Center Project

²² Los Angeles County Arts Commission. n.d. *County Collection: Los Angeles County Hall of Records*. Available: http://www.lacountyarts.org/civicart/projectdetails/id/107>.

to simulate the prow of a ship moving through water. ²³ Originally, the jets shot water at a rate of 4,000 gallons per minute, with the "waves" projecting much higher and wider than they presently do. ²⁴ The effect, the inspiration for which Leland received while watching a ship steam into San Diego Bay, was one of movement when viewed head on by westbound B Street traffic and pedestrians in the plaza. The water at the rear portion of the pool rippled in a wake effect. Although *Bow Wave* was completed with another project that post-dates the completion of the Community Concourse, the work is intimately associated and identified with the plaza, and its low-rise base is frequently used as a gathering place for people who visit the Community Concourse. Leland completed at least one other fountain in San Diego at Mesa Vista Hospital. Determining whether this fountain still exists was not part of the research for this study.

As Southern California mid-century modernism has grown in popularity, so has the work of Malcolm Leland's work has been exhibited at the Los Angeles County Museum of Art, the Los Angeles Museum of Contemporary Art, the San Francisco Museum of Art, and other galleries and venues in Southern California.²⁵

Methods and Results

Archival Research

To complete the historic evaluation of the Community Concourse and its associated buildings, a variety of archival sources were reviewed. Preliminary research was conducted through the ProQuest historic *Los Angeles Times* database, which yielded general information about the project, including project architects. As part of the preliminary review process, architectural historians reviewed books on the subject of national civic architecture as well as architectural guidebooks pertaining to the subject resources in San Diego. Within the City of San Diego, the collection at the San Diego Historical Society was reviewed, which yielded numerous newspaper articles, promotional and planning materials about the concourse, historic photographs, plus one pertinent oral history. The California Room of the San Diego Public Library yielded numerous historic articles, primarily from the *San Diego Union Tribune* collection. Original building permits and assessor's records were reviewed for all of the subject resources. Telephone interviews were conducted with architect Hal Sadler, who worked on the Community Concourse Parking Garage, and with designer Malcolm Leland.

Field Survey

On Thursday, February 11, 2010, architectural historians David Greenwood and Daniel Paul conducted an intensive-level field survey of all subject resources. The architectural historians toured and photo-documented the Community Concourse, other buildings, and the fountain in the project area. Using information gained from the field survey and archival research, the architectural historians were able to complete DPR forms for the

²³ Malcolm Leland. n.d. *Malcolm Leland*. Information sheet.

²⁴ Ibid

²⁵ Leland, Malcolm.1992. *Resume*, p.1.

Community Concourse, its individual buildings, and the Bow Wave Fountain. To complete the DPR forms, the historians followed the instructions provided by the California Office of Historic Preservation in its Instructions for Recording Historical Resources dated March 1995.

Description of Surveyed Resources

Contemporary and historic photographs of the subject properties can be found in Appendix E.

Community Concourse: Overview

The Community Concourse is a 4-acre complex that serves as the civic center for the city of San Diego. The concourse consists of four buildings: the multi-story City of San Diego Administration Building (City Hall), the San Diego Convention and Performing Arts Center, the San Diego Civic Theatre, and the Community Concourse Parking Garage (Evan V. Jones Parkade). The buildings are arranged on a large parcel with a north-south orientation. The southernmost edge of this property contains the administration building. To the east is the theater, and behind the administration building is the long, low-rise San Diego Convention and Performing Arts Center. Affixed at north end is the multi-story Community Concourse Parking Garage. A portion of the Community Concourse is devoted to an open plaza with various landscape and artwork elements that are character-defining features of the concourse. Terrazzo design work is present in the southern (original) portion of the plaza; centered within the terrazzo is a map of San Diego in 1543. Planters with irregular shapes that bordered what was originally the upper end of the courtyard, just below what was then B Street, are still present and feature mature tree and bush specimens. The original light fixtures, either paired on metal poles or affixed to various buildings, feature drop-down white globes that are suspended beneath circular metal-strip casings. Facing the courtyard, as well as other public elevations, is a continuous band of repeating decorative concrete panels by Malcolm Leland that runs across all of the concourse buildings. The Leland panel work, featuring an abstract, slightly biomorphic vertical design, unifies the buildings, which were created by different architects.

City of San Diego Administration Building

The City of San Diego Administration Building is a rectangular 15-story office tower. The building features a scored concrete base at either end of its south-facing front elevation. Between the base elements are numerous glass-enclosed bays at the ground level. Applied vertical aluminum strips break up the bays. Double-height square columns of scored concrete, similar to the base, are present at the lower levels of the front elevation. Above the ground level is a slightly recessed balcony with varying shades of pink mosaic tile. Above the two lower levels, the upper levels display large, full-height vertical concrete fins that protrude out from the south elevation between each window bay. Affixed to the fins at the spandrel level of each floor are pairs of concave sunshades. The ribbon windows with aluminum frames behind the shades are not readily visible. The upper 13 floors of the south elevation are framed in a continuous, box-shaped concrete surround. The concrete fins touch the upper edge of the surround. Behind them is a blank concrete background with a light pink color. The two lower levels of the tower are slightly recessed from the 13 upper

levels. The ground floor is largely open. In the middle is a breezeway that leads to the courtyard behind the building. The narrow side elevations of the building are concrete and largely blank, except for the four scored lines that run from just above the recessed lower levels to the top of the tower.

The rear elevation of the City of San Diego Administration Building faces north and looks onto the concourse plaza. The rear elevation is treated differently from the front, with six window bays across each floor, each with a grouping of four windows. Each bay is recessed slightly behind a large concrete framing system that runs across the entirety of the elevation. Taupe-colored metal spandrels are also present on the rear elevation. Affixed to the rear elevation is a large, rectangular component, presumably an elevator shaft, that is clad entirely in concrete. It features the same full-height scoring seen on the side elevations. The elevator shaft does not touch the ground but, instead, ends at the roof of a low-rise component of the theater. Likewise, the southern end of the San Diego Convention and Performing Arts Center is also connected to the administration building.

San Diego Civic Theatre

The San Diego Civic Theatre is a four-story performance venue with an irregular plan, located in the southeast portion of the Community Concourse. The exterior of the building has variegated massing and materials. The front elevation is predominately semi-circular and made of textured concrete block with irregularly placed full-height vertical concrete fins. Between many of the fins are narrow, full-height window bays that peak outward. The windows are set in bronze mullions. The recessed ground level features multiple sets of bronze-framed single-leaf glass doors set behind exposed, sandblasted aggregate concrete posts. The fin and window treatment seen at the front elevation continues across the side elevations, albeit with fewer intervals. The side elevations curve inward and toward the five-story, flat-roofed fly loft, a tall rectangular component that is clad in smooth, painted concrete. The fly loft is affixed to the administration building. Much of the fly loft's exterior does not touch the ground but, instead, joins a two-story, flat-roofed covered loading area. The loading area features an irregular plan, with massing that curves inward or bulges out at various elevations. The exterior of the loading area features textured concrete with irregular scoring that echoes the irregular pattern of the fins on the theater's front elevation. Affixed to the south elevation of the loading component is an elliptical decorative fountain and pool with brick trim. This water feature is divided into three separate but asymmetrical parts; at the present time, it is empty. The fountain is trimmed with smaller scale concrete panels by Malcolm Leland, which are seen on other parts of the concourse. However, research indicates that this particular fountain is not by Leland. Surrounding the fountain is a small landscaped area with palm trees, birds of paradise, and flower specimens. This landscaping appears to be a later addition. At the rear of the building is a single-story, flat-roofed dressing room with a slightly irregular square plan. The dressing room is stucco clad, and the decorative concrete panels seen across other parts of the civic center run the length of the exposed elevations directly beneath the roofline. Affixed to these panels are globe-style light fixtures set within an open canopy framework. A proclamation with metal lettering dating from the 1965 dedication ceremony for the

concourse is present on the north elevation of the dressing room component. Just northeast of the theater is a standalone metal sign and marquee. It consists of three concave, backlit faces that are supported by three exposed metal beams.

San Diego Convention and Performing Arts Center

The San Diego Convention and Performing Arts Center is a large two-story, flat-roofed building with a rectangular plan and a north-south orientation. Its southern portion is connected to the administration building. The predominant exterior feature is a continuous, repeating set of full-height exposed concrete columns. The columns meet a continuous lintel and, together, define a series of repeating bays. Each bay features a round-cornered header. Between the first and second levels, traversing the entirety of the building, are vertically oriented concrete decorative panels with an abstract design by Malcolm Leland. On the east-facing elevation, which faces the courtyard, is a long, wide, double loggia that is recessed within these bays at each level. The upper-level loggia has a metal railing at its outer edge; this railing has been altered. Inset within the loggia and the colonnade, the structural elevation itself has bays of exposed concrete block. The main entries to the building are also on this elevation and feature paired aluminumframed glass doors with a large transom. The east-facing elevation features four ticket windows at the lower level and two additional ticket windows at the upper level. The upper-level bays in the southwest portion of the building feature fixed glazing set between thick aluminum mullions. The San Diego Convention and Performing Arts Center features original backlit signage with a 1960s-era logo; marquees are affixed at various places. At the south end of the long, covered concourse, glass-door entries to the administration building are present. The rear portion of the building is connected to the Community Concourse Parking Garage by a full-width terrace.

Community Concourse Parking Garage

The Community Concourse Parking Garage, known as the Evan V. Jones Parkade, is 11 stories tall and built from pre-stressed concrete. Each elevation of the square plan is 200 feet long and eight bays wide. The bays are delineated by full-height vertical concrete pilasters with full-height scoring that is akin to the scoring on the side elevations of the administration building. At the top of the structure, the pilasters join a seamless lintel and form rounded, open bays, similar to those on the San Diego Convention and Performing Arts Center. The spandrels, which support various ramps within the structure, are slightly pitched and angled. At the ground level of the structure are numerous pedestrian ramps as well as small planters with various bush and tree specimens. Many of these ramps are clad in the previously mentioned decorative concrete paneling that is seen throughout the concourse. The pedestrian ramps are made of concrete and often modeled with soft, rounded edges. A portion of the ramp from the east elevation was removed when B Street was closed because of the construction of the Security Pacific Bank tower, just east of the structure. Floating concrete stairways are also present and located adjacent to the ramps. In the middle of the Community Concourse Parking Garage is a composition with four arches that correspond to the four sides of the structure. Each of these arches, at the youssoirs, is clad in the previously mentioned decorative concrete paneling. In the middle is a circular planter with various tree and

bush specimens. Large circular stepping stones lead to the planter from various openings. A water feature that was once adjacent to the planter has been removed. Above the planter is a circular, dramatically scaled, open-core atrium that rises 11 stories. The cylindrical quality of the open space is defined by the spiral of the ramps. In terms of engineering, the structure is essentially two separate garages that are intertwined, with cars entering from 1st Avenue parking on odd-numbered floors and cars entering from 2nd Avenue parking on even-numbered floors. A portion of the 2nd Avenue exit ramp was removed with the construction of the nearby Security Pacific Bank tower in 1972.

Bow Wave Fountain

Directly above the plaza and congruent with B Street is the Bow Wave Fountain by Malcolm Leland, the artist who designed the unifying decorative panel that is found on the various buildings. The fountain itself consists of five large, mottled bronze panels with horizontal scoring to simulate shiplap cladding. The panels meet at a prow that simulates that of a ship or a boat. The outer panels flare outward at their upper edges. A fan of water shoots off either side at the front of the piece to simulate a ship cutting through water. Originally, the fan of water was much higher than it is now and echoed the curved side panels of the sculpture. The pool in which the sculpture resides is circular but has a square-shaped base, just slightly above ground level. The Bow Wave Fountain and all portions of the courtyard north of it were completed in conjunction with the nearby Security Pacific Bank tower in 1972.

City Operations Building

The City Operations Building is a rectangular, five-story, flat-roofed institutional building. Brutalist in style, the building displays exposed concrete elevations with a base that is highly textured with an irregular jagged-edge design. The ground level features wide arched openings that seem to permit vehicle access. A row of arched clerestory window openings, which are deeply recessed, is present directly above this base. A wraparound concrete eave separates the ground floor from the upper stories. The building's upper three levels feature thin bays that are separated by full-height vertical pilasters. Across the middle floors, these windows are topped by small, segmented arched hoods of concrete. At the upper level, the windows are topped by hoods with a more pronounced arch shape. The spandrel panels above and below the windows have raked concrete detailing. The ground floor of the building's south elevation serves as a fire station. Three garage bays are present, and each has a multi-light roll-up door. Atop the building is a square component that appears to house mechanical systems. It features a pattern of thin, vertical vents with arched headers. A concrete skybridge connects the City Operations Building to the Community Concourse Parking Garage to the east. The bridge is constructed of exposed concrete and has a solid concrete railing. The eave directly above the building's ground floor wraps upward, forming a hood where the bridge enters the building. Original metal lettering that spells out "Operations Building" is visible above the bridge as one enters the building.

Significance Evaluations

California Historical Resource Status Codes

Community Concourse	
City of San Diego Administration Building	5S3
San Diego Convention and Performing Arts Center	5S3
San Diego Civic Theatre	5S3
Community Concourse Parking Garage	3CS
Bow Wave Fountain	3CS
City Operations Building	6Z

The Community Concourse

The Community Concourse appears to be eligible as a San Diego Historical Landmark under Criterion A ("Exemplifies or reflects special elements of the city's, community's, or neighborhood's historical, archeological, cultural, social, economic, political, aesthetic, engineering, landscaping, or architectural development"). Additionally, the Community Concourse appears to be eligible as a San Diego Historical Landmark under Criterion B ("Is identified with persons or events significant in local, state, or national history"). The period of significance for the Community Concourse is 1964–1965, which encompasses the completion dates for the various buildings within the complex.

With respect to city Criterion A, the Community Concourse does reflect "special elements" of the community's economic development. It is largely credited with spearheading downtown (City Centre) revitalization at a time when it was desperately needed. Its completion in 1965 served as a catalyst that drew millions of dollars to downtown for major construction projects. ²⁶ In anticipation of new construction, private investment totaling \$38 million financed the 20-story Home Federal building and two other skyscrapers. ²⁷ With respect to city Criterion B, the concourse played an important role in Centre City revitalization, an "event" that was significant in local history. It is also associated with "persons" who were significant in local history, namely, San Diegans, Inc. As for city Criterion C, the Community Concourse as a whole does not embody distinctive characteristics of a style, type, period, or method of construction and is not a valuable example of the use of indigenous materials or craftsmanship. Except for the Community Concourse Parking Garage and the San Diego Civic Theatre, other buildings associated with the Community Concourse do not appear to be historically significant examples of architectural design.

²⁶ City of San Diego. 2007. San Diego Modernism: Historic Context Statement. San Diego, CA: City of San Diego, October, p. 49.

²⁷ Hof, San Diegans, Inc.

San Diego Historical Landmark Criterion D states that a resource can be a city landmark if it "is representative of the notable work of a master builder, designer, architect, engineer, landscape architect, interior designer, artist, or craftsman." The discussion of specific buildings, below, will address the master architect issue as it pertains to each resource.

Overseeing the completion of the Community Concourse was Samuel W. Hamill, FAIA. A significant local architect, Hamill had redesigned many of the Balboa Park Exposition buildings for cultural purposes and was the chief designer of the 1938 San Diego Civic Center. For the new Community Concourse, Hamill was not listed as architect on any building permits, though he did mention in an interview that he tried to unify the various architects and follow modernist ideas, which were popular in Europe. ²⁸ Hamill appears to have had more of a ministerial role, working as a coordinator between the various architects; San Diegans, Inc.; and the other stakeholders. Though Hamill is associated with the Community Concourse, he was not as actively involved as he was during his earlier Civic Center and Balboa Park projects, both of which allowed him a much more hands-on role as an architect.

The social significance of the Community Concourse as a whole does not appear to warrant CRHR listing under Criterion 1 or NRHP Criterion A. The historic importance of the Community Concourse is highly specific to San Diego, if not Centre City itself. The same holds true for San Diegans, Inc. as an entity of persons. The significance of San Diegans, Inc. to the civic center is strictly at the municipal level, and that association does not appear to warrant listing the Community Concourse as a historic resource under CRHR Criterion 2 or NRHP Criterion B. With respect to the design, the Community Concourse as a complex does not appear to have design significance under CRHR Criterion 3 or NRHP Criterion C. Furthermore, the concourse does not appear to meet NRHP Criterion Consideration G as an exceptional example of a resource under 50 years old.

City of San Diego Administration Building (City Hall)

Similar to the other resources that make up the Community Concourse, the City of San Diego Administration Building appears eligible as a San Diego Historical Landmark under city Criteria A and B. This is due to the building being an element of the Community Concourse project, which played a significant role in spearheading the revitalization of downtown San Diego (City Centre) in the mid-1960s. Like the other buildings of the Community Concourse, the City Administration Building is considered a significant achievement of San Diegans, Inc., a locally important group of business people who advocated the regeneration of downtown through the use of city planning and various downtown business and development measures. The City Administration Building does not embody distinctive examples of a design that would warrant historic landmark listing under city Criterion C. The City of San Diego Administration Building is a relatively intact but common example of a 1960s-era tower, with its rectangular box

²⁸ Price, Transcript of an Interview with Samuel W. Hamill. Hamill's exact quote is "I tried to unify [the architects] in pursuing a philosophy as followed by some of these foreigners who were then very popular. There was one man who invented this craze about form and function, form follows function, and the other one is less is more—all those silly things." Presumably, Hamill is referring to Mies van der Rohe.

elevation, decorative concrete screen with vertical concrete fins across the front elevation, mosaic accents, articulated base with mosaic-covered balconies, and open ground floor that includes a breezeway to the concourse itself. Though the mosaic city seal on the path of the breezeway is one of the more distinguished design elements of the building, this alone does not elevate the design of the building to a level of historic significance. Overall, the design reads as a common example of its type, a Miesian-inspired postwar tower with some added decorative elements.

The City Administration Building does not appear eligible as a San Diego Historical Landmark under city Criterion D. Although George Hatch completed other municipal buildings in the city, including the San Diego Central Library and the City Operations Building (Hatch and Heimerdinger), Hatch, Wulf & Fifield Associates, the architectural firm of record for the building, is not considered a master architectural firm, according to the San Diego Modernism Historic Context Statement.

The level of significance of the resource as an element that spearheaded downtown revitalization and was associated with San Diegans, Inc. does not appear to warrant listing on either the CRHR or the NRHP under Criterion 1 or 2 or Criterion A or B, respectively. The building has served as the center of San Diego government since 1964, but this alone does not render the building historically significant under CRHR Criterion 1 or NRHP Criterion A.

Just as its design and architectural significance is insufficient for city listing under local Criterion C or D, the building does not appear to have the quality of significance necessary for listing as a significant example of 1960s mid-century modern architectural design under CRHR Criterion 3 or NRHP Criterion C. The City Administration Building is not NRHP eligible under Criterion Consideration G as an exceptionally significant resource that is less than 50 years old.

San Diego Convention and Performing Arts Center

Completed in 1964, and similar to the other resources that make up the Community Concourse, the San Diego Convention and Performing Arts Center appears eligible as a San Diego Historical Landmark under city Criteria A and B. This is due to the building being an element of the Community Concourse project, which played a significant role in spearheading the revitalization of downtown San Diego (City Centre) in the mid-1960s. The San Diego Convention and Performing Arts Center, as a component of the Community Concourse, is associated with persons who were significant to local history, namely, San Diegans, Inc., a locally important group of business people who advocated the regeneration of downtown through the use of city planning and various downtown business and development measures. By the mid-1970s, the San Diego Convention and Performing Arts Center was a locally notable venue for rock acts such as Pink Floyd, the Rolling Stones, and Bob Dylan, among others. However, the fact that such significant rock bands performed within the venue does not contribute to its significance under city Criterion A or B.

_

²⁹ City of San Diego. 1998. San Diego Concourse and Civic Theatre: Concerts, 1965–1997.

The San Diego Convention and Performing Arts Center does not embody distinctive examples of a design that would warrant historic landmark listing under city Criterion C. As a mix of Brutalist and New Formalism design systems, the building is not a successful example of either. Similar to other institutional buildings of the 1960s, the building appears to use Brutalist design traits as an excuse for cost efficiency. The materials, which include exposed concrete block and sandblasted aggregate, are displayed on a large, rectangular box-shape building that fails to convey the dynamism of more sculptural examples of Brutalism. Its extended colonnade is a character-defining feature of the building and akin to a loggia or an ancient Greek stoa, a long, low public building with an extended portico that provided shelter for the public and often faced a marketplace. However, this alone does not appear to make the building a distinctive design.

The San Diego Convention and Performing Arts Center does not appear to be eligible as a San Diego Historical Landmark under city Criterion D. Although Frank L. Hope & Associates is a significant postwar San Diego architectural firm, the San Diego Convention and Performing Arts Center does not appear to be "representative of the notable work of a master builder, designer, architect, engineer, landscape architect, interior designer, artist, or craftsman" in a manner that would warrant its listing as a city landmark under city Criterion D. San Diego's Jack Murphy Stadium (Qualcomm Stadium), another Brutalist work by the same firm, possesses shapeliness and sculptural dynamics that render it a better example of the Brutalist design system and a "representative" work by the firm. Furthermore, the decorative concrete panels across the building's spandrel designed by Malcolm Leland, a notable artist, do not lend the building design significance that would make it eligible under city Criterion D.

The level of significance of the San Diego Convention and Performing Arts Center as a constituent element of the concourse, which spearheaded downtown revitalization and was associated with San Diegans, Inc., does not appear to warrant listing of the building on either the CRHR or the NRHP under Criterion 1 or 2 or Criterion A or B, respectively. Just as the resource's design significance does not meet city Criterion C as an unremarkable example of Brutalist and New Formist design, the resource is also ineligible for CRHR Criterion 3 or NRHP Criterion C. The San Diego Convention and Performing Arts Center is not NRHP eligible under Criterion Consideration G as an exceptionally significant resource that is less than 50 years old.

San Diego Civic Theatre

The San Diego Civic Theatre was opened in January of 1965 as the last component of the Community Concourse. Similar to the other resources that make up the Community Concourse, the San Diego Civic Theatre appears eligible as a San Diego Historical Landmark under city Criteria A and B. This is due to the building being a component of the Community Concourse project, which played a significant role in spearheading the revitalization of downtown San Diego (City Centre) in the mid-1960s. The Community Concourse is the crowning achievement of San Diegans, Inc., a locally important group of business people who advocated the regeneration of downtown through the use of city planning and various downtown business and development measures.

Its curvilinear form is relatively unique and hearkens back to trends in European expressionist modernism between world wars and again during the 1960s when the Miesian model of the supremacy of the box form was beginning to be scrutinized. The 1950s and 1960s saw a trend in concert hall design that featured expressionist forms. The better known of these include the Berlin Philharmonic (1956–1963), by Hans Scharoun, and the Sydney Opera House (1957–1973), by Jorn Utzon. Regionally, the Dorothy Chandler Pavilion (1964) in Los Angeles, by Welton Becket and Associates, is not a typical rectangle but instead features convex elevations. The form of the San Diego Civic Theatre is arguably more expressionist than the Dorothy Chandler Pavilion.

Because the theater, for San Diego, embodies the distinctive characteristics of the 1960s-era theater building type, the resource appears eligible as a local-level resource under city Criterion C. This is due largely to its expressive form, which was highly distinct among other 1960s-era rectangular public buildings in San Diego.

The San Diego Civic Theatre does not appear eligible under city Criterion D. Although the theater is associated with San Diego master architect Lloyd Ruocco, who was one of the city's first architects to embrace modernism, this specific design was not Ruocco's alone but was done in concert with two other architects (Selden Kennedy and William Rosser) with whom Ruocco did not have an architectural practice. Ruocco worked with the two others through an arrangement made by stakeholders at that time, and all design decisions were made between the three architects, with additional input from outside committees and supervising architect Samuel Hamill. James Britton II, a local architectural critic for the *San Diego Union Tribune*, referred to the building as "an average house, not the masterpiece that Ruocco dreamed of for San Diego."

The level of significance of the theater as a constituent element of the concourse, which spearheaded downtown revitalization and was associated with San Diegans, Inc., does not appear to warrant listing on either the CRHR or the NRHP under Criterion 1 or 2 or Criterion A or B, respectively. The San Diego Civic Theatre presents no known associations to any other significant individuals or events that would warrant listing on either the CRHR under Criterion 1 or 2 or the NRHP under Criterion A or B.

Even though the theater appears eligible as a San Diego Historical Landmark under Criterion C, the quality of its design appears inadequate to warrant listing on either the CRHR under Criterion 3 or the NRHP under Criterion C. Despite its novel shape, which is in keeping with other 1960s-era expressionist modern theaters, the San Diego Civic Theatre exudes cost efficiency through its use of exposed, albeit textured, concrete block; exposed concrete fins; sandblasted aggregate posts at the entry; and plain stucco volumes both atop the building at its rear and on its dressing room component—all highly visible from either 3rd Avenue, C, Street, or the concourse itself. Because the theater is not a representative work of Ruocco as a master architect, the resource does not meet CRHR or NRHP Criterion 3 or C, respectively. The San Diego Civic Theatre is not NRHP eligible under Criterion Consideration G as an exceptionally significant resource that is less than 50 years old.

Community Concourse Parking Garage (Evan V. Jones Parkade)

Similar to the other resources that make up the Community Concourse, the Community Concourse Parking Garage appears eligible as a San Diego Historical Landmark under city Criteria A and B. This is due to the building being a component of the Community Concourse, which played a significant role in spearheading the revitalization of downtown San Diego (City Centre) in the mid-1960s, and the crowning achievement of San Diegans, Inc., a locally important group of business people who advocated the regeneration of downtown through the use of city planning and various downtown business and development measures.

The Community Concourse Parking Garage appears to be eligible as a San Diego Historic Landmark under Criterion C ("Embodies distinctive characteristics of a style, type, period, or method of construction or is a valuable example of the use of indigenous materials or craftsmanship"). The Community Concourse Parking Garage, today known as the Evan V. Jones Parkade, exhibits a quality of design and features that are extremely uncommon for a post–World War II parking garage. In early press, observers described the structure as "one of the most beautifully designed buildings in the [Concourse] complex." In July of 1965, the parkade was photographed by the noted architectural photographer Julius Schulman and featured on the cover of *Arts and Architecture* magazine, the preeminent California architectural journal of the post–World War II era.³⁰

A parking garage as the cover image of an important architectural journal is highly unusual.

As one nears the exterior of the structure, the pedestrian experience at the ground level is highly considered, with floating, extended beam stairways; criss-crossing pedestrian walkways adorned in decorative concrete paneling; and sculptural vehicle entry and exit ramps with soft, rounded corners. The center space of the parkade is highly unusual and unexpected. Surrounding it at the ground level are four open arches with voussoirs that are clad by artist Malcolm Leland's decorative concrete panels, which can be seen across the rest of the Community Concourse. Centered within these arches, and within the structure itself, is a circular planter at ground level. This area originally included a water feature, but it has been removed. Directly above the planter, extending the entire 11-story elevation of the structure, is an open-core atrium. This full-height space is perfectly circular and opens to a large oculus at the center of the building. The circular shape of the space is defined by a spiraling vehicle circulation element. As described in the earlier essay about the Community Concourse in contrast to 1960s design trends, the garage appears to take various cues from the work of mid-twentieth century master architect Eero Saarinen. The sculptural quality of the ramps, with smooth lines rendered in concrete, is akin to Saarinen's 1962 TWA terminal building at New York's JFK airport. The interior oculus of the garage, enclosed by arches, is akin to Saarinen's 1955 MIT chapel. Additionally, the spiraling ramps within the building's center, if the oculus is to be viewed as a skylight, appears to reference Frank Lloyd Wright's 1959 New York Guggenheim Museum, which features the spiraling ramp motif as the prominent interior feature of the building.

_

³⁰ Arts and Architecture. 1965. Tucker, Sadler & Bennett, Architects. July, cover, pp. 32–33.

Engineered by George Devlin of Detroit, the garage was designed to hold 1,000 cars, all of which could exit the structure within 20 minutes.³¹ As originally designed, the structure was essentially two garages in one. Cars entering from 1st Avenue followed a spiraling ramp to the first, third, fifth, seventh, and ninth floors.³² Vehicles entering from 2nd Avenue parked on the second, fourth, sixth, eighth, and tenth floors. The southern portion of the 2nd Avenue ramp was removed in 1972 during construction of the adjacent Security Pacific Bank tower, which was by Tucker, Sadler & Bennett. Two other ramps remain in full. A water feature that was originally located within the center of the building is now gone. However, the garage retains the rest of its original fabric, including a variety of period features with a considered relationship to the ground level pedestrian. These alterations do not compromise the integrity of the resource in such a manner that its significant character-defining features are no longer conveyed.

The Community Concourse Parking Garage appears to be eligible under city Criterion D ("Is representative of the notable work of a master builder, designer, architect, engineer, landscape architect, interior designer, artist, or craftsman"). The firm of Tucker, Sadler & Bennett operated in San Diego for more than 40 years, producing hundreds of commercial and residential projects. These include various downtown towers; multiple buildings at the University of California, San Diego and San Diego State University; and custom residences, among many others. In 2007, Hal Sadler received the Lifetime Achievement Award from the California Council of the American Institute of Architects. 33

The level of significance of the Community Concourse Parking Garage as a constituent element of the concourse, which spearheaded downtown revitalization and was associated with San Diegan, Inc., does not appear to warrant listing of the building on either the CRHR or the NRHP under Criterion 1 or 2 or Criterion A or B, respectively. At some point after its period of significance,1964, the structure was named for Evan V. Jones, a former parking superintendent for the City of San Diego. However, this association alone does not appear to render the resource eligible for CRHR listing under Criterion 2 or NRHP listing under Criterion B.

The Community Concourse Parking Garage appears to be eligible for the CRHR at the local level under Criterion 3 for embodying the distinctive characteristics of a type, for representing the work of a master architectural firm, and for possessing high artistic values. The structure is a considered and distinctive example of what is normally a perfunctory building type: the parking garage. When completed, the structure was recognized as a special example of its type. As previously mentioned, the structure features a variety of intact post—World War II design elements that cater to the pedestrian. The sculptural arrangement of spiraling auto ramps that define a monumental, multi-story interior core, along with a landscaped planter topped by a skylight, is unusually well considered for a parking garage.

2

Sadler, Hal. 2009. Telephone interview with author Daniel Paul. Los Angeles, CA. February 19.
 San Diego Union Tribune. 1964. Eleven-story 1,000-Car Garage Has Built-in 2-in-1 Feature. September

San Diego Union Tribune. 1964. Eleven-story 1,000-Car Garage Has Built-in 2-in-1 Feature. September 14, p. C9.

³³ City of San Diego, San Diego Modernism, p. 107.

Even though the Community Concourse Parking Garage appears to be CRHR eligible, the structure does not appear NRHP eligible under Criterion C. A decorative screen intended for the exterior of the building was never completed, and the previously mentioned losses of the ramp and the water feature compromise the structure's integrity. With respect to its design, the structure, in general, does not possess the quality of significance that would warrant listing on the NRHP under Criterion C. Additionally, the garage is not an exceptionally significant resource that would warrant NRHP listing under Criterion Consideration G for structures younger than 50 years old.

The Bow Wave Fountain

The Bow Wave Fountain, completed by Malcolm Leland in 1972, is located near the Community Concourse but was not designed in conjunction with it. Instead, the Bow Wave Fountain was designed in conjunction with the Security Pacific Bank tower, located just north of the San Diego Civic Theatre.

Although the fountain was created by a master artist, it has lost integrity with respect to special elements that exemplify the city's aesthetic development and therefore is not eligible for city Criterion A. According to the artist himself, the water pump appears to be failing. Symmetrical fans of water that originally projected much higher and, therefore, were in proper composition with the upper edges of the piece itself, at present project about one-third of their original intended height.

The Bow Wave Fountain has no known associations with persons or events that were significant in local, state, or national history and is therefore ineligible for San Diego Historical Landmark listing under city Criterion B. Furthermore, the Bow Wave Fountain does not appear eligible as a San Diego Historical Landmark under city Criterion C, again due to the above-mentioned alteration. However, the Bow Wave Fountain is still a rare example of a fountain that was designed by prolific mid-century designer and artist, Malcolm Leland, and the object does appear eligible under city Criterion D ("Is representative of the notable work of a master builder, designer, architect, engineer, landscape architect, interior designer, artist, or craftsman"). It should be noted that Malcolm Leland's work has been exhibited at the Los Angeles County Museum of Art, the Los Angeles Museum of Contemporary Art, the San Francisco Museum of Art, and other galleries and venues in Southern California.³⁴

The Bow Wave Fountain is not associated with significant events or persons that would warrant its listing on either the CRHR under Criterion 1 or 2 or the NRHP under Criterion A or B. However, the Bow Wave Fountain does appear to be eligible for the CRHR under Criterion 3 as a significant example at the local level of the work of a master artist (i.e., Malcolm Leland). The object's quality of significance, combined with the diminished effect from its failing water pump, does not render it eligible for NRHP listing under Criterion C. Finally, the resource is not considered to possess exceptional significance under NRHP Criterion Consideration G that would warrant listing despite its being less than 50 years old.

_

³⁴ Leland, Malcolm.1992. *Resume*, p.1.

City Operations Building

Completed in 1971, the City Operations Building does not have any historic association to the Community Concourse or to San Diegans, Inc. as do the other buildings that are being evaluated. There are no known associations to historic events or persons that would warrant listing of the City Operations Building as a San Diego Historical Landmark under city Criterion A or B. The City Operations Building is of the Brutalist style, featuring exposed concrete, a tapered base with a textured design pattern, and exposed concrete window hoods and headers. An exposed concrete skybridge appears to have been completed in conjunction with the building. Despite these features, the building is essentially a rectangular box and does not possess either the sculptural massing or the dynamic use of solids and voids seen in more significant examples of Brutalism. As an intact but unexceptional example of Brutalism, the City Operations Building does not appear eligible under city Criterion C as a distinctive example of Brutalism. The building was designed by the firm of Hatch and Heimerdinger. George Hatch, architect of the San Diego Central Library and the City of San Diego Administration Building, appears to have been the lead architect. According to the City of San Diego Modernism Historic Context Statement, neither George Hatch nor the firm of Hatch and Heimerdinger appears to be a "master architect" in manner that would warrant listing of the building as a San Diego Historical Landmark under city Criterion D.

The same lack of significant associations to events or persons that renders the building ineligible as a local landmark also applies to its ineligibility for CRHR or NRHP listing under Criterion 1 or 2 or Criterion A or B, respectively. The resource does not possess adequate design or architect significance for landmark listing under CRHR Criterion 3 or NRHP Criterion C. In addition, the City Operations Building does not possess exceptional significance that would warrant NRHP listing under Criteria Consideration G for properties that are less than 50 years old.

Findings and Conclusions

As supported by a memo from the City of San Diego dated April 13, 2010, and the above analysis, the San Diego Community Concourse, which includes the City Administration Building, the San Diego Convention and Performing Arts Center, the San Diego Civic Theatre, and the Community Concourse Parking Garage, are all historical resources for CEQA purposes. Additionally, the Bow Wave Fountain by the artist Malcolm Leland is a historical resource for CEQA purposes.

For their collective contribution in spearheading a revitalization of downtown San Diego and for their association with the group San Diegans, Inc., the buildings and features constructed as part of the Community Concourse appear to be eligible under San Diego Historical Landmark Criterion A ("Exemplifies or reflects special elements of the city's, community's, or neighborhood's historical, archeological, cultural, social, economic, political, aesthetic, engineering, landscaping, or architectural development") and city Criterion B ("Is identified with persons or events significant in local, state, or national history"). The Community Concourse as a complex possesses a period of significance of

1964 to 1965. Individually, the buildings within the Community Concourse include the City Administration Building, period of significance 1964; the San Diego Convention and Performing Arts Center, period of significance 1964; the San Diego Civic Theatre, period of significance 1965; and the Community Concourse Parking Garage, period of significance 1964.

Within the Community Concourse, the San Diego Civic Theatre appears to be eligible under city Criterion C ("Embodies distinctive characteristics of a style, type, period, or method of construction or is a valuable example of the use of indigenous materials or craftsmanship").

Within the concourse, the Community Concourse Parking Garage appears to be eligible under city Criterion C. Additionally, the garage is eligible under city Criterion D ("Is representative of the notable work of a master builder, designer, architect, engineer, landscape architect, interior designer, artist, or craftsman"). For possessing a variety of design features and elements that are sensitively handled and uncommon on the vernacular parking structure building type, the resource appears to be CRHR eligible under Criterion 3 ("The resource embodies the distinctive characteristics of a type, period, region, or method of construction or represents the work of an important creative individual or possesses high artistic values").

Located just outside the boundary of the Community Concourse and possessing a period of significance of 1972, the Bow Wave Fountain is a historical resource for CEQA purposes. For its association with Malcolm Leland, a prolific and recognized Southern California artist and sculptor of the post–World War II era, the Bow Wave Fountain appears to be eligible as a San Diego Historical Landmark under Criterion D ("Is representative of the notable work of a master builder, designer, architect, engineer, landscape architect, interior designer, artist, or craftsman"). For representing the work of an important creative individual, the Bow Wave Fountain also appears to be eligible for listing on the CRHR under Criterion 3.

Constructed in 1971, the City Operations Building was not part of the Community Concourse and does not meet any city, CRHR, or NRHP criteria for landmark listing. The building is not a historical resource for CEQA purposes.

Impacts Discussion

Impacts on cultural resources from the proposed project were evaluated by determining whether demolition activities would affect areas that contain historical sites listed on or eligible for listing on the NRHP or the CRHR or are designated as San Diego Historical Landmarks.

The proposed project would demolish two buildings that are contributing elements of the Community Concourse complex, resulting in a significant impact on a historical resource.

- Community Concourse Complex. The proposed project would entail demolishing two buildings within the Community Concourse boundary, the City Administration Building and the San Diego Convention and Performing Arts Center. Demolition of contributing elements of the historical resource are a significant effect under Section 15064.5 (b) (2)(C) of the State CEQA Guidelines.
- Community Parking Garage (Evan V. Jones Parkade), 150 C Street, is individually eligible for the CRHR under Criterion 3. The Community Concourse Parking Garage would not be demolished; however, the garage would be altered on the south elevation's second level terrace walkway. The garage was determined to be eligible individually as a San Diego Historical Landmark and CRHR eligible and therefore is considered a historical resource for the purposes of CEQA.

The proposed project would remove the convention center's second-floor terrace walkway, which connects to the garage's south elevation. The second-floor terrace walkway was not part of the original design of the garage. However, because the terrace walkway is attached, its removal would alter the present appearance of the resource, and repairs would be required. Alteration of a historical resource in a way that materially affects the physical characteristics that convey its significance in an adverse manner could be a significant effect under Section 15064.5 (b) (2)(A) of the State CEQA Guidelines.

■ Bow Wave Fountain, located in the center of the four square blocks bounded by A Street, 3rd Avenue, C Street, and 1st Avenue, is individually eligible for the CRHR under Criterion 3. The Bow Wave Fountain would not be demolished and would be preserved in place. The fountain was determined to be eligible individually as a San Diego Historical Landmark and CRHR eligible and therefore is considered a historical resource for the purposes of CEQA. The proposed project would not cause a significant effect to the fountain because it would not be demolished or materially altered in an adverse manner.

Mitigation Measures

Community Concourse Complex. The proposed project would entail demolishing two buildings within the Community Concourse boundary, the City Administration Building, and the San Diego Convention and Performing Arts Center. Prior to demolition of these elements of the Community Concourse, the buildings should be documented by narrative and photographs according to the standards of the Historic American Buildings Survey, and that documentation deposited in local archives such as the San Diego Public Library. In accordance with Section 15126.4(b)(2) of the CEQA Guidelines, the documentation would not mitigate the effects to a point where clearly no significant effect on the environment would occur.

Community Concourse Parking Garage (Evan V. Jones Parkade), 150 C Street, individually eligible for the CRHR under Criterion 3. The following mitigation measure may reduce the effect of the proposed project to less than significant: 1) remove the terrace walkway in a manner that preserves the important character-defining features of the garage and follow the Secretary of the Interior's Standards for the Treatment of Historic Properties (Secretary's Standards) when making repairs, in accordance with Section 15064.5 (b)(3) of the State CEQA Guidelines.

If the removal of the terrace walkway and redesign of the south elevation's second floor area is approved by the San Diego Historical Resources Board, that would reduce the effect to less than significant because the original portion of the historical resource that is still extant character-defining features would remain.

Bow Wave Fountain, located in the center of the four square blocks bounded by A Street, 3rd Avenue, C Street, and 1st Avenue, is individually eligible for the CRHR under Criterion 3. No mitigation is required because no significant effect was identified.

Conclusion

For their collective contribution in spearheading a revitalization of downtown San Diego and for their association with the group San Diegans, Inc., the buildings and features constructed as part of the Community Concourse appear to be eligible under San Diego Historical Landmark Criteria A and B, period of significance 1964–1965. Additionally, within the Community Concourse, the San Diego Civic Theatre, period of significance 1965, is also eligible for landmark listing under city Criterion C. The proposed project would entail demolishing two buildings within the Community Concourse boundary, the City Administration Building and the San Diego Convention and Performing Arts Center. Demolition of contributing elements of a historic district are a significant effect under Section 15064.5 (b) (2)(C) of the State CEQA Guidelines.

Also within the Community Concourse, the Community Concourse Parking Garage is eligible under city Criteria C and D, in addition to CRHR Criterion 3. For the purposes of CEQA, all of the above are historical resources. Removal of the terrace walkway from the Community Concourse Parking Garage may be a significant effect, but the effect would be mitigated to a less-than-significant level by 1) carrying out repair and the design review in accordance with the Secretary Standards, 2) leaving extant the original portion of the historical resource.

For its association with Malcolm Leland, a prolific and recognized Southern California artist and sculptor of the post–World War II era, the Bow Wave Fountain, period of significance 1972, is eligible for San Diego Historical Landmark listing under city Criterion D and CRHR listing under Criterion 3. For CEQA purposes, the Bow Wave Fountain is a historical resource. It would be preserved in place, and no impacts or mitigation were identified.

Bibliography

- Arts and Architecture. 1965. Tucker, Sadler & Bennett, Architects. July, cover, pp. 32–33.
- Blake, Peter. 1964. Functionalism. In Gerd Hatje (ed.), *Encyclopedia of Modern Architecture*. New York: Harry N. Abrams, p. 113.
- Britton, James III. 1981. Ruocco Remembered: Designs that Compliment Nature's Eye. *San Diego Union Tribune*, June 21, p. F3.
- City of San Diego. 1998. San Diego Concourse and Civic Theatre: Concerts, 1965–1997.
- City of San Diego. 2007. San Diego Modernism: Historic Context Statement. San Diego, CA: City of San Diego, October, p. 49.
- Hitchcock, Henry Russell, and Philip Johnson. 1995. *The International Style*. New York: W. W. Norton & Company, p. 29.
- Hof, Reiner M. 1990. San Diegans, Inc.: The Formative Years, 1958–1963: The Redevelopment of Downtown San Diego. In *The Journal of San Diego History*, vol. 36, no.1, winter. Available: https://www.sandiegohistory.org/journal/90winter/sdinc.htm.
- Leland, Malcolm.1992. Resume, p.1.
- Leland, Malcolm. n.d. Malcolm Leland. Information sheet.
- Los Angeles County Arts Commission. n.d. *County Collection: Los Angeles County Hall of Records*. Available: http://www.lacountyarts.org/civicart/projectdetails/id/107>.
- Nichols Chris (ed.). 2003. *Built by Becket: A Centennial Celebration*. Los Angeles: The Modern Committee of the Los Angeles Conservancy.
- Pourade, Richard F. 1977. *City of the Dream*. La Jolla, CA: Copley, p. 188.
- Price, Margaret. 1983. *Transcript of an Interview with Samuel W. Hamill (1903–1989)*. San Diego, CA: San Diego Historical Society Oral History Program, March 4.
- Rifkind, Carole. 2005. *A Field Guide to Contemporary American Architecture*. New York: Plume, pp. 114–115.
- Roth Leland. 2007. *Understanding Architecture: Its Elements, Meaning, and History*. Boulder, CO: Westview Press, pp. 221–222, 227.
- Ruocco, Lloyd. 1962. Centre City...Heart or Only Center? In *Omniart Monthly*, January.

- Sadler, Hal. 2009. Telephone interview with author Daniel Paul. Los Angeles, CA. February 19.
- San Diego Union Tribune. 1964. Eleven-story 1,000-Car Garage Has Built-in 2-in-1 Feature. September 14, p. C9.
- Serriano, Pierluigi, and Julius Schulman. 2000. *Modernism Rediscovered*. Köln, Germany: Taschen, pp. 468–471.

APPENDIX A

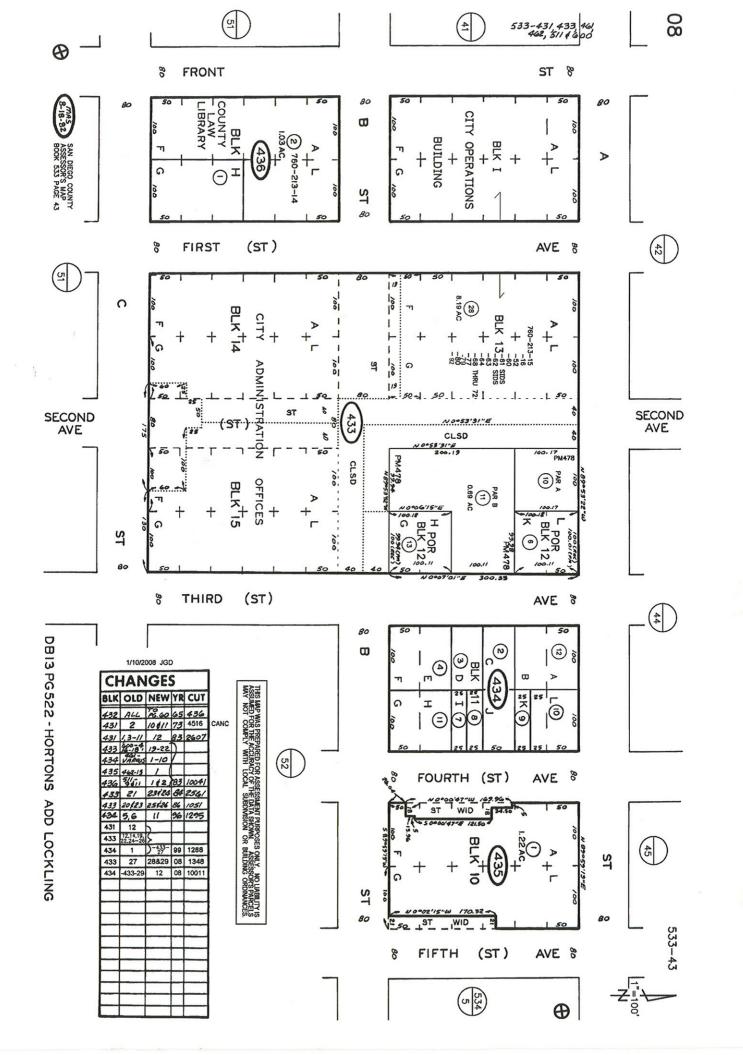
Building Development Information

County Assessor's Building Record

Notice of Completion

Construction Permits

Lot and Block Book Page



PLAN FILE NUMBER Building Permit Application APPLICANT FILL' BUILDING 118584 PERMIT NAME (OR NAME OF BUSINESS) NUMBER JOB ADDRESS City of San Diego 202 "C" Street MAILING ADDRESS SIDE YARD SET BACK REAR YARD 1600 - Pasific Highway 0 CITY TELEPHONE NUMBER USE ZONE MAP NUMBER VACANT SITE Bon Diego. 239-7511 22 A YES B.L.S. CODE ECONOMIC LOCATION CENSUS TRACT Hatch, Walff, Fifield & Associates 016 L-58 ADDRESS BUILDING AREA LOT AREA VARIANCE NUMBER 1405 - 5th Avenue 140,000 100 CITY ENCROACHMENT PERMIT TELEPHONE NUMBER PERMIT NUMBER STREET GRADE CHECK San Diego 239-2397 序 YES NO (A joint venture) SERVICE SIZE METER SIZE CLEARANCE CHECKED BY Nielsen, Stolt Lindgren & Swinerton Cleared per John Bell WC REMARKS P. O. Box 10787 CITY TELEPHONE NUMBER TYPE CONNECTION BOOK PAGE VERIFIED BY STATE LICENSE NUMBER 295-2165 Cleured per John Bell CITY LICENSE NUMBER FIRE ZONE TYPE OF CONSTRUCTION STREET IMPROVED 9813 YES. LOT BLOCK B □ NO TRACI SPECIAL INSPECTOR REQUIRED OCCUPANCY GROUP 14 & 15 Horton's Addition F-2/5-3 F YES □ NO WORK TO BE DONE PLAN CHECKED BY PLAN CHECK RECEIPT NUMBER Construct new office building E. Vossenkemper NO. OF BLDGS. PER/BLDG. TOTAL PER BUILDING VALUATION \$3,000.000 TO BUILDING PERMIT NO FEE NUMBER OF STORIES NEW MOVE LESS PLAN CHECK FEE ADD 15 DEMOLISH ALTER RESIDENTIAL SUB-TOTAL NUMBER OF OF 2 - 3 DWELLING REPAIR NON-RESIDENTIAL PROPOSED USE WATER FEE Administration Building I hereby acknowledge that I have read this application; that the in-AMOUNT ME ready acknowledge that I have read this application; that the information given is correct; and that I am the owner, or the duly authorized agent of the owner. I agree to comply with city and state laws regulating construction; and in doing the work authorized thereby, no person will be employed in violation of the Labor Code of the State of California NO FEE ATTENTION AABLICATION APPROVAL the. relating to Workmen's Compensation Insurance. THIS PERMIT THIS APPLICATION IS NOT A PERMIT UNTIL SIGNATURE (OWNER OR AGENT) DATE SIGNED AUTHORIZES SIGNED BY THE DIRECTOR OF BUILDING IN-ONLY THE SPECTION, OR HIS DEPUTY, AND FEES ARE 23 ADDRESS WORK NOTED PAID, AND RECEIPT IS ACKNOWLEDGED IN INSPECTION 275 COUNTY SANITATION DISTRICT DEPARTMENT PRIVATE DISPOSAL APPROVAL RECEIPT NO. PLOT PLAN CHECK & APPROVED: DATE Cour val HEALTH DEPT. APPROVAL 大学な ORM IN-258 (8-62) INSPECTOR SAN DIEGO

INSPECTION APPROVALS 4 465,528

INSPECTION	7 36	DATE	INSPECTOR
1) SETBACK & YARDS		Market S	AND DESCRIPTION
2 PEDESTRIAN PROTECTION	. A.	off court of the	Frank stati
3 SOIL, FOUNDATION TRENCHES & REINFORCH	NG		
4 FRAME			
5 REINFORCING STEEL	V)		127 81 313
6 ROOFING	1.55	233	
7 FIREPLACE & CHIMNEY	-	220	
8 AREA SEPARATION			
9 STAIRWAYS, SLOPE & CLEARANCE			
10 STANDPIPES & SPRINKLERS			
11 LATH			
12 OCCUPANCY SEPARATION			
13 FIRE DOORS & WINDOWS			the stands of th
14 ' EXITS HARDWARE & SIGNS			
15 SPECIAL INSPECTOR'S REPORT			
16 FINAL Compution downty			000
the later of the l	/	2/1/6/	of Wanter
CONTRACTOR OF THE PARTY OF THE	RECTI	ONB	A. A
Control of the second of the s	î B	officer 6	Walt Tall Land
	2012 16 3 17	Africa A	Cont A WHILE S
建筑的 6. 中国		MEAN TAIL	
Maria Company (Maria Company)	7.75		The Comment
		2018 F	
Mirror to the second	h - E		
A Control of the Cont	- 17	1 1 2 1 Car	1 1 1 1 1 1 1 1 1 1 1 1 1 1 1 1 1 1 1
New State of the second second	Via alla	Charles St.	C CAS TAIN
A PANA	186		William State of the Control of the

pune	Building Permit Applicatio	APPLICANT FILL	(E)	AM PILLE NI Mel (Mg.)	IMBER A //3	60.0	PERMIT	Company of the Second S	Marcal and a
-	NAME (OR NAME OF BUSINESS)	Midwig children and hard and an active day active and a second	1	JIS ADDRESS	encial installe	citrobiliada locad distribución amb el	1 14 CAN 131 PE	amai eristik para mana epite alambar bender	T
) De	City of Sec Diago		製一	DE VAPO	1 5	TEST !	eren management tenant int	england autop bei 1800 "kind manapa yang di sapabag milang disaksi kalang bel	
WHE	1600 Pacific Hory			DE YAPD		SET BACK		REAR YARD	
G	CITY	YELEPHONE NUMBER		SE ZONE		ANAP NUMBE	<u>(1</u>	I VACANT SIYE	PLAMMING
	Sen Diego	239-7511		(-		122		M YES U NO	1917
	MAME	nerente Sentitus and Americanic A	9.	LS. CODE	il-a-Mina	ECONOMIC	NOITHCOL	CENSUS TRACT	<i>a.</i>
153	f. Hope & Assoc.			i i i kanana ay				153	
1007 1000 1000 1000	1475 oth		5	HIDING ARE	Ą	LOT AREA		VARIANCE NUMBER	
100	CDY	TELEPHONE NUMBER		COLSECIMAN	OFPANT	FERALL NUM	DER	STREET GRADE CHEC	K
5	Sun Olego	202-2626		CRUACHMENT CHURED YES NO					SEN 23
	NAME	eneral mentionement design of the content of the con-		ETER SIZE	SERVICE	SIZE KIE	ARANCE	CHECKED BY	
ne	F. E. Yaung Consir. is.	W		The second second	l		n a visitation in		MATER
013	ADDRESS		72	MARKS					1
SEA	Z141 Main 6L	YELFPRONE WUMBER	ji) 87	PE COMMECT	Test	BOOK	PAGE	LVERIFIED BY	- 05
203	Sum Olean				1071	11.00.52.10	1 5 7 50 50		主法
	STATE TICENSE PROGRAM	THE COURT STANDER		E SANG	1726 5	Constanti	ON	STREET IMPROVED	1
11100.55	LOT BLOCK TRACT		ř.			4		THYES INO	
		r io dvivititus	2	ECLAL INSPEC			OCCUPANCY	GROUP)	1
	WORK TO BE DONE	Las Adding	語。AL 版 Pi	AFR CHECKEN	9¥	- 14 M 1 1	CAN'T AND SHOP BALL TO SEE	BECEIPT NUMBER	4
	Construct Convention Rel		ž.	and a survey of the sail		-			
22						NO. OF BLOGS	PERMI	G. TOTAL PES	
DESCRIPTION	and the second s	···	1	SUBDING VALUATION			Nakeli x		2
SCA	the control and the control of the c	Charles and the second	,	BUILDING P			1 42		KSPECTION
	New Move	NUMBER OF STORIES		LESS FLAN	minima wangon ca	*********************	and the special services in the first to	THE STATE OF THE S	- SR
200	ADD L. DEMOLISH	7	3	CHECK FEE		**************************************			-
	ALTER ESIDENTIAL	NUMBER OF DWELLING	1	SUB-TOTAL OF 2 - 3			1		
	REPAIR NON-RESIDENT	AL UNITS		PLUS		3, 6	1		-
1	PROPOSED USE Convention Nall		-	SEWER FEE					-
wah	AND AND COMMENTAL BASE OF THE PARTY OF THE P		6	WATER FEE	المحمولية المراجعات		4,,,,		-
for	merical sides is contestill and the Light to	owner, or the duly author-	7	4 & 5 & 6	US-	- 150	1	NO FEE	
ula	d again of the owner. I seried to compile with construction, and in doing the work ou	thorized thereby, no person 🛭	Marian.	TENTION	1	I don't	UCANO	N APPROVAL	
rel	If he employed in violation of the Labor Cou sting to Workpapps Company the Insurance	de of the State of California	Ĭ.	LING MEMAAND	11	V - 11110 c	M.	NOT A PERMIT UN	
-	MATURE (OWNER OR AGENT)	DATE SIGNED	366	HIS PERMIT LUTHORIZES	1			CTOR OF BUILDING	
	Maller Schule.		100	ONLY THE CRK NOTED				EPUTY: AND FEFS A IS ACKNOWLEDGED	
AD	Assistant City Manager		F 74	CONTRACTOR	THE ARE	SPACE PRO		12 Wellington United	1111
4805	Control of the Contro		W	SPECTION FARTMENT		C. 124 - 1	and the second		
	INTY SANITATION DISTRICT PRIVATE	DISPOSAL APPROVAL	1	OTHER DESIGNATION OF THE PARTY		DIRECTOR'S	SIGNATURE	AND THE PERSON NAMED IN COLUMN TWO IS NOT THE PERSON NAMED IN COLUMN TWO IS NAMED I	
0.00	PIAN CHECK & APPROVED	THE PROPERTY OF THE PROPERTY O	6	BANG	-	DATE	62	40 MALE FOR COLUMN TO SERVICE AND ADMINISTRA	
(EA	LTH DEPT. APPROVAL:		1					***************************************	
ON.	v: 1N-286 (8-62) INS	SPECICR		CITY OF					
NEDE	CONTRACTOR STATE OF THE PROPERTY OF THE PROPER	CONTRACTOR OF THE PROPERTY OF	42.00		-	Annesia de la constanta	and the same of th		-

-	Building Pennit Application	APPLICANT FILE	PLA	an file nu Al (4)	SA SELECTE	4.77	PERMIT		
	HAME (OR NAME CE STETEMS)	Aurophanic materials and a series of a	JOH	ADDRESS	3,440,				
6:1 0:3	City of San Cases MAILING ADDRESS		SID	E VARO		SET BACK		FEAR YARD	and the second
CHRES	Civic Cent.	SPHONE NUMBER	USE	20146		Night files	MHE.	VACANT SITE	の大学
-	Sen Slego	and a contract contract of the	B.L.	s, cost			E ZECATION	CENSUS TRACT	71AR
1,011	ADDRESS		เนล	ILDING AREA		TOP ARE		VARIANCE HUMPET	1
ARCHI	CITY FEET TEN	EPHONE NUMBER	2745	ROACHMENT JUISED	PERMIT	PERMIT I	HEARER.	STREET GRADE CISECY	EH6.
delen		2.1.4.1	i Di	YES NO	11		CLEARANCE	CRECKED BY	-
50	F. H. Y. why South		REA REA	WARKS				I	WATER
TOWN.	Trai Main Street, F. A. R.	tehcial bakitas	175	E CONNECT	ION	Norw **	PATE	VERIFIED 85	EW PR
1850				SONE				STREET IMITIONAL	155
-1.0	The same of the sa	And the second s					OCCUPANCY	C AES TI NO	-
	A tura t 13 1 19 100		B	YES LI	19-7		1 37 6	3 RECEIPT NUMBER	and contract
	WORK TO BE DONE Construct Exhibition Fire			Andrew .	rigi	111		OC. TOTAL PEE	-
MATERIA	Pacility			BUILDING VALUATION		. 11255. 1152	and in the shadow	The state of the s	NOD
DESCRIP	E NEW I MOVE	NUMBER OF SECRIES	100 m 1	SUILDING P	ERMIT	and the second		sees	138
105		13	3	CHECK FEE SUB-TOTAL	,,,,,,,,,,,,,,,,,,,,,,,,,,,,,,,,,,,,,,				-
	ALTER RESIDENTIAL REPAIR Z NON-RESIDENTIAL	NUMBER OF DWELLING UNITS 0	4	OF 2 - 3 PLUS		di -		a ha canada i calasiya ii Akkasii cana ka daa ii caada daan sa	-
	PROPOSED USE Parking and Exhibition		5	SEWER FEE	- Z			ny arana irany a	
-	A to the state of	application; that the in-		AMOUNT D	7.4	Karenii e		NO FEE	
h	restably acknowledge and the read that compared the compared the compared that the compared the compared that work with being the work with could be compared to vill strate to villustrate to villustrate to villustrate to villu	city and state laws reg- rized thereby, no person of the State of California	A	TENTION		11	11560 - 1	IN APPROVAL	
8	IGNABLIE (OW) ED DR AGENCY 3	T DATE SIGNED	E 11	HIS PERMIT	County County	01/3/45	D BY THE DIR	S NOT A PERMIT UN ECTOR OF BUILDING	IN-
	DDRES Matter Helings		83	OSK MOLED CNEA THE		PAID,	ION, OR HIS AND RECEIPT PROVIDED.	DEPUTY: AND FEES / IS ACKNOWLEDGED	IN
		FM: 理型的对话概率及新经济联合研发性		SPECTION PARTMENT	10.0%	1 -	0.00	Catagolia, 60 yr.	
H.E.	OF PLAN CHECK & APPROVAL	SPOSAL APPROVAL	6	THE REAL PROPERTY.		DATE			
	ACTH DEPT. APPROVAL	racini - Arrabattan (Arrabattan	-			10/10	Marian California		
110	э лм (9-250 (8-62) INSPI	CIOR		CITY OF		e e			

INSPECTION APPROVALS

263461

	THE CONTROL OF THE PARTY OF THE	and the second second second second second	
	INSPECTION	DATE	INSPRICTOR:
4	SETBACK & YARDS		
2	PEDESTRIAN PROTECTION		
3	SOIL, POUNDATION TRENCHES & REINFORCING	1 () () () () () () () () () (The state of the s
4	FRAME	Project to well as Ann. Christophic applic at 1	
5	REINFORCING STEEL		
5	ROOFING		
7	FIRSPLACE & CHIMNEY	THE THE STREET	
8	AREA SEPARATION		
9	STAIRWAYS, SLOPE & CLEARANCE	- 5.00	
10	STANDPIPES & SPRINKLERS		
11	LATH	, , , , , , , , , , , , , , , , , , ,	
12	OCCUPANCY SEPARATION		
13	FIRE DOORS & WINDOWS		
14	EXITS HARDWARE & SIGNS		
75	SPECIAL INSPECTOR'S REPORT	_	_
16	FINAL Englishing Reply	12/1/64	All rely
		CTIONS	
none for			
******		e i santa de la crista disensa que e en establica en el combinario en el	Control to Control (Control (C
		Partition in the Dark City	
		THE STREET STREET, STR	A BANK TO MAKEUM MAKEUM TO MAKEUM TO A ABOUT THE WAY TO A ABOUT TO
		PO OCUPACIONE DE LA CAMBRE DE L	
			**** (*********************************
		ers-recoveration and the second	

fity of Sen Diego		JOB ADDRESS 150 C 5	treet SHY BACK	RIAR YARD
1600 Pacific Hwy CHY San Diego	TELEPHONE NOWSER	USE ZONE	MAP NUMBER	VACANT SITE
F. Hope & Assoc. Dokuss 1475 Sch		BLL CODE BUILDING AREA	LOT AFEA	CENSUS TRACT L-53 VARIANCE NUMBER
any San Diego	TELEPHONE NUMBER	ENCRUACHMENT PERMIT REQUIRED	PERMIT NUMBER	STREET GRADE CHIR
F. E. Young Constr. Co.		REMARKS	E SIZE CLEARANCE	CHECKED BY
2141 Main St Inv San Blego TATE LICENSE NUMBER	TELEPHONE NUMBER 234-1841 CITY LICENSE NUMBER	TYPE CONNECTION FIRE ZONE TYPE C	BOOK PAGE	VERIFIED BY
CONSTRUCT CONVENTION HA	NUMBER OF STORIES 2 NUMBER OF DWELLING	SUB-TOTAL OF 2 - 3 PLUS SEWER FEE PLUS WATER FEE		RECEIPT NUMBER

	Building Permit Application	APPLICANT FILL INSIDE HEAVY LINES	JOB AL	120	0	74	ird	Au			
	NAME (OR NAME OF BUSINESS)	6	C ENBL TRACT NUMBE		3.0	10	PERMIT NUMBER		n		
OWNE	MAILING ADDRESS INUMBER)	(STREET) TELEPHONE NUMBER	USE ZONE	C	COOR	D. INDEX	719	PLAY	P NO	15	0
•	NAME Angeles	620/6153	LOT ARE	200	COVE	RAGE	%			OVERED 50	13
25	Makem Lela,	ud.	FRONT Y	/ARD	REAR	Sos	VI.) (STR.)	NAME (PPROVAL	138
DESIGN	PO. Bes 54 Pet	TELEPHONE NUMBER	LD. PRM		IMP. PRA	AI. REQ'D	ENCR PRMI R		CHECK		
	Potrero Ca.	478-5806	YES CURB TO	DNO D	YES	NO WORK I	YES O BE DONE	NO B.C.	CODE	DWELL	UNITS
	ADDRESS (NUMBER)	(STREET)	F. PLAN CH	S. IK. RECP'T. NO		SIGN ALTER	MOVE DEMOLISH		S	1	2
BUILDER	CITY D.	TELEPHONE NUMBER	PLAN CH	STATE OF THE STATE	X	NEW ADD	RESIDENTIA	80	3	4	5+
	STATE LICENSE NUMBER/ CLASS NO.	ITY LICENSE NUMBER	VALUATI OF WO	ON NO	O, UNITS	The state of the s	PER UNIT	Z	50	O	7
	LOT BLOCK SUBDIVISION	's Addition	FUND	PLAN CHECK FEE	10 10						
ATTON	JOB ADDRESS Third Ave	ALCOHOL:	ACC'T.	PLAN CHK. FE							
01 10	CONDITION OF SOIL AT JOB SITE GOMPACIED FILL NO. OF EXISTING BUILDINGS ON LOT AND.	LOOSE FILE	100 7342	SUB-TOTAL						3	
	DESCRIBE WORK	20	506 79750 500	SEWER FE							
WORK	sculpture		79080	966	20					k	40
POSED	EXISTING USE OF BUILDING OR PROPERTY		REQUIR	L INSPECTION ED FOR ONCRETE	E10.49	OTAL FE	ES DUE	CONST	locci	C Cop	
9	PROPOSED USE OF BUILDING OR PROPERTY I hereby acknowledge that I have read this ap	ballication: that the infor-		ASONRY ELDING, H.S. BO	ZC	DG. AREA					
age	ion given is correct; and that I am the awar, of of the owner. I agree to comply with city a structions and in doing the work authorized the	or the duly authorized nd state lows regulating reby, no person will be		E DRIVING HER (IDENTIFY)	S.F	RINKLERS	REQD FOR.				
10 V	ployed in violation of the Labor Code of the Sta Vorkmen's Compensation Insurance. NATURE (OWNER OR AGENT)	DATE SIGNED	THE RESERVE AND ADDRESS.	NTION	9	PLANS	CHECHED	R.		Y VAC	4
ile)	MORNAL	9-28-71	AUTH	ORIZES LY THE	**	PETUS	AN CHR'D &	20	-9	(Fi	M
ADD	DRESS CONTRACTOR DE	leina.	INSP	ECTION		-	APPLICATION	et er v	- 1	***	
Wet	ER SIZE SERVICE SIZE CREDIT	CHECKED BY	DEPA	RIMENT		SIGNE	PERMIT DOES NO BY THE DIRECT	101 BECC	NE VI	NU UN	C
HEM	ARKS					RECEIF	B ACKNOWLE	DOED IN	SPACE	PROVIDE	o
COP	ADDITIONAL TYPE CONN	CHICKED BY		Y OF	J	77	CAR	10			Ш
HEAR	As a first the same of the sam		SAN	DIEGO	3		11/1		US		STOR

APPENDIX B

Ownership and Occupant Information

Ownership and Occupant Information

Except for the Bow Wave fountain, all surveyed buildings and associated resources have been owned and occupied by the City of San Diego since their completion.

The property owners of the Bow Wave fountain parcel are Lowe SD CA Prop LLC. $1200\ 3^{rd}$ Avenue, San Diego, CA, 92101-4110

APPENDIX C

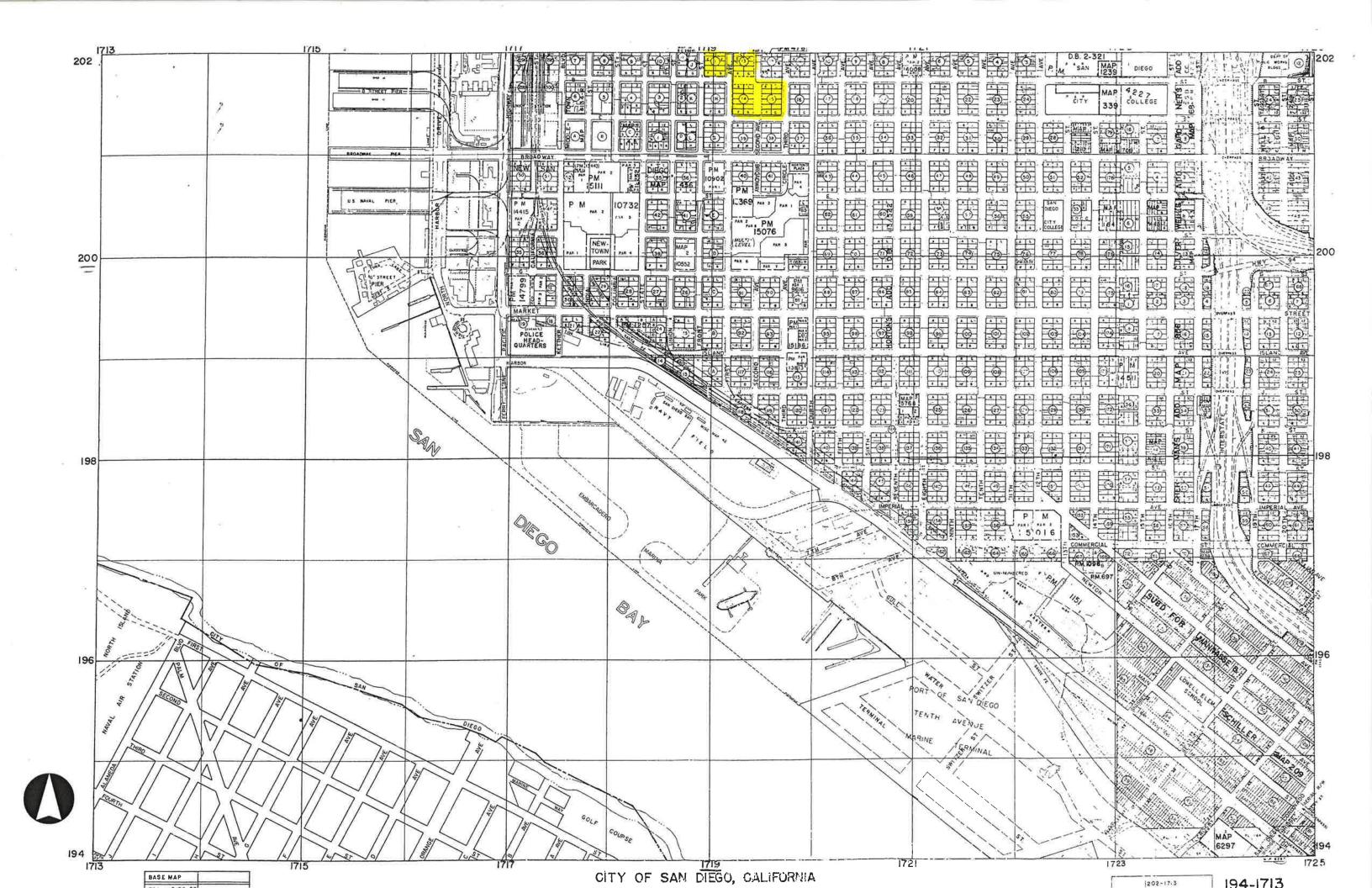
Maps

City of San Diego 800 Scale Engineering Map (with north arrow and location)

Regional Vicinity Map

Project Location Map

Area of Potential Effects (APE) Map





SOURCE: ESRI Streetmap USA (2008)



Figure 1 Regional Location

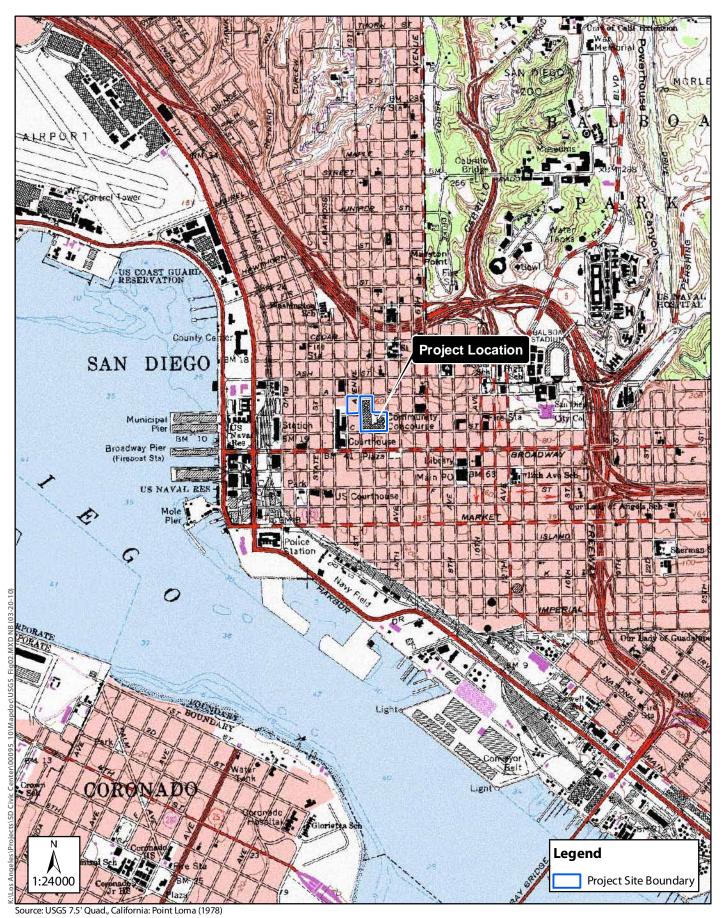


Figure 2 USGS Map



SOURCE: ESRI Streetmap USA (2008)



Figure 3 Project Vicinity

APPENDIX D DPR Forms

DPR 523 Inventory Forms: Primary, BSO, and Continuation Sheets

	Primary # HR # Trinomial		
PRIMARY RECORD NF	RHP Status Code <u>5S3</u>		
Other Listings			
Review Code Reviewer	Date		
Page _1_ of _5_			
* Resource Name or #: San Diego Community Concourse			
P1. Other Identifier: San Diego Civic Center/ Charles C. Dial Commun	nity Concourse		
	County San Diego		
b. USGS 7.5' Quad Point Loma, CA Date 1996 T			
	City San Diego Zip 92101		
d. UTM: (Give more than one for large and/or linear feature)	Zone $\underline{}11$, $\underline{}484744$ mE/ $\underline{}369980$ mN		
e. Other Locational Data: (e.g. parcel #, legal description, directions to Assessor's Parcel Number: 533-433-28-00. ST CLSD&BLKS 13			
* P3a. Description: (Describe resource and its major elements. Include design, The San Diego Community Concourse is a four acre complex that serves Concourse consists of four buildings: the Community Concourse Parking Performing Arts Center, the multi-story City Administration building whith The buildings are arranged on a large property that traverses north-south. Administration Building. Affixed to its right (east) is the Civic Theatre, a Building is the long, low-rise Convention and Performing Arts Center. A Parkade. A primary part of the Civic Center property is devoted to an operative that are character defining features of the District. Terrazzo designed of the plaza, and centered within it is a terrazzo map of San Diego in the originally the upper end of the court just below what was then B Street are specimens. Original light fixtures have drop-down white globes suspend paired off of metal poles or are affixed to various buildings. Facing the Control of the Concourse buildings are a continuous band of repeating concrete pabstract, slightly bimorphic vertical design, and unify the buildings that we P3b. Resource Attributes: [Building] Structure Object Site	as the civic center for the city of San Diego, CA. The Garage (Evan V. Jones Parkade), the Convention and ich houses City Hall, and the San Diego Civic Theatre. The southernmost edge of this property contains the City and attached due west of and behind the Administration affixed at north end of it is the multi-story Evan Jones pen plaza with various landscape features and other sign work is present upon the southern (original) portion year 1542. Irregular shaped planters that border what was re still present and feature mature tree and bush ed beneath circular metal strip casings and are either Courtyard and other public elevations, running across all banels by the artist Malcolm Leland. The panels have an were completed by various architecture firms.		
P5a. Photograph or Drawing (Photograph required for buildings, structures, and	Looking south, 3/19/2010,		
	Photo#P1030103.jpg		
	* P6. Date Constructed/Age and Sources:		
	☐ Prehistoric ☐ Both		
	1964-1965		
	* P7. Owner and Address:		
	City of San Diego		
THE RESERVE THE PARTY NAMED IN COLUMN TWO IS NOT	202 C Street		
	San Diego, CA 92101		
	MMunicipal		
	* P8. Recorded by: (Name, affiliation, address) Daniel Paul / David Greenwood		
	ICF International		
	811 W 7th ST, Suite 800		
	Los Angeles, CA 90017		
	* P9. Date Recorded: 3/26/2010		
	* P10. Survey Type: (Describe)		
	Intensive Level Survey		
	Con Dioco Community Dio Francisco 11		
* P11. Report Citation: (Cite survey report/other sources or "none") <u>Downto</u>	wii Sail Diego Community Pian Environmental Imp		
* Attachments: NONE Location Map Sketch Map 🗸 Con	tinuation Sheet ✓ Building, Structure, and Object Record		
	Milling Station Record ☐ Rock Art Record ☐ Artifact Record		
Photograph Record Other: (List)			
DDD 5224 (4/05)	* Demuised Information		

	Primary #
BUILDING, STRUCTURE, AND OBJECT RE	
	NRHP Status Code 5S3
* Resource Name or #: San Diego Community Concourse B1. Historic Name: San Diego Community Concourse B2. Common NameSan Diego Civic Center; Charles C. Dial Communi	rations.)
* B7. Moved? No Yes Unknown Date Origin * B8. Related Features:	nal Location:
	uilder:
* B10. Significance: Them Community Planning and Development	
Period of Significance 1964-1965 Property Type Institution (Discuss importance in terms of historical or architectural context as defined by theme. The Community Concourse appears to be eligible as a City of San Diegon reflects special elements of the city's, a community's, or a neighborhood political, aesthetic, engineering, landscaping, or architectural development be eligible as a City of San Diego Historical Landmark under Criterion state, or national history." The period of significance for the Communicompletion dates for the various buildings within the complex. Regarding special elements of a community's economic development." Largely or revitalization at a time when it was desperately needed, its completion downtown for major construction projects. In anticipation of new constitute 20-story Home Federal building and two other skyscrapers. For city revitalization is also an "event" significant in local history, one that Regarding City Criterion C, the Community Concourse as a whole doe period, or method of construction and is not a valuable example of the the Community Concourse Parking Garage and the San Diego Civic Tl Concourse do not appear to be historically significant examples of arch Criterion D states that a resource can be a city landmark if (Please see B11. Additional Resource Attributes: (List attributes and codes):	go Historical Landmark under Criterion A: "Exemplifies or od's historical, archeological, cultural, social, economic, nent." Additionally, the Community Concourse appears to a B: "Is identified with persons or events significant in local, atty Concourse is 1964–1965, which encompasses the ing City Criterion A, the Community Concourse "reflects redited with spearheading downtown (City Centre) in 1965 served as a catalyst that drew millions of dollars to struction, private investment totaling \$38 million financed ty Criterion B, the Concourse's important place in Centre at is associated with the "persons" of San Diegans, Inc. is not embody distinctive characteristics of a style, type, use of indigenous materials or craftsmanship. Except for heatre, other buildings associated with the Community hitectural design. City of San Diego Historical Landmark
* B12. References: Brooks, Joe. "Gala Ceremonies Open Concourse." The San Diego Union 16 Sept. 1964: a1. Print. Hof, Reiner M. "San Diegans, Inc. []" The Journal of San Diego History V.36, No.1, Winter 1990. City of San Diego. "San Diego Modernism: Historic Context Statement" 2007, 91-92. B13. Remarks:	Act demy Act de
* B14. Evaluator: Daniel Paul Date of Evaluation: 3/26/2010 (This space reserved for official comments.)	San Diego San Diego City Hall Coty Hall Coty Storie Coty Storie

State of California The Resources Agency DEPARTMENT OF PARKS AND RECREATION		Primary # HR #	
CONTINUATION SHEET		Trinomial	
Page 1 of 5 * Resource Name or #: (A	Assigned by recorder	San Diego Community Concourse	
* Recorded by: Daniel Paul / David Greenwoo	od	*	Date: 3/26/2010
☐ Continuation ☐ Update			

Significance, ctd:

it "is representative of the notable work of a master builder, designer, architect, engineer, landscape architect, interior designer, artist, or craftsman." Overseeing the completion of the Community Concourse was Samuel W. Hamill, FAIA. A significant local architect, Hamill had redesigned many of the Balboa Park Exposition buildings for cultural purposes and was the chief designer of the 1938 San Diego Civic Center. For the new Community Concourse, Hamill was not listed as architect on any building permits, though he did mention in an interview that he tried to unify the various architects and follow Modernist ideas, which were popular in Europe. Hamill appears to have had more of a ministerial role, working as a coordinator between the various architects, San Diegans, Inc., and the other stakeholders. Though Hamill is associated with the Community Concourse, the work is not representative of Hamill the way that the pre-existing Civic Center, and his Balboa Park work is; both of which he had a much more hands-on involvement as an architect. The Community Concourse does not appear eligible as a landmark under City Criterion D.

The social significance of the Community Concourse as a whole does not appear to warrant California Register listing under Criterion 1, or National Register Criterion A. The historic importance of the Community Concourse is highly specific to San Diego, if not Centre City itself. The same holds true for San Diegans, Inc. as an entity of persons. The significance of San Diegans, Inc. to the civic center is strictly at the municipal level, and that association does not appear to warrant the listing of the Community Concourse as a historic resource under California Register Criterion 2 or National Register Criterion B. With respect to the design, the Community Concourse as a complex does not appear to have design significance under CRHR Criterion 3, or NRHP Criterion C. Furthermore, the Concourse does not appear to meet NRHP Criterion Consideration G as an exceptional example of a resource under 50 years old.

State of California-The Resources Agency	Primary #
DEPARTMENT OF PARKS AND RECREATION	HR #
CONTINUATION SHEET	Trino mial

Page 5_ of _5 Resource Name or #: San Diego Community Concourse

APN: 533-433-28-00

* Recorded by: <u>Daniel Paul / David T. Greenwood</u>

[X] Continuation [] Update

P3b. Resource Attributes: HP14. Government building[s]; HP12. Civic Auditorium; HP 10. Theater; HP39. Other.


Additional Photographs:




Plaza, Community Concourse. View: North.



Plaza, Community Concourse. View: South.



Overview, Community Concourse. View: South, downward.



Terrazzo detail, Community Concourse Plaza.

State of California The Resources Agency DEPARTMENT OF PARKS AND RECREATION		Primary #			
DEPARTMENT OF PARKS AND RECREATION			HR # Trinomial		
PRIMARY RECORD			us Code 5S3		
	Other Listings	min out			
	Review Code	Reviewer		Date	
Page _1_ of _3_					
* Resource Name or #: City Administra	ation Building				
P1. Other Identifier:	-				
P2. Location: • Not for Publication		a. County <u>S</u>			
b. USGS 7.5' Quad Point Loma, C	ΣA Da		; 1/4 of1/4 of \$		
c. Address 202 C Street		City San	ne 11 , 484745	Zip 92101 mE/ 3619921 mN	
d. UTM: (Give more than one for large. Other Locational Data: (e.g. parc	-		- ,		
Assessor's Parcel Number: 533				is, etc. as app	
The City of San Diego City Administration concrete base at either end of its southbays at the ground level. Double height the front elevation. Above the ground aluminum strips further break up these concrete fins that protrude out from the each floor are a pairs of concave shape with aluminum frames. The entirety of surround. At the upper portion of the surround, and behind them at the upper the tower are slightly recessed from the connects over to the courtyard behind except for four scored lines that run the tower. (See continuation sheet). P3b. Resource Attributes: (List attributes P4. Resources Present: Building P5a. Photograph or Drawing (Photograph P5a. Photograph or Drawing (Photograph P5a. Photograph P5a. P6a. P6a. P6a. P6a. P6a. P6a. P6a. P6	ation Building is a rectafacing front elevation in square columns of selevel is a slightly receivabays. Above these lose south elevation between the upper 13 floors' selevel is a blank of the upper levels. The the tower. The narrow elevation of their heighbors. The sand codes) HP14. Garage Structure Objection of the selevation of the selevation of the selevation of the selevation.	tangular plan, 15 stor. Between the base ecored concrete, simil ssed balcony of pink wer two levels, the useen each window bay ndows behind them a both elevation is enfrating metal fins are functional floor is large by, side elevations of the from just above the covernment Building of Site District	y office tower. The build elements are numerous larger to the base, are present mosaic tile of varying shapper 13 levels contain larger. Affixed to these fins at the not readily visible and amed in a continuous, boyall-height and touch the up of a light pink color. The ely open. In middle of it is the tower are concrete and the recessed lower two levels. Element of District P5b. Description of Photo Looking north, 2/11/20 Photo#P1030069.jpg *P6. Date Constructed/	ing features a scored ge, glass-enclosed open at the lower levels of ades. Applied vertical ge, full-height vertical the spandrel level of are ribbon windows a shaped, concrete oper edge of the etwo lower levels of a breezeway that are largely blank els to the top of the (View, date, etc.) or: (Vi	
* P11. Report Citation: (Cite survey report	t/other sources or "none") Downtown San	Diego Community Plan	n Environmental Imp	
Cite survey repor	er sources of none) DOWINOWII SAII		I EIIVIIOIIIIEII(AI IIII)	
Attachments: NONE Location	· —			ructure, and Object Record	
Archaeological Record District Record Photograph Record Other: (List)	cord Linear Feature	Record Milling Sta	tion Record Rock Art R	ecord Artifact Record	

State of California The Resources Agency	Primary #
DEPARTMENT OF PARKS AND RECREATION	HR #
BUILDING, STRUCTURE, AND OBJECT RE	CORD
Page 2 of 3	NRHP Status Code $\underline{5S3}$
* Resource Name or #: City Administration Building	
B1. Historic Name: San Diego City Administration Building	
B2. Common NameSan Diego City Hall	
	Present Use: City Administration Building
* B5. Architectural Style: Modern	
* B6. Construction History: (Construction date, alterations, and date of alter On June 13, 1963, San Diego Building permit No. H17398 was issued to City cost of \$3,000,000.	
* B7. Moved? VNo Yes Unknown Date Original Property No Service No. 1 Property No.	nal Location:
B9a. Architect: George Hatch b. B	uilder:
* B10. Significance: Them Community Planning and Development	
Period of Significance 1965 Property Type Building	
(Discuss importance in terms of historical or architectural context as defined by them. Similar to the other resources that comprise the Community Concourse eligible as a San Diego Historical Landmark under City Criterion A arc Community Concourse project, which played a significant role in spea Centre) in the mid-1960s. Like the other buildings of the Community C significant achievement of San Diegans, Inc., a locally important group downtown through the use of city planning and various downtown bus Building does not embody distinctive examples of a design that would The City of San Diego Administration Building is a relatively intact by rectangular box elevation, decorative concrete screen with vertical contact articulated base with mosaic-covered balconies, and open ground floor the mosaic city seal on the path of the breezeway is one of the more dinot elevate the design of the building to a level of historic significance type, a Miesian-inspired postwar tower with some added decorative electrical contact and the path of the breezeway is one of the more dinot elevate the design of the building to a level of historic significance type, a Miesian-inspired postwar tower with some added decorative electrical contact and the path of the breezeway is one of the more dinot elevate the design of the building to a level of historic significance type, a Miesian-inspired postwar tower with some added decorative electrical contact and the path of the breezeway is one of the more dinot elevate the design of the building to a level of historic significance type, a Miesian-inspired postwar tower with some added decorative electrical contact and the path of the breezeway is one of the more dinot elevate the design of the building to a level of historic significance type.	e, the City of San Diego Administration Building appears and B. This is due to the building being an element of the rheading the revitalization of downtown San Diego (City Concourse, the City Administration Building is considered a profession of business people who advocated the regeneration of iness and development measures. The City Administration warrant historic landmark listing under City Criterion C. Lat common example of a 1960s-era tower, with its acrete fins across the front elevation, mosaic accents, at that includes a breezeway to the concourse itself. Though stinguished design elements of the building, this alone does a Coverall, the design reads as a common example of its
B11. Additional Resource Attributes: (List attributes and codes):	
* B12. References:	(Sketch map with north arrow required)
2.2. References.	100 8 300
B13. Remarks:	A St Carbot Hill A St Academy of San Deepo Board Board of the Wr. Read Educate State Opening Control of the Wr. Re
* B14. Evaluator: Daniel Paul	CAssociates III
Date of Evaluation: 3/26/2010	St 100 C St
(This space reserved for official comments.)	W C St San Dego City Council Dail, BONCO Rocco Nat Cline San Dego San Dego Clay Council Westgate Hotel San Dego San

				he Resources Agency		Primary #	
DEPART	MEN	IT OI	F PAF	RKS AND RECREATION		HR #	
CON.	TIN	JU.	ΔΤ	ION SHEET		Trinomial	
0011		10	- \ 	OIT OITEET		<u> </u>	
Page	3	of	3	* Resource Name or #:	(Assigned by recorder	City Administration Building	
* Record	ed b	y:	Dan	- niel Paul / David Greenw	ood .		* Date: 3/26/2010
☐ Cont	inua	tion		Update			

P3a. Description:

The rear elevation of the City Administration Building faces north onto the Concourse plaza. The rear elevation is treated differently than the front, with 6 window bays across each floor, each with groupings of four windows. Each bay is slightly recessed behind a large concrete framing system running across the entirety of the elevation. Tope-colored metal spandrel panels are also present at the rear elevation. Affixed at the rear elevation is a large, rectangular plan component, presumably elevator shafts, that is clad entirely in concrete and features the same full-height scoring seen at the side elevations. This component does not touch the ground, but instead ends at the roof of a low-rise component building of the Civic Theatre. Likewise, the southern end of the Convention and Performing Arts Center is also connected to the City Administration Building.

B10. Significance:

The City Admistration Building does not appear eligible as a City of San Diego Historical landmark under City Criterion D. Although George Hatch completed other municipal buildings in the city, including the San Diego Central Library and the City Operations Building (Hatch and Heimerdinger), Hatch, Wulf & Fifield Associates, the architectural firm of record for the building, is not considered a master architectural firm, according to the San Diego Modernism Historic Context Statement.

The level of significance of the resource as an element that spearheaded downtown revitalization, one associated with San Diegans Inc, does not appear to warrant listing of the resource on either the California Register or the National Register under Criteria 1 or 2, or A or B, respectively. The building has served as the center of San Diego Government since 1964 but this alone does not render the building historically significant under California Register Criterion 1 or National Register Criterion A.

Just as its design and architectural significance is insufficient for City listing inder locala Criteria C or D, the building does not appear to have the quality of significance necessary for listing as a significant example of 1960s mid-century modern architectural design under California Register Criterion 3, or National Register Criterion C. The City Administration Building is not National Register eligible under Criterion Consideration G as an exceptionally significant resource that is less than 50 years old.

DEPARTMENT OF PARKS AND RECREATION	Primary #
	rinomialIRHP Status Code _5S3
Other Listings	
Review Code Reviewer _	Date
Page 1 of 3 * Resource Name or #: San Diego Convention and Performing Arts Cen P1. Other Identifier: * P2. Location: ✓ Not for Publication Unrestricted a b. USGS 7.5' Quad Point Loma, CA Date 1996 c. Address 202 C St.	. County San Diego T; R; 1/4 of1/4 of Sec; B.M. City San Diego
 d. UTM: (Give more than one for large and/or linear feature) e. Other Locational Data: (e.g. parcel #, legal description, directions to Assessor's Parcel Number: 533-433-28-00. ST CLSD&BLK 14 	4.
* P3a. Description: (Describe resource and its major elements. Include design The San Diego Convention and Performing Arts Center, is a large, two-north-south, and its southern portion is connected to the City Administra continuous, repeating set of full-height exposed concrete columns seaml series of repeating bays. Each of these bays features round- cornered he entirety of the building and running continuously between these are repeating abstract design completed by the artist Malcolm Leland. At the east fact these bays at each level is a long, wide, double loggia. The upper level has been altered. Inset within the loggia and the colonnade, the structure main entries into the building are also at the east elevation, and feature pwindow. The east-facing elevation features four ticket windows at the level. The upper level bays of the building's southwest portion feature of Convention and Performing Arts Center Building features original back affixed at various places. At the south end of the long covered concours are present. (See continuation sheet).	story, flat-roofed, rectangular plan building acclimated ation Building. Its predominant exterior feature is a lessly meeting a continuous lintel, that together define a caders. Between the first and second levels, traversing the cating concrete decorative panels of a vertically oriented ing elevation, which faces onto the court, recessed within loggia has metal railing at its outer edge, and this railing at elevation itself has bays of exposed concrete block. The paired aluminum framed glass doors with a large transom ower level, and two additional ticket windows at the upper fixed glazing set between thick aluminum mullions. The lit signage with a 1960s era logo, and marquees are also see glass door entries into the City Administration Building
* P3b. Resource Attributes: (List attributes and codes) HP12 Civic auditori * P4. Resources Present: Building Structure Object Site	□ District □ Element of District □ Other (Isolates, etc.)
P5a. Photograph or Drawing (Photograph required for buildings, structures, a	P5b. Description of Photo: (View, date, etc.) Looking west, 2/11/2010, Photo#P1030064.jpg * P6. Date Constructed/Age and Sources: Prehistoric Historic Both 1964 * P7. Owner and Address: City of San Diego 202 C Street San Diego, CA 92101 * P8. Recorded by: (Name, affiliation, address) Daniel Paul / David Greenwood ICF International 811 W 7th ST, Suite 800
	Los Angeles, CA 90017 * P9. Date Recorded: 3/26/2010 * P10. Survey Type: (Describe) Intensive Level Survey own San Diego Community Plan Environmental Imp ntinuation Sheet Building, Structure, and Object Record Milling Station Record

	Primary #
BUILDING, STRUCTURE, AND OBJECT RE	CORD
	NRHP Status Code <u>5S3</u>
* Resource Name or #: San Diego Convention and Performing Arts Center	er
B1. Historic Name:	
B2. Common NameSan Diego Convention and Performing Arts Center	
B3. Original Use: Civic Theater * B5. Architectural Style: Brutalism and New Formalism	Present Use: Convention and Performing Arts
* B6. Construction History: (Construction date, alterations, and date of alte On April 12, 1965, San Diego Building permit No. A63462 was issued to City \$4,131,990.	
* B7. Moved? ☐ No ☐ Yes ✔ Unknown DateOrigin * B8. Related Features:	nal Location:
B9a. Architect:b. B	uilder:
* B10. Significance: Them	
Period of Significance 1965 Property Type (Discuss importance in terms of historical or architectural context as defined by theme Completed in 1964 and similar to the other resources that comprise the Arts Center appears eligible as a San Diego Historical Landmark under an element of the Community Concourse project, which played a significant Diego (City Centre) in the mid-1960s., the Convention and Perform Concourse is associated to the significant "persons" of San Diegans, In advocated the regeneration of downtown through the use of city planni measures. By the mid-1970s, the San Diego Convention and Performin such as Pink Floyd, the Rolling Stones, and Bob Dylan, among others, performed within the venue does not contribute any more to its signific Performing Arts Center does not embody distinctive examples of a des Criterion C. As a mix of Brutalist and New Formalism design systems, to other institutional buildings of the 1960s, the building appears to use The materials, which include exposed concrete block and sandblasted a building that fails to convey the dynamism of more sculptural example	e, period, and geographic scope. Also address integrity.) c Community Concourse, the Convention and Performing or City Criterion A and B. This is due to the building being ficant role in spearheading the revitalization of downtown ming Arts Center, as a component of the Community ac., a locally important group of business people who and various downtown business and development ag Arts Center was a locally notable venue for rock acts. However, the fact that such significant rock bands cance under City Criteria A or B. The Convention and ign that would warrant historic landmark listing under City the building is not a successful example of either. Similar as Brutalist design traits as an excuse for cost efficiency.
B11. Additional Resource Attributes: (List attributes and codes):* * B12. References:	(Sketch map with north arrow required) Ast
B13. Remarks: * B14. Evaluator:	B St Deep Opera Son D
Date of Evaluation:	18
(This space reserved for official comments.)	C St WC St C St Support St

State of California The Resources Agency	Primary #
DEPARTMENT OF PARKS AND RECREATION	HR #
CONTINUATION SHEET	Trinomial
Page 3 of 3 * Resource Name or #: (Assigned	ed by recorder San Diego Convention and Performing Arts Center
* Recorded by: Daniel Paul / David Greenwood	* Date: 3/26/2010
✓ Continuation	
P3a. Description:	
The northern, rear portion of the building is connected	ed to the Community Concourse Parking Garage by a full-width terrace.

B10. Significance:

Its extended colonnade is a character-defining feature of the building and akin to a loggia or an ancient Greek Stoa: a long, low public building with an extended portico that provided shelter for the public and often faced a marketplace. However, this alone does not appear to make the building a distinctive design.

The Convention and Performing Arts Center does not appear to be eligible as a City Landmark under city Criterion D. Although Frank L. Hope & Associates is a significant postwar San Diego architectural firm, the San Diego Convention and Performing Arts Center does not appear to be "representative of the notable work of a master builder, designer, architect, engineer, landscape architect, interior designer, artist, or craftsman" in a manner that would warrant its listing as a city landmark under city Criterion D. San Diego's Jack Murphy Stadium (Qualcomm Stadium), another Brutalist work by the same firm, possesses shapeliness and sculptural dynamics that render it a better example of the Brutalist design system and a "representative" work by the firm. Furthermore, the decorative concrete panels across the building's spandrel designed by Malcolm Leland, a notable artist, do not lend the building design significance to make it eligible under City Criterion D.

The level of significance of the Convention and Performing Arts Center as a constituent element of the Concourse that spearheaded downtown revitalization, a resource associated with San Diegans Inc, does not appear to warrant listing of the building on either the California Register or the National Register under Criteria 1 or 2, or A or B, respectively. Just as the resource's design significance does not meet City Criteria C, as an unremarkable example of Brutalist and New Formalist design, the resource is ineligible for California Register Criterion 3, or National Register Criterion C. The San Diego Convention and Performing Arts Center is not NRHP eligible under Criterion Consideration G as an exceptionally significant resource that is less than 50 years old.

State of California The Resources Agency DEPARTMENT OF PARKS AND RECREATION	Primary #
PRIMARY RECORD	TrinomialNRHP Status Code _5S3
Other Listings	
Review Code Review	werDate
Page of * Resource Name or #:San Diego Civic Theatre P1. Other Identifier: * P2. Location:Not for PublicationUnrestricted b. USGS 7.5' QuadPoint Loma, CA Date199 c. Address1100 3rd Avenue d. UTM: (Give more than one for large and/or linear feature) e. Other Locational Data: (e.g. parcel #, legal description, direction Assessor's Parcel Number: 533-433-28-00. ST CLSD&BL)	
* P3a. Description: (Describe resource and its major elements. Include de The San Diego Civic Theatre is an irregular plan, four story perform Concourse. The exterior of the building has variegated massing and and is made of textured concrete block with irregularly placed full-helevations. Between many of these fins, at the semi-circular front elevations. These windows are set in bronze mullions. The recessed geometric continuous sets of bronze-framed single leaf glass doors set behind window treatment seen at the front elevation continues across the sic curve inward and toward the five-story flat roofed flyloft, which is a The theatre's flyloft is affixed to the City Administration Building. In instead meets beneath it a two story flat roofed, covered loading area curves inward or bulges out at various elevations. This loading area echoes the irregular patterning of the fins upon the theater's frontal component is an elliptical shaped decorative fountain and pool with composed but asymmetrical parts, and at the present time it is empty	nance venue located at the southeast portion of the Community materials. The front elevation is predominately semi-circular neight vertical concrete fins along the front and side evation, are narrow, full-height window bays that peak ground level at the front elevation features multiple, exposed, sandblasted aggregate concrete posts. The fin and de elevations, albeit with fewer intervals. The side elevations tall rectangular component clad in smooth, painted concrete. Much of the flyloft's exterior does not touch the ground, but a. The loading area is of an irregular plan, with massing that exterior is of textured concrete with irregular scoring that elevations. Affixed to the south elevation of the loading brick trim. This water feature is divided into three separate
* P3b. Resource Attributes: (List attributes and codes) HP10 Theater	
* P4. Resources Present: Building Structure Object S P5a. Photograph or Drawing (Photograph required for buildings, structure) * P11. Report Citation: (Cite survey report/other sources or "none") Dox	P5b. Description of Photo: (View, date, etc.) Looking southeast, 2/11/2010, Photo#P1030037.jpg * P6. Date Constructed/Age and Sources: Prehistoric Historic Both 1965 * P7. Owner and Address: City of San Diego 202 C Street San Diego, CA 92101 MMunicipal * P8. Recorded by: (Name, affiliation, address) Daniel Paul / David Greenwood ICF International 811 W 7th ST, Suite 800 Los Angeles, CA 90017 * P9. Date Recorded: * P10. Survey Type: (Describe) Intensive Level Survey
* Attachments: NONE Location Map Sketch Map Archaeological Record District Record Linear Feature Record Photograph Record Other: (List)	Continuation Sheet ✓ Building, Structure, and Object Record ✓ Rock Art Record

State of California The Resources Agency DEPARTMENT OF PARKS AND RECREATION	Primary # HR #	
BUILDING, STRUCTURE, AND OBJECT RECORD		
	NRHP Status Code 5S3	
* Resource Name or #: San Diego Civic Theatre B1. Historic Name: San Diego Civic Theatre B2. Common NameSan Diego Civic Theatre B3. Original Use: Civic Theater B4. * B5. Architectural Style: Expressionist Modern * B6. Construction History: (Construction date, alterations, and date of alterations)	Present Use: Civic Theater erations.)	
* B7. Moved? No Yes Unknown Date Original Part No Service No Se	inal Location:	
B9a. Architect: Ruocco, Kennedy & Rosser *B10. Significance: Them Community Planning and Development Period of Significance 1965 Property Type Building Applicable Criteria City: A,B,C (Discuss importance in terms of historical or architectural context as defined by theme, period, and geographic scope. Also address integrity.) The San Diego Civic Theatre was opened in January of 1965 as the last component of the Community Concourse. Similar to the other resources that comprise the Community Concourse, the San Diego Civic Theatre appears eligible as a San Diego Historical Landmark under City Criterion A and B. This is due to the building being a component of the Community Concourse project, which played a significant role in spearheading the revitalization of downtown San Diego (City Centre) in the mid-1960s. The Community Concourse is the crowning achievement of San Diegans, Inc., a locally important group of business people who advocated the regeneration of downtown through the use of city planning and various downtown business and development measures. Its curvilinear form is relatively unique and hearkens back to trends in European expressionist Modernism between world wars and again during the 1960s when the Miesian model of the supremacy of the box form was beginning to be scrutinized. The 1950s and 1960s saw a trend in concert hall design that featured expressionist forms. The better known of these include the Berlin Philharmonic (1956–1963), by Hans Scharoun, and the Sydney Opera House (1957–1973), by Jorn Utzon. Regionally, the Dorothy Chandler Pavilion (1964) in Los Angeles, by Welton Becket and Associates, is not a typical rectangle but instead features convex elevations. The form of the San Diego Civic Theatre is arguably more expressionist than the Dorothy Chandler Pavilion. Because the Theatre, for San Diego, embodies the distinctive characteristics of the 1960s era theatre building type, the resource appears eligible as a local level resource under City Criterion C. This is due largely to its		
B11. Additional Resource Attributes: (List attributes and codes): * B12. References: Britton III, James. Ruocco Remembered [] San Diego Union Tribune, Jun 21, 1981: F3. B13. Remarks: * B14. Evaluator: Daniel Paul Date of Evaluation: 3/26/2010 (This space reserved for official comments.)	(Sketch map with north arrow required) Solution and Solution arrow required) Margaria Man of San Dega Ron State Mars College Ron State Mars College Ron State Mars College Ron State Ron	
	SAN DEFOO 191 GAIL BONDS 19 GAIL BONDS 11 GAIL A GO State C State 11 Reco San Deep San Deep 1	

	The Resources Agency PARKS AND RECREATION		Primary # HR #	
CONTINUA	TION SHEET		Trinomial	
Page 3 of	2 * Resource Name or #:	(Assigned by recorder	San Diego Civic Theatre	
* Recorded by:	Daniel Paul / David Greenwo	ood		* Date:
Continuation	Update			

P3a. Description:

The fountain is trimmed with smaller scale concrete panels by Malcolm Leland, which are seen on other parts of the concourse. However, research indicates that this particular fountain is not by Leland. Surrounding the fountain is a small landscaped area with palm trees, birds of paradise, and flower specimens. This landscaping appears to be a later addition. At the rear of the building is a single-story, flat-roofed dressing room with a slightly irregular square plan. The dressing room is stucco clad, and the decorative concrete panels seen across other parts of the civic center run the length of the exposed elevations directly beneath the roofline. Affixed to these panels are globe-style light fixtures set within an open canopy framework. A proclamation with metal lettering dating from the 1965 dedication ceremony for the concourse is present on the north elevation of the dressing room component. Just northeast of the theater is a standalone metal sign and marquee. It consists of three concave, backlit faces that are supported by three exposed metal beams.

B10. Significance:

The San Diego Civic Theatre does not appear eligible under City Criterion D. Although the theater is associated with San Diego master architect Lloyd Ruocco, who was one of the city's first architects to embrace Modernism, this specific design was not Ruocco's alone but was done in concert with two other architects (Selden Kennedy and William Rosser) with which Ruocco did not have an architectural practice. Ruocco worked with the two others through an arrangement made by stakeholders at that time, and all design decisions were made between the three architects, with additional input from outside committees and supervising Samuel Hamill. James Britton II, a local architectural critic for the San Diego Union Tribune, referred to the building as "an average house, not the masterpiece that Ruocco dreamed of for San Diego."

The level of significance of the Civic Theatre as a constituent element of the Concourse that spearheaded downtown revitalization, a resource associated with San Diegans Inc, does not appear to warrant listing of the building on either the California Register or the National Register under Criteria 1 or 2, or A or B, respectively. The San Diego Civic Theatre presents no known associations to any other significant individuals or events that would warrant listing of the resource on either the California Register under Criteria 1 or 2, or the National Register under Criteria A or B.

Even though the theatre appears eligible as a City Historical Landmark under Criterion C, the quality of its design appears inadequate to warrant listing on either the California Register under Criterion 3, or the National Register under Criterion C. Despite its novel shape, which is in keeping with other 60s-era expressionist modern theatres, the Civic Theatre theater exudes cost efficiency through its use of exposed, albeit textured, concrete block; exposed concrete fins; sandblasted aggregate posts at the entry; and plain stucco volumes both atop the building at its rear and on its dressing room component—all highly visible from either 3rd Avenue, C, Street, or the Concourse itself. Because the Theatre is not a representative work of Ruocco as a master architect, the resource does not meet California Register or National Register Criteria 3 or C. The San Diego Civic Theatre is not National Register eligible under Criterion Consideration G as an exceptionally significant resource less than 50 years old.

DPR 523L (1/95) * Required Information

State of California The Resources Agency DEPARTMENT OF PARKS AND RECREATION		Primary #			
DEI ARTIMENT OF I ARRO AND REGREATI		HR #			
PRIMARY RECORD		Trinomial NRHP Status	Code 3CS		
	Other Listings	Tittin Otatao			
	Review Code	Reviewer		Date	
Page _1_ of _5_					
	ncourse Parking Garage	Δ			
P1. Other Identifier: Evan V. Jones P		<u> </u>			
* P2. Location: VNot for Publication		a. County Sar	n Diego		
b. USGS 7.5' Quad Point Loma, CA				;B.M.	
c. Address 150 C Street	1 Date	City San D			
d. UTM: (Give more than one for larg	o and/or linear feature)	-		3620077 mN	
e. Other Locational Data: (e.g. parce					
Assessor's Parcel Number: 533-			elevation, additional of ivis, etc	. as app	
* P3a. Description: (Describe resource and The Community Concourse Parking Gall concrete parking garage. Each elevation vertical concrete pilasters that have full of the structure, the pilasters join a sean Performing Arts Center. The spandrels appears angled. At the ground level of the specimens. Many of these ramps are classically concourse. These various pedestrian ramp off the east elevation was removed due east of the structure. Floating concourse Parking Garage is a compositate their voussoirs, is clad in the previous planter with various tree and bush specimater feature adjacent the planter has been particular to the particular to	rage, today called the land of the square is 200 for the height scoring akin to all the land form rate, which support various the structure are numerad in the previously mamps are of concrete and when B Street was clarete stairways are also ition of four arches consty mentioned decoration and the previously mentioned decoration and the structure and when B Street was clarete stairways are also ition of four arches consty mentioned decoration and the structure stairways are also ition of four arches consty mentioned decoration and codes) HP39. Otto	Evan V. Jones Parkad feet and eight bays with the side elevations of bunded, open bays sins ramps within the strous pedestrian ramps entioned decorative conducted are often modeled, losed off due to the contract the stresponding to the four tepping stones lead to entinuation sheet).	de, is an eleven story, square particle. Each bay is delineated by the City Administration build a lilar to those upon the Convenucture, are slightly pitched, and small planters with variounce paneling seen through with soft, rounded edges. A construction of the Security Page ramps. In the middle of the particle of the structure. Each Centered within its middle is	olan, prestressed of full-height ding. At the top nation and their stack us bush and tree nout the portion of the eific bank Tower e Community of these arches, is a circular	
	✓ Structure Object		☐ Element of District ☐ Other	(Isolates, etc.)	
P5a. Photograph or Drawing (Photograp	oh required for buildings	structures, and objects)	P5b. Description of Photo: (Vie	ew, date, etc.)	
			Looking southwest, 2/11/20	10,	
			Photo#P1030022.jpg		
			* P6. Date Constructed/Age a Prehistoric Historic		
			1964		
			* P7. Owner and Address:		
			City of San Diego		
			202 C Street		
			San Diego, CA 92101		
			MMunicipal		
			* P8. Recorded by: (Name, af		
			Daniel Paul / David Greenw	00d	
			ICF International 811 W 7th ST, Suite 800		
		100	Los Angeles, CA 90017		
		MAN IN THE REAL PROPERTY AND THE	* P9. Date Recorded: 3/26/2	2010	
CIVIC CENTER PLAZA	A STATE OF THE STA		* P10. Survey Type : (Describ Intensive Level Survey	e)	
1200 Uses Count Packing On Dissession Packing	M. T. W.	a Print	Intelligit C Devel Bull vey		
	ALEX TOTAL				
* P11. Report Citation: (Cite survey report/	other sources or "none")	Downtown San D	i Diego Community Plan Eng	vironmental Imp	
	omer sources of Hone)	Downtown Sail D	ACSO COMMUNITY I IAM CHY	monnentar IIII)	
* Attachments: NONE Locatio	n Map Sketch Map	✓ Continuation Sh	eet ✓ Building, Structure	and Object Record	
	ord Linear Feature R			Artifact Record	
Photograph Record Other: (List)					

DPR 523A (1/95) * Required Information

State of California The Resources Agency DEPARTMENT OF PARKS AND RECREATION	Primary #HR #
BUILDING, STRUCTURE, AND OBJECT	
Page 2 of 5	* NRHP Status Code <u>3CS</u>
* Resource Name or #: Community Concourse Parking Garage	
B1. Historic Name: Community Concourse Parking Garage	
B2. Common Name Evan V. Jones Parkade	
B3. Original Use: Parking Garage	B4. Present Use: Parking Garage
* B5. Architectural Style: Modern	
* B6. Construction History: (Construction date, alterations, and date	of alterations.)
* B7. Moved? ✓ No Yes Unknown Date* * B8. Related Features:	_Original Location:
B9a. Architect: Tucker, Sadler and Bennett	_b. Builder:
* B10. Significance: Them Architecture	Area San Diego (City Centre)
Period of Significance $\underline{1964}$ Property Type \underline{S}	tructure Applicable Criteria City: A-D CR: 3
Historic Landmark under City Criterion C. The Garage exhibits a post–World War II parking garage. In early press, observers d buildings in the [Concourse] complex." In July of 1965, a pictur featured on the cover of Arts and Architecture magazine, the pre era. As one nears the exterior of the structure, the pedestrian exp extended beam stairways; criss-crossing pedestrian walkways ad exit ramps. The center space of the Garage is highly unusual and arches with voussoirs that are clad by artist Malcolm Leland's de Community Concourse. Centered within these arches, and within area originally included a now-removed water feature. Directly	In A and B. This is due to the building being a component of the in spearheading the revitalization of downtown San Diego (City be the crowning achievement of San Diegans, Inc., a locally tion of downtown through the use of city planning and various by Concourse Parking Garage appears to be eligible as a San Diego a quality of design and features that are extremely uncommon for described the structure as "one of the most beautifully designed are of it by noted architectural photographer Julius Schulman was deminent California architectural journal of the post—World War II berience at the ground level is highly considered, with floating, alorned in decorative concrete paneling; and sculptural entry and defined unexpected. Surrounding it at the ground level are four open ecorative concrete panels, seen on other buildings of the in the structure itself, is a circular planter at ground level. This
B11. Additional Resource Attributes: (List attributes and codes):	Company of the Compan
* B12. References: "Tucker, Sadler and Bennett, Architects." Arts and Architecture. Jul., 19 cover, 32-33.	965: (Sketch map with north arrow required). ASI — BASI Cortex Pall — ASI ASI — ASI
"11-story, 1,000-Car Garage []." San Diego Union Tribune. Sep. 14, 1964: C9.	Ron State Ron State Men's Clairing American Despired of North American Despired of North Despired of North Despired of North Real Estate-
Hal Sadler. Telephone interview with author Daniel Paul. Los Angeles, Feb. 19, 2009.	Con Date Of Ser Da
B13. Remarks:	B St 90 B St -
* B14. Evaluator : Daniel Paul	San Diego Theatre A Associates A Associate
Date of Evaluation: 3/26/2010	159
(This space reserved for official comments.)	C St WC St 150 C St C St C St Depo C C St St Depo C C St C St Depo C St Depo C C St Depo C St D

State of California The Resources Agency DEPARTMENT OF PARKS AND RECREATION CONTINUATION SHEET	Primary # HR # Trinomial
Page 3 of 5 * Resource Name or #: (Assigned by recorder	Community Concourse Parking Garage
* Recorded by: Daniel Paul / David Greenwood	* Date: 3/26/2010
✓ Continuation Update	

P3a. Description:

Above the planter is a circular shaped, dramatically scaled open core atrium that rises eleven stories and opens to the sky. The cylindrical quality of the open space is defined by the spiral of the ramps. Engineering-wise, the structure is essentially two separate garages intertwined, with cars entering from 1st Avenue parking on odd numbered floors, and cars entering from Second Avenue parking on even numbered floors. A portion of the second avenue exit ramp was removed with the construction of the nearby Security Pacific Bank Tower in 1972.

B10. Significance:

11-story elevation of the structure, is an open-core atrium. This full-height space is perfectly circular and opens to a large oculus at the center of the building. The circular shape of the space is defined by a spiraling vehicle circulation element. The Garage appears to take various cues from the work of mid-twentieth century Master architect Eero Saarinen. The sculptural quality of the ramps, of smooth lines rendered in concrete, is akin to Saarinen's TWA Terminal building at New York's JFK Airport of 1962. The interior oculus of the garage, enclosed by arches, is akin to Saarinen's MIT Chapel of 1955. Additionally, the spiraling ramps within the buildings center, if the oculus is to be viewed as a skylight, appears to reference Frank Lloyd Wright's New York Guggenheim Art Museum of 1959, which features the spiraling ramp motif as the prominent interior feature of the building. Engineered by George Devlin of Detroit, the garage was designed to hold 1,000 cars, all of which could exit the structure within 20 minutes. As originally designed, the structure was essentially two garages in one. Cars entering from 1st Avenue followed a spiraling ramp to the first, third, fifth, seventh, and ninth floors. Vehicles entering from 2nd Avenue parked on the second, fourth, sixth, eighth, and tenth floors. The southern portion of the 2nd Avenue ramp was removed in 1972 during construction of the adjacent Security Pacific Bank tower, which was by Tucker, Sadler & Bennett. Two other ramps remain in full. Additionally, a water feature originally located within the center of the building is now gone. However, the garage retains the rest of its original fabric, including a variety of period features with a considered relationship to the ground level pedestrian. These alterations do not compromise the integrity of the resource in such a manner that its significant character defining are no longer conveyed. The Community Concourse Parking Garage appears to be eligible under City Criterion D. The firm of Tucker, Sadler & Bennett operated in San Diego for more than 40 years, producing hundreds of commercial and residential projects. These include various downtown towers; multiple buildings at the University of California, San Diego and San Diego State University; and custom residences, among many others. In 2007, Hal Sadler received the Lifetime Achievement Award from the California Council of the American Institute of Architects. The level of significance of the Community Concourse Parking Garage as a constituent element of the Concourse that spearheaded downtown revitalization, a resource associated with San Diegans Inc, does not appear to warrant listing of the building on either the California Register or the National Register under Criteria 1 or 2, or A or B, respectively. At some point after its period of significance, 1964, the structure was named for Evan V. Jones, the former parking superintendent for the City of San Diego. However, this association alone does not appear to render the resource eligible for California Register listing under Criterion 2 or National Register listing under Criterion B. The Community Concourse Parking Garage appears to be eligible for the California Register of Historical Resources at the local level under Criterion 3 for embodying the distinctive characteristics of a type, for representing the work of a master architectural firm, and for possessing high artistic values. The structure is a considered and distinctive example of what is normally a perfunctory building type: the parking garage. When completed, the structure was recognized as a special example of its type, and was probably one of very few parking garages to be the cover shot of a prominent architectural and design journal. As previously mentioned, the structure features a variety of intact, Post World War II design elements that cater to the pedestrian. The sculptural arrangement of spiraling auto ramps defining a monumental, multi-story interior core with a landscaped planter topped by a skylight is unusually well considered for a parking garage. Even though the Community Concourse Parking Garage appears to be California Register eligible, the structure does not appear National Register eligible under Criterion C. A decorative screen intended for the exterior of the building was never completed, and the previously mentioned losses to the ramp and the water feature comprise the structure's integrity. The structure in general does not possess the quality of significance regarding its design that would warrant listing on the National Register of Historic Places under Criterion C. Additionally, the Garage is not an exceptionally significant resource that would warrant National Register listing under Criterion Consideration G for structures younger than 50 years old.

DPR 523L (1/95) * Required Information

State	of Califo	rnia T	he Reso	urces A	Agency
DFPA	RTMFNT	OF PA	RKS AND	RECE	FATION

CONTINUATION SHEET

Primary # ______HR # _____Trinomial

Page 3 of 4 * Resource Name or #: (Assigned by recorder Evan V. Jones Parkade

* Recorded by: Daniel Paul / David Greenwood * Date: 3/26/2010

✓ Continuation Update



Ramp Detail, Community Concourse Parking Garage, view east.



Interior spiral and oculus, view south.



1st Avenue Ramp detail, view southeast.



Interior spiral and landscape, view south.



Planter detail., view south.



Roof detail, view west.

State of California-The Resources Agency

State of California-The Resources Agency	Primary #
DEPARTMENT OF PARKS AND RECREATION	HR#
CONTINUATION SHEET	Trino mial

Page 5_ of _5 Resource Name or #: San Diego Community Concourse Parking Garage

* Recorded by: <u>Daniel Paul / David T. Greenwood</u>

[X] Continuation [] Update

P3b. Resource Attributes: HP39. Other.

Additional Photographs:



Arts and Architecture magazine Cover. Photo: Julius Schulman. June, 1965.

State of California The Resources Age	•	· ·		
DEPARTMENT OF PARKS AND RECREA	TION			
PRIMARY RECORD		Trinomial		
PRIMART RECORD	0.1 11.7		Code 3CS	
	Other Listings	Reviewer		Date
	Review Code	_ Reviewei		Date
Page $\frac{1}{2}$ of $\frac{2}{2}$				
* Resource Name or #: Bow Wave				
P1. Other Identifier:	ion Unrestricted	- 0	n Diago	
* P2. Location: ✓ Not for Publicat b. USGS 7.5' Quad Point Loma, (n Diego	of Soc · P.M
				Zip 92101
d. UTM: (Give more than one for la				mE/mN
e. Other Locational Data: (e.g. pa	rcel #, legal description,	directions to resource,	elevation, additional	UTMs, etc. as app
Assessor's Parcel Number: 53	33-433-11-00. PAR B, 1	located directly above	the Civic Center plaz	za at a point congruent
with B Street.				
* B2- Baranintian (Deceribe recourse)	and ita majar alamanta. In	soludo dociam motoriolo	aanditian altarations o	ize cotting and boundaries
* P3a. Description: (Describe resource a Bow Wave is a public sculpture and f				
shiplap cladding. The five panels con				
outer panels flare outward at their upp				
cutting through water. The simulated				
much higher that it presently does now				
sculpture resides is circular, and it is				
and all portions of the courtyard north	of it were completed i	n conjunction with the	nearby Security Pac	ific bank tower in 1972.
The stained aggregate of its base mate	ches the cladding upon	the tower's exterior.		
	IID20 O	41		
	ites and codes) HP39. O		DELement of District	Other (lealates etc.)
	g ✓ Structure Obje		7	Other (Isolates, etc.)
P5a. Photograph or Drawing (Photograph	raph required for buildings.	, structures, and objects)	-	Photo: (View, date, etc.)
			Photo#P1030044.jt	
				ted/Age and Sources:
			Prehistoric	✓ Historic Both
			1972, SD Building	Permit #H17398
			* P7. Owner and Ad	
			Lowe SD Californi	a Prop LLC
			1200 3rd Avenue	
			San Diego, CA 921	01-4110
	AL		PPrivate	
				(Name, affiliation, address)
			Daniel Paul / David	1 Greenwood
			811 W 7th ST, Suit	ee 800
The state of the s			Los Angeles, CA 9	
W. T. of Four Continues and a			* P9. Date Recorded	
1 - 1 - 3 - 1 - 1 - 1 - 1 - 1 - 1 - 1 - 1 - 1 -		PROFILE TOWN	* P10. Survey Type:	(Describe)
The second of the second of the second			Intensive Level Sur	vey
· · · · · · · · · · · · · · · · · · ·	Carlo Maria Company	ort, on the second		
* P11. Report Citation: (Cite survey repo	ort/other sources or "none"	Downtown San I	Diego Community l	Plan Environmental Imp
	tion Map Sketch Ma		_	, Structure, and Object Record
	ecord Linear Feature I	Record Milling Station	on Record	rt Record Artifact Record
☐ Photograph Record ☐ Other: (List)				

DPR 523A (1/95) * Required Information

State of California The Resources Agency DEPARTMENT OF PARKS AND RECREATION	Primary #
	HR#
BUILDING, STRUCTURE, AND OBJECT	
Page $\frac{2}{}$ of $\frac{2}{}$	* NRHP Status Code <u>3CS</u>
* Resource Name or #: Bow Wave	
B1. Historic Name: Bow Wave	
B2. Common NameBow Wave B3. Original Use: other	DA Drassat Hay Othor
B3. Original Use: other * B5. Architectural Style: Modern	B4. Present Use: other
* B6. Construction History: (Construction date, alterations, and date	of alterations)
On September 28, 1971, San Diego Building permit No. H17398 was i	
* B7. Moved? V No Yes Unknown Date* * B8. Related Features:	Original Location:
B9a. Architect: * B10. Significance: Them Design	b. Builder: Malcolm Leland (artist) Area San Diego (Centre City)
Period of Significance 1972 Property Type (Discuss importance in terms of historical or architectural context as defined	
in conjunction with it. Bow Wave was designed with the Securit Although the fountain was created by a master artist, it has lost paesthetic development, and is therefore not eligible for City Crit to be failing. Symmetrical fans of water that originally projected upper edges of the piece itself, at present project about one-third Bow Wave has no known associations to persons or events signifor City landmark listing under Criterion B. Bow Wave does not due to the above-mentioned alteration. However, the Bow Wave	proper integrity to exemplify special elements of the City's rerion A. According to the artist himself, the water pump appears d much higher, and therefore were in proper composition with the d of their original, intended height. ificant in local, state or national history, and is therefore ineligible of appear eligible as a City Landmark under City Criterion C, again the Fountain is still a rare example of a fountain designed by prolific appears eligible under City Criterion D: "Is representative of the andscape architect, interior designer, artist, or craftsman." County Museum of Art, the Los Angeles Museum of a galleries and venues in Southern California. Leland is also
B11. Additional Resource Attributes: (List attributes and codes):	
* B12. References: Leland, Malcolm. Telephone Interview with author Daniel Paul. Los	(Sketch map with north arrow required)
Angeles, CA. Feb, 2010.	St - B A St Curbe HB - A St - A Margoris Man of Sin Deno
Leland, Malcolm "Malcolm Leland," information sheet, n.d. courtesy of Malcolm Leland.	Uso san
Leland, Malcolm. Resume, c.1992: 1. courtesy of Malcolm Leland.	Johnny Browit's 8
B13. Remarks:	SI 100 S 100
* B14. Evaluator: Daniel Paul	4 Associates
Date of Evaluation: 3/26/2010	S: 100 CS:
(This space reserved for official comments.)	W C St

State of California The Resources Agency DEPARTMENT OF PARKS AND RECREATION		Primary # HR #	
CONTINUATION SHEET		Trinomial	
Page 1 of 2 * Resource Name or #:	(Assigned by recorder	Bow Wave	
* Recorded by: Daniel Paul / David Greenwe	ood		* Date:
■ Continuation □ Update			

Significance, Ctd.

Bow Wave is not associated with significant events or persons that would warrant listing on either the California Register under criteria 1 or 2, or the National Register under Criteria A and B. The Bow Wave Fountain does appear to be eligible for the California Register of Historical Resources, significant at the local level under Criterion 3 as the work of a master, the artist Malcolm Leland. However, the level of the object's quality of significance, combined with the diminished affect of its failing water pump, does not render it eligible for National Register listing under Criterion C. Additionally, the resource is not of exceptional significance under National Register Criterion Consideration G that would warrant NRHP listing despite being less than 50 years old.

DPR 523L (1/95) * Required Information

State of California The Resources Agency DEPARTMENT OF PARKS AND RECREATION	Primary # HR #
DDIMARY DECORD	Trinomial
PRIMARY RECORD	NRHP Status Code <u>6Z</u>
Other Listings	
Page _1_ of _2 * Resource Name or #:	a. County San Diego
 c. Address 1222 1st Avenue d. UTM: (Give more than one for large and/or linear feature) 	n, directions to resource, elevation, additional UTMs, etc. as app
The San Diego City Operations Building is a rectangular plabuilding possesses exposed concrete elevations with a base the ground level features wide, arched openings that seem to per deeply recessed, is present directly above this base. At the bear the ground floor from the upper stories. The building's upper pilasters. Across the middle floors, these windows are topped the windows are topped by hoods of a more pronounced archeonic concrete detailing. The ground floor of the building's south the southern elevation. As part of it, three garage bays are prevented windows above in the transom. Atop the building is a square pattern of thin, vertical vents with arched headers. A concrete Concourse Parking Garage due east of it. This bridge is of extended the building's ground floor wraps up above the bridge, forming lettered signage indicating "Operations Building" is present at P3b. Resource Attributes: *P3b. Resource Attributes: *P4. Resources Present: *P3b. P4. Resources Present: *P5a. Photograph or Drawing *P5a. Photograph or Drawing *P5a. Photograph required for buildings	Government Building ject
* Attachments: NONE Location Map Sketch Ma	
Archaeological Record District Record Linear Feature I Photograph Record Other: (List)	

DPR 523A (1/95) * Required Information

	Primary #
BUILDING, STRUCTURE, AND OBJECT RE	CORD
Page $\underline{2}$ of $\underline{2}$	NRHP Status Code $6Z$
* Resource Name or #: City Operations Building	
C'. O D '11'	
B2. Common NameCity Operations Building (COB)	
	Present Use: Municipal Office Building
* B5. Architectural Style: Brutalism	
* B6. Construction History: (Construction date, alterations, and date of alte	rations.)
* B7. Moved? No Yes Unknown Date Origi	nal Location:
* B8. Related Features:	
B9a. Architect: George Hatch b. B	uilder:
* B10. Significance: Them Architecture	
Period of Significance 1971 Property Type	
(Discuss importance in terms of historical or architectural context as defined by theme	
Completed by the firm of Hatch and Heimerdinger in 1971, the City O	
exposed concrete, a tapered base with a textured design pattern, and ex	
concrete skybridge appears to have been completed in conjunction wit	
essentially a rectangular box, and does not possess either the sculptural	
more significant examples of Brutalism. An intact but unexceptional e	
appear eligible under City and National Register Criterion C, or Califo	
Hatch, architect of the San Diego Main Branch library and the City Ad	lministration Building, appears to have been the lead
architect. Neither George Hatch nor the firm of Hatch and Heimerding	ger appear to be "Master Architects," in manner that would
warrant listing of the building under City Criterion D. Unlike the othe	r nearby buildings completed six years earlier as part of the
Community Concourse, this resource does not possess municipal level	significance for its association to significant persons or
events that would warrant listing under City Criterion B. Additionally.	, research yielded no known events or persons associated to
the COB that would warrant listing of the building under Criterion A o	r B of the National Register, or Criterion 1 or 2 of the
California Register of Historical Resources. Based on the above, the r	esource does not appear eligible for the National Register
of Historic Places under Special Criterion Consideration G for resourc	es of exceptional importance that are less than 50 years old.
•	
B11. Additional Resource Attributes: (List attributes and codes):	
* B12. References:	(Sketch map with north arrow required)
DIZ. Neierences.	8 8 8 200
	ASI -+ ASI AS
	Ron Stuart USO San Diego Bank of the We-
	American Institute of Arch Panin Gell Panin Gell
	Johnny Brown's A
	San Dago OC6
B13. Remarks:	San Diego CCB Reprographics
	BSt San Diego Theatres
	To a day and B San Diego
	San Dego Av
* B14. Evaluator: Daniel Paul	A Samuel Solatal & Associates
Date of Evaluation: 3/26/2010	CSt CSt
(This space reserved for official comments.)	w CSt □
	SAN DIEGO (Ct) Council (Ct) Council (Ct) Council (Ct) Council (Ct) Council (Ct) Council (Ct) (Ct) (Ct) (Ct) (Ct) (Ct) (Ct) (Ct)
	Subs C Street P
	N B Verspare Hetel d San Desgo San Desgo San Desgo

APPENDIX E

Contemporary and Historic Photographs

Contemporary Photographs

Historic Photographs




Figure 1. City Administration Building, looking northeast, south and west elevation.



Figure 2. City Administration Building, looking north, lower south elevation.



Figure 3. City Administration Building, looking northwest, south street elevation.




Figure 4. City Administration Building, looking east, lobby west elevation.



Figure 5. City Administration Building, looking west, lobby east elevation.



Figure 6. City Administration Building, looking east at the terrazzo San Diego City seal.




Figure 7. City Administration Building, looking northwest, east and south elevations.



Figure 8. City Administration Building at upper left, looking west, east elevation.



Figure 9. City Administration Building, looking south, north elevation.



Figure 10. Convention/Performing Arts Building, looking northwest, east elevation.



Figure 11. Convention/Performing Arts Building, looking west, east elevation, main entry.



Figure 12. Convention/Performing Arts Building, looking southwest, east elevation.



Figure 13. Convention/Performing Arts Building, looking north, ground floor walkway.



Figure 14. Convention/Performing Arts Building, looking south, 2nd floor walkway.



Figure 15. Civic Theater Building, looking southwest, north elevation, 2nd floor.



Figure 16. Convention/Performing Arts Building, looking northwest, south elevation.



Figure 17. Convention/Performing Arts Building, looking northeast, south elevation.



Figure 18. Convention/Performing Arts Building, looking northeast, west elevation.



Figure 19. Civic Theater Building, looking southeast, north and west elevations.



Figure 20. Civic Theater Building, looking south, north elevation.



Figure 21. Civic Theater Building, looking east, west elevation.



Figure 22. Civic Theater Building, looking southeast, southwest end of lower story.

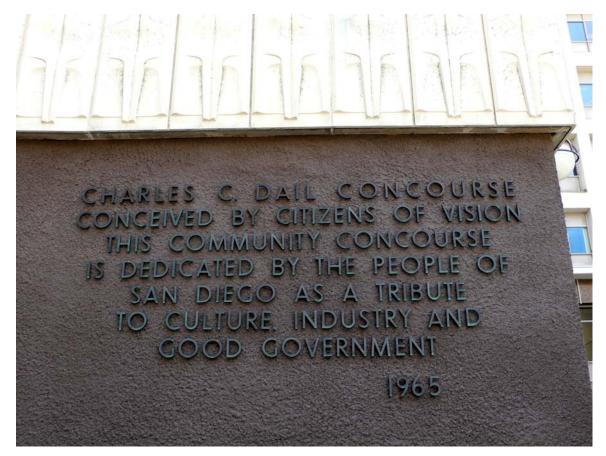


Figure 23. Civic Theater Building, looking south, south elevation of lower story.



Figure 24. Civic Theater Building, looking southwest, north and south elevations.



Figure 25. Civic Theater Building, looking west, east elevation, north end.



Figure 26. Civic Theater Building, looking west, east elevation, south end.



Figure 27. Civic Theater Building at right, looking northwest, south elevation.



Figure 28. Evan Jones Parkade, looking southeast, west and part of north elevation.



Figure 29. Evan Jones Parkade, looking south, north and part of west elevation.



Figure 30. Evan Jones Parkade, looking northwest, south elevation.




Figure 31. Evan Jones Parkade, looking west, rooftop elevation.




Figure 32. Evan Jones Parkade, looking west, east elevation.



Figure 33. Evan Jones Parkade, looking southwest, north and east elevation.




Figure 34. Evan Jones Parkade, looking southeast, lower east elevation.



Figure 35. Evan Jones Parkade, looking southwest, north and east elevation.



Figure 36. Bow Wave sculpture, looking east.



Figure 37. Civic Theater Building, looking northwest.



Figure 38. City Operations Building, looking northeast, west and part of south elevations.



Figure 39. City Operations Building, looking east, west elevation.



Figure 40. City Operations Building at right, looking east, north elevation.



Figure 41. City Operations Building, looking west along walkway, north elevation.



Figure 42. City Operations Building, looking southwest along 1st Avenue, east elevation.




Figure 43. City Operations Building, looking west, upper east elevation.




Figure 44. City Operations Building, looking west along bridge, upper east elevation.




Figure 45. City Operations Building, looking northwest, east and part of south elevation.








ut 852 Easing #75 Theathes-C, Stage and Lower Seating at Civic UT 55: E3932













This photograph may not be reproduced in.

Any manner without written permission The San Diego Historical Society
P.O. Box 81825
San Diego, CA 92138
(619) 232-6203 x 127

APPENDIX F

Research Articles


Arts and Architecture

San Diego Union Tribune

22591 - 182NB

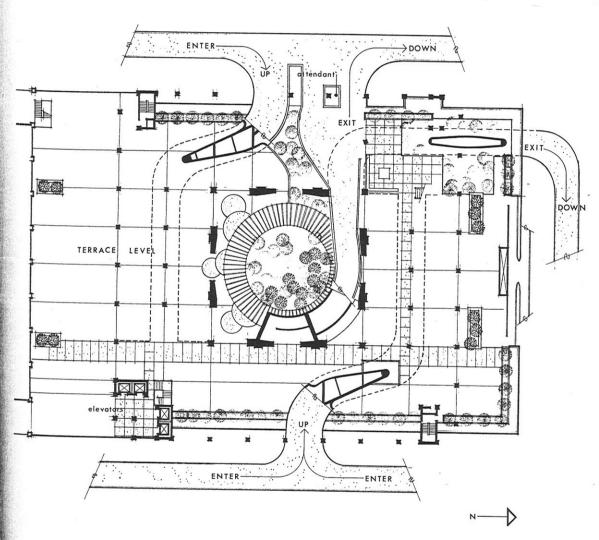
BOND AVE.

lnut ible iton arts & architecture



CHITE - A

TUCKER, SADLER AND BENNETT, ARCHITECTS



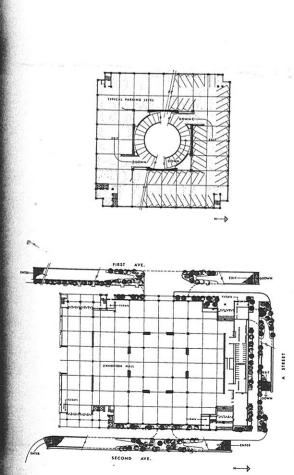
This prestressed concrete building contains a 56,000-square-foot exhibition hall surmounted by a 10-story parking tower and is part of the new San Diego, Calif., Center City Concourse. The one-story exhibition hall, partially below grade, is separated from the tower by a terrace level which is a city block in size.

The parking facility and terrace will serve as the main circulation elements, serving and connecting all buildings in the concourse—convention hall, administration offices and theater. The 200'x 200'

administration offices and theater. The 200'x 200' tower has a circular core of two separate but intermeshed express exit ramps serving alternate floors, creating two garages with a capacity of 500 cars each. Access from the street to the continuous, sloping parking levels is by sculptured ramps.

The terrace acts as a transition area for cars and for visitors alighting from or waiting for their autos. It is intended as a place where people will gather and is to be used for art exhibitions, garden shows and the like.

Cost of the structure was approximately \$3.5 million. Prestress consultant was James Libby; contractor was F. E. Young Construction Company.





Photos by Julius Shulman

Center City Seen Spurring with Reli \$37.8 Million In Building

\$600,000 Tax Gain **Forecast**

By EDWIN G. MARTIN

Private developers propose \$37.88 million of new buildings in San Diego's central area as a result of the Center City project, it was reported yes-

The new buildings will be the new outdings win be built to replace structure's now valued at \$2.58 million for a net gain of \$35.29 million, a c cord in g to Ewart Goodwin, president of San Diegans, Inc.

Goodwin gave the figures at the annual meeting of the organization, composed of a group of San Diego businessmen interested in stengthening the economy of the central

Guests at the meeting, held at the 10th Avenue Marine at the 10th Avenue Marine Terminal, were Mayor Dail, members of the City Council, harbor commissioners and city planning commissioners.

8720,913 IN TAXES

Goodwin, who was re-elected president of San Diegans, nc., said the new buildings linc., said the new buildings will bring the city, the county and other taxing agencies a total of \$720.913 a year in taxes, compared with \$49.270 of percent at present.

The tax estimates were based on the buildings being assessed at 25 per cent of real value on a combined tax rate of \$7.61 for each \$100 of assessed valuation, the current rate for a San Diego vesident.

On the other hand, the on the other hand, the seven city projects in the Center City plan will result in the loss of \$69.816 a year in taxes, Goodwin said. When this amount of taxes is defined from the centing the continued from the continued from the continued from the continued. ducted from the estimated gain, the net over-all tax increase will be \$601.827 a year

ADDITIONAL PROJECTS

ADDITIONAL PROJECTS
"There is no question in my mind but trial additional projects now on the drawing toards will come into being by 1965, and that the basic net increase in over-all text account from the control are. revenue from the central area will exceed \$1 million a year." Goodwin declared

teau "Goodwin declared hard the Say SS and hon of new baildings listed by Good with wise Lyan collections and C Street skyst raper, C Aralhoh Smith's Second Avenue and Loodway bower the new thome Feeder at Sayungs & Loan Building, the El Corter Consolution Center and Loodway Lower and Loodway Lower the Sayungs & Loan Building, the El Corter Consolution Center and a tree thinking to the 17 story City Half and a Lookear park-Loan Building, the El Cortez Convention Center and a tro-posed by the at those and

Goodwin and the Certer project White It will be hon by the entry eyes a deveat period will result in The most efficient Center Cux area of any city by the forfield Males containing a popula-tion of Period of to the per-

LEVENING TEAM OF R

I have of the city with a population, of more than her certail area. The central finan-cial distance and life county. State and federal highlings for within free imports, whose

Continued on a 16, Cat. 14



Model of Community Concourse and City Hall is displayed by Henry E. Brink, an architect on project. New Kahn building (A) and Security First National's existing building (B)

are shown with proposed City Hall (1), Civic Theater (2), Convention Hall (3) and 1,000-car parking garage (4). City Hall, theater and convention hall will face on C Street.

Council Sees Model Of Center City

A model of San Diego's proposed new \$7.5 millon Community Concourse and \$4.4 million City Hall was unveiled yesterday.
The City Council was

shown the model in the board FATHER OF 2 room of the Bank of Amer

It was prepared by Sam Hamili supervising as w fracing supervising as children fran Diego's Cen-ter City protect as a guide to architects who will lie

инг дагада

COMMON CTILITIES

Hamill said the four struc-Dires will have common unit ties, and basement and Par Concourse and Cuv Hall a common tobby

a common tonby

(ity Mgr. Tom. Fletcher
said the connect probably
will receive recommendations on intring architects for
the four tension ton. the four structures Jan 30.
The Center City Advisory

surel, braded by Guilford Weather expects to have its teraminendations on atchi-terasinent week. The board has been interviewing at cutes is who applied to de-sign the structures.

Hamilto presentation to (Confinned on a 16, Cal. 2)

Navy Pilot Tells Of Fatal Collision By DICK BOWMAN A Navy pilot who narrowly-400 miles west of escaped death Sunday when letting plane she is in gle-engine plane. Plane Agee, 25, of 3846 Boise St. Services: McQuilkén said. The Community Service, some 300 engineers forganized here 41 years ago, next 30 days. It said has been a heneficiary agent by the release of feet of the United Pund since development program the latter's organization in Never have we be always and always agent of the latter's organization in Never have we be always and always agent of the latter's organization in Never have we be always and always and always agent of the latter's organization in Never have we be always and always and always and always agent of the latter's organization in Never have we be always and always and always and always and always and always and always are considered. The community of the latter's organization in Never have we be always and always and always and always and always are considered. The community of the United Pund since development program the latter's organization in Never have we be always and always and always are considered. The community of the United Pund since development program the latter's organization in Never have we be always and always and always and always and always are united Funds and always and always are considered. The community of the United Punds and always are considered for the United Punds and always and always are considered. The community of the Community of the United Punds and always and always are considered for the United Punds and always are considered. The community of the Community of the United Punds and always are considered for the United Punds and always a

hap

Boost Sought For Building Permit Fees

By CHARLES ROSS was bent and turn. I was ask seen by his wife a week. A to to 25 per cent increase in fees for county building fiet, but I made a straight permits was proposed to the approach and landed with no Board of Supervisors yester swent as the J S Waldrey, chief COPTER SENT to the county Building Instance.

Fees for homes in the more. Agree apparently enther was of a fine stay theory second power of the fell of was traveled on the New his wife when the west of a fine stay theory should be died of slying. We don't know a first seen at 7 mornal. However, do fine the seen considerably more if he fell of was traveled to the New his wife when we don't seen than 25 per cent. Waldrep his plane. The fell of was traveled to the New his wife when we don't standards was a first dame to the New Year of the fell of the new traveled to the new traveled the new Price range in sons. The wife of the new traveled to the

sheared off the tail of another Agee, 25, of 4846 Boise St. The Community Chest, in Right now we can plane killing its pilot yester, the father of two. Ens. Rob. the U.S. Grant Hotel, we represent qualified enging day described the tragic mis. crt E. Mayer, 23, of Los An. (Continued on a 16, Col. 4)

Figh and a letter of the same and the tragic mis. crt E. Mayer, 23, of Los An. (Continued on a 16, Col. 4)

Figh and a letter of the same and the tragic mis. geles, pilot of the other plane. told this story

The interview took place on the flight deck of the attack 1.500 and 2.400 feet when I the flight deck of the attack 1.500 and 2.400 feet when I the flight deck of the attack 1.500 and 2.400 feet when I the flight deck of the attack 1.500 and 2.400 feet when I the flight deck of the attack 1.500 and 2.400 feet when I the flight deck of the attack 1.500 and 2.400 feet when I the flight deck of the attack 1.500 and 2.400 feet when I the flight deck of the attack 1.500 and 2.400 feet when I the force Ryan is joining to the chief a middle constraint of the chief and constraint these filtering the control of the chief and the filtering the The crash, which occurred wings. My prop hit his ap-craft between the tail and the the water

the water the water that the chromed to the state of the

day by J. S. Waldrep, chief TOPTER SENT

for the county limbling Inspect to Department

A Navy spokesmay said a first direct is consistently a search for Monty of the county limbling Inspect. A Navy spokesmay said a first chief further county limbling and the increase patched to the seene and its meets at the storitage is necessary to offset a drop crew got Apres show mer as seas discovered Finlay during Vesterlayes.

In building and to update fees sing "But the body sipped as and following Mondy synthesis and the normal part of the seene and its seasons for the seene a

In 14% Rise. Over 1960

Boney Hails Total Of \$3,265,000 As 70% Of Goal By NATALIE BEST

The 1961 United Team campaign raised \$3,265,000, which represented 70.5 per cent of the goal and 14.2 per cent increase over the amount raised the previous year, Henry A. Boney, campaign chairman, told the United Fund of San Diego executive committee yesterday.

Boney described San Diego as second to the top in per-centage increase across the country.
The national average in

crease across the country was about 3 per cent, with Providence, R.L. having the largest percentage increase in a major city with 16 per cent."
Boney said,

Boney lauded the military as a major reason for the success of the campaign.

"The performance by the military was truly outstanding," Boney said. "The wraised \$640.000 as compared to \$471.000 last year. The rest of us had better catch up."

In addition to the campaign report, the merger of the San Diego Community Chest with the United Fund, on or about Feb. 1, was announced. Feb. 1. was announced by the scheet. president of

"Josept committees will meet in the next three weeks to set up the new organization, which probably will be called United Community Services. McQuilkén said.

Two were flying between Miramar CPO

pelly officer's mess at Mira- extending over four ye craft between the tail and the 1° try cliner's mess at arter exceeding over row as cockpit. I didn't see from bit mar Naval Air Station yes.: Additional long ran the water.



REQUEST FOR 'FIR

Requests began copies of "The Fi articles on readin Sunday in The Sa

The series, wri Diego Union's edi in booklets for cobooklets will be in addition to

Union has receiv

from the city sch Davis' series er ing, along with so all levels of educ County.


Persons desirin quests to "The I Union, 940 Third

Release Of L Will Spur Bu

Fink said a letter approved the lunding vertical take off and

Wider Participation Invited In Financing Of Concourse Editorial The Opportunity is Unique-Page c-7 By EDWIN G. MARTIN

reason is simple." Whitney said, "Construc-



didn't know this. The chairman, Mrs. Fred Rohr, engineered the preparations from a bed in Scripps Hospital. She was in a wheelchair when she kayed the layout in the ballroom at Hotel del

okayed the layout in the ballroom at Hotel del

Coronado late last week. Father
Thomas Samer, the Dominican priest
who composed Lawrence Welk's new
socker, "You're For Me," is a frequent San Diego visitor. He is a
nephew of Clarence Sanner, the
Adams Avenue real estate man.
Huge party coming up at the Stardust
Hotel March 3 for "Pop Adams, retiring after 20 years with the state
umployment department. (As officer
in charge of casual employment placement, this guy became remarkably popular. The job
had nothing to do with it.) Pomona, it seems,
has lost masonry contractor Frank Van Londersale.

He came here three years ago to construct 400.

has lost masonry contractor Frank Van Londersale. He came here three years ago to construct 4,000 chimneys in Poway for tract builder Max Bertin, and jobs keep stacking up on him. His latest is at Vaçation Village on Mission Bay, and, he says, "I don't care if I ever go back to Pomona." (He's an irmigrant Belgian)... The Beverly Hills yen for Oriental girls is spreading to San Diego's masculine funcheon parties, Over at Point Loma Inn, home of the neonday lingerle shows, Liz Worth is looking all over for an Oriental model. It's by "popular demand," she explains. (In Beverly Hills for some time it has been sooo smart to have an Oriental secretary.)

El Centro Remembers Mrs. Glenn

El Centro Remembers Mrs. Glenn
When they lived in El Centro in 1943. Mrs. John
Glenn was the star In the family, not her astronauthusband. The Methodist Church there lost its organist
just before it was to produce "The Messian" at
Christmas time and she was drafted into service.
She did so well, she was kept on as church organist.
The Glenns were stationed at the El Centro Marine
Base (later the Naya) Air Facility). Their closes
triends were Colon Barrett/ driver for a bakery, and
lis wile Shirley, who still reside in El Centro.
State Sen. Hugo Fisher was addressing the city
school board the other night. A dog wandered into
the Education Center, bringing Fisher's speech to a
berceeching stop. Everyone langued, but the big
whack was enjoyed by Jack Schrade, who seeks to
packed was enjoyed by Jack Schrade, who seeks to
succeed the senator. Washing dishes in his
Pacific Beach bachelor's house. Dr. Jim Grant broke
's glass' cut his finger and wrapped it in a towe
because he had no bandages. [He's the first-eld expert.].... Nobody ever heard of the band leader
buying the night club that employed him. But Rod
Oradit did it; he bought the Hillcrest Hideaway from
Crast Harris. And he just brought in Gone Roland,
Johns a ranker for Stan Kenton.

ewer Stag Dinner Speakers (Oh, Joy!)

"There were no arguments with parents as to what was the right answer. The machine was not affected by illness, boredom or finances—it was completely objective.

"It laught had writers to do before were detailed."

Bad Weather Cuts Glider Event Crowd

CHARLES RISK II. The wanders of arrancest spirately or consistent as subsection of the convention Hall is right background shows plans for the Civ. The wanders of arrancest-spirately or combined as a fact, the convention and the combined as a subsection of the convention of the c

The San Diego Union's Education Writier

Parents not only can, been on the school disbut should, help their preschool age children along
the road to reading and
writing.

They can help by labeling
their child's drawing of a
duck or a deg, by games
with Jetters which lead to
learning the alphabet, by
taking "dictation" from a

lott.

the road to reading and writing.

They can help by labeling their child's drawing of a duck or a deg, by gennes with Jetters which lead to learning the alphabet, by taking "dictation" from a youngster, and by a dozen or more other ways.

It is as logical for parents of the disper and tricycloset to help their children. Jorra a base for un der worden and the dispersion of the dispersion o

ing.

The auditorium section of the theater will be about six stories high, the stage-back-stage section about 10.

The convention halt will have a flat floor with a stage on one side which will rise or

City Council:

The \$1.5 million piedged in private gifts is earmarked solely for financing the Convention Hail and Civic Theater portion of the complex.

Under a financing plan conceived by Whitney's board—volunteer civic leaders appointed by the city manager—the \$1.5 million in private gifts will be placed with \$2 million in city capital outlay funds and a \$4 million loan from the city Employes Retirement \$5.5 mill loan from the city Employes Retirement \$5.5 mill be financed to \$7.5 million theater and convention hall.

The city hall will be financed by the Employes Retirement System, which will build the \$4.4 million structure and lease it to the city. The lease-purchase agreement calls for the city to buy back the property on a specified time schedule.

Two methods of receiving private gift shave been

on a specified time schedule. Two methods of receiving private gift shave been established by the Center City Advisory Board in cooperation with the City Council. City Auditor Fred Lawrence has set up a special Community Concourse, trust fund to receive cash gifts. Donations to this fund are to be made payable to: "City of San Diego, Community Concourse Trust." Cash Gifts Are Being Accepted

Cash Gifts Are Being Accepted

Lawrence said the cash gifts will be accepted for the "exclusive public purpose of construction of a Convention Hall and Civic Theater, known as the Community Concourse,"

He stipulated that in the event the city does not accept the contributions (in case the public lund drive fails) the denor may get his gift refunded by submitting a written demand on the city.

More than \$5,000 in donations have been received by Lawrence and placed in the special trust fund. Donations may be delivered in person or mailed to the City Auditor's office in the Civic Center. The second method of receiving gifts has been the establishment of a trust fund, through an arrangement with the San Diego Symphony Association. Pledges to the Community Concourse, some of which are to be paid out over a period of up to five years, are placed in this fund and it has been the repository of most of the large gifts pledged so far. The pledges are in turn delivered to the Union Title Co. for safekeeping until they are turned over to the city.

Further Improvements Possible

Further Improvements Possible.

Whitney said the general public's response to the broadened subscription campaign will determine in a large measure the refinements to be built into the Civic Theater.

"With the gifts and pledges we have received, the

Bond Support Is Urged

By NICK WILLIAMS

A. A \$24 million "self-app will not be materially offectationest industry rates and Department of the part of the city's consonation of the city's and the government of the city's consonation of the city's and the government of the city's consonation of the ci Dall sald each ton of cargo which moyes across city docks brings 530 to the San Diego morket. With 479,315 revenue tons handled by the port last lycar, he said, the port indus-


General plan of the Center City omplex is shown-in-this drawing-tarking-exhibit building is in upper ift between A and B streets. Con-cition Hall'is lower left and Civic heater is lower right. B Street and cond "Avenue would be closed to

provide for open concourses. City administration building would be built on stills to allow passage between theater and auditorium fronting on C Street. Existing Security First National Bank's Building is in block shown at upper right.

Three Assembly Buildings **Fo Supplement City Hall**

minimized from r.13) in will, the concourse walk-in concourse between the middling will be rected on ways, escalator, elevators are and packing building pel and concrete stills so and such.

The plant envisions a found to be rected on contribination of the contribution
meourse, a merce of the convention that for utilities, hance the appearance, meourse, a storage and work areas. Reflicting poils are ear. The city hall will rise 16. Hamill's plan calls for Sec marked for the main concricts above the street withing two and Account to be closed be, course and autside the rearries of life buildings starting lower B and C Streets. R will wait of the theater, Most of about the fourth level. The be closed between Pirst and the buildings prohably will aged under this will be utofiseened, where it will become be of concrete.



CONCOURSE FINANCING Center City Drive Kills Inspector Plan Broadened

basic construction of the facilities is assured. However, the more money donated the better they will

As an example ,Whitney said it may be possible to ustail larger or more comfortable seats in the theater. Or more landscaping may be placed.

ter. Or more landscaping may be placed. "The joint Is, we here in San Diego should wait these facilities to be the finest possible," Whitney declared. "I believe everyone agrees that we needed them for years. Now that we're building linem, we should try to make them outstanding in every way."

BLUEJACKET REVIEW TO SALUTE RED CROSS

Friday at the Navat Training Center O. W. Told dr., San Diego County, Chapter chairman, upmounced year. Told said the review of 3,000 vecrotts will open the observance of Red Cross Month in San Diego County, Capt. Donald 1. Thomas, cruther community. Inais invited Red Cross volunteers from throughout the county attend the 330 pm. review where Donald W. Stont, Red Cross Pacific Area manager, will award the American Spirit Honor Metal to the outstanding recent.

Todd characterized the brigade review as a signal honor for Red Cross workers and "an important necession for all of us."

Flying Metal At Test Plant

General Dynamics Corp. at the business and educational hadrone.

Support of the business and educational support of the business.

Support of the business and educational support of the business.

Support of the business and educational support of the business.

Support of the business and educational support of the business

an temporary auty aree from his home in Riverside.

Officers and Wills w a a "Today's here is more the mont of woman carrying heaven here, test engineer, of some the woman carrying heaven mental or moral hurdens. There is no longer the image that Lane, El Cajon, on of a man with excessive physical man with ex

Teaching Machine Limitations Told

PEACHERS CAUTIONED

KILS INSPECTOR.

At Test Plant

A mechanical in s p cetoyous before well also write well.
Labbair callidation to the service with the service of high school English for the specific was billed by a high pan yes treidny following a mailton, thaning of a new-high energy—
Children Should be the service well also write well.
Labbair callidation to tacher of high school English for the specific was billed by a high pan yes treidny following a mailton, thaning of a new-high energy—
Children Should be the ward Parriel of the University of the control of the dided, "because of its place ward parriel of the University of the Children Should be the ward parriel of the University of the Children Should be the ward parriel of the University of the Children Should be the ward parriel of the University of the Children Should be the ward parriel of the University of the Children Should be the ward parriel of the University of the Children Should be the ward parriel of the University of the Children Should be the ward parriel of the University of the Children Should be the ward parriel of the University of the Children Should be the ward parriel of the University of the Children Should be the ward parriel of the University of the Children Should be the ward parriel of the University of the Children Should be the ward parriel of the University of the Children Should be the ward parriel of the University of the Children Should be the ward parriel of the University of the Children Should be the ward parriel of the University of the Children Should be the ward parriel of the University of the Children Should be the ward parriel of the University of the ward parriel of the University of the Children Should be the ward parriel of the University of the Ward Parriel of th

Officers add Wills iv a story of the control of the control will be control with the control will be control w



Fish Witania Jaboratory ron Navy

WATERF

Deve

AVASHING


ington as a the branch fishing of life Service

LONGIBAY

Ship Brit For Nor

colten for Japanese it sei Maru, v tons of carr balca of co

Marks 21



- ANOTHER INSPIRATION from KOVEN'S Jewelers

45-Piece DELUXE **Complete Polaroid Electric Eye Outfit**



If You Can Aim This Camera You've Got It Made!

> No Focusing, Nothing To Set 10 Second Pictures . Fully Automatic .

Takes Large Size Pictures Come in For Free Damonstration .


New J66 fully automatic electric eye camera / Deluxe cream white fitted loather carry case / White leather-covered beirloom picture album / 6 Rolls of Type 47 3000 speed 10 second film / 36 Jellybean size AG-1 flashbulbs. \$139% Complete

NO MONEY DOWN! JUST 14.50 A WEEK

ESTABLISHED 1868 -


SAN DIEGO, CALIFORNIA, WEDNESDAY MORNING, MARCH 14, 1962

Concourse Designs



This is architect's sketch of proposed \$4 million dollar convention hall in Center City Concourse,

looking northeast from First Avenue and C. Street.



One of main features of garage-exhibit hall she in this architectural drawing would be terr

Mission Bay Park Names

The City Council yesterday

jections that a few names were too commercial.

"I don't like some of these names, but we've wasted enough time," said Coun cilwoman Helen Cohb in mak. ing the motion to have the resolution drawn.

Forty-six names are in-volved. Of these, 13 are the same as existing names, eight are changes, and 25 are new names for places now unnamed.

The changes are "Vacation Isle" for Tierra del Fuego; "Babia Point" in Geason Point; "Santa Barbara Cove" for Asher Cove; "Flesta Island" for Cabrillo Island; "Mariners Basin" for Genn Rick Bay; Pacific Cove" for Perez Cove; "Dana Cove" for Perez Cove; "Dana Basin, and Landing" for Dana Basin, and The changes are "Vaca-Gleason Point: "Santa Barbara Cove" for Asher Cove; "Fiesta Island" for Cabrillo Island; "Mariners Basin" for Glenn Rick Bay; Pacific Cove" for Perez Cove; "Dana Landing" for Dana Basm, and "Sail Bay" for Crescent Bay, Mayor Dail said he thought a "proposal that a plaque or other suitable object be blaced in Mission Bay in mein Matches Students and two coeds met and said the court's views were unanimous and will be forwarded today to the college president. Dr. Malcolin A. Love, Final decisions will other suitable object be blaced in Mission Bay in mein Matches Students and two coeds met

office Satisable Galect ne rest with Love. placed in Mission Bay in mein ory of the late Mathew students and two coeds met Gleason was 'a good idea" in closed session after an

Council OKs Marxist Banned At SDS Talks At Off-Campus Event Stab Killing Of COL

See letter; to the editor—Diego State campus, wastunder the sponsorship of the close Man asked to address a student Committee for Student According to the Revenue of the R

3 Cases Decided In Rockwell Row

State student court last night reached confidential decisions involving three

Congress Urged To Correct

mony of students, including the three facing disciplinary action in connection with Rockwell's appearance.

Most questions directed at Ed Cherry, 22, Warren Von Blum, 18, and Norman Frankland, 18, centered on points the three made at the reiner question the trial's opening Monday

right.
Cherry, a physical educa-tion major, has acknowl-edged striking the Ameri-can Nazi leader after being elbowed away from the microphone in the college's open air theater. Von Blum and Frankfund, both pre-law majors, a d milted throwing eggs at Rockwell

ordered a resolution drawn adopting a list of new names for various places in Mission Bay Park.

The new names were stig gested by the Mission Bay Scheduled to speak on the San campus, o pen meeting the names with objections that a few names.

STUDENT COURT

By NICK WILLIAMS

A controversy over what varied restaurant.

The talk by Joseph Han tee Monday imposed a mora arrested yesterday on a war. Architectural drawing the Mission Bay Scheduled to speak on the San campus, o pen meeting scheduled to speak on the San campus, o pen meeting proving the names with objections that a few names.

STUDENT COURT

By LEONARD ASH

An Is-year-old sailor was arrested yesterday on a war. Architectural drawing the Monday imposed a mora arrested yesterday on a war. Architectural drawing the Monday imposed a mora arrested yesterday on a war. Architectural drawing the Monday imposed a mora arrested yesterday on a war. Architectural drawing the Monday imposed a mora arrested yesterday on a war. Architectural drawing the Monday imposed a mora arrested yesterday on a war. Architectural drawing the Monday imposed a mora arrested yesterday on a war. Architectural drawing the Monday imposed a mora arrested yesterday on a war. Architectural drawing the Monday imposed a mora arrested yesterday on a war. Architectural drawing the Monday imposed a mora arrested yesterday on a war. Architectural drawing the Monday imposed a mora arrested yesterday on a war. Architectural drawing the Monday imposed a mora arrested yesterday on a war. Architectural drawing the Monday imposed a mora arrested yesterday when have a closed by the Monday imposed a mora arrested yesterday on a war. Architectural drawing the Monday imposed a mora arrested yesterday on a war. Architectural drawing the Monday imposed a mora arrested yesterday on a war. Architectural drawing the Monday imposed a mora arrested yesterday when have arrested yesterday on a war. Architectural drawing the Monday imposed a mora arrested yesterday when have arrested yesterday when have arrested

manifies Social Serieme to estady morning.

Building at 11 am yesterday.

A meeting between a CSA officer and college authorities yesterday morning, however, broduced an agreement that the Monday decision of the college Lectures and Concerts Board ruled the meeting "open" because of advance publicity given it.

Allan Lachman, CSA vice president, said he therefore president, said he therefore asked Hunsen to speak at a given by the college said the said the said president, said he therefore president, said he therefore asked Hunsen to speak at a given by the college said the said president, said he said said the said said the said said made indecent advances.

Steeves, 39, when Steeves president, said he said said said indecent advances.

Steeves was stabled nine times in the chest, upper-

MEETING BANNED

Herbert C Peiffer, dean of arm and back, apparently students, said he and Dr. Standey Pinced, a history professor and the CSA faculty and the students of the professor and the CSA faculty and the students of the polar fessor and the CSA faculty and the students of the polar fessor and the CSA faculty and the students of the polar campus until the moratorium is lifted.

Lachman said he and other CSA officers agreed to hold the meeting of feampus, at the Campus Chuck Wagon, 6205 El Cajon Bkd., until the definition of an open or closed meeting is set by a school holdy.

The wait lasted only a few hours. The Campus Activities Roard, a joint student-faculty group, adopted the following definition of a closed meeting BLOOD FOUND shoots.

shorth, after Hansen's talk. He said detectives found

Youth Admits

uncheon in the restaurant.

HEETING BANNED

Horbert C Peiffer, dean of arm and back, apparently.

GIFTS FO SEEN TOI

Private gifts to help Cohomise will exceed of the Center City Adv Philip L. Gildred, vii the prediction in aunou-now have reached \$1.4

now have reached \$1.40
"There are several proval of directors of s "These should be read day and, together with


the \$1.5 million."

The City Council will private gifts, and giving

method, at its meeting a The council last week the \$1.5 million from Ma Gildred said the late

San Diego Trust & 5 Heilbron, \$8,000, Ed Si Mrs. Alian Klauber, 81 Wiest estate, Slivoor Coea Cola Bottling Co \$10,000 Service Auto \$5,000 and Philip I. Gibi

Youths **[**



One of main features of garage exhibit hall shown in this architectural drawing would be terrace -.

running under building, which would be on stilts. Cars will enter by ramp in foreground,

Youth Admits Hillcrest Man

An is-year-old sailor was farrested yesterday on a war- Architectural drawings

The sather, Francisco Sin-The saint. Francisco Sindona, was arrested about A 5.30 p.m. on his ship, the saint and the saint soon after it docked at a stip bouy off shelter Island. The ship had been at sea since Monday. Monday

Police said the sailor admitted stabbing Neil D. Steeves. 28, when Steeves. made indecent advances.

als STABS

Steeves was stabled nine times in the chest, upper arm and back apparently with one of four kitchen knives found in his live room apail. ment at 3574 Fourth Ave

Detective Lt. William J. Schenck, head of the police-homicide detail, said a cigarette lighter with "USS Oak Hill" engraved on it led to the sailor's arrest.

Schenck said evidence showed there had been a drinking party in the victim's apartment early Sunday and his detectives the orized that a sailor leaving the apart-ment in the early morning after drinking might have boen stopped for questioning by police.

BLOOD FOUND.

Stab Killing Of Council Gets Center Plans

rant charging him with stab. the first two buildings to be \$4-million convention hall, be & Bennett, bing to death a floral design, built in San Diego's Commuling designed by Frank L. The other Shown were sketches of the by the firm of Tucker, Sadler one of whose body was found in hity Concourse complex were Hope & Associates, and the the \$15-million complex are a car ransacked apartment Mon. unveiled yesterday for the \$3.1-million parking garage \$4.4-million city hall and a stary morning to the stary control of the stary contr

struction of these is planned

later.

Harold Sadler described the 1,000-car garage exhibit hall to the council. Hope explained the convention hall.

NEARLY FINAL

Each later told a reporter that the sketches could be changed, but represented a nearly final design.

The council was shown the sketches for its information. and took no action on the de-signs. Mayor Dail said ap proval of the designs will be matter for council action later.

Hope said the basic reason for building the convention half is to attract out-of-town conventions which bring new dollars to the city. The building also has to be designed to accommodate local group meetings and conventions. exhibits, pageants, extrava-ganzas and limited sporting events, he said.

FLEXIBILITY STRESSED

To accomplish this, the building must be extremely flexible, functional in opera tion, attractive and comfou-able. Hope said. It must compete with the ever growing number of convention fa-cilities in other cities. San Diego must have an outstand

GIFTS FOR CONCOURSE SEEN TOPPING GOAL

Private gifts to help finance San Diego's Community Concourse will exceed the \$1.5 million goal, an official of the Center City Advisory Board predicted yesterday. Philip L. Gildred, vice chairman of the board, made

the prediction in announcing that actual gifts or pledges

now have reached \$1.409.673.
"There are several substantial pledges pending approval of directors of several companies." Gildred said.
"These should be ready to announce possibly by Mon"These should be ready to theirs, should bring us well over the \$1.5 million."

the \$1.5 million.

The City Council will act on a resolution accepting the private gifts, and giving formal approval to the financing method, at its meeting at 10 a.m. tomorrow.

The council last week extended the deadline for raising the section from March 2 to March 20.

the \$1.5 million from March 15 to March 31.

Gildred said the latest donors to the concourse fund

San Diego Trust & Savings Bank, \$15,000; Fred H. Heilbron, \$8,060; Ed Stricher & Sons, \$3,000; Mr. and Mrs Allan Klauber \$1,300; Ryan Foundation, \$1,260; Al Wuest estate, \$10,000; Seven-Up Bottling Co., \$10,000; Coca Cola Bottling Co., \$10,650; Pepist Cola Bottling Co., \$10,060; Pepist Cola Bottling Co., \$10,060; Service Auto Parks, \$5,060; Evan V. Jones. \$5,000, and Philip L. Gildred, \$5,000;

Youths Deny Guilt He said detectives found traces of blood on a bannis. In Riot; Trial Set

traces of blood on a bannister on the stairway leading to the victim's second story apartment, indicating 4-b e slayer might have been in litered in a struggle with the bleaded innocent to charges been connected with the Sariagn with the stemming from a Linda Vis.

The detective said patrol ta driven restaurant riot in stemming from a Linda Vis. Stew from a linda Vis. Stemming from a Linda Vis. S Masewicz is charged with three counts of battery. Bar.



Post-Sur Cancer

Ville a new dra excellent besuit cancer patients for means, the continuous of a Courts Medica wild last nicht

lar Dyron E fernist at the Medical Center cisco, described cross 5000 in a sem on cancer and rectant in N

TOXIC EFFEC

Hall, who talk therapy, said it to watch in the the toxic effect the system. He can be used for duct a steps as a control whence of the p

He said the diused promptly a preferably starti later

The use of the turn a patient t for four to 17 mc mg to recent st Site

REPRESSION N

He said exper shown remarkab rt patients. Hall will respond the ment within six are going to respi

He was one of ers at the annual ference sponsore ciefy in cooperat Californa Medic tion's Commissio and the American

ciety's California Pr Russell R zeen at the Pressy .cal Center in Sai said about half of with catteer of the celon should be though this rate cutly as meyed

CALIF(**AUSTR**

traitan beach on This is a possi tossor of Marine nography wild i mireationity soup the backed was 10d March

from etails.
Coser ess Fall meataipe seasonis filia, paintales pa Thir beausit wh this life gone who Home said The mostly at thick and working

ring COLOR DAY

- March 14th.

see This Great New axe Console with itures, such as NER # 2 SPEAKERS ICTURE TUBE **NETUNER**



NO MONEY DOWN!

STORES ..

for TV Dealer, Has Comaires in Each Of its 3 us For You To Stop By. FREE HOME DEMON-

> See Our Complete.



astallation --- Service





All 3 Stores OPEN MON. thru SAT.

9 10 9 8148 La Mosa Blvd. LA MESA HO 9-6136

continuous ramp type similar board Rejects

Avenue and C Street but bigger?

He said his design proposes a large, open terrace of a full 200-by-300-foot block beneath the multistory parking tower. The open terrace will have reflection pools, flower shops and an outdoor eating area.

The garage will be designed so that 1.000 cars can leave made by officers of the San upderground garage was conjugated, but was ruled out Heggland, county administrates too expensive because the five officer, said the average underground water problem, contificer, said the average underground water problem to meeds

Ethel: a daughter, Lisa & & ason, Donovan, 4; his parents, Mr. and Mrs. Frank J. Doerr of Alpine: a brother, William of El Caion, and a sister Mrs. Patriciae Blankenship of El Caion, and a sister Mrs. Patriciae Blankenship of the care of the aged in convidence in the county.

Special Care Plan

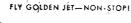
The Board of Supervisors Mrs. Prank J. Doerr of Alpine: a brother, William of El Caion, and a sister Mrs. Patriciae Blankenship of El Caion, and a sister Mrs. Patriciae Blankenship of El Caion, and a sister Mrs. Patriciae Blankenship of El Caion, and a sister Mrs. Patriciae Blankenship of El Caion, and a sister Mrs. Patriciae Blankenship of El Caion, and a sister Mrs. Patriciae Blankenship of El Caion, and a sister Mrs. Patriciae Blankenship of El Caion, and a sister Mrs. Patriciae Blankenship of El Caion, and a sister Mrs. Patriciae Blankenship of El Caion, and a sister Mrs. Patriciae Blankenship of El Caion, and a sister Mrs. Patriciae Blankenship of El Caion, and a sister Mrs. Patriciae Blankenship of El Caion, and a sister Mrs. Patriciae Blankenship of El Caion, and a sister Mrs. Patriciae Blankenship of El Caion, and s

Count on Continental to care about you!

Special jet fare from Los Angeles to

KANSAS CITY

\$7270 Night Cooch,





Goldon lets from Los Angeles also to Chicago, Denver, El Paso, San Antonio, and Houston.

call your Travel Agent or Continental at BE 2-2922.

CONTINENTAL AIRLINES

and 29 members with 28 Russell S Stowell, 1915, Anderson Borth Port of the centure from the wreekage at present of the content of the content of the centure from the wreekage at present of the content of the centure from the wreekage at present of the centure from the wreekage at present of the centure from the wreekage at the content of 1961 was chair broad and all Robert Frazer, 1961, 1 Howard implect and hill "would save Mr and Mrs Henry Crown and the day and gave by Hardesty, 1965, 1 Howard implect and hill "would save Mr and Mrs Henry Crown and the day and gave by Hardesty, 1965, 10 Howard implect and hill "would save Mr and Mrs Henry Crown and the day and gave by Hardesty, 1965, 10 Howard implect and hill "would save Mr and Mrs Henry Crown and the day and gave by Hardesty, 1965, 10 Howard implect and hill "would save Mr and Mrs Henry Crown and the day and gave by Hardesty, 1965, 10 Howard implect and hill "would save Mr and Mrs Henry Crown and the day and gave by Hardesty, 1965, 10 Howard implect and hill "would save Mr and Mrs Henry Crown and the day and gave by Hardesty, 1965, 10 Howard implect and hill "would save Mr and Mrs Henry Crown and the day and gave by Hardesty, 1965, 10 Howard implect and hill "would save Mr and Mrs Henry Crown and the day and gave by Hardesty, 1965, 10 Howard implect and hill "would save Mr and Mrs Henry Crown and the day and gave by Hardesty, 1965, 10 Howard implect and hill "would save Mr and Mrs Henry Crown and the day and gave by Hardesty, 1965, 10 Howard implect and hill "would save Mr and Mrs Henry Crown and Mrs Henry Ethel; a daughter, Lisa, 6; a son, Donovan, 4; his parents.



Spring Sale

(March 14 through March 24)

No Mend Hosie

Type 3 Type 4 Small Average Tall Average 8-101/2 81/2-11 91/2-111/2 9-11---Types 4 & 5 -- giveable tops, larger above the knee.

and COLOR

Almond Taupe, Lady Slipper, Sky Rocket, Golden Sab

Reg. 1.65

EASHION?

A. Dress Sheer B. Walking Sheer

3 Pr. Box 4. (Saves you 85

C. Seamless Dress Sheer

1,29 1 Reg. 1.50

D. Seamless Walking Sheer

3 Pr. Box 3.6 (Saves you 70

Hosiery, street floor

Marston's Parsonal Shopping Sarvice 8bx 1351, San Diago 12 California Phone: BE 3-8081: in San Diago County, ZEnith 5222 (toli fee)

Please add 4% Sales Tax in California, Shipping charges will be added to purchases delivered outside San Drego and impetit Counties or regular United Parcel Delivery Area. A charge of 35 will be made on all C.O.D. orders.



Identical triplets have arrived at Naval Training Center for hoot training. From left are Larry, Gary and Harry Winter, 18, of Penbudy. Kan Architect Sciden Kennedy and Continuous KANSANS JOIN NTC Doing Double Take If S Triplets A company commander at the Naval Training Center to the training Center of the Continuous State as the Naval Training Center of the Continuous State as the Naval Training Center of the Continuous State as the Naval Training Center of the State of the Naval Training Center of the State of the Naval Training Center of the Center of the Law Center of the Naval Training Center of the Center of the Law Center of the Naval Training Center of the Center of the Center of the Naval Training Center of the Naval Training Center of the Center of the Center of the Naval Training Center of the Center of the Center of the Naval Training Center of the C

The Navy, however, may Memorial To Phil Swing

Not only are the three youngsters in tore a to d in making the Navy a career but they are championship baseball players.

PIRATES TRYOUT Larry, Gory and Harry play baseball so well that the Pittsburgh Pirates gave them a try out in June. Harry catches, Gary pitches and Larry plays second base.

base.

They said they intend to play baseball in the Navy.

Why did the triplets join

word of Gary: "We couldn't afford to go to col-lege, so where else could we get a better education than in the Navy?

Accident Bill Hits \$22 Million | Board inembers yesterday received two dosign concepts—one by a committee it cost \$40 Diegens \$22 mill. Fletcher and the second my lion to pay for their trattle Concents encellicets. The City caecident in 1952. | Concents encellicets. The City concell on Aug. 25 asked This was the Ioss in wagner of the City concent ation of the

tion.
The City Council and Dalibavo indersed the memorial plan for Swing, who died Aug. 8 at 78. He was a champion of local wated causes and Council estimate.

Benjamih A, Geerds, excutive director of the San Diego County: Traffic: Safety Council, presented the figures at a luncheon receiting of the San Diego Highway Developmen

Diego Highway Development Association.

The traffic safety sound! Rohr Workers estimates that each fatelity State Vote

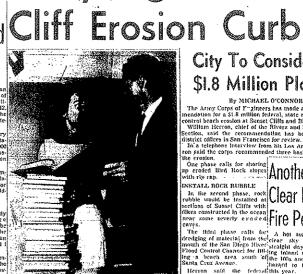
DESIGNS STUDIED

Planned At Centre City

Concourse Plaza Plans Are Oullined Old Map, Image

Of Cabrillo Ship Feature Design

NEAR CENTER



A stack of textbooks and galdes get a going over by Mrs. Jacky Lyn Gauthier and Irvin L. McClure, Perry Elementary School principal. Mrs. Cauthier will teach a combined fifth-sixth grade.

NOW IS A BUSY TIME

New Teacher Realizes Dream

Lincheon solutes teachess, page 0:20, editorial, page 0:20.

Mirs. Ancky Joyn Gauthler of the State of texts. Anchory Joyn busy woman with red halp and freedless who interests was not to be a teacher and starting mest thority of the school mest of the page 1. She learned about the school about the neighbourhood and the school ment of the school mest of

at was wonderful?"
Today Mrs. Gauthler and
the flive other new Perry
'teachers will be joined by
22 others will the joined by
22 others will the joined his
the day when all the city's
experienced teachers return
to their classrooms.

REPORT AWAITED

After a round of introduc-tions, announcements a n d passing out of materials, Perry's staff will slt down at 10 a.m. to watch the tele-vised annual report of Dr. Ralph C, Dallard, superin-tendent.

City To Consider

By MICHANL O'CONNOB

The Army Corps of F-Zineers has made a tentative recommendation for a \$1.8 million federal, state and etcy project to control beach recosion at Sunger Cliffs and Bird Rock
William Herron, chief of the Rivers and Harbors Planning
section, said the recommendation has been forwarded to
histylet offices in San Francisco for review.
In a telephone interview from his Los Angeles office, Herron said the corps recommended three basic ways to control
the crosion.

up eroded and with rip rap. -

Army Engineers Map

MINISTALL ROCK RUBBLE
In the second phase, rock
crubble would be installed at
scellans of Susset Cliffs with
filter constructed in the account
coary some soverely e-roid of
caves.

The filtra phase calls for A had any Saland

study contract was authorized, bilde of cars and dut. Wile Bird Rock area of the Gleschaud-Nation-level Jolia was Included because of cash and the studies of the studies o

Holdup? No: Confusion Ends In Birth

The birth of little Angelo Roberts yesterday afternoon was a signal event.

\$1.8 Million Plan By MICHAEL O'CONNOR

revosion, one phase calls for shoring croded Bird Rock stones Another Hot, the ris rap.

seelins of Sunset Cellifs with differences are some severly existed. The Birth place calls for the differences are some severly existed in the constant of the San Diego Alley and the properties of the differences are some severly mouth of the San Diego Alley and the properties of the differences are some first and the formal thing as bench area south in Santa Cruz Avoraus.

The record Channel for Ittle in the control of the project cost, which is a south the formal thing as the formal thing for th

(Confinued on a-17, Col. 5)

Really For

A high flying thief felt for an anchovy trap yesterday and was captured near the Coronado Islands.

Coramodo Islands.
The thiele is a frigule—or mano-owner—a bird that does its fishing in the air, according to Ernie Waggoner, head keeper of birds at the San Diego Zoo.
Pelicans dive for fish, but must, throw, their carch into the afr. abforg. rudging if the afr. abforg. The afr. and add.

CARPEED MNDS

was a signal event.

Trouble is, the signal was initiaterpreted by a score of persons folling about in Horizon and the signal was discovered by a score of the second of t m.m. when, an auto, on the Plata backfired. M.f. in the inter the sportsfishing both librar, in police fan into the Plata inter, police fan into the Plata Interf., also, Plata St.

Their only aim was to help the plata interference of the little had, But Angelo already had arrived.

So police took mother and allow the plata in the deck capatille. We may be a police took mother and allow the plata in the pl

Plants are under way tolver Dam and Alt-American wall. It would be designed construct a foundand as a me-Canol projects. It would be in the project of the Community Concourse, insendation is made. It would be provided by the Control of the Community Concourse, insendation is made. The advisory board will not of the provided was told yesterday. A Concourse memorial the Control of told the board. Hamili is su-pervising architect for the \$16 million Concourse. 'MELTING POT'

JOB ISSUE BIGGEST 6 Battle For 5th District Council Seat

By PETER HAVE
The Sun Diego Union's Folitics Writer

K candidates are waging an intensive and unusual cama in San Diego's meiting pat—the Fifth City Council

tion

Six canditates are reported.

Six canditates an Diego's melting pot—the Fifth City Counterplain in San Diego's melting to the Fifth.

District.

At the bottom is the South Bay portion of San Diego which divergent portions of the Fifth.

At the bottom is the South Bay portion of San Diego This is one of the newest, largest and least populous brees of the city.

The totere role has no possible home for new industry, bord development, lagness, businesses and even a major airport development, lagness, businesses and even a major airport development, lagness, businesses and even a major airport adventure of the city.

At the top is Southeast-San-Diego, one of the oldest accounts of the city. This traditional hattleground contains







location of seats and the purchase of refreshpilonis. Welh is buy Policies for the concourse will be set and the facility administrated by a seven-incruber-board of directions in the nan-profit Community Facilities Cofp Builford Whitmens of the Dogo merchandischarman of the board. Other members are Walter Bedrunner, Harry Callaway, Fred Stakler, Morley Golden, John McCloskey and Philip Childred

control of the opening-brard. His secretary, Maryon Fos-ter, joined Webb soon after his arrival here when he worked in conjunction with the Convention, and, Tourist Bu-

John Webb Takes

Concourse Reins

EXPERIENCED HAND

1954—the \$215-million Com-munity Concourse—is ready to roll and the city has jurned over its reins to an experi-enced hand in the center rine.

Running the concourse and its multiplicity of activities requires the touch of both a showman and a discerning business executive.

basiness executive.

These qualities are part of the mold of John Webb, the concourse manager. Webb, an experienced operator of convention shalls, has been in San Diego two years laying the groundwork, for shows, exhibits and concourse activities which will spring the reality in the pext few

CENTRE

• Daily Boats • Charters ·H&M Fishing Club Cards

222-1144

LATH AND PLASTER WORK ON THE

H&M SPORTFISHERS



welcomes Sportsmen to our booth at the new

on the Convention and Parking Buildings . . .


DRYWALL AND Structural Steel

STUDS BY ...

APSHIRE PLASTERING CO 7096 Broadway Lemon Grove

H&M SPORTFISHERS Foot of Fenelon St.-In Point Loma

congratulations to San Diego on this outstanding building complex



ALL RELATED SERVICE AND TECHNICAL FACILITIES FOR COMPLETE. AN 11-LEVEL 1,000 SPACE EXHIBITION AND PARKING FACILITY --TUCKER, SADIER & BENNETT, ARCHITECTS ;

An Important Unit in San Diego's Progress...

successful background of industrial, commercial and governmental construction is proud to have had a part in building San Diego's Centre City Community Concourse, as well as many other major government and commercial construction, projects throughout the nation . . . we are confident that the Centre City Concourse will provide the spark to make San Diego one of the outstanding convention and cultural oreas of the nation.



YOUNG CONSTRUCTION CO

Telephone 234-1841


SAN DIEGO'S PROUDEST MOMENT...

"Things Are Looking Up Downtown"

DOWNTOWN SAN DIEGO'S HORIZONS ARE CHANGING...
DRAMATICALLY CHANGING...

In our new Community Concourse we see, in graphic and moving reality, a convincing and compolling picture of present-day San Diego in terms of new-built greatness.

The 392 members of this Association here pay tribute to those individuals and institutions which have helped build those stalwart and beautiful buildings in the heart of Downtown. Their example of faith, is indeed inspiring and presuges new horizons which will continue to widen - with quickened tompo.



SAN DIEGO DOWNTOWN ASSOCIATION 631 HOME TOWER

PARKING FOR 1,000 CARS

Exhibit Hall Gives City Status As Display Center

The garage actually is two nterlaces 500 car (garages

who is a superior of the action of the actio

By GEORGE STORY
The Exhibit Hall in mentions of the single leggle of district control of the single leggle leggle district control of the single leggle leggle leggle district control of the single leggle
ramps.
Ceilings in the Exhibit Had are low, reducing the echa familiar to visitors to exhibits in cattle yard type halls

in cattle yard type halls

FAVORABLE COMPARISON

Webb said the amount of space available for displays is

favorable in comparison with square lootage in Los Angegs. San Francisco. Dellas and

floration considered competitors with San DRigo for na
tional exhibitor's shows.

lors with San Dreps for in-tomal exhibitors' shows. Los Angolek has Stoke square feet available in its new Sparts Arena There are 92,000 square feet of floor spare in the San Francisco Cow Palsace and 40,000 in that

Air Conditioning Is Top Attraction

The new 5.00 seat convention facility in the Community Concourse will enable the Convention and Toutist Bureau in the big ones to San Diego, the bureau said

Diego the bureau said.
Bureau officials said Said.
Bureau officials said Said.
Bucyo will be equipped to accommodate 914 per cent of the 20,000 conventions held each year across the nation with the new hall, i.

with the new hall, /
The hall is one of four ma-jor buildings in the \$21.5 mil-tion Concourse Cost of con-struction of the hall is \$3.5 million.

The convention facility, with 22,500 square feet of floor space has several special features.

space has Several special lea-tures.
Among them is a combina-tion (Stage-elevator. The stage-rises from the floor about four-feet for conventions and shows. Undergoaln is an elevation with a capacity of 25 tons with a convention of the floor, other objects from the base-ment in the level of the floor, in the half Automobile deal-ers plan to use this feature in tigning a weep middle.

The \$400 seats include 1,200 to the flooring, where there hie, with about 35 of the 50

ble with about 35 of the 59 rows to be on rivers to un prove sight lines

"In Middlife's lot the main floor" the half has 22 meeting rooms. The entire half is air-condi-tioned including the smaller

Banquet tables will be available in the half and inclusion of the tables will neave a seat-ing capacity of 2,800 to 3,000.

The stage does not have brough side-stage space to ar-commundate shows which the companion theater will fea-ture, but it can handle some concerts in addition to con-sential.

ventions
Capacity of the rooms, which can be grouped for larger meetings, varies from 25 to

Food for banquets will be entered and held in holding kitchens in the building

CONSTRUCTION SPECIALTIES INCORPORATED SAN MARCOS CALIF.

We'te delighted to be port of the opening of

HAUSER IRON WORKS WROUGHT IRON FURSITURE

The Lone Beach Sports Arena has 71400 square to The most offered in Deaver is 25,000 in Dallas 48,000 and a Houston Grobb - g is

LANDSCAPING

Landscaping plans are set for the interior sides of the four major buildings with

trees as anotable take to outset floor designs of the sector

Community'

Concourse Goes

~Baldıcin

Borgens

Baldwin

STANDARD OF PIANO EXCELLENCE

thosen the excellent Ruldian as the first purity of this great new consention and social

Buldnin is First Choice overcheliningly

thronighant the nation for Symphonics, Crisc Studioriums, School Boards, and Artists, First

hecunse of Bubbasu's excellence of itorkmans ship, cubinetis, touch, highliant taile and over

100 years of experience in producing the finest

Attend this givent opening colebration and pain in the great peide we'll Burgens feel for this nurrelanderic undertaking.

Yan, too, can enjoy the excellence of Baldwin Pianus, and Organy from Horgens in sour own home. Cult us today and see how east sou can make youten "Haldwin from Burgens".

233-7396

DOWNTOWN ... SEVENTH & BROADWAY

•

Our heautiful new Community Co.

entre _____

IS MOBILE

to carry exhibit material to the main theor. At right is the balcony seating 1.201, with the press box above Port-able seats will increase seating ea-picity to 5.000

Dancers From 36 Clubs Due Sept. 19

to in 36 clubs with the formula opening opening opening opening between 8 and 11 to Concourse

est wishes ... to the Community Concourse

> Pleatened Water mare LING-OLIVER ELECTRIC INC Gras Money St. San Day 113

GLENN MITCHELL

Manuals, Inc. World's Londing Publisher of Loose Lenf Automotive

Invites the Public
to Visit Their Display
at the GRAND OPENING of
CENTRE CITY
COMMUNITY CONCOURSE
SEPT. 15th-20th

GLENN MITCHELL MANUALS, INC

S Juvite You Viell Son Diegos New

The sparing at sevent with the property of the

Bob Shafer & George Dalton

Shafer Dalton Homes

CENTRE CITY Come Visit Us At

BUSINESS FORMS Manufactured in San Plego

- MULTIPLE CARBON
- PEGBOARD SYSTEMS MACHINE ACCOUNTING

High Speed Rotary Printing

LOFTIN'S BUSINESS FORMS CO.



ELECTRIC PLANTS

ELECTRICITY WHILE TRAVELING

RALPH ELECTRIC PLANTS

<u>KELWOOD NOVELTIES</u>

Diego Federal. By the tuen of the century the rich and towns rame by spect and private railroad car for extended encations, Other racationers . one oding many membres of San Diegn's emart set



Some things have changed since 1885

Novi Water-Proof 'VISI LUBE''® HUB

Eliminatos Biggest Headache of small Boot Ownors...



on \$4 million theater shown in back-ground, Bluckstone is M. H. Golden Construction Company's field office

3,000-Seat Civic Theater Will Be Area Showpiece

a reserve of extra praise for

DOUBLE PURPOSE

It was designed not only to provide a theorer for opera, concerts—and—drama—but—to scoperts—and—drama—but—to scoperts—the 5,000-scat con-vention half

Ruocco, kennedy and Rosser, the architects, and the M. H. Golden Construction Co. builders have checked all details to insure the city obtains a first-rate theater.

it is a structure designed both for the audience and the performer and is one of the most functional buildings in the concourse, even though it occupies only a 150 by 230 foot site.

CLOUDS FOR SOUND

CLOURS FOR SOUND

Acoustical features easily
noticeable are steel reloads
which hang by eables from
the ceiling to bounce sound
from the side, to all areas
of the theater

To preserve the liheater's
intimacy for productions traquiring fewer seats, as screen
of-witaully-upaque-but-acoustically transparent drapery
will be lowered to separate
the audience from areas not
in use.

An addition on the terrace |

in use.

An addition on the terrace level is the grand saion, a splendidly - decorated room which will serve as a gathering place for patrons before or between acts of production.

Performers will find a 19 by 59, foot orchestra bit with

EFFICIENT

SERVICE

SAN DIEGO OFFSET PRINTING/ CO. 343 WEST "C" STREET SAH DIEGO 232-2126 an elevator from the base-ment level in the basement are quarters for stage hands storage rooms, lockers and a robeareal hall. Ample dress-structed as a ticket office

A reserve of extra praise for the 3.000-seat Civie Theater Lecated at the council of C Street and Third skernine, the Theater is looked upon as the rew cultural heart of San thege. It will begin full-time operation early next year Designed to meet a lang standing need in San Diego, the theater will have sex-eating levels and a stage area capable of holding preduction of any magnitude. John Webb Takes Concourse Reins


JOBS OPEN
interviews are being conducted by Webb to select an office imnager and a teletimanager, positions which will A native of Indiana and graduate of Southern Membrosist University in Dallay, Webb has been active in our national management

(Confined from Page 1-3) arrangements and bandles other office duties. Building superintendent for 3ll Structures (s. Charles S. Morreon A stall of sweet manuferamer men will be under him Robert F. Kerrigun, well known to head sports fara such as former San Drigo Padres baseboll pincier, will be our cessions manager this responsability waves permanent our existion or a and arrangements for systematical conference are being confined and the superintendent of
Auditorium when he directed list operation. However, bookings about do not compilete the job, Webb must insure that the 12-month calendar of dates for the half is full wherever possible. He must be able to guarantee a room or half assignment and, then set in motion a general of services required to make the count is altered.

BEST WISHES TO SAN DIEGO'S CENTRE CITY COMMUNITY CONCOURSE

We installed the Automatic Fire Sprinkler Systems in the Administration Building and Civic Theatre . . .

KENNTH FRASER COMPANY, INC.



POLY FORM COATINGS & CHEMICAL CORP

1167 Morena Blvd. Manufacturers and installers of Windowall and Sunstreen on

Swing Memorial Planned A projusced \$77,000 incrin-rial fountain is but a drop in the occen to what one man accomplished in a lifetime. A committee of 11 men are altempting to get the one milliosphus, residents, of. San. Diego County to help build that memorial Even that memorial Even that many people will get match the work of that one man-late Congressman Pid Swing in Southern California, Nauig and water are synnig, 1990. If win Nong whom many Southern Californians credit with the development of the area.

what better inputered to remain dan Diegaus, of the man than a Phil Swing Me-morial Pountain—a beautiful dancing, sparkling tribute?

The committee its working to raise 1577,600 to construct the fundato to be located in the proposed Community Concourse Plaza

FLORENTINE COMPANY

Let's Talk Ocean Fishing Visit us at our booth at the law Contro City Sept. 15-20th MISSION BAY **SPORTFISHING** 1551 Ventura Blyd. 222-11:

'ACE-BILT" TRAILERS

Boating Enthusiasts!

SEE OUR EXHIBIT... BOOTHS #87 and 88

at the GRAND OPENING OF S.D.'s
CENTRE CITY COMMUNITY CONCOURSE

Glass and Glazine for the Administration Building by COTTRELL-LEIST GLASS CO.



Community Concourse To Be Hub Of San Diego Activity C6. MODILES CALLED UNION

Boldrick's fine shoes

Look ... for the lustre

You'll see it rome into Edit desched in a downpour of dazale cotions. And Vitality lustre patents come in elleking on hal, mid or lowered away heels. Sibouettes are simple or parked with detail.

Here, two potents ready to glow through Fall.

of Vitality PATENTS

Continued from Page e21 csts. particularly in new of continued from Page e21 csts. particularly in new of continued from the particularly in new of continued from the particular from the

in need.
PARRING GARAGE
The parking problem was eased by a 541 million. It would be instead with an open exhibit area with 5500 souther need of usable south.

200 Firms, Groups

To Show Products

for aring the commonity con-use Exhibit Ha in the San Agents which is which more than hold in which companies and incantinations of the participating.

the exhibits to which the bub is admitted free will year to support the property of the proper

since it will be a natural activate to the county oscithouse and jall, a proposed federal building, the state office buildings, and an executoressing climber of financial suid-business offices Jaming out in all directions from the 1-shaped Concourse site.

JAMOSEAT THEATEN

The last unit also consider

The last unit, also considered a tongtone San Diogoneed, is the 54 million city thrater due for completion soon after the administration building is opened. It will have 3 000 seats on six levels.

since it will be a natural ad \$1.4 million in engineering

514 million in engineering and architectural fees to make the complete Concourse a reality.

Not all of the buildings could have been finished if and not been for the type of citizen interest and teoperation that has been part of the project since its inception.

When it was been fair of the project since its inception.

project since its inception. When it was learned in design stages that the theater and other facilities would be inadequate under early cost estimates, a massive private fund-raising earnpaign was undertaken. Within four months, the levy, obtained \$1.5 in million in occessory additional funds from

VITALITY!

private contributors. The 150 changes contributed in amounts ranging from \$3 to \$200,000. Biggs of Concourse is unique in the respect that it resembles many large-scale urban renewal programs of other cities but did not require a penny of federal assimate to be implemented.

The city has a long range program of capital Improvements which will be added in the perimeter around the concourse. Other office, buildings are being considered, interest has been expressed in a new downtown, hotel.



CONVENTION FACILITIES **ADMINISTRATION** BUILDING AND PARKING GARAGE

WITHEROW RÓOFING

For All Your Smoking Needs! Made Especially for Us...

UNFINISHED





PIPES - CIOARS - TOBACCO - SVKDRIES - SMOKERS ABTICLES

Downtown San Diego

All San Diego Can Be Justly Proud of the Magnificent Centre City Community Concourse

Hod Carriers Building & Common Laborers' Local Union No. 89 1025 F St., San Diego

CONGRATULATIONS SAN DIEGO ON ONE MORE STEP FORWARD RAINBOW ALUMINU
SEE OUR COMPLETE LINE

FLEXALUM ALUMINUM PRODUCTS ON DISPLAY IN THE CONCOURSE

WOOD PRODUCTS CO.

1001 MORENA BLVD.

Not "wil Eup Delta Deta" Note lago Seriema in Deca" of Pook and Reception Delta of Pook and Reception Delta open Products Diselve and Reception Devision S. Reception and Reception of the Pook and Reception of the Pook and the Pook of the Pook of the Pook and the Pook of th On Display

Products Go

1 A teen fair will be hold March 5 through 8, and the LS Chamber of Commerce will use the hall March 11-12 The American Legion has it backed June 23 through

Patrick J. O'Toole, president of National Shows, Inc., and the first shows will be the first major ones in San Diego of their kind. The chibbt hall can accommendate many more displays than former exhibit areas, most of which are in Balbon Park.

Special Landscaping Planned For Garage

Motorists parking their cars in the H-level Community Concourse garage will have a unique floral treat

The central garage area is to be landscaped with potted plants which can be replaced in season by blooms in full

also available at BURRISTON'S long square, point long & la jolla also available at

Shylin

i with blur loown, given bizes to l

Boldrick 5 fine shoes

KIPPY'S SHOE SALON in Coronado

You meet the nicest people...







through a personal loan at Bank of America!

These are some of your friends and neighbors

Concourse Shows Best Talents Of Many Designers

Hamili worked on plans for the present Civic Center which was completed in 1537. He also took a nationwide our to gather ideas for the downtown Concourse administration building which will be open in December.

*10 Value

teni

บบารล

ling

:rs

IEGO

IUM

DUCTS

Alen

ors

ide of

es and p Pre-H. G.

ider ja

open in December.

Ramili's direct ties with the Concourse date back to early Centre City discussions of San Diegans. Inc. It was a San Diegans. Inc., financed study which broke the Jee on a new interest in downtown and eventually the Concourse concept to the Concourse with the Concourse to the Concourse with the Concourse concept to the Concourse the Concourse with the Concourse the Concour COOPERATIVE WORK

COOPERATIVE WORK

Hamill was employed by the
city to make recommendations on dentition to build
ing needs and visited in period
ing needs and visited in the
in Mexico City, Minni, Detroit, Toronto, Vannomer,
Seattle and New York before
eitempting the first schematic drawings.

Although Hamill has, been
instrumental in tying the archilectural strings for the
mammeth project, the overall
work has been truly a cloperative venture of xeveral
building dedgners.

The City Council agroup rat-

building designers. The City Council agreed early in the discussion phase that the principal architects were being the principal architects who have been called in the principal designers, dieroge, the third principal designers, dieroge, the there have been called in the specialized advice. These are the consultance who did the job on each structure.

who did the job on each structure.

Convention half — Prank I. Hope & Associates of Los Angeles technical design. Charles B. Hope of San Diego structural engineer. George Dunn, Son Diego, mechanical engineers. A. Enquisit of San Diego, electrical engineer. Dr. Vermon Knudson of Los Angeles acoustical consultant. J. S. Hamel of Los Angeles, Humination consultant and Taschober Pine-kard of Los Angeles structure. THEATER AIDES

THEATER AIDES

Parking garage-exhibit half-Turker, Sodler & Bennett, architects. George A Devila of Detroit, technical design-coasultant. Ed Bennett and James Libby of San Diego, mechanical engineer Willes L. Lipreemb of San Diego, mechanical engineer Wilst. L. Lipreemb of San Deeg code textual enumer, and A R Vellan of San Deeg code estimator. Theater — Kenneds, Risectoc & Rosser architects Edward Heaten of New York technical design ensultant, Illiman & Nowell of Los Angeles, structural engineer. Holty & Deep Computer
Baranck & Newman of Low Angeles and New York, acoustical consultant Huburg & Turpin, illumination consultant and you will and Yield and Chilects: John Russin of San Diego, structural engineer: C D. Walt & Associates of San Diego and Los Angeles, nuch anical and electrical engineer. C D. Walt & Associates of San Diego and Los Angeles, nuch anical and electrical engineer. The R. W. Young of San Diego, accussion! Consultant And W. Allin, cost ostimater. It was Hamili's responsibility to coordinate the work of all these acchanged consultants and in insure that their efforts fitted the entire Concourse development plant.

S.D. FIRST REMINDER

ALPHINDER
Among the many boolns at the San Diego Peonomy and the San Diego Peonomy and Products Earlie is one remaining all the is one remaining a country to "The Booth is that of the Try San Diego Irist".

The Booth is that of the Try San Diego Irist Committee of the San Diego Chamber of the Sa Buying Hugh Hall, chairman of the

committee estimates that in the past year \$18,250,000 and been channeled into San Di-igo's economy as a result of the Try San Diego First pro-cram:



Continued from Page e.5.1 ture of the interaction of acts in the northwest corner California, Arrama and New Talled Avenue and vada atablines for which he is responsible. Honvey Dam

ficorge W Sears, a com-miller member is accepting monetary giffs of any a m of oil. Which may be analef to Post Office Box 1311, San Diego 52112. The committee is working to complete the memorial in Jonians, when the acarby Civic Theater is scheduled to open

Over trease, open The fountain will not be the first memorial by which Swing will be remembered There is a concrete struc-

HAVE A POOL? USE A BLEACH?

Tops CHEMICAL CO.

Insustan Baing Tops 2781533 Diegath Br. Dit Hir. Cifit PO Sec 761 Proce 755 151c



GOODYEAR SERVICE STORE

Mayor Curran has pre-dicted a significant increase in downtown husiness invest-ment following completion of the \$21.5 million Community Concourse

Curron said new spending Mon., Sept. 14, 1864 SAN DINGS, CALIFORNIA on remaining and other com-mercial facilities is expected to accommodate visitors using the Convention Hall and other concurre attractions.

Spending Mark Set An all-time record of \$228.5 million was apont here in 1963 by out-of-county visitors.

SAN DIEGO'S WORLD CHAMPION CHARGERS SALUTE THE NATION'S ALL AMERICAN CITY.



CHARGER BOX OFFICE: STATES COLUMN

thengrender University Send-per Cos (2013)

teapp Historian Octobry for Histori

Struct Order an eng tooth Got Stroth

Stranforma Stranforma Stranforma Stranforma Lympic al character character can y) konterforse kontagn kodopentikki ili ili (a alim) BREGISSING COCO Special Server Surfage, Cast, 1919 2014 (1915), 191 អាចមានកំពង់ បត់ ម៉ូឡូ ស្រី ម៉ូឡូ ស្រី ម៉ូឡូ

YOU'D HARDLY **NEIGHBORHOOD**

When United States National Bank opened its doors at Second and Broadway more than 50 years ago, the intersection resounded to the clatter of electric trolleys and horse-drawn carriages. Today you'd hardly know the old neighborhood. • Now it's Centre City, the bright new heart of a bold new town. Here business, municipal government and the arts meet in an environment of unprecedented excitement. Our 27-level U.S. National Bank Building—now just one year old—is one of the shiring cornerstones of this progress To all who are part of the new San Diego Community Concourse, we say: "Welcome to the neighborhood!"

Serving the five major counties of Southern California



Vast Facilities Ready

Young Builds

2 Structures

The three-level Convention Ball in the Community Concourse covers more than a full city block and contains mough floor space to attract the largest of conventions

Developers of:
MARINE AUTOMATIC DIRECTION FINDERS
LORAN NAVIGATION RECEIVERS
CITIZENS BAND and MARINE TRANSCRIVERS
FLOW-FAILURE WARRING SYSTEMS.
... for Sports and Commercial Boots

OCEANOGRAPHIC INSTRUMENTS

Participating in the "SURVEYOR" MOON LANDING PROJECT



VISIT OUR EXHIBIT -- BOOTH 13 Seromarine

ELECTRONICS, INC

ALL OUTSIDE PRECASI CONCRETE DECORATIVE PANELS

FOR THE CONVENTION FACILITY, PARKING AND ADMINISTRATION BUILDINGS PLUS DECORATIVE BEAD MOLDING FOR THE CIVIC THEATRE BY

McGRATH STONE CASTING CO., Inc.
3430 Kuriz St. San Diego . 207.1020



Spreckels Building Home of the

S.D. Convention and Tourist Bureau

is proud and pleased to be keeping company with such a magnificent edifice — a living monument to the group-of-forwardshinking, civicminded men who created this marvelous project and brought it is

Our Best Wishes To The Gity Centre Community Concourse



20C AN HOUR, \$1 A DAY

11-Story, 1,000-Car Garage Has Built-In, 2 In 1 Feature

The multitude of attractions and services in the \$915 million. Community Consourse will only be an easy steel, away for San Degans thanks to the 11-level parking paragraph.

garage. Located between First and Second avenues off A Street the 1400-car garage was bout by the F. E. Young Construction Co. under a \$41 million contract which included the diacont to 000-square-few, exhibit hall.

Pre-opening vasitors to the Pre-opening visitors to the Concourse frequently hase-ob-, served that the garage is one of the most bouildfully demanded buildfully demanded principles. It has been engineered primarily to insure a smooth four of traffic and out of the Concourse area. James Casey concourse propose engineer, describes the facility as "two parking parages in one." Cars entering on Pirs Asy.

facting as ages in one."

Cars entering on Pins Avenue will follow a spirating ramp leading to the first third, fifth, seventh and ninth levels. Cars using the Second

canhib and feorificers. The exhibit hou is the first stry of the structure and is served by four passenger of the stricture and parting level Visitors using the garage along the stricture and plant and area which gives the Conductor at 2000-sequent-feet binus in display space. San Diego Center City Parking, Corp., headed by Evan Jones, will operate the garage. There is a scale of fees,

approved by the Cry Council, designed to make the struc-ture a self-supporting oper-ation. There will be no free parking.

Under terms of a city cotract, the minimum hours of operation will be 7 s.m. to f.p.m. with parking available any time exhibit, convention or theater facilities are in up-

cration.


Rates are 20 cents hour or fractions of an hour with a \$1 daily maximum. The \$1 pays for parking from 7 a.m. to \$ p.m. when an automobile is left in the garage.





YOUR CIVIC THEATRE

... Is Progressing Ahead Of Schedule. ... It Will Be Polished And Well Prepared For Its Presentation To The People Of San Diego On January 12, 1965



M. H. GOLDEN CONSTRUCTION COMPANY



- 1. Screened in Section for Pest-Free Eating, Entertaining, etc.
- . Sar-B-Que Set-Back . . . with Breeze-Way Protection, Ideal place for your Brazier,
- 3. Free-Form Patio Cover for Cool Open Air Comfact to the Shade
- □ 100% FINANCING
- ☐ NO MONEY DOWN
- ☐ NO PAYMENT"TILL MARCH 1965 -
- ☐ FREE WRITTEN
- ESTIMATES . . . at No Obligation
- ALSO AVAILABLE --**BUY DIRECT** AND SAVE...
- . Room Additions . Remodeling
- * Build on your Lot . Car Ports
- · Mobile Home Patics • Window Awnings



Deal With Confidence Whon You See This Sign Displayed.

(SCAA) Southern California Awning Assor

ALUMINUM AWNING CO OPEN 7 DAYS A WEEK

Member

HURRY! CALL NOW! CALL DAY OR NIGHT

CALL OR WRITE FOR OUR FREE BROCHURE.

See For -Many Olher Way You, Can Beaulify





Facilities To Add 100,000 Visitors

rinder
The California Department
of the American Legion,
19,000 delegates, June 23-27.
The National Association of

San Diego County FARM BURFAU

POULTRY, DEPT.

"EAT more EGGS"

L. & L. PRINTERS

5145 Morena Pi 276-0016

better check brand new locally

owned Republic National.

beautiful new centre city.

Just around the corner from

there's nothing new in banking ...

you to not then display frat his begin fredered remain tabbe, Septem ber 15/20, in the Community Concourse Exhibit Hall

By ED NICIEJEWSKI
The new convention facilities and force at the new titles in the Community Concourse will be 1,000 members of the convention delegates to San Folk Dance Federation of the Diego in 1853. The Convention and Fourist Bureau estimates

Summons and this adds up to 1,000 members of the convention of the diego and the convention of the summons and the saids up to 1,000 members and the saids up to 1,000 members and the saids up to 1,000 members used the saids up to 1,000 members at the new title to 1,000 members at the new titl

convenien delegan.
Diego in 1835, the Convenient of the Convenient suce of town conventions with the seek of
IMPRESSIVE LIST

MPRESSIVE LIST
Next year's impressive its
of conventions at the new facility. Simmons added, is only
a hint of things to come.
"Most of the large conventions." Simmons said, "book
several years in advance. As
the years go by, we will be
able to increase the bookings
quite a bit. A lot of the convention officials also like to
eee the finished facility before
they committ themselves."
First use of the convention
auditorium will be by the
reau itself iomorrow when it
hooks a membership session.
Local groups also plan to
use
the finished session of the contion of the convention
however, will be May 54
when 5000 remelhers of the
Congourse.

OVERFLOW CROWD

That capacity convention will be followed by a larger one \$000 members of the one—Low memors of the California Elli Association on May 19-22. Simmons said the new convention center will be able to accommodate the meeting because delegates will be scattered most of the

If you think

SAN DIEGO ASS & PAINT

FOR 36 YEARS YOUR HOUSE OF



pooth that footures mirac mirrors! You'll be dolighted!

SAN DIEGO GLASS & PAINT CO. 14 NEIGHBORHOOD LOCATIONS

San Diego First! On Exhibition

in Centre City's New Exhibition Hall [©]*35 VARIETIES

of Old Country and German Sausages, Cold Cuts and Luncheon Meats. Visit our store where

811 WEST WASHINGTON ST.


nistration building . . . and oil hydraulic fors in the civic theatre building.

BALBOA-CITY STEEL

Structurál Steel Misc. & Ornamental Iron Bronze &/Aluminum

Other Recent Projects All U.S. National Banks El Cortez Facilities OceanHouse . Kong Kai Club Centaur Test Stand -Electric Building

AMERICA'S LEADING PRODUCER OF HIGH QUALITY, GENUINE, CALIFORNIA REDWOOD



FURNITURE MFG. CO. First Name in Redwood

NATION-WIDE DISTRIBUTION that is Fast ... Efficient ... Low-Cost. Shipped from three assembly plants located in key shipping centers: SERVING THE ATLANTIC SEABOARD: Box \$118, Oreging 2 11 (

SERVING THE MID-WEST: Pox 4164, Columbus 7, C., 3

SERVING THE WEST: Main Coase and Panti Etx

firestone

This Week's SPECIAL

BRAKE RELINE



OUR EXPERT BRAKE MECHANICS

Replace odd hing and above on all four wholes with Firestone Partory Engineered Honded Brake Lumins.

Clean and impact brake drums for truerens, impact hydraulic system, impact brake alone return springs for equal tennion.

Adjust brakes for full contact to drums.

1388 \$1995 \$2395

Chevrolets, Dodges, Fords, Plymouths and All American Compacts, Other Cars Stightly Higher

NO Money Down

GUARANTEE

EASY BUDGET

FAMOUS MAKE BATTERIES

If your haltery is 26 months old item rath writton wasses no and leave you stranded from Freetone,



Firestone De Luxe Champion Any Size NEW TREADS

DOWNTOWN PACIFIC BEACH

COLLEGE GROVE SHOPPING CENTER - H 2 6971

DOWNTOWN KENNEDY'S FIRESTONE

CHULA VISTA

VD-4

Dr.

Rar

Urey, v Vobel Pr

LOVE

ROCKET ČH

ÁRNOLD'S FIRESTONE

Metal Forming

Salk Institute University of Calif.

under a license by Eastman-Kodak,

THE SAN DIEGO DATON C10 38in., Sept. 14, 196 BIG ELEVATOR DUE AT HALL

tornia

A combination stageliti
and elevator, it will have
two platfortis with a combined floor area as large as
an average three-bedroom

Sparklelone Photo

Service gives your

films "the white

glove treatment

A Sparkletone techni-

cian maintains preciso

control over the pro-

cessing of your color films. This Eastman

Kodak seversa proces-

ser - the only one in

San, Drego County -- at-

lows a tolerance of only

temperature. At Spark-

letone . . . your lidms get the worte glove

Always take your

films to a

Sparkletone

dealer . . . for

scientific processing of

brilliant quality,


ELEVATOR ELECTRIC, INC

REPUBLIC NATIONAL BANK

PREE PARKING

FOURTH& A * DOWNTOWN

The National Association of Journes (Supervisors), 3,000 delegates, July 10-14. Luberan Wemen's Missionary League, 3,000, members, July 20-22. Order of the Eastern Star, 1,000 members, July 30-31. Improved Order of the Red Meo and Digree of Pocationias, 2,000 delegates, Aug., 9-12. 12.
Kiwanis International mem-bers from California, Nevada and Hawaii, 5,000 delegates, Sept. 19-22.



THE SAN DIEGO UNION Mon. Sept. 14, 1961 C 14 Five Organizations

Officer A. M. Olesak

lo BRAS

Join 'Pop Pourri'

AISER

Heavy Duly from Censtruction

* Saked White formeled Atominum

* Saked White formeled Atominum

* Saked White formeled Atominum

* Saked United Francis

* Saked United Francis

* Saked Censure Lights

* Saked Censure Lights

* Saked Censure Lights

* Saked Censure

* Saked Cens

SEE OUR EXHIBIT IN THE COMMUNITY CONCOURSE SEPT, 15th-20t

ON EXHIBIT

Model 35C8 Standard

We are proud to have play-

ed a major role in the con-

struction of the San Diego Centre City Community

Concourse.

Western Metal Supply Co.

215 Seventh Ave.

CONGRATULATIONS To the Centre City
COMMUNITY CONCOURSE

MURRAY MILL & MANUFACTURING CO.

\$375

FACTORY SHOWROOM 821 E. 2nd St. National City

AMPERS SPERTS GAR MORELS for pickup Trucks STANDARD OF STREAMLINED

14-STORY CITY HALL

City Government Gets More Space

City councilment, and have detected in early and part of the control of the contr The early December 1 and the conjugate of the conjugate for all office space compared to 99 708 and reverse for the harme of an occupation of the compared to 99 708 and recognition of the confusion of the confu

Dr. Urey To Discuss Ranger 7 Sunday

Nuclear enemist Dr 135-old C. Urey, a University of California, San Diego profes-sor; will speak on space ex-ploration at an 8 jpm, lec-ture Sunday, Sept. 20 in the new Convention Hall

new Convention Hall
Urey, who was awarded the
Nobel Prize in 1934 for his
discovery of Heavy hydrogen,
Mill, Speak, en. "Some Interesting Features of the Space
Program,"
A respectful and the Space

Program."
A recognized authority on the moon. Urey will lecture on the Ranger 7 moonshot which reached the moon of July 31. He will also show



DO-IT-YOURSELFERS

ROCKET CHEMICAL CO., INC.

Nuclear chemist Dr. Har- slides of some of the photo

SAN DIEGO CHAMBER OF COMMERCE SAN DIEGO, CALHORNIA 92101 TELEPHONE 202-0124

September 14, 1961

To All Residents of San Diego County:

B.L.G. (Bull Industrial Growth) is proud of San Diego Counts's burgeoning economy, its products and services. We intend to continue prognosion of business and industry in both notional mad area-wide programs. Included in our local efforts during 1945-55 will be (1) assistance to all existing industries contending proposition programs, and (2) personal contacts by representatives of the B.L.G. Committee with each of approximately 800 industrial firms of San Diego Conney.


the national advertising program will be stepped up during the coming year. We will continue our close contacts with the management of puncerous small and large plants throughout the inition.

Il e urge you to visit the Tey San Diego First booth at the San Diego Freducts and Economy Ethibit, September 15-20. Learn what has been done through this pragram to bolster Sun Diego Gunnty Seconomy.

Trying San Diego, first develups business and wew industry. Trying San Diego first Committee conservatively estimates that in the past 12 months the program has regularly 165 more special restabilishments, 9075 more workers employed, 3,225 more plus-senger cars registered (34,235,000 more band arpoints, 5,500 special registered) 34,235,000 more band arpoints, 5,500 special registered (34,235,000 more band arpoints, 6,000 special registered).

These programs are working for you. Continue with your support!


W.E. Quick William K. Quirk, President



SAN DIEGO'S CENTRE CITY ADMINISTRATION BUILDING

3127 JEFFERSON ST . SAN DIEGO . 295-2165

FIRST FEDERAL SALUTES THE **NEW CENTRE CITY CONCOURSE**



PIONEER FINANCIAL INSTITUTION IN SAN DIEGO'S CENTRE CITY AREA

First Federal Sovings and Loan Association of San Diego has accurated the THIS FEDERAL SOURCE AND A COMMENTARY OF THE PROPERTY OF THE PR of the new Financial Centre adjacent to the Contro City area . . . First Fedor of long on important Rictor in Son Diego's growth and prosperity program considers the Centre City Development the most outstanding "go ahead

> A Quality Financial Institution with Assets over 100 Million Dollars

Harabilli. TURKEL Chairman of the Board of the IANK & MOREON Providence

FIRST FEDERAL SAVINGS



Community Concourse To Be Hub Of San Diego

By MICHAEL O'CONNOR ----- treeway

The \$21.5 million Community Concourse could be described as a grant dose of adrenatin for downtown San

Diego.

When fully opened early next year it will be the center of government, trade and entertainment activities for the greater San Diego area.

-freeway-Early ideas on the Con-course, plans for its construc-tion, and preparation for the future projects it will stimu-late bave all come about through a partnership of the city and citizens.

CONCERN FOR FUTURE

of government, trade and entertainment activities for the greater San Diego area. It also will provide the spark for an expensive, long range program for full development of the 24-block Centre City area extending in a broad fan downthown from the Interstate S crossions the Interstate S crossions

FESTIVAL HIGHLIGHTS

Here is a time table of events for the grand opening festival:

begin.—
6:30 p.m.—San Diego Convention and Tourist Bureau dinner, Convention Hall. Addmission by ticket.

WEDNESDAY

2 to 10 p.m.—San Diego Products and Economy Exhibit. 2 p.m.—Armed Porces Dance for service personnel in uniform. Convention Halll. Admission free.

SATURDAY

SUNDAY

1 to 4 p.m. Folk dances
of 27 nations. Convention
Hall, Admission Free
2 to 10 p.m.—San Diego
Products and Economy Exhibit.

hight — Concert by Marine Corps Recruit Depot Band. Convention Roll. Admission free. Prize winger, Dr. Harold C. Urey, professor of chemistry, University of California at San Diege, speaks on ispace research. Convention Hall. Admission free.

San Diego nlanufacturer serving 230 Southern California retailstores. specializing in bedroom furniture and occasional tables



BUILT TO LAST

5 p.m.—Grand opening ceremony as Convention Hall's econd Avenue and B Street entrance.

5 p.m.—Free guided tours of Community Concourse

2 to 10 p.m.—San Diego Products and Economy Exhibit, at Exhibit Hall, Admission free. 6:30 p.m.". "Pop Pourri" of entertainment Convention Hall, Admission by ticket.

THURSDAY

10 to 2 p.m.—San Diego Products and Economy Exhibit.


8:30 p.m.—San Diego Civic Arts for Youth program. Convention Hall. Admission free.

FRIDAY

SATURDAY
2-to 10 p.m.—San Diego Products and Economy Exhibit.
6 p.m.—Square dance roundup by San Diego County Square
Dancers: Convention Hall: Pree tickets, available ar door.

BANNISTER STEEL

INCORPORATED



cencept out of remeers for the future of the downtown area. The concern was not unique to San Diego.

Large cities throughout the United States have at some time or another since World War II discovered that the exodus to the suburbs creates a series of serious problems, in the important downtown business ageas. Predominant among the problems are traffic congestion, depreciation of property values, and a haphazard pattern of loand development.

\$35,000 DONATED

\$35,000 DONATED

San Diegans, Inc., a group
of \$0 business leaders, sensed
his problem when it was organized in 1959. At that time,
downloan problems were becoming apparent but there
was no catalyst to correct
them.
The citizens' group retained
Western Real Estate Research Corp. to produce a de-

234 Spreckels Bldg.

Tailed and comprehensive study to determine the logical function of the central area in a modern and growing city.

First Avenue side, shows graceful ramps leading to and from the 1,000 parking spaces

A total of \$35,000 was subscribed by San Diegans. Inc., to pay for the study.

he the spring of 1960, the report was presented with the conclusion that downtown was the best location for administrative, financial, cultural, governmental and general and specialized retailing activities.

and specialized retailing activities.

The study was precented to the Gity Council and preliminary work began on the city's role in the facelliting plan.

A program of land acquisition was started for major municipal buildings using money borrowed from the city's therety but a general surge of new focling for the downtown area spatie for the downtown area spated investment by private inter-(Continued on C.4, Col. 1)

233-7444

KETTNER STAFFORD CO. 'ependable Vnsurance SALUTES ... SAN DIEGO'S CENTRE CITY COMMUNITY CONCOURSE! Since 1897 All lines of insurance

CHIEF BRAND MACARONI PRODUCTS

The Only Macaroni Products Made in San Diego **Available at** Your Favorite Store



County's Products Go On Parade

From condy and Howers to missiles and airphones, San Diego products; will be dis-played during dedication work in the Community Concourse

in the Community Gorcourse exhibit hall, celeticuties, and James and the San Diego County products exhibit, scheduled genorerow (Hough, Sep. 20 from across the hallow with the county may be a comported to the county of the county products exhibit, scheduled genorerow (Hough, Sep. 20 from across the hallow will be considered the county of the county o

we are proud to have been selected to do all of the

for San Olego's Contourse including the

ndministration building

CUSTOM

CUSTOM MASONRY CO

Incally awned by Ben and Raiph Postare 9485 Lakeview Drive + La Mesa + 466 0561

we are proud to have supplied the

SHEET METAL WORK


for the Administration Building

CALIFORNIA SHEET METAL WORKS

11647th Street • San Diego • BE 3-6397

Among the products they will see will be surfboards, dairy and poultry, newspa-pers, wood novelles; art. farm equipment, electric motors, sausage, jowelry honey.

quiries about the examine.
Local automobile dealers
have booked the exhibit hall
Nov. 13 through 27 for and a custom car display
showing—neces model year (Continued on C.6. Col. 2)



WE'RE PLEASED TO HAVE PLAYED A PART IN BUILDING THIS MAGNIFICENT COMMUNITY CONCOURSE

ASTRA FLOORING CO. 1402 KURTZ ST. SAN DI. UO CY 6:2191



Migra, et plastic - Dayer - Shener Curie as the Agrens - Migra, et plastic - Dayer - Shener Curie as the Agrens - Matter) Cover - Tai's Cover - Migra, Newshald don - 4076 University Ave. San Diago (5) Collice . San Diago (5) Culliornia ti in CUSTOM PLASTIC




turbine powered 800 kw









Gas turbines provide total energy at high school



Solar's standard 1100 hp gas turbine



Liquid petroleum pump driven by

Check these jobs using versatile Solar gas turbines if you are looking for proved, rugged prime movers

Solar gas turbines provide the kind of rugged, reliable power that you can use in your application. They are in the field right now doing a wide variety of work around the clock, proving their built-in ability to get the job done while making significant asvings in installation. They industrial and maintenance costs. Solar gas turbine specifically for industrial and mating, service. Their inherent advantages include a high power-to-weight-vatio—a Solar gas turbine typicality weighs 1/10th as much as, a comparable re-

Solar 1100 hp oss iturbins com-pressor set—Solar gas turbine compressor, sets, are serving as gathering, transmission and distri-bution applications throughout the U.S. The compact, heavy duty mit-includes a Saturin gas turbine and matching centrifugal gas echipres-sor, A typical gas compressor instal-lation is this sectuated by distribution. Pipeline Co. at Bethune, S. C.

Yurbine powered liquid patroleum pump — Mid-America Pineline Co. uses 14 Solar Salurn gas turbine-

Watching balloons rise at dedication of Community Concourse are, from left, former Mayor and

Mrs. Charles C. Dail and Mayor Frank Curran. At right is Morley H. Golden, master of ceremonies.

Health Plan In House Move

The San Diego Union's

joint conference, eight are known opponents of medicare

King said in an interview that he shelved his motion because many House members favoring medicare were reluctant to vote for a motion that would tie the

TELLS HOPES

hands of their conferees

Gala Ceremonies Suffers Setback Open Concourse

Dedication Rites, Dinner Inaugurate \$21.5 Million Municipal Complex

Dohnson Stresses Medicare Support By Edwin Martin Coster News Service MIAMI BEACH, Fla.—Pres-igates to a convention of the international Association of Martin prepared speech to a labor chinists here: union yesterday to seek support In a health care plan financed Simday. Simday. By Edwin Martin Coster News Service MIAMI BEACH, Fla.—Pres-igates to a convention of the prepared speech to a labor chinists here: union yesterday to seek support In a health care plan financed Simday. Simday. Simday. Simday. By Edwin Martin Coster News Service Amor commander of the joint general Staff. Simday. Simday. By Edwin Martin Coster News Service Amor commander whose tanks and armored cars threatened the premier's office and head quarters of the joint general staff. Simday. Bespite the defeat of the compromise and end on the International Association of the compromise and end on ent. Sen. Hubbert II. Humphrey of Minpresidential nominee, told represidential nominee, told re known opponents of medicare and only four are avowed supporters. Their final recommendations must be acted on by both the Senate and the House.

S. Viet Nam's Chief Starts To **Purge Plotters**

The San Diego Union's Washington Bureau Cook was a first being the washington Bureau Cook was the washington Bureau Cook washing on Bureau Cook washington Burea

Russians (**Monster V**

Snags Aid Bill, Adjournment

Senators Reject Tough, Moderate Stands On Issue

WASHINGTON -- (AP) -- The Senate headed into a deepening stalemate over reapportionment of state legislatures yesterday. rejecting both a tough and a moderate stand on the issue and leaving the fate of the \$3.3billion. foreign aid bill in doubt

Even more obscure were the prospects for final adjournment of Congress, which hinges on clearing the massive aid

COMPROMISE REJECTED

In two quick votes the sena-dors turned down:
A compromise "sense of Con-gress" substitute for a rider on the foreign aid bill proposed 'chiefly by Sen. Everett M. Dirk-sen of Illinois, the Republican leader. The vote wes \$1.50.00

Reapportioning CALIFORNIAN, PEDAL TO N.Y.

NEW YORK (UPI)-A 45-yo and his three young sons arriv Fair yesterday ending a 57-day cycle trip.

Adrian W. Cannon, a booksto three sons, Joseph, 14; Chris, 1

each on his own bike, had left Valley July 20.

Valley July 20.

Cannon said he and his sons a day on the trip which took them He said they had 21 flat tires—1:
But he said the trip "did us a w "I lost 11 pounds, all of the b and we found that this country hospitable heart from country.

hospitable heart from coast to c "We wanted to see the fair, b

to show the world in some sma Americans aren't so soft," he : They carried only a change able mattresses and blankets.

Thurmond S In two quick votes the sena- To Goldwate ors turned down:

Former States Rights Car Schedules Talk To State

leader. The vote was 42 to 40.

A much tougher substitute by Strom Thurmond of South Caro-WASHINGTON (UPI) -- Sen Jeloser to Sen. Strom Thurmond, D-S.C., lina has decided to bolt the F. Kenn

originate such legislation. Despite the defeat of the com-

ениу ог зарриез пош through normal channels."

2 Removing all Greek Cypriol armed posts, if the Turkish Cypriots do the same

3 Providing financial aid for resettlement and protection of Turkish Cypriots who have been forced to abandon their homes.

4 Granting a general amues "so that any Turkish rebel who may be under criminal charges for offenses committed during the rebellion may be re lieved of any fear of arrest and punishment.

5. Accepting U.N. suggestions for peace" provided such measures do not affect a polítical solution of the problem.

A Turkish Cypriot spokesman be lifted.

the announcement is a mere from the terrace level of the On the reviewing stand were maneuver on the eve of the Se-Convention Hall. curity Council meeting or whether it will be observed and carried out in practice," opened a new era for San Bie fornia, state officials and vari-

Tuur k e.y. meanwhile cannounced that emergenty rations sible.

To Kokkina will arrive at the The speakers addressed the eastern Cyprus port of Famagusta tomorrow. Deputy Pre-mier Kemal Satir said the supplies will be taken by truck from Famagusta to Kokkina in northwest Cyprus under G.N. protec-



dacked we will grush the en said.

nist principles. That man did not speak like a Communist."

Khrushchev was quoted as saying that Russia would re-turn the islands of Habomai and Shikotan captured fr'o m Japan in World War II if the United States gave up control of the island of Okinawa.

checking accounts

ONE OF 50 SERVICES



WOULD-BE COED

Sandra Louise Sanborn, 12, of Boulder, passed entrance examinations at University of Colorado with strong grades. Her father, an electronics engineer, and mother, who holds a master's degree in education, instead have enrolled her at Mt. St.

Gertrude's Academy to be nearer girls her age.

Gala Ceremonies pen Concourse

(Continued from Page a-1)

A Turkish Cypriot spaceanian said there would be no comment the opening, set the keynote for Before the speeches, the flags peets when he returned to Lonand there would be no common the proposals, but earlier he cassion when he told the of all 50 states were marched don from Balmoral Douglas the first direct accord signed to between the Holy See and a gi limit." This legend was re-Convention Hall by Navy blue-"Time alone will tell whether peated in a large sign hanging jackets.

Golden said the occasion representatives from Baja Cali-

Whitney said the money was The administration building raised "in six weeks by citizens will be open in December and who did what seemed impost the 3,000-seat Civic Theater in January.

The speakers addressed the The San Diego Products and addience from a bunting-draped Economy Exhibit will remain stand which faced the now-open from 2 to 10 p.m. all week. stand which faced the now-open from 2 to 10 p.m. abuilding 14-story city administration building. They were ucts are on view from flanked by the Naval Training amia nuts to missiles. Center Band and she received A half-hour concert More than 300 San Diego prod-They were ucts are on view from macad Training Command Choir from band and choir preceded the dedication

Part of the crowd looked down on the fastivities from the Term Suspended Hall and Parking Garage. There For Arvey's Son 3 also was a cluster of water or series across the street at the Security National Bank. The larvey has been given a susbank bore a large sign which pended, five-year jail term for said. Congratulations City of fraud on condition that he constant Diego from Security tinue intensive psychiatric care.

mately 36 million people. Be declar sides Conservative and Labor have candidates, Liberals, views. Communists, Independents and seeking office.

If the Conservatives win, it will be their fourth consecutive doms for Catholics in Hungary.

British parliaments are electical for five-year terms but a government can be brought they will a Commons vote.

PROSPECTS DISCUSSED

Asked about his party's pros-provide religious instruction.

of the reviewing stand were wilson, who had been conflicted a major development in relations, between the Catholic in election arrangements, predictives from Baja California arrangements are altered a major development in relations between the Catholic in the Cath ed-victory in a television inter-Reds Invite Pakistani

House of Commons and will negotiations, the vatican com-top face an electorate of approxi-munique said the two parties comately 36 million people. Bedeclared themselves willing to se further exchanges

The communique gave no de-Nationalists will be tails of the accord, but Vatican cil sources said it:

1. Guaranteed further free-

will be their fourth consecutive doms for Camones in Hangary victory and Douglas-Home will 2. Eased restrictions on Carry on as prime minister. A priests. At present they need thungarian government permistion to the premiership.

government can be brought down anytime if it is defeated they understood the church in the on an important policy issue in the comprehense of the church in the comprehense of the compr to communicate with the Valican, to train priests and re-ligious order members and to SI

They have never been bet Communist government. It rep-sp ter. I am confident we will be resented a major development

food donated by Makarios to the surrounded Turkish Cypriot villagers of Kokkina, but villagers shouled. "Take it away. We don't want it."

Although the villagers tried to stop the convoy from unloading, the troops left the supplies at the village and returned to Nicosia.

The surrounded Turkish Cypriot villagers tried to stop the convoy from unloading, the troops left the supplies at the village and returned to Nicosia.

The surrounded Turkish Cypriot villagers tried to stop the convoy from unloading the village and returned to Nicosia.

The surrounded Turkish Cypriot villagers tried to stop the convoy from unloading the village and returned to Nicosia.

The surrounded Turkish Cypriot villagers tried to stop the convoy from unloading the village and returned to Nicosia.


The surrounded Turkish Cypriot villagers tried don't want it."

Although the villagers tried to stop the convoy from unloading the troops left the supplies at the village and returned to Nicosia.

The surrounded Turkish Concourse because they literalar praise should go to the particularly proud of the Contributed \$1.6 million of the program." Dail was given a standing ovation.

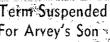
Whitney said the money was the supplies at the village and returned to Nicosia.





You Save \$31 5-Pc. Early Americ

Early American, the furniture that me better as the years go by. Furniture th so inviting. Large 36" round table ext leaf. Made of select, solid hardwoods, hand-rubbed Salem maple. The tabl resistant, high pressure plastic in mate graceful mate's chairs are solidly built turned rungs. Chairs have comfortable




A half-hour concert by the

ST. LOUIS (UPI)—ENTERS

In a direct-reference to Mao he said. Some countries are tanning hostility against other nations, and the man who is faming such hostility is the one who met with the Japanese Socialists.

What he said about territorial revision is contrary to Communist discipline and is in-imical not only to the Soviet Stommunist of th



Put a KODAK CAVALCADE Copier at each "point of need"

Quickly pays for itself. Ends walking and waiting for copies. Cuts waste. Stops push-button abuse. Makes lowest-cost extra copies —at least six extras in one minute for a cent apiece. No installation charges. No special wiring. No minimum number of copies you must either make or pay the piper for. No restrictions—you can buy or rent it! See demonstration of all-new Kodak Cavalcade Copier. It's automated, has carefree cartridge-loading. Call today.

NELSON PHOTO SUPPLIES

SAN DIEGO, CALIFORNIA, SUNDAY MORNING, JANUARY 10, 1965

PAGE A-15



James S. Copley, left, greets former President Dwight D. Eisenhower, Dr. Kenneth D. Wells and

Col. John H. Glenn Jr. to board of directors meet-

STATE OF CITY

To Report On Progress

Mayor Curran will report to citizens of San Diego Tuesday on affairs of the city during his first year as chief execu-

His second State of the City Message also will outline goals for 1965.

The message will be delivered at 10:30 a.m. during a regular City Council meeting on the 12th floor of the Administration Building.

It will be carried live on

television and radio by sta-tions KFMB and KOGO.

Curran is expected to spend 40 minutes in analyzing 1964 and presenting his views for

Curran Due **Eisenhower** Joins Borrego Meeting

Presides At Freedoms Foundation Board Session, Praises Group's Aims By KEN ZUMWALT

San Diego Union Staff Writer

"Freedoms

Foundation

astronaut. and Col. John S. D. Eisenhower, the former pres-

ident's son who is also execulive vice president of Freedoms

Foundation, were at the meet-

Also Richard H. Foltz, senior

BORREGO SPRINGS-Gen. all-day meeting of the national Dwight D. Eisenhower yester patriotic organization was held from a submarine commander day flew here from his winter in La Casa del Zorro. ev Forge.

The officers and trustees were valley Forge is a great nonguests of James S. Copley, chairman of the corporation bublishing the Copley Newspathers. He is also a trustee of and what it means to them.

Freedoms Foundation at Valley Forge is a great nonguestic profit citizens organization alteration in the people of the United States to the value of freedom pers. He is also a trustee of and what it means to them.

The officers and trustees were valley for the United States to the value of freedom pers. He is also a trustee of and what it means to them.

Making the flight with the former president was Herbert Hoover Jr., another trustee. The

Navy Official Ends counting fathers will be perpetuated." Service Friday

Paul B. Fay Jr., will make He has indicated that his talk

Diego Friday.

The 46-year-old Californian, whose resignation is effective Friday, will speak at a luncheon meeting of the San Diego Council of the Navy League. He will be honored at a parade and review of Navy and Marine Corps recruits at the Naving The review will bring together.

The review will bring together I and saliors from San Diego Corps Recruit Depot and I 1800 Navy recruits from the Marine Corps Recruit Depot and I 1800 Navy recruits from the Marine Corps Recruit Depot and I 1800 Navy recruits from the Marine Corps Recruit Depot and I 1800 Navy recruits from San Diego Corps Team of the San Diego Cor

1.800 Navy recruits from NTC, making it one of the largest

ing. Glenn took time out before



Navy Marks 10 Years Of 'Atomic Age'

By ROBERT ZIMMERMAN The San Diego Union's Military Writer

The message was directed Inc.

Navy entered the era of nuclear vention hall.

"anyone supporting Freedoms Foundation just makes it more certain that the beliefs handed down unchanged from our

home port.

(SSN590),

Sculpin (C dinued on a-20, Col. 5) Igram.

Concourse **Dedication** Rite Today

\$21.5 Million Edifice Complete; Public To View Theater 1st Time

Theater story told-Page o-1-

The city's completed \$21.5 million Community Concourse will be dedicated at 2 p.m. today. Following the ceremony, visitors:
will get their first public preview of the Civic Theater, last of the
five major components to be completed.

Mayor Curran will preside at the dedication. The festivities

will be in the central plaza area, facing B Street at Second Avenue. See Veils will be removed from plaques and inscriptions, and ribbons will be cut, opening the way for public tours.

The first and twelfth floors

of the 14-level city administration building, the exhibit hall, Sniper Slaying and the new theater will be

CONCERT TUESDAY

The first performance in the 3,000-seat theater, built at a cost of \$4 million, will be Tuesday. After A Year It will be a concert by the San Diego Symphony, with two op-era singers, Dorothy Kirsten and Brian Sullivan. Other events will follow through the week.

Among participants at the dedication will be George Bean, with his bride to admire the former city manager who was involved in much of the planning for the concourse. Bean, who left San Diego in September, 1961, now is city manager of Grand Rapids, Mich. He was invited here by San Diegans,

The message came from the the opening of the first three upon the ocean. Submarine Nautilis Jan. 17, 1955 structures in the concourse—submarine Nautilis Jan. 17, 1955 structures in the concourse—SHOT FIVE TIMES—ten years ago next Sunday the 11-level parking garage. Atop an ice-plant-like the concourse of prelease the concourse of the concourse

nearly 50 nuclear-powered submarines in the fleet, and a task
florec of three surface vessels
also propelled by the energy of
atomic fission.

The decade also has brought
The decade also has brought
atomic seapower to San Diego's
doorstep—with four nuclear
submarines making this their
home port.

GOVERNMENT MOVES
Subsequently the City Adminsistration Building, frenting on
C Street, was completed and
the city government moved to
the city government moved to
the hill. He then moved down to
the hill. He then invection
the hill. He then invection
the hill was shot in the left and entertainment in the Cive larm, the back and the head.

Still A Mystery

By JERRY MARCUS

The week before Valentine's Day last year a 20-year-old; sailor bought a \$1.75 box of candy and walked two blockso ocean

They walked to the end of a patio at 5116 Narragansett Ave. Ocean Beach, where the swirly ing surf laps at the base of the cement wall.

One of the last things Johnny from a submarine commander Today's event will be a cul-Ray Swindle, 20, ever did was to the president of the United mination of initial uses of the to place the box of candy on the States, and it was terse and to canadians the states. to the president of the United mination of initial uses of the lo place the box of candy on the point: "Under way on not concourse which began Sept. 15 retaining wall behind which the meeting of the board of trustees spoke to newspapermen prior to the president of the United mination of initial uses of the lo place the box of candy on the the president of the United mination of initial uses of the lo place the box of candy on the the president of the United mination of initial uses of the lo place the box of candy on the the president of the United mination of initial uses of the lo place the box of candy on the the president of the United mination of initial uses of the lo place the box of candy on the the president of the United mination of initial uses of the lo place the box of candy on the the president of the United mination of initial uses of the lo place the box of candy on the the president of the United mination of initial uses of the lo place the box of candy on the the president of the United mination of initial uses of the lo place the box of candy on the the president of the United mination of initial uses of the lo place the box of candy on the the president of the United mination of initial uses of the lo place the box of candy on the the president of the United mination of initial uses of the lo place the box of candy on the the president of the United mination of initial uses of the lo place the box of candy on the the president of the United mination of initial uses of the lo place the box of candy on the the president of the United mination of initial uses of the lo place the box of candy on the the president of the United mination of initial uses of the lo place the box of candy on the the president of the United mination of initial uses of the lo place the box of candy on the the president of the United mination of initial uses of the local the box of candy on the the president of the United mination of initial uses of the local the box of candy on the the president of the United mination

Atop an ice-plant-covered hill about 50 feet away from Johnny: and his 19 year-old wife of two

and entertainment in the Civic arm, the back and the head,
Scamp (SSN588). Theater, also is the final chapt. The couple was found at 8:35
SN590). Snook er in a two-year building pro-p.m., 40 minutes after Swindle. (Continued on a-32, Col. 1)

his last appearance as under-to the Navy League here will the session for a two-mile jog secretary of the Navy in San deal with serious personnel up and down Yaqui Pass Road AFROSPACE WORKER'S PROBLEM

Need For Job In New Skill Filled By Employment Unit

By JOE BROOKS

John Doe was a technical writer at a big aerospace plant here. He made \$12,000 a


vice president, Lt. Cmdr. W. Jerome Hagerty, regional vice Things were rosy for John

have turned to private em- [ployment agencies

This is the biggest challenge presently facing the 25 to 30 employment agencies in the San Diego area, according to

Diego, he must reconcile him-self to starting his career all At the bottom.

Barnes said the employ-"



CULTURE'S NEW HOME: Bright lights and formally dressed theatergoers are symbolic of the air of anticipation surrounding San Diego's Civic Theater opening Tuesday. At the theater's entrance are representatives of the many local cultural organizations expected to utilize the theater. Included are, from left, Lowell Davies, Mrs. Thomas Hamilton, Philip Klauber, Mrs. Jack Galon Whitney, Mrs. Michael Ibs Gonzales, Morley Golden, Mrs. John Chambers and David Thompson. At the door are Mrs.

Norman Lawson new theater is co chuk, assisted t photographers.

The Civic Theater: On A Note O

BY ALAN M. KRIEGSMAN

Architecture, the poet tells us, is frozen music. And in the spirit of this resonant metaphor the citizens of San Diego may well look upon their new Civic Theater, on the threshold of its opening Tuesday eve-ning, as a grand, graceful symphony of ful-filled aspirations.

Or they may view it rather as a noble cantata, proclaiming once and for all time to the world at large our city's determination to seek a high place in the cultural firmament.

To the many who dreamt, fought and worked toward this moment over the years, the reality of the theater will be the final, triumphant note in a sweeping crescendo of hope, vision, planning and effort. To the Community Concourse, which the theater itself now makes a completed entity, it will become a living symbol and instrument of the downtown renaissance. And to all of the city and its inhabitants, present and future, it will stand hence-forth as an artistic capital, the seat and dwelling place of the very finest San Diego has to offer in the realm of performance

No one knows now, of course, what per-formances will sound or look like in the hall, and no one will know until Tuesday's inaugural concert by the San Diego Symphony. Experts have been consulted, and every effort has been made to insure opti-mum visual and acoustical effect, and to avoid mistakes encountered elsewhere. Experience, however, has taught us not to look for certainties in these matters. Part of the excitement of the opening, in fact, is the anticipation of discovering for the first time the theater's natural sound, sight and "at-

The tremendous benefits of the particularly in relation to what 4 egans have been previously accusto will be apparent from the moment th open. The orchestra, for example,

It's Everyone's Business

By MORLEY GOLDEN

There is a body of thought. . . in our country, made popular in many novels, which holds that the businessman is the enemy of culture.

The major argument for such thought is that the two are naturally inimical—that business deals in tangible returns and that the returns of art must almost always be intangible by their nature.

Like many generalities, this one is absurd. Within our own

city, we have hundreds of examples of businessmen who have been among the most active in the preservation and promotion of our cultural life.

Among them I count my associates in San Diegans, Inc., who have made the major contributions in money and time to the completion of our new theater, a project that represents a shot of adrenalin in our increasingly healthy cultural yeins.

At the moment our attention is focused on our Centre City. But we need not look very far into the neighborhoods and communities of our area to find additional business support for theaters, music, art,

literature, etc.
I have often wondered why. (Continued on E-7, Col. 5)

Morley Golden



Dedicated At Brief Rite

na-Bound Overturns Escondido

ma man was killed her persons hart yesen their small foreign urned on U.S. scondido and left the the California Highreported. Coroner W. T. Souza

3 G. Neal, 23, a cafe m Pomona, was dead at Palomar Memoriin Escondido at 5:18 uffered internal injusaid.

said the driver, Daipsey, 24, of Pomona, r passenger, Robert of Upland, escaped injuries.

LOUT

n R. B. Sipes said old him he fell asleep ng south on the high-four miles north of The car hit the he west side of the overturned at least came to rest in an

Sipes said. iid both Neal and were thrown out of mg the berm, went at broadside skid and

men were en route at the time of the nuza said.

SCION KILED
Survived by his par Scion Killed
phia. Ark Harold Neal phia, Ark. He and were childhood came to California adelphia last June,

h increased the 1965 Racing Crash fic fatality toll to 15, even in rural areas. ie last year the toll Escondido family was fatally cluding one in rural

A member of a prominent

Plans Talks fic Safety

Sun Today

Diego County again R. Ames, 29, of 903 Goldenrod the theater.

pected today.

nen said a light Santa

out of a curve. He said Elner flow is bringing dry e area, keeping day cycles collided.

Ames was treated at the hoseless of the said Elner cycles collided. s high was 65, and pital for cuts. thest reading should

hts are expected to not be listed as a traffic fatality. The mercury dipped because the crash occurred on



Guilford Whitney, holding giant scissors, helps mayor and city councilmen cut ribbon dedicating

Community Concourse. Smaller shears, held by mayor, actually did the job.

Symphony Event To Fill New Hall

Sellout Crowd Due For Program In Civic Theater Tomorrow Night By BILL PARRY

in the hit, which played to standof Supervisors, has crick Allin IV, president of will call a meetnmunity leaders to remedy for the Supervisors.

The will call a meetnmunity leaders to remedy for the supervisors.

The contractors.

The dead production were sold out more to the supervisors will be contained by the contractor on the supervisors will be supervisors.

The supervisors has crick Allin IV, president of that will mark the grand openthat will mark the grand openting of San Diego's new Civic on Broadway.

The contractors.

The civic marks the supervisors has been dependent on the supervisor on Broadway.

The civic marks the supervisor of the supervisor on Broadway.

The civic marks the supervisor of the supervisor on Broadway.

The civic marks the supervisor of the supervisor on Broadway.

The civic marks the supervisor of the su

said the accident occurred at foot long canopy to the steel 12:10 p.m. while Einer was and concrete theater.

racing on the privately owned 1,625 FOR DINNER

track about two miles east of Long said 1,025 persons have reservations for the dinner and Valley Center Road.
Patrolman A. T. Scott said curtain rises at 8:45 p.m. on the ve at her prevailed Einer was racing with Darell first music ever to be heard in

o County again R. Ames, 22, or 1900 to the Came of the St., Escondido, when they came ting arrangements for the dinner and Mrs. Fred Boss is chairman of decorations for the week, according to William L. Denton, symphony manager.

Strolling violinists will provide background music at

the symphony dinner.
Philip M. Klauber is symphony association president and Mrs. Lionel U. Ridout is president of the opera gilld.

Escondido family was fatally

Tickets were sold out two Woolf?" The one night production will open under auspices of the Broadway Theater League performance by the San Diego the Broadway Theater League symphony Orchestra. And re- and the Old Globe Theater and servations for the dinner star Kendall Clark and Vicki preceding the colorful musical Cummings. Bryarly Lee and Place, Escondido, son of Fred- than a month ago.

This is the bird of orthwistern in the hit, which played to standing crowds when it opened at

remedy for the ighway death toll. officials of the mili-ce agencies, the lother governmental il be invited. Gibson ecided to hold the fier discussing the fire discussing the officials of the mili-ce agencies, the lother governmental in the fire discussing the fire discussing the fire discussing the accident occurred at the accident occurred at the formula in the contractors.

The victim died of head injustrates appears the symphony Association and the Symphony Association and the D'Oyly Carte Opera Company's Symphony Association and the D'Oyly Carte Opera Company in the Association and the D'Oyly Carte Opera Company in the Association and the D'Oyly Carte Opera Company in the Association and the D'Oyly

DRAMA SET FOR THEATER

Theatergoers who attend Wednesday's performance of "Who's Afraid of Virginia Woolf" will be among the first to see San Diego's new Civic Theater.

The high-powered drama y Edward Albee begins

at 8 p.m. An announcement in the "Leisure and Arts" sectionof The San Diego Union yes-terday listed curtain time as p.m. A spokesman for the theater said the earlier

E CLAMPUS VITUS

Historical **Unit Honors** S.D. Editor

A historical group with a singular name and a noble purpose honored San Diego news media in general and one editor in particular at its annual installation banquet Saturday night.

The Squibob chapter of E Clampus Vitus paid tribute to the press and initiated Richard F. Pourade, editor emeritus of The San Diego Union, to honorary membership during ceremonies in the Bronze Room, La Mesa

The organization, which dates back to '49er days in California, researches and documents historical incidents and sponsors installation of markers all over the state.

Its new president or "noble grand humbug" is Ben F. Dixon. He replaces J. Francis Mergen, who becomes an ex-noble grand humbug.

Joe E. Mensor, another ex-

noble grand humbug, read the list of new officers, explaining that they were "undemocratically selected by the board of Clampelders.

As he called off the list of officers "in order of least importance," he asked them questions such as "Will you feed the hungry?" "Will you protect the widows and orphans, especially the wid-ows?" and "Will you clothe the naked?"

It was explained that when (Continued on a-21, Col. 2)

Theater **Opening** Is Next

Picture-Page a-3 By JIM McVICAR

The \$21.5 million Community Concourse was dedicated as a tribute to culture, industry and good government yesterday in ceremonies attended by city officials and hundreds citizens

People crowded the central plaza area south of B Street and many lined the second level balcony of Convention Hall. Othwho sought a better view, watched the ceremony from the upper levels of the parking gar-

"Conceived by citizens of vision, this Community Con-course is dedicated by the people of San Diego as a tribute to culture, industry and good government," reads the inscription in raised gold letters on the south side of the plaza.

MAYOR OFFICIATES

The inscription was concealed by curtains which were officially opened at a signal from May-

The Concourse consists of a convention hall, exhibit hall, 1,000 car parking garage, city administration building and civic theater. The bulk of the financing was provided by an investment loan from the City Explaner Patterner System. Employes Retirement System.

The weather was delightful. for a dedication, and the mayor promised he would please the crowd even more by keeping the ceremony short. He kept his word. The introductions and remarks, followed by the tradi-tional ribbon cutting, took slightly over 20 minutes.

'RED TAPE' CUT

The mammoth satin ribbon which stretched across the pla-za, was bright red. Someone made a comment about cutting red tape as the mayor, council-men and others, symbolically and officially opened the com-pleted complex of community buildings.

Most of the city council, City Most of the city council, city Mgr. Tom Fletcher and former City Mgr. George Bean, Guil-ford Whitney and Morley Gold-en joined the mayor at the rostrum for the dedication.

Mayor Curran said San Diego has been waiting a long time for completion of all the concourse facilities.

"We were almost finished about a month ago when we moved into our new city admin-istration building," he said. "Now we have completed the Civic Theater."

THEATER BEAUTIFUL

The mayor described the theater, which will have its open-ing tomorrow, as "not only beautiful, but functional." He stressed that San Diego can now accommodate any theatrical event produced.

The stage is the second

Orange Pickers SHOWS BOOKED The symphony is the first of Early Leader In Concourse

Valley Center Road.

The CHP said the death would





City Buildings Take Shape




View northwest from corner of C Street and Third Avenue shows Community Concourse beginning to take shape on threeblock site. Convention Hall is rising at left across First Avenue from Electronics Capital Building. Girders next to it facing C Street, are lower framework of City Hall building. At right, excavation has started for 3,000-seat theater. Rear, 11-level parking garage is beginning to rise. Community Concourse project will cost \$16 million, with completion due by December, 1964.



Beauties

Miss America of 1962, Jacque Mayer, right, is applauded by cont ants at registration for Atlantic of pageant. Hats were prominent an



Here is how Community Concourse complex will look when completed. At left, theater faces B Street at Third Avenue.

with new city half behind it. Low structure at center is convention hall, with parking garage extending to A Street at right

Parking garage will hold 1,000 cars, and two-level convention hall will have scatting 'capacity of 5,000 when needed.



Sweets For


Julienne Essen, 3, shares her candy with Hereford yearling from her father's ranch at Charley Daks as the

onight


Offer aining

h To Tell on Plans


Pays Off In San Diego







Help For Stricken Cardinal



Lynda Bird In Athens

Help City lew Idea Wil

Street. anonymous, faceless 13-story building on C you a story about searching for the Diego's City Hall for the first time can tell Almost anyone who has tried to find San 700

ers' paradise of poorly lit spaces from the stately quarters it shared with the county in what is now the County Administration In 1964, the city moved to this undertak-

Center on Pacific Highway.

There is no cause for civic pride in the civic center by 1995 on four city blocks east of 12th Avetious plans to open a signature alizing this, the city has ambipresent city headquarters. Re-

nue and Broadway downtown.

Ore., architect Donald Stastny. first-class, world-class project is Portland The man charged with delivering a

competition process called "design/devel-op," thought by many to be the ultimate marriage of good design, feasible construction, and quality and cost controls. competitions and because he wants to use a because of his experience with design Stastny was chosen by city officials

tects first, then asking developers to team up with them, design is given the priority it leserves. By selecting a group of potential archi-

design/develop approach have been used in the past, the San Diego civic center will be an extremely refined version. Although various incarnations of the



DAVID McNEW

build a signature civic center on four city blocks in downtown San Diego. Architect Donald Stastny's unusual "design/develop" concept will be used to

years to come, according to Stastny. major public building competitions for competition could well become a model for

Among the building designs resulting from competitions run by Stastny are the Beverly Hills Civic Center, designed by Graves; and a planned Walt Disney Concert Moore, the Domaine Clos Pegase winery in Urban Innovations Group with Charles and planned a number of large projects. Frank Gehry. (Stastny has also designed Northern California designed by Michael Hall in Los Angeles, designed by architect

> ing middle-of-the-road architecture. He cutting-edge Southern California architecals have inspired a whole generation of bizarre combinations of forms and materi-Gehry, the architect and artist whose Graves, the leading postmodernist, and juries to sort through proposals from internationally known architects such as likes innovation, and hires world-class Clearly, Stastny isn't known for produc-

Unlike other consultants who place de-Please see CITY HALL, Page 8

15 Angeles Times

be valuable tools. is before final set least one public naires and phone

es that the civic center in the key to a n San

n, and the Navy's city buildings on earby could be e primary downcenter at the east ed to do the job gree, for several reets-5th Avewill be a shift, rumbled that the to the change. ot east and west. and others-run will assume its on the water-CIVIC center wil cost is unjusti-

it is efficiency. A tor will give us at what we need 1 not work in ig among citizens equal in quality dings," he said city officials and

held up on the get to the council so needs to be 2th floor of the ion doesn't lead knows that the

CITYHALL: Architects, Builders to Team on Design

Continued from Page 1

sign decisions in the hands of juries composed of city officials and assorted civic leaders, Stastny believes that only those trained in design should judge the merits of architecture.

A jury including a prominent architect, landscape architect, urban planner, developer and outside city official who has been through a competition will ensure that good architecture doesn't take a back seat to economics, as it can in projects of this magnitude.

Instead of merely selecting a design based on a ballpark construction cost, then hiring a contractor to build it, Stastny's design/develop approach combines top architects with developers who will commit, in writing, to bringing the 1-million-square-foot project in on budget, in this case \$242.3 million.

Materials and construction guidelines will be prepared so that finalists meet quality standards. That, it is hoped, will minimize developer bidding wars and encourage design competition.

Because of high construction costs and tight budgets, many cities are trying to "privatize" the development of public buildings, according to Stastny, and the design/develop method is one way to do this. Teams including experts in design, budgeting and project management should minimize city staff costs.

Stastny outlined the process.

In a month or two, the city will issue a "request for qualifications"

'There's a feeling among citizens of every city that city officials and employees should not work in luxurious surroundings. The reality is that what we need in city government is efficiency. A workplace that is equal in quality to the private sector will give us better service.'

Donald Stastny Architect

through word of mouth, direct mailings and architectural publications, inviting architects to apply for the job.

Applicants will have to supply not just resumes, but one art board (30-by-40 inches), giving some idea of their intended designs. Younger, less-known firms may want to catch the jury's attention with actual preliminary design proposals, Stastny said, whereas older firms might submit only a site plan or art work from earlier projects.

The jury will narrow the field to 20 or 30 architects.

Next, a second request for qualifications will go out to developers, asking them to approach the architects and form "design/develop" teams including contractors and other professional consultants.

Several teams will be interviewed by the jury, and three to five candidates will be chosen to compete for the job.

Finalists will each receive \$100,000 to develop their proposals.

The city should choose a winning proposal by next fall.

The design/develop process has drawbacks. Developers may be reluctant to team up with less-known architects. The odds against a small firm winning are probably substantial.

So there's a chance San Diego will miss out on some great designs. For example, the excellent new Escondido City Hall was designed by Pacific Associates Planners Architects from San Diego; in 1985, when they were selected from an international field of more than 100, they had no experience doing large public buildings. Yet, probably because their thinking was unjaded by years of experience, they produced the freshest design.

According to Stastny, young architects won't necessarily be out of the picture. They can team up with architects who specialize in project management and the production of construction drawings.

Public opinion will be important, Stastny said. Public meetings,

mailed questionnaires and phone polls can all be valuable tools. There will be at least one public display of designs before final selection.

Stastny realizes that the civic center could be the key to a successful urban center in San

With the civic center at the east edge of downtown, and the Navy's planned complex on the water-front, Broadway will assume its natural role as the primary downtown street. This will be a shift, since most key streets—5th Avenue, 1st Avenue and others—run north and south, not east and west.

A well-designed civic center will help people adjust to the change.

Skeptics have grumbled that the significant project cost is unjustified, that existing city buildings on C Street and nearby could be altered or expanded to do the job. Stastny doesn't agree, for several reasons.

"There's a feeling among citizens of every city that city officials and employees should not work in luxurious surroundings," he said. "The reality is that what we need in city government is efficiency. A workplace that is equal in quality to the private sector will give us better service.

"A city hall also needs to be accessible. Anyone held up on the elevator trying to get to the council chamber on the 12th floor of the existing City Hall knows that the current configuration doesn't lead to accessible government."

APPENDIX G

Preparers' Qualifications

Preparers' Qualifications

David Greenwood is a U.S. Secretary of the Interior Qualified Architectural Historian with 11 years of professional experience in conducting architectural/historic surveys, including Section 106 and CEQA compliance surveys. Mr. Greenwood holds a bachelor of arts degree in architecture from the University of Southern California.

Elizabeth Hilton is a U.S. Secretary of the Interior Qualified Architectural Historian with more than 8 years of experience in conducting architectural/historic surveys, including Section 106 and CEQA compliance surveys. Ms. Hilton holds a bachelor's degree in historic preservation and community planning from the College of Charleston in South Carolina and a master's degree in historic preservation from the Art Institute of Chicago.

Daniel Paul is a U.S. Secretary of the Interior Qualified Architectural Historian with more than 6 years of professional experience in the field of architectural history and 15 years of experience in the field of historic preservation. Mr. Paul holds a bachelor of arts degree, with honors, in art history from California State University, Fullerton and a master of arts degree, with high honors, in art history from California State University, Northridge.

WATER DEMAND STUDY FOR THE PROPOSED CIVIC CENTER COMPLEX PROJECT

April 2010

Prepared for: Centre City Development Corporation

401 B Street, Suite 400 San Diego, CA 92101

Prepared by: ICF International

9775 Businesspark Avenue, Suite 200

San Diego, CA 92131

Introduction

The following Water Demand Study provides an evaluation of water supply available to the proposed Civic Center Complex Project (proposed project) in support of California Environmental Quality Act (CEQA) compliance and the project's Addendum to the Final Environmental Impact Report (FEIR) for the San Diego Downtown Community Plan, Centre City Planned District Ordinance (PDO), and Redevelopment Plan for the Centre City Project (SCH 2003041001, revised March 2006). Water use for the proposed project has been calculated on a per employee basis for existing demand, proposed demand, and proposed demand less the existing demand with Leadership in Energy and Environmental Design (LEED) demand reductions included. The intent of this analysis is to describe existing water demand and compare the proposed project water demand to existing demand and then determine potential reduction benefit from implantation of LEED certifiable strategies.

Project Description

Project Location

The proposed Civic Centre Complex Project is a redevelopment project located on a block west of the San Diego Civic Theatre, bounded by First and Third avenues, and A and C streets in the Civic/Core neighborhood of the Centre City Redevelopment Project, downtown San Diego. Centre City includes approximately 1,500 acres of the metropolitan core of San Diego, bounded by Interstate 5 on the north and east and San Diego Bay on the south and southwest. The Civic/Core neighborhood is located in the north-central portion of the downtown planning area. Figure 1 provides a map of the project vicinity.

Existing Conditions

The project site is currently classified a Central Business District per the San Diego Community Plan and several structures occupy the area. The northwest portion of the block includes an above-grade parking structure known as the Evans Jones Parkade. This structure is planned to remain in place to provide parking for the proposed project. The Civic Center Plaza and a restaurant are located on the northeast portion of the block, and the southeast portion of the block includes the Civic Theatre. These buildings would also remain in place after development of the proposed project. The southwest portion of the block is currently occupied by a two-level 158,000 square-foot meeting and conference venue, known as the San Diego Concourse, and a 189,000 square-foot, 13-level office building, known as the City Administrative Building. The San Diego Concourse and City Administrative Building are both proposed by the project for demolition.

Sources of Water Supply

The City of San Diego Water Department provides water service to downtown and delivers more than 200,000 million acre-feet of water annually. The water department delivers potable water throughout an area of approximately 330 square miles. During an average year the City's water supply is made up of 10 to 20 percent of local rainfall, with the remaining amount imported from regional water suppliers including the Metropolitan Water District (MWD) and the San Diego County Water Authority (SDCWA). Potable water pipelines are located underneath the majority of downtown's streets mimicking the above-ground street grid pattern. The existing facilities that service the existing site would continue to serve the project. Table 1 below describes the comparison of current water use to proposed water use.

Table 1: Current and Project Water Usage

	Existing Daily Use Million Gallons per Day	Project Daily Use Million Gallons per Day	Net Increase in Water Demand Gallons per Day
Project Site	0.015	0.019	0.004

Water Demand per Employee

The water demand per employee is calculated in Table 2. This calculation assumes each employee would utilize restroom facilities 3 times per day, operating both toilets and sinks. The calculation also includes an approximate use of drinking water. The total water demand is determined to be 6.9 gallons per employee per day.

Table 2: Water Demand per Employee

Land Use	Restroom Use	Toilet flush	Lavatory	Drinking	Water Demand
	(# trips/day)	(gal)	(gal)	(gal)	(gal/employee)
Commercial/Retail	3	1.5	0.6	0.2	6.9

Existing Water Use

The existing water use for the San Diego Concourse and City Administrative Building is included in Table 3 below. The total demand in gallons per day (gpd) is calculated to be 15,456 or 0.015 million gallons per day (mgd). This total equates to the annual average demand calculated on a daily basis. In order to predict greater potential demands that occur during periods of increased system use, the maximum day and peak hour rates are calculated. Maximum day and peak hour factors were determined by applying the total average annual demand to the City's demand curves for the Coastal/Downtown region (CSDWD, 1999). The existing facilities water demand is 0.039 mgd for a maximum day rate and 0.093 mgd for a peak hour rate.

Table 3: Existing Land Use, Employees, and Water Demand

Land Use	Total No. Employees	Water Demand (gal/ employee	Water Demand (gal/day)	Water Demand (MGD)	Max Day Factor (coastal/ downtown)	Peak Hour Factor (coastal/ downtown)	Max Day Demand (MGD)	Peak Hour Demand (MGD)
Centre City Building (N of Civic Center plaza)	339	6.9	2,339.1	0.0023	2.5	6	0.006	0.014
Civic Center Associates Building (N of Civic Center plaza)	118	6.9	814.2	0.0008	2.5	6	0.002	0.005
Civic Center Plaza (NE Block)	885	6.9	6,106.5	0.0061	2.5	6	0.015	0.037
Restaurant (NE Block)	28	6.9	193.2	0.0002	2.5	6	0.000	0.001
Parkade (NW Block)	10	6.9	69	0.0001	2.5	6	0.000	0.000
Civic Theatre (SE Block)	200	6.9	1,380	0.0014	2.5	6	0.003	0.008

Community Concourse (SW Block)	60	6.9	414	0.0004	2.5	6	0.001	0.002
City Administrative Building (SW and SE Block)	600	6.9	4,140	0.0041	2.5	6	0.010	0.025
Totals	2,240		15,456	0.0155			0.039	0.093

Proposed Project

The Civic Center Complex Project proposes to provide a new City Hall facility for the City of San Diego. Figure 2 illustrates the proposed project's site plan. The new City Hall building is proposed to consolidate nearly all current downtown City employees into one new facility. The 19-story (approximately 300 feet tall) building would consist of an office tower and ground floor retail space. Adjacent to the tower is an approximate one-acre public plaza comprised of hardscape and landscape elements.

A maximum capacity of 2,420 City employees and elected officials and 400 members of the public are estimated to occupy the space. The project is consistent with the San Diego Community Plan and a discretionary approval is required for a Centre City Planned Development Permit. Figure 3 shows the SANDAG 2030 forecast for the project area. Based upon SANDAG's most recent population estimates, 4,147 city employees are forecasted for the project area.

For the purposes of employee estimation for all facilities existing or proposed, the number of employees assigned to each building is based on actual reported employee numbers or the total square footage of the building divided by 300 square feet per employee. This accounts for all of the employees within the project area. All non-employees that may be present intermittently in the project area are not included, but expected to fall within the maximum daily and peak hour estimates based on the City's peaking factors (CSDWD, 1999).

The proposed land use, employees and water use is included in Table 4 and calculates the average annual demand of the proposed project. It is important to note that these totals include reductions for the demolition of the existing facilities as the new facilities come on line. Water demand less existing demand for 4,050 employees will be 0.0279 mgd. Table 5 calculates the water demand for the proposed landscaping. This calculation relies on land use type and square footage of area to be landscaped. Table 4 and 5 are combined to determine total water demand for the 4,050 employees of the proposed project. This total is greater than the water demand of the existing facilities by approximately 12,500 gallons per day. This increase is expected given the overall increase of employees for the proposed project. Peaking factors are also calculated by the same methods used in Table 3.

Table 4: Proposed Land Use, Employees, and Water Demand

Table 4. Flopo	Seu La	ilu Ose, Lii	ipioyees,	and wate	Demand			
Land Use	Total No. Employees	Water Demand (gal/ employee	Water Demand (gal/day)	Water Demand (MGD)	Max Day Factor (coastal/ downtown)	Peak Hour Factor (coastal/ downtown)	Max Day Demand (MGD)	Peak Hour Demand (MGD)
Centre City Building (N of Civic Center plaza)	339	6.9	2,339.1	0.0023	2.5	6	0.006	0.014
Civic Center Associates Building (N of Civic Center plaza)	118	6.9	814.2	0.0008	2.5	6	0.002	0.005
Civic Center Plaza (NE Block)	885	6.9	6,106.5	0.0061	2.5	6	0.015	0.037
Restaurant (NE Block)	28	6.9	193.2	0.0002	2.5	6	0.000	0.001
Parkade (NW Block)	10	6.9	69	0.0001	2.5	6	0.000	0.000
Civic Theatre (SE Block)	200	6.9	1,380	0.0014	2.5	6	0.003	0.008
New City Hall Office Tower	2,420	6.9	16,698	0.0167	2.5	6	0.042	0.100
New City Hall Office Tower - RETAIL SPACE	50	6.9	345	0.0003	2.5	6	0.001	0.002
Totals	4,050		27,945.0	0.0279			0.070	0.168

Table 5: Proposed Landscaping

Land Use	Total No. Employees	Water Demand (gal/ employee	Water Demand (gal/day)	Water Demand (MGD)	Max Day Factor (coastal/ downtown)	Peak Hour Factor (coastal/ downtown)	Max Day Demand (MGD)	Peak Hour Demand (MGD)
Landscaped Park	4,000	0.09	4,000	0.004	2.5	6	0.01	0.024
Totals			4,000	0.004			0.01	0.024

To understand the additional savings in water demand, Table 6 calculates water demand using LEED reductions. LEED for New Construction addresses new construction and major renovation of commercial and institutional projects. Performance is evaluated in five environmental categories, one of which is Water Efficiency. LEED is a point-based system administered by the U.S. Green Building Council, with points awarded for meeting the specific requirements of credits in each of the categories.

Of the 69 possible points in LEED, only five are directly associated with water efficiency. These five points are apportioned among three LEED Water Efficiency credits:

- Credit 1 Water-efficient Landscaping, two points
- Credit 2 Innovative Wastewater Technologies, one point
- Credit 3 Water Use Reduction, two points

Some water efficiency technologies and strategies can easily be incorporated at any point in the design process, or even late in the construction process, while others require early planning and integration of multiple disciplines. Understanding the requirements for each Water Efficiency Credit, as well as the design strategies for meeting those requirements and the planning process necessary to successfully develop and incorporate those strategies, is critical to optimizing water efficiency on LEED projects.

The LEED Reduction Factors applied to Table 6 included 50% for landscaping such as drip irrigation, 40% for waterless urinals, dual flush toilets and low flow facets, and 25% for gray water use on landscaping (Starr, 2007). However, feasibility of the project implementing the use of gray water is unknown at this time.

Table 6 illustrates that the proposed project water demand would be reduced after implementation of LEED conservation measures. The proposed project including LEED water saving measures would have a net water demand of 0.019 mgd, a reduction of 0.013 mgd from the proposed project without LEED considerations. There may also be opportunity for additional savings through the use of cooling tower water and agreements with NRG who provide cooling tower water services. If cooling water can be provided in a more efficient manner than is currently in use at the existing facilities, greater water demand savings can occur with the proposed project. There may also be opportunity to find efficiencies in the treatment and discharge of wastewater effluent from the project.

Table 6: Proposed Facilities w/LEED Reductions Applied

	LEED		Max Day	
Land Use	Reduction	Water Demand	Demand	Peak Hour Demand
		(MGD)	(MGD)	(MGD)
Proposed Office/Retail Space	0.600	0.017	0.042	0.101
Proposed Landscaping	0.500	0.002	0.005	0.012
Totals		0.019	0.047	0.113

Table 7 makes a direct comparison to the existing facility water demand to the proposed project water demand. Table 8 includes this comparison with LEED reductions applied to both the structures and landscaping.

Table 7: Comparison of Existing and Proposed Project Features

		Max Day	Peak Hour
Land Use	Water Demand	Demand	Demand
	(MGD)	(MGD)	(MGD)
Existing Facilities - Totals	0.015	0.039	0.093
Proposed Facilities - Totals	0.032	0.080	0.192
Increase in Proposed Water Demand	0.016	0.041	0.099

Table 8: Comparison of Existing and Proposed Project Features w/LEED reductions

		Max Day	Peak Hour
Land Use	Water Demand	Demand	Demand
	(MGD)	(MGD)	(MGD)
Existing Facilities - Totals	0.015	0.039	0.093
Proposed Facilities - Totals	0.019	0.047	0.113
Increase in Proposed Water Demand	0.004	0.008	0.020

The proposed project will increase the water demand at the site over the existing demand. This is due to the fact that the proposed project is expected to increase the total number of employees by approximately 1,921. This would bring the total to 4,050 employees, which is accommodated by the SANDAG's Regional Growth Forecast of 4,147 (see Figure 3).

References

(CSDWD, 1999). City of San Diego Water Department, Capital Improvements Program Guidelines and Standards, Book 2, Figure 2.1 – Peak Hour Demand Factor, Figure 2.2 – Max Day Demand Factor. July 1999.

(Starr, 2007). J. Starr and J. Nicolow. How Water Works for LEED. http://www.facilitiesnet.com/green/article/How-Water-Works-for-LEED--7545, Accessed: April 3, 2010





Figure 1 Location Map



N NO SCALE

Figure 2 Site Plan

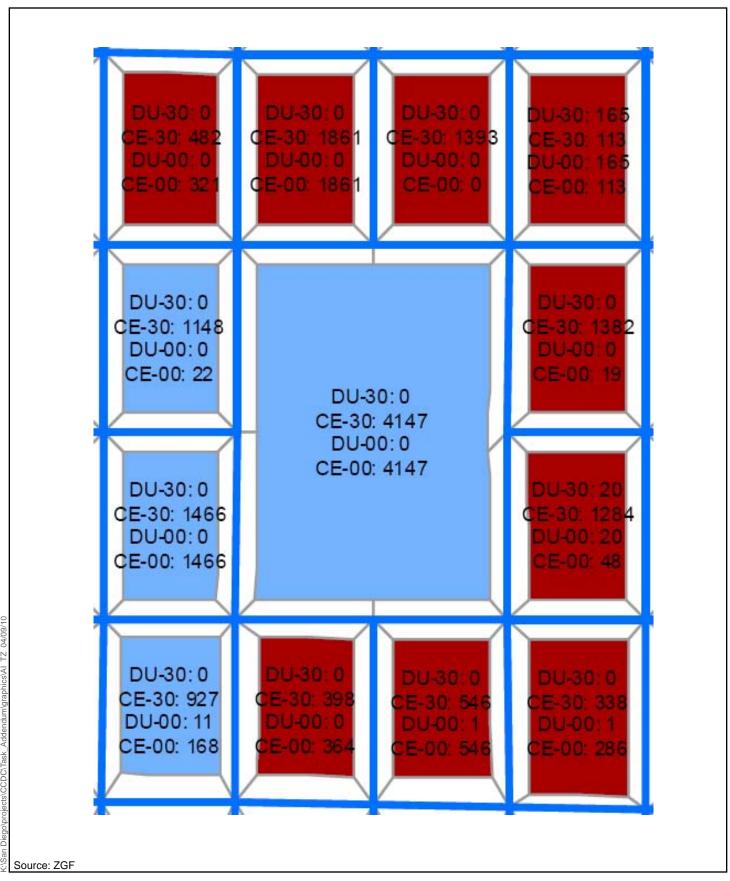




Figure 3 SANDAG 2030 Forecast



MEMORANDUM

Date: April 23, 2010

To: Brad Richter, CCDC

Bob Starks, ICF

From: Mark Peterson, Fehr & Peers

Subject: Civic Center Traffic Assessment

SD10-0007

The purpose of this memo is twofold:

- 1. Document the net increase in daily traffic (ADT) associated with the proposed Civic Center project; and
- 2. Review traffic operations at the proposed project driveway to be located on First Avenue, just north of C Street.

Net Project Trip Generation

The table below provides a summary comparison of land use types and the resulting daily trip generation (ADT) for both the existing and proposed civic center complexes.

Existing and Proposed Civic Center Trip Generation

Land Use	Quantity	Trip Generation Rate	Daily Trips
Existing			
Governmental Office	347,000 SF	10 / 1,000 SF	3,470
		Subtotal	3,470
Proposed			
Governmental Office	551,794 SF	10 / 1,000 SF	5,518
Retail	16,087 SF	18 / 1,000 SF	290
	5,808		
	2,338		

Source: Centre City Cumulative Trip Generation Rates, May 2003

Brad Richter and Bob Starks

Date: 4/23/2010 Page 2 of 2



As shown in the table, the existing Civic Center complex generates a total of 3,470 daily trips (ADT). The proposed project, including additional governmental office and retail square footage, will generate a total of 5,808 daily trips (ADT), representing a net increase of 2,338 daily trips (ADT) over existing conditions.

The net increase in trips associated with the proposed project is less than the CCDC trip generation threshold of 2,400 daily trips, and therefore the proposed Civic Center project does not trigger the need for conduct of a more detailed traffic impact study.

Project Driveway Operations

The proposed Civic Center project includes a new driveway along First Avenue, just north of C Street, providing access to a two-level 461 space subterranean parking facility. Separate loading dock access is also provided along First Avenue approximately mid-block between C Street and B Street.

Our review of the proposed site plan and the driveway/loading dock configurations noted the following:

- 1. Effectively, access to the proposed driveway will be right-turn in and right-turn out due to First Avenue being a one-way northbound roadway. As such this will simplify the movements to and from the driveway and minimize conflicts.
- 2. The signalized intersection of First Avenue/C Street located just south of the driveway location should provide adequate gap opportunities for the exiting volumes, minimizing the on-site queuing of vehicles. While the same signal will also meter the flow of inbound traffic from the south, maintaining adequate driveway throat distance prior to any ticketing dispensing machine or gate will be important to minimize the potential for queuing and spillback onto First Avenue.
- 3. The provision of separate access points eliminates the potential for conflicts between truck movements accessing the loading docks and traffic movements entering and exiting the parking structure.
- Access to the loading dock will require back-in truck maneuvers, creating the
 potential for blockage of traffic on First Avenue. Use of the loading docks should
 be minimized or restricted during peak traffic periods.

In summary, we do not see any significant issues associated with the parking driveway and loading dock operations. Please contact us with any questions or need for clarification on the above.