

Report to the Hearing Officer

DATE ISSUED:

November 8, 2017

REPORT NO. HO-17-080

HEARING DATE:

November 15, 2017

SUBJECT:

BLUM TENTATIVE MAP - Process Three Decision

PROJECT NUMBER:

430967

OWNER/APPLICANT:

Don Ayles

SUMMARY

<u>Issue</u> Should the Hearing Officer approve a Tentative Map for the subdivision of a 0.35-acre site into two parcels, in which the site has an existing single family residence and detached garage?

Staff Recommendation:

1. Approve Tentative Map No. 1507672.

Community Planning Group Recommendation: On February 10, 2016, the College Area Community Planning Board voted 14-2-1 to recommend denial of the proposed project without conditions. The Project Review Committee voted unanimously to recommend denial due to the egregious history of code violations at the current address while owed by the applicant, such as illegally paving the entire front yard for parking, using the property for storage of construction equipment and numerous parking and noise violations. Therefore the proposal would result in conditions contrary to the general health, safety and welfare of the neighborhood.

<u>Environmental Review</u>: The project was determined to be exempt pursuant to California Environmental Quality Act (CEQA) Guidelines Section 15315 (Minor Land Divisions). This project is not pending an appeal of the environmental determination. The environmental exemption determination for this project was made on November 3, 2017, and the opportunity to appeal that determination ended November 20, 2017.

BACKGROUND

The 0.35 acre site is located at 5115 63rd Street in the RS-1-7 Zone and the Parking Impact Overlay Area (Campus), within the College Community Plan Area.

The proposed project is located in an area identified as low density (5-10 Dwelling Units per acre) residential in the College Community Plan and is consistent with that land use.

The property located at 5115 63rd Street, is not an individually historical designated resource and is not located within a designated historical district. However, San Diego Municipal Code Section 143.0212 requires City staff to review all projects impacting a parcel that contains a structure 45 years old or older to determine whether a potentially significant historical resource exists on site prior to issuance of a permit. Staff reviewed the project site and determined the property does not meet local designation criteria as an individually significant resource under any adopted Historical Resources Board Criteria. Therefore, no historical research report was required.

DISCUSSION

The applicant is requesting the approval of a Tentative Map, per San Diego Municipal Code (SDMC) Section <u>125.0410</u> to allow for the subdivisions of one lot into two lots. The project requires a Process Three, Hearing Officer decision.

No plans are currently submitted for construction of any addition dwelling units. In the future, if a new single family dwelling unit were to be constructed the applicants would be required to comply with Land Development Code Regulations and Building Permit requirements. The project is surrounded by single-family residential developments and the project site has a community plan designation of single-family residential development. The site is not within or adjacent to Multiple Habitat Planning Area (MHPA) lands and does not contain any other type of Environmentally Sensitive Lands (ESL) as defined in the SDMC section 113.0103.

The neighborhood has already had the overhead utility lines undergrounded, with exception of the high voltage power lines. San Diego Municipal Code (SDMC) Section 144.0240 allows the subdivider to apply for a waiver from the requirement to underground existing overhead utilities within the boundary of the subdivision or within the abutting public rights of way. City staff has determined that the requested waiver of the requirements to underground privately owned utility systems and services facilities qualifies under the guidelines of SDMC Section 144.0242(c) (1) (B) as follows: The conversion involves a short span of overhead facility (less than a full block in length) and would not represent a logical extension to an underground facility. Notwithstanding the requested waiver, the project is required to underground any new service run to any new or proposed structures within the subdivision per Condition No. 6 of the Tentative Map Waiver. The City's Undergrounding Master Plan designated the site within Block 7J1 no estimated date for undergrounding for this area has been determined.

Conclusion

Staff has determined that the project complies with applicable sections of the San Diego Municipal Code, including the RS-1-7 Zone development regulations and all City and State subdivision requirements, and that the required findings can be made. Staff recommends approval of the project as proposed.

ALTERNATIVES

- 1. Approve Tentative Map No. 1507672, with modifications.
- 2. Deny Tentative Map No. 1507672, if the findings required to approve the project cannot be affirmed.

Respectfully submitted,

Derrick Johnson (D.J.) Development Project Manager


Attachments:

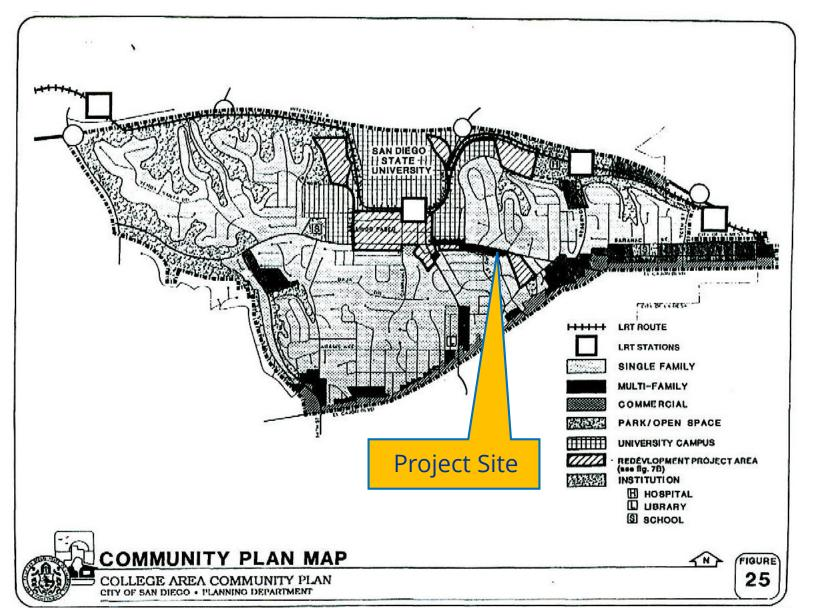
- 1. Project Location Map
- 2. Community Plan Land Use Map
- 3. Aerial Photograph
- 4. Project Data Sheet
- 5. Draft Map Resolution
- 6. Draft Map Conditions
- 7. Environmental NORA
- 8. Community Planning Group Recommendation
- 9. Ownership Disclosure Statement
- 10. Map Exhibit Tentative Map



Project Location Map

Blum Tentative Map / 5115 63rd Street PROJECT NO. 430967

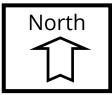






Land Use Map

Blum Tentative Map / 5115 63rd Street PROJECT NO. 430967

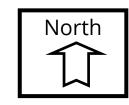






Aerial Photo

Blum Tentative Map / 5115 63rd Street PROJECT NO. 430967



ATTACHMENT 4

PROJECT DATA SHEET				
PROJECT NAME:	Blum Residence			
PROJECT DESCRIPTION:	Tentative Map for the subdivision of one lot into two lots, the 0.35-acre site is located at 5115 63rd Street in RS-1-7 Zone.			
COMMUNITY PLAN AREA:	College Area			
DISCRETIONARY ACTIONS:	Tentative Map – Process 3			
COMMUNITY PLAN LAND USE DESIGNATION:	Single-Family Residential.			

ZONING INFORMATION:

ZONE: RS-1-7: (Single-Family)

HEIGHT LIMIT: 30-Foot maximum height limit

LOT SIZE: 5,000 square-foot minimum lot size

FLOOR AREA RATIO: 0.49 maximum

FRONT SETBACK: 15 feet

SIDE SETBACK: 5 ft minimum

STREETSIDE SETBACK: N/A
REAR SETBACK: 13 feet

PARKING: 2 spaces required

ADJACENT PROPERTIES:	LAND USE DESIGNATION & ZONE	EXISTING LAND USE		
NORTH:	Single-Family Residential; RS-1-7	Single-Family Residential		
SOUTH:	Single-Family Residential; RS-1-7	Single -Family Residential		
EAST:	Single-Family Residential; RS-1-7	Single -Family Residential		
WEST:	Single-Family Residential; RS-1-7	Single -Family Residential		
DEVIATIONS OR VARIANCES REQUESTED:	None			
COMMUNITY PLANNING GROUP RECOMMENDATION:	On February 10, 2016, the College Area Community Planning Board voted 14-2-1 to recommend denial of the proposed project without conditions. The Project Review Committee voted unanimously to recommend denial due to the egregious history of code violations at the current address while owed by the applicant, such as illegally paving the entire front yard for parking, using the property for storage of construction equipment and numerous parking and noise violations. Therefore the proposal would result in conditions contrary to the general health, safety and welfare of the neighborhood.			

HEARING OFFICER RESOLUTION NUMBER R-_____

TENTATIVE MAP NO. 1507672, - PROJECT NO. 430967

WHEREAS, Don Ayle, Subdivider, and ERB & Associates, LLC, Land Surevyors, submitted an application to the City of San Diego for a Tentative Map No. 1507672 for the subdivision of a 0.35-acre site into two lots, Blum Tentative Map, and to waive the requirement to underground existing offsite overhead utilities. The project site is located 5115 63rd Street in the RS-1-7 Zone and the Parking Impact Overlay Area (Campus), within the College Community Plan Area. The property is legally described as a portion of Lot 12 of La Mesa Colony, San Diego County, Map No. 346, Rec. March 8, 1887; and

WHEREAS, the Map proposes the Subdivision of a 0.35-acre-site into two lots; and

WHEREAS, on November 3, 2017, the City of San Diego, as Lead Agency, through the Development Services Department, made and issued an Environmental Determination that the project is exempt from the California Environmental Quality Act [CEQA] (Public Resources Code section 21000 et. seq.) under CEQA Guideline Section 15315 (Minor Land Divisions), and there was no appeal of the Environmental Determination filed within the time period provided by San Diego Municipal Code Section 112.0520; and

WHEREAS, the project complies with the requirements of a preliminary soils and/or geological reconnaissance report pursuant to Subdivision Map Act sections 66490 and 66491(b)-(f) and San Diego Municipal Code section 144.0220; and

WHEREAS, the request to waive the underground of existing overhead utilities has been determined to be appropriate pursuant to the San Diego Municipal Code Section 144.0242(c)(1)(b)

based on a short span of overhead facility (less than a full block in length), and that the span does not represent a logical extension to an underground facility and;

WHEREAS, on November 15, 2017, the Hearing Officer of the City of San Diego considered Tentative Map No. 1507672, including the waiver of the requirement to underground existing offsite overhead utilities, and pursuant to San Diego Municipal Code section125.0440, and Subdivision Map Act section 66428, received for its consideration written and oral presentations, evidence having been submitted, and testimony having been heard from all interested parties at the public hearing, and the Hearing Officer having fully considered the matter and being fully advised concerning the same; NOW THEREFORE,

BE IT RESOLVED by the Hearing Officer of the City of San Diego, that it adopts the following findings with respect to Tentative Map No. 1507672:

1. The proposed subdivision and its design or improvement are consistent with the policies, goals, and objectives of the applicable land use plan.

The applicant is requesting the approval of a Tentative Map, to allow for the subdivisions of one lot into two lots. The 0.35 acre site is located at 5115 63rd Street in the RS-1-7 Zone and the Parking Impact Overlay Area (Campus), within the College Community Plan Area. The proposed project is located in an area identified as low density (5-10 Dwelling Units per acre) residential in the College Community Plan and is consistent with that land use. The project is surrounded by single-family residential developments and the project site has a community plan designation for single-family residential development.

The project site is designated Multiple Use in the General Plan and is consistent with existing General Plan designations by providing single family residential housing within a low-density range within an urbanized core of the City. As proposed, the subdivision would be consistent with the College Area Community Plan and overall policies for development related to the Land Use and Urban Design, and Density elements contained in the General Plan.

2. The proposed subdivision complies with the applicable zoning and development regulations of the Land Development Code, including any allowable deviations pursuant to the land development code.

The applicant is requesting the approval of a Tentative Map, to allow for the subdivision of one lot into two lots. The 0.35 acre site is located at 5115 63rd Street in the RS-1-7 Zone and the Parking Impact Overlay Area (Campus), within the College Community Plan Area. The project was reviewed

(R-[Reso Code])

by staff and determined to be in conformance with the RS 1-7 Zone development regulations. The site is consistent with the required minimum lots size of 5,000 square –feet. The project is in compliance with the Municipal Code and the Subdivision Map Act and includes conditions and exhibits to ensure the provision of adequate parking and public improvements. Therefore, the proposed subdivision complies with the applicable zoning and development regulations of the Land Development Code and the State Map Act.

3. The site is physically suitable for the type and density of development.

The applicant is requesting the approval of a Tentative Map, to allow for the subdivisions of one lot into two lots. The 0.35 acre site is located at 5115 63rd Street in the RS-1-7 Zone and the Parking Impact Overlay Area (Campus), within the College Community Plan Area. The proposed project is located in an area identified as low density (5-10 Dwelling Units per acre) residential in the College Community Plan and is consistent with that land use. The project is surrounded by single-family residential developments and the project site has a community plan designation for single-family residential development. The project has been conditioned to construct public improvements, as shown on Exhibit A, including removal of an existing driveway and replacing it with a 12' driveway per City Standard and the construction of a new sidewalk along frontage on 63th Street per City standards. Therefore, the site is physically suitable for the type and density of development.

4. The design of the subdivision or the proposed improvements are not likely to cause substantial environmental damage or substantially and avoidably injure fish or wildlife or their habitat.

The developed project site is located in an urban in-fill area and does not contain nor is it adjacent to any sensitive resources, Multiple Habitat Planning Area lands, Environmentally Sensitive Lands or existing fish or wildlife habitats.

Therefore, the design of the subdivision or the proposed improvements is not likely to cause substantial environmental damage or substantially and avoidably injure fish or wildlife or their habitat. SDMC § 125.0440(d).

5. The design of the subdivision or the type of improvement will not be detrimental to the public health, safety, and welfare.

The applicant is requesting the approval of a Tentative Map, to allow for the subdivisions of one lot into two lots. The 0.35 acre site is located at 5115 63rd Street in the RS-1-7 Zone and the Parking Impact Overlay Area (Campus), within the College Community Plan Area. The development conforms to the development regulations of Municipal Code and Subdivision Map Act.

All Uniform Building, Fire, Plumbing, Electrical, Mechanical Code and other regulations governing construction, continued operation and health/life/safety requirements apply to this project. The project is in compliance with the Municipal Code and the Subdivision Map Act and includes conditions and exhibits to ensure the provision of adequate parking, public improvements and compliance with the Land Development Code. The subdivision is categorically exempt from review under the California Environmental Quality Act. The Subdivider shall construct the required Public Improvements including new curbs, gutters, sidewalks and a driveway. As such, the design of the

subdivision or the type of improvement will not be detrimental to the public health, safety, and welfare.

6. The design of the subdivision or the type of improvements will not conflict with easements acquired by the public at large for access through or use of property within the proposed subdivision.

There are no existing easements acquired by the public at large for acess through or use of property located within the project boundaries, as shown on Tentative Map No.1507672. As such, no conflict would occur with the recording of the subdivision, and there would be no conflicts with any easements acquired by the public at large for access through or use of the property within the proposed subdivision.

7. The design of the proposed subdivision provides, to the extent feasible, for future passive or natural heating and cooling opportunities.

The applicant is requesting the approval of a Tentative Map, to allow for the subdivisions of one lot into two lots. The 0.35 acre site is located at 5115 63rd Street in the RS-1-7 Zone and the Parking Impact Overlay Area (Campus), within the College Community Plan Area. The proposed subdivision will not impede or inhibit any future passive or natural heating and cooling opportunities. Any future units can be designed to be exposed on two sides (north and south) to ensure passive cooling through cross-ventilation of the interior spaces. With the independent design of the proposed subdivision each unit will have the opportunity through building material, site orientation, architectural treatments, placement and selection of plant materials to prove to the extent feasible or future passive or natural heating and cooling opportunities. Therefore, the design of the proposed subdivision provides, to the extent feasible, for future passive or natural heating and cooling opportunities.

8. The decision maker has considered the effects of the proposed subdivision on the housing needs of the region and that those needs are balanced against the needs for public services and the available fiscal and environmental resources.

The project site is surrounded by existing development, consisting primarily of both multi-family residential complexes and single-family residences. The College Area Community Plan encourages a wide variety of housing types for all age, income and social groups.

The project would provide an additional lot for future development. All applicable Developer Impact Fees (DIF), school fees, water/sewer connection fees and other impact fees, will be paid at building permit issuance in accordance with the City's Public Facilities Financing Plan and Impact Fee Schedule. The project site is served by existing public infrastructure, including, water, sewer, electrical and gas lines.

The decision maker has reviewed the administrative record including the project plans, environmental documentation and heard public testimony to determine the effects of the proposed subdivision on the housing needs of the region and; that those needs are balanced against the needs for public services and the available fiscal and environmental resources and found that the subdivision is consistent with the housing needs anticipated for the College Area Community Plan

(R-[Reso Code])

area. Therefore, the housing needs of the region and that those needs are balanced against the needs for public services and the available fiscal and environmental resources.

The above findings are supported by the minutes, maps, and exhibits, all of which are herein incorporated by reference.

BE IT FURTHER RESOLVED, that based on the Findings hereinbefore adopted by the Hearing Officer, Tentative Map No. 1507672, including the waiver of the requirement to underground existing offsite overhead utilities, hereby granted to Don Ayles subject to the attached conditions which are made a part of this resolution by this reference.

Ву

Derrick Johnson (D.J.)

Development Project Manager Development Services Department

ATTACHMENT: Tentative Map Conditions

Internal Order No. 24006005

HEARING OFFICER TENTATIVE MAP NO. 1507672, BLUM TENTATIVE MAP - PROJECT NO. 430967

	ADOPTED BY	RESOLUTION NO. R-	ON November 15	, 2017
--	------------	-------------------	----------------	--------

GENERAL

- 1. This Tentative Map will expire November 30, 2020.
- 2. Compliance with all of the following conditions shall be completed and/or assured, to the satisfaction of the City Engineer, prior to the recordation of the Parcel Map, unless otherwise noted.
- 3. Prior to the expiration of the Tentative Map, a Parcel Map to subdivide lots shall be recorded in the office of the County Recorder.
- 4. Prior to the recordation of the Parcel Map, taxes must be paid on this property pursuant to Subdivision Map Act section 66492. To satisfy this condition, a tax certificate stating that there are no unpaid lien conditions against the subdivision must be recorded in the Office of the San Diego County Recorder.
- 5. All subdivision maps in the City of San Diego are required to be tied to the California Coordinate System of 1983 (CCS83), Zone 6 pursuant to section 8801 through 8819 of the California Public Resources Code.
- 6. The Subdivider shall defend, indemnify, and hold the City (including its agents, officers, and employees [together, "Indemnified Parties"]) harmless from any claim, action, or proceeding, against the City and/or any Indemnified Parties to attack, set aside, void, or annul City's approval of this project, which action is brought within the time period provided for in Government Code section 66499.37. City shall promptly notify Subdivider of any claim, action, or proceeding and shall cooperate fully in the defense. If City fails to promptly notify Subdivider of any claim, action, or proceeding, or if City fails to cooperate fully in the defense, Subdivider shall not thereafter be responsible to defend, indemnify, or hold City and/or any Indemnified Parties harmless. City may participate in the defense of any claim, action, or proceeding if City both bears its own attorney's fees and costs, City defends the action in good faith, and Subdivider is not required to pay or perform any settlement unless such settlement is approved by the Subdivider.

ENGINEERING

- 7. The subdivider shall remove existing driveway and replace it with 12' driveway per City Standard.
- 8. The subdivider shall construct new sidewalk along frontage on 63th Street per City standard.
- 9. The Subdivider shall underground any new service run to any new or proposed structures within the subdivision.

- 10. The Subdivider shall ensure that all existing onsite utilities serving the subdivision shall be undergrounded with the appropriate permits. The Subdivider shall provide written confirmation from applicable utilities that the conversion has taken place, or provide other means to assure the undergrounding, satisfactory to the City Engineer.
- 11. Conformance with the "General Conditions for Tentative Subdivision Maps," filed in the Office of the City Clerk under Document No. 767688 on May 7, 1980, is required. Only those exceptions to the General Conditions which are shown on the Tentative Map and covered in these special conditions will be authorized. All public improvements and incidental facilities shall be designed in accordance with criteria established in the Street Design Manual, filed with the City Clerk as Document No. RR-297376.

MAPPING

- 12. "Basis of Bearings" means the source of uniform orientation of all measured bearings shown on the map. Unless otherwise approved, this source shall be the California Coordinate System, Zone 6, North American Datum of 1983 [NAD 83].
- 13. "California Coordinate System" means the coordinate system as defined in Section 8801 through 8819 of the California Public Resources Code. The specified zone for San Diego County is "Zone 6," and the official datum is the "North American Datum of 1983."

14. The shall:

- a. Use the California Coordinate System for its "Basis of Bearing" and express all measured and calculated bearing values in terms of said system. The angle of grid divergence from a true median (theta or mapping angle) and the north point of said map shall appear on each sheet thereof. Establishment of said Basis of Bearings may be by use of existing Horizontal Control stations or astronomic observations.
- b. Show two measured ties from the boundary of the map to existing Horizontal Control stations having California Coordinate values of First Order accuracy. These tie lines to the existing control shall be shown in relation to the California Coordinate System (i.e., grid bearings and grid distances). All other distances shown on the map are to be shown as ground distances. A combined factor for conversion of grid-to-ground distances shall be shown on the map.

PUD WATER & SEWER

- 15. Prior to issuance of any building permits, the Subdivider shall obtain Encroachment and Maintenance Removal Agreement (EMRA) for proposed improvements of any kind, including utilities, medians, landscaping, enriched paving, curb, gutter and sidewalk, and electrical conduits to be installed within the public right-of-way.
- 16. Prior to issuance of any building permits, the Subdivider shall obtain Encroachment Maintenance and Removal Agreement (EMRA) for the existing private sewer lateral located in the proposed driveway.

- 17. Prior to the issuance of any building permits, the Subdivider shall apply for a plumbing permit for the installation of appropriate private back flow prevention device(s), on each water service (domestic, fire and irrigation), in a manner satisfactory to the Public Utilities Director and the City Engineer. BFPDs shall be located above ground on private property, in line with the service and immediately adjacent to the right-of-way.
 - The Public Utilities Department will not permit the required BFPDs to be located below grade or within the structure.
- 18. Prior to the issuance of any building permits, the Subdivider shall assure, by permit and bond, the design and construction of all public water and sewer facilities are to be in accordance with established criteria in the most current City of San Diego Water and Sewer Design Guides.

INFORMATION:

- The approval of this Tentative Map by the Hearing Officer of the City of San Diego does not authorize the subdivider to violate any Federal, State, or City laws, ordinances, regulations, or policies including but not limited to, the Federal Endangered Species Act of 1973 and any amendments thereto (16 USC § 1531 et seq.).
- If the Subdivider makes any request for new water and sewer facilities (including services, fire hydrants, and laterals), the Subdivider shall design and construct such facilities in accordance with established criteria in the most current editions of the City of San Diego water and sewer design guides and City regulations, standards and practices pertaining thereto. Off-site improvements may be required to provide adequate and acceptable levels of service and will be determined at final engineering.
- Subsequent applications related to this Tentative Map will be subject to fees and charges based on the rate and calculation method in effect at the time of payment.
- Any party on whom fees, dedications, reservations, or other exactions have been imposed as conditions of approval of the Tentative Map, may protest the imposition within ninety days of the approval of this Tentative Map by filing a written protest with the San Diego City Clerk pursuant to Government Code sections 66020 and/or 66021.
- Where in the course of development of private property, public facilities are damaged or removed, the Subdivider shall at no cost to the City, obtain the required permits for work in the public right-of-way, and repair or replace the public facility to the satisfaction of the City Engineer (San Diego Municipal Code § 142.0607.

Internal Order No. 24006005



Date of Notice: November 3, 2017

NOTICE OF RIGHT TO APPEAL ENVIRONMENTAL DETERMINATION

DEVELOPMENT SERVICES DEPARTMENT

SAP No. 24006005

PROJECT NAME/NUMBER: Blum Tentative Map/430967

COMMUNITY PLAN AREA: College Area

COUNCIL DISTRICT: 9

LOCATION: 5115 63rd Street, San Diego, California 92115

PROJECT DESCRIPTION: TENTATIVE MAP (TM) for the subdivision of one lot into two parcels on a 0.35 acre site with an existing single dwelling unit. The 0.35-acre site is located within the RS-1-7 zone of the College Area Community Plan.

ENTITY CONSIDERING PROJECT APPROVAL: City of San Diego Hearing Officer

ENVIRONMENTAL DETERMINATION: Categorically exempt from CEQA pursuant to CEQA State Guidelines, Section 15315 (Minor Land Divisions)

ENTITY MAKING ENVIRONMENTAL DETERMINATION: City of San Diego

STATEMENT SUPPORTING REASON FOR ENVIRONMENTAL DETERMINATION: The City of San Diego conducted an environmental review that determined the project would not have the potential for causing a significant effect on the environment. The project meets the criteria set forth in CEQA Section 15315 which consists of the division of property in urbanized areas zoned for residential into four or fewer parcels when the division is in conformance with the General Plan and zoning, no variances or exceptions are required, all services and access to the proposed parcels to local standards are available, the parcel was not involved in a division of a larger parcel within the previous 2 years, and the parcel does not have an average slope greater than 20 percent. In addition, the exceptions listed in CEQA Section 15300.2 would not apply.

DEVELOPMENT PROJECT MANAGER:

Derrick Johnson

MAILING ADDRESS:

1222 First Avenue, MS 501, San Diego, CA 92101-4153

PHONE NUMBER:

(619) 446-5477

On November 3, 2017, the City of San Diego made the above-referenced environmental determination pursuant to the California Environmental Quality Act (CEQA). This determination is appealable to the City Council. If you have any questions about this determination, contact the City Development Project Manager listed above.

Applications to appeal CEQA determination made by staff (including the City Manager) to the City Council must be filed in the office of the City Clerk within 10 business days from the date of the posting of this Notice (November 20, 2017). The appeal application can be obtained from the City Clerk, 202 'C' Street, Second Floor, San Diego, CA 92101.

This information will be made available in alternative formats upon request.

College Area Community Council (CACC)

College Area Community Planning Board (CACPB)

Mailing Address: P.O. Box 15723

San Diego, CA 92175-5723

Website: www.collegearea.org
E-mail: info@collegearea.org

FEBRUARY 10, 2016 DRAFT

From the Regular Meeting held on: Wednesday, February 10, 2016, 7:00PM
Held in: Community Room, College Rolando Library
6600 Montezuma Rd., San Diego, CA 92115

Р	Rhea Kuh				A(1)	Saul Amerling	P	Jim Jennings
	Rhea Kuh		1					
	raica ixui	ılman	Vice-Presi	dent	Р	Andy Beauparlant	P	Joe Jones
A(2)	Jerry Poll	ock	Secretary		P(1)	Gary Campbell	P	Jeffrey MacMaster
P								
	Terry Shi	rley	Treasurer		L(2)	Ann Cottrell	P(1)	Troy Murphree
P								
	Nicole Bo	orunda	SDSU Ap	pointee	P(2)	Jim Schneider	L	BJ Nystrom
P(1)	Tyler Agı	uilar	SDSU AS Appointee		P(1)	Keith Henderson	P(2)	Maurice Rios
P	Susan Hopps Tatum				Р	Jean Hoeger		

P = Present L=Late A=Absent; (1), (2), (3), (4)= 1st, 2nd, 3rd, 4th absence TOTALS 16 & 18 CP600-24, Art. IV, Sec. 1: "a vacancy exists upon the 3rd consecutive absence or the 4th absence in 12 months (April through March) M/S/C = Moved/Seconded/Carried

The College Area Community Council (CACC) and the College Area Community Planning Board (CACPB) are two separate entities with a common board and officers and joint meetings. The items highlighted below with asterisks are CACPB business items, subject to City Council Policy 600-24 governing community planning groups. Items are reported in agenda outline order, although some items may have been considered in a different sequence.

- I. President Jose Reynoso called the meeting to order at 7:00 PM, and reminded attendees to use the side door after the library closes at 8:00 PM. Pledge of Allegiance.
- II. Approval of Agenda: Jones moved, Schneider seconded

M/S/C: yeas-16 / nays- 0 / abstain- 0 Motion passes unanimously

III. Approval of Minutes of Wednesday, January 13, 2016 Campbell moved and Shirley seconded

M/S/C: yeas-15 / nays-0 / abstain-1 (Rios) Motion passes

IV. Public Comments on Non-Agenda Items (3 minutes per speaker - please complete speaker sheet)

- Board member Nicole Borunda spoke regarding community-centric Aztec Women's Basketball event in support of breast cancer.
- Resident Mike Gerber spoke regarding need for crosswalk on Montezuma at Rockford and non-emergency police delays.
- 3. Paula Roberts provided an update on Sewer Group, Job 743 in the College Area.
- 4. Board member Maurize Rios spoke regarding community clean-up in El Cerrito on the north side of El Cajon Blvd. on February 17th.

V. State and National Elected Officials' Liaison Reports. None present.

VI. Local Elected Officials and Law Enforcement Liaison Reports (3 minutes per speaker)

- 1. Chris Pearson from Councilwoman Emerald's office,
 - reminded residents to keep gutters clean before and during rains and to call numbers in their newsletter if there is a problem. In addition,
 - informed us that the City Council passed a city charter amendment to allocate future sales tax revenues and pension savings for infrastructure needs for the next 25 years.
- 2. SDPD Eastern Division officer Dave Gibson (C Squad) provided crime statistics for our area and stated that things were generally quiet. SDPD continues to give administrative citations and CAPP houses (2-3 last week). The next College Area Public Safety Meeting is scheduled for Tuesday, February 23rd at the College Avenue Baptist Church.
- 3. SDSUPD Lt. Randy Lawrence reported that the beginning of the semester seems quiet and that most of their work has been dealing with issues on campus.
- 4. AS head of Campus Community Commission, Daniel Matlock (CCC)
 - Good Neighbor Program is part of CCC
 - Neighborhood clean-up will be February 24th. 150-200 students participate.
 - The video on living in residential neighborhoods is coming along. Should have rough draft this week.
 - A community voice forum is being developed. Individuals can post a concern or a need for someone to help out with small jobs.

VII. Treasurer's Report - Treasurer Terry Shirley reported on membership and small expenditures which are generally in line with those from the previous year and that the organization remains in a strong financial position. Checking-\$5,520.62, Savings-\$2,791.45, CD-\$10,290.46, DpT-about \$650,000.00.

VIII. New Business

- * Candidates for board seats in the March election are Andy Beauparlant, Mike D'Ambrosia, Tom Hilanto, Jim Jennings, Rhea Kuhlman and Troy Murphree. (Information item).
- 2. Approval of letter of support for Boo Parade. (Action item)

Shirley moved and Rios seconded

M/S/C: yeas-17 / nays-0 / abstain-1 (Schneider—conflict of interest) Motion passes

3. * Review of proposal to build three-story, five unit apartment building with street-level parking at 5541 Lindo Paseo. (Action item)

The Project Review Committee voted unanimously to recommend approval, contingent on satisfactory resolution of all outstanding issues with the City and with the proviso that if there is any change in the appearance or floor area ration of the proposed building, it will be brought back to the CACPB for review. The committee found that the density was adequate for the site, despite being short 3 units, since each of five units has 4 bedrooms, making for a higher concentration of people.

Kuhlman moved and Jones seconded

M/S/C: yeas-18, nays-0, abstain-0. Motion passes unanimously.

4. *Review of proposal to subdivide one single-family lot into two parcels at 5115 63rd St. (Action item)

The Project Review Committee voted unanimously to recommend denial due to the egregious history of code violations at the current address while owned by the applicant, such as illegally the entire front yard for parking, using the property for storage of construction equipment and numerous parking and noise violations. Therefore the proposal would result in conditions contrary to the general health, safety and welfare of the neighborhood.

Don Ayles (BRB Associates, represented the owner, stating that this is an example of standard infill practice and both lots will meet all zoning and legal requirements and that both lots exceed minimum size.

Mike Schaeffer (a neighbor), Andy Beauparlant and Cathy Kenny spoke to the many code violations excessive noise, etc., at the owner's current property.

Motion by Kuhlman, second by Beauparlant

M/S/C: yeas-14, nays-1 (Schneider), abstain-2 (Aguilar-no opinion, Borunda-not qualified.) Recusals-1 (Henderson-potential economic interest). Motion passes.

- 5. Discussion of proposal to donate funds to the Campus Community Commission in support of community clean-ups and Hardy Elementary School for 5th grade graduation. (Action item)
 - Due to per/donation amount limits, a \$50 donation was made last month at which point it was agreed that a second \$50 donation would be considered this month.
 - Hardy Elementary School PTA is unable to provide the usual support for graduation activities due to fewer fund raising activities. The fifth grade class approached the CACC for this request.

Motion by Schneider to approve, second by Aguilar

M/S/C: yeas-17, nays-1, abstain-0 Motian passes.

- 6. Discussion of proposal to eliminate guidelines established by the CACC in 2007 for evaluating Dollar per Ticket Fund proposals and revert back to the original guidelines set in the MOU. (Action item)
 - The Alvarado Estates board has asked President Hirshman to extend the availability of DpT funds beyond the sunset clause date of July, 2017. No letter of agreement from SDSU has been received yet but it is understood, one is forthcoming.
 - If, in fact, funds are available beyond 2017, it is proposed that the internal CACC guidelines established in 2007 for evaluating projects, which limited the scope to traffic mitigation projects be eliminated and that the language in the memorandum of understanding that states, "capital projects and expenses in support of capital projects" be used as guidelines for evaluating future projects.

Motion made by Reynoso, second by Nystrom.

Discussion reflected lack of full understanding of the situation by many.

Substitute motion by Campbell to refer the question to the DpT committee for Discussion and to bring recommendation to the CACC board, second, Hopps-Tatum

M/S/C: yeas-16, nays-2 (Reynoso, Schneider), abstain-0

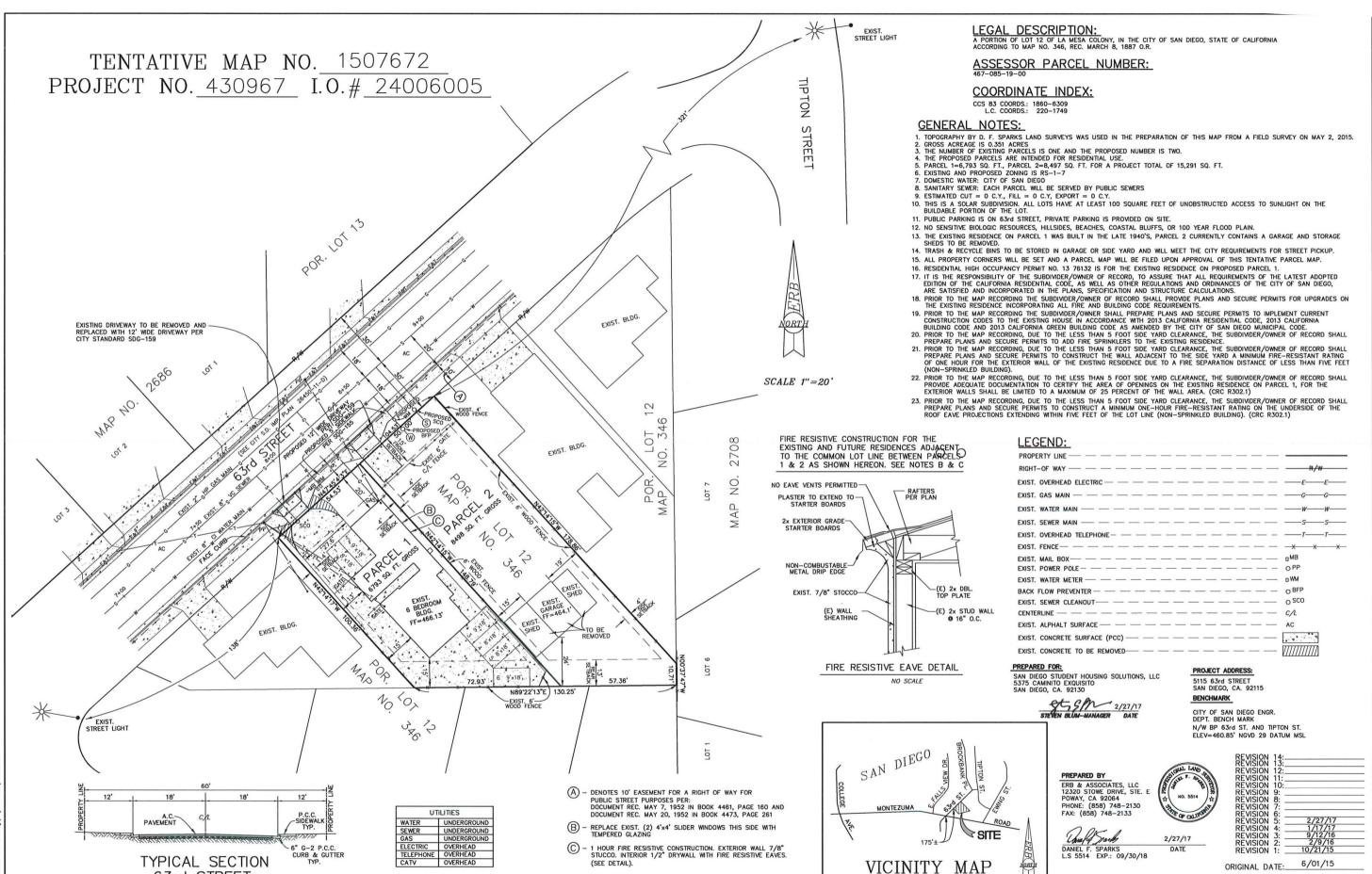


City of San Diego **Development Services** 1222 First Ave., MS-302 San Diego, CA 92101 (619) 446-5000

Ownership Disclosure Statement

Approval Type: Check appropriate box for ty			
Neighborhood Development Permit Variance X Tentative Map Vesting	Tentative Map Map Waive	r Land Use Plan Amendment •	Other
Project Title			Project No. For City Use Only
Blum TPM			430967
Project Address:			4 30 10 1
5115 63rd Street, San Diego, CA. 92	115		
Part I - To be completed when propert	y is held by Individual(s)		
By signing the Ownership Disclosure Statemer above, will be filed with the City of San Diego below the owner(s) and tenant(s) (if applicable who have an interest in the property, recorded individuals who own the property). A signature from the Assistant Executive Director of the State Development Agreement (DDA) has been applicated in the Agreement (DDA) and the Project Manager at least thirty days prior information could result in a delay in the hearing Additional pages attached Yes	o on the subject property, with a continuous property of the above referenced property of the above referenced property of the continuous property of an Diego Redevelopment Agriculture the time the application is be to any public hearing on the	n the intent to record an encumbral roperty. The list must include the name of property interest (e.g., tenant of the property owners. Attach addresses shall be required for all projectly Council. Note: The applicant is ing processed or considered. Char	nce against the property. Please list ames and addresses of all persons is who will benefit from the permit, all litional pages if needed. A signature it parcels for which a Disposition and responsible for notifying the Project ages in ownership are to be given to
Name of Individual (type or print):		Name of Individual (type or pr	int):
rtaine of marriaga, (type of printy).		ramo or marriada (typo or pr	
Owner Tenant/Lessee Red	evelopment Agency	Owner Tenant/Lesse	e Redevelopment Agency
Street Address:		Street Address:	
City/State/Zip:		City/State/Zip:	
Phone No:	Fax No:	Phone No:	Fax No:
Signature :	Date:	Signature :	Date:
Name of Individual (type or print):		Name of Individual (type or pr	rint):
Owner Tenant/Lessee Rede	velopment Agency	Owner Tenant/Lessee	Redevelopment Agency
Street Address:		Street Address:	
City/State/Zip:		City/State/Zip:	
Phone No:	Fax No:	Phone No:	Fax No:
Signature :	Date:	Signature :	Date:

Project Title:			Project No. (For City Use Only)
Blum TPM		The state of the s	1015096
Part II - To be completed whe	n property is held by a corpora	ition or partnership	
Legal Status (please check):			
Corporation X Limited Lia	bility -or- General) What Sta	ate? Corporate Identif	fication No
as identified above, will be filed the property. Please list below otherwise, and state the type of in a partnership who own the property. Attach additional page ownership during the time the a Manager at least thirty days pri	with the City of San Diego on the the names, titles and addresses for property interest (e.g., tenants vor poerty). A signature is required as if needed. Note: The applicant application is being processed or	e subject property with the inte of all persons who have an in- who will benefit from the permit of at least one of the corporat it is responsible for notifying the considered. Changes in owner ubject property. Failure to pro-	n for a permit, map or other matter, ent to record an encumbrance against terest in the property, recorded or t, all corporate officers, and all partners to officers or partners who own the e Project Manager of any changes in ership are to be given to the Project vide accurate and current ownership
Corporate/Partnership Name San Diego Student Housing		Corporate/Partnership Na	ame (type or print):
Owner Tenant/Les		Owner Tenant	VLessee
Street Address: 5375 Caminito Exquisito		Street Address:	
City/State/Zip: San Diego, CA. 92130		City/State/Zip:	
Phone No: (858-748-2130)	Fax No: 858-748-2133	Phone No:	Fax No:
Name of Corporate Officer/Partn Steve Blum		Name of Corporate Officer/F	Partner (type or print):
Title_(type or print):		Title (type or print):	
Manager Signature 5	Date: 10-15	Signature :	Date:
Corporate/Partnership Name	(type or print):	Corporate/Partnership Na	ame (type or print):
Owner Tenant/Les	ssee	Owner Tenan	t/Lessee
Street Address:		Street Address:	
City/State/Zip:		City/State/Zip:	
Phone No:	Fax No:	Phone No:	Fax No:
Name of Corporate Officer/Partn	er (type or print):	Name of Corporate Officer/F	Partner (type or print):
Title (type or print):		Title (type or print):	
Signature :	Date:	Signature :	Date:
Corporate/Partnership Name	(type or print):	Corporate/Partnership Na	ame (type or print):
Owner Tenant/Le	essee	Owner Tenar	nt/Lessee
Street Address:		Street Address:	
City/State/Zip:		City/State/Zip:	
Phone No:	Fax No:	Phone No:	Fax No:
Name of Corporate Officer/Partn	ner (type or print):	Name of Corporate Officer/F	Partner (type or print):
Title (type or print):		Title (type or print):	
Signature :	Date:	Signature :	Date:



ERB & ASSOCIATES, CIVIL ENGINEERS & LAND SURVE, 12320 STOWE DRIVE, STE. F. POWNY, CA. (858)748–2130 FAX (858)748–2

SHEET 1 OF 1 SHEET

63rd STREET

NOT TO SCALE