City of San Diego

CONTRACTOR'S NAME: Pavement Coatings Co.

ADDRESS: 10240 San Sevaine Way, Jurupa Valley, CA 91752

TELEPHONE NO.: 714-826-3011 FAX NO.:

CITY CONTACT: Brittany Friedenreich, Senior Contract Specialist, Email: BFriedenreic@sandiego.gov Phone No. (619) 533-3104

D. Kachi / M. Antwan / R. Sigston

BIDDING DOCUMENTS



FOR



SLURRY SEAL GROUP 2322

| BID NO.: | K-23-2172-DBB-3 |
|----------------------|-----------------|
| SAP NO. (WBS/IO/CC): | 21005218 |
| CLIENT DEPARTMENT: | 2116 |
| COUNCIL DISTRICT: | 1, 5, 6, 7 |
| PROJECT TYPE: | ID |

THIS CONTRACT WILL BE SUBJECT TO THE FOLLOWING:

- > THE CITY'S SUBCONTRACTING PARTICIPATION REQUIREMENTS FOR SLBE PROGRAM
- ➢ PREVAILING WAGE RATES: STATE ∑ FEDERAL
- > APPRENTICESHIP
- > THIS IS A GAS TAX FUNDED (SB1) CONTRACT THROUGH THE DEPARTMENT OF TAX AND FEE ADMINISTRATION OF THE STATE OF CALIFORNIA

BID DUE DATE:

2:00 PM

APRIL 20, 2023

CITY OF SAN DIEGO'S ELECTRONIC BIDDING SITE, PLANETBIDS

http://www.sandiego.gov/cip/bidopps/index.shtml

ENGINEER OF WORK

The engineering Specifications and Special Provisions contained herein have been prepared by or under the direction of the following Registered Engineer:

For City Engineer

<u>3/13/2023</u> Seal: Date



TABLE OF CONTENTS

SECTION

PAGE

| 1. | REC | QUIRED DOCUMENTS SCHEDULE4 |
|----|-----|---|
| 2. | NO | TICE INVITING BIDS |
| 3. | INS | TRUCTIONS TO BIDDERS7 |
| 4. | PEF | RFORMANCE AND PAYMENT BONDS |
| 5. | ATT | TACHMENTS: |
| | A. | SCOPE OF WORK |
| | В. | RESERVED22 |
| | C. | EQUAL OPPORTUNITY CONTRACTING PROGRAM |
| | D. | PREVAILING WAGE43 |
| | E. | SUPPLEMENTARY SPECIAL PROVISIONS |
| | | 1. Appendix A - Notice of Exemption |
| | | 2. Appendix B - Fire Hydrant Meter Program81 |
| | | 3. Appendix C - Materials Typically Accepted by Certificate of Compliance95 |
| | | 4. Appendix D - Sample City Invoice with Cash Flow Forecast |
| | | 5. Appendix E - Overall Location Map |
| | | 6. Appendix F - Resurfacing Limit Maps |
| | | 7. Appendix G - Contractor's Daily Quality Control Inspection Report |
| | | 8. Appendix H - Sample of Public Notice (SB1 Funded Only) |
| | | 9. Appendix I - Advanced Construction Notice |
| | | 10. Appendix J - List of Proposed Work |
| | | 11. Appendix K - Project Street List |
| | F. | RESERVED |
| | G. | CONTRACT AGREEMENT 141 |
| 6. | CEF | RTIFICATIONS AND FORMS |

REQUIRED DOCUMENTS SCHEDULE DURING BIDDING AND AWARDING

The Bidder's attention is directed to the City's Municipal Code §22.0807(e), (3)-(5) for important information regarding grounds for debarment for failure to submit required documentation.

The specified Equal Opportunity Contracting Program (EOCP) forms are available for download from the City's web site at:

| ITEM | DOCUMENT TO BE SUBMITTED | WHEN DUE | FROM |
|------|--|--|-------------------|
| 1. | Bid Bond (PDF via PlanetBids) | At Time of Bid | ALL BIDDERS |
| 2. | Contractors Certification of Pending Actions | At Time of Bid | ALL BIDDERS |
| 3. | Mandatory Disclosure of Business Interests | At Time of Bid | ALL BIDDERS |
| 4. | Debarment and Suspension Certification for Prime Contractors | At Time of Bid | ALL BIDDERS |
| 5. | Debarment and Suspension Certification for Subcontractors, Suppliers & Mfgrs | At Time of Bid | ALL BIDDERS |
| 6. | Bid Bond (Original) | By 5 PM 1 working day after bid opening | ALL BIDDERS |
| 7. | SLBE Good Faith Effort Documentation | By 5 PM 3 working days after bid opening | ALL BIDDERS |
| 8. | Form AA60 – List of Work Made Available | By 5 PM 3 working days after bid opening with Good Faith Effort (GFE) documentation | ALL BIDDERS |
| 9. | If the Contractor is a Joint Venture: • Joint Venture Agreement • Joint Venture License | Within 10 working days of receipt by bidder of contract forms | AWARDED BIDDER |
| 10. | Payment & Performance Bond; Certificates of Insurance & Endorsements; and Signed Contract Agreement Page | Within 10 working days of receipt by bidder of contract forms and NOI | AWARDED BIDDER |
| 11. | Listing of "Other Than First Tier" Subcontractors | Within 10 working days of receipt by bidder of contract forms | AWARDED BIDDER |

http://www.sandiego.gov/eoc/forms/index.shtml

NOTICE INVITING BIDS

- 1. **SUMMARY OF WORK:** This is the City of San Diego's (City) solicitation process to acquire Construction services for **Slurry Seal Group 2322.** For additional information refer to Attachment A.
- 2. **FULL AND OPEN COMPETITION:** This solicitation is subject to full and open competition and may be bid by Contractors on the City's approved Prequalified Contractors List. For information regarding the Contractors Prequalified list visit the City's web site: <u>http://www.sandiego.gov</u>.
- **3. ESTIMATED CONSTRUCTION COST:** The City's estimated construction cost for this project is **\$5,240,000**.
- 4. BID DUE DATE AND TIME ARE: APRIL 20, 2023 at 2:00 PM.
- 5. **PREVAILING WAGE RATES APPLY TO THIS CONTRACT:** Refer to Attachment D.
- **6. LICENSE REQUIREMENT**: To be eligible for award of this contract, Prime contractor must possess the following licensing classification: **A or C-12 or C-32**
- **7. SUBCONTRACTING PARTICIPATION PERCENTAGES**: Subcontracting participation percentages apply to this contract.
 - **7.1.** The City has incorporated **mandatory** SLBE-ELBE subcontractor participation percentages to enhance competition and maximize subcontracting opportunities. For the purpose of achieving the mandatory subcontractor participation percentages, a recommended breakdown of the SLBE and ELBE subcontractor participation percentages based upon certified SLBE and ELBE firms has also been provided to achieve the mandatory subcontractor participation percentages:

| 1. | SLBE participation | 7.3% |
|----|--------------------|------|
| 2. | ELBE participation | 7.8% |

- 3. Total mandatory participation **15.1%**
- **7.2.** The Bid may be declared non-responsive if the Bidder fails to meet the following requirements:
 - **7.2.1.** Include SLBE-ELBE certified subcontractors at the overall mandatory participation percentage identified in this document; OR
 - **7.2.2.** Submit Good Faith Effort (GFE) documentation, saved in searchable Portable Document Format (PDF), demonstrating the Bidder made a good faith effort to conduct outreach to and include SLBE-ELBE Subcontractors as required in this solicitation by 5 PM 3 Working Days after the Bid opening if the overall mandatory participation percentage is not met.

All submittals in searchable PDF shall be submitted electronically within the prescribed time identified in the contract documents via PlanetBids by invitation to the point of contact named in the bid provided by the Contract Specialist to all bidders.

15. AWARD PROCESS:

- **15.1.** The Award of this contract is contingent upon the Contractor's compliance with all conditions of Award as stated within these documents and within the Notice of Intent to Award.
- **15.2.** Upon acceptance of bids and determination of the apparent low bidder, the City will prepare the contract documents for execution within approximately 21 days of the date of the bid opening. The City will then award the contract upon receipt of properly signed Contract, bonds, and insurance documents.
- **15.3.** This contract will be deemed executed and effective only upon the signing of the Contract by the Mayor or his designee and approval as to form by the City Attorney's Office.
- **15.4.** The low Bid will be determined by the Base Bid.
- **15.5.** Once the low bid has been determined, the City may, at its sole discretion, award the contract for the Base Bid alone.

16. SUBMISSION OF QUESTIONS:

16.1. The Director (or Designee) of the Purchasing & Contracting Department is the officer responsible for opening, examining, and evaluating the competitive Bids submitted to the City for the acquisition, construction and completion of any public improvement except when otherwise set forth in these documents. Any questions related to this solicitation shall be submitted to:

BFriendenreic@sandiego.gov

- **16.2.** Questions received less than 14 days prior to the date for opening of Bids may not be considered.
- **16.3.** Questions or clarifications deemed by the City to be material shall be answered via issuance of an addendum and posted to the City's online bidding service.
- **16.4.** Only questions answered by formal written addenda shall be binding. Oral and other interpretations or clarifications shall be without legal effect. It is the Bidder's responsibility to be informed of any addenda that have been issued and to include all such information in its Bid.

INSTRUCTIONS TO BIDDERS

1. PREQUALIFICATION OF CONTRACTORS:

- **1.1.** Contractors submitting a Bid must be pre-qualified for the total amount proposed, including all alternate items, prior to the date of submittal. Bids from contractors who have not been pre-qualified as applicable and Bids that exceed the maximum dollar amount at which contractors are pre-qualified may be deemed **non-responsive** and ineligible for award.
- **1.2.** The completed application must be submitted online no later than 2 weeks prior to the bid opening.
- **1.3.** Joint Venture Bidders Cumulative Maximum Bidding Capacity: For projects with an engineer's estimate of \$30,000,000 or greater, Joint Ventures submitting bids may be deemed responsive and eligible for award if the cumulative maximum bidding capacity of the individual Joint Venture entities is equal to or greater than the total amount proposed.
 - **1.3.1.** Each of the entities of the Joint Venture must have been previously prequalified at a minimum of \$15,000,000.
 - **1.3.2.** Bids submitted with a total amount proposed of less than \$30,000,000 are not eligible for Cumulative Maximum Bidding Capacity prequalification. To be eligible for award in this scenario, the Joint Venture itself or at least one of the Joint Venture entities must have been prequalified for the total amount proposed.
 - **1.3.3.** Bids submitted by Joint Ventures with a total amount proposed of \$30,000,000 or greater on a project with an engineer's estimate of less than \$30,000,000 are not eligible for Cumulative Maximum Bidding Capacity prequalification.
 - **1.3.4.** The Joint Venture designated as the Apparent Low Bidder shall provide evidence of its corporate existence and furnish good and approved bonds in the name of the Joint Venture within 14 Calendar Days of receipt by the Bidder of a form of contract for execution.
- **1.4.** Complete information and links to the on-line prequalification application are available at:

http://www.sandiego.gov/cip/bidopps/prequalification

1.5. Due to the City's responsibility to protect the confidentiality of the contractors' information, City staff will not be able to provide information regarding contractors' prequalification status over the telephone. Contractors may access real-time information about their prequalification status via their vendor profile on <u>PlanetBids</u>.[™]

- 2. ELECTRONIC FORMAT RECEIPT AND OPENING OF BIDS: Bids will be received in electronic format (eBids) EXCLUSIVELY at the City of San Diego's electronic bidding (eBidding) site, at: http://www.sandiego.gov/cip/bidopps/index.shtml and are due by the date, and time shown on the cover of this solicitation.
 - **2.1. BIDDERS MUST BE PRE-REGISTERED** with the City's bidding system and possess a system-assigned Digital ID in order to submit and electronic bid.
 - **2.2.** The City's bidding system will automatically track information submitted to the site including IP addresses, browsers being used and the URLs from which information was submitted. In addition, the City's bidding system will keep a history of every login instance including the time of login, and other information about the user's computer configuration such as the operating system, browser type, version, and more. Because of these security features, Contractors who disable their browsers' cookies will not be able to log in and use the City's bidding system.
 - 2.3. The City's electronic bidding system is responsible for bid tabulations. Upon the bidder's or proposer's entry of their bid, the system will ensure that all required fields are entered. The system will not accept a bid for which any required information is missing. This includes all necessary pricing, subcontractor listing(s) and any other essential documentation and supporting materials and forms requested or contained in these solicitation documents.
 - 2.4. BIDS REMAIN SEALED UNTIL BID DEADLINE. eBids are transmitted into the City's bidding system via hypertext transfer protocol secure (https) mechanism using SSL 128-256 bit security certificates issued from Verisign/Thawte which encrypts data being transferred from client to server. Bids submitted prior to the "Bid Due Date and Time" are not available for review by anyone other than the submitter who has until the "Bid Due Date and Time" to change, rescind or retrieve its proposal should it desire to do so.
 - **2.5. BIDS MUST BE SUBMITTED BY BID DUE DATE AND TIME**. Once the bid deadline is reached, no further submissions are accepted into the system. Once the Bid Due Date and Time has lapsed, bidders, proposers, the general public, and City staff are able to immediately see the results on line. City staff may then begin reviewing the submissions for responsiveness, EOCP compliance and other issues. The City may require any Bidder to furnish statement of experience, financial responsibility, technical ability, equipment, and references.
 - **2.6. RECAPITULATION OF THE WORK**. Bids shall not contain any recapitulation of the Work. Conditional Bids may be rejected as being non-responsive. Alternative proposals will not be considered unless called for.

- **2.7. BIDS MAY BE WITHDRAWN** by the Bidder only up to the bid due date and time.
 - **2.7.1.** Important Note: Submission of the electronic bid into the system may not be instantaneous. Due to the speed and capabilities of the user's internet service provider (ISP), bandwidth, computer hardware and other variables, it may take time for the bidder's submission to upload and be received by the City's eBidding system. It is the bidder's sole responsibility to ensure their bids are received on time by the City's eBidding system. The City of San Diego is not responsible for bids that do not arrive by the required date and time.
- **2.8.** ACCESSIBILITY AND AMERICANS WITH DISABILITIES ACT (ADA) COMPLIANCE: To request a copy of this solicitation in an alternative format, contact the Purchasing & Contracting Department, Public Works Division Contract Specialist listed on the cover of this solicitation at least five (5) working days prior to the Bid/Proposal due date to ensure availability.

3. ELECTRONIC BID SUBMISSIONS CARRY FULL FORCE AND EFFECT:

- **3.1.** The bidder, by submitting its electronic bid, acknowledges that doing so carries the same force and full legal effect as a paper submission with a longhand (wet) signature.
- **3.2.** By submitting an electronic bid, the bidder certifies that the bidder has thoroughly examined and understands the entire Contract Documents (which consist of the plans and specifications, drawings, forms, affidavits and the solicitation documents), and that by submitting the eBid as its bid proposal, the bidder acknowledges, agrees to and is bound by the entire Contract Documents, including any addenda issued thereto, and incorporated by reference in the Contract Documents.
- **3.3.** The Bidder, by submitting its electronic bid, agrees to and certifies under penalty of perjury under the laws of the State of California, that the certification, forms and affidavits submitted as part of this bid are true and correct.
- **3.4.** The Bidder agrees to the construction of the project as described in Attachment "A-Scope of Work" for the City of San Diego, in accordance with the requirements set forth herein for the electronically submitted prices. The Bidder guarantees the Contract Price for a period of 120 days from the date of Bid opening. The duration of the Contract Price guarantee shall be extended by the number of days required for the City to obtain all items necessary to fulfill all conditions precedent.
- 4. **BIDS ARE PUBLIC RECORDS:** Upon receipt by the City, Bids shall become public records subject to public disclosure. It is the responsibility of the respondent to clearly identify any confidential, proprietary, trade secret or otherwise legally privileged information contained within the Bid. General references to sections of the California Public Records Act (PRA) will not suffice. If the Contractor does not provide applicable case law that clearly establishes that the requested information is exempt from the disclosure requirements of the PRA, the City

shall be free to release the information when required in accordance with the PRA, pursuant to any other applicable law, or by order of any court or government agency, and the Contractor will hold the City harmless for release of this information.

5. CONTRACTOR REGISTRATION AND ELECTRONIC REPORTING SYSTEM:

5.1. Prior to the Award of the Contract or Task Order, you and your Subcontractors and Suppliers must register with the City's web-based vendor registration and bid management system. For additional information go to:

http://www.sandiego.gov/purchasing/bids-contracts/vendorreg

- **5.2.** The City may not award the contract until registration of all subcontractors and suppliers is complete. In the event this requirement is not met within the time frame specified in the Notice of Intent to Award letter, the City reserves the right to rescind the Notice of Award / Intent to Award and to make the award to the next responsive and responsible bidder / proposer.
- **6. JOINT VENTURE CONTRACTORS:** Provide a copy of the Joint Venture agreement and the Joint Venture license to the City within 14 Calendar Days after receiving the Contract forms.

7. INSURANCE REQUIREMENTS:

- **7.1.** All certificates of insurance and endorsements required by the contract are to be provided upon issuance of the City's Notice of Intent to Award letter.
- **7.2.** Refer to sections 5-4, "INSURANCE" of the Supplementary Special Provisions (SSP) for the insurance requirements which must be met.
- **8. REFERENCE STANDARDS:** Except as otherwise noted or specified, the Work shall be completed in accordance with the following standards:

| Title | Edition | Document Number |
|--|---------|--------------------|
| Standard Specifications for Public Works Construction ("The GREENBOOK") <u>http://www.greenbookspecs.org/</u> | 2021 | ECPI010122-01 |
| City of San Diego Standard Specifications for Public Works Construction ("The WHITEBOOK")* https://www.sandiego.gov/ecp/edocref/greenbook | 2021 | ECPI010122-02 |
| City of San Diego Standard Drawings* https://www.sandiego.gov/ecp/edocref/standarddraw | 2021 | ECPI010122-03 |
| Citywide Computer Aided Design and Drafting (CADD) Standards https://www.sandiego.gov/ecp/edocref/drawings | 2018 | PWPI010119-04 |
| California Department of Transportation (CALTRANS) Standard Specifications https://dot.ca.gov/programs/design/ccs-standard-plans-and-standard-specifications | 2018 | PWPI030119-05 |

| Title | Edition | Document Number |
|---|---------|--------------------|
| CALTRANS Standard Plans https://dot.ca.gov/programs/design/ccs-standard-plans-and-standard-specifications | | PWPI030119-06 |
| California Manual on Uniform Traffic Control Devices Revision 6 (CA MUTCD Rev 6) https://dot.ca.gov/programs/safety-programs/camutcd/camutcd-files | | PWPI060121-10 |
| NOTE: *Available online under Engineering Documents and References at: https://www.sandiego.gov/ecp/edocref/ *Electronic updates to the Standard Drawings may also be found in the link above | | |

- **9. CITY'S RESPONSES AND ADDENDA:** The City, at its discretion, may respond to any or all questions submitted in writing via the City's eBidding web site in the <u>form of an addendum</u>. No other responses to questions, oral or written shall be of any force or effect with respect to this solicitation. The changes to the Contract Documents through addenda are made effective as though originally issued with the Bid. The Bidders shall acknowledge the receipt of Addenda at the time of bid submission.
- **10. CITY'S RIGHTS RESERVED:** The City reserves the right to cancel the Notice Inviting Bids at any time, and further reserves the right to reject submitted Bids, without giving any reason for such action, at its sole discretion and without liability. Costs incurred by the Bidder(s) as a result of preparing Bids under the Notice Inviting Bids shall be the sole responsibility of each bidder. The Notice Inviting Bids creates or imposes no obligation upon the City to enter a contract.
- **11. CONTRACT PRICING:** This solicitation is for a Lump Sum contract with Unit Price provisions as set forth herein. The Bidder agrees to perform construction services for the City of San Diego in accordance with these contract documents for the prices listed below. The Bidder further agrees to guarantee the Contract Price for a period of 120 days from the date of Bid opening. The duration of the Contract Price guarantee may be extended, by mutual consent of the parties, by the number of days required for the City to obtain all items necessary to fulfill all contractual conditions.

12. SUBCONTRACTOR INFORMATION:

12.1. LISTING OF SUBCONTRACTORS. In accordance with the requirements provided in the "Subletting and Subcontracting Fair Practices Act" of the California Public Contract Code, the Bidder shall provide the NAME and ADDRESS of each Subcontractor who will perform work, labor, render services or who specially fabricates and installs a portion [type] of the work or improvement, in an amount in excess of 0.5% of the Contractor's total Bid. The Bidder shall also state within the description, whether the subcontractor is a CONSTRUCTOR, CONSULTANT or SUPPLIER. The Bidder shall state the DIR REGISTRATION NUMBER for all subcontractors and shall further state within the description, the PORTION of the work which will be performed by each subcontractor under this Contract. The Contractor shall list only one Subcontractor for each portion of the Work. The DOLLAR VALUE of the total Bid to be performed shall be stated for all subcontractors listed. Failure to comply with this requirement

may result in the Bid being rejected as **non-responsive** and ineligible for award. The Bidder's attention is directed to the Special Provisions – Section 3-2, "Self-Performance", which stipulates the percent of the Work to be performed with the Bidders' own forces. The Bidder shall list all SLBE, ELBE, DBE, DVBE, MBE, WBE, OBE, SDB, WoSB, HUBZone, and SDVOSB Subcontractors for which Bidders are seeking recognition towards achieving any mandatory, voluntary (or both) subcontracting participation goals.

Additionally, pursuant to California Senate Bill 96 and in accordance with the requirements of Labor Code sections 1771.1 and 1725.5, by submitting a bid or proposal to the City, Contractor is certifying that he or she has verified that all subcontractors used on this public work project are registered with the California Department of Industrial Relations (DIR). **The Bidder shall provide the name, address, license number, DIR registration number of any Subcontractor – regardless of tier** - who will perform work, labor, render services or specially fabricate and install a portion [type] of the work or improvement pursuant to the contract.

- 12.2. LISTING OF SUPPLIERS. Any Bidder seeking the recognition of Suppliers of equipment, materials, or supplies obtained from third party Suppliers towards achieving any mandatory or voluntary (or both) subcontracting participation goals shall provide, at a minimum, the NAME, LOCATION (CITY), DIR REGISTRATION NUMBER and the DOLLAR VALUE of each supplier. The Bidder will be credited up to 60% of the amount to be paid to the Suppliers for materials and supplies unless vendor manufactures or substantially alters materials and supplies, in which case, 100% will be credited. The Bidder is to indicate within the description whether the listed firm is a supplier or manufacturer. If no indication is provided, the listed firm will be credited at 60% of the listed dollar value for purposes of calculating the Subcontractor Participation Percentage.
- **12.3. LISTING OF SUBCONTRACTORS OR SUPPLIERS FOR ALTERNATES.** For subcontractors or suppliers to be used on alternate items, bidder shall use the provided **"Subcontractors For Alternates"** form and shall indicate for each alternate subcontract whether it is an additive or deductive alternate; the subcontractor's name, location, phone number, email address, CA license number, and DIR registration number; whether the subcontractor is a designer, constructor or supplier; the type of work the subcontractor will be performing; and the dollar value of the subcontract for that alternate item. Failure to comply with this requirement may result in the bid being rejected as nonresponsive and ineligible for award.
- **13. SUBMITTAL OF "OR EQUAL" ITEMS:** See Section 4-6, "Trade Names" in The WHITEBOOK and as amended in the SSP.

14. AWARD:

14.1. The Award of this contract is contingent upon the Contractor's compliance with all conditions precedent to Award.

- **14.2.** Upon acceptance of a Bid, the City will prepare contract documents for execution within approximately 21 days of the date of the Bid opening and award the Contract approximately within 7 days of receipt of properly executed Contract, bonds, and insurance documents.
- **14.3.** This contract will be deemed executed and effective only upon the signing of the Contract by the Mayor or his designee and approval as to form the City Attorney's Office.
- **15. SUBCONTRACT LIMITATIONS**: The Bidder's attention is directed to Standard Specifications for Public Works Construction, Section 3-2, "SELF-PERFORMANCE" in The GREENBOOK and as amended in the SSP which requires the Contractor to self-perform not less than the specified amount. Failure to comply with this requirement shall render the bid **non-responsive** and ineligible for award.
- **16. AVAILABILITY OF PLANS AND SPECIFICATIONS:** Contract Documents may be obtained by visiting the City's website: <u>http://www.sandiego.gov/cip/</u>. Plans and Specifications for this contract are also available for review in the office of the City Clerk or Purchasing & Contracting Department, Public Works Division.
- **17. ONLY ONE BID PER CONTRACTOR SHALL BE ACCCEPTED:** No person, firm, or corporation shall be allowed to make, file, or be interested in more than one (1) Bid for the same work unless alternate Bids are called for. A person, firm or corporation who has submitted a sub-proposal to a Bidder, or who has quoted prices on materials to a Bidder, is not hereby disqualified from submitting a sub-proposal or quoting prices to other Bidders or from submitting a Bid in its own behalf. Any Bidder who submits more than one bid will result in the rejection of all bids submitted.
- **18. SAN DIEGO BUSINESS TAX CERTIFICATE:** The Contractor and Subcontractors, not already having a City of San Diego Business Tax Certificate for the work contemplated shall secure the appropriate certificate from the City Treasurer, Civic Center Plaza, First floor and submit to the Contract Specialist upon request or as specified in the Contract Documents. Tax Identification numbers for both the Bidder and the listed Subcontractors must be submitted on the City provided forms within these documents.

19. BIDDER'S GUARANTEE OF GOOD FAITH (BID SECURITY) FOR DESIGN-BID-BUILD CONTRACTS:

- **19.1.** For bids \$250,000 and above, bidders shall submit Bid Security at bid time. Bid Security shall be in one of the following forms: a cashier's check, or a properly certified check upon some responsible bank; or an approved corporate surety bond payable to the City of San Diego for an amount of not less than 10% of the total bid amount.
- **19.2.** This check or bond, and the monies represented thereby, will be held by the City as a guarantee that the Bidder, if awarded the contract, will in good faith enter into the contract and furnish the required final performance and payment bonds.
- **19.3.** The Bidder agrees that in the event of the Bidder's failure to execute this contract and provide the required final bonds, the money represented by the cashier's or certified check will remain the property of the City; and the Surety agrees that it will pay to the City the damages, not exceeding the sum of 10% of the amount of the Bid, that the City may suffer as a result of such failure.

- **19.4.** At the time of bid submission, bidders must upload and submit an electronic PDF copy of the aforementioned bid security. Whether in the form of a cashier's check, a properly certified check or an approved corporate surety bond payable to the City of San Diego, the bid security must be uploaded to the City's eBidding system. By 5PM, 1 working day after the bid opening date, all bidders must provide the City with the original bid security.
- **19.5.** Failure to submit the electronic version of the bid security at the time of bid submission AND failure to provide the original by 5PM, 1 working day after the bid opening date shall cause the bid to be rejected and deemed **non-responsive**.

Original Bid Bond shall be submitted to: Purchasing & Contracting Department, Public Works Division 1200 3rd Ave., Suite 200, MS 56P San Diego, California, 92101 To the Attention of the Contract Specialist on the Front Page of this solicitation.

20. AWARD OF CONTRACT OR REJECTION OF BIDS:

- **20.1.** This contract may be awarded to the lowest responsible and reliable Bidder.
- **20.2.** Bidders shall complete ALL eBid forms as required by this solicitation. Incomplete eBids will not be accepted.
- **20.3.** The City reserves the right to reject any or all Bids, to waive any informality or technicality in Bids received, and to waive any requirements of these specifications as to bidding procedure.
- **20.4.** Bidders will not be released on account of their errors of judgment. Bidders may be released only upon receipt by the City within 3 Working Days of the bid opening, written notice from the Bidder which shows proof of honest, credible, clerical error of a material nature, free from fraud or fraudulent intent; and of evidence that reasonable care was observed in the preparation of the Bid.
- **20.5.** A bidder who is not selected for contract award may protest the award of a contract to another bidder by submitting a written protest in accordance with the San Diego Municipal Code.
- **20.6.** The City of San Diego will not discriminate in the award of contracts with regard to race, religion creed, color, national origin, ancestry, physical handicap, marital status, sex or age.
- **20.7.** Each Bid package properly signed as required by these specifications shall constitute a firm offer which may be accepted by the City within the time specified herein.
- **20.8.** The City reserves the right to evaluate all Bids and determine the lowest Bidder on the basis of the base bid and any proposed alternates or options as detailed herein.

21. BID RESULTS:

21.1. The availability of the bids on the City's eBidding system shall constitute the public announcement of the apparent low bidder. In the event that the apparent low bidder is subsequently deemed non-responsive or non-responsible, a notation of such will be

made on the eBidding system. The new ranking and apparent low bidder will be adjusted accordingly.

21.2. To obtain the bid results, view the results on the City's web site, or request the results by U.S. mail and provide a self-addressed, stamped envelope. If requesting by mail, be sure to reference the bid name and number. The bid tabulations will be mailed to you upon their completion. The results will not be given over the telephone.

22. THE CONTRACT:

- **22.1.** The Bidder to whom award is made shall execute a written contract with the City of San Diego and furnish good and approved bonds and insurance certificates specified by the City within 14 days after receipt by Bidder of a form of contract for execution unless an extension of time is granted to the Bidder in writing.
- **22.2.** If the Bidder takes longer than 14 days to fulfill these requirements, then the additional time taken shall be added to the Bid guarantee. The Contract shall be made in the form adopted by the City, which includes the provision that no claim or suit whatsoever shall be made or brought by Contractor against any officer, agent, or employee of the City for or on account of anything done or omitted to be done in connection with this contract, nor shall any such officer, agent, or employee be liable hereunder.
- **22.3.** If the Bidder to whom the award is made fails to enter into the contract as herein provided, the award may be annulled and the Bidder's Guarantee of Good Faith will be subject to forfeiture. An award may be made to the next lowest responsible and reliable Bidder who shall fulfill every stipulation embraced herein as if it were the party to whom the first award was made.
- **22.4.** Pursuant to the San Diego City Charter section 94, the City may only award a public works contract to the lowest responsible and reliable Bidder. The City will require the Apparent Low Bidder to (i) submit information to determine the Bidder's responsibility and reliability, (ii) execute the Contract in form provided by the City, and (iii) furnish good and approved bonds and insurance certificates specified by the City within 14 Days, unless otherwise approved by the City, in writing after the Bidder receives notification from the City, designating the Bidder as the Apparent Low Bidder and formally requesting the above mentioned items.
- **22.5.** The award of the Contract is contingent upon the satisfactory completion of the abovementioned items and becomes effective upon the signing of the Contract by the Mayor or designee and approval as to form by the City Attorney's Office. If the Apparent Low Bidder does not execute the Contract or submit required documents and information, the City may award the Contract to the next lowest responsible and reliable Bidder who shall fulfill every condition precedent to award. A corporation designated as the Apparent Low Bidder shall furnish evidence of its corporate existence and evidence that the officer signing the Contract and bond for the corporation is duly authorized to do so.
- **23. EXAMINATION OF PLANS, SPECIFICATIONS, AND SITE OF WORK:** The Bidder shall examine carefully the Project Site, the Plans and Specifications, other materials as described in the Special Provisions, Section 3-9, "TECHNICAL STUDIES AND SUBSURFACE DATA", and the proposal forms (e.g., Bidding Documents). The submission of a Bid shall be conclusive

evidence that the Bidder has investigated and is satisfied as to the conditions to be encountered, as to the character, quality, and scope of work, the quantities of materials to be furnished, and as to the requirements of the Bidding Documents Proposal, Plans, and Specifications.

- **24. CITY STANDARD PROVISIONS:** This contract is subject to the following standard provisions. See The WHITEBOOK for details.
 - **24.1.** The City of San Diego Resolution No. R-277952 adopted on May 20, 1991 for a Drug-Free Workplace.
 - **24.2.** The City of San Diego Resolution No. R-282153 adopted on June 14, 1993 related to the Americans with Disabilities Act.
 - **24.3.** The City of San Diego Municipal Code §22.3004 for Contractor Standards.
 - **24.4.** The City of San Diego's Labor Compliance Program and the State of California Labor Code §§1771.5(b) and 1776.
 - **24.5.** Sections 1777.5, 1777.6, and 1777.7 of the State of California Labor Code concerning the employment of apprentices by contractors and subcontractors performing public works contracts.
 - **24.6.** The City's Equal Benefits Ordinance (EBO), Chapter 2, Article 2, Division 43 of The San Diego Municipal Code (SDMC).
 - **24.7.** The City's Information Security Policy (ISP) as defined in the City's Administrative Regulation 90.63.

25. PRE-AWARD ACTIVITIES:

- **25.1.** The contractor selected by the City to execute a contract for this Work shall submit the required documentation as specified herein and in the Notice of Intent to Award. Failure to provide the information as specified may result in the Bid being rejected as **non-responsive.**
- **25.2.** The decision that bid is non-responsive for failure to provide the information required within the time specified shall be at the sole discretion of the City.

PERFORMANCE BOND, LABOR AND MATERIALMEN'S BOND

FAITHFUL PERFORMANCE BOND AND LABOR AND MATERIALMEN'S BOND:

Pavement Coatings Co. , a corporation, as principal, and <u>The Ohio Casualty Insurance Company</u> , a corporation authorized to do business in the State of California, as Surety, hereby obligate themselves, their successors and assigns, jointly and severally, to The City of San Diego a municipal corporation in the sum of <u>FOUR MILLION</u> <u>EIGHT HUNDRED SEVENTY ONE THOUSAND NINE HUNDRED FORTY DOLLARS AND FORTY EIGHT</u> <u>CENTS (\$4,871,940.48)</u> for the faithful performance of the annexed contract, and in the sum of <u>FOUR MILLION EIGHT HUNDRED SEVENTY ONE THOUSAND NINE HUNDRED FORTY DOLLARS</u> <u>AND FORTY EIGHT CENTS (\$4,871,940.48)</u> for the benefit of laborers and materialmen designated

below.

Conditions:

If the Principal shall faithfully perform the annexed contract with the City of San Diego, California, then the obligation herein with respect to a faithful performance shall be void; otherwise it shall remain in full force.

If the Principal shall promptly pay all persons, firms and corporations furnishing materials for or performing labor in the execution of this contract, and shall pay all amounts due under the California Unemployment Insurance Act then the obligation herein with respect to laborers and materialmen shall be void; otherwise it shall remain in full force.

The obligation herein with respect to laborers and materialmen shall inure to the benefit of all persons, firms and corporations entitled to file claims under the provisions of Article 2. Claimants, (iii) public works of improvement commencing with Civil Code Section 9100 of the Civil Code of the State of California.

Changes in the terms of the annexed contract or specifications accompanying same or referred to therein shall not affect the Surety's obligation on this bond, and the Surety hereby waives notice of same.

The Surety shall pay reasonable attorney's fees should suit be brought to enforce the provisions of this bond.

The Surety expressly agrees that the City of San Diego may reject any contractor or subcontractor which may be proposed by Surety in fulfillment of its obligations in the event of default by the Principal.

The Surety shall not utilize the Principal in completing the improvements and work specified in the Agreement in the event the City terminates the Principal for default.

THE CITY OF SAN DIEGO APPROVED AS TO FORM Mara W. Elliott, City Attorney 2.2 By: BY RYAN P. GERETY Stephen Samara Print Name: Print Name: Principal Contract Specialist **Deputy City Attorney** Purchasing & Contracting Dept. 023 6 6/15/2023 Date: Date: SURETY CONTRACTOR BV: By? Attorney-In-Fact James WU Print Name: Brian A. McGoldrick Point Name 5 023 Date: May 25, 2023 790 The City Drive South, Suite 200, Orange, CA 92868 Local Address of Surety (714) 634-5717 Local Phone Number of Surety \$19,279.00 Premium

024268939

Bond Number

PERFORMANCE BOND, LABOR AND MATERIALMEN'S BOND (continued)

Slurry Seal Group 2322 Bid No.: K-23-2172-DBB-3

Activity.

| CALIFORNIA ALL-PURPO | SE ACKNOWLEDGMENT | CIVIL CODE § 1189 |
|---|---|------------------------------|
| DESERVICE DESERVICE DESERVICE DESERVICE DES | | |
| | completing this certificate verifies only the identity of hed, and not the truthfulness, accuracy, or validity o | |
| State of California | } | |
| County of Riverside | J | |
| On May 31st, 2023 | before me, Ottly J Gettle, Notary Public | |
| Date | | ame and Title of the Officer |
| personally appeared James | Wu | |
| Charles and the state of the state of the | Name(s) of Signer(s) | |

who proved to me on the basis of satisfactory evidence to be the person(s) whose name(s). Fare subscribed to the within instrument and acknowledged to me that no she/they executed the same in https://their authorized capacity(ies), and that by his her/their signature(s) on the instrument the person(s), or the entity upon behalf of which the person(s) acted, executed the instrument.



I certify under PENALTY OF PERJURY under the laws of the State of California that the foregoing paragraph is true and correct.

WITNESS my hand and official seal.

Place Notary Seal and/or Stamp Above

Signature

Signature of Notary Public

| | OPTI | ONAL | |
|-------------------------------------|--|--------------------|-------------------------|
| | completing this information can a regudulent reattachment of this | | |
| 이번 것은 이번 이번 것은 것이다. | tached Document | | |
| Document Date: | | | _Number of Pages: |
| Capacity(ies) Cla Signer's Name: | imed by Signer(s) | Signer's Name: | |
| | er – Title(s): | | er – Title(s): |
| □ Partner – □ Lin | | D Partner - D Lin | |
| Individual | Attorney in Fact | Individual | Attorney in Fact |
| | Guardian of Conservator | | Guardian of Conservator |
| Other: | | Other: | |
| Signer is Represer | nting: | Signer is Represer | nting: |

CENTER CONTRACTOR CONTRACTOR

©2017 National Notary Association


| CALIFORNIA | ALL-PURPOSE | ACKNOWL | EDGMENT |
|------------|-------------|---------|---------|
|------------|-------------|---------|---------|

| <u>%616161616161616161616</u> | *************************************** |
|---|--|
| | r officer completing this certificate verifies only the identity of the individual who signed the certificate is attached, and not the truthfulness, accuracy, or validity of that document. |
| State of California County of <u>San Berna</u> | rdino) |
| On May 25, 2023 | before me, Brigid Lopez, Notary Public |
| Date | Here Insert Name and Title of the Officer |
| personally appeared | Brian A. McGoldrick |

Name(s) of Signer(s)

who proved to me on the basis of satisfactory evidence to be the person(s) whose name(s) is/are subscribed to the within instrument and acknowledged to me that he/state/blacy executed the same in his/bace/blace apacity(ies), and that by his/bacer to be the instrument the person(s), or the entity upon behalf of which the person(s) acted, executed the instrument.

I certify under PENALTY OF PERJURY under the laws of the State of California that the foregoing paragraph is true and correct.



Signature Signature of Notar Public

Place Notary Seal Above

. . .

BRIGID LOPEZ Notary Public - California Orange County

Commission # 2444630

My Comm. Expires May 2, 2027

OPTIONAL

Though this section is optional, completing this information can deter alteration of the document or fraudulent reattachment of this form to an unintended document.

| | f Document: | Docur | ment Date: |
|--|---|--|-----------------------------|
| Number of Pages: Signer(s) Other Than | | n Named Above: _ | |
| Signer's Name: Corporate O Partner – Individual | Claimed by Signer(s) fficer — Title(s): Limited | Corporate Off Partner — Individual | icer — Title(s): Limited |
| Signer Is Representing: | | Signer Is Repres | senting: |

©2014 National Notary Association • www.NationalNotary.org • 1-800-US NOTARY (1-800-876-6827) Item #5907



This Power of Attorney limits the acts of those named herein, and they have no authority to bind the Company except in the manner and to the extent herein stated.

> Liberty Mutual Insurance Company The Ohio Casualty Insurance Company West American Insurance Company

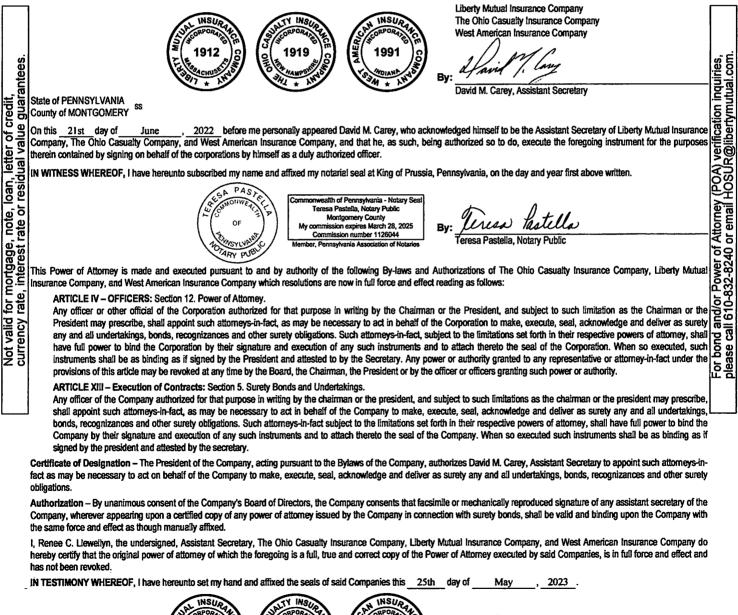
Certificate No: 8208193-971991

POWER OF ATTORNEY

KNOWN ALL PERSONS BY THESE PRESENTS: That The Ohio Casualty Insurance Company is a corporation duly organized under the laws of the State of New Hampshire, that Liberty Mutual Insurance Company is a corporation duly organized under the laws of the State of Massachusetts, and West American Insurance Company is a corporation duly organized under the laws of the State of Indiana (herein collectively called the "Companies"), pursuant to and by authority herein set forth, does hereby name, constitute and appoint, <u>Brian A.</u> McGoldrick, Brigid Lopez, Evett Lam, Marisella Rivera

all of the city of <u>Placentia</u> state of <u>CA</u> each individually if there be more than one named, its true and lawful attorney-in-fact to make, execute, seal, acknowledge and deliver, for and on its behalf as surety and as its act and deed, any and all undertakings, bonds, recognizances and other surety obligations, in pursuance of these presents and shall be as binding upon the Companies as if they have been duly signed by the president and attested by the secretary of the Companies in their own proper persons.

IN WITNESS WHEREOF, this Power of Attorney has been subscribed by an authorized officer or official of the Companies and the corporate seals of the Companies have been affixed thereto this 21st day of June , 2022 .



LINSURATION CONTRACTOR IN THE CONTRACTOR INTO THE CONTRACTOR IN THE CONTRACTOR INTERVENCE. INTERVENCE INTO THE CONTRACTOR INTERVENCE. INTERVENCE INTERVENCE INTO THE CONTRACTOR INTERVENCE. INTERVENCE INTO THE CONTRACTOR INTERVENCE. INTERVENCE INTERVENCE I

LMS-12873 LMIC OCIC WAIC Multi Co 02/21

ATTACHMENTS

ATTACHMENT A

SCOPE OF WORK

SCOPE OF WORK

- 1. SCOPE OF WORK: Slurry Seal Group 2322 involves furnishing all labor, materials, equipment, services, and construction related to slurry seal work on existing paved roadways in various areas throughout the City of San Diego. The work includes: placement of rubber polymer modified slurry (RPMS), crack sealing, removal of humps & pavement irregularities, asphalt mill and pave, and digouts, pavement base repairs, milling and disposal of pavement fabric, development of a QA/QC plan that includes inspection and testing for asphalt and slurry work, replacing traffic signal detection loops and stub outs, adjusting existing City manhole frames and covers to grade, raising appurtenances to grade (water, sewer), raising survey monuments to grade, reconstructing survey monument boxes, street and sidewalk sweeping, removal and replacement of existing thermoplastic striping and markings/legends, implementation of new striping plans, traffic control drawings & permits, weed abatement, storm drain inlet protection, installation of inlet markings, sediment control, and possible night and weekend work. All work would occur within the public right-of-way (paved streets) or previously disturbed non-sensitive areas only, and outside of the City's Multiple Habitat Planning Area (MHPA). No sensitive vegetation would be impacted or removed. Storm Water Best Management Practices (BMPs) for erosion control preventing discharge, as well as Traffic Control Plan (TCP) would be implemented throughout construction.
 - **1.1.** The Work shall be performed in accordance with:
 - **1.1.1.** The Notice Inviting Bids, **Appendix J**, and the Striping and Signage plans provided in the link below, inclusive:
 - a) Appendix J List of Proposed Work
 - b) <u>https://drive.google.com/drive/folders/1Y9U97UV56gZ1g8rP25sKimn</u> BGqzCUpZl?usp=sharing
- 2. LOCATION OF WORK: The location of the Work is as follows:

See Appendix E – Overall Location Map and Appendix F - Resurfacing Limit Maps.

3. CONTRACT TIME: The Contract Time for completion of the Work shall be **110 Working Days**.

ATTACHMENT B

RESERVED

ATTACHMENT C

EQUAL OPPORTUNITY CONTRACTING PROGRAM

EQUAL OPPORTUNITY CONTRACTING PROGRAM (EOCP)

SECTION A - GENERAL REQUIREMENTS

A. INTRODUCTION.

- 1. This document sets forth the following specifications:
 - a) The City's general EOCP requirements for all Construction Contracts.
 - b) Special Provisions for Contracts subject to SLBE and ELBE requirements only.
- 2. Additional requirements may apply for state or federally funded projects.
- 3. These requirements shall be included as Contract provisions for all Subcontracts.
- 4. The City specified forms, instructions, and guides are available for download from the EOCP's web site at: <u>http://www.sandiego.gov/eoc/forms/index.shtml</u>

B. GENERAL.

- 1. The City of San Diego promotes equal employment and subcontracting opportunities.
- 2. The City is committed to ensuring that taxpayer dollars spent on public Contracts are not paid to businesses that practice discrimination in employment or subcontracting.
- 3. The City encourages all companies seeking to do business with the City to share this commitment.

C. DEFINITIONS.

- 1. For the purpose of these requirements: Terms "Bid" and "Proposal", "Bidder" and "Proposer", "Subcontractor" and "Subconsultant", "Contractor" and "Consultant", "Contractor" and "Prime Contractor", "Consultant" and "Professional Service Provider", "Suppliers" and "Vendors", "Suppliers" and "Dealers", and "Suppliers" and "Manufacturers" may have been used interchangeably.
- 2. The following definitions apply:
 - a) **Emerging Business Enterprise (EBE)** A for-profit business that is independently owned and operated; that is not a subsidiary or franchise of another business and whose gross annual receipts do not exceed the amount set by the City Manager and that meets all other criteria set forth in regulations implementing Municipal Code Chapter 2, Article 2, Division 36. The City Manager shall review the threshold amount for EBEs on an annual basis and adjust as necessary to reflect changes in the marketplace.
 - b) **Emerging Local Business Enterprise (ELBE)** A Local Business Enterprise that is also an Emerging Business Enterprise.

- c) **Minority Business Enterprise (MBE)** A certified business that is at least fifty-one percent (51%) owned by one or more minority individuals, or, in the case of a publicly owned business at least fifty-one percent (51%) of the stock is owned by one or more minority individuals; and (2) whose daily business operations are managed and directed by one or more minorities owners. Minorities include the groups with the following ethnic origins: African, Asian Pacific, Asian Subcontinent, Hispanic, Native Alaskan, Native American, and Native Hawaiian.
- d) **Women Business Enterprise (WBE)** A certified business that is at least fifty-one percent (51%) owned by a woman or women, or, in the case of a publicly owned business at least fifty-one percent (51%) of the stock is owned by one or more women; and (2) whose daily business operations are managed and directed by one or more women owners.
- e) **Disadvantaged Business Enterprise (DBE)** a certified business that is at least fifty-one percent (51%) owned by socially and economically disadvantaged individuals, or, in the case of a publicly owned business at least fifty-one percent (51%) of the stock is owned by one or more socially and economically disadvantaged individuals; and (2) whose daily business operations are managed and directed by one or more socially and economically disadvantaged owners.
- f) Disabled Veteran Business Enterprise (DVBE) A certified business that is at least fifty-one percent (51%) owned by one or more disabled veterans; and (2) business operations must be managed and controlled by one or more disabled veterans. Disabled Veteran is a veteran of the U.S. military, naval, or air service; the veteran must have a service-connected disability of at least 10% or more; and the veteran must reside in California.
- g) **Other Business Enterprise (OBE)** Any business which does not otherwise qualify as a Minority, Woman, Disadvantaged, or Disabled Veteran Business Enterprise.
- h) Small Business Enterprise (SBE) A for-profit business that is independently owned and operated; that is not a subsidiary or franchise of another business and whose gross annual receipts do not exceed the amount set by the City Manager and that meets all other criteria set forth in regulations implementing Municipal Code Chapter 2, Article 2, Division 36. The City Manager shall review the threshold amount for SBEs on an annual basis and adjust as necessary to reflect changes in the marketplace. A business certified as a Micro Business (MB) or a Disabled Veteran Business Enterprise (DVBE) by the State of California and that has provided proof of such certification to the City Manager shall be deemed to be an SBE.

i) **Small Local Business Enterprise (SLBE)** - A Local Business Enterprise that is also a Small Business Enterprise.

D. CITY'S EQUAL OPPORTUNITY COMMITMENT.

1. Nondiscrimination in Contracting Ordinance.

a) You, your Subcontractors, and Suppliers shall comply with the requirements of the City's Nondiscrimination in Contracting Ordinance, San Diego Municipal Code §§22.3501 through 22.3517.

You shall not discriminate on the basis of race, gender, gender expression, gender identity, religion, national origin, ethnicity, sexual orientation, age, or disability in the solicitation, selection, hiring, or treatment of subcontractors, vendors, or suppliers. You shall provide equal opportunity for Subcontractors to participate in subcontracting opportunities. You understand and agree that the violation of this clause shall be considered a material breach of the Contract and may result in Contract termination, debarment, or other sanctions.

You shall include the foregoing clause in all Contracts between you and your Subcontractors and Suppliers.

- b) **Disclosure of Discrimination Complaints.** As part of its Bid or Proposal, you shall provide to the City a list of all instances within the past 10 years where a complaint was filed or pending against you in a legal or administrative proceeding alleging that you discriminated against your employees, Subcontractors, vendors, or suppliers, and a description of the status or resolution of that complaint, including any remedial action taken.
- c) Upon the City's request, You agree to provide to the City, within 60 Calendar Days, a truthful and complete list of the names of all Subcontractors and Suppliers that you have used in the past 5 years on any of your Contracts that were undertaken within the San Diego County, including the total dollar amount paid by you for each Subcontract or supply Contract.
- d) You further agree to fully cooperate in any investigation conducted by the City pursuant to the City's Nondiscrimination in Contracting Ordinance, Municipal Code §§22.3501 through 22.3517. You understand and agree that violation of this clause shall be considered a material breach of the Contract and may result in remedies being ordered against you up to and including contract termination, debarment, and other sanctions for the violation of the provisions of the Nondiscrimination in Contracting Ordinance. You further understand and agree that the procedures, remedies, and sanctions provided for in the Nondiscrimination in Contracting Ordinance apply only to violations of the Ordinance.

E. EQUAL EMPLOYMENT OPPORTUNITY OUTREACH PROGRAM.

1. You, your Subcontractors, and Suppliers shall comply with the City's Equal Employment Opportunity Outreach Program, San Diego Municipal Code §§22.2701 through 22.2707.

You shall not discriminate against any employee or applicant for employment on any basis prohibited by law. You shall provide equal opportunity in all employment practices. You shall ensure that your Subcontractors comply with this program. Nothing in this section shall be interpreted to hold you liable for any discriminatory practices of your Subcontractors.

You shall include the foregoing clause in all Contracts between you and your Subcontractors and Suppliers.

- 2. If the Contract is competitively solicited, the selected Bidder shall submit a Work Force Report (Form BB05) within 10 Working Days after receipt by the Bidder to the City for approval as specified in the Notice of Intent to Award letter.
- 3. The selected Bidder shall submit an Equal Employment Opportunity Plan if a Work Force Report is submitted and if the City determines that there are under-representations when compared to County Labor Force Availability data.
- 4. If the selected Bidder submits an Equal Employment Opportunity Plan, it shall include the following assurances:
 - a) You shall maintain a working environment free of discrimination, harassment, intimidation, and coercion at all Sites and in all facilities at which your employees are assigned to Work.
 - b) You shall review your EEO Policy annually with all on-Site supervisors involved in employment decisions.
 - c) You shall disseminate and review your EEO Policy with all employees at least once a year, post the policy statement and EEO posters on all company bulletin boards and job sites, and document every dissemination, review, and posting with a written record to identify the time, place, employees present, subject matter, and disposition of meetings.
 - d) You shall review, at least annually, all supervisors' adherence to and performance under the EEO Policy and maintain written documentation of these reviews.
 - e) You shall discuss your EEO Policy Statement with Subcontractors with whom you anticipate doing business, including the EEO Policy Statement in your Subcontracts, and provide such documentation to the City upon request.

- f) You shall document and maintain a record of all Bid solicitations and outreach efforts to and from Subcontractors, contractor associations, and other business associations.
- g) You shall disseminate your EEO Policy externally through various media, including the media of people of color and women, in advertisements to recruit. Maintain files documenting these efforts and provide copies of these advertisements to the City upon request.
- h) You shall disseminate your EEO Policy to union and community organizations.
- You shall provide immediate written notification to the City when any union referral process has impeded your efforts to maintain your EEO Policy.
- j) You shall maintain a current list of recruitment sources, including those outreaching to people of color and women, and provide written notification of employment opportunities to these recruitment sources with a record of the organizations' responses.
- k) You shall maintain a current file of names, addresses and phone numbers of each walk-in applicant, including people of color and women, and referrals from unions, recruitment sources, or community organizations with a description of the employment action taken.
- I) You shall encourage all present employees, including people of color and women employees, to recruit others.
- m) You shall maintain all employment selection process information with records of all tests and other selection criteria.
- n) You shall develop and maintain documentation for on-the-job training opportunities, participate in training programs, or both for all of your employees, including people of color and women, and establish apprenticeship, trainee, and upgrade programs relevant to your employment needs.
- You shall conduct, at least annually, an inventory and evaluation of all employees for promotional opportunities and encourage all employees to seek and prepare appropriately for such opportunities.
- p) You shall ensure that the company's working environment and activities are non-segregated except for providing separate or singleuser toilets and necessary changing facilities to assure privacy between the sexes.

F. SUBCONTRACTING.

1. The City encourages all eligible business enterprises to participate in City contracts as a Contractor, Subcontractor, and joint venture partner with you, your Subcontractors, or your Suppliers. You are encouraged to take positive steps to diversify and expand your Subcontractor solicitation base and to offer

subcontracting opportunities to all eligible business firms including SLBEs, ELBEs, MBEs, WBEs, DBEs, DVBEs, and OBEs.

- 2. For Subcontractor participation level requirements, see the Contract Documents where applicable.
- 3. For the purposes of achieving the mandatory Subcontractor participation percentages, City percentage calculations will not account for the following:
 - a) "Field Orders" and "City Contingency" Bid items.
 - b) Alternate Bid items.
 - c) Allowance Bid items designated as "EOC Type II".
- 4. Allowance Bid items designated as "EOC Type I" will be considered as part of the Base Bid and will be included in the percentage calculation.
- 5. Each joint venture partner shall be responsible for a clearly defined Scope of Work. In addition, an agreement shall be submitted and signed by all parties identifying the extent to which each joint venture partner shares in ownership, control, management, risk, and profits of the joint venture.

G. LISTS OF SUBCONTRACTORS AND SUPPLIERS.

- 1. You shall comply with the Subletting and Subcontracting Fair Practices Act, Public Contract Code §§4100 through 4113, inclusive.
- 2. You shall list all Subcontractors who will receive more than 0.5% of the total Bid amount or \$10,000, whichever is greater on the form provided in the Contract Documents (Subcontractors list).
- 3. The Subcontractors list shall include the Subcontractor's name, telephone number including area code, physical address, Scope of Work, the dollar amount of the proposed Subcontract, the California contractor license number, the Public Works contractor registration number issued pursuant to Section 1725.5 of the Labor Code, and the Subcontractor's certification status with the name of the certifying agency.
- 4. The listed Subcontractor shall be appropriately licensed pursuant to Contractor License Laws.
- 5. For Design-Build Contracts, refer to the RFQ and RFP for each Project or Task Order.

H. SUBCONTRACTOR AND SUPPLIER SUBSTITUTIONS.

- 1. Listed Subcontractors and Suppliers shall not be substituted without the Express authorization of the City or its duly authorized agent.
- 2. Request for Subcontractor or Supplier substitution shall be made in writing to Purchasing & Contracting Department, Public Works Division, Attention Contract Specialist, 1200 3rd Ave., Suite 200, MS 56P, San Diego, CA 92101 with a copy to the Engineer.

- 3. The request shall include a thorough explanation of the reason(s) for the substitution, including dollar amounts and a letter from each substituted Subcontractor or Supplier stating that they (the Subcontractors or Suppliers) release all interest in working on the Project and written confirmation from the new Subcontractor or Supplier stating that they agree to work on the Project along with the dollar value of the Work to be performed.
- 4. Written approval of the substitution request shall be received by you or from the City or its authorized officer prior to any unlisted Subcontractor or Supplier performing Work on the Project.
- 5. Substitution of Subcontractors and Suppliers without authorization shall subject you to those penalties set forth in Public Contract Code §4110.
- 6. Requests for Supplier substitution shall be made in writing at least 10 Days prior to the provision of materials, supplies, or services by the proposed Supplier and shall include proof of written notice to the originally listed Supplier of the proposed substitution.
- 7. A Contractor whose Bid is accepted shall not:
 - a) Substitute a person as Subcontractor or Supplier in place of the Subcontractor or Supplier listed in the original bid, except that the City, or it's duly authorized officer, may consent to the substitution of another person as a Subcontractor or Supplier in any of the following situations:
 - i. When the Subcontractor or Supplier listed in the Bid, after having a reasonable opportunity to do so, fails or refuses to execute a written Contract for the scope of work specified in the subcontractor's bid and at the price specified in the subcontractor's bid, when that written contract, based upon the general terms, conditions, plans, and specifications for the project involved or the terms of the subcontractor's written bid, is presented to the subcontractor by the prime contractor.
 - ii. When the listed Subcontractor or Supplier becomes insolvent or the subject of an order for relief in bankruptcy.
 - iii. When the listed Subcontractor or Supplier fails or refuses to perform his or her subcontract.
 - iv. When the listed Subcontractor fails or refuses to meet bond requirements as set forth in Public Contract Code §4108.
 - v. When you demonstrate to the City or it's duly authorized officer, subject to the provisions set forth in Public Contract Code §4107.5, that the name of the Subcontractor was listed as the result of an inadvertent clerical error.
 - vi. When the listed Subcontractor is not licensed pursuant to Contractor License Law.

- vii. When the City, or it's duly authorized officer, determines that the Work performed by the listed Subcontractor or that the materials or supplies provided by the listed Supplier are substantially unsatisfactory and not in substantial accordance with the Plans and specifications or that the Subcontractor or Supplier is substantially delaying or disrupting the progress of the Work.
- viii. When the listed Subcontractor is ineligible to work on a public works project pursuant to §§1777.1 or 1777.7 of the Labor Code.
- ix. When the City or its duly authorized agent determines that the listed Subcontractor is not a responsible contractor.
- b) Permit a Contract to be voluntarily assigned or transferred or allow it to be performed by anyone other than the original Subcontractor, Supplier listed in the original Bid without the consent of the City, or it's duly authorized officer.
- c) Other than in the performance of "Change Orders" causing changes or deviations from the Contract, sublet or subcontract any portion of the Work, or contract for materials or supplies in excess of 0.5% of your total bid or \$10,000, whichever is greater, as to which his or her original Bid did not designate a Subcontractor or Supplier.
- 8. Following receipt of notice from you of the proposed substitution of a Subcontractor or Supplier, the listed Subcontractor or Supplier who has been so notified shall have 5 Working Days within which to submit written objections to the substitution to the Contract Specialist with a copy to the Engineer. Failure to file these written objections shall constitute the listed Subcontractor or Supplier's consent to the substitution. If written objections are filed, the City shall give notice in writing of at least 5 Working Days to the listed Subcontractor or Supplier of a hearing by the City on your request for substitution.

I. PROMPT PAYMENT.

- 1. You or your Subcontractors shall pay to any subcontractor, not later than 7 Calendar Days of receipt of each progress payment, unless otherwise agreed to in writing, the respective amounts allowed you on account of the Work performed by the Subcontractors, to the extent of each Subcontractor's interest therein. In cases of Subcontractor performance deficiencies, you shall make written notice of any withholding to the Subcontractor with a copy to the Contracts Specialist. Upon correction of the deficiency, you shall pay the Subcontractor the amount previously withheld within 14 Calendar Days after payment by the City.
- 2. Any violation of California Business and Professions Code, §7108.5 concerning prompt payment to Subcontractors shall subject the violating Contractor or

Subcontractor to the penalties, sanctions, and other remedies of that section. This requirement shall not be construed to limit or impair any contractual, administrative, or judicial remedies otherwise available to you or your Subcontractor in the event of a dispute involving late payment or nonpayment by the Prime Contractor, deficient subcontract performance, or noncompliance by a Subcontractor.

J. PROMPT PAYMENT OF FUNDS WITHHELD TO SUBCONTRACTORS.

- 1. The City will hold retention from you and will make prompt and regular incremental acceptances of portions, as determined by the Engineer, of the Work and pay retention to you based on these acceptances.
- 2. You or your Subcontractors shall return all monies withheld in retention from a Subcontractor within 30 Calendar Days after receiving payment for Work satisfactorily completed and accepted including incremental acceptances of portions of the Work by the City.
- 3. Federal law (49CFR26.29) requires that any delay or postponement of payment over 30 Calendar Days may take place only for good cause and with the City's prior written approval. Any violation of this provision by you or your Subcontractor shall subject you or your Subcontractor to the penalties, sanctions, and other remedies specified in §7108.5 of the Business and Professions Code.
- 4. These requirements shall not be construed to limit or impair any contractual, administrative, or judicial remedies otherwise available to you or your Subcontractor in the event of a dispute involving late payment or nonpayment by you, deficient subcontract performance, or noncompliance by a Subcontractor.

K. CERTIFICATION.

- 1. The City accepts certifications of DBE, DVBE, MBE, SMBE, SWBE, or WBE by any of the following certifying agencies:
 - a) Current certification by the State of California Department of Transportation (CALTRANS) as DBE, SMBE, or SWBE.
 - b) Current MBE, WBE, or DVBE certification from the California Public Utilities Commission.
 - c) DVBE certification is received from the State of California's Department of General Services, Office of Small and Minority Business.
 - d) Current certification by the City of Los Angles as DBE, WBE, or MBE.
 - e) Subcontractors' valid proof of certification status (copies of MBE, WBE, DBE, or DVBE certifications) shall be submitted as required.

L. CONTRACT RECORDS AND REPORTS.

- 1. You shall maintain records of all subcontracts and invoices from your Subcontractors and Suppliers for work on this project. Records shall show name, telephone number including area code, and business address of each Subcontractor, Supplier, and joint venture partner, and the total amount actually paid to each firm. Project relevant records, regardless of tier, may be periodically reviewed by the City.
- 2. You shall retain all records, books, papers, and documents pertinent to the Contract for a period of not less than 5 years after Notice of Completion and allow access to said records by the City's authorized representatives.
- 3. You shall submit the following reports using the City's web-based contract compliance (Prism® portal):
 - a. **Monthly Payment.** You shall submit Monthly Payment Reporting by the 10th day of the subsequent month. Incomplete and/or delinquent reporting may cause payment delays, non-payment of invoices, or both.
- 4. The records maintained under item 1, described above, shall be consolidated into a Final Summary Report, certified as correct by an authorized representative of the Contractor. The Final Summary Report shall include all subcontracting activities and be sent to the EOCP Program Manager prior to Acceptance. Failure to comply may result in assessment of liquidated damages or withholding of retention. The City will review and verify 100% of subcontract participation reported in the Final Summary Report prior to approval and release of final retention to you. In the event your Subcontractors are owed money for completed Work, the City may authorize payment to subcontractor via a joint check from the withheld retention.

EQUAL OPPORTUNITY CONTRACTING PROGRAM (EOCP)

SECTION B - SLBE-ELBE SUBCONTRACTING REQUIREMENTS

THESE SPECIAL PROVISIONS SUPPLEMENT THE POLICIES AND REQUIREMENTS ESTABLISHED BY THE CITY OF SAN DIEGO EQUAL OPPORTUNITY CONTRACTING PROGRAM SPECIFIED IN THE CITY'S GENERAL EOCP REQUIREMENTS.

A. GENERAL.

- 1. It is the City's policy to encourage greater availability, capacity development, and contract participation by SLBE and ELBE firms in City contracts. This policy is, in part, intended to further the City's compelling interest to stimulate economic development through the support and empowerment of the local community, ensure that it is neither an active nor passive participant in marketplace discrimination, and promote equal opportunity for all segments of the contracting community.
- 2. The City is committed to maximizing subcontracting opportunities for all qualified and available firms.
- 3. This policy applies to City-funded construction contracts. Bidders shall be fully informed of this policy as set forth in these specifications. Mandatory or voluntary subcontracting percentages, Bid Discounts, and restricted competitions are specified in the Contract Documents.
- 4. You shall make subcontracting opportunities available to a broad base of qualified Subcontractors and shall achieve the minimum SLBE-ELBE Subcontractor participation identified for your project.
- 5. Failure to subcontract the specified minimum (mandatory) percentages of the Bid to qualified available SLBE-ELBE Subcontractors will cause a Bid to be rejected as non-responsive unless the Bidder has demonstrated compliance with the affirmative steps as specified in the City's document titled "Small Local Business (SLBE) Program, INSTRUCTIONS FOR BIDDERS COMPLETING THE GOOD FAITH EFFORT SUBMITTAL" and has submitted documentation showing that all required positive efforts were made prior to the Bid submittal due date. The required Good Faith Effort (GFE) documentation shall be submitted to the Contract Specialist. The instructions for completing the good faith effort submittal can be found on the City's website:

https://www.sandiego.gov/sites/default/files/legacy/eoc/pdf/slbegfeinst.pdf

6. The current list of certified SLBE-ELBE firms and information for completing the GFE submittal can be found on the City's EOC Department website:

http://www.sandiego.gov/eoc/programs/slbe.shtml

7. These requirements may be waived, at the City's sole discretion, on projects deemed inappropriate for subcontracting participation.

B. DEFINITIONS.

- 1. The following definitions shall be used in conjunction with these specifications:
 - a) **Bid Discount** Additional inducements or enhancements in the bidding process that are designed to increase the chances for the selection of SLBE firms in competition with other firms.
 - b) Commercially Useful Function An SLBE-ELBE performs a commercially useful function when it is responsible for the execution of the Work and is carrying out its responsibilities by actually performing, managing, and supervising the Work involved. To perform a commercially useful function, the SLBE-ELBE shall also be responsible, with respect to materials and supplies used on the Contract, for negotiating price, determining quantity and quality, ordering the material, and installing (where applicable) and paying for the material itself.

To determine whether an SLBE-ELBE is performing a commercially useful function, an evaluation will be performed of the amount of Work subcontracted, normal industry practices, whether the amount the SLBE-ELBE firm is to be paid under the contract is commensurate with the Work it is actually performing and the SLBE-ELBE credit claimed for its performance of the Work, and other relevant factors. Specifically, an SLBE-ELBE does not perform a commercially useful function if its role is limited to that of an extra participant in a transaction, contract, or project through which funds are passed in order to obtain the appearance of meaningful and useful SLBE-ELBE participation, when in similar transactions in which SLBE-ELBE firms do not participate, there is no such role performed.

- c) **Good Faith Efforts (GFE)** Documentation of the Bidder's intent to comply with SLBE Program goals and procedures included in the City's SLBE Program, Instructions for Completing Good Faith Effort Submittal available from the City's EOCP website or the Contract Specialist.
- d) Independently Owned, Managed, and Operated Ownership of a SLBE-ELBE firm shall be direct, independent, and by individuals only. Business firms that are owned by other businesses or by the principals or owners of other businesses that cannot themselves qualify under the SLBE-ELBE eligibility requirements shall not be eligible to participate in the Program. Moreover, the day-to-day management of the SLBE-ELBE firm shall be direct and independent of the influence of any other businesses that cannot themselves qualify under the SLBE-ELBE eligibility requirements.
- e) **Joint Venture** An association of two or more persons or business entities that is formed for the single purpose of carrying out a single defined business enterprise for which purpose they combine their

capital, efforts, skills, knowledge, or property. Joint ventures shall be established by written agreement to qualify for this program.

- f) **Local Business Enterprise ("LBE")** A firm having a Principal Place of Business and a Significant Employment Presence in San Diego County, California that has been in operation for 12 consecutive months and a valid business tax certificate. This definition is subsumed within the definition of Small Local Business Enterprise.
- g) **Minor Construction Program** A program developed for bidding exclusively among SLBE-ELBE Construction firms.
- h) **Principal Place of Business** A location wherein a firm maintains a physical office and through which it obtains no less than 50% of its overall customers or sales dollars.
- i) **Protégé** A firm that has been approved and is an active participant in the City's Mentor-Protégé Program and that has signed the required program participation agreement and has been assigned a mentor.
- j) **Significant Employee Presence** No less than 25% of a firm's total number of employees are domiciled in San Diego County.

C. SUBCONTRACTOR PARTICIPATION.

- For the purpose of satisfying subcontracting participation requirements, only 1st tier SLBE-ELBE Subcontractors will be recognized as participants in the Contract according to the following criteria:
 - a) For credit to be allowed toward a respective participation level, all listed SLBE-ELBE firms shall have been certified by the Bid due date.
 - b) The Subcontractor shall perform a commercially useful function for credit to be allowed toward subcontractor participation levels. The Subcontractor shall be required by you to be responsible for the execution of a distinct element of the Work and shall carry out its responsibility by actually performing and supervising its own workforce.
 - c) If the Bidder is seeking the recognition of materials, supplies, or both towards achieving any mandatory subcontracting participation level, the Bidder shall indicate on Form AA40 Named Equipment/Material Supplier List with the Bid the following:
 - i. If the materials or supplies are obtained from a SLBE-ELBE manufacturer, the Bidder will receive 100% of the cost of the materials or supplies toward SLBE participation. For the purposes of counting SLBE-ELBE participation, a manufacturer is a firm that operates or maintains a factory or establishment that produces, on the premises, the materials, supplies, articles, or equipment required under the Contract and of the general character described by the specifications.

- ii. If the materials or supplies are obtained from a SLBE-ELBE supplier, the Bidder will receive 60% of the cost of the materials or supplies toward SLBE participation. For the purposes of counting SLBE-ELBE participation a Supplier is a firm that owns, operates, or maintains a store, warehouse, or other establishment in which the materials, supplies, articles or equipment of the general character described by the specifications and required under the Contract are bought, kept in stock, and regularly sold or leased to the public in the usual course of business. To be a supplier, the firm shall be an established, regular business that engages, as its principal business and under its own name, in the purchase and sale or lease of the products in question. A person may be a supplier in such bulk items as petroleum products, steel, cement, gravel, stone, or asphalt without owning, operating, or maintaining a place of business if the person both owns and operates distribution equipment for the products. Any supplementing of the suppliers' own distribution equipment shall be by a long-term lease agreement and shall not be on an ad hoc or contract-by-contract basis.
- iii. If the materials or supplies are obtained from a SLBE-ELBE, which is neither a manufacturer nor a supplier, the entire amount of fees or commissions charged for assistance in the procurement of the materials and supplies, fees or transportation charges for the delivery of materials or supplies required on a job site will be counted toward SLBE-ELBE participation, provided the fees are reasonable and not excessive as compared with fees customarily allowed for similar services. No portion of the cost of the materials and supplies themselves will be counted toward SLBE-ELBE participation.
- d) If the Bidder is seeking the recognition of SLBE-ELBE Trucking towards achieving any mandatory subcontracting participation level, the Bidder shall indicate it on Form AA35 – List of Subcontractors with the Bid. The following factors will be evaluated in determining the credit to be allowed toward the respective participation level:
 - i. The SLBE-ELBE shall be responsible for the management and supervision of the entire trucking operation for which it is getting credit on a particular Contract and there shall not be a contrived arrangement for the purpose of counting SLBE-ELBE participation.
 - ii. The SLBE-ELBE shall itself own and operate at least 1 fully licensed, insured, and operational truck used on the Contract.

- iii. The SLBE-ELBE receives credit for the total value of the transportation services it provides on the Contract using trucks it owns, insures, and operates using drivers it employs.
- iv. The SLBE-ELBE may lease trucks from another SLBE-ELBE firm including an owner-operator who is certified as a SLBE-ELBE. The SLBE-ELBE who leases trucks from another SLBE-ELBE receives credit for the total value of the transportation services the lessee SLBE-ELBE provides on the contract.
- v. The SLBE-ELBE may also lease trucks from a non-SLBE-ELBE firm, including an owner-operator. The SLBE-ELBE who leases trucks from a non-SLBE-ELBE is entitled to credit for the total value of transportation services provided by non-SLBE-ELBE lessees not to exceed the value of transportation services provided by SLBE-ELBE owned trucks on the contract. Additional participation by non-SLBE-ELBE lessees receive credit only for the fee or commission it receives as a result of the lease arrangement.
- vi. A lease shall indicate that the SLBE-ELBE has exclusive use of and control over the truck. This does not preclude the leased truck from working for others during the term of the lease with the consent of the SLBE-ELBE so long as the lease gives the SLBE-ELBE absolute priority for use of the leased truck.

D. SLBE-ELBE SUBCONTRACTOR PARTICIPATION PERCENTAGES.

- 1. Contracts valued at \$1,500,000 and above will be considered Major Public Works Contracts and will include a mandatory Subcontractor participation requirement for SLBE–ELBE firms.
 - a) The Bidder shall achieve the mandatory Subcontractor participation requirement or demonstrate GFE.
 - b) The Bidders shall indicate the participation on Forms AA35 List of Subcontractors and AA40 - Named Equipment/Material Supplier List as applicable regardless of the dollar value.
 - c) An SLBE-ELBE Bidder may count its own participation toward achieving the mandatory goal as long as the SLBE-ELBE Bidder performs 51% of the Contract Price.
- 2. Contracts Valued over \$1,000,000 and under \$1,500,000 will also be considered Major Public Works Contracts and will include the mandatory subcontractor participation requirements described above and the following:
 - a) 5% bid discount for SLBE-ELBE firms.
 - b) Non-certified Contractor will receive 5% bid discount if they achieve the specified mandatory Subcontracting participations.

- c) Bid discounts shall not apply if the award will result in a total contract cost of \$50,000 in excess of the apparent lowest Bid.
- d) In the event of a tie bid between a SLBE-ELBE Bidder and a non-SLBE-ELBE Bidder, the SLBE-ELBE Bidder will be awarded the Contract.
- e) In the event of a tie bid between a discounted Bid and a nondiscounted Bid, the discounted Bid will be awarded the Contract.
- 3. Contracts valued over \$500,000 up to \$1,000,000 will be considered Minor Public Works Contracts and will be awarded through a competitive Bid process open only to City certified SLBE-ELBE firms. If there are no bidders or no responsible bidders, the Contract will be made available to all Bidders and will be subject to requirements listed in items 1 and 2 for Major Public Works Contracts above.
- 4. Contracts valued at \$500,000 and below will also be considered Minor Public Works Contracts and will be awarded through a competitive bid process open only to City certified ELBEs unless there are less than 2 firms available at which it will be awarded through a competitive process open only to the City certified SLBE-ELBE firms. If there are no bidders or no responsible bidders, the Contract will be made available to all Bidders and subject to requirements listed in items 1 and 2 for Major Public Works Contracts above.

E. JOINT VENTURES.

- 1. The City may allow for Joint Venture bid discounts on some Contracts. Contracts that allow for Joint Venture bid discounts will be designated in Bid documents. A firm that is bidding or competing for City Contracts may partner with a certified SLBE or ELBE to compete for Contracts as a Joint Venture.
- 2. A Joint Venture shall be between two entities with the same discipline or license as required by the City. Joint ventures will receive bid discounts depending on the SLBE or ELBE percentage of participation. To be eligible for a discount, a Joint Venture Agreement shall be approved by the City at the time of Bid submittal. The maximum allowable discount shall be 5%. The parties shall agree to enter in the relationship for the life of the projects.
- 3. Joint Venture shall submit a Joint Venture Management Plan, a Joint Venture Agreement, or both at least 2 weeks prior to the Bid due date. Copies of the Joint Venture applications are available upon request to the Contract Specialist. Each agreement or management plan shall include the following:
 - a) Detailed explanation of the financial contribution for each partner.
 - b) List of personnel and equipment used by each partner.
 - c) Detailed breakdown of the responsibilities of each partner.
 - d) Explanation of how the profits and losses will be distributed.
 - e) Description of the bonding capacity of each partner.
 - f) Management or incentive fees available for any one of the partners (if any).

- 4. Each Joint Venture partner shall perform a Commercially Useful Function. An SLBE or ELBE that relies on the resources and personnel of a non-SLBE or ELBE firm will not be deemed to perform a Commercially Useful Function.
- 5. Each Joint Venture partner shall possess licenses appropriate for the discipline for which a proposal is being submitted. If a Joint Venture is bidding on a single trade project, at the time of bid submittal, each Joint Venture partner shall possess the requisite specialty license for that trade bid.
- 6. The SLBE or ELBE partner shall clearly define the portion of the Work to be performed. This Work shall be of the similar type of Work the SLBE or ELBE partner performs in the normal course of its business. The Joint Venture Participation Form shall specify the Bid items to be performed by each individual Joint Venture partner. Lump sum Joint Venture participation shall not be acceptable.
- 7. Responsibilities of the SLBE or ELBE Joint Venture Partner:
 - a) The SLBE or ELBE partner shall share in the control, management responsibilities, risks and profits of the Joint Venture in proportion with the level of participation in the project.
 - b) The SLBE or ELBE partner shall perform Work that is commensurate with its experience.
 - c) The SLBE or ELBE partner shall use its own employees and equipment to perform its portion of the Work.
 - d) The Joint Venture as a whole shall perform Bid items that equal or exceed 50% of the Contract Price, excluding the cost of manufactured items, in order to be eligible for a Joint Venture discount.

F. MAINTAINING PARTICIPATION LEVELS.

- 1. Credit and preference points are earned based on the level of participation proposed prior to the award of the Contract. Once the Project begins you shall achieve and maintain the SLBE-ELBE participation levels for which credit and preference points were earned. You shall maintain the SLBE-ELBE percentages indicated at the Award of Contract and throughout the Contract Time.
- 2. If the City modifies the original Scope of Work, you shall make reasonable efforts to maintain the SLBE-ELBE participation for which creditor preference points were earned. If participation levels will be reduced, approval shall be received from the City prior to making changes.
- 3. You shall notify and obtain written approval from the City in advance of any reduction in subcontract scope, termination, or substitution for a designated SLBE-ELBE Subcontractor. Failure to do so shall constitute a material breach of the Contract.
- 4. If you fail to maintain the SLBE-ELBE participation listed at the time the Contract is awarded and have not received prior approval from the City, the

City may declare you in default and will be considered grounds for debarment under Chapter 2, Article 2, Division 8, of the San Diego Municipal Code.

G. SUBCONTRACTING EFFORTS REVIEW AND EVALUATION.

- 1. Documentation of your subcontracting efforts will be reviewed by EOCP to verify that you made subcontracting opportunities available to a broad base of qualified Subcontractors, negotiated in good faith with interested Subcontractors, and did not reject any bid for unlawful discriminatory reasons. The EOCP review is based on the federal "Six Good Faith Efforts" model.
- 2. The GFEs are required methods to ensure that all ELBE and SLBE firms have had the opportunity to compete for the City's Public Works procurements. The Six Good Faith Efforts, also known as affirmative steps, attract and utilize ELBE and SLBE firms:
 - a) Ensure ELBE firms are made aware of contracting opportunities to the fullest extent practicable through outreach and recruitment activities.
 - b) Make information of forthcoming opportunities available to SLBE-ELBE firms and arrange time for Contracts and establish delivery schedules, where requirements permit, in a way that encourages and facilitates participation by SLBE-ELBE firms in the competitive process. This includes posting solicitations for Bids or proposals to SLBE-ELBE firms for a minimum of 10 Working Days before the Bid or Proposal due date.
 - c) Consider in the contracting process whether firms competing for large Contracts could subcontract with SLBE-ELBE firms.
 - d) Encourage contracting with a consortium of ELBE-SLBE firms when a Contract is too large for one of these firms to handle individually.
 - e) Use the services and assistance of the City's EOC Office and the SLBE-ELBE Directory.
 - f) If you award subcontracts, require your Subcontractors to take the steps listed above.

H. GOOD FAITH EFFORT DOCUMENTATION.

 If the specified SLBE-ELBE Subcontractor participation percentages are not met, you shall submit information necessary to establish that adequate GFEs were taken to meet the Contract Subcontractor participation percentages. See the City's document titled "Small Local Business (SLBE) Program, INSTRUCTIONS FOR BIDDERS COMPLETING THE GOOD FAITH EFFORT SUBMITTAL." The instructions for completing the good faith effort submittal can be found on the City's website:

https://www.sandiego.gov/sites/default/files/legacy/eoc/pdf/slbegfeinst.pdf

I. SUBCONTRACTOR SUBSTITUTION.

1. Evidence of fraud or discrimination in the substitution of Subcontractors will result in sanctions including assessment of penalty fines, termination of Contract, or debarment. This section does not replace applicable California Public Contract Code.

J. FALSIFICATION OF SUB-AGREEMENT AND FRAUD.

1. Falsification or misrepresentation of a sub-agreement as to company name, Contract amount or actual Work performed by Subcontractors, or any falsification or fraud on the part your submission of documentation and forms pursuant to this program, will result in sanctions against you including assessment of penalty fines, termination of the Contract, or debarment. Instances of falsification or fraud which are indicative of an attempt by you to avoid subcontracting with certain categories of Subcontractors on the basis of race, gender, gender expression, gender identity, religion, national origin, ethnicity, sexual orientation, age, or disability shall be referred to the Equal Opportunity Contracting Program's Investigative Unit for possible violations of Article 2, Division 35 of the City Administrative Code, §§22.3501 et seq. (Nondiscrimination in Contracting).

K. RESOURCES.

1. The current list of certified SLBE-ELBE firms and information for completing the GFE submittal can be found on the City's EOC Department website:

http://www.sandiego.gov/eoc/programs/slbe.shtml

ATTACHMENT D

PREVAILING WAGE

PREVAILING WAGE

- 1. **PREVAILING WAGE RATES:** Pursuant to San Diego Municipal Code section 22.3019, construction, alteration, demolition, repair and maintenance work performed under this Contract is subject to State prevailing wage laws. For construction work performed under this Contract cumulatively exceeding \$25,000 and for alteration, demolition, repair and maintenance work performed under this Contract cumulatively exceeding \$15,000, the Contractor and its subcontractors shall comply with State prevailing wage laws including, but not limited to, the requirements listed below.
 - **1.1. Compliance with Prevailing Wage Requirements.** Pursuant to sections 1720 through 1861 of the California Labor Code, the Contractor and its subcontractors shall ensure that all workers who perform work under this Contract are paid not less than the prevailing rate of per diem wages as determined by the Director of the California Department of Industrial Relations (DIR). This includes work performed during the design and preconstruction phases of construction including, but not limited to, inspection and land surveying work.
 - **1.1.1.** Copies of such prevailing rate of per diem wages are on file at the City and are available for inspection to any interested party on request. Copies of the prevailing rate of per diem wages also may be found at <u>http://www.dir.ca.gov/OPRL/DPreWageDetermination.htm</u>. Contractor and its subcontractors shall post a copy of the prevailing rate of per diem wages determination at each job site and shall make them available to any interested party upon request.
 - **1.1.2.** The wage rates determined by the DIR refer to expiration dates. If the published wage rate does not refer to a predetermined wage rate to be paid after the expiration date, then the published rate of wage shall be in effect for the life of this Contract. If the published wage rate refers to a predetermined wage rate to become effective upon expiration of the published wage rate and the predetermined wage rate is on file with the DIR, such predetermined wage rate shall become effective on the date following the expiration date and shall apply to this Contract in the same manner as if it had been published in said publication. If the predetermined wage rate refers to one or more additional expiration dates with additional predetermined wage rates, which expiration date of the previous wage rate. If the last of such predetermined wage rates expires during the life of this Contract, such wage rate shall apply to the balance of the Contract.
 - **1.2. Penalties for Violations.** Contractor and its subcontractors shall comply with California Labor Code section 1775 in the event a worker is paid less than the prevailing wage rate for the work or craft in which the worker is employed. This shall be in addition to any other applicable penalties allowed under Labor Code sections 1720 1861.

- **1.3. Payroll Records.** Contractor and its subcontractors shall comply with California Labor Code section 1776, which generally requires keeping accurate payroll records, verifying and certifying payroll records, and making them available for inspection. Contractor shall require its subcontractors to also comply with section 1776. Contractor and its subcontractors shall submit weekly certified payroll records online via the City's web-based Labor Compliance Program. Contractor is responsible for ensuring its subcontractors submit certified payroll records to the City.
 - **1.3.1.** Contractor and their subcontractors shall also furnish records specified in Labor Code section 1776 directly to the Labor Commissioner in the manner required by Labor Code section 1771.4.
- **1.4. Apprentices.** Contractor and its subcontractors shall comply with California Labor Code sections 1777.5, 1777.6 and 1777.7 concerning the employment and wages of apprentices. Contractor is held responsible for the compliance of their subcontractors with sections 1777.5, 1777.6 and 1777.7.
- **1.5. Working Hours.** Contractor and their subcontractors shall comply with California Labor Code sections 1810 through 1815, including but not limited to: (i) restrict working hours on public works contracts to eight hours a day and forty hours a week, unless all hours worked in excess of 8 hours per day are compensated at not less than 1½ times the basic rate of pay; and (ii) specify penalties to be imposed on contractors and subcontractors of \$25 per worker per day for each day the worker works more than 8 hours per day and 40 hours per week in violation of California Labor Code sections1810 through 1815.
- **1.6. Required Provisions for Subcontracts.** Contractor shall include at a minimum a copy of the following provisions in any contract they enter into with a subcontractor: California Labor Code sections 1771, 1771.1, 1775, 1776, 1777.5, 1810, 1813, 1815, 1860 and 1861.
- **1.7.** Labor Code Section 1861 Certification. Contractor in accordance with California Labor Code section 3700 is required to secure the payment of compensation of its employees and by signing this Contract, Contractor certifies that "I am aware of the provisions of Section 3700 of the California Labor Code which require every employer to be insured against liability for workers' compensation or to undertake self-insurance in accordance with the provisions of that code, and I will comply with such provisions before commencing the performance of the work of this Contract."
- **1.8.** Labor Compliance Program. The City has its own Labor Compliance Program authorized in August 2011 by the DIR. The City will withhold contract payments when payroll records are delinquent or deemed inadequate by the City or other governmental entity, or it has been established after an investigation by the City or other governmental entity that underpayment(s) have occurred. For questions or assistance, please contact the City of San Diego's Prevailing Wage Unit at 858-627-3200.

- **1.9. Contractor and Subcontractor Registration Requirements.** This project is subject to compliance monitoring and enforcement by the DIR. A contractor or subcontractor shall not be qualified to bid on, be listed in a bid or proposal, subject to the requirements of section 4104 of the Public Contract Code, or engage in the performance of any contract for public work, unless currently registered and qualified to perform public work pursuant to Labor Code section 1725.5 It is not a violation of this section for an unregistered contractor to submit a bid that is authorized by Section 7029.1 of the Business and Professions code or by Section 10164 or 20103.5 of the Public Contract Code, provided the contractor is registered to perform public work pursuant to Section 1725.5 at the time the contract is awarded.
 - **1.9.1.** A Contractor's inadvertent error in listing a subcontractor who is not registered pursuant to Labor Code section 1725.5 in response to a solicitation shall not be grounds for filing a bid protest or grounds for considering the bid non-responsive provided that any of the following apply: (1) the subcontractor is registered prior to bid opening; (2) within twenty-four hours after the bid opening, the subcontractor is registered and has paid the penalty registration fee specified in Labor Code section 1725.5; or (3) the subcontractor is replaced by another registered subcontractor pursuant to Public Contract Code section 4107.
 - **1.9.2.** By submitting a bid or proposal to the City, Contractor is certifying that he or she has verified that all subcontractors used on this public work project are registered with the DIR in compliance with Labor Code sections 1771.1 and 1725.5, and Contractor shall provide proof of registration for themselves and all listed subcontractors to the City at the time of bid or proposal due date or upon request.
- **1.10. Stop Order.** For Contractor or its subcontractors engaging in the performance of any public work contract without having been registered in violation of Labor Code sections 1725.5 or 1771.1, the Labor Commissioner shall issue and serve a stop order prohibiting the use of the unregistered contractors or unregistered subcontractor(s) on ALL public works until the unregistered contractor or unregistered subcontractor(s) is registered. Failure to observe a stop order is a misdemeanor.
- **1.11.** List of all Subcontractors. The Contractor shall provide the list of subcontractors (regardless of tier), along with their DIR registration numbers, utilized on this Contract prior to any work being performed; and the Contractor shall provide a complete list of all subcontractors with each invoice. Additionally, Contractor shall provide the City with a complete list of all subcontractors (regardless of tier) utilized on this contract within ten working days of the completion of the contract, along with their DIR registration numbers. The City shall withhold final payment to Construction Management Professional until at least thirty (30) days after this information is provided to the City.
- **1.12. Exemptions for Small Projects.** There are limited exemptions for installation, alteration, demolition, or repair work done on projects of \$25,000 or less. The Contractor shall still comply with Labor Code sections 1720 et. seq. The only recognized exemptions are listed below:

- **1.12.1.** Registration. The Contractor will not be required to register with the DIR for small projects. (Labor Code section 1771.1).
- **1.12.2.** Certified Payroll Records. The records required in Labor Code section 1776 shall be required to be kept and submitted to the City of San Diego, but will not be required to be submitted online with the DIR directly. The Contractor will need to keep those records for at least three years following the completion of the Contract. (Labor Code section 1771.4).
- **1.12.3.** List of all Subcontractors. The Contractor shall not be required to hire only registered subcontractors and is exempt from submitting the list of all subcontractors that is required in section 1.11. above. (Labor code section 1773.3).

ATTACHMENT E

SUPPLEMENTARY SPECIAL PROVISIONS

SUPPLEMENTARY SPECIAL PROVISIONS

The following Supplementary Special Provisions (SSP) modifies the following documents:

- 1. The **2021 Edition** of the Standard Specifications for Public Works Construction (The "GREENBOOK").
- 2. The **2021 Edition** of the City of San Diego Standard Specifications for Public Works Construction (The "WHITEBOOK"), including the following:
 - a) General Provisions (A) for all Construction Contracts.

SECTION 1 – GENERAL, TERMS, DEFINITIONS, ABBREVIATIONS, UNITS OF MEASURE, AND SYMBOLS

1-2 TERMS AND DEFINITIONS. To the "WHITEBOOK":

To item 47, "Holiday", ADD the following:

| Holiday | Observed On |
|------------|-------------|
| Juneteenth | June 19 |

To the "WHITEBOOK", item 55, "Normal Working Hours", DELETE in its entirety and SUBSTITUTE with the following:

Normal Working Hours - Normal Working Hours shall be **8:30 AM – 3:30 PM**, Monday through Friday, inclusive. Saturdays, Sundays, and City Holidays are excluded. Unless otherwise specified on the Traffic Control Permits.

SECTION 2 – SCOPE OF THE WORK

2-7 CHANGES INITIATED BY THE AGENCY.

- **2-7.1 General.** To the "WHITEBOOK", DELETE in its entirety and SUBSTITUTE with the following:
 - 1. The Engineer may substitute specific sites for asphalt overlay or slurry seal due to utility or construction conflicts or urgent community needs, the Engineer will adjust the location provided in the Contract Documents as needed.
 - 2. The location list provided in the Contract Documents will be adjusted by the City as needed to match the Bid Quantities at no additional cost to the City.
 - 3. The Bid quantities are for estimating purposes only and will vary due to continued deterioration of the streets, such as streets quantified as having no tons of AC required, may in fact need AC repair (see 301-1.6).

SECTION 3 – CONTROL OF THE WORK

- **3-2 SELF-PERFORMANCE.** To the "GREENBOOK", DELETE in its entirety and SUBSTITUTE with the following:
 - 1. You shall perform, with your own organization, Contract Work amounting to at least **50%** of the Base Bid.
- **3-8.7 Contractor's Quality Control Plan (QCP).** To the "WHITEBOOK", item 1, DELETE in its entirety and SUBSTITUTE with the following:
 - 1. You shall establish, implement, and maintain an effective Quality Control Plan (QCP) to perform quality control inspection and testing for all items of paving and slurry seal work required by the Contract Documents, including those performed by subcontractors and material suppliers.

To the "WHITEBOOK", ADD the following:

- The establishment and implementation of a Quality Control Plan (QCP), as defined in the standard specifications, shall be required for this Contract. See example in Appendix G - Sample Contractor's Daily Quality Control Inspection Report.
- 8. The Contractor's Quality Control Plan shall be subject to approval by the Engineer.
- 9. Additions and Alterations to the Contractor's Quality Control Plan may be requested at the direction of the Engineer. The request for Additions and Alterations to the Contractor's Quality Control Plan will be made to the Contractor in writing by the Engineer. Submission of Additions and Alterations to the Contractor's Quality Control Plan Shall be submitted within 5 business days from the date the requests for Additions and Alterations is made by the Engineer.
- 10. Additions and Alterations to the Contractor's Quality Control Plan shall be subject to approval by the Engineer.
- 11. The Contractor shall ensure that all items of Work, regardless of their inclusion in or omission from the Contractor's Quality Control Plan, conform to the Contract Document.
- 12. Payments for the Contractor's Quality Control Plan and all testing associated with it shall be included in the Contract Price.
- 13. No additional Payment shall be made for additions and Alterations to the Contractor's Quality Control Plan.
- **3-12.1 General.** To the "WHITEBOOK", item 2, DELETE in its entirety and SUBSTITUTE with the following:
 - 2. You shall provide a PM-10 certified self-loading mortorized street sweeper equipped with a functional water spray system for this project.

To the "WHITEBOOK", ADD the following:

- 3. You shall sweep all paved areas within the Work site and all paved haul routes as specified below:
 - a) Prior to Slurry Seal Application
 - b) As directed by the Engineer

If these requirements would require you to sweep on a Holiday or Weekend, then you shall sweep the next available Working Day prior to that Holiday or Weekend.

3-13.1.2 Walkthrough and Punchlist Procedure. To the "WHITEBOOK", ADD the following:

10. When a comment from the Punchlist is disputed, you shall submit in writing justification for the dispute writing 15 days of receiving Punchlist.

SECTION 4 - CONTROL OF MATERIALS

4-6 TRADE NAMES. To the "WHITEBOOK", ADD the following:

 You shall submit your list of proposed substitutions for an "equal" item no later than 5 Working Days after the issuance of the Notice of Intent to Award and on the City's Product Submittal Form available at:

https://www.sandiego.gov/ecp/edocref/

SECTION 5 - LEGAL RELATIONS AND RESPONSIBILITIES

5-4 INSURANCE. To the "GREENBOOK", DELETE in its entirety and SUBSTITUTE with the following:

5-4 INSURANCE.

1. The insurance provisions herein shall not be construed to limit your indemnity and defense duties set forth in the Contract.

5-4.1 Policies and Procedures.

- 1. You shall procure the insurance described below, at your sole cost and expense, to provide coverage against claims for loss including injuries to persons or damage to property, which may arise out of or in connection with the performance of the Work by you, your agents, representatives, officers, employees or Subcontractors.
- 2. Insurance coverage for property damage resulting from your operations is on a replacement cost valuation. The market value will not be accepted.

- 3. You shall maintain this insurance as required by this Contract and at all times thereafter when you are correcting, removing, or replacing Work in accordance with this Contract. Your duties under the Contract, including your indemnity obligations, are not limited to the insurance coverage required by this Contract.
- 4. If you maintain broader coverage or higher limits than the minimums shown below, City requires and shall be entitled to the broader coverage or the higher limits maintained by you. Any available insurance proceeds in excess of the specified minimum limits of insurance and coverage shall be available to City.
- 5. Your payment for insurance shall be included in the Contract Price you bid. You are not entitled to any additional payment from the City to cover your insurance, unless the City specifically agrees to payment in writing. Do not begin any Work under this Contract or allow any Subcontractors to begin work, until you have provided, and the City has approved, all required insurance.
- 6. Policies of insurance shall provide that the City is entitled to 30 days advance written notice of cancellation or non-renewal of the policy or 10 days advance written notice for cancellation due to non-payment of premium. Maintenance of specified insurance coverage is a material element of the Contract. Your failure to maintain or renew coverage and to provide evidence of renewal during the term of the Contract may be treated by the City as a material breach of the Contract.

5-4.2 Types of Insurance.

5-4.2.1 General Liability Insurance.

- 1. Commercial General Liability Insurance shall be written on the current version of the ISO Occurrence form CG 00 01 07 98 or an equivalent form providing coverage at least as broad.
- 2. The policy shall cover liability arising from premises and operations, XCU (explosions, underground, and collapse), independent contractors, products/completed operations, personal injury and advertising injury, bodily injury, property damage, and liability assumed under an insured's contract (including the tort liability of another assumed in a business contract).
- 3. There shall be no endorsement or modification limiting the scope of coverage for either "insured vs. insured" claims or contractual liability. You shall maintain the same or equivalent insurance for at least 10 years following completion of the Work.

4. All costs of defense shall be outside the policy limits. Policy coverage shall be in liability limits of not less than the following:

| General Annual Aggregate Limit | Limits of Liability |
|---|---------------------|
| Other than Products/Completed Operations | \$10,000,000 |
| Products/Completed Operations Aggregate Limit | \$10,000,000 |
| Personal Injury Limit | \$5,000,000 |
| Each Occurrence | \$5,000,000 |

5-4.2.2 Commercial Automobile Liability Insurance.

- 1. You shall provide a policy or policies of Commercial Automobile Liability Insurance written on the current version of the ISO form CA 00 01 12 90 or later version or equivalent form providing coverage at least as broad in the amount of \$1,000,000 combined single limit per accident, covering bodily injury and property damage for owned, non-owned, and hired automobiles ("Any Auto").
- 2. All costs of defense shall be outside the limits of the policy.

5-4.2.3 Workers' Compensation Insurance and Employers Liability Insurance.

- 1. In accordance with the provisions of California Labor Code section 3700, you shall provide, at your expense, Workers' Compensation Insurance and Employers Liability Insurance to protect you against all claims under applicable state workers' compensation laws. The City, its elected officials, and employees will not be responsible for any claims in law or equity occasioned by your failure to comply with this requirement.
- 2. Statutory Limits shall be provided for Workers' Compensation Insurance as required by the state of California, and Employer's Liability Insurance with limits of no less than \$1,000,000 per accident for bodily injury or disease.
- 3. By signing and returning the Contract, you certify that you are aware of the provisions of California's Workers' Compensation laws, including Labor Code section 3700, which requires every employer to be insured against liability for workers' compensation or to undertake self-insurance, and that you will comply with these provisions before commencing the Work..
- **5-4.3 Rating Requirements.** Except for the State Compensation Insurance Fund, all insurance required by this Contract shall be carried only by responsible insurance companies with a rating of, or equivalent to, at least "A-, VI" by A.M. Best Company, that are authorized by the California Insurance Commissioner to do business in the state of California, and that have been approved by the City.

5-4.3.1 Non-Admitted Carriers. The City will accept insurance provided by non-admitted, "surplus lines" carriers only if the carrier is authorized to do business in the state of California and is included on the List of Approved Surplus Lines Insurers (LASLI list).

All policies of insurance carried by non-admitted carriers shall be subject to all of the requirements for policies of insurance provided by admitted carriers described in this Contract.

5-4.4 Evidence of Insurance. You shall furnish the City with original Certificates of Insurance, including all required amendatory endorsements (or copies of the applicable policy language effecting coverage required by this clause), prior to your commencement of Work under this Contract. In addition, The City reserves the right to require complete, certified copies of all required insurance policies, including endorsements, required by these specifications, at any time.

5-4.5 Policy Endorsements.

5-4.5.1 Commercial General Liability Insurance.

- **5-4.5.1.1** Additional Insured. To the fullest extent permitted by law and consistent with the limiting provisions set forth at California Civil Code section 2782, California Insurance Code section 11580.04, and any applicable successor statutes limiting indemnification of public agencies that bind the City, the policy or policies shall be endorsed to include as an Additional Insured the City and its respective elected officials, officers, employees, agents, and representatives, with respect to liability arising out of:
 - i. Ongoing operations performed by you or on your behalf,
 - ii. your products,
 - iii. your work, e.g., your completed operations performed by you or on your behalf, or
 - iv. premises owned, leased, controlled, or used by you.
- **5-4.5.1.2 Primary and Non-Contributory Coverage.** The policy shall be endorsed to provide that the coverage with respect to operations, including the completed operations, if appropriate, of the Named Insured is primary to any insurance or self-insurance of the City and its elected officials, officers, employees, agents and representatives. Further, it shall provide that any insurance maintained by the City and its elected officials, officers, employees, shall be in excess of your insurance and shall not contribute to it.
- **5-4.5.1.3 Project General Aggregate Limit.** The policy or policies shall be endorsed to provide a Designated Construction Project General Aggregate Limit that will apply only to the Work. Only claims payments which arise from the Work shall reduce the Designated Construction Project General Aggregate Limit. The Designated Construction Project General Aggregate Limit. The Designated Construction Project General Aggregate Limit that will provide for the products-completed operations hazard.

5-4.5.2 Workers' Compensation Insurance and Employers Liability Insurance.

- **5-4.5.2.1 Waiver of Subrogation.** The policy or policies shall be endorsed to provide that the insurer will waive all rights of subrogation against the City and its respective elected officials, officers, employees, agents, and representatives for losses paid under the terms of the policy or policies and which arise from Work performed by the Named Insured for the City.
- **5-4.6** Deductibles and Self-Insured Retentions. You shall disclose deductibles and selfinsured retentions to the City at the time the evidence of insurance is provided. The City may require you to purchase coverage with a lower retention or provide proof of ability to pay losses and related investigations, claim administration, and defense expenses within the retention. The policy language shall provide, or be endorsed to provide, that the self-insured retention may be satisfied by either the named insured or City.
- **5-4.7 Reservation of Rights.** The City reserves the right, from time to time, to review your insurance coverage, limits, deductibles, and self-insured retentions to determine if they are acceptable to the City. The City will reimburse you, without overhead, profit, or any other markup, for the cost of additional premium for any coverage requested by the Engineer, but not required by this Contract.
- **5-4.8** Notice of Changes to Insurance. You shall notify the City, in writing, 30 days prior to any material change to the policies of insurance provided under this Contract. This written notice is in addition to the requirements of paragraph 6 of Section 5-4.1.
- **5-4.9 Excess Insurance.** Policies providing excess coverage shall follow the form of the primary policy or policies, including, all endorsements.

5-10 COMMUNITY OUTREACH.

- **5-10.2.1 Public Notice by Contractor.** To the "WHITEBOOK", items 2 and 3, DELETE in their entirety and SUBSTITUTE the following:
 - 2. No Less than 5 Working Days in advance of Project construction activities, you shall notify all critical facilities, businesses, institutions, property owners, residents, or other impacted stakeholders with a minimum 300-foot (90 m) radius of the project. Verbal and writing notifications shall be sent to critical facilities (including but not limited to police stations, fire stations, hospitals, and schools). A copy of written notifications sent to any critical facility shall be sent to the Resident Engineer. You shall keep records of the people contracted along with the dates of notifications, and shall provide the record to the Engineer upon request.
 - 3. Furnish and distribute public notices in the form of door hangers using the City's format to all occupants and/or property owners along streets:
 - a) You shall distribute an Advanced Construction Notice as shown in **Appendix I Advanced Construction Notice** where work is to be performed at least 5 Working Days before starting construction or survey activities or impacting the community as approved by the Resident Engineer.

 b) You shall distribute notices in the form of door hangers, which outlines the anticipated dates of slurry seal as shown in Appendix H – Sample of Public Notice for (SB1) Funded Only, at least 72 hours in advance of the Scheduled resurfacing as approved by the Engineer.

To the "WHITEBOOK", ADD the following:

- Door hangers shall include the funding source if project is funded in part by State Gas Tax Revenue (SB1). See Appendix H - Sample of Public Notice (SB1 FUNDED ONLY).
- 10. You shall coordinate with schools within a minimum 300-foot radius of the Project construction activities. You shall notify school staff of any planned street closures and/or detours that may impact regular school operations (pick-ups, drops offs, events, etc.)

No work shall be scheduled in the vicinity of a school during the first week of school or graduation days.

11. You shall coordinate with apartment complexes and/or condominiums within a minimum 300-foot radius of the project construction activities. You shall notify property management of any planned street closure and/or detours that may impact residents.

SECTION 6 - PROSECUTION AND PROGRESS OF THE WORK

- 6-1.1 Construction Schedule. To the "WHITEBOOK", ADD the following:
 - 3. Refer to the Sample City Invoice materials in **Appendix D Sample City Invoice with Cash Flow Forecast** and use the format shown.
- 6-1.3 Work Outside Normal Working Hours. To the "WHITEBOOK", ADD the following:
 - 4. The following locations may require Night Work:
 - a) Carroll Canyon Rd
 - b) Carroll Rd
 - c) Granite Ridge Dr
 - d) Hillery Dr
 - e) Lebon Dr
 - f) West Canyon Av
- **6-1.3.1 Payment.** To the "WHITEBOOK", ADD the following.
 - 2. The payment for any work outside normal working hours, including weekend work and night work, shall be done at no additional cost to the City.
 - 3. Payment for any work outside normal working hours, including weekend work and night work, shall be included in the Contract Price.

6-2.1 Moratoriums. To the "WHITEBOOK", ADD the following:

- 3. Do not Work in the areas where there is currently a moratorium issued by the City. The areas subject to moratorium are listed below:
 - a) Summer Moratorium near Beach areas from Memorial Day to Labor Day (inclusive).

ADD:

6-6.1.1 Environmental Document.

- The City of San Diego has prepared a Notice of Exemption for Slurry Seal Group 2322 (Approval of the Fiscal Year 2023 Road Maintenance and Rehabilitation Account (RMRA) Project List: Slurry Seal Group 2322), IO No. 21005218, as referenced in the Contract Appendix. You shall comply with all requirements of the Notice of Exemption as set forth in Appendix A.
- 2. Compliance with the City's environmental document shall be included in the Contract Price, unless separate bid items have been provided.

SECTION 7 – MEASUREMENT AND PAYMENT

- **7-2.1** Schedule of Values (SOV). To the "WHITEBOOK", item 1 DELETE in its entirety and SUBSTITUTE with the following:
 - 1. You shall submit an SOV for the lump sum Bid Items below to the Engineer for review and approval at the Pre-construction meeting:
 - a) Remove, Replace & Install Traffic Striping, Markers, Markings, and Devices.
 - b) Traffic Control and Working Drawings
- **7-3.8 Eliminated Items.** To the "GREENBOOK", DELETE in its entirety and SUBSTITUTE with the following:
 - 1. Should any Bid items, except Bid Items listed in item 2 of this section, be eliminated in its entirety, payment will be made to the Contractor for its actual costs incurred in connection with the eliminated item prior to notification in writing from the Engineer so stating its elimination.
 - 2. If eliminated in their entirety, no payment will be made for actual costs incurred in connection with the following eliminated items:
 - a) "Crushed Miscellaneous Base"
 - b) "Asphalt Concrete with Pavement Fabric Material"
 - c) "Raise Appurtenance to Grade (Water, Sewer)"
 - d) "Adjust Existing Manhole Frame and Cover to Grade"

- e) "Adjust Existing Survey Monument to Grade"
- f) "Reconstruct Survey Monument Box"
- g) "Survey Monument Lids"
- h) "Crack Seal"
- i) "Removal of Humps, Lumps, and Pavement Irregularities"
- j) "Traffic Signal Loop and Appurtenance Replacement"
- k) "Detector Lead in Cable"
- 3. If material conforming to the Plans and Specifications is ordered for use in the eliminated items prior to the date of notification of elimination by the Engineer, and if the order for that material cannot be canceled, payment will be made to you for the actual cost of the material. In this case, the material shall become the property of the City and payment will be made to you for actual costs for any further handling. If the material is returnable, the material shall be returned, and payment will be made to you for actual cost of charges made by the supplier for handling and returning the material.
- **7-3.11 Compensation Adjustments for Price Index Fluctuations.** To the "WHITEBOOK", item 2, DELETE in its entirety and SUBSTITUTE with the following:
 - 2. The compensation for paving asphalt shall be increased or decreased for paving asphalt price fluctuations in accordance with 9-1.07 "Compensation Adjustments for Price Index Fluctuations" in the Caltrans Standard Specifications.

To the "WHITEBOOK", ADD the following:

5. This Contract **is** subject to the provisions of The "WHITEBOOK" for Compensation Adjustments for Price Index Fluctuations for paving asphalt.

SECTION 203 - BITUMINOUS MATERIALS

- **203-6.3.1 General.** To the "WHITEBOOK", item 1, DELETE in its entirety and SUBSTITUTE with the following:
 - 1. You shall submit for approval, mix designs for III-C2-PG 64-10 (1/2") and III-B3-PG 64-10 (3/4") asphalt concrete. Asphalt concrete mix designs shall be submitted to the City Materials Testing Laboratory for approval.

SECTION 301 – SUBGRADE PREPARATION, TREATED MATERIALS, AND PLACEMENT OF BASE MATERIALS

- **301-1.6 Preparatory Repair Work.** To the "WHITEBOOK", DELETE in its entirety and SUBSTITUTE with the following:
 - 1. Prior to the application of slurry, the Contractor shall complete all necessary preparation and repair work to the road segment as specified in the Special Provisions and Contract Documents or as directed by the engineer.

- 2. No preparatory asphalt work shall be done when the atmospheric temperature is below 50 °F or during unsuitable weather.
- 3. Preparatory Work shall include tree trimming, weed abatement, weed spraying, crack sealing, asphalt repair, base repair, removal of humps and pavement irregularities, removal of raised pavement markers, removal of pavement markings, and any other work and as specified in the Special Provisions and Contract Documents or as directed by the Engineer.
- 4. Preparatory crack sealing shall occur after the completion of asphalt pavement repair and base repair operations. At the end of each day the Contractor shall submit to the Engineer an itemized list of crack seal work completed. The list shall include the location of the work and the exact quantity of pounds of crack seal placed.
- 5. Existing City manhole frames and covers, appurtenances (water and sewer), and survey monuments to be raised or reconstructed shall be adjusted after the placement of slurry seal or as directed by the Engineer.
- 6. Most areas of damaged asphalt requiring Asphalt Pavement Repair have been marked out in the field as "MP" or "DO" (mill & pave or dig-out). Mill & Paves shall have a minimum depth of 2", and dig-outs, also called base repairs, shall have a minimum depth of 10". Some areas (ie. those uplifted by tree roots) may be marked out in the field as "MP4" and shall have a minimum mill & pave depth of 4".
- 7. The minimum repair area shall be 4 feet by 4 feet regardless of mark out.
- 8. Edges of milled areas shall be cut cleanly.
- 9. Material removed, regardless of removal method, shall be disposed of at a legal site.
- 10. You shall repair marked out areas of distressed asphalt concrete pavement by milling, grinding, or saw cutting to remove damaged areas of pavement in accordance with 404-1, to expose firm and unyielding pavement, base or native. Unyielding pavement will have no visible cracks and unyielding base or native will be properly compacted, as determined by the Engineer. If cracks are visible, then pavement is not unyielding and shall require additional depth be removed. The Contractor shall prepare subgrade as needed and install a maximum of 5" compacted asphalt concrete pavement over compacted base material to be level with adjacent roadway surface.
- 11. If, in order to achieve the minimum specified depth, the base material is exposed, then the existing base material, as well as additional base material shall be compacted to 95% relative compaction to a depth 5" below the finished grade (dig-out).
- 12. Base repairs shall have a minimum depth of 10".

- 13. Compaction tests shall be made to ensure compliance with the specifications. The Engineer will determine when and where the test will occur. If additional base material is required, the Contractor shall use Crushed Miscellaneous Base in accordance with 200-2.4. the base material shall be prepared conforming to 301-1, "Subgrade Preparation."
- 14. Recycled base material shall conform to Crushed Miscellaneous Base Material in accordance with 200-2.4, "Crushed Miscellaneous Aggregate Base."
- 15. Base repairs shall not exceed 15% RAP in content.
- 16. Prior to replacing asphalt, the area shall be cleaned by removing all loose and damaged material, moisture, dirt, and other foreign matter and shall be tack coated in accordance with 302-5.4 "Tack Coat."
- 17. When milling and/or grinding asphalt pavement and the Contractor encounters solid, level unyielding PCC trench caps or appurtenance collars before reaching a minimum depth of 2", then the Contractor shall place enough asphalt concrete pavement to bring the surface to be level with the adjacent roadway.
- 18. The Contractor shall install new asphalt within the repair area or for patches in accordance with 302-5, "ASPHALT CONCRETE PAVEMENT." Asphalt concrete shall be III-B3-PG 64-10 (3/4") and III-C2-PG 64-10 (1/2") in compliance with 203-6, "ASPHALT CONCRETE."
- 19. Following the asphalt placement, the Contractor shall roll the entire area of new asphalt in both directions at least twice. The finished patch shall be level and smooth in compliance with the 302-5.6.2 "Density and Smoothness."
- 20. At the end of each day the Contractor shall submit to the Engineer an itemized list of asphalt pavement and base repair work completed. The list shall include the location of the work, the exact square footage of the repair, tons of asphalt placed, and tons of base material placed.
- 21. The quantities shown in the appendices are based on a street assessment survey and may vary. The Engineer will designate the limits to be removed and prepared and these designated areas shall be considered to take precedence over the areas shown in an Appendix to the Contract Documents.
- **301-1.6.1 Asphalt Patching.** To the "WHITEBOOK", items 1, 2, and 5, DELETE in their entirety and SUBSTITUTE with the following:
 - Miscellaneous asphalt patching shall consist of patching potholes and skin patching other low spots in the pavement that are deeper than ¼" per 302-5.6.2 "Density and Smoothness." These areas are generally smaller and more isolated than those areas in need of mill and pave.

- 2. The areas requiring patching have not been identified in the Contract Documents, nor in the field. The Contractor and/or Engineer shall identify areas that may require patching prior to slurry work to ensure the smoothness and quality of the finished product.
- 5. You shall remove distressed asphalt pavement either by saw cutting or milling to expose firm and unyielding pavement, prepare subgrade (as needed), and install compacted asphalt concrete pavement over prepared subgrade per 301-1, "Subgrade Preparation."
- **301-1.7 Payment.** To the "WHITEBOOK", DELETE in its entirety and SUBSTITUTE with the following:
 - 1. The payment for the preparatory works shall be included in the Contract Unit Bid Item for which preparation works are performed unless it is specified as a separate Bid Item.
 - 2. The areas and quantities shown on the road segments and in the appendices are given only for the Contractor's aid in planning the Work and preparing Bids. The Engineer will designate the limits to be removed and prepared and these designated areas shall be considered to take precedent over the areas shown in an Appendix to the Contract Documents. The quantities shown in the appendices are based on a street assessment survey and may vary. No payment shall be made for areas of over excavation as determined by the Engineer.
 - 3. Asphalt pavement repair, including both mill & paves and base repair dig-outs, required for both mill & paves and base repair dig-outs, shall be paid at the Contract unit price per ton for **"Asphalt Pavement Repair".** No Payment shall be made for areas of over excavation as determined by the Engineer.
 - 4. The payment for preparatory repair asphalt works shall be paid at the Contract Unit Price for **"Asphalt Pavement Repair"** for each ton placed and includes milling, grinding, hauling, disposal or saw cutting of existing pavement, tree trimming, tack coating, compaction, and all other necessary work related to asphalt pavement installation.

No additional payment shall be made for milling, grinding, or saw cutting concrete, pavement fabric, rubberized material, steel reinforcement, or any other material.

- 5. Miscellaneous asphalt patching and tack coat shall be included in the unit price for Bid Item **"Asphalt Pavement Repair"** and no additional payment shall be made therefore regardless of number and location of patches.
- **301-2.4** Measurement and Payment. To the "GREENBOOK", ADD the following:
 - 1. The payment for base repair dig-outs shall be paid at the Contract Unit Price for **"Crushed Miscellaneous Base"**, for each ton placed and includes milling, grinding, excavating, hauling, disposal, or saw cutting of existing pavement, and all other necessary work related to asphalt base repair.

SECTION 302 – ROADWAY RESURFACING

- **302-4.12.2 Application.** To the 'WHITEBOOK'', item 2 subsection (b), ADD the following:
 - iii. Where multiple layers of RPMS are specified, the first layer, regardless of Type, shall be placed 1' from concrete gutters.
- **302-4.12.4 Measurement and Payment.** To the "WHITEBOOK", DELETE in its entirety and SUBSTITUTE with the following:
 - 1. RPMS shall be paid on the square footage of RPMS applied. The measurement of RPMS applied shall be calculated by dividing the weight obtained from Certified Weighmaster Certificates by the spread rate for the type specified. You shall present Weighmaster Certificates for unused material remaining at the completion of the Work at no cost to the City. The payment shall be determined by deducting the amount of unused material from the total amount of material delivered.
 - 2. The payment for RPMS shall be the total square footage used on the project calculated using the method described and shall be paid under the following:

| BID DESCRIPTION | |
|--|----|
| Rubber Polymer Modified Slurry (RPMS) Type I (Bike Lane) | SF |
| Rubber Polymer Modified Slurry (RPMS) Type I (Select Streets) | SF |
| Rubber Polymer Modified Slurry (RPMS) Type I Over Type II | SF |
| Rubber Polymer Modified Slurry (RPMS) Type II (Select Streets) | |
| Rubber Polymer Modified Slurry (RPMS) Type II Over Type III | SF |

- 3. The Bid items for RPMS shall include full compensation for the specified surface preparation not included in other Bid items and shall include the work necessary to construct the RPMS as specified on the Plans. Sweeping, removals, and furnishing the aggregate required for the mix design shall also be included in this Bid item.
- 4. The payment for sampling and testing of RPMS shall be included in the 5 bid items of the Rubber Polymer Slurry listed in the table of item 2.

ADD:

302-4.12.5 Field Sampling and Testing.

- 1. The contractor shall be responsible for sampling and testing of the RPMS mix.
- 2. During the performance of the work, the Contractor shall provide at least 2 field samples, from separate loads, of mixed slurry seal per mixer per day.

- 3. WTAT specimens shall be cast and struck off within 60 seconds of obtaining the sample. WTAT specimens shall not be transported until the slurry seal has set defined by ASTM D3910.
- 4. RPMS field samples shall be tested to conform to the requirements below and Table 302-4.9.1 of the "GREENBOOK.

| TEST | FREQUENCY OF TESTING |
|-------------------------|--------------------------------------|
| Wet Track Abrasion Test | Minimum 2 per day per type per mixer |
| Consistency Test | Minimum 1 per day per type per mixer |
| Extraction Test | Minimum 1 per day per type per mixer |
| Water Content | Minimum 1 per day per type per mixer |

- **302-11** Not Used. To the "GREENBOOK", DELETE in its entirety and SUBSTITUTE with the following:
- **302-15.1 General.** To the "WHITEBOOK", item 1, DELETE in its entirety and SUBSTITUTE with the following:
 - 1. All cracks in asphalt 1/8 inch or wider but no greater than 1 inch wide shall be sealed prior to the application of slurry. You shall seal only transverse, longitudinal, block, or reflective cracks. You shall not seal alligator (fatigue) cracked areas or cracks in PCC.

SECTION 314 - TRAFFIC STRIPING, CURB AND PAVEMENT MARKINGS, AND PAVEMENT MARKERS

314-1 GENERAL. To the "GREENBOOK", ADD the following:

All crosswalks required for this contract shall be in conformance with Standard Drawing SDM-116 for Continental Crosswalks.

The Contractor shall install all traffic striping, pavement markings, pavement markers and devices within 15 calendar days, and no less than 7 calendar days after the last coat of slurry has been applied in accordance with current standards regardless of the existing conditions and installation will include the proposed striping modifications as identified in the Contract Document. All striping modifications shall be coordinated by the Engineer.

Any traffic signage installation as required by the striping plans shall be installed concurrently or prior to the striping installation.

If any striping is removed in the vicinity of a school, the contractor shall re-install all striping prior to the first day of school.

- **314-2.3 Payment.** To the "GREENBOOK", DELETE in its entirety.
- **314-3.3 Payment.** To the "GREENBOOK", DELETE in its entirety.

- **314-4.3.7 Payment.** To the "GREENBOOK", DELETE in its entirety.
- **314-4.4.6 Payment.** To the "GREENBOOK", DELETE in its entirety.
- **314-5.7 Payment.** To the "GREENBOOK", DELETE in its entirety and SUBSTITUTE with the following:
 - 1. All work, materials, labor, costs, and time associated with removing traffic striping, pavement markings and thermoplastics, removal of pavement markers and devices, installing painted traffic striping and markings, installing thermoplastics, installing continental crosswalks, replacement and installation of new pavement markers and devices shall be included in the lump sum bid item for **"Remove, Replace & Install Traffic Striping, Markers, Markings & Devices"** regardless of amount installed.

This bid item also includes payment for the removal of existing traffic striping, pavement markings, and pavement markers for streets requiring striping modifications as indicated below:

- a) Carmel Knolls Dr Striping, Signage, & Electrical Improvement
- b) Carroll Canyon Rd Striping, Signage & Electrical Improvement
- c) Lebon Dr Striping, Signage & Electrical Improvements
- d) Santo Rd Signing, Striping & Electrical Improvement
- 2. All work, material, labor, costs, and time associated with installing painted traffic striping and markings, installing thermoplastics, installing continental crosswalks, removing and installing traffic signage, installing pavement markers and devices, installing channelizers, and installing other markings in accordance with the Striping Plans in the following link:

https://drive.google.com/drive/folders/1Y9U97UV56gZ1g8rP25sKimnBGqzCUpZl?usp=sharing

Payment Shall be included in the lump sum Bid items for each striping modification.

- a) Carmel Knolls Dr Striping, Signage, & Electrical Improvement
- b) Carroll Canyon Rd Striping, Signage & Electrical Improvement
- c) Lebon Dr Striping, Signage & Electrical Improvements
- d) Santo Rd Signing, Striping & Electrical Improvement

SECTION 403 – MANHOLE, SURVEY MONUMENT, AND GATE VALVE FRAMES AND COVERS ADJUSTMENT AND RECONSTRUCTION

403-3 MANHOLES AND GATE VALVES IN ASPHALT CONCRETE PAVEMENT. To the "WHITEBOOK", item 1, DELETE in its entirety and SUBSTITUTE with the following:

1. Manhole, sewer, and water valve covers shall be raised to be level with the surrounding pavement surface when such appurtenance are a minimum of one inch (1") below the final surface elevation after the slurry seal has been placed. Engineer to approve location prior to raising.

Appurtenance extending more than one inch (1") above the road surface shall be marked out as mill & pave and asphalt ramped to smooth transition.

To the "WHITEBOOK", ADD the following:

- 9. Manhole, sewer, and water valve covers shall be raised after the placement of slurry seal.
- **403-4 SURVEY MONUMENTS.** To the "WHITEBOOK", DELETE in its entirety and SUBSTITUTE with the following:
 - 1. The casing and cover for survey monuments shall be adjusted to the new grade using riser rings, when such appurtenances are 1.5" to 3.75" below the final surface elevation, in accordance with Standard Drawing M-10B, "Street Survey Monument Overlay Adjustment" and Standard Drawing M-10C, "Street Survey Monument Notes".
 - 2. The Survey Monument Precast Concrete Pipe Box must be reconstructed in accordance with Standard Drawing M-10B for survey monuments that are greater than 0.5" and less than 1.5" below the final surface elevation or if the lid has been damaged.
 - 3. The Survey Monument Precast Concrete Pipe Box must be reconstructed in accordance with Standard Drawings M-10A and Standard Drawings M-10B for survey monuments that are greater than 3.75" below the final surface elevation.
 - 4. Survey monuments shall be adjusted or reconstructed after the placement of slurry seal.
- **403-5 MEASUREMENT AND PAYMENT.** To the "WHITEBOOK", DELETE in its entirety and SUBSTITUTE with the following:
 - The payment for Raising Appurtenances to Grade, including sewer and water valve covers, all casings, extensions, concrete collars, and any necessary items to complete the work shall be made at the Bid unit "Raise Appurtenance to Grade (Water, Sewer)" for each appurtenance raised.

- The payment for adjusting existing survey monument, including casing, frame, ring, covers, extensions, grout, brick support, sand base and any other material to grade shall be included in the Contract Bid Unit Price for "Adjust Existing Survey Monument to Grade" for each survey monument raised.
- 3. The payment for reconstructing the Survey Monument Precast Concrete Pipe Box, monument casing, frame, ring, covers, extensions, grout, brick support, sand base, and any other material required to reconstruct the survey monument precast concrete pipe box shall be included in the Contract Bid Unit Price for **"Reconstruct Survey Monument Box"** for each the Survey Monument Precast Concrete Pipe box reconstructed.
- 4. The payment for raising sewer and storm drain Manholes to grade, including casings, rings, extensions, concrete collars, asphalt, and any other materials, shall be made at the Bid unit price for **"Adjust Existing Manhole Frame and Cover to Grade"** for each manhole adjusted.
- 5. The payment for replacing Survey Monument Lids shall be made at the Bid unit price **"Survey Monument Lids"** for each lid replacement.

SECTION 404 – COLD MILLING

404-1 GENERAL. To the "WHITEBOOK", ADD the following:

- 8. Edges of milled areas shall be cut cleanly. The outside edges of the milled pavement may have a radius transition on the sides parallel to the cutting drum.
- 9. The presence of roots, pavement fabric, concrete, rubberized material or steel reinforcement within the depth to be cold milled have not been noted, marked out in the field, or quantified.
- 10. All milling shall be performed in such manner as to improve drainage, eliminate ponding, and re-establish gravity flow across intersections.
- 11. Material removed, regardless of removal method, shall be disposed of at a legal site.
- **404-6 COLD MILLING OF COMPOSITE PAVEMENTS.** To the "WHITEBOOK", DELETE in its entirety and SUBSTITUTE with the following:
 - 1. The areas and depths of composite pavement to be cold milled, sawn, or cut have not been identified in the field nor the Contract Documents.
 - 2. Any pavement fabric encountered within the depth to be cold milled shall be disposed of at an approved facility within the jurisdiction of work.

- **404-6.1 Cold Milling of Asphalt Concrete with Pavement Fabric Material.** To the "WHITEBOOK", DELETE in its entirety and SUBSTITUTE with the following:
 - 1. The area of pavement containing pavement fabric has not been measured out in the field, quantified, or identified in the Contract Documents.
 - 2. Any pavement fabric encountered within the depth to be cold milled shall be disposed of at an approved facility within the jurisdiction of work.

404-9 TRAFFIC SIGNAL LOOP DETECTORS. To the "WHITEBOOK", ADD the following:

6. All damaged traffic detector loop and/or other detection systems located within or adjacent to the limits of work shall be replaced after resurfacing and striping. "Q" loops map be required at bike lanes. "E Modified" loops are required at stop bars. You shall install as many loops as necessary to meet current standards.

Loops may be installed in asphalt, concrete or any other material that may be encountered during installation.

- **404-12 PAYMENT.** To the "WHITEBOOK", item 1 and item 4, DELETE in their entirety and SUBSTITUTE with the following:
 - The payment for installation of traffic detector loops and conduits shall be included in the bid item "Traffic Detector Loop Replacement or Conduit Stub Installed" for each loop or conduit installed. No additional payment shall be made for loop, detector, or conduit type.

No additional payment shall be made for milling, grinding, or saw cutting concrete, asphalt pavement fabric, and any other material that may be encountered during the installation.

The payment for cold milling of the existing pavement shall be included in the contract bid unit price for which the milling is required ("Asphalt Pavement Repair", and/or "Crushed Miscellaneous Base"), including hauling and disposal of milled material.

No additional payment shall be made for root pruning, milling, grinding, hauling, disposal or saw cutting concrete, and any other material that may be encountered during the installation.

No additional payment shall be made for the milling and grinding of pavement fabric.

To the "WHITEBOOK", ADD the following:

5. The payment for the hauling and disposal of asphalt pavement and fabric shall be included in the bid item **"Asphalt Concrete with Pavement Fabric Material"** per ton.

Payment for milling, grinding, or saw cutting asphalt pavement fabric shall be made included in the contract bid unit price for which the milling is required ("Asphalt Pavement Repair", and/or "Crushed Miscellaneous Base").

SECTION 601 – TEMPORARY TRAFFIC CONTROL FOR CONSTRUCTION AND MAINTENANCE WORK ZONES

- **601-3.5.1 General.** To the "WHITEBOOK", item 3, DELETE in its entirety and SUBSTITUTE with the following:
 - 3. Temporary "No Parking" and "No Stopping" signs shall be installed **72 hours** before enforcement. Temporary "No Parking" and "No Stopping" signs shall be installed and removed as specified in the Whitebook. Signs shall indicate specific days, dates, and times of restriction. If violations occur, call Police Dispatch 619-531-2000 to enforce the Tow-Aaway notice.
- **601-7 PAYMENT.** To the "WHITEBOOK", item 1 and item 4, DELETE in their entirety and SUBSTITUTE with the following:
 - 1. The payment for traffic control Working Drawings, permits, traffic control Work including any traffic control devices that may be required by the City, shall be included in Lump Sum Bid Item for **"Traffic Control and Working Drawings."**
 - 4. No separate or additional payment shall be made for the following: operation maintenance, repair, or replacement of Temporary Traffic (TTC) zone devices; all traffic control devices, required signs, notices, and detours; Working Drawings, Traffic Control Plans; Labor; and Traffic Control for asphalt pavement repair, slurry seal, striping, loop installation, raising appurtenances (manholes, monuments, valves), or any other material relating to traffic control work.

SECTION 700 – DETECTORS

700-5.1 Vehicle Detectors. To the "WHITEBOOK", ADD the following:

7. Detector lead-in cables shall be installed where new Type 'Q' Detector loops are specified per the provided striping plans.

SECTION 701 – CONSTRUCTION

701-2 PAYMENT. To the "WHITEBOOK", item 5, ADD the following:

u) The payment for furnishing and installing detector lead-in cable connecting new or existing traffic signal loops to controller shall be included in the Bid item **"Detector Lead-in Cable"** per LF installed.

SECTION 1001 - CONSTRUCTION BEST MANAGEMENT PRACTICES (BMPs)

- **GENERAL.** To the "WHITEBOOK", ADD the following:
 - 8. Based on a preliminary assessment by the City, this Contract is subject to **WPCP**.
- **1001-1.11 Post-Construction Requirements.** To the "WHITEBOOK", item 2, DELETE in its entirety and SUBSTITUTE with the following:
 - 2. You shall mark every storm drain inlet within the project boundaries with stenciled inlet markings or imbedded concrete stamps. You shall use stenciled inlet markings on existing inlets and concrete stamps on new inlets. On curb inlets, the concrete stamp or stenciled inlet markings shall be placed on the top of the curb at the inlet roof. On catch basins, the concrete stamp shall be imprinted next to the inlet grate.

To the "WHITEBOOK", ADD the following:

- 5. You shall remove any damaged decal-disk inlet markers.
- 6. You shall comply with the following post-construction requirements: Storm Drain Inlet Markings.
- 7. The stencil shall be approximately 3' x 7-1/4" in size.
- 8. White and blue waterborne traffic paint shall be used for the inlet markings.
- 9. You shall apply a white base with stenciled blue lettering.
- 10. You shall allow sufficient time for the base to dry prior to applying the lettering.
- 11. A copy of the stencil shall be provided at the pre-construction meeting.

1001-4.2 Payment. To the "WHITEBOOK", ADD the following:

- 4. All work, materials, labor, costs, and time associated with installing stenciled inlet marking shall be paid at the unit bid price **"Post-construction Requirements Inlet Markings"** for each stenciled marking installed.
- 5. The unit bid price for **"Post-construction Requirements Inlet Markings"** shall include cost of removal of any decal-disk inlet markers.

SUPPLEMENTARY SPECIAL PROVISIONS

APPENDICES

APPENDIX A

NOTICE OF EXEMPTION

NOTICE OF EXEMPTION

TO: X Recorder County Clerk P.O. Box 1750, MS-A-33 1600 Pacific Hwy, Room 260 San Diego, CA 92101-2422 FROM: City of San Diego Planning Department 9485 Aero Drive, MS 413 San Diego, CA 92123

Office of Planning and Research 1400 Tenth Street, Room 121 Sacramento, CA 95814

<u>PROJECT TITLE</u>: Approval of the Fiscal Year 2023 Road Maintenance and Rehabilitation Account (RMRA) Project List: Slurry Seal Group 2322

<u>PROJECT LOCATION-SPECIFIC</u>: The projects are located in the following Community Planning Areas: Clairemont Mesa, Peninsula, North Park, Uptown, Eastern Area, Encanto, Skyline-Paradise Hills, Southeastern San Diego, Otay Mesa, Otay Mesa-Nestor, San Ysidro, City Heights, College Area, Kensington-Talmadge, Carmel Valley, La Jolla, Torrey Hills, Torrey Pines, University, Miramar Ranch North, Rancho Bernardo, Carmel Mountain Ranch, Rancho Peñasquitos, Torrey Highlands, Kearny Mesa, Mira Mesa, Navajo, Sabre Springs, Linda Vista, Tierrasanta, Pacific Beach, Downtown, Golden Hill, Del Mar Mesa, Serra Mesa, and Mission Valley in Council Districts 1, 2, 3, 4, 5, 6, 7, 8, and 9. See Exhibit A, Location List, for specific locations.

PROJECT LOCATION-CITY/COUNTY: San Diego/San Diego

<u>DESCRIPTION OF NATURE AND PURPOSE OF THE PROJECT</u>: City Council approval of the Fiscal Year 2023 Road Maintenance and Rehabilitation Account project list, which includes Slurry Seal Group 2321, Slurry Seal Group 2322, Slurry Seal Group 2323, Slurry Seal Group 2324, Slurry Seal Group 2325, and Slurry Seal Group 2326 (hereinafter referred to as the "Slurry Seal Group projects"). The proposed action would also authorize the Mayor, or his designee, to advertise, award, and execute six construction contracts for the Slurry Seal Group projects.

The Slurry Seal Group projects involve the application of a slurry seal on roads throughout the City as identified in Exhibit A. The application of a slurry seal, which consists of sand, emulsion and water applied in a thin layer up to 3/8 of an inch thick on a street surface, can protect and preserve the street pavement for approximately 3-7 years. The Slurry Seal Group projects would involve furnishing all labor, materials, equipment, services, and construction related to slurry seal work on existing paved roadways in various areas throughout the City of San Diego. Additional work includes: placement of rubber polymer modified slurry (RPMS), crack sealing, removal of humps and pavement irregularities, asphalt mill and pave, and dig outs, pavement base repairs, replacing traffic signal detection loops and stub outs, adjusting existing City manhole frames and covers to grade, raising survey monuments, street and sidewalk sweeping, removal and replacement of existing thermoplastic striping and markings/legends, traffic control drawings and permits, storm drain inlet protection, installation of inlet markings, sediment control, and possible night and weekend work. All work would occur within the public right of-way (paved streets) or previously disturbed non-sensitive areas only, and outside of the City's Multi-Habitat Planning Area (MHPA). No sensitive vegetation would be impacted or removed. Storm Water Best Management Practices (BMPs) for erosion control preventing discharge, as well as Traffic Control Plan (TCP) would be implemented throughout construction.

NAME OF PUBLIC AGENCY APPROVING PROJECT: City of San Diego

<u>NAME OF PERSON OR AGENCY CARRYING OUT PROJECT</u>: City of San Diego Transportation Department, 2781 Caminito Chollas, San Diego, CA 92105. Contact: Joshua Lahmann, Senior Engineer- Civil. E-mail: <u>JLahmann@sandiego.gov</u>. Phone Number: (619) 527-7509.

EXEMPT STATUS:

() MINISTERIAL() DECLARED EMERGENCY

() EMERGENCY PROJECT

(X) CATEGORICAL EXEMPTION: CEQA Guidelines Section 15301(c) (Existing Facilities)

() STATUTORY EXEMPTION

() COMMON SENSE EXEMPTION

REASONS WHY PROJECT IS EXEMPT:

The City of San Diego conducted an environmental review that determined the project would not have the potential for causing a significant effect on the environment pursuant to CEQA Guidelines Section 15301(c) (Existing Facilities) which consists of the operation, repair, maintenance, permitting, leasing, licensing, or minor alteration of existing public or private structures, facilities, mechanical equipment, or topographical features, involving negligible or no expansion of existing or former use. This includes existing highways and streets, sidewalks, gutters, bicycle and pedestrian trails, and similar facilities (this includes road grading for the purpose of public safety), and other alterations such as the addition of bicycle facilities, including but not limited to bicycle parking, bicycle-share facilities and bicycle lanes, transit improvements such as bus lanes, pedestrian crossings, street trees, and other similar alterations that do not create additional automobile lanes. The exceptions listed in CEQA Guidelines Section 15300.2 would not apply in that no cumulative impacts were identified, no significant effects on the environment were identified, the project is not adjacent to a scenic highway, and no historical resources would be affected by the action.

As to the exception for hazardous materials, there are locations listed on GeoTracker and EnviroStor within 1,000 feet of the public right-of-way. While these locations are listed, the proposed projects would not involve ground disturbance which would expose potential hazardous materials, and as such would not preclude the use of a CEQA exemption pursuant to Section 65962.5 of the Government Code.

| CONTACT PERSON: | Sureena Basra, Associate Planner |
|-----------------|---------------------------------------|
| | City of San Diego Planning Department |
| | 9485 Aero Drive, MS 413 |
| | San Diego, CA 92123 |

IF FILED BY APPLICANT: 1.ATTACH CERTIFIED DOCUMENT OF EXEMPTION FINDING 2.HAS A NOTICE OF EXEMPTION BEEN FILED BY THE PUBLIC AGENCY APPROVING THEPROJECT? (X)YES ()NO

IT IS HEREBY CERTIFIED THAT THE CITY OF SAN DIEGO HAS DETERMINED THE ABOVE ACTIVITY TO BE EXEMPT FROM CEQA.

Elera Pascus

Elena Pascual, Senior Planner City of San Diego Planning Department

<u>5/10/2022</u> Date CHECK ONE: (X)SIGNED BY LEAD AGENCY () SIGNED BY APPLICANT

DATE RECEIVED FOR FILING WITH COUNTY CLERK OR OPR:

<u>ATTACHMENT(S</u>): Exhibit A: City of San Diego – Transportation Department FY 23 Road Maintenance and Rehabilitation Account Project List

FY2023 Road Maintenance and Rehabilitation Account Project List

| Project Title | Segment ID | Street Name | Cross Street 1 | Cross Street 2 | Council | Project Location | Activity | Project Descripton | Estimated Cons | struction Dates | Estimated U (# of ve | | Functional |
|------------------|------------------------|--|-------------------------------|--|----------|--|--|------------------------|--------------------|--------------------|-------------------------|-----|----------------------------|
| rioject nue | Jegment ib | | closs suffer 1 | C1033 54 EE 2 | District | (Community Planning Area) | Adding | roject bescripton | Begin | End | Min | Max | Classification |
| S2321 | SS-003705 | BAYLOR DR | ALCORN PL | AUSTIN DR | 9 | COLLEGE AREA | AC- Surface Treatment (RPMS) | TYPE I/II | 11/2022 | 05/2023 | 3 | 7 | Residential |
| S2321 | SS-003706 | BAYLOR DR | COLLIER AV | ALCORN PL | 9 | COLLEGE AREA | AC- Surface Treatment (RPMS) | TYPE I/II | 11/2022 | 05/2023 | 3 | 7 | Residential |
| S2321 | SS-007617 | COLLIER AV | BAYLOR DR | AUSTIN DR | 9 | COLLEGE AREA | AC- Surface Treatment (RPMS) | TYPE I/II | 11/2022 | 05/2023 | 3 | 7 | Residential |
| \$2321 | SS-007619 | COLLIER AV | ADAMS AV | BAYLOR DR | 9 | COLLEGE AREA | AC- Surface Treatment (RPMS) | TYPE I/II | 11/2022 | 05/2023 | 3 | 7 | Residential |
| S2321 | SS-001186 | 50TH ST | MONROE AV | MADISON AV | 9 | KENSINGTON-TALMADGE | AC- Surface Treatment (RPMS) | TYPE I/II | 11/2022 | 05/2023 | 3 | 7 | Residential |
| \$2321 \$2321 | SS-001187 SS-002272 | 50TH ST ALTADENA AV | EL CAJON BL EL CAJON BL | MONROE AV MONROE AV | 9 | KENSINGTON-TALMADGE KENSINGTON-TALMADGE | AC- Surface Treatment (RPMS) AC- Surface Treatment (RPMS) | TYPE I/II TYPE I/II | 11/2022 11/2022 | 05/2023 05/2023 | 3 | 7 | Residential Residential |
| \$2321 \$2322 | SS-001895 | AIDA ST | TARANTELLA LN | CARMEL KNOLLS DR | 1 | CARMEL VALLEY | AC- Surface Treatment (RPMS) | TYPE I/II | 01/2022 | 06/2023 | 3 | 7 | Residential |
| \$2322 \$2322 | SS-002820 | ARROYO SORRENTO RD | ARROYO SORRENTO PL | BELCOURT PL | 1 | CARMEL VALLEY | AC- Surface Treatment (RPMS) | TYPE II/III | 01/2023 | 06/2023 | 3 | 7 | Prime |
| \$2322 | SS-002822 | ARROYO SORRENTO RD | EL CAM REAL | TIERRA DEL SUR | 1 | CARMEL VALLEY | AC- Surface Treatment (RPMS) | TYPE II/III | 01/2023 | 06/2023 | 3 | 7 | Prime |
| \$2322 | SS-002821 | ARROYO SORRENTO RD | TIERRA DEL SUR | ARROYO SORRENTO PL | 1 | CARMEL VALLEY | AC- Surface Treatment (RPMS) | TYPE II/III | 01/2023 | 06/2023 | 3 | 7 | Prime |
| \$2322 | SS-003287 | AZZURO CT | BELVISTA CT | END | 1 | CARMEL VALLEY | AC- Surface Treatment (RPMS) | TYPE I/II | 01/2023 | 06/2023 | 3 | 7 | Residential |
| S2322 | SS-003288 | AZZURO CT | CARMEL KNOLLS DR | BELVISTA CT | 1 | CARMEL VALLEY | AC- Surface Treatment (RPMS) | TYPE I/II | 01/2023 | 06/2023 | 3 | 7 | Residential |
| S2322 | SS-003965 | BELVISTA CT | AZZURO CT | END | 1 | CARMEL VALLEY | AC- Surface Treatment (RPMS) | TYPE I/II | 01/2023 | 06/2023 | 3 | 7 | Residential |
| S2322 | SS-006348 | CARMEL CANYON RD | CARMEL COUNTRY RD | CARMEL KNOLLS DR | 1 | CARMEL VALLEY | AC- Surface Treatment (RPMS) | TYPE II/III | 01/2023 | 06/2023 | 3 | 7 | Major |
| S2322 | SS-006349 | CARMEL CANYON RD | CARMEL KNOLLS DR | DEL MAR HEIGHTS RD | 1 | CARMEL VALLEY | AC- Surface Treatment (RPMS) | TYPE II/III | 01/2023 | 06/2023 | 3 | 7 | Major |
| S2322 | SS-006403 | CARMEL KNOLLS DR | CARMEL CENTER RD | CREST KNOLLS CT | 1 | CARMEL VALLEY | AC- Surface Treatment (RPMS) | TYPE II/III | 01/2023 | 06/2023 | 3 | 7 | Major |
| S2322 | SS-006402 | CARMEL KNOLLS DR | AZZURO CT | AIDA ST | 1 | CARMEL VALLEY | AC- Surface Treatment (RPMS) | TYPE II/III | 01/2023 | 06/2023 | 3 | 7 | Major |
| S2322 | SS-006401 | CARMEL KNOLLS DR | AIDA ST | CARMEL CANYON RD | 1 | CARMEL VALLEY | AC- Surface Treatment (RPMS) | TYPE II/III | 01/2023 | 06/2023 | 3 | 7 | Major |
| S2322 | SS-006404 | CARMEL KNOLLS DR | CREST KNOLLS CT | AZZURO CT | 1 | CARMEL VALLEY | AC- Surface Treatment (RPMS) | TYPE II/III | 01/2023 | 06/2023 | 3 | 7 | Major |
| S2322 | SS-008236 | CREST KNOLLS CT | BEGIN | CARMEL KNOLLS DR | 1 | CARMEL VALLEY | AC- Surface Treatment (RPMS) | TYPE I/II | 01/2023 | 06/2023 | 3 | 7 | Residential |
| S2322 | SS-030650 | FAIRPORT WY | PACIFIC SHORES WY | EAST OCEAN AIR DR | 1 | CARMEL VALLEY | AC- Surface Treatment (RPMS) | TYPE I/II | 01/2023 | 06/2023 | 3 | 7 | Residential |
| S2322 | SS-030652 | FAIRPORT WY | SHOREPOINTE WY | PACIFIC SHORES WY | 1 | CARMEL VALLEY | AC- Surface Treatment (RPMS) | TYPE I/II | 01/2023 | 06/2023 | 3 | 7 | Residential |
| S2322 | SS-031349 | FAIRPORT WY | OCEAN RIDGE WY | SHOREPOINTE WY | 1 | CARMEL VALLEY | AC- Surface Treatment (RPMS) | TYPE I/II | 01/2023 | 06/2023 | 3 | 7 | Residential |
| \$2322 | SS-030653 | FAIRWIND CT | FAIRWIND WY | END | 1 | CARMEL VALLEY | AC- Surface Treatment (RPMS) | TYPE I/II | 01/2023 | 06/2023 | 3 | 7 | Residential |
| S2322 | SS-030662 | FAIRWIND CT | LONGSHORE WY | FAIRWIND WY | 1 | CARMEL VALLEY | AC- Surface Treatment (RPMS) | TYPE I/II | 01/2023 | 06/2023 | 3 | 7 | Residential |
| S2322 | SS-030655 | FAIRWIND WY | FAIRWIND CT | OCEAN RIDGE WY | 1 | CARMEL VALLEY | AC- Surface Treatment (RPMS) AC- Surface Treatment (RPMS) | TYPE I/II | 01/2023 | 06/2023 | 3 | 7 | Residential |
| S2322 S2322 | SS-014185 SS-014184 | INTERMEZZO WY INTERMEZZO WY | TARANTELLA LN SERENATA PL | SERENATA PL CARMEL CENTER RD | 1 | CARMEL VALLEY CARMEL VALLEY | AC- Surface Treatment (RPMS) AC- Surface Treatment (RPMS) | TYPE I/II TYPE I/II | 01/2023 01/2023 | 06/2023 06/2023 | 3 | 7 | Residential Residential |
| \$2322 \$2322 | SS-014184 SS-030663 | LONGSHORE CT | BEGIN | LONGSHORE WY | 1 | CARMEL VALLEY | AC- Surface Treatment (RPMS) AC- Surface Treatment (RPMS) | TYPE I/II | 01/2023 | 06/2023 | 3 | 7 | Residential |
| \$2322 \$2322 | SS-030659 | LONGSHORE WY | SHOREPOINTE WY | LONGSHORE CT | 1 | CARMEL VALLEY | AC- Surface Treatment (RPMS) | TYPE I/II | 01/2023 | 06/2023 | 3 | 7 | Residential |
| S2322 | SS-030658 | LONGSHORE WY | PACIFIC SHORES WY | LONGSHORE CT | 1 | CARMEL VALLEY | AC- Surface Treatment (RPMS) | TYPE I/II | 01/2023 | 06/2023 | 3 | 7 | Residential |
| \$2322 | SS-030661 | LONGSHORE WY | FAIRWIND CT | SHOREPOINTE WY | 1 | CARMEL VALLEY | AC- Surface Treatment (RPMS) | TYPE I/II | 01/2023 | 06/2023 | 3 | 7 | Residential |
| S2322 | SS-030654 | OCEAN RIDGE WY | FAIRWIND WY | FAIRPORT WY | 1 | CARMEL VALLEY | AC- Surface Treatment (RPMS) | TYPE I/II | 01/2023 | 06/2023 | 3 | 7 | Residential |
| \$2322 | SS-030656 | OCEAN RIDGE WY | BEGIN | FAIRWIND WY | 1 | CARMEL VALLEY | AC- Surface Treatment (RPMS) | TYPE I/II | 01/2023 | 06/2023 | 3 | 7 | Residential |
| S2322 | SS-030657 | PACIFIC SHORES WY | LONGSHORE CT | FAIRPORT WY | 1 | CARMEL VALLEY | AC- Surface Treatment (RPMS) | TYPE I/II | 01/2023 | 06/2023 | 3 | 7 | Residential |
| S2322 | SS-022353 | PREGO CT | TARANTELLA LN | END | 1 | CARMEL VALLEY | AC- Surface Treatment (RPMS) | TYPE I/II | 01/2023 | 06/2023 | 3 | 7 | Residential |
| S2322 | SS-024790 | SERENATA PL | INTERMEZZO WY | END | 1 | CARMEL VALLEY | AC- Surface Treatment (RPMS) | TYPE I/II | 01/2023 | 06/2023 | 3 | 7 | Residential |
| S2322 | SS-030660 | SHOREPOINTE WY | LONGSHORE WY | FAIRPORT WY | 1 | CARMEL VALLEY | AC- Surface Treatment (RPMS) | TYPE I/II | 01/2023 | 06/2023 | 3 | 7 | Residential |
| S2322 | SS-026166 | TARANTELLA LN | AIDA ST | END | 1 | CARMEL VALLEY | AC- Surface Treatment (RPMS) | TYPE I/II | 01/2023 | 06/2023 | 3 | 7 | Residential |
| S2322 | SS-026168 | TARANTELLA LN | INTERMEZZO WY | PREGO CT | 1 | CARMEL VALLEY | AC- Surface Treatment (RPMS) | TYPE I/II | 01/2023 | 06/2023 | 3 | 7 | Residential |
| S2322 | SS-026167 | TARANTELLA LN | PREGO CT | AIDA ST | 1 | CARMEL VALLEY | AC- Surface Treatment (RPMS) | TYPE I/II | 01/2023 | 06/2023 | 3 | 7 | Residential |
| S2322 | SS-026169 | TARANTELLA LN | BEGIN | INTERMEZZO WY | 1 | CARMEL VALLEY | AC- Surface Treatment (RPMS) | TYPE I/II | 01/2023 | 06/2023 | 3 | 7 | Residential |
| S2322 | SS-027603 | VIA CABRERA | VIA MUNERA | CARDENO DR | 1 | LA JOLLA | AC- Surface Treatment (RPMS) | TYPE I/II | 01/2023 | 06/2023 | 3 | 7 | Residential |
| S2322 | SS-027605 | VIA CABRERA | VIA PRAVIA | VIA PEDRERA | 1 | LA JOLLA | AC- Surface Treatment (RPMS) | TYPE I/II | 01/2023 | 06/2023 | 3 | 7 | Residential |
| S2322 | SS-027604 | VIA CABRERA | VIA PEDRERA | VIA MUNERA | 1 | LA JOLLA | AC- Surface Treatment (RPMS) | TYPE I/II | 01/2023 | 06/2023 | 3 | 7 | Residential |
| S2322 | SS-027818 | VIA MUNERA | VIA CABRERA | END | 1 | LA JOLLA | AC- Surface Treatment (RPMS) | TYPE I/II | 01/2023 | 06/2023 | 3 | 7 | Residential |
| S2322 | SS-027819 | VIA MUNERA | BEGIN | VIA CABRERA | 1 | LA JOLLA | AC- Surface Treatment (RPMS) | TYPE I/II | 01/2023 | 06/2023 | 3 | 7 | Residential |
| S2322 | SS-027845 SS-027855 | VIA PEDRERA VIA PRAVIA | BEGIN BEGIN | VIA CABRERA VIA CABRERA | 1 | LA JOLLA LA JOLLA | AC- Surface Treatment (RPMS) AC- Surface Treatment (RPMS) | TYPE I/II TYPE I/II | 01/2023 | 06/2023 06/2023 | 3 | 7 | Residential Residential |
| \$2322 \$2322 | SS-027855 SS-005545 | CALLE ISABELINO | BEGIN | CTE ISABELINO | 1 | TORREY HILLS | | TYPE I/II | 01/2023 01/2023 | 06/2023 | 3 | 7 | |
| \$2322 \$2322 | SS-005545 SS-005547 | CALLE ISABELINO | VIA MAR DE BALLENAS | CALLE MAR DE BALLENA | 1 | TORREY HILLS | AC- Surface Treatment (RPMS) AC- Surface Treatment (RPMS) | TYPE I/II | 01/2023 | 06/2023 | 3 | 7 | Residential Residential |
| \$2322 \$2322 | SS-005546 | CALLE ISABELINO | CTE ISABELINO | VIA MAR DE BALLENAS | 1 | TORREY HILLS | AC- Surface Treatment (RPMS) AC- Surface Treatment (RPMS) | TYPE I/II | 01/2023 | 06/2023 | 3 | 7 | Residential |
| \$2322 \$2322 | SS-005558 | CALLE MAR DE ARMONIA | EAST OCEAN AIR DR | CTE BELLEZA | 1 | TORREY HILLS | AC- Surface Treatment (RPMS) | TYPE I/II | 01/2023 | 06/2023 | 3 | 7 | Residential |
| S2322 | SS-005557 | CALLE MAR DE ARMONIA | CTE BELLEZA | VEREDA MAR DEL CORAZ | 1 | TORREY HILLS | AC- Surface Treatment (RPMS) | TYPE I/II | 01/2023 | 06/2023 | 3 | 7 | Residential |
| S2322 | SS-005556 | CALLE MAR DE ARMONIA | VEREDA MAR DEL CORAZ | END | 1 | TORREY HILLS | AC- Surface Treatment (RPMS) | TYPE I/II | 01/2023 | 06/2023 | 3 | 7 | Residential |
| S2322 | SS-005559 | CALLE MAR DE ARMONIA | VEREDA MAR DE PONDER | EAST OCEAN AIR DR | 1 | TORREY HILLS | AC- Surface Treatment (RPMS) | TYPE I/II | 01/2023 | 06/2023 | 3 | 7 | Residential |
| \$2322 | SS-005560 | CALLE MAR DE ARMONIA | VEREDA LUNA LLENA | VEREDA MAR DE PONDER | 1 | TORREY HILLS | AC- Surface Treatment (RPMS) | TYPE I/II | 01/2023 | 06/2023 | 3 | 7 | Residential |
| S2322 | SS-005562 | CALLE MAR DE BALLENA | CALLE ISABELINO | SENDA LUNA LLENA | 1 | TORREY HILLS | AC- Surface Treatment (RPMS) | TYPE I/II | 01/2023 | 06/2023 | 3 | 7 | Residential |
| S2322 | SS-005563 | CALLE MAR DE BALLENA | VIA MAR DE BALLENAS | CALLE ISABELINO | 1 | TORREY HILLS | AC- Surface Treatment (RPMS) | TYPE I/II | 01/2023 | 06/2023 | 3 | 7 | Residential |
| S2322 | SS-005561 | CALLE MAR DE BALLENA | BEGIN | VIA MAR DE BALLENAS | 1 | TORREY HILLS | AC- Surface Treatment (RPMS) | TYPE I/II | 01/2023 | 06/2023 | 3 | 7 | Residential |
| S2322 | SS-008040 | CTE BELLEZA | CALLE MAR DE ARMONIA | END | 1 | TORREY HILLS | AC- Surface Treatment (RPMS) | TYPE I/II | 01/2023 | 06/2023 | 3 | 7 | Residential |
| S2322 | SS-008041 | CTE BELLEZA | BEGIN | CALLE MAR DE ARMONIA | 1 | TORREY HILLS | AC- Surface Treatment (RPMS) | TYPE I/II | 01/2023 | 06/2023 | 3 | 7 | Residential |
| S2322 | SS-008358 | CTE ISABELINO | BEGIN | CALLE ISABELINO | 1 | TORREY HILLS | AC- Surface Treatment (RPMS) | TYPE I/II | 01/2023 | 06/2023 | 3 | 7 | Residential |
| S2322 | SS-008369 | CTE MAR DEL CORAZON | VEREDA MAR DEL CORAZ | END | 1 | TORREY HILLS | AC- Surface Treatment (RPMS) | TYPE I/II | 01/2023 | 06/2023 | 3 | 7 | Residential |
| S2322 | SS-030665 | LONGSHORE WY | SHOREPOINTE WY | FAIRWIND CT | 1 | TORREY HILLS | AC- Surface Treatment (RPMS) | TYPE I/II | 01/2023 | 06/2023 | 3 | 7 | Residential |
| S2322 | SS-024766 | SENDA LUNA LLENA | VEREDA LUNA LLENA | CALLE MAR DE BALLENA | 1 | TORREY HILLS | AC- Surface Treatment (RPMS) | TYPE I/II | 01/2023 | 06/2023 | 3 | 7 | Collector |
| S2322 | SS-024767 | SENDA LUNA LLENA | CARMEL MTN RD | VEREDA LUNA LLENA | 1 | TORREY HILLS | AC- Surface Treatment (RPMS) | TYPE I/II | 01/2023 | 06/2023 | 3 | 7 | Collector |
| S2322 | SS-024765 | SENDA LUNA LLENA | CALLE MAR DE BALLENA | END | 1 | TORREY HILLS | AC- Surface Treatment (RPMS) | TYPE I/II | 01/2023 | 06/2023 | 3 | 7 | Residential |
| S2322 | SS-024768 | SENDA MAR DE PONDERO | CARMEL MTN RD | VEREDA MAR DE PONDER | 1 | TORREY HILLS | AC- Surface Treatment (RPMS) | TYPE I/II | 01/2023 | 06/2023 | 3 | 7 | Residential |
| S2322 | SS-030667 | SHOREPOINTE CT | SHOREPOINTE WY | END | 1 | TORREY HILLS | AC- Surface Treatment (RPMS) | TYPE I/II | 01/2023 | 06/2023 | 3 | 7 | Residential |
| \$2322 | SS-030668 | SHOREPOINTE WY | BEGIN | SHOREPOINTE CT | 1 | TORREY HILLS | AC- Surface Treatment (RPMS) | TYPE I/II | 01/2023 | 06/2023 | 3 | 7 | Residential |
| S2322 | SS-030664 | SHOREPOINTE WY SHOREPOINTE WY | LONGSHORE WY | LONGSHORE WY | 1 | TORREY HILLS TORREY HILLS | AC- Surface Treatment (RPMS) | TYPE I/II | 01/2023 | 06/2023 | 3 | 7 | Residential |
| S2322 | SS-030666 | | SHOREPOINTE CT | LONGSHORE WY | 1 | | AC- Surface Treatment (RPMS) AC- Surface Treatment (RPMS) | TYPE I/II | 01/2023 | 06/2023 | 3 | 7 | Residential |
| S2322 | SS-027500 | VEREDA LUNA LLENA | SENDA LUNA LLENA | CALLE MAR DE ARMONIA | 1 | TORREY HILLS | | TYPE I/II | 01/2023 | 06/2023 | 3 | 7 | Residential |
| S2322 | SS-027499 | VEREDA LUNA LLENA | CALLE MAR DE ARMONIA | END | 1 | TORREY HILLS | AC- Surface Treatment (RPMS) | TYPE I/II | 01/2023 | 06/2023 | 3 | 7 | Residential |
| S2322 | SS-027501 | VEREDA MAR DE PONDER VEREDA MAR DE PONDER | SENDA MAR DE PONDERO BEGIN | CALLE MAR DE ARMONIA SENDA MAR DE PONDERO | 1 | TORREY HILLS TORREY HILLS | AC- Surface Treatment (RPMS) AC- Surface Treatment (RPMS) | TYPE I/II | 01/2023 | 06/2023 | 3 | 7 | Residential Residential |
| S2322 | SS-027502 | VEREDA IVIAR DE PUNDER | BEGIN | JENDA WAR DE PUNDERO | 1 1 | TURKEY HILLS | AC- SULIACE LIEATMENT (KPIVIS) | TYPE I/II | 01/2023 | 06/2023 | э | / | Residential |

FY2023 Road Maintenance and Rehabilitation Account Project List

| Project Title | Sognest ID | Street Name | Croce Shareh 1 | Cross Street 2 | Council | Project Location | Activity | Project Descripton | Estimated Construction Dates | Estimated Useful Life (# of years) | Functional |
|------------------|------------------------|--|-------------------------------------|---------------------------------|----------|--|--|------------------------|------------------------------------|---------------------------------------|----------------------------|
| Project litie | Segment ID | Street Name | Cross Street 1 | Cross Street 2 | District | (Community Planning Area) | Activity | Project Descripton | Begin End | (# of years) Min Max | Classification |
| S2322 | SS-027504 | VEREDA MAR DEL CORAZ | CARMEL MTN RD | CTE MAR DEL CORAZON | 1 | TORREY HILLS | AC- Surface Treatment (RPMS) | TYPE II/III | 01/2023 06/2023 | 3 7 | Major |
| S2322 | SS-027503 | VEREDA MAR DEL CORAZ | CTE MAR DEL CORAZON | CALLE MAR DE ARMONIA | 1 | TORREY HILLS | AC- Surface Treatment (RPMS) | TYPE II/III | 01/2023 06/2023 | 3 7 | Major |
| S2322 | SS-027797 | VIA MAR DE BALLENAS | CALLE ISABELINO | CALLE MAR DE BALLENA | 1 | TORREY HILLS | AC- Surface Treatment (RPMS) | TYPE I/II | 01/2023 06/2023 | 3 7 | Residential |
| S2322 | SS-027798 | VIA MAR DE BALLENAS | CARMEL MTN RD | CALLE ISABELINO | 1 | TORREY HILLS | AC- Surface Treatment (RPMS) | TYPE I/II | 01/2023 06/2023 | 3 7 | Residential |
| S2322 | SS-022565 | RACETRACK VIEW CT | BEGIN | RACETRACK VIEW DR | 1 | TORREY PINES | AC- Surface Treatment (RPMS) | TYPE I/II | 01/2023 06/2023 | 3 7 | Residential |
| \$2322 \$2322 | SS-022566 SS-022567 | RACETRACK VIEW DR RACETRACK VIEW DR | RACETRACK VIEW CT CITY BOUNDARY | END RACETRACK VIEW CT | 1 | TORREY PINES TORREY PINES | AC- Surface Treatment (RPMS) | TYPE I/II TYPE I/II | 01/2023 06/2023 01/2023 06/2023 | 3 7 3 7 | Residential |
| S2322 S2322 | SS-022567 SS-003581 | BARKLA ST | BLOCH ST | SODERBLOM AV | 1 | UNIVERSITY | AC- Surface Treatment (RPMS) AC- Surface Treatment (RPMS) | TYPE I/II | 01/2023 06/2023 | 3 7 | Residential Local |
| S2322 | SS-004426 | BLOCH ST | CURIE PL | SAN CLEMENTE TR | 1 | UNIVERSITY | AC- Surface Treatment (RPMS) | TYPE I/II | 01/2023 06/2023 | 3 7 | Local |
| S2322 | SS-004427 | BLOCH ST | SAN CLEMENTE TR | BARKLA ST | 1 | UNIVERSITY | AC- Surface Treatment (RPMS) | TYPE I/II | 01/2023 06/2023 | 3 7 | Local |
| S2322 | SS-004428 | BLOCH ST | BEGIN | CURIE PL | 1 | UNIVERSITY | AC- Surface Treatment (RPMS) | TYPE I/II | 01/2023 06/2023 | 3 7 | Local |
| S2322 | SS-004425 | BLOCH ST | BARKLA ST | SODERBLOM AV | 1 | UNIVERSITY | AC- Surface Treatment (RPMS) | TYPE I/II | 01/2023 06/2023 | 3 7 | Local |
| S2322 | SS-031060 | BOTHE AV | BLOCH ST | CURIE PL | 1 | UNIVERSITY | AC- Surface Treatment (RPMS) | TYPE I/II | 01/2023 06/2023 | 3 7 | Local |
| S2322 S2322 | SS-016240 | LEBON DR | NOBEL DR | UNIVERSITY CENTER LN | 1 | UNIVERSITY | AC- Surface Treatment (RPMS) | TYPE I/II | 01/2023 06/2023 | 3 7 3 7 | Collector |
| S2322 S2322 | SS-016241 SS-016239 | LEBON DR LEBON DR | CHARMANT DR UNIVERSITY CENTER LN | NOBEL DR LA JOLLA VILLAGE DR | 1 | UNIVERSITY UNIVERSITY | AC- Surface Treatment (RPMS) AC- Surface Treatment (RPMS) | TYPE I/II TYPE I/II | 01/2023 06/2023 01/2023 06/2023 | 3 7 | Collector Collector |
| S2322 | SS-010255 SS-019966 | NOBEL DR | DANICA MAE DR | REGENTS RD | 1 | UNIVERSITY | AC- Surface Treatment (RPMS) | TYPE II/III | 01/2023 06/2023 | 3 7 | Major |
| \$2322 | SS-019965 | NOBEL DR | LEBON DR | DANICA MAE DR | 1 | UNIVERSITY | AC- Surface Treatment (RPMS) | TYPE II/III | 01/2023 06/2023 | 3 7 | Major |
| S2322 | SS-019968 | NOBEL DR | CARGILL AV | GENESEE AV | 1 | UNIVERSITY | AC- Surface Treatment (RPMS) | TYPE II/III | 01/2023 06/2023 | 3 7 | Major |
| S2322 | SS-019967 | NOBEL DR | REGENTS RD | CARGILL AV | 1 | UNIVERSITY | AC- Surface Treatment (RPMS) | TYPE II/III | 01/2023 06/2023 | 3 7 | Major |
| S2322 | SS-025157 | SODERBLOM CT | SODERBLOM AV | END | 1 | UNIVERSITY | AC- Surface Treatment (RPMS) | TYPE I/II | 01/2023 06/2023 | 3 7 | Local |
| S2322 | SS-002045 | ALBURY CT | BEGIN | SOUTH BROOKVILLE DR | 5 | MIRAMAR RANCH NORTH | AC- Surface Treatment (RPMS) | TYPE I/II | 01/2023 06/2023 | 3 7 | Residential |
| S2322 | SS-003007 | ATWOOD CT | BEGIN | NORTH BROOKVILLE DR | 5 | MIRAMAR RANCH NORTH | AC- Surface Treatment (RPMS) | TYPE I/II | 01/2023 06/2023 | 3 7 | Residential |
| S2322 | SS-003444 | BALLYSTOCK CT | RAMSDELL CT | END | 5 | MIRAMAR RANCH NORTH | AC- Surface Treatment (RPMS) | TYPE I/II | 01/2023 06/2023 | 3 7 | Residential |
| S2322 | SS-006639 | CASSOWARY CT | BEGIN WATERTON RD | RAMSDELL CT | 5 | MIRAMAR RANCH NORTH | AC- Surface Treatment (RPMS) | TYPE I/II | 01/2023 06/2023 | 3 7 | Residential |
| \$2322 \$2322 | SS-007490 SS-009938 | COHANSEY RD EGLANTINE CT | WATERTON RD BEGIN | HASBROOK RD RAMSDELL CT | 5 | MIRAMAR RANCH NORTH MIRAMAR RANCH NORTH | AC- Surface Treatment (RPMS) AC- Surface Treatment (RPMS) | TYPE I/II TYPE I/II | 01/2023 06/2023 01/2023 06/2023 | 3 7 3 7 | Residential Residential |
| S2322 S2322 | SS-009938 SS-012932 | HALL MEADOW RD | PICKFORD RD | NORTH BROOKVILLE DR | 5 | MIRAMAR RANCH NORTH | AC- Surface Treatment (RPMS) AC- Surface Treatment (RPMS) | TYPE I/II | 01/2023 06/2023 | 3 7 | Residential |
| S2322 | SS-012552 SS-013158 | HASBROOK RD | TIMSFORD RD | WATERTON RD | 5 | MIRAMAR RANCH NORTH | AC- Surface Treatment (RPMS) | TYPE I/II | 01/2023 06/2023 | 3 7 | Residential |
| S2322 | SS-013159 | HASBROOK RD | COHANSEY RD | TIMSFORD RD | 5 | MIRAMAR RANCH NORTH | AC- Surface Treatment (RPMS) | TYPE I/II | 01/2023 06/2023 | 3 7 | Residential |
| S2322 | SS-013160 | HASBROOK RD | SPRING CANYON RD | COHANSEY RD | 5 | MIRAMAR RANCH NORTH | AC- Surface Treatment (RPMS) | TYPE I/II | 01/2023 06/2023 | 3 7 | Residential |
| S2322 | SS-016530 | LINDLY CT | BEGIN | SOUTH BROOKVILLE DR | 5 | MIRAMAR RANCH NORTH | AC- Surface Treatment (RPMS) | TYPE I/II | 01/2023 06/2023 | 3 7 | Residential |
| S2322 | SS-020047 | NORTH BROOKVILLE DR | WINCHECK RD | TIPPERARY WY | 5 | MIRAMAR RANCH NORTH | AC- Surface Treatment (RPMS) | TYPE I/II | 01/2023 06/2023 | 3 7 | Residential |
| \$2322 | SS-020046 | NORTH BROOKVILLE DR | TIPPERARY WY | SPRING CANYON RD | 5 | MIRAMAR RANCH NORTH | AC- Surface Treatment (RPMS) | TYPE I/II | 01/2023 06/2023 | 3 7 | Residential |
| S2322 | SS-020049 | NORTH BROOKVILLE DR | HALL MEADOW RD | ATWOOD CT | 5 | MIRAMAR RANCH NORTH | AC- Surface Treatment (RPMS) | TYPE I/II | 01/2023 06/2023 | 3 7 | Residential |
| S2322 | SS-020048 | NORTH BROOKVILLE DR | ATWOOD CT | WINCHECK RD | 5 | MIRAMAR RANCH NORTH | AC- Surface Treatment (RPMS) | TYPE I/II | 01/2023 06/2023 | 3 7 | Residential |
| S2322 S2322 | SS-021769 SS-021770 | PICKFORD RD PICKFORD RD | WINCHECK RD HALL MEADOW RD | END WINCHECK RD | 5 | MIRAMAR RANCH NORTH MIRAMAR RANCH NORTH | AC- Surface Treatment (RPMS) AC- Surface Treatment (RPMS) | TYPE I/II TYPE I/II | 01/2023 06/2023 01/2023 06/2023 | 3 7 | Residential Residential |
| S2322 S2322 | SS-022667 | RAMSDELL CT | EGLANTINE CT | TIPPERARY WY | 5 | MIRAMAR RANCH NORTH | AC- Surface Treatment (RPMS) | TYPE I/II | 01/2023 06/2023 | 3 7 | Residential |
| S2322 | SS-022668 | RAMSDELL CT | CASSOWARY CT | EGLANTINE CT | 5 | MIRAMAR RANCH NORTH | AC- Surface Treatment (RPMS) | TYPE I/II | 01/2023 06/2023 | 3 7 | Residential |
| S2322 | SS-022671 | RAMSDELL CT | BEGIN | SOUTH BROOKVILLE DR | 5 | MIRAMAR RANCH NORTH | AC- Surface Treatment (RPMS) | TYPE I/II | 01/2023 06/2023 | 3 7 | Residential |
| S2322 | SS-022666 | RAMSDELL CT | TIPPERARY WY | END | 5 | MIRAMAR RANCH NORTH | AC- Surface Treatment (RPMS) | TYPE I/II | 01/2023 06/2023 | 3 7 | Residential |
| S2322 | SS-022670 | RAMSDELL CT | SOUTH BROOKVILLE DR | BALLYSTOCK CT | 5 | MIRAMAR RANCH NORTH | AC- Surface Treatment (RPMS) | TYPE I/II | 01/2023 06/2023 | 3 7 | Residential |
| S2322 | SS-022669 | RAMSDELL CT | BALLYSTOCK CT | CASSOWARY CT | 5 | MIRAMAR RANCH NORTH | AC- Surface Treatment (RPMS) | TYPE I/II | 01/2023 06/2023 | 3 7 | Residential |
| S2322 | SS-025276 | SOUTH BROOKVILLE DR | ALBURY CT | SPRING CANYON RD | 5 | MIRAMAR RANCH NORTH | AC- Surface Treatment (RPMS) | TYPE I/II | 01/2023 06/2023 | 3 7 | Residential |
| S2322 | SS-025275 | SOUTH BROOKVILLE DR | RAMSDELL CT | LINDLY CT | 5 | MIRAMAR RANCH NORTH | AC- Surface Treatment (RPMS) | TYPE I/II | 01/2023 06/2023 | 3 7 | Residential |
| S2322 | SS-025277 | SOUTH BROOKVILLE DR | LINDLY CT | ALBURY CT | 5 | MIRAMAR RANCH NORTH | AC- Surface Treatment (RPMS) | TYPE I/II | 01/2023 06/2023 | 3 7 | Residential |
| \$2322 \$2322 | SS-025274 SS-026527 | SOUTH BROOKVILLE DR | HALL MEADOW RD | RAMSDELL CT | 5 | MIRAMAR RANCH NORTH | AC- Surface Treatment (RPMS) | TYPE I/II | 01/2023 06/2023 01/2023 06/2023 | 3 7 3 7 | Residential |
| S2322 S2322 | SS-026527 SS-026534 | TIMSFORD RD TIPPERARY WY | WATERTON RD NORTH BROOKVILLE DR | HASBROOK RD RAMSDELL CT | 5 | MIRAMAR RANCH NORTH MIRAMAR RANCH NORTH | AC- Surface Treatment (RPMS) AC- Surface Treatment (RPMS) | TYPE I/II TYPE I/II | 01/2023 06/2023 | 3 7 | Residential Residential |
| S2322 S2322 | SS-028320 | WATERTON RD | TIMSFORD RD | HASBROOK RD | 5 | MIRAMAR RANCH NORTH | AC- Surface Treatment (RPMS) AC- Surface Treatment (RPMS) | TYPE I/II | 01/2023 06/2023 | 3 7 | Residential |
| S2322 | SS-028322 | WATERTON RD | SPRING CANYON RD | COHANSEY RD | 5 | MIRAMAR RANCH NORTH | AC- Surface Treatment (RPMS) | TYPE I/II | 01/2023 06/2023 | 3 7 | Residential |
| S2322 | SS-028321 | WATERTON RD | COHANSEY RD | TIMSFORD RD | 5 | MIRAMAR RANCH NORTH | AC- Surface Treatment (RPMS) | TYPE I/II | 01/2023 06/2023 | 3 7 | Residential |
| S2322 | SS-028884 | WINCHECK RD | PICKFORD RD | NORTH BROOKVILLE DR | 5 | MIRAMAR RANCH NORTH | AC- Surface Treatment (RPMS) | TYPE I/II | 01/2023 06/2023 | 3 7 | Residential |
| S2322 | SS-004504 | BODEGA CT | BEGIN | FRONDOSO DR | 5 | RANCHO BERNARDO | AC- Surface Treatment (RPMS) | TYPE I/II | 01/2023 06/2023 | 3 7 | Residential |
| S2322 | SS-004505 | BODEGA PL | BEGIN | FRONDOSO DR | 5 | RANCHO BERNARDO | AC- Surface Treatment (RPMS) | TYPE I/II | 01/2023 06/2023 | 3 7 | Residential |
| S2322 | SS-004506 | BODEGA RD | FRONDOSO DR | POMERADO RD | 5 | RANCHO BERNARDO | AC- Surface Treatment (RPMS) | TYPE I/II | 01/2023 06/2023 | 3 7 | Residential |
| S2322 | SS-004507 | BODEGA WY | BEGIN | FRONDOSO DR CLOUDESLY DR | 5 | RANCHO BERNARDO RANCHO BERNARDO | AC- Surface Treatment (RPMS) | TYPE I/II | 01/2023 06/2023 | 3 7 | Residential |
| S2322 S2322 | SS-006113 SS-007408 | CANFIELD PL CLOUDESLY DR | BEGIN LANCASHIRE WY | CLOUDESLY DR CANFIELD PL | 5 | RANCHO BERNARDO RANCHO BERNARDO | AC- Surface Treatment (RPMS) AC- Surface Treatment (RPMS) | TYPE I/II TYPE I/II | 01/2023 06/2023 01/2023 06/2023 | 3 7 3 7 | Residential Residential |
| S2322 S2322 | SS-007408 SS-007407 | CLOUDESLY DR | LOCKSLEY ST | LANCASHIRE WY | 5 | RANCHO BERNARDO | AC- Surface Treatment (RPMS) AC- Surface Treatment (RPMS) | TYPE I/II | 01/2023 06/2023 | 3 7 | Residential |
| S2322 | SS-007407 | CLOUDESLY DR | POMERADO RD | LOCKSLEY ST | 5 | RANCHO BERNARDO | AC- Surface Treatment (RPMS) | TYPE I/II | 01/2023 06/2023 | 3 7 | Residential |
| S2322 | SS-008646 | DAMASCO CT | BEGIN | FRONDOSO DR | 5 | RANCHO BERNARDO | AC- Surface Treatment (RPMS) | TYPE I/II | 01/2023 06/2023 | 3 7 | Residential |
| \$2322 | SS-010440 | ESCALA DR | FERNANDO WY | REATA WY | 5 | RANCHO BERNARDO | AC- Surface Treatment (RPMS) | TYPE I/II | 01/2023 06/2023 | 3 7 | Residential |
| S2322 | SS-010438 | ESCALA DR | POMERADO RD | CAMBERWELL LN | 5 | RANCHO BERNARDO | AC- Surface Treatment (RPMS) | TYPE I/II | 01/2023 06/2023 | 3 7 | Residential |
| S2322 | SS-010437 | ESCALA DR | CAMBERWELL LN | LOCKSLEY ST | 5 | RANCHO BERNARDO | AC- Surface Treatment (RPMS) | TYPE I/II | 01/2023 06/2023 | 3 7 | Residential |
| S2322 | SS-010434 | ESCALA DR | HADDEN HALL CT | CANFIELD PL | 5 | RANCHO BERNARDO | AC- Surface Treatment (RPMS) | TYPE I/II | 01/2023 06/2023 | 3 7 | Residential |
| S2322 | SS-010436 | ESCALA DR | LOCKSLEY ST | HAMPSHIRE LN | 5 | RANCHO BERNARDO | AC- Surface Treatment (RPMS) | TYPE I/II | 01/2023 06/2023 | 3 7 | Residential |
| S2322 | SS-010435 | ESCALA DR | HAMPSHIRE LN | HADDEN HALL CT | 5 | RANCHO BERNARDO | AC- Surface Treatment (RPMS) | TYPE I/II | 01/2023 06/2023 | 3 7 | Residential |
| S2322 | SS-010439 | ESCALA DR | REATA WY | POMERADO RD | 5 | RANCHO BERNARDO | AC- Surface Treatment (RPMS) | TYPE II/III | 01/2023 06/2023 | 3 7 | Prime |
| S2322 | SS-010449 | ESCALA LN | FRONDOSO DR BEGIN | END FRONDOSO DR | 5 | RANCHO BERNARDO RANCHO BERNARDO | AC- Surface Treatment (RPMS) AC- Surface Treatment (RPMS) | TYPE I/II | 01/2023 06/2023 | 3 7 3 7 | Residential Residential |
| S2322 S2322 | SS-011226 SS-011227 | FLORESTA CT FLORESTA WY | BEGIN | FRONDOSO DR | 5 | RANCHO BERNARDO | AC- Surface Treatment (RPMS) AC- Surface Treatment (RPMS) | TYPE I/II TYPE I/II | 01/2023 06/2023 01/2023 06/2023 | 3 7 | Residential |
| S2322 S2322 | SS-011227 SS-011551 | FRONDOSO DR | GREENS EAST RD | BODEGA WY | 5 | RANCHO BERNARDO | AC- Surface Treatment (RPMS) AC- Surface Treatment (RPMS) | TYPE I/II | 01/2023 06/2023 | 3 7 | Residential |
| S2322 | SS-011551 | FRONDOSO DR | BODEGA WY | FLORESTA WY | 5 | RANCHO BERNARDO | AC- Surface Treatment (RPMS) | TYPE I/II | 01/2023 06/2023 | 3 7 | Residential |
| S2322 | SS-011546 | FRONDOSO DR | FLORESTA CT | ESCALA LN | 5 | RANCHO BERNARDO | AC- Surface Treatment (RPMS) | TYPE I/II | 01/2023 06/2023 | 3 7 | Residential |
| \$2322 | SS-011547 | FRONDOSO DR | FLORESTA WY | FLORESTA CT | 5 | RANCHO BERNARDO | AC- Surface Treatment (RPMS) | TYPE I/II | 01/2023 06/2023 | 3 7 | Residential |
| | | | | END | | RANCHO BERNARDO | AC- Surface Treatment (RPMS) | TYPE I/II | 01/2023 06/2023 | 3 7 | |

FY2023 Road Maintenance and Rehabilitation Account Project List

| Project Title | Segment ID | Street Name | Cross Street 1 | Cross Street 2 | Council District | Project Location (Community Planning Area) | Activity | Project Descripton | Estimated Con | struction Dates | Estimated U (# of ye | | Functional Classification |
|------------------|------------------------|------------------------------|------------------------------|--------------------------|---------------------|---|--|------------------------|--------------------|--------------------|-------------------------|-----|------------------------------|
| | | | | | | | | | Begin | End | Min | Max | |
| S2322 | SS-011549 | FRONDOSO DR | BEGIN | GREENS EAST RD | 5 | RANCHO BERNARDO | AC- Surface Treatment (RPMS) | TYPE I/II | 01/2023 | 06/2023 | 3 | 7 | Residential |
| S2322 | SS-011544 | FRONDOSO DR | BODEGA CT | BODEGA RD | 5 | RANCHO BERNARDO | AC- Surface Treatment (RPMS) | TYPE I/II | 01/2023 | 06/2023 | 3 | 7 | Residential |
| S2322 | SS-011545 | FRONDOSO DR | ESCALA LN | DAMASCO CT | 5 | RANCHO BERNARDO | AC- Surface Treatment (RPMS) | TYPE I/II | 01/2023 | 06/2023 | 3 | 7 | Residential |
| S2322 | SS-011543 | FRONDOSO DR | BODEGA RD | BODEGA PL | 5 | RANCHO BERNARDO | AC- Surface Treatment (RPMS) | TYPE I/II | 01/2023 | 06/2023 | 3 | 7 | Residential |
| S2322 | SS-011550 | FRONDOSO DR | DAMASCO CT | BODEGA CT | 5 | RANCHO BERNARDO | AC- Surface Treatment (RPMS) | TYPE I/II | 01/2023 | 06/2023 | 3 | 7 | Residential |
| S2322 | SS-012888 | HADDEN HALL CT | BEGIN | ESCALA DR | 5 | RANCHO BERNARDO | AC- Surface Treatment (RPMS) | TYPE I/II | 01/2023 | 06/2023 | 3 | 7 | Residential |
| S2322 | SS-006517 | CAROLEE AV | DERON AV | ROWLETT AV | 5 | RANCHO PENASQUITOS | AC- Surface Treatment (RPMS) | TYPE I/II | 01/2023 | 06/2023 | 3 | 7 | Residential |
| S2322 | SS-006735 | CAVALRY CT | THUNDERHEAD ST | END | 5 | RANCHO PENASQUITOS | AC- Surface Treatment (RPMS) | TYPE I/II | 01/2023 | 06/2023 | 3 | 7 | Residential |
| S2322 | SS-008934 | DEL DIABLO LN | DEL DIABLO ST | DEL DIABLO WY | 5 | RANCHO PENASQUITOS | AC- Surface Treatment (RPMS) | TYPE I/II | 01/2023 | 06/2023 | 3 | 7 | Residential |
| S2322 | SS-008936 | DEL DIABLO ST | PENASQUITOS DR | DEL DIABLO LN | 5 | RANCHO PENASQUITOS | AC- Surface Treatment (RPMS) | TYPE I/II | 01/2023 | 06/2023 | 3 | 7 | Residential |
| S2322 | SS-008937 | DEL DIABLO ST | DEL DIABLO LN | SATANAS ST | 5 | RANCHO PENASQUITOS | AC- Surface Treatment (RPMS) | TYPE I/II | 01/2023 | 06/2023 | 3 | 7 | Residential |
| S2322 | SS-008935 | DEL DIABLO ST | SATANAS ST | DEL DIABLO WY | 5 | RANCHO PENASQUITOS | AC- Surface Treatment (RPMS) | TYPE I/II | 01/2023 | 06/2023 | 3 | 7 | Residential |
| S2322 | SS-009119 | DERON AV | PAGEANT AV | ROWLETT AV | | RANCHO PENASQUITOS | AC- Surface Treatment (RPMS) | TYPE I/II | 01/2023 | 06/2023 | | 7 | Residential |
| S2322 | SS-009117 | DERON AV | SUNDANCE AV | CAROLEE AV | 5 | RANCHO PENASQUITOS | AC- Surface Treatment (RPMS) | TYPE I/II TYPE I/II | 01/2023 | 06/2023 | 3 | 7 | Residential Residential |
| \$2322 \$2322 | SS-009118 SS-009116 | DERON AV DERON AV | CAROLEE AV ROWLETT AV | PAGEANT AV TOGAN AV | 5 | RANCHO PENASQUITOS RANCHO PENASQUITOS | AC- Surface Treatment (RPMS) AC- Surface Treatment (RPMS) | TYPE I/II | 01/2023 | 06/2023 06/2023 | 3 | 7 | Residential |
| S2322 S2322 | | DUFRESNE PL | IRELAND LN | DUFRESNE WY | 5 | | | TYPE I/II | 01/2023 | 06/2023 | | 7 | Residential |
| | SS-009514 | | | | 5 | RANCHO PENASQUITOS RANCHO PENASQUITOS | AC- Surface Treatment (RPMS) AC- Surface Treatment (RPMS) | | 01/2023 | | 3 | 7 | |
| S2322 | SS-009515 | DUFRESNE WY | DUFRESNE PL | IRELAND LN | 5 | | | TYPE I/II | 01/2023 | 06/2023 | 3 | | Residential |
| S2322 | SS-012792 | GUADALIMAR WY | PENASQUITOS CT | END | 5 | RANCHO PENASQUITOS | AC- Surface Treatment (RPMS) | TYPE I/II | 01/2023 | 06/2023 | 3 | 7 | Residential |
| S2322 S2322 | SS-014213 SS-014214 | IRELAND LN | DUFRESNE PL | DUFRESNE WY | 5 | RANCHO PENASQUITOS | AC- Surface Treatment (RPMS) | TYPE I/II TYPE I/II | 01/2023 01/2023 | 06/2023 06/2023 | 3 | 7 | Residential |
| | | IRELAND LN | SUNDANCE AV | DUFRESNE PL | | RANCHO PENASQUITOS | AC- Surface Treatment (RPMS) | | | | 3 | 7 | Residential |
| S2322 | SS-014212 | IRELAND LN PAGEANT AV | DUFRESNE WY | SEDORUS ST ROWLETT AV | 5 | RANCHO PENASQUITOS | AC- Surface Treatment (RPMS) | TYPE I/II | 01/2023 | 06/2023 | 3 | 7 | Residential Residential |
| S2322 S2322 | SS-020982 SS-021572 | PAGEANT AV PENASQUITOS CT | DERON AV PENASQUITOS DR | GUADALIMAR WY | 5 | RANCHO PENASQUITOS RANCHO PENASQUITOS | AC- Surface Treatment (RPMS) AC- Surface Treatment (RPMS) | TYPE I/II TYPE I/II | 01/2023 | 06/2023 06/2023 | 3 | 7 | Residential |
| S2322 S2322 | | | GUADALIMAR WY | | | RANCHO PENASQUITOS RANCHO PENASQUITOS | | TYPE I/II TYPE I/II | | | 3 | 7 | |
| S2322 S2322 | SS-021571 | PENASQUITOS CT | | END SATANAS ST | 5 | | AC- Surface Treatment (RPMS) | | 01/2023 | 06/2023 | 3 | 7 | Residential |
| | SS-022400 | PRISCILLA ST | SATANAS ST PAGEANT AV | SATANAS ST DERON AV | 5 | RANCHO PENASQUITOS | AC- Surface Treatment (RPMS) | TYPE I/II | 01/2023 | 06/2023 | 3 | 7 | Residential |
| S2322 S2322 | SS-023657 SS-023656 | ROWLETT AV ROWLETT AV | SUNDANCE AV | CAROLEE AV | 5 | RANCHO PENASQUITOS RANCHO PENASQUITOS | AC- Surface Treatment (RPMS) AC- Surface Treatment (RPMS) | TYPE I/II | 01/2023 | 06/2023 | 3 | 7 | Residential Residential |
| S2322 S2322 | SS-023656 SS-023658 | ROWLETT AV | CAROLEE AV | PAGEANT AV | 5 | RANCHO PENASQUITOS | AC- Surface Treatment (RPMS) AC- Surface Treatment (RPMS) | TYPE I/II TYPE I/II | 01/2023 | 06/2023 | 3 | 7 | |
| S2322 S2322 | SS-023658 SS-023837 | RUSSET LEAF LN | SUNDANCE AV | SEDORUS ST | 5 | RANCHO PENASQUITOS | AC- Surface Treatment (RPMS) AC- Surface Treatment (RPMS) | TYPE I/II | 01/2023 | 06/2023 06/2023 | 3 | 7 | Residential Residential |
| S2322 S2322 | SS-025837 SS-024380 | SATANAS ST | PRISCILLA ST | DEL DIABLO ST | 5 | RANCHO PENASQUITOS | AC- Surface Treatment (RPMS) AC- Surface Treatment (RPMS) | TYPE I/II | 01/2023 | 06/2023 | 3 | 7 | Residential |
| S2322 S2322 | SS-024380 SS-024381 | SATANAS ST | PRISCILLA ST PRISCILLA ST | PRISCILLA ST | 5 | RANCHO PENASQUITOS | AC- Surface Treatment (RPMS) AC- Surface Treatment (RPMS) | TYPE I/II | 01/2023 | 06/2023 | 3 | 7 | Residential |
| S2322 | SS-024381 SS-024717 | SEDORUS ST | IRELAND LN | RUSSET LEAF LN | 5 | RANCHO PENASQUITOS | AC- Surface Treatment (RPMS) AC- Surface Treatment (RPMS) | TYPE I/II | 01/2023 | 06/2023 | 3 | 7 | Residential |
| S2322 | SS-024717 | SEDORUS ST | RUSSET LEAF LN | CARMEL MTN RD | 5 | RANCHO PENASQUITOS | AC- Surface Treatment (RPMS) | TYPE I/II | 01/2023 | 06/2023 | 3 | 7 | Residential |
| S2322 S2322 | SS-024718 SS-025336 | SPARREN AV | RUSSET LEAF LIN | SPARREN CT | 5 | RANCHO PENASQUITOS | AC- Surface Treatment (RPMS) AC- Surface Treatment (RPMS) | TYPE I/II | 01/2023 | 06/2023 | 3 | 7 | |
| S2322 S2322 | SS-025335 | SPARREN AV | SPARREN CT | BAVARIAN DR | 5 | RANCHO PENASQUITOS | AC- Surface Treatment (RPMS) AC- Surface Treatment (RPMS) | TYPE I/II | 01/2023 | 06/2023 | 3 | 7 | Residential Residential |
| S2322 | SS-025333 | SPARREN AV | THUNDERHEAD ST | RIFE WY | 5 | RANCHO PENASQUITOS | AC- Surface Treatment (RPMS) | TYPE I/II | 01/2023 | 06/2023 | 3 | 7 | Residential |
| S2322 | SS-025334 | SPARREN AV | BAVARIAN DR | CARMEL MTN RD | 5 | RANCHO PENASQUITOS | AC- Surface Treatment (RPMS) | TYPE I/II | 01/2023 | 06/2023 | 3 | 7 | Residential |
| S2322 | SS-025334 | SPARREN CT | SPARREN AV | END | 5 | RANCHO PENASQUITOS | AC- Surface Treatment (RPMS) | TYPE I/II | 01/2023 | 06/2023 | 3 | 7 | Residential |
| S2322 | SS-025530 | STIMSON CT | TWIN TRAILS DR | END | 5 | RANCHO PENASQUITOS | AC- Surface Treatment (RPMS) | TYPE I/II | 01/2023 | 06/2023 | 3 | 7 | Residential |
| S2322 | SS-025631 | STIMSON CT | BEGIN | TWIN TRAILS DR | 5 | RANCHO PENASQUITOS | AC- Surface Treatment (RPMS) | TYPE I/II | 01/2023 | 06/2023 | 3 | 7 | Residential |
| S2322 | SS-025818 | SUNDANCE AV | RUSSET LEAF LN | CARMEL MTN RD | 5 | RANCHO PENASQUITOS | AC- Surface Treatment (RPMS) | TYPE I/II | 01/2023 | 06/2023 | 3 | 7 | Residential |
| S2322 | SS-025814 | SUNDANCE AV | DERON AV | SUNDANCE CT | 5 | RANCHO PENASQUITOS | AC- Surface Treatment (RPMS) | TYPE I/II | 01/2023 | 06/2023 | 3 | 7 | Residential |
| S2322 | SS-025817 | SUNDANCE AV | IRELAND LN | RUSSET LEAF LN | 5 | RANCHO PENASQUITOS | AC- Surface Treatment (RPMS) | TYPE I/II | 01/2023 | 06/2023 | 3 | 7 | Residential |
| S2322 | SS-025815 | SUNDANCE AV | TWIN TRAILS DR | DERON AV | 5 | RANCHO PENASQUITOS | AC- Surface Treatment (RPMS) | TYPE I/II | 01/2023 | 06/2023 | 3 | 7 | Residential |
| S2322 | SS-025811 | SUNDANCE AV | TOGAN AV | CARMEL MTN RD | 5 | RANCHO PENASQUITOS | AC- Surface Treatment (RPMS) | TYPE I/II | 01/2023 | 06/2023 | 3 | 7 | Residential |
| S2322 | SS-025816 | SUNDANCE AV | SIENNA CT | IRELAND LN | 5 | RANCHO PENASQUITOS | AC- Surface Treatment (RPMS) | TYPE I/II | 01/2023 | 06/2023 | 3 | 7 | Residential |
| S2322 | SS-025812 | SUNDANCE AV | ROWLETT AV | TOGAN AV | 5 | RANCHO PENASQUITOS | AC- Surface Treatment (RPMS) | TYPE I/II | 01/2023 | 06/2023 | 3 | 7 | Residential |
| \$2322 | SS-025813 | SUNDANCE AV | SUNDANCE CT | ROWLETT AV | 5 | RANCHO PENASQUITOS | AC- Surface Treatment (RPMS) | TYPE I/II | 01/2023 | 06/2023 | 3 | 7 | Residential |
| S2322 | SS-025815 | SUNDANCE CT | BEGIN | SUNDANCE AV | 5 | RANCHO PENASQUITOS | AC- Surface Treatment (RPMS) | TYPE I/II | 01/2023 | 06/2023 | 3 | 7 | Residential |
| S2322 | SS-026466 | THUNDERHEAD ST | CAYOTE AV | SPARREN AV | 5 | RANCHO PENASQUITOS | AC- Surface Treatment (RPMS) | TYPE I/II | 01/2023 | 06/2023 | 3 | 7 | Residential |
| S2322 | SS-026471 | THUNDERHEAD ST | BAVARIAN DR | SUNDANCE AV | 5 | RANCHO PENASQUITOS | AC- Surface Treatment (RPMS) | TYPE I/II | 01/2023 | 06/2023 | 3 | 7 | Residential |
| \$2322 | SS-026470 | THUNDERHEAD ST | SUNDANCE AV | CAVALRY CT | 5 | RANCHO PENASQUITOS | AC- Surface Treatment (RPMS) | TYPE I/II | 01/2023 | 06/2023 | 3 | 7 | Residential |
| S2322 | SS-026469 | THUNDERHEAD ST | RIFE WY | BAVARIAN DR | 5 | RANCHO PENASQUITOS | AC- Surface Treatment (RPMS) | TYPE I/II | 01/2023 | 06/2023 | 3 | 7 | Residential |
| S2322 | SS-026467 | THUNDERHEAD ST | SPARREN AV | RIFE WY | 5 | RANCHO PENASQUITOS | AC- Surface Treatment (RPMS) | TYPE I/II | 01/2023 | 06/2023 | 3 | 7 | Residential |
| S2322 | SS-026468 | THUNDERHEAD ST | CAVALRY CT | CAYOTE AV | 5 | RANCHO PENASQUITOS | AC- Surface Treatment (RPMS) | TYPE I/II | 01/2023 | 06/2023 | 3 | 7 | Residential |
| S2322 | SS-026565 | TOGAN AV | SUNDANCE AV | DERON AV | 5 | RANCHO PENASQUITOS | AC- Surface Treatment (RPMS) | TYPE I/II | 01/2023 | 06/2023 | 3 | 7 | Residential |
| S2322 | SS-027005 | TWIN TRAILS CT | TWIN TRAILS DR | END | 5 | RANCHO PENASQUITOS | AC- Surface Treatment (RPMS) | TYPE I/II | 01/2023 | 06/2023 | 3 | 7 | Residential |
| S2322 | SS-027011 | TWIN TRAILS DR | STIMSON CT | TWIN TRAILS CT | 5 | RANCHO PENASQUITOS | AC- Surface Treatment (RPMS) | TYPE II/III | 01/2023 | 06/2023 | 3 | 7 | Major |
| S2322 | SS-027012 | TWIN TRAILS DR | TWIN TRAILS CT | CAYOTE AV | 5 | RANCHO PENASQUITOS | AC- Surface Treatment (RPMS) | TYPE II/III | 01/2023 | 06/2023 | 3 | 7 | Major |
| S2322 | SS-027018 | TWIN TRAILS DR | OLD WEST AV | BLACK MTN RD | 5 | RANCHO PENASQUITOS | AC- Surface Treatment (RPMS) | TYPE II/III | 01/2023 | 06/2023 | 3 | 7 | Major |
| S2322 | SS-027017 | TWIN TRAILS DR | TRAIL DUST AV | OLD WEST AV | 5 | RANCHO PENASQUITOS | AC- Surface Treatment (RPMS) | TYPE II/III | 01/2023 | 06/2023 | 3 | 7 | Major |
| S2322 | SS-027013 | TWIN TRAILS DR | CAYOTE AV | SUNDANCE AV | 5 | RANCHO PENASQUITOS | AC- Surface Treatment (RPMS) | TYPE II/III | 01/2023 | 06/2023 | 3 | 7 | Major |
| S2322 | SS-027014 | TWIN TRAILS DR | SUNDANCE AV | ROUNDUP AV | 5 | RANCHO PENASQUITOS | AC- Surface Treatment (RPMS) | TYPE II/III | 01/2023 | 06/2023 | 3 | 7 | Major |
| S2322 | SS-027015 | TWIN TRAILS DR | ROUNDUP AV | TRAIL DUST AV | 5 | RANCHO PENASQUITOS | AC- Surface Treatment (RPMS) | TYPE II/III | 01/2023 | 06/2023 | 3 | 7 | Major |
| S2322 | SS-027010 | TWIN TRAILS DR | CARMEL MTN RD | STIMSON CT | 5 | RANCHO PENASQUITOS | AC- Surface Treatment (RPMS) | TYPE II/III | 01/2023 | 06/2023 | 3 | 7 | Major |
| S2322 | SS-031405 | SIENNA CT | SUNDANCE AV | END | 5 | TORREY HIGHLANDS | AC- Surface Treatment (RPMS) | TYPE I/II | 01/2023 | 06/2023 | 3 | 7 | Residential |
| S2322 | SS-031404 | SUNDANCE AV | BEGIN | SIENNA CT | 5 | TORREY HIGHLANDS | AC- Surface Treatment (RPMS) | TYPE I/II | 01/2023 | 06/2023 | 3 | 7 | Residential |
| S2322 | SS-002473 | ANGELUCCI ST | STALMER ST | END | 6 | CLAIREMONT MESA | AC- Surface Treatment (RPMS) | TYPE I/II | 01/2023 | 06/2023 | 3 | 7 | Residential |
| S2322 | SS-002689 | ARGYLE ST | BALTIC ST | BEAGLE ST | 6 | CLAIREMONT MESA | AC- Surface Treatment (RPMS) | TYPE I/II | 01/2023 | 06/2023 | 3 | 7 | Residential |
| S2322 | SS-003789 | BEAGLE ST | ASHFORD ST | BEVIS ST | 6 | CLAIREMONT MESA | AC- Surface Treatment (RPMS) | TYPE I/II | 01/2023 | 06/2023 | 3 | 7 | Residential |
| S2322 | SS-003791 | BEAGLE ST | BEVIS ST | ATLAS ST | 6 | CLAIREMONT MESA | AC- Surface Treatment (RPMS) | TYPE I/II | 01/2023 | 06/2023 | 3 | 7 | Residential |
| S2322 | SS-009205 | DIANE AV | CONRAD AV | APPLETON ST | 6 | CLAIREMONT MESA | AC- Surface Treatment (RPMS) | TYPE I/II | 01/2023 | 06/2023 | 3 | 7 | Residential |
| S2322 | SS-009194 | DIANE AV | DIANE CT | DIANE PL | 6 | CLAIREMONT MESA | AC- Surface Treatment (RPMS) | TYPE I/II | 01/2023 | 06/2023 | 3 | 7 | Residential |
| S2322 | SS-009197 | DIANE AV | CORK PL | COBB DR | 6 | CLAIREMONT MESA | AC- Surface Treatment (RPMS) | TYPE I/II | 01/2023 | 06/2023 | 3 | 7 | Residential |
| S2322 | SS-009198 | DIANE AV | LEHRER DR | CORK PL | 6 | CLAIREMONT MESA | AC- Surface Treatment (RPMS) | TYPE I/II | 01/2023 | 06/2023 | 3 | 7 | Residential |
| S2322 | SS-009193 | DIANE AV | DIANE PL | END | 6 | CLAIREMONT MESA | AC- Surface Treatment (RPMS) | TYPE I/II | 01/2023 | 06/2023 | 3 | 7 | Residential |
| 52322 | SS-009195 | DIANE AV | CRISP WY | DIANE CT | 6 | CLAIREMONT MESA | AC- Surface Treatment (RPMS) | TYPE I/II | 01/2023 | 06/2023 | 3 | 7 | Residential |

FY2023 Road Maintenance and Rehabilitation Account Project List

| Project Title | Segment ID | Street Name | Cross Street 1 | Cross Street 2 | Council | Project Location | Activity | Project Descripton | Estimated Con | struction Dates | Estimated (# of y | | Functional |
|------------------|------------------------|--------------------------------|-----------------------------------|---------------------------------|----------|------------------------------------|--|----------------------------|--------------------|--------------------|----------------------|-----|----------------------------|
| | | | | | District | (Community Planning Area) | - | | Begin | End | Min | Max | Classification |
| S2322 | SS-009196 | DIANE AV | COBB DR | CRISP WY | 6 | CLAIREMONT MESA | AC- Surface Treatment (RPMS) | TYPE I/II | 01/2023 | 06/2023 | 3 | 7 | Residential |
| S2322 | SS-009200 | DIANE AV | APPLETON ST | ABERDEEN ST | 6 | CLAIREMONT MESA | AC- Surface Treatment (RPMS) | TYPE I/II | 01/2023 | 06/2023 | 3 | 7 | Residential |
| S2322 S2322 | SS-009199 SS-009209 | DIANE AV DIANE CT | ABERDEEN ST DIANE AV | LEHRER DR END | 6 | CLAIREMONT MESA CLAIREMONT MESA | AC- Surface Treatment (RPMS) AC- Surface Treatment (RPMS) | TYPE I/II TYPE I/II | 01/2023 01/2023 | 06/2023 06/2023 | 3 | 7 | Residential Residential |
| S2322 | SS-009210 | DIANE PL | DIANE AV | END | 6 | CLAIREMONT MESA | AC- Surface Treatment (RPMS) | TYPE I/II | 01/2023 | 06/2023 | 3 | 7 | Residential |
| \$2322 | SS-016276 | LEHRER DR | DAWNE ST | END | 6 | CLAIREMONT MESA | AC- Surface Treatment (RPMS) | TYPE I/II | 01/2023 | 06/2023 | 3 | 7 | Residential |
| S2322 | SS-016271 | LEHRER DR | DIANE AV | DAWNE ST | 6 | CLAIREMONT MESA | AC- Surface Treatment (RPMS) | TYPE I/II | 01/2023 | 06/2023 | 3 | 7 | Residential |
| S2322 | SS-019330 | MT ETNA DR | MT CASTLE AV | GENESEE AV | 6 | CLAIREMONT MESA | AC- Surface Treatment (RPMS) | TYPE II/III | 01/2023 | 06/2023 | 3 | 7 | Prime |
| S2322 | SS-019333 | MT ETNA DR | MT HERBERT AV | MT FORAKER AV | 6 | CLAIREMONT MESA | AC- Surface Treatment (RPMS) | TYPE II/III | 01/2023 | 06/2023 | 3 | 7 | Prime |
| \$2322 | SS-019331 | MT ETNA DR | MT EVEREST BL | MT CASTLE AV | 6 | CLAIREMONT MESA CLAIREMONT MESA | AC- Surface Treatment (RPMS) | TYPE II/III | 01/2023 | 06/2023 | 3 | 7 | Prime Prime |
| \$2322 \$2322 | SS-019329 SS-019332 | MT ETNA DR MT ETNA DR | MT FORAKER AV MT DAVIS AV | MT DAVIS AV MT EVEREST BL | 6 | CLAIREMONT MESA | AC- Surface Treatment (RPMS) AC- Surface Treatment (RPMS) | TYPE II/III TYPE II/III | 01/2023 01/2023 | 06/2023 06/2023 | 3 | 7 | Prime |
| S2322 | SS-019361 | MT FRISSELL DR | MT HERBERT AV | MT FORAKER AV | 6 | CLAIREMONT MESA | AC- Surface Treatment (RPMS) | TYPE I/II | 01/2023 | 06/2023 | 3 | 7 | Residential |
| \$2322 | SS-019365 | MT GAYWAS DR | MT HERBERT AV | MT FORAKER AV | 6 | CLAIREMONT MESA | AC- Surface Treatment (RPMS) | TYPE I/II | 01/2023 | 06/2023 | 3 | 7 | Residential |
| S2322 | SS-019382 | MT HERBERT AV | MT GAYWAS DR | MT HAY DR | 6 | CLAIREMONT MESA | AC- Surface Treatment (RPMS) | TYPE II/III | 01/2023 | 06/2023 | 3 | 7 | Prime |
| S2322 | SS-019380 | MT HERBERT AV | MT HARRIS DR | GENESEE AV | 6 | CLAIREMONT MESA | AC- Surface Treatment (RPMS) | TYPE II/III | 01/2023 | 06/2023 | 3 | 7 | Prime |
| S2322 | SS-019381 | MT HERBERT AV | MT HAY DR | MT HARRIS DR | 6 | CLAIREMONT MESA | AC- Surface Treatment (RPMS) | TYPE II/III | 01/2023 | 06/2023 | 3 | 7 | Prime |
| \$2322 | SS-019386 | MT HERBERT AV | MT LAUDO DR | MT KING DR | 6 | CLAIREMONT MESA | AC- Surface Treatment (RPMS) | TYPE II/III | 01/2023 | 06/2023 | 3 | 7 | Prime |
| \$2322 \$2322 | SS-019385 SS-019383 | MT HERBERT AV MT HERBERT AV | MT KING DR MT FRISSELL DR | MT ETNA DR MT GAYWAS DR | 6 | CLAIREMONT MESA CLAIREMONT MESA | AC- Surface Treatment (RPMS) AC- Surface Treatment (RPMS) | TYPE II/III TYPE II/III | 01/2023 01/2023 | 06/2023 06/2023 | 3 | 7 | Prime Prime |
| 52322 | SS-025514 | STALMER ST | ANGELUCCI ST | LINDA VISTA (FTG) RD | 6 | CLAIREMONT MESA | AC- Surface Treatment (RPMS) AC- Surface Treatment (RPMS) | TYPE I/II | 01/2023 | 06/2023 | 3 | 7 | Residential |
| S2322 S2322 | SS-025513 | STALMER ST | ATLAS ST | ANGELUCCI ST | 6 | CLAIREMONT MESA | AC- Surface Treatment (RPMS) | TYPE I/II | 01/2023 | 06/2023 | 3 | 7 | Residential |
| \$2322 | SS-030268 | LOCHLOMOND ST | KIRKCALDY DR | ARMOUR ST | 6 | KEARNY MESA | AC- Surface Treatment (RPMS) | TYPE I/II | 01/2023 | 06/2023 | 3 | 7 | Residential |
| S2322 | SS-020783 | OTHELLO AV | DELLWOOD ST | RUFFNER ST | 6 | KEARNY MESA | AC- Surface Treatment (RPMS) | TYPE II/III | 01/2023 | 06/2023 | 3 | 7 | Prime |
| S2322 | SS-020787 | OTHELLO AV | KIRKCALDY DR | CALEDONIA DR | 6 | KEARNY MESA | AC- Surface Treatment (RPMS) | TYPE I/II | 01/2023 | 06/2023 | 3 | 7 | Residential |
| S2322 | SS-020784 | OTHELLO AV | CALEDONIA DR | DELLWOOD ST | 6 | KEARNY MESA | AC- Surface Treatment (RPMS) | TYPE II/III | 01/2023 | 06/2023 | 3 | 7 | Prime |
| S2322 | SS-020782 | OTHELLO AV | RUFFNER ST | CONVOY ST | 6 | KEARNY MESA | AC- Surface Treatment (RPMS) AC- Surface Treatment (RPMS) | TYPE II/III | 01/2023 | 06/2023 | 3 | 7 | Prime |
| S2322 S2322 | SS-001686 SS-030131 | ACRUX DR AQUARIUS DR | AQUARIUS DR AQUARIUS PL | SPICA DR WESTONHILL DR | 6 | MIRA MESA MIRA MESA | AC- Surface Treatment (RPMS) AC- Surface Treatment (RPMS) | TYPE I/II TYPE II/III | 01/2023 01/2023 | 06/2023 06/2023 | 3 | 7 | Residential Prime |
| S2322 | SS-030131 SS-030127 | AQUARIUS DR | MENKAR RD | KELOWNA RD | 6 | MIRA MESA | AC- Surface Treatment (RPMS) | TYPE II/III | 01/2023 | 06/2023 | 3 | 7 | Prime |
| \$2322 | SS-030130 | AQUARIUS DR | SPICA DR | AQUARIUS PL | 6 | MIRA MESA | AC- Surface Treatment (RPMS) | TYPE II/III | 01/2023 | 06/2023 | 3 | 7 | Prime |
| S2322 | SS-030126 | AQUARIUS DR | KELOWNA RD | MARKAB DR | 6 | MIRA MESA | AC- Surface Treatment (RPMS) | TYPE II/III | 01/2023 | 06/2023 | 3 | 7 | Prime |
| S2322 | SS-030129 | AQUARIUS DR | ACRUX DR | SPICA DR | 6 | MIRA MESA | AC- Surface Treatment (RPMS) | TYPE II/III | 01/2023 | 06/2023 | 3 | 7 | Prime |
| S2322 | SS-030125 | AQUARIUS DR | CAM RUIZ | MENKAR RD | 6 | MIRA MESA | AC- Surface Treatment (RPMS) | TYPE II/III | 01/2023 | 06/2023 | 3 | 7 | Prime |
| S2322 | SS-030128 | AQUARIUS DR | MARKAB DR | ACRUX DR | 6 | MIRA MESA | AC- Surface Treatment (RPMS) | TYPE II/III | 01/2023 | 06/2023 | 3 | 7 | Prime |
| \$2322 \$2322 | SS-003918 SS-004158 | BELLATRIX CT BETELGEUSE WY | MENKAR RD ELTANIN WY | END MENKAR RD | 6 | MIRA MESA MIRA MESA | AC- Surface Treatment (RPMS) AC- Surface Treatment (RPMS) | TYPE I/II TYPE I/II | 01/2023 01/2023 | 06/2023 06/2023 | 3 | 7 | Residential Residential |
| 52322 | SS-004158 SS-004159 | BETELGEUSE WY | BEGIN | ELTANIN WY | 6 | MIRA MESA | AC- Surface Treatment (RPMS) AC- Surface Treatment (RPMS) | TYPE I/II | 01/2023 | 06/2023 | 3 | 7 | Residential |
| S2322 | SS-006193 | CAPCANO RD | MENKAR RD | MENKAR RD | 6 | MIRA MESA | AC- Surface Treatment (RPMS) | TYPE I/II | 01/2023 | 06/2023 | 3 | 7 | Residential |
| \$2322 | SS-006538 | CARROLL CANYON RD | YOUNGSTOWN WY | NANCY RIDGE DR | 6 | MIRA MESA | AC- Surface Treatment (RPMS) | TYPE II/III | 01/2023 | 06/2023 | 3 | 7 | Major |
| S2322 | SS-006539 | CARROLL CANYON RD | SCRANTON RD | YOUNGSTOWN WY | 6 | MIRA MESA | AC- Surface Treatment (RPMS) | TYPE II/III | 01/2023 | 06/2023 | 3 | 7 | Major |
| S2322 | SS-006537 | CARROLL CANYON RD | NANCY RIDGE DR | PACIFIC HEIGHTS BL | 6 | MIRA MESA | AC- Surface Treatment (RPMS) | TYPE II/III | 01/2023 | 06/2023 | 3 | 7 | Major |
| S2322 | SS-006554 | CARROLL RD | LIQUID CT | REHCO RD | 6 | MIRA MESA | AC- Surface Treatment (RPMS) | TYPE I/II | 01/2023 | 06/2023 | 3 | 7 | Collector |
| S2322 | SS-006557 | CARROLL RD | CARROLL CANYON RD | BROWN DEER RD | 6 | MIRA MESA | AC- Surface Treatment (RPMS) | TYPE I/II | 01/2023 | 06/2023 | 3 | 7 | Collector |
| \$2322 \$2322 | SS-006555 SS-006549 | CARROLL RD CARROLL RD | NANCY RIDGE DR CARROLL PARK DR | LIQUID CT NANCY RIDGE DR | 6 | MIRA MESA MIRA MESA | AC- Surface Treatment (RPMS) AC- Surface Treatment (RPMS) | TYPE I/II TYPE I/II | 01/2023 01/2023 | 06/2023 06/2023 | 3 | 7 | Collector Collector |
| \$2322 | SS-006545 | CARROLL RD | BROWN DEER RD | CARROLL PARK DR | 6 | MIRA MESA | AC- Surface Treatment (RPMS) | TYPE I/II | 01/2023 | 06/2023 | 3 | 7 | Collector |
| \$2322 | SS-006553 | CARROLL RD | REHCO RD | CRESTMAR PT | 6 | MIRA MESA | AC- Surface Treatment (RPMS) | TYPE I/II | 01/2023 | 06/2023 | 3 | 7 | Collector |
| S2322 | SS-006551 | CARROLL RD | WARE CT | CAM SANTA FE | 6 | MIRA MESA | AC- Surface Treatment (RPMS) | TYPE I/II | 01/2023 | 06/2023 | 3 | 7 | Collector |
| S2322 | SS-006552 | CARROLL RD | CRESTMAR PT | WARE CT | 6 | MIRA MESA | AC- Surface Treatment (RPMS) | TYPE I/II | 01/2023 | 06/2023 | 3 | 7 | Collector |
| S2322 | SS-006856 | CETUS RD | VELA DR | WESTONHILL DR | 6 | MIRA MESA | AC- Surface Treatment (RPMS) | TYPE I/II | 01/2023 | 06/2023 | 3 | 7 | Residential |
| S2322 | SS-006855 | CETUS RD | SPICA DR | VELA DR | 6 | MIRA MESA | AC- Surface Treatment (RPMS) | TYPE I/II | 01/2023 | 06/2023 | 3 | 7 | Residential |
| \$2322 \$2322 | SS-010278 | ELTANIN WY | BETELGEUSE WY | BRALORNE WY | 6 | MIRA MESA MIRA MESA | AC- Surface Treatment (RPMS) | TYPE I/II | 01/2023 | 06/2023 | 3 | 7 | Residential |
| S2322 S2322 | SS-010411 SS-013568 | ERIDANUS CT HILLERY DR | BEGIN WESTONHILL DR | MENKAR RD GREENFORD DR | 6 | MIRA MESA MIRA MESA | AC- Surface Treatment (RPMS) AC- Surface Treatment (RPMS) | TYPE I/II TYPE I/II | 01/2023 01/2023 | 06/2023 06/2023 | 3 | 7 | Residential Residential |
| S2322 S2322 | SS-013568 SS-013563 | HILLERY DR | RICKERT RD | BLACK MTN RD | 6 | MIRA MESA | AC- Surface Treatment (RPMS) AC- Surface Treatment (RPMS) | TYPE II/III | 01/2023 | 06/2023 | 3 | 7 | Prime |
| S2322 | SS-013565 SS-013567 | HILLERY DR | GREENFORD DR | MARBURY AV | 6 | MIRA MESA | AC- Surface Treatment (RPMS) | TYPE II/III | 01/2023 | 06/2023 | 3 | 7 | Prime |
| \$2322 | SS-013566 | HILLERY DR | MARBURY AV | RICKERT RD | 6 | MIRA MESA | AC- Surface Treatment (RPMS) | TYPE II/III | 01/2023 | 06/2023 | 3 | 7 | Prime |
| S2322 | SS-030563 | HILLERY DR | BLACK MTN RD | WESTVIEW PY | 6 | MIRA MESA | AC- Surface Treatment (RPMS) | TYPE II/III | 01/2023 | 06/2023 | 3 | 7 | Major |
| \$2322 | SS-017456 | MARBURY AV | CHART HOUSE ST | MIRA MESA BL | 6 | MIRA MESA | AC- Surface Treatment (RPMS) | TYPE I/II | 01/2023 | 06/2023 | 3 | 7 | Residential |
| S2322 | SS-017458 | MARBURY AV | MESA WOODS AV | TICKET ST | 6 | MIRA MESA | AC- Surface Treatment (RPMS) | TYPE I/II | 01/2023 | 06/2023 | 3 | 7 | Residential |
| \$2322 \$2322 | SS-017459 SS-017457 | MARBURY AV MARBURY AV | HILLERY DR TICKET ST | MESA WOODS AV CHART HOUSE ST | 6 | MIRA MESA MIRA MESA | AC- Surface Treatment (RPMS) AC- Surface Treatment (RPMS) | TYPE I/II | 01/2023 01/2023 | 06/2023 06/2023 | 3 | 7 | Residential |
| S2322 S2322 | SS-01/45/ SS-018049 | MARBURY AV MENKAR RD | JONNY LN | GILES WY | 6 | MIRA MESA MIRA MESA | AC- Surface Treatment (RPMS) AC- Surface Treatment (RPMS) | TYPE I/II TYPE II/III | 01/2023 | 06/2023 | 3 | 7 | Residential Major |
| 52322 | SS-018049 SS-018048 | MENKAR RD | GILES WY | HARLOW TR | 6 | MIRA MESA | AC- Surface Treatment (RPMS) AC- Surface Treatment (RPMS) | TYPE II/III | 01/2023 | 06/2023 | 3 | 7 | Major |
| S2322 | SS-018039 | MENKAR RD | ALKAID DR | BELLATRIX CT | 6 | MIRA MESA | AC- Surface Treatment (RPMS) | TYPE II/III | 01/2023 | 06/2023 | 3 | 7 | Major |
| \$2322 | SS-018040 | MENKAR RD | BELLATRIX CT | VELA DR | 6 | MIRA MESA | AC- Surface Treatment (RPMS) | TYPE II/III | 01/2023 | 06/2023 | 3 | 7 | Major |
| \$2322 | SS-018037 | MENKAR RD | CAPCANO RD | BETELGEUSE WY | 6 | MIRA MESA | AC- Surface Treatment (RPMS) | TYPE II/III | 01/2023 | 06/2023 | 3 | 7 | Major |
| \$2322 | SS-018047 | MENKAR RD | HARLOW TR | ELKINS CV | 6 | MIRA MESA | AC- Surface Treatment (RPMS) | TYPE II/III | 01/2023 | 06/2023 | 3 | 7 | Major |
| S2322 | SS-018041 | MENKAR RD | SPICA DR | ALKAID DR | 6 | MIRA MESA | AC- Surface Treatment (RPMS) | TYPE II/III | 01/2023 | 06/2023 | 3 | 7 | Major |
| S2322 | SS-018038 | MENKAR RD | WESTONHILL DR | CAPCANO RD | 6 | MIRA MESA | AC- Surface Treatment (RPMS) | TYPE II/III | 01/2023 | 06/2023 | 3 | 7 | Major |
| \$2322 \$2322 | SS-018043 SS-018035 | MENKAR RD MENKAR RD | VELA DR REVELSTOKE WY | ERIDANUS CT CAPCANO RD | 6 | MIRA MESA MIRA MESA | AC- Surface Treatment (RPMS) AC- Surface Treatment (RPMS) | TYPE II/III TYPE II/III | 01/2023 01/2023 | 06/2023 06/2023 | 3 | 7 | Major |
| S2322 S2322 | SS-018035 SS-018044 | MENKAR RD | HADAR DR | SPICA DR | 6 | MIRA MESA | AC- Surface Treatment (RPMS) AC- Surface Treatment (RPMS) | TYPE II/III TYPE II/III | 01/2023 | 06/2023 | 3 | 7 | Major Major |
| S2322 S2322 | SS-018044 SS-018045 | MENKAR RD | MARKAB DR | HADAR DR | 6 | MIRA MESA | AC- Surface Treatment (RPMS) AC- Surface Treatment (RPMS) | TYPE II/III | 01/2023 | 06/2023 | 3 | 7 | Major |
| \$2322 | SS-018036 | MENKAR RD | BETELGEUSE WY | REVELSTOKE WY | 6 | MIRA MESA | AC- Surface Treatment (RPMS) | TYPE II/III | 01/2023 | 06/2023 | 3 | 7 | Major |
| S2322 | SS-018050 | MENKAR RD | AQUARIUS DR | JONNY LN | 6 | MIRA MESA | AC- Surface Treatment (RPMS) | TYPE II/III | 01/2023 | 06/2023 | 3 | 7 | Major |
| | SS-018042 | MENKAR RD | ERIDANUS CT | WESTONHILL DR | 6 | MIRA MESA | AC- Surface Treatment (RPMS) | TYPE II/III | 01/2023 | 06/2023 | 3 | 7 | Major |

FY2023 Road Maintenance and Rehabilitation Account Project List

| Project Title | Segment ID | Street Name | Cross Street 1 | Cross Street 2 | Council District | Project Location (Community Planning Area) | Activity | Project Descripton | Estimated Construction Da | (# of years) | Functional Classification |
|-------------------------|------------------------|------------------------------|----------------------------------|--------------------------|---------------------|---|--|----------------------------|----------------------------------|------------------|------------------------------|
| S2322 | SS-018046 | MENKAR RD | ELKINS CV | MARKAB DR | 6 | MIRA MESA | AC- Surface Treatment (RPMS) | TYPE II/III | Begin End 01/2023 06/202 | Min Max 3 3 7 | Major |
| S2322 | SS-025356 | SPICA DR | AQUARIUS DR | CETUS RD | 6 | MIRA MESA | AC- Surface Treatment (RPMS) | TYPE I/II | 01/2023 06/202 | | Residential |
| S2322 | SS-025354 | SPICA DR | ACRUX DR | MENKAR RD | 6 | MIRA MESA | AC- Surface Treatment (RPMS) | TYPE I/II | 01/2023 06/202 | | Residential |
| S2322 | SS-025355 | SPICA DR | CETUS RD | ACRUX DR | 6 | MIRA MESA | AC- Surface Treatment (RPMS) | TYPE I/II | 01/2023 06/202 | | Residential |
| S2322 | SS-027468 | VELA DR | CETUS RD | MENKAR RD | 6 | MIRA MESA | AC- Surface Treatment (RPMS) | TYPE I/II | 01/2023 06/202 | 3 3 7 | Residential |
| S2322 | SS-004839 | BRIAR CT | WEST CANYON AV | END | 7 | KEARNY MESA | AC- Surface Treatment (RPMS) | TYPE I/II | 01/2023 06/202 | 3 3 7 | Residential |
| S2322 | SS-008637 | DALEY CENTER DR | GRANITE RIDGE DR | AERO DR | 7 | KEARNY MESA | AC- Surface Treatment (RPMS) | TYPE II/III | 01/2023 06/202 | 3 3 7 | Major |
| S2322 | SS-008639 | DALEY CENTER DR | STONECREST BL | GRANITE RIDGE DR | 7 | KEARNY MESA | AC- Surface Treatment (RPMS) | TYPE II/III | 01/2023 06/202 | 3 3 7 | Major |
| S2322 | SS-008638 | DALEY CENTER DR | BEGIN | STONECREST BL | 7 | KEARNY MESA | AC- Surface Treatment (RPMS) | TYPE II/III | 01/2023 06/202 | 3 3 7 | Major |
| S2322 | SS-012537 | GRANITE RIDGE DR | WEST CANYON AV | DALEY CENTER DR | 7 | KEARNY MESA | AC- Surface Treatment (RPMS) | TYPE II/III | 01/2023 06/202 | | Major |
| S2322 | SS-025641 | STONECREST BL | WEST CANYON AV | DALEY CENTER DR | 7 | KEARNY MESA | AC- Surface Treatment (RPMS) | TYPE I/II | 01/2023 06/202 | | Collector |
| S2322 | SS-028454 | WEST CANYON AV | STONECREST BL | WEST CANYON TR | 7 | KEARNY MESA | AC- Surface Treatment (RPMS) | TYPE I/II | 01/2023 06/202 | | Collector |
| S2322 | SS-028456 | WEST CANYON AV | BEGIN | BRIAR CT | 7 | KEARNY MESA | AC- Surface Treatment (RPMS) | TYPE II/III | 01/2023 06/202 | | Major |
| S2322 | SS-028455 | WEST CANYON AV | BRIAR CT | STONECREST BL | 7 | KEARNY MESA | AC- Surface Treatment (RPMS) | TYPE II/III | 01/2023 06/202 | | Major |
| S2322 | SS-028452 | WEST CANYON AV | GRANITE RIDGE DR | AERO DR | 7 | KEARNY MESA | AC- Surface Treatment (RPMS) | TYPE I/II | 01/2023 06/202 | | Collector |
| S2322 | SS-028453 | WEST CANYON AV | WEST CANYON TR | GRANITE RIDGE DR | 7 | KEARNY MESA | AC- Surface Treatment (RPMS) | TYPE I/II | 01/2023 06/202 | | Collector |
| S2322 | SS-028457 | WEST CANYON TR | WEST CANYON AV | END | 7 | KEARNY MESA | AC- Surface Treatment (RPMS) | TYPE I/II | 01/2023 06/202 | | Residential |
| S2322 | SS-008298 | CROWLEY CT | VOLCLAY DR | END | 7 | NAVAJO | AC- Surface Treatment (RPMS) | TYPE I/II | 01/2023 06/202 | | Residential |
| S2322 | SS-023688 | RUANE ST | JENNITE DR | END | 7 | NAVAJO | AC- Surface Treatment (RPMS) | TYPE I/II | 01/2023 06/202 | | Residential |
| S2322 | SS-023687 | RUANE ST | VOLCLAY DR | JENNITE DR | 7 | NAVAJO | AC- Surface Treatment (RPMS) | TYPE I/II | 01/2023 06/202 | | Residential |
| S2322 | SS-023686 | RUANE ST | GOLFCREST DR | VOLCLAY DR | 7 | NAVAJO | AC- Surface Treatment (RPMS) | TYPE I/II | 01/2023 06/202 | | Residential |
| S2322 | SS-002510 | ANTIGUA BL | GUINCHO CT | BRAVO CT | 7 | TIERRASANTA | AC- Surface Treatment (RPMS) | TYPE II/III | 01/2023 06/202 | | Prime |
| S2322 | SS-002511 | ANTIGUA BL | BRAVO CT POPULISTO PD | TORTUGA CT | 7 | TIERRASANTA | AC- Surface Treatment (RPMS) | TYPE II/III | 01/2023 06/202 | | Prime |
| S2322 S2322 | SS-002509 | ANTIGUA BL | ROBUSTO RD | AMARO DR | 7 | TIERRASANTA | AC- Surface Treatment (RPMS) | TYPE II/III | 01/2023 06/202 | | Prime |
| | SS-002508 | ANTIGUA BL | AMARO DR MATADOR CT | GUINCHO CT | 7 | TIERRASANTA TIERRASANTA | AC- Surface Treatment (RPMS) | TYPE II/III | 01/2023 06/202 | | Major |
| S2322 S2322 | SS-002514 | ANTIGUA BL | | ROBUSTO RD | 7 | | AC- Surface Treatment (RPMS) | TYPE II/III | 01/2023 06/202 | | Prime |
| | SS-002515 | ANTIGUA BL | CARIOCA CT | MATADOR CT CARIOCA CT | 7 | TIERRASANTA | AC- Surface Treatment (RPMS) AC- Surface Treatment (RPMS) | TYPE II/III | 01/2023 06/202 | | Prime |
| S2322 S2322 | SS-002516 SS-002512 | ANTIGUA BL ANTIGUA BL | CLAIREMONT MESA BL TORTUGA CT | SANTO RD | 7 | TIERRASANTA | AC- Surface Treatment (RPMS) AC- Surface Treatment (RPMS) | TYPE II/III TYPE II/III | 01/2023 06/202 01/2023 06/202 | | Prime |
| S2322 S2322 | SS-002512 SS-003104 | AVNDA CIRCO | OROZCO RD | OROZCO RD | 7 | TIERRASANTA | AC- Surface Treatment (RPMS) AC- Surface Treatment (RPMS) | TYPE I/II | 01/2023 06/202 | | Residential |
| S2322 S2322 | SS-003104 SS-003238 | AVNDA CIRCO AVNDA SANCHEZ | TORTUGA RD | OROZCO RD | 7 | TIERRASANTA | AC- Surface Treatment (RPMS) AC- Surface Treatment (RPMS) | TYPE I/II | 01/2023 06/202 | | Residential |
| S2322 S2322 | SS-003238 SS-004812 | BRAVO CT | BEGIN | ANTIGUA BL | 7 | TIERRASANTA | AC- Surface Treatment (RPMS) AC- Surface Treatment (RPMS) | TYPE I/II | 01/2023 06/202 | | Residential |
| S2322 | SS-006299 | CARIOCA CT | VERACRUZ CT | END | 7 | TIERRASANTA | AC- Surface Treatment (RPMS) | TYPE I/II | 01/2023 06/202 | | Residential |
| S2322 | SS-006298 | CARIOCA CT | ANTIGUA BL | VERACRUZ CT | 7 | TIERRASANTA | AC- Surface Treatment (RPMS) | TYPE I/II | 01/2023 06/202 | | Residential |
| S2322 | SS-009132 | DESPEJO PL | LA MORADA DR | END | 7 | TIERRASANTA | AC- Surface Treatment (RPMS) | TYPE I/II | 01/2023 06/202 | | Residential |
| S2322 | SS-009132 | EL CABO CT | HERMANOS RD | END | 7 | TIERRASANTA | AC- Surface Treatment (RPMS) | TYPE I/II | 01/2023 06/202 | | Residential |
| S2322 | SS-010081 | EL COMAL DR | LA MORADA DR | SANTO RD | 7 | TIERRASANTA | AC- Surface Treatment (RPMS) | TYPE I/II | 01/2023 06/202 | | Residential |
| S2322 | SS-010080 | EL COMAL DR | AMARO DR | LA MORADA DR | 7 | TIERRASANTA | AC- Surface Treatment (RPMS) | TYPE I/II | 01/2023 06/202 | | Residential |
| S2322 | SS-010086 | EL HONCHO PL | AMARO DR | END | 7 | TIERRASANTA | AC- Surface Treatment (RPMS) | TYPE I/II | 01/2023 06/202 | | Residential |
| S2322 | SS-012800 | GUINCHO CT | BEGIN | ANTIGUA BL | 7 | TIERRASANTA | AC- Surface Treatment (RPMS) | TYPE I/II | 01/2023 06/202 | | Residential |
| S2322 | SS-012801 | GUINCHO PL | GUINCHO RD | END | 7 | TIERRASANTA | AC- Surface Treatment (RPMS) | TYPE I/II | 01/2023 06/202 | | Residential |
| S2322 | SS-012802 | GUINCHO RD | GUINCHO PL | OROZCO RD | 7 | TIERRASANTA | AC- Surface Treatment (RPMS) | TYPE I/II | 01/2023 06/202 | | Residential |
| S2322 | SS-015666 | LA MORADA CT | BEGIN | LA MORADA DR | 7 | TIERRASANTA | AC- Surface Treatment (RPMS) | TYPE I/II | 01/2023 06/202 | | Residential |
| S2322 | SS-015668 | LA MORADA DR | LA MORADA CT | AMARO DR | 7 | TIERRASANTA | AC- Surface Treatment (RPMS) | TYPE I/II | 01/2023 06/202 | | Residential |
| S2322 | SS-015667 | LA MORADA DR | BEGIN | LA MORADA CT | 7 | TIERRASANTA | AC- Surface Treatment (RPMS) | TYPE I/II | 01/2023 06/202 | | Residential |
| S2322 | SS-015671 | LA MORADA DR | SALACOT CT | TORCA CT | 7 | TIERRASANTA | AC- Surface Treatment (RPMS) | TYPE I/II | 01/2023 06/202 | | Residential |
| S2322 | SS-015672 | LA MORADA DR | TORCA CT | EL COMAL DR | 7 | TIERRASANTA | AC- Surface Treatment (RPMS) | TYPE I/II | 01/2023 06/202 | 3 3 7 | Residential |
| S2322 | SS-015670 | LA MORADA DR | DESPEJO PL | SALACOT CT | 7 | TIERRASANTA | AC- Surface Treatment (RPMS) | TYPE I/II | 01/2023 06/202 | | Residential |
| S2322 | SS-015669 | LA MORADA DR | AMARO DR | DESPEJO PL | 7 | TIERRASANTA | AC- Surface Treatment (RPMS) | TYPE I/II | 01/2023 06/202 | 3 3 7 | Residential |
| S2322 | SS-017756 | MATADOR CT | ANTIGUA BL | END | 7 | TIERRASANTA | AC- Surface Treatment (RPMS) | TYPE I/II | 01/2023 06/202 | 3 3 7 | Residential |
| S2322 | SS-019455 | MUCHACHA WY | ROBUSTO RD | AMARO DR | 7 | TIERRASANTA | AC- Surface Treatment (RPMS) | TYPE I/II | 01/2023 06/202 | 3 3 7 | Residential |
| S2322 | SS-020717 | OROZCO RD | TORTUGA RD | AVNDA SANCHEZ | 7 | TIERRASANTA | AC- Surface Treatment (RPMS) | TYPE I/II | 01/2023 06/202 | | Residential |
| S2322 | SS-020713 | OROZCO RD | AVNDA CIRCO | AMARO DR | 7 | TIERRASANTA | AC- Surface Treatment (RPMS) | TYPE I/II | 01/2023 06/202 | 3 3 7 | Residential |
| S2322 | SS-020714 | OROZCO RD | AVNDA CIRCO | AVNDA CIRCO | 7 | TIERRASANTA | AC- Surface Treatment (RPMS) | TYPE I/II | 01/2023 06/202 | | Residential |
| S2322 | SS-020715 | OROZCO RD | AMARO DR | GUINCHO RD | 7 | TIERRASANTA | AC- Surface Treatment (RPMS) | TYPE I/II | 01/2023 06/202 | | Residential |
| S2322 | SS-020716 | OROZCO RD | GUINCHO RD | TORTUGA RD | 7 | TIERRASANTA | AC- Surface Treatment (RPMS) | TYPE I/II | 01/2023 06/202 | | Residential |
| S2322 | SS-021652 | PEREZ CT | BEGIN | ROBUSTO RD | 7 | TIERRASANTA | AC- Surface Treatment (RPMS) | TYPE I/II | 01/2023 06/202 | | Residential |
| S2322 | SS-023351 | ROBUSTO RD | PEREZ CT | AVNDA CIRCO | 7 | TIERRASANTA | AC- Surface Treatment (RPMS) | TYPE I/II | 01/2023 06/202 | | Residential |
| S2322 | SS-023353 | ROBUSTO RD | ANTIGUA BL | MUCHACHA WY | 7 | TIERRASANTA | AC- Surface Treatment (RPMS) | TYPE I/II | 01/2023 06/202 | | Residential |
| S2322 | SS-023352 | ROBUSTO RD | MUCHACHA WY | PEREZ CT | 7 | TIERRASANTA | AC- Surface Treatment (RPMS) | TYPE I/II | 01/2023 06/202 | | Residential |
| S2322 | SS-023896 | SALACOT CT | LA MORADA DR | END | 7 | TIERRASANTA | AC- Surface Treatment (RPMS) | TYPE I/II | 01/2023 06/202 | | Residential |
| S2322 | SS-024312 | SANTO RD | ANTIGUA BL | MENORCA WY | 7 | TIERRASANTA | AC- Surface Treatment (RPMS) | TYPE I/II | 01/2023 06/202 | | Collector |
| S2322 | SS-024313 | SANTO RD | REMORA ST | ANTIGUA BL | 7 | TIERRASANTA | AC- Surface Treatment (RPMS) | TYPE I/II | 01/2023 06/202 | | Collector |
| S2322 | SS-024311 | SANTO RD | MENORCA WY | EL COMAL DR | 7 | TIERRASANTA | AC- Surface Treatment (RPMS) | TYPE I/II | 01/2023 06/202 | | Collector |
| S2322 | SS-024310 | SANTO RD | EL COMAL DR | PORTOBELO DR | 7 | TIERRASANTA | AC- Surface Treatment (RPMS) | TYPE I/II | 01/2023 06/202 | | Collector |
| S2322 | SS-024314 | SANTO RD | CLAIREMONT MESA BL | REMORA ST | 7 | TIERRASANTA | AC- Surface Treatment (RPMS) | TYPE I/II | 01/2023 06/202 | | Collector |
| S2322 | SS-026642 | TORCA CT | LA MORADA DR | END | / | TIERRASANTA | AC- Surface Treatment (RPMS) | TYPE I/II | 01/2023 06/202 | | Residential |
| S2322 | SS-026698 | TORTUGA CT | BEGIN | ANTIGUA BL | 7 | TIERRASANTA | AC- Surface Treatment (RPMS) | TYPE I/II | 01/2023 06/202 | | Residential |
| S2322 | SS-026699 | TORTUGA RD | AVNDA SANCHEZ | OROZCO RD | 7 | TIERRASANTA | AC- Surface Treatment (RPMS) | TYPE I/II | 01/2023 06/202 | | Residential |
| S2322 | SS-027489 | VERACRUZ CT | BEGIN | CARIOCA CT | 7 | TIERRASANTA | AC- Surface Treatment (RPMS) | TYPE I/II | 01/2023 06/202 | | Residential |
| S2323 | SS-003678 | BAY SUMMIT PL | BEGIN | TESLA ST | 2 | CLAIREMONT MESA | AC- Surface Treatment (RPMS) | TYPE I/II | 03/2023 08/202 | | Residential |
| S2323 | SS-003677 | BAY SUMMIT PL | TESLA ST | END | 2 | CLAIREMONT MESA | AC- Surface Treatment (RPMS) | TYPE I/II | 03/2023 08/202 | | Residential |
| S2323 | SS-008162 | COWLEY WY | AUGUST ST | JULY ST | 2 | CLAIREMONT MESA | AC- Surface Treatment (RPMS) | TYPE I/II | 03/2023 08/202 | | Residential |
| S2323 | SS-008163 | COWLEY WY | SEPTEMBER ST | AUGUST ST | 2 | CLAIREMONT MESA | AC- Surface Treatment (RPMS) | TYPE I/II | 03/2023 08/202 | | Residential |
| | SS-008159 | COWLEY WY | JELLETT ST | HUXLEY ST | 2 | CLAIREMONT MESA | AC- Surface Treatment (RPMS) | TYPE I/II | 03/2023 08/202 | | Residential |
| S2323 | | | LISTER ST | JELLETT ST | 2 | CLAIREMONT MESA | AC- Surface Treatment (RPMS) | TYPE I/II | 03/2023 08/202 | 3 3 7 | Residential |
| S2323 S2323 S2323 | SS-008160 SS-008161 | COWLEY WY COWLEY WY | JULY ST | LISTER ST | 2 | CLAIREMONT MESA | AC- Surface Treatment (RPMS) | TYPE I/II | 03/2023 08/202 | 3 3 7 | Residential |

APPENDIX B

FIRE HYDRANT METER PROGRAM

| CITY OF SAN DIEGO CALIFORNIA | NUMBER | DEPARTMENT |
|---|----------------------------|------------------|
| DEPARTMENT INSTRUCTIONS | DI 55.27 | Water Department |
| SUBJECT | PAGE 1 OF 10 | EFFECTIVE DATE |
| FIRE HYDRANT METER PROGRAM (FORMERLY: CONSTRUCTION METER PROGRAM) | | October 15, 2002 |
| | SUPERSEDES | DATED |
| | DI 55.27 | April 21, 2000 |

1. **PURPOSE**

1.1 To establish a Departmental policy and procedure for issuance, proper usage and charges for fire hydrant meters.

2. <u>AUTHORITY</u>

- 2.1 All authorities and references shall be current versions and revisions.
- 2.2 San Diego Municipal Code (NC) Chapter VI, Article 7, Sections 67.14 and 67.15
- 2.3 Code of Federal Regulations, Safe Drinking Water Act of 1986
- 2.4 California Code of Regulations, Titles 17 and 22
- 2.5 California State Penal Code, Section 498B.0
- 2.6 State of California Water Code, Section 110, 500-6, and 520-23
- 2.7 Water Department Director

Reference

- 2.8 State of California Guidance Manual for Cross Connection Programs
- 2.9 American Water Works Association Manual M-14, Recommended Practice for Backflow Prevention
- 2.10 American Water Works Association Standards for Water Meters
- 2.11 U.S.C. Foundation for Cross Connection Control and Hydraulic Research Manual

3. **DEFINITIONS**

3.1 **Fire Hydrant Meter:** A portable water meter which is connected to a fire hydrant for the purpose of temporary use. (These meters are sometimes referred to as Construction Meters.)

| CITY OF SAN DIEGO CALIFORNIA DEPARTMENT INSTRUCTIONS | NUMBER DI 55.27 | DEPARTMENT Water Department |
|---|--------------------|---------------------------------------|
| SUBJECT | | EFFECTIVE DATE |
| FIRE HYDRANT METER PROGRAM (FORMERLY: CONSTRUCTION METER PROGRAM) | PAGE 2OF 10 | October 15, 2002 |
| | SUPERSEDES | DATED |
| | DI 55.27 | April 21, 2000 |

- 3.2 **Temporary Water Use:** Water provided to the customer for no longer than twelve (12) months.
- 3.3 **Backflow Preventor:** A Reduced Pressure Principal Assembly connected to the outlet side of a Fire Hydrant Meter.

4. **<u>POLICY</u>**

- 4.1 The Water Department shall collect a deposit from every customer requiring a fire hydrant meter and appurtenances prior to providing the meter and appurtenances (see Section 7.1 regarding the Fees and Deposit Schedule). The deposit is refundable upon the termination of use and return of equipment and appurtenances in good working condition.
- 4.2 Fire hydrant meters will have a 2 ¹/₂" swivel connection between the meter and fire hydrant. The meter shall not be connected to the 4" port on the hydrant. All Fire Hydrant Meters issued shall have a Reduced Pressure Principle Assembly (RP) as part of the installation. Spanner wrenches are the only tool allowed to turn on water at the fire hydrant.
- 4.3 The use of private hydrant meters on City hydrants is prohibited, with exceptions as noted below. All private fire hydrant meters are to be phased out of the City of San Diego. All customers who wish to continue to use their own fire hydrant meters must adhere to the following conditions:
 - a. Meters shall meet all City specifications and American Water Works Association (AWWA) standards.
 - b. Customers currently using private fire hydrant meters in the City of San Diego water system will be allowed to continue using the meter under the following conditions:
 - 1. The customer must submit a current certificate of accuracy and calibration results for private meters and private backflows annually to the City of San Diego, Water Department, Meter Shop.

| CITY OF SAN DIEGO CALIFORNIA DEPARTMENT INSTRUCTIONS | NUMBER DI 55.27 | DEPARTMENT Water Department |
|--|----------------------------------|---------------------------------------|
| SUBJECT FIRE HYDRANT METER PROGRAM (FORMERLY: CONSTRUCTION METER PROGRAM) | PAGE 30F 10 | EFFECTIVE DATE October 15, 2002 |
| | SUPERSEDES DI 55.27 | DATED April 21, 2000 |

- 2. The meter must be properly identifiable with a clearly labeled serial number on the body of the fire hydrant meter. The serial number shall be plainly stamped on the register lid and the main casing. Serial numbers shall be visible from the top of the meter casing and the numbers shall be stamped on the top of the inlet casing flange.
- 3. All meters shall be locked to the fire hydrant by the Water Department, Meter Section (see Section 4.7).
- 4. All meters shall be read by the Water Department, Meter Section (see Section 4.7).
- 5. All meters shall be relocated by the Water Department, Meter Section (see Section 4.7).
- 6. These meters shall be tested on the anniversary of the original test date and proof of testing will be submitted to the Water Department, Meter Shop, on a yearly basis. If not tested, the meter will not be allowed for use in the City of San Diego.
- 7. All private fire hydrant meters shall have backflow devices attached when installed.
- 8. The customer must maintain and repair their own private meters and private backflows.
- 9. The customer must provide current test and calibration results to the Water Department, Meter Shop after any repairs.
- 10. When private meters are damaged beyond repair, these private meters will be replaced by City owned fire hydrant meters.

| CITY OF SAN DIEGO CALIFORNIA | NUMBER | DEPARTMENT |
|---|--------------------|------------------|
| DEPARTMENT INSTRUCTIONS | DI 55.27 | Water Department |
| SUBJECT | PAGE 40F 10 | EFFECTIVE DATE |
| FIRE HYDRANT METER PROGRAM (FORMERLY: CONSTRUCTION METER PROGRAM) | | October 15, 2002 |
| | SUPERSEDES | DATED |
| | DI 55.27 | April 21, 2000 |

- 11. When a private meter malfunctions, the customer will be notified and the meter will be removed by the City and returned to the customer for repairs. Testing and calibration results shall be given to the City prior to any reinstallation.
- 12. The register shall be hermetically sealed straight reading and shall be readable from the inlet side. Registration shall be in hundred cubic feet.
- 13. The outlet shall have a 2 ½ "National Standards Tested (NST) fire hydrant male coupling.
- 14. Private fire hydrant meters shall not be transferable from one contracting company to another (i.e. if a company goes out of business or is bought out by another company).
- 4.4 All fire hydrant meters and appurtenances shall be installed, relocated and removed by the City of San Diego, Water Department. All City owned fire hydrant meters and appurtenances shall be maintained by the City of San Diego, Water Department, Meter Services.
- 4.5 If any fire hydrant meter is used in violation of this Department Instruction, the violation will be reported to the Code Compliance Section for investigation and appropriate action. Any customer using a fire hydrant meter in violation of the requirements set forth above is subject to fines or penalties pursuant to the Municipal Code, Section 67.15 and Section 67.37.

4.6 **Conditions and Processes for Issuance of a Fire Hydrant Meter**

Process for Issuance

- a. Fire hydrant meters shall only be used for the following purposes:
 - 1. Temporary irrigation purposes not to exceed one year.

| CITY OF SAN DIEGO CALIFORNIA | NUMBER | DEPARTMENT |
|-------------------------------|--------------------|------------------|
| DEPARTMENT INSTRUCTIONS | DI 55.27 | Water Department |
| SUBJECT | | EFFECTIVE DATE |
| | PAGE 5OF 10 | |
| FIRE HYDRANT METER PROGRAM | | October 15, 2002 |
| (FORMERLY: CONSTRUCTION METER | | |
| PROGRAM) | | |
| | SUPERSEDES | DATED |
| | DI 55.27 | April 21, 2000 |

- 2. Construction and maintenance related activities (see Tab 2).
- b. No customer inside or outside the boundaries of the City of San Diego Water Department shall resell any portion of the water delivered through a fire hydrant by the City of San Diego Water Department.
- c. The City of San Diego allows for the issuance of a temporary fire hydrant meter for a period not to exceed 12 months (365 days). An extension can only be granted in writing from the Water Department Director for up to 90 additional days. A written request for an extension by the consumer must be submitted at least 30 days prior to the 12 month period ending. No extension shall be granted to any customer with a delinquent account with the Water Department. No further extensions shall be granted.
- d. Any customer requesting the issuance of a fire hydrant meter shall file an application with the Meter Section. The customer must complete a "Fire Hydrant Meter Application" (Tab 1) which includes the name of the company, the party responsible for payment, Social Security number and/or California ID, requested location of the meter (a detailed map signifying an exact location), local contact person, local phone number, a contractor's license (or a business license), description of specific water use, duration of use at the site and full name and address of the person responsible for payment.
- e. At the time of the application the customer will pay their fees according to the schedule set forth in the Rate Book of Fees and Charges, located in the City Clerk's Office. All fees must be paid by check, money order or cashiers check, made payable to the City Treasurer. Cash will not be accepted.
- f. No fire hydrant meters shall be furnished or relocated for any customer with a delinquent account with the Water Department.
- g. After the fees have been paid and an account has been created, the

| CITY OF SAN DIEGO CALIFORNIA DEPARTMENT INSTRUCTIONS | NUMBER DI 55.27 | DEPARTMENT Water Department |
|---|--------------------|---------------------------------------|
| SUBJECT | PAGE 60F 10 | EFFECTIVE DATE |
| FIRE HYDRANT METER PROGRAM (FORMERLY: CONSTRUCTION METER PROGRAM) | | October 15, 2002 |
| | SUPERSEDES | DATED |
| | DI 55.27 | April 21, 2000 |

meter shall be installed within 48 hours (by the second business day). For an additional fee, at overtime rates, meters can be installed within 24 hours (within one business day).

4.7 **Relocation of Existing Fire Hydrant Meters**

- a. The customer shall call the Fire Hydrant Meter Hotline (herein referred to as "Hotline"), a minimum of 24 hours in advance, to request the relocation of a meter. A fee will be charged to the existing account, which must be current before a work order is generated for the meter's relocation.
- b. The customer will supply in writing the address where the meter is to be relocated (map page, cross street, etc). The customer must update the original Fire Hydrant Meter Application with any changes as it applies to the new location.
- c. Fire hydrant meters shall be read on a monthly basis. While fire hydrant meters and backflow devices are in service, commodity, base fee and damage charges, if applicable, will be billed to the customer on a monthly basis. If the account becomes delinquent, the meter will be removed.

4.8 **Disconnection of Fire Hydrant Meter**

- a. After ten (10) months a "Notice of Discontinuation of Service" (Tab 3) will be issued to the site and the address of record to notify the customer of the date of discontinuance of service. An extension can only be granted in writing from the Water Department Director for up to 90 additional days (as stated in Section 4.6C) and a copy of the extension shall be forwarded to the Meter Shop Supervisor. If an extension has not been approved, the meter will be removed after twelve (12) months of use.
- b. Upon completion of the project the customer will notify the Meter Services office via the Hotline to request the removal of the fire hydrant meter and appurtenances. A work order will be generated

| CITY OF SAN DIEGO CALIFORNIA | NUMBER | DEPARTMENT |
|---|--------------------|------------------|
| DEPARTMENT INSTRUCTIONS | DI 55.27 | Water Department |
| SUBJECT | PAGE 70F 10 | EFFECTIVE DATE |
| FIRE HYDRANT METER PROGRAM (FORMERLY: CONSTRUCTION METER PROGRAM) | | October 15, 2002 |
| | SUPERSEDES | DATED |
| | DI 55.27 | April 21, 2000 |

for removal of the meter.

- c. Meter Section staff will remove the meter and backflow prevention assembly and return it to the Meter Shop. Once returned to the Meter Shop the meter and backflow will be tested for accuracy and functionality.
- d. Meter Section Staff will contact and notify Customer Services of the final read and any charges resulting from damages to the meter and backflow or its appurtenance. These charges will be added on the customer's final bill and will be sent to the address of record. Any customer who has an outstanding balance will not receive additional meters.
- e. Outstanding balances due may be deducted from deposits and any balances refunded to the customer. Any outstanding balances will be turned over to the City Treasurer for collection. Outstanding balances may also be transferred to any other existing accounts.

5. **EXCEPTIONS**

5.1 Any request for exceptions to this policy shall be presented, in writing, to the Customer Support Deputy Director, or his/her designee for consideration.

6. MOBILE METER

- 6.1 Mobile meters will be allowed on a case by case basis. All mobile meters will be protected by an approved backflow assembly and the minimum requirement will be a Reduced Pressure Principal Assembly. The two types of Mobile Meters are vehicle mounted and floating meters. Each style of meters has separate guidelines that shall be followed for the customer to retain service and are described below:
 - a) Vehicle Mounted Meters: Customer applies for and receives a City owned Fire Hydrant Meter from the Meter Shop. The customer mounts the meter on the vehicle and brings it to the Meter Shop for

| CITY OF SAN DIEGO CALIFORNIA | NUMBER DI 55.27 | DEPARTMENT |
|---|--------------------|---------------------------------|
| DEPARTMENT INSTRUCTIONS SUBJECT | DI 55.27 | Water Department EFFECTIVE DATE |
| SUBJEC I | PAGE 80F 10 | EFFECTIVE DATE |
| FIRE HYDRANT METER PROGRAM (FORMERLY: CONSTRUCTION METER PROGRAM) | | October 15, 2002 |
| | SUPERSEDES | DATED |
| | DI 55.27 | April 21, 2000 |

inspection. After installation is approved by the Meter Shop the vehicle and meter shall be brought to the Meter Shop on a monthly basis for meter reading and on a quarterly basis for testing of the backflow assembly. Meters mounted at the owner's expense shall have the one year contract expiration waived and shall have meter or backflow changed if either fails.

- b) Floating Meters: Floating Meters are meters that are not mounted to a vehicle. (Note: All floating meters shall have an approved backflow assembly attached.) The customer shall submit an application and a letter explaining the need for a floating meter to the Meter Shop. The Fire Hydrant Meter Administrator, after a thorough review of the needs of the customer, (i.e. number of jobsites per day, City contract work, lack of mounting area on work vehicle, etc.), may issue a floating meter. At the time of issue, it will be necessary for the customer to complete and sign the "Floating Fire Hydrant Meter Agreement" which states the following:
 - 1) The meter will be brought to the Meter Shop at 2797 Caminito Chollas, San Diego on the third week of each month for the monthly read by Meter Shop personnel.
 - 2) Every other month the meter will be read and the backflow will be tested. This date will be determined by the start date of the agreement.

If any of the conditions stated above are not met the Meter Shop has the right to cancel the contract for floating meter use and close the account associated with the meter. The Meter Shop will also exercise the right to refuse the issuance of another floating meter to the company in question.

Any Fire Hydrant Meter using reclaimed water shall not be allowed use again with any potable water supply. The customer shall incur the cost of replacing the meter and backflow device in this instance.

| CITY OF SAN DIEGO CALIFORNIA | NUMBER | DEPARTMENT |
|---|--------------------|---|
| DEPARTMENT INSTRUCTIONS | DI 55.27 | Water Department |
| SUBJECT FIRE HYDRANT METER PROGRAM | PAGE 90F 10 | EFFECTIVE DATE October 15, 2002 |
| (FORMERLY: CONSTRUCTION METER PROGRAM) | | |
| | SUPERSEDES | DATED |
| | DI 55.27 | April 21, 2000 |

7. <u>FEE AND DEPOSIT SCHEDULES</u>

7.1 **Fees and Deposit Schedules:** The fees and deposits, as listed in the Rate Book of Fees and Charges, on file with the Office of the City Clerk, are based on actual reimbursement of costs of services performed, equipment and materials. Theses deposits and fees will be amended, as needed, based on actual costs. Deposits, will be refunded at the end of the use of the fire hydrant meter, upon return of equipment in good working condition and all outstanding balances on account are paid. Deposits can also be used to cover outstanding balances.

All fees for equipment, installation, testing, relocation and other costs related to this program are subject to change without prior notification. The Mayor and Council will be notified of any future changes.

8. <u>UNAUTHORIZED USE OF WATER FROM A HYDRANT</u>

- 8.1 Use of water from any fire hydrant without a properly issued and installed fire hydrant meter is theft of City property. Customers who use water for unauthorized purposes or without a City of San Diego issued meter will be prosecuted.
- 8.2 If any unauthorized connection, disconnection or relocation of a fire hydrant meter, or other connection device is made by anyone other than authorized Water Department personnel, the person making the connection will be prosecuted for a violation of San Diego Municipal Code, Section 67.15. In the case of a second offense, the customer's fire hydrant meter shall be confiscated and/or the deposit will be forfeited.
- 8.3 Unauthorized water use shall be billed to the responsible party. Water use charges shall be based on meter readings, or estimates when meter readings are not available.
- 8.4 In case of unauthorized water use, the customer shall be billed for all applicable charges as if proper authorization for the water use had been obtained, including but not limited to bi-monthly service charges, installation charges and removal charges.

| CITY OF SAN DIEGO CALIFORNIA | NUMBER | DEPARTMENT |
|-------------------------------|-----------------|------------------|
| DEPARTMENT INSTRUCTIONS | DI 55.27 | Water Department |
| SUBJECT | | EFFECTIVE DATE |
| | PAGE 10OF 10 | |
| FIRE HYDRANT METER PROGRAM | | October 15, 2002 |
| (FORMERLY: CONSTRUCTION METER | | |
| PROGRAM) | | |
| | SUPERSEDES | DATED |
| | DI 55.27 | April 21, 2000 |

8.5 If damage occurs to Water Department property (i.e. fire hydrant meter, backflow, various appurtenances), the cost of repairs or replacements will be charged to the customer of record (applicant).

Water Department Director

- Tabs: 1. Fire Hydrant Meter Application
 - 2. Construction & Maintenance Related Activities With No Return To Sewer
 - 3. Notice of Discontinuation of Service

APPENDIX

| Administering Division: | Customer Support Division |
|-------------------------|---|
| Subject Index: | Construction Meters Fire Hydrant Fire Hydrant Meter Program Meters, Floating or Vehicle Mounted Mobile Meter Program, Fire Hydrant Meter |
| Distribution: | DI Manual Holders |

| Jine of Sam Diego | Application | for Fire | (EXHIBIT A) | | | | | |
|---|--------------------------------|-------------------------------|--------------------------------|-----------------------------|---|-----------------|--|--|
| PUBLIC UTILITIES | Hydrant Me | eter | | (For Office U | se Only) | | | |
| Main in miles week | | | NS REQ | | FAC# | | | |
| | METER SHO | 0 (610) 527 74 | DATE | | BY | | | |
| Meter Informatio | | P (619) 527-744 | Application Date | Re | Requested Install Date: | | | |
| Fire Hydrant Location: (Attach | Detailed Map//Thomas Bro | s. Map Location or f | Construction drawing.) Zip: | <u>I.</u> | <u>B.</u> | G.B. (CITY USE) | | |
| Specific Use of Water: | | | | | | | | |
| Any Return to Sewer or Storm | Drain, If so , explain: | | | | | | | |
| Estimated Duration of Meter U | se: | | | Ch | eck Box if Recla | imed Water | | |
| Company Information | | | | | | | | |
| Company Name: | | | ÷. | | | | | |
| Mailing Address: | | | | | | | | |
| City: | Sta | ate: | Zip: | Phone: | () | | | |
| *Business license# | | *(| Contractor license | # | <u>, , , </u> | | | |
| A Copy of the Contracto | or's license OR Busine | ess License is re | quired at the time | of meter is | suance. | | | |
| Name and Title of Bi PERSON IN ACCOUNTS PAYABLE) | | | | Phone: | | | | |
| Site Contact Name a | nd Title: | | | Phone: | () | | | |
| Responsible Party N | ame: | | | Title: | | | | |
| Cal ID# | | | | Phone: | () | | | |
| Signature: | | | Date: | 1 202203-0 | · / | | | |
| Guarantees Payment of all Charges | Resulting from the use of this | Meter. <u>Insures that en</u> | nployees of this Organization | n understand the | proper use of Fir | e Hydrant Meter | | |
| | | ÷., | ` 1 | | | | | |
| Fire Hydrant Mete | er Removal Rec | luest | Requested F | Removal Date | 2: | | | |
| Provide Current Meter Location | if Different from Above: | | | | | | | |
| Signature: | | | Title: | | Date: | | | |
| Phone: () | | Pag | er: () | | | | | |
| | | | | | | | | |
| City Meter | Private Meter | | | | | | | |
| Contract Acct #: | | Deposit Amo | ount: \$936.00 | Fees Amour | nt: \$ 62.0 | 00 | | |
| Neter Serial # | | Meter Size: | 05 | Meter Make and Style: 6-7 | | | | |
| Backflow # | | Backflow Size | | Backflow Make and Style: | | | | |
| Vame: | | Signature: | | mane and 5 | cyle. | | | |

WATER USES WITHOUT ANTICIPATED CHARGES FOR RETURN TO SEWER

Auto Detailing Backfilling Combination Cleaners (Vactors) Compaction Concrete Cutters Construction Trailers **Cross Connection Testing** Dust Control Flushing Water Mains Hydro Blasting Hydro Seeing Irrigation (for establishing irrigation only; not continuing irrigation) Mixing Concrete Mobile Car Washing Special Events Street Sweeping Water Tanks Water Trucks Window Washing

Note:

1. If there is any return to sewer or storm drain, then sewer and/or storm drain fees will be charges.

Date

Name of Responsible Party Company Name and Address Account Number:

Subject: Discontinuation of Fire Hydrant Meter Service

Dear Water Department Customer:

The authorization for use of Fire Hydrant Meter #_____, located at *(Meter Location Address)* ends in 60 days and will be removed on or after *(Date Authorization Expires)*. Extension requests for an additional 90 days must be submitted in writing for consideration 30 days prior to the discontinuation date. If you require an extension, please contact the Water Department, or mail your request for an extension to:

City of San Diego Water Department Attention: Meter Services 2797 Caminito Chollas San Diego, CA 92105-5097

Should you have any questions regarding this matter, please call the Fire Hydrant Hotline at (619)_____-

Sincerely,

.

Water Department

APPENDIX C

MATERIALS TYPICALLY ACCEPTED BY CERTIFICATE OF COMPLIANCE

MATERIALS TYPICALLY ACCEPTED BY CERTIFICATE OF COMPLIANCE

- 1. Soil amendment
- 2. Fiber mulch
- 3. PVC or PE pipe up to 16 inch diameter
- 4. Stabilizing emulsion
- 5. Lime
- 6. Preformed elastomeric joint seal
- 7. Plain and fabric reinforced elastomeric bearing pads
- 8. Steel reinforced elastomeric bearing pads
- 9. Waterstops (Special Condition)
- 10. Epoxy coated bar reinforcement
- 11. Plain and reinforcing steel
- 12. Structural steel
- 13. Structural timber and lumber
- 14. Treated timber and lumber
- 15. Lumber and timber
- 16. Aluminum pipe and aluminum pipe arch
- 17. Corrugated steel pipe and corrugated steel pipe arch
- 18. Structural metal plate pipe arches and pipe arches
- 19. Perforated steel pipe
- 20. Aluminum underdrain pipe
- 21. Aluminum or steel entrance tapers, pipe downdrains, reducers, coupling bands and slip joints
- 22. Metal target plates
- 23. Paint (traffic striping)
- 24. Conductors
- 25. Painting of electrical equipment
- 26. Electrical components
- 27. Engineering fabric
- 28. Portland Cement
- 29. PCC admixtures
- 30. Minor concrete, asphalt
- 31. Asphalt (oil)
- 32. Liquid asphalt emulsion
- 33. Ероху

APPENDIX D

SAMPLE CITY INVOICE WITH CASH FLOW FORECAST

City of San Diego, CM&FS Div., 9753 Chesapeake Drive, SD CA 92123

Project Name:

Work Order No or Job Order No.

City Purchase Order No.

Resident Engineer (RE):

RE Phone#: Fax#:





| Item # | Item Description | Contract Authorization Previ | | | | | Previo | rious Totals To Date This Estimate Totals to Date | | | | | | |
|----------|---------------------------------------|------------------------------|--------------|---|-----------------------------------|------------|--|--|----------------|--------------------|-------------|--------------|----------|--------|
| | - | Unit | Price | Qty | Exten | ision | %/QTY | A | mount | % / QTY | Amount | % / QTY | A | mount |
| 1 | | | | | \$ | - | | \$ | - | \$ | - | 0.00 | \$ | - |
| 2 | | | | | \$ | - | | \$ | | \$ | - | 0.00% | \$ | - |
| 3 | | | | | \$ | - | | \$ | | \$ | - | 0.00% | \$ | - |
| 4 | | | | | \$ | - | | \$ | | \$ | - | 0.00% | \$ | - |
| 5 | | | | | \$ | - | | \$ | - | \$ | - | 0.00% | \$ | - |
| 6 | | | | | \$ | - | | \$ | - | \$ | - | 0.00% | \$ | - |
| 7 | | | | | \$ | - | | \$ | · - | \$ | - | 0.00% | \$ | - |
| 8 | | | | | \$ | - | | \$ | - | \$ | - | 0.00% | \$ | - |
| 5 | | | | | \$ | - | | \$ | - | \$ | - | 0.00% | \$ | - |
| 6 | | | | | \$ | | | \$ | - | \$ | - | 0.00% | \$ | - |
| 7 | | | | | \$ | | | \$ | - | \$ | - | 0.00% | \$ | - |
| 8 | | | | | \$ | | | \$ | - | \$ | - | 0.00% | \$ | - |
| 9 | | | | | \$ | - | | \$ | - | \$ | - | 0.00% | \$ | - |
| 10 | | | | | \$ | - | | \$ | - | \$ | - | 0.00% | \$ | - |
| 11 | | | | | \$ | | | \$ | - | \$ | - | 0.00% | \$ | - |
| 12 | | | | | \$ | · - | | \$ | - | \$ | - | 0.00% | \$ | - |
| 13 | | | | | \$ | ~ . | | \$ | - | \$ | - | 0.00% | \$ | - |
| 14 | | | | | \$ | - | | \$ | - | \$ | - | 0.00% | \$ \$ | - |
| 15 16 | | | | | ⇒ ▼ \$ | - | | \$ \$ | - | ۵ ۶ | - | 0.00% | ֆ \$ | - |
| | Field Orders | | | | ⇒ \$ | - | | ۵ ۶ | - | ه \$ | - | 0.00% | ۶ \$ | - |
| 17 | | | | | \$ | - | | \$ | - | \$ | - | 0.00% | ۰ \$ | - |
| - | CHANGE ORDER No. | | | | \$ | - | | \$ | - | \$ | | 0.00% | ۰ \$ | |
| | CHANGE ORDER NO. | | | | \$ | - | | ۹ \$ | - | \$ | - | 0.00% | ۹ \$ | - |
| | Total Authorized Amoun | t (including an | proved Chan | a Ordor) | + | | | | | \$ | | Total Billed | | - |
| | SUMMARY | | proved chart | ge order) | Ψ | - | | Ψ | - 1 | Ψ | | | Ψ | |
| | A. Original Contract Amount | \$ | - | Ic | certify that t | he materia | ls |] | Retention a | and/or Escro | w Payment S | chedule | | |
| | B. Approved Change Order #00 Thru #00 | ¢ | | | • | | | Total Retention Required as of this billing (Item E) | | | | | | \$0.00 |
| | C. Total Authorized Amount (A+B) | \$ | - | have been received by me in the quality and quantity specified | | | Previous Retention Withheld in PO or in Escrow | | | | | \$0.00 | | |
| | D. Total Billed to Date | s \$ | - | | the quanty and quantity specificu | | | Add'I Amt to Withhold in PO/Transfer in Escrow: | | | | | | \$0.00 |
| | E. Less Total Retention (5% of D) | \$ | - | | Resident I | Engineer | | Amt to Release to Contractor from PO/Escrow: | | | | | <i></i> | |
| | F. Less Total Previous Payments | \$ | | | | 2 | | | | | | | | |
| | G. Payment Due Less Retention | | \$0.00 | | Construction | n Engineer | | | | | | | | |
| | H. Remaining Authorized Amount \$0.00 | | | | | - | | 1 | ctor Signature | | | | | |

NOTE: CONTRACTOR TO CALCULATE TO THE 2ND DECIMAL PLACE.

Construction Cash Flow Forecast

"Sewer and Water Group Job 965 (W)"

| WBS #: | B18108 |
|-----------------------------|-----------------|
| Date Submitted: | 10/10/2018 |
| NTP Date: | 3/23/2018 |
| Final Statement of WD Date: | 5/23/2020 |
| Contract #: | K-XX-XXXX-XXX-X |
| Contract Amount: | \$5,617,000 |

| Year | January | February | March | April | May | June | July | August Septem | oer October | November | December |
|------|---------|----------|---------|-----------|-----------|---------|---------|----------------|-------------|-----------|-----------|
| 2018 | | | | 15,000 | 25,000 | 52,000 | 52,000 | 100,000 10,00 |) 100,000 | 100,000 | 100,000 |
| 2019 | 10,000 | 10,000 | 85,000 | 58,000 | 100,000 | 100,000 | 100,000 | 100,000 100,00 | 0 100,000 | 1,000,000 | 1,000,000 |
| 2020 | 100,000 | 100,000 | 100,000 | 1,000,000 | 1,000,000 | | | | | | |
| 2021 | | | | | | | | | | | |
| 2022 | | | | | | | | | | | |
| 2023 | | | | | | | | | | | |
| 2024 | | | | | | | | | | | |
| 2025 | | | | | | | | | | | |

APPENDIX E

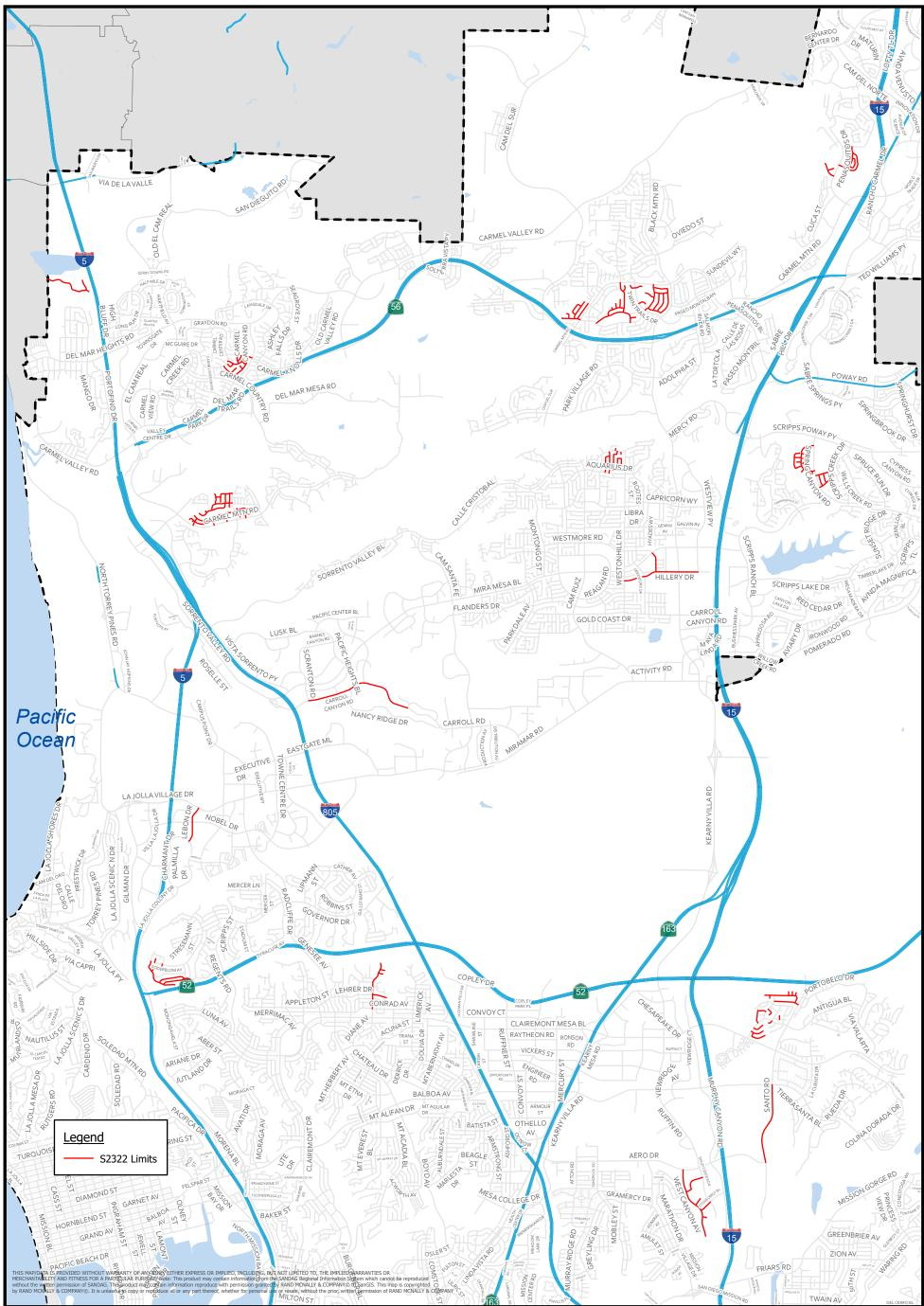
OVERALL LOCATION MAP



Dylan Kachi

619-527-7466

Slurry Seal Group 2322



COUNCIL DISTRICT: 1, 5, 6, & 7 IO: 21005218

COMMUNITY NAME: Carmel Valley, Clairemont Mesa, Kearny Mesa, Mira Mesa, Miramar Ranch North, Rancho Date: 1/3/2023 Penasquitos, Tierrasanta, Torrey Highlands, Torrey Hills, Torrey Pines, & University.

SanGIS NO SCALE 101 | Page

APPENDIX F

RESURFACING LIMIT MAPS



SENIOR ENGINEER Joshua Lahmann 619-527-7509 619-527-8074

619-527-7466

PROJECT MANAGER PROJECT ENGINEER RESIDENT ENGINEER Aida Vance Dylan Kachi Natalia Torres 619-527-8044

SLURRY SEAL GROUP 2322

CD: 5 COMMUNITY: RANCHO PENASQUITOS





SENIOR ENGINEER Joshua Lahmann 619-527-7509 619-527-8074

Date Exported:

12/29/2022 7:24 AM

619-527-7466

PROJECT MANAGER PROJECT ENGINEER RESIDENT ENGINEER Aida Vance Dylan Kachi Natalia Torres 619-527-8044

CD: 5

SLURRY SEAL GROUP 2322 COMMUNITY: RANCHO PENASQUITOS TAGE COACH PL JANE S SUNDANCE AV

Slurry Seal Group 2322

S2322_Resurfacing_Limits

SDW.CITY.SCHOOL

0.12 Miles

0.03

0

0.06

S



B

is map is copyrighted RAND MCNALLY & COMPANY

eproduced

AND

SENIOR ENGINEER Joshua Lahmann 619-527-7509 619-527-8074

619-527-7466

PROJECT MANAGER PROJECT ENGINEER RESIDENT ENGINEER Aida Vance Dylan Kachi Natalia Torres 619-527-8044



Slurry Seal Group 2322

105 | Page



619-527-7466

PROJECT ENGINEER RESIDENT ENGINEER Dylan Kachi Natalia Torres 619-527-8044

SLURRY SEAL GROUP 2322

CD: 5 COMMUNITY: RANCHO PENASQUITOS





SENIOR ENGINEERPROJECTJoshua LahmannAida Var619-527-7509619-527

PROJECT MANAGER PRO Aida Vance Dyl 619-527-8074 619

PROJECT ENGINEER RESIDENT ENGINEER Dylan Kachi Natalia Torres 619-527-7466 619-527-8044

SLURRY SEAL GROUP 2322

CD: 5 COMMUNITY: MIRAMAR RANCH NORTH



B is map is copyrighted RAND MCNALLY & COMPANY



Dylan Kachi 619-527-7466

PROJECT MANAGER PROJECT ENGINEER RESIDENT ENGINEER Natalia Torres 619-527-8044

SLURRY SEAL GROUP 2322

CD: 6 COMMUNITY: MIRA MESA





619-527-7466

PROJECT ENGINEER Dylan Kachi Natalia Torres 619-527-8044



Slurry Seal Group 2322

ch cannot be reproduced iis map is copyrighted RAND MCNALLY & COMPANY

S

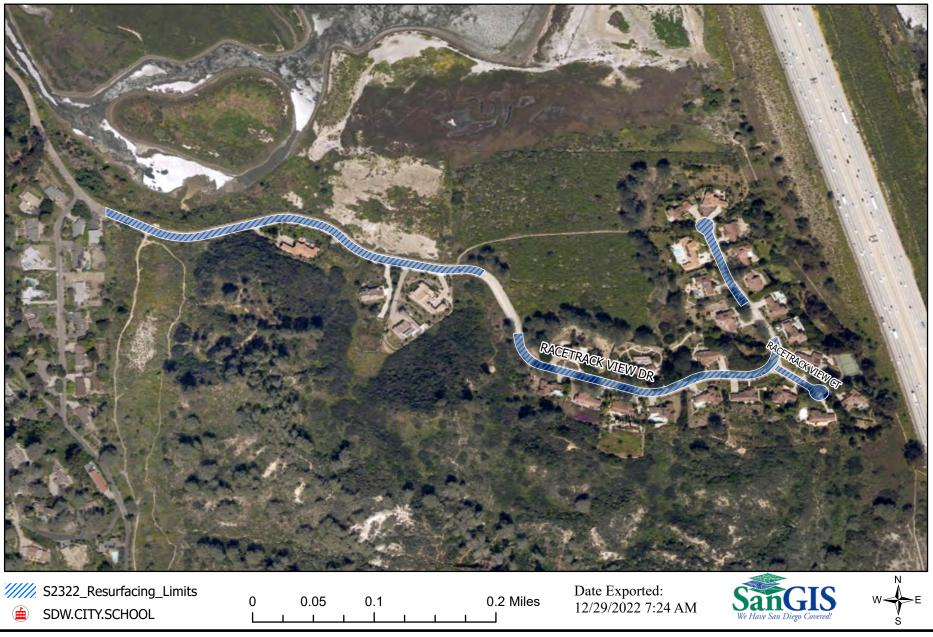


619-527-7466

PROJECT MANAGER PROJECT ENGINEER RESIDENT ENGINEER Aida Vance Dylan Kachi Natalia Torres 619-527-8044

SLURRY SEAL GROUP 2322

CD: 1 COMMUNITY: TORREY PINES





619-527-7466

PROJECT MANAGER PROJECT ENGINEER RESIDENT ENGINEER Aida Vance Dylan Kachi Natalia Torres 619-527-8044





619-527-7466

PROJECT ENGINEER RESIDENT ENGINEER Dylan Kachi Natalia Torres 619-527-8044

CD: 1

SLURRY SEAL GROUP 2322 COMMUNITY: CARMEL VALLEY FAIRPORT WY EARLING GLEN F SHORI B MISTY RIDGE 8 LONGSHORE WY TWILIGHT RIDGE RRIAGE RUN CALLE MAR DE ARMONTA CALLE MAR DE BA VEREDA CARMEL MITN RD SABELTNO CTE ENCIMA DEL MUNDO S2322_Resurfacing_Limits Date Exported: 0.28 Miles 0 0.07 0.14 12/29/2022 7:24 AM SDW.CITY.SCHOOL

Slurry Seal Group 2322

Bid No.: K-23-2172-DBB-3

112 | Page

S

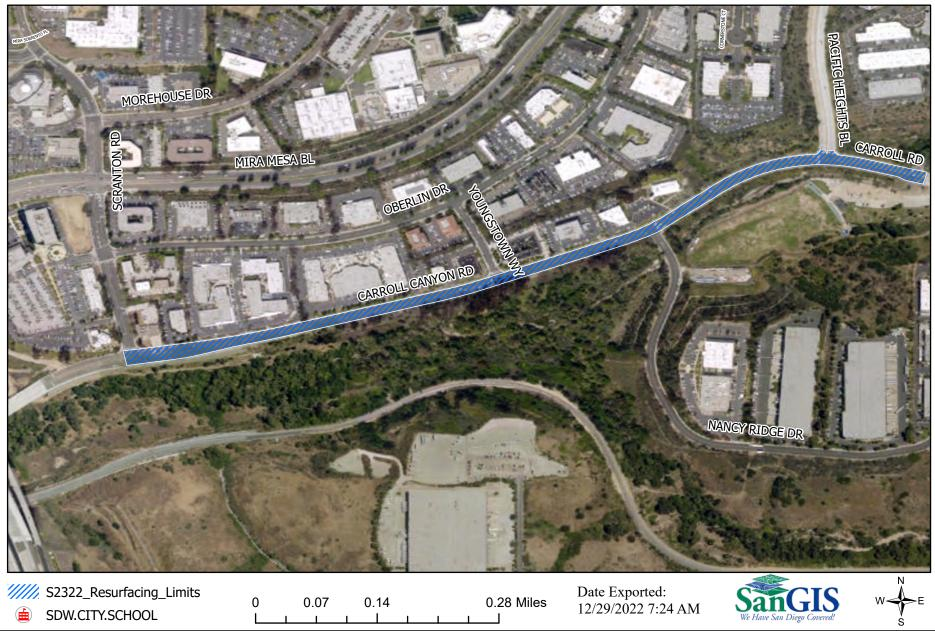


619-527-7466

PROJECT ENGINEER RESIDENT ENGINEER Dylan Kachi Natalia Torres 619-527-8044

SLURRY SEAL GROUP 2322

CD: 6 COMMUNITY: MIRA MESA



THIS MAP/DATA IS PROVIDED WIT MERCHANTABILITY AND FITNESS without the written permission of SAI by RAND MCNALLY & COMPANY® D WITHOU), EITHER Note: This all or any part therof, RESS OR IMP đ IED, INCLUDING б HE IMPL IED WARRANTIES OR System which cannot be reproduced SanGIS: This map is copyrighted smission of RAND MCNALLY & COMPANY

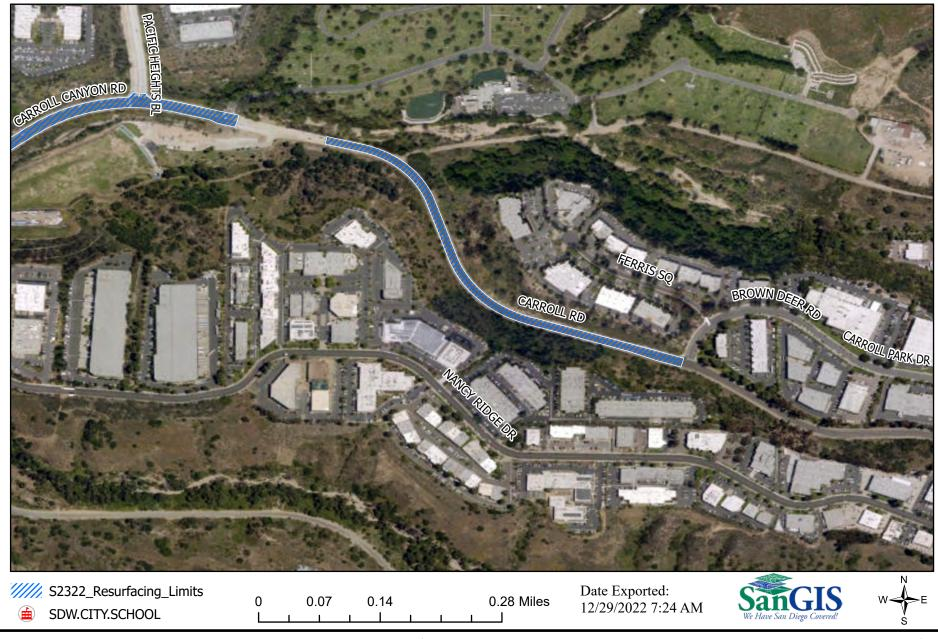


619-527-7466

PROJECT ENGINEER RESIDENT ENGINEER Dylan Kachi Natalia Torres 619-527-8044

SLURRY SEAL GROUP 2322

CD: 6 COMMUNITY: MIRA MESA



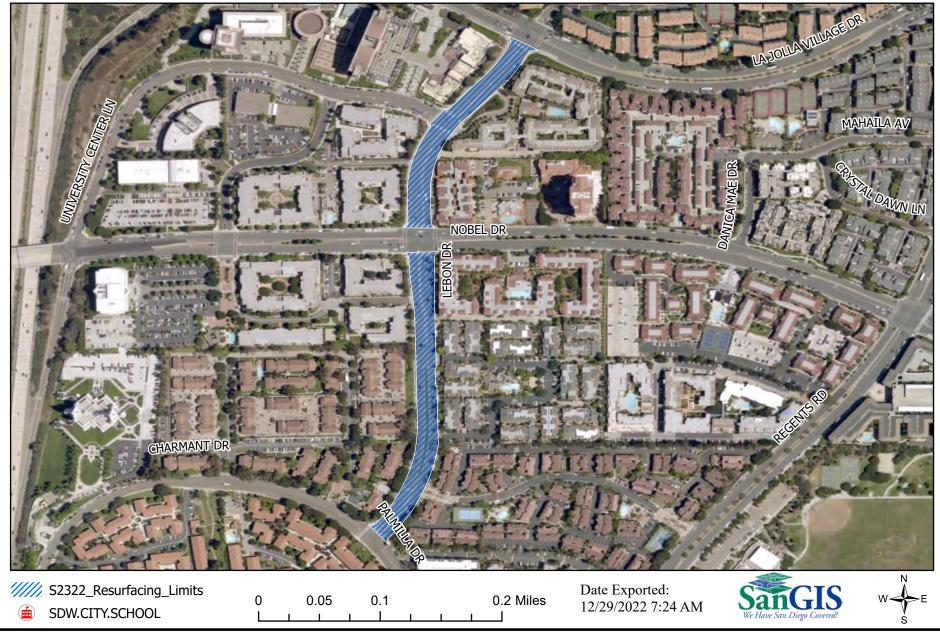


619-527-7466

PROJECT MANAGER PROJECT ENGINEER RESIDENT ENGINEER Aida Vance Dylan Kachi Natalia Torres 619-527-8044

SLURRY SEAL GROUP 2322

CD: 1 COMMUNITY: UNIVERSITY





619-527-7466

PROJECT MANAGER PROJECT ENGINEER RESIDENT ENGINEER Aida Vance Dylan Kachi Natalia Torres 619-527-8044

CD: 1

SLURRY SEAL GROUP 2322 COMMUNITY: UNIVERSITY SODE SODERBLOM AV SAN CLEMENTE TR SCHENLEY TR ē CURIE PL BOTHE AV S2322_Resurfacing_Limits Date Exported: 0.16 Miles 0.04 0.08 n 12/29/2022 7:24 AM SDW.CITY.SCHOOL S

MERCHANTABLITY AND FITNES. without the written permission of SA by RAND MCNALLY & COMPANY®

ich cannot be reproduced nis map is copyrighted RAND MCNALLY & COMPANY



619-527-7466

PROJECT ENGINEER RESIDENT ENGINEER Dylan Kachi Natalia Torres 619-527-8044

CD: 6

COMMUNITY: CLAIREMONT MESA DIANE PL **CRISP** WY COBB DR **IRLENE** G BAXTER CT CORK PL NE Z ARLENE PL PPY LEHRER DR ABERDEEN ST **APPLETON ST** ALLEY CONRAD AV ///// S2322_Resurfacing_Limits Date Exported: 0.28 Miles 0.07 0.14 0 12/29/2022 7:24 AM SDW.CITY.SCHOOL

SLURRY SEAL GROUP 2322

Slurry Seal Group 2322

S



619-527-7466

PROJECT MANAGER PROJECT ENGINEER RESIDENT ENGINEER Aida Vance Dylan Kachi Natalia Torres 619-527-8044



RAND MCNALLY & IAP/DATA IS PE AND FITNE REANTIES OR which cannot be reproduced . This map is copyrighted of RAND MCNALLY & COMPANY



RAND MCNALLY &

ANTABILITY

AND

thich cannot be reproduced This map is copyrighted This MAND MCNALLY & COMPANY

TIES OR

PROJECT MANAGER Aida Vance SENIOR ENGINEER Joshua Lahmann 619-527-7509 619-527-8074

PROJECT ENGINEER RESIDENT ENGINEER Dylan Kachi Natalia Torres 619-527-7466 619-527-8044

SLURRY SEAL GROUP 2322

CD: 7 COMMUNITY: TIERRASANTA



Slurry Seal Group 2322

119 | Page

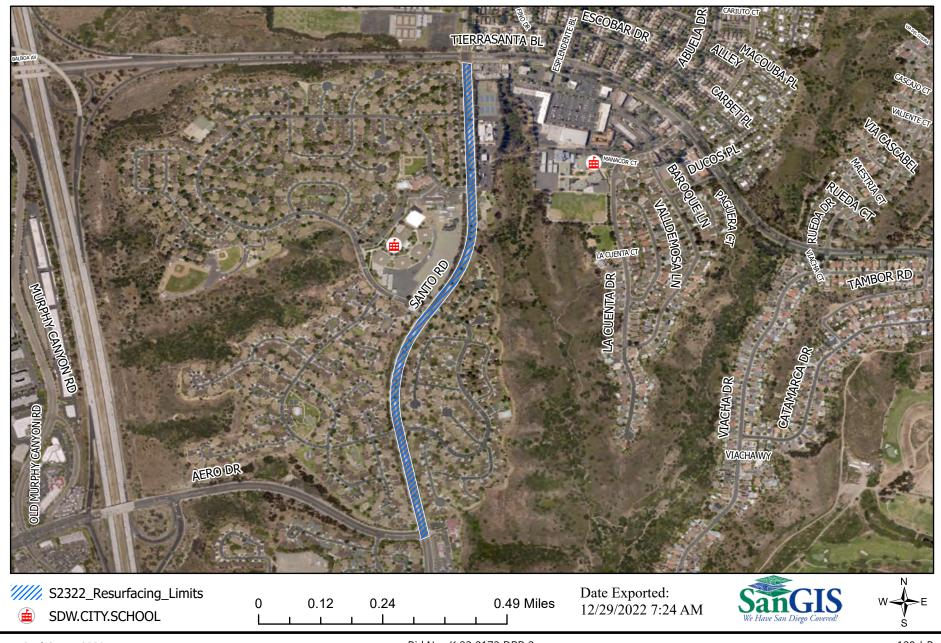


PROJECT MANAGER PROJECT ENGINEER RESIDENT ENGINEER Aida Vance Dylan Kachi Natalia Torres SENIOR ENGINEER Joshua Lahmann 619-527-7509 619-527-8074 619-527-7466

619-527-8044

SLURRY SEAL GROUP 2322

CD: 7 COMMUNITY: TIERRASANTA





PROJECT MANAGER PROJECT ENGINEER RESIDENT ENGINEER Aida Vance Dylan Kachi Natalia Torres 619-527-7466

619-527-8044

SLURRY SEAL GROUP 2322

CD: 7 COMMUNITY: KEARNY MESA



APPENDIX G

CONTRACTOR'S DAILY QUALITY CONTROL INSPECTION REPORT

City of San Diego Rubber Polymer Modified Slurry Contractor's Daily Quality Control Inspection Report

| Project Title: | _Date: |
|--|--------|
| Ambient Temperature (Start of Work): | Time: |
| Environmental Considerations: | |
| Locations (Address Range/Cross Streets): | |
| 1 | |
| 2. | |
| 3 | |
| Approved Mix Design: | |
| Material Suppliers: | |
| RPMS Type(s): | |
| Slurry Machine #'s: | |
| Estimated Cure Time (Break) of Slurry: | |
| Pre-Mix (Per 100 Counts) | |
| Gate Setting/Emulsion %: | |
| Aggregate Weight: | |
| Cement % (by weight of aggregate): | , |
| Crumb Rubber % (by volume of cement): | |
| Machine Inspection | |
| Leaks: | |
| Sprayers: | |
| Emulsion Filter: | |
| Carbon Black: | |
| Spreader Box Inspection | |
| Cleanliness: | |
| Augers: | |
| Rubbers: | |
| Fabric: | |
| Runners: | |

City of San Diego Rubber Polymer Modified Slurry Contractor's Daily Quality Control Inspection Report


| Project Conditions | |
|--|--|
| Crack Fill: | |
| Asphalt Deficiencies: | |
| Cleanliness: | |
| Impediments/Other: | |
| Communication to Client/ Resident Engineer | |
| Crack Fill: | |
| Asphalt Deficiencies: | |
| Cleanliness: | |
| Impediments/Other: | |
| <u>Test Lab</u> | |
| Tech:Time on Site: | |
| Wet Track Abrasion: | |
| Consistency Test: | |
| Extraction Test: | |
| Water Content: | |
| Spread Rate: | |
| Notes | |
| | |
| QCP Administrator Signature: Date Signed: | |
| | |

Page **2** of **2**


Appendix G

City of San Diego Asphalt Concrete Overlay Contractor's Daily Quality Control Inspection Report

| Project Title: | | Dat | te: |
|-----------------------|--------------------|-----------|-----|
| - | | | |
| Locations: | 1 | | |
| | | | |
| | | | • |
| | ٥ | | |
| Asphalt Mix Specifica | tion: Attached | Supplier: | |
| Dig out Locations: | 1 | | |
| | 2 | | |
| | 3 | | |
| | | | |
| Tack Coat Application | Rate @ Locations: | | |
| | 1 | | |
| | 2 | | |
| | 3. | | |
| | | | |
| Asphalt Temperature | at Placement @ Loc | ations: | |
| | | | |
| | 2 | | |
| | 3. | | |
| | | | |
| Asphalt Depth @Loca | itions: | | |
| | | | |
| | 2. | | |
| - | 3. | | |
| | | | |
| Compaction Test Res | ult @Locations: | | |



Location and nature of defects:



Remedial and Corrective Actions taken or proposed for Engineer's approval:



APPENDIX H

SAMPLE OF PUBLIC NOTICE (SB1 FUNDED ONLY)



PROJECT TITLE

Street Resurfacing

As part of the Capital Improvements Program (CIP) project, funded in part by State Gas Tax revenue (SB1), in your community, street resurfacing has been scheduled for the following date and locations:

Thursday, Aug. 31 at 7 p.m. to Friday, Sept. 1 at 5 a.m.

The work will take place:

- Sassafras Street/India Street
- Sassafras Street/Kettner Boulevard

How your neighborhood may be impacted:

- No parking signs will be posted at least 72 hours before work begins. Vehicles in violation of signs **will be towed.**
- Temporary road closures, traffic rerouting, parking and access restrictions will be in effect during the work hours.
- Access to driveways will not be available when resurfacing is taking place at your driveway. Please allot extra time for ingress/egress from driveways and direct all questions about driveway access to the foreman on site.
- Trash service schedule will not be impacted. Please place trash cans in normal pickup area.

City of San Diego contractor contact information:





PROJECT TITLE

Street Resurfacing

As part of the Capital Improvements Program (CIP) project, funded in part by State Gas Tax revenue (SB1), in your community, street resurfacing has been scheduled for the following date and locations:

Thursday, Aug. 31 at 7 p.m. to Friday, Sept. 1 at 5 a.m.

The work will take place:

- Sassafras Street/India Street
- Sassafras Street/Kettner Boulevard

How your neighborhood may be impacted:

- No parking signs will be posted at least 72 hours before work begins. Vehicles in violation of signs **will be towed.**
- Temporary road closures, traffic rerouting, parking and access restrictions will be in effect during the work hours.
- Access to driveways will not be available when resurfacing is taking place at your driveway.
 Please allot extra time for ingress/egress from driveways and direct all questions about driveway access to the foreman on site.
- Trash service schedule will not be impacted. Please place trash cans in normal pickup area.

City of San Diego contractor contact information:

To contact the City of San Diego: SD Public Works 619-533-4207 | engineering@sandiego.gov | sandiego.gov/CIP

This information is available in alternative formats upon request. Slurry Seal Group 2322 Bid No.: K-23-2172-DBB-3 This information is available in alternative formats upon request. 128 | Page

APPENDIX I

ADVANCED CONSTRUCTION NOTICE



ASPHALT REPAIR, CRACK SEAL, SLURRY SEAL



Construction Notice

The City of San Diego has contracted with **[INSERT CONTRACTOR NAME]** to perform maintenance on certain streets in your neighborhood. **Over the next two to three months, [INSERT CONTRACTOR NAME]** will complete preventive maintenance to fill pavement cracks and add a slurry seal coating to help preserve asphalt streets near your address. Please accept our apology for any inconveniences this work may cause. Your patience and cooperation will help to get this work completed safely and with minimal interruption of your daily activities.

Work will be performed between the hours of **8:30 AM and 3:30 PM**. The general order of work will include:

- 1. "No Parking" signs set out 72 hours in advance of the work.
- 2. Asphalt repairs, crack seal, weed abatement, and street sweeping
- 3. Placement of slurry seal; typically 7-14 days following the asphalt repairs. Occasionally, two coats of slurry seal are applied on two different days.

How will I be affected?

Before 7 a.m. on the day of the slurry seal work, residential streets may be completely closed to all vehicles. That makes it important to plan ahead for parking on a street nearby or for leaving home before 7 a.m. that day. It is also important to help keep the street dry before the work begins. Please turn off any sprinklers or other irrigation systems the night before.

When possible, some streets will be slurry sealed in stages to allow for limited access while the work is underway. It is important to obey the traffic control and "No Parking" warnings and to stay off the slurry seal until the street is reopened for traffic – normally by 5 p.m. the

1

same day.

What can I expect once the work is completed?

Slurry seal has a light brown color when it is first applied to the street. It changes color to black after a few hours of exposure to sunlight and heat. That change is important and helps confirm that the newly sealed street is ready for vehicle traffic. *Again, it is important to protect new slurry seal work by staying off the street until traffic control and parking restrictions are removed by work crews.*

Slurry seal can appear rough-at-the-edges when first applied and may even show some tire tracks or minor gouges once vehicles are allowed back on to the recently sealed streets. These marks will disappear as more traffic travels across the street and as the sealant continues to dry over time.

Please note: Slurry seal is used to protect streets in generally good condition from further deterioration and does not return streets to "as new" condition. Slurry seal helps to extend a street's life by three to seven years. Complete replacements are limited to those streets that are in fair to poor condition.

What about trash pickup on the day of the work?

If the day of the planned slurry seal work falls on the same day as your trash collection, please bring your trash bins out early. Work crews will coordinate with the trash hauler to ensure your trash is collected prior to street closure for that day.

What about regular street sweeping?

Regular street sweeping will be suspended during the slurry seal work to allow the new coating to properly set. The entire street sweeping route will be suspended allowing you to park on nearby streets normally affected by "no-parking" restrictions associated with those routes.

When will street striping and markings be restored?

Any striping or markings covered over by the slurry seal effort will be restored within a few weeks following the work. Some temporary markers or signs may be installed to help with traffic control until the striping is restored.

Contact Information:

For any questions related to the slurry seal work planned in your neighborhood, please contact the Project Manager at **[INSERT CONTRACTOR NAME]** - **[INSERT CONTRACTOR PHONE NUMBER]**. You may also submit questions or requests for additional services via the City's *Get It Done* system at https://www.sandiego.gov/get-it-done.

APPENDIX J

LIST OF PROPOSED WORK

| Work Order | Segment ID | Pavement ID | Street Name | Cross Street 1 | Cross Street 2 | Council District | Trash Day | Community Planning Area | Functional Classification | Survey Length | Survey Width | Survey Area | Crack Seal | Base Repair | Mill / Pave (TONS) | Hump Removal | Inlet Marking (EA) | Inlet Protection | Adjust Survey | Reconstruct Survey | Water Valve | Sewer Manhole | Traffic Loops | Traffic Loops | DLC (LF) | ADT | Comm | nents |
|------------------|------------------------|--------------------------------|--|---|---|---------------------|------------------------|--|------------------------------|------------------|-----------------|------------------|--------------------|-----------------|-----------------------|-----------------|--------------------------|---------------------|------------------|-----------------------|----------------|------------------|------------------|--|-------------|--------------|--|-------------------|
| S2322 | SS-001686 | SS-001686-PV1 | ACRUX DR | AQUARIUS DR | SPICA DR | 6 | Tuesday | MIRA MESA | Residential | (LF) 1169 | (LF) 34 | (SF) 39746 | (LBS) 357.71 | (TONS) 37.93 | | (LF) | (EA) | (EA) | Monument (EA) | Monument (EA) | (EA) 2 | (EA) 3 | (EA) | Location | | 2500 | TYPE I/II. | |
| S2322 S2322 | SS-001895 SS-002045 | SS-001895-PV1 SS-002045-PV1 | AIDA ST ALBURY CT | TARANTELLA LN BEGIN | CARMEL KNOLLS DR SOUTH BROOKVILLE DR | 1 | Monday Tuesday | CARMEL VALLEY MIRAMAR RANCH NORTH | Residential Residential | 270 | 33 | 8910 7182 | 80.19 64.64 | 11.34 | 8.13 | | 2 | 2 | | | 2 | 1 | | | | 2500 2500 | TYPE I ONLY. TYPE I ONLY. | |
| \$2322 \$2322 | SS-003007 SS-003287 | SS-003007-PV1 SS-003287-PV1 | ATWOOD CT AZZURO CT | BEGIN BELVISTA CT | NORTH BROOKVILLE DR END | 5 | Tuesday | MIRAMAR RANCH NORTH CARMEL VALLEY | Residential Residential | 277 323 | 36 | 9972 10659 | 89.75 95.93 | | 1.69 7.08 | | 2 | 2 | | | 1 | 1 | | | | 2500 2500 | TYPE I ONLY. TYPE I ONLY. | |
| \$2322 | SS-003288 | SS-003288-PV1 | AZZURO CT | CARMEL KNOLLS DR | BELVISTA CT | 1 | Monday Monday | CARMEL VALLEY | Residential | 133 | 30 | 3990 | 35.91 | | 9.66 | | | | | | 3 | 1 | | | | 2500 | TYPE I ONLY. | |
| \$2322 \$2322 | SS-003444 SS-003581 | SS-003444-PV1 SS-003581-PV1 | BALLYSTOCK CT BARKLA ST | RAMSDELL CT BLOCH ST | END SODERBLOM AV | 5 | Tuesday Monday | MIRAMAR RANCH NORTH UNIVERSITY | Residential Local | 365 737 | 35 | 12775 24321 | 114.98 218.89 | | 1.89 | 80 | 1 | 1 | 1 | | 2 | 1 | | | | 2500 2500 | TYPE I ONLY. TYPE I/II. NEAR SCHOOL. | |
| S2322 S2322 | SS-003918 SS-003965 | SS-003918-PV1 SS-003965-PV1 | BELLATRIX CT BELVISTA CT | MENKAR RD AZZURO CT | END | 6 | Tuesday | MIRA MESA CARMEL VALLEY | Residential Residential | 124 435 | 41 | 5084 14355 | 45.76 129.20 | | 5.44 | | 2 | 2 | | | | 1 | | | | 2500 2500 | TYPE I/II. TYPE I ONLY. | |
| \$2322 | SS-003965 SS-004425 | SS-003965-PV1 SS-004425-PV1 | BLOCH ST | BARKLA ST | SODERBLOM AV | 1 | Monday Monday | UNIVERSITY | Local | 435 | 33 | 3003 | 27.03 | | 5.44 | | 2 | 2 | | | | 2 | | | | 2500 | TYPE I/II. | |
| S2322 S2322 | SS-004426 SS-004427 | SS-004426-PV1 SS-004427-PV1 | BLOCH ST BLOCH ST | CURIE PL SAN CLEMENTE TR | SAN CLEMENTE TR BARKLA ST | 1 | Monday Monday | UNIVERSITY | Local | 502 490 | 33 | 16566 16170 | 149.09 145.53 | | | | 2 | 2 | 1 | | | 2 | | | | 2500 2500 | TYPE I/II. TYPE I/II. | |
| \$2322 | SS-004428 | SS-004428-PV1 | BLOCH ST | BEGIN | CURIE PL | 1 | Monday | UNIVERSITY | Local | 994 | 30 | 29820 | 268.38 | 0.07 | 1.90 | | | | | | | 2 | | | | 2500 | TYPE I/II. | |
| 52322 52322 | SS-004565 SS-004839 | SS-004565-PV1 SS-004839-PV1 | BOOMER CT BRIAR CT | RIFE WY WEST CANYON AV | END | 5 | Tuesday | RANCHO PENASQUITOS KEARNY MESA | Residential Residential | 307 263 | 33 | 10131 14465 | 91.18 130.19 | 9.07 | 12.36 | | 1 | 1 | | | 3 | | | | | 2500 2500 | TYPE I/II. TYPE I/II. | |
| 52322 52322 | SS-005545 SS-005546 | SS-005545-PV1 SS-005546-PV1 | CALLE ISABELINO CALLE ISABELINO | BEGIN CTE ISABELINO | CTE ISABELINO VIA MAR DE BALLENAS | 1 | Monday Monday | TORREY HILLS TORREY HILLS | Residential Residential | 362 | 32 | 11584 2838 | 104.26 25.54 | | | 30 | 2 | 2 | 1 | | 5 | 3 | | | | 2500 2500 | TYPE I ONLY. TYPE I ONLY. | |
| \$2322 | SS-005547 | SS-005547-PV1 | CALLE ISABELINO | VIA MAR DE BALLENAS | CALLE MAR DE BALLENA | 1 | Monday | TORREY HILLS | Residential | 997 | 33 | 32901 | 296.11 | | 0.59 | 20 | 1 | 1 | 1 | | 3 | 2 | | | | 2500 | TYPE I ONLY. | |
| S2322 S2322 | SS-005556 SS-005557 | SS-005556-PV1 SS-005557-PV1 | CALLE MAR DE ARMONIA CALLE MAR DE ARMONIA | VEREDA MAR DEL CORAZ CTE BELLEZA | END VEREDA MAR DEL CORAZ | 1 | Monday Monday | TORREY HILLS TORREY HILLS | Residential Residential | 536 352 | 36 | 19296 11616 | 173.66 104.54 | | 5.23 | | | | | | 3 | 2 | | | | 2500 2500 | TYPE I ONLY. TYPE I ONLY. | |
| S2322 | SS-005558 | SS-005558-PV1 | CALLE MAR DE ARMONIA | EAST OCEAN AIR DR | CTE BELLEZA | 1 | Monday | TORREY HILLS | Residential | 168 | 34 | 5712 | 51.41 | | | 30 | 1 | 1 | 1 | | | 1 | | | | 2500 | TYPE I ONLY. | |
| \$2322 \$2322 | SS-005559 SS-005560 | SS-005559-PV1 SS-005560-PV1 | CALLE MAR DE ARMONIA CALLE MAR DE ARMONIA | VEREDA MAR DE PONDER VEREDA LUNA LLENA | EAST OCEAN AIR DR VEREDA MAR DE PONDER | 1 | Monday Monday | TORREY HILLS TORREY HILLS | Residential Residential | 150 1199 | 33 | 4950 39567 | 44.55 356.10 | | 0.84 9.58 | | 1 | 1 | 1 | | | 3 | | | | 2500 2500 | TYPE I ONLY. TYPE I ONLY. | |
| \$2322 \$2322 | SS-005561 SS-005562 | SS-005561-PV1 SS-005562-PV1 | CALLE MAR DE BALLENA CALLE MAR DE BALLENA | BEGIN CALLE ISABELINO | VIA MAR DE BALLENAS SENDA LUNA LLENA | 1 | Monday Monday | TORREY HILLS TORREY HILLS | Residential Residential | 281 377 | 38 | 10678 12441 | 96.10 111.97 | | | | 1 | 1 | 1 | | 3 | 2 | | | | 2500 2500 | TYPE I ONLY. TYPE I ONLY. | |
| \$2322 | SS-005563 | SS-005563-PV1 | CALLE MAR DE BALLENA | VIA MAR DE BALLENAS | CALLE ISABELINO | 1 | Monday | TORREY HILLS | Residential | 676 | 33 | 22308 | 200.77 | | 5.06 | | 1 | 1 | - | | 3 | 2 | | | | 2500 | TYPE I ONLY. | |
| S2322 S2322 | SS-006298 SS-006299 | SS-006298-PV1 SS-006299-PV1 | CARIOCA CT CARIOCA CT | ANTIGUA BL VERACRUZ CT | VERACRUZ CT END | 7 | Friday Friday | TIERRASANTA | Residential Residential | 129 696 | 33 35 | 4257 24360 | 38.31 219.24 | | | | 1 | 1 | 2 | | | 1 2 | | | | 2500 2500 | TYPE I/II. TYPE I/II. | |
| 52322 | SS-006401 | SS-006401-PV1 | CARMEL KNOLLS DR | AIDA ST | CARMEL CANYON RD | 1 | | CARMEL VALLEY | Major | 736 | 40 | 29440 | 264.96 | | 81.64 | | | | 1 | | 1 | 1 | 13 | 13 @ Carmel Canyon Rd | 60 | 2500 | TYPE I/II. | |
| 52322 | SS-006402 | SS-006402-PV1 | CARMEL KNOLLS DR | AZZURO CT | AIDA ST | 1 | Monday | CARMEL VALLEY | Major | 240 | 37 | 8880 | 79.92 | | | | 1 | 1 | | | 2 | | | | | 2500 | TYPE I/II. | |
| \$2322 \$2322 | SS-006403 SS-006404 | SS-006403-PV1 SS-006404-PV1 | CARMEL KNOLLS DR CARMEL KNOLLS DR | CARMEL CENTER RD CREST KNOLLS CT | CREST KNOLLS CT AZZURO CT | 1 | Monday | CARMEL VALLEY CARMEL VALLEY | Major Major | 366 383 | 37 37 | 13542 14171 | 121.88 127.54 | | 4.65 2.77 | | | 2 | | | 1 | | | | | 2500 2500 | TYPE I/II. TYPE I/II. | |
| 52322 52322 | SS-006404 SS-006517 | SS-006517-PV1 | CAROLEE AV | DERON AV | ROWLETT AV | 5 | Monday Tuesday | RANCHO PENASQUITOS | Residential | 383 1137 | 37 | 37521 | 337.69 | | 5.00 | | | 2 | | | 3 | 3 | | | | 2500 | TYPE I/II. | |
| \$2322 | SS-006537 | SS-006537-PV1 | CARROLL CANYON RD | NANCY RIDGE DR | PACIFIC HEIGHTS BL | 6 | | MIRA MESA | Major | 1008 | 63 | 63504 | 571.54 | | 41.04 | 15 | 3 | 4 | | | 3 | 3 | 18 | 10 @ Nancy Ridge Rd, 8 @ Pacific Heights Bl | | 10300 | TYPE II ONLY WITH TYPE | I OVER BIKE LANE. |
| 52322 | SS-006538 | SS-006538-PV1 | CARROLL CANYON RD | YOUNGSTOWN WY | NANCY RIDGE DR | 6 | | MIRA MESA | Major | 843 | 60 | 50580 | 455.22 | | 42.97 | 63 | 2 | 5 | | | 12 | 3 | 14 | 7 @ Youngstown Rd, 7 @ | | 11700 | TYPE II ONLY WITH TYPE | I OVER BIKE LANE. |
| | | | | | | 6 | | MIRA MESA | - | 1979 | 67 | | | 26.22 | | 64 | 4 | 5 | 4 | | 16 | 10 | 27 | Nancy Ridge Dr 18 @ Scranton Rd, 9 @ | 310 | 9000 | TYPE II ONLY WITH TYPE | |
| \$2322 \$2322 | SS-006539 SS-006557 | SS-006539-PV1 SS-006557-PV1 | CARROLL CANYON RD | SCRANTON RD CARROLL CANYON RD | YOUNGSTOWN WY BROWN DEER RD | b | | MIRA MESA MIRA MESA | Major Collector | 1979 2946 | 51 | 132593 150246 | 1193.34 1352.21 | | 91.77 239.46 | 64 | 4 | 5 | 1 | | 16 | 10 | 2/ | Youngstown Rd | 310 | 9000 | TYPE II ONLY WITH TYPE | |
| \$2322 | SS-006557 SS-006639 | SS-006537-PV1 SS-006639-PV1 | CASSOWARY CT | BEGIN | RAMSDELL CT | 5 | Tuesday | MIRAMAR RANCH NORTH | Residential | 361 | 35 | 12635 | 1352.21 | 50.46 | 239.46 | | 5 | / | 1 | | 4 | 15 | , | 7 @ Pacific Heights Bl | | 2500 | TYPE I ONLY. | TOVER BIKE LAINE. |
| S2322 S2322 | SS-006735 SS-006855 | SS-006735-PV1 SS-006855-PV1 | CAVALRY CT CETUS RD | THUNDERHEAD ST SPICA DR | END VELA DR | 5 | Tuesday Tuesday | RANCHO PENASQUITOS MIRA MESA | Residential Residential | 356 240 | 32 | 11392 7920 | 102.53 71.28 | 8.69 | 1.54 2.06 | | | 1 | | | | 1 | | | | 2500 2500 | TYPE I/II. TYPE I/II. | |
| S2322 | SS-006856 | SS-006856-PV1 | CETUS RD | VELA DR | WESTONHILL DR | 6 | Tuesday | MIRA MESA | Residential | 723 | 33 | 23859 | 214.73 | 27.72 | 21.17 | | | - | | | | 1 | | | | 2500 | TYPE I/II. | |
| S2322 S2322 | SS-007490 SS-008040 | SS-007490-PV1 SS-008040-PV1 | COHANSEY RD CTE BELLEZA | WATERTON RD CALLE MAR DE ARMONIA | HASBROOK RD END | 5 | Tuesday Monday | MIRAMAR RANCH NORTH TORREY HILLS | Residential Residential | 705 143 | 30 42 | 21150 6006 | 190.35 54.05 | | 16.98 0.42 | | | | 1 | | | | | | | 2500 2500 | TYPE I/II. TYPE I ONLY. | |
| \$2322 | SS-008041 | SS-008041-PV1 SS-008236-PV1 | CTE BELLEZA | BEGIN | CALLE MAR DE ARMONIA | 1 | Monday | TORREY HILLS CARMEL VALLEY | Residential | 472 | 36 32 | 16992 15840 | 152.93 142.56 | | 0.40 | | 1 | 1 | | | | | | | | 2500 | TYPE I ONLY. | |
| \$2322 \$2322 | SS-008236 SS-008358 | SS-008236-PV1 SS-008358-PV1 | CREST KNOLLS CT CTE ISABELINO | BEGIN | CARMEL KNOLLS DR CALLE ISABELINO | 1 | Monday Monday | TORREY HILLS | Residential | 495 102 | 46 | 4692 | 42.23 | | 0.42 | | | | | | | 1 | | | | 2500 2500 | TYPE I ONLY. TYPE I ONLY. | |
| S2322 S2322 | SS-008369 SS-008451 | SS-008369-PV1 SS-008451-PV1 | CTE MAR DEL CORAZON CURIE PL | VEREDA MAR DEL CORAZ BLOCH ST | END BRAGG ST | 1 | Monday Monday | TORREY HILLS UNIVERSITY | Residential Local | 362 1663 | 37 | 13394 41575 | 120.55 374.18 | | 4.88 16.47 | | 2 | 2 | 1 | | 2 | | | | | 2500 2500 | TYPE I ONLY. TYPE I/II. | |
| S2322 | SS-008809 | SS-008809-PV1 | DAX CT | RIFE WY | END | 5 | Tuesday | RANCHO PENASQUITOS | Residential | 120 | 41 | 4920 | 44.28 | | 1.32 | | - | - | - | | | | | | | 2500 | TYPE I/II. | |
| S2322 S2322 | SS-008934 SS-008935 | SS-008934-PV1 SS-008935-PV1 | DEL DIABLO LN DEL DIABLO ST | DEL DIABLO ST SATANAS ST | DEL DIABLO WY DEL DIABLO WY | 5 | Tuesday Tuesday | RANCHO PENASQUITOS RANCHO PENASQUITOS | Residential Residential | 1340 423 | 33 37 | 44220 15651 | 397.98 140.86 | | 51.80 35.24 | | 2 | 2 | 1 | | 2 | 2 | | | | 2500 2500 | TYPE I/II. TYPE I/II. | |
| S2322 | SS-008936 | SS-008936-PV1 | DEL DIABLO ST | PENASQUITOS DR | DEL DIABLO LN | 5 | Tuesday | RANCHO PENASQUITOS | Residential | 293 | 37 37 | 10841 | 97.57 | | 17.98 | 405 | | | | | 10 | 1 | | | | 2500 | TYPE I/II. | |
| \$2322 \$2322 | SS-008937 SS-009116 | SS-008937-PV1 SS-009116-PV1 | DEL DIABLO ST DERON AV | DEL DIABLO LN ROWLETT AV | SATANAS ST TOGAN AV | 5 | Tuesday Tuesday | RANCHO PENASQUITOS RANCHO PENASQUITOS | Residential Residential | 2011 281 | 37 | 74407 9273 | 669.66 83.46 | | 268.11 15.96 | 105 | 3 | 3 | 3 | | 12 | ь 1 | | | | 2500 2500 | TYPE I/II. TYPE I/II. | |
| S2322 S2322 | SS-009117 SS-009118 | SS-009117-PV1 SS-009118-PV1 | DERON AV | SUNDANCE AV | CAROLEE AV PAGEANT AV | 5 | Tuesday Tuesday | RANCHO PENASQUITOS RANCHO PENASQUITOS | Residential Residential | 360 255 | 33 | 11880 8415 | 106.92 | | 25.46 | | | | | | | 1 | | | | 2500 2500 | TYPE I/II. TYPE I/II. | |
| S2322 | SS-009119 | SS-009119-PV1 | DERON AV | PAGEANT AV | ROWLETT AV | 5 | Tuesday | RANCHO PENASQUITOS | Residential | 1687 | 33 | 55671 | 501.04 | 5.36 | 85.98 | | | 2 | | | 5 | 4 | | | | 2500 | TYPE I/II. | |
| S2322 S2322 | SS-009132 SS-009193 | SS-009132-PV1 SS-009193-PV1 | DESPEJO PL DIANE AV | LA MORADA DR DIANE PL | END | 7 | Friday Wednesday | TIERRASANTA CLAIREMONT MESA | Residential Residential | 257 423 | 34 31 | 8738 13113 | 78.64 118.02 | 3.40 | 5.68 | 86 | 1 | 1 | | | 2 | 2 | | | | 2500 3200 | TYPE I ONLY. TYPE I/II. NEAR SCHOOL. | |
| S2322 | SS-009194 | SS-009194-PV1 | DIANE AV | DIANE CT CRISP WY | DIANE PL DIANE CT | 6 | Wednesday | CLAIREMONT MESA | Residential | 263 | 33 | 8679 | 78.11 | | 4.65 | | | | | | 2 | 2 | | | | 3200 | TYPE I/II. NEAR SCHOOL. | |
| \$2322 \$2322 | SS-009195 SS-009196 | SS-009195-PV1 SS-009196-PV1 | DIANE AV DIANE AV | COBB DR | CRISP WY | 6 | Wednesday Wednesday | CLAIREMONT MESA CLAIREMONT MESA | Residential Residential | 516 200 | 33 | 17028 7400 | 153.25 66.60 | | 25.20 13.15 | | | | | | 1 | 1 | | | | 3200 4098 | TYPE I/II. NEAR SCHOOL. TYPE I/II. NEAR SCHOOL. | |
| S2322 S2322 | SS-009197 SS-009198 | SS-009197-PV1 SS-009198-PV1 | DIANE AV DIANE AV | CORK PL LEHRER DR | COBB DR CORK PL | 6 | Wednesday Wednesday | CLAIREMONT MESA CLAIREMONT MESA | Residential Residential | 308 486 | 37 | 11396 18954 | 102.56 170.59 | | 13.87 18.64 | | | | | | 1 | 1 | | | | 4098 4098 | TYPE I/II. NEAR SCHOOL. TYPE I/II. NEAR SCHOOL. | |
| S2322 | SS-009199 | SS-009199-PV1 | DIANE AV | ABERDEEN ST | LEHRER DR | 6 | Wednesday | CLAIREMONT MESA | Residential | 257 | 37 | 9509 | 85.58 | | 27.30 | 75 | | | | | 3 | | | | | 4098 | TYPE I/II. NEAR SCHOOL. | |
| S2322 S2322 | SS-009200 SS-009205 | SS-009200-PV1 SS-009205-PV1 | DIANE AV DIANE AV | APPLETON ST CONRAD AV | ABERDEEN ST APPLETON ST | 6 | Wednesday Wednesday | CLAIREMONT MESA CLAIREMONT MESA | Residential Residential | 251 361 | 38 | 9538 13357 | 85.84 120.21 | | 9.90 26.03 | | | | | | 2 | 2 | | | | 4098 2610 | TYPE I/II. NEAR SCHOOL. TYPE I/II. NEAR SCHOOL. | |
| S2322 | SS-009209 | SS-009209-PV1 SS-009210-PV1 | DIANE CT DIANE PI | DIANE AV DIANE AV | END | 6 | Wednesday | CLAIREMONT MESA CLAIREMONT MESA | Residential Residential | 304 | 33 | 10032 | 90.29 90.88 | | 10.86 31.24 | | | | | | | 1 | | | | 2500 2500 | TYPE I/II. NEAR SCHOOL. TYPE I/II. NEAR SCHOOL. | |
| \$2322 \$2322 | SS-009210 SS-009514 | SS-009514-PV1 | DUFRESNE PL | IRELAND LN | END DUFRESNE WY | ъ 5 | Wednesday Tuesday | RANCHO PENASQUITOS | Residential | 306 757 | 33 | 24981 | 224.83 | | 48.21 | | 2 | 2 | | | 1 | 1 | | | | 2500 | TYPE I/II. | |
| \$2322 \$2322 | SS-009515 SS-009938 | SS-009515-PV1 SS-009938-PV1 | DUFRESNE WY EGLANTINE CT | DUFRESNE PL BEGIN | IRELAND LN RAMSDELL CT | 5 | Tuesday Tuesday | RANCHO PENASQUITOS MIRAMAR RANCH NORTH | Residential Residential | 284 412 | 33 37 | 9372 15244 | 84.35 137.20 | | 5.97 3.33 | | | | | | 1 | | | | | 2500 2500 | TYPE I/II. TYPE I ONLY. | |
| S2322 | SS-009956 | SS-009956-PV1 | EL CABO CT | HERMANOS RD | END | 7 | Friday | TIERRASANTA | Residential | 247 | 35 | 8645 | 77.81 | | | | | | | | - | | | | | 2500 | TYPE I/II. | |
| \$2322 \$2322 | SS-010080 SS-010081 | SS-010080-PV1 SS-010081-PV1 | EL COMAL DR EL COMAL DR | AMARO DR LA MORADA DR | LA MORADA DR SANTO RD | 7 | Friday Friday | TIERRASANTA | Residential Residential | 1283 192 | 37 37 | 47471 7104 | 427.24 63.94 | 1.89 | 0.63 | | 1 | 1 | | | 1 | 4 | | | | 2500 2500 | TYPE I ONLY. TYPE I ONLY. | |
| \$2322 \$2322 | SS-010086 SS-010411 | SS-010086-PV1 SS-010411-PV1 | EL HONCHO PL ERIDANUS CT | AMARO DR BEGIN | END MENKAR RD | 7 | Friday | TIERRASANTA MIRA MESA | Residential Residential | 502 135 | 31 40 | 15562 5400 | 140.06 48.60 | | 31.98 2.38 | | | | | | 1 | 2 | | | | 2500 2500 | TYPE I/II. TYPE I/II. | |
| S2322 | SS-012537 | SS-012537-PV1 | GRANITE RIDGE DR | WEST CANYON AV | DALEY CENTER DR | 7 | Tuesday | KEARNY MESA | Major | 1573 | 37 | 58201 | 523.81 | | 40.67 | | 4 | 5 | | | 20 | 2 | | | | 10000 | TYPE I/II. | |
| S2322 S2322 | SS-012792 SS-012800 | SS-012792-PV1 SS-012800-PV1 | GUADALIMAR WY GUINCHO CT | PENASQUITOS CT BEGIN | END ANTIGUA BL | 5 | Tuesday Friday | RANCHO PENASQUITOS TIERRASANTA | Residential Residential | 397 274 | 30 35 | 11910 9590 | 107.19 86.31 | 7.72 | 19.50 0.69 | | 1 | 1 | | | 1 | 1 | | | | 2500 2500 | TYPE I/II. TYPE I/II. | |
| S2322 | SS-012848 | SS-012848-PV1 | GUNNER AV | RIFE WY | END | 5 | Tuesday | RANCHO PENASQUITOS | Residential | 523 | 36 | 18828 | 169.45 | 1.51 | 3.56 | ~~ | | - | 1 | | | 1 | | | | 2500 | TYPE I/II. | |
| \$2322 \$2322 | SS-012932 SS-013158 | SS-012932-PV1 SS-013158-PV1 | HALL MEADOW RD HASBROOK RD | PICKFORD RD TIMSFORD RD | NORTH BROOKVILLE DR WATERTON RD | 5 | Tuesday Tuesday | MIRAMAR RANCH NORTH MIRAMAR RANCH NORTH | Residential Residential | 403 306 | 37 37 | 14911 11322 | 134.20 101.90 | | 0.75 | 88 | 2 | 2 | | 1 | 1 3 | 1 | | | | 2500 2500 | TYPE I ONLY. TYPE I/II. | |
| \$2322 \$2322 | SS-013159 SS-013160 | SS-013159-PV1 SS-013160-PV1 | HASBROOK RD HASBROOK RD | COHANSEY RD SPRING CANYON RD | TIMSFORD RD COHANSEY RD | 5 r | Tuesday | MIRAMAR RANCH NORTH MIRAMAR RANCH NORTH | Residential | 300 145 | 33 33 | 9900 4785 | 89.10 43.07 | | 1.95 2.53 | | 1 | 1 | 2 | | 2 | 2 | | | | 2500 2500 | TYPE I/II. TYPE I/II. | |
| \$2322 | SS-013563 | SS-013563-PV1 | HILLERY DR | RICKERT RD | BLACK MTN RD | 5 | Tuesday Tuesday | MIRA MESA | Prime | 761 | 37 | 28157 | 253.41 | | 21.75 | | 2 | 2 | | | 1 | | | | | 11410 | TYPE I/II. | |
| \$2322 \$2322 | SS-013566 SS-013567 | SS-013566-PV1 SS-013567-PV1 | HILLERY DR HILLERY DR | MARBURY AV GREENFORD DR | RICKERT RD MARBURY AV | 6 | Tuesday Tuesday | MIRA MESA MIRA MESA | Prime Prime | 650 800 | 37 37 | 24050 29600 | 216.45 266.40 | | 18.16 0.26 | | 1 | 1 | 1 | | 1 | 5 | | | | 7300 7300 | TYPE I/II. TYPE I/II. | |
| S2322 | SS-013568 | SS-013568-PV1 | HILLERY DR | WESTONHILL DR | GREENFORD DR | 6 | Tuesday | MIRA MESA | Residential | 1300 | 37 | 48100 | 432.90 | | 15.56 | | | | - | | 1 | 5 | | | | 3300 | TYPE I/II. | |
| S2322 S2322 | SS-014184 SS-014185 | SS-014184-PV1 SS-014185-PV1 | INTERMEZZO WY INTERMEZZO WY | SERENATA PL TARANTELLA LN | CARMEL CENTER RD SERENATA PL | 1 | Monday Monday | CARMEL VALLEY CARMEL VALLEY | Residential Residential | 625 251 | 33 | 20625 8283 | 185.63 74.55 | | 9.20 0.90 | | | 1 | 1 | | 1 2 | | | | | 2500 2500 | TYPE I ONLY. TYPE I ONLY. | |
| S2322 | SS-014212 | SS-014212-PV1 | IRELAND LN | DUFRESNE WY | SEDORUS ST | 5 | Tuesday | RANCHO PENASQUITOS RANCHO PENASQUITOS | Residential | 395 | 33 | 13035 | 117.32 | | 3.01 | | 2 | 2 | | | 1 | | | | | 2500 | TYPE I/II. | |
| \$2322 \$2322 | SS-014213 SS-014214 | SS-014213-PV1 SS-014214-PV1 | IRELAND LN IRELAND LN | DUFRESNE PL SUNDANCE AV | DUFRESNE WY DUFRESNE PL | 5 | Tuesday Tuesday | RANCHO PENASQUITOS RANCHO PENASQUITOS | Residential Residential | 607 272 | 33 33 | 20031 8976 | 180.28 80.78 | | 9.85 19.31 | | | | | | 3 | | | | | 2500 2500 | TYPE I/II. TYPE I/II. | |
| \$2322 \$2322 | SS-015666 SS-015667 | SS-015666-PV1 SS-015667-PV1 | LA MORADA CT LA MORADA DR | BEGIN BEGIN | LA MORADA DR LA MORADA CT | 7 | Friday | TIERRASANTA TIERRASANTA | Residential Residential | 200 350 | 36 33 | 7200 11550 | 64.80 103.95 | | 8.03 | | 1 | 1 | | | 3 | 1 | | | | 2500 2500 | TYPE I ONLY. TYPE I ONLY. | |
| S2322 | SS-015668 | SS-015668-PV1 | LA MORADA DR | LA MORADA CT | AMARO DR | 7 | Friday | TIERRASANTA | Residential | 303 | 27 | 8181 | 73.63 | | | | 1 | 1 | | | 1 | 2 | | | | 2500 | TYPE I ONLY. | |
| S2322 S2322 | SS-015669 SS-015670 | SS-015669-PV1 SS-015670-PV1 | LA MORADA DR LA MORADA DR | AMARO DR DESPEJO PL | DESPEJO PL SALACOT CT | 7 | Friday Friday | TIERRASANTA TIERRASANTA | Residential Residential | 900 230 | 33 | 29700 7590 | 267.30 68.31 | 3.78 | 1.66 | | | | | | 2 | 3 | | | | 2500 2500 | TYPE I ONLY. TYPE I ONLY. | |
| S2322 | SS-015671 | SS-015671-PV1 | LA MORADA DR | SALACOT CT | TORCA CT | 7 | Friday | TIERRASANTA | Residential | 193 | 33 | 6369 | 57.32 | | 4.00 | | | | 1 | | | 2 | | | | 2500 | TYPE I ONLY. | |
| \$2322 | SS-015672 | SS-015672-PV1 | LA MORADA DR | TORCA CT | EL COMAL DR | / | Friday | TIERRASANTA | Residential | 504 | 34 | 17136 | 154.22 | | 1.89 | | 1 | 1 | | | | 1 | | | | 2500 | TYPE I ONLY. | |

| Work Order | Segment ID | Pavement ID | Street Name | Cross Street 1 | Cross Street 2 | Council District | Trash Day | Community Planning Area | Functional Classification | Survey Length (LF) | Survey Width (LF) | Survey Area (SF) | Crack Seal (LBS) | Base Repair (TONS) | Mill / Pave (TONS) | Hump Removal (LF) | Inlet Marking (EA) | Inlet Protection (EA) | Adjust Survey Monument (EA) | Reconstruct Survey Monument (EA) | Water Valve (EA) | Sewer Manhole (EA) | Traffic Loops (EA) | Traffic Loops Location | DLC (LF) | ADT | Comments |
|----------------------------|------------------------|--------------------------------|---|---|--|---------------------|-------------------------------|--|------------------------------|--------------------------|-------------------------|------------------------|------------------------|--------------------------|-----------------------|-------------------------|--------------------------|-----------------------------|-----------------------------------|--|------------------------|--------------------------|--------------------------|--|-------------|----------------------|--|
| 52322 | SS-016239 | SS-016239-PV1 | LEBON DR | UNIVERSITY CENTER LN | LA JOLLA VILLAGE DR | 1 | | UNIVERSITY | Collector | 445 | 77 | 34265 | 308.39 | 1.89 | 3.55 | | 1 | 1 | | | 1 | 1 | | 11 @ University Center Ln, 16 @ La Jolla Village Dr | | 12760 | TYPE II/III WITH TYPE I OVER BIKE LANE. |
| S2322 | SS-016240 | SS-016240-PV1 | LEBON DR | NOBEL DR | UNIVERSITY CENTER LN | 1 | | UNIVERSITY | Collector | 477 | 80 | 38160 | 343.44 | | | | 1 | 1 | | | 5 | 4 | 28 | 15 @ Nobel Dr, 13 @ University Center Ln | 40 | 15000 | TYPE II/III WITH TYPE I OVER BIKE LANE. |
| 52322 | SS-016241 | SS-016241-PV1 | LEBON DR | CHARMANT DR | NOBEL DR | 1 | | UNIVERSITY | Collector | 1264 | 66 | 83424 | 750.82 | 106.31 | 21.89 | | 6 | 6 | | | 12 | 1 | 27 | 13 @ Charmant Dr/Palmilla Dr, 14 @ Nobel Dr | 370 | 12480 | TYPE II/III WITH TYPE I OVER BIKE LANE. |
| \$2322 \$2322 | SS-016271 SS-016276 | SS-016271-PV1 SS-016276-PV1 | LEHRER DR LEHRER DR | DIANE AV DAWNE ST | DAWNE ST END | 6 6 | Wednesday Wednesday | CLAIREMONT MESA CLAIREMONT MESA | Residential Residential | 751 126 | 37 37 | 27787 4662 | 250.08 41.96 | | 20.51 | 18 | | | | | 6 | 3 | | | | 2500 2500 | TYPE I/II. NEAR SCHOOL. TYPE I/II. NEAR SCHOOL. |
| 52322 52322 | SS-016530 SS-017456 | SS-016530-PV1 SS-017456-PV1 | LINDLY CT MARBURY AV | BEGIN CHART HOUSE ST | SOUTH BROOKVILLE DR MIRA MESA BL | 5 | Tuesday Tuesday | MIRAMAR RANCH NORTH MIRA MESA | Residential Residential | 206 476 | 37 37 | 7622 17612 | 68.60 158.51 | | 6.89 | | 2 | 2 | | | | 1 | | | | 2500 2500 | TYPE I ONLY. TYPE I/II. |
| 52322 52322 | SS-017457 SS-017458 | SS-017457-PV1 SS-017458-PV1 | MARBURY AV MARBURY AV | TICKET ST MESA WOODS AV | CHART HOUSE ST TICKET ST | 6 6 | Tuesday Tuesday | MIRA MESA MIRA MESA | Residential Residential | 247 247 | 37 37 | 9139 9139 | 82.25 82.25 | | 0.65 | | 2 | 2 | 1 | | 1 | 1 | | | | 2500 2500 | TYPE I/II. TYPE I/II. |
| S2322 S2322 | SS-017459 SS-017756 | SS-017459-PV1 SS-017756-PV1 | MARBURY AV MATADOR CT | HILLERY DR ANTIGUA BL | MESA WOODS AV END | 6 7 | Tuesday Friday | MIRA MESA TIERRASANTA | Residential Residential | 230 696 | 37 35 | 8510 24360 | 76.59 219.24 | | | | 1 | 1 | | | | 1 | | | | 2500 2500 | TYPE I/II. TYPE I/II. |
| S2322 S2322 | SS-019455 SS-020046 | SS-019455-PV1 SS-020046-PV1 | MUCHACHA WY NORTH BROOKVILLE DR | ROBUSTO RD TIPPERARY WY | AMARO DR SPRING CANYON RD | 7 | Friday | TIERRASANTA MIRAMAR RANCH NORTH | Residential Residential | 484 1017 | 33 42 | 15972 42714 | 143.75 384.43 | | 31.61 | | | 4 | 2 | | 3 | 1 9 | | | | 2500 2500 | TYPE I/II. TYPE I ONLY. |
| \$2322 \$2322 | SS-020047 SS-020048 | SS-020047-PV1 SS-020048-PV1 | NORTH BROOKVILLE DR NORTH BROOKVILLE DR | WINCHECK RD ATWOOD CT | TIPPERARY WY WINCHECK RD | 5 | Tuesday Tuesday | MIRAMAR RANCH NORTH MIRAMAR RANCH NORTH | Residential Residential | 256 285 | 37 37 | 9472 10545 | 85.25 94.91 | | | 97 | | 1 | | | 2 | 2 | | | | 2500 2500 | TYPE I ONLY. TYPE I ONLY. |
| \$2322 \$2322 | SS-020049 SS-020345 | SS-020049-PV1 SS-020345-PV1 | NORTH BROOKVILLE DR OCTANS ST | HALL MEADOW RD VOLANS ST | ATWOOD CT VOLANS ST | 5 | Tuesday Tuesday | MIRAMAR RANCH NORTH MIRA MESA | Residential Residential | 244 676 | 37 34 | 9028 22984 | 81.25 206.86 | | 27.44 | | | 2 | 1 | | 3 | 1 | | | | 2500 2500 | TYPE I ONLY. TYPE I/II. |
| \$2322 \$2322 | SS-020346 SS-020982 | SS-020346-PV1 SS-020982-PV1 | OCTANS ST PAGEANT AV | VOLANS ST DERON AV | WESTONHILL DR ROWLETT AV | 6 | Tuesday Tuesday | MIRA MESA RANCHO PENASQUITOS | Residential Residential | 227 | 33 | 7491 39996 | 67.42 359.96 | 5.29 | 9.87 | 45 | | | | | 2 | 1 | | | | 2500 2500 | TYPE I/II. TYPE I/II. |
| \$2322 \$2322 \$2322 | SS-021571 SS-021572 | SS-021571-PV1 | PENASQUITOS CT | GUADALIMAR WY | END GUADALIMAR WY | 5 | Tuesday | RANCHO PENASQUITOS | Residential | 521 | 36 | 18756 | 168.80 | | 13.82 | 45 | | | | | 2 | 2 | | | | 2500 | TYPE I/II. |
| S2322 | SS-021769 | SS-021572-PV1 SS-021769-PV1 | PENASQUITOS CT PICKFORD RD | PENASQUITOS DR WINCHECK RD | END | 5 | Tuesday Tuesday | RANCHO PENASQUITOS MIRAMAR RANCH NORTH | Residential Residential | 544 | 37 | 20128 | 152.96 181.15 | | 19.98 2.48 | | 1 | 1 | 1 | 1 | 2 | 3 | | | | 2500 2500 | TYPE I/II. TYPE I ONLY. |
| S2322 S2322 | SS-021770 SS-022353 | SS-021770-PV1 SS-022353-PV1 | PICKFORD RD PREGO CT | HALL MEADOW RD TARANTELLA LN | WINCHECK RD END | 5 | Tuesday Monday | MIRAMAR RANCH NORTH CARMEL VALLEY | Residential Residential | 724 267 | 34 36 | 24616 9612 | 221.54 86.51 | | 1.80 11.64 | | | | | | 3 | 4 | | | | 2500 2500 | TYPE I ONLY. TYPE I ONLY. |
| \$2322 \$2322 | SS-022400 SS-022565 | SS-022400-PV1 SS-022565-PV1 | PRISCILLA ST RACETRACK VIEW CT | SATANAS ST BEGIN | SATANAS ST RACETRACK VIEW DR | 5 | Tuesday Monday | RANCHO PENASQUITOS TORREY PINES | Residential Residential | 951 226 | 34 36 | 32334 8136 | 291.01 73.22 | | 21.82 30.28 | | | | | | 3 | 5 | | | | 2500 2500 | TYPE I/II. TYPE I/II. |
| \$2322 \$2322 | SS-022566 SS-022567 | SS-022566-PV1 SS-022567-PV1 | RACETRACK VIEW DR RACETRACK VIEW DR | RACETRACK VIEW CT CITY BOUNDARY | END RACETRACK VIEW CT | 1 | Monday Monday | TORREY PINES TORREY PINES | Residential Residential | 522 2818 | 36 30 | 18792 84540 | 169.13 760.86 | 44.42 | 94.99 156.10 | | 2 4 | 2 4 | | 1 | 2 | 1 | | | | 2500 2500 | TYPE I/II. TYPE I/II. |
| \$2322 \$2322 | SS-022666 SS-022667 | SS-022666-PV1 SS-022667-PV1 | RAMSDELL CT RAMSDELL CT | TIPPERARY WY EGLANTINE CT | END TIPPERARY WY | 5 | Tuesday Tuesday | MIRAMAR RANCH NORTH MIRAMAR RANCH NORTH | Residential Residential | 503 310 | 36 34 | 18108 10540 | 162.97 94.86 | | 6.49 4.71 | | 4 | 4 | 3 | | 1 | 4 | | | | 2500 2500 | TYPE I ONLY. TYPE I ONLY. |
| 52322 52322 52322 | SS-022668 SS-022669 | SS-022668-PV1 SS-022669-PV1 | RAMSDELL CT RAMSDELL CT | CASSOWARY CT BALLYSTOCK CT | EGLANTINE CT CASSOWARY CT | 5 | Tuesday Tuesday Tuesday | MIRAMAR RANCH NORTH MIRAMAR RANCH NORTH | Residential Residential | 266 306 | 33 | 8778 10098 | 79.00 | | | | 2 | 2 | 2 | | 3 | 1 | | | | 2500 2500 2500 | TYPE I ONLY. TYPE I ONLY. |
| \$2322 | SS-022670 | SS-022670-PV1 | RAMSDELL CT | SOUTH BROOKVILLE DR | BALLYSTOCK CT | 5 | Tuesday | MIRAMAR RANCH NORTH | Residential | 148 | 33 | 4884 | 43.96 | | | 92 | | | | | 4 | 1 | | | | 2500 | TYPE I ONLY. |
| \$2322 \$2322 | SS-022671 SS-023197 | SS-022671-PV1 SS-023197-PV1 | RAMSDELL CT RIFE WY | BEGIN BOOMER CT | SOUTH BROOKVILLE DR GUNNER AV | 5 | Tuesday Tuesday | MIRAMAR RANCH NORTH RANCHO PENASQUITOS | Residential Residential | 239 239 | 38 33 | 9082 7887 | 81.74 70.98 | | | 27 | 2 | 2 | 1 | | 1 | 1 | | | | 2500 2500 | TYPE I ONLY. TYPE I/II. |
| \$2322 \$2322 | SS-023198 SS-023199 | SS-023198-PV1 SS-023199-PV1 | RIFE WY RIFE WY | GUNNER AV DAX CT | SPARREN AV BOOMER CT | 5 | Tuesday Tuesday | RANCHO PENASQUITOS RANCHO PENASQUITOS | Residential Residential | 204 260 | 33 | 6732 8580 | 60.59 77.22 | | | | | | | | 2 | 1 | | | | 2500 2500 | TYPE I/II. TYPE I/II. |
| S2322 S2322 | SS-023200 SS-023353 | SS-023200-PV1 SS-023353-PV1 | RIFE WY ROBUSTO RD | THUNDERHEAD ST ANTIGUA BL | DAX CT MUCHACHA WY | 5 | Tuesday Friday | RANCHO PENASQUITOS TIERRASANTA | Residential Residential | 507 822 | 33 34 | 16731 27948 | 150.58 251.53 | 7.69 | 6.65 0.99 | | | | 1 | | 1 | 2 | | | | 2500 2500 | TYPE I/II. TYPE I/II. NEAR SCHOOL. |
| \$2322 \$2322 | SS-023656 SS-023657 | SS-023656-PV1 | ROWLETT AV ROWLETT AV | SUNDANCE AV | CAROLEE AV DERON AV | 5 | Tuesday Tuesday | RANCHO PENASQUITOS RANCHO PENASQUITOS | Residential Residential | 268 | 33 33 | 8844 8811 | 79.60 79.30 | | 31.35 16.37 | | | | | | 2 | 2 | | | | 2500 2500 | TYPE I/II. TYPE I/II. |
| S2322 | SS-023658 SS-023837 | SS-023658-PV1 SS-023837-PV1 | ROWLETT AV RUSSET LEAF LN | CAROLEE AV | PAGEANT AV | 5 | Tuesday | RANCHO PENASQUITOS | Residential | 273 | 33 | 9009 | 81.08 324.92 | | 14.74 47.39 | | | | | | 1 | 1 | | | | 2500 | TYPE I/II. |
| \$2322 \$2322 | SS-023837 SS-023896 | SS-023837-PV1 SS-023896-PV1 | SALACOT CT | SUNDANCE AV LA MORADA DR | SEDORUS ST END | 7 | Tuesday Friday | RANCHO PENASQUITOS TIERRASANTA | Residential | 1094 264 | 33 | 36102 8976 | 80.78 | | 47.39 | | | | | | 1 | 1 | | | | 2500 2500 | TYPE I/II. TYPE I ONLY. |
| \$2322 | SS-024318 | SS-024318-PV1 | SANTO RD | AERO DR | TIERRASANTA BL | 7 | | TIERRASANTA | Collector | 5170 | 64 | 330880 | 2977.92 | | 13.20 | | 2 | 6 | 3 | | 2 | | 74 | 15 @ Aero Dr, 22 @ Shields St, 22 @ Orleck St, 15 @ Tierrasanta blvd | 330 | | TYPE II/III WITH TYPE I OVER BIKE LANE. |
| S2322 S2322 | SS-024380 SS-024381 | SS-024380-PV1 SS-024381-PV1 | SATANAS ST SATANAS ST | PRISCILLA ST PRISCILLA ST | DEL DIABLO ST PRISCILLA ST | 5 | Tuesday Tuesday | RANCHO PENASQUITOS RANCHO PENASQUITOS | Residential Residential | 314 545 | 33 33 | 10362 17985 | 93.26 161.87 | | 12.41 10.19 | | 2 | 2 | | | 3 | 2 | | | | 2500 2500 | TYPE I/II. TYPE I/II. |
| S2322 S2322 | SS-024765 SS-024766 | SS-024765-PV1 SS-024766-PV1 | SENDA LUNA LLENA SENDA LUNA LLENA | CALLE MAR DE BALLENA VEREDA LUNA LLENA | END CALLE MAR DE BALLENA | 1 | Monday Monday | TORREY HILLS TORREY HILLS | Residential Collector | 111 201 | 50 37 | 5550 7437 | 49.95 66.93 | | 4.49 | | | | | | | | | | | 2500 15000 | TYPE I ONLY. TYPE I ONLY. |
| S2322 S2322 | SS-024767 SS-024768 | SS-024767-PV1 SS-024768-PV1 | SENDA LUNA LLENA SENDA MAR DE PONDERO | CARMEL MTN RD CARMEL MTN RD | VEREDA LUNA LLENA VEREDA MAR DE PONDER | 1 | Monday Monday | TORREY HILLS TORREY HILLS | Collector Residential | 186 144 | 37 33 | 6882 4752 | 61.94 42.77 | | 2.52 | 23 | 2 | 2 | | | | 1 | | | | 15000 2500 | TYPE I ONLY. TYPE I ONLY. |
| \$2322 \$2322 | SS-024790 SS-025157 | SS-024790-PV1 SS-025157-PV1 | SERENATA PL SODERBLOM CT | INTERMEZZO WY SODERBLOM AV | END | 1 | Monday Monday | CARMEL VALLEY UNIVERSITY | Residential Local | 433 260 | 31 36 | 13423 9360 | 120.81 84.24 | | 1.21 | | | | | | | | | | | 2500 2500 | TYPE I ONLY. TYPE I/II. NEAR SCHOOL. |
| \$2322 \$2322 | SS-025274 SS-025275 | SS-025274-PV1 SS-025275-PV1 | SOUTH BROOKVILLE DR SOUTH BROOKVILLE DR | HALL MEADOW RD RAMSDELL CT | RAMSDELL CT LINDLY CT | 5 | Tuesday Tuesday | MIRAMAR RANCH NORTH | Residential Residential | 246 258 | 37 38 | 9102 9804 | 81.92 88.24 | | 5.19 0.21 | | | | | | 3 | 2 | | | | 2500 2500 | TYPE I ONLY. TYPE I ONLY. |
| \$2322 \$2322 | SS-025276 SS-025277 | SS-025276-PV1 SS-025277-PV1 | SOUTH BROOKVILLE DR SOUTH BROOKVILLE DR SOUTH BROOKVILLE DR | ALBURY CT LINDLY CT | SPRING CANYON RD ALBURY CT | 5 | Tuesday Tuesday | MIRAMAR RANCH NORTH | Residential | 132 | 36 | 4752 | 42.77 | | 2.85 | | 1 | 1 | 1 | | 2 | 3 | | | | 2500 2500 | TYPE I ONLY. TYPE I ONLY. |
| \$2322 | SS-025334 | SS-025334-PV1 | SPARREN AV | BAVARIAN DR | CARMEL MTN RD | 5 | Tuesday | RANCHO PENASQUITOS | Residential | 310 | 37 | 11470 | 103.23 | | | | | | 1 | | 3 | 1 | | | | 2500 | TYPE I/II. |
| \$2322 \$2322 | SS-025335 SS-025336 | SS-025335-PV1 SS-025336-PV1 | SPARREN AV SPARREN AV | SPARREN CT RIFE WY | BAVARIAN DR SPARREN CT | 5 | Tuesday Tuesday | RANCHO PENASQUITOS RANCHO PENASQUITOS | Residential Residential | 255 1124 | 37 37 | 9435 41588 | 84.92 374.29 | | 12.67 4.75 | | 2 | 2 | | | 1 | 2 4 | | | | 2500 2500 | TYPE I/II. TYPE I/II. |
| S2322 S2322 | SS-025337 SS-025338 | SS-025337-PV1 SS-025338-PV1 | SPARREN AV SPARREN CT | THUNDERHEAD ST SPARREN AV | RIFE WY END | 5 | Tuesday Tuesday | RANCHO PENASQUITOS RANCHO PENASQUITOS | Residential Residential | 225 414 | 37 32 | 8325 13248 | 74.93 119.23 | | 4.99 | | | | | | 2 | 1 | | | | 2500 2500 | TYPE I/II. TYPE I/II. |
| \$2322 \$2322 | SS-025354 SS-025355 | SS-025354-PV1 SS-025355-PV1 | SPICA DR SPICA DR | ACRUX DR CETUS RD | MENKAR RD ACRUX DR | 6 | Tuesday Tuesday | MIRA MESA MIRA MESA | Residential Residential | 260 819 | 33 33 | 8580 27027 | 77.22 243.24 | 9.58 | 20.49 | | | | 1 | | | 1 | | | | 2500 2500 | TYPE I/II. TYPE I/II. |
| \$2322 \$2322 | SS-025356 SS-025630 | SS-025356-PV1 SS-025630-PV1 | SPICA DR STIMSON CT | AQUARIUS DR TWIN TRAILS DR | CETUS RD END | 6 | Tuesday Tuesday | MIRA MESA RANCHO PENASQUITOS | Residential Residential | 233 402 | 33 31 | 7689 12462 | 69.20 112.16 | 7.43 | 4.46 2.48 | | | 1 | 1 | | 1 | 2 | | | | 2500 2500 | TYPE I/II. TYPE I/II. |
| \$2322 \$2322 | SS-025631 SS-025641 | SS-025631-PV1 SS-025641-PV1 | STIMSON CT STONECREST BL | BEGIN WEST CANYON AV | TWIN TRAILS DR DALEY CENTER DR | 5 | Tuesday | RANCHO PENASQUITOS KEARNY MESA | Residential Collector | 431 603 | 31 47 | 13361 28341 | 120.25 | | 8.65 | 106 | 2 | 2 | | 1 | 1 | 2 | | | | 2500 15000 | TYPE I/II. TYPE I/II. |
| 52322 52322 52322 | SS-025811 | SS-025811-PV1 | SUNDANCE AV | TOGAN AV ROWLETT AV | CARMEL MTN RD | 5 | Tuesday | RANCHO PENASQUITOS | Residential | 136 | 38 | 5168 | 46.51 | | 11.52 | | - | - | 1 | 1 | 3 | 1 | | | | 2500 | TYPE I/II. |
| S2322 | SS-025812 SS-025813 | SS-025812-PV1 SS-025813-PV1 | SUNDANCE AV | SUNDANCE CT | TOGAN AV ROWLETT AV | 5 | Tuesday Tuesday | RANCHO PENASQUITOS RANCHO PENASQUITOS | Residential Residential | 293 | 38 | 13186 11134 | 118.67 | | 43.08 | | | | 1 | | 1 | 1 | | | | 2500 2500 | TYPE I/II. TYPE I/II. |
| S2322 S2322 | SS-025814 SS-025815 | SS-025814-PV1 SS-025815-PV1 | SUNDANCE AV SUNDANCE AV | DERON AV TWIN TRAILS DR | SUNDANCE CT DERON AV | 5 | Tuesday Tuesday | RANCHO PENASQUITOS RANCHO PENASQUITOS | Residential Residential | 789 213 | 37 37 | 29193 7881 | 262.74 70.93 | | 47.89 10.90 | 25 | | | 1 | | 4 | 4 | | | | 2500 2500 | TYPE I/II. TYPE I/II. |
| \$2322 \$2322 | SS-025816 SS-025817 | SS-025816-PV1 SS-025817-PV1 | SUNDANCE AV SUNDANCE AV | SIENNA CT IRELAND LN | IRELAND LN RUSSET LEAF LN | 5 | Tuesday Tuesday | RANCHO PENASQUITOS RANCHO PENASQUITOS | Residential Residential | 355 211 | 35 37 | 12425 7807 | 111.83 70.26 | | 0.58 | 33 | | | | | 8 | 1 | | | | 2500 2500 | TYPE I/II. TYPE I/II. |
| \$2322 \$2322 | SS-025818 SS-025828 | SS-025818-PV1 SS-025828-PV1 | SUNDANCE AV SUNDANCE CT | RUSSET LEAF LN BEGIN | CARMEL MTN RD SUNDANCE AV | 5 | Tuesday Tuesday | RANCHO PENASQUITOS RANCHO PENASQUITOS | Residential Residential | 125 640 | 37 30 | 4625 19200 | 41.63 172.80 | | 14.45 | | 2 | 2 | | | 3 | 1 | | | | 2500 2500 | TYPE I/II. TYPE I/II. |
| \$2322 \$2322 | SS-026166 SS-026167 | SS-026166-PV1 SS-026167-PV1 | TARANTELLA LN TARANTELLA LN | AIDA ST PREGO CT | END AIDA ST | 1 | Monday Monday | CARMEL VALLEY CARMEL VALLEY | Residential Residential | 322 359 | 33 | 10626 11847 | 95.63 106.62 | | 8.45 | 98 | 2 | 2 | | | 1 | 1 | | | | 2500 2500 | TYPE I ONLY. TYPE I ONLY. |
| S2322 | SS-026168 | SS-026168-PV1 | TARANTELLA LN | INTERMEZZO WY | PREGO CT | 1 | Monday | CARMEL VALLEY | Residential | 697 | 33 | 23001 | 207.01 | 4.91 | 5.43 | 50 | 1 | 2 | | | 1 | 3 | | | | 2500 | TYPE I ONLY. |
| S2322 S2322 | SS-026169 SS-026466 | SS-026169-PV1 SS-026466-PV1 | TARANTELLA LN THUNDERHEAD ST | BEGIN CAYOTE AV | INTERMEZZO WY SPARREN AV | 1 | Monday Tuesday | CARMEL VALLEY RANCHO PENASQUITOS | Residential Residential | 534 418 | 32 37 | 17088 15466 | 153.79 139.19 | | 0.84 3.10 | | 2 | 2 | 1 | | 4 2 | 1 | | | | 2500 2500 | TYPE I ONLY. TYPE I/II. |
| \$2322 \$2322 | SS-026467 SS-026468 | SS-026467-PV1 SS-026468-PV1 | THUNDERHEAD ST THUNDERHEAD ST | SPARREN AV CAVALRY CT | RIFE WY CAYOTE AV | 5 | Tuesday Tuesday | RANCHO PENASQUITOS RANCHO PENASQUITOS | Residential Residential | 980 231 | 37 37 | 36260 8547 | 326.34 76.92 | 13.36 | 8.76 0.79 | | | 2 | | 1 | 3 | 7 | | | | 2500 2500 | TYPE I/II. TYPE I/II. |
| \$2322 \$2322 | SS-026469 SS-026470 | SS-026469-PV1 SS-026470-PV1 | THUNDERHEAD ST THUNDERHEAD ST | RIFE WY SUNDANCE AV | BAVARIAN DR CAVALRY CT | 5 | Tuesday Tuesday | RANCHO PENASQUITOS RANCHO PENASQUITOS | Residential Residential | 690 266 | 37 37 | 25530 9842 | 229.77 88.58 | 6.62 | 2.31 1.78 | | | | | | 1 | 3 | | | | 2500 2500 | TYPE I/II. TYPE I/II. |
| \$2322 \$2322 | SS-026471 SS-026527 | SS-026471-PV1 SS-026527-PV1 | THUNDERHEAD ST TIMSFORD RD | BAVARIAN DR WATERTON RD | SUNDANCE AV HASBROOK RD | 5 | Tuesday Tuesday | RANCHO PENASQUITOS MIRAMAR RANCH NORTH | Residential Residential | 195 | 37 | 7215 | 64.94 151.20 | | 11.11 | | | | 1 | | | 2 | | | | 2500 2500 | TYPE I/II. TYPE I/II. |
| S2322 | SS-026534 | SS-026534-PV1 | TIPPERARY WY | NORTH BROOKVILLE DR | RAMSDELL CT | 5 | Tuesday | MIRAMAR RANCH NORTH | Residential | 471 867 | 34 | 16014 | 144.13 | | 94 71 | | | 2 | 1 | | 1 | 1 | | | | 2500 | TYPE I ONLY. |
| \$2322 \$2322 | SS-026565 SS-026642 | SS-026565-PV1 SS-026642-PV1 | TOGAN AV TORCA CT | SUNDANCE AV LA MORADA DR | END | 5 | Tuesday Friday | RANCHO PENASQUITOS TIERRASANTA | Residential Residential | 230 | 35 | 28611 8050 | 257.50 | | 94.71 | | | 2 | | | 1 | 1 | | | | 2500 | TYPE I/II. TYPE I ONLY. |
| S2322 S2322 | SS-027005 SS-027468 | SS-027005-PV1 SS-027468-PV1 | TWIN TRAILS CT VELA DR | TWIN TRAILS DR CETUS RD | END MENKAR RD | 5 | Tuesday Tuesday | RANCHO PENASQUITOS MIRA MESA | Residential Residential | 469 1313 | 31 35 | 14539 45955 | 130.85 413.60 | 5.04 | 33.54 0.99 | | | | | 1 | 1 | 1 4 | | | | 2500 2500 | TYPE I/II. TYPE I/II. |
| \$2322 \$2322 | SS-027489 SS-027499 | SS-027489-PV1 SS-027499-PV1 | VERACRUZ CT VEREDA LUNA LLENA | BEGIN CALLE MAR DE ARMONIA | CARIOCA CT END | 7 | Friday Monday | TIERRASANTA TORREY HILLS | Residential Residential | 1165 169 | 35 42 | 40775 7098 | 366.98 63.88 | | | | 1 | 1 | 1 | | 2 | 4 | | | | 2500 2500 | TYPE I/II. TYPE I ONLY. |
| \$2322 \$2322 | SS-027500 SS-027501 | SS-027500-PV1 SS-027501-PV1 | VEREDA LUNA LLENA VEREDA MAR DE PONDER | SENDA LUNA LLENA SENDA MAR DE PONDERO | CALLE MAR DE ARMONIA CALLE MAR DE ARMONIA | 1 | Monday Monday | TORREY HILLS TORREY HILLS | Residential Residential | 306 683 | 34 33 | 10404 22539 | 93.64 202.85 | | 0.79 | | 2 | 2 | 1 | | 3 | 1 | | | | 2500 2500 | TYPE I ONLY. TYPE I ONLY. |
| \$2322 \$2322 | SS-027502 SS-027503 | SS-027502-PV1 SS-027503-PV1 | VEREDA MAR DE PONDER VEREDA MAR DEL CORAZ | BEGIN CTE MAR DEL CORAZON | SENDA MAR DE PONDERO CALLE MAR DE ARMONIA | 1 | Monday Monday | TORREY HILLS TORREY HILLS | Residential Major | 224 441 | 39 | 8736 14553 | 78.62 130.98 | | 0.53 | | 1 | 1 | 1 | | | 2 | | | | 2500 17000 | TYPE I ONLY. TYPE I ONLY. |
| 52322 S2322 | SS-027504 | SS-027504-PV1 | VEREDA MAR DEL CORAZ | CARMEL MTN RD | CTE MAR DEL CORAZON | 1 | Monday | TORREY HILLS | Major | 143 | 40 | 5720 | 51.48 | | 2.11 | | 2 | 2 | - | | | - | | | | | TYPE I ONLY. |

| Work Order | Segment ID | Pavement ID | Street Name | Cross Street 1 | Cross Street 2 | Council District | Trash Day | Community Planning Area | Functional Classification | Survey Length (LF) | Survey Width (LF) | Survey Area (SF) | Crack Seal (LBS) | Base Repair (TONS) | Mill / Pave (TONS) | Hump Removal (LF) | Inlet Marking (EA) | Inlet Protection (EA) | Adjust Survey Monument (EA) | Reconstruct Survey Monument (EA) | Water Valve (EA) | Sewer Manhole (EA) | Traffic Loops (EA) | Traffic Loops Location | DLC (LF) | ADT | Comments |
|------------|------------|---------------|---------------------|-------------------|----------------------|---------------------|-----------|----------------------------|------------------------------|--------------------------|-------------------------|------------------------|------------------------|--------------------------|-----------------------|-------------------------|--------------------------|-----------------------------|-----------------------------------|--|------------------------|--------------------------|--------------------------|------------------------------|-------------|-------|---|
| S2322 | SS-027797 | SS-027797-PV1 | VIA MAR DE BALLENAS | CALLE ISABELINO | CALLE MAR DE BALLENA | 1 | Monday | TORREY HILLS | Residential | 225 | 39 | 8775 | 78.98 | | | 20 | 2 | 2 | | | 1 | 2 | | | | 2500 | TYPE I ONLY. |
| S2322 | SS-027798 | SS-027798-PV1 | VIA MAR DE BALLENAS | CARMEL MTN RD | CALLE ISABELINO | 1 | Monday | TORREY HILLS | Residential | 221 | 35 | 7735 | 69.62 | | 2.38 | 26 | 2 | 2 | 1 | | 1 | 1 | | | | 2500 | TYPE I ONLY. |
| S2322 | SS-028115 | SS-028115-PV1 | VOLANS ST | OCTANS ST | OCTANS ST | 6 | Tuesday | MIRA MESA | Residential | 691 | 34 | 23494 | 211.45 | 11.97 | 14.72 | | | | | | 3 | 3 | | | | 2500 | TYPE I/II. |
| S2322 | SS-028320 | SS-028320-PV1 | WATERTON RD | TIMSFORD RD | HASBROOK RD | 5 | Tuesday | MIRAMAR RANCH NORTH | Residential | 750 | 34 | 25500 | 229.50 | | 1.58 | | | | | 1 | 3 | 4 | | | | 2500 | TYPE I/II. |
| S2322 | SS-028321 | SS-028321-PV1 | WATERTON RD | COHANSEY RD | TIMSFORD RD | 5 | Tuesday | MIRAMAR RANCH NORTH | Residential | 330 | 33 | 10890 | 98.01 | | 17.49 | | 1 | 1 | 1 | | 2 | 1 | | | | 2500 | TYPE I/II. |
| S2322 | SS-028322 | SS-028322-PV1 | WATERTON RD | SPRING CANYON RD | COHANSEY RD | 5 | Tuesday | MIRAMAR RANCH NORTH | Residential | 166 | 33 | 5478 | 49.30 | | 18.48 | | 2 | 2 | | | | 2 | | | | 2500 | TYPE I/II. |
| S2322 | SS-028452 | SS-028452-PV1 | WEST CANYON AV | GRANITE RIDGE DR | AERO DR | 7 | | KEARNY MESA | Collector | 1394 | 70 | 97580 | 878.22 | | 15.18 | 8 | 2 | 2 | 1 | | 2 | 3 | 14 | 14 @ AERO DR | 1 | 10000 | TYPE I/II. |
| S2322 | SS-028453 | SS-028453-PV1 | WEST CANYON AV | WEST CANYON TR | GRANITE RIDGE DR | 7 | | KEARNY MESA | Collector | 965 | 51 | 49215 | 442.94 | | 37.08 | 11 | | | | | 7 | 1 | | | 1 | 15000 | TYPE I/II. |
| S2322 | SS-028454 | SS-028454-PV1 | WEST CANYON AV | STONECREST BL | WEST CANYON TR | 7 | | KEARNY MESA | Collector | 351 | 51 | 17901 | 161.11 | | 1.78 | | 2 | 2 | 1 | | 1 | 2 | | | 1 | 15000 | TYPE I/II. |
| S2322 | SS-028455 | SS-028455-PV1 | WEST CANYON AV | BRIAR CT | STONECREST BL | 7 | | KEARNY MESA | Major | 305 | 42 | 12810 | 115.29 | | | | | | | | 1 | 2 | | | 1 | 17000 | TYPE I/II. |
| S2322 | SS-028456 | SS-028456-PV1 | WEST CANYON AV | BEGIN | BRIAR CT | 7 | | KEARNY MESA | Major | 1006 | 50 | 50300 | 452.70 | | 14.70 | | 2 | 2 | | 2 | 18 | 2 | | | 1 | 17000 | TYPE I/II. |
| S2322 | SS-028457 | SS-028457-PV1 | WEST CANYON TR | WEST CANYON AV | END | 7 | | KEARNY MESA | Residential | 496 | 39 | 19344 | 174.10 | | 16.43 | | | | | | 6 | | | | | 2500 | TYPE I/II. |
| S2322 | SS-028884 | SS-028884-PV1 | WINCHECK RD | PICKFORD RD | NORTH BROOKVILLE DR | 5 | Tuesday | MIRAMAR RANCH NORTH | Residential | 390 | 33 | 12870 | 115.83 | | | | 2 | 2 | | | | | | | | 2500 | TYPE I ONLY. |
| S2322 | SS-030563 | SS-030563-PV1 | HILLERY DR | BLACK MTN RD | WESTVIEW PY | 6 | | MIRA MESA | Major | 1222 | 70 | 85540 | 769.86 | 25.01 | 105.20 | | 4 | 4 | | | | 4 | 13 | 13 @ Black Mountain Rd | 1 | 17000 | TYPE II/III WITH TYPE I OVER BIKE LANE. |
| S2322 | SS-030650 | SS-030650-PV1 | FAIRPORT WY | PACIFIC SHORES WY | EAST OCEAN AIR DR | 1 | | CARMEL VALLEY | Residential | 166 | 33 | 5478 | 49.30 | 3.02 | 0.66 | | 1 | 1 | | | 3 | 1 | | | | 2500 | TYPE I ONLY. |
| S2322 | SS-030652 | SS-030652-PV1 | FAIRPORT WY | SHOREPOINTE WY | PACIFIC SHORES WY | 1 | | CARMEL VALLEY | Residential | 261 | 33 | 8613 | 77.52 | | 1.81 | | 1 | 1 | 3 | | 2 | 1 | | | | 2500 | TYPE I ONLY. |
| S2322 | SS-030653 | SS-030653-PV1 | FAIRWIND CT | FAIRWIND WY | END | 1 | Monday | CARMEL VALLEY | Residential | 241 | 40 | 9640 | 86.76 | 10.14 | 1.77 | | 1 | 1 | 1 | | | | | | | 2500 | TYPE I ONLY. |
| S2322 | SS-030654 | SS-030654-PV1 | OCEAN RIDGE WY | FAIRWIND WY | FAIRPORT WY | 1 | Monday | CARMEL VALLEY | Residential | 161 | 33 | 5313 | 47.82 | | | | | | 1 | | | 1 | | | | 2500 | TYPE I ONLY. |
| S2322 | SS-030655 | SS-030655-PV1 | FAIRWIND WY | FAIRWIND CT | OCEAN RIDGE WY | 1 | Monday | CARMEL VALLEY | Residential | 276 | 25 | 6900 | 62.10 | | | | 1 | 1 | | | | | | | | 2500 | TYPE I ONLY. |
| S2322 | SS-030656 | SS-030656-PV1 | OCEAN RIDGE WY | BEGIN | FAIRWIND WY | 1 | Monday | CARMEL VALLEY | Residential | 323 | 37 | 11951 | 107.56 | | 0.21 | | | | 1 | | 1 | | | | | 2500 | TYPE I ONLY. |
| S2322 | SS-030657 | SS-030657-PV1 | PACIFIC SHORES WY | LONGSHORE CT | FAIRPORT WY | 1 | Monday | CARMEL VALLEY | Residential | 581 | 33 | 19173 | 172.56 | | 2.18 | | 2 | 2 | 2 | | | | | | | 2500 | TYPE I ONLY. |
| S2322 | SS-030658 | SS-030658-PV1 | LONGSHORE WY | PACIFIC SHORES WY | LONGSHORE CT | 1 | Monday | CARMEL VALLEY | Residential | 168 | 33 | 5544 | 49.90 | 3.53 | 0.26 | | | | 1 | | | 1 | | | | 2500 | TYPE I ONLY. |
| S2322 | SS-030659 | SS-030659-PV1 | LONGSHORE WY | SHOREPOINTE WY | LONGSHORE CT | 1 | Monday | CARMEL VALLEY | Residential | 256 | 34 | 8704 | 78.34 | | 2.82 | | | | | | 3 | 1 | | | | 2500 | TYPE I ONLY. |
| S2322 | SS-030660 | SS-030660-PV1 | SHOREPOINTE WY | LONGSHORE WY | FAIRPORT WY | 1 | Monday | CARMEL VALLEY | Residential | 560 | 37 | 20720 | 186.48 | | 1.82 | | 2 | 2 | 3 | | | 1 | | | | 2500 | TYPE I ONLY. |
| S2322 | SS-030661 | SS-030661-PV1 | LONGSHORE WY | FAIRWIND CT | SHOREPOINTE WY | 1 | Monday | CARMEL VALLEY | Residential | 612 | 33 | 20196 | 181.76 | | 5.99 | 24 | | | | | | | | | | 2500 | TYPE I ONLY. |
| S2322 | SS-030662 | SS-030662-PV1 | FAIRWIND CT | LONGSHORE WY | FAIRWIND WY | 1 | Monday | CARMEL VALLEY | Residential | 436 | 33 | 14388 | 129.49 | 4.41 | 0.21 | | 4 | 4 | 2 | | 3 | 1 | | | | 2500 | TYPE I ONLY. |
| S2322 | SS-030663 | SS-030663-PV1 | LONGSHORE CT | BEGIN | LONGSHORE WY | 1 | Monday | CARMEL VALLEY | Residential | 279 | 38 | 10602 | 95.42 | | 1.20 | | 1 | 1 | | | | 1 | | | | 2500 | TYPE I ONLY. |
| S2322 | SS-030664 | SS-030664-PV1 | SHOREPOINTE WY | LONGSHORE WY | LONGSHORE WY | 1 | Monday | TORREY HILLS | Residential | 1070 | 33 | 35310 | 317.79 | | 1.58 | 14 | 2 | 2 | 1 | | 1 | 4 | | | | 2500 | TYPE I ONLY. |
| S2322 | SS-030665 | SS-030665-PV1 | LONGSHORE WY | SHOREPOINTE WY | FAIRWIND CT | 1 | Monday | TORREY HILLS | Residential | 515 | 33 | 16995 | 152.96 | 1.32 | 7.51 | | 2 | 2 | 2 | | | 2 | | | | 2500 | TYPE I ONLY. |
| S2322 | SS-030666 | SS-030666-PV1 | SHOREPOINTE WY | SHOREPOINTE CT | LONGSHORE WY | 1 | Monday | TORREY HILLS | Residential | 380 | 34 | 12920 | 116.28 | | | 61 | | | 3 | | 5 | 3 | | | | 2500 | TYPE I ONLY. |
| S2322 | SS-030667 | SS-030667-PV1 | SHOREPOINTE CT | SHOREPOINTE WY | END | 1 | Monday | TORREY HILLS | Residential | 108 | 47 | 5076 | 45.68 | | 0.21 | | | | | | | | | | | 2500 | TYPE I ONLY. |
| S2322 | SS-030668 | SS-030668-PV1 | SHOREPOINTE WY | BEGIN | SHOREPOINTE CT | 1 | Monday | TORREY HILLS | Residential | 645 | 40 | 25800 | 232.20 | | 4.26 | 33 | 2 | 2 | 2 | | 3 | 4 | | | | 2500 | TYPE I ONLY. |
| S2322 | SS-031060 | SS-031060-PV1 | BOTHE AV | BLOCH ST | CURIE PL | 1 | Monday | UNIVERSITY | Local | 1524 | 33 | 50292 | 452.63 | | 39.63 | | 2 | 2 | | | | 7 | | | | 2500 | TYPE I/II. |
| S2322 | SS-031349 | SS-031349-PV1 | FAIRPORT WY | OCEAN RIDGE WY | SHOREPOINTE WY | 1 | Monday | CARMEL VALLEY | Residential | 324 | 33 | 10692 | 96.23 | | 2.48 | | | | | | | 1 | | | | 2500 | TYPE I ONLY. |
| S2322 | SS-031404 | SS-031404-PV1 | SUNDANCE AV | BEGIN | SIENNA CT | 5 | Tuesday | TORREY HIGHLANDS | Residential | 483 | 41 | 19803 | 178.23 | | | | 1 | 1 | | | 1 | 1 | | | | 2500 | TYPE I/II. |
| S2322 | SS-031405 | SS-031405-PV1 | SIENNA CT | SUNDANCE AV | END | 5 | Tuesday | TORREY HIGHLANDS | Residential | 434 | 44 | 19096 | 171.86 | | 9.97 | | 2 | 2 | | | 1 | 2 | | | | 2500 | TYPE I/II. |

APPENDIX K

PROJECT STREET LIST

| Work Order | Asset ID | Street Name | Cross Street 1 | Cross Street 2 | CD | Trash Day | Community Planning Area | Functional Classification |
|------------------|--------------------------------|-------------------------|----------------------|---|----|--------------------|--|----------------------------|
| \$2322 | SS-001686-PV1 | ACRUX DR | AQUARIUS DR | SPICA DR | 6 | Tuesday | MIRA MESA | Residential |
| S2322 S2322 | SS-001895-PV1 | AIDA ST | TARANTELLA LN | CARMEL KNOLLS DR SOUTH BROOKVILLE DR | 1 | Monday | CARMEL VALLEY | Residential Residential |
| 52322 52322 | SS-002045-PV1 SS-003007-PV1 | ALBURY CT | BEGIN BEGIN | NORTH BROOKVILLE DR | 5 | Tuesday | MIRAMAR RANCH NORTH MIRAMAR RANCH NORTH | |
| 52322 52322 | SS-003007-PV1 SS-003287-PV1 | ATWOOD CT AZZURO CT | BELVISTA CT | END | 1 | Tuesday Monday | CARMEL VALLEY | Residential Residential |
| 52322 S2322 | SS-003288-PV1 | AZZURO CT | CARMEL KNOLLS DR | BELVISTA CT | 1 | Monday | CARMEL VALLEY | Residential |
| S2322 | SS-003288-PV1 | BALLYSTOCK CT | RAMSDELL CT | END | 5 | Tuesday | MIRAMAR RANCH NORTH | Residential |
| \$2322 \$2322 | SS-003581-PV1 | BARKLA ST | BLOCH ST | SODERBLOM AV | 1 | Monday | UNIVERSITY | Local |
| S2322 | SS-003918-PV1 | BELLATRIX CT | MENKAR RD | END | 6 | Tuesday | MIRA MESA | Residential |
| \$2322 | SS-003965-PV1 | BELVISTA CT | AZZURO CT | END | 1 | Monday | CARMEL VALLEY | Residential |
| \$2322 | SS-004425-PV1 | BLOCH ST | BARKLA ST | SODERBLOM AV | 1 | Monday | UNIVERSITY | Local |
| \$2322 | SS-004426-PV1 | BLOCH ST | CURIE PL | SAN CLEMENTE TR | 1 | Monday | UNIVERSITY | Local |
| \$2322 | SS-004427-PV1 | BLOCH ST | SAN CLEMENTE TR | BARKLA ST | 1 | Monday | UNIVERSITY | Local |
| \$2322 | SS-004428-PV1 | BLOCH ST | BEGIN | CURIE PL | 1 | Monday | UNIVERSITY | Local |
| \$2322 | SS-004565-PV1 | BOOMER CT | RIFE WY | END | 5 | Tuesday | RANCHO PENASQUITOS | Residential |
| \$2322 | SS-004839-PV1 | BRIAR CT | WEST CANYON AV | END | 7 | , | KEARNY MESA | Residential |
| S2322 | SS-005545-PV1 | CALLE ISABELINO | BEGIN | CTE ISABELINO | 1 | Monday | TORREY HILLS | Residential |
| \$2322 | SS-005546-PV1 | CALLE ISABELINO | CTE ISABELINO | VIA MAR DE BALLENAS | 1 | Monday | TORREY HILLS | Residential |
| S2322 | SS-005547-PV1 | CALLE ISABELINO | VIA MAR DE BALLENAS | CALLE MAR DE BALLENA | 1 | Monday | TORREY HILLS | Residential |
| S2322 | SS-005556-PV1 | CALLE MAR DE ARMONIA | VEREDA MAR DEL CORAZ | END | 1 | Monday | TORREY HILLS | Residential |
| S2322 | SS-005557-PV1 | CALLE MAR DE ARMONIA | CTE BELLEZA | VEREDA MAR DEL CORAZ | 1 | Monday | TORREY HILLS | Residential |
| S2322 | SS-005558-PV1 | CALLE MAR DE ARMONIA | EAST OCEAN AIR DR | CTE BELLEZA | 1 | Monday | TORREY HILLS | Residential |
| S2322 | SS-005559-PV1 | CALLE MAR DE ARMONIA | VEREDA MAR DE PONDER | EAST OCEAN AIR DR | 1 | Monday | TORREY HILLS | Residential |
| S2322 | SS-005560-PV1 | CALLE MAR DE ARMONIA | VEREDA LUNA LLENA | VEREDA MAR DE PONDER | 1 | Monday | TORREY HILLS | Residential |
| S2322 | SS-005561-PV1 | CALLE MAR DE BALLENA | BEGIN | VIA MAR DE BALLENAS | 1 | Monday | TORREY HILLS | Residential |
| S2322 | SS-005562-PV1 | CALLE MAR DE BALLENA | CALLE ISABELINO | SENDA LUNA LLENA | 1 | Monday | TORREY HILLS | Residential |
| S2322 | SS-005563-PV1 | CALLE MAR DE BALLENA | VIA MAR DE BALLENAS | CALLE ISABELINO | 1 | Monday | TORREY HILLS | Residential |
| S2322 | SS-006298-PV1 | CARIOCA CT | ANTIGUA BL | VERACRUZ CT | 7 | Friday | TIERRASANTA | Residential |
| S2322 | SS-006299-PV1 | CARIOCA CT | VERACRUZ CT | END | 7 | Friday | TIERRASANTA | Residential |
| S2322 | SS-006401-PV1 | CARMEL KNOLLS DR | AIDA ST | CARMEL CANYON RD | 1 | | CARMEL VALLEY | Major |
| S2322 | SS-006402-PV1 | CARMEL KNOLLS DR | AZZURO CT | AIDA ST | 1 | Monday | CARMEL VALLEY | Major |
| S2322 | SS-006403-PV1 | CARMEL KNOLLS DR | CARMEL CENTER RD | CREST KNOLLS CT | 1 | Monday | CARMEL VALLEY | Major |
| S2322 | SS-006404-PV1 | CARMEL KNOLLS DR | CREST KNOLLS CT | AZZURO CT | 1 | Monday | CARMEL VALLEY | Major |
| S2322 | SS-006517-PV1 | CAROLEE AV | DERON AV | ROWLETT AV | 5 | Tuesday | RANCHO PENASQUITOS | Residential |
| S2322 | SS-006537-PV1 | CARROLL CANYON RD | NANCY RIDGE DR | PACIFIC HEIGHTS BL | 6 | | MIRA MESA | Major |
| S2322 | SS-006538-PV1 | CARROLL CANYON RD | YOUNGSTOWN WY | NANCY RIDGE DR | 6 | | MIRA MESA | Major |
| S2322 | SS-006539-PV1 | CARROLL CANYON RD | SCRANTON RD | YOUNGSTOWN WY | 6 | | MIRA MESA | Major |
| S2322 | SS-006557-PV1 | CARROLL RD | CARROLL CANYON RD | BROWN DEER RD | 6 | | MIRA MESA | Collector |
| S2322 | SS-006639-PV1 | CASSOWARY CT | BEGIN | RAMSDELL CT | 5 | Tuesday | MIRAMAR RANCH NORTH | Residential |
| \$2322 | SS-006735-PV1 | CAVALRY CT | THUNDERHEAD ST | END | 5 | Tuesday | RANCHO PENASQUITOS | Residential |
| S2322 | SS-006855-PV1 | CETUS RD | SPICA DR | VELA DR | 6 | Tuesday | MIRA MESA | Residential |
| S2322 | SS-006856-PV1 | CETUS RD | VELA DR | WESTONHILL DR | 6 | Tuesday | MIRA MESA | Residential |
| S2322 | SS-007490-PV1 | COHANSEY RD | WATERTON RD | HASBROOK RD | 5 | Tuesday | MIRAMAR RANCH NORTH | Residential |
| S2322 | SS-008040-PV1 | CTE BELLEZA | CALLE MAR DE ARMONIA | END | 1 | Monday | TORREY HILLS | Residential |
| S2322 S2322 | SS-008041-PV1 | CTE BELLEZA | BEGIN | CALLE MAR DE ARMONIA | 1 | Monday | TORREY HILLS | Residential |
| | SS-008236-PV1 | CREST KNOLLS CT | BEGIN | CARMEL KNOLLS DR | 1 | Monday | CARMEL VALLEY | Residential |
| S2322 S2322 | SS-008358-PV1 | CTE ISABELINO | BEGIN | CALLE ISABELINO | 1 | Monday | TORREY HILLS | Residential |
| | SS-008369-PV1 | CTE MAR DEL CORAZON | VEREDA MAR DEL CORAZ | END | 1 | Monday | TORREY HILLS | Residential |
| \$2322 \$2322 | SS-008451-PV1 SS-008809-PV1 | CURIE PL DAX CT | BLOCH ST RIFE WY | BRAGG ST END | 5 | Monday | UNIVERSITY RANCHO PENASQUITOS | Local Residential |
| S2322 | SS-008934-PV1 | DAX CT DEL DIABLO LN | DEL DIABLO ST | DEL DIABLO WY | 5 | Tuesday | RANCHO PENASQUITOS | Residential |
| \$2322 \$2322 | SS-008935-PV1 | DEL DIABLO LIV | SATANAS ST | DEL DIABLO WY | 5 | Tuesday Tuesday | RANCHO PENASQUITOS | Residential |
| \$2322 | SS-008936-PV1 | DEL DIABLO ST | PENASQUITOS DR | DEL DIABLO UN | 5 | Tuesday | RANCHO PENASQUITOS | Residential |
| S2322 | SS-008937-PV1 | DEL DIABLO ST | DEL DIABLO LN | SATANAS ST | 5 | Tuesday | RANCHO PENASQUITOS | Residential |
| \$2322 | SS-009116-PV1 | DERON AV | ROWLETT AV | TOGAN AV | 5 | Tuesday | RANCHO PENASQUITOS | Residential |
| \$2322 | SS-009117-PV1 | DERON AV | SUNDANCE AV | CAROLEE AV | 5 | Tuesday | RANCHO PENASQUITOS | Residential |
| \$2322 | SS-009118-PV1 | DERON AV | CAROLEE AV | PAGEANT AV | 5 | Tuesday | RANCHO PENASQUITOS | Residential |
| \$2322 | SS-009119-PV1 | DERON AV | PAGEANT AV | ROWLETT AV | 5 | Tuesday | RANCHO PENASQUITOS | Residential |
| \$2322 | SS-009132-PV1 | DESPEJO PL | LA MORADA DR | END | 7 | Friday | TIERRASANTA | Residential |
| \$2322 | SS-009193-PV1 | DIANE AV | DIANE PL | END | 6 | Wednesday | CLAIREMONT MESA | Residential |
| \$2322 | SS-009194-PV1 | DIANE AV | DIANE CT | DIANE PL | 6 | Wednesday | CLAIREMONT MESA | Residential |
| \$2322 | SS-009195-PV1 | DIANE AV | CRISP WY | DIANE CT | 6 | Wednesday | CLAIREMONT MESA | Residential |
| \$2322 | SS-009196-PV1 | DIANE AV | COBB DR | CRISP WY | 6 | Wednesday | CLAIREMONT MESA | Residential |
| \$2322 | SS-009197-PV1 | DIANE AV | CORK PL | COBB DR | 6 | Wednesday | CLAIREMONT MESA | Residential |
| S2322 | SS-009198-PV1 | DIANE AV | LEHRER DR | CORK PL | 6 | Wednesday | CLAIREMONT MESA | Residential |
| S2322 | SS-009199-PV1 | DIANE AV | ABERDEEN ST | LEHRER DR | 6 | Wednesday | CLAIREMONT MESA | Residential |
| S2322 | SS-009200-PV1 | DIANE AV | APPLETON ST | ABERDEEN ST | 6 | Wednesday | CLAIREMONT MESA | Residential |
| S2322 | SS-009205-PV1 | DIANE AV | CONRAD AV | APPLETON ST | 6 | Wednesday | CLAIREMONT MESA | Residential |
| S2322 | SS-009209-PV1 | DIANE CT | DIANE AV | END | 6 | Wednesday | CLAIREMONT MESA | Residential |
| S2322 | SS-009210-PV1 | DIANE PL | DIANE AV | END | 6 | Wednesday | CLAIREMONT MESA | Residential |
| S2322 | SS-009514-PV1 | DUFRESNE PL | IRELAND LN | DUFRESNE WY | 5 | Tuesday | RANCHO PENASQUITOS | Residential |
| S2322 | SS-009515-PV1 | DUFRESNE WY | DUFRESNE PL | IRELAND LN | 5 | Tuesday | RANCHO PENASQUITOS | Residential |
| S2322 | SS-009938-PV1 | EGLANTINE CT | BEGIN | RAMSDELL CT | 5 | Tuesday | MIRAMAR RANCH NORTH | Residential |
| S2322 | SS-009956-PV1 | EL CABO CT | HERMANOS RD | END | 7 | Friday | TIERRASANTA | Residential |
| S2322 | SS-010080-PV1 | EL COMAL DR | AMARO DR | LA MORADA DR | 7 | Friday | TIERRASANTA | Residential |
| S2322 | SS-010081-PV1 | EL COMAL DR | LA MORADA DR | SANTO RD | 7 | Friday | TIERRASANTA | Residential |
| S2322 | SS-010086-PV1 | EL HONCHO PL | AMARO DR | END | 7 | Friday | TIERRASANTA | Residential |
| \$2322 | SS-010411-PV1 | ERIDANUS CT | BEGIN | MENKAR RD | 6 | Tuesday | MIRA MESA | Residential |
| \$2322 | SS-012537-PV1 | GRANITE RIDGE DR | WEST CANYON AV | DALEY CENTER DR | 7 | | KEARNY MESA | Major |
| S2322 | SS-012792-PV1 | GUADALIMAR WY | PENASQUITOS CT | END | 5 | Tuesday | RANCHO PENASQUITOS | Residential |
| \$2322 | SS-012800-PV1 | GUINCHO CT | BEGIN | ANTIGUA BL | 7 | Friday | TIERRASANTA | Residential |
| S2322 | SS-012848-PV1 | GUNNER AV | RIFE WY | END | 5 | Tuesday | RANCHO PENASQUITOS | Residential |
| S2322 | SS-012932-PV1 | HALL MEADOW RD | PICKFORD RD | NORTH BROOKVILLE DR | 5 | Tuesday | MIRAMAR RANCH NORTH | Residential |
| \$2322 | SS-013158-PV1 | HASBROOK RD | TIMSFORD RD | WATERTON RD | 5 | Tuesday | MIRAMAR RANCH NORTH | Residential |
| \$2322 | SS-013159-PV1 | HASBROOK RD | COHANSEY RD | TIMSFORD RD | 5 | Tuesday | MIRAMAR RANCH NORTH | Residential |
| \$2322 | SS-013160-PV1 | HASBROOK RD | SPRING CANYON RD | COHANSEY RD | 5 | Tuesday | MIRAMAR RANCH NORTH | Residential |
| S2322 | SS-013563-PV1 | HILLERY DR | RICKERT RD | BLACK MTN RD | 6 | Tuesday | MIRA MESA | Prime |
| S2322 | SS-013566-PV1 | HILLERY DR | MARBURY AV | RICKERT RD | 6 | Tuesday | MIRA MESA | Prime |
| S2322 | SS-013567-PV1 | HILLERY DR | GREENFORD DR | MARBURY AV | 6 | Tuesday | MIRA MESA | Prime |
| S2322 | SS-013568-PV1 | HILLERY DR | WESTONHILL DR | GREENFORD DR | 6 | Tuesday | MIRA MESA | Residential |
| S2322 | SS-014184-PV1 | INTERMEZZO WY | SERENATA PL | CARMEL CENTER RD | 1 | Monday | CARMEL VALLEY | Residential |
| S2322 | SS-014185-PV1 | INTERMEZZO WY | TARANTELLA LN | SERENATA PL | 1 | Monday | CARMEL VALLEY | Residential |

| Work Order | Asset ID | Street Name | Cross Street 1 | Cross Street 2 | CD | Trash Day | Community Planning Area | Functional Classification |
|--|---|--|---|---|---|--|---|---|
| S2322 | SS-014212-PV1 SS-014213-PV1 | IRELAND LN | DUFRESNE WY | SEDORUS ST DUFRESNE WY | 5 | Tuesday | RANCHO PENASQUITOS RANCHO PENASQUITOS | Residential |
| S2322 S2322 | | IRELAND LN IRELAND LN | DUFRESNE PL SUNDANCE AV | | 5 5 | Tuesday | RANCHO PENASQUITOS | Residential Residential |
| S2322 | SS-014214-PV1 | LA MORADA CT | | DUFRESNE PL | 5 | Tuesday | TIERRASANTA | |
| S2322 S2322 | SS-015666-PV1 SS-015667-PV1 | LA MORADA DR | BEGIN BEGIN | LA MORADA DR LA MORADA CT | 7 | Friday Friday | TIERRASANTA | Residential Residential |
| S2322 | SS-015668-PV1 | LA MORADA DR | LA MORADA CT | AMARO DR | 7 | Friday | TIERRASANTA | Residential |
| S2322 | SS-015669-PV1 | LA MORADA DR | AMARO DR | DESPEJO PL | 7 | Friday | TIERRASANTA | Residential |
| S2322 | SS-015670-PV1 | LA MORADA DR | DESPEJO PL | SALACOT CT | 7 | Friday | TIERRASANTA | Residential |
| S2322 | SS-015671-PV1 | LA MORADA DR | SALACOT CT | TORCA CT | 7 | Friday | TIERRASANTA | Residential |
| \$2322 | SS-015672-PV1 | LA MORADA DR | TORCA CT | EL COMAL DR | 7 | Friday | TIERRASANTA | Residential |
| S2322 | SS-016239-PV1 | LEBON DR | UNIVERSITY CENTER LN | LA JOLLA VILLAGE DR | 1 | Thuay | UNIVERSITY | Collector |
| S2322 | SS-016240-PV1 | LEBON DR | NOBEL DR | UNIVERSITY CENTER LN | 1 | | UNIVERSITY | Collector |
| \$2322 | SS-016241-PV1 | LEBON DR | CHARMANT DR | NOBEL DR | 1 | | UNIVERSITY | Collector |
| \$2322 | SS-016271-PV1 | LEHRER DR | DIANE AV | DAWNE ST | 6 | Wednesday | CLAIREMONT MESA | Residential |
| \$2322 | SS-016276-PV1 | LEHRER DR | DAWNE ST | END | 6 | Wednesday | CLAIREMONT MESA | Residential |
| \$2322 | SS-016530-PV1 | LINDLY CT | BEGIN | SOUTH BROOKVILLE DR | 5 | Tuesday | MIRAMAR RANCH NORTH | Residential |
| \$2322 | SS-017456-PV1 | MARBURY AV | CHART HOUSE ST | MIRA MESA BL | 6 | Tuesday | MIRA MESA | Residential |
| \$2322 | SS-017457-PV1 | MARBURY AV | TICKET ST | CHART HOUSE ST | 6 | Tuesday | MIRA MESA | Residential |
| S2322 | SS-017458-PV1 | MARBURY AV | MESA WOODS AV | TICKET ST | 6 | Tuesday | MIRA MESA | Residential |
| S2322 | SS-017459-PV1 | MARBURY AV | HILLERY DR | MESA WOODS AV | 6 | Tuesday | MIRA MESA | Residential |
| S2322 | SS-017756-PV1 | MATADOR CT | ANTIGUA BL | END | 7 | Friday | TIERRASANTA | Residential |
| S2322 | SS-019455-PV1 | MUCHACHA WY | ROBUSTO RD | AMARO DR | 7 | Friday | TIERRASANTA | Residential |
| S2322 | SS-020046-PV1 | NORTH BROOKVILLE DR | TIPPERARY WY | SPRING CANYON RD | 5 | | MIRAMAR RANCH NORTH | Residential |
| S2322 | SS-020047-PV1 | NORTH BROOKVILLE DR | WINCHECK RD | TIPPERARY WY | 5 | Tuesday | MIRAMAR RANCH NORTH | Residential |
| S2322 | SS-020048-PV1 | NORTH BROOKVILLE DR | ATWOOD CT | WINCHECK RD | 5 | Tuesday | MIRAMAR RANCH NORTH | Residential |
| \$2322 | SS-020049-PV1 | NORTH BROOKVILLE DR | HALL MEADOW RD | ATWOOD CT | 5 | Tuesday | MIRAMAR RANCH NORTH | Residential |
| \$2322 | SS-020345-PV1 | OCTANS ST | VOLANS ST | VOLANS ST | 6 | Tuesday | MIRA MESA | Residential |
| \$2322 | SS-020346-PV1 | OCTANS ST | VOLANS ST | WESTONHILL DR | 6 | Tuesday | MIRA MESA | Residential |
| S2322 | SS-020982-PV1 | PAGEANT AV | DERON AV | ROWLETT AV | 5 | Tuesday | RANCHO PENASQUITOS | Residential |
| S2322 | SS-021571-PV1 | PENASQUITOS CT | GUADALIMAR WY | END | 5 | Tuesday | RANCHO PENASQUITOS | Residential |
| S2322 | SS-021572-PV1 | PENASQUITOS CT | PENASQUITOS DR | GUADALIMAR WY | 5 | Tuesday | RANCHO PENASQUITOS | Residential |
| S2322 | SS-021769-PV1 | PICKFORD RD | WINCHECK RD | END | 5 | Tuesday | MIRAMAR RANCH NORTH | Residential |
| S2322 | SS-021770-PV1 | PICKFORD RD | HALL MEADOW RD | WINCHECK RD | 5 | Tuesday | MIRAMAR RANCH NORTH | Residential |
| S2322 | SS-022353-PV1 | PREGO CT | TARANTELLA LN | END | 1 | Monday | CARMEL VALLEY | Residential |
| S2322 | SS-022400-PV1 | PRISCILLA ST | SATANAS ST | SATANAS ST | 5 | Tuesday | RANCHO PENASQUITOS | Residential |
| S2322 | SS-022565-PV1 | RACETRACK VIEW CT | BEGIN | RACETRACK VIEW DR | 1 | Monday | TORREY PINES | Residential |
| S2322 | SS-022566-PV1 | RACETRACK VIEW DR | RACETRACK VIEW CT | END | 1 | Monday | TORREY PINES | Residential |
| S2322 | SS-022567-PV1 | RACETRACK VIEW DR | CITY BOUNDARY | RACETRACK VIEW CT | 1 | Monday | TORREY PINES | Residential |
| \$2322 | SS-022666-PV1 | RAMSDELL CT | TIPPERARY WY | END | 5 | Tuesday | MIRAMAR RANCH NORTH | Residential |
| \$2322 | SS-022667-PV1 | RAMSDELL CT | EGLANTINE CT | TIPPERARY WY | 5 | Tuesday | MIRAMAR RANCH NORTH | Residential |
| \$2322 | SS-022668-PV1 | RAMSDELL CT | CASSOWARY CT | EGLANTINE CT | 5 | Tuesday | MIRAMAR RANCH NORTH | Residential |
| S2322 | SS-022669-PV1 | RAMSDELL CT | BALLYSTOCK CT | CASSOWARY CT | 5 | Tuesday | MIRAMAR RANCH NORTH | Residential |
| S2322 | SS-022670-PV1 | RAMSDELL CT | SOUTH BROOKVILLE DR | BALLYSTOCK CT | 5 | Tuesday | MIRAMAR RANCH NORTH | Residential |
| S2322 | SS-022671-PV1 | RAMSDELL CT | BEGIN | SOUTH BROOKVILLE DR | 5 | Tuesday | MIRAMAR RANCH NORTH | Residential |
| S2322 | SS-023197-PV1 | RIFE WY | BOOMER CT | GUNNER AV | 5 | Tuesday | RANCHO PENASQUITOS | Residential |
| S2322 | SS-023198-PV1 | RIFE WY | GUNNER AV | SPARREN AV | 5 | Tuesday | RANCHO PENASQUITOS | Residential |
| 62222 | CC 022400 DV/4 | DIEE 140/ | DAY OT | BOOMED OT | - | T solo | | A state output |
| S2322 | SS-023199-PV1 | RIFE WY | DAX CT | BOOMER CT | 5 | Tuesday | RANCHO PENASQUITOS | Residential |
| \$2322 | SS-023200-PV1 | RIFE WY | THUNDERHEAD ST | DAX CT | 5 | Tuesday | RANCHO PENASQUITOS | Residential |
| \$2322 \$2322 | SS-023200-PV1 SS-023353-PV1 | RIFE WY ROBUSTO RD | THUNDERHEAD ST ANTIGUA BL | DAX CT MUCHACHA WY | 5 7 | Tuesday Friday | RANCHO PENASQUITOS TIERRASANTA | Residential Residential |
| \$2322 \$2322 \$2322 \$2322 | SS-023200-PV1 SS-023353-PV1 SS-023656-PV1 | RIFE WY ROBUSTO RD ROWLETT AV | THUNDERHEAD ST ANTIGUA BL SUNDANCE AV | DAX CT MUCHACHA WY CAROLEE AV | 5 7 5 | Tuesday Friday Tuesday | RANCHO PENASQUITOS TIERRASANTA RANCHO PENASQUITOS | Residential Residential Residential |
| S2322 S2322 S2322 S2322 S2322 | SS-023200-PV1 SS-023353-PV1 SS-023656-PV1 SS-023657-PV1 | RIFE WY ROBUSTO RD ROWLETT AV ROWLETT AV | THUNDERHEAD ST ANTIGUA BL SUNDANCE AV PAGEANT AV | DAX CT MUCHACHA WY CAROLEE AV DERON AV | 5 7 5 5 | Tuesday Friday Tuesday Tuesday | RANCHO PENASQUITOS TIERRASANTA RANCHO PENASQUITOS RANCHO PENASQUITOS | Residential Residential Residential Residential |
| S2322 S2322 S2322 S2322 S2322 S2322 S2322 | SS-023200-PV1 SS-023353-PV1 SS-023656-PV1 SS-023657-PV1 SS-023658-PV1 | RIFE WY ROBUSTO RD ROWLETT AV ROWLETT AV ROWLETT AV | THUNDERHEAD ST ANTIGUA BL SUNDANCE AV PAGEANT AV CAROLEE AV | DAX CT MUCHACHA WY CAROLEE AV DERON AV PAGEANT AV | 5 7 5 5 5 | Tuesday Friday Tuesday Tuesday Tuesday | RANCHO PENASQUITOS TIERRASANTA RANCHO PENASQUITOS RANCHO PENASQUITOS RANCHO PENASQUITOS | Residential Residential Residential Residential Residential |
| \$2322 \$2322 \$2322 \$2322 \$2322 \$2322 \$2322 \$2322 | SS-023200-PV1 SS-023353-PV1 SS-023656-PV1 SS-023657-PV1 SS-023658-PV1 SS-023658-PV1 SS-023837-PV1 | RIFE WY ROBUSTO RD ROWLETT AV ROWLETT AV ROWLETT AV RUSSET LEAF LN | THUNDERHEAD ST ANTIGUA BL SUNDANCE AV PAGEANT AV CAROLEE AV SUNDANCE AV | DAX CT MUCHACHA WY CAROLEE AV DERON AV PAGEANT AV SEDORUS ST | 5 7 5 5 5 5 5 | Tuesday Friday Tuesday Tuesday Tuesday Tuesday | RANCHO PENASQUITOS TIERRASANTA RANCHO PENASQUITOS RANCHO PENASQUITOS RANCHO PENASQUITOS RANCHO PENASQUITOS | Residential Residential Residential Residential Residential Residential |
| S2322 | SS-023200-PV1 SS-023353-PV1 SS-023656-PV1 SS-023657-PV1 SS-023658-PV1 SS-023837-PV1 SS-023896-PV1 | RIFE WY ROBUSTO RD ROWLETT AV ROWLETT AV ROWLETT AV RUSSET LEAF LN SALACOT CT | THUNDERHEAD ST ANTIGUA BL SUNDANCE AV PAGEANT AV CAROLEE AV SUNDANCE AV LA MORADA DR | DAX CT MUCHACHA WY CAROLEE AV DERON AV PAGEANT AV SEDORUS ST END | 5 7 5 5 5 5 7 | Tuesday Friday Tuesday Tuesday Tuesday | RANCHO PENASQUITOS TIERRASANTA RANCHO PENASQUITOS RANCHO PENASQUITOS RANCHO PENASQUITOS RANCHO PENASQUITOS TIERRASANTA | Residential Residential Residential Residential Residential Residential Residential |
| S2322 | SS-023200-PV1 SS-023353-PV1 SS-023656-PV1 SS-023657-PV1 SS-023658-PV1 SS-023837-PV1 SS-023896-PV1 SS-024318-PV1 | RIFE WY ROBUSTO RD ROWLETT AV ROWLETT AV ROWLETT AV RUSSET LEAF LN SALACOT CT SANTO RD | THUNDERHEAD ST ANTIGUA BL SUNDANCE AV PAGEANT AV CAROLEE AV SUNDANCE AV LA MORADA DR AERO DR | DAX CT MUCHACHA WY CAROLEE AV DERON AV PAGEANT AV SEDORUS ST END TIERRASANTA BL | 5 7 5 5 5 5 7 7 7 | Tuesday Friday Tuesday Tuesday Tuesday Tuesday Friday | RANCHO PENASQUITOS TIERRASANTA RANCHO PENASQUITOS RANCHO PENASQUITOS RANCHO PENASQUITOS RANCHO PENASQUITOS TIERRASANTA TIERRASANTA | Residential Residential Residential Residential Residential Residential Collector |
| S2322 | SS-023200-PV1 SS-023353-PV1 SS-023656-PV1 SS-023657-PV1 SS-023658-PV1 SS-023837-PV1 SS-023836-PV1 SS-023836-PV1 SS-024380-PV1 | RIFE WY ROBUSTO RD ROWLETT AV ROWLETT AV ROWLETT AV RUSSET LEAF LN SALACOT CT SANTO RD SATANAS ST | THUNDERHEAD ST ANTIGUA BL SUNDANCE AV PAGEANT AV CAROLEE AV SUNDANCE AV LA MORADA DR AERO DR PRISCILLA ST | DAX CT MUCHACHA WY CAROLEE AV DERON AV PAGEANT AV SEDORUS ST END TIRRRASANTA BL DEL DIABLO ST | 5 7 5 5 5 7 7 7 5 | Tuesday Friday Tuesday Tuesday Tuesday Friday Tuesday | RANCHO PENASQUITOS TIERRASANTA RANCHO PENASQUITOS RANCHO PENASQUITOS RANCHO PENASQUITOS TIERRASANTA TIERRASANTA RANCHO PENASQUITOS | Residential Residential Residential Residential Residential Residential Collector Residential |
| S2322 | SS-023200-PV1 SS-023353-PV1 SS-023656-PV1 SS-023657-PV1 SS-023857-PV1 SS-023837-PV1 SS-023837-PV1 SS-024381-PV1 SS-024381-PV1 | RIFE WY ROBUSTO RD ROWLETT AV ROWLETT AV RUSSET LEAF LN SALACOT CT SANTO RD SATANAS ST SATANAS ST | THUNDERHEAD ST ANTIGUA BL SUNDANCE AV PAGEANT AV CAROLEE AV SUNDANCE AV LA MORADA DR AERO DR PRISCILLA ST PRISCILLA ST | DAX CT MUCHACHA WY CAROLEE AV DERON AV PAGEANT AV SEDORUS ST END TIERRASANTA BL | 5 7 5 5 5 7 7 7 5 5 5 | Tuesday Friday Tuesday Tuesday Tuesday Tuesday Friday Tuesday Tuesday | RANCHO PENASQUITOS TIERRASANTA RANCHO PENASQUITOS RANCHO PENASQUITOS RANCHO PENASQUITOS TIERRASANTA TIERRASANTA RANCHO PENASQUITOS RANCHO PENASQUITOS | Residential Residential Residential Residential Residential Residential Collector Residential Residential |
| S2322 | SS-023200-PV1 SS-023353-PV1 SS-023656-PV1 SS-023657-PV1 SS-023658-PV1 SS-023837-PV1 SS-023836-PV1 SS-023836-PV1 SS-024380-PV1 | RIFE WY ROBUSTO RD ROWLETT AV ROWLETT AV ROWLETT AV RUSSET LEAF LN SALACOT CT SANTO RD SATANAS ST | THUNDERHEAD ST ANTIGUA BL SUNDANCE AV PAGEANT AV CAROLEE AV SUNDANCE AV LA MORADA DR AERO DR PRISCILLA ST | DAX CT MUCHACHA WY CAROLEE AV DERON AV PAGEANT AV SEDORUS ST END TIERRASANTA BL DEL DIABLO ST PRISCILLA ST | 5 7 5 5 5 7 7 7 5 | Tuesday Friday Tuesday Tuesday Tuesday Friday Tuesday Tuesday Monday | RANCHO PENASQUITOS TIERRASANTA RANCHO PENASQUITOS RANCHO PENASQUITOS RANCHO PENASQUITOS TIERRASANTA TIERRASANTA RANCHO PENASQUITOS | Residential Residential Residential Residential Residential Residential Collector Residential Residential Residential Residential |
| S2322 | SS-023200-PV1 SS-023353-PV1 SS-023656-PV1 SS-023657-PV1 SS-023657-PV1 SS-023857-PV1 SS-023896-PV1 SS-024381-PV1 SS-024381-PV1 SS-024381-PV1 SS-024765-PV1 SS-024765-PV1 | RIFE WY ROBUSTO RD ROWLETT AV ROWLETT AV RUSSET LEAF LN SALACOT CT SANTO RD SATANAS ST SATANAS ST SENDA LUNA LLENA | THUNDERHEAD ST ANTIGUA BL SUNDANCE AV PAGEANT AV CAROLEE AV SUNDANCE AV LA MORADA DR AERO DR PRISCILLA ST PRISCILLA ST CALLE MAR DE BALLENA | DAX CT MUCHACHA WY CAROLEE AV DERON AV PAGEANT AV SEDORUS ST END TIERRASANTA BL DEL DIABLO ST PRISCILLA ST END | 5 7 5 5 5 5 7 7 7 5 5 5 1 | Tuesday Friday Tuesday Tuesday Tuesday Tuesday Friday Tuesday Tuesday | RANCHO PENASQUITOS TIERRASANTA RANCHO PENASQUITOS RANCHO PENASQUITOS RANCHO PENASQUITOS TIERRASANTA TIERRASANTA RANCHO PENASQUITOS RANCHO PENASQUITOS TORREY HILLS | Residential Residential Residential Residential Residential Residential Collector Residential Residential |
| S2322 | S5-023200-PV1 S5-023353-PV1 S5-023656-PV1 S5-023657-PV1 S5-023658-PV1 S5-023837-PV1 S5-023836-PV1 S5-024380-PV1 S5-024381-PV1 S5-024381-PV1 S5-024381-PV1 | RIFE WY ROBUSTO RD ROWLETT AV ROWLETT AV ROWLETT AV RUSSET LEAF LN SALACOT CT SANTO RD SATANAS ST SATANAS ST SATANAS ST SENDA LUNA LLENA | THUNDERHEAD ST ANTIGUA BL SUNDANCE AV PAGEANT AV CAROLEE AV SUNDANCE AV LA MORADA DR AERO DR PRISCILLA ST PRISCILLA ST CALLE MAR DE BALLENA | DAX CT MUCHACHA WY CAROLEE AV DERON AV PAGEANT AV SEDORUS ST END TIERRASANTA BL DEL DIABLO ST PRISCILLA ST END CALLE MAR DE BALLENA | 5 7 5 5 5 7 7 7 5 5 5 1 1 | Tuesday Friday Tuesday Tuesday Tuesday Friday Tuesday Tuesday Monday Monday | RANCHO PENASQUITOS TIERRASANTA RANCHO PENASQUITOS RANCHO PENASQUITOS RANCHO PENASQUITOS TIERRASANTA TIERRASANTA RANCHO PENASQUITOS RANCHO PENASQUITOS TORREY HILLS TORREY HILLS | Residential Residential Residential Residential Residential Residential Collector Residential Residential Residential Collector |
| S2322 | SS-023200-PV1 SS-023353-PV1 SS-023656-PV1 SS-023657-PV1 SS-023657-PV1 SS-023857-PV1 SS-02387-PV1 SS-02387-PV1 SS-02438-PV1 SS-024381-PV1 SS-024381-PV1 SS-024765-PV1 SS-024766-PV1 | RIFE WY ROBUSTO RD ROWLETT AV ROWLETT AV RUSSET LEAF LN SALACOT CT SANTO RD SATANAS ST SATANAS ST SENDA LUNA LLENA SENDA LUNA LLENA | THUNDERHEAD ST ANTIGUA BL SUNDANCE AV PAGEANT AV CAROLEE AV SUNDANCE AV LA MORADA DR AERO DR PRISCILLA ST PRISCILLA ST CALLE MAR DE BALLENA VEREDA LUNA LLENA CARMEL MTN RD | DAX CT MUCHACHA WY CAROLEE AV DERON AV SEDORUS ST END TIRERASANTA BL DEL DIABLO ST PRISCILLA ST END CALLE MAR DE BALLENA VEREDA LUNA LLENA | 5 7 5 5 7 7 7 5 5 5 1 1 1 1 | Tuesday Friday Tuesday Tuesday Tuesday Friday Tuesday Tuesday Monday Monday | RANCHO PENASQUITOS TIERRASANTA RANCHO PENASQUITOS RANCHO PENASQUITOS RANCHO PENASQUITOS TIERRASANTA TIERRASANTA RANCHO PENASQUITOS RANCHO PENASQUITOS TORREY HILLS TORREY HILLS TORREY HILLS | Residential Residential Residential Residential Residential Collector Residential Residential Residential Collector Collector |
| S2322 | SS-023200-PV1 SS-023353-PV1 SS-023656-PV1 SS-023657-PV1 SS-023857-PV1 SS-023896-PV1 SS-023896-PV1 SS-024380-PV1 SS-024381-PV1 SS-024381-PV1 SS-024765-PV1 SS-024766-PV1 SS-024768-PV1 | RIFE WY ROBUSTO RD ROWLETT AV ROWLETT AV RUSSET LEAF LN SALACOT CT SANTO RD SATANAS ST SATANAS ST SENDA LUNA LLENA SENDA LUNA LLENA SENDA LUNA LLENA SENDA LUNA LLENA | THUNDERHEAD ST ANTIGUA BL SUNDANCE AV PAGEANT AV CAROLEE AV SUNDANCE AV LA MORADA DR AERO DR PRISCILLA ST PRISCILLA ST CALLE MAR DE BALLENA VEREDA LUNA LLENA CARMEL MTN RD CARMEL MTN RD | DAX CT MUCHACHA WY CAROLEE AV DERON AV PAGEANT AV SEDORUS ST END TIERRASANTA BL DEL DIABLO ST PRISCILLA ST END CALLE MAR DE BALLENA VEREDA LUNA LIENA | 5 7 5 5 5 7 7 7 5 5 1 1 1 1 1 | Tuesday Friday Tuesday Tuesday Tuesday Friday Tuesday Tuesday Monday Monday Monday | RANCHO PENASQUITOS TIERRASANTA RANCHO PENASQUITOS RANCHO PENASQUITOS RANCHO PENASQUITOS TIERRASANTA TIERRASANTA RANCHO PENASQUITOS RANCHO PENASQUITOS TORREY HILLS TORREY HILLS TORREY HILLS | Residential Residential Residential Residential Residential Residential Collector Residential Residential Residential Collector Collector Residential |
| S2322 | SS-023200-PV1 SS-02333-PV1 SS-023656-PV1 SS-023657-PV1 SS-023657-PV1 SS-023896-PV1 SS-023896-PV1 SS-024380-PV1 SS-024380-PV1 SS-024765-PV1 SS-024765-PV1 SS-024765-PV1 SS-024766-PV1 SS-024768-PV1 SS-024769-PV1 | RIFE WY ROBUSTO RD ROWLETT AV ROWLETT AV RUSSET LEAF LN SALACOT CT SANTO RD SATANAS ST SATANAS ST SENDA LUNA LLENA SENDA LUNA LLENA SENDA LUNA LLENA SENDA LUNA LLENA SENDA MAR DE PONDERO SERENATA PL | THUNDERHEAD ST ANTIGUA BL SUNDANCE AV PAGEANT AV CAROLEE AV SUNDANCE AV LA MORADA DR AERO DR PRISCILLA ST PRISCILLA ST CALLE MAR DE BALLENA VEREDA LUNA LENA CARMEL MTN RD CARMEL MTN RD INTERMEZZO WY | DAX CT MUCHACHA WY CAROLEE AV DERON AV PAGEANT AV SEDORUS ST END TIERRASANTA BL DEL DIABLO ST PRISCILLA ST END CALLE MAR DE BALLENA VEREDA LUNA LLENA VEREDA MAR DE PONDER END | 5 7 5 5 5 7 7 7 5 5 5 1 1 1 1 1 1 | Tuesday Friday Tuesday Tuesday Tuesday Friday Tuesday Tuesday Monday Monday Monday Monday | RANCHO PENASQUITOS TIERRASANTA RANCHO PENASQUITOS RANCHO PENASQUITOS RANCHO PENASQUITOS RANCHO PENASQUITOS TIERRASANTA TIERRASANTA RANCHO PENASQUITOS RANCHO PENASQUITOS TORREY HILLS TORREY HILLS TORREY HILLS CARMEL VALLEY | Residential Residential Residential Residential Residential Residential Collector Residential Residential Residential Collector Collector Residential Residential Residential |
| S2322 | SS-023200-PV1 SS-023353-PV1 SS-023656-PV1 SS-023657-PV1 SS-023657-PV1 SS-023857-PV1 SS-023896-PV1 SS-024380-PV1 SS-024380-PV1 SS-024381-PV1 SS-024766-PV1 SS-024766-PV1 SS-024766-PV1 SS-024766-PV1 SS-024766-PV1 SS-024790-PV1 SS-024790-PV1 SS-025157-PV1 | RIFE WY ROBUSTO RD ROWLETT AV ROWLETT AV RUSSET LEAF LN SALACOT CT SANTO RD SATANAS ST SATANAS ST SENDA LUNA LLENA SENDA LUNA LLENA SENDA LUNA LLENA SENDA LUNA LLENA SENDA LUNA LLENA SENDA LUNA LLENA SENDA MAR DE PONDERO SERENATA PL SODERBLOM CT | THUNDERHEAD ST ANTIGUA BL SUNDANCE AV PAGEANT AV CAROLEE AV SUNDANCE AV LA MORADA DR AERO DR PRISCILLA ST PRISCILLA ST PRISCILLA ST CALLE MAR DE BALLENA VEREDA LUNA LLENA CARMEL MTN RD CARMEL MTN RD INTERMEZZO WY SODERBLOM AV | DAX CT MUCHACHA WY CAROLEE AV DERON AV SEDORUS ST END TIERRASANTA BL DEL DIABLO ST PRISCILLA ST END CALLE MAR DE BALLENA VEREDA LUNA LLENA VEREDA MAR DE PONDER END END | 5 7 5 5 5 7 7 7 5 5 5 1 1 1 1 1 1 1 1 | Tuesday Friday Tuesday Tuesday Tuesday Friday Tuesday Tuesday Monday Monday Monday Monday Monday Monday | RANCHO PENASQUITOS TIERRASANTA RANCHO PENASQUITOS RANCHO PENASQUITOS RANCHO PENASQUITOS TIERRASANTA TIERRASANTA RANCHO PENASQUITOS RANCHO PENASQUITOS RANCHO PENASQUITOS TORREY HILLS TORREY HILLS TORREY HILLS TORREY HILLS CARMEL VALLEY UNIVERSITY | Residential Residential Residential Residential Residential Residential Collector Residential Residential Collector Collector Collector Residential Residential Residential Residential Residential Residential |
| S2322 | SS-023200-PV1 SS-023353-PV1 SS-023656-PV1 SS-023657-PV1 SS-023657-PV1 SS-023857-PV1 SS-023837-PV1 SS-023837-PV1 SS-024380-PV1 SS-024381-PV1 SS-024381-PV1 SS-024766-PV1 SS-024766-PV1 SS-024766-PV1 SS-024766-PV1 SS-024767-PV1 SS-024767-PV1 SS-024767-PV1 SS-024767-PV1 SS-024767-PV1 | RIFE WY ROBUSTO RD ROWLETT AV ROWLETT AV RUSSET LEAF LN SALACOT CT SANTO RD SATANAS ST SATANAS ST SENDA LUNA LLENA SENDA CINA LUNA LLENA SENDA CINA LENA | THUNDERHEAD ST ANTIGUA BL SUNDANCE AV PAGEANT AV CAROLEE AV SUNDANCE AV LA MORADA DR AERO DR PRISCILLA ST PRISCILLA ST CALLE MAR DE BALLENA VEREDA LUNA LLENA CARMEL MTN RD CARMEL MTN RD INTERMEZZO WY SODERBLOM AV HALL MEADOW RD | DAX CT MUCHACHA WY CAROLEE AV DERON AV SEDORUS ST END TIRERASANTA BL DEL DIABLO ST PRISCILLA ST END CALLE MAR DE BALLENA VEREDA LUNA LLENA VEREDA LUNA LLENA VEREDA MAR DE PONDER END END END | 5 7 5 5 7 7 7 5 5 1 1 1 1 1 1 1 1 5 | Tuesday Friday Tuesday Tuesday Tuesday Friday Tuesday Tuesday Monday Monday Monday Monday Monday Monday Tuesday | RANCHO PENASQUITOS TIERRASANTA RANCHO PENASQUITOS RANCHO PENASQUITOS RANCHO PENASQUITOS RANCHO PENASQUITOS TIERRASANTA TIERRASANTA RANCHO PENASQUITOS RANCHO PENASQUITOS TORREY HILLS TORREY HILLS TORREY HILLS TORREY HILLS CARMEL VALLEY UNIVERSITY MIRAMAR RANCH NORTH | Residential Residential Residential Residential Residential Residential Collector Residential Residential Collector Collector Collector Residential Residential Residential Local Residential |
| S2322 | SS-023200-PV1 SS-023353-PV1 SS-023656-PV1 SS-023657-PV1 SS-023857-PV1 SS-023896-PV1 SS-023896-PV1 SS-024381-PV1 SS-024381-PV1 SS-024765-PV1 SS-024765-PV1 SS-024768-PV1 SS-024768-PV1 SS-024768-PV1 SS-024768-PV1 SS-022157-PV1 SS-022575-PV1 | RIFE WY ROBUSTO RD ROWLETT AV ROWLETT AV RUSSET LEAF LN SALACOT CT SANTO RD SATANAS ST SENDA LUNA LLENA SENDA RAP DE PONDERO SERENATA PL SOUTH BROOKVILLE DR | THUNDERHEAD ST ANTIGUA BL SUNDANCE AV PAGEANT AV CAROLEE AV SUNDANCE AV LA MORADA DR AERO DR PRISCILLA ST PRISCILLA ST CALLE MAR DE BALLENA VEREDA LUNA LLENA CARMEL MTN RD CARMEL MTN RD INTERMEZZO WY SODERBLOM AV HALL MEADOW RD RAMSDELL CT | DAX CT MUCHACHA WY CAROLEE AV DERON AV PAGEANT AV SEDORUS ST END TIERRASANTA BL DEL DIABLO ST PRISCILLA ST END CALLE MAR DE BALLENA VEREDA LUNA LLENA VEREDA LUNA LLENA VEREDA MAR DE PONDER END END END RAMSDELL CT LINDLY CT | 5 7 5 5 7 7 7 5 5 1 1 1 1 1 1 1 5 5 5 | Tuesday Friday Tuesday Tuesday Tuesday Friday Tuesday Monday Monday Monday Monday Monday Monday Monday Monday Tuesday Tuesday | RANCHO PENASQUITOS TIERRASANTA RANCHO PENASQUITOS RANCHO PENASQUITOS RANCHO PENASQUITOS RANCHO PENASQUITOS TIERRASANTA TIERRASANTA RANCHO PENASQUITOS RANCHO PENASQUITOS TORREY HILLS TORREY HILLS TORREY HILLS TORREY HILLS CARMEL VALLEY UNIVERSITY MIRAMAR RANCH NORTH | Residential Residential Residential Residential Residential Residential Collector Residential Residential Collector Collector Residential Residential Residential Residential Residential Residential Residential Residential Residential |
| S2322 | SS-023200-PV1 SS-023353-PV1 SS-023657-PV1 SS-023657-PV1 SS-023657-PV1 SS-023896-PV1 SS-023896-PV1 SS-024380-PV1 SS-024381-PV1 SS-024765-PV1 SS-024765-PV1 SS-024765-PV1 SS-024768-PV1 SS-024768-PV1 SS-024768-PV1 SS-025274-PV1 SS-025274-PV1 SS-025275-PV1 SS-025275-PV1 SS-025277-PV1 SS-025274-PV1 SS-025274-PV1 | RIFE WY ROBUSTO RD ROWLETT AV ROWLETT AV RUSSET LEAF LN SALACOT CT SANTO RD SATANAS ST SENDA LUNA LLENA SENDA LUNA LLENA SENDA LUNA LLENA SENDA LUNA LLENA SENDA LUNA LLENA SENDA LUNA LLENA SENDA MAR DE PONDERO SERENATA PL SOUTH BROOKVILLE DR SOUTH BROOKVILLE DR SOUTH BROOKVILLE DR SOUTH BROOKVILLE DR SOUTH BROOKVILLE DR | THUNDERHEAD ST ANTIGUA BL SUNDANCE AV PAGEANT AV CAROLEE AV SUNDANCE AV LA MORADA DR AERO DR PRISCILLA ST PRISCILLA ST CALLE MAR DE BALLENA VEREDA LUNA LLENA CARMEL MTN RD CARMEL MTN RD CARMEL MTN RD INTERMEZZO WY SODERBLOM AV HALL MEADOW RD RAMSDELL CT ALBURY CT LINDLY CT BAVARIAN DR | DAX CT MUCHACHA WY CAROLEE AV DERON AV PAGEANT AV SEDORUS ST END TIERRASANTA BL DEL DIABLO ST PRISCILLA ST END CALLE MAR DE BALLENA VEREDA LUNA LLENA VEREDA LUNA LLENA VEREDA MAR DE PONDER END END END END END CALLEMAR DE PONDER END CALLEMAR DE PONDER END END END CALLEMAR DE PONDER END END CALLEMAR DE PONDER | 5 7 5 5 7 7 7 5 5 5 1 1 1 1 1 1 1 1 5 5 5 5 | Tuesday Friday Tuesday Tuesday Tuesday Friday Tuesday Tuesday Monday Monday Monday Monday Monday Monday Monday Tuesday Tuesday Tuesday | RANCHO PENASQUITOS TIERRASANTA RANCHO PENASQUITOS RANCHO PENASQUITOS RANCHO PENASQUITOS RANCHO PENASQUITOS TIERRASANTA TIERRASANTA TIERRASANTA RANCHO PENASQUITOS TORREY HILLS TORREY HILLS TORREY HILLS TORREY HILLS CARMEL VALLEY UNIVERSITY MIRAMAR RANCH NORTH MIRAMAR RANCH NORTH MIRAMAR RANCH NORTH MIRAMAR RANCH NORTH MIRAMAR RANCH NORTH | Residential Residential Residential Residential Residential Residential Residential Collector Residential Collector Collector Residential Residential Residential Residential Residential Residential Residential Residential Residential Residential Residential Residential Residential Residential |
| S2322 | SS-023200-PV1 SS-02333-PV1 SS-023656-PV1 SS-023657-PV1 SS-023657-PV1 SS-023896-PV1 SS-023896-PV1 SS-024381-PV1 SS-024381-PV1 SS-024381-PV1 SS-024765-PV1 SS-024765-PV1 SS-024765-PV1 SS-024768-PV1 SS-02575-PV1 SS-025275-PV1 SS-025275-PV1 SS-025275-PV1 SS-025275-PV1 SS-025275-PV1 SS-025275-PV1 SS-025275-PV1 SS-025275-PV1 SS-025275-PV1 SS-025275-PV1 SS-025275-PV1 SS-025275-PV1 SS-025275-PV1 SS-025275-PV1 SS-025275-PV1 SS-025275-PV1 | RIFE WY ROBUSTO RD ROWLETT AV ROWLETT AV RUSSET LEAF LN SALACOT CT SANTO RD SATANAS ST SATANAS ST SENDA LUNA LLENA SENDA LUNA LLENA SENDA LUNA LLENA SENDA LUNA LLENA SENDA AURA DE PONDERO SERENATA PL SODERBLOM CT SOUTH BROOKVILLE DR SOUTH BROOKVILLE DR SOUTH BROOKVILLE DR SOUTH BROOKVILLE DR SOUTH BROOKVILLE DR SOUTH BROOKVILLE DR | THUNDERHEAD ST ANTIGUA BL SUNDANCE AV PAGEANT AV CAROLEE AV SUNDANCE AV LA MORADA DR AERO DR PRISCILLA ST PRISCILLA ST CALLE MAR DE BALLENA VEREDA LUNA LENA CARMEL MTN RD CARMEL MTN RD INTERMEZZO WY SODERBLOM AV HALL MEADOW RD RAMSDELL CT ALBURY CT LINDLY CT BAVARIAN DR SPARREN CT | DAX CT MUCHACHA WY CAROLEE AV DERON AV PAGEANT AV SEDORUS ST END TIERRASANTA BL DEL DIABLO ST PRISCILLA ST END CALLE MAR DE BALLENA VEREDA LUNA LLENA VEREDA LUNA LLENA VEREDA MAR DE PONDER END RAMSDELL CT LINDLY CT SPRING CANYON RD ALBURY CT CARMEL MTN RD BAVARIAN DR | 5 7 5 5 7 7 5 5 1 1 1 1 1 1 5 5 5 5 5 5 | Tuesday Friday Tuesday Tuesday Tuesday Friday Tuesday Tuesday Monday Monday Monday Monday Monday Monday Tuesday Tuesday Tuesday Tuesday | RANCHO PENASQUITOS TIERRASANTA RANCHO PENASQUITOS RANCHO PENASQUITOS RANCHO PENASQUITOS RANCHO PENASQUITOS TIERRASANTA TIERRASANTA TIERRASANTA RANCHO PENASQUITOS RANCHO PENASQUITOS TORREY HILLS TORREY HILLS TORREY HILLS CARMEL VALLEY UNIVERSITY MIRAMAR RANCH NORTH MIRAMAR RANCH NORTH MIRAMAR RANCH NORTH MIRAMAR RANCH NORTH MIRAMAR RANCH NORTH MIRAMAR RANCH NORTH MIRAMAR RANCH NORTH | Residential Residential Residential Residential Residential Residential Residential Residential Collector Residential |
| S2322 | SS-023200-PV1 SS-023353-PV1 SS-023656-PV1 SS-023657-PV1 SS-023657-PV1 SS-023896-PV1 SS-023896-PV1 SS-02438-PV1 SS-02438-PV1 SS-024765-PV1 SS-024765-PV1 SS-024765-PV1 SS-024765-PV1 SS-024765-PV1 SS-024790-PV1 SS-025275-PV1 SS-025276-PV1 SS-025276-PV1 SS-025276-PV1 SS-025276-PV1 SS-025335-PV1 SS-025335-PV1 | RIFE WY ROBUSTO RD ROWLETT AV ROWLETT AV RUSSET LEAF LN SALACOT CT SANTO RD SATANAS ST SENDA LUNA LLENA SENDA LUNA LLENA SENDA LUNA LLENA SENDA LUNA LLENA SENDA LUNA LLENA SENDA LUNA LLENA SENDA MAR DE PONDERO SERENATA PL SOUTH BROOKVILLE DR SOUTH BROOKVILLE DR SOUTH BROOKVILLE DR SOUTH BROOKVILLE DR SOUTH BROOKVILLE DR | THUNDERHEAD ST ANTIGUA BL SUNDANCE AV PAGEANT AV CAROLEE AV SUNDANCE AV LA MORADA DR AERO DR PRISCILLA ST PRISCILLA ST CALLE MAR DE BALLENA VEREDA LUNA LLENA CARMEL MTN RD CARMEL MTN RD CARMEL MTN RD INTERMEZZO WY SODERBLOM AV HALL MEADOW RD RAMSDELL CT ALBURY CT LINDLY CT BAVARIAN DR | DAX CT MUCHACHA WY CAROLEE AV DERON AV PAGEANT AV SEDORUS ST END TIERRASANTA BL DEL DIABLO ST PRISCILLA ST END CALLE MAR DE BALLENA VEREDA LUNA LLENA VEREDA LUNA LLENA VEREDA MAR DE PONDER END END END END END CALLEMAR DE PONDER END CALLEMAR DE PONDER END END END CALLEMAR DE PONDER END END CALLEMAR DE PONDER | 5 5 5 7 7 5 5 5 1 1 1 1 1 1 1 5 5 5 5 5 | Tuesday Friday Tuesday Tuesday Tuesday Tuesday Tuesday Monday Monday Monday Monday Monday Monday Monday Tuesday Tuesday Tuesday Tuesday Tuesday | RANCHO PENASQUITOS TIERRASANTA RANCHO PENASQUITOS RANCHO PENASQUITOS RANCHO PENASQUITOS RANCHO PENASQUITOS TIERRASANTA TIERRASANTA RANCHO PENASQUITOS RANCHO PENASQUITOS TORREY HILLS TORREY HILLS TORREY HILLS TORREY HILLS CARMEL VALLEY UNIVERSITY MIRAMAR RANCH NORTH MIRAMAR RANCH NORTH | Residential Residential Residential Residential Residential Residential Collector Residential Collector Collector Collector Collector Collector Collector Collector Collector Residential Residenti |
| S2322 | SS-023200-PV1 SS-02335-PV1 SS-023656-PV1 SS-023657-PV1 SS-023857-PV1 SS-023886-PV1 SS-023886-PV1 SS-024381-PV1 SS-024381-PV1 SS-024765-PV1 SS-024765-PV1 SS-024768-PV1 SS-024768-PV1 SS-024768-PV1 SS-02577-PV1 SS-025274-PV1 SS-025274-PV1 SS-025277-PV1 SS-025275-PV1 SS-025275-PV1 SS-025275-PV1 SS-025275-PV1 SS-025275-PV1 SS-025275-PV1 SS-025275-PV1 SS-025275-PV1 SS-025275-PV1 SS-025275-PV1 SS-025275-PV1 SS-025275-PV1 SS-025336-PV1 SS-025336-PV1 | RIFE WY ROBUSTO RD ROWLETT AV ROWLETT AV RUSSET LEAF LN SALACOT CT SANTO RD SATANAS ST SENDA LUNA LLENA SENDA MAR DE PONDERO SERENATA PL SODERBLOM CT SOUTH BROOKVILLE DR SOUTH BROOKVILLE DR | THUNDERHEAD ST ANTIGUA BL SUNDANCE AV PAGEANT AV CAROLEE AV SUNDANCE AV LA MORADA DR AERO DR PRISCILLA ST PRISCILLA ST CALLE MAR DE BALLENA VEREDA LUNA LLENA CARMEL MTN RD CARMEL MTN RD CARMEL MTN RD CARMEL MTN RD CARMEL MTN RD CARMEL MTN RD NTERMEZZO WY SODERBLOM AV SODERBLOM AV HALL MEADOW RD RAMSDELL CT ALBURY CT LINDLY CT BAVARIAN DR SPARREN CT RIFE WY THUNDERHEAD ST | DAX CT MUCHACHA WY CAROLEE AV DERON AV PAGEANT AV SEDORUS ST END TIERRASANTA BL DEL DIABLO ST PRISCILLA ST END CALLE MAR DE BALLENA VEREDA LUNA LLENA VEREDA LUNA LLENA VEREDA MAR DE PONDER END RAMSDELL CT LINDLY CT SPRING CANYON RD ALBURY CT CARMEL MTN RD BAVARIAN DR | 5 5 5 7 7 7 5 5 5 1 1 1 1 1 1 1 1 5 5 5 5 | Tuesday Friday Tuesday Tuesday Tuesday Tuesday Tuesday Tuesday Monday Monday Monday Monday Monday Monday Monday Tuesday Tuesday Tuesday Tuesday Tuesday | RANCHO PENASQUITOS TIERRASANTA RANCHO PENASQUITOS RANCHO PENASQUITOS RANCHO PENASQUITOS RANCHO PENASQUITOS TIERRASANTA TIERRASANTA TIERRASANTA RANCHO PENASQUITOS TORREY HILLS TORREY HILLS TORREY HILLS TORREY HILLS CARMEL VALLEY UNIVERSITY MIRAMAR RANCH NORTH MIRAMAR RANCH NORTH MIRAMAR RANCH NORTH MIRAMAR RANCH NORTH MIRAMAR RANCH NORTH RANCHO PENASQUITOS RANCHO PENASQUITOS RANCHO PENASQUITOS RANCHO PENASQUITOS | Residential Collector Residential Local Residential Residential <td< td=""></td<> |
| S2322 | SS-023200-PV1 SS-02333-PV1 SS-023656-PV1 SS-023657-PV1 SS-023657-PV1 SS-023896-PV1 SS-023896-PV1 SS-024380-PV1 SS-024381-PV1 SS-024765-PV1 SS-024765-PV1 SS-024765-PV1 SS-024768-PV1 SS-024768-PV1 SS-022575-PV1 SS-025275-PV1 SS-025275-PV1 SS-025234-PV1 SS-025334-PV1 SS-025335-PV1 SS-025337-PV1 SS-025337-PV1 SS-025337-PV1 | RIFE WY ROBUSTO RD ROWLETT AV ROWLETT AV ROWLETT AV RUSSET LEAF LN SALACOT CT SATANAS ST SATANAS ST SATANAS ST SENDA LUNA LLENA SENDA LUNA LLENA SENDA LUNA LLENA SENDA LUNA LLENA SENDA LUNA LLENA SENDA MAR DE PONDERO SERENATA PL SODERBLOM CT SOUTH BROOKVILLE DR SOUTH BROOKVILLE DR SOUTH BROOKVILLE DR SOUTH BROOKVILLE DR SOUTH BROOKVILLE DR SPARREN AV SPARREN AV | THUNDERHEAD ST ANTIGUA BL SUNDANCE AV PAGEANT AV CAROLEE AV SUNDANCE AV LA MORADA DR AERO DR PRISCILLA ST PRISCILLA ST CALLE MAR DE BALLENA VEREDA LUNA LLENA CARMEL MTN RD CARMEL MTN RD CARMEL MTN RD INTERMEZZO WY SODERBLOM AV HALL MEADOW RD RAMSDELL CT ALBURY CT LINDLY CT BAVARIAN DR SPARREN CT RIFE WY THUNDERHEAD ST SPARREN AV | DAX CT MUCHACHA WY CAROLEE AV DERON AV PAGEANT AV SEDORUS ST END TIERRASANTA BL DEL DIABLO ST PRISCILLA ST END CALLE MAR DE BALLENA VEREDA LUNA LENA VEREDA LUNA LENA VEREDA MAR DE PONDER END END END RAMSDELL CT LINDLY CT SPRING CANYON RD ALBURY CT CARMEL MTN RD BAVARIAN DR | 5 5 5 7 7 7 7 5 5 1 1 1 1 1 1 1 1 5 5 5 5 | Tuesday Friday Tuesday Tuesday Tuesday Tuesday Tuesday Tuesday Monday Monday Monday Monday Monday Monday Monday Tuesday Tuesday Tuesday Tuesday Tuesday Tuesday Tuesday | RANCHO PENASQUITOS TIERRASANTA RANCHO PENASQUITOS RANCHO PENASQUITOS RANCHO PENASQUITOS RANCHO PENASQUITOS TIERRASANTA TIERRASANTA RANCHO PENASQUITOS RANCHO PENASQUITOS TORREY HILLS TORREY HILLS TORREY HILLS TORREY HILLS CARMEL VALLEY UNIVERSITY MIRAMAR RANCH NORTH MIRAMAR RANCH NORTH | Residential |
| S2322 | SS-023200-PV1 SS-02333-PV1 SS-023656-PV1 SS-023657-PV1 SS-023657-PV1 SS-0238396-PV1 SS-024380-PV1 SS-024380-PV1 SS-024765-PV1 SS-024765-PV1 SS-024765-PV1 SS-024765-PV1 SS-024766-PV1 SS-024765-PV1 SS-024766-PV1 SS-025275-PV1 SS-025275-PV1 SS-025275-PV1 SS-025275-PV1 SS-025233-PV1 SS-025335-PV1 SS-025338-PV1 SS-025338-PV1 SS-025338-PV1 SS-025338-PV1 SS-025338-PV1 SS-025338-PV1 | RIFE WY ROBUSTO RD ROWLETT AV ROWLETT AV ROWLETT AV RUSSET LEAF LN SALACOT CT SANTO RD SATANAS ST SATANAS ST SENDA LUNA LLENA SENDA LUNA LLENA SENDA LUNA LLENA SENDA LUNA LLENA SENDA LUNA LLENA SENDA MAR DE PONDERO SERENATA PL SODERBLOM CT SOUTH BROOKVILLE DR SOUTH BROOKVILLE DR SPARREN AV SPARREN AV SPARREN AV SPARREN AV | THUNDERHEAD ST ANTIGUA BL SUNDANCE AV PAGEANT AV CAROLEE AV SUNDANCE AV LA MORADA DR AERO DR PRISCILLA ST PRISCILLA ST CALLE MAR DE BALLENA VEREDA LUNA LLENA CARMEL MTN RD CARMEL MTN RD CARMEL MTN RD CARMEL MTN RD CARMEL MTN RD CARMEL MTN RD NTERMEZZO WY SODERBLOM AV SODERBLOM AV HALL MEADOW RD RAMSDELL CT ALBURY CT LINDLY CT BAVARIAN DR SPARREN CT RIFE WY THUNDERHEAD ST | DAX CT MUCHACHA WY CAROLEE AV DERON AV PAGEANT AV SEDORUS ST END TIERRASANTA BL DEL DIABLO ST PRISCILLA ST END CALLE MAR DE BALLENA VEREDA UNA LENA VEREDA UNA LENA VEREDA MAR DE PONDER END RAMSDELL CT UINDLY CT SPRING CANYON RD ALBURY CT CARMEL MTN RD BAVARIAN DR SPARREN CT RIFE WY END MENKAR RD | S 7 5 5 7 7 7 7 1 1 1 5 | Tuesday Friday Tuesday Tuesday Tuesday Tuesday Tuesday Tuesday Monday Monday Monday Monday Monday Monday Monday Tuesday Tuesday Tuesday Tuesday Tuesday Tuesday Tuesday Tuesday Tuesday Tuesday Tuesday | RANCHO PENASQUITOS TIERRASANTA RANCHO PENASQUITOS RANCHO PENASQUITOS RANCHO PENASQUITOS RANCHO PENASQUITOS TIERRASANTA TIERRASANTA TIERRASANTA RANCHO PENASQUITOS RANCHO PENASQUITOS TORREY HILLS TORREY HILLS TORREY HILLS TORREY HILLS CARMEL VALLEY UNIVERSITY MIRAMAR RANCH NORTH MIRAMAR RANCH NORTH MIRAMESQUITOS RANCHO PENASQUITOS RANCHO PENASQUITOS RANCHO PENASQUITOS RANCHO PENASQUITOS RANCHO PENASQUITOS | Residential Residential Residential Residential Residential Residential Collector Residential Residential Collector Residential |
| S2322 S2322 </td <td>SS-023200-PV1 SS-02333-PV1 SS-023657-PV1 SS-023657-PV1 SS-023657-PV1 SS-023896-PV1 SS-023896-PV1 SS-02438-PV1 SS-02438-PV1 SS-024786-PV1 SS-024766-PV1 SS-024766-PV1 SS-024766-PV1 SS-024766-PV1 SS-024790-PV1 SS-025276-PV1 SS-025276-PV1 SS-025276-PV1 SS-025276-PV1 SS-025336-PV1 SS-025337-PV1 SS-025337-PV1 SS-025337-PV1 SS-025337-PV1 SS-025337-PV1 SS-025337-PV1</td> <td>RIFE WY ROBUSTO RD ROWLETT AV ROWLETT AV ROWLETT AV RUSSET LEAF LN SALACOT CT SATANAS ST SATANAS ST SATANAS ST SENDA LUNA LLENA SENDA LUNA LLENA SENDA LUNA LLENA SENDA LUNA LLENA SENDA LUNA LLENA SENDA MAR DE PONDERO SERENATA PL SODERBLOM CT SOUTH BROOKVILLE DR SOUTH BROOKVILLE DR SOUTH BROOKVILLE DR SOUTH BROOKVILLE DR SPARREN AV SPARREN AV SPARREN AV SPARREN AV SPARREN AV SPARREN AV</td> <td>THUNDERHEAD ST ANTIGUA BL SUNDANCE AV PAGEANT AV CAROLEE AV SUNDANCE AV LA MORADA DR AERO DR PRISCILLA ST PRISCILLA ST CALLE MAR DE BALLENA VEREDA LUNA LLENA CARMEL MTN RD CARMEL MTN RD CARMEL MTN RD CARMEL MTN RD INTERMEZZO WY SODERBLOM AV HALL MEADOW RD RAMSDELL CT ALBURY CT LINDLY CT BAVARIAN DR SPARREN CT RIFE WY THUNDERHEAD ST SPARREN AV ACRUX DR</td> <td>DAX CT MUCHACHA WY CAROLEE AV DERON AV PAGEANT AV SEDORUS ST END TIERRASANTA BL DEL DIABLO ST PRISCILLA ST END CALLE MAR DE BALLENA VEREDA LUNA LLENA VEREDA LUNA LLENA VEREDA LUNA LLENA VEREDA LUNA LLENA VEREDA CANYON RD END RAMSDELL CT LINDLY CT SPRING CANYON RD ALBURY CT CARMEL MTN RD BAVARIAN DR BAVARIAN DR SPAREN CT RIFE WY END MENKAR RD ACRUX DR</td> <td>S 7 S 5 7 7 5 1 1 1 5 5 5 5 5 5 5 5 5 5 5 5 5 5 5 5 6 6</td> <td>Tuesday Friday Tuesday Tuesday Tuesday Tuesday Tuesday Tuesday Monday Monday Monday Monday Monday Monday Tuesday</td> <td>RANCHO PENASQUITOS TIERRASANTA RANCHO PENASQUITOS RANCHO PENASQUITOS RANCHO PENASQUITOS RANCHO PENASQUITOS TIERRASANTA TIERRASANTA RANCHO PENASQUITOS RANCHO PENASQUITOS TORREY HILLS TORREY HILLS TORREY HILLS TORREY HILLS CARMEL VALLEY UNIVERSITY MIRAMAR RANCH NORTH MIRAMAR RANCH NORTH RANCHO PENASQUITOS RANCHO PENASQUITOS RANCHO PENASQUITOS RANCHO PENASQUITOS RANCHO PENASQUITOS RANCHO PENASQUITOS RANCHO PENASQUITOS RANCHO PENASQUITOS RANCHO PENASQUITOS RANCHO PENASQUITOS</td> <td>Residential Residential Collector Collector Residential Local Residential R</td> | SS-023200-PV1 SS-02333-PV1 SS-023657-PV1 SS-023657-PV1 SS-023657-PV1 SS-023896-PV1 SS-023896-PV1 SS-02438-PV1 SS-02438-PV1 SS-024786-PV1 SS-024766-PV1 SS-024766-PV1 SS-024766-PV1 SS-024766-PV1 SS-024790-PV1 SS-025276-PV1 SS-025276-PV1 SS-025276-PV1 SS-025276-PV1 SS-025336-PV1 SS-025337-PV1 SS-025337-PV1 SS-025337-PV1 SS-025337-PV1 SS-025337-PV1 SS-025337-PV1 | RIFE WY ROBUSTO RD ROWLETT AV ROWLETT AV ROWLETT AV RUSSET LEAF LN SALACOT CT SATANAS ST SATANAS ST SATANAS ST SENDA LUNA LLENA SENDA LUNA LLENA SENDA LUNA LLENA SENDA LUNA LLENA SENDA LUNA LLENA SENDA MAR DE PONDERO SERENATA PL SODERBLOM CT SOUTH BROOKVILLE DR SOUTH BROOKVILLE DR SOUTH BROOKVILLE DR SOUTH BROOKVILLE DR SPARREN AV SPARREN AV SPARREN AV SPARREN AV SPARREN AV SPARREN AV | THUNDERHEAD ST ANTIGUA BL SUNDANCE AV PAGEANT AV CAROLEE AV SUNDANCE AV LA MORADA DR AERO DR PRISCILLA ST PRISCILLA ST CALLE MAR DE BALLENA VEREDA LUNA LLENA CARMEL MTN RD CARMEL MTN RD CARMEL MTN RD CARMEL MTN RD INTERMEZZO WY SODERBLOM AV HALL MEADOW RD RAMSDELL CT ALBURY CT LINDLY CT BAVARIAN DR SPARREN CT RIFE WY THUNDERHEAD ST SPARREN AV ACRUX DR | DAX CT MUCHACHA WY CAROLEE AV DERON AV PAGEANT AV SEDORUS ST END TIERRASANTA BL DEL DIABLO ST PRISCILLA ST END CALLE MAR DE BALLENA VEREDA LUNA LLENA VEREDA LUNA LLENA VEREDA LUNA LLENA VEREDA LUNA LLENA VEREDA CANYON RD END RAMSDELL CT LINDLY CT SPRING CANYON RD ALBURY CT CARMEL MTN RD BAVARIAN DR BAVARIAN DR SPAREN CT RIFE WY END MENKAR RD ACRUX DR | S 7 S 5 7 7 5 1 1 1 5 5 5 5 5 5 5 5 5 5 5 5 5 5 5 5 6 6 | Tuesday Friday Tuesday Tuesday Tuesday Tuesday Tuesday Tuesday Monday Monday Monday Monday Monday Monday Tuesday | RANCHO PENASQUITOS TIERRASANTA RANCHO PENASQUITOS RANCHO PENASQUITOS RANCHO PENASQUITOS RANCHO PENASQUITOS TIERRASANTA TIERRASANTA RANCHO PENASQUITOS RANCHO PENASQUITOS TORREY HILLS TORREY HILLS TORREY HILLS TORREY HILLS CARMEL VALLEY UNIVERSITY MIRAMAR RANCH NORTH MIRAMAR RANCH NORTH RANCHO PENASQUITOS RANCHO PENASQUITOS RANCHO PENASQUITOS RANCHO PENASQUITOS RANCHO PENASQUITOS RANCHO PENASQUITOS RANCHO PENASQUITOS RANCHO PENASQUITOS RANCHO PENASQUITOS RANCHO PENASQUITOS | Residential Collector Collector Residential Local Residential R |
| S2322 S2322 </td <td>SS-023200-PV1 SS-02333-PV1 SS-023657-PV1 SS-023657-PV1 SS-023857-PV1 SS-023896-PV1 SS-024380-PV1 SS-024380-PV1 SS-024763-PV1 SS-024765-PV1 SS-024765-PV1 SS-024765-PV1 SS-024768-PV1 SS-024768-PV1 SS-02275-PV1 SS-025275-PV1 SS-025275-PV1 SS-025233-PV1 SS-025335-PV1 SS-025337-PV1 SS-025337-PV1 SS-025337-PV1 SS-025337-PV1 SS-025337-PV1 SS-025337-PV1 SS-025337-PV1 SS-025337-PV1 SS-025337-PV1 SS-025337-PV1 SS-025337-PV1 SS-025337-PV1 SS-025337-PV1 SS-025337-PV1 SS-025337-PV1 SS-025337-PV1 SS-025337-PV1 SS-025337-PV1 SS-025335-PV1 SS-025355-PV1 SS-025356-PV1</td> <td>RIFE WY ROBUSTO RD ROWLETT AV ROWLETT AV RUSSET LEAF LN SALACOT CT SANTO RD SATANAS ST SENDA LUNA LLENA SENDA MAR DE PONDERO SERENATA PL SOUTH BROOKVILLE DR SOUTH BROOKVILLE DR SPARREN AV SPARREN AV SPARREN AV</td> <td>THUNDERHEAD ST ANTIGUA BL SUNDANCE AV PAGEANT AV CAROLEE AV SUNDANCE AV LA MORADA DR AERO DR PRISCILLA ST PRISCILLA ST CALLE MAR DE BALLENA VEREDA LUNA LLENA CARMEL MTN RD CARMEL MTN RD CARMEL MTN RD CARMEL MTN RD INTERMEZZO WY SODERBLOM AV HALL MEADOW RD RAMSDELL CT ALBURY CT LINDLY CT BAVARIAN DR SPARREN CT RIFE WY THUNDERHEAD ST SPARREN AV ACRUX DR CETUS RD AQUARIUS DR</td> <td>DAX CT MUCHACHA WY CAROLEE AV DERON AV PAGEANT AV SEDORUS ST END TIERRASANTA BL DEL DIABLO ST PRISCILLA ST END CALLE MAR DE BALLENA VEREDA LUNA LLENA VEREDA LUNA LLENA VEREDA MAR DE PONDER END END END END END CALLEMAR DE PONDER END END ALBURY CT CARMEL MTN RD BAVARIAN DR SPARREN CT RIFE WY END MENKAR RD ACRUX DR</td> <td>S 7 5 5 7 7 5 1 1 1 5 5 5 5 5 5 5 5 5 5 5 5 5 5 5 5 5 5 6 6</td> <td>Tuesday Friday Tuesday Tuesday Tuesday Tuesday Tuesday Tuesday Monday Monday Monday Monday Monday Monday Monday Tuesday</td> <td>RANCHO PENASQUITOS TIERRASANTA RANCHO PENASQUITOS RANCHO PENASQUITOS RANCHO PENASQUITOS RANCHO PENASQUITOS TIERRASANTA TIERRASANTA TIERRASANTA RANCHO PENASQUITOS TORREY HILLS TORREY HILLS TORREY HILLS TORREY HILLS CARMEL VALLEY UNIVERSITY MIRAMAR RANCH NORTH MIRAMAR RANCH NORTH MIRA MESA MIRA MESA MIRA MESA</td> <td>Residential Residential Collector Collector Residential Residential</td> | SS-023200-PV1 SS-02333-PV1 SS-023657-PV1 SS-023657-PV1 SS-023857-PV1 SS-023896-PV1 SS-024380-PV1 SS-024380-PV1 SS-024763-PV1 SS-024765-PV1 SS-024765-PV1 SS-024765-PV1 SS-024768-PV1 SS-024768-PV1 SS-02275-PV1 SS-025275-PV1 SS-025275-PV1 SS-025233-PV1 SS-025335-PV1 SS-025337-PV1 SS-025337-PV1 SS-025337-PV1 SS-025337-PV1 SS-025337-PV1 SS-025337-PV1 SS-025337-PV1 SS-025337-PV1 SS-025337-PV1 SS-025337-PV1 SS-025337-PV1 SS-025337-PV1 SS-025337-PV1 SS-025337-PV1 SS-025337-PV1 SS-025337-PV1 SS-025337-PV1 SS-025337-PV1 SS-025335-PV1 SS-025355-PV1 SS-025356-PV1 | RIFE WY ROBUSTO RD ROWLETT AV ROWLETT AV RUSSET LEAF LN SALACOT CT SANTO RD SATANAS ST SENDA LUNA LLENA SENDA MAR DE PONDERO SERENATA PL SOUTH BROOKVILLE DR SOUTH BROOKVILLE DR SPARREN AV SPARREN AV SPARREN AV | THUNDERHEAD ST ANTIGUA BL SUNDANCE AV PAGEANT AV CAROLEE AV SUNDANCE AV LA MORADA DR AERO DR PRISCILLA ST PRISCILLA ST CALLE MAR DE BALLENA VEREDA LUNA LLENA CARMEL MTN RD CARMEL MTN RD CARMEL MTN RD CARMEL MTN RD INTERMEZZO WY SODERBLOM AV HALL MEADOW RD RAMSDELL CT ALBURY CT LINDLY CT BAVARIAN DR SPARREN CT RIFE WY THUNDERHEAD ST SPARREN AV ACRUX DR CETUS RD AQUARIUS DR | DAX CT MUCHACHA WY CAROLEE AV DERON AV PAGEANT AV SEDORUS ST END TIERRASANTA BL DEL DIABLO ST PRISCILLA ST END CALLE MAR DE BALLENA VEREDA LUNA LLENA VEREDA LUNA LLENA VEREDA MAR DE PONDER END END END END END CALLEMAR DE PONDER END END ALBURY CT CARMEL MTN RD BAVARIAN DR SPARREN CT RIFE WY END MENKAR RD ACRUX DR | S 7 5 5 7 7 5 1 1 1 5 5 5 5 5 5 5 5 5 5 5 5 5 5 5 5 5 5 6 6 | Tuesday Friday Tuesday Tuesday Tuesday Tuesday Tuesday Tuesday Monday Monday Monday Monday Monday Monday Monday Tuesday | RANCHO PENASQUITOS TIERRASANTA RANCHO PENASQUITOS RANCHO PENASQUITOS RANCHO PENASQUITOS RANCHO PENASQUITOS TIERRASANTA TIERRASANTA TIERRASANTA RANCHO PENASQUITOS TORREY HILLS TORREY HILLS TORREY HILLS TORREY HILLS CARMEL VALLEY UNIVERSITY MIRAMAR RANCH NORTH MIRAMAR RANCH NORTH MIRA MESA MIRA MESA MIRA MESA | Residential Collector Collector Residential |
| S2322 S2322 </td <td>SS-023200-PV1 SS-02333-PV1 SS-023656-PV1 SS-023657-PV1 SS-023657-PV1 SS-023896-PV1 SS-023896-PV1 SS-024380-PV1 SS-024380-PV1 SS-024765-PV1 SS-024765-PV1 SS-024765-PV1 SS-024765-PV1 SS-024765-PV1 SS-024765-PV1 SS-024765-PV1 SS-02575-PV1 SS-02575-PV1 SS-025275-PV1 SS-025275-PV1 SS-025334-PV1 SS-025335-PV1 SS-025338-PV1 SS-025335-PV1 SS-025335-PV1 SS-025335-PV1 SS-025335-PV1 SS-025335-PV1 SS-025335-PV1 SS-025335-PV1 SS-025335-PV1 SS-025335-PV1 SS-025335-PV1 SS-025356-PV1 SS-025356-PV1 SS-025356-PV1</td> <td>RIFE WY ROBUSTO RD ROWLETT AV ROWLETT AV ROWLETT AV RUSSET LEAF LN SALACOT CT SANTO RD SATANAS ST SENDA LONA LLENA SENDA LUNA LLENA SENDA LUNA LLENA SENDA LUNA LLENA SENDA AURA LLENA SENDA AURA LLENA SENDA MAR DE PONDERO SERENATA PL SODERBLOM CT SOUTH BROOKVILLE DR SOUTH BROOKVILLE DR SPARREN AV SPARREN AV SPARREN AV SPARREN AV SPARREN AV SPARREN CT</td> <td>THUNDERHEAD ST ANTIGUA BL SUNDANCE AV PAGEANT AV CAROLEE AV SUNDANCE AV LA MORADA DR AERO DR PRISCILLA ST PRISCILLA ST CALLE MAR DE BALLENA VEREDA LUNA LENA CARMEL MTN RD CARMEL MTN RD INTERMEZZO WY SODERBLOM AV HALL MEADOW RD RAMSDELL CT ALBURY CT LINDLY CT BAVARIAN DR SPARREN CT RIFE WY THUNDERHEAD ST SPARREN AV ACRUX DR CETUS RD AQUARIUS DR</td> <td>DAX CT MUCHACHA WY CAROLEE AV DERON AV PAGEANT AV SEDORUS ST END TIERRASANTA BL DEL DIABLO ST PRISCILLA ST END CALLE MAR DE BALLENA VEREDA LUNA LLENA VEREDA LUNA LLENA VEREDA MAR DE PONDER END RAMSDELL CT UINDLY CT SPRING CANYON RD ALBURY CT CARMEL MTN RD BAVARIAN DR SPARREN CT RIFE WY END MENKAR RD ACRUX DR CETUS RD END</td> <td>S 7 5 5 7 7 5 1 1 1 1 5 5 5 5 5 5 5 5 5 5 5 5 5 5 5 5 6 6 6 6</td> <td>Tuesday Friday Tuesday Tuesday Tuesday Tuesday Tuesday Tuesday Monday Monday Monday Monday Monday Monday Monday Tuesday</td> <td>RANCHO PENASQUITOS TIERRASANTA RANCHO PENASQUITOS RANCHO PENASQUITOS RANCHO PENASQUITOS RANCHO PENASQUITOS TIERRASANTA TIERRASANTA TIERRASANTA RANCHO PENASQUITOS RANCHO PENASQUITOS TORREY HILLS TORREY HILLS TORREY HILLS CARMEL VALLEY UNIVERSITY MIRAMAR RANCH NORTH MIRAMAR RANCH NORTH MIRAMESA MIRA MESA MIRA MESA RANCHO PENASQUITOS</td> <td>Residential Residential Residential</td> | SS-023200-PV1 SS-02333-PV1 SS-023656-PV1 SS-023657-PV1 SS-023657-PV1 SS-023896-PV1 SS-023896-PV1 SS-024380-PV1 SS-024380-PV1 SS-024765-PV1 SS-024765-PV1 SS-024765-PV1 SS-024765-PV1 SS-024765-PV1 SS-024765-PV1 SS-024765-PV1 SS-02575-PV1 SS-02575-PV1 SS-025275-PV1 SS-025275-PV1 SS-025334-PV1 SS-025335-PV1 SS-025338-PV1 SS-025335-PV1 SS-025335-PV1 SS-025335-PV1 SS-025335-PV1 SS-025335-PV1 SS-025335-PV1 SS-025335-PV1 SS-025335-PV1 SS-025335-PV1 SS-025335-PV1 SS-025356-PV1 SS-025356-PV1 SS-025356-PV1 | RIFE WY ROBUSTO RD ROWLETT AV ROWLETT AV ROWLETT AV RUSSET LEAF LN SALACOT CT SANTO RD SATANAS ST SENDA LONA LLENA SENDA LUNA LLENA SENDA LUNA LLENA SENDA LUNA LLENA SENDA AURA LLENA SENDA AURA LLENA SENDA MAR DE PONDERO SERENATA PL SODERBLOM CT SOUTH BROOKVILLE DR SOUTH BROOKVILLE DR SPARREN AV SPARREN AV SPARREN AV SPARREN AV SPARREN AV SPARREN CT | THUNDERHEAD ST ANTIGUA BL SUNDANCE AV PAGEANT AV CAROLEE AV SUNDANCE AV LA MORADA DR AERO DR PRISCILLA ST PRISCILLA ST CALLE MAR DE BALLENA VEREDA LUNA LENA CARMEL MTN RD CARMEL MTN RD INTERMEZZO WY SODERBLOM AV HALL MEADOW RD RAMSDELL CT ALBURY CT LINDLY CT BAVARIAN DR SPARREN CT RIFE WY THUNDERHEAD ST SPARREN AV ACRUX DR CETUS RD AQUARIUS DR | DAX CT MUCHACHA WY CAROLEE AV DERON AV PAGEANT AV SEDORUS ST END TIERRASANTA BL DEL DIABLO ST PRISCILLA ST END CALLE MAR DE BALLENA VEREDA LUNA LLENA VEREDA LUNA LLENA VEREDA MAR DE PONDER END RAMSDELL CT UINDLY CT SPRING CANYON RD ALBURY CT CARMEL MTN RD BAVARIAN DR SPARREN CT RIFE WY END MENKAR RD ACRUX DR CETUS RD END | S 7 5 5 7 7 5 1 1 1 1 5 5 5 5 5 5 5 5 5 5 5 5 5 5 5 5 6 6 6 6 | Tuesday Friday Tuesday Tuesday Tuesday Tuesday Tuesday Tuesday Monday Monday Monday Monday Monday Monday Monday Tuesday | RANCHO PENASQUITOS TIERRASANTA RANCHO PENASQUITOS RANCHO PENASQUITOS RANCHO PENASQUITOS RANCHO PENASQUITOS TIERRASANTA TIERRASANTA TIERRASANTA RANCHO PENASQUITOS RANCHO PENASQUITOS TORREY HILLS TORREY HILLS TORREY HILLS CARMEL VALLEY UNIVERSITY MIRAMAR RANCH NORTH MIRAMAR RANCH NORTH MIRAMESA MIRA MESA MIRA MESA RANCHO PENASQUITOS | Residential |
| S2322 S2322 </td <td>SS-023200-PV1 SS-02333-PV1 SS-023657-PV1 SS-023657-PV1 SS-023657-PV1 SS-023657-PV1 SS-02387-PV1 SS-024387-PV1 SS-024380-PV1 SS-024765-PV1 SS-024765-PV1 SS-024765-PV1 SS-024765-PV1 SS-024765-PV1 SS-024765-PV1 SS-025157-PV1 SS-025276-PV1 SS-025276-PV1 SS-025335-PV1 SS-025335-PV1 SS-025335-PV1 SS-025335-PV1 SS-025335-PV1 SS-025335-PV1 SS-025335-PV1 SS-025335-PV1 SS-025335-PV1 SS-025335-PV1 SS-025335-PV1 SS-025335-PV1 SS-025335-PV1 SS-025335-PV1 SS-025335-PV1 SS-025335-PV1 SS-025335-PV1 SS-025335-PV1 SS-025335-PV1 SS-025355-PV1 SS-025355-PV1 SS-025355-PV1 SS-025355-PV1 SS-025355-PV1 SS-025355-PV1 SS-025351-PV1 SS-025351-PV1</td> <td>RIFE WY ROBUSTO RD ROWLETT AV ROWLETT AV ROWLETT AV ROWLETT AV ROWLETT AV SALACOT CT SATANAS ST SATANAS ST SATANAS ST SENDA LUNA LLENA SENDA MAR DE PONDERO SERENATA PL SODERBLOM CT SOUTH BROOKVILLE DR SOUTH BROOKVILLE DR SPARREN AV SPARREN AV SPARREN AV SPARREN AV SPARREN CT SPICA DR SPICA DR SPICA DR STIMSON CT</td> <td>THUNDERHEAD ST ANTIGUA BL SUNDANCE AV PAGEANT AV CAROLEE AV SUNDANCE AV LA MORADA DR AERO DR PRISCILLA ST PRISCILLA ST PRISCILLA ST CALLE MAR DE BALLENA CARMEL MTN RD CARMEL MTN RD CARMEL MTN RD CARMEL MTN RD INTERMEZZO WY SODERBLOM AV HALL MEADOW RD RAMSDELL CT ALBURY CT LINDLY CT BAVARIAN DR SPARREN CT RIFE WY THUNDERHEAD ST SPARREN AV ACRUX DR CETUS RD AQUARIUS DR TWIN TRAILS DR BEGIN</td> <td>DAX CT MUCHACHA WY CAROLEE AV DERON AV PAGEANT AV SEDORUS ST END TIERRASANTA BL DEL DIABLO ST PRISCILLA ST END CALLE MAR DE BALLENA VEREDA LUNA LENA VEREDA LUNA LENA VEREDA MAR DE PONDER END END END RAMSDELL CT LINDLY CT SPRING CANYON RD ALBURY CT CARMEL MTN RD BAVARIAN DR SPARREN CT RIFE WY END MENKAR RD MENKAR RD ACRUX DR CETUS RD END END</td> <td>S 7 5 5 7 7 7 7 1 1 1 5 5 5 5 5 5 5 5 5 5 5 5 5 5 5 5 5 6 6 6 5 5</td> <td>Tuesday Friday Tuesday Tuesday Tuesday Tuesday Tuesday Tuesday Monday Monday Monday Monday Monday Monday Monday Tuesday</td> <td>RANCHO PENASQUITOS TIERRASANTA RANCHO PENASQUITOS RANCHO PENASQUITOS RANCHO PENASQUITOS RANCHO PENASQUITOS RANCHO PENASQUITOS TIERRASANTA TIERRASANTA RANCHO PENASQUITOS RANCHO PENASQUITOS TORREY HILLS TORREY HILLS TORREY HILLS TORREY HILLS TORREY HILLS CARMEL VALLEY UNIVERSITY MIRAMAR RANCH NORTH MIRAMAR RANCH NORTH MIRAMER RANCH NORTH MIRAMER RANCH NORTH MIRAMER RANCH NORTH MIRAMER RANCH NORTH MIRAMER RANCH NORTH MIRAMER RANCH NORTH MIRA MESA MIRA MESA MIRA MESA RANCHO PENASQUITOS RANCHO PENASQUITOS RANCHO PENASQUITOS RANCHO PENASQUITOS RANCHO PENASQUITOS</td> <td>Residential Residential Residential Residential Residential Residential Residential Residential Residential Collector Residential Residential</td> | SS-023200-PV1 SS-02333-PV1 SS-023657-PV1 SS-023657-PV1 SS-023657-PV1 SS-023657-PV1 SS-02387-PV1 SS-024387-PV1 SS-024380-PV1 SS-024765-PV1 SS-024765-PV1 SS-024765-PV1 SS-024765-PV1 SS-024765-PV1 SS-024765-PV1 SS-025157-PV1 SS-025276-PV1 SS-025276-PV1 SS-025335-PV1 SS-025335-PV1 SS-025335-PV1 SS-025335-PV1 SS-025335-PV1 SS-025335-PV1 SS-025335-PV1 SS-025335-PV1 SS-025335-PV1 SS-025335-PV1 SS-025335-PV1 SS-025335-PV1 SS-025335-PV1 SS-025335-PV1 SS-025335-PV1 SS-025335-PV1 SS-025335-PV1 SS-025335-PV1 SS-025335-PV1 SS-025355-PV1 SS-025355-PV1 SS-025355-PV1 SS-025355-PV1 SS-025355-PV1 SS-025355-PV1 SS-025351-PV1 SS-025351-PV1 | RIFE WY ROBUSTO RD ROWLETT AV ROWLETT AV ROWLETT AV ROWLETT AV ROWLETT AV SALACOT CT SATANAS ST SATANAS ST SATANAS ST SENDA LUNA LLENA SENDA MAR DE PONDERO SERENATA PL SODERBLOM CT SOUTH BROOKVILLE DR SOUTH BROOKVILLE DR SPARREN AV SPARREN AV SPARREN AV SPARREN AV SPARREN CT SPICA DR SPICA DR SPICA DR STIMSON CT | THUNDERHEAD ST ANTIGUA BL SUNDANCE AV PAGEANT AV CAROLEE AV SUNDANCE AV LA MORADA DR AERO DR PRISCILLA ST PRISCILLA ST PRISCILLA ST CALLE MAR DE BALLENA CARMEL MTN RD CARMEL MTN RD CARMEL MTN RD CARMEL MTN RD INTERMEZZO WY SODERBLOM AV HALL MEADOW RD RAMSDELL CT ALBURY CT LINDLY CT BAVARIAN DR SPARREN CT RIFE WY THUNDERHEAD ST SPARREN AV ACRUX DR CETUS RD AQUARIUS DR TWIN TRAILS DR BEGIN | DAX CT MUCHACHA WY CAROLEE AV DERON AV PAGEANT AV SEDORUS ST END TIERRASANTA BL DEL DIABLO ST PRISCILLA ST END CALLE MAR DE BALLENA VEREDA LUNA LENA VEREDA LUNA LENA VEREDA MAR DE PONDER END END END RAMSDELL CT LINDLY CT SPRING CANYON RD ALBURY CT CARMEL MTN RD BAVARIAN DR SPARREN CT RIFE WY END MENKAR RD MENKAR RD ACRUX DR CETUS RD END END | S 7 5 5 7 7 7 7 1 1 1 5 5 5 5 5 5 5 5 5 5 5 5 5 5 5 5 5 6 6 6 5 5 | Tuesday Friday Tuesday Tuesday Tuesday Tuesday Tuesday Tuesday Monday Monday Monday Monday Monday Monday Monday Tuesday | RANCHO PENASQUITOS TIERRASANTA RANCHO PENASQUITOS RANCHO PENASQUITOS RANCHO PENASQUITOS RANCHO PENASQUITOS RANCHO PENASQUITOS TIERRASANTA TIERRASANTA RANCHO PENASQUITOS RANCHO PENASQUITOS TORREY HILLS TORREY HILLS TORREY HILLS TORREY HILLS TORREY HILLS CARMEL VALLEY UNIVERSITY MIRAMAR RANCH NORTH MIRAMAR RANCH NORTH MIRAMER RANCH NORTH MIRAMER RANCH NORTH MIRAMER RANCH NORTH MIRAMER RANCH NORTH MIRAMER RANCH NORTH MIRAMER RANCH NORTH MIRA MESA MIRA MESA MIRA MESA RANCHO PENASQUITOS RANCHO PENASQUITOS RANCHO PENASQUITOS RANCHO PENASQUITOS RANCHO PENASQUITOS | Residential Residential Residential Residential Residential Residential Residential Residential Residential Collector Residential |
| S2322 S2322 </td <td>SS-023200-PV1 SS-023353-PV1 SS-023656-PV1 SS-023656-PV1 SS-023857-PV1 SS-023886-PV1 SS-023886-PV1 SS-024381-PV1 SS-024381-PV1 SS-024765-PV1 SS-024767-PV1 SS-024767-PV1 SS-024767-PV1 SS-02574-PV1 SS-025274-PV1 SS-025274-PV1 SS-025274-PV1 SS-025274-PV1 SS-02533-PV1 SS-025337-PV1 SS-025337-PV1 SS-025337-PV1 SS-025335-PV1 SS-025335-PV1 SS-025356-PV1 SS-025356-PV1 SS-025356-PV1 SS-025356-PV1 SS-025361-PV1 SS-025361-PV1 SS-025361-PV1 SS-025361-PV1</td> <td>RIFE WY ROBUSTO RD ROWLETT AV ROWLETT AV RUSSET LEAF LN SALACOT CT SANTO RD SATANAS ST SATANAS ST SENDA LUNA LLENA SENDA LUNA LLENA SENDA LUNA LLENA SENDA LUNA LLENA SENDA LUNA LLENA SENDA LUNA LLENA SENDA KUNA LLENA SENDA KUNA LLENA SOUTH BROCKVILLE DR SOUTH BROCKV</td> <td>THUNDERHEAD ST ANTIGUA BL SUNDANCE AV PAGEANT AV CAROLEE AV SUNDANCE AV LA MORADA DR AERO DR PRISCILLA ST PRISCILLA ST CALLE MAR DE BALLENA VEREDA LUNA LLENA CARMEL MTN RD CARMEL MTN RD CARMEL MTN RD CARMEL MTN RD INTERMEZZO WY SODERBLOM AV HALL MEADOW RD RAMSDELL CT ALBURY CT LINDLY CT BAVARIAN DR SPARREN CT RIFE WY THUNDERHEAD ST SPARREN AV ACRUX DR CETUS RD AQUARIUS DR TWIN TRAILS DR BEGIN</td> <td>DAX CT MUCHACHA WY CAROLEE AV DERON AV PAGEANT AV SEDORUS ST END TIERRASANTA BL DEL DIABLO ST PRISCILLA ST END CALLE MAR DE BALLENA VEREDA UNA LIENA VEREDA UNA LIENA VEREDA UNA LIENA VEREDA UNA LIENA VEREDA UNA LIENA VEREDA UNA LIENA SPRING CANYON RD ALBURY CT CARMEL MTN RD BAVARIAN DR SPAREN CT RIFE WY END MENKAR RD ACRUX DR CETUS RD END TWIN TRAILS DR DALEY CENTER DR</td> <td>S 7 5 5 7 7 5 1 1 1 1 5 5 5 5 5 5 5 5 5 5 5 5 5 6 6 6 5 7</td> <td>Tuesday Friday Tuesday Tuesday Tuesday Tuesday Tuesday Tuesday Monday Monday Monday Monday Monday Monday Monday Monday Tuesday</td> <td>RANCHO PENASQUITOS TIERRASANTA RANCHO PENASQUITOS RANCHO PENASQUITOS RANCHO PENASQUITOS RANCHO PENASQUITOS TIERRASANTA TIERRASANTA TIERRASANTA RANCHO PENASQUITOS TORREY HILLS TORREY HILLS TORREY HILLS TORREY HILLS TORREY HILLS CARMEL VALLEY UNIVERSITY MIRAMAR RANCH NORTH MIRAMAR RANCH NORTH MIRAMER RANCH NORTH MIRAMAR RANCH NORTH MIRAMAR RANCH NORTH MIRAMER RANCH NORTH MIRAMER RANCH NORTH MIRAMESA MIRA MESA MIRA MESA RANCHO PENASQUITOS RANCHO PENASQUITOS RANCHO PENASQUITOS RANCHO PENASQUITOS RANCHO PENASQUITOS RANCHO PENASQUITOS</td> <td>Residential Residential Collector Residential Residential</td> | SS-023200-PV1 SS-023353-PV1 SS-023656-PV1 SS-023656-PV1 SS-023857-PV1 SS-023886-PV1 SS-023886-PV1 SS-024381-PV1 SS-024381-PV1 SS-024765-PV1 SS-024767-PV1 SS-024767-PV1 SS-024767-PV1 SS-02574-PV1 SS-025274-PV1 SS-025274-PV1 SS-025274-PV1 SS-025274-PV1 SS-02533-PV1 SS-025337-PV1 SS-025337-PV1 SS-025337-PV1 SS-025335-PV1 SS-025335-PV1 SS-025356-PV1 SS-025356-PV1 SS-025356-PV1 SS-025356-PV1 SS-025361-PV1 SS-025361-PV1 SS-025361-PV1 SS-025361-PV1 | RIFE WY ROBUSTO RD ROWLETT AV ROWLETT AV RUSSET LEAF LN SALACOT CT SANTO RD SATANAS ST SATANAS ST SENDA LUNA LLENA SENDA LUNA LLENA SENDA LUNA LLENA SENDA LUNA LLENA SENDA LUNA LLENA SENDA LUNA LLENA SENDA KUNA LLENA SENDA KUNA LLENA SOUTH BROCKVILLE DR SOUTH BROCKV | THUNDERHEAD ST ANTIGUA BL SUNDANCE AV PAGEANT AV CAROLEE AV SUNDANCE AV LA MORADA DR AERO DR PRISCILLA ST PRISCILLA ST CALLE MAR DE BALLENA VEREDA LUNA LLENA CARMEL MTN RD CARMEL MTN RD CARMEL MTN RD CARMEL MTN RD INTERMEZZO WY SODERBLOM AV HALL MEADOW RD RAMSDELL CT ALBURY CT LINDLY CT BAVARIAN DR SPARREN CT RIFE WY THUNDERHEAD ST SPARREN AV ACRUX DR CETUS RD AQUARIUS DR TWIN TRAILS DR BEGIN | DAX CT MUCHACHA WY CAROLEE AV DERON AV PAGEANT AV SEDORUS ST END TIERRASANTA BL DEL DIABLO ST PRISCILLA ST END CALLE MAR DE BALLENA VEREDA UNA LIENA VEREDA UNA LIENA VEREDA UNA LIENA VEREDA UNA LIENA VEREDA UNA LIENA VEREDA UNA LIENA SPRING CANYON RD ALBURY CT CARMEL MTN RD BAVARIAN DR SPAREN CT RIFE WY END MENKAR RD ACRUX DR CETUS RD END TWIN TRAILS DR DALEY CENTER DR | S 7 5 5 7 7 5 1 1 1 1 5 5 5 5 5 5 5 5 5 5 5 5 5 6 6 6 5 7 | Tuesday Friday Tuesday Tuesday Tuesday Tuesday Tuesday Tuesday Monday Monday Monday Monday Monday Monday Monday Monday Tuesday | RANCHO PENASQUITOS TIERRASANTA RANCHO PENASQUITOS RANCHO PENASQUITOS RANCHO PENASQUITOS RANCHO PENASQUITOS TIERRASANTA TIERRASANTA TIERRASANTA RANCHO PENASQUITOS TORREY HILLS TORREY HILLS TORREY HILLS TORREY HILLS TORREY HILLS CARMEL VALLEY UNIVERSITY MIRAMAR RANCH NORTH MIRAMAR RANCH NORTH MIRAMER RANCH NORTH MIRAMAR RANCH NORTH MIRAMAR RANCH NORTH MIRAMER RANCH NORTH MIRAMER RANCH NORTH MIRAMESA MIRA MESA MIRA MESA RANCHO PENASQUITOS RANCHO PENASQUITOS RANCHO PENASQUITOS RANCHO PENASQUITOS RANCHO PENASQUITOS RANCHO PENASQUITOS | Residential Collector Residential |
| S2322 S2322 </td <td>SS-023200-PV1 SS-02333-PV1 SS-023656-PV1 SS-023657-PV1 SS-023657-PV1 SS-023896-PV1 SS-023896-PV1 SS-024380-PV1 SS-024381-PV1 SS-024765-PV1 SS-024765-PV1 SS-024765-PV1 SS-024768-PV1 SS-024768-PV1 SS-022575-PV1 SS-025275-PV1 SS-025275-PV1 SS-025334-PV1 SS-025335-PV1 SS-025335-PV1 SS-025335-PV1 SS-025335-PV1 SS-025335-PV1 SS-025335-PV1 SS-025335-PV1 SS-025335-PV1 SS-025335-PV1 SS-025336-PV1 SS-025336-PV1 SS-025336-PV1 SS-025336-PV1 SS-025336-PV1 SS-025336-PV1 SS-025336-PV1 SS-025336-PV1 SS-025336-PV1 SS-025336-PV1 SS-025336-PV1 SS-02536-PV1 SS-025361-PV1 SS-025361-PV1 SS-025361-PV1</td> <td>RIFE WY ROBUSTO RD ROWLETT AV ROWLETT AV RUSET LEAF LN SALACOT CT SANTO RD SATANAS ST SENDA LUNA LLENA SENDA LUNA LLENA SENDA LUNA LLENA SENDA LUNA LLENA SENDA LUNA LLENA SENDA LUNA LLENA SENDA MAR DE PONDERO SERENATA PL SOUTH BROOKVILLE DR SOUTH BROOKVILLE DR SOUTH</td> <td>THUNDERHEAD ST ANTIGUA BL SUNDANCE AV PAGEANT AV CAROLEE AV SUNDANCE AV LA MORADA DR AERO DR PRISCILLA ST PRISCILLA ST CALLE MAR DE BALLENA VEREDA LUNA LLENA CARMEL MTN RD CARMEL MTN RD CARMEL MTN RD INTERMEZZO WY SODERBLOM AV HALL MEADOW RD RAMSDELL CT ALBURY CT LINDLY CT BAVVARIAN DR SPARREN CT RIFE WY THUNDERHEAD ST SPARREN AV ACRUX DR CETUS RD AQUARIUS DR TWIN TRAILS DR BEGIN WEST CANYON AV</td> <td>DAX CT MUCHACHA WY CAROLEE AV DERON AV PAGEANT AV SEDORUS ST END TIERRASANTA BL DEL DIABLO ST PRISCILLA ST END CALLE MAR DE BALLENA VEREDA LUNA LLENA VEREDA LUNA LLENA VEREDA MAR DE PONDER END END END END END CALLE MAR DE PONDER END CALLE MAR DE PONDER END SPRING CANYON RD ALBURY CT CARMEL MTN RD BAVARIAN DR SPARREN CT RIFE WY END MENKAR RD ACRUX DR CETUS RD END CETUS RD END TWIN TRAILS DR DALEY CENTER DR CARMEL MTN RD</td> <td>S 7 5 5 7 7 5 1 1 1 1 5 6 6 5 5</td> <td>Tuesday Friday Tuesday Tuesday Tuesday Tuesday Tuesday Tuesday Monday Monday Monday Monday Monday Monday Monday Tuesday</td> <td>RANCHO PENASQUITOS TIERRASANTA RANCHO PENASQUITOS RANCHO PENASQUITOS RANCHO PENASQUITOS RANCHO PENASQUITOS TIERRASANTA TIERRASANTA TIERRASANTA RANCHO PENASQUITOS RANCHO PENASQUITOS TORREY HILLS TORREY HILLS TORREY HILLS CARMEL VALLEY UNIVERSITY MIRAMAR RANCH NORTH MIRAMAR RANCH OPTH MIRAMAR RANCH OPTH MIRA MESA MIRA MESA MIRA MESA MIRA MESA MIRA MESA RANCHO PENASQUITOS RANCHO PENASQUITOS</td> <td>Residential Residential Residential</td> | SS-023200-PV1 SS-02333-PV1 SS-023656-PV1 SS-023657-PV1 SS-023657-PV1 SS-023896-PV1 SS-023896-PV1 SS-024380-PV1 SS-024381-PV1 SS-024765-PV1 SS-024765-PV1 SS-024765-PV1 SS-024768-PV1 SS-024768-PV1 SS-022575-PV1 SS-025275-PV1 SS-025275-PV1 SS-025334-PV1 SS-025335-PV1 SS-025335-PV1 SS-025335-PV1 SS-025335-PV1 SS-025335-PV1 SS-025335-PV1 SS-025335-PV1 SS-025335-PV1 SS-025335-PV1 SS-025336-PV1 SS-025336-PV1 SS-025336-PV1 SS-025336-PV1 SS-025336-PV1 SS-025336-PV1 SS-025336-PV1 SS-025336-PV1 SS-025336-PV1 SS-025336-PV1 SS-025336-PV1 SS-02536-PV1 SS-025361-PV1 SS-025361-PV1 SS-025361-PV1 | RIFE WY ROBUSTO RD ROWLETT AV ROWLETT AV RUSET LEAF LN SALACOT CT SANTO RD SATANAS ST SENDA LUNA LLENA SENDA LUNA LLENA SENDA LUNA LLENA SENDA LUNA LLENA SENDA LUNA LLENA SENDA LUNA LLENA SENDA MAR DE PONDERO SERENATA PL SOUTH BROOKVILLE DR SOUTH | THUNDERHEAD ST ANTIGUA BL SUNDANCE AV PAGEANT AV CAROLEE AV SUNDANCE AV LA MORADA DR AERO DR PRISCILLA ST PRISCILLA ST CALLE MAR DE BALLENA VEREDA LUNA LLENA CARMEL MTN RD CARMEL MTN RD CARMEL MTN RD INTERMEZZO WY SODERBLOM AV HALL MEADOW RD RAMSDELL CT ALBURY CT LINDLY CT BAVVARIAN DR SPARREN CT RIFE WY THUNDERHEAD ST SPARREN AV ACRUX DR CETUS RD AQUARIUS DR TWIN TRAILS DR BEGIN WEST CANYON AV | DAX CT MUCHACHA WY CAROLEE AV DERON AV PAGEANT AV SEDORUS ST END TIERRASANTA BL DEL DIABLO ST PRISCILLA ST END CALLE MAR DE BALLENA VEREDA LUNA LLENA VEREDA LUNA LLENA VEREDA MAR DE PONDER END END END END END CALLE MAR DE PONDER END CALLE MAR DE PONDER END SPRING CANYON RD ALBURY CT CARMEL MTN RD BAVARIAN DR SPARREN CT RIFE WY END MENKAR RD ACRUX DR CETUS RD END CETUS RD END TWIN TRAILS DR DALEY CENTER DR CARMEL MTN RD | S 7 5 5 7 7 5 1 1 1 1 5 6 6 5 5 | Tuesday Friday Tuesday Tuesday Tuesday Tuesday Tuesday Tuesday Monday Monday Monday Monday Monday Monday Monday Tuesday | RANCHO PENASQUITOS TIERRASANTA RANCHO PENASQUITOS RANCHO PENASQUITOS RANCHO PENASQUITOS RANCHO PENASQUITOS TIERRASANTA TIERRASANTA TIERRASANTA RANCHO PENASQUITOS RANCHO PENASQUITOS TORREY HILLS TORREY HILLS TORREY HILLS CARMEL VALLEY UNIVERSITY MIRAMAR RANCH NORTH MIRAMAR RANCH OPTH MIRAMAR RANCH OPTH MIRA MESA MIRA MESA MIRA MESA MIRA MESA MIRA MESA RANCHO PENASQUITOS RANCHO PENASQUITOS | Residential |
| S2322 S2322 </td <td>SS-023200-PV1 SS-02333-PV1 SS-023656-PV1 SS-023657-PV1 SS-023657-PV1 SS-023896-PV1 SS-024380-PV1 SS-024380-PV1 SS-024380-PV1 SS-024765-PV1 SS-024765-PV1 SS-024765-PV1 SS-024765-PV1 SS-02575-PV1 SS-025275-PV1 SS-025275-PV1 SS-025275-PV1 SS-025331-PV1 SS-025631-PV1 SS-025631-PV1 SS-025631-PV1 SS-025631-PV1</td> <td>RIFE WY ROBUSTO RD ROWLETT AV ROWLETT AV ROWLETT AV RUSSET LEAF LN SALACOT CT SANTO RD SATANAS ST SATANAS ST SENDA LUNA LLENA SENDA LUNA LLENA SENDA LUNA LLENA SENDA LUNA LLENA SENDA LUNA LLENA SENDA MAR DE PONDERO SERENATA PL SODERBLOM CT SOUTH BROOKVILLE DR SOUTH BROOKVILLE DR SOUTH BROOKVILLE DR SOUTH BROOKVILLE DR SOUTH BROOKVILLE DR SOUTH BROOKVILLE DR SPARREN AV SPARREN CT SPICA DR STIMSON CT STIMSON CT STIMSON CT</td> <td>THUNDERHEAD ST ANTIGUA BL SUNDANCE AV PAGEANT AV CAROLEE AV SUNDANCE AV LA MORADA DR AERO DR PRISCILLA ST PRISCILLA ST PRISCILLA ST CALLE MAR DE BALLENA VEREDA LUNA LLENA CARMEL MTN RD CARMEL MTN RD CARMEL MTN RD CARMEL MTN RD CARMEL MTN RD INTERMEZZO WY SODERBLOM AV HALL MEADOW RD RAMSDELL CT ALBURY CT LINDLY CT BAVARIAN DR SPAREN CT RIFE WY THUNDERHEAD ST SPAREN AV ACRUX DR CETUS RD AQUARIUS DR TWIN TRAILS DR BEGIN WEST CANYON AV ROWLETT AV</td> <td>DAX CT MUCHACHA WY CAROLEE AV DERON AV PAGEANT AV SEDORUS ST END TIERRASANTA BL DEL DIABLO ST PRISCILLA ST END CALLE MAR DE BALLENA VEREDA LUNA LLENA VEREDA LUNA LLENA VEREDA MAR DE PONDER END RAMSDELL CT UINDLY CT SPRING CANYON RD ALBURY CT CARMEL MTN RD BAVARIAN DR SPARREN CT RIFE WY END MENKAR RD ACRUX DR CETUS RD END END TWIN TRAILS DR DALEY CENTER DR CARMEL MTN RD</td> <td>S 7 5 5 5 7 7 5 1 1 1 1 5 5 5 5 5 5 5 5 5 6 6 6 5 7 7 5 5 5 5 5 5 5 5 6 6 5 5 5 7 5 5 7 5 5 5 5 5 5 5 6 6 7</td> <td>Tuesday Friday Tuesday Tuesday Tuesday Tuesday Tuesday Tuesday Tuesday Monday Monday Monday Monday Monday Monday Monday Tuesday</td> <td>RANCHO PENASQUITOS TIERRASANTA RANCHO PENASQUITOS RANCHO PENASQUITOS RANCHO PENASQUITOS RANCHO PENASQUITOS RANCHO PENASQUITOS TIERRASANTA TIERRASANTA RANCHO PENASQUITOS RANCHO PENASQUITOS TORREY HILLS TORREY HILLS TORREY HILLS CARMEL VALLEY UNIVERSITY MIRAMAR RANCH NORTH MIRAMAR RANCH NORTH MIRAMESA CANCHO PENASQUITOS RANCHO PENASQUITOS MIRA MESA MIRA MESA MIRA MESA RANCHO PENASQUITOS RANCHO PENASQUITOS</td> <td>Residential Residential Residential</td> | SS-023200-PV1 SS-02333-PV1 SS-023656-PV1 SS-023657-PV1 SS-023657-PV1 SS-023896-PV1 SS-024380-PV1 SS-024380-PV1 SS-024380-PV1 SS-024765-PV1 SS-024765-PV1 SS-024765-PV1 SS-024765-PV1 SS-02575-PV1 SS-025275-PV1 SS-025275-PV1 SS-025275-PV1 SS-025331-PV1 SS-025631-PV1 SS-025631-PV1 SS-025631-PV1 SS-025631-PV1 | RIFE WY ROBUSTO RD ROWLETT AV ROWLETT AV ROWLETT AV RUSSET LEAF LN SALACOT CT SANTO RD SATANAS ST SATANAS ST SENDA LUNA LLENA SENDA LUNA LLENA SENDA LUNA LLENA SENDA LUNA LLENA SENDA LUNA LLENA SENDA MAR DE PONDERO SERENATA PL SODERBLOM CT SOUTH BROOKVILLE DR SOUTH BROOKVILLE DR SOUTH BROOKVILLE DR SOUTH BROOKVILLE DR SOUTH BROOKVILLE DR SOUTH BROOKVILLE DR SPARREN AV SPARREN CT SPICA DR STIMSON CT STIMSON CT STIMSON CT | THUNDERHEAD ST ANTIGUA BL SUNDANCE AV PAGEANT AV CAROLEE AV SUNDANCE AV LA MORADA DR AERO DR PRISCILLA ST PRISCILLA ST PRISCILLA ST CALLE MAR DE BALLENA VEREDA LUNA LLENA CARMEL MTN RD CARMEL MTN RD CARMEL MTN RD CARMEL MTN RD CARMEL MTN RD INTERMEZZO WY SODERBLOM AV HALL MEADOW RD RAMSDELL CT ALBURY CT LINDLY CT BAVARIAN DR SPAREN CT RIFE WY THUNDERHEAD ST SPAREN AV ACRUX DR CETUS RD AQUARIUS DR TWIN TRAILS DR BEGIN WEST CANYON AV ROWLETT AV | DAX CT MUCHACHA WY CAROLEE AV DERON AV PAGEANT AV SEDORUS ST END TIERRASANTA BL DEL DIABLO ST PRISCILLA ST END CALLE MAR DE BALLENA VEREDA LUNA LLENA VEREDA LUNA LLENA VEREDA MAR DE PONDER END RAMSDELL CT UINDLY CT SPRING CANYON RD ALBURY CT CARMEL MTN RD BAVARIAN DR SPARREN CT RIFE WY END MENKAR RD ACRUX DR CETUS RD END END TWIN TRAILS DR DALEY CENTER DR CARMEL MTN RD | S 7 5 5 5 7 7 5 1 1 1 1 5 5 5 5 5 5 5 5 5 6 6 6 5 7 7 5 5 5 5 5 5 5 5 6 6 5 5 5 7 5 5 7 5 5 5 5 5 5 5 6 6 7 | Tuesday Friday Tuesday Tuesday Tuesday Tuesday Tuesday Tuesday Tuesday Monday Monday Monday Monday Monday Monday Monday Tuesday | RANCHO PENASQUITOS TIERRASANTA RANCHO PENASQUITOS RANCHO PENASQUITOS RANCHO PENASQUITOS RANCHO PENASQUITOS RANCHO PENASQUITOS TIERRASANTA TIERRASANTA RANCHO PENASQUITOS RANCHO PENASQUITOS TORREY HILLS TORREY HILLS TORREY HILLS CARMEL VALLEY UNIVERSITY MIRAMAR RANCH NORTH MIRAMAR RANCH NORTH MIRAMESA CANCHO PENASQUITOS RANCHO PENASQUITOS MIRA MESA MIRA MESA MIRA MESA RANCHO PENASQUITOS RANCHO PENASQUITOS | Residential |
| S2322 S2322 </td <td>SS-023200-PV1 SS-023353-PV1 SS-023656-PV1 SS-023656-PV1 SS-023657-PV1 SS-023886-PV1 SS-023886-PV1 SS-024381-PV1 SS-024381-PV1 SS-024766-PV1 SS-024767-PV1 SS-024767-PV1 SS-02577-PV1 SS-02577-PV1 SS-025274-PV1 SS-025274-PV1 SS-025335-PV1 SS-025336-PV1 SS-025335-PV1 SS-025335-PV1 SS-025335-PV1 SS-025335-PV1 SS-025335-PV1 SS-025335-PV1 SS-025335-PV1 SS-025335-PV1 SS-025631-PV1 SS-025631-PV1 SS-025631-PV1 SS-025812-PV1 SS-025812-PV1</td> <td>RIFE WY ROBUSTO RD ROWLETT AV ROWLETT AV ROWLETT AV RUSSET LEAF LN SALACOT CT SANTO RD SATANAS ST SENDA LUNA LLENA SENDA MAR DE PONDERO SERENATA PL SODERBLOM CT SOUTH BROOKVILLE DR SOUTH BROOKVILLE DR SPARREN AV SPARREN AV</td> <td>THUNDERHEAD ST ANTIGUA BL SUNDANCE AV PAGEANT AV CAROLEE AV SUNDANCE AV LA MORADA DR AERO DR PRISCILLA ST PRISCILLA ST CALLE MAR DE BALLENA VEREDA LUNA LENA CARMEL MTN RD CARMEL MTN RD SODERBLOM AV SODERBLOM AV SODERBLOM AV RAMSDELL CT ALBURY CT LINDLY CT BAVARIAN DR SPARREN CT RIFE WY THUNDERHEAD ST SPARREN AV ACRUX DR CETUS RD AQUARIUS DR TWIN TRAILS DR BEGIN WEST CANYON AV TOGAN AV ROWLETT AV</td> <td>DAX CT MUCHACHA WY CAROLEE AV DERON AV PAGEANT AV SEDORUS ST END TIERRASANTA BL DEL DIABLO ST PRISCILLA ST END CALLE MAR DE BALLENA VEREDA LUNA LIENA VEREDA LUNA LIENA VEREDA LUNA LIENA VEREDA LUNA LIENA VEREDA LUNA LIENA VEREDA LUNA LIENA SPAREN CT CALLE MAR DE PONDER END END END CALLE MAR DE PONDER END END ALBURY CT CARMEL MTN RD BAVARIAN DR SPAREN CT RIFE WY END MENKAR RD ACRUX DR CETUS RD END TWIN TRAILS DR DALEY CENTER DR CARMEL MTN RD DALEY CENTER DR CARMEL MTN RD</td> <td>S 7 5 5 7 7 5 1 1 1 1 5 5 5 5 5 5 5 5 5 6 6 6 6 5 7 5 7 5 5 5 5 5 5 5 6 6 5 7 5 5 5 5</td> <td>Tuesday Friday Tuesday Tuesday Tuesday Tuesday Tuesday Tuesday Monday Monday Monday Monday Monday Monday Monday Tuesday</td> <td>RANCHO PENASQUITOS TIERRASANTA RANCHO PENASQUITOS RANCHO PENASQUITOS RANCHO PENASQUITOS RANCHO PENASQUITOS TIERRASANTA TIERRASANTA TIERRASANTA TIERRASANTA RANCHO PENASQUITOS TORREY HILLS TORREY HILLS TORREY HILLS TORREY HILLS CARMEL VALLEY UNIVERSITY MIRAMAR RANCH NORTH MIRAMAR RANCH NORTH MIRAMESA MIRA MESA MIRA MESA MIRA MESA MIRA MESA RANCHO PENASQUITOS RANCHO PENASQUITOS RANCHO PENASQUITOS KEARNY MESA RANCHO PENASQUITOS RANCHO PENASQUITOS</td> <td>Residential Residential Residential</td> | SS-023200-PV1 SS-023353-PV1 SS-023656-PV1 SS-023656-PV1 SS-023657-PV1 SS-023886-PV1 SS-023886-PV1 SS-024381-PV1 SS-024381-PV1 SS-024766-PV1 SS-024767-PV1 SS-024767-PV1 SS-02577-PV1 SS-02577-PV1 SS-025274-PV1 SS-025274-PV1 SS-025335-PV1 SS-025336-PV1 SS-025335-PV1 SS-025335-PV1 SS-025335-PV1 SS-025335-PV1 SS-025335-PV1 SS-025335-PV1 SS-025335-PV1 SS-025335-PV1 SS-025631-PV1 SS-025631-PV1 SS-025631-PV1 SS-025812-PV1 SS-025812-PV1 | RIFE WY ROBUSTO RD ROWLETT AV ROWLETT AV ROWLETT AV RUSSET LEAF LN SALACOT CT SANTO RD SATANAS ST SENDA LUNA LLENA SENDA MAR DE PONDERO SERENATA PL SODERBLOM CT SOUTH BROOKVILLE DR SOUTH BROOKVILLE DR SPARREN AV SPARREN AV | THUNDERHEAD ST ANTIGUA BL SUNDANCE AV PAGEANT AV CAROLEE AV SUNDANCE AV LA MORADA DR AERO DR PRISCILLA ST PRISCILLA ST CALLE MAR DE BALLENA VEREDA LUNA LENA CARMEL MTN RD CARMEL MTN RD SODERBLOM AV SODERBLOM AV SODERBLOM AV RAMSDELL CT ALBURY CT LINDLY CT BAVARIAN DR SPARREN CT RIFE WY THUNDERHEAD ST SPARREN AV ACRUX DR CETUS RD AQUARIUS DR TWIN TRAILS DR BEGIN WEST CANYON AV TOGAN AV ROWLETT AV | DAX CT MUCHACHA WY CAROLEE AV DERON AV PAGEANT AV SEDORUS ST END TIERRASANTA BL DEL DIABLO ST PRISCILLA ST END CALLE MAR DE BALLENA VEREDA LUNA LIENA VEREDA LUNA LIENA VEREDA LUNA LIENA VEREDA LUNA LIENA VEREDA LUNA LIENA VEREDA LUNA LIENA SPAREN CT CALLE MAR DE PONDER END END END CALLE MAR DE PONDER END END ALBURY CT CARMEL MTN RD BAVARIAN DR SPAREN CT RIFE WY END MENKAR RD ACRUX DR CETUS RD END TWIN TRAILS DR DALEY CENTER DR CARMEL MTN RD DALEY CENTER DR CARMEL MTN RD | S 7 5 5 7 7 5 1 1 1 1 5 5 5 5 5 5 5 5 5 6 6 6 6 5 7 5 7 5 5 5 5 5 5 5 6 6 5 7 5 5 5 5 | Tuesday Friday Tuesday Tuesday Tuesday Tuesday Tuesday Tuesday Monday Monday Monday Monday Monday Monday Monday Tuesday | RANCHO PENASQUITOS TIERRASANTA RANCHO PENASQUITOS RANCHO PENASQUITOS RANCHO PENASQUITOS RANCHO PENASQUITOS TIERRASANTA TIERRASANTA TIERRASANTA TIERRASANTA RANCHO PENASQUITOS TORREY HILLS TORREY HILLS TORREY HILLS TORREY HILLS CARMEL VALLEY UNIVERSITY MIRAMAR RANCH NORTH MIRAMAR RANCH NORTH MIRAMESA MIRA MESA MIRA MESA MIRA MESA MIRA MESA RANCHO PENASQUITOS RANCHO PENASQUITOS RANCHO PENASQUITOS KEARNY MESA RANCHO PENASQUITOS RANCHO PENASQUITOS | Residential |
| S2322 S2322 </td <td>SS-023200-PV1 SS-02333-PV1 SS-023657-PV1 SS-023657-PV1 SS-023857-PV1 SS-023896-PV1 SS-024380-PV1 SS-024380-PV1 SS-024381-PV1 SS-024765-PV1 SS-024765-PV1 SS-024765-PV1 SS-024765-PV1 SS-024768-PV1 SS-024768-PV1 SS-02575-PV1 SS-025275-PV1 SS-025275-PV1 SS-025334-PV1 SS-025335-PV1 SS-025331-PV1 SS-025811-PV1 SS-025811-PV1 SS-025812-PV1 SS-025812-PV1 SS-025812-PV1</td> <td>RIFE WY ROBUSTO RD ROWLETT AV ROWLETT AV RUSSET LEAF LN SALACOT CT SANTO RD SATANAS ST SENDA LUNA LLENA SENDA LUNA LLENA SOUTH BROOKVILLE DR SOUTH BROOKVILLE DR SUNDACE AV SUNDANCE AV SUNDANCE AV SUNDANCE AV</td> <td>THUNDERHEAD ST ANTIGUA BL SUNDANCE AV PAGEANT AV CAROLEE AV SUNDANCE AV LA MORADA DR AERO DR PRISCILLA ST PRISCILLA ST CALLE MAR DE BALLENA VEREDA LUNA LLENA CARMEL MTN RD CARMEL MTN RD CARMEL MTN RD INTERMEZZO WY SODERBLOM AV HALL MEADOW RD RAMSDELL CT ALBURY CT LINDLY CT BAVARIAN DR SPARREN CT RIFE WY THUNDERHEAD ST SPARREN AV ACRUX DR CETUS RD AQUARIUS DR TWIN TRAILS DR BEGIN WEST CANYON AV TOGAN AV ROWLETT AV SUNDANCE CT</td> <td>DAX CT MUCHACHA WY CAROLEE AV DERON AV PAGEANT AV SEDORUS ST END TIERRASANTA BL DEL DIABLO ST PRISCILLA ST END CALLE MAR DE BALLENA VEREDA LUNA LLENA VEREDA LUNA LLENA VEREDA MAR DE PONDER END END END END END ALBURY CT SPRING CANYON RD ALBURY CT CARMEL MTN RD BAVARIAN DR SPAREN CT RIFE WY END MENKAR RD ACRUX DR CETUS RD END TWIN TRAILS DR DALEY CENTER DR CARMEL MTN RD TOGAN AV ROWLETT AV</td> <td>S 7 5 5 7 7 5 1 1 1 1 5</td> <td>Tuesday Friday Tuesday Tuesday Tuesday Tuesday Tuesday Tuesday Monday Monday Monday Monday Monday Monday Monday Tuesday</td> <td>RANCHO PENASQUITOS TIERRASANTA RANCHO PENASQUITOS RANCHO PENASQUITOS RANCHO PENASQUITOS RANCHO PENASQUITOS TIERRASANTA TIERRASANTA TIERRASANTA RANCHO PENASQUITOS TORREY HILLS TORREY HILLS TORREY HILLS TORREY HILLS TORREY HILLS CARMEL VALLEY UNIVERSITY MIRAMAR RANCH NORTH MIRAMAR RANCH NORTH MIRA MESA MIRA MESA MIRA MESA MIRA MESA MIRA MESA RANCHO PENASQUITOS RANCHO PENASQUITOS</td> <td>Residential Residential Residential</td> | SS-023200-PV1 SS-02333-PV1 SS-023657-PV1 SS-023657-PV1 SS-023857-PV1 SS-023896-PV1 SS-024380-PV1 SS-024380-PV1 SS-024381-PV1 SS-024765-PV1 SS-024765-PV1 SS-024765-PV1 SS-024765-PV1 SS-024768-PV1 SS-024768-PV1 SS-02575-PV1 SS-025275-PV1 SS-025275-PV1 SS-025334-PV1 SS-025335-PV1 SS-025331-PV1 SS-025811-PV1 SS-025811-PV1 SS-025812-PV1 SS-025812-PV1 SS-025812-PV1 | RIFE WY ROBUSTO RD ROWLETT AV ROWLETT AV RUSSET LEAF LN SALACOT CT SANTO RD SATANAS ST SENDA LUNA LLENA SENDA LUNA LLENA SOUTH BROOKVILLE DR SOUTH BROOKVILLE DR SUNDACE AV SUNDANCE AV SUNDANCE AV SUNDANCE AV | THUNDERHEAD ST ANTIGUA BL SUNDANCE AV PAGEANT AV CAROLEE AV SUNDANCE AV LA MORADA DR AERO DR PRISCILLA ST PRISCILLA ST CALLE MAR DE BALLENA VEREDA LUNA LLENA CARMEL MTN RD CARMEL MTN RD CARMEL MTN RD INTERMEZZO WY SODERBLOM AV HALL MEADOW RD RAMSDELL CT ALBURY CT LINDLY CT BAVARIAN DR SPARREN CT RIFE WY THUNDERHEAD ST SPARREN AV ACRUX DR CETUS RD AQUARIUS DR TWIN TRAILS DR BEGIN WEST CANYON AV TOGAN AV ROWLETT AV SUNDANCE CT | DAX CT MUCHACHA WY CAROLEE AV DERON AV PAGEANT AV SEDORUS ST END TIERRASANTA BL DEL DIABLO ST PRISCILLA ST END CALLE MAR DE BALLENA VEREDA LUNA LLENA VEREDA LUNA LLENA VEREDA MAR DE PONDER END END END END END ALBURY CT SPRING CANYON RD ALBURY CT CARMEL MTN RD BAVARIAN DR SPAREN CT RIFE WY END MENKAR RD ACRUX DR CETUS RD END TWIN TRAILS DR DALEY CENTER DR CARMEL MTN RD TOGAN AV ROWLETT AV | S 7 5 5 7 7 5 1 1 1 1 5 | Tuesday Friday Tuesday Tuesday Tuesday Tuesday Tuesday Tuesday Monday Monday Monday Monday Monday Monday Monday Tuesday | RANCHO PENASQUITOS TIERRASANTA RANCHO PENASQUITOS RANCHO PENASQUITOS RANCHO PENASQUITOS RANCHO PENASQUITOS TIERRASANTA TIERRASANTA TIERRASANTA RANCHO PENASQUITOS TORREY HILLS TORREY HILLS TORREY HILLS TORREY HILLS TORREY HILLS CARMEL VALLEY UNIVERSITY MIRAMAR RANCH NORTH MIRAMAR RANCH NORTH MIRA MESA MIRA MESA MIRA MESA MIRA MESA MIRA MESA RANCHO PENASQUITOS RANCHO PENASQUITOS | Residential |
| S2322 S2322 </td <td>SS-023200-PV1 SS-02333-PV1 SS-023656-PV1 SS-023657-PV1 SS-023657-PV1 SS-023896-PV1 SS-023896-PV1 SS-024381-PV1 SS-024381-PV1 SS-024765-PV1 SS-024765-PV1 SS-024765-PV1 SS-024765-PV1 SS-024765-PV1 SS-024765-PV1 SS-024765-PV1 SS-02575-PV1 SS-025275-PV1 SS-025275-PV1 SS-025275-PV1 SS-025275-PV1 SS-025336-PV1 SS-025336-PV1 SS-025336-PV1 SS-025336-PV1 SS-025336-PV1 SS-025336-PV1 SS-025336-PV1 SS-025336-PV1 SS-025336-PV1 SS-025336-PV1 SS-025338-PV1 SS-025336-PV1 SS-025338-PV1 SS-025334-PV1 SS-025334-PV1 SS-025334-PV1 SS-025341-PV1 SS-025811-PV1 SS-025811-PV1 SS-025811-PV1 SS-025811-PV1 SS-025811-PV1 SS-025811-PV1 SS-025811-PV1</td> <td>RIFE WY ROBUSTO RD ROWLETT AV ROWLETT AV ROWLETT AV RUSSET LEAF LN SALACOT CT SANTO RD SATANAS ST SENDA LONA LLENA SENDA LUNA LLENA SENDA LUNA LLENA SENDA LUNA LLENA SENDA AURA LENA SENDA AURA LENA SENDA AURA DE PONDERO SERENATA PL SOUTH BROOKVILLE DR SOUTH BROOKVILLE DR SUNDANCE AV SUNDANCE AV SUNDANCE AV SUNDANCE AV</td> <td>THUNDERHEAD ST ANTIGUA BL SUNDANCE AV PAGEANT AV CAROLEE AV SUNDANCE AV LA MORADA DR AERO DR PRISCILLA ST PRISCILLA ST CALLE MAR DE BALLENA VEREDA LUNA LENA CARMEL MTN RD CARMEL MTN RD CARMEL MTN RD INTERMEZZO WY SODERBLOM AV HALL MEADOW RD RAMSDELL CT ALBURY CT LINDLY CT BAVARIAN DR SPARREN CT RIFE WY THUNDERHEAD ST SPARREN AV ACRUX DR CETUS RD AQUARIUS DR TWIN TRAILS DR BEGIN WEST CANYON AV TOGAN AV ROWLETT AV SUNDANCE CT DERON AV</td> <td>DAX CT MUCHACHA WY CAROLEE AV DERON AV PAGEANT AV SEDORUS ST END TIERRASANTA BL DEL DIABLO ST PRISCILLA ST END CALLE MAR DE BALLENA VEREDA LUNA LLENA VEREDA LUNA LLENA VEREDA MAR DE PONDER END RAMSDELL CT UINDLY CT SPRING CANYON RD ALBURY CT CARMEL MTN RD BAVARIAN DR SPARREN CT RIFE WY END MENKAR RD ACRUX DR CETUS RD END TWIN TRAILS DR DALEY CENTER DR CARMEL MTN RD TOGAN AV ROWLETT AV SUNDANCE CT</td> <td>S 7 5 5 7 7 5 1 1 1 1 5</td> <td>Tuesday Friday Tuesday Tuesday Tuesday Tuesday Tuesday Tuesday Monday Monday Monday Monday Monday Monday Monday Tuesday</td> <td>RANCHO PENASQUITOS TIERRASANTA RANCHO PENASQUITOS RANCHO PENASQUITOS RANCHO PENASQUITOS RANCHO PENASQUITOS TIERRASANTA TIERRASANTA TIERRASANTA TIERRASANTA RANCHO PENASQUITOS RANCHO PENASQUITOS TORREY HILLS TORREY HILLS TORREY HILLS CARMEL VALLEY UNIVERSITY MIRAMAR RANCH NORTH MIRAMAR RANCH NORTH MIRAMESA RANCHO PENASQUITOS RANCHO PENASQUITOS</td> <td>Residential Residential Residential</td> | SS-023200-PV1 SS-02333-PV1 SS-023656-PV1 SS-023657-PV1 SS-023657-PV1 SS-023896-PV1 SS-023896-PV1 SS-024381-PV1 SS-024381-PV1 SS-024765-PV1 SS-024765-PV1 SS-024765-PV1 SS-024765-PV1 SS-024765-PV1 SS-024765-PV1 SS-024765-PV1 SS-02575-PV1 SS-025275-PV1 SS-025275-PV1 SS-025275-PV1 SS-025275-PV1 SS-025336-PV1 SS-025336-PV1 SS-025336-PV1 SS-025336-PV1 SS-025336-PV1 SS-025336-PV1 SS-025336-PV1 SS-025336-PV1 SS-025336-PV1 SS-025336-PV1 SS-025338-PV1 SS-025336-PV1 SS-025338-PV1 SS-025334-PV1 SS-025334-PV1 SS-025334-PV1 SS-025341-PV1 SS-025811-PV1 SS-025811-PV1 SS-025811-PV1 SS-025811-PV1 SS-025811-PV1 SS-025811-PV1 SS-025811-PV1 | RIFE WY ROBUSTO RD ROWLETT AV ROWLETT AV ROWLETT AV RUSSET LEAF LN SALACOT CT SANTO RD SATANAS ST SENDA LONA LLENA SENDA LUNA LLENA SENDA LUNA LLENA SENDA LUNA LLENA SENDA AURA LENA SENDA AURA LENA SENDA AURA DE PONDERO SERENATA PL SOUTH BROOKVILLE DR SOUTH BROOKVILLE DR SUNDANCE AV SUNDANCE AV SUNDANCE AV SUNDANCE AV | THUNDERHEAD ST ANTIGUA BL SUNDANCE AV PAGEANT AV CAROLEE AV SUNDANCE AV LA MORADA DR AERO DR PRISCILLA ST PRISCILLA ST CALLE MAR DE BALLENA VEREDA LUNA LENA CARMEL MTN RD CARMEL MTN RD CARMEL MTN RD INTERMEZZO WY SODERBLOM AV HALL MEADOW RD RAMSDELL CT ALBURY CT LINDLY CT BAVARIAN DR SPARREN CT RIFE WY THUNDERHEAD ST SPARREN AV ACRUX DR CETUS RD AQUARIUS DR TWIN TRAILS DR BEGIN WEST CANYON AV TOGAN AV ROWLETT AV SUNDANCE CT DERON AV | DAX CT MUCHACHA WY CAROLEE AV DERON AV PAGEANT AV SEDORUS ST END TIERRASANTA BL DEL DIABLO ST PRISCILLA ST END CALLE MAR DE BALLENA VEREDA LUNA LLENA VEREDA LUNA LLENA VEREDA MAR DE PONDER END RAMSDELL CT UINDLY CT SPRING CANYON RD ALBURY CT CARMEL MTN RD BAVARIAN DR SPARREN CT RIFE WY END MENKAR RD ACRUX DR CETUS RD END TWIN TRAILS DR DALEY CENTER DR CARMEL MTN RD TOGAN AV ROWLETT AV SUNDANCE CT | S 7 5 5 7 7 5 1 1 1 1 5 | Tuesday Friday Tuesday Tuesday Tuesday Tuesday Tuesday Tuesday Monday Monday Monday Monday Monday Monday Monday Tuesday | RANCHO PENASQUITOS TIERRASANTA RANCHO PENASQUITOS RANCHO PENASQUITOS RANCHO PENASQUITOS RANCHO PENASQUITOS TIERRASANTA TIERRASANTA TIERRASANTA TIERRASANTA RANCHO PENASQUITOS RANCHO PENASQUITOS TORREY HILLS TORREY HILLS TORREY HILLS CARMEL VALLEY UNIVERSITY MIRAMAR RANCH NORTH MIRAMAR RANCH NORTH MIRAMESA RANCHO PENASQUITOS RANCHO PENASQUITOS | Residential |
| S2322 S2322 </td <td>SS-023200-PV1 SS-02333-PV1 SS-023657-PV1 SS-023657-PV1 SS-023657-PV1 SS-023657-PV1 SS-02380-PV1 SS-024380-PV1 SS-024380-PV1 SS-024765-PV1 SS-024765-PV1 SS-024765-PV1 SS-024765-PV1 SS-024765-PV1 SS-024765-PV1 SS-02575-PV1 SS-02575-PV1 SS-025275-PV1 SS-025335-PV1 SS-02531-PV1 SS-025631-PV1 SS-025812-PV1 SS-025812-PV1 SS-025812-PV1 SS-025812-PV1 SS-025812-PV1 SS-025813-PV1</td> <td>RIFE WY ROBUSTO RD ROWLETT AV ROWLETT AV ROWLETT AV ROWLETT AV RUSSET LEAF LN SALACOT CT SANTO RD SATANAS ST SATANAS ST SENDA LUNA LLENA SENDA MAR DE PONDERO SERENATA PL SODERBLOM CT SOUTH BROOKVILLE DR SOUTH BROOKVILLE DR SUNDANCE AV SUNDANCE AV SUNDANCE AV SUNDANCE AV SUNDANCE AV SUNDANCE AV</td> <td>THUNDERHEAD ST ANTIGUA BL SUNDANCE AV PAGEANT AV CAROLEE AV SUNDANCE AV LA MORADA DR AERO DR PRISCILLA ST PRISCILLA ST CALLE MAR DE BALLENA VEREDA LUNA LLENA CARMEL MTN RD CARMEL MTN RD CARMEL MTN RD CARMEL MTN RD INTERMEZZO WY SODERBLOM AV HALL MEADOW RD RAMSDELL CT ALBURY CT LINDLY CT BAVARIAN DR SPAREN AV ACRUX DR CETUS RD AQUARIUS DR TWIN TRAILS DR BEGIN WEST CANYON AV TOGAN AV ROWLETT AV SUNDANCE CT DERON AV TWIN TRAILS DR</td> <td>DAX CT MUCHACHA WY CAROLEE AV DERON AV PAGEANT AV SEDORUS ST END TIERRASANTA BL DEL DIABLO ST PRISCILLA ST END CALLE MAR DE BALLENA VEREDA LUNA LLENA VEREDA LUNA LLENA VEREDA LUNA LLENA VEREDA LUNA LLENA VEREDA LUNA LLENA VEREDA CAROLENA END END END END SPAIRS CANYON RD ALBURY CT CARMEL MTN RD BAVARIAN DR BAVARIAN DR BAVARIAN DR BAVARIAN DR SPAREN CT RIFE WY END MENKAR RD ACRUX DR CETUS RD END TWIN TRAILS DR DALEY CENTER DR CARMEL MTIN RD TOGAN AV ROWLETT AV SUNDANCE CT DERON AV IRELAND LN</td> <td>S 7 5 5 5 7 7 7 7 7 7 7 7 7 7 7 7 7 7 7 7 7 7 7 5</td> <td>Tuesday Friday Tuesday Tuesday Tuesday Tuesday Tuesday Tuesday Monday Monday Monday Monday Monday Monday Monday Tuesday</td> <td>RANCHO PENASQUITOS TIERRASANTA RANCHO PENASQUITOS RANCHO PENASQUITOS RANCHO PENASQUITOS RANCHO PENASQUITOS RANCHO PENASQUITOS RANCHO PENASQUITOS RANCHO PENASQUITOS TORREY HILLS TORREY HILLS TORREY HILLS TORREY HILLS TORREY HILLS CARMEL VALLEY UNIVERSITY MIRAMAR RANCH NORTH MIRAMAR RANCH NORTH MIRAMER RANCH ORTH MIRAMER RANCH ORTH MIRAMESA CANCHO PENASQUITOS RANCHO PENASQUITOS</td> <td>Residential Residential Residential</td> | SS-023200-PV1 SS-02333-PV1 SS-023657-PV1 SS-023657-PV1 SS-023657-PV1 SS-023657-PV1 SS-02380-PV1 SS-024380-PV1 SS-024380-PV1 SS-024765-PV1 SS-024765-PV1 SS-024765-PV1 SS-024765-PV1 SS-024765-PV1 SS-024765-PV1 SS-02575-PV1 SS-02575-PV1 SS-025275-PV1 SS-025335-PV1 SS-02531-PV1 SS-025631-PV1 SS-025812-PV1 SS-025812-PV1 SS-025812-PV1 SS-025812-PV1 SS-025812-PV1 SS-025813-PV1 | RIFE WY ROBUSTO RD ROWLETT AV ROWLETT AV ROWLETT AV ROWLETT AV RUSSET LEAF LN SALACOT CT SANTO RD SATANAS ST SATANAS ST SENDA LUNA LLENA SENDA MAR DE PONDERO SERENATA PL SODERBLOM CT SOUTH BROOKVILLE DR SOUTH BROOKVILLE DR SUNDANCE AV SUNDANCE AV SUNDANCE AV SUNDANCE AV SUNDANCE AV SUNDANCE AV | THUNDERHEAD ST ANTIGUA BL SUNDANCE AV PAGEANT AV CAROLEE AV SUNDANCE AV LA MORADA DR AERO DR PRISCILLA ST PRISCILLA ST CALLE MAR DE BALLENA VEREDA LUNA LLENA CARMEL MTN RD CARMEL MTN RD CARMEL MTN RD CARMEL MTN RD INTERMEZZO WY SODERBLOM AV HALL MEADOW RD RAMSDELL CT ALBURY CT LINDLY CT BAVARIAN DR SPAREN AV ACRUX DR CETUS RD AQUARIUS DR TWIN TRAILS DR BEGIN WEST CANYON AV TOGAN AV ROWLETT AV SUNDANCE CT DERON AV TWIN TRAILS DR | DAX CT MUCHACHA WY CAROLEE AV DERON AV PAGEANT AV SEDORUS ST END TIERRASANTA BL DEL DIABLO ST PRISCILLA ST END CALLE MAR DE BALLENA VEREDA LUNA LLENA VEREDA LUNA LLENA VEREDA LUNA LLENA VEREDA LUNA LLENA VEREDA LUNA LLENA VEREDA CAROLENA END END END END SPAIRS CANYON RD ALBURY CT CARMEL MTN RD BAVARIAN DR BAVARIAN DR BAVARIAN DR BAVARIAN DR SPAREN CT RIFE WY END MENKAR RD ACRUX DR CETUS RD END TWIN TRAILS DR DALEY CENTER DR CARMEL MTIN RD TOGAN AV ROWLETT AV SUNDANCE CT DERON AV IRELAND LN | S 7 5 5 5 7 7 7 7 7 7 7 7 7 7 7 7 7 7 7 7 7 7 7 5 | Tuesday Friday Tuesday Tuesday Tuesday Tuesday Tuesday Tuesday Monday Monday Monday Monday Monday Monday Monday Tuesday | RANCHO PENASQUITOS TIERRASANTA RANCHO PENASQUITOS RANCHO PENASQUITOS RANCHO PENASQUITOS RANCHO PENASQUITOS RANCHO PENASQUITOS RANCHO PENASQUITOS RANCHO PENASQUITOS TORREY HILLS TORREY HILLS TORREY HILLS TORREY HILLS TORREY HILLS CARMEL VALLEY UNIVERSITY MIRAMAR RANCH NORTH MIRAMAR RANCH NORTH MIRAMER RANCH ORTH MIRAMER RANCH ORTH MIRAMESA CANCHO PENASQUITOS RANCHO PENASQUITOS | Residential |
| S2322 S2322 </td <td>SS-023200-PV1 SS-02333-PV1 SS-023657-PV1 SS-023657-PV1 SS-023857-PV1 SS-023896-PV1 SS-024380-PV1 SS-024380-PV1 SS-024381-PV1 SS-024765-PV1 SS-024765-PV1 SS-024765-PV1 SS-024765-PV1 SS-024768-PV1 SS-024768-PV1 SS-025275-PV1 SS-025275-PV1 SS-025275-PV1 SS-025275-PV1 SS-025337-PV1 SS-025337-PV1 SS-025337-PV1 SS-025337-PV1 SS-025337-PV1 SS-025337-PV1 SS-025337-PV1 SS-025337-PV1 SS-025337-PV1 SS-025337-PV1 SS-025337-PV1 SS-025337-PV1 SS-025337-PV1 SS-025337-PV1 SS-025337-PV1 SS-025337-PV1 SS-025337-PV1 SS-025337-PV1 SS-02531-PV1 SS-025811-PV1 SS-025813-PV1 SS-025813-PV1 SS-025813-PV1 SS-025813-PV1 SS-025815-PV1 SS-025815-PV1 SS-025815-PV1 SS-025815-PV1</td> <td>RIFE WY ROBUSTO RD ROWLETT AV ROWLETT AV RUSSET LEAF LN SALACOT CT SANTO RD SATANAS ST SENDA LUNA LLENA SENDA MAR DE PONDERO SERENATA PL SOUTH BROOKVILLE DR SOUTH BROOKVILLE DR SUNDANCE AV SUNDANCE AV SUNDANCE AV SUNDANCE AV SUNDANCE AV SUNDANCE AV SUNDANCE AV</td> <td>THUNDERHEAD ST ANTIGUA BL SUNDANCE AV PAGEANT AV CAROLEE AV SUNDANCE AV LA MORADA DR AERO DR PRISCILLA ST PRISCILLA ST CALLE MAR DE BALLENA VEREDA LUNA LLENA CARMEL MTN RD CARMEL MTN RD CETUS RD AQUARIUS DR TWIN TRAILS DR BEGIN WEST CANYON AV TOGAN AV ROWLETT AV SUNDANCE CT DERON AC SIELAND LN</td> <td>DAX CT MUCHACHA WY CAROLEE AV DERON AV PAGEANT AV SEDORUS ST END TIERRASANTA BL DEL DIABLO ST PRISCILLA ST END CALLE MAR DE BALLENA VEREDA LUNA LLENA VEREDA LUNA LLENA VEREDA LUNA LLENA VEREDA MAR DE PONDER END END END KAMSDELL CT LINDLY CT SPRING CANYON RD ALBURY CT CARMEL MTN RD BAVARIAN DR SPAREN CT RIFE WY END MENKAR RD ACRUX DR CETUS RD END TWIN TRAILS DR DALEY CENTER DR CARMEL MTN RD TOGAN AV ROWLETT AV SUNDANCE CT DERON AV RUSSET LEAF LN</td> <td>S 7 5 5 7 7 5 1 1 1 1 5 5 5 5 5 5 5 5 5 6 6 6 6 5</td> <td>Tuesday Friday Tuesday Tuesday Tuesday Tuesday Tuesday Tuesday Monday Monday Monday Monday Monday Monday Monday Tuesday</td> <td>RANCHO PENASQUITOS TIERRASANTA RANCHO PENASQUITOS RANCHO PENASQUITOS RANCHO PENASQUITOS RANCHO PENASQUITOS TIERRASANTA TIERRASANTA TIERRASANTA RANCHO PENASQUITOS TORREY HILLS TORREY HILLS TORREY HILLS TORREY HILLS TORREY HILLS CARMEL VALLEY UNIVERSITY MIRAMAR RANCH NORTH MIRAMAR RANCH NORTH MIRAMESA MIRA MESA MIRA MESA MIRA MESA MIRA MESA RANCHO PENASQUITOS RANCHO PENASQUITOS</td> <td>Residential Residential Residential</td> | SS-023200-PV1 SS-02333-PV1 SS-023657-PV1 SS-023657-PV1 SS-023857-PV1 SS-023896-PV1 SS-024380-PV1 SS-024380-PV1 SS-024381-PV1 SS-024765-PV1 SS-024765-PV1 SS-024765-PV1 SS-024765-PV1 SS-024768-PV1 SS-024768-PV1 SS-025275-PV1 SS-025275-PV1 SS-025275-PV1 SS-025275-PV1 SS-025337-PV1 SS-025337-PV1 SS-025337-PV1 SS-025337-PV1 SS-025337-PV1 SS-025337-PV1 SS-025337-PV1 SS-025337-PV1 SS-025337-PV1 SS-025337-PV1 SS-025337-PV1 SS-025337-PV1 SS-025337-PV1 SS-025337-PV1 SS-025337-PV1 SS-025337-PV1 SS-025337-PV1 SS-025337-PV1 SS-02531-PV1 SS-025811-PV1 SS-025813-PV1 SS-025813-PV1 SS-025813-PV1 SS-025813-PV1 SS-025815-PV1 SS-025815-PV1 SS-025815-PV1 SS-025815-PV1 | RIFE WY ROBUSTO RD ROWLETT AV ROWLETT AV RUSSET LEAF LN SALACOT CT SANTO RD SATANAS ST SENDA LUNA LLENA SENDA MAR DE PONDERO SERENATA PL SOUTH BROOKVILLE DR SOUTH BROOKVILLE DR SUNDANCE AV SUNDANCE AV SUNDANCE AV SUNDANCE AV SUNDANCE AV SUNDANCE AV SUNDANCE AV | THUNDERHEAD ST ANTIGUA BL SUNDANCE AV PAGEANT AV CAROLEE AV SUNDANCE AV LA MORADA DR AERO DR PRISCILLA ST PRISCILLA ST CALLE MAR DE BALLENA VEREDA LUNA LLENA CARMEL MTN RD CARMEL MTN RD CETUS RD AQUARIUS DR TWIN TRAILS DR BEGIN WEST CANYON AV TOGAN AV ROWLETT AV SUNDANCE CT DERON AC SIELAND LN | DAX CT MUCHACHA WY CAROLEE AV DERON AV PAGEANT AV SEDORUS ST END TIERRASANTA BL DEL DIABLO ST PRISCILLA ST END CALLE MAR DE BALLENA VEREDA LUNA LLENA VEREDA LUNA LLENA VEREDA LUNA LLENA VEREDA MAR DE PONDER END END END KAMSDELL CT LINDLY CT SPRING CANYON RD ALBURY CT CARMEL MTN RD BAVARIAN DR SPAREN CT RIFE WY END MENKAR RD ACRUX DR CETUS RD END TWIN TRAILS DR DALEY CENTER DR CARMEL MTN RD TOGAN AV ROWLETT AV SUNDANCE CT DERON AV RUSSET LEAF LN | S 7 5 5 7 7 5 1 1 1 1 5 5 5 5 5 5 5 5 5 6 6 6 6 5 | Tuesday Friday Tuesday Tuesday Tuesday Tuesday Tuesday Tuesday Monday Monday Monday Monday Monday Monday Monday Tuesday | RANCHO PENASQUITOS TIERRASANTA RANCHO PENASQUITOS RANCHO PENASQUITOS RANCHO PENASQUITOS RANCHO PENASQUITOS TIERRASANTA TIERRASANTA TIERRASANTA RANCHO PENASQUITOS TORREY HILLS TORREY HILLS TORREY HILLS TORREY HILLS TORREY HILLS CARMEL VALLEY UNIVERSITY MIRAMAR RANCH NORTH MIRAMAR RANCH NORTH MIRAMESA MIRA MESA MIRA MESA MIRA MESA MIRA MESA RANCHO PENASQUITOS RANCHO PENASQUITOS | Residential |
| S2322 S2322 </td <td>SS-023200-PV1 SS-02333-PV1 SS-023656-PV1 SS-023657-PV1 SS-023657-PV1 SS-023896-PV1 SS-023896-PV1 SS-024380-PV1 SS-024381-PV1 SS-024765-PV1 SS-024765-PV1 SS-024765-PV1 SS-024765-PV1 SS-024765-PV1 SS-024765-PV1 SS-02575-PV1 SS-02575-PV1 SS-025337-PV1 SS-025337-PV1 SS-025337-PV1 SS-025337-PV1 SS-025335-PV1 SS-025335-PV1 SS-025335-PV1 SS-025335-PV1 SS-025336-PV1 SS-025336-PV1 SS-025336-PV1 SS-025336-PV1 SS-025336-PV1 SS-025336-PV1 SS-025336-PV1 SS-025336-PV1 SS-025331-PV1 SS-025331-PV1 SS-025331-PV1 SS-025331-PV1 SS-025331-PV1 SS-02531-PV1 SS-025814-PV1</td> <td>RIFE WY ROBUSTO RD ROWLETT AV ROWLETT AV ROWLETT AV RUSSET LEAF LN SALACOT CT SANTO RD SATANAS ST SENDA LUNA LLENA SENDA LUNA LLENA SENDA LUNA LLENA SENDA LUNA LLENA SENDA LUNA LLENA SENDA ROPORT SENDA NAR DE PONDERO SERENATA PL SOUTH BROOKVILLE DR SOUTH BROOKVILLE DR SUTH BROOKVILLE DR SUTH BROOKVILLE DR SUTH BROOKVILLE DR SUTH BROOKVILLE DR SUTH BROOKVILLE DR SUNTH BROOKVILLE DR SUNTH BROOKVILLE DR SUNTH BROOKVILLE DR SUNTH BROOKVILLE DR SUNDANCE AV SUNDANCE AV SUNDANCE AV SUNDANCE AV SUNDANCE AV</td> <td>THUNDERHEAD ST ANTIGUA BL SUNDANCE AV PAGEANT AV CAROLEE AV SUNDANCE AV LA MORADA DR AERO DR PRISCILLA ST PRISCILLA ST CALLE MAR DE BALLENA VEREDA LUNA LENA CARMEL MTN RD CARMEL MTN RD CARMEL MTN RD INTERMEZZO WY SODERBLOM AV HALL MEADOW RD RAMSDELL CT ALBURY CT LINDLY CT BAVVARIAN DR SPARREN CT RIFE WY THUNDERHEAD ST SPARREN AV ACRUX DR CETUS RD AQUARIUS DR TWIN TRAILS DR BEGIN WEST CANYON AV TOGAN AV TOGAN AV TOGAN AV TWIN TRAILS DR BERNA CT JERON AV</td> <td>DAX CT MUCHACHA WY CAROLEE AV DERON AV PAGEANT AV SEDORUS ST END TIERRASANTA BL DEL DIABLO ST PRISCILLA ST END CALLE MAR DE BALLENA VEREDA LUNA LLENA VEREDA LUNA LLENA VEREDA MAR DE PONDER END END END END END END CALLE MAR DE PONDER END CALLE MAR DE PONDER END ALBURY CT CARMEL MTN RD BAVARIAN DR SPARREN CT RIFE WY END MENKAR RD ACRUX DR CETUS RD END TWIN TRAILS DR DALEY CENTER DR CARMEL MTN RD TOGAN AV ROWLETT AV SUNDANCE CT DERON AV IRELAND LN RUSSEL LEAF LN CARMEL MTN RD</td> <td>S 7 5 5 7 7 5 1 1 1 1 5</td> <td>Tuesday Friday Tuesday Tuesday Tuesday Tuesday Tuesday Tuesday Monday Monday Monday Monday Monday Monday Monday Tuesday</td> <td>RANCHO PENASQUITOS TIERRASANTA RANCHO PENASQUITOS RANCHO PENASQUITOS RANCHO PENASQUITOS RANCHO PENASQUITOS TIERRASANTA TIERRASANTA TIERRASANTA RANCHO PENASQUITOS RANCHO PENASQUITOS TORREY HILLS TORREY HILLS TORREY HILLS CARMEL VALLEY UNIVERSITY MIRAMAR RANCH NORTH MIRAMAR RANCH NORTH MIRA MESA MIRA MESA MIRA MESA MIRA MESA MIRA MESA RANCHO PENASQUITOS RANCHO PENASQUITOS</td> <td>Residential Residential Residential</td> | SS-023200-PV1 SS-02333-PV1 SS-023656-PV1 SS-023657-PV1 SS-023657-PV1 SS-023896-PV1 SS-023896-PV1 SS-024380-PV1 SS-024381-PV1 SS-024765-PV1 SS-024765-PV1 SS-024765-PV1 SS-024765-PV1 SS-024765-PV1 SS-024765-PV1 SS-02575-PV1 SS-02575-PV1 SS-025337-PV1 SS-025337-PV1 SS-025337-PV1 SS-025337-PV1 SS-025335-PV1 SS-025335-PV1 SS-025335-PV1 SS-025335-PV1 SS-025336-PV1 SS-025336-PV1 SS-025336-PV1 SS-025336-PV1 SS-025336-PV1 SS-025336-PV1 SS-025336-PV1 SS-025336-PV1 SS-025331-PV1 SS-025331-PV1 SS-025331-PV1 SS-025331-PV1 SS-025331-PV1 SS-02531-PV1 SS-025814-PV1 | RIFE WY ROBUSTO RD ROWLETT AV ROWLETT AV ROWLETT AV RUSSET LEAF LN SALACOT CT SANTO RD SATANAS ST SENDA LUNA LLENA SENDA LUNA LLENA SENDA LUNA LLENA SENDA LUNA LLENA SENDA LUNA LLENA SENDA ROPORT SENDA NAR DE PONDERO SERENATA PL SOUTH BROOKVILLE DR SOUTH BROOKVILLE DR SUTH BROOKVILLE DR SUTH BROOKVILLE DR SUTH BROOKVILLE DR SUTH BROOKVILLE DR SUTH BROOKVILLE DR SUNTH BROOKVILLE DR SUNTH BROOKVILLE DR SUNTH BROOKVILLE DR SUNTH BROOKVILLE DR SUNDANCE AV SUNDANCE AV SUNDANCE AV SUNDANCE AV SUNDANCE AV | THUNDERHEAD ST ANTIGUA BL SUNDANCE AV PAGEANT AV CAROLEE AV SUNDANCE AV LA MORADA DR AERO DR PRISCILLA ST PRISCILLA ST CALLE MAR DE BALLENA VEREDA LUNA LENA CARMEL MTN RD CARMEL MTN RD CARMEL MTN RD INTERMEZZO WY SODERBLOM AV HALL MEADOW RD RAMSDELL CT ALBURY CT LINDLY CT BAVVARIAN DR SPARREN CT RIFE WY THUNDERHEAD ST SPARREN AV ACRUX DR CETUS RD AQUARIUS DR TWIN TRAILS DR BEGIN WEST CANYON AV TOGAN AV TOGAN AV TOGAN AV TWIN TRAILS DR BERNA CT JERON AV | DAX CT MUCHACHA WY CAROLEE AV DERON AV PAGEANT AV SEDORUS ST END TIERRASANTA BL DEL DIABLO ST PRISCILLA ST END CALLE MAR DE BALLENA VEREDA LUNA LLENA VEREDA LUNA LLENA VEREDA MAR DE PONDER END END END END END END CALLE MAR DE PONDER END CALLE MAR DE PONDER END ALBURY CT CARMEL MTN RD BAVARIAN DR SPARREN CT RIFE WY END MENKAR RD ACRUX DR CETUS RD END TWIN TRAILS DR DALEY CENTER DR CARMEL MTN RD TOGAN AV ROWLETT AV SUNDANCE CT DERON AV IRELAND LN RUSSEL LEAF LN CARMEL MTN RD | S 7 5 5 7 7 5 1 1 1 1 5 | Tuesday Friday Tuesday Tuesday Tuesday Tuesday Tuesday Tuesday Monday Monday Monday Monday Monday Monday Monday Tuesday | RANCHO PENASQUITOS TIERRASANTA RANCHO PENASQUITOS RANCHO PENASQUITOS RANCHO PENASQUITOS RANCHO PENASQUITOS TIERRASANTA TIERRASANTA TIERRASANTA RANCHO PENASQUITOS RANCHO PENASQUITOS TORREY HILLS TORREY HILLS TORREY HILLS CARMEL VALLEY UNIVERSITY MIRAMAR RANCH NORTH MIRAMAR RANCH NORTH MIRA MESA MIRA MESA MIRA MESA MIRA MESA MIRA MESA RANCHO PENASQUITOS RANCHO PENASQUITOS | Residential |
| S2322 S2322 </td <td>SS-023200-PV1 SS-02333-PV1 SS-023657-PV1 SS-023657-PV1 SS-023657-PV1 SS-023896-PV1 SS-023896-PV1 SS-024380-PV1 SS-024380-PV1 SS-024765-PV1 SS-024765-PV1 SS-024765-PV1 SS-024765-PV1 SS-02575-PV1 SS-025275-PV1 SS-025275-PV1 SS-025275-PV1 SS-025335-PV1 SS-02531-PV1 SS-025811-PV1 SS-025813-PV1</td> <td>RIFE WY ROBUSTO RD ROWLETT AV ROWLETT AV ROWLETT AV RUSSET LEAF LN SALACOT CT SANTO RD SATANAS ST SATANAS ST SENDA LUNA LLENA SENDA LUNA LLENA SENDA LUNA LLENA SENDA LUNA LLENA SENDA LUNA LLENA SENDA MAR DE PONDERO SERENATA PL SODERBLOM CT SOUTH BROOKVILLE DR SOUTH BROOKVILLE DR SPARREN AV SPARREN AV SUNDANCE AV SUNDANCE AV SUNDANCE AV SUNDANCE AV SUNDANCE AV SUNDANCE AV SUNDANCE AV</td> <td>THUNDERHEAD ST ANTIGUA BL SUNDANCE AV PAGEANT AV CAROLEE AV SUNDANCE AV LA MORADA DR AERO DR PRISCILLA ST PRISCILLA ST PRISCILLA ST CALLE MAR DE BALLENA VEREDA LUNA LLENA CARMEL MTN RD CARMEL MTN RD CARMEL MTN RD INTERMEZZO WY SODERBLOM AV HALL MEADOW RD RAMSDELL CT ALBURY CT LINDLY CT BAVARIAN DR SPARREN CT RIFE WY THUNDERHEAD ST SPARREN AV ACRUX DR CETUS RD AQUARIUS DR TWIN TRAILS DR BEGIN WEST CANYON AV TOGAN AV ROWLETT AV SUNDANCE CT DERON AV TWIN TRAILS DR SIENNA CT IRELAND LIN RUSSET LEAF LIN BEGIN</td> <td>DAX CT MUCHACHA WY CAROLEE AV DERON AV PAGEANT AV SEDORUS ST END TIERRASANTA BL DEL DIABLO ST PRISCILLA ST END CALLE MAR DE BALLENA VEREDA LUNA LLENA VEREDA LUNA LLENA VEREDA LUNA LLENA VEREDA MAR DE PONDER END RAMSDELL CT UINDLY CT SPRING CANYON RD ALBURY CT CARMEL MTN RD BAVARIAN DR SPARREN CT RIFE WY END MENKAR RD ACRUX DR CETUS RD END TWIN TRAILS DR DALEY CENTER DR CARMEL MTN RD TOGAN AV ROWLETT AV SUNDANCE CT DERON AV ROWLETT AV</td> <td>S 7 5 5 5 7 7 5 1 1 1 1 1 5 5 5 5 5 5 5 5 6 6 6 6 5</td> <td>Tuesday Friday Tuesday Tuesday Tuesday Tuesday Tuesday Tuesday Monday Monday Monday Monday Monday Monday Monday Tuesday</td> <td>RANCHO PENASQUITOS TIERRASANTA RANCHO PENASQUITOS RANCHO PENASQUITOS RANCHO PENASQUITOS RANCHO PENASQUITOS RANCHO PENASQUITOS RANCHO PENASQUITOS RANCHO PENASQUITOS TORREY HILLS TORREY HILLS TORREY HILLS CARMEL VALLEY UNIVERSITY MIRAMAR RANCH NORTH MIRAMAR RANCH NORTH MIRAMESA MIRA MESA MIRA MESA MIRA MESA MIRA MESA MIRA MESA RANCHO PENASQUITOS RANCHO PENASQUITOS</td> <td>Residential Residential Residential</td> | SS-023200-PV1 SS-02333-PV1 SS-023657-PV1 SS-023657-PV1 SS-023657-PV1 SS-023896-PV1 SS-023896-PV1 SS-024380-PV1 SS-024380-PV1 SS-024765-PV1 SS-024765-PV1 SS-024765-PV1 SS-024765-PV1 SS-02575-PV1 SS-025275-PV1 SS-025275-PV1 SS-025275-PV1 SS-025335-PV1 SS-02531-PV1 SS-025811-PV1 SS-025813-PV1 | RIFE WY ROBUSTO RD ROWLETT AV ROWLETT AV ROWLETT AV RUSSET LEAF LN SALACOT CT SANTO RD SATANAS ST SATANAS ST SENDA LUNA LLENA SENDA LUNA LLENA SENDA LUNA LLENA SENDA LUNA LLENA SENDA LUNA LLENA SENDA MAR DE PONDERO SERENATA PL SODERBLOM CT SOUTH BROOKVILLE DR SOUTH BROOKVILLE DR SPARREN AV SPARREN AV SUNDANCE AV SUNDANCE AV SUNDANCE AV SUNDANCE AV SUNDANCE AV SUNDANCE AV SUNDANCE AV | THUNDERHEAD ST ANTIGUA BL SUNDANCE AV PAGEANT AV CAROLEE AV SUNDANCE AV LA MORADA DR AERO DR PRISCILLA ST PRISCILLA ST PRISCILLA ST CALLE MAR DE BALLENA VEREDA LUNA LLENA CARMEL MTN RD CARMEL MTN RD CARMEL MTN RD INTERMEZZO WY SODERBLOM AV HALL MEADOW RD RAMSDELL CT ALBURY CT LINDLY CT BAVARIAN DR SPARREN CT RIFE WY THUNDERHEAD ST SPARREN AV ACRUX DR CETUS RD AQUARIUS DR TWIN TRAILS DR BEGIN WEST CANYON AV TOGAN AV ROWLETT AV SUNDANCE CT DERON AV TWIN TRAILS DR SIENNA CT IRELAND LIN RUSSET LEAF LIN BEGIN | DAX CT MUCHACHA WY CAROLEE AV DERON AV PAGEANT AV SEDORUS ST END TIERRASANTA BL DEL DIABLO ST PRISCILLA ST END CALLE MAR DE BALLENA VEREDA LUNA LLENA VEREDA LUNA LLENA VEREDA LUNA LLENA VEREDA MAR DE PONDER END RAMSDELL CT UINDLY CT SPRING CANYON RD ALBURY CT CARMEL MTN RD BAVARIAN DR SPARREN CT RIFE WY END MENKAR RD ACRUX DR CETUS RD END TWIN TRAILS DR DALEY CENTER DR CARMEL MTN RD TOGAN AV ROWLETT AV SUNDANCE CT DERON AV ROWLETT AV | S 7 5 5 5 7 7 5 1 1 1 1 1 5 5 5 5 5 5 5 5 6 6 6 6 5 | Tuesday Friday Tuesday Tuesday Tuesday Tuesday Tuesday Tuesday Monday Monday Monday Monday Monday Monday Monday Tuesday | RANCHO PENASQUITOS TIERRASANTA RANCHO PENASQUITOS RANCHO PENASQUITOS RANCHO PENASQUITOS RANCHO PENASQUITOS RANCHO PENASQUITOS RANCHO PENASQUITOS RANCHO PENASQUITOS TORREY HILLS TORREY HILLS TORREY HILLS CARMEL VALLEY UNIVERSITY MIRAMAR RANCH NORTH MIRAMAR RANCH NORTH MIRAMESA MIRA MESA MIRA MESA MIRA MESA MIRA MESA MIRA MESA RANCHO PENASQUITOS RANCHO PENASQUITOS | Residential |
| S2322 S2322 </td <td>SS-023200-PV1 SS-023353-PV1 SS-023656-PV1 SS-023656-PV1 SS-023657-PV1 SS-023886-PV1 SS-023886-PV1 SS-024381-PV1 SS-024381-PV1 SS-024765-PV1 SS-024767-PV1 SS-024767-PV1 SS-024767-PV1 SS-02577-PV1 SS-025274-PV1 SS-025274-PV1 SS-025274-PV1 SS-025335-PV1 SS-025335-PV1 SS-025335-PV1 SS-025335-PV1 SS-025335-PV1 SS-025335-PV1 SS-02535-PV1 SS-02535-PV1 SS-02535-PV1 SS-02535-PV1 SS-02535-PV1 SS-02535-PV1 SS-02535-PV1 SS-02535-PV1 SS-02535-PV1 SS-02535-PV1 SS-02535-PV1 SS-02535-PV1 SS-02535-PV1 SS-02535-PV1 SS-02535-PV1 SS-02535-PV1 SS-02531-PV1 SS-025812-PV1 SS-025813-PV1 SS-025813-PV1 SS-025814-PV1 SS-025813-PV1 SS-025814-PV1 SS-025815-PV1 SS-025814-PV1 SS-025815-PV1 SS-025815-PV1 SS-025815-PV1 SS-025815-PV1 SS-025815-PV1 SS-025815-PV1 SS-025815-PV1 SS-025816-PV1 SS-025</td> <td>RIFE WY ROBUSTO RD ROWLETT AV ROWLETT AV RUSSET LEAF LN SALACOT CT SANTO RD SATANAS ST SATANAS ST SENDA LUNA LLENA SENDA LUNA LLENA SENDA LUNA LLENA SENDA LUNA LLENA SENDA LUNA LLENA SENDA LUNA LLENA SENDA KORALLENA SENDA KORALLENA SENDA KORALLE DR SOUTH BROOKVILLE DR SUNDANCE AV SUNDANCE AV</td> <td>THUNDERHEAD ST ANTIGUA BL SUNDANCE AV PAGEANT AV CAROLEE AV SUNDANCE AV LA MORADA DR AERO DR PRISCILLA ST PRISCILLA ST CALLE MAR DE BALLENA VEREDA LUNA LENA CARMEL MTN RD CARMEL MTN RD SPARREN CT NINTERHEAD ST SPARREN AV ACRUX DR CETUS RD AQUARIUS DR TWIN TRAILS DR BEGIN WEST CANYON AV TOGAN AV ROWLETT AV SUNDANCE CT DERON AV TWIN TRAILS DR SIENNA CT IRELAND LN RUSSET LEAF LN BEGIN AIDA ST</td> <td>DAX CT MUCHACHA WY CAROLEE AV DERON AV PAGEANT AV SEDORUS ST END TIERRASANTA BL DEL DIABLO ST PRISCILLA ST END CALLE MAR DE BALLENA VEREDA LUNA LIENA VEREDA UNA LIENA VEREDA UNA LIENA VEREDA UNA LIENA VEREDA UNA LIENA VEREDA UNA LIENA VEREDA MAR DE PONDER END END CALLE MAR DE PONDER END CALLE MAR DE PONDER END CALLE MAR DE PONDER END CALLENA VEREDA UNA LIENA VEREDA KON END END CALLENA CARMEL MTN RD BAVARIAN DR SPAREN CT RIFE WY END MENKAR RD ACRUX DR CETUS RD END CARMEL MTN RD DALEY CENTER DR CARMEL MTN RD TOGAN AV ROWLETT AV SUNDANCE CT DERON AV IRELAND LN RUSSET LEAF LN CARMEL MTN RD</td> <td>S 7 5 5 7 7 5 1 1 1 1 5 5 5 5 5 5 5 5 5 6 6 6 6 5 1</td> <td>Tuesday Friday Tuesday Tuesday Tuesday Tuesday Tuesday Tuesday Monday Monday Monday Monday Monday Monday Monday Tuesday</td> <td>RANCHO PENASQUITOS TIERRASANTA RANCHO PENASQUITOS RANCHO PENASQUITOS RANCHO PENASQUITOS RANCHO PENASQUITOS TIERRASANTA TIERRASANTA TIERRASANTA TIERRASANTA RANCHO PENASQUITOS TORREY HILLS TORREY HILLS TORREY HILLS TORREY HILLS CARMEL VALLEY UNIVERSITY MIRAMAR RANCH NORTH MIRAMAR RANCH NORTH MIRAMER RANCH OPTIN RANCHO PENASQUITOS RANCHO PENASQUITOS</td> <td>Residential Residential Residential</td> | SS-023200-PV1 SS-023353-PV1 SS-023656-PV1 SS-023656-PV1 SS-023657-PV1 SS-023886-PV1 SS-023886-PV1 SS-024381-PV1 SS-024381-PV1 SS-024765-PV1 SS-024767-PV1 SS-024767-PV1 SS-024767-PV1 SS-02577-PV1 SS-025274-PV1 SS-025274-PV1 SS-025274-PV1 SS-025335-PV1 SS-025335-PV1 SS-025335-PV1 SS-025335-PV1 SS-025335-PV1 SS-025335-PV1 SS-02535-PV1 SS-02535-PV1 SS-02535-PV1 SS-02535-PV1 SS-02535-PV1 SS-02535-PV1 SS-02535-PV1 SS-02535-PV1 SS-02535-PV1 SS-02535-PV1 SS-02535-PV1 SS-02535-PV1 SS-02535-PV1 SS-02535-PV1 SS-02535-PV1 SS-02535-PV1 SS-02531-PV1 SS-025812-PV1 SS-025813-PV1 SS-025813-PV1 SS-025814-PV1 SS-025813-PV1 SS-025814-PV1 SS-025815-PV1 SS-025814-PV1 SS-025815-PV1 SS-025815-PV1 SS-025815-PV1 SS-025815-PV1 SS-025815-PV1 SS-025815-PV1 SS-025815-PV1 SS-025816-PV1 SS-025 | RIFE WY ROBUSTO RD ROWLETT AV ROWLETT AV RUSSET LEAF LN SALACOT CT SANTO RD SATANAS ST SATANAS ST SENDA LUNA LLENA SENDA LUNA LLENA SENDA LUNA LLENA SENDA LUNA LLENA SENDA LUNA LLENA SENDA LUNA LLENA SENDA KORALLENA SENDA KORALLENA SENDA KORALLE DR SOUTH BROOKVILLE DR SUNDANCE AV SUNDANCE AV | THUNDERHEAD ST ANTIGUA BL SUNDANCE AV PAGEANT AV CAROLEE AV SUNDANCE AV LA MORADA DR AERO DR PRISCILLA ST PRISCILLA ST CALLE MAR DE BALLENA VEREDA LUNA LENA CARMEL MTN RD CARMEL MTN RD SPARREN CT NINTERHEAD ST SPARREN AV ACRUX DR CETUS RD AQUARIUS DR TWIN TRAILS DR BEGIN WEST CANYON AV TOGAN AV ROWLETT AV SUNDANCE CT DERON AV TWIN TRAILS DR SIENNA CT IRELAND LN RUSSET LEAF LN BEGIN AIDA ST | DAX CT MUCHACHA WY CAROLEE AV DERON AV PAGEANT AV SEDORUS ST END TIERRASANTA BL DEL DIABLO ST PRISCILLA ST END CALLE MAR DE BALLENA VEREDA LUNA LIENA VEREDA UNA LIENA VEREDA UNA LIENA VEREDA UNA LIENA VEREDA UNA LIENA VEREDA UNA LIENA VEREDA MAR DE PONDER END END CALLE MAR DE PONDER END CALLE MAR DE PONDER END CALLE MAR DE PONDER END CALLENA VEREDA UNA LIENA VEREDA KON END END CALLENA CARMEL MTN RD BAVARIAN DR SPAREN CT RIFE WY END MENKAR RD ACRUX DR CETUS RD END CARMEL MTN RD DALEY CENTER DR CARMEL MTN RD TOGAN AV ROWLETT AV SUNDANCE CT DERON AV IRELAND LN RUSSET LEAF LN CARMEL MTN RD | S 7 5 5 7 7 5 1 1 1 1 5 5 5 5 5 5 5 5 5 6 6 6 6 5 1 | Tuesday Friday Tuesday Tuesday Tuesday Tuesday Tuesday Tuesday Monday Monday Monday Monday Monday Monday Monday Tuesday | RANCHO PENASQUITOS TIERRASANTA RANCHO PENASQUITOS RANCHO PENASQUITOS RANCHO PENASQUITOS RANCHO PENASQUITOS TIERRASANTA TIERRASANTA TIERRASANTA TIERRASANTA RANCHO PENASQUITOS TORREY HILLS TORREY HILLS TORREY HILLS TORREY HILLS CARMEL VALLEY UNIVERSITY MIRAMAR RANCH NORTH MIRAMAR RANCH NORTH MIRAMER RANCH OPTIN RANCHO PENASQUITOS RANCHO PENASQUITOS | Residential |
| S2322 S2322 </td <td>SS-023200-PV1 SS-02333-PV1 SS-023657-PV1 SS-023657-PV1 SS-023657-PV1 SS-023896-PV1 SS-023896-PV1 SS-024381-PV1 SS-024381-PV1 SS-024765-PV1 SS-024765-PV1 SS-024765-PV1 SS-024765-PV1 SS-024768-PV1 SS-024768-PV1 SS-024768-PV1 SS-02575-PV1 SS-02577-PV1 SS-025334-PV1 SS-025334-PV1 SS-025335-PV1 SS-025335-PV1 SS-025335-PV1 SS-025335-PV1 SS-025335-PV1 SS-025335-PV1 SS-025335-PV1 SS-025335-PV1 SS-025335-PV1 SS-025335-PV1 SS-025335-PV1 SS-025335-PV1 SS-025335-PV1 SS-025335-PV1 SS-025335-PV1 SS-025335-PV1 SS-025335-PV1 SS-025335-PV1 SS-025813-PV1 SS-02</td> <td>RIFE WY ROBUSTO RD ROWLETT AV ROWLETT AV RUSSET LEAF LN SALACOT CT SANTO RD SATANAS ST SENDA LUNA LLENA SENDA LUNA LLENA SENDA LUNA LLENA SENDA LUNA LLENA SENDA LUNA LLENA SENDA LUNA LLENA SENDA MAR DE PONDERO SERENATA PL SOUTH BROOKVILLE DR SOUTH BROOKVILLE DR SUNDANCE AV SUNDANCE AV</td> <td>THUNDERHEAD ST ANTIGUA BL SUNDANCE AV PAGEANT AV CAROLEE AV SUNDANCE AV LA MORADA DR AERO DR PRISCILLA ST PRISCILLA ST CALLE MAR DE BALLENA VEREDA LUNA LLENA CARMEL MTN RD CARMEL MTN RD CARMEL MTN RD CARMEL MTN RD INTERMEZZO WY SODERBLOM AV HALL MEADOW RD RAMSDELL CT ALBURY CT LINDLY CT BAVVARIAN DR SPARREN CT RIFE WY THUNDERHEAD ST SPARREN AV ACRUX DR CETUS RD AQUARIUS DR TWIN TRAILS DR BEGIN WEST CANYON AV TOGAN AV ROWLETT AV SUNDANCE CT DERON AV TWIN TRAILS DR SIENNA CT IRELAND LN RUSSET LEAF LN BEGIN ALDA ST PREGO CT</td> <td>DAX CT MUCHACHA WY CAROLEE AV DERON AV PAGEANT AV SEDORUS ST END TIERRASANTA BL DEL DIABLO ST PRISCILLA ST END CALLE MAR DE BALLENA VEREDA LUNA LLENA VEREDA LUNA LLENA VEREDA MAR DE PONDER END END END END END END END ALBURY CT CARMEL MTN RD BAVARIAN DR SPARREN CT ALBURY CT CARMEL MTN RD BAVARIAN DR SPARREN CT RIFE WY END MENKAR RD ACRUX DR CETUS RD END TWIN TRAILS DR DALEY CENTER DR CARMEL MTN RD TOGAN AV ROWLETT AV SUNDANCE CT DERON AV IRELAND LIN RUSSET LEAF LN CARMEL MTN RD</td> <td>S 7 5 5 7 7 5 1 1 1 1 5 1</td> <td>Tuesday Friday Tuesday Tuesday Tuesday Tuesday Tuesday Tuesday Tuesday Monday Monday Monday Monday Monday Monday Tuesday Tuesd</td> <td>RANCHO PENASQUITOS TIERRASANTA RANCHO PENASQUITOS RANCHO PENASQUITOS RANCHO PENASQUITOS RANCHO PENASQUITOS TIERRASANTA TIERRASANTA TIERRASANTA TIERRASANTA RANCHO PENASQUITOS RANCHO PENASQUITOS TORREY HILLS TORREY HILLS TORREY HILLS CARMEL VALLEY UNIVERSITY MIRAMAR RANCH NORTH MIRAMAR RANCH OPTIN MIRAMAR RANCH NORTH MIRAMAR RANCH OPTIN RANCHO PENASQUITOS RANCHO PENASQUITOS</td> <td>Residential Residential Residential</td> | SS-023200-PV1 SS-02333-PV1 SS-023657-PV1 SS-023657-PV1 SS-023657-PV1 SS-023896-PV1 SS-023896-PV1 SS-024381-PV1 SS-024381-PV1 SS-024765-PV1 SS-024765-PV1 SS-024765-PV1 SS-024765-PV1 SS-024768-PV1 SS-024768-PV1 SS-024768-PV1 SS-02575-PV1 SS-02577-PV1 SS-025334-PV1 SS-025334-PV1 SS-025335-PV1 SS-025335-PV1 SS-025335-PV1 SS-025335-PV1 SS-025335-PV1 SS-025335-PV1 SS-025335-PV1 SS-025335-PV1 SS-025335-PV1 SS-025335-PV1 SS-025335-PV1 SS-025335-PV1 SS-025335-PV1 SS-025335-PV1 SS-025335-PV1 SS-025335-PV1 SS-025335-PV1 SS-025335-PV1 SS-025813-PV1 SS-02 | RIFE WY ROBUSTO RD ROWLETT AV ROWLETT AV RUSSET LEAF LN SALACOT CT SANTO RD SATANAS ST SENDA LUNA LLENA SENDA LUNA LLENA SENDA LUNA LLENA SENDA LUNA LLENA SENDA LUNA LLENA SENDA LUNA LLENA SENDA MAR DE PONDERO SERENATA PL SOUTH BROOKVILLE DR SOUTH BROOKVILLE DR SUNDANCE AV SUNDANCE AV | THUNDERHEAD ST ANTIGUA BL SUNDANCE AV PAGEANT AV CAROLEE AV SUNDANCE AV LA MORADA DR AERO DR PRISCILLA ST PRISCILLA ST CALLE MAR DE BALLENA VEREDA LUNA LLENA CARMEL MTN RD CARMEL MTN RD CARMEL MTN RD CARMEL MTN RD INTERMEZZO WY SODERBLOM AV HALL MEADOW RD RAMSDELL CT ALBURY CT LINDLY CT BAVVARIAN DR SPARREN CT RIFE WY THUNDERHEAD ST SPARREN AV ACRUX DR CETUS RD AQUARIUS DR TWIN TRAILS DR BEGIN WEST CANYON AV TOGAN AV ROWLETT AV SUNDANCE CT DERON AV TWIN TRAILS DR SIENNA CT IRELAND LN RUSSET LEAF LN BEGIN ALDA ST PREGO CT | DAX CT MUCHACHA WY CAROLEE AV DERON AV PAGEANT AV SEDORUS ST END TIERRASANTA BL DEL DIABLO ST PRISCILLA ST END CALLE MAR DE BALLENA VEREDA LUNA LLENA VEREDA LUNA LLENA VEREDA MAR DE PONDER END END END END END END END ALBURY CT CARMEL MTN RD BAVARIAN DR SPARREN CT ALBURY CT CARMEL MTN RD BAVARIAN DR SPARREN CT RIFE WY END MENKAR RD ACRUX DR CETUS RD END TWIN TRAILS DR DALEY CENTER DR CARMEL MTN RD TOGAN AV ROWLETT AV SUNDANCE CT DERON AV IRELAND LIN RUSSET LEAF LN CARMEL MTN RD | S 7 5 5 7 7 5 1 1 1 1 5 1 | Tuesday Friday Tuesday Tuesday Tuesday Tuesday Tuesday Tuesday Tuesday Monday Monday Monday Monday Monday Monday Tuesday Tuesd | RANCHO PENASQUITOS TIERRASANTA RANCHO PENASQUITOS RANCHO PENASQUITOS RANCHO PENASQUITOS RANCHO PENASQUITOS TIERRASANTA TIERRASANTA TIERRASANTA TIERRASANTA RANCHO PENASQUITOS RANCHO PENASQUITOS TORREY HILLS TORREY HILLS TORREY HILLS CARMEL VALLEY UNIVERSITY MIRAMAR RANCH NORTH MIRAMAR RANCH OPTIN MIRAMAR RANCH NORTH MIRAMAR RANCH OPTIN RANCHO PENASQUITOS RANCHO PENASQUITOS | Residential |
| S2322 S2322 </td <td>SS-023200-PV1 SS-02333-PV1 SS-023657-PV1 SS-023657-PV1 SS-023657-PV1 SS-023896-PV1 SS-023896-PV1 SS-024380-PV1 SS-024381-PV1 SS-024765-PV1 SS-024765-PV1 SS-024765-PV1 SS-024765-PV1 SS-024765-PV1 SS-024765-PV1 SS-024765-PV1 SS-02575-PV1 SS-02575-PV1 SS-025275-PV1 SS-025275-PV1 SS-025336-PV1 SS-025336-PV1 SS-025336-PV1 SS-025336-PV1 SS-025336-PV1 SS-025336-PV1 SS-025336-PV1 SS-025336-PV1 SS-025336-PV1 SS-025336-PV1 SS-025336-PV1 SS-025336-PV1 SS-025336-PV1 SS-025336-PV1 SS-025336-PV1 SS-025336-PV1 SS-025336-PV1 SS-025336-PV1 SS-025336-PV1 SS-02531-PV1 SS-025811-PV1 SS-025811-PV1 SS-025811-PV1 SS-025814-PV1 SS-025815-PV1 SS-025814-PV1 SS-025815-PV1 SS-025815-PV1 SS-025815-PV1 SS-025815-PV1 SS-025815-PV1 SS-025815-PV1 SS-025815-PV1 SS-025815-PV1 SS-025816-PV1 SS-025816-PV1 SS-025818-PV1 SS-025818-PV1 SS-025818-PV1 SS-025818-PV1 SS-025818-PV1 SS-025818-PV1 SS-025818-PV1 SS-025818-PV1 SS-025818-PV1 SS-025818-PV1 SS-025818-PV1</td> <td>RIFE WY ROBUSTO RD ROWLETT AV ROWLETT AV ROWLETT AV RUSSET LEAF LN SALACOT CT SANTO RD SATANAS ST SENDA LONA LLENA SENDA LUNA LLENA SENDA LUNA LLENA SENDA LUNA LLENA SENDA AURA LENA SENDA AURA DE PONDERO SERENATA PL SOUTH BROOKVILLE DR SOUTH BROOKVILLE DR SUNDANCE AV SUNDANCE AV</td> <td>THUNDERHEAD ST ANTIGUA BL SUNDANCE AV PAGEANT AV CAROLEE AV SUNDANCE AV LA MORADA DR AERO DR PRISCILLA ST PRISCILLA ST CALLE MAR DE BALLENA VEREDA LUNA LENA CARMEL MTN RD CARMEL MTN RD CARMEL MTN RD INTERMEZZO WY SODERBLOM AV HALL MEADOW RD RAMSDELL CT ALBURY CT LINDLY CT BAVARIAN DR SPARREN CT RIFE WY THUNDERHEAD ST SPARREN AV ACRUX DR CETUS RD AQUARIUS DR TWIN TRAILS DR BEGIN WEST CANYON AV TOGAN AV ROWLETT AV SUNDANCE CT DERON AV TWIN TRAILS DR SIENNA CT IRELAND LN RUSET LEAF LN BEGIN ALDA ST PREGO CT INTERMEZZO WY</td> <td>DAX CT MUCHACHA WY CAROLEE AV DERON AV PAGEANT AV SEDORUS ST END TIERRASANTA BL DEL DIABLO ST PRISCILLA ST END CALLE MAR DE BALLENA VEREDA LUNA LLENA VEREDA MAR DE PONDER END END RAMSDELL CT UINDLY CT SPRING CANYON RD ALBURY CT CARMEL MTN RD BAVARIAN DR SPARREN CT RIFE WY END MENKAR RD ACRUX DR CETUS RD END TWIN TRAILS DR DALEY CENTER DR CARMEL MTN RD TOGAN AV ROWLETT AV SUNDANCE CT DERON AV IRELAND LN RUSSET LEAF LN CARMEL MTN RD SUNDANCE AV END ALBURY CT</td> <td>S 7 5 5 7 7 7 7 1 1 1 1 5 1 1 </td> <td>Tuesday Friday Tuesday Tuesday Tuesday Tuesday Tuesday Tuesday Monday Monday Monday Monday Monday Monday Tuesday</td> <td>RANCHO PENASQUITOS TIERRASANTA RANCHO PENASQUITOS RANCHO PENASQUITOS RANCHO PENASQUITOS RANCHO PENASQUITOS TIERRASANTA TIERRASANTA TIERRASANTA TIERRASANTA TIERRASANTA RANCHO PENASQUITOS RANCHO PENASQUITOS TORREY HILLS TORREY HILLS TORREY HILLS CARMEL VALLEY UNIVERSITY MIRAMAR RANCH NORTH MIRAMAR RANCH ORTH MIRAMAR RANCH NORTH MIRAMAR RANCH NORTH MIRAMESA MIRA MESA MIRA MESA MIRA MESA MIRA MESA MIRA MESA MIRA MESA MIRA MESA RANCHO PENASQUITOS RANCHO PENASQUITOS</td> <td>Residential Residential Residential</td> | SS-023200-PV1 SS-02333-PV1 SS-023657-PV1 SS-023657-PV1 SS-023657-PV1 SS-023896-PV1 SS-023896-PV1 SS-024380-PV1 SS-024381-PV1 SS-024765-PV1 SS-024765-PV1 SS-024765-PV1 SS-024765-PV1 SS-024765-PV1 SS-024765-PV1 SS-024765-PV1 SS-02575-PV1 SS-02575-PV1 SS-025275-PV1 SS-025275-PV1 SS-025336-PV1 SS-025336-PV1 SS-025336-PV1 SS-025336-PV1 SS-025336-PV1 SS-025336-PV1 SS-025336-PV1 SS-025336-PV1 SS-025336-PV1 SS-025336-PV1 SS-025336-PV1 SS-025336-PV1 SS-025336-PV1 SS-025336-PV1 SS-025336-PV1 SS-025336-PV1 SS-025336-PV1 SS-025336-PV1 SS-025336-PV1 SS-02531-PV1 SS-025811-PV1 SS-025811-PV1 SS-025811-PV1 SS-025814-PV1 SS-025815-PV1 SS-025814-PV1 SS-025815-PV1 SS-025815-PV1 SS-025815-PV1 SS-025815-PV1 SS-025815-PV1 SS-025815-PV1 SS-025815-PV1 SS-025815-PV1 SS-025816-PV1 SS-025816-PV1 SS-025818-PV1 SS-025818-PV1 SS-025818-PV1 SS-025818-PV1 SS-025818-PV1 SS-025818-PV1 SS-025818-PV1 SS-025818-PV1 SS-025818-PV1 SS-025818-PV1 SS-025818-PV1 | RIFE WY ROBUSTO RD ROWLETT AV ROWLETT AV ROWLETT AV RUSSET LEAF LN SALACOT CT SANTO RD SATANAS ST SENDA LONA LLENA SENDA LUNA LLENA SENDA LUNA LLENA SENDA LUNA LLENA SENDA AURA LENA SENDA AURA DE PONDERO SERENATA PL SOUTH BROOKVILLE DR SOUTH BROOKVILLE DR SUNDANCE AV SUNDANCE AV | THUNDERHEAD ST ANTIGUA BL SUNDANCE AV PAGEANT AV CAROLEE AV SUNDANCE AV LA MORADA DR AERO DR PRISCILLA ST PRISCILLA ST CALLE MAR DE BALLENA VEREDA LUNA LENA CARMEL MTN RD CARMEL MTN RD CARMEL MTN RD INTERMEZZO WY SODERBLOM AV HALL MEADOW RD RAMSDELL CT ALBURY CT LINDLY CT BAVARIAN DR SPARREN CT RIFE WY THUNDERHEAD ST SPARREN AV ACRUX DR CETUS RD AQUARIUS DR TWIN TRAILS DR BEGIN WEST CANYON AV TOGAN AV ROWLETT AV SUNDANCE CT DERON AV TWIN TRAILS DR SIENNA CT IRELAND LN RUSET LEAF LN BEGIN ALDA ST PREGO CT INTERMEZZO WY | DAX CT MUCHACHA WY CAROLEE AV DERON AV PAGEANT AV SEDORUS ST END TIERRASANTA BL DEL DIABLO ST PRISCILLA ST END CALLE MAR DE BALLENA VEREDA LUNA LLENA VEREDA MAR DE PONDER END END RAMSDELL CT UINDLY CT SPRING CANYON RD ALBURY CT CARMEL MTN RD BAVARIAN DR SPARREN CT RIFE WY END MENKAR RD ACRUX DR CETUS RD END TWIN TRAILS DR DALEY CENTER DR CARMEL MTN RD TOGAN AV ROWLETT AV SUNDANCE CT DERON AV IRELAND LN RUSSET LEAF LN CARMEL MTN RD SUNDANCE AV END ALBURY CT | S 7 5 5 7 7 7 7 1 1 1 1 5 1 1 | Tuesday Friday Tuesday Tuesday Tuesday Tuesday Tuesday Tuesday Monday Monday Monday Monday Monday Monday Tuesday | RANCHO PENASQUITOS TIERRASANTA RANCHO PENASQUITOS RANCHO PENASQUITOS RANCHO PENASQUITOS RANCHO PENASQUITOS TIERRASANTA TIERRASANTA TIERRASANTA TIERRASANTA TIERRASANTA RANCHO PENASQUITOS RANCHO PENASQUITOS TORREY HILLS TORREY HILLS TORREY HILLS CARMEL VALLEY UNIVERSITY MIRAMAR RANCH NORTH MIRAMAR RANCH ORTH MIRAMAR RANCH NORTH MIRAMAR RANCH NORTH MIRAMESA MIRA MESA MIRA MESA MIRA MESA MIRA MESA MIRA MESA MIRA MESA MIRA MESA RANCHO PENASQUITOS RANCHO PENASQUITOS | Residential |
| S2322 S2322 </td <td>SS-023200-PV1 SS-02333-PV1 SS-023657-PV1 SS-023657-PV1 SS-023657-PV1 SS-023896-PV1 SS-023896-PV1 SS-024381-PV1 SS-024381-PV1 SS-024765-PV1 SS-024765-PV1 SS-024765-PV1 SS-024765-PV1 SS-024768-PV1 SS-024768-PV1 SS-024768-PV1 SS-02575-PV1 SS-02577-PV1 SS-025334-PV1 SS-025334-PV1 SS-025335-PV1 SS-025335-PV1 SS-025335-PV1 SS-025335-PV1 SS-025335-PV1 SS-025335-PV1 SS-025335-PV1 SS-025335-PV1 SS-025335-PV1 SS-025335-PV1 SS-025335-PV1 SS-025335-PV1 SS-025335-PV1 SS-025335-PV1 SS-025335-PV1 SS-025335-PV1 SS-025335-PV1 SS-025335-PV1 SS-025813-PV1 SS-02</td> <td>RIFE WY ROBUSTO RD ROWLETT AV ROWLETT AV RUSSET LEAF LN SALACOT CT SANTO RD SATANAS ST SENDA LUNA LLENA SENDA LUNA LLENA SENDA LUNA LLENA SENDA LUNA LLENA SENDA LUNA LLENA SENDA LUNA LLENA SENDA MAR DE PONDERO SERENATA PL SOUTH BROOKVILLE DR SOUTH BROOKVILLE DR SUNDANCE AV SUNDANCE AV</td> <td>THUNDERHEAD ST ANTIGUA BL SUNDANCE AV PAGEANT AV CAROLEE AV SUNDANCE AV LA MORADA DR AERO DR PRISCILLA ST PRISCILLA ST CALLE MAR DE BALLENA VEREDA LUNA LLENA CARMEL MTN RD CARMEL MTN RD CARMEL MTN RD CARMEL MTN RD INTERMEZZO WY SODERBLOM AV HALL MEADOW RD RAMSDELL CT ALBURY CT LINDLY CT BAVVARIAN DR SPARREN CT RIFE WY THUNDERHEAD ST SPARREN AV ACRUX DR CETUS RD AQUARIUS DR TWIN TRAILS DR BEGIN WEST CANYON AV TOGAN AV ROWLETT AV SUNDANCE CT DERON AV TWIN TRAILS DR SIENNA CT IRELAND LN RUSSET LEAF LN BEGIN ALDA ST PREGO CT</td> <td>DAX CT MUCHACHA WY CAROLEE AV DERON AV PAGEANT AV SEDORUS ST END TIERRASANTA BL DEL DIABLO ST PRISCILLA ST END CALLE MAR DE BALLENA VEREDA LUNA LLENA VEREDA LUNA LLENA VEREDA MAR DE PONDER END END END END END END END ALBURY CT CARMEL MTN RD BAVARIAN DR SPARREN CT ALBURY CT CARMEL MTN RD BAVARIAN DR SPARREN CT RIFE WY END MENKAR RD ACRUX DR CETUS RD END TWIN TRAILS DR DALEY CENTER DR CARMEL MTN RD TOGAN AV ROWLETT AV SUNDANCE CT DERON AV IRELAND LIN RUSSET LEAF LN CARMEL MTN RD</td> <td>S 7 5 5 7 7 5 1 1 1 1 5 1</td> <td>Tuesday Friday Tuesday Tuesday Tuesday Tuesday Tuesday Tuesday Tuesday Monday Monday Monday Monday Monday Monday Tuesday Tuesd</td> <td>RANCHO PENASQUITOS TIERRASANTA RANCHO PENASQUITOS RANCHO PENASQUITOS RANCHO PENASQUITOS RANCHO PENASQUITOS TIERRASANTA TIERRASANTA TIERRASANTA TIERRASANTA RANCHO PENASQUITOS RANCHO PENASQUITOS TORREY HILLS TORREY HILLS TORREY HILLS CARMEL VALLEY UNIVERSITY MIRAMAR RANCH NORTH MIRAMAR RANCH OPTIN MIRAMAR RANCH NORTH MIRAMAR RANCH OPTIN RANCHO PENASQUITOS RANCHO PENASQUITOS</td> <td>Residential Residential Residential</td> | SS-023200-PV1 SS-02333-PV1 SS-023657-PV1 SS-023657-PV1 SS-023657-PV1 SS-023896-PV1 SS-023896-PV1 SS-024381-PV1 SS-024381-PV1 SS-024765-PV1 SS-024765-PV1 SS-024765-PV1 SS-024765-PV1 SS-024768-PV1 SS-024768-PV1 SS-024768-PV1 SS-02575-PV1 SS-02577-PV1 SS-025334-PV1 SS-025334-PV1 SS-025335-PV1 SS-025335-PV1 SS-025335-PV1 SS-025335-PV1 SS-025335-PV1 SS-025335-PV1 SS-025335-PV1 SS-025335-PV1 SS-025335-PV1 SS-025335-PV1 SS-025335-PV1 SS-025335-PV1 SS-025335-PV1 SS-025335-PV1 SS-025335-PV1 SS-025335-PV1 SS-025335-PV1 SS-025335-PV1 SS-025813-PV1 SS-02 | RIFE WY ROBUSTO RD ROWLETT AV ROWLETT AV RUSSET LEAF LN SALACOT CT SANTO RD SATANAS ST SENDA LUNA LLENA SENDA LUNA LLENA SENDA LUNA LLENA SENDA LUNA LLENA SENDA LUNA LLENA SENDA LUNA LLENA SENDA MAR DE PONDERO SERENATA PL SOUTH BROOKVILLE DR SOUTH BROOKVILLE DR SUNDANCE AV SUNDANCE AV | THUNDERHEAD ST ANTIGUA BL SUNDANCE AV PAGEANT AV CAROLEE AV SUNDANCE AV LA MORADA DR AERO DR PRISCILLA ST PRISCILLA ST CALLE MAR DE BALLENA VEREDA LUNA LLENA CARMEL MTN RD CARMEL MTN RD CARMEL MTN RD CARMEL MTN RD INTERMEZZO WY SODERBLOM AV HALL MEADOW RD RAMSDELL CT ALBURY CT LINDLY CT BAVVARIAN DR SPARREN CT RIFE WY THUNDERHEAD ST SPARREN AV ACRUX DR CETUS RD AQUARIUS DR TWIN TRAILS DR BEGIN WEST CANYON AV TOGAN AV ROWLETT AV SUNDANCE CT DERON AV TWIN TRAILS DR SIENNA CT IRELAND LN RUSSET LEAF LN BEGIN ALDA ST PREGO CT | DAX CT MUCHACHA WY CAROLEE AV DERON AV PAGEANT AV SEDORUS ST END TIERRASANTA BL DEL DIABLO ST PRISCILLA ST END CALLE MAR DE BALLENA VEREDA LUNA LLENA VEREDA LUNA LLENA VEREDA MAR DE PONDER END END END END END END END ALBURY CT CARMEL MTN RD BAVARIAN DR SPARREN CT ALBURY CT CARMEL MTN RD BAVARIAN DR SPARREN CT RIFE WY END MENKAR RD ACRUX DR CETUS RD END TWIN TRAILS DR DALEY CENTER DR CARMEL MTN RD TOGAN AV ROWLETT AV SUNDANCE CT DERON AV IRELAND LIN RUSSET LEAF LN CARMEL MTN RD | S 7 5 5 7 7 5 1 1 1 1 5 1 | Tuesday Friday Tuesday Tuesday Tuesday Tuesday Tuesday Tuesday Tuesday Monday Monday Monday Monday Monday Monday Tuesday Tuesd | RANCHO PENASQUITOS TIERRASANTA RANCHO PENASQUITOS RANCHO PENASQUITOS RANCHO PENASQUITOS RANCHO PENASQUITOS TIERRASANTA TIERRASANTA TIERRASANTA TIERRASANTA RANCHO PENASQUITOS RANCHO PENASQUITOS TORREY HILLS TORREY HILLS TORREY HILLS CARMEL VALLEY UNIVERSITY MIRAMAR RANCH NORTH MIRAMAR RANCH OPTIN MIRAMAR RANCH NORTH MIRAMAR RANCH OPTIN RANCHO PENASQUITOS RANCHO PENASQUITOS | Residential |

| Work Order | Asset ID | Street Name | Cross Street 1 | Cross Street 2 | CD | Trash Day | Community Planning Area | Functional Classification |
|------------------|----------------|----------------------|----------------------|----------------------|----|------------------|-------------------------|---------------------------|
| \$2322 | SS-026467-PV1 | THUNDERHEAD ST | SPARREN AV | RIFE WY | 5 | Tuesday | RANCHO PENASQUITOS | Residential |
| \$2322 \$2322 | SS-026468-PV1 | THUNDERHEAD ST | CAVALRY CT | CAYOTE AV | 5 | Tuesday | RANCHO PENASQUITOS | Residential |
| S2322 | SS-026469-PV1 | THUNDERHEAD ST | RIFE WY | BAVARIAN DR | 5 | Tuesday | RANCHO PENASQUITOS | Residential |
| S2322 | SS-026470-PV1 | THUNDERHEAD ST | SUNDANCE AV | CAVALRY CT | 5 | Tuesday | RANCHO PENASQUITOS | Residential |
| S2322 | SS-026471-PV1 | THUNDERHEAD ST | BAVARIAN DR | SUNDANCE AV | 5 | Tuesday | RANCHO PENASQUITOS | Residential |
| S2322 | SS-026527-PV1 | TIMSFORD RD | WATERTON RD | HASBROOK RD | 5 | Tuesday | MIRAMAR RANCH NORTH | Residential |
| S2322 | SS-026534-PV1 | TIPPERARY WY | NORTH BROOKVILLE DR | RAMSDELL CT | 5 | Tuesday | MIRAMAR RANCH NORTH | Residential |
| S2322 | SS-026565-PV1 | TOGAN AV | SUNDANCE AV | DERON AV | 5 | | RANCHO PENASQUITOS | Residential |
| S2322 | SS-026565-PV1 | | | | 7 | Tuesday | | |
| | | TORCA CT | LA MORADA DR | END | | Friday | TIERRASANTA | Residential |
| S2322 | SS-027005-PV1 | TWIN TRAILS CT | TWIN TRAILS DR | END | 5 | Tuesday | RANCHO PENASQUITOS | Residential |
| S2322 | SS-027468-PV1 | VELA DR | CETUS RD | MENKAR RD | 6 | Tuesday | MIRA MESA | Residential |
| S2322 | SS-027489-PV1 | VERACRUZ CT | BEGIN | CARIOCA CT | 7 | Friday | TIERRASANTA | Residential |
| S2322 | SS-027499-PV1 | VEREDA LUNA LLENA | CALLE MAR DE ARMONIA | END | 1 | Monday | TORREY HILLS | Residential |
| S2322 | SS-027500-PV1 | VEREDA LUNA LLENA | SENDA LUNA LLENA | CALLE MAR DE ARMONIA | 1 | Monday | TORREY HILLS | Residential |
| S2322 | SS-027501-PV1 | VEREDA MAR DE PONDER | SENDA MAR DE PONDERO | CALLE MAR DE ARMONIA | 1 | Monday | TORREY HILLS | Residential |
| S2322 | SS-027502-PV1 | VEREDA MAR DE PONDER | BEGIN | SENDA MAR DE PONDERO | 1 | Monday | TORREY HILLS | Residential |
| S2322 | SS-027503-PV1 | VEREDA MAR DEL CORAZ | CTE MAR DEL CORAZON | CALLE MAR DE ARMONIA | 1 | Monday | TORREY HILLS | Major |
| S2322 | SS-027504-PV1 | VEREDA MAR DEL CORAZ | CARMEL MTN RD | CTE MAR DEL CORAZON | 1 | Monday | TORREY HILLS | Major |
| S2322 | SS-027797-PV1 | VIA MAR DE BALLENAS | CALLE ISABELINO | CALLE MAR DE BALLENA | 1 | Monday | TORREY HILLS | Residential |
| S2322 | SS-027798-PV1 | VIA MAR DE BALLENAS | CARMEL MTN RD | CALLE ISABELINO | 1 | Monday | TORREY HILLS | Residential |
| S2322 | SS-028115-PV1 | VOLANS ST | OCTANS ST | OCTANS ST | 6 | Tuesday | MIRA MESA | Residential |
| S2322 | SS-028320-PV1 | WATERTON RD | TIMSFORD RD | HASBROOK RD | 5 | Tuesday | MIRAMAR RANCH NORTH | Residential |
| S2322 | SS-028321-PV1 | WATERTON RD | COHANSEY RD | TIMSFORD RD | 5 | Tuesday | MIRAMAR RANCH NORTH | Residential |
| S2322 | SS-028322-PV1 | WATERTON RD | SPRING CANYON RD | COHANSEY RD | 5 | Tuesday | MIRAMAR RANCH NORTH | Residential |
| S2322 | SS-028452-PV1 | WEST CANYON AV | GRANITE RIDGE DR | AERO DR | 7 | | KEARNY MESA | Collector |
| S2322 | SS-028453-PV1 | WEST CANYON AV | WEST CANYON TR | GRANITE RIDGE DR | 7 | | KEARNY MESA | Collector |
| S2322 | SS-028454-PV1 | WEST CANYON AV | STONECREST BL | WEST CANYON TR | 7 | | KEARNY MESA | Collector |
| S2322 | SS-028455-PV1 | WEST CANYON AV | BRIAR CT | STONECREST BL | 7 | | KEARNY MESA | Major |
| S2322 | SS-028456-PV1 | WEST CANYON AV | BEGIN | BRIAR CT | 7 | | KEARNY MESA | Major |
| S2322 | SS-028457-PV1 | WEST CANYON TR | WEST CANYON AV | END | 7 | | KEARNY MESA | Residential |
| S2322 | SS-028884-PV1 | WINCHECK RD | PICKFORD RD | NORTH BROOKVILLE DR | 5 | Tuesday | MIRAMAR RANCH NORTH | Residential |
| S2322 | SS-030563-PV1 | HILLERY DR | BLACK MTN RD | WESTVIEW PY | 6 | , | MIRA MESA | Major |
| S2322 | SS-030650-PV1 | FAIRPORT WY | PACIFIC SHORES WY | EAST OCEAN AIR DR | 1 | | CARMEL VALLEY | Residential |
| S2322 | SS-030652-PV1 | FAIRPORT WY | SHOREPOINTE WY | PACIFIC SHORES WY | 1 | | CARMEL VALLEY | Residential |
| S2322 | SS-030653-PV1 | FAIRWIND CT | FAIRWIND WY | END | 1 | Monday | CARMEL VALLEY | Residential |
| \$2322 | SS-030654-PV1 | OCEAN RIDGE WY | FAIRWIND WY | FAIRPORT WY | 1 | Monday | CARMEL VALLEY | Residential |
| S2322 | SS-030655-PV1 | FAIRWIND WY | FAIRWIND CT | OCEAN RIDGE WY | 1 | Monday | CARMEL VALLEY | Residential |
| \$2322 | SS-030656-PV1 | OCEAN RIDGE WY | BEGIN | FAIRWIND WY | 1 | Monday | CARMEL VALLEY | Residential |
| \$2322 | SS-030657-PV1 | PACIFIC SHORES WY | LONGSHORE CT | FAIRPORT WY | 1 | Monday | CARMEL VALLEY | Residential |
| \$2322 | SS-030658-PV1 | LONGSHORE WY | PACIFIC SHORES WY | LONGSHORE CT | 1 | Monday | CARMEL VALLEY | Residential |
| S2322 | SS-030659-PV1 | LONGSHORE WY | SHOREPOINTE WY | LONGSHORE CT | 1 | Monday | CARMEL VALLEY | Residential |
| S2322 | SS-030660-PV1 | SHOREPOINTE WY | LONGSHORE WY | FAIRPORT WY | 1 | Monday | | Residential |
| S2322 | SS-030661-PV1 | LONGSHORE WY | FAIRWIND CT | SHOREPOINTE WY | 1 | Monday | CARMEL VALLEY | Residential |
| S2322 | SS-030662-PV1 | FAIRWIND CT | LONGSHORE WY | FAIRWIND WY | 1 | Monday | CARMEL VALLEY | Residential |
| S2322 | SS-030663-PV1 | LONGSHORE CT | BEGIN | LONGSHORE WY | 1 | Monday | CARMEL VALLEY | Residential |
| S2322 | SS-030664-PV1 | SHOREPOINTE WY | LONGSHORE WY | LONGSHORE WY | 1 | Monday | TORREY HILLS | Residential |
| S2322 | SS-030665-PV1 | LONGSHORE WY | SHOREPOINTE WY | FAIRWIND CT | 1 | , | TORREY HILLS | Residential |
| S2322 | SS-030665-PV1 | SHOREPOINTE WY | SHOREPOINTE CT | LONGSHORE WY | 1 | Monday Monday | TORREY HILLS | Residential |
| S2322 | SS-0306667-PV1 | SHOREPOINTE CT | SHOREPOINTE CT | END | 1 | Monday | TORREY HILLS | Residential |
| S2322 S2322 | | | | | 1 | , | | |
| | SS-030668-PV1 | SHOREPOINTE WY | BEGIN | SHOREPOINTE CT | | Monday | TORREY HILLS | Residential |
| S2322 | SS-031060-PV1 | BOTHE AV | BLOCH ST | CURIE PL | 1 | Monday | UNIVERSITY | Local |
| S2322 | SS-031349-PV1 | FAIRPORT WY | OCEAN RIDGE WY | SHOREPOINTE WY | 1 | Monday | CARMEL VALLEY | Residential |
| S2322 | SS-031404-PV1 | SUNDANCE AV | BEGIN | SIENNA CT | 5 | Tuesday | TORREY HIGHLANDS | Residential |
| S2322 | SS-031405-PV1 | SIENNA CT | SUNDANCE AV | END | 5 | Tuesday | TORREY HIGHLANDS | Residential |

ATTACHMENT F

RESERVED

ATTACHMENT G

CONTRACT AGREEMENT

ATTACHMENT G

CONTRACT AGREEMENT

CONSTRUCTION CONTRACT

This contract is made and entered into between THE CITY OF SAN DIEGO, a municipal corporation, herein called "City", and <u>Pavement Coatings Co.</u>, herein called "Contractor" for construction of **Slurry Seal Group 2322**; Bid No. **K-23-2172-DBB-3**; in the total amount of <u>FOUR MILLION EIGHT</u> <u>HUNDRED SEVENTY ONE THOUSAND NINE HUNDRED FORTY DOLLARS AND FORTY EIGHT CENTS</u> (\$4,871,940.48), which is comprised of the Base Bid, consisting of an amount not to exceed \$4,871,940.48.

IN CONSIDERATION of the payments to be made hereunder and the mutual undertakings of the parties hereto, City and Contractor agree as follows:

- 1. The following are incorporated into this contract as though fully set forth herein:
 - (a) The attached Faithful Performance and Payment Bonds.
 - (b) The attached Proposal included in the Bid documents by the Contractor.
 - (c) Reference Standards listed in the Instruction to Bidders and the Supplementary Special Provisions (SSP).
 - (d) That certain documents entitled **Slurry Seal Group 2322**, on file in the office of the Purchasing & Contracting Department as Document No. **21005218**, as well as all matters referenced therein.
- 2. The Contractor shall perform and be bound by all the terms and conditions of this contract and in strict conformity therewith shall perform and complete in a good and workmanlike manner **Slurry Seal Group 2322**, Bid Number **K-23-2172-DBB-3**, San Diego, California.
- 3. For such performances, the City shall pay to Contractor the amounts set forth at the times and in the manner and with such additions or deductions as are provided for in this contract, and the Contractor shall accept such payment in full satisfaction of all claims incident to such performances.
- 4. No claim or suit whatsoever shall be made or brought by Contractor against any officer, agent, or employee of the City for or on account of anything done or omitted to be done in connection with this contract, nor shall any such officer, agent, or employee be liable hereunder.
- 5. This contract is effective as of the date that the Mayor or designee signs the agreement and is approved by the City Attorney in accordance with San Diego Charter Section 40.

CONTRACT AGREEMENT (continued)

IN WITNESS WHEREOF, this Agreement is signed by the City of San Diego, acting by and through its Mayor or designee, pursuant to Municipal Code <u>§22.3102</u> authorizing such execution.

THE CITY OF SAN DIEGO

Print Name:

a 22 B

Stephen Samara

Principal Contract Specialist Purchasing & Contracting Dept. APPROVED AS TO FORM

Mara W. Elliott, City Attorney

Print Name:____

Deputy City Attorney

RYAN P. GERRIT

| Date: | 6/15/2023 |
|---------------|---------------------------------------|
| CONTRACT | TOR A |
| ву | AM |
| Print-Narbe | James Wu |
| \mathcal{O} | |
| | Vice President |
| Date: | 5/31/2023 |
| City of San | Diego License No.: <u>B2011011250</u> |

Date: 6/21/2023

State Contractor's License No.: 303609

DEPARTMENT OF INDUSTRIAL RELATIONS (DIR) REGISTRATION NUMBER: 1000003382

CERTIFICATIONS AND FORMS

The Bidder, by submitting its electronic bid, agrees to and certifies under penalty of perjury under the laws of the State of California, that the certifications, forms and affidavits submitted as part of this bid are true and correct.

BIDDER'S GENERAL INFORMATION

To the City of San Diego:

Pursuant to "Notice Inviting Bids", specifications, and requirements on file with the City Clerk, and subject to all provisions of the Charter and Ordinances of the City of San Diego and applicable laws and regulations of the United States and the State of California, the undersigned hereby proposes to furnish to the City of San Diego, complete at the prices stated herein, the items or services hereinafter mentioned. The undersigned further warrants that this bid is not made in the interest of, or on behalf of, any undisclosed person, partnership, company, association, organization, or corporation; that the bid is genuine and not collusive or sham; that the bidder has not directly or indirectly induced or solicited any other bidder to put in a false or sham bid, and has not directly or indirectly colluded, conspired, connived, or agreed with any bidder or anyone else to put in a sham bid, or that anyone shall refrain from bidding; that the bidder has not in any manner, directly or indirectly, sought by agreement, communication, or conference with anyone to fix the bid price of the bidder or any other bidder, or to fix any overhead, profit, or cost element of the bid price, or of that of any other bidder, or to secure any advantage against the public body awarding the contract of anyone interested in the proposed contract; that all statements contained in the bid are true; and, further, that the bidder has not, directly or indirectly, submitted his or her bid price or any breakdown thereof, or the contents thereof, or divulged information or data relative thereto, or paid, and will not pay, any fee to any corporation, partnership, company, association, organization, bid depository, or to any member or agent thereof to effectuate a collusive or sham bid.

The undersigned bidder(s) further warrants that bidder(s) has thoroughly examined and understands the entire Contract Documents (plans and specifications) and the Bidding Documents therefore, and that by submitting said Bidding Documents as its bid proposal, bidder(s) acknowledges and is bound by the entire Contract Documents, including any addenda issued thereto, as such Contract Documents incorporated by reference in the Bidding Documents.

NON-COLLUSION AFFIDAVIT TO BE EXECUTED BY BIDDER AND SUBMITTED WITH BID UNDER 23 UNITED STATES CODE 112 AND PUBLIC CONTRACT CODE 7106

State of California

County of San Diego

The bidder, being first duly sworn, deposes and says that he or she is authorized by the party making the foregoing bid that the bid is not made in the interest of, or on behalf of, any undisclosed person, partnership, company, association, organization, or corporation; that the bid is genuine and not collusive or sham; that the bidder has not directly or indirectly induced or solicited any other bidder to put in a false or sham bid, and has not directly or indirectly colluded, conspired, connived, or agreed with any bidder or anyone else to put in a sham bid, or that anyone shall refrain from bidding; that the bidder has not in any manner, directly or indirectly, sought by agreement, communication, or conference with anyone to fix the bid price of the bidder or any other bidder, or to fix any overhead, profit, or cost element of the bid price, or of that of any other bidder, or to secure any advantage against the public body awarding the contract of anyone interested in the proposed contract; that all statements contained in the bid are true; and further, that the bidder has not, directly or indirectly, submitted his or her bid price or any breakdown thereof, or the contents thereof, or divulged information or data relative thereto, or paid, and will not pay, any fee to any corporation, partnership, company association, organization, bid depository, or to any member or agent thereof to effectuate a collusive or sham bid.

DRUG-FREE WORKPLACE

I hereby certify that I am familiar with the requirements of San Diego City Council Policy No. 100-17 regarding Drug-Free Workplace as outlined in the WHITEBOOK, Section 5-1.3, "Drug-Free Workplace", of the project specifications, and that;

This company has in place a drug-free workplace program that complies with said policy. I further certify that each subcontract agreement for this project contains language which indicates the subcontractor's agreement to abide by the provisions of subdivisions a) through c) of the policy as outlined.

AMERICANS WITH DISABILITIES ACT (ADA) COMPLIANCE CERTIFICATION

I hereby certify that I am familiar with the requirements of San Diego City Council Policy No. 100-4 regarding the Americans With Disabilities Act (ADA) outlined in the WHITEBOOK, Section 5-1.2, "California Building Code, California Code of Regulations Title 24 and Americans with Disabilities Act". of the project specifications, and that:

This company has in place workplace program that complies with said policy. I further certify that each subcontract agreement for this project contains language which indicates the subcontractor's agreement to abide by the provisions of the policy as outlined.

CONTRACTOR STANDARDS – PLEDGE OF COMPLIANCE

I declare under penalty of perjury that I am authorized to make this certification on behalf of the company submitting this bid/proposal, that as Contractor, I am familiar with the requirements of City of San Diego Municipal Code § 22.3004 regarding Contractor Standards as outlined in the WHITEBOOK, Section 5-1.4, ("Contractor Standards and Pledge of Compliance"), of the project specifications, and that Contractor has complied with those requirements.

I further certify that each of the Contractor's subcontractors has completed a Pledge of Compliance attesting under penalty of perjury of having complied with City of San Diego Municipal Code § 22.3004.

EQUAL BENEFITS ORDINANCE CERTIFICATION

I declare under penalty of perjury that I am familiar with the requirements of and in compliance with the City of San Diego Municipal Code § 22.4300 regarding Equal Benefits Ordinance.

EQUAL PAY ORDINANCE CERTIFICATION

Contractor shall comply with the Equal Pay Ordinance (EPO) codified in the San Diego Municipal Code (SDMC) at section 22.4801 through 22.4809, unless compliance is not required based on an exception listed in SDMC section 22.4804.

Contractor shall require all of its subcontractors to certify compliance with the EPO in their written subcontracts.

Contractor must post a notice informing its employees of their rights under the EPO in the workplace or job site.

By signing this Contract with the City of San Diego, Contractor acknowledges the EPO requirements and pledges ongoing compliance with the requirements of SDMC Division 48, section 22.4801 et seq., throughout the duration of this Contract.

PRODUCT ENDORSEMENT

I declare under penalty of perjury that I acknowledge and agree to comply with the provisions of City of San Diego Administrative Regulation 95.65, concerning product endorsement. Any advertisement identifying or referring to the City as the user of a product or service requires the prior written approval of the City.

AFFIDAVIT OF DISPOSAL

(To be submitted upon completion of Construction pursuant to the contracts Certificate of Completion)

WHEREAS, on the _____ DAY OF _____, 2____ the undersigned entered into and executed a contract with the City of San Diego, a municipal corporation, for:

Slurry Seal Group 2322

(Project Title)

as particularly described in said contract and identified as Bid No. **K-23-2172-DBB-3**; SAP No. (IO) **21005218**; and **WHEREAS**, the specification of said contract requires the Contractor to affirm that "all brush, trash, debris, and surplus materials resulting from this project have been disposed of in a legal manner"; and **WHEREAS**, said contract has been completed and all surplus materials disposed of:

NOW, THEREFORE, in consideration of the final payment by the City of San Diego to said Contractor under the terms of said contract, the undersigned Contractor, does hereby affirm that all surplus materials as described in said contract have been disposed of at the following location(s)

and that they have been disposed of according to all applicable laws and regulations.

Dated this ______, _____, _____,

Ву:_____

Contractor

ATTEST:

State of _____ County of _____

On this______ DAY OF _____, 2____, before the undersigned, a Notary Public in and for said County and State, duly commissioned and sworn, personally appeared______ known to me to be the ______ Contractor named in the foregoing Release, and whose name is subscribed thereto, and acknowledged to me that said Contractor executed the said Release.

Notary Public in and for said County and State

LIST OF SUBCONTRACTORS

*** PROVIDED FOR ILLUSTRATIVE PURPOSES ONLY *** TO BE SUBMITTED IN ELECTRONIC FORMAT ONLY*** SEE INSTRUCTIONS TO BIDDERS, FOR FURTHER INFORMATION

In accordance with the requirements of the "Subletting and Subcontracting Fair Practices Act", Section 4100, of the California Public Contract Code (PCC), the Bidder is to list below the name, address and license number of each Subcontractor who will perform work, labor, render services or specially fabricate and install a portion [type] of the work or improvement, in an amount of or in excess of 0.5% of the Contractor's total Bid. Failure to comply with this requirement may result in the Bid being rejected as non-responsive. The Contractor is to list only one Subcontractor for each portion of the Work. The Bidder's attention is directed to the Special Provisions – General; Paragraph 2-3 Subcontracts, which stipulates the percentage of the Work to be performed with the Bidder's own forces. The Bidder is to also list all SLBE, ELBE, DBE, DVBE, MBE, WBE, OBE, SDB, WoSB, HUBZone, and SDVOSB Subcontractors for which the Bidders are seeking recognition towards achieving any mandatory, voluntary, or both subcontracting participation percentages.

| NAME, ADDRESS AND TELEPHONE NUMBER OF SUBCONTRACTOR | CONSTRUCTOR OR DESIGNER | SUBCONTRACTOR LICENSE NUMBER | TYPE OF WORK | DOLLAR VALUE OF SUBCONTRACT | MBE, WBE, DBE, DVBE, OBE, ELBE, SLBE, SDB, WoSB, HUBZone, OR SDVOSB® | WHERE CERTIFIED® | CHECK IF JOINT VENTURE PARTNERSHIP |
|--|----------------------------|---------------------------------|-----------------|-----------------------------------|---|---------------------|--|
| Name: | | | | | | | |
| Name: | | | | | | | |

① As appropriate, Bidder shall identify Subcontractor as one of the following and shall include a valid proof of certification (except for OBE, SLBE and ELBE):
Certified Minority Business Enterprise

| | Certified Minority Business Enterprise | IVIBE | Certified woman Business Enterprise | VVBE |
|---|--|---------|--|----------|
| | Certified Disadvantaged Business Enterprise | DBE | Certified Disabled Veteran Business Enterprise | DVBE |
| | Other Business Enterprise | OBE | Certified Emerging Local Business Enterprise | ELBE |
| | Certified Small Local Business Enterprise | SLBE | Small Disadvantaged Business | SDB |
| | Woman-Owned Small Business | WoSB | HUBZone Business | HUBZone |
| | Service-Disabled Veteran Owned Small Business | SDVOSB | | |
| 2 | As appropriate, Bidder shall indicate if Subcontractor is certif | ied by: | | |
| | City of San Diego | CITY | State of California Department of Transportation | CALTRANS |
| | California Public Utilities Commission | CPUC | | |
| | State of California's Department of General Services | CADoGS | City of Los Angeles | LA |
| | State of California | CA | U.S. Small Business Administration | SBA |
| | | | | |

The Bidder will not receive any subcontracting participation percentages if the Bidder fails to submit the required proof of certification.

NAMED EQUIPMENT/MATERIAL SUPPLIER LIST

*** PROVIDED FOR ILLUSTRATIVE PURPOSES ONLY *** TO BE SUBMITTED IN ELECTRONIC FORMAT ONLY *** SEE INSTRUCTIONS TO BIDDERS FOR FURTHER INFORMATION

| NAME, ADDRESS AND TELEPHONE NUMBER OF N VENDOR/SUPPLIER | MATERIALS OR SUPPLIES | DOLLAR VALUE OF MATERIAL OR SUPPLIES | SUPPLIER (Yes/No) | MANUFACTURER (Yes/No) | MBE, WBE, DBE, DVBE, OBE, ELBE, SLBE, SDB, WoSB, HUBZone, OR SDVOSB① | WHERE CERTIFIED@ |
|---|--|--|--------------------------------|---|---|---------------------|
| Name: | | | | | | |
| Name: | | | | | | |
| As appropriate, Bidder shall identify Vendor/Suppl Certified Minority Business Enterprise Certified Disadvantaged Business Enterprise Other Business Enterprise | lier as one of the follo ME DB OB | E Certifi E Certifi | ed Woman Bus ed Disabled Ve | of certification (except siness Enterprise eteran Business Enterp ocal Business Enterpri | prise | WBE DVBE ELBE |

Certified Small Local Business Enterprise SLBE Small Disadvantaged Business SDB Woman-Owned Small Business WoSB **HUBZone Business** HUBZone Service-Disabled Veteran Owned Small Business SDVOSB As appropriate, Bidder shall indicate if Vendor/Supplier is certified by: 2 State of California Department of Transportation City of San Diego CITY CALTRANS California Public Utilities Commission CPUC State of California's Department of General Services CADoGS City of Los Angeles LA State of California CA U.S. Small Business Administration SBA

The Bidder will not receive any subcontracting participation percentages if the Bidder fails to submit the required proof of certification.

ELECTRONICALLY SUBMITTED FORMS

FAILURE TO FULLY <u>COMPLETE</u> AND SUBMIT ANY OF THE FOLLOWING FORMS WILL DEEM YOUR BID NON-RESPONSIVE.

PLANETBIDS WILL NOT ALLOW FOR BID SUBMISSIONS WITHOUT THE ATTACHMENT OF THESE FORMS

The following forms are to be completed by the bidder and submitted (uploaded) electronically with the bid in PlanetBids.

- A. BID BOND See Instructions to Bidders, Bidders Guarantee of Good Faith (Bid Security) for further instructions
- **B. CONTRACTOR'S CERTIFICATION OF PENDING ACTIONS**
- C. MANDATORY DISCLOSURE OF BUSINESS INTERESTS FORM
- D. DEBARMENT AND SUSPENSION CERTIFICATION FOR PRIME CONTRACTOR
- E. DEBARMENT AND SUSPENSION CERTIFICATION FOR SUBCONTRACTORS, SUPPLIERS AND MANUFACTURERS

BID BOND

See Instructions to Bidders, Bidder Guarantee of Good Faith (Bid Security)

KNOW ALL MEN BY THESE PRESENTS,

| That | Pavement Coatings Co. | as | Principal, |
|--------------|--|------------------|------------|
| and _ | The Ohio Casualty Insurance Company | as Surety, | are held |
| and | firmly bound unto The City of San Diego hereinafter called | "OWNER," in | the sum |
| of <u>10</u> | % OF THE TOTAL BID AMOUNT for the payment of which sum, well a | nd truly to be i | made, we |
| bind | ourselves, our heirs, executors, administrators, successors, and assig | ns, jointly and | severally, |
| firml | y by these presents. | | |

WHEREAS, said Principal has submitted a Bid to said OWNER to perform the WORK required under the bidding schedule(s) of the OWNER's Contract Documents entitled

Slurry Seal Group 2322

NOW THEREFORE, if said Principal is awarded a contract by said OWNER and, within the time and in the manner required in the "Notice Inviting Bids" enters into a written Agreement on the form of agreement bound with said Contract Documents, furnishes the required certificates of insurance, and furnishes the required Performance Bond and Payment Bond, then this obligation shall be null and void, otherwise it shall remain in full force and effect. In the event suit is brought upon this bond by said OWNER and OWNER prevails, said Surety shall pay all costs incurred by said OWNER in such suit, including a reasonable attorney's fee to be fixed by the court.

| SIGNED AND SEALED, this19th | day of, 20 <u>23</u> |
|---|---|
| Pavement Coatings Co. (SEAL) (Principal) | The Ohio Casualty Insurance Company(SEAL) (Surety) |
| All | By: Maniel - Ri |
| (SEALAND NOTARIAL ACKNOWLEDGEMENT OF SURE | (Signature) Marisella Rivera, Attorney-in-Fact |
| | |



This Power of Attorney limits the acts of those named herein, and they have no authority to bind the Company except in the manner and to the extent herein stated.

> Liberty Mutual Insurance Company The Ohio Casualty Insurance Company West American Insurance Company

Certificate No: 8208193-971991

POWER OF ATTORNEY

KNOWN ALL PERSONS BY THESE PRESENTS: That The Ohio Casualty Insurance Company is a corporation duly organized under the laws of the State of New Hampshire, that Liberty Mutual Insurance Company is a corporation duly organized under the laws of the State of Massachusetts, and West American Insurance Company is a corporation duly organized under the laws of the State of Indiana (herein collectively called the "Companies"), pursuant to and by authority herein set forth, does hereby name, constitute and appoint, Brian A. McGoldrick, Brigid Lopez, Evett Lam, Marisella Rivera

all of the city of Placentia state of each individually if there be more than one named, its true and lawful attorney-in-fact to make, CA execute, seal, acknowledge and deliver, for and on its behalf as surety and as its act and deed, any and all undertakings, bonds, recognizances and other surety obligations, in pursuance of these presents and shall be as binding upon the Companies as if they have been duly signed by the president and attested by the secretary of the Companies in their own proper persons.

IN WITNESS WHEREOF, this Power of Attorney has been subscribed by an authorized officer or official of the Companies and the corporate seals of the Companies have been affixed thereto this 21st day of June 2022





West American Insurance Company By:

David M. Carey, Assistant Secretary

Liberty Mutual Insurance Company

The Ohio Casualty Insurance Company

State of PENNSYLVANIA County of MONTGOMERY

guarantees.

value

letter of credit

note, loan, lett ate or residual

On this 21st day of 2022 before me personally appeared David M. Carey, who acknowledged himself to be the Assistant Secretary of Liberty Mutual Insurance June Company, The Ohio Casualty Company, and West American Insurance Company, and that he, as such, being authorized so to do, execute the foregoing instrument for the purposes therein contained by signing on behalf of the corporations by himself as a duly authorized officer.

IN WITNESS WHEREOF, I have hereunto subscribed my name and affixed my notarial seal at King of Prussia, Pennsylvania, on the day and year first above written.



vealth of Pennsylvania - Notary Sea Teresa Pastella, Notary Public Montgomery County My commission expires March 28, 2025 Commission number 1126044 er. Pennsylvania Association of Notaries

Not valid for mortgage, note currency rate, interest rate This Power of Attorney is made and executed pursuant to and by authority of the following By-laws and Authorizations of The Ohio Casualty Insurance Company, Liberty Mutual Insurance Company, and West American Insurance Company which resolutions are now in full force and effect reading as follows:

ARTICLE IV - OFFICERS: Section 12. Power of Attorney.

For bond and/or Power of Attorney (POA) verification inquiries, please call 610-832-8240 or email HOSUR@libertymutual.com Any officer or other official of the Corporation authorized for that purpose in writing by the Chairman or the President, and subject to such limitation as the Chairman or the President may prescribe, shall appoint such attorneys-in-fact, as may be necessary to act in behalf of the Corporation to make, execute, seal, acknowledge and deliver as surety any and all undertakings, bonds, recognizances and other surety obligations. Such attorneys-in-fact, subject to the limitations set forth in their respective powers of attorney, shall have full power to bind the Corporation by their signature and execution of any such instruments and to attach thereto the seal of the Corporation. When so executed, such instruments shall be as binding as if signed by the President and attested to by the Secretary. Any power or authority granted to any representative or attorney-in-fact under the provisions of this article may be revoked at any time by the Board, the Chairman, the President or by the officer or officers granting such power or authority.

ARTICLE XIII - Execution of Contracts: Section 5. Surety Bonds and Undertakings.

Any officer of the Company authorized for that purpose in writing by the chairman or the president, and subject to such limitations as the chairman or the president may prescribe, shall appoint such attorneys-in-fact, as may be necessary to act in behalf of the Company to make, execute, seal, acknowledge and deliver as surety any and all undertakings, bonds, recognizances and other surety obligations. Such attorneys-in-fact subject to the limitations set forth in their respective powers of attorney, shall have full power to bind the Company by their signature and execution of any such instruments and to attach thereto the seal of the Company. When so executed such instruments shall be as binding as if signed by the president and attested by the secretary.

Certificate of Designation - The President of the Company, acting pursuant to the Bylaws of the Company, authorizes David M. Carey, Assistant Secretary to appoint such attorneys-infact as may be necessary to act on behalf of the Company to make, execute, seal, acknowledge and deliver as surety any and all undertakings, bonds, recognizances and other surety obligations.

Authorization - By unanimous consent of the Company's Board of Directors, the Company consents that facsimile or mechanically reproduced signature of any assistant secretary of the Company, wherever appearing upon a certified copy of any power of attorney issued by the Company in connection with surety bonds, shall be valid and binding upon the Company with the same force and effect as though manually affixed.

I, Renee C. Llewellyn, the undersigned, Assistant Secretary, The Ohio Casualty Insurance Company, Liberty Mutual Insurance Company, and West American Insurance Company do hereby certify that the original power of attorney of which the foregoing is a full, true and correct copy of the Power of Attorney executed by said Companies, is in full force and effect and has not been revoked.

IN TESTIMONY-WHEREOF, I have hereunto set my hand and affixed the seals of said Companies this 19 day of April 2023




LMS-12873-LMIC-OCIC WAR Multi Co 02/21 ತಿಲ್ಲ ಕ್ಷೇತ್ರ

CALIFORNIA ALL-PURPOSE ACKNOWLEDGMENT

| A notary public or othe | r officer completing this | certificate verifies only the identity of the individual who signed the |
|-------------------------|-----------------------------|---|
| document to which this | certificate is attached, an | id not the truthfulness, accuracy, or validity of that document. |
| State of California | |) |
| County of <u>Orange</u> | |) |
| On April 19, 2023 | before me, | Evett Lam, Notary Public |
| Date | | Here Insert Name and Title of the Officer |
| personally appeared | Marisella Rivera | |
| Contractor and a first | | Name(s) of Signer(s) |

who proved to me on the basis of satisfactory evidence to be the person(s) whose name(s) is/are subscribed to the within instrument and acknowledged to me that he/she/they executed the same in his/her/their authorized capacity(ies), and that by his/her/their signature(s) on the instrument the person(s), or the entity upon behalf of which the person(s) acted, executed the instrument.



I certify under PENALTY OF PERJURY under the laws of the State of California that the foregoing paragraph is true and correct.

WITNESS my hand and official seal.

Signature

Signature of Notary Public

Place Notary Seal Above

OPTIONAL .

Though this section is optional, completing this information can deter alteration of the document or fraudulent reattachment of this form to an unintended document.

| Title or Type of Docume | | Docu | iment Date: | |
|---|-----------------------|-------------------------------|-------------------------|--|
| Number of Pages: | Signer(s) Other Tha | | | |
| Capacity(ies) Claimed b Signer's Name: | | | | |
| Corporate Officer - Ti | | Corporate Officer - Title(s): | | |
| Partner – Limited | | | Limited 🗌 General | |
| 🗌 Individual 🛛 🗌 Atto | orney in Fact | Individual | Attorney in Fact | |
| 🗆 Trustee 🛛 🗆 Gua | ardian or Conservator | Trustee | Guardian or Conservator | |
| Other: | | Other: | | |
| Signer Is Representing: | | Signer Is Repre | esenting: | |


©2014 National Notary Association • www.NationalNotary.org • 1-800-US NOTARY (1-800-876-6827) Item #5907

CALIFORNIA ALL-PURPOSE ACKNOWLEDGMENT

A notary public or other officer completing this certificate verifies only the identity of the individual who signed the document to which this certificate is attached, and not the truthfulness, accuracy, or validity of that document.

| State of Cal | ifornia | |) | |
|--------------|----------------|------------|---|--|
| County of _ | Riverside | | _) | |
| On | April 19, 2023 | before me, | Eduardo Salmeron, Notary Public | |
| | Date | | Here Insert Name and Title of the Officer | |
| personally a | appeared | | James Wu | |
| | | | Name(\$) of Signer(\$) | |

who proved to me on the basis of satisfactory evidence to be the person(s) whose name(s) is/a/e subscribed to the within instrument and acknowledged to me that he/sl/e/th/e/y executed the same in his/h/e/th/e/ir authorized capacity(i/e/s), and that by his/h/e/r/th/e/ir signature(s) on the instrument the person(s), or the entity upon behalf of which the person(s) acted, executed the instrument.



I certify under PENALTY OF PERJURY under the laws of the State of California that the foregoing paragraph is true and correct.

WITNESS my hand and official seal.

Signature

Signature of Notary Public

Place Notary Seal Above

OPTIONAL -

Though this section is optional, completing this information can deter alteration of the document or fraudulent reattachment of this form to an unintended document.

| Document Date: 04/19/2023 | | |
|---------------------------------|--|--|
| an Named Above: | | |
| Signer's Name: | | |
| Corporate Officer – Title(s): | | |
| Partner - Limited General | | |
| Individual Attorney in Fact | | |
| Trustee Guardian or Conservator | | |
| Signer Is Representing: | | |
| | | |

©2014 National Notary Association • www.NationalNotary.org • 1-800-US NOTARY (1-800-876-6827) Item #5907

CONTRACTOR'S CERTIFICATION OF PENDING ACTIONS

As part of its bid or proposal (Non-Price Proposal in the case of Design-Build contracts), the Bidder shall provide to the City a list of all instances within the past 10 years where a complaint was filed or pending against the Bidder in a legal or administrative proceeding alleging that Bidder discriminated against its employees, subcontractors, vendors or suppliers, and a description of the status or resolution of that complaint, including any remedial action taken.

CHECK ONE BOX ONLY.

- X The undersigned certifies that within the past 10 years the Bidder has NOT been the subject of a complaint or pending action in a legal administrative proceeding alleging that Bidder discriminated against its employees, subcontractors, vendors or suppliers.
- The undersigned certifies that within the past 10 years the Bidder has been the subject of a complaint or pending action in a legal administrative proceeding alleging that Bidder discriminated against its employees, subcontractors, vendors or suppliers. A description of the status or resolution of that complaint, including any remedial action taken and the applicable dates is as follows:

| DATE OF CLAIM | LOCATION | DESCRIPTION OF CLAIM | Litigation (Y/N) | STATUS | RESOLUTION/REMEDIAL ACTION TAKEN |
|------------------|---------------------------------------|----------------------|---------------------|--------|-------------------------------------|
| | | N/A | | | |
| | | | | | |
| | | | | | |
| | · · · · · · · · · · · · · · · · · · · | | | | |
| | | + | | | |
| | | | | | |

Contractor Name: Pavement Coatings Co. Vice President James Wu Certified By Title 1111111111 Nam 4/17/2023 Date Signature **USE ADDITIONAL FORMS AS NECESSARY**

Mandatory Disclosure of Business Interests Form

BIDDER/PROPOSER INFORMATION

| Legal N | lame | | DBA |
|------------------------|---------------|--------------|--------------|
| Pavement Coatings Co | • | | N/A |
| Street Address | City | State Zip | |
| 10240 San Sevaine Way, | Jurupa Valley | CA | 91752 |
| Contact Person, Title | · · · · · | Phone | Fax |
| James Wu, Vice Preside | nt | 714-826-3011 | 714-826-3129 |

Provide the name, identity, and precise nature of the interest* of all persons who are directly or indirectly involved** in this proposed transaction (SDMC § 21.0103).

* The precise nature of the interest includes:

- the percentage ownership interest in a party to the transaction,
- the percentage ownership interest in any firm, corporation, or partnership that will receive funds from the
- transaction, the value of any financial interest in the transaction,
- any contingent interest in the transaction and the value of such interest should the contingency be satisfied, and any
- philanthropic, scientific, artistic, or property interest in the transaction.

** Directly or indirectly involved means pursuing the transaction by:

- communicating or negotiating with City officers or employees,
- submitting or preparing applications, bids, proposals or other documents for purposes of contracting with the City,
- or directing or supervising the actions of persons engaged in the above activity.

| Name | Title/Position | | |
|--------------------------------------|--|--|--|
| Doug Ford | President | | |
| City and State of Residence | Employer (if different than Bidder/Proposer) | | |
| Jurupa Valley, California | Pavement Coatings Co. | | |
| Interest in the transaction | | | |
| General Contractors - 50% or Greater | | | |

| Name | Title/Position | | | |
|--------------------------------------|--|--|--|--|
| James Wu | Vice President | | | |
| City and State of Residence | Employer (if different than Bidder/Proposer) | | | |
| Jurupa Valley, California | Pavement Coatings Co. | | | |
| Interest in the transaction | | | | |
| General Contractors - 50% or Greater | | | | |

* Use Additional Pages if Necessary *

Under penalty of perjury under the laws of the State of California L certify that I am responsible for the completeness and accuracy of the responses contained herein, and that all information provided is true, full and complete to the best of my knowledge and belief. I agree to provide written notice to the Mayor or Designee within five (5) business days if, at any time, I learn that any portion of this Mandatory Disclosure of Business Interests Form requires an undated response. Failure to timely provide the Mayor or Designee with written notice is grounds for Contract ermination.

James Wu - Vice President

Print Name, Title

ignature

04/17/2023

Failure to sign and submit this form with the bid/proposal shall make the bid/proposal non-responsive. In the case of an informal solicitation, the contract will not be awarded unless a signed and completed Mandatory Disclosure of Business Interests Form is submitted.

DEBARMENT AND SUSPENSION CERTIFICATION

PRIME CONTRACTOR

FAILURE TO COMPLETE AND SUBMIT AT TIME OF BID SHALL RENDER BID NON-RESPONSIVE

EFFECT OF DEBARMENT OR SUSPENSION

To promote integrity in the City's contracting processes and to protect the public interest, the City shall only enter into contracts with responsible- bidders and contractors. In accordance with San Diego Municipal Code §22.0814 (a): *Bidders* and *contractors* who have been *debarred* or *suspended* are excluded from submitting bids, submitting responses to requests for proposal or qualifications, receiving *contract* awards, executing *contracts*, participating as a *subcontractor*, employee, agent or representative of another *person* contracting with the City.

As part of its bid or proposal (Non-Price Proposal in the case of Design-Build contracts), the Bidder shall provide to the City a list of Names of the Principal Individual owner(s).

The names of all persons interested in the foregoing proposal as Principals are as follows:

| NAME | TITLE | | |
|---------------|----------------|--|--|
| Doug Ford | President | | |
| James Wu | Vice President | | |
| Tom Mucenski | Secretary | | |
| Nathan Beyler | Treasurer | | |

IMPORTANT NOTICE: If Bidder or other interested person is a corporation, state secretary, treasurer, and manager thereof; if a co-partnership, state true name of firm, also names of all individual co-partners composing firm; if Bidder or other interested person is an individual, state first and last names in full.

The Bidder, under penalty of perjury, certifies that, except as noted below, he/she or any person associated therewith in the capacity of owner, partner, director, officer, manager:

- Is not currently under suspension, debarment, voluntary exclusion, or determination of ineligibility by any Federal, State or local agency;
- has not been suspended, debarred, voluntarily excluded or determined ineligible by any Federal, State or local agency within the past 3 years;
- does not have a proposed debarment pending; and
- has not been indicted, convicted, or had a civil judgment rendered against it by a court of competent jurisdiction in any matter involving fraud or official misconduct within the past 3 years.

If there are any exceptions to this certification, insert the exceptions in the following space.

N/A Exceptions will be considered in determining bidder responsibility. For any exception noted above, indicate below to whom it applies, initiating agency, and dates of action. Pavement Coatings Co. Contractor Name: Title Vice President James Wu Certified By Date 04/17/2023 Signature NOTE Providing false information may result in criminal prosecution or administrative sanctions. Slurry Seal Group 2322 160 | Page Bid No.: K-23-2172-DBB-3

DEBARMENT AND SUSPENSION CERTIFICATION

SUBCONTRACTORS, SUPPLIERS AND MANUFACTURERS *TO BE COMPLETED BY BIDDER* FAILURE TO COMPLETE AND SUBMIT AT TIME OF BID SHALL RENDER BID NON-RESPONSIVE

Names of the Principal individual owner(s)

As part of its bid or proposal (Non-Price Proposal in the case of Design-Build contracts), the Bidder shall provide to the City a list of Names of the Principal Individual owner(s) for their subcontractor/supplier/manufacturers.

Please indicate if principal owner is serving in the capacity of subcontractor, supplier, and/or manufacturer:

| X | SUBCONTRACTOR | 🔲 su | PPLIER | | MANUFACTURER |
|---------|-----------------------------|-----------------------------|-------------|---------------------|---------------------|
| ΓRA | NAME FFIC LOOPS CRACK | FILLING, INC | MAI-LA | TITL AN NGUYEN | |
| X | SUBCONTRACTOR | □ su | PPLIER | | MANUFACTURER |
| ST | NAME ATEWIDE STRIPES, I | NC | DAVIDE | TITL BRILHANT | E - PRESIDENT |
| X | SUBCONTRACTOR | s∪ | PPLIER | | MANUFACTURER |
| PA | NAME VEMENT REHAB CO | MPANY | ROBERT | TITI F STEEN - P | |
| X | SUBCONTRACTOR | □ su | PPLIER | | MANUFACTURER |
| 35 | NAME BIXTY INNOVATION, I | NC | MOHAM | TITI 1AD MUHSII | .E N - PRESIDENT |
| Contra | Actor Name: | ngs Co. | | | |
| Certifi | ed By James Wu | | 1 | Title Vice I | President |
| | 14 | Rame M | | Date | 7/2023 |
| | 40 | Signature *USE ADDITIONAL F | ORMS AS NEC | ESSARY** | |
| | \bigcirc | | | | |

AND DUDING

DEBARMENT AND SUSPENSION CERTIFICATION

SUBCONTRACTORS, SUPPLIERS AND MANUFACTURERS *TO BE COMPLETED BY BIDDER* FAILURE TO COMPLETE AND SUBMIT AT TIME OF BID SHALL RENDER BID NON-RESPONSIVE

Names of the Principal individual owner(s)

As part of its bid or proposal (Non-Price Proposal in the case of Design-Build contracts), the Bidder shall provide to the City a list of Names of the Principal Individual owner(s) for their subcontractor/supplier/manufacturers.

Please indicate if principal owner is serving in the capacity of subcontractor, supplier, and/or manufacturer:

| NAME TITLE SUPERIOR READY MIX CHRIS BROUWER - VP SALES SUBCONTRACTOR SUPPLIER NAME TITLE SUBCONTRACTOR SUPPLIER MANUFACTUR MANUFACTUR SUBCONTRACTOR SUPPLIER MANUFACTUR MANUFACTUR SUBCONTRACTOR SUPPLIER MANUFACTUR MANUFACTUR Pavement Coatings Co. MANUFACTUR | SUBCONTRACTOR | X SI | JPPLIER | | MANUFACTURER |
|---|----------------------|-----------|---------------|--------------|--------------|
| NAME TITLE SUPERIOR READY MIX CHRIS BROUWER - VP SALES SUBCONTRACTOR SUPPLIER NAME TITLE NAME TITLE SUBCONTRACTOR SUPPLIER SUBCONTRACTOR SUPPLIER MANUFACTUR SUBCONTRACTOR SUPPLIER MANUFACTUR SUBCONTRACTOR SUBCONTRACTOR SUBCONTRACTOR SUPPLIER MANUFACTUR MANUFACTUR Contractor Name: Pavement Coatings Co. Contractor Name: James Wu Name Jate O4/17/2023 Signature | | | DAVE BE | | |
| SUPERIOR READY MIX CHRIS BROUWER - VP SALES SUBCONTRACTOR SUPPLIER MANUFACTUR NAME TITLE SUBCONTRACTOR SUPPLIER MANUFACTUR SUBCONTRACTOR SUPPLIER MANUFACTUR SUBCONTRACTOR SUPPLIER MANUFACTUR Ontractor Name: Pavement Coatings Co. Title Vice President James Wu Title Name Jate 04/17/2023 | | X SI | JPPLIER | | MANUFACTURER |
| NAME TITLE SUBCONTRACTOR SUPPLIER MANUFACTUR NAME TITLE NAME TITLE Pavement Coatings Co. Title Vice President errified By James Wu Name Date 04/17/2023 | | | CHRIS B | | |
| SUBCONTRACTOR SUPPLIER MANUFACTUR SUBCONTRACTOR SUPPLIER MANUFACTUR NAME TITLE Ontractor Name: Pavement Coatings Co. artifled By James Wu Name Name Date 04/17/2023 Jate 04/17/2023 | SUBCONTRACTOR | SI | JPPLIER | | MANUFACTURER |
| NAME TITLE Image: Name Image: Name Image: Ontractor Name: Image: Name Image: Originature Image: Name Image: Originature Image: Originature | NAME | | | TITI | E |
| Pavement Coatings Co. ertified By James Wu Name Name Date 04/17/2023 Date 04/17/2023 | | S | JPPLIER | | MANUFACTURER |
| ertified By James Wu Title Vice President Name Date 04/17/2023 Signature | NAME | | | TITI | E |
| Name Date 04/17/2023 | ontractor Name: | gs Co. | | | |
| Signature Date | ertified By James Wu | Name | 1 | Title Vice I | President |
| | 19 | Signature | | Date | 7/2023 |
| *USE ADDITIONAL FORMS AS NECESSART** | 40 | | FORMS AS NECE | SSARY** | |

ANOTOTAL

Bid Results

Bidder Details

Vendor Name Pavement Coatings Co. Address 10240 San Sevaine Way Jurupa Valley, California 91752 United States Respondee James Wu Respondee Title Vice President Phone 714-826-3011 Email Jwu@pavementrecycling.com Vendor Type CADIR License # 303609 CADIR 1000003382

Bid Detail

| Bid Format | Electronic |
|------------------------|--------------------------|
| Submitted | 04/20/2023 1:37 PM (PDT) |
| Delivery Method | |
| Bid Responsive | |
| Bid Status | Submitted |
| Confirmation # | 327894 |
| | |

Respondee Comment

Buyer Comment

Attachments

| File Title | File Name | File Type |
|---|--|--|
| CONTRACTOR'S CERTIFICATION OF PENDING ACTIONS.pdf | CONTRACTOR'S CERTIFICATION OF PENDING ACTIONS.pdf | CONTRACTOR'S CERTIFICATION OF PENDING ACTIONS |
| MANDATORY DISCLOSURE OF BUSINESS | MANDATORY DISCLOSURE OF BUSINESS | MANDATORY DISCLOSURE OF BUSINESS |
| INTERESTS FORM.pdf | INTERESTS FORM.pdf | INTERESTS FORM |
| DEBARMENT AND SUSPENSION CERTIFICATION | DEBARMENT AND SUSPENSION CERTIFICATION | DEBARMENT AND SUSPENSION |
| FOR PRIME CONTRACTOR.pdf | FOR PRIME CONTRACTOR.pdf | CERTIFICATION FOR PRIME CONTRACTOR |

DEBARMENT AND SUSPENSION CERTIFICATION DEBARMENT AND SUSPENSION CERTIFICATION DEBARMENT AND SUSPENSION FOR SUBCONTRACTORS, SUPPLIERS AND MANUFACTURERS-VTRAN-DLT.pdf Bid Bond.pdf

FOR SUBCONTRACTORS, SUPPLIERS AND MANUFACTURERS-VTRAN-DLT.pdf Bid Bond.pdf

CERTIFICATION FOR SUBCONTRACTORS, SUPPLIERS AND MANUFACTURERS Bid Bond

Subcontractors

Showing 4 Subcontractors

| Name & Address | Desc | License Num | CADIR | Amount | Туре |
|--|---|-------------|------------|----------------|--------------------|
| 3Sixty Innovation Inc 3555 Rosecrans Street 114-110 San Diego, California 92110 | Asphalt Concrete | 1049906 | 1000653706 | \$1,442,372.00 | MALE, CADIR, Local |
| Pavement Rehab Company 1181 Princess Ct. Costa Mesa, California 92626 | Crack Seal | 1051374 | 1000064823 | \$168,753.00 | |
| Statewide Stripes Inc. PO Box 600710 San Diego, California 92160 | Striping and Striping Removals | 788286 | 1000001334 | \$568,780.00 | DBE, Local |
| Traffic Loops Crackfilling 946 S. Emerald Street Anaheim, California 92804 | Traffic Loop Detectors and Detector Lead in Cables | 652956 | 1000003794 | \$150,482.50 | |

PlanetBids, Inc.

Line Items

Discount Terms No Discount

| Item # | Item Code Ty | pe Item Description | UOM | QTY | Unit Price | Line Total | Response | Comment |
|----------|--------------|--|-----|---------|--------------|----------------|----------|---------|
| Main Bio | L | | | | | \$4,871,940.48 | | |
| 1 | 237310 | Raise Appurtenance to Grade (Water, Sewer) | EA | 387 | \$575.00 | \$222,525.00 | Yes | |
| 2 | 237310 | Adjust Existing Manhole Frame and Cover to Grade | EA | 348 | \$1,000.00 | \$348,000.00 | Yes | |
| 3 | 237310 | Survey Monument Lids | EA | 5 | \$315.00 | \$1,575.00 | Yes | |
| 4 | 237310 | Reconstruct Survey Monument Box | EA | 9 | \$1,350.00 | \$12,150.00 | Yes | |
| 5 | 237310 | Adjust Existing Survey Monument to Grade | EA | 86 | \$1,000.00 | \$86,000.00 | Yes | |
| 6 | 237310 | Crushed Miscellaneous Base | TON | 467 | \$52.00 | \$24,284.00 | Yes | |
| 7 | 238210 | Traffic Detector Loop Replacement or Conduit Stub Installed | EA | 262 | \$575.00 | \$150,650.00 | Yes | |
| в | 238210 | Detector Lead In Cable | LF | 1110 | \$6.00 | \$6,660.00 | Yes | |
| 9 | 237310 | Removal of Humps, Lumps, and Pavement Irregularities | LF | 1417 | \$16.50 | \$23,380.50 | Yes | |
| 10 | 237310 | Asphalt Pavement Repair | TON | 3200 | \$225.00 | \$720,000.00 | Yes | |
| 11 | 237310 | Asphalt Concrete with Pavement Fabric Material | TON | 500 | \$72.00 | \$36,000.00 | Yes | |
| 12 | 237310 | Rubber Polymer Modified Slurry (RPMS) Type I (Bike Lane) | SF | 399204 | \$0.18 | \$71,856.72 | Yes | |
| 13 | 237310 | Rubber Polymer Modified Slurry (RPMS) Type I (Select Streets) | SF | 1237543 | \$0.19 | \$235,133.17 | Yes | |
| 14 | 237310 | Rubber Polymer Modified Slurry (RPMS) Type I Over Type II | SF | 2601144 | \$0.43 | \$1,118,491.92 | Yes | |
| 15 | 237310 | Rubber Polymer Modified Slurry (RPMS) Type II (Select Streets) | SF | 396923 | \$0.25 | \$99,230.75 | Yes | |
| 16 | 237310 | Rubber Polymer Modified Slurry (RPMS) Type II Over Type III | SF | 572269 | \$0.68 | \$389,142.92 | Yes | |
| 17 | 237310 | Crack Seal | LB | 43270 | \$4.15 | \$179,570.50 | Yes | |
| 18 | 237310 | Post-Construction Requirements - Inlet Markings | EA | 165 | \$26.00 | \$4,290.00 | Yes | |
| 19 | 524126 | Bonds (Payment and Performance) | LS | 1 | \$20,000.00 | \$20,000.00 | Yes | |
| 20 | 541330 | WPCP Development | LS | 1 | \$1,000.00 | \$1,000.00 | Yes | |
| 21 | 237310 | WPCP Implementation | LS | 1 | \$3,000.00 | \$3,000.00 | Yes | |
| 22 | | Field Orders (EOC Type II) | AL | 1 | \$100,000.00 | \$100,000.00 | Yes | |
| 23 | 237310 | Remove, Replace & Install Traffic Striping, Markers, Markings, and Devices | LS | 1 | \$172,000.00 | \$172,000.00 | Yes | |
| 24 | 541330 | Traffic Control and Working Drawings | LS | 1 | \$440,000.00 | \$440,000.00 | Yes | |
| 25 | 237310 | Carmel Knolls Dr Striping, Signage & Electrical Improvements | LS | 1 | \$22,000.00 | \$22,000.00 | Yes | |
| 26 | 237310 | Carroll Canyon Rd Striping, Signage, & Electrical Improvements | LS | 1 | \$75,000.00 | \$75,000.00 | Yes | |
| 27 | 237310 | Lebon Dr Striping, Signage, & Electrical Improvements | LS | 1 | \$80,000.00 | \$80,000.00 | Yes | |
| 28 | 237310 | Santo Rd Signing, Striping & Electrical Improvements | LS | 1 | \$230,000.00 | \$230,000.00 | Yes | |

PlanetBids, Inc.

Line Item Subtotals

| Section T | ïtle | Line Total | |
|-----------|-------------|------------|----------------|
| Main Bid | | | \$4,871,940.48 |
| | Grand Total | | \$4,871,940.48 |

PlanetBids, Inc.