KEARNY MESA COMMUNITY PLAN UPDATE

March 29, 2018 SUBCOMMITTEE MEETING



← 4600



CONNECTED

Agenda

Meeting Outline



- #1 Subcommittee updates
- #2 Timeline and meetings update
- #3 Review Draft Land Use Map
 - Land Use Descriptions
 - Land Use Map and Options with discussion
 - Open discussion

KEARNY MESA CONNECTED

Community Plan Update Timeline

2016 2017 2018 2019 PLAN **PLAN UPDATE EXISTING ENVIRONMENTAL FINAL PLANS ALTERNATIVES** LAUNCH **CONDITIONS REVIEW** Summer/Fall Fall Winter/Spring Spring/Fall Winter/Spring Plan Update Opportunities and Preparation of Existing Draft Kick-off Conditions Constraints Final Community Environmental Impact Report Plan and EIR **Documentation Data Collection** Land Use (EIR) Subcommittee **Alternatives** Public hearing Meetings process Mobility Concepts

Meetings



March 29th - Subcommittee Meeting

- Discussion on land use map

April 19th – Planning Commission

- Workshop

April 26th - Subcommittee Meeting

- Action Item to recommend land use map



May 16th – Kearny Mesa Community Planning Group

- Action Item to support land use map

(i) kearnymesaconnected.com/your-voice-counts/

KEARNY MESA COMMUNITY PLAN UPDATE SUBCOMMITTEE

Thursday, April 26th

3:00PM to 4:30PM

Metropolitan Operations Complex (MOC II) Auditorium 9192 Topaz Way

San Diego, CA 92123

KEARNY MESA COMMUNITY PLAN UPDATE F COMMISSION WORKSHOP

Thursday, April 19th

9:00AM

City Administration Building – Council Chambers – 12th Floor 202 C Street

San Diego, CA 92101

KEARNY MESA COMMUNITY PLAN UPDATE SUBCOMMITTEE

Thursday, March 29th

3:00PM to 4:30PM

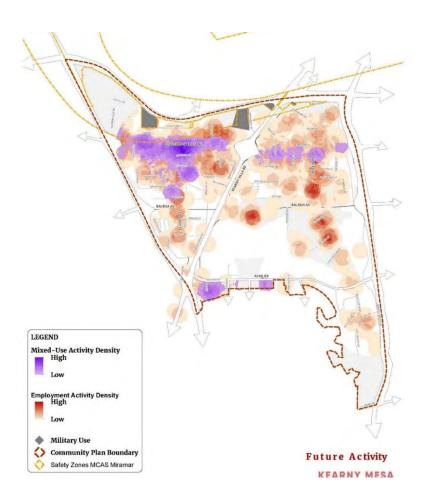
Metropolitan Operations Complex (MOC II) Auditorium 9192 Topaz Way

San Diego, CA 92123

Meeting Materials

Public Input Opportunities





KearnyMesaConnected.com





A NEW COMMUNITY PLAN

= AN OPPORTUNITY FOR KEARNY MESA

- Reinforce Kearny Mesa's role as a job center for San Dieg
- · Identify strategies to enhance how people commute
- Promote the Convoy corridor as a walkable destination
- be a model continuity for now to plan for contacte change
- Revitalize key activity centers and increase employment option

YOUR VOICE COUNTS

The City of San Diego is preparing a community plan update and rezoning for the Kearry Mesa community. A draft land use map will be presented for input at the next meeting of the Kearry Mesa Community Plan Update Subcommittee. We invite you to participate.

WHEN: Thursday, March 29th from 3:00 to 4:30PM
WHERE: Metropolitan Operations Complex Auditorium
9192Topaz Way, San Diego, CA 92123

KearnyMesaConnected.com

Public Input Opportunities



Guiding Principles – draft page 1 of 2



Provide more trees and landscaping

Accommodate walking and biking

Improve transit options and connections

Increase opportunities for mixed-use development

Build on the Convoy corridor to create a regional destination

Public Input Opportunities



Guiding Principles – draft page 2 of 2



Identify strategic locations to allow for infill housing

Increase employment through office, industrial, and commercial

Promote the airport to support the region's economy

Protect industrial employment lands



Maintain Kearny Mesa as a hub for automobile sales and service

Public Input Opportunities

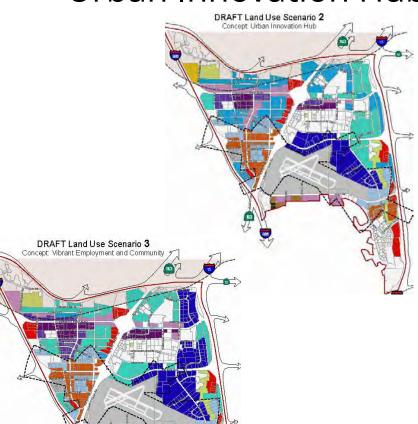


Connected Workplaces



Vibrant Employment and Community

Urban Innovation Hubs



Review Draft Land Use Map

CONNECTED

Land Use Descriptions

- Land use designations based on the General Plan
- Descriptions for key land uses to guide development to achieve the vision for Kearny Mesa

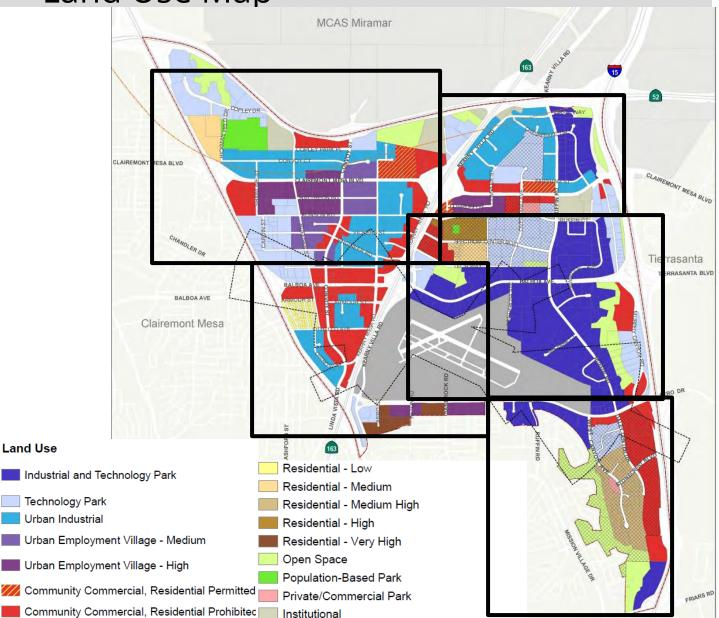


Refer to handouts or download from <u>KearnyMesaConnected.com/plan-documents/</u>

Review Draft Land Use Map

CONNECTED

Land Use Map



Review Draft Land Use Map

KEARNY MESA CONNECTED

Land Use Map with Options

Land Use

