

Old Town San Diego Community Plan Update Advisory Committee Meeting

October 14, 2015



Agenda

- Old Town San Diego Community Plan Discussion Draft Overview
- What's Next?
 - CPUAC Draft Review Schedule
 - Mobility & Traffic Impact Studies
 - Infrastructure Financing Study
 - Environmental Review
 - Public Hearings for Adoption



Old Town Community Plan Discussion Draft

- First public review draft
- Opportunity for community to provide input on draft plan
- Incorporates community input from past public workshops and Community Plan Update Advisory Committee meetings
- Significant effort to develop policies to strengthen community character
 - Residential densities do not exceed 25 dwelling units per acre, which is currently allowed under PDO
 - See Land Use, Mobility, and Urban Design Elements





<u>Land Use Map - Presidio Sub-District</u>

- Encompasses Presidio Regional Park, Presidio Community Park, Presidio Recreation Center, and Presidio Hills Golf Course
- Maintains "City Park" land use designation
- Additional policies related to Presidio Park included in Recreation Element

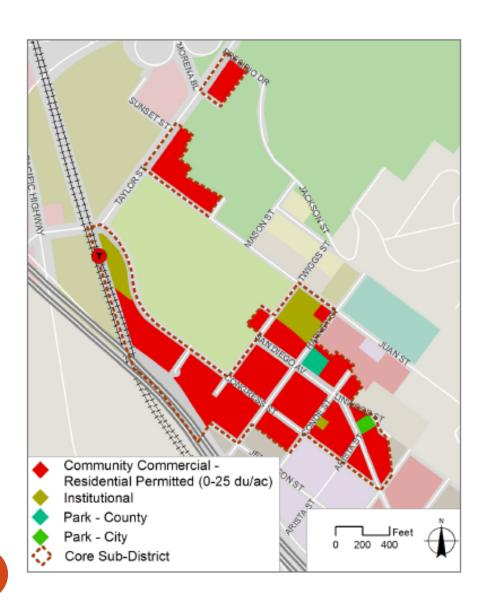




Land Use Map - Historic Core **Sub-District**

- Former Caltrans headquarters property, acquired by State Parks Department, has been included in the Historic Core.
- Maintains "State Park" land use designation

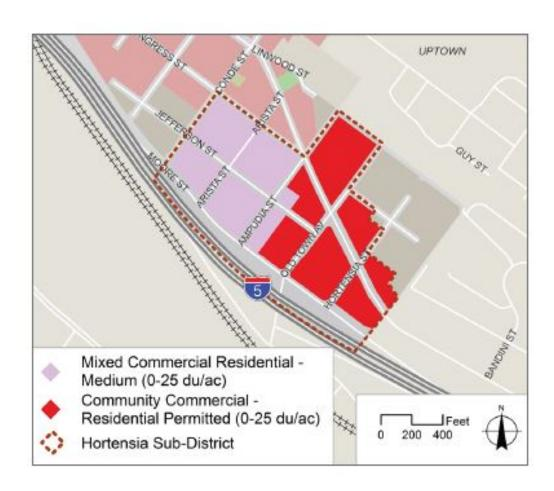




Land Use Map - Core Sub-District

Maintains commercial land use designation with possibility for residential uses above or behind commercial uses





Land Use Map - Hortensia Sub-District

Land Use Map Changes:

- Fremont School land use changed from Institutional to Mixed Commercial Residential
- Land use for two blocks southwest of Fremont School changed from Community Commercial - Residential Permitted to Mixed Commercial Residential

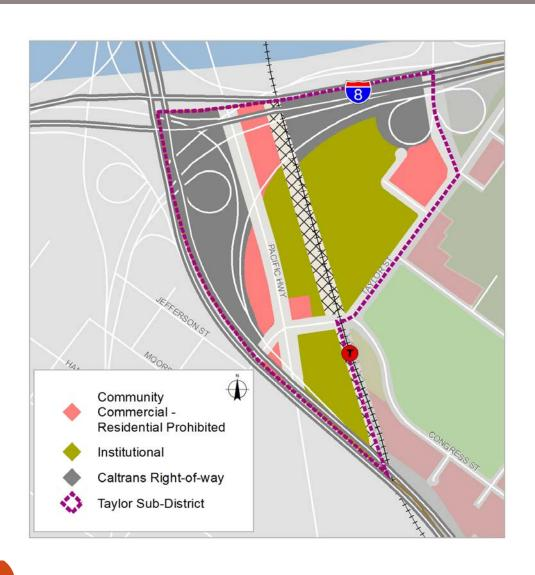




Land Use Map - Heritage Sub-**District**

Land use designation - "County Park"

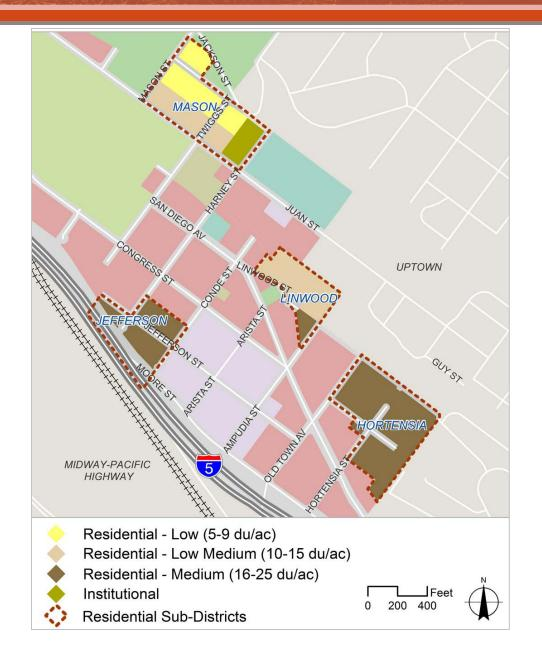




Land Use Map - Taylor Sub-**District**

- "Community Commercial" land use designation for properties along Pacific Highway
- Recommendation to locate future visitor parking structure at Old Town Transit Center/State Park Parking Lot

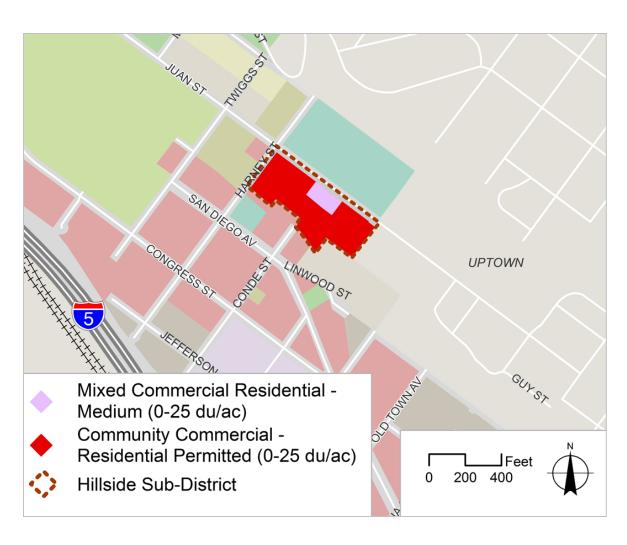




<u>Land Use Map - Residential Sub-</u> Districts

- Individually identifies four residential-only areas: Mason, Linwood, Jefferson, and Congress
- Maintains residential density currently allowed by Planned District Ordinance (25 dwelling units per acre) in Jefferson and Congress
- Residential density decreased in Mason and Linwood to 10-15 dwelling units per acre



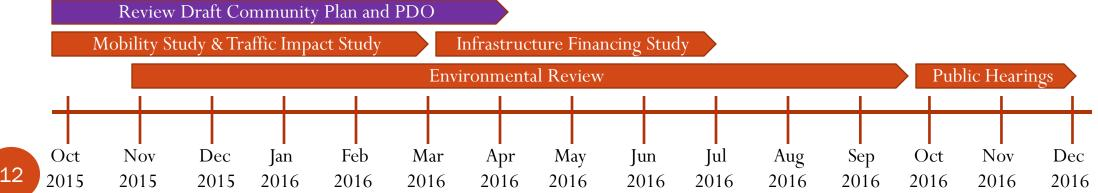


Land Use Map -Hillside Sub-**Districts**

- New sub-district since last workshop
- Hacienda Hotel currently designated as part of "Rosecrans" district in PDO.
- Existing residential parcels on Juan St. - land use changed from Community Commercial -Residential Permitted to Mixed Commercial Residential

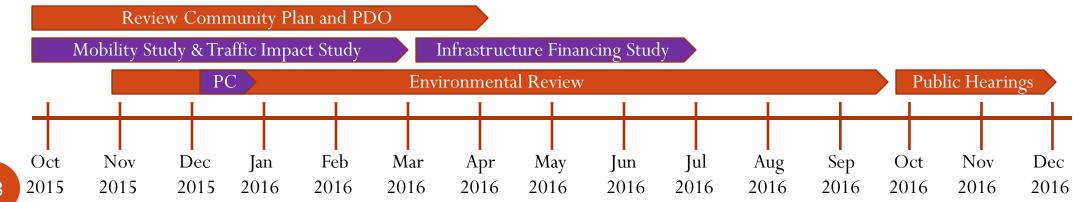


- Review Draft Community Plan and Planned District Ordinance
 - Proposed Review Schedule:
 - Nov. 12, 2015: Land Use & Urban Design
 - Dec. 9, 2015: Introduction, Historic Preservation, and Economic Prosperity
 - Jan. 13, 2016: Mobility and Recreation
 - Jan. 27, 2016: Public Facilities, Services & Safety, Conservation, Noise
 - Feb. 10, 2016: Draft Planned District Ordinance (PDO)
 - March 2016: Draft PDO and/or Other Topic
 - April 2016: CPG Recommendation on Draft Community Plan & PDO



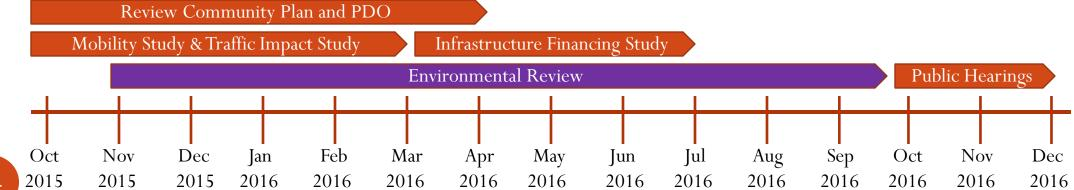


- Planning Commission "Workshop"
 - Review Draft Community Plan: Dec. 17, 2015
- Mobility and Infrastructure Planning
 - Mobility Study: Started
 - Traffic Impact Study: Begins after Mobility Study (Early 2016)
 - Infrastructure Financing Study: Begins after Traffic Impact Study (Spring 2016)





- Environmental Review
 - Preparations and technical studies underway
 - Public Scoping Meeting: November or December 2016
 - Environmental Impact Report (EIR) Public Review and Comment Period: July-August 2016





- Public Hearings for Community Plan & EIR
 - Adoption Hearings for Final Community Plan & EIR
 - Planning Commission: October 2016
 - Smart Growth & Land Use Committee of City Council: November 2016
 - City Council: December 2016

