

Infrastructure Projects:

- 🔍 Airports
- 🛋 Bikeways
- Bridges
- Drainage Control Facilitie
- Flood
 Control Facilities
- 🛋 Libraries
- 🛋 Parks
- 🛋 Recreation Centers
- Police Station
- 🔍 Fire Stations
- 🛋 Lifeguard Stations
- Street Improvements
- 🛋 Street Lights
- 🔍 Traffic Signals
- Utilities
 Undergrounding
- 🔍 Water Facilities
- 🔍 Sewer Facilities
- 🔍 Water Pipelines
- Sewer Pipelines

Coastal Rail Trail Public Workshop

May 29, 2013

Agenda


- Regional bike plans
- City of San Diego Coastal Rail Trail segment
- Bike Facility Types
- Project Area Opportunities and Constraints
- Corridors and Segments
- Evaluation Criteria
- Open House
- Next Steps



Regional Bike Plan



Regional Planning Background







2050 Regional Transportation Plan

SANDAG





Regional and Local Coordination





City of San Diego Bicycle Master Plan Update ^{San Diego, California}

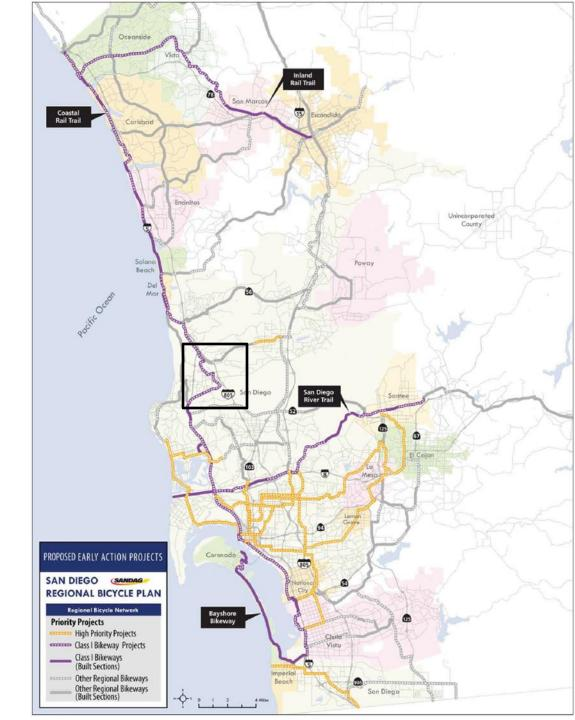
PREPARED BY: Uta Planning + Design PREPARED FOR: Una Citural San Disago





Regional Bike Plan

Early Action Program





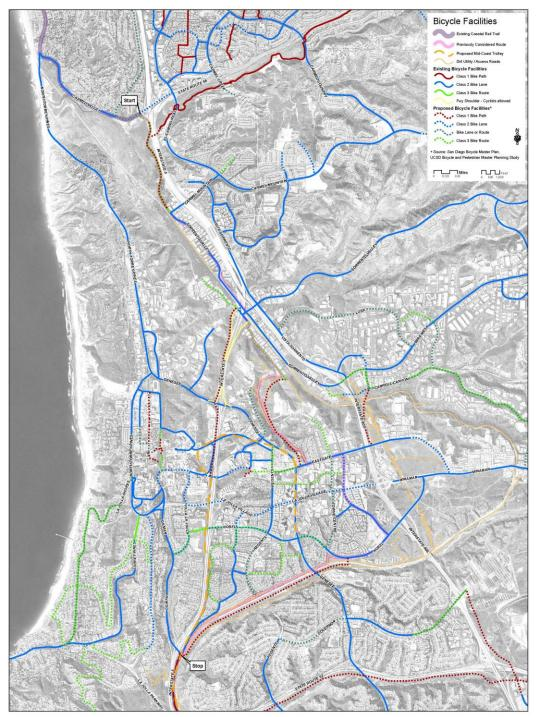
Regional Bike Plan Goals

- Significantly increase levels of bicycling throughout the San Diego region
- Improve bicycling safety
- Encourage the development of complete streets
- Support reductions in greenhouse gas emissions
- Increase community support for bicycling



Coastal Rail Trail San Diego Segment





Project Study Area

Existing & Proposed Bicycle Facilities



together to engineer a better tomorrow."

Project Goals

- Locate within railroad ROW
- Provide direct northsouth connection
- Connect to existing/planned trails
- Maximize safety
- Preserve primary use of the SDNR
- Preserve existing access to beaches





Project Goals (cont.)



- Protect wetlands and environmentally sensitive habitats
- Meet state and federal standards and intent of ADA
- Provide separate treadways for pedestrians and wheeled users
- Design road crossings to maximize safety and convenience



Project History

- Project Study Report completed in 2000
- Initial alternatives analysis
- Identified need for additional public input on alternatives





Review Process

- Phase 1 of development process initiated in late 2012
- Working with public to study alternatives
- Preferred alternative to be determined based on public input and technical review
- Environmental review to follow preferred alternative selection



Project Schedule

- Fall 2012 Initiate public involvement
- Fall 2013 Anticipated Phase 1 completion
- Spring 2014 Anticipated beginning of design
- Construction start date TBD



Public Involvement

- Project Working Group
 - Representatives from project area stakeholder groups
 - Provide input throughout development process
 - Communicate information back to stakeholder groups
- Public Workshops
- Presentations to community organizations upon request

Bike Facility Types



Traditional Bike Facility Classification

Multi-use Path (Class 1)

- 8' Paved + 2' graded edge min. each side
- More width recommended where high bicycle or mixed use volumes occur

Bicycle Lane (Class 2)

- Minimum 5' where curb occurs (4' without curb)
- Maximum 6' to avoid appearance of driving lane
- Wider lane recommended with high bike volumes Bicycle Route (Class 3)
- Signed only or can include "Sharrows"
- Wider than standard outside lane recommended





Modified Bike Facility Classification

Protected Bike Lane (Cycle Track) 1.5

- 5' Paved per direction
- Separated from traffic with barrier

Painted Lane (Green Lane) 2.5

- Located in travel lane
- Shared resource, originally used against parking lane

Buffered Lane (Wide Bike Lane) 2.75

- 6+ feet wide
- Buffered on left or right side (or both)





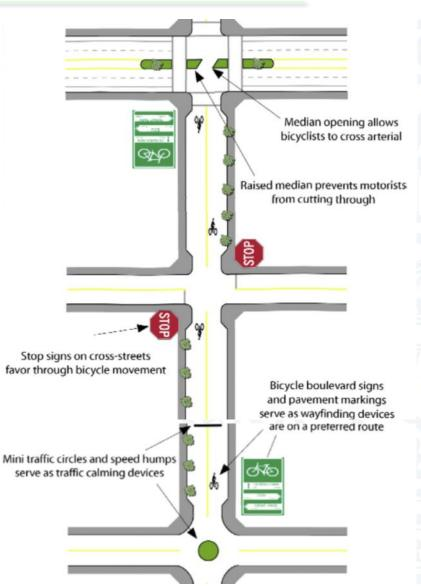


Bike Boulevards (Class 3.5)









Multi-way Boulevards (Class 3.75)





Special Treatments



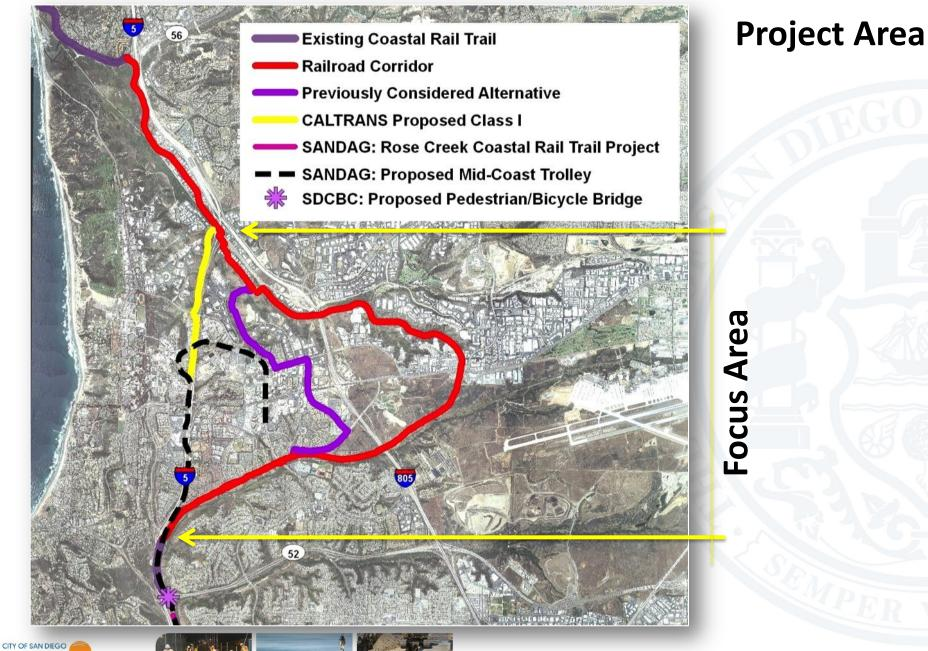






Project Area Opportunities/Constraints

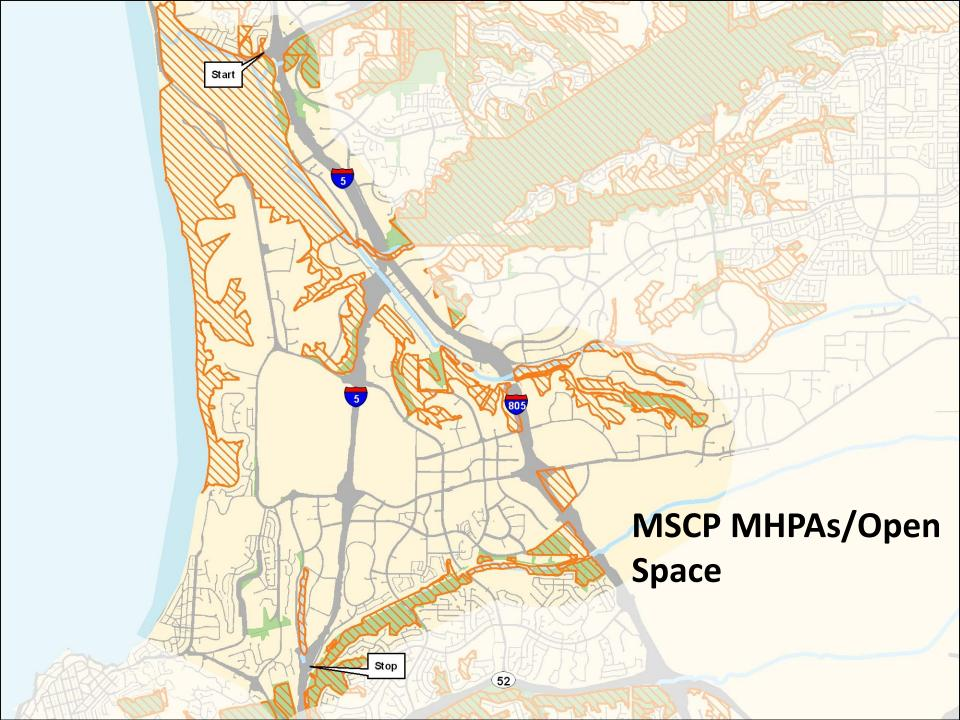












Environmentally Sensitive Areas

las

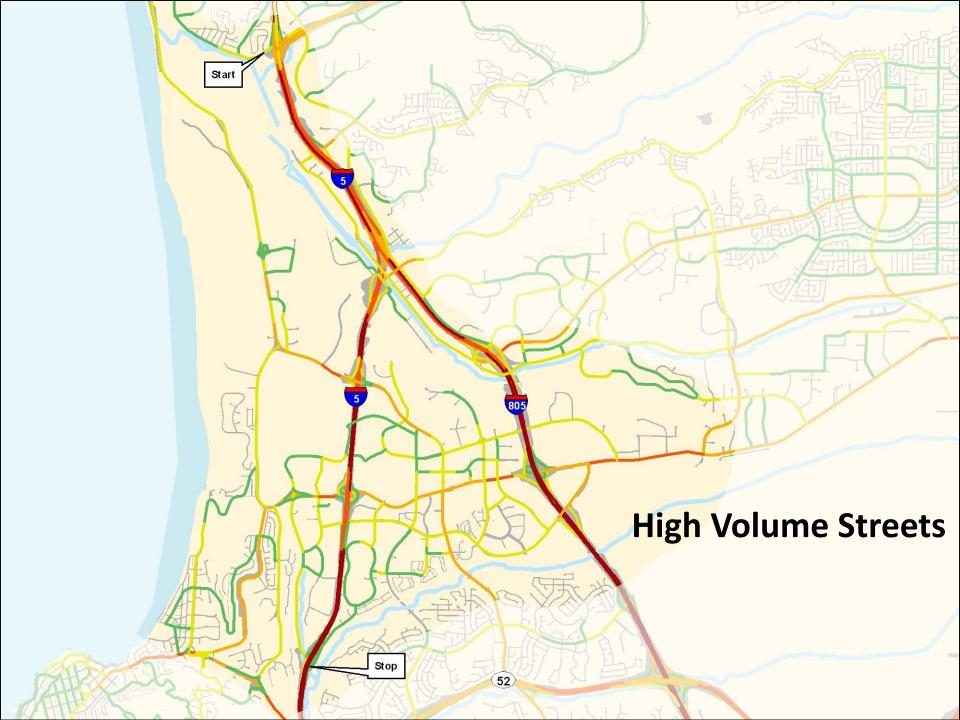
Star

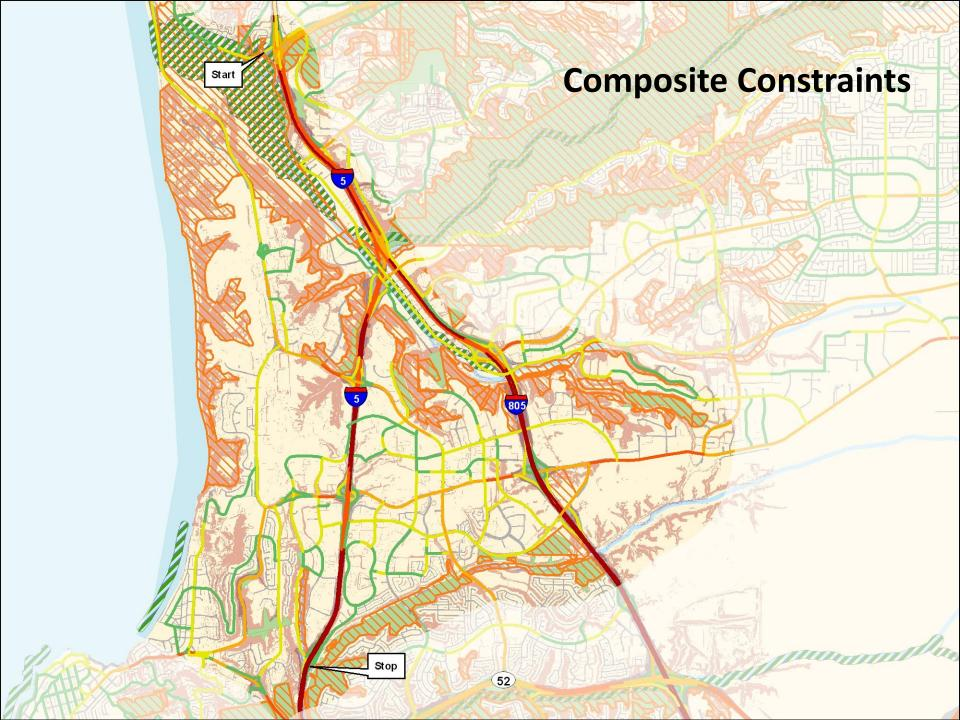
5

Simulation of

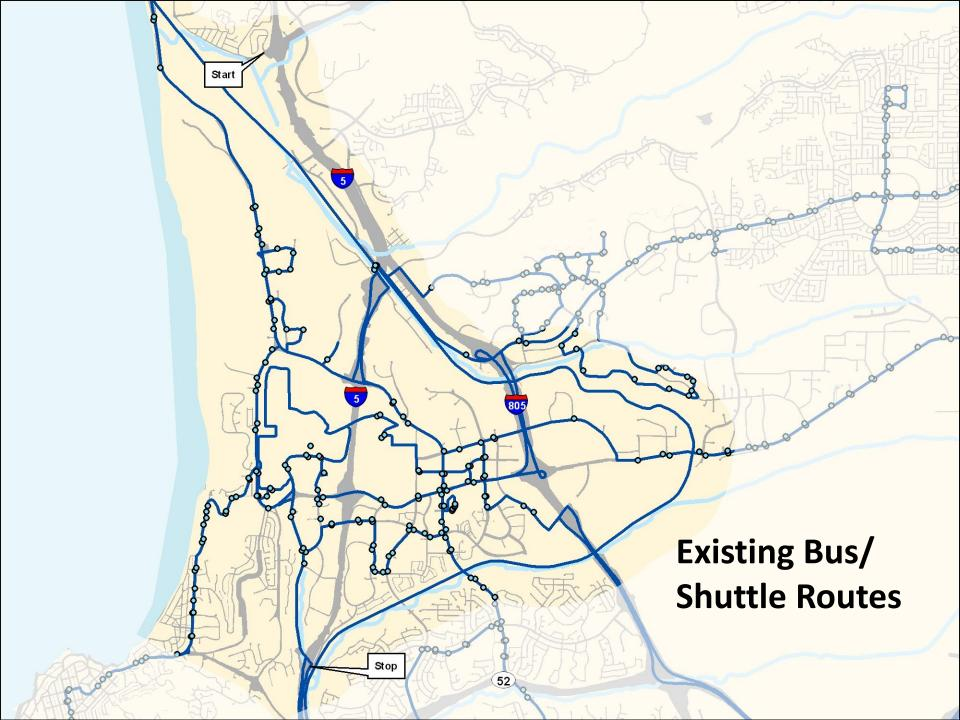
Stop

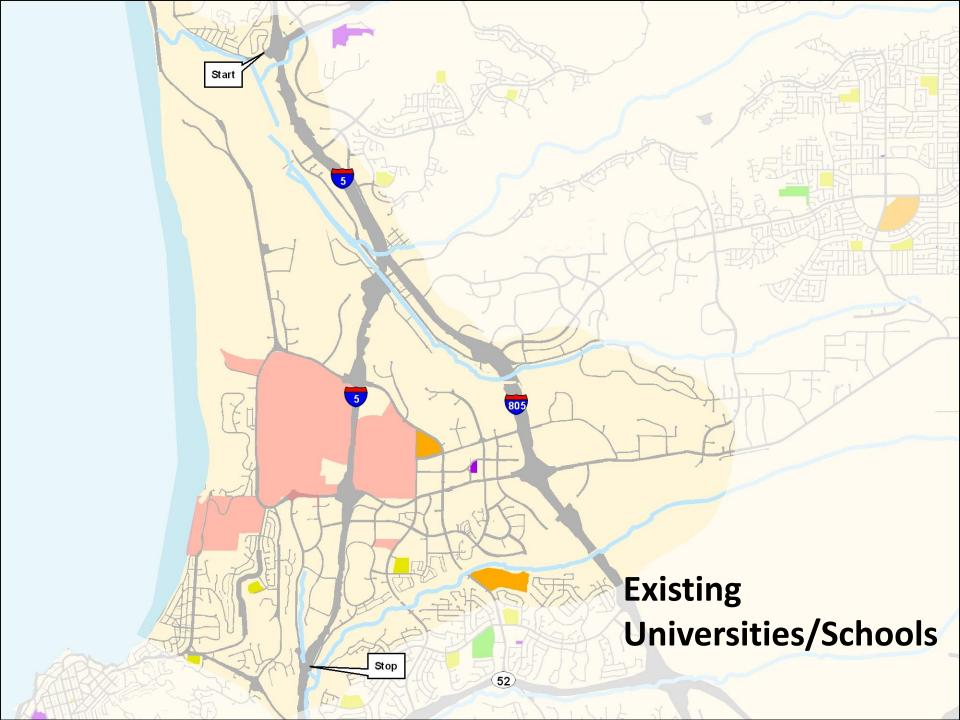
52











Existing Public Services/ Community Services/ Employment/Recreation

Start

80

.000

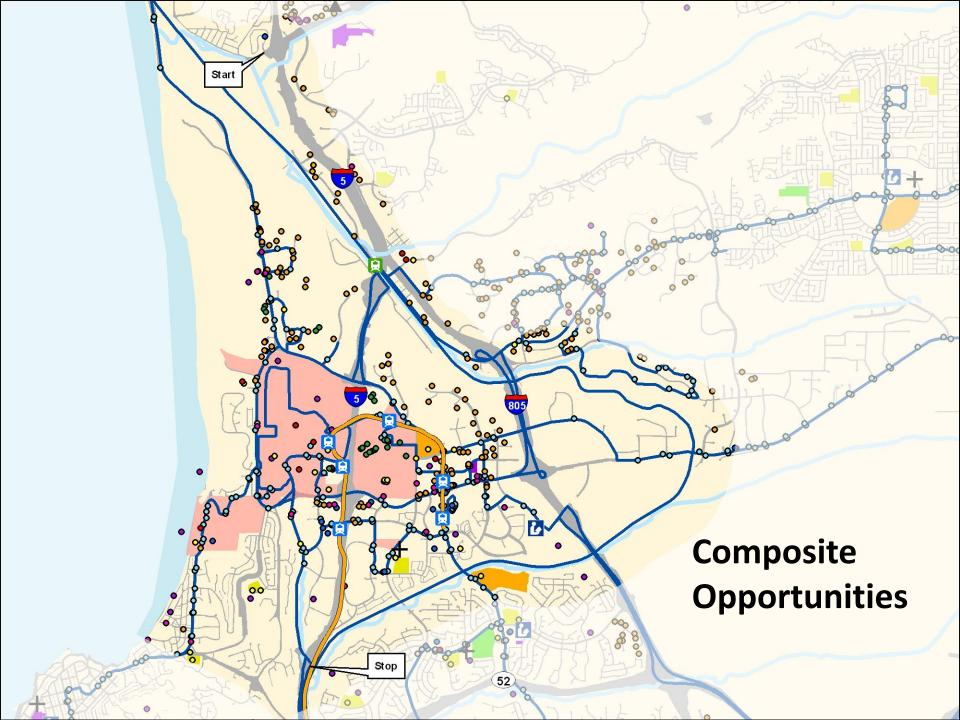
Stop

6

52

800

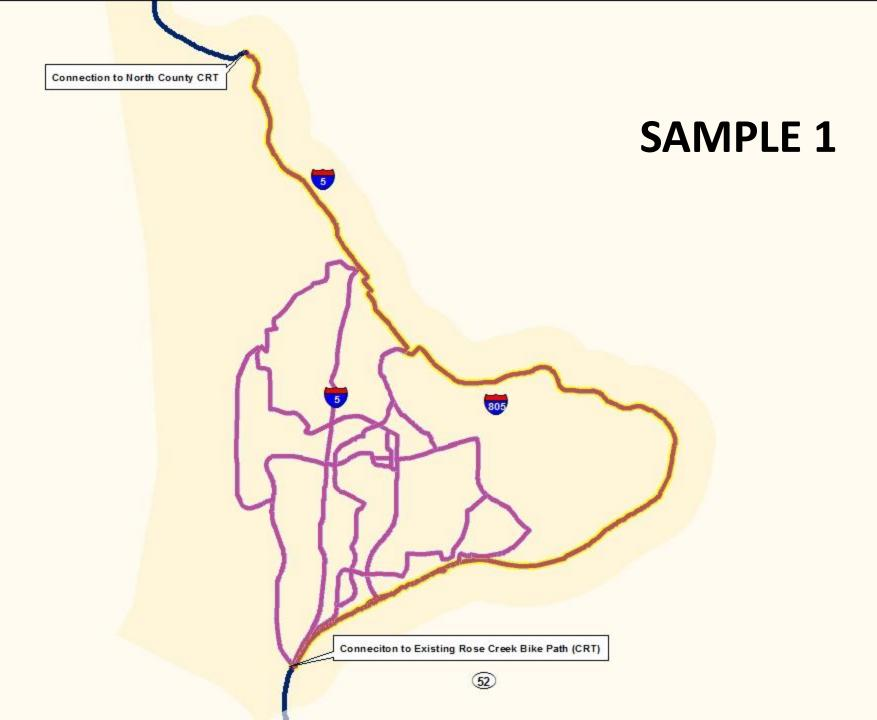
80

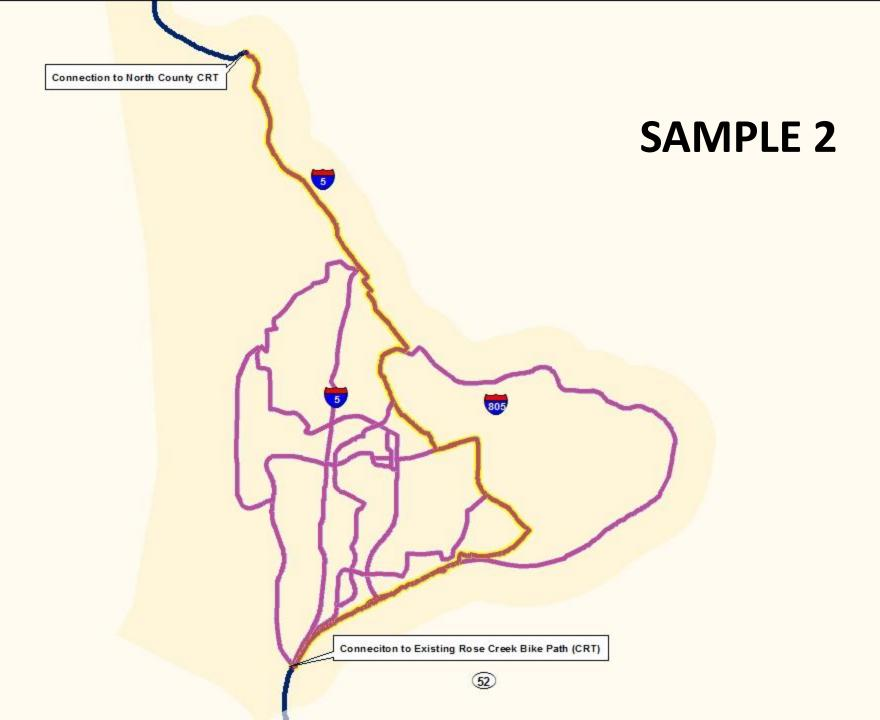


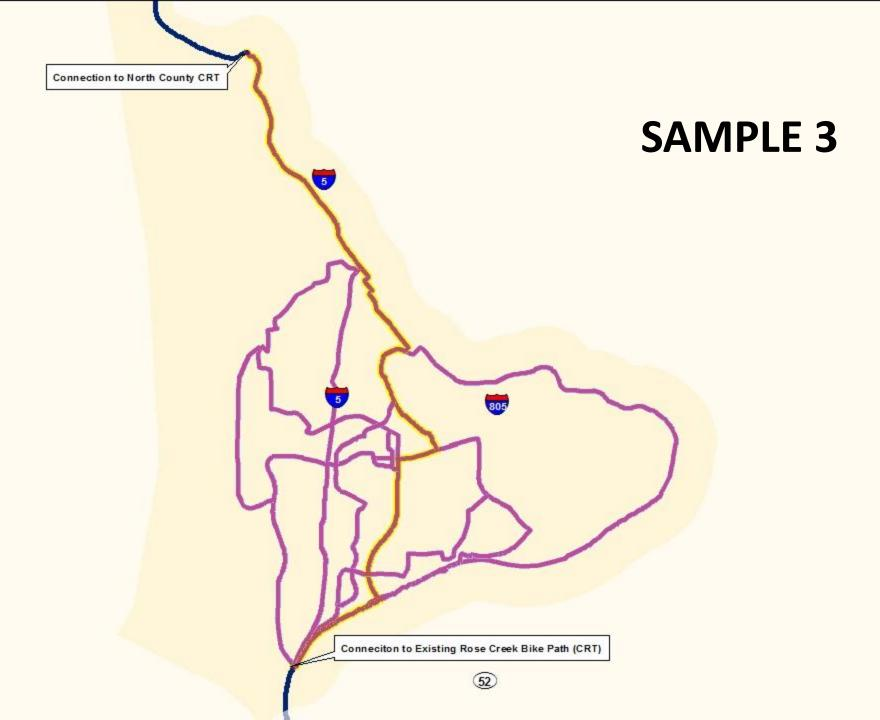
Corridors & Segments

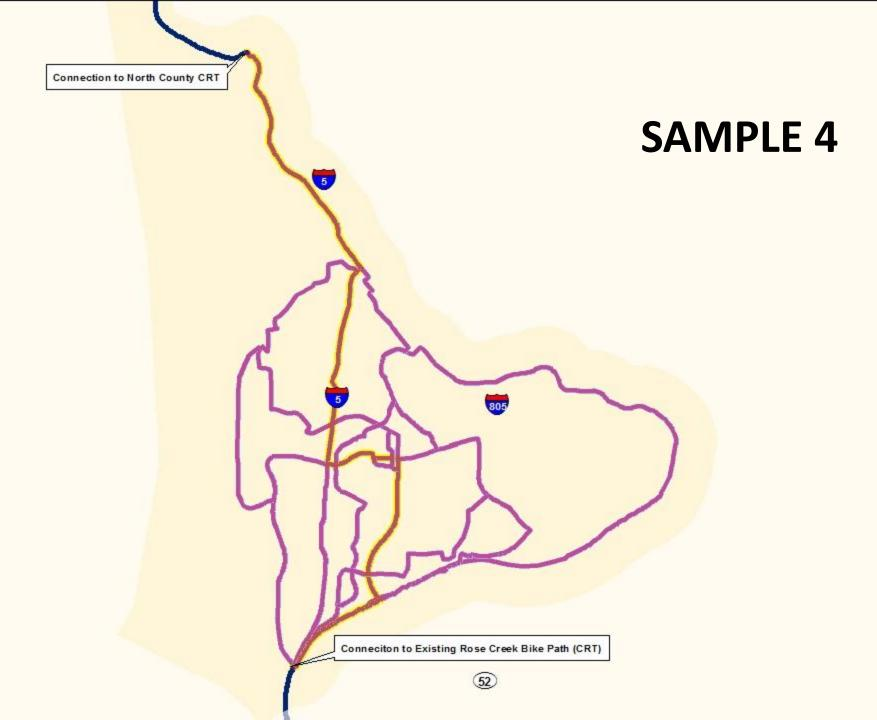


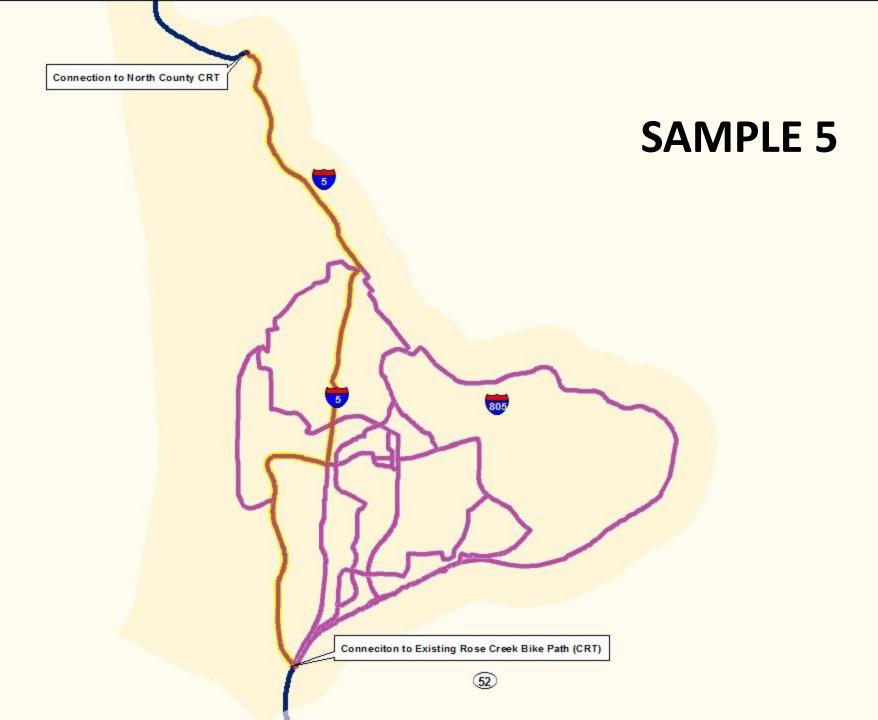


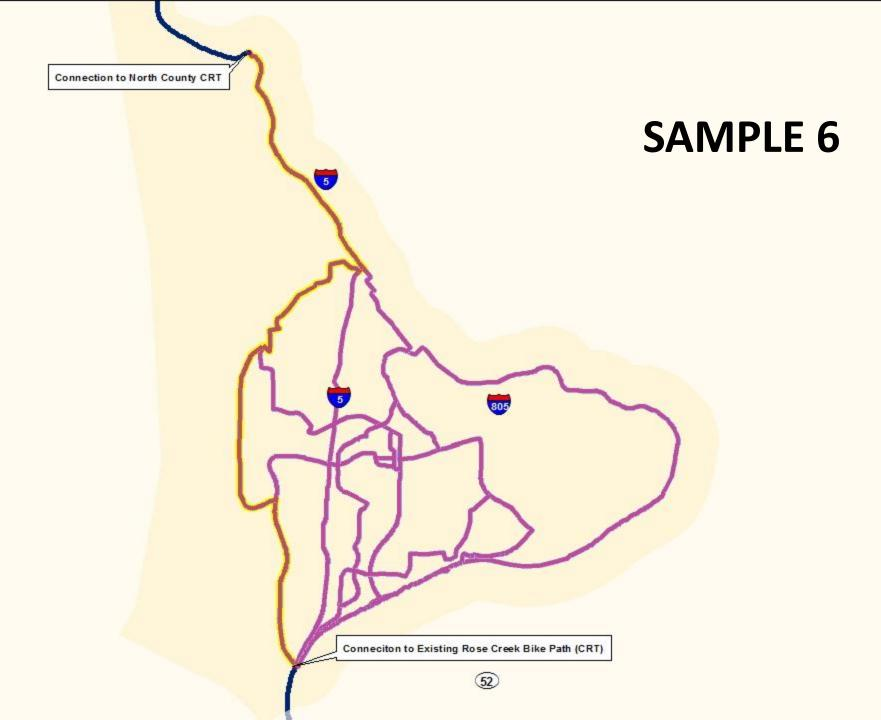












Evaluation Criteria



Evaluation Criteria Categories

- User Experience
- Connectivity
- Safety Factors
- Environmental
- Community Impact
- Costs



Open House Stations

- Bicycle Facility Types Information/comments
- Evaluation Matrix Information/comments
- Corridors & Segments Identify additional segments
- Comments





Next Steps

STEPS	TIMELINE
Add segments based on public input and perform Corridor & Segment Analysis	June 2013
 Project Working Group Review Corridor & Segment Analysis Preliminary identification of alternatives 	July 2013
Project Working GroupIdentify final draft alternatives	August-September 2013
 Public Workshop #2 Present/Seek Input on final draft alternatives 	Fall 2013
Alternatives Analysis	Fall- Winter 2013
Project Working GroupDetermine preferred alternative	Winter 2013
Environmental Review	2014

