


Harriet Tubman Village Charter School Joint Use Improvements The City of San Diego



# Agenda

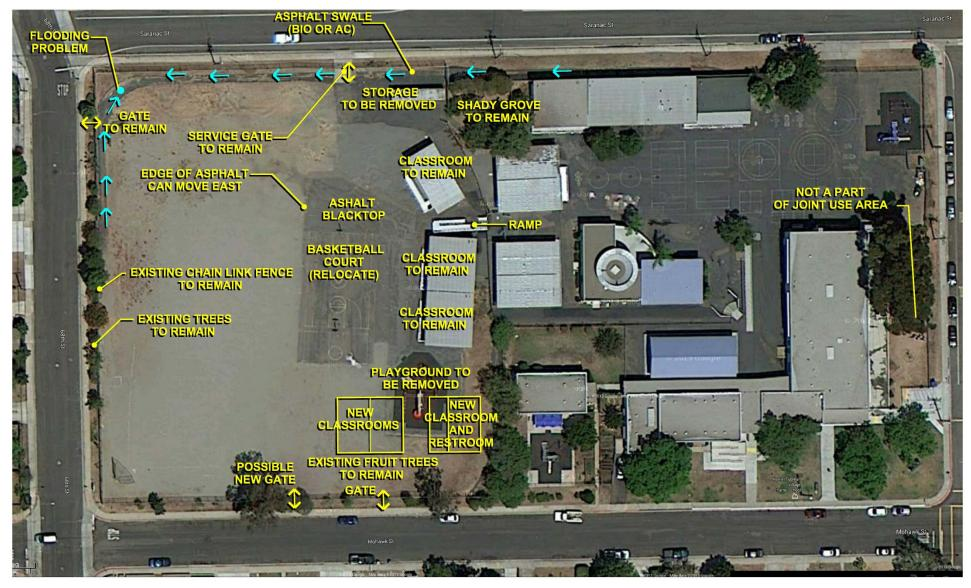
- Summary of Site Issues
- Site Plan
  - Shady Grove/Play Area
  - Joint Use Area/Public Access Area
  - Permeable Swale
- Turf



Existing Aerial Photo July 17, 2013 Harriet Tubman Charter School Joint Use Improvements

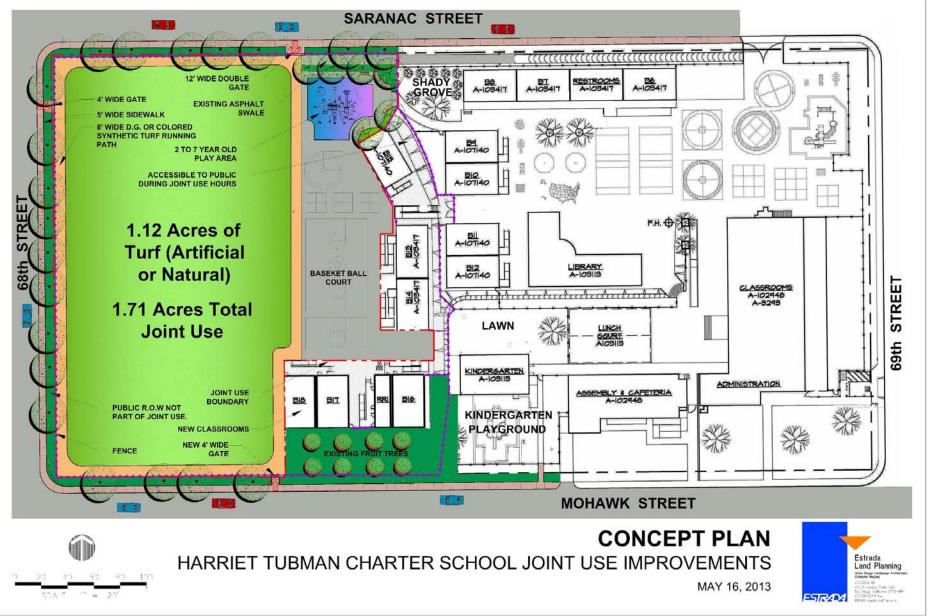


#### **Summary of Site Issues**

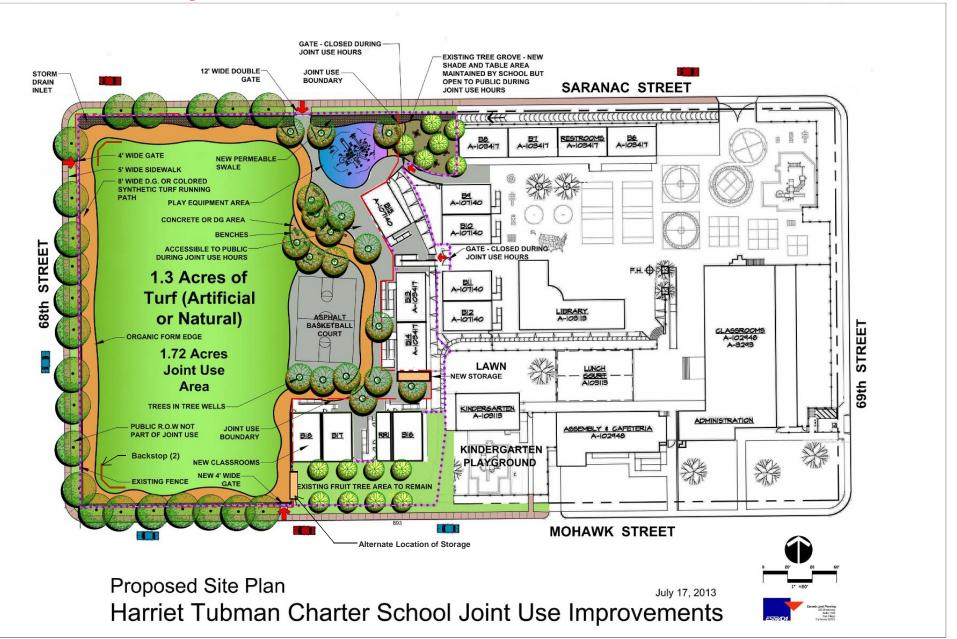



#### SITE SYNTHESIS

#### **Previous Concept Plan**



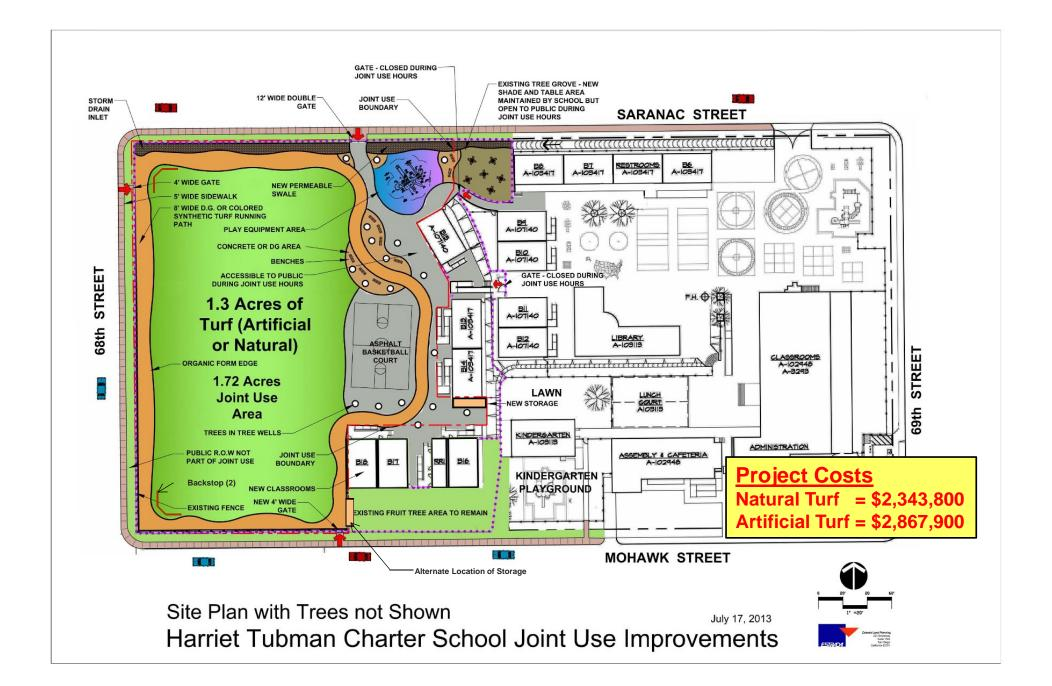
#### **New Concept Plan**

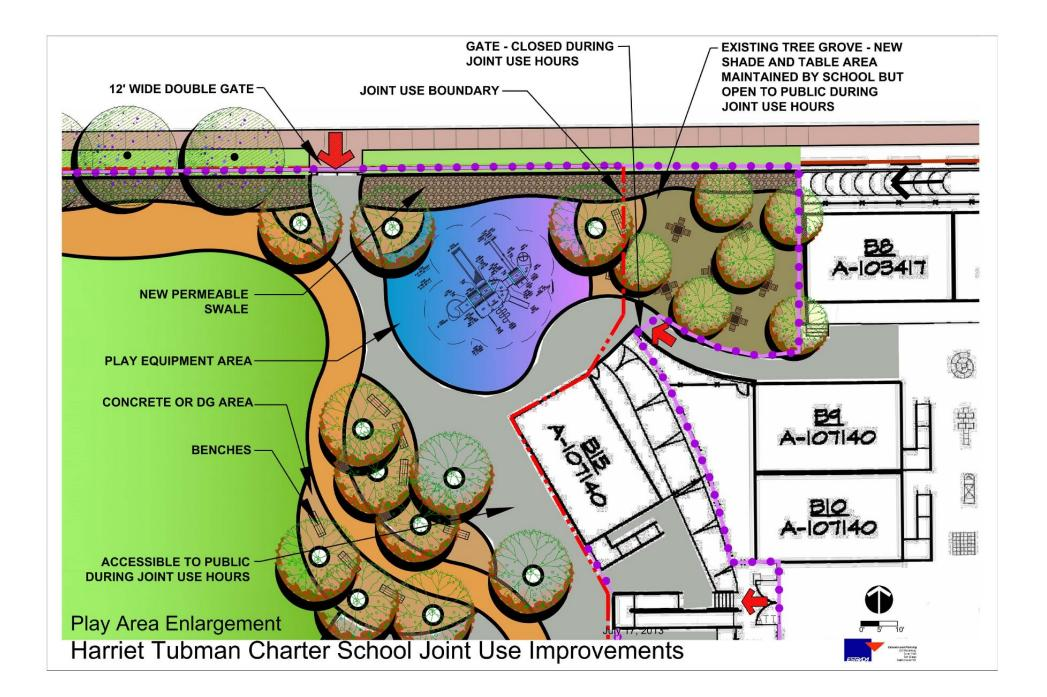


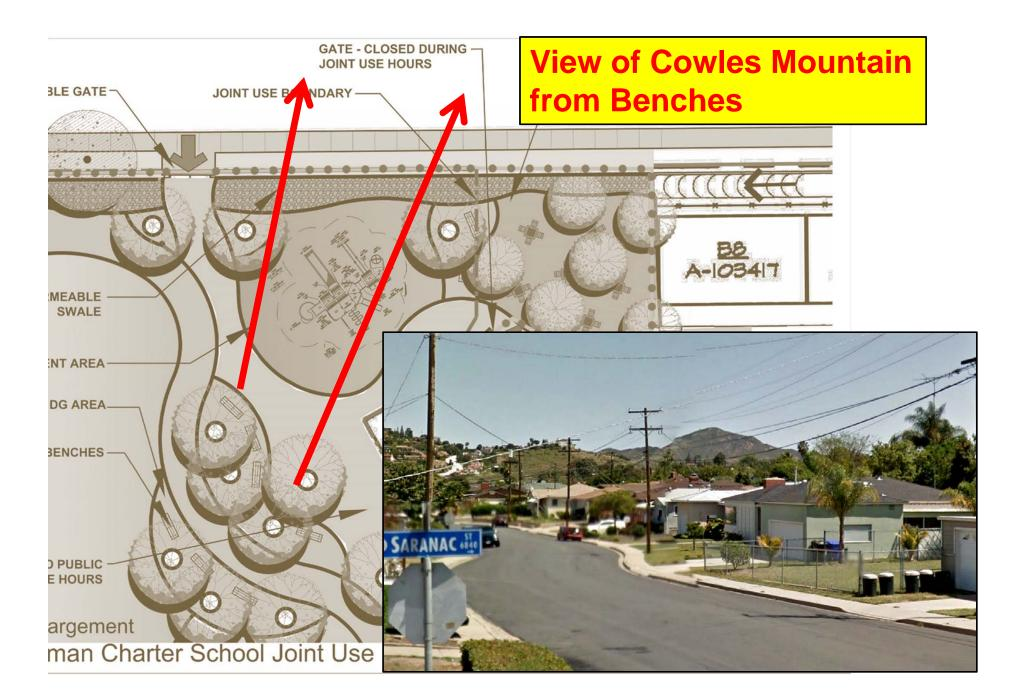


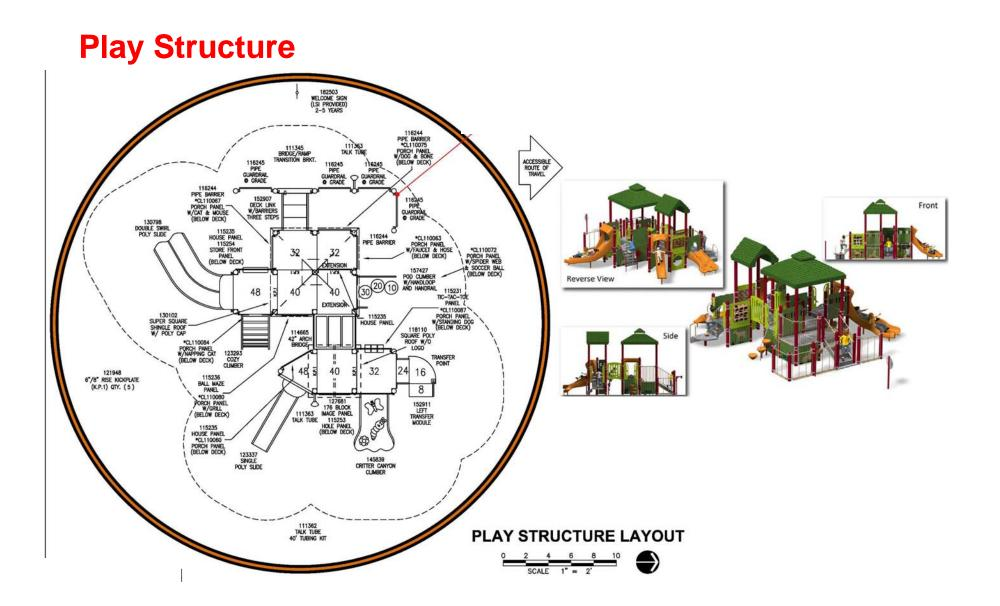






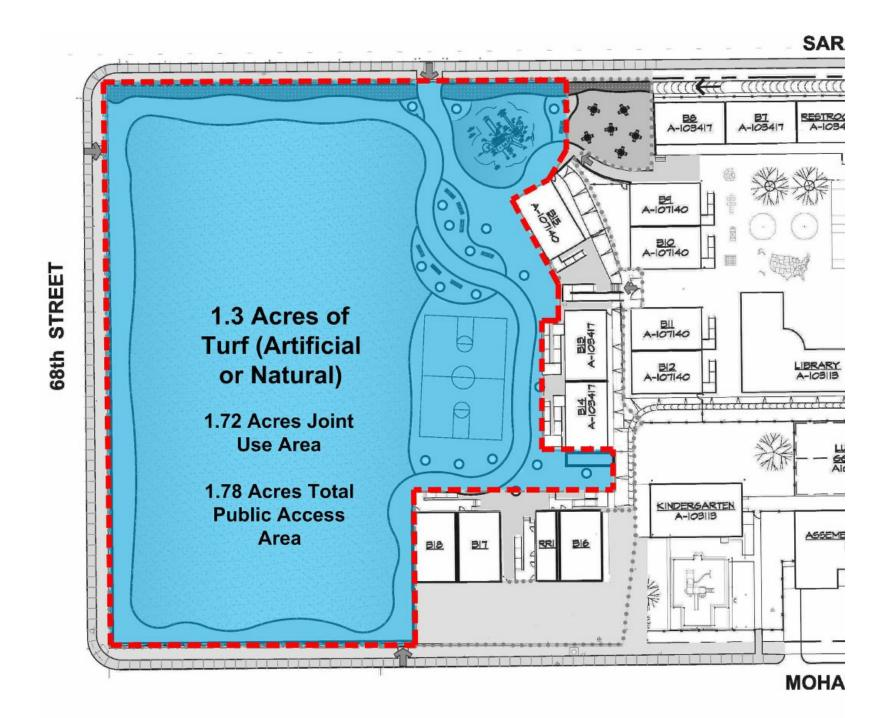


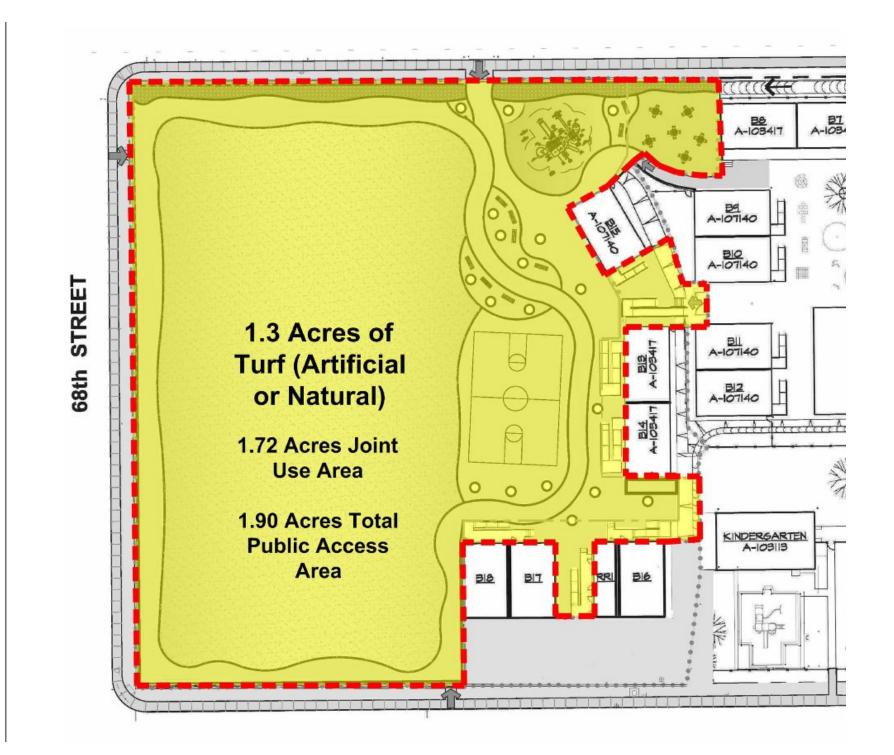






#### **Play Structure**







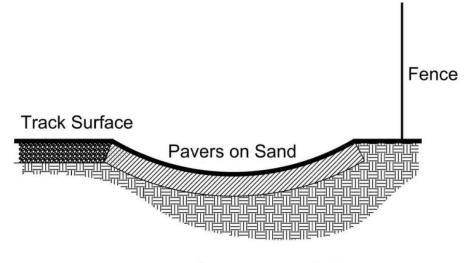












Possible Section of Swale

#### **Permeable Swale**









#### **Permeable Swale**



### Wilson Middle School – Natural Turf



## Language Academy – Synthetic Turf



Harriet Tubman Village Charter School Joint Use Improvements The City of San Diego

