ORDINANCE NO. 10662

AN ORDINANCE AUTHORIZING PURCHASE IN THE OPEN MARKET, WITH-OUT ADVERTISING FOR BIDS, OF ONE HENDERSON MOTORCYCLE; AND APPROPRIATING THE SUM OF \$427.50 FROM THE POLICE DEPARTMENT

FUND IN PAYMENT THEREOF.

BE IT ORDAINED, By the Common Council of the City of San Diego, as follows:

Section 1. That the Superintendent of the Purchasing Department be, and he is hereby authorized and directed to purchase in the open market, without advertising for bids, one Henderson motorcycle for the use of the Police Department.

Section 2. That the sum of Four Hundred Twenty-seven and 50/100 Dollars (\$427.50), or so much thereof as may be necessary, be, and the same is hereby set aside and appropriated out of Series "B", Item 111, Police Department Fund, for the purpose only and exclusively of purchasing one Henderson motorcycle, the purchase of which is hereinabove authorized.

Section 3. This ordinance shall take effect and be in force on the thirty-first day from and after its passage and approval.

AUDITOR'S CERTIFICATE. I HEREBY CERTIFY that the appropriation made, or indebtedness incurred, by reason of the provisions of the annexed ordinance, can be made or incurred without the violation of any of the provisions of the Charter of the City of San Diego, California.

Dated August 19 1926.

494 -

Ċ

(SEAL)

H. L. MOODY by C. K. STOUT, Chief Deputy Auditor of the City of San Diego, California.

Passed and adopted by the Common Council of the City of San Diego, California, this 23 day of August 1926, by the following vote, to-wit: AYES---Councilmen Bruschi, Held, Maire and Stewart NOES---None ABSENT-Councilman Heilbron

ABSENT-Councilman Heilbron

and signed in open session thereof by the President of said Common Council, this 23d day of August 1926.

JOHN L. BACON

President of the Common Council of the City of San Diego, California.

I HEREBY CERTIFY that the foregoing ordinance was by a two-thirds vote of all the members of the said Common Council, present, put on its final passage at its first reading, this 23d day of August 1926.

ALLEN H. WRIGHT

City Clerk of the City of San Diego, California, and Ex-Officio Clerk of the Common Council of the said City of San Diego. By FRED W. SICK, Deputy. I HEREBY APPROVE the foregoing ordinance this 24th day of Aug. 1926.

(SEAL) Attest: JOHN L. BACON ALLEN H. WRIGHT Mayor of the City of San Diego, California. City Clerk of the City of San Diego, California. By FRED W. SICK, Deputy.

> O R D I N A N C E N O. 1 O 6 6 3 AN ORDINANCE APPROPRIATING THE SUM OF \$3000.00 FROM THE WATER DEPRECIATION FUND FOR THE PURPOSE OF REPLACING DE-PRECIATED WATER MAINS AND SERVICES ON ARIZONA, HAMILTON, OREGON, IDAHO, COLLIER AND A STREETS.

BE IT ORDAINED, By the Common Council of the City of San Diego, as follows: Section 1. That the sum of One Thousand Eight Hundred Dollars (\$1800.00), or so much thereof as may be necessary, be, and the same is hereby set aside and appropriated out of the Water Depreciation Fund for the purpose only and exclusively of replacing depreciated water services on Arizona, Hamilton, Oregon, Idaho and Collier Streets, in the City of San Diego.

Section 2. That the sum of One Thousand Two Hundred Dollars (\$1200.00), or so much thereof as may be necessary, be, and the same is hereby set aside and appropriated out of the Water Depreciation Fund for the purpose only and exclusively of replacing depreciated water mains on A Street, from 25th Street to 28th Street, in the City of San Diego.

Section 3. This ordinance shall take effect and be in force on the thirty-first day from and after its passage and approval.

AUDITOR'S CERTIFICATE. I HEREBY CERTIFY that the appropriation made, or indebtedness incurred, by reason of the provisions of the annexed ordinance, can be made or incurred without the violation of any of the provisions of the Charter of the City of San Diego, California. H. L. MOODY DatedAugust 13 1926 by C. K. STOUT, Chief Deputy Auditor of the City of San Diego, California. Passed and adopted by the Common Council of the City of San Diego, California, this 23d day of August 1926, by the following vote, to-wit: AYES---Councilmen Bruschi, Held, Maire and Stewart NOES---None ABSENT-Councilman Heilbron and signed in open session thereof by the President of said Common Council,, this 23d day of August 1926, by the following vote, to-wit: AYES---Councilmen Bruschi, Held, Maire and Stewart NOES---None ABSENT-Councilman Heilbron and signed in open session thereof by the President of said Common Council, this 23d day of August 1926. JOHN L. BACON President of the Common Council of the City of San Diego, California. I HEREBY CERTIFY that the foregoing ordinance was by a two-thirds vote of all the members of the said Common Council, present, put on its final passage at its first reading, this 23d day of August 1926. ALLEN H. WRIGHT City Clerk of the City of San Diego, California, and Ex-Officio Clerk of the Common Council of the said City of San Diego. By FRED W. SICK, Deputy. (SEAL) I HEREBY APPROVE the foregoing ordinance this 24th day of August 1926. (SEAL) Attest: JOHN L. BACON ALLEN H. WRIGHT Mayor of the City of San Diego, California. City Clerk of the City of San Diego, California. By Fred W. SICK, Deputy.

RESOLUTION NO. 10664

AN ORDINANCE AUTHORIZING CONTRACT IN THE OPEN MARKET, WITH-OUT ADVERTISING FOR BIDS, FOR THE RENEWING OF FENDER PILES AND MAKING NECESSARY REPAIRS TO THE CITY WHARVES; AND AP-PROPRIATING THE SUM OF \$2500.00 FROM THE SAN DIEGO HARBOR FUND IN PAYMENT THEREOF.

BE IT ORDAINED, By the Common Council of the City of San Diego, as follows: Section 1. That the Superintendent of the Purchasing Department be, and he is hereby authorized and directed to contract in the open market, without advertising for bids, for the renewing of fender piles and making necessary repairs to the City wharves.

Section 2. That the sum of Two Thousand Five Hundred Dollars (\$2500.00), or so much thereof as may be necessary, be, and the same is hereby set aside and appropriated out of the San Diego Harbor Fund, for the purpose only and exclusively of renewing of fender piles and making necessary repairs to the City wharves, the contract for which is hereinabove authorized.

Section 3. This ordinance shall take effect and be in force on the thirty-first day from and after its passage and approval.

AUDITOR'S CERTIFICATE. I HEREBY CERTIFY that the appropriation made, or indebtedness incurred, by reason of the provisions of the annexed ordinance, can be made or incurred without the violation of any of the provisions of the Charter of the City of San Diego, California.

Dated August 19 1926.

by C. K. STOUT, Chief Deputy Auditor of the City of San Diego, California. Passed and adopted by the Common Council of the City of San Diego, California, this 23d day of August 1926, by the following vote, to-wit: AYES---Councilmen Bruschi, Held, Maire and Stewart NOES---None ABSENT-Councilman Heilbron and signed in open session thereof by the President of said Common Council, this 23d day of August 1926.

JOHN L. BACON

H. L. MOODY

President of the Common Council of the City of San Diego, California.

I HEREBY CERTIFY that the foregoing ordinance was by a two-thirds vote of all the members of the said Common Council, present, put on its final passage at its first reading, this 23d day of August 1926.

> ALLEN H. WRIGHT City Clerk of the City of San Diego, California, and Ex-Offi-

cio Clerk of the Common Council of the said City of San Diego.

(SEAL)

By FRED W. SICK, Deputy. I HEREBY APPROVE the foregoing ordinance this 24th day of August 1926. (SEAL) Attest: JOHN L. BACON Mayor of the City of San Diego, California. ALLEN H. WRIGHT City Clerk of the City of San Diego, California. By FRED W. **BI**CK, Deputy.

> ORDINANCE NO. 10665 AN ORDINANCE APPROPRIATING THE SUM OF \$1500.00 FROM THE WATER DEPRECIATION FUND FOR THE PURPOSE OF REPLACING DE-PRECIATED WATER MAINS ON LOUISIANA AND G STREETS.

BE IT ORDAINED, By the Common Council of the City of San Diego, as follows: Section 1. That the sum of One Thousand Dollars (\$1000.00), or so much thereof as may be necessary, be, and the same is hereby set aside and appropriated out of the Water Depreciation Fund for the purpose only and exclusively of renewing depreciated water mains on Louisiana Street, between Meade Avenue and Adams Avenue.

Section 2. That the sum of Five Hundred Dollars (\$500.00), or so much thereof as may be necessary, be, and the same is hereby set aside and appropriated out of the Water Depreciation Fund for the purpose only and exclusively of renewing water mains and services on G Street, between 30th XXXXXX and 33rd Streets.

Section 3. This ordinance shall take effect and be in force on the thirty-first day from and after its passage and approval.

AUDITOR'S CERTIFICATE. I HEREBY CERTIFY that the appropriation made, or indebtedness incurred, by reason of the provisions of the annexed ordinance, can be made or incurred without the violation of any of the provisions of the Charter of the City of San Diego, California H. L. MOODY Dated August 20 1926. by C. K. STOUT, Chief Deputy Auditor of the City of San Diego, California. Passed and adopted by the Common Council of the City of San Diego, California, this 23d day of August 1926, by the following vote, to-wit: AYES --- Councilmen Bruschi, Held, Maire and Stewart NOES---None ABSENT-Councilman Heilbron and signed in open session thereof by the President of said Common Council, this 23d day of August 1926. JOHN L. BACON President of the Common Council of the City of San Diego, California. I HEREBY CERTIFY that the foregoing ordinance was by a two-thirds vote of all the members of the said Common Council, present, put on its final passage at its first reading, this 23d day of August 1926. ALLEN H. WRIGHT City Clerk of the City of San Diego, California, and Ex-Officio Clerk of the Common Council of the said City of San Diego. (SEAL) By FRED W. SICK, Deputy. I HEREBY APPROVE the foregoing ordinance this 24th day of Aug. 1926. (SEAL) Attest: JOHN L. BACON ALLEN H. WRIGHT Mayor of the City of San Diego, California. City Clerk of the City of San Diego, California. By FRED W. SICK, Deputy.

ORDINANCE NO. 10666

AN ORDINANCE PROVIDING FOR THE LEASING BY PUBLIC AUCTION

OF LAND BELONGING TO THE CITY OF SAN DIEGO NOT DEDICATED

OR RESERVED TO PUBLIC USE.

WHEREAS, the Common Council is of the opinion that certain lands hereinafter described, and which are not dedicated or reserved to the public use, and which are owned by The City of San Diego, should be leased in order to provide income and revenue for said municipality, NOW, THEREFORE,

BE IT ORDAINED By the Common Council of The City of San Diego, as follows:

Section 1. That the Superintendent of the Purchasing Department of The City of Sen Diego be, and he is hereby authorized and directed to sell at public auction a lease of the following described property belonging to The City of San Diego, and which is not dedicated or reserved to the public use by said City:

All that real property situated in the County of San Diego, State of California, particularly described as follows:

The west half of the northeast quarter; and the northeast quarter of the northeast quarter; and the northwest quarter of the southeast quarter of Section 17; also, the southwest quarter of the northwest quarter; and the northwest quarter of the southwest quarter of Section 9; also the southeast quarter of the northeast quarter, and the east half of the southeast quarter of Section 8; all in Township 15 South, Range 2 East, S.B.M.

Said sale of said lease shall be made at public auction after publication of notice thereof for at least three (3) weeks. Said lease shall be for a term of years ending December 31st, 1926/3° and shall be made to the highest, responsible bidder.

Said lease shall contain a clause reserving to the Common Council of said City the right to terminate said lease at any time before the expiration of the term provided in said lease upon payment to the lessee of any damages sustained by the lessee by reason of the termination of said lease.

Said lease before being executed on behalf of said City shall be approved by the Common Council, and the execution thereof shall be first authorized by a resolution adopted by said Common Council.

Section 2. This ordinance shall take effect and be in force on the thirty-first day from and after its passage and approval.

Passed and adopted by the Common Council of the City of San Diego, California, this 23d day of August 1926, by the following vote, to-wit:

AYES --- Councilmen Bruschi, Held, Maire and Stewart

City Clerk of the City of San Diego, California.

NOES---None

ABSENT-Councilman Heilbron

and signed in open session thereof by the President of said Common Council, this 23d day of August 1926.

JOHN L. BACON

President of the Common Council of the City of San Diego, California.

J

I HEREBY CERTIFY that the foregoing ordinance was by a two-thirds vote of all the members of the said Common Council, present, put on its final passage at its first reading, this 23d day of August 1926.

ALLEN H. WRIGHT

City Clerk of the City of San Diego, California, and Ex-Officio Clerk of the Common Council of the said City of San Diego.

(SEAL)

(SEAL) Attest:

By FRED W. SICK, Deputy. I HEREBY APPROVE the foregoing ordinance this 24th day of August 1926.

JOHN L. BACON

ALLEN H. WRIGHT Mayor of the City of San Diego, California.

·.

By FRED W. SICK, Deputy.

ORDINANCE NO. 10667

AN ORDINANCE PROVIDING FOR THE LEASING BY PUBLIC AUCTION OF LAND BELONGING TO THE CITY OF SAN DIEGO NOT DEDICATED

OR RESERVED TO PUBLIC USE.

WHEREAS, the Common Council is of the opinion that certain lands hereinafter described, and which are not dedicated or reserved to the public use, and which are owned by The City of San Diego, should be leased in order to provide income and revenue for said municipality, NOW, THEREFORE,

BE IT ORDAINED By the Common Council of The City of San Diego, as follows:

Section 1. That the Superintendent of the Furchasing Department of The City of San Diego be, and he is hereby authorized and directed to sell at public auction a lease of the

following described property belonging to The City of San Diego, and which to dedicated or reserved to the public use by said City:

All that real property situated in the County of San Diego, State of California, particularly described as follows:

The northwest quarter; the southwest quarter Section 14; the northwest quarter; south half of the northeast quarter; north half of the southwest quarter; northwest quarter of the southeast quarter and southwest quarter of the southwest quarter, Section 23; the northeast quarter; the south half of the northwest quarter; north half of the southwest quarter of the northwest quarter; south half of the northwest quarter; northwest quarter of the southwest quarter, Section 26; all in Township 12 South, Hange 1 East, S.B.B. & M., known as the Pamo Reservoir Site, and containing 1200 acres, more or less.

Said sale of said lease shall be made at public auction after publication of notice thereof for atlleast three (3) weeks. Said lease shall be for a term of years ending November 30th, 1935, and shall be made to the highest, responsible bidder.

Said lease shall contain a clause reserving to the Common Council of said City the right to terminate said lease at any time before the expiration of the term provided in said lease upon payment to the lessee of any damages sustained by the lessee by reason of the termination of said lease.

Said lease before being executed on behalf of said City shall be approved by the Common Council, and the execution thereof shall be first authorized by a resolution adopted by said Common Council.

Section 2. This ordinance shall take effect and be in force on the thirty-first day from and after its passage and approval.

Passed and adopted by the Common Council of the City of San Diego, California, this 23d day of August 1926, by the following vote, to-wit:

AYES---Councilmen Bruschi, Held, Maire and Stewart

NOES---None

ABSENT-Councilman Heilbron.

and signed in open session thereof by the Fresident of said Common Council, this 23d day of August 1926.

JOHN L. BACON

President of the Common Council of the City of San Diego, California.

I HEREBY CERTIFY that the foregoing ordinance was by a two-thirds vote of all the members of the said Common Council, present, put on its final passage at its first reading, this 23d day of August 1926. ALLEN H. WRIGHT City Clerk of the City of San Diego, California, and Ex-Officio Clerk of the Common Council of the said City of San Diego (SEAL) By FRED W. SICK, Deputy. I HEREBY APPROVE the foregoing ordinance this 24th day of August 1926. JOHN L. BACON CHTY Clerk of the City of San Diego, California Mayor of the City of San Diego, California. By FRED W. SICK, Deputy. ORDINANCE NO. 10668 AN ORDINANCE APPROPRIATING THE SUM OF \$500.00 FROM THE WATER DEPRECIATION FUND FOR THE PURPOSE OF REPLACING DE-FRECIATED MAINS AND SERVICES IN GOLDEN PARK AND IRONTON ADDITION, LOMA PORTAL. BE IT ORDAINED, By the Common Council of the City of San Diego, as follows: Section 1. That the sum of Five Hundred Dollars (\$500.00) or so much thereof as may be necessary, be, and the same is hereby set aside and appropriated out of the Water Depreciation Fund for the purpose, only and exclusively, of replacing depreciated water mains and services in streets in Golden Park and Ironton Addition, in Loma Portal, in the City of San Diego Section 2. This ordinance shall take effect and be in force on the thirty-first day from and after its passage and approval. AUDITOR'S CERTIFICATE. I HEREBY CERTIFY that the appropriation made, or indebtedness incurred, by reason of the provisions of the annexed ordinance, can be made or incurred without the violation of any of the provisions of the Charter of the City of San Diego, California. H. L. MOODY Dated August 21, 1926. By C. K. STOUT, Chief Deputy Auditor of the City of San Diego, California. Passed and adopted by the Common Council of the City of San Diego, California, this 23d day of August 1926, by the following vote, to-wit: AYES---Councilmen Bruschi, Held, Maire and Stewart NOES---None ABSENT-Councilman Heilbron and signed in open session thereof by the President of said Common Council, this 23d day of August 1926. JOHN L. BACON President of the Common Council of the City of San Diego, California. I HEREBY CERTIFY that the foregoing ordinance was by a two-thirds vote of all the members of the said Common Council, present, put on its final passage at its first reading, this 23d day of August 1926. ALLEN H. WRIGHT City Clerk of the City of San Diego, California, and Ex-Officio Clerk of the Common Council of the said City of San Diego (SEAL) By FRED W. SICK, Deputy. I HEREBY APPROVE the foregoing ordinance this 24th day of August 1926. JOHN L. BACON (SEAL) Attest: Mayor of the City of San Diego, California. ALLEN H. WRIGHT City Clerk of the City of San Diego, California. By FRED W. SICK, Deputy. ORDINANCE NO. 10669 AN ORDINANCE AUTHORIZING A MAJORITY OF THE MEMBERS OF. THE COMMON COUNCIL OF THE CITY OF SAN DIEGO, TO ENTER INTO A LEASE WITH H. D. ALLEN FOR CERTAIN PUEBLO LANDS OF SAN DIEGO. BE IT ORDAINED, By the Common Council of The City of San Diego, as follows: Section 1. A majority of the members of the Common Council of The City of San Diego are hereby authorized and empowered to enter into a lease with H. D. Allen for the leasing to said H. D. Allen of Pueblo Lot 1102 of the Pueblo Lands of The City of San Diego.

4

(\$20,00), and said lease shall extend for a period of one year from and after the 1st day of June, 1926. Section 3. That the property hereby leased shall be maintained and used for pastu#age purposes only, and that if said land is used for any other purpose than herein specified or said rent is not paid as specified in said lease, the lease may be terminated. Section 4. This ordinance shall take effect and be in force on the thirty-first day from and after its passage and approval. Passed and adopted by the Common Council of the City of San Diego, California, this 23d day of August 1926, by the following vote, to-wit: AYES---Councilmen Bruschi, Held, Maire and Stewart NOES---None ABSENT-Councilman Heilbron and signed in open session thereof by the President of said Common Council, this 23d day of August 1926. JOHN L. BACON President of the Common Council of the City of San Diego, California. I HEREBY CERTIFY that the foregoing ordinance was by a two-thirds vote of all the members of the said Common Council, present, put on its final passage at its first reading, this 23d day of August 1926. ALLEN H. WRIGHT City Clerk of the City of San Diego, California, and Ex-Officio Clerk of the Common Council of the said City of San Diego By FRED W. SICK, Deputy. (SEAL) I HEREBY APPROVE the foregoing ordinance this 24th day of August 1926. 1++++ JOHN L. BACON (SEAL) Attest: Mayor of the City of San Diego, California. ALLEN H. WRIGHT City Clerk of the City of San Diego, California. By FRED W. SICK, Deputy.

Section 2. That said lease shall provide for a yearly rental of Twenty Dollars

ORDINANCE NO. 16670

AN ORDINANCE APPROPRIATING THE SUM OF \$1243.37 TOGETHER WITH INTEREST THEREON AT THE RATE OF 7% PER ANNUM, OUT OF THE TAX REVENUES FOR THE YEAR 1923, IN FAVOR OF B.

FRANKLIN MAHONEY, JUDGMENT CREDITOR IN ACTION NO. 40934.

BE IT ORDAINED By the Common Council of The City of San Diego, as follows:

Section 1. There is hereby appropriated out of any moneys on hand in the City Treasury from the 1923 tax revenues, in payment of the claim of B. Franklin Mahoney in the sum of \$1243.37, togenter with interest at the rate of seven per cent. (7%) per annum from May 31st, 1926, to the date of payment, said claim having arisen by virtue of a judgment rendered by the Superior Court of the County of San Diego, State of California, in favor of said B. Franklin Mahoney, in the said sum of \$1243.37, together with interest thereon at the rate of seven per cent. (7%) per annum from May 31st, 1926, to the date of payment.

Section 2. This ordinance shall take effect and be in force on the thirty-first day from and after its passage and approval.

AUDITOR'S CERTIFICATE. I HEREBY CERTIFY that the appropriation made, or indebtedness incurred, by reason of the provisions of the annexed ordinance, can be made or incurred without the violation of any of the provisions of the Charter of the City of San Diego, California.

Dated 8-11-1926.

H. L. MOODY.

Auditor of the City of San Diego, California. Passed and adopted by the Common Council of the City of San Diego, California, this 23d day of August 1926, by the following vote, to-wit: AYES---Councilmen Bruschi, Held, Maire and Stewart

NOES---None

ABSENT-Councilman Heilbron

and signed in open session thereof by the President of said Common Council, this 23d day of August 1926.

JOHN L. BACON

President of the Common Council of the City of San Diego, California.

5

I HEREBY CERTIFY that the foregoing ordinance was by a two-thirds vote of all the members of the said Common Council, present, put on its final passage at its first reading, this 23d day of August 1926.

ALLEN H. WRIGHT

City Clerk of the City of San Diego, California, and Ex-Officio Clerk of the Common Council of the said City of San Diego

By FRED W. SICK, Deputy. (SEAL) I HEREBY APPROVE the foregoing ordinance this 24th day of August 1926. JOHN L. BACON (SEAL) Attest: Mayor of the City of San Diego, California. ALLEN H. WRIGHT City Clerk of the City of San Diego, California. By FRED W. SICK, Deputy.

> ORDINANCE NO. 10671 AN ORDINANCE APPROPRIATING THE SUM OF \$2904.79 TOGETHER WITH INTEREST THEREON AT THE RATE OF 7% PER ANNUM, OUT OF THE TAX REVENUES FOR THE YEAR 1923, IN FAVOR OF THE BSTATE OF HOWARD M. KUTCHEN, DECEASED, JUDGMENT CREDITOR IN ACTION NO. 40936.

BE IT ORDAINED By the Common Council of The City of San Diego, as follows: Section 1. There is hereby appropriated out of any moneys on hand in the City Treasury from the 1923 tax revenues, in payment of the claim of the Estate of Howard M. Kutchen, Deceased, in the sum of \$2904.79, together with interest at the rate of seven per cent. (7%) per annum from May 31st, 1926, to the date of payment, said claim having arisen by virtue of a judgment rendered by the Superior Court of the County of San Diego, State of California, in favor of Howard M. Kutchen, now deceased, in the said sum of \$2904.79, together with interest thereon at the rate of seven per cent. (7%) per annum from May 31st, 1926, to the date of payment.

Section 2. This ordinance shall take effect and be in force on the thirty-first day from and after its passage and approval.

AUDITOR'S CERTIFICATE. I HEREBY CERTIFY that the appropriation made, or indebtedness incurred, by reason of the provisions of the annexed ordinance, can be made or incurred without the violation of any of the provisions of the Charter of the City of San Diego, California.

Dated 8-11 1926.

H. L. MOODY

Auditor of the City of San Diego, California. Passed and adopted by the Common Council of the City of San Diego, California, this 23d day of August 1926, by the following vote, to-wit: AYES---Councilmen Bruschi, Held, Maire and Stewart NOES---None ABSENT-Councilman Heilbron and signed in open session thereof by the President of said Common Council, this 23d day of August 1926. JOHN L. BACON President of the Common Council of the City of San Diego, California. I HEREBY CERTIFY that the foregoing ordinance was by a two-thirds vote of all the members of the said Common Council, present, put on its final passage at its first reading, this 23d day of August 1926. ALLEN H. WRIGHT City Clerk of the City of San Diego, California, and Ex-Officio Clerk of the Common Council of the said City of San Diego By FRED W. SIOK, Deputy. (SEAL) I HEREBY APPROVE the foregoing ordinance this 24th day of August 1926. JOHN L. BACON (SEAL) Attest: Mayor of the City of San Diego, California. ALLEN H. WRIGHT City Clerk of the City of San Diego, California. By FRED W. SICK, Deputy. ORDINANCE HNO. 10672 AN ORDINANCE APPROPRIATING THE FUM OF \$7000.00 FROM THE EL CAPITAN PIPELINE BOND FUND FOR PAYMENT TO THE ROBERT W. HUNT COMPANY FOR INSPECTION OF PIPE. BE IT ORDAINED, By the Common Council of the City of San Diego, as follows: Section 1. That the sum of Seven Thousand Dollars (\$7000.00), or so much thereof as may be necessary, be, and the same is hereby set aside and appropriated out of the El

Capitan Fipeline Bond Fund for payment to The Robert W. Hunt Company for the inspection of lock-bar steel pipe to be used in the construction of the El Capitan pipe line, in accordance with the contract with said Robert W. Hunt Company on file in the Office of the City Clerk of the City of San Diego. Section 2. This ordinance shall take effect and be in force on the thirty-first day from and after its passage and approval. AUDITOR'S CERTIFICATE. I HEREBY CERTIFY that the appropriation made, or indebtedness incurred, by reason of the provisions of the annexed ordinance, can be made or incurred without the violation of any of the provisions of the Charter of the City of San Diego, California. Dated 8-9-1926. H. L. MOODY Auditor of the City of San Diego, California. Passed and adopted by the Common Council of the City of San Diego, California, this 23d day of August 1926, by the following vote, to-wit: AYES---Councilmen Bruschi, Held, Maire and Stewart NOES---None ABSENT-Councilman Heilbron and signed in open session thereof by the President of said Common Council, this 23d day of August 1926. JOHN L. BACON President of the Common Council of the City of San Diego, California. I HEREBY CERTIFY that the foregoing ordinance was by a two-thirds vote of all the members of the said Common Council, present, put on its final passage at its first reading, this 23d day of August 1926. ALLEN H. WRIGHT City Clerk of the City of San Diego, California, and Ex-Officio Clerk of the Common Council of the said City of San Diego By FRED W. SICK, Deputy. (SEAL) I HEREBY APPROVE the foregoing ordinance this 24th day of August 1926. (SEAL) Attest: JOHN L. BACON ALLEN H. WRIGHT Mayor of the City of San Diego, California. City Clerk of the City of San Diego, California. By FRED W. SICK, Deputy. ORDINANCE NO. 10673 AN ORDINANCE AUTHORIZING FURCHASE IN THE OPEN MARKET, WITH-OUT ADVERTISING FOR BIDS, OF FIRE ALARM TELEGRAPH EQUIPMENT; AND APPROPRIATING THE SUM OF \$5000.00 FROM THE FIRE DEPART-MENT FUND IN PAYMENT THEREOF. BE IT ORDAINED, By the Common Council of the City of San Diego, as follows: Section 1. That the Superintendent of the Purchasing Department be, and he is hereby authorized and directed to purchase in the open market, without advertising for bids, the following Fire Alarm Telegraph equipment: 1 - Gamewell Protector Board for 46 circuits with testing capacity for 86 circuits; protector board to consist of three (3) panels, 1 - Battery rack. Section 2. That the sum of Five Thousand Dollars (\$5000.00) or so much thereof as may be necessary, be, and the same is hereby set aside and appropriated out of Item 981, Series "A", Fire Department Fund, for the purpose only and exclusively of purchasing fire alarm telegraph equipment, the purchase of which is hereinabove authorized. Section 3. This ordinance shall take effect and be in force on the thirty-first day from and after its passage and approval. AUDITOR'S CERTIFICATE. I HEREBY CERTIFY that the appropriation made, or indebtedness incurred, by reason of the provisions of the annexed ordinance, can be made or incurred without the violation of any of the provisions of the Charter of the City of San Diego, California. Dated August 12 1926. H. L. MOODY By C. K. STOUT, Chief Deputy Auditor of the City of San Diego, California. Passed and adopted by the Common Council of the City of San Diego, California, this 23d day of August 1926, by the following vote, to-wit: AYES --- Councilmen Bruschi, Held, Maire and Stewart NOES---None ABSENT-Councilman Heilbron

b

and signed in open session thereof by the President of said Common Council, this 23d day of					
August 1926.					
JOHN L. BACON					
President of the Common Council of the City of San					
Diego, California.					
I HEREBY CERTIFY that the foregoing ordinance was by a two-thirds vote of all the					
members of the said Common Council, present, put on its final passage at its first reading,					
this 23d day of August 1926.					
ALLEN H. WRIGHT					
City Clerk of the City of San Diego, California, and Ex-Offi-					
cio Clerk of the Common Council of the said City of San Diego.					
(SEAL) By FRED W. SICK, Deputy.					
I HEREBY APPROVE the foregoing ordinance this 24th day of August 1926.					
(SEAL) Attest: JOHN L. BACON					
ALLEN H. WRIGHT Mayor of the City of San Diego, California.					
City Clerk of the City of San Diego, California.					
By FRED W. SICK, Deputy.					

I HEREBY CERTIFY that the above and foregoing is a full, true and correct copy of Ordinances Nos. 10662, 10663, 10664, 10665, 10666, 10667, 10668, 10669, 10670, 10671, 10672 and 10673 of the Ordinances of the City of San Diego, California, as adopted by the Common Council of said City on the 23rd day of August 1926 and approved by the Mayor of said City on the 24th day of August 1926.

ALLEN H. WRIGHT City Clerk of the City of San Diego, California.

ORDINANCE NO. 10674

AN ORDINANCE APPROPRIATING THE SUM OF \$840.00 FROM THE RESERVE FUND FOR THE PURPOSE OF TESTING WELLS IN THE RIVERVIEW FARMS BASIN AND FOR ENGINEERING WORK INCIDENT THERETO.

WHEREAS, it appearing to this Common Council that the public interest, convenience and necessity of The City of San Diego demand certain addition water development immediately in order to protect the public health and safety of The City of San Diego, and the inhabitants thereof, and that said public interest, convenience and necessity will be subserved and said water development hastened by the testing of wells in the Riverview Farms Basin, in the County of San Diego, State of California, NOW, THEREFORE,

BE IT ORDAINED, By the Common Council of The City of San Diego, as follows:

Section 1. That the sum of Eight Hundred Forty Dollars (\$840.00), or so much thereof as may be necessary, be, and the same is hereby set aside and appropriated out of the Reserve Fund of The City of San Diego, as originally appropriated by Ordinance No. 10566, for the purpose only and exclusively of testing wells in the Riverview Farms Basin and for the engineering work incident thereto.

Section 2. This is an ordinance for the immediate preservation of the public peace, health and safety, and one of urgency, and shall take effect and be in force from and after its passage and approval.

AUDITOR'S CERTIFICATE. I HEREBY CERTIFY that the appropriation made, or indebtedness incurred, by reason of the provisions of the annexed ordinance, can be made or incurred without the violation of any of the provisions of the Charter of the City of San Diego, California.

Dated August 23 1926.

H. L. MOODY

By C. K. STOUT, Chief Deputy

Auditor of the City of San Diego, California. Passed and adopted by the Common Council of the City of San Diego, California, this 23d day of August 1926, by the following vote, to-wit:

AYES --- Councilmen Bruschi, Held, Maire and Stewart

NOES---None

ABSENT-Councilman Heilbron

and signed in open session thereof by the President of said Common Council, this 23d day of August 1926.

JOHN L. BACON

President of the Common Council of the City of San Diego, California.

I HEREBY CERTIFY that the foregoing ordinance was by a two-thirds vote of all the members of the said Common Council, present, put on its final passage at its first reading, this 23d day of August 1926.

ALLEN H. WRIGHT

City Clerk of the City of San Diego, California, and Ex-Officio Clerk of the Common Council of the said City of San Diego. By FRED W. SICK, Deputy.

(SEAL)

I HEREBY APPROVE the foregoing ordinance this 23d day of August 1926. (SEAL) Attest: JOHN L. BACON ALLEN H. WRIGHT Mayor of the City of San Diego, California. City Clerk of the City of San Diego, California. By FRED W. SICK, Deputy.

I HEREBY CERTIFY that the above and foregoing is a full, true and correct copy of Ordinance No. 10674, as adopted by the Common Council of the City of San Diego on the 23rd day of August 1926 and approved by the Mayor of said City on the 23rd day of August 1926. ALLEN H. WRIGHT

City Clerk of the City of San Diego, California. Mrs Deputy.

O R D I N A N C E N O. 1 O 6 7 5 AN ORDINANCE APPROPRIATING THE SUM OF \$2296.19 TOGETHER WITH INTEREST THEREON AT THE RATE OF 7% PER ANNUM, OUT OF THE TAX REVENUES FOR THE YEAR 1923, IN FAVOR OF EDWARD H. POST, JUDGMENT CREDITOR IN ACTION NO. 40935. BE IT ORDAINED By the Common Council of The City of San Diego, as follows: Section 1. There is hereby appropriated out of any moneys on hand in the City Treasury from the 1923 tax revenues, in payment of the claim of Edward H. Post in the sum of \$2296.19, together with interest at the rate of seven per cent. (7%) per annum from May 31st, 1926, togthe date of payment, said claim having arisen by virtue of a judgment rendered by the Superior Court of the County of San Diego, State of California, in favor of said Edward H. Post, in the said sum of \$2296.19, together with interest thereon at the rate of seven per cent. (7%) per annum from May 31st, 1926, to the date of payment.

Section 2. This ordinance shall take effect and be in force on the thirty-first day from and after its passage and approval.

AUDITOR'S CERTIFICATE. I HEREBY CERTIFY that the appropriation made, or indebtedness incurred, by reason of the provisions of the annexed ordinance, can be made or incurred without the violation of any of the provisions of the Charter of the City of San Diego, California.

Dated 8-11 1926

H. L. MOODY

Auditor of the City of San Diego, California.

Passed and adopted by the Common Council of the City of San Diego, California, this 25th day of August 1926, by the following vote, to-wit:

AYES --- Councilmen Held, Maire and Stewart

NOES---None

ABSENT-Councilmen Bruschi and Heilbron

and signed in open session thereof by the President of said Common Council, this 25th day of August 1926.

JOHN L. BACON

President of the Common Council of the City of San Diego, California.

I HEREBY CERTIFY that the foregoing or dinance was by a two-thirds vote of all the members of the said Common Council, present, put on its final passage at its first reading, this 25th day of August 1926.

ALLEN H. WRIGHT

City Clerk of the City of San Diego, California, and Ex-Officio Clerk of the Common Council of the said City of San Diego. By FRED W. SICK, Deputy.

(SEAL)

I HEREBY APPROVE the foregoing ordinance this 25th day of August 1926. (SEAL) Attest: JOHN L. BACON ALLEN H. WRIGHT Mayor of the City of San Diego, California. City Clerk of the City of San Diego, California. By FRED W. SICK, Deputy.

> ORDINANCE ESTABLISHING THE GRADES OF THE FOLLOWING STREETS, IN THE CITY OF SAN DIEGO, CALIFORNIA: 60TH STREET, BETWEEN THE NORTH LINE OF BROOKLYN AVENUE AND A LINE DRAWN WESTERLY AT RIGHT ANGLES TO THE EAST LINE OF 60TH STREET FROM THE INTERSECTION OF THE NORTHERLY LINE OF BACH AVENUE AND THE EAST LINE OF 60TH STREET; BACH AVENUE, BETWEEN THE EAST LINE OF 60TH STREET AND A LINE DRAWN FROM THE INTERSECTION OF THE WESTLLINE OF 63RD STREET AND THE SOUTHERLY LINE OF BACH AVENUE TO THE IN-TERSECTION OF THE SOUTHWESTERLY LINE OF SCIMETAR DRIVE, AND THE NORTHERLY LINE OF BACH AVENUE; WUNDERLIN AVENUE BETWEEN THE EAST LINE OF BACH AVENUE; WUNDERLIN AVENUE BETWEEN THE EAST LINE OF BACH AVENUE; WUNDERLIN AVENUE BETWEEN THE EAST LINE OF BACH AVENUE; WUNDERLIN AVENUE BETWEEN THE EAST LINE OF BACH AVENUE; WUNDERLIN AVENUE BETWEEN THE EAST LINE OF 60TH STREET AND THE WEST LINE OF 63RD STREET.

BE IT ORDAINED, by the Common Council, of the City of San Diego, California, as follows:

Section 1. That the grade of 60th Street, in the City of San Diego, California, between the north line of Brooklyn Avenue and a line drawn westerly at right angles to the east line of 60th Street from the intersection of the northerly line of Bach Avenue and the east line of 60th Street, be, and the same is hereby established as follows:

At the intersection of the east line of 60th Street and the north line of Brooklyn Avenue, establish the grade at 236.00 feet; at the intersection of the west line of 60th Street and the north line of Brooklyn Avenue, at 236.14 feet; at the intersection of the southerly line of Wunderlin Avenue and the east line of 60th Street; establish the grade at 274.00; at the intersection of the northerly line of Wunderlin Avenue and the east line of 60th Street, at 275.50 feet.

At the intersection of the west line of 60th Street and the westerly production of the southerly line of Wunderlin Avenue, at 273.50 feet; at the intersection of the west line of 60th Street and the westerly production of the northerly line of Wunderlin Avenue, at 276.50 feet.

At a point on the east line of 60th Street distant 140 feet north of the north line of Wunderlin Avenue, establish the grade at 283.55 feet; at a point on the east line of 60th Street distant 20 feet north of the last named point, at 284.47 feet; at a point on the east line of 60th Street distant 20 feet north of the last named point, at 284.93 feet; at a point on the east line of 60th Street distant 20 feet north of the last named point, at 284.96 feet; at a point on the east line of 60th Street distant 20 feet north of the last named point, at 284.96 feet; at a point on the east line of 60th Street distant 20 feet north of the last named point, at 284.52 feet; at a point on the east line of 60th Street distant 20 feet north of the last named point, at 283.65 feet; at a point on the east line of 60th Street distant 20 feet north of the last named point, at 282.31 feet.

At the intersection of the east line of 60th Street and the southerly line of Bach Avenue at 282.00 feet; at the intersection of the east line of 60th Street and the northerly line of Bach Avenue, at 281.00 feet.

At a point on the west line of 60th Street distant 140 feet north of the westerly prolongation of the north line of Wunderlin Avenue, at 284.55 feet; at a point on the west line of 60th Street distant 20 feet north of the last named point, at 285.47 feet; at a point on the west line of 60th Street distant 20 feet north of the last named point, at 285.93 feet; at a point on the west line of 60th Street distant 20 feet north of the last named point, at 285.96 feet; at a point on the west line of 60th Street distant 20 feet north of the last named the last named point, at 285.52 feet.

At the intersection of the west line of 60th Street and the southeasterly line of Merlin Drive, establish the grade at 285104 feet; at the intersection of the west line of 60th Street and the northwesterly line of Merlin Drive, at 282.68 feet.

At a point on the west line of 60th Street distant 40.62 feet north of the northwesterly line of Merlin Drive, at 282.00 feet.

Section 2. That the grade of Bach Avenue, in the City of San Diego, California, between the east line of 60th Street and a line drawn from the intersection of the west line of 63rd Street and the southerly line of Bach Avenue to the intersection of the southwesterly line of Scimitar Drive and the northerly line of Bach Avenue, be and the same is hereby established as follows:

At the intersection of the northerly line of Bach Avenue and the east line of 60th Street, establish the grade at 281.00 feet; at the intersection of the southerly line of Bach Avenue and the east line of 60th Street at 282.00 feet.

At a point on the northerly line of Bach Avenue distant 400 feet easterly from the east line of 60th Street, at 287.96 feet; at a point on the northerly line of Bach Avenue distant 20 feet easterly from the last named point, at 288.41 feet; at a point on the northerly line of Bach Avenue distant 20 feet easterly from the last named point, at 289.09 feet; at a point on the northerly line of Bach Avenue distant 20 feet easterly from the last named point, at 290.01 feet; at a point on the northerly line of Each Avenue distant 20 feet easterly from the last named point, at 291.13 feet; at a point on the northerly line of Bach Ave nue distant 20 feet easterly from the last named point at 292.49 feet; at a point on the northerly line of Bach Avenue distant 20 feet easterly from the last named point, at 294.08 feet; at a point on the northerly line of Bach distant 160 feet easterly from the last named point, at 307.62 feet; at a point on the northerly line of Bach Avenue distant 20 feet east-erly from the last named point, at 309.19 feet; at a point on the northerly line of Bach Avenue distant 20 feet easterly from the last named point, at 310.51 feet; at a point on the northerly line of Bach Avenue distant 20 feet easterly from the last named point, at 311.59 feet; at a point on the northerly line of Bach Avenue distant 20 feet easterly from the last named point, at 312.42 feet; at a point on the northerly line of Bach Avenue distant 580 feet easterly from the last named point, at 332.88 feet; at a point on the northerly line of Bach Avenue distant 20 feet easterly from the last named point, at 333.52 feet; at a point on the northerly line of bach Avenue distant 20 feet easterly from the last named point, at 333.91 feet; at a point on the northerly line of Bach Avenue distant 20 feet easterly from the last named point, at 334.33 feet; at a point on the northerly line of Bach Avenue distant 20 feet easterly from the last named point, at 334.52 feet; at a point on the northerly line of Bach Avenue distant 20 feet easterly from the last named point, at 334.56 feet; at a point on the northerly line of Each Avenue distant 20 feet easterly from the last named point, at 334.45. feet.

At the intersection of the northerly line of Bach Avenue and the southwesterly line of Scimitar Drive, at 333.00 feet.

At a point on the souther//line of Bach Avenue distant 408.01 feet easterly from the east line of 60th Street at 288.10 feet; at a point on the southerly line of Bach Avenue distant 20 feet easterly from the last named point, at 288.51 feet; at a point on the southerly

line of Bach Avenue distant 20 feet easterly from the last named point, at 289.14 feet; at a point on the southerly line of Bach Avenue distant 20 feet easterly from the last named point, at 289.99 feet; at a point on the southerly line of Bach Avenue distant 20 feet easterly from the last named point, at 291.06 feet; at a point on the southerly line of Bach Avenue distant 20 feet easterly from the last named point, at 292.34 feet; at a point on the southerly line of Bach Avenue distant 20 feet easterly from the last named point, at 293.85 feet; at a point on the southerly line of Each Avenue distant 160 feet easterly from the last named point, at 306.77 feet; at a point on the southerly line of Bach Avenue distant 20 feet easterly from the last named point, at 308.27 feet; at a point on the southerly line of Bach Ave nue distant 20 feet easterly from the last named point, at 309.55 feet; at a point on the southerly line of Bach Avenue distant 20 feet easterly from the last named point, at 310.60 feet; at a point on the southerly line of Bach Avenue distant 20 feet easterly from the last named point, at 311.42 feet; at a point on the southerly line of Bach Avenue distant 580 feet easterly from the last named point, at 331.88 feet; at a point on the southerly line of Bach Avenue distant 20 feet easterly from the last named point, at 332.52 feet; at a point on the southerly line of Bach Avenue distant 20 feet easterly from the last named point, at 332.93 feet; at a point on the southerly line of Bach Avenue distant 20 feet easterly from the last named point, at 333.34 feet; at a point on the southerly line of Bach Avenue distant 20 feet easterly from the last named point, at 333.54 feet; at a point on the southerly line of Bach Avenue distant 20 feet easterly from the last named point, at 333.58 feet; at a point on the southerly line of Bach Avenue distant 20 feet easterly from the last named point, at 333.47 feet.

At the intersection of the southerly line of Bach Avenue and the westeline of 63rd Street, at 332.00 feet.

Section 3. That the grade of Wunderlin Avenue, in the City of San Diego, California, between the east line of 60th Street and the west line of 63rd Street, be, and the same is hereby established as follows:

At the intersection of the east line of 60th Street and the north line of Wunderlin Avenue, establish the grade at 275.00 feet; at the intersection of the south line of Wunderlin Avenue and the east line of 60th Street, at 274.00 feet.

At a point on the north line of Wunderlin Avenue, distant 50 feet east of the east line of 60th Street at 269.62 feet; at a point on the north line of Wunderlin Avenue distant 20 feet east of the last named point, at 267.60 feet; at a point on the north line of Wunder lin Avenue distant 20 feet easterly from the last named point, at 265.85 feet; at a point on the north line of Wunderlin Avenue distant 20 feet easterly from the last named point, at 264.38 feet; at a point on the north line of Wunderlin Avenue distant 20 feet easterly from the last named point, at 263.16 feet; at a point on the north line of Wunderlin Avenue distant 20 feet easterly from the last named point, at 262.22 feet; at a point on the north line of Wunderlin Avenue distant 20 feet easterly from the last named point, at 261.54 feet; at a point on the north line of Wunderlin Avenue, distant 20 feet easterly from the last named point, at 261.14 feet; at a point on the north line of Wunderlin Avenue distant 20 feet east erly from the last named point, at 261.00 feet; at a point on the north line of Wunderlin Avenue distant 20 feet easterly from the last named point, at 261.00 feet; at a point on the north line of Wunderlin Avenue distant 20 feet east of the last named point, at 261.15 feet; at a point on the north line of Wunderlin Avenue distant 20 feet easterly from the last names point, at 261.60 feet; at a point on the north line of Wunderlin Avenue distant 20 feet east of the last named point, at 262.35; at a point on the north line of Wunderlin Avenue distant 20 feet east of the last named point, at 263.38 feet; at a point on the north line of Wunder lin Avenue distant 20 feet east of the last named point; at 264.73 feet; at a point on the north line of Wunderlin Avenue distant 20 feet east of the last named point, at 266.36 feet; at a point on the north line of Wunderlin Avenue distant 20 feet east of the last named point, at 268.30 feet; at a point on the north line of Wunderlin Avenue distant 20 feet east of the last named point, at 270.53 feet; at a point on the north line of Wunderlin Avenue distant 110 feet east of the last named point, at 283.62 feet; at a point on the north line of Wunderlin Avenue distant 20 feet east of the last named point, at 285.67 feet; at a point on the north line of Wunderlin Avenue distant 20 feet east of the last named point, at 287.05 feet; at a point on the north line of Wunderlin Avenue distant 180 feet east of the last named point, at 296.50 feet; at a point on the north line of Wunderlin Avenue distant 170 feet eas of the last named point, at 301.30 feet; at a point on the north line of Wunderlin Avenue distant 20 feet east of the last named point, at 301.67 feet; at a point on the north line of Wunderlin Avenue distant 20 feet east of the last named point, at 301.63 feet; at a point on the north line of Wunderlin Avenue distant 20 feet east of the last named point, at 301.20 feet; at a point on the north line of Wunderlin Avenue distant 20 feet east of the last named point, at 300.37 feet; at a point on the north line of Wunderlin Avenue distant 20 feet east of the last named point, at 299.15 feet: at a point on the north line of Wunderlin Avenue distant 20 feet east of the last hamed point, at 297.52 feet; at a point on the north line of Wunderlin $ar{ extsf{A}}$ venue distant 110 feet east of the last named point, at 287.48 feet; ala point on the north line of Wunderlin Avenue distant 20 feet east of the last named point, at 285.79 feet; at a point on the north line of Wunderlin Avenue distant 20 feet east of the last named point, at 284.41 feet; at a point on the north line of Wunderlin Avenue distant 20 feet east of the last named point, at 283.30 feet; at a point on the north line of Wunderlin Avenue distant 20 feet east of the last named point, at 282.48 feet; at a point on the north line of Wunderlin Avenue distant 20 feet east of the last named point, at 281.95 feet; at a point on the north line of Wunderlin Avenue distant 20 feet east of the last named point, at 281.71 feet; at a point on the north line of Wunderlin Avenue distant 190 feet eas of the last named point, at 280.79 feet; at a point on the north line of Wunderlin Avenue distant 20 feet east of the last named point, at 280.91 feet; at a point on the north line of Wunderlin Avenue distant 20 feet east of the last named point, at 281.48 feet; at a point on the north line of Wunderlin Avenue distant 20 feet east of the last named point, at 282.48 feet; at a point on the north line of Wunderlin Avenue distant 20 feet east of the last name point, at 283.92 feet; at a point on the north line of Wunderlin Avenue distant 20 feet east of the last named point, at 285.80 feet; at a point on the north line of Wunderlin Avenue dis tant 20 feet east of the last named point, at 288.11 feet.

9

At the intersection of the north line of Wunderlin Avenue and the west line of 63rd Street, at 297.00 feet.

At a point on the south line of Wunderlin Avenue distant 50 feet east of the east line of 60th Street, at 268.62 feet; at a point on the south line of Wunderlin Avenue distant 20 feet east of the last named point, at 266.60 feet; at a point on the south line of Wunderlin Avenue distant 20 feet east of the last named point, at 264.85 feet; at a point on the south line of Wunderlin Avenue distant 20 feet east of the last named point, at 263.38 feet; at a point on the south line of Wunderlin Avenue distant 20 feet east of the last named point, at 262.16 feet; at a point on the south line of Wunderlin Avenue distant 20 feet east of the last named point, at 261.22 feet; at a point on the south line of Wunderlin Avenue distant 20 feet east of the last named point, at 260.54 feet; at a point on the south line of Wunderlin Avenue distant 20 feet east of the last named point, at 260.14 feet; at a point on the south line of Wunderlin Avenue distant 20 feet east of the last named point, at 260.00 feet; at a point on the south line of Wunderlin Avenue distant 20 feet east of the last named point, at 260.00 feet; at a point on the south line of Wunderlin Avenue distant 20 feet east of the last named point, at 260.00 feet; at a point on the south line of Wunderlin Avenue distant 20 feet east of the last named point, at 260.00 feet; at a point on the south line of the last named point, at 260.00 feet; at a point on the south line of the last named point, at 260.00 feet; at a point on the south line of the last named point, at 260.00 feet; at a point on the south line of the last named point, at 260.00 feet; at a point on the south line of the last named point, at 260.00 feet; at a point on the south line of the last named point, at 260.00 feet; at a point on the south line of the last named point, at 260.00 feet; at a point on the south line of Wunderlin Avenue distant 20 feet east of the

last named point, at 260.15 feet; at a point on the south line of Wunderlin Avenue distant 20 feet east of the last named point, at 260.60 feet; at a point on the south line of Wunder lin Avenue distant 20 feet east of the last named point, at 261.35 feet; at a point on the south line of Wunderlin Avenue distant 20 feet east of the last named point, at 262.38 feet; at a point on the south line of Wunderlin Avenue distant 20 feet east of the last named point, at 263.73 feet; at a point on the south line of Wunderlin Avenue distant 20 feet east of the last named point, at 265.36 feet; at a point on the south line of Wunderlin Avenue distant 20 feet east of the last named point, at 267.30 feet; at a point on the south line of Wunderlin Avenue distant 20 feet east of the last named point, at 269.53 feet; at a point on the south line of Wunderlin Avenue distant 110 feet east of the last named point, at 282.62 feet; at a point on the south line of Wunderlin Avenue distant 20 feet east of the last named point, at 284.67 feet; at a point on the south line of Wunderlin Avenue distant 20 feet east of the last named point, at 286.05 feet; at a point on the south line of Wunderlin Avenue distant 180 feet east of the last named point, at 295.50 feet; at a point on the south line of Wunderlin Avenue distant 170 feet east of the last named point, at 300.30 feet; at a point on the south line of Wunderlin Avenue distant 20 feet east of the last named point, at 300.67 feet; at a point on the south line of Wunderlin Avenue distant 20 feet east of the last named point, at 300.63 feet; at a point on the south line of Wunderlin Avenue distant 20 feet east of the last named point, at 300.20 feet; at a point on the south line of Wunderlin Avenue distant 20 feet east of the last named point at 299,37 feet; at a point on the south line of Wunderlin Avenue distant 20 feet east of the last named point, at 298.15 feet; at a point on the south line of Wunderlin Avenue distant 20 feet east of the last named point, at 296.52 feet; at a point on the south line of Wunderlin Avenue distant 110 feet east of the last named point, at 286.48 feet; at a point on the south line of Wunderlin Avenue distant 20 feet east of the last named point, at 284.79 feet; at a point on the south line of Wunderlin Avenue distant 20 feet east of the last named point, at 283.41 feet; at a point on the south line of Wunderlin Avenue distant 20 feet east of the last named point, at 282.30 feet; at a point on the south line of Wunderlin Avenue distant 20 feet east of the last named point, at 281.48 feet; at a point on the south line of Wunderlin Avenue distant 20 feet east of the last named point, at 280.95 feet; at a point on the south line of Wunderlin Avenue distant 20 feet east of the last named point, at 280.71 feet; at a point on the south line of Wunderlin Avenue distant 190 feet east of the last named point, at 279.79 feet; at a point on the south line of Wunderlin Avenue distant 20 feet east of the last name point, at 279.93 feet; at a point on the south line of Wunderlin Avenue distant 20 feet east of the last named point, at 280.56 feet; at a point on the south line of said Wunderlin Avenue distant 20 feet east of the last named point, at 281.65 feet; at a point on the south line of Wunderlin Avenue distant 20 feet east of the last named point, at 283.23 feet; at a point on the south line of Wunderlin Avenue distant 20 feet east of the last named point, at 285.28 feet; at a point on the south line of Wunderlin Avenue distant 20 feet east of the last named point, at 287.81 feet. At the intersection of the south line of Wunderlin Avenue and the west line of 63rd Street, at 297.50 feet. Section 4. And the grades of said streets shall have a uniform ascent and descent; all of said grade elevations to be above the datum line of levels as fixed by Ordinance No. 39 50 of the Ordinances of said City. Section 5. This Ordinance shall take effect and be in force immediately upon its passage and approval. Passed and adopted by the Common Council of the City of San Diego, California, this 25th day of August 1926, by the following vote, to-wit: AYES --- Councilmen Held, Maire and Stewart NOES---None ABSENT-Councilman Bruschi and Heilbron and signed in open session thereof by the President of said Common Council, this 25th day of August 1926. JOHN L. BACON President of the Common Council of the City of San Diego, California. I HEREBY CERTIFY that the foregoing ordinance was by a two-thirds vote of all the members of the said Common Council, present, put on its final passage at its first reading, this 25th day of August 1926. ALLEN H. WRIGHT

City Clerk of the City of San Diego, California, and Ex-Officio Clerk of the Common Council of the said City of San Diego (SEAL) I HEREBY APPROVE the foregoing ordinance this 25th day of August 1926. (SEAL) Attest: ALLEN H. WRIGHT Nayor of the City of San Diego, California. City Clerk of the City of San Diego, California. By FRED W. SICK, Deputy.

I HEREBY CERTIFY that the above and foregoing is a full, true and correct copy of Ordinance No. 10676 of the Ordinances of the City of San Diego, California, as adopted by the Common Council of said City on the 25th day of August 1926 and approved by the Mayor of said City of San Diego on the 25th day of August 1926

> ALLEN H. WRIGHT City Clerk of the City of San Diego, California. By Jungust M. Madstrong Deputy.

O R D I N A N C E N O. 1 O 6 7 7 AN ORDINANCE PROVIDING FOR THE LEASING BY PUBLIC AUCTION OF LAND BELONGING TO THE CITY OF SAN DIEGO NOT DEDICATED OR RE-SERVED TO PUBLIC USE.

WHEREAS, the Common Council is of the opinion that certain lands hereinafter described, and which are not dedicated or reserved to the public use, and which are owned by The City of San Diego, should be leased in order to provide income and revenue for said municipality, NOW, THEREFORE,

BE IT ORDAINED By the Common Council of The City of San Diego, as follows:

Section 1. That the Superintendent of the Furchasing Department of The City of San Diego be, and he is hereby authorized and directed to sell at public auction a lease of the following described property belonging to The City of San Diego, and which is not dedicated or reserved to the public use by said City:

All that real property situated in the County of San Diego, California, particularly described as follows: Beginning at the quarter section corner in the center of Section 23, Township 15 South, Range 1 West, S.B.M., said point being on the south line of Tract "B" of the Rancho El Cajon and 2646.8 feet westerly from the southeast corner of said tract, and running thence east along said south line of Tract "B" 20 chains to a point; thence north 153 feet to a point near the center of the San Diego River; thence following the San Diego

River; upstream north 44° 16' east 924.3 feet to a point in the westerly edge of the County Road, as shown on Licensed Surveyor's Map No. 131 in the County Recorder's office; thence following the westerly line of the old County Road North 35° 32' west 132 feet to a point; thence north 22° 22' west 50.5 feet to a point; thence north 5° 28' west 289, to a point; thence north 13° 08' east 607.2 feet to a point (on east line of Winchester Tract) marked "P5" as shown on said Licensed Surveyor's Map No. 131; thence along the east line of the tract of land conveyed by John Johnston, Jr., and Dell Hale Johnston to Gilchrist Estate Company, a corporation, by deed recorded in Book 872, page 49 of Deeds, Records of San Diego County, north 0° 05' west 1240.83 feet to a point in the center line of the proposed County Road leading westerly through the Winchester Ranch, more recently known as the Gilchrist Ranch; thence following the center line of said proposed County moad south 89° 06' west 862.42 feet to the beginning of a curve to the left and conceve to the South having a radius of 500 feet; thence along said curve through a central angle of 15° 21' a distance of 133.95 feet to the end of curve; thence south 73° 45 west 971.2 feet to the beginning of a curve to the right, concave to the north having a radius of 190 feet; thence along said curve through a central angle of 8° 05' a distance of 26.8 feet to a point 20 feet north of the northeast corner of the Drinkwater Tract as described in deed to Louis Bothamley recorded in Book 131, page 374, of Deeds; thence south (along the produced east line of said Drinkwater Tract, and along the east line of said Drinkwater Tract, and along the east line of land conveyed to Annie M. Lane by deed recorded in Book 279, Page 8 of Deeds, 2776.12 feet, more or less, to point of beginning, containing 124.578 acres; EXCEPTING therefrom the land known as the Pumping Tract and the Lot known as the Reservoir and Booster Pump Tract, with the reservations and subject to the rights of way for pipe lines connecting the same, all as more fully described and referred to in the deed from the Gilchrist Estate Company, a corporation, to R. F. Cowles, dated March 23rd, 1926.

Said sale of said lease shall be made at public auction after publication of notice thereof for at least three (3) weeks. Said lease shall be for a term of years ending Jume 15th, 1931, and shall be made to the highest responsible bidder.

Said lease shall contain a clause reserving to the Common Council of said City the City the right to terminate said lease at any time before the expiration of the term provided in said lease upon payment to the lessee of any damages sustained by the lessee by reason of the termination of said lease.

Said lease before being executed on behalf of said City shall be approved by the Common Council, and the execution thereof shall be first authorized by a resolution adopted by said Common Council.

Section 2. This ordinance shall take effect and be in force on the thirty-first day from and after its passage and approval.

AUDITOR'S CERTIFICATE. I HEREBY CERTIFY that the appropriation made, or indebtedness incurred, by reason of the provisions of the annexed ordinance, can be made or incurred without the violation of any of the provisions of the Charter of the City of San Diego, California.

Dated August 23 1926.

H. L. MOODY by C. K. STOUT, Chief Deputy

Auditor of the City of San Diego, California. Passed and adopted by the Common Council of the City of San Diego, California, this 23d day of August 1926, by the following vote, to-wit: AYES---Councilmen Held, Maire and Stewart

NOES---None

(SEAL)

By FRED W. SICK, Deputy.

ABSENT-Councilmen Bruschi and Heilbron

and signed in open session thereof by the President of said Common Council, this 23d day of August 1926.

JOHN L. BACON

President of the Common Council of the City of San Diego, California.

I HEREBY CERTIFY that the foregoing ordinance was by a two-thirds vote of all the members of the said Common Council, present, put on its final passage at its first reading, this 23d day of August 1926.

ALLEN H. WRIGHT

City Clerk of the City of San Diego, California, and Ex-Officio Clerk of the Common Council of the said City of San Diego. By FRED W . SICK, Deputy.

I HEREBY APPROVE the foregoing ordinance this 26th day of August 1926. (SEAL) Attest: JOHN L. BACON ALLEN H. WRIGHT Mayor of the City of San Diego, California. City Clerk of the City of San Diego, California.

ORDINANCE NO. 10678

AN ORDINANCE PROVIDING FOR THE LEASING BY PUBLIC AUCTION

OF LAND BELONGING TO THE CITY OF SAN DIEGO NOT DEDICATED

OR RESERVED TO PUBLIC

USE.

WHEREAS, the Common Council is of the opinion that certain lands hereinafter described, and which are not dedicated or reserved to the public use, and which are owned by The City of San Diego, should be leased in order to provide income and revenue for said municipality, NOW, THEREFORE,

BE IT ORDAINED By the Common Council of The City of San Diego, as follows:

Section 1. That the Superintendent of the Purchasing Department of The City of Sar Diego be, and he is hereby authorized and directed to sell at public auction a lease of the following described property belonging to The City of San Diego, and which is not dedicated or reserved to the public use by said City:

A parcel of land within the "M. Barnett"Tract, in the County of San Diego, State of California, lying immediately beneath the 395 foot U.S.G.S. contour of Hodges Reservoir, containing one (1) acre, more or less, and lying 1700 feet, more or less, northwesterly from the northerly abutment of Bernardo Bridge, and surrounding a certain deposit of monumental granite; together with the right to remove, during the term of the lesst, all or part of the granite deposit being mentioned at no expense to the lessor; together also with the right of ingress and egress across the Hodges Reservoir property.

Said sale of said lease shall be made at public auction after publication thereof for at least three (3) weeks. Said lease shall be for a term of years ending on the 31st day of December, 1928, and shall be made to the highest responsible bidder.

Said lease shall contain a clause reserving to the Common Council of said City the right to terminate said lease at any time before the expiration of the term provided in said lease upon payment to the lessee of any damages sustained by the lessee by reason of the term-ination of said lease.

Said lease before being executed on behalf of said City shall be approved by the Common Council, and the execution thereof shall be first authorized by a resolution adopted by said Common Council.

Section 2. This ordinance shall take effect and be in force on the thirty-first day from and after its passage and approval. AUDITOR'S CERTIFICATE. I HEREBY CERTIFY that the appropriation made, or indebted ness incurred, by reason of the provisions of the annexed ordinance, can be made or incurred without the violation of any of the provisions of the Charter of the City of San Diego, California. Dated August 23 1926. H. L. MOODY by C. K. STOUT, Chief Deputy Auditor of the City of San Diego, California. Passed and adopted by the Common Council of the City of San Diego, California, this 23d day of August 1926, by the following vote, to-wit: AYES---Councilmen Held, Maire and Stewart NOES---None ABSENT-Councilmen Bruschi and Heilbron and signed in open session thereof by the President of said Common Council, this 23d day of August 1926. JOHN L. BACON President of the Common Council of the City of San Diego, California. I HEREBY CERTIFY that the foregoing ordinance was by a two-thirds wote of all the members of the said Common Council, present, put on its final passage at its first reading, this 23d day of August 1926. ALLEN H. WRIGHT City Clerk of the City of San Diego, California, and Ex-Officio Clerk of the Common Council of the said City of San Diego By FRED W. SICK, Deputy. (SEAL) I HEREBY APPROVE the foregoing ordinance this 20th day of August 1926. (SEAL) Attest: CLLENCHerwRJCHThe City of San Diego, California. Mayor of the City of San Diego, California JOHN L. BACON By FRED W. SICK, Deputy. ORDINANCE NO. 10679 AN ORDINANCE PROVIDING FOR THE LEASING BY PUBLIC AUC-TION OF LAND BELONGING TO THE CITY OF SAN DIEGO NOT DEDICATED OR RESERVED TO PUBLIC USE WHEREAS, the Common Council is of the opinion that certain lands hereinafter described, and which are not dedicated or reserved to the public use, and which are owned by The City of San Diego, should be leased in order to provide income and revenue for said municipality, NOW, THEREFORE, BE IT ORDAINED By the Common Council of The City of San Diego, as follows: Section 1. That the Superintendent of the Purchasing Department of The City of San Diego be, and he is hereby authorized and directed to sell at public auction a lease of the following described property belonging to The City of San Diego, and which is not dedicated or reserved to the public use by said City: All that real property situated in the County of San Diego, State of California, particularly described as follows: Beginning at the intersection of the southeasterly line of that road known as Relocation Route No. 3, Division 1, with the north boundary line of the Sikes Tract; thence southwesterly along the southeasterly line of said Relocation Route No. 3, Division 1, 800 feet, more or less, to an intersection with the 330 foot U.S.G.S. contour of the Hodges Reservoir for the true point of beginning; thence southerly, westerly and northerly along the said 330 foot U.S.G.S. contour of Hodges Reservoir to an intersection with the south line of said Relocation Route No. 3, Division 1; thence northeasterly along the south line of said Relocation Route No. 3, Division 1, to the point of beginning. Also, beginning at the intersection of the southeasterly line of that certain road known as Relocation Route No. 5, Division 1, with the north boundary of the Sikes Tract; thence southwesterly along the southeasterly line of Relocation Route No. 3, Division 1, 3,200 feet, more or less, to the true point of beginning; thence southeasterly 350 feet, more or less, to an intersection with the 315 foot U.S.G.S. contour line of Hodges Reservoin; thence southerly along the 315 foot U.S.C.S. contour of Hodges Reservoir 2,800 feet, more or less, to an intersection with the southeasterly line of Relocation Route No. 5, Division 1; thence northeasterly and northwesterly along the southeasterly line of Relocation Route No. 3, Division 1, to the point of beginning.

12

Also, beginning at the intersection of the northerly line of said "M. Barnett" Tract with the center line of the County Road known as County High Mission Road No. 1-A, a map of which road is on file in the office of the County Surveyor of San Diego County, Calif ornia, and running thence with the center line of Mission Road No. 1-A, South 6° 42' east 808.73 feet; thence leaving the center line of Mission Road No. 1-A, and running south 84° 05' east 473,85 feet; thence north 05° 55' east 425.2 feet; thence north 84° 05' west 80.0 feet; thence northe5° 55' east 364.0 feet to a point on the north line of said "M. Barnett" Tract; thence north 84° 05' west along the north line of said "M. Barnett" Tract 571.6 feet to the point of beginning; subject to all recorded easements and rights of way for road purposes. Also, all that portion of that certain tract of land designated as "M. Barnett" Tract of the Rancho San Bernardo in the County of San Diego, State of California, according to the map thereof in Block 2, page 462 of Patents, filed in the office of the County Record er of San Diego County, lying above an elevation of 330 feet above sea level, according to the United States Geological Survey datum, contiguous to Lake Hodges Reservoir site and with in the following described boundaries: Beginning at the intersection of the northerly line of the said "M. Barnett" Tract with the center line of the County Road known as County Highway Mission Road No. 1-A, a map of which road is on file in the office of the County Surveyor of San Diego County, California, and running thence with the said center line of Mission Road No. 1-A in a southerly direction to its intersection with the center line of County Road known as County Highway Relocation, Route No. 3, Division No. 1, a map of which road is on file in the office of the County Surveyor of San Diego County, California; running thence with the said center line of Relocation Route No. 3, Division No. 1, to a point, said point being Station 213 plus 12.4 of said Relocation Route No. 3, Division No. 1; thence ledving the said center line of said road and running south 76° 03' west to a point of intersection with the 395 foot contour, according to United States Geological Survey datum; thence following said 395 foot contour in a northwesterly direction to a point of intersection with the said north line of "M. Barnett" Tract; thence following said north line of the "M. Barnett" Tract to the point of beginning.

EXCEPTING therefrom all public roads; also excepting the eucalyptus grove in the northwest corner of the above-described premises.

Said sale of said lease shall be made at public auction after publication of notice thereof for at least three (3) weeks. Said lease shall be for a term of years beginning on the 1st day of December, 1926, and ending on the 30th day of November, 1929, and shall be made to the highest, responsible bidder. The rental for said lease shall be payable quarterly, in advance, in cash.

Said lease shall contain a clause reserving to the Common Council of said City the right to terminate said lease at any time before the expiration of the term provided in said lease upon payment to the lessee of any damages sustained by the lessee by reason of the termination of said lease.

Said lease before being executed on behalf of said City shall be approved by the Common Council, and the execution thereof shall be first authorized by a resolution adopted by said Common Council.

Section 2. This ordinance shall take effect and be in force on the thirty-first day from and after its passage and approval.

AUDITOR'S CERTIFICATE. I HEREBY CERTIFY that the appropriation made, or indebtedness incurred, by reason of the provisions of the annexed ordinance, can be made or incurred without the violation of any of the provisions of the Charter of the City of San Diego, California.

Dated August 23 1926.

H. L. MOODY

by C. K. STOUT, Chief Deputy

auditor of the City of San Diego, California. Passed and adopted by the Common Council of the City of San Diego, California, this 23d day of August 1926, by the following vote, to-wit: AYES---Councilmen Held, Maire and Stewart

NOES---None

ABSENT-Councilman Bruschi and Heilbron

and signed in open session thereof by the President of said Common Council, this 23d day of August 1926.

JOHN L. BACON

President of the Common Council of the City of San Diego, California.

I HEREBY CERTIFY that the foregoing ordinance was by a two-thirds vote of all the members of the said Common Council, present, put on its final passage at its first reading, this 23d day of August 1926.

ALLEN H. WRIGHT

City Clerk of the City of San Diego, California, and Ex-Officio Clerk of the Common Council of the said City of San Diego By FRED W. SICK, Deputy.

(SEAL)

I HEREBY APPROVE the foregoing ordinance this 26th day of August 1926. (SEAL) Attest: JOHN L. BACON ALLEN H. WRIGHT Mayor of the City of San Diego, California. City Clerk of the City of San Diego, California. By FRED W. SICK, Deputy.

I HEREBY CERTIFY that the above and foregoing is a full, true and correct copy of Ordinances Nos. 10677, 10678 and 10679 of the Ordinances of the City of San Diego, California, as adopted by the Common Council of said City on the 23rd day of August 1926 and approved by the Mayor of said City on the 26th day of August 1926.

> ALLEN H. WRIGHT City Clerk of the City of San Diego, California.

Deputy.

O R D I N A N C E N O. 1 O 6 8 O AN ORDINANCE REGULATING TRAVEL AND TRAFFIC UPON THE PUB-LIC STREETS OF THE CITY OF SAN DIEGO, AND REPEALING ORD-INANCE NO. 10173 OF THE ORDINANCES OF SAID CITY, APPROVED OCTOBER 7, 1925, AND ALL OTHER ORDINANCES IN CONFLICT HEREWITH.

BE IT ORDAINED By the Common Council of The City of San Diego, as follows: ARTICLE I: DEFINITIONS.

Section 1. Whenever in this ordinance the following terms are used, they shall be deemed and construed to have the meaning ascribed to them in this section:

STREET. Every avenue, boulevard, highway, roadway, lane, alley, strip, path, square or place used by and laid out for the use of the public.

ROADWAY. That portion of a street between the regularly established curb lines. PRIVATE DRIVEWAYS. That portion of the street between the property line and the curb line, set aside with the approval of the Manager of Operation of The City of San Diego as a means of ingress and egress to private property. INTERSECTIONS. The area embraced within the prolongation of the property lines of two or more streets which join at an angle, whether or not one such street crosses another.

CROSSWALK. That portion of the roadway included within the prolongation of curb and property lines at street intersections and such other places authorized herein and designated by boundary lines upon the surface of the roadway.

SAFETY ZONE. That portion of a roadway reserved exclusively for the use of pedestrians.

LOADING ZONE. That space adjacent to a curb, reserved for the use of vehicles in the loading or unloading of passengers or materials and designated and marked as herein authorized.

VEHICLES. Every device in, upon, or by which any person or property is, or may be transported or drawn upon a public highway, excepting devices moved by human power, or used exclusively upon stationary rails or tracks; provided, that for the purpose of this act a bicycle shall be deemed a vehicle.

STREET CAR. Any device traveling exclusively upon rails.

PEDESTRIAN. Any person afoot.

OPERATOR. Any person who is in actual physical control of a vehicle or street

car.

CONGESTED DISTRICT. All streets included in that portion of The City of San Diego bounded and described as follows: Beginning at the intersection of the west line of Fourth Street with the north line of A Street; thence east to the east line of Eight Street; thence south to the north line of B Street; thence east to the east line of Eight Street; thence south to the north line of Broadway; thence east to the east line of Eighth Street; thence south to the south line of Broadway; thence west to the east line of Eighth Street; thence south to the south line of FOStreet; thence west to the east line of Sixth Street; thence south to the south line of Market Street; thence west to the west line of Fourth Street; thence north to the south line of F Street; thence west to the west line of Fourth Street; thence north to the north line of B Street; thence west to the west line of Fourth Street; thence north to the north line of B Street; thence east to the west line of Fourth Street; thence north to the north line of A Street, to the point or place of beginning. TWO HOUR PARKING ZONE. All streets included in those portions of The City of San

Diego bounded and described as follows:

(1) Beginning at the intersection of the west line of Fourth Street with the north line of A Street; thence north to the north line of Beech Street; thence east to the east line of Seventh Street; thence south to the north line of A Street; thence east to the west line of Ninth Street; thence south to the north line of B Street; thence east to the east line of Tenth Street; thence south to the north line of Broadway; thence west to the east line of Eighth Street; thence north to the north line of B Street; thence west to the east line of Sixth Street; thence north to the north line of A Street; thence west to the west line of Fourth Street, to the point or place of beginning.

(2) Beginning at the intersection of the east line of Sixth Street with the south line of Market Street; thence north to the south line of F Street; thence east to the east line of Eighth Street; thence north to the south line of Broadway; thence east to the east line of Tenth Street; thence south to the south line of F Street; thence west to the east line of Seventh Street; thence south to the south line of Market Street; thence west to the east line of Sixth Street, to the point or place of beginning.

(3) Beginning at the intersection of the north line of B Streetwwith the west line of First Street; thence south to the south line of F Street; thence west to the west line of Union Street; thence north to the north line of B Street; thence east to the west line of First Street, to the point or place of beginning. (4) Both sides of University Avenue, between the east line of Twenty-eighth Street

and the west line of Grim Avenue.

(5) Both sides of Thirtieth Street, between the north line of Wightman Street and the south line of Lincoln Avenue.

THIRTY MINUTE PARKING ZONE. On Mission Boulevard, between Toulon Court and Santa Clara Place.

RIGHT OF WAY. The privilege of the immediate use of the street.

PARK. To stand a vehicle for a period of time greater than is reasonably necessary for the actual loading or unloading of persons or materials.

TRAFFIC. The use of the streets for purposes of travel by pedestrians, vehicles and street cars, both singly and together.

BUSINESS DISTRICT. Any block in which fifty per cent. (50%) or more of the frontage is used for retail or wholesale business purposes; and when so established by the Common Council of The City of San Diego by resolution any block immediately adjacent to any such block.

ARTICLE II.

AUTHORITY OF POLICE.

Section 2. OBEDIENCE TO POLICE. Officers of the Police Department shall by voice hand, or other signals, do all traffic directing, and it shall be unlawful for any person to refuse or fail to comply with any lawful order, signal or direction of a Police Officer; and provided, further, that it shall be unlawful for any person, other than a police officer or a person deputized by the Chief of Police, or other person authorized by law, to direct traffic in any manner.

Section 3. SIGNS. It shall be the duty of the Manager of Operation of The City of San Diego to place and maintain, or cause to be placed and maintained signs for the designation of the provisions of this ordinance, and no provision of this ordinance for which signs are authorized and required shall be enforceable against an elleged violator, if, at the time of the alleged violation, the signs are missing, displaced, mutilated or effaced so that an ordinarily observant person would not be apprized of, or aware of the existence of such provisions.

Section 4. OBEDIENCE TO TRAFFIC SIGNS. It shall be unlawfor for any operator or pedestrian to disobey the instructions of any mechanical traffic signal, traffic sign, or marks upon the surface of the roadway operated or placed in accordance with the provisions of this ordinance, or any barrier or sign erected by any of the public departments of The City of San Diego, or by their authority, or any sign, signal or direction authorized by the Motor Vehicle Act of the State of California; provided the form of such signal, sign or barrier has been approved by the Manager of Operation of The City of San Diego or the Motor Vehicle Department of the State of California.

Section 5. TRAFFIC SIGNAL LEGEND. The following signals for the direction of traffic are hereby authorized:

RED. When shown in any mechanical traffic signal, except in flashing signals, requires that traffic shall stop and remain standing.

GREEN. When shown in any mechanical traffic signal, requires that traffic shall move and continue in motion, except when stopped in emergency, or to avoid accident, or by

AMBER. When shown in connection with any mechanical traffic signal shall indicate preparation for a change in the direction of traffic movement. When amber is shown, no traffic shall enter an intersection until a Green or "GO" signal is shown.

Section 6. It shall be unlawful for any person to erect or display upon or in view from any street, any device in imitation of an official traffic sign, or which directs or purports to direct the actions of operators of vehicles, or the movement of traffic, or to deface, injure, move or interfere with any sign placed in compliance with or furtherance of this ordinance, or the Motor Vehicle Act of the State of California.

ARTICLE III. PEDESTRIANS.

Section 7. DRIVING ON SIDEWALKS PROHIBITED. It shall be unlawful for the operator of any mehicle to drive such vehicle upon or into any sidewalk at a regularly established driveway or roadway.

Section 8. MANAGER OF OPERATION REQUIRED TO ESTABLISH CROSS-WALKS. At all street intersections where the traffic is such as to endanger the safety of pedestrians, the Manager of Operation is hereby authorized and directed to establish and maintain, by white marks or lines or markers upon the surface of the roadway, crosswalks approximately equal in width to the adjacent sidewalk. Where such crosswalks are established and maintained out side the congested district or any business district of the City, the Manager of Operation is hereby directed to mark in white, and maintain along the surface of the roadway on either side of said crosswalk, an arrow, not less than eight (8) inches wide in the shaft and not less than thirty (30) feet long, pointing in the direction of such crosswalk, together with the words "SLOW, CROSSWALK," in which block letters not less than twenty-four (24) inches, lineal measurement, one hundred (100) feet distant from each crosswalk so established.

Section 9. PEDESTRIANS RIGHT OF WAY IN CROSSWALKS. It shall be unlawful for the operator of any vehicle to drive into any crosswalk while there is in such crosswalk upon the half of the roadway upon which such vehicle is traveling any pedestrian engaged in crossing the roadway, until such pedestrian shall have passed beyond the path of said ve-hicle; provided, that when such pedestrian, in any crosswalk outside of the Congested District, is a child apparently of elementary school age or under, it shall be unlawful for any vehicle or street car to enter such crosswalk while any such child is upon that half of the roadway upon which said vehicle or street car is traveling.

Section 10. USE OF ROADWAYS. It shall be unlawful for any person to stand or walk in the roadway other than in a safety zone or in a crosswalk, when such action might interfere with the lawful movement of traffic; provided, that no pedestrian shall cross a roadway other than by a route at right angles to the curb, or by the shortest route to the the opposite curb, and provided, further, than in the Congested District no pedestrian shall by cross a roadway other than in a crosswalk.

Section 11. PEDESTRIANS TO OBEY SIGNALS. At intersections where traffic is directed by a police officer or by a traffic signal, it shall be unlawful for any pedestrian to disobey such direction or signal.

Section 12. PEDESTRIANS STANDING ON SIDEWALKS. In the Congested District, or any business district, it shall be unlawful for any person to stop, stand or loiter on the sidewalk so as to impede pedestrian traffic, or to do or perform any act, the result of which shall create a congestion of pedestrian traffic on the sidewalk.

ARTICLE IV.

RULES FOR DRIVING.

Section 13. TURNING. It shall be unlawful for the driver of any vehicle to disobey the following provisions of this section:

(1) In turning to the left, vehicles shall keep to the right of intersection markers in the center of the intersection or of markers placed upon intersection boundary lines to be crossed by said vehicle in turning to the left; provided, however, that in the absence of any such intersection or boundary line marker the operator of any vehicle shall pass beyond the right of the center of the intersection before turning.

(2) No vehicle shall be turned to the left at any street intersection, or to the left into any alley or driveway, unless said vehicle is at the time in the line of vehicles nearest the center of the roadway.

(3) Between the hours of 7:00 o'clock A.M. and 6:00 o'clock P.M., no vehicle shall be turned to the left at the intersection of Fifth and Broadway.

(4) No vehicle shall be turned to the right at any street intersection or to the right into any alley or driveway unless said vehicle is at the time in the line of vehicles nearest the right hand curb.

(5) Where turning markers are placed, the Manager of Operation is authorized and required to place them in the following manner:

A single marker shall be placed at the intersection of medial lines of intersecting streets when said streets intersecting at right angles have an average width of roadway of more than fifty (50) feet and when one of the intersecting roadways crosses the other. All other intersections shall be marked by placing a marker in each of the intersecting streets as near as is possible at the intersection of a medial line of the roadway and a prolongation of the property line of the intersecting street.

Section 14. DRIVING FROM ALLEYS. It shall be unlawful for the operator of a vehicle to drive said vehicle out of an alley or driveway or garage unless such vehicle has been brought to a complete stop immediately prior to crossing the sidewalk.

Section 15. CERTAIN VEHICLES PROHIBITED IN CONGESTED DISTRICT. Between the hours of 8:00 o'clock A.M. and 6:00 o'clock P.M. of any day it shall be unlawful for the operator of any of the following vehicles to drive any such vehicle in the Congested District:

(1) Any freight vehicle more than eight and one-half (8-1/2) feet in width, with load, or any freight vehicle so loaded that any part of its load extends more than ten (10) feet in the front or rear of said vehicle.

(2) Any vehicle carrying building or paving material that has not been loaded, or is not to be unloaded, at some point within the Congested District.

(3) Any freight vehicle with a trailer.

(4) Any vehicle carrying crude oil.

Section 16. BOULEVARD STOPS! Upon approaching any of the streets or parts of streets named below, which are hereby designated as Boulevards, it shall be unlawful for the operator of any vehicle or street car upon a street intersecting any such Boulevard to fail to bring the said vehicle or street car to a complete stop at the property line of such Boulevards, except when otherwise directed by a traffic officer or mechanical traffic signal.

(1) UNIVERSITY AVENUE, from the east line of Park Boulevard to the east line of Euclid Avenue.

(2) C STREET, from the east line of Tenth Street to Eighteenth Street.

(3) EIGHTEENTH STREET, from the south line of C Street to the south line of Balboa Park.

(4) INDIA STREET, from the north line of Broadway to the northwesterly line of Andrews Street.

(5) ANDREWS STREET, from the northeasterly line of India Street to the southwesterly line of California Street.

(6) CALIFORNIA STREET, from the southeasterly line of Andrews Street to the southeasterly prolongation of the northeasterly line of La Jolla Avenue.

(7) LA JOLLA AVENUE, from California Street to San Diego Avenue.

(8) SAN DIEGO AVENUE from La Jolla Avenue to the northwesterly line of Taylor

Street.

(9) TAYLOR STREET from the southwesterly line of Sa

	(9) TAYLOR STREET from the southwesterly line of San Diego Avenue to Old Town		
	Bridge.		
	(10) MORENA BOULEVARD, from Old Town Bridge to Linda Avenue.		
	(11) LINDA AVENUE, from Morena Boulevard to the northwesterly line of Elinor		
	Street.		
	(12) MORENA BOULEVARD, from the southeasterly line of Elinor Street to the north-		
	westerly line of Balboa Avenue produced northeasterly.		
	(13) BALBOA AVENUE, for its entire length.		
	(14) GRAND AVENUE, from Balboa Avenue to Garnet Street.		
	(15) GARNET STREET, from Grand Avenue to the westerly line of Cass Street.		
	(16) CASS STREET, from the southerly line of Garnet Street to the northerly line		
	of Turquoise Street.		
	(17) TURQUOISE STREET, from the easterly line of Cass Street to La Jolla Boulevard.		
	(18) LA JOLLA BOULEVARD, from Turquoise Street to the northerly line of Pearl		
	Street.		
· .	(19) FOURTH STREET, from the northoline of A Street to the north line of Univer-		
	sity Avenue.		
	(20) SIXTEENTH STREET, from the north line of Broadway to the north line of Nation-		
	al Avenue.		
	(21) UPAS STREET, from the east line of Thirtieth Street to the west line of Bound-		
	ary Street.		
	(22) REDWOOD STREET, from the west line of Twenty-eighth Street to the west line		
	of Thirtieth Street.		
	(23) NATIONAL AVENUE, from Twelfth Street to the west line of Thirty-first Street.		
	(24) STATE STREET, from A Street to Kalmia Street.		
	(25) VOLTAIRE STREET, from the west line of Chatsworth Boulevard to the west line		
	of Abbott Street.		
	(26) KETTNER BOULEVARD, from the north line of A Street to the southeasterly line		
of Andrews Street.			
	(27) MISSION BOULEVARD, between the north line of Mission Bay Bridge and Pacific		
	Avenue.		

Street.

(28) EL CAJON AVENUE, from the east line of Park Boulevard to the east line of Euclid Avenue. (29)SILVERADO STREET at Prospect Street. (30)TWENTY-FIFTH STREET, at Imperial Avenue. (31)THIRTY-SECOND STREET, at Imperial Avenue. (32)THIRTIETH STREET, for its entire length, except between A Street and Juniper

> (33)FERN STREET, from A Street to Juniper Street.

(34) ADAMS AVENUE, from the east line of Park Boulevard to the easterly line of the City of San Diego.

It is further provided that the Common Council is hereby authorized and empowered by resolution to establish boulevard stops upon streets in addition to those named in this section whenever the safety and convenience of the public demand such boulevard stops. Upon presentation to the Common Council of a written recommendation of the Manager of Operation or the Chief of Police, or whenever a majority of the members of the Common Council are of the opinion that the public safety and convenience demand such additional boulevard stops, the Common Council may by resolution establish such additional boulevard stops. Upon the passing of such resolution herein authorized it shall be the duty of the Manager of Operation to erect and maintain signs at the places so outlined in said resolution and to post said boulevard stops as in this section provided.

The Manager of Operation is authorized and directed to post signs or mark lines at the intersections of all streets with such boulevards directing compliance with the provisions of this section.

Section 17. FOLLOWING FIRE APPARATUS PROHIBITED. It shall be unlawful for the operator of any vehicle to follow any fire apparatus closer than one block or to park any vehicle within the block where fire apparatus has stopped in ansawering a fire alarm.

Section 18. CROSSING FIRE HOSE. No street railway car or vehicle shall be driven over any unprotected hose of the Fire Department of The City of San Diego when laid down on any street or alley or private driveway, to be used at any fire or alarm of fire, without the consent of the Fire Marshal or the assistant in command.

Section 19. BICYCLE RIDING RESTRICTED. It shall be unlawful to ride a bicycle upon any portion of a public street other than upon that portion thereof within five feet of the right-hand curb, excepting when passing other vehicles, or making a left-hand turn at a street intersection.

Section 20. RIDING ON HANDLE BARS PROHIBITED. It shall be unlawful for the operator of any bicycle or motorcycle to carry any other person upon the bar, handle bar, or tank of any such vehicle, or upon any other part of such vehicle, except upon a seat designed for the carrying of such passenger.

Section 21. FUNERAL PROCESSION RIGHT OF WAY. Funeral processions shall have the right of way over all other traffic save and except fire apparatus answering alarms of fire, and police and health authorities enswering emergency calls.

ARTICLE V.

STOPPING, STANDING AND PARKING

Section 2. STANDING PROHIBITED IN SPECIFIED PLACES. Except to avoid conflict with other traffic, or in compliance with the direction of a police officer or a traffic signal, it shall be unlawful for the operator of a vehicle to stand said vehicle in the foll owing places:

> (1)In an intersection.

(2) In any crosswalk.

(3) At any place in the roadway where the two right wheels of the vehicle are more than one (10) foot distant from the regularly established curb line, except where diagonal parking is permitted.

(4) In any place where the standing of a vehicle will obstruct the use of any driveway.

(5) At any curb within fifteen (15) feet of a fire hydrant, unless attended by some licensed operator or chauffeur capable of operating the same.

(6) At any place between a safety zone and the nearest curb, or any place within twenty (20) feet of a point on the curb immediately opposite the mid-block end of any safety zone.

On Broadway, between Fourth and Fifth Streets.

(8) On the east side of Third Street, between Broadway and Plaza Street.

(9) On the west side of Fourth Street, between Broadway and Plaza Street.

(10) San Fernando Place, between Mission Boulevard and Strand Way.

Ventura Place between Mission Boulevard and Strand Way. (11)

(12) It shall be unlawful for the owner or person in control.of any vehicle to al low such vehicle to stand or to be left standing or parked at any point on the east side of Bay Side Lane in Mission Beach; and further it shall be unlawful for the owner or person in control of any vehicle to allow such vehicle to stand or to be left standing parked at any point on the west side of Strand Way in Mission Beach.

(13) It shall be unlawful for the owner or person in control of any vehicle to al low such vehicle to stand or to be left standing or parked at any point on the north side of any street, court or place within the area included in and bounded by Mission Boulevard on the west, Yarmouth Court on the north, the west shore line of Mission Bay on the east, and San Diego Place on the south of said area, in that certain subdivision in The City of San Diego known as Mission Beach Subdivision.

(14) It shall be unlawful for the owner or person in control of any vehicle to al low such wehicle to stand, or to be left standing or parked at any point on the south side of any street, court or place within the area included in and bounded by Mission Boulevard on the east, Zanzibar Court on the north, the ocean shore line on the west, and Anacapa Court on the south of said area, in that certain subdivision in The City of San Diego known as Mission Beach Subdivision.

(15) Mission Boulevard is hereby declared to be a one-way street, the east side of which shall be used for north bound traffic only, and the west side of said boulevard shall be used for south bound traffic only.

Section 23. STANDING FOR LOADING ONLY IN CERTAIN PLACES. It shall be unlawful for the operator of a vehicle to stop said vehicle for a period of time longer than is necessary for the loading or unloading of passengers or materials, provided that the loading or unload ing of passengers shall not consume more than three (3) minutes, and that the loading or unloding of materiala shall not consume more than twenty (20) minutes, in the following desighated places:

(1)At any curb where the grade of the street exceeds twelve per cent. (12%);

(2) In any loading zone;

(3) At any curb within twenty-five (25) feet of an entrance to any hospital.

Loading and unloading zones in front of hotels shall be operative twenty-four (24) hours a day, and the time for loading or unloading therein shall be limited to five (5) minutes.

Loading and unloading zones in front of theatres shall be operative from 11:00 o'clock A.M. to 11:00 o'clock P.M., and the time for loading or unloading therein shall be limited to three (3) minutes.

All other loading and unloading zones shall be operative between 6:00 o'clock A.M., and 6:00 o'clock P.M., excepting Sundays and holidays, and the time for loading and unloading passengers therein shall be limited to three (3) minutes, and the time for loading or unloading materials therein shall be limited to twenty (20) minutes.

The Manager of Operation is hereby authorized to determine the exact location of of loading zones, provided that not more than one-fourth of the total length of any curb between street intersections in any block in the Congested District, or in any business district shall be reserved for loading zones.

Loading and Unloading Zones shall be authorized by Resolution of the Common Council, and the Manager of Operation shall erect standards designating the limits of the zone and the time during which it is operative. In addition to such standards said Manager of Operation is hereby further authorized to, and may at his discretion, place and maintain a yellow line upon the curbs and places specified in this section.

Section 24. PARKING TIME LIMITS. Subject to the provisions of Sections 24 and 25 of this ordinance, between the hours of 8:00 o'clock A.M., and 6:00 o'clock P.M. of any day, except Sundays and holidays, it shall be unlawful for the operator of any vehicle to patk said vehicle in any part of the Congested District, or any business district, for a period of time longer than sixty (60) minutes, and further provided that no vehicle shall remain standing within the Congested District between the hours of 1:00 o'clock A.M. and 5:00 o'clock A.M. of any day.

Subject to the provisions of Sections 24 and 25 of this ordinance, between the hours of 8:00 o'clock A.M. and 6:00 o'clock P.M. of any day, except Sundays and holidays, it shall be unlawful for the operator of any vehicle to park said vehicle in any part of the two-hour parking district for a period of time longer than two (2) hours, and provided further that no vehicle shall remain standing within said two-hour parking district between the hours of 1:00 o'clock A.M. and 5:00 o'clock A.M. of any day.

Subject to the provisions of Sections 24 and 25 of this ordinance, it shall be unlawful for the operator of any vehicle to park said vehicle in any part of the thirty-minute parking district for a period of time longer than thirty (30) minutes, and provided further, that no vehicle shall remain standing within said thirty (30), minute parking district between the hours of 1:00 o'clock A.M. and 5:00 o'clock A.M. of any day.

It is further provided that the Common Council is hereby empowered and authorized by resolution to establish parking restrictions conforming with those in the Congested District, and to restrict and prohibit trucking any street in The City of San Diego whenever said Common Council deems it necessary for the safety and convenience of the public, and this ordinance shall be applicable in such zones and restricted areas when such resolution or resolutions are passed; and when such restricted areas are posted by the Manager of Operation, it is hereby expressly declared to be unlawful for any person to park vehicles or to use the streets for trucking purposes in any area prohibited by resolution of the Common Council, passed in accordance with the provisions of this section of this ordinance. Upon the passing of such resolution herein authorized, it shall be the duty of the Manager of Operation to erect and maintain signs along the streets indicating the areas so restricted as to parking and so limited as to trucking.

Section 25. MANNER OF PARKING. It shall be unlawful for the operator of any vehicle to park such vehicle otherwise than parallel to and adjacent to the right hand curb and with the front and rear right wheels not more than one (1) feet from the curb within the Congested District, excepting upon the north side of Broadway, between First Street and Third Street, and on the south side of Broadway, between First Street.

Said parallel parking shall also be required upon the following streets:

(1) SIXTH STREET, from A Street to University Avenue;

(2) C STREET, from the east line of Eighth Street to the west line of Tenth

Street;

(3) STATE STREET, from Broadway to A Street;

(4) The South side of BROADWAY, between Second Street and Third Street;

(5) On any street upon which street cars are operated, excepting the north side of Broadway west of Third Street, or upon any street designated as a Boulevard where the distance between curbs is less than fifty-five (55) feet.

Section 26. OBSTRUCTING STREETS ILLEGAL. It shall be unlawful for any person to operate, or to stand any vehicle on any street in such manner as to obstruct the free use of such street.

Section 27. TAXICABS RESTRICTED. It shall be unlawful for the owner or person in charge of any hack, coach, carriage, omnibus, automobile, cab, or other vehicle used in carrying passengers for hire, to allow any such vehicle, while awaiting employment, to stand upon any street in the Congested District within twenty (20) feet of any other vehicle used in carrying passengers for hire, nor shall more than one vehicle belonging to any one company be permitted to stand while awaiting employment in any one block.

ARTICLE VI.

STREET CARS.

Section 28. RIGHT TO DRIVE ON STREET CAR TRACKS RESTRICTED. It shall be unlawful for the operator of any vehicle proceeding upon any street car tracks in front of a street car to fail to remove such vehicle from said tracks as shon as practicable after signal from the operator of said street car.

Section 29. TRAINS NOT TO BLOCK STREETS. It shall be unlawful for any corporation or person to operate or cause to be operated any railroad train, interurban electric train, or any vehicle designed for the purpose of carrying passengers or freight on the streets of The City of San Diego, in such manner as to prevent the use of such streets for the purpose of travel for a period of time longer than five (5) minutes. It shall be unlawful for any person or corporation to leave standing, or to cause to be left standing any train, cars or vehicle which will prevent the use of any street for the purpose of travel for a period of longer than five (5) minutes.

Section 30. PASSING STREET CARS. It shall be unkwful for the operator of any vehicle to pass beyond the rear of any entrance or exit of a standing street car while persons are boarding or alighting from it. The provisions shall not apply at street car stops where safety zones are established, or at street intersections which are under the control of Police Officers or traffic signals. The Manager of Operation is hereby authorized to place and maintain by the use of traffic buttons and paint lines, or other effective means, safety zones at all regular street car stops.

Section 31. BOARDING STREET CARS. It shall be unlawful for any person to board or alight from a street car or vehicle while said street car or vehicle is in motion.

Section 32. RIDING ON CAR STEPS. It shall be unlawful for any person to ride upon the fender or running board of any street car or vehicle except in making repairs.

ARTICLE VII.

30TH STREET BRIDGE SPECIAL RESTRICTIONS.

Section 33. STREET CARS. It shall be unlawful to operate upon the 30th Street Bridge over Switzer Canyon more than one interurban or street car at any time, whether in the same or opposite directions.

Section 34. VEHICLES OVER 3 TONS. It shall be unlawful to operate upon the 30th Street Bridge over Switzer Canyon any vehicle which, with its load, exceeds in weight three (3) tons, within fifty (50) feet of any vehicle or street car proceeding in the same direction. Section 35. VEHICLES OVER 11 TONS PROHIBITED. It shall be unkawful to operate on the 30th Street Bridge over Switzer Canyon any vehicle, traction engine, tractor or road roller, the gross weight of which exceeds eleven (11) tons.

ARTICLE VIII. MISCELLANEOUS PROVISIONS.

Section 36. CLINGING TO MOVING VEHICLES. It shall be unlawful for any person traveling upon any bicycle or motorcycle to cling or attach himself or his vehicle to any other moving vehicle or street car upon any roadway of The City of San Diego. Nothing in this section contained shall be construedeso as to prohibit the necessary towing of disabled vehicles or the removing of vehicles which have been disabled or are out of order, from the streets of said City.

Section 37. COASTERS, ROLLER SKATES, ETC. It shall be unlawful for any person traveling or riding in or upon or by means of any roller skates, toy vehicles, coasters, or other wheeled or rolling device of similar nature, to go upon any public street in a manner to interfere with the lawful movement of traffic.

Section 38. ADVERTISING VEHICLES RESTRICTED. It shall be unlawful for any person to drive or propel or cause or permit to be driven or propelled in, upon or along any public street, any vehicle used primarily for advertising purposes, unless the owner or driver of such vehicle shall have first obtained a permit from the Common Council, and then only along such route as shall have been designated in said permit.

Section 39. CARRYING BANNERS. It shall be unlawful for any person on foot or in carriages, wagons, automobiles, or on any other vehicle, or on horseback, to carry in, along or upon any public street or sidewalk, in The City of San Diego, in or with any parade or procession, or otherwise, any banner, sign, transparency, or device for the purpose of display, unless the sign, transparency, or device shall have been first approved by the Common Council.

Section 40. HAULING MATERIAL OVER STREETS. It shall be unlawful for any person, firm or corporation to haul or cause or permit to be hauled upon or along or through any street within The City of San Diego, any material which falls from or is scattered from the vehicle upon which the same is being hauled.

Section 41. OIL ON PAVEMENTS. It shall be unlawful for any person having the care, custody or control of any vehicle, conveyance or receptacle, to allow any oil or grease, or oily or greasy substance to escape or fall therefrom on to any paved public street or place within The City of San Diego, or to place or cause to be placed, regardless of the means of such placing, any oil,or grease, or any oily or greasy substance upon any paved street or place in said City; provided, that this section shall not prohibit the oiling or greasing of rails of any railway by persons in charge thereof. It shall also be unlawful to repair any vehicle upon a public street or place unless such vehicle is in motion, except in cases of emergency.

Section 42. POLICE VEHICLES EXCEPTED. Notwithstanding any other section of this ordinance, the provisions of this ordinance shall not apply to emergency vehicles of the Police or Sheriff's Department, or of the Fire Department of The City of San Diego, or the Public Health Department of the City or State, while any of such vehicles are actually engaged in the performance of public emergency duties necessary to be performed by said departments.

Section 43. SPEED OF STREET OR INTERURBAN CARS. It shall be unlawful to operate or drive an electric street or interurban car at a rate of speed in excess of thirty (30) miles an hour, except where such an electric street or interurban car is operated or driven on a private right-of-way, or in territory of said City which is not closely built up; provided, that no person shall operate or drive an electric street or interurban car on any public highway, park or public property within the inner zone of the street railway system as established, bounded and defined by the Railroad Commission of the State of California, at atgreater rate of speed than thirty (30) miles an hour, or in the business district at a greater rate of speed than twenty (20) miles an hour; provided, further, than no person shall operate or drive an electric street or interurban car over street crossings in the Congested District at a rate of speed greater than twenty (20) miles an hour; and provided, further, that no person shall operate or drive an electric street or interurban car over any bridge at a greater rate of speed than fifteen (15) miles an hour.

ARTICLE IX.

PENALTIES

Section 44. PENALTY. Any person violating any of the provisions of this ordinance or any rule or regulation made by the Manager of Operation pursuant thereto, shall be guilty of a misdemeanor, and upon conviction thereof shall be punished for the first offense by a fine not to exceed fifty dollars (350.00), or by imprisonment in the City Jail not more than five (5) days; for a violation within a period of one (1) year, by a fine not to exceed one hundred dollars (\$10000), or by imprisonment in the City Jail not more than ten (10) days, or by both such fine and imprisonment; for a third, and each additional offense commit ted within one (1) year, by a fine not exceeding five hundred dollars (3500.00), or by imprisonment in the City Jail for a period not to exceed six (6) months, or by both such fine and imprisonment. Section 45. REPEAL OF CONFLICTING ORDINANCES. That Ordinance No. 10173 of the ordinances of The City of San Diego, entitled, "An Ordinance regulating travel and traffic upon the public streets of The City of San Diego, and repealing Ordinance No. 9293 AND ALL OTHER ordinances in conflict herewith," approved on the 7th day of October, 1925, and amendments thereto, and all other ordinances and parts of ordinances in conflict with the provisions of this ordinance, be, and the same are hereby repealed; provided, however, that any such repeal shall not affect or prevent the prosecution and punishment of any person, firm or corporation for any act done or committed in violation of any ordinance repealed hereby prior to the taking effect of this ordinance. Section 46. EFFECT OF THE ORDINANCE. If any provision of this ordinance is declared by any court of competent jurisdiction to be unconstitutional or otherwise invalid, the remaining provisions of this ordinance shall, nevertheless, remain in full force and effect.

18

Section 47. PUBLICATION. The City Clerk shall certify to the passage of this ordinance, and cause the same to be published in The Evening Tribune.

Section 48. This is an ordinance for the immediate preservation of the public peace, health and safety, and one of urgency, and shall take effect and be in force from and after its passage and approval.

The facts constituting the urgency in this case are these, that the increase of traffic problems are such as to warrant immediate action on the part of the Common Council, in order to immediately safeguard the public peace, health and safety.

Passed and adopted by the Common Council of the City of San Diego, California, this 23d day of August 1926, by the following vote, to-wit: <u>AYES---Councilmen Bruschi, Held, Maire and Stewart</u> NOES---None ABSENT-Councilman Heilbron and signed in open session thereof by the President of said Common Council, this 23d day of August 1926.

JOHN L. BACON

President of the Common Council of the City of San Diego, California.

I HEREBY CERTIFY that the foregoing ordinance was by a two-thirds vote of all the members of the said Common Council, present, put on its final passage at its first reading, this 23d day of August 1926.

ALLEN H. WRIGHT

City Clerk of the City of San Diego, California, and Ex-Officio Clerk of the Common Council of the said City of San Diego. By FRED W. SICK, Deputy. I HEREBY APPROVE the foregoing ordinance this 3rd day of September. JOHN L. BACON

(SEAL)

I HEREBY APPROVE the foregoing ordinance this 3rd day of September. (SEAL) Attest: JOHN L. BACON ALLEN H. WRIGHT Mayor of the City of San Diego, California. City Clerk of the City of San Diego, California. By FRED W. SICK, Deputy.

I HEREBY CERTIFY that the above and foregoing is a full, true and correct copy of Ordinance No. 10680 of the 99 rdinances of the City of San Diego, California, as adopted by Common Council of Said City and approved by the Mayor of said City on the 3rd day of September 1926.

> ALLEN H. WRIGHT City Clerk of the City of San Diego, California. By <u>Urgust M. Wadstrom</u> Deputy.

O R D I N A N C E N O. 1 O 6 8 1 AN ORDINANCE CALLING A SPECIAL ELECTION IN THE CITY OF SAN DIEGO, CALIFORNIA, AND SUBMITTING TO THE VOTERS THEREOF A PROPOSITION FOR THE INCURRING OF A BONDED IN-DEBTEDNESS, AND REPEALING ORDINANCE NO. 10661, ADOPT-ED AUGUST 23, 1926.

WHEREAS, on the 21st day of June, A.D. 1926, this Common Council did adopt and pass by a two-thirds vote of all its members, a resolution, entitled, "Resolution No. 38204. A Resolution declaring and determining that the public interest and necessity of The City of San Diego demand the acquisition, construction and completion of certain municipal improvements necessary and convenient to carry out the objects, purposessand powers of the municipality, the cost of which will be too great to be paid out of the ordinary annual income and revenue of the municipality, and reciting the estimated cost of the proposed public improvements;" and

WHEREAS, it was by said resolution resolved, declared and determined that the public interest and necessity of said The City of San Diego, and of the inhabitants thereof, chemand the acquisition, construction and completion by said City of certain municipal improvements described in said resolution, and hereinafter in the body of this ordinance set out, and that said municipal improvements are, and each of them is, necessary and convenient to carry out the objects, purposes and powers of the municipality; and

WHEREAS, it was by said resolution, resolved, declared and determined that the estimated cost of all of said municipal improvements is two million dollars (\$2,000,000.00), and that said sum will be too great to be paid out of the ordinary annual income and revenue of the municipality, NOW, THEREFORE,

BE IT ORDAINED By the Common Council of The City of San Diego, as follows: Section 1. There is hereby ordered, called and proclaimed a Special Election of the qualified voters of said The City of San Diego, at which election there shall be and is hereby submitted to said voters the following proposition, namely:

PROPOSITION ONE.

Shall The City of San Diego incur a bonded indebtedness of two million dollars (\$2,000,000.00) for the acquisition, construction and completion of two masonry dams, one to be located at a point known as Sutherland Damsite, on the Santa Ysabel Creek, in the County of San Diego, State of California, and the other at a point known as San Vicente Damsite, on the San Vicente Creek, a tributary of the San Diego River, in said County; and State, together with the acquisition of lands, reservoirs, reservoir sites, water rights, water-bear-Fing lands, rights of way, and water pumping plants for dams and reservoirs, and the acquisi-Mion, construction and completion of pipe lines and conduits connecting said Sutherland Dam and Reservoir with the San Vicente Dam and Reservoir, and a pipe line and conduit from said San Vicente Reservoir to a connection with the City's distributing water mains to be located at Lakeside, in the County of San Diego, State of California, for the purpose of developing, impounding, conserving, storing and distributing the waters of the Santa Ysabel Creek and its tributaries and the waters of the San Vicente Creek and its tributaries for the use of the inhabitants of The City of San Diego; all as more particularly set forth in that certain report and recommendation of F. A. Rhodes, Manager of Operation, on file in the office of City Clerk of said City, marked Document No. 190646, and endorsed: "Communication from Manager re additional water supply - Sutherland & San Vicente."

This proposition shall be presented and printed upon the ballot hereinafter in this ordinance provided for as follows:

"Proposition I. Shall The City of San Diego incur a bonded indebtedness of \$2,000,000.00 for the acquisition, construction and completion of two masonry dams, one at the Sutherland Damsite on the Santa Ysabel Creek, and one at the San Vicente Damsite on the San Vicente Creek, in 🕐 the County of San Diego, State of California, and for the acquisition of lands, reservoirs, reservoir sites, water rights, water-bearing lands, rights of way and water pumping plants, and the acquisition, construction and completion of pipe lines and conduits connecting said Sutherland Dam and Reservoir with the San Vicente Dam and Reservoir, and a pipe line and conduit from said San Vicente Reservoir to a connection with the City's distributing water mains to be located at Lakeside, in said County and State?" Section 2. The objects and purposes for which said indebtedness of two million dollars (\$2,000.000.00) is proposed to be incurred are for the acquisition, construction and completion of two masonry dams, one to be located at a point known as Sutherland Damsite, on the Santa Ysabel Creek, in the County of San Diego, State of California, and the other at a point known as San Vicente Damsite, on the San Vicente Creek, a tributary of the San Diego River, in said County and State, together with the acquisition of lands, reservoirs, reservoir sites, water rights, water-bearing lands, rights of way, and water pumping plants for dams and reservoirs, and the acquisition, construction and completion of pipe lines and conduits connecting said Sutherland Dam and Reservoir with the San Vicente Dam and Reservoir, and a pipe line and conduit from said San Vicente Reservoir to a connection with the City's distributing water mains to be located at Lakeside, in the County of San Diego, State of Cal ifornia, for the purpose of developing, impounding, conserving, storing and distributing the waters of the Santa Ysabel Creek and its tributaries and the waters of the San Vicente Creek and its tributaries for the use of the inhabitants of The City of San Diego.

Section 3. The cost fof said proposed public improvements, being the acquisition, construction and completion of a masonry dam at the Sutherland Damsite and a masonry dam at the San Vicente Damsite, and the acquisition of lands, reservoirs, reservoir sites, water rights, water-bearing lands, rights of way, and water pumping plants, and the acquisition, construction and completion of pipe lines and conduits connecting said Sutherland Dam and Reservoir with the San Vicente Dam and Reservoir, and a pipe line and conduit from said San Vicente Reservoir to a connection with the City's distributing water mains at Lakeside, in the County of San Diego, State of California, is estimated at two million dollars (\$2,000,000.00).

Section 4. The amount of the principal of the indebtedness to be incurred for the acquisition, construction and completion of said masonry dams and the acquisition of lands, reservoirs, reservoir sites, water rights, water-bearing lands, rights of way, and water pumping plants, and the acquisition, construction and completion of said pipe lines and conduits, is two million dollars (\$2,000,000.00), all in gold coin of the United States, which indebtedness, if incurred, shall bear interest at the rate of four and one-half per cent. (4-1/2%) per annum, payable semi-annually, in like gold coin.

Section 5. The total amount of indebtedness proposed to be incurred is two million dollars (32,000,000.00), all in gold coin of the United States, which indebtedness, if incurred, shell bear interest at the rate of four and one-half per cent. (4-1/2%) per annum, payable semi-annually, in like gold coin.

Section 6. Said Special Election shall be held in The City of San Diego, California, on Tuesday, the 19th day of October, A.D. 1926, and said Special Election shall be conducted as in this ordinance and inethe Charter of said City and in the laws of the State of California provided.

Section 7. The manner of holding said Special Election, and the voting for or against incurring said indebtedness shall be as follows:

The ballot provided in said Special Election shall be so printed as to state the said proposition set out in Section One of this ordinance in manner and form following:

Proposition I. Shall The City of San Diego Diego incur a bonded indebtedness of \$2,000,000.00 for the acquisition, construction and completion of two masonry dams, one at YES: the Sutherland Damsite on the Santa Ysabel Creek, and one at the San Vicente Damsite on the San Vicente Creek, in the County of San Diego, State of : California, and for the acquisition of lands, reservoirs, reservoir sites, water rights, waterbearing lands, rights of way and water pumpingplants, and for the acquisition, construction and completion of pipe line and conduits connecting said Sutherland Dam and Reservoir with the San Vicente Dam and Reservoir, and a pipe line and conduit from said San Vicente Reservoir to a con-: NO : nection with the city's distributing water mains to be located at Lakeside, in said County and State?

In addition to the directions which the General Laws of the State require shall be printed on the ballot, it shall contain the following directions to the voters:

"If you desire to vote for the proposition contained herein, stamp a cross (X) in the voting square at the right of and apposite the word 'Yes,' which is in the square at the right of such proposition. If you desire to vote against the proposition contained herein, stamp a cross (X) in the voting square at the right of and opposite the word 'No', which is in the square at the right of such proposition".

Electors voting at said election shall indicate their choise on the proposition by stamping a cross (X) in the voting square at the right of the word "Yes," or in the voting square at the right of the word "No." If an elector shall have stamped a cross (X) in the voting square after the said printed word "Yes," his vote shall be counted in favor of the proposition at the left of said work and square; and if an elector shall have stamped a cross (X) in the voting square after the printed word "No," his vote shall be counted against such proposition. In all particulars notificated in this ordinance such Special Election shall be held as provided by law for holding municipal elections in such municipalities as is The City of San Diego. Section 8. For the purpose of said election, the election precincts of said City numbered Ordinance No. 10350, and entitled, "An Ordinance subdivising The City of San Diego, California, into Election Precincts, and defining the boundaries of such precincts," approved on the 22nd day of January, 1926, and amendments thereto.

Section 9. The polling places and officers of said election in said precincts are as follows:

		ICT NO. 1	
	Polling Place;	Leach's Store, Sorrento	
	Inspector:	Grace B. Diffendorf	
	Judge:	Mary J. Leach	
		Frances B. Parks	
	PRECIN	ICT NO. 2	
		Garage rear 1261 Cave Street	
	Inspector:		
	Judge:		
		Florence B. Young, Margaret B. Lord	
,		ICT NO. 3	
	Polling Place:	Residence, 7829 Fay Street	
		Charles T. Tichbourne	
		Glenn K. Seymour	
		Katherine Morris, Gladys L. Zader	
	PRECIN	ICT NO. 4	
	Polling Place:	Community House, Silverdo St., bet.	Draper
		& Eads	-
	Inspector:	Charles L. Knight	
		THE AL MILEON	

Judge: Carrie E. Crosby Cora B. Williams, Anna Dohl Clerks: PRECINCT NO. 5 South La Jolla Market, 6920 La Jolla Blvd. Polling Place: Horace E. Rhoads Inspector: George H. Chittick Judge: Clerks: Myrtie M. Lichtenhan, Marion De C. Norcross PRECINCT NO. 6 Store, 3748 Mission Boulevard Polling Place: Josephine Schulze Inspector: William W. Merriman Judge: Harry R. Turner, Irene Skelley Clerks: PRECINCT NO. 7 Ladies' Club House, Pacific Beach Polling Place: Edna W. Martin Inspector: Judge: Agnes Lehner Floy H. Churchman, Estella Harris Clerks: PRECINCT NO. 8 Polling Place: Residence, 4851 Voltaire Street Mabel P. Shepherd Inspector: Lizzie L. Crosby Judge: Georgia L. Northern, Katherine E. Norman Clerks: PRECINCT NO. 9 Store, 5006 Niagara Avenue Polling Place: Harry D. Colan Inspector: Judge: William D. Waggoner Emily Sutcliffe, Clara E. Jackson Clerks: PRECINCT NO. 10 Polling Place: Union Congregational Church Mary E. Brose Inspector: Jeremiah K. Merritto Judge: Anna I. Cox, Harriette G. Christenson Clerks: PRECINCT NO. 11 Polling Place: Residence, 5025 Narragansett John J. Burke Inspector: Judge: Eva M. Pollard Anna A. Wise, Lula Parmalee Clerks: PRECINCT NO. 12 Johnson's Garage, 3628 Charles Polling Place: Samuel H. Shepard Inspector: Judge: Edward R. Lockhart Alice B. Copeland, Leoline Wright Clerks: PRECINCT NO. 13 Polling Place: Assembly Hall, Roseville Inspector: Fred Baker Judge: byrd Taft Clerks: Helen D. Ross, Eolia Davidson PRECINCT NO. 14 Garage, rear 2380 Rosecrans Polling Place: Inspector: Adams M. Kern Carl C. Harness Judge: Flora I. Allen, Marie Proper Clerks: PRECINCT NO. 15 Polling Place: North San Diego Club House Inspector: Florence A. Cottrell Judge: Katherine M. Melger Ida E. Kreiss, Ree M. Stockton Clerks: PRECINCT NO. 16 Polling Place: Garage at C.S.Bond's Farm, Mission Valley Lillian Bond Inspector: Judge: Gustav A. Theuner Jennie Baughman Clerk PRECINCT NO. 17 Garage, 4608 Delaware Street Polling Place: John W. Mott Inspector: Judge: Willianna Book Emma J. Bender, Margaret C. Wood Clerks: PRECINCT NO. 18 Garage, 1404, Meade Avenue Polling Place: Gail H. Winnek Inspector: Gertrude Hulstede Judge: Ger Inez M. Caldwell, Helen M. Wall Clerks: PRECINCT NO. 19 Store Building, 4586 Park Boulevard Polling Place May Martin Inspector: James A. Creelman Judge: Alice B. Raymond, Rosena S. Bentley Clerks. PRECINCT NO. 20 Garage, 4405 Georgia Street Polling Place: Grace C. Smith Inspector: N. Millard Fillmore Judge: Gertrude Divoort, Marcia N. Hall Clerks: PRECINCT NO. 21 Store Building, 2205 Adams Avenue Polling Place: Martin O. Harmon Inspector: Charles Riebel Judge: Nell M. Horton, Margaret M. Sprenger Clerks: PRECINCT NO. 22 Garage, rear 4422 Louisiana Street Polling Place: William T. Martin Inspector: Helen E. Hughes Judge: Martha R. Lyons, Rachel C. Hogue Clerks: PRECINCT NO. 23 Garage, rear 4352 Hamilton Street Polling Place: Vera C. Kidd Inspector:; Albert Mueller Judge: Mary E. Knight, Anna M. Dunning. Clerks:

PRECINCE NO. 24 Lawson's Garage, 2625 Adams Avenue Polling Place: Inspector Charles Holborn M. Ella Darling Judge: Bessie I. Markes, Lydia L. Smith Clerks: PRECINCT NO. 25 Garage, 2902 Madison Avenue Polling Place: Birdie I. Blackwell. Inspector: Narcissus McClelland Judge: Clerks: Estella H. Kerr, Mila Harmer PRECINCT NO. 26 Garage rear 4437 Thirtieth Street Poling Place: Eula McDaniel Inspector: Mabel I. Zimmerman Judge: 🗉 Clerks: Effie M. Hodge, Agnes Dragon PRECINCT NO. 27 Garage, 4595 32nd Street Polling Place: John Kingswood Inspector: Mame M. Brogle Judge: Clerks: Daisy C. Minshall, Mae B. Fauquier PRECINCT NO. 28 Garage, 4663 Iowa Street Polling Place: Clara W. Dean Inspector: Frederick S. Miles Judge: Clerks: Ida L. Tweedy, Ella P. Himmelman PRECINCT NO. 29 Office 3328 Adams Avenue Polling Place Dolly Swift Inspector: Judge: Marie D. Reasoner Elsie C. Lester, Elsie L. Wahrenbrock Clerks: PRECINCT NO. 30 Garage, rear 4752 34th Street Polling Place: Ione T. Cleaver Inspector: Judge: Cora R. Bartley Alice M. Jones, Anna L. Lasselle Clerks: PRECINCT NO. 31 Polling Place: Garage, 4907 33rd Street Ethel M. Tracy Inspector: Judge: Anna E. Anderson Clerks: Louie McNulty, Elva F. Lynch PRECINCT NO. 32 Garage, rear 3615 Alexia Place Polling Place Herman R. Kaul Inspector: Eva M. Smith Judge: Elsie A. Stratton, Etta M. Coughlin. Clerks: PRECINCT NO. 33 Polling Place Oneira Club House Mary B. Lynas Inspector: Martha E. Brady Judge: Clerks: Anna M. Craig, Anna B. Farrell PRECINCT NO. 34 Garage, 4494 McClintock Street Polling Place Bernice Howison inspector: Henry Fletcher Judge: . Clerks: Hattie M. Ireland, Mary J. Smith PRECINCT NO. 35 Polling Place: White Spot Realty Co., 4810 El Cajon Avenue. Thomas C. Shelly Inspector: Edith H. Wellman Judge: Clerks: Stella Simon, Elizabeth Holmes PRECINCT NO. 36 Residence, 4208 Buclid Avenue Polling Place: Ola Adams Inspector: Bertha Peeney Judge: Eudora C. Miller, Emma Shannon Clerks:

22

Ave. Selma N. Douden Inspector: Judge: Eva C. Kerns Clerks: Anna A. Wisler, Blanche Dunlap PRECINCT NO. 38 Polling Place: Residence, 4137 Highland Avenue Sarah B. Ferron Inspector: Grace D. Cave Judge: Moxie H. Alexander, Elva Gjuul Clerks: PRECINCE NO. 39 Polling Place: Public Library inspector: Bertha H. Dible Frances Valleu Judge: Clara L. Thing, Maude E. Dalton Clerks: PRECINCT NO. 40 Real Estate Office, 4012 University Avenue Polling Place: Inspector: Hattie B. Majors Grace J. Mitchell Judge: Lillian D. Fenn, Helen M. Worden Clerks: PRECINCT NO. 41 Polling Place: Real Estate Office, El Cajon Avenue. & Marlborough Elizabeth W. York Inspector: Judge: Joseph Lewis Frances E. Watson, Lida J. Bassett Clerks: PRECINCT NO. 42 Polling Place: Residence, 4130 38th Street Winifred O. Seasons Inspector: Kittie F. Cadger Minnie M. Rodman, Mabel B. Hayes Judge: Clerks:

Real Estate Office, El Cajon Aven & Chamoune

PRECINCT NO. 37

Polling Place:

PRECINCE NO. 43 Polling Place: Garage, rear 3648 University Avenue Inspector: Amelia Bell Judge: Mary A. King Pearl T. French, Edna H. Krames Clerks: PRECINCT NO. 44 Garage, 4062 Swift Street Lucy V. Dunham Polling Place: Inspector: Margaret M. Powell Judge: Clerks: Minnie I. Elm, Jessie E. Bashore PRECINCT NO. 45 Polling Place: Residence, 3968 Iowa Street Nina B. Kern Inspector: Judge: George Watson Clerks: Hattie P. Belcher, Alice B. Mitchell PRECINCT NO. 46 Garage, rear 4004 Ohio Street Polling Place: Mary M. Gabbe Inspector: Judge: Alford B. Partridge Clerks: Edith Martin, Bertha K. Jones PRECINCT NO. 47 Polling Place: Garage, 4144 30th Street Maude M. Sheppard Inspector: Judge: Lillie S. Cunningham Clerks: Olive Murray, May V. Williams PRECINCT NO. 48 Garage, rear 2746 University Avenue Polling Place: Inspector: Emma L. Fish Judge: E. Caroline Phelps Clerks: Lula Gay, Leota M. Rees PRECINCT NO. 49 Polling Place: Garage, near 4182 Texas Street John H. Doig Inspector: Judge: Edna R. Arnold Clerks: Hope Spurlock, Marie Horton PRECINCT NO. 50 Polling Place: Garage, rear 3938 Arizona Street Inspector: · Sue Y. Ewalt · Judge: Edith E. May Clerks: -Auth J. Robinson, Maud Dobbs PRECINCT NO. 51 Polling Place: Garage, rear 3993 Alabama Street Inspector: Rose E. Porter Judge: Isabel P. Morrow Clerks: Daffa M. Grant, Katherine K. Lewis PRECINCT NO. 52 Garage, rear 4086 Georgia Street Polling Place: Inspector: Bessie C. White Carrie Diethold Judge: Clerks: Viola G. Meeker, Carolyn E. Davis PRECINCT NO. 53 Polling Place: Library Basement, Park Boulevard and Howard Ave. Inspector: Marie W. Cole Judge: Fern L. Bowman Clerks: Annie L. West, Mary C. Loomis PRECINCT NO. 54 Garage, rear 4316 Cleveland Avenue Polling Place: 🗉 Sara M. Whitfield Inspector: Judge: · Helen S. Wright Emma B. Shepherd, Bessie A. Bradley Clerks: PRECINCT NO. 55 Polling Place: St. John's Hall, 4027 Normal Street Frederick E. Chapin Inspector: Charles D. Ingraham Judge: Clerks: Mildred L. Weston, Nora S. Curby

PRECINCT NO. 56 Polling Place: Boy Scout Hall, Richmond & Cleveland Ave. Inspector: James M. Turner Ella E. Reed Judge: Lillian Taylor, Christie F. Naylor Clerks: PRECINCT NO. 57 Polling Place: Herzbrun's Garage, 1091 Lincoln Avenue Inspector: Rosina M. Herzbrun Judge Mary M. Glover Clerks: Evelyn C. Martyn, Eva B. Adams PRECINCT NO. 58 Polling Place: White Front Garage, 900 University Avenue Inspector: Olive E. Loveall Judge: Laura E. Willoughby Clerks: Annie L. Tregea, Minnie Binnard PRECINCT NO. 59 Polling Place: Garage, rear 3904 Third Street Inspector: Mary R. Wing Delia Durfey Judge: Clerks: Laura B. Price, Matilda S. Altemus PRECINCT NO. 60 Polling Place: Garage, rear 222 Lewis Street Joseph S. Bachman Inspector: Annette Van R. Masten Judge: Jessie D. Hocking, Rose M. Cameron Clerks: PRECINCT NO. 61 Garage, rear 204 West Washington Street Polling Place: Mary E. Coffield Inspector: Joseph H. McKenna Judge: lerks: Lois B. Saum, Myrtle Lykins

PRECINCT INOIN62 MO. C. Garage, rear 4038 Goldfinch Street Polling Place: Inspector: Estelle Morgan Mildred L. Gregg Judge: Clerks: Pauline Barrows, Ethel G. Neumann PRECINCT NO. 63 Garage, rear 4054 Goldfinch Street Rose E. Schiller Polling Place: Inspector: Judge: Nellie O. Porter Clerks: Mary E. Carrier, Gladys A. Mitchell PRECINCT NO. 64 Polling Place: Garage, rear 4151 Ingalls Street Nellie M. Tubbs Inspector: Judge: Clerks: James H. Smith Agnes C. Rogers, Lilly B. Woodward PRECINCT NO. 65 Garage, 1302 Ft. Stockton Drive Polling Place: E. J. Jennings Inspector: Judge: Anna C. Fischer Susan A. Smith, Cora Wilson Clerks: PRECINCT NO. 66 Polling Place: Garage, 1733 Ft. Stockton Drive Inspector: Edward A. Fowler Edward E. Knight Judge:-Clerks: Susie M. Woods, Flora Holbrook PRECINCT NO. 67 Polling_Place: Garage, rear 4262 Sierra Vista Street Inspector: May Rl Hartman Elenn Heller Judge: Elizabeth B. Willier, Vie B. Mersereau Clerks: PRECINCT NO. 68 Garage, rear 2255 Ft. Stockton Drive Keö Kelly Polling Place: _Inspector: Mildred H. Moore the state of t Judge: : Vinnie A. Thompson, Pauline Schieferle Clerks: PRECINCT NO. 69 Polling Place: Garage, rear 4288 Arguello Street Inspector: Dyar C. Hazelrigg Judge: Louie M. Bell Clerks: Maggie L. Fulkerson, Florence M. Culler PRECINCT NO. 70 Polling Place: Garage, rear 3819 California Street Inspector: Sue J. Edwards Judge: Mary E. Harsha Clerks: Elsie M. Smith, Julia McKinney PRECINCT NO. 71 Polling Place: Winder Street Grocery, 3698 India Street Inspector: Hazel C. Williams Judge: David S. McPherson Clerks: Kathryn Schultze, Bertha L. M. Smith PRECINCT NO. 72 Garage, rear 1137 Sutter Street Polling Place Inspector: Luella P. Crawford Kathryn R. Bleifuss Judge: Clerks: Bernice O. Keyes, Montez Glover PRECINCT NO. 73 Polling Place: Garage, rear 3931 Falcon Street Guy R. DeBurn Inspector: Judge: John K, Smith Clerks: Cleo J. Zweck, Florence O. Austin PRECINCT NO. 74 Polling Place: _ Residence, 3620 Front Street Inspector: Margaret S. Brado Judge: Minnie E. Faddis Clerks: Winifred Chessman, Louise M. Benbough PRECINCT NO. 75 Polling Place: Garage, 3700 ThirdoStreet Inspector: Jessie M. Clough Judge: Clark A. Blodgett Clerks: Jessie H. Disbrow, Hattie Hecker PRECINCT NO. 76 Residence, 3653 Third Street Polling Place: Inspector: Clark Myers Judge: John Novotny Clerks: Alice E. Smith, Stella H. Nida PRECINCT NO. 77 Polling Place: Walnut Avenue Garage, 3521 5th St. Inspector: Isabelle P. Mason Judge: Mary F. Morse Clerks: Eva L. Kazanjan, Anna L. Taylor Polling Place: Residence, 3733 Sixth Street Cora M. Jope Inspector: Abram B. Griffin Judge: Clerks: Genevieve Herbert, Franc D. Ackley PRECINCT NO. 79 Polling Place: Residence, 3829 Eighth Street George Mather Inspector: Judge: Emma Haylor Clerks: Lillian H. Jackson, Elpha D. Kissell PRECINCT NO. 80 House 1221 University Ave. Polling Place: Inspector: Leota Everman Judge: Nellie V. Haller Clerks: Etty L. Leach, Marie L. Engler PRECINCT NO. 81 Polling Place: Garage, rear 3702 Vermont Street Inspector: Frances Bunce Judge: Laura Little Clerks: Annie F. Ross, Hannah Rafferty

24

Sectored a

25

PRECINCERNOTH82 Garage, rear 1631 Brookes Avenue Polling Place: Inspector Jennie E. Heilman Anna M. Sanders Judge: Clerks: Lillie H. Spaulding, Helen H. Farrell PRECINCT NO. 83 Polling Place: Garage, rear 1601 University Avenue Sarah J. Vickery Inspector: Hemme B. Martin Judge: Katherine R. Chambers, Florence B. Harpst. Clerks: PRECINCT NO. 84 Polling Place: Baptist Church (Boys' Building) Georgia & Univ. Ave. Emma S. Tombaugh Inspector: Nellie D. Burgster Judge: Clerks: Kate E. Goodwin, Celia A. Dunham PRECINCT NO. 85 Polling Place: Garage, rear 2339 University Avenue inspector: Robert L. Jones Judge: Amos W. Foote Clerks: Joseph P. Carr, John H. Glasgow. PRECINCT NO. 86 Polling Place: Garage, 2418 Wightman Street Inspector: Louis O. Mix Judge: Grover T. Smith Florence G. Horton, M. Evelyn Brown Clerks: PRECINCT NO. 87 Polling Place: Garage, rear 3595 Arizona Street Grace B. Owings Inspector: Judge: Glenn H. Howard Clerks: Winifred A. Cave, Annie M. Chapman PRECINCT NO. 88 Polling Place: Wilburn Garage, 3574 28th Street Frank M. Winship Inspector: Judge: Richard A. Jones Amelia M. Rhodes, Florence Marken Clerks: PRECINCT NO. 89 Polling Place: Garage, 3569 Utah Street Inspector: Henry W. Foote Addison S. Botkin Judge: Emily C. Penrod, Ethel M. Lindsay Clerks: PRECINCT NO. 90 Polling Place: Garage, rear 3720 30th Street Inspector: Joseph Fitzpatrick Walter T. Blake Judge: Clerks: Lola B. Shattuck, Bertha Christensen PRECINCT NO. 91 Polling Place: Garage, 3777 Ray Street Blanche B. Bates Inspector: Judge: Bernice E. Kennedy Clerks: Susan A. Norstrom, Marie A. Buskirk PRECINCT NO. 92 Polling Place: Garage, 3666 Herman Avenue Anna R. Spafford Inspector: Judge: Charlotte D. Dehm lerks: Hattie Williams, Anna L. Stuart PRECINCT NO. 93 Garage, rear 3604 33rd Street Polling Place: Sallie C. Dompsoy Milton A. Smith Inspector: Charlotte M. Page Judge: Clerks: May L. Shaffer, Alethea D. Maier PRECINCT NO. 94 Polling Place: Store, 3207 University Avenue Inspector: Mattie E. Greene Mamie A. De Burn Judge Clerks: Edith H. Boyd, Edna W. Green PRECINCT NO. 95 Garage, rear 3870 Swift Avenue Polling Place: Estella E. Mills Inspector: Katherine F. Rue Judge: Clerks: Carrie Rolson, Mary Clark PRECINCT NO. 96 Garage, rear 3846 Cherokee Avenue Polling Place: Andrew J. Hicklin Inspector: Marie Dunne Judge: Clerks:-Emma Klein, Clara B. Mecham PRECINCT NO. 97 Polling Place: Garage, rear, 3841 41st Street Olive M. Williams Inspector: Judge: Mary E. Jones Clerks: Edith A. Houser, Fluella Garner PRECINCT NO. 98 Polling Place: Garage, 4253 Wightman Street Inspector: Louis A. Hussong Judge Alice E. Cox Clerks: Bettie L. Greear, Louise S. Bailey PRECINCT NO. 99 Polling Place: Garage, rear 3802 Highland Avenue Anna H. Easton Inspector: Judge: William H. Getz Clerks: Minnie Greelidge, Gabrillia H. Clark PRECINCT NO. 100 Polling Place: Garage, 4564 Wightman Street Emma Spade Inspector: William Stancel Judge: Santrillia McMullen, Charlotta A. Dickenson Clerks: PRECINCT NO. 101 Polling Place: Inspector: Garage, cor. Univ. Ave. & Euclid Ave. Nicholas, J. Clynn Mary B. Boyer.

44-52 - 52

Judge: Harriett E. Marvin Clerks: Lucy I. McCollister, Ida Earle PRECINCT NO. 102 Polling Place: Garage, rear 3602 45th Street Inspector: Floretta Dickenson Judge: Laura Faulkner Clerks: Sara E. Truax, Frances E. Sherman PRECINCT NO. 103 Garage, rear 3654 42nd Street Polling Place: John Burke Inspector: Judge: Hattie Leveille Clerks: Edith Hale, Katherine A. Stemem PRECINCT NO. 104 Polling Place: Garage, 3437 Fairmount Avenue John W. David Inspector: Judge: Marguerite M. Mitchell Anna Truitt, Minnie C. Opheim Clerks: PRECINCT NO. 105 Polling Place: Residence, 3673 Cherokee Avenue Inspector: Ada B. Beach Ora Bushway Judge: Clerks: Eda M. Sawyer, Nannie L. Bentley PRECINCT NO. 106 Garage, rear 3310 Bancroft Street Polling Place: Purl Willis Inspector: Judge Ida Solwick Helen J. Wicherski, Leola J. Shepley Clerks: PRECINCT NO. 107 Polling Place: 3125 Thorn Street Idonia M. Peterson Inspector: Laurence D. Hull, Judge: Luella ^B. Mendenhall, Annie P. Clark Clerks: PRECINCT NO. 108 Garage, rear 3204 Grim Avenue Polling Place: Addie V. Donnan Virgie simmons Virgie Simmons Hulda Jerabek Inspector: Judge: Anna L. Bliss, L. Gertrude Marvin Lillian A. Culver Clerks: PRECINCT NO. 109 Polling Place: Residence, 3248 Granada Avenue Flora E. Herzog Inspector: Judge: Maris P. Day Clerks: Hester R. Springer, Anna A. Walwick PRECINCT NO. 110 Polling Place; Garage, rear 2944 30th Street John A. Morton Inspector: Judge: Kate M. Baxter Nellie R. Gillis, Dora E. Stringer Clerks: PRECINCT NO. 111 Polling Place: Residence, 2232 Dale Street Phoebe F. W. Parker Inspector: Judge: Mabelle E. Hughes Clerks: Willemina Cavins, Isabella Jacobs PRECINCT NO. 112 Polling Place: Garage, 3171 Kalmia Street Inspector: Mattie D. Walker Judge: May Bertha Mackey Clerks: Clara E. Lovell, Ruby M. Campbell PRECINCT NO. 113 Residence, 2236 32d Street Polling Place: Evelyn M. Coxon Inspector: Nora A. Siefert Judge: Harriet M. DeNike, Victoria C. Green Clerks: PRECINCT NO. 114 Polling Place: Residence, 3168 Grape Street Jessie W. Wright Inspector: Winnie O. McCrary Judge: Clerks: Josephine R. Smith, Dead Selwyn PRECINCT NO. 115 Polling Place: Garage, 1635 Fern Street Ida M. Creek Inspector: Emma E. Shattuck Judge: Clerks: Minnie S. Reeves, Mayme M. Grihalva PRECINCT NO. 116 Garage, rear 1500 Fern Street Polling Place: Jessie B. Andrews Inspector: Nell Shell Judge: Clerks: Edith Davis, Lilyan M. Elliott PRECINCT NO. 117 Polling Place: Garage, rear 1522 Granada Avenue E. Lois Lane Inspector: Helen M. Blake Judge: Blanche M. Parkman, Anna M. Wismer Clerks: PRECINCT NO. 118 Garage, rear 1307 28th Street Polling Place: Amy C. Puterbaugh Inspector: Annie E. Harper, Anna E. Melforney Minnie Bradlor, Ethel A. Stout Judge: Clerks: PRECINCT NO. 119 Garage, rear 2751 B Street Polling Place: Hattie M. Ziegler Inspector: Neva D. French Judge: E. Mabel Kestler, Minni@ M. Brunt Clerks: PRECINCT NO. 120 Garage, 2580 C Street Polling Place: Cassius C. Pillsbury Inspector: Charles A. Malette Judge: Clerks: James F. Barnes, Edith S. Richey PRECINCT NO. 121 Polling Place: Garage, 2026 C Street James M. Baldwin Inspector:

Judge: Grace Tonkin Clerks: Vida Patterson, Amy D. Degerman PRECINCT NO. 122 Polling Place: Dome Service Station, 1728 C Street Inspector: Charles A. Buss Judge: Anna L. Brown Clerks: Mabel Jones, Susie F. Stephens PRECINCT NO. 123 Polling Place: Heck's Storage, 1031 14th Street Inspector: Charles B. Comstock Henrietta Ford-Wells Judge: Ulerks: Kate Danley, Marietta R. Ferris PRECINCT NO. 124 Polling Place: Garage, 1112 A Street Inspector: Alexander Lyall Judge: Lillie A. Early Clerks: Mary P. Damon, Lillian A. Kline PRECINCT NO. 125 Polling Place: Garage, 1304 Broadway Inspector: Louise K. Gruebele Judge: Ada D. Perry Clerks: Elsie Hillger, Edith H. Hinkle PRECINCT NO. 126 Polling Place: Residence, 1010 Broadway Inspector: George W. Montgomery Judge: John C. Hodges Glerks: Alice M. Murray, Edith DeVoe PRECINCT NO. 127 Polling Place: Residence, 1251 Ninth Street inspector: Julia C. Boggs Judge Gail Replogle Margaret Hoag, Edmond L. Simmons Clerks: PRECINCT NO. 128 Polling Place: Garage, rear 1572 Ninth Street Inspector: Alice E. McKie Judge: Gilbert S. Fox Clerks: Katherine Steffens, Nora Callaghan PRECINCT NO. 129, Residence, 1442 Seventh Street Polling Place: Inspector: Elisha B. Barstow Ottillee C. Buchler Judge: Wilhelmine Schaffnett, Leura W. Schellbach Clerks: PRECINCT NO. 130 Polling Place: First Spiritual Temple, 1240 Seventh Street Daniel C. Beard Inspector: Lula M. Dake Judge: Martha Ball, Anna R. David Clerks: PRECINCT NO. 131 Polling Place: Store, 1255 Fourth Street Robert E. Smith Inspector: Judge: Mollie Trunnelle Rush W. Burnside Clerks: Fred A. Lovejoy, Gus Moller PRECINCT NO. 132 Polling Place: Motor Inn Garage, 1140 2nd Street Inspector: Bella A. Hall John H. Hanlon Judge: Clerks: LaVerne H. Holcomb, Reba H. Mason PRECINCT NO. 133 Polling Place: Vincent Apartments; 1445 Front Street Inspector: Marie A. H. Perkins Blanch Graydon Judge: Clerks: Ella Jones, Florence Palmer PRECINCT NO. 134 Residence, 1365 First Street Polling Place: James D. Smith Inspector: Margaret Cesmat Judge: Clerks; Alfred Apps, Mary E. Dowell PRECINCT NO. 135 Polling Place: Masonic Temple, 5th and Ash Stsa Louise Verlaque Inspector: Ruby Jacob Judge: Katherine Deasy, Leona A. Wescott Clerks: PRECINCT NO. 136 Polling Place: Garage, 246 Cedar Street Lida M. Knefler Inspector: Alice M. Davis Judge: Mollie E. Benson, Etta D. Sigman Clerks: PRECINCT NO. 137 Polling Place: : West Coast Garage, 1666 First Street Joseph H. Francis Inspector: . . Clara E. Bentzel Judge: Clerks: Ocena E. Murray, Harry P. Lee PRECINCT NO. 138 Garage, 248 West Fir Street Polling Place: Rainsford W. Belding Inspector: Judge: Ida Dunn Josephine M. Gallacher, Henry Bower Clerks: PRECINCT NO. 139 Garage, 120 Fir Street -Polling Place: Ella J. Levete Inspector: Emily C. Cooper Judge: Alice W. Sawyer, Mary E. Tribby Clerks: PRECINCT NO. 140 Polling Place: Grape Street Garage, 1965 Grape Street Flora R. Halsted Inspector: Judge: Carrie A. Nye Alder E. Burrell, Ransom H. McFadden Clerks:

PRECINCT NO. 141 Garage, rear 2067 Fourth Street Polling Place: Inspector: George F. Mahler Judge: Anna M. Kennedy Clerks: Hermine A. Richards, Adelaide S. Myers PRECINCT NO. 142 Polling Place: Store, 2041 First Street Inspector: Marie L. Cox Judge: Clara H. Schachtmayer Edward W. Ellis, Effa C. Hicks Clerks: PRECINCT NO. 143 Folling Place: Ivy Garage, 2210 First Street Inspector: Katherin E. Mannix Anna M. Smith Judge: Clerks: Louise W. Campbell, Jean F. Crell PRECINCT NO. 144 Garage, 2425 Third Street Polling Place: Allen T. Hawley Inspector: Virginia S. Torrance Judge: Robt. L. Tuffley, Reuben Snyder Clerks: PRECINCT NO. 145 Garage, southwest cor. Third and Nutmeg Sts. Polling Place: Otto M. Schmidt Inspector: Adelaide Lancaster Judge: Clerks: Elizabeth Warfield, Helen Carney PRECINCT NO. 146 Store, 307 Spruce Street Polling Place: Celia Schiller Inspector: Judge: Zoe Hildreth Clerks: Mary A. Greet, Lela I. Stillman PRECINCT NO. 147 Polling Place: Garage, 3303 Second Street Will E. Hammond Inspector: Frank Mertzman Judge: John A. Holdemaker, Katherine Mossholder Clerks: PRECINCT NO. 148 Polling Place: Studio, 2746 India Street Augusta H. Kirkpatrick Inspector: **Judge**: L. Maude Erwin Olerks: Martha K. Edwards, Elsie Jumper PRECINCT NO. 149 Garage, rear 2130 India Street Polling Place: Mary A. Donnelly Inspector: Cora P. McKenney Judge: Viola H. McKern, Caroline M. Collins Clerks: PRECINCT NO. 150 Garage, 1646 India Street Polling Place: Charles L. Schmucker Inspector: Frank B. Stillson Judge: Clerks: Fannie F. Gardiner, Fannie M. Turner PRECINCT NO. 151 Polling Place: McClintock Storage Warhouse, Kettner & B Sts. Nelle M. Koop Inspector: Judge: Lottie E. Travers Francis L. Scott, Theresa J. Aillaud Clerks: PRECINCT NO. 152 431 Island Avenue Polling Place: Henry Lowe Inspector: Alex Chisholm Judge Thornton C. Rowe, Ralph O. Coggeshall Clerks: PRECINCT NO. 153 Polling Place: Moreland Garage, 905 Union St. Henry J. Corcoran Inspector: James Malcolm Judge: Austin J. Bailey, Harry E. Lyman Clerks: PRECINCT NO. 154 Giraud's Implement Store, 688 Third St. Polling Place: Inspector: Julius Hoehner Judge : Ada Miller Harry A. Clarke, James W. Bailey Clerks: PRECINCT NO. 155 Polling Place: Lyons Implement Co., 649 Fourth Street Charles E. Morrison Inspector: Julia E. Way Judge: Clerks: Rilla B. Chenowith, William E. Kennedy PRECINCT NO. 156 Polling Place: Store, 816 6th Street George J. Chambers Inspector: Joseph A. Daneri Judge: Clerks: John Dixon, Addie M. Meyers PRECINCT NO. 157 Polling Place: Store, 830 Seventh Street Jennie M. Kinney Inspector: Judge: John R. Melrose Clerks: Anna E. Judkins, Emma A. Nulton PRECINCT NO. 158 Polling Place: Tenth Street Garage, 843 10th Street Inspector: Millie Chandler Judge: Della E. Crolic Clerks: Marion DeMode, Henry D. Carnahan PRECINCT NO. 159 Store, 649 Seventh Street Polling Place: Rudolph E. Trognitz Inspector: Judge: Anna E. McKinney Belle Marlatt, Edward L. Heck Clerks: PRECINCT NO. 160 Polling Place: Inspector: Judge: Clerks: Store, 630 12th Street Ida L. Palmer Chas. H. Terwilliger Anna B. Remmen, Ida E. Riley

* • • •

28

PRECINCT NO. 161 . Polling Place: Lincoln Garage, 833 13th Street Inspector: Alice R. Hageman Laura E. Schick Judge: Clerks: Hazel E. Metz, Walter S. Backus PRECINCT NO. 162 Polling Place: Residence, 1620 F Street Inspector: Anna J. Riedy Neil R. Bollong Judge: Clerks: Josephine Morris, Ina T. Roth PRECINCT NO. 163 Polling Place:-Garage, 1928 E Street Inspector: Chas. A. Bradt Judge: Martha E. Donnell Clerks: Gussie G. Pullman, Mabel R. Carlson PRECINCT NO. 164 Garage, 707 20th Street Frances A. Derbyshire Polling Place: Inspector: -Catherine H. Allen, Emma Johnson Clerks: PRECINCT NO. 165 Polling Place: Garage, 2403 F Street Elizabeth St. Clair Inspector: Judge: Harriet Shippee Clerks: Katherine McGinley, Edward P. Michel PRECINCT NO. 166 Polling Place: Residence, 847 21st Street Inspector: Mary L. Johnston Judge: Ephraim W. Hadley, Constance Coffey, Julia W. Beers Clerks: PRECINCT NO. 167 Polling Place: Garage, 643 26th Street Laura K. Flagg Inspector: Judge: 🛶 Mary Haslam Clerks: Lelia Kreeger, Alice P. Young PRECINCT NO. 168 Polling Place: Residence, 902 30th Street Inspector: May E. Creelman Judge: Ona M. Brown Clerks: Emma L. Kern, Jennie Thomas PRECINCT NO. 169 Polling Place: Garage, 33rd and F Streets Horace E. Gillespie Inspector: Judge: Cora K. Hoke Clerks: Jessie M. Beck, Beryl C. Munkelt PRECINCT NO. 170 Polling Place: Barber Shop, 6377 Imperial Avenue Inspector: Brusce R. Stannard Ferna Fishell Judge: Clerks: Maggie Houell, Bertha Eusner PRECINCT NO. 171 Polling Place: Encanto Realty Co., 6507 Imperial Avenue Prudence B. Strong Inspector: Judge: John C. Arnold Margaret C. Menocal, Eva I. Ewing Clerks: PRECINCT NO. 172 Polling Place: Club House, Ocean View Heights Inspector: Lena M. Fisher Judge: John Birkel Baertha L. Aiken, Henry E. Bennett Clerks: PRECINCT NO. 173 Polling Place: 3372 Imperial Avenue Inspector: Margaret Peppin Lillian Cady Judge: Margaret White, Florence Burke Clerks: PRECINCT NO. 174 Polling Place: Residence, 3020 Imperial Avenue Inspector: Harry R. Farr Judge: Gertrude S. Pike Clerks: 🗠 Oliver Smith, Addie B. Blanchard PRECINCT NO. 175 Polling Place: Garage, 2980 Imperial Avenue Inspector: Harriet Goodbody Judge: Bertha L. Holmes Clerks: Marie L. Johnston, Bessie R. LaBrache PRECINCT NO. 176 Polling Place:- Store, 2581 Imperial Avenue Inspector: Susie Wright Mary Graham Judge: Clerks: Jennie L. Brakenhoff, Minnie L. Gainder PRECINCT NO. 177 Polling Place: Barn, 2694 J Street Inspector: John W. Swenson Judge: Mary J. Stephens Clerks: Leon H. Minasian, Clara B. Baskerville PRECINCT NO. 178 Garage, 506 24th Street Polling Place: Inspector: Frank H. Briggs Judge: George Venters Annie E. Haines, Louise M. Cutting Clerks: PRECINCT NO. 179 Polling Place: Residence, 2239 J Street Thomas P. Jenkins Inspector: Nellie F. Tate Judge: Ina B. Lyckberg, Lula C. Brown Clerks: PRECINCT NO. 180 Polling Place: Garage, 67 19th Street Maude Shaffer Inspector Helen Teuber Alice Donnelly, Nellie T. Mullen Judge: Clerks:

```
PRECINCT NO. 181
 Polling Place: - Garage, 434 22nd Street
                  Chao. I. Stoane Edward F. Mueller
 Inspector:
                  Blanche A. Aughe
 Judge:
                  Kate E. Bacon, Inez C. Ratcliff
 Clerks:
           PRECINCT NO. 182
                  House, 334 21st Street
Polling Place:
                  Pearl Dodd
 Inspector:
                  Nellie Hester
 Judge:
 Clerks:
                  Ethel R. McCleary, Illa L. Roy
           PRECINCT NO. 183
 Polling Place: House, 232 18th Street
                  Benjamin P. Throckmorton
 Inspector:
                  Lizzie J. Lonigan
 Judge:
 Clerks:
                  Martha C. Henderson, Mary K. Flint
           PRECINCT NO. 184
 Polling Place:
                  Residence, 510 14th Street
 Inspector:
                  Nellie Goodspeed
 Judge:
                  Catherine A. Donnelly
 Clerks:
                  Neva M. Carter, Ruth H. Lockett
           PRECINCT NO. 185
Polling Place:
                  Palms Hotel, 509 12th Street
 Inspector:
                  John S. McCown
 Judge:
                  Claudia M. Patton
                  Henry Lohmann, James W. Smith
 Clerks:
           PRECINCT NO. 186
 Polling Place: : Neighborhood House, 1809 National Avenue
                  Merton M. Comstock
 Inspector:
                  Mary K. Wallace
 Judge:
                  Frances E. Coley, Helen Hubble
 Clerks:
           PRECINCT NO. 187
Polling Place: Plumbing Office, 1755 Kearney Avenue
 Inspector:
                  Agnes H. Johnstone
                  Florence R. Fritz
 Judge:
 Clerks:
                  Nettie Coffey, Belle N. Marlott
           PRECINCT NO. 188
 Polling Place:
                  Garage, 1902 Julian Avenue
                  Fannie Vam Dieken
 Inspector:
                  Walter Bl Johnson,
 Judge:
                  Harry Eckenrode, Rosalie A. DeLano
 Clerks:
           PRECINCT NO. 189
 Polling Place:
                  Residence, 1940 Harrison Avenue
                  Louisa M. Fox
 Inspector:
 Judge:
                  Helen A. Carson
                  Susan I. Yeargin, Elizabeth E. Merwin
 Clerks:
           PRECINCT NO. 190
 Polling Place:
                  Residence, 2265 Woolman Avenue
 Inspector:
                  John Fay
 Judge:
                  Annie Branch
 Clerks:
                  Cora E. Cordrey, Jeannette Jones
           PRECINCT NO. 191
 Polling Place:
                  Methodist Hall, 2227 Harrison Avenue
                  Olive H. McGarigle
 Inspector:
 Judge:
                  Nellie M. Head
 Clerks:
                  Edna E. Adams, Hosa A. Woods
           PRECINCT NO. 192
 Polling Place:
                  Residence, 2265 Kearney Avenue
                  Omer C. Smith
 Inspector:
 Judge:
                  Conrad O. G. Sodahl
· Clerks:
                  Bertha E. Hasting, Marie C. Peterson
           PRECINCT NO. 193
 Polling Place:
                  Residence, 2235, National Avenue
 Inspector:
                  Minnie M. Gill
 Judge:
                  Emma L. Christopher
 Clerks:
                  Abbie Gail Karl, Olive L. Crawford
           PRECINCT NO. 194
 Polling Place: Residence, 2635 Newton Avenue
 Inspector:
                  S. Gertrude Galloway
```

Helen E. Dodson Judge: Edward A. Powell, Emma H. Robinson Clerks: FRECINCT NO. 195 Residence, 3086 Main Street Polling Place: Rebecca E. Dolson Inspector: Lizzie Campbell Judge: Ina M. Manns, Willella W. Waite Clerks: PRECINCT NO. 196 Residence, 2976 National Avenue Polling Place: Delle Wessler inspector: Fannie C. Foote Judge: Clara T. Schmid, Rezilia W. Thing Clerks: PRECINCT NO. 197 Residence, 2958 Woolman Avenue Polling Place: Hettie L. Forbes Inspector: Esther D. Martin Judge: Kate A. Judd, May F. Melvin Clerks: PRECINCT NO. 198 Polling Place: Residence, 2870 Webster Lola B. Wright Inspector: Judge: Mary A. Cassin Etta Love, Elizabeth C. McDowell Clerks: PRECINCT NO. 199 Residence, 3184 Woolman Avenue Polling Place: Bess R. Weckerly Inspector: Judge: Ida M. Ireland Mollie McClellan, Cora E. Austin Clerks: PRECINCT NO. 200 Polling Place: Fresbyterian Church, 39th and Franklin inspector: Halla D. Lamb Judge: Martha L. Partridge Cora P. Worthan, Juanita D. Hill Clerks:

PRECINCT NO. 201 Polling Place: House, 1020 South 35th Street Annie E. Draper Inspector: Carrie G. Weckerly PRECINCT NO. 202 y Helen Skinner Judge: Clerks Residence, 3210 Logan Avenue Polling Place: Alice F. Craik inspector: Isabella S. Milner Judge: Ona D. Herdel, Natalie A. Wolfe Clerks: PRECINCT NO. 203 Polling Place: Store, 3686 Main Street Inspector: Dora Hudson Judge: Minnie M. Barnes Ida Cole, Edna I. Johnston Clerks: PRECINCT NO. 204 Polling Place: Club House, 1728 39th Street Howard S. Capwell Inspector: Judge: Mary E. Harder Clerks: Bertha E. Smith, Anna Park PRECINCT NO. 205 Polling Place: Garage, Southwest Cor. 41st & F Streets Inspector: Minnie G. English

Florence E. Baker, Julia E. Smith Clerks: Section 10. The City Clerk of said The City of San Diego is hereby directed to procure and have printed the requisite number of ballots and sample ballots and other printed matter, and to procure whatever supplies may be necessary for use in said Special Election; and there is hereby appropriated out of the Special Election Fund of said City the sum of seven thousand five hundred dollars (\$7500.00), or so much thereof as may be necessary, to meet the expenditures authorized to be made by said Clerk, and the other expenses incidental to said election.

Milton E. St. John

Section 1. That Ordinance No. 10661 of the ordinances of said City, entitled, "An Ordinance calling a special election in The City of San Diego, California, and submitting to the voters thereof a proposition for the incurring of a bonded indebtedness," adopted by the Common Council of said City on the 23rd day of August, 1926, be, and the same is hereby repealed.

Section 12. The City Clerk of said City is hereby directed to cause this ordinance to be published once a day for seven (7) days immediately after it goes into effect and prior to the day of said election, such publication to be made in the official newspaper of said City, to-wit:

ness incurred, by reason of the provisions of the annexed ordinance, can be made or incurred without the violation of any of the provisions of the Charter of the City of San Diego, California.

H. L. MOODY

By C. K. STOUT, Chief Deputy

Auditor of the City of San Diego, California.

Passed and adopted by the Common Council of the City of San Diego, California, this 23d day of August 1926, by the following vote, to-wit:

AYES---Councilmen Bruschi, Held, Maire and Stewart

Judge:

NOES---None

ABSENT-Councilman Heilbron

and signed in open session thereof by the President of said Common Council, this 23d day of August 1926.

JOHN L. BACON

President of the Common Council of the City of San Diego, California.

I HEREBY CERTIFY that the foregoing ordinance was by a two-thirds vote of all the members of the said Common Council, present, put on its final passage at its first reading, this 23d day of August 1926.

ALLEN H. WRIGHT

City Clerk of the City of San Diego, California, and Ex-Officio Clerk of the Common Council of the said City of San Diego

(SEAL)

By FRED W. SICK, Deputy. I HEREBY CERTIFY, that the above and foregoing bill was by me presented to the Mayor of the City of San Diego, California, for his approval on the 24th day of August 1926, and that he did not return it with his disapproval at any time within ten (10) days after had ing received it as aforesaid.

> ALLEN H. WRIGHT City Clerk of the City of San Diego, California. By FRED W. SICK, Deputy.

(SEAL)

I HEREBY CERTIFY that the above and foregoing is a full, true and correct copy of Ordinance No. 10681, as adopted by the Common Council of said City on the 23rd day of August 1926 and returned unapproved by the Mayor of said City on the 3rd day of September 1926.

ALLEN H. WRIGHT City Clerk of the City of San Diego, California.

Deputy.

ORDINANCE NO. 10682 AN ORDINANCE PROVIDING FOR THE LEASING BY PUBLIC AUC-TION OF LAND BELONGING TO THE CITY OF SAN DIEGO NOT

DEDICATED OR RESERVED FOR PUBLIC USE.

WHEREAS, the Common Council is of the opinion that certain lands hereinafter described, and which are not dedicated or reserved to the public use, and which are owned by The City of San Diego, should be leased to provide income and revenue for said municipality, NOW, THEREFORE,

BE IT ORDAINED By the Common Council of The City of San Diego, as follows:

Section 1. That the Superintendent of the Furchasing Department of The City of Sam Diego be, and he is hereby authorized and directed to sell at public auction a lease of the following described property belonging to The City of San Diego, and which is not dedicated or reserved to the public use by said City:

All that real property situated in the County of San Diego, State of California, particularly described as follows:

The south half of the northeast quarter of Section 31, Township 12 South, Bange 1 West, S.B.M.; EXCEPTING from the above described property all that portion thereof. Tying

and being above an elevation of 395 feet above sea level, according to the United States Geological Survey datum.

Subject, however, to

(a) The rights of the public to use that portion of the hereinbefore described property lying within Old Survey No. 97, and within the County Highway known as Route No. 15, Division 1, all as shown upon the original records in the office of the County Surveyor of San Diego County; V

(b) The perpetual right and easement to enter upon the southwest quarter of the northeast quarter of Section 31, hereinbefore described, for the purpose of placing, constructing, repairing and maintaining and using poles and to string and place upon such poles wires for the transmission of electric current for all purposes for which it may be used, etc., as granted by Henry B. Pratt and Katherine Maria Pratt, to the San Diego Consolidated Gas & Electric Company, a corporation, by an instrument dated July 12, 1918, and recorded in Book 770, page 32, of Deeds;

Subject, also, to all easements, encumbrances and liens of every kind, nature and description whatsoever, existing against or in respect to said property.

Said sale of said lease shall be made at public auction after publication of notice thereof for at least three (3) weeks. Said lease shall be for a term of years commencing on the 1st day of November, 1926, and ending on the 31st day of October, 1929, and shal be made to the highest, responsible bidder. The rental for said lease shall be payable quarterly in advance, in cash.

Said lease shall also contain a clause reserving to the Common Council of said City the right 40 terminate said lease at any time before the expiration of the term provided in said lease, upon payment to the lessee of any damages sustained by the lessee by reason of the termination of said lease.

Said lease before being executed on behalf of said City shall be approved by the Common Council, and the execution thereof shall be first authorized by a resolution adopted by said Common Council.

Section 2. This ordinance shall take effect and be in force on the thirty-first day from and after its passage and approval.

Passed and adopted by the Common Council of the City of San Diego, California, this 30th day of August 1926, by the following vote, to-wit:

AYES---Councilmen Bruschi, Held, Maire and Stewart NOES---None

ABSENT-Councilman Heilbron

(SEAL)

and signed in open session thereof by the President of said Common Council, this 30th day of August 1926.

JOHN L. BACON

President of the Common Council of the City of San Diego, California.

I HEREBY CERTIFY that the foregoing ordinance was by a two-thirds vote of all the members of the said Common Council, present, put on its final passage at its first reading, this 30th day of August 1926.

ALLEN H. WRIGHT City Clerk of the City of San Diego, Zand Ex-Officio Clerk of the Common Council of the said City of San Diego.

By FRED W. SICK, Deputy.

I HEREBY APPROVE the foregoing ordinance this 3rd day of September 1926. (SEAL) Attest: JOHN L. BACON

ALLEN H. WRIGHT Mayor of the City of San Diego, California. City Clerk of the City of San Diego, California. By FRED W. SICK, Deputy.

> O R D I N A N C E N O. 1 O 6 8 3 AN ORDINANCE AMENDING SECTION FOUR OF ORDINANCE NO. 8924 OF THE ORDINANCES OF THE CITY OF SAN DIEGO, ENTITLED: "AN ORDINANCE PROVIDING FOR THE CREATION IN THE CITY OF SAN DIEGO, CALIFORNIA, OF FIVE ZONES, CONSISTING OF VARIOUS DISTRICTS, AND PRESCRIBING THE CLASSES OF BUILDINGS, STRUC-TURES AND IMPROVEMENTS IN SAID SEVERAL ZONES AND THE USE THEREOF, DEFINING THE TERMS USED HEREIN, AND PRESCRIBING THE PENALTY FOR THE VIOLATION THEREOF, " APPROVED JANUARY 23, 1924.

BE IT ORDAINED By the Common Council of The City of San Diego, as follows: Section 1. That Section 400f Ordinance No. 8924 of the ordinances of The City of San Diego, entitled: "An ordinance providing for the creation in The City of San Diego, Cal ifornia, of five zones, consisting of various districts, and prescribing the classes of buildings, structures and improvements in said several zones and the use thereof, defining the terms used herein, and prescribing the penalty for the violation hereof," approved January 23, 1924, be, and the same is hereby amended to read as follows: "Section 4. "A" ZONE. No building, structure or improvement shall be placed, erected, constructed, established, altered or enlarged in any "A" Zone, which is designed, arranged or intended to be occupied or used for any purpose other than a Dwelling, together with the usual accessories, located on the same lot or parcel of land. Only one such dwelling shall be placed, erected, constructed, established, altered or enlarged on any one lot or parcel of land.

32

For the purpose of this section the term "dwelling" shall be deemed to mean a single family dwelling or a duplex dwelling with the appearance of a single family dwelling.

The term "usual accessories" shall be deemed to mean a private garage, or private aviary, hot-house, lath-house for plants, or approved equivalent. None of said usual accessories shall have an area exceeding seven hundred (700) square feet. Nothing herein shall prevent said garage or part of same from being used as a private laundry, or family store-room, for private use only.

For the purpose of this section the term "lot or parcel of land" shall be deemed to mean a piece of residence property which has a width and street frontage of at least fifty (50) feet and shall contain an area of at least 5,000 square feet; no dimension of said residence property shall be less than fifty (50) feet in any part; PROVIDED, that the above minimum width and area requirements shall not apply to any lot or parcel of land appearing of record on a map or plat on file in the office of the County Recorder of San Diego County, prior to the date of the adoption of this ordinance."

Section 2. This ordinance shall take effect and be in force on the thirty-first day from and after its passage and approval.

Passed and adopted by the Common Council of the City of San Diego, California, this 30th day of August 1926, by the following vote, to-wit: AYES---Councilmen Bruschi, Held, Maire and Stewart NOES---None ABSENT-Councilman Heilbron and signed in open session thereof by the President of said Common Council, this 30th day of August 1926. JOHN L. BACON President of the Common Council of the City of San Diego, California. I HEREBY CERTIFY that the foregoing ordinance was by a two-thirds vote of all the members of the said Common Council, present, put on its final passage at its first reading, this 30th day of August 1926. ALLEN H. WRIGHT City Clerk of the City of San Diego, California, and Ex-Officio Clerk of the Common Council of the said City of San Diego (SEAL) By FRED W. SICK, Deputy. I HEREBY APPROVE the foregoing ordinance this 3rd day of September 1926. (SEAL) Attest: JOHN L. BACON ALLEN H. WRIGHT Mayor of the City of San Diego, California. City Clerk of the City of San Diego, California. By FRED W. SICK, Deputy. QRDINANCE NO. 10684 AN ORDINANCE APPROPRIATING THE SUM OF \$500.00 FROM THE WATER DEPRECIATION FUND FOR THE PURPOSE OF REPLACING WATER MAIN IN THE ALLEY BETWEEN VAN DYKE AND 43RD STREETS AND BETWEEN POLK AND ORANGE AVENUES. BE IT ORDAINED, By the Common Council of the City of San Diego, as follows: Section 1. That the sum of Five Hundred Dollars (\$500.00), or so much thereof as may be necessary, be, and the same is hereby set aside and appropriated out of the Water Depreciation Fund of the city of San Diego, for the purpose, only and exclusively, 'of replac ing a water main in the alley between Van Dyke and 43rd Streets and between Polk and Orange Avenues, in the City of San Diego. Section 2. This ordinance shall take effect and be in force on the thirty-first day from and after its passage and approval. AUDITOR'S CERTIFICATE. I HEREBY CERTIFY that the appropriation made, or indebtedness incurred, by reason of the provisions of the annexed ordinance, can be made or incurred without the violation of any of the provisions of the Charter of the City of San Diego, California. Dated August 30 1926. H. L. MOODY By C. K. STOUT, Chief Deputy Auditor of the City of San Diego, California. Passed and adopted by the Common Council of the City of San Diego, California, this 30th day of August 1926, by the following vote, to-wit: AYES---Councilmen Bruschi, Held, Maire and Stewart NOES---None ABSENT-Councilman Heilbron and signed in open session thereof by the President of said Common Council, this 30th day of August 1926. JOHN L. BACON President of the Common Council of the City of San Diego, California. I HEREBY CERTIFY that the foregoing ordinance was by a two-thirds vote of all the members of the said Common Council, present, put on its final passage at its first reading, this 30th day of August 1926. ALLEN H. WRIGHT City Clerk of the City of San Diego, California, and Ex-Officio Clerk of the Common Council of the said City of San Diego (SEAL) By FRED W. SICK, Deputy. I HEREBY APPROVE the foregoing ordinance this 3rd day of September 1926 (SEAL) Attest: JOHN L. BACON Mayor of the City of San Diego, California. ALLEN H. WRIGHT city Clerk of the city of San Diego, California. By FRED W. SICK, Deputy.

ORDINANCE NO. 10685

AN ORDINANCE CREATING THE POSITION OF INSPECTOR OF

PIPELINES IN THE OPERATING DEPARTMENT OF THE CITY OF

SAN DIEGO, AND FIXING THE SALARY APPURTENANT THERETO

BE IT ORDAINED, By the Common Council of the City of San Diego, as follows:

Section 1. That the position of Inspector of Pipelines in the Uperating Department of The City of San Diego be, and the same is hereby created.

Section 2. That the compensation to be paid to said Inspector of Pipelines shall not exceed the sum of Seven and 50/100 Dollars (\$7.50) per day.

Section 3. This ordinance shall take effect and be in force on the thirty-first day from and after its passage and approval.

AUDITOR'S CERTIFICATE. I HEREBY CERTIFY that the appropriation made, or indebtedness incurred, by reason of the provisions of the annexed ordinance, can be made or incurred without the violation of any of the provisions of the Charter of the City of San Diego, California.

Dated August 30 1926.

H. L. MOODY

33

by C. K. STOUT, Chief Deputy Auditor of the City of San Diego, California.

Passed and adopted by the Common Council of the City of San Diego, California, this 30th day of August 1926, by the following vote, to-wit:

AYES --- Councilmen Bruschi, Held, Maire and Stewart

NOES---None

1. 1

ABSENT-Councilman Heilbron

and signed in open session thereof by the President of said Common Council, this 30th day of August 1926.

JOHN L. BACON

President of the Common Council of the City of San

I HEREBY CERTIFY that the foregoing ordinance was by a two-thirds vote of all the members of the said Common Council, present, put on its final passage at its first reading, this 30th day of August 1926.

34 ALLEN H. WRIGHT City Clerk of the City of San Diego, California, and Ex-Officio Clerk of the Common Council of the said City of San Diego (SEAL) By FRED W. SICK, Deputy. I HEREBY APPROVE the foregoing ordinance this 3rd day of September 1926. (SEAL) Attest: JOHN L. BACON Mayor of the City of San Diego, California. ALLEN H. WRIGHT City Clerk of the City of San Diego, California. By FRED W. SICK, Deputy. ORDINANCE NO. 10686 AN ORDINANCE APPROPRIATING THE SUM OF \$3000.00 FROM THE PURCHASE, STORE AND WAREHOUSE FUND FOR THE PURPOSE OF PURCHASING 80 TONS OF SULPHATE OF ALUMINA. BE IT ORDAINED, By the Common Council of the City of San Diego, as follows: Section 1. That the sum of Three Thousand Dollars (\$3000.00), or so much thereof as may be necessary, be, and the same is hereby set aside and appropriated out of Series R, Item 22, Purchase, Store and Warehouse Fund, for the purpose, only and exclusively, of purchasing eighty (80) tons of Sulphate of Alumina. Section 2. This ordinance shall take effect and be in force on the thirty-first day from and after its passage and approval. AUDITOR'S CERTIFICATE. I HEREBY CERTIFY that the appropriation made, or indebted# ness, by reason of the provisions of the annexed ordinance, can be made or incurred without the violation of any of the provisions of the Charter of the City of San Diego, California. Dated August 30 1926. H. L. MOODY By C. K. STOUT, Chief Deputy Auditor of the City of San Diego, California. Passed and adopted by the Common Council of the City of San Diego, California, this 30th day of August 1926, by the following vote, to-wit: AYES---Councilmen Bruschi, Held, Maire and Stewart NOES---None ABSENT-Councilman Heilbron and signed in open session thereof by the President of said Common Council, this 30th day of August 1926. JOHN L. BACON President of the Common Council of the City of San Diego, California. I HEREBY CERTIFY that the foregoing ordinance was by a two-thirds vote of all the members of the said Common Council, present, put on its final passage at its first reading, this 30th day of August 1926. ALLEN H. WRIGHT. City Clerk of the City of San Diego, California, and Ex-Officio Clerk of the Common Council of the said City of San Diego I HEREBY APPROVE the foregoing ordinance this 3rd day of September 1926. (SEAL) Attest: JOHN L. BACON ALLEN H. WRIGHT Mayor of the City of San Diego, California. City Clerk of the City of San Diego, California. By FRED W. SICK, Deputy. ORDINANCE NO. 10687 AN ORDINANCE APPROPRIATING THE SUM OF \$673.65 FROM THE FUNDS HERETOFORE APPROPRIATED BY ORDINANCE NO. 10476. OF THE ORDINANCES OF THE CITY OF SAN DIEGO FOR THE PUR-POSE OF IMPROVING DALE STREET BE IT ORDAINED, By the Common Council of the City of San Diego, as follows: Section 1. That the sum of Six Hundred Seventy-three and 65/100 Dollars (\$673.65) be, and the same is hereby set aside and appropriated out of the funds heretofore set aside and appropriated by Ordinance No. 10476 of the ordinances of the City of San Diego, for the purpose only and exclusively of improving Dale Street, between Thorn Street and Spruce Street, as provided for in that certain contract on file in the Office of the City Clerk under Document No. 189453. Section 2. This ordinance shall take effect and be in force on the thirty-first day from and after its passage and approval.

without the violation of any of the provisions of the Charter of the City of San Diego, Cal-30th ifornia. Dated August/1926. H. L. MOODY By C. K. STOUT, Chief Deputy Auditor of the City of San Diego, California. Passed and adopted by the Common Council of the City of San Diego, California, this 30th day of August 1926, by the following vote, to-wit: AYES---Councilmen Bruschi, Held, Maire and Stewart NOES---None ABSENT-Councilman Heilbron and signed in open session thereof by the President of said Common Council, this 30th day of August 1926. JOHN L. BACON President of the Common Council of the City of San Diego, California. I HEREBY CERTIFY that the foregoing ordinance was by a two-thirds vote of all the members of the said Common Council, present, put on its final passage at its first reading, this 30th day of August 1926. ALLEN H. WRIGHT City ClerkCof the City of San Diego, California, and Ex-Officio Clerk of the Common Council of the said City of San Diego By FRED W. SICK, Deputy. (SEAL) I HEREBY APPROVE the foregoing ordinance this 3rd day of September 1926. (SEAL) Attest: JOHN L. BACON Mayor of the City of San Diego, California. ALLEN H. WRIGHT City Clerk of the City of San Diego, California. By FRED W. SICK, Deputy. ***

AUDITOR'S CERTIFICATE. I HEREBY CERTIFY that the appropriation made, or indebted-

ness incurred, by reason of the provisions of the annexed ordinance, can be made or incurred

ORDINANCE NO. 10688 AN ORDINANCE APPROPRIATING THE SUM OF \$829.00 FROM THE STREET IMPROVEMENT FUND FOR THE PURPOSE OF IMPROVING

29TH STREET AND A STREET.

BE IT ORDAINED, By the Common Council of the City of San Diego, as follows: Section 1. That the sum of Eight Hundred Twenty-nine Dollars (\$829.00), be, and the same is hereby set aside and appropriated out of the Street Improvement Fund for the pur pose, only and exclusively, of improving 29th Street and A Street, in the City of San Diego as provided for in that certain contract on file in the Office of the City Clerk under Document No. 189454.

Section 2. This ordinance shall take effect and be in force on the thirty-first day from and after its passage and approval.

AUDITOR'S CERTIFICATE. I HEREBY CERTIFY that the appropriation made, or indebted. ness incurred, by reason of the provisions of the annexed ordinance, can be made or incurred without the violation of any of the provisions of the Charter of the City of San Diego, California.

Dated August 30 1926.

H. L. MOODY By C. K. STOUT, chief Deputy

Auditor of the City of San Diego, California.

35

Passed and adopted by the Common Council of the City of San Diego, California, this 30th day of August 1926, by the following vote, to-wit:

AYES---Councilmen Bruschi, Held, Maire and Stewart

NOES---None

ABSENT-Councilman Heilbron

and signed in open session thereof by the President of said Common Council, this 30th day of August 1926.

JOHN L. BACON

President of the Common Council of the City of San Diego, California.

I HEREBY CERTIFY that the foregoing ordinance was by a two-thirds vote of all the members of the said Common Council, present, put on its final passage at its first reading, this 30th day of August 1926.

> ALLEN H. WRIGHT City Clerk of the City of San Diego, California, and Ex-Offi-

cio Clerk of the Common Council of the said City of San Diego (SEAL) By FRED W. SICK, Deputy. I HEREBY APPROVE the foregoing ordinance this 3rd day of September 1926. (SEAL) JOHN L. BACON ALLEN H. WRIGHT Mayor of the City of San Diego, California. City Clerk of the City of San Diego, California. By FRED W. SICK, Deputy.

I HEREBY CERTIFY that the above and foregoing is a full, true and correct copy of Ordinances Nos. 10682, 10683, 10684, 10685, 10686, 10687 and 10688 of the Ordinances of the City of San Diego, California, as adopted by the Common Council of said City on the 30th day of August 1926 and approved by the Mayor of said City on the 3rd day of September 1926. ALLEN H. WRIGHT

City Clerk of the City of San Diego, California.

By Jugust Deputy.

ORDINANCE NO. 10689 AN ORDINANCE ESTABLISHING THE GRADES OF THE FOLLOWING

STREETS, IN THE CITY OF SAN DIEGO, CALIFORNIA, TO-WIT:

OLIVER AVENUE, between the easterly line of Jewell Street and the Easterly line of Lamont Street;

PACIFIC AVENUE, between the westerly line of Jewell Street and the easterly line of Lamont Street;

JEWELL STREET, between the southerly line of Pacific Avenue and the northerly line of Reed Avenue:

BE IT ORDAINED by the Common Council of the City of San Diego, California, as follows:

Section 1. That the grade of Uliver Avenue between the easterly line of Jewell Street and the easterly line of Lamont Street, be, and the same is hereby established as follows:

At the intersection of the easterly line of Jewell Street produced south with the

northerly line of Oliver Avenue produced west establish the grade at 54.00 feet; at the intersection of the easterly line of Jewell Street produced northerly with the southerly line of Oliver Avenue produced westerly established the grade at 53.00 feet; at the intersection of the northerly line Oliver Avenue and the easterly line of Jewell Street at 53.67 feet; at the intersection of the southerly line of Oliver Avenue and the easterly line of Jewell Street at 52.73 feet; at the intersection of the northerly line of Oliver Avenue and the westerly line of Kendall Street at 47.83 feet; at the intersection of the southerly line of Oliver Avenue and the westerly line of Kendall Street at 47.78 feet; at the intersection of the northerly line of Oliver Avenue produced easterly and the westerly line of Kendall Street produced southerly at 47.50 feet; at the intersection of the easterly line of Kendall Street produced southerly and the southerly line of Oliver Avenue produced westerly at 47.00 feet; at the intersection of the northerly line of Oliver Avenue with the easterly line of Kendall Street at 46.50 feet; at the intersection of the southerly line of Oliver Avenue and the easterly line of Kendall Street at 46.50 feet; at the intersection of the southerly line of Oliver Avenue produced westerly with the easterly line of Kendall Street produced northerly at 47.00 feet; at the intersection of the westerly line of Kendall Street produced northerly and the southerly line of Oliver Avenue produced easterly at 47.50 feet; at

At a point on the northerly line of Oliver Avenue distant 175 feet easterly from the intersection of the northerly line of Oliver Avenue and the easterly line of Kendall Street at 43.00 feet; at a point on the southerly line of Oliver Avenue distant 175 feet easterly from the intersection of the southerly line of Oliver Avenue and the easterly line of Kendall Street at 43.00 feet; at the intersection of the northerly line of Oliver Avenue and the westerly line of Lamont Street 40.25 feet; at the intersection of the southerly line of Oliver Avenue and the westerly line of Lamont Street at 40.25 feet; at the intersection of the southerly line of Oliver Avenue produced easterly and the westerly line of Lamont Street produced northerly line at 40.00 feet; at the intersection of the northerly line of Oliver Avenue produced easterly and the westerly line of Lamont Street produced southerly at 40.00 feet: at the intersection of the northerly line of Oliver Avenue and the easterly line of Lamont Street at 40.00 feet; at the intersection of the southerly line of Oliver Avenue and the easterly line of Lamont Street at 40.00 feet.

Section 2. That the grade of Pacific Avenue between the westerly line of jewell Street and the easterly line of Lamont Street, be, and the same is hereby established as follows:

JO

At the intersection of the northerly line of Pacific Avenue and the westerly line of Jewell Street at 45.00 feet; at the intersection of the southerly line of Pacific Avenue and the westerly line of Jewell Street at 45.00 feet; at the intersection of the southerly line of Pacific Avenue and the easterly line of Jewell Street at 46.00 feet; at the intersection of the northerly line of Pacific Avenue produced westerly and the easterly line of Jewell Street produced southerly at 47.30 feet; at the intersection of the northerly line of Pacific Avenue and the easterly line of Jewell Street at 47.81. feet; at the intersection of the southerly line of Pacific Avenue and the westerly line of Shasta Street at 52.00 feet; at the intersection of the northerly line of Pacific Avenue and the northerly production of the westerly line of Shasta Street at 51.00 feet; at the intersection of the southerly line of Pacific Avenue and the easterly line of Shasta Street at 52.00 feet; at the intersection of the northerly line of Facific Avenue and the northerly production of the easterly line of Shasta Street at 51.00 feet; at the intersection of the southerly line of Pacific Avenue and the westerly line of kendall Street at 45.00 feet; at the intersection of the southerly line of Facific Avenue and the easterly line of Kendall Street at 45.00 feet; at the intersection of the northerly line of Pacific Avenue and the westerly line of Kendall Street at 46.29 feet; at the intersection of the northerly line of Pacific Avenue produced easterly and the westerly line of Kendall Street produced southerly at 45.75 feet; at the intersection of the northerly line of Pacific Avenue produced westerly and the easterly line of Kendall Street produced southerly at 45.75 feet; at the intersection of the northerly line of Pacific Avenue and the easterly line of Kendall Street at 45.02 feet; at the intersection of the south rly line of Pacific Avenue and the westerly line of Sequoia Street at 40.50 feet; at the intersection of the southerly line of Pacific Avenue and the easterly line of Sequoia Street at 39.50 feet; at the intersection of the northerly line of Pacific Avenue and the northerly production of the westerly line of Sequoia Street at 40.50 feet; at the intersection of the northerly line of Pacific Avenue and the northerly production of the easterly line of Sequoja Street at 39.50 feet; at the intersection of the northerly line of Pacific Avenue and the westerly line of Lamont Street at 35.46 feet; at the intersection of the northerly line of Pacific Avenue produced easterly and the westerly line of Lamont Street produced southerly the grade to remain at 35.00 feet; at the intersection of the southerly line of Pacific Avenue and the westerly line of Lamont Street the grade to remain at 34.00 feet;

Section 3. That the grade of Jewell Street, between the southerly line of Pacific Avenue and the northerly line of Reed Avenue, be, and the same is hereby established as follows:

At the intersection of the southerly line of Pacific Avenue and the westerly line of Jewell Street establish the grade at 44.50 feet; at the intersection of the southerly line of Pacific Avenue and the easterly line of Jewell Street at 45.50 feet; at the intersection of the northerly line of Pacific Avenue and the westerly line of Jewell Street at 45.00 feet; at the intersection of the northerly line of Pacific Avenue produced westerly and the easterly line of Jewell Street produced southerly at 47.30 feet; at the intersection of the easterly line of Jewell Street and the northerly line of Facific Avenue at 47.78 feet; at the intersection of the easterly line of Jewell Street and the southerly line of Oliver Avenue at 52.47 feet; at the intersection of the easterly line of Jewell Street produced northerly and the southerly line of Oliver Avenue produced westerly at 53.00 feet; at the intersection of the easterly line of Jewell Street produced southerly and the northerly line of Oliver Avenue produced westerly at 54.00 feet; at the intersection of the easterly line of Jewell Street and the northerly line of Oliver Avenue at 54.31 feet; at the intersection of the westerly line of Jewell Street and the westerly production of the southerly line of Oliver Avenue at 52.00 feet; at the intersection of the westerly line of Jewell Street and the westerly production of the northerly line of Oliver Avenue at 53.00 feet; at the intersection of the easterly line of Jewell Street and the southerly line of Reed Avenue at 57.19 feet; at the intersection of the easterly line of Jewell Street produced northerly and the southerly line of Reed Avenue produced westerly at 57.50 feet; at the intersection of the easterly line of Jewell Street and the northerly line of Reed Avenue at 58.50 feet; at the intersection of the westerly line of Jewell Street and the northerly line of Reed Avenue at 57.50 feet; at the intersection of the westerly line of Jewell Street and the southerly line of Reed Avenue at 57.50 feet.

Section 4. And the grades of said streets between the points hereinbefore mentioned shall have a uniform ascent and descent; all of said grade elevations to be above the datum line of levels as fixed by Ordinance No. 3950 of the Ordinances of said City.

Section 5. This Ordinance shall take effect and be in force immediately upon its passage and approval.

Passed and adopted by the Common Council of the City of San Diego, California, this 7th day of September 1926, by the following vote, to-wit: AYES --- Councilmen Heilbron, Held and Stewart

NOES---None

ABSENT-Councilmen Bruschi and Maire and signed in open session thereof by the President of said Common Council, this 7th day of September 1926. DON M. STEWART President Pro Tempore of the Common Council of the City of San Diego, California. I HEREBY CERTIFY that the foregoing ordinance was by a two-thirds vote of all the members of the said Common Council, present, put on its final passage at its first reading, this 7th day of September 1926. ALLEN H. WRIGHT City Clerk of the City of San Diego, California, and Ex-Officio Clerk of the Common Council of the said City of San Diego. By FRED W. SICK, Deputy.

(SEAL)

(SEAL) Attest:

I HEREBY APPROVE the foregoing ordinance this 7th day of September 1926.

JOHN L. BACON

Mayor of the City of San Diego; California. ALLEN H. WRIGHT City Clerk of the City of San Diego, California. By FRED W. SICK, Deputy.

ORDINANCE NO. 10690

AN ORDINANCE ESTABLISHING THE GRADES OF THE FOLLOWING

STREETS OF THE CITY OF SAN DIEGO, CALIFORNIA, TO-WIT:

MIDWAY STREET, between the easterly line of Electric Avenue and the easterly line of Linda Rosa Avenue;

COLIMA STREET, between the easterly line of Electric Avenue and the easterly line of Linda Rosa Avenue;

BE IT ORDAINED by the Common Council of the City of San Diego, California, as follows:

Section 1. That the grade of MIDWAY STREET, between the easterly line of Electric Avenue and the easterly line of Linda Rosa Avenue, be and the same is hereby establish ed as follows:

At the intersection of the easterly line of Electric Avenue and the northerly line of Midway Street, the grade to remain at 85.00 feet; at the intersection of the easterly line of Electric Avenue and the southerly line of Midway Street, the grade to remain at 84.50 feet; at the intersection of the northerly line of Midway Street and the westerly line of Beaumont Avenue establish the grade at 96.50 feet; at the intersection of the northerly line of Midway Street and the easterly line of Beaumont Avenue establish the grade at 98.50 feet; at the intersection of the southerly line of Midway Street and the westerly line of Beaumont Avenue at 97.50 feet; at the intersection of the southerly line of Midway Street and the easterly line of Beaumont Avenue at 99150 feet; at the intersection of the northerly line of Midway Street and the easterly line of Waverly Avenue at 110.00 feet; at the intersection of the southerly line of Midway Street and the westerly line of Waverly Avenue at 108.50 feet; at the intersection of the southerly line of Midway Street and the easterly line of Waverly Avenue at 110.50 feet; at the intersection of the northerly line of Midway Street and the westerly line of Bellevue Avenue at 120.00 feet; at the intersection of the northerly line of Midway Street and the easterly line of Bellevue Avenue at 121.00 feet; at the intersection of the southerly line of Midway Street and the westerly line of Bellevue Avenue at 120.50 feet: at the intersection of the southerly line of Midway Street and the easterly line of Bellevne Ave nue at 121.50 feet; at the intersection of the northerly line of Midway Street and the wester ly line of Taft Avenue at 131.00 feet; at the intersection of the northerly line of Midway Street and the easterly line of Taft Avenue at 133.00 feet; at the intersection of the southerly line of Midway Street and the westerly line of Taft Avenue at 131.50 feet; at the intersection of the southerly line of Midway Street and the easterly line of Taft Avenue at 134.50 feet; at the intersection of the northerly line of Midway Street and the westerly line of Linda Rosa Avenue at 153.00 feet; at the intersection of the southerly line of Midway Street and the westerly line of Linda Rosa Avenue at 155.00 feet; at the intersection of the easterly line of Linda Rosa Avenue with the easterly prolongation of the northerly line of Midway Street at 155.00 feet; at the intersection of the easterly line of Linda Rosa Avenue with the easterly prolongation of the southerly line of Midway Street at 157.00 feet;

Section 2. That the grade of COLIMA STREET, between the easterly line of Electric Avenue and the easterly line of Linda Rosa Avenue, be, and the same is hereby established as follows:

At the intersection of the northerly line of Colima Street and the easterly line of Electric Avenue the grade to remain at 81.00 feet, at the intersection of the southerly line of Colima Street and the easterly line of Electric Avenue the grade to remain at 80.50 feet; at the intersection of the northerly line of Colima Street and the westerly line of Beaumont Avenue establish the grade at 91.00 feet; at the intersection of the northerly line of Colima Street and the easterly line of Beaumont Avenue at 93.00 feet; at the intersection of the southerly line of Colima Street and the westerly line of Beaumont Avenue at 91.50 feet; at the intersection of the southerly line of Colima Street and the easterly line of Beaumont Avenue at 93.00 feet; at the intersection of the northerly line of Colima Street and the westerly line of Waverly Avenue at 104.50 feet; at the intersection of the northerly line of Colima Street and the easterly line of Waverly Avenue at 106.50 feet; at the intersection of the southerly line of Colima Street and the westerly line of Waverly Avenue at 105.50 feet; at the intersed tion of the southerly line of Colima Street and the easterly line of Waverly Avenue at 107.00 feet; at the intersection of the northerly line of Colima Street and the westerly line of Bellevue Avenue at 118.00 feet; at the intersection of the northerly line of Colima Street and the easterly line of Bellevue Avenue at 120.00 feet; at the intersection of the southerly line of Colima Street and the westerly line of Bellevue Avenue at 121.00 feet; at the intersection of the southerly line of Colima Street and the easterly line of Bellevue Avenue at 123.00 feet; at a point on the southerly line of Colima Street distant 232.18 feet easterly from the easterly line of Bellevue Avenue at 144.00 feet; at the intersection of the northerly line of Colima Street and the westerly line of Taft Avenue at 145.00 feet; at the intersection of the northerly line of Colima Street and the easterly line of Taft Avenue at 147.00 feet; at the intersection of the southerly line of Colima Street and the westerly line of Orocker Street at 157:00 feet; at the intersection of the southerly line of Colima Street and the easterly line of Crocker Street at 159.50 feet; at the intersection of the northerly line of Colima Street and the westerly line of Linda Rosa Avenue at 164.00 feet; at the intersection of the southerly line of Colima Street and the easterly line of Linda Rosa Avenue at 169.50 feet; at the intersection of the easterly line of Linda Rosa Avenue and the easterly prolongation of the northerly line of Colima Street at 166.00 feet:

Section 3. And the grades of said streets between the points hereinbefore mentioned shall have a uniform ascent and descent; all of said grade elevations to be above the datum line of levels as fixed by Ordinance No. 3950 of the Ordinances of the City of San Diego, California.

Section 4. This Ordinance shall take effect and be in force immediately upon its passage and approval.

Passed and adopted by the Common Council of the City of San Diego, California, this

7th day of September 1926, by the following vote, to-wit: AYES --- Councilmen Heilbron, Held, and Stewart. NOES---None ABSENT-Councilmen Bruschi and Maire and signed in open session thereof by the President of said Common Council, this 7th day of September 1926. DON M. STEWART President Pro Tempore of the Common Council of the City of San Diego, California. I HEREBY CERTIFY that the foregoing ordinance was by a two-thirds vote of all the members of the said Common Council, present, put on its final passage at its first reading, this 7th day of September 1926. ALLEN H. WRIGHT City Clerk of the City of San Diego, California, and Ex-Officio Clerk of the Common Council of the said City of San Diego. By FRED W. SICK, Deputy. (SEAL) I HEREBY APPROVE the foregoing ordinance this 7th day of September 1926. (SEAL) Attest: JOHN L. BACON ALLEN H. WRIGHT Mayor of the City of San Diego, California. City Clerk of the City of San Diego, California. By FRED W. SICK, Deputy.

ORDINANCE NO. 10691

AN ORDINANCE ESTABLISHING THE GRADES OF THE FOLLOWING

STREETS, IN THE CITY OF SAN DIEGO, CALIFORNIA, TO-WIT:

BELLEVUE AVENUE, between the northerly line of Bird Rock City by the Sea and the southerly line of Forward Street; WAVERLY AVENUE, between the northerly line of Bird Rock City by the Sea and the southerly line of Forward Street; BEAUMONT AVENUE, between the northerly line of Bird Rock City by the Sea and the southerly line of Forward Street; ELECTRIC AVENUE, between the northerly line of Bird Rock City by the Sea and the northerly line of Forward Street; CHELSEA AVENUE, between the northerly line of Bird Rock City by the Sea and the northerly line of Forward Street; BIRD ROCK AVENUE, between the easterly line of Bellevue Avenue and the easterly line of Sea Rose Place; ABALONE PLACE, for its entire length in the Resubdivision of a portion of Bird Rock City by the Sea; DOLPHIN PLACE, for its entire length in the Resubdivision of a portion of Bird Rock City by the Sea; BE IT ORDAINED by the Common Council of the City of San Diego, California, as follows: Section 1. That the grade of Bellevue Avenue, between the northerly line of Bird Rock City by the Sea and the southerly line of Forward Street, be, and the same is hereby established as follows: At the intersection of the easterly line of Bellevue Avenue and the northerly line of Bird Rock City by the Sea establish the grade at 147.50 feet, at the intersection of the westerly line of Bellevne Avenue and the northerly line of Bird Rock City by the Sea establish the grade at 146.50 feet, at a point on the easterly line of Bellevue Avenue distant 45 feet southerly from the northerly line of Bird Rock City by the Sea at 149.48 feet; at a point on the easterly line of Bellevue Avenue distant 20 feet southerly from the last named point at 150.22 feet, at a point on the easterly line of Bellevue Avenue distant 20 feet southerly from the last named point at 150.66 feet; at a point on the easterly line of Bellevue Avenue distant 20 feet southerly from the last named point at 150.82 feet; a point on the easterly line of Bellevue Avenue distant 20 feet southerly from the last named point at 150.70 feet; at a point on the easterly line of Bellevue Avenue distant 20 feet southerly from the last named point at 150.28 feet; at a point on the easterly line of Bellevue Avenue distant 20 southerly from the last named point at 149.58 feet; at a point on the easterly line of Bellevue Avenue distant 20 feet southerly from the last named point at 148.60 feet; at a point on the easterly line of Bellevue Avenue distant 20 feet southerly from the last named point at 147.31 feet; at a point on the easterly line of Bellevue Avenue distant 100 feet southerly from the last named point at 140.19 feet; at a point on the easterly line of Bellevue Avenue distant 20 feet southerly from the last named point at 138.85 feet; at a point on the easterly line of Bellevue Avenue distant 20 feet southerly from the last named point at 137.68 feet; at a point on the easterly line of Bellevue Avenue distant 20 feet southerly from the last named point at 136.67 feet; at a point on the easterly line of Bellevue Avenue distant 20 feet southerly from the last named point at 135.83 feet; at a point on the easterly line of Bellevue Avenue distant 20 feet southerly from the last named point at 135.15 feet; at a point on the easterly line of Bellevue Avenue distant 20 feet southerly from the last named point at 134.64 feet; at a point on the easterly line of Bellevue Avenue distant 20 feet southerly from the last named point at 134.30 feet; at a point on the easterly line of Bellevue Avenue distant 20 feet southerly from the last named point at 134.13 feet;

At a point on the westerly line of Bellevue Avenue distant 60 feet southerly from the northerly line of Bird Rock City by the Sea at 148.86 feet; at a point on the westerly line of Bellevue Avenue distant 20 feet southerly from the last named point at 149.56 feet; at a point on the westerly line of Bellevue Avenue distant 20 feet southerly from the last named point at 149.88 feet; at a point on the westerly line of Bellevue Avenue distant 20 feet southerly from the last named point at 149.97 feet; at a point on the westerly line of Bellevue Avenue 20 feet southerly from the last named point at 149.79 feet; at a point on the westerly line of Bellevue Avenue distant 20 feet southerly from the last named point at 149.34 feet; at a point on the westerly line of Bellevue Avenue distant 20 feet southerly from the last named point at 148.60 feet; at a point on the westerly line of Bellevue Avenue distant 20 feet southerly from the last named point at 147.70 feet; at a point on the westerly line of Bellevue Avenue distant 20 feet southerly from the last named point at 146.30 feet; at a point on the westerly lineof Bellevue Avenue distant 100 feet southerly from the last named point at 139.19 feet; at a point on the westerly line of Bellevue Avenue distant 20 feet southerly from the last named point at 137.85 feet; at a point on the westerly line of Bellevue Avenue distant 20 feet southerly from the last named point at 156.68 feet; at a point on the westerly line of Bellevue Avenue distant 20 feet southerly from the last named point at 135.66 feet; at a point on the westerly line of Bellevue Avenue distant 20 feet southerly from the last named point at 134.82 feet; at a point on the westerly line of Bellevue Avenue distant 20 feet southerly from the last named point at 134.15 feet; at a point on the westerly line of Bellevue Avenue distant 20 feet southerly from the last named point at 133.63 feet; at a point on the westerly line of Bellevue Avenue distant 20 feet southerly from the last named point at 133.28 feet; at a point on the westerly line of Bellevue Avenue distant 20 feet southerly from the last named point at 133.10 feet; At the intersection of Bellevue Avenue with Bird Rock Avenue: at the northeasterly corner at 133.50'; at the southeasterly corner at 135 feet; at the southwesterly corner at 134.00 feet; at the northwesterly corner at 132.50 feet; at a point on the easterly line of Bellevue Avenue distant 100 feet southerly from the southerly line of Bird Rock Avenue at 140.94 feet; at a point on the easterly line of Bellevue Avenue distant 20 feet southerly from the last named point at 142.00 feet; at a point on the easterly line of Bellevue Avenue distant 20 feet southerly from the last named point at 142.90 feet; at a point on the easterly line of Bellevue Avenue distant 20 feet southerly from the last named point at 143.51'; at a point on the easterly line of Bellevue Avenue distant 20 feet southerly from the last named point at 144.04 feet; at a point on the easterly line of Belle vue Avenue distant 20 feet southerly from the last named point at 144.39 feet; at a point on the easterly line of Bellevue Avenue distant 20 feet southerly from the last named point at 144.54 feet; at a point on the easterly line of Bellevue Avenue distant 20 feet southerly from the last named point at 144.53 feet; at a point on the easterly line of Bellevue Avenue distant 20 feet southerly from the last named point at 144.32 feet; at a point on the easterly line of Bellevue Avenue distant 200 feet southerly from the last named point at 141.38 feet; at a point on the easterly line of Bellevue Avenue distant 20 feet southerly from the last named point at 141.04 feet; at a point on the easterly line of Bellevue Avenue distant 20 feet southerly from the last named point at 140.54 feet; at a point on the easterly line of Bellevue Avenue distant 20 feet southerly from the last named point at 139194 feet; at a point or the easterly line of Belle vue Avenue distant 20 feet southerly from the last named point at

139.22 feet; at a point on the easterly line of Bellevue Avenue distant 20 feet southerly from the last named point at 138.36 feet; at a point on the easterly line of Bellevue Avenue distant 20 feet southerly from the last named point at 137.39 feet;

At a point on the westerly line of Bellevue Avenue distant 115 feet southerly from the southerly line of Bird Rock Avenue at 140.30 feet; at a point on the westerly line of Bellevue Avenue distant 20 feet southerly from the last named point at 141.29 feet; at a point on the westerly line of Bellevue Avenue distant 20 feet southerly from the last named point at 142.11 feet; at a point on the westerly line of Bellevue Avenue distant 20 feet southerly from the last named point at 142.65 feet; at a point on the westerly line of Bellevue Avenue distant 20 feet southerly from the last named point at 143.13 feet; at a point on the westerly line of Bellevue Avenue distant 20 feet southerly from the last named point at 143.44 feet; at a point on the westerly line of Bellevue Avenue distant 20 feet southerly from the last named point at 143.57 feet; at a point on the westerly line of Bellevue Avenue distant 20 feet southerly from the last named point at 143.53 feet; at a point on the westerly line of Bellevue Avenue distant 20 feet southerly from the last named point at 143.32 feet; at a point on the westerly line of Bellevue Avenue distant 200 feet southerly from the last named point at 140.38 feet; at a point on the westerly line of Bellevue Avenue distant 20 feet southerly from the last named point at 140.02 feet; at a point on the westerly line of Bellevue Avenue distant 20Asoutherly from the last named point at 139.54 feet; at a point on the westerly line of Bellevue Avenue distant 20 feet southerly from the last named point at 138.87 feet; at a point on the westerly line of Bellevue Avenue distant 20 feet southerly from the last named point at 138.08 feet; at a point on the westerly line of Bellevue Avenue distant 20 feet southerly from the last named point at 137.15 feet; at a point on the westerly line of Eellevue Avenue distant 20 feet southerly from the last named point at 136.08 feet;

At the intersection of the westerly line of Bellevue Avenue and the northerly line of Forward Street at 131.00 feet; at the intersection of the easterly line of Bellevue Avenue and the northerly line of Forward Street at 132.00 feet; at the intersection of the easterly line of Bellevue Avenue and the southerly line of Forward Street at 134.50 feet; at the intersection of the westerly line of Bellevue Avenue and the southerly line of Forward Street at 133.50 feet;

Section 2. That the grade of Waverly Avenue in the City of San Diego, California, between the northerly line of Bird Rock City by the Sea and the Southerly line of Forward Street, be, and the same is hereby established as follows:

At the intersection of the northerly line of Bird Rock City by the Sea and the easterly line of Wavery Avenue establish the grade at 110.00 feet; at the intersection of the northerly line of Bird Rock City by the Sea and the westerly line of Waverly Avenue at 109.00 feet; at a point on the easterly line of Waverly Avenue distant 225 feet southerly from the northerly line of Bird Rock City by the Sea at 111.58 feet; at a point on the easterly line of Waverly Avenue distant 20 feet southerly from the last described point at 111.74 feet; at a point on the easterly line of Waverly Avenue distant 20 feet southerly from the last described point at 111.94 feet; at a point on the easterly line of Waverly Avenue distant 20 feet southerly from the last named point at 112.18 feet; at a point on the easterly line of Waverly Avenue distant 20 feet southerly from the last named point at 112.46 feet; at a point on the easterly line of Waverly Avenue distant 20 feet southerly from the last named point at 112.78 feet; at a point on the easterly line of Waverly from the last named point at 113.14 feet;

At a point on the westerly line of Waverly Avenue distant 240 feet southerly from the northerly line of Bird Rock City by the Sea at 110.60 feet; at a point on the westerly line of Waverly Avenue distant 20 feet southerly from the last named point at 110.75 feet; at a point on the westerly line of Waverly Avenue distant 20 feet southerly from the last named point at 110.96 feet; at a point on the westerly line of Waverly Avenue distant 20 feet southerly from the last named point at 111.20 feet; at a point on the westerly line of Waverly ly Avenue distant 20 feet southerly from the last named point at 111.48 feet; at a point on the westerly line of Waverly Avenue distant 20 feet southerly from the last named point at 111.83 feet; at a point on the westerly line of Waverly Avenue distant 20 feet last named point at 112.20 feet;

At the intersection of Bird Rock Avenue and Waverly Avenue at the northwest corner at 118.00 feet; at the northeast corner at 119.00 feet; at the southeast corner at 118.00 feet; at the southwest corner at 117.00 feet;

At a point on the easterly line of Waverly Avenue distant 285 feet southerly from the southerly line of Bird Rock Avenue at 124.37 feet; at a point on the easterly line of Waverly Avenue distant 20 feet southerly from the last named point at 124.70 feet; at a point on the easterly line of Waverly Avenue distant 20 feet southerly from the last named point at 124.91 feet; at a point on the easterly line of Waverly Avenue distant 20 feet southerly from the last named point at 125.03 feet; at a point on the easterly line of Waverly Avenue distant 20 feet southerly from the last named point at 125.04 feet; at a point on the easterly line of Waverly Avenue distant 20 feet southerly from the last named point at 124.95 feet; at a point on the easterly line of Waverly Avenue distant 20 feet southerly from the last named boint at 124.75 feet; At a point on the westerly line of Waverly Avenue distant 300 feet southerly from the southerly line of Bird Rock Avenue at 123.42 feet; at a point on the westerly line of Waverly Avenue distant 20 feet southerly from the last named point at 123.93 feet; at a point on the westerly line of Waverly Avenue distant 20 feet southerly from the last named point at 124.04 feet; at a point on the westerly line of Waverly Avenue distant 20 feet southerly from the last named point 124.05 feet; at a point on the westerly line of Waverly Avenue distant 20 feet southerly from the last named point at 123.95 feet; at a point on the westerly line of Waverly Avenue distant 20 feet southerly from the last named point at 123.75 feet; at a point on the westerly line of Waverly Avenue distant 140 feet southerly from the last named point at 122.00 feet; at a point on the easterly line of Waverly Avenue distant 545 feet southerly from the southerly line of Bird Rock Avenue at 123.00 feet; At the intersection of the easterly line of Waverly Avenue with the northerly line of Forward Street at 120.00 feet; at the intersection of the westerly line of Waverly Avenue with the northerly line of Forward Street at 119.00 feet; at the intersection of the westerly line of Waverly Avenue with the southerly line of Forward Street at 122.50 feet; at the intersection of the easterly line of Waverly Avenue with the southerly line of Forward Street at 123.50 feet.

 $\underline{39}$

Section 3. That the grade of Beaumont Avenue between the northerly line of Bira Rock City by the Sea and the southerly line of Forward Street, be, and the same is hereby established as follows:

At the intersection of the easterly line of Beaumont Avenue with the northerly line of Bird Rock City by the Sea establish the grade at 92.50 feet; at the intersection of the westerly line of Beaumont Avenue with the northerly line of Bird Rock City by the Sea at 91.50 feet; at the intersection of Beaumont Avenue with Bird Rock Avenue; at the northeast corner at 100.00 feet; at the southeast corner at 101.00 feet; at the southwest corner at 100.00 feet; at the northwest corner at 99.00 feet;

At a point on the easterly line of Beaumont Avenue distant 125 feet southerly from the southerly line of Bird Rock Avenue at 104.40 feet; of the easterly line of Beaumont Avenue with the southerly line of Forward Strest at 105.00 feet; at the intersection of the westerly line of Beaumont Avenue with the southerly line of Forward Street at 104.50 feet; at the intersection of the westerly line of Beaumont Avenue with the northerly line of Forward Street at 103.00 feet;

4()

Section 4. That the grade of Electric Avenue, between the northerly line of Bird Rock City by the Sea and the northerly line of Forward Street, be, and the same is hereby established as follows:

At the intersection of the easterly line of Electric Avenue with the northerly line of Bird Rock City by the Sea establish the grade at 87.00 feet; at the intersection of the westerly line of Electric Avenue with the northerly line of Bird Rock City by the Sea at 86.00 feet; at the intersection of Electric Avenue with Bird Rock Avenue, at the northeast corner at 88.00 feet; at the southeast corner at 88.00 feet; at the southwest corner at 87.00 feet; at the northwest corner at 87.00 feet;

At the intersection of the easterly line of Electric Avenue with the northerly line of Forward Street the grade to remain at 89.00 feet; at the intersection of the westerly line of Electric Avenue with the northerly line of Forward Street, the grade to remain at 88.00 feet.

Section 5. That the grade of ^Chelsea Avenue, between the northerly line of Bird Rock City by the Sea and the northerly line of Forward Street, be, and the same is hereby established as follows:

At the intersection of the westerly line of Chelsea Avenue and the northerly line of Bird Rock City by the Sea establish the grade at 62.00 feet; at the intersection of the easterly line of Chelsea Avenue and the Northerly line of Bird Rock City by the Sea at 63.00; at the intersection of the westerly line of Chelsea Avenue with the northerly line of Dolphin Place at 64.50 feet; at the intersection of the westerly line of Chelsea Avenue with the southerly line of Dolphin Place at 65.00 feet; at the intersection of the westerly line of Chelsea Avenue with the northerly line of Abalone Place at 66.50 feet; at the intersection of the westerly line of Chelsea Avenue with the southerly line of Abalone Place at 67.00 feet; at a point on the easterly line of Chelsea Avenue distant 280.11 feet southerly from the northerly line of Bird Rock City by the Sea at 67.50 feet; at a point on the easter ly line of Beaumont Avenue distant 20 feet southerly from the last named point at 104.90 feet; at a point on the easterly line of Beaumont Avenue distant 20 feet southerly from the last named point at 105.27 feet; at a point on the easterly line of Beaumont Avenue distant 20 feet southerly from the last named point at 105.54 feet; at a point on the easterly line of Beaumont Avenue distant 20 feet southerly from the last named point at 105.69 feet; at a point on the easterly line of Beaumont Avenue distant 200 feet southerly from the last name point at 106.61 feet; at a point on the easterly line of Beaumont Avenue distant 20 feet southerly from the last named point at 106.66 feet; at a point on the easterly line of Beau-mont Avenue distant 20 feet southerly from the last named point at 106.64 feet; at a point on the easterly line of Beaumont Avenue distant 20 feet southerly from the last named point at 106.51 feet; at a point on the easterly line of Beaumont Avenue distant 20 feet southerly from the last named point at 106.34 feet;

At a point on the westerly side of Beaumont Avenue distant 140 feet southerly from the southerly line of Bird Rock Avenue at 103.40 feet; at a point on the westerly line of Beaumont Avenue distant 20 feet southerly from the last named point at 103.94 feet; at a point on the westerly line of Beaumont Avenue distant 20 feet southerly from the last named point at 104.30 feet; at a point on the westerly line of Beaumont Avenue distant 20 feet southerly from the last named point at 104.54 feet; at a point on the westerly line of Beaumont Avenue distant 20 feet southerly from the last named point at 104.69 feet; at a point on the westerly line of Beaumont Avenue distant 200 feet southerly from the last named point at 105.61 feet; at a point on the westerly line of Beaumont Avenue distant 20 feet southerly from the last named point at 105.66 feet; at a point on the westerly line of Beaumont Avenue distant 20 feet southerly from the last named point at 105.61 feet; at a point on the westerly line of Beaumont Avenue distant 200 feet; at a point on the westerly from the last named point at 105.66 feet; at a point on the westerly line of Beaumont Avenue distant 20 feet southerly from the last named point at 105.65 feet; at a point on the westerly line of Beaumont Avenue distant 20 feet southerly from the last named point at 105.50 feet; at a point on the westerly line of Beaumont Avenue distant 20 feet southerly from the last named point at 105.30 feet;

At the intersection of the easterly line of Beaumont Avenue and the northerly line of Forward Street at 104.00 feet; at the intersection of at the intersection of Chelsea Avenue with Bird Rock Avenue; at the northeast corner at 71.00 feet; at the southeast corner at 71.50 feet; at the southwest corner at 70.50 feet; at the northwest corner at 70.00 feet at the intersection of the westerly line of Chelsea Avenue with the northerly line of Abalone Place lying southerly from Bird Rock Avenue at 71.50 feet; at the intersection of the souther ly line of Abalone Place lying southerly from Bird Rock Avenue and the westerly line of Chel sea Avenue at 771.00 feet; at the intersection of the westerly line of Chelsea Avenue and the northerly line of Dolphin Place lying southerly of Bird Rock Avenue at 67.00 feet; at the in tersection of the westerly line of Chelsea Avenue and the southerly line of Dolphin Place lying southerly of Bird Rock Avenue at 66.00 feet; at a point on the westerly line of Chelea Avenue distant 124.83 feet southerly from the southerly line of last described Dolphin Place at 65.50 feet; at a point on the easterly line of Chelsea Avenue distant 236.05 feet southerly from the southerly line of Bird Hock Avenue at 72.50 feet; at a point on the easterly line of Chelsea Avenue distant 41.14 feet southerly from the last named point at 72.00 feet; at a point on the easterly line of Chelsea Avenue distant 151.14 feet southerly from the last named point at 66.50 feet; at a point on the easterly line of Chelsea Avenue distant 124.83 feet southerly from the last named point at 64.15 feet; At the intersection of the easterly line of Chelsea Avenue with the northerly line of Forward Street the grade to remain at 64.00 feet; at the intersection of the westerly line of Chelsea Avenue with the northerly line of Forward Street the grade to remain at 63.00 feet. Section No. 6. That the grade of Bird Rock Avenue, between the easterly line of Bellevue Avenue and the easterly line of Sea Rose Place, be, and the same is hereby established as follows: At the intersection of the southerly line of Bird Rock Avenue and the easterly line of Sea Rose Place establish the grade at 24.50 feet; at the intersection of the northerly line of Bird Rock Avenue and the easterly line of Sea Rose Place at 25.00 feet; at the inter section of Bird Rock Avenue with Dolphin Place at the northwest corner at 27.50 feet; at the northeast corner at 28.50 feet; at the southeast corner at 28.50 feet; at the southwest corner at 27.50 feet; at the intersection of Bird Rock Avenue with Abalone Place at the northwest corner at 35.00 feet; at the northeast corner at 36.50 feet; at the southeast corner at 37.50 feet; at the southwest corner at 35.00 feet; At a point on the northerly line of Bird Rock Avenue distant 180 feet easterly from the easterly line of Abalone Place at 62.64 feet; at a point on the northerly line of Bird Rock Avenue distant 20 feet easterly from the last named point at 65.33 feet; at a point on the northerly line of Bird Rock Avenue distant 20 feet easterly from the last named point at 67.63 feet; at a point on the southerly line of Bird Rock Avenue distant 16 feet easterly from the easterly line of Abalone Place at 62.64 feet; at a point on the southerly line of Bird Rock Avenue distant 20 feet easterly from the last named point at 65.28 feet; at a point on the southerly line of Bird Rock Avenue distant 20 feet easterly from the last named point at 67.41 feet; at a point on the southerly line of Bird Rock Avenue distant 20 feet easterly from the last named point at 69.01 feet;

-- **F**

ţ,

At the intersection of Bird Rock Avenue with Chelsea Avenue; at the northwest corner at 69.50 feet; at the northeast corner at 71.50 feet; at the southeast corner at 72.00 feet; at the southwest corner at 70.00 feet;

At the intersection of Bird Rock Avenue with La Jolla Boulevard at the northwest corner at 79.30 feet; at the northeast corner at 79.80 feet; at the southeast corner at 79.05 feet; at the southwest corner at 78.55 feet;

At a point on the northerly line of Bird Rock Avenue distant 140 feet easterly from the easterly line of La Jolla Boulevard at 82.00 feet; at a point on the southerly line of Bird Rock Avenue distant 125 feet easterly from the easterly line of La Jolla Boulevard at 82.00 feet; at the intersection of Dird Rock Avenue with Electric Avenue at the northwest corner at 86.25 feet; at the northeast corner at 88.50 feet; at the southeast corner at 88.50 feet; at the southwest corner at 86.25 feet;

At the intersection of ^Bird Rock Avenue with Beaumont Avenue, at the northwest corner at 98.50 feet; at the northwast corner at 100.50 feet; at the southeast corner at 101.50 feet; at the southwest corner at 99.50 feet;

At the intersection of Bird Rock Avenue, with Waverly Avenue, at the northwest corner at 116.50 feet; at the northeast corner at 118.50 feet; at the southeast corner at 119.50 feet; at the southwest corner at 117.50 feet;

At the intersection of Bird Rock Avenue with Bellevue Avenue, at the northwest corner at 132.50 feet; at the northeast corner at 135.00 feet; at the southeast corner at 136.00 feet; at the southwest corner at 133.00 feet.

Section 7. That the grade of Abalone Place, for its entire length in the Resubdivision of a portion of Bird fock City by the Sea, be, and the same is hereby established as follows:

At the intersection of the southerly line of Abalone Place lying south of Bird Rock Avenue with the westerly line of Chelsea Avenue establish the grade at 71.00 feet; at the intersection of the northerly line of Abalone Place lying south of Bird Rock Avenue with the westerly line of Chelsea Avenue at 71.50 feet;

At a point on the southerly line of Abalone Place lying south of Bird Hock Avenue distant 124.6 feet westerly from the westerly line of Chelsea Avenue at 63.50 feet; at a point on the southerly line of Abalone Place distant 164.96 feet westerly from the last named point at 44.06 feet; at a point on the southerly line of Abalone Place distant 20 feet westerly from the last named point at 41.89 feet;

At the intersection of the westerly line of Abalone Place with the southerly line of Coral Lane at 41.40 feet;

At the intersection of the westerly line of Abalone Place with the northerly line of Coral Lane at 39.65 feet;

At a point on the westerly line of Abalone Place distant 15.99 feet northerly from the northerly line of Coral Lane at 38.64 feet; at a point on the westerly line of Abalone Place distant 20 feet northerly from the last named point at 37.55 feet; at a point on the westerly line of Abalone Place distant 20 feet northerly from the last named point at 36.84 feet; at a point on the westerly line of Abalone Place distant 20 feet northerly from the last named point at 36.49 feet; at a point on the northerly line of Abalone Place distant 114.90 feet westerly from the westerly line of Chelsea Avenue at 63.00 feet; at a point on the northerly line of Abalone Place distant 119.98 feet westerly from the last named point at 46.00 feet; at a point on the easterly line of Abalone Place distant 20 feet northerly from the last named point at 43.40 feet; at a point on the easterly line of Abalone Place distant 20 feet northerly from the last named point at 41.24 feet; at a point on the easterly line of Abalone Place distant 20 feet northerly from the last named point at 38.27 feet; at a point on the easterly line of Abalone Place distant 20 feet northerly from the last named point at 37.47 feet; at a point on the easterly line of Abalone Place distant 20 feet northerly from the last named point at 37.12 feet;

At the intersection of Abalone Place with Bird Rock Avenue; at the southwest corner at 35.50 feet; at the northwest corner at 35.50 feet; at the northeast corner at 36.50 feet; at the southeast corner at 36.50 feet;

At a point on the easterly line of Abalone Place distant 108.53 feet northerly from the northerly line of Bird Rock Avenue at 37.47 feet; at a point on the easterly line of Abalone Place distant 20 feet northerly from the last named point at 37.86 feet; at a point on the easterly line of Abalone Place distant 20 feet northerly from the last named point at 38.66 feet; at a point on the easterly line of Abalone Place distant 20 feet northerly from the last named point at 39.87 feet; at a point on the southerly line of Abalone Place distant 20 feet easterly from the last named point at 41.50 feet; at a point on the southerly line of Abalone Place distant 20 feet easterly from the last named point at 43.55 feet; at a point on the southerly line of Abalone Place distant 20 feet easterly from the last named point at 43.55 feet; at a point on the southerly line of Abalone Place distant 20 feet easterly from the last named point at 46.01 feet;

At a point on the westerly line of Abalone Place distant 113.76 feet northerly from

the northerly line of Bird Rock Avenue at 36.48 feet; at a point on the westerly line of Abalone Place distant 20 feet northerly from the last named point at 36.82 feet;

At the intersection of the westerly line of Abalone Place with the southerly line of Moss Lane at 37.10 feet; at the intersection of the westerly line of Abalone Place with the northerly line of Moss Lane at 38.01 feet; at a point on the westerly line of Abalone Place distant 10.09 feet northerly from the northerly line of Moss Lane at 38.52 feet; at a point on the westerly line of Abalone Place distant 20 feet northerly from the last named point at 39.89 feet; at a point on the westerly line of Abalone Place distant 20 feet northerly from the last named point at 41.58 feet; at a point on the westerly line of Abalone Place distant 20 feet northerly from the last named point at 43.61 feet;

At the intersection of the southerly line of Abalone Place lying north of Bird Rock Avenue with the westerly line of Chelsea Avenue at 65.50 feet; at the intersection of the northerly line of Abalone Place lying north of Bird Rock Avenue with the westerly line of Chelsea Avenue at 65.00 feet.

Section 8. That the grade of Dolphin Place, for its entire length in the Resubdivision of a portion of Bird Rock City by the Sea, be, and the same is hereby established as fcllows:

At the intersection of the southerly line of Dolphin Place lying southerly of Bird Rock Avenue and the westerly line of Chelsea Avenue at 66.00 feet; at the intersection of the northerly line of Dolphin Place, lying souther of Bird Rock Avenue and the westerly line of Chelsea Avenue at 67.00 feet;

At a point on the southerly line of Dolphin Place distant 55 feet westerly from the westerly line of Chelsea Avenue at 63.13 feet; at a point on the southerly line of Dolphin Place distant 20 feet westerly from the last named point at 62.00 feet; at a point on the southerly line of Dolphin Place distant 20 feet westerly from the last named point at 60.66 feet; at a point on the southerly line of Dolphin Place distant 20 feet westerly from the last named point at 59.14 feet; at a point on the southerly line of Dolphin Place distant 20 feet westerly from the last named point at 57.44 feet; at a point on the southerly line of Dolphin Place distant 20 feet westerly from the last named point at 55.53 feet; at a point on the southerly line of Dolphine Place distant 20 feet westerly from the last named point at 53.45 feet; at a point on the southerly line of Dolphin Place distant 108.17 feet westerly from the last named point at 41.60 feet; at a point on the southerly line of Dolphin Place distant 20 feet westerly from the last named point at 39.57 feet; at a point on the southerly line of Dolphin Place distant 20 feet westerly from the last named point at 37.76 feet; at a point on the southerly line of Dolphin Place distant 20 feet westerly from the last named point at 36.16 feet; at a point on the southerly line of Dolphin Place distant 20 feet westerly from the last named point at 34.82 feet; at a point on the southerly line of Dolphin Place distant 20 feet westerly from the last named point at 33.71 feet; at a point on the southerly line of Dolphin Place distant 20 feet westerly from the last named point at 32.84 feet; at a point on the southerly line of Dolphin Place, distant 20 feet westerly from the last named point at 32.16 feet;

At the intersection of Dolphin Place with Coral Lane; at the most southerly corner at 31.68 feet; at the most westerly corner at 31.42 feet; at the most northerly corner at 31.40 feet; at the most easterly corner at 31.65 feet;

At a point on the southerly line of Dolphin Place distant 100.80 feet westerly from the westerly line of Coral Lane at 30.00 feet;

At a point on the northerly line of Dolphin Place lying south of ^Bird Rock Avenue distant 45.50 feet westerly from the westerly line of Chelsea Avenue at 64.20 feet: at a point on the northerly line of Dolphin Place distant 20 feet westerly from the last named point at 62.84 feet; at a point on the northerly line of Dolphin Place distant 20 feet westerly from the last named point at 61.27 feet; at a point on the northerly line of Dolphin Place distant 20 feet westerly from the last named point at 59.46 feet; at a point on the northerly line of Dolphin Place distant 20 feet westerly from the last named point at 57.41 feet; at a point on the northerly line of Dolphin Place distant 20 feet westerly from the last named point at 55.14 feet; at a point on the northerly line of Dolphin Place distant 20 feet westerly from the last named point at 52.62 feet; at a point on the northerly line of Dolphin Place distant 75.71 feet westerly from the last named point at 42.68 feet; at a point on the northerly line of Dolphin Place distant 20 feet westerly from the last named point at 40.22 feet; at a point on the northerly line of Dolphin Place distant 20 feet westerly from the last named point at 38.07 feet; at a point on the northerly line of Dolphin Place distant 20 feet westerly from the last named point at 36.24 feet; at a point on the northerly line of Dolphin Place distant 20 feet westerly from the last named point at 34.73 feet; at a point on the northerly line of Dolphin Place distant 20 feet westerly from the last named point at 33.55 feet; at a point on the northerly line of Dolphin Place distant 20 feet westerly from the last named point at 52.65 feet; at a point on the northerly line of Dolphin Place distant 20 feet westerly from the last named point at 32.12 feet; at a point on the northerly line of Dolphin Place distant 106.23 feet westerly from the westerly line of Coral Lane at 30.00 feet;

At the intersection of Dolphin Place with Bird Rock Avenue; at the southwest corner at 27.50 feet; at the northwest corner at 27.50 feet; at the northeast corner at 28.50 feet; at the southeast corner at 28.50 feet; at the intersection of Dolphin Place with Moss Lane; at the most westerly corner at 30.74 feet; at the most northerly corner at 31.08 feet; at the most easterly corner at 31.12 feet; at the most southerly corner at 30.79 feet;

At a point on the northerly line of Dolphin Place distant 27.07 feet easterly from the easterly line of Moss Lane at 31.76 feet; at a point on the northerly line of Dolphin Place distant 20 feet easterly from the last named point at 32.44 feet; at a point on the northerly line of Dolphin Place distant 20 feet easterly from the last named point at 33.36 feet; at a point on the northerly line of Dolphin Place distant 20 feet easterly from the last named point at 34.52 feet; at a point on the northerly line of Dolphin Place distant 20 feet easterly from the last named point at 35.91 feet; at a point on the northerly line of Dolphin Place distant 20 feet easterly from the last named point at 37.55 feet; at a point on the northerly line of Dolphin Place distant 20 feet easterly from the last named point at 39.43 feet; at a point on the northerly line of Dolphin Place distant 20 feet easterly from the last named point at 41.54 feet; at a point on the northerly line of Dolphin Place distant 20 feet easterly from the last named point at 43.90 feet; at a point on the southerly line of Dolphin Place distant 27.07 feet easterly from the easterly line of Moss Lane at 31.64 feet; at a point on the southerly line of Dolphin Place distant 20 feet easterly from the last named point at 32.25 feet; at a point on the southerly line of Dolphin Place distant 20 feet easterly from the last named point at 33.13 feet; at a point on the southerly line of Dolphin Place distant 20 feet easterly from the last named point at 34.31 feet; at a point on the southerly line of Dolphin Place distant 20 feet easterly from the last named point at 35.76 feet; at a point on the southerly line of Dolphin Place distant 20 feet easterly from the last named point at 37.49 feet; at a point on the southerly line of Dolphin Place distant 20 feet easterly from the last named point at 39.51 feet; at a point on the southerly line of Dolphin Place distant 20 feet easterly from the last named point at 41.80 feet; at a point on the southerly line of Dolphin Place distant 20 feet easterly from the last named point at 44.36 feet:

At the intersection of the northerly line of Dolphin Place lying north of Bird Rocm kAvenue and the westerly line of Chelsea Avenue at 63.50 feet; at the intersection of the southerly line of Dolphin Place lying north of Bird Rock Avenue and the westerly line of Chelsea Avenue at 64.00 feet. Section 9. And the grades of said streets between the point hereinbefore mentioned shall have a uniform ascent and descent; all of said grade elevations to be above the datum line of levels as fixed by Ordinance No. 3950 of the Ordinances of said City. Section 10. This Ordinance to take effect and be in force immediately upon its passage and approval. Passed and adopted by the Common Council of the City of San Diego, California, this 7th day of September 1926, by the following vote, to-wit: AYES --- Councilmen Heilbron, Held and Stewart NOES---None ABSENT-Councilmen Bruschi and Maire and signed in open session thereof by the President of said Common Council, this 7th day of September 1926. DON M. STEWART President Pro Tempore of the Common Council of the City of San Diego, California. 1 HEREBY CERTIFY that the foregoing ordinance was by a two-thirds vote of all the members of the said Common Council, present, put on its final passage at its first reading, this 7th day of September 1926. ALLEN H. WRIGHT City Clerk of the City of San Diego, California, and Ex-Officio Clerk of the Common Council of the said City of San Diego. By FRED W. SICK, Deputy. (SEAL) I HEREBY APPROVE the foregoing ordinance this 7th day of September 1926. JOHN L. BACON (SEAL) Attest: Mayor of the City of San Diego, California. ALLEN H. WRIGHT City Clerk of the City of San Diego, California. By FRED W. SICK, Deputy.

0 R D I N A N C E . N O. 10692

43

AN ORDINANCE ESTABLISHING THE GRADES OF THE FOLLOWING

STREETS IN THE CITY OF SAN DIEGO, CALIFORNIA, TO-WIT:

EL CAJON AVENUE, between the west line of 56th Street and the east line of 58th Street produced north;

ADELAIDE AVENUE, between the east line of 56th Street and the west line of 58th Street;

MEADE AVENUE, between the east line of 56th Street and the east line of 58th Street;

56TH STREET, between the south line of Meade Avenue and the northerly line of El Cajon Avenue;

58TH STREET, between the south line of Meade Avenue and the southerly line of El Cajon Avenue;

BE IT ORDAINED by the Common Council of the City of San Diego, California, as follows:

Section 1. That the grade of El Cajon Avenue in the City of San Diego, California, between the west line of 56th Street and the east line of 58th Street, be, and the same is hereby established as follows:

At the intersection of the southerly line of El Cajon Avenue and the west line of 56th Street, establish the grade at 434.20 feet; at the intersection of the southerly line of El Cajon Avenue and the east line of 56th Street at 436.70 feet; at the intersection of the northerly line of El Cajon Avenue and the west line of 56th Street at 434.50; at the intersection of the northerly line of El Cajon Avenue and the west line of 56th Street at 434.70 feet; at 434.50; at the intersection of the northerly line of El Cajon Avenue and the east line of 56th Street at 437.00 feet;

At a point on the southerly line of El Cajon Avenue distant 495 feet easterly from the easterly line of 56th Street at 466.3 feet; at a point on the southerly line of El Cajon Avenue distant 50 feet easterly from the last named point at 468.90 feet; at a point on the northerly line of El Cajon Avenue distant 400 feet easterly from the easterly line of 56th Street at 466.50 feet; at a point on the northerly line of El Cajon Avenue distant 50 feet easterly from the last named point at 469.00 feet;

At the intersection of the southerly line of El Cajon Avenue and the west line of 58th Street at 471.00 feet; at the intersection of the southerly line of El Cajon Avenue and the east line of 58th Street at 472.40 feet; at the intersection of the northerly line of El Cajon Avenue and the northerly prolongation of the west line of 58th Street at 471.30 feet; at the intersection of the northerly line of El Cajon Avenue and the northerly prolongation of the east line of 58th Street at 472.7 feet;

Section 2. That the grade of Adelaide Avenue in the City of San Diego, California, between the east line of 56th Street and the west line of 58th Street, be, and the same is hereby established as follows:

At the intersection of the east line of 56th Street and the south line of Adelaide Avenue at 424.50 feet; at the intersection of the north line of Adelaide Avenue and the east line of 56th Street at 425.00 feet;

At a point on the south line of Adelaide Avenue distant 465.44 feet east of the east line of 56th Street at 451.83 feet; at a point on the south line of Adelaide Avenue distant 20 feet east of the last named point at 452.90 feet; at a point on the south line of Adelaide Avenue distant 20 feet east from the last named point at 453.80 feet; at a point on the north line of Adelaide Avenue distant 465.48 feet east of the east line of 56th Street at 452.83 feet; at a point on the north line of Adelaide Avenue distant 20 feet east of the last named point at 453.91 feet; at a point on the north line of Adelaide Avenue distant 20 feet east of the last named point at 454.80 feet;

At the intersection of the north line of Adelaide Avenue and the west line of 58th Street at 458.00 feet; at the intersection of the south line of Adelaide Avenue and the west line of 58th Street at 457.00 feet;

Section 3. That the grade of Meade Avenue in the City of San Diego, California, between the east line of 56th Street and the east line of 58th Street, be, and the same is hereby established as follows:

At the intersection of the north line of Meade Avenue and the east line of 56th Street establish the grade at 422.50 feet; at the intersection of the south line of Meade Avenue and the southerly prolongation of the east line of 56th Street at 422.00 feet; at the intersection of the south line of Meade Avenue and the east line of 56th Street at 422.00 feet;

At a point on the north line of Meade Avenue distant 145.74 feet east of the east line of 56th Street at 429.60 feet; at a point on the north line of Meade Avenue distant 20 feet east of the last named point at 430.39 feet; at a point on the north line of Meade Avenue distant 20 feet east of the last named point at 430.83 feet; at a point on the north line of Meade Avenue distant 20 feet east of the last named point at 430.90 feet; at a point on the north line of Meade Avenue distant 20 feet east of the last named point at 430.63 feet; at a point on the north line of Meade Avenue distant 20 feet east of the last named point at 429.98 feet; at a point on the north line of Meade Avenue distant 20 feet east of the last named point at 428.98 feet; at a point on the north line of Meade Avenue distant 20 feet east of the last named point at 427.62 feet; at a point on the north line of Meade Avenue distant 20 feet east of the last named point at 425.90 feet; at a point on the north line of Meade Avenue distant 80 feet east of the last named point at 418.30 feet; at a point on the north line of Meade Avenue distant 20 feet east of the last named point at 416.64 feet; at a point on the north line of Meade Avenue distant 20 feet east of the last named point at 415.31 feet; at a point on the north line of Meade Avenue distant 20 feet east of the last named point at 414.43 feet; at a point on the north line of Meade Avenue distant 20 feet east of the last named point at 413.94 feet; At a point on the south line of Meade Avenue distant 145.74 feet east from the south line of Meade Avenue and the southerly prolongation of the east line of 56th Street at 428.78 feet; at) a point on the south line of Meade Avenue distant 20 feet east of the last named point at 429.54 feet; at a point on the south line of Meade Avenue distant 20 feet east of the last named point at 429.94 feet; at a point on the south line of Meade Avenue distant 20 feet east of the last named point at 430.01 feet; at a point on the south line of Meade Avenue distant 20 feet east of the last named point at 429.72 feet; at a point on the south line of Meade Avenue distant 20 feet east of the last named point at 429.08 feet; at a point on the south line of Meade Avenue distant 20 feet east of the last named point at 428.10 feet; at a point on the south line of Meade Avenue distant 20 feet east of the last named point at 426.77 feet; at a point on the south line of Meade Avenue distant 20 feet east of the last named point at 424.90 feet; at a point on the south line of Meade Avenue distant 80 feet east of the last named point at 417735 feet; at a point on the south line of Meade Avenue distant 20 feet east of the last named point at 415.64 feet; at a point on the south line of Meade Avenue distant 20 feet east of the last named point at 414.81 feet: at a point on the south line of Meade Avenue distant 20 feet east of the last named point at 413.43 feet; at a point on the south line of Meade Avenue distant 20 feet east of the las named point at 412.94 feet:

At the intersection of the north line of Meade Avenue and the west line of 58th Street at 412.00 feet; at the intersection of the south line of Meade Avenue and the souther ly prolongation of the west line of 58th Street at 411.00 feet; at the intersection of the

north line of Meade Avenue and the east line of 58th Street at 411.00 feet; at the intersection of the south line of Meade Avenue and the southerly prolongation of the east line of 58th Street at 410.00 feet.

Section 4. That the grade of 56th Street in the City of San Diego, California, be tween the westerly prolongation of the south line of Meade Avenue and the northerly line of El Cajon Avenue, be, and the same is hereby established as follows:

At the intersection of the south line of Meade Avenue and the east line of 56th Street at 422.00 feet; at the intersection of the north line of Meade Avenue and the east line of 56th Street at 422.50 feet; at the intersection of the west line of 56th Street and the westerly prolongation of the south line of Meade Avenue at 421.50 feet; at the intersection of the west line of 56th Street and the westerly prolongation of the north line of Meade Avenue at 422.00 feet; at the intersection of the east line of 56th Street and the south line of Adelaide Avenue at 424.00 feet; at the intersection of the east line of 56th Street and the north line of Adelaide Avenue at 425.50 feet; at the intersection of the west line of 56th Street and the westerly production of the south line of Adelaide Avenue at 422.50 feet; at the intersection of the west line of 56th Street and the north line of the west line of 56th Street and the westerly production of the north line of Adelaide Avenue at 425.00 feet; At the intersection of the east line of 56th Street at the intersection of the west line of 56th Street and the westerly production of the north line of Adelaide Avenue at 425.00 feet; At the intersection of the east line of 56th Street and the southerly line of El Cajon Avenue at 435.70 feet; at the intersection of the west line of 56th Street and the southerly line of El Cajon Avenue at 434.60 feet; at the intersection of the east line of 56th Street and the northerly line of El Cajon Avenue at 434.50 feet; at the intersection of the east line of 56th Street and the northerly line of El Cajon Avenue at 436.00 feet; at the intersection of the east line of 56th Street and the northerly line of El Cajon Avenue at 436.00 feet;

Avenue at 436.00 feet; Section 5. That the grade of 58th Street in the City of San Diego, California, be tween the south line of Meade Avenue and the southerly line of El Cajon Avenue be, and the same is hereby established as follows:

At the intersection of the east line of 58th Street produced south and the south line of Meade Avenue at 410.00 feet; at the intersection of the east line of 58th Street and the north line of Meade Avenue at 411.00 feet; at the intersection of the west line of 58th Street and the north line of Meade Avenue at 412.00 feet; at the intersection of the west line of 58th Street produced south and the south line of Meade Avenue at 411.00 feet;

At the intersection of the west line of 58th Street and the south line of Adelaide Avenue at 456.50 feet; at the intersection of the west line of 58th Street and the north line of Adelaide Avenue at 459.00 feet; at the intersection of the east line of 58th Street and the south line of Adelaide Avenue produced east at 456.50 feet; at the intersection of the east line of 58th Street and the north line of Adelaide Avenue produced east at 459.00 feet;

At a point on the west line of 58th Street distant 105 feet north of the north line of Adelaide Avenue at 464.46 feet; at a point on the west line of 58th Street distant 20 feet north of the last named point at 465.37 feet; at a point on the west line of 58th Street distant 20 feet north of the last named point at 466.02 feet; at a point on the east line of 58th Street distant 105.00 feet north of the intersection of the east line of 58th Street and the easterly prolongation of the north line of Adelaide Avenue at 464.88 feet; at a point on the east line of 58th Street distant 20 feet north of the last named point at 465.86 feet; at a point on the east line of 58th Street distant 20 feet north of the last named point at 465.86 feet; 466.55 feet:

At the intersection of the east line of 58th Street and the southerly line of El Cajon Avenue at 472.00 feet; at the intersection of the west line of 58th Street and the southerly line of El Cajon Avenue at 471.00 feet.

Section 6. And the grades of said streets, between the points hereinbefore mentioned shall have a uniform ascent and descent; all of said grade elevations to be above the datum line of levels as fixed by Ordinance No. 3950 of the Ordinances of said City.

Section 7. This Ordinance shall take effect and be in force immediately upon its passage and approval.

Passed and adopted by the Common Council of the City of San Diego, California, this 7th day of September 1926, by the following vote, to-wit: AYES---Councilmen Heilbron, Held, and Stewart

NOES---None ABSENT-Councilmen Bruschi and Maire

and signed in open session thereof by the President of said Common Council, this 7th day of September 1926.

DON M. STEWART

President Pro Tempore of the Common Council of the City of San Diego, California.

I HEREBY CERTIFY that the foregoing ordinance was by a two-thirds vote of all the members of the said Common Council, present, put on its final passage at its first reading, this 7th day of September 1926.

ALLEN H. WRIGHT City Clerk of the City of San Diego, California, and Ex-Officio Clerk of the Common Council of the said City of San Diego. By FRED W. SICK, Deputy. (SEAL) I HEREBY APPROVE the foregoing ordinance this 7th day of September 1926. JOHN L. BACON (SEAL) Attest: Mayor of the City of San Diego, California. ALLEN H. WRIGHT City Clerk of the City of San Diego, California. By FRED W. SICK, Deputy. I HEREBY CERTIFY that the above and foregoing is a full, true and correct copy of Ordinances Nos. 10689, 10690, 10691 and 10692 of the Ordinances of the City of San Diego, California, as adopted by the Common Council of said City on the 7th day of September 1926 and approved by the Mayor of said City on the 7th day of September 1926. ALLEN H. WRIGHT City Clerk of the City of San Diego, California. By Jugust M. Hadetrom Deputy. ORDINANCE NO. 10693 AN ORDINANCE APPROPRIATING THE SUM OF \$7596.11 FROM THE SAN DIEGO HARBOR FUND FOR THE PURPOSE OF PROVIDING FUNDS FOR CARRYING ON THE SOUTH FRONT RECLAMATION WORK. BE IT ORDAINED By the Common Council of The City of San Diego, as follows: Section 1. That the sum of seven thousand five hundred ninety-six and 11/100 dollars (\$7596.11), or so much thereof as may be necessary, be, and the same is hereby set aside and appropriated out of San Diego Harbor Fund, as provided by Section 24 of Ordinance No. 10231 of the ordinances of said City of San Diego, for the purpose only and exclusively of providing funds for carrying on the south front reclamation work in the Bay of San Diego. Section 2. This ordinance shall take effect and be in force on the thirty-first day from and after its passage and approval.

AUDITOR'S CERTIFICATE. I HEREBY CERTIFY that the appropriation made, or indebtedness incurred, by reason of the provisions of the annexed ordinance, can be made or incurred without the violation of any of the provisions of the Charter of the City of San Diego, Callifornia. Dated Sept. 6 1926.

H. L. MOODY Auditor of the City of San Diego, California. Passed and adopted by the Common Council of the City of San Diego, California, this 7th day of September 1926, by the following vote, to-wit: AYES---Councilmen Bruschi, Held, Maire and Stewart NOES---None ABSENT-Councilman Bruschi

and signed in open session thereof by the President of said Common Council, this 7th day of September 1926.

JOHN L. BACON

President of the Common Council of the City of San Diego, California.

By FRED W. SICK, Deputy.

I HEREBY CERTIFY that the foregoing ordinance was by a two-thirds vote of all the members of the said Common Council, present, put on its final passage at its first reading. this 7th day of September 1926.

ALLEN H. WRIGHT

City Clerk of the City of San Diego, California, and Ex-Officio Clerk of the Common Council of the said City of San Diego.

(SEAL)

I HEREBY APPROVE the foregoing ordinance this 8th day of September 1926. (SEAL) Attest: JOHN L. BACON ALLEN H. WRIGHT Mayor of the City of San Diego, California. City Clerk of the City of San Diego, California. By FRED W. SICK, Deputy.

ORDINANCE NO. 10694

AN ORDINANCE APPROPRIATING THE SUM OF \$18,000.00 FROM THE GENERAL FUND FOR THE PURCHASE AND DISTRIBUTION OF WATER, RENTAL AND REPAIR OF PUBLIC BUILDINGS, REPAIR OF DULZURA FLUME LINE AND FOR ENGINEERING AND CONSTRUC-TION IN CONNECTION WITH WATER DIVERSION TO FLUME LINE.

BE IT ORDAINED, By the Common Council of the City of San Diego, as follows: Section 1. That the sum of Thirteen Thousand Five Hundred Dollars (313,500.00), or so much thereof as may be neceesary, be, and the same is hereby set aside and appropriated out of the General Fund for the purpose only and exclusively of purchasing and distributing water.

Section 2. That the sum of Two Thousand Dollars (\$2000.00), or so much thereof as may be necessary, be, and the same is hereby set aside and appropriated out of the General Fund for the purpose only and exclusively of providing funds for the rental and repair of public buildings.

Section 3. That the sum of One Thousand Five Hundred (\$1,500.00) or so much thereof as may be necessary, be, and the same is hereby set aside and appropriated out of the Gen-

eral Fund for the purpose only and exclusively of repairing the Dulzura Flume line. Section 4. That the sum of One Thousand Dollars (\$1000.00), or so much thereof as may be necessary, be, and the same is hereby set aside and appropriated out of the General Fund for the purpose of providing funds for engineering and construction in connection with water diversion to flume line.

Section 5. This ordinance shall take effect and be in force on the thirty-first day from and after its passage and approval.

AUDITOR'S CERTIFICATE. I HEREBY CERTIFY that the appropriation made, or indebtedness incurred, by reason of the provisions of the annexed ordinance, can be made or incurred without the violation of any of the provisions of the Charter of the City of San Diego, California.

H. L. MOODY

Auditor of the City of San Diego, California. Passed and adopted by the Common Council of the City of San Diego, California, this 7th day of September 1926, by the following vote, to-wit: AYES---Councilmen Heilbron, Held, Maire and Stewart

NOES---None ABSENT-Councilman Bruschi

Dated Sept. 6 1926.

and signed in open session September 1926.	thereof by the President of said Common Council, this 7th day of
	JOHN L. BACON
*.	
	President of the Common Council of the City of San
	Diego, California.
I HEREBY CERTIFY	that thet foregoing ordinance was by a two-thirds vote of all th
members of the said Common	Council, present, put on its final passage at its first reading,
this 7th day of September 1	
	ALLEN H. WRIGHT
	City Clerk of the City of San Diego, California, and Ex-Offi-
	cio Clerk of the Common Council of the said City of San Diego
SEAL)	
	By FRED W. SICK, Deputy.
	the foregoing ordinance this 8th day of September 1926.
SEAL) Attest:	JOHN L. BACON
LLEN H. WRIGHT	Mayor of the City of San Diego, California.
City Clerk of the City of S	
	Jan Diego, Callionnia.
By FRED W. SICK, Deputy.	
I HEREBY CERTIFY	that the above and foregoing is a full, true and correct copy of
Indinances Nos. 10693 and	10694 of the Ordinances of the City of San Diego, California, as
dented by the Common Coun	il of goid (it is on the 7th down of Contember 1996, and support to
adopted by the common count	cil of said City on the 7th day of September 1926 and approved by
the Mayor of said City on t	the 8th day of September 1926.
	ALLEN H. WRIGHT
,	City Clerk of the City of San Diego, California.
	By Cugues M. Wadstrom Deputy
	By Cague Maagrom Deputy
· · · · · ·	

ORDINANCE NO. 10695 AN ORDINANCE ESTABLISHING THE GRADE OF MONROE AVENUE, IN THETCITY OF SAN DIEGO, CALIFORNIA, BETWEEN THE EAST LINE OF THIRTIETH STREET AND THE UNNAMED ROAD LYING ALONG THE THE WESTERLY LINE OF PARTITION MAP OF THE EAST ONE-HALF OF PUEBLO LOT G, FRACTIONAL, ACCORDING TO MAP NO. 796, ON FILE IN THE OFFICE OF THE COUNTY RECORDER OF THE COUNTY OF SAN DIEGO, CALIFORNIA. BE IT ORDAINED by the Common Council of the City of Sam Diego, as follows: Section 1. That the grade of Monroe Avenue, in the City of San Diego, California, between the east line of 30th Street and the east line of the unnamed road lying along the westerly line of Partition Map of the East 1/2 of Pueblo Lot G, be, and the same is hereby established as follows: At the intersection of the north line of Monroe Avenue and the east line of 30th Street, establish the grade at 379.50 feet; At the intersection of the south line of Monroe Avenue and the east line of 30th Street, establish the grade at 379.00 feet; At the intersection of the north line of Monroe Avenue and the west line of the un named road lying along the westerly line of Partition Map of the East 1/2 of Pueblo Lot G Fractional establish the grade elevation at 384.03 feet; At the intersection of the south line of Monroe Avenue and the west line of said unnamed road, at 383.12 feet; At the intersection of the south line of Monroe Avenue produced easterly and the east line of said unnamed road, establish the grade at 383.62 feet; at the intersection of the north line of Monroe Avenue produced easterly and the east line of said unnamed road, establish the grade at 384.57 feet. Section 2. And the grades of said Avenue, between the points hereinbefore mention ed shall have a uniform ascent and descent; all of said grade elevations to be above the datum line of levels as fixed by Ordinance No. 3950 of the ordinances of said City. Section 3. This ordinance shall take effect and be in force immediately upon its passage and approval. Passed and adopted by the Common Council of the City of San Diego, California, this 13th day of September 1926, by the following vote, to-wit: AYES---Councilmen Bruschi, Heilbron, Held, Maire and Stewart NOES---None ABSENT-None and signed in open session thereof by the President of said Common Council, this 13th day of September 1926. JOHN L. BACON President of the Common Council of the City of San Diego, California. I HEREBY CERTIFY that the foregoing ordinance was by a two-thirds vote of all the members of the said Common Council, present, put on its final passage at its first reading, this 13th day of September 1926. ALLEN H. WRIGHT City Clerk of the City of San Diego, California, and Ex-Officio Clerk of the Common Council of the said City of San Diego. (SEAL) By FRED W. SICK, Deputy. I HEREBY APPROVE the foregoing ordinance this 13th day of September 1926. (SEAL) Attest: JOHN L. BACON Mayor of the City of San Diego, California. ALLEN H. WRIGHT City Clerk of the City of San Diego, California. By FRED W. SICK, Deputy. ORDINANCE NO. 10696 AN ORDINANCE ESTABLISHING THE GRADE OF THE ALLEY IN BLOCK 51, PARK VILLAS, IN THE CITY OF SAN DIEGO, CALIFORNIA, BE-TWEEN THE NORTH LINE OF LANDIS STREET AND THE SOUTH LINE OF WIGHTMAN STREET BE IT ORDAINED by the Common Council of the City of San Diego, as follows: Section 1. That the grade of the alley in Block 51, Park Villas, in the City of San Diego, California, between the north line of Landis Street and the south line of Wightman Street, be, and the same is hereby established as follows: At the intersection of the west line of said alley with the north line of Landis Street, establish the grade elevation at 336.78 feet; at the intersection of the east line

46

of said alley with the north line of Landis Street, at 336.72 feet. At a point on the east line of said alley distant 47 feet north from the north

line of Landis Street, at 339.20 feet; at a point on the east line of said alley, distant 540.00 feet north from the last named point, at 343.20 feet; at a point on the east line of said alley distant 170.00 feet north from the last named point, at 344.50 feet;

At a point on the west line of said alley, distant 47 feet north from the north line of Landis Street, at 339.20 feet; at a point on the west line of said alley distant 340.00 feet north from the last named point, at 343.50 feet; at a point on the west line of said alley, distant 170.00 feet north from the last named point, at 344.50 feet;

At the intersection of the west line of said alley with the south line of Wightman Street, at 343.25 feet; at the intersection of the east line of said alley with the south line of Wightman Street, at 342.75 feet.

Section 2. And the grades of said alley between the points hereinbefore mentioned shall have a uniform ascent and descent.

All of said grade elevations to be above the datum line of levels as fixed by Ordinance No. 3950 of the ordinances of said City.

Section 3. This ordinance shall take effect and be in force immediately upon its passage and approval.

Passed and adopted by the Common Council of the City of San Diego, California, this 13th day of September 1926, by the following vote, to-wit: AYES---Councilmen Bruschi, Heilbron, Held, Maire JOHN L. NOFS---None Bruschi Stewart President of the Common

JOHN L. BACON

President of the Common Council of the City of San NOES---None ABSENT-None Diego, California.

I HEREBY CERTIFY that the foregoing ordinance was by a two-thirds vote of all the members of the said Common Council, present, put on its final passage at its first reading, this 13th day of September 1926.

ALLEN H. WRIGHT

City Clerk of the City of San Diego, California, and Ex-Officio Clerk of the Common Council of the said City of San Diego. By FRED W. SICK, Deputy. (SEAL) (SEAL) Attest: ALLEN H. WRIGHT City Clerk of the City of San Diego, California. By FRED W. SICK, Deputy.

ORDINANCE NO. 10698 AN ORDINANCE OF THE CITY OF SAN DIEGO, CALIFORNIA, CHANG-ING THE LOCATION OF THE SIDEWALK PAVEMENT ON IVANHOE AVE-NUE EAST BETWEEN THE SOUTHEASTERLY LINE OF TOREEY ROAD AND THE NORTHWESTERLY LINE OF COLLEGE STREET. BETIT ORDAINED, by the Common Council, of the City of San Diego, California, as follows: Section 1. That whenever the sidewalk pavement on both sides of Ivanhoe Avenue East, between the southeasterly line of Torrey Road and the northwesterly line of College Street be constructed, such sidewalk pavement shall be located contiguous to the inner face of the curb. Section 2. That all Ordinances and parts of Ordinances in conflict with the provisions of this Ordinance be, and the same are hereby repealed. Section 3. This ordinance shall take effect and be in force immediately upon its passage and approval. Passed and adopted by the Common Council of the City of San Diego, California, this 13th day of September 1926, by the following vote, to-wit: AYES---Councilmen Bruschi, Heilbron, Held, Maire and Stewart NOES---None ABSENT-None and signed in open session thereof by the President of said Common Council, this 13th day of September 1926. JOHN L. BACON President of the Common Council of the City of San Diego, California. I HEREBY CERTIFY that the foregoing ordinance was by a two-thirds vote of all the members of the said Common Council, present, put on its final passage at its first reading, this 13th day of September 1926. ALLEN H. WRIGHT City Clerk of the City of San Diego, California, and Ex-Officio Clerk of the Common Council of the said City of San Diego. By FRED W. SICK, Deputy. (SEAL) I HEREBY APPROVE the foregoing ordinance this 13th day of September 1926. (SEAL) Attest: JOHN L. BACON ALLEN H. WRIGHT Mayor of the City of San Diego, California. City Clerk of the City of San Diego, California. By FRED W. SICK, Deputy. ORDINANCE NO. 10.697 AN ORDINANCE ESTABLISHING THE GRADE OF A PORTION OF BLUE BIRD LANE, FORMERLY THE ALLEY IN BLOCK 43, LA JOLLA PARK, BETWEEN THE NORTHEASTERLY LINE OF IVANHOE AVENUE EAST AND THE SOUTHWESTERLY LINE OF EXCHANGE PLACE. BE IT ORDAINED, by the Common Council, of the City of San Diego, as follows: Section 1. That the grade of Blue Bird Lane, formerly the alley in Block 43, La Jolla Park, between the northeasterly line of Ivanhoe Avenue East and the southwesterly line of Exchange Place, be, and the same is hereby established as follows: At the intersection of the northwesterly line of Blue Bird Lane with the northeasterly line of Ivanhoe Avenue East, establish the grade at 157.20 feet; at the intersection of the southeasterly line of Blue Bird Lane with the northeasterly line of Ivanhoe Avenue East, at 157.50 feet. At a point on the northwesterly line of Blue Bird Lane distant 220 feet northeasterly from the northeasterly line of Ivanhoe Avenue East, establish the grade at 165.50 feet; At a point on the southeasterly line of Blue Bird Lane distant 220 feet northeasterly from the northeasterly line of Ivanhoe Avenue East, at 165.80 feet; at a point on the southeasterly line of Blue Bird Lane distant 240 feet northeasterly from the last named point, at 171.80 feet. At the intersection of the southeasterly line of Blue Bird Lane and the southwesterly line of Exchange Place establish the grade at 173.90 feet; at the intersection of the northwesterly line of Blue Bird Lane and the southwesterly line of Exchange Place, at 172.50 feet. Section 2. And the grades of said Blue Bird Lane between the points hereinbefore mentioned shall have a uniform ascent and descent; all of said grade elevations to be above

the datum line of levels as fixed by Ordinance No. 3950 of the Ordinances of said City. Section 3. This Ordinance shall take effect and be in force immediately upon its

passage and approval. Passed and adopted by the Common Council of the City of San Diego, California, this 13th day of September 1926, by the following vote, to-wit: AYES --- Councilmen Bruschi, Heilbron, Held, Maire and Stewart NOES---None ABSENT-None and signed in open session thereof by the President of said Common Council, this 13th day of September 1926. JOHN L. BACON President of the Common Council of the City of San Diego, California. I HEREBY CERTIFY that the foregoing ordinance was by a two-thirds vote of all the members of the said Common Council, present, put on its final passage at its first reading, this 15th day of September 1926. ALLEN H. WRIGHT City Clerk of the City of San Diego, California, and Ex-Officio Clerk of the Common Council of the said City of San Diego. I HEREBY APPROVE the foregoing ordinance this 13th day of September 1926. JOHN L. BACON (SEAL) Attest: ALLEN H. WRIGHT Mayor of the City of San Diego, California. vity Clerk of the City of San Diego, California. By FRED W. SICK, Deputy.

ORDINANCE NO. 10699

AN ORDINANCE ESTABLISHING THE GRADE OF LA VERNE PLACE, IN THE CITY OF SAN DIEGO, CALIFORNIA, BETWEEN THE NORTH LINE OF UNIVERSITY AVENUE, AND THE SOUTH LINE OF POLK

AVENUE.

BE IT ORDAINED by the Common Council of the City of San Diego, California, as fol-

lows:

Section 1. That the grade of La Verne Place, in the City of San Diego, California, between the north line of University Avenue and the south line of Polk Avenue, be, and the same is hereby established as follows:

At the intersection of the west line of La Verne Place with the north line of University Avenue, establish the grade at 354.25 feet. At the intersection of the east line of La Verne Place with the north line of University Avenue, at 354.85 feet. At a point on the west line of La Verne Place distant 100 feet north of the north line of University Avenue, at 358.86 feet. At a point on the west line of La Verne Place distant 40 feet north of the last named point, at 360.32 feet. At a point on the west line of La Verne Place distant 40 feet north of the last named point, at 361.02 feet. At a point on the west line of La Verne Place distant 120 feet north of the last named point, at 362.00 feet. At a point on the west line of La Verne Place distant 220 feet north of the last named point, at 366.57 feet. At a point on the west line of La Verne Place distant 40 feet north of the last named point, at 366.92 feet. At a point on the east line of La Verne Place distant 100 feet north of the north line of University Avenue, at 359.24 feet. At a point on the east line of La Verne Place distant 40 feet north of the last named point, at 360.63 feet. At a point on the east line of La Verne Place distant 40 feet north of the last named point, at 361.25 feet. At a point on the east line of La Verne Place distant 120 feet north of the last named point, at 362.00 feet. At a point on the east line of La Verne Place distant 220 feet north of the last named point, at 366.57 feet. At a point on the east line of La Verne Place distant 40 feet north of the last named point, at 367.00 feet. At the intersection of the west line of La Verne Place with the south line of Polk Avenue, at 366.30 feet. At the intersection of the east line of La Verne Place with the south line of Polk Avenue, at 366.60 feet.

Section 2. And the grade of the said La Verne Place between the points hereinbefore mentioned shall have a uniform ascent and descent; all of said grade elevations to be above the datum line of levels as fixed by Ordinance No. 3950 of the Ordinances of said City. Section 3. This Ordinance shall take effect and be in force immediately upon its

passage and approval. Passed and adopted by the Common Council of the City of San Diego, California, this

13th day of September 1926, by the following vote, to-wit: AYES---Councilmen Bruschi, Heilbron, Held, Maire and Stewart

NOES---None

ABSENT-None'

and signed in open session thereof by the President of said Common Council, this 13th day of September 1926.

> JOHN L. BACON President of the Common Council of the City of San Diego, California.

I HEREBY CERTIFY that the foregoing ordinance was by a two-thirds vote of all the members of the said Common Council, present, put on its final passage at its first reading, this 13th day of September 1926.

ALLEN H. WRIGHT City Clerk of the City of San Diego, California, and Ex-Officio Clerk of the Common Council of the said City of San Diego (SEAL) I HEREBY APPROVE the foregoing ordinance this 13th day of September 1926. (SEAL) Attest: JOHN L. BACON ALLEN H. WRIGHT City Clerk of the City of San Diego, California. By FRED W. SICK, Deputy.

> ORDINANCE PROHIBITING THE MAKING, WRITING, COMPOSING, STEREOTYPING, PRINTING, DESIGING OR COPYING OR OTHERWISE PREPARING ANY OBSCENE, INDECENT, IMMORAL OR SCANDALOUS WRITING, PAPER, ARTICLE, BOOK OR PAMPHLET, AND FIXING A PENALTY THEREFOR; AND ALSO PROHIBITING THE CIRCULATION, SALE OR EXHIBITION OF ANY SUCH WRITING, PAPER, ARTICLE, BOOK OR PAMPHLET, AND FIXING A PENALTY THEREFOR.

BE IT ORDAINED By the Common Council of The City of San Diego, California, as follows:

Section 1. It shall be unlawful for any person, firm or corporation to make, write, compose, stereotype, print, design, copy, or otherwise prepare or cause to be prepared any obscene, indecent or immoral writing, paper, article, book, pamphlet, picture, photograph, drawing, cast, image or figure, or to circulate, sell or exhibit such obscene, indecent or immoral paper, article, book, picture, pamphlet, photograph, drawing, cast, image or figure within the City of San Diego.

Section 2. Any officer or person authorized to arrest any person for violation of this ordinance is hereby authorized and empowered to seize any obscene, indecent or immoral writing, paper, article, book, pamphlet, picture, photograph, drawing, cast, image or figure found in the possession of or under the control of the person so arrested, and forthwith deliver the same to the Justice before whom the person arrested is required by law to be taken, and upon the conviction of the person arrested, the said obscene, indecent, or immoral writing, paper, article, book, pamphlet, picture, photograph, drawing, cast, image or figure, or each and all of them shall be forthwith destroyed by order of the Justice.

Section 3. Every person who violates any provision of this ordinance shall be deemed guilty of a misdemeanor, and upon conviction thereof shall be punished by a fine not exceeding five hundred dollars (\$500.00) or imprisonment in the City Jail for a period not esceeding six months, or by both such fine and imprisonment.

Section 4. This is an ordinance for the immediate preservation of the public peace, health and safety, and one of urgency, and shall take effect and be in force from and after its passage and approval. The facts constituting the urgency in this case are these: that newspapers and periodicals are being prepared, sold and circulated in the City of San Diego, which violate the provisions of this ordinance and are a source of danger to the public morals.

Passed and adopted by the Common Council of the City of San Diego, California, this 13th day of September 1926, by the following vote, to-wit: AYES---Councilmen Bruschi, Heilbron, Held, Maire and Stewart NOES---None ABSENT-None and signed in open session thereof by the President of said Common Council, this 13th day of September 1926.

JOHN L. BACON

President of the Common Council of the City of San Diego, California.

I HEREBY CERTIFY that the foregoing ordinance was by a two-thirds vote of all the members of the said Common Council, present, put on its final passage at its first reading, this 13th day of September 1926.

ACEEN H. WRIGHT

City Clerk of the City of San Diego, California, and Ex-Officio Clerk of the CommonsCouncil of the said City of San Diego. By-FRED W. SICK, Deputy.

(SEAL)

I HEREBY APPROVE the foregoing ordinance this 13th day of September 1926. JOHN L. BACON (SEAL) Attest: Mayor of the City of San Diego, California. ALLEN H. WRIGHT City Clerk of the City of San Diego, California. By FRED W. SICK, Deputy.

I HEREBY CERTIFY that the above and foregoing is a full, true and correct copy of Ordinances Nos. 10695, 10696, 10697, 10698, 10699 and 10700 of the Ordinances of the City of San Diego, California, as adopted by the Common Council of said City on the 13th day of Sept ember 1926 and approved by the Mayor of said City on the 13th day of September 1926.

ALLEN H. WRIGHT

City Clerk of the City of San Diego, California. By Gugust 7 Deputy.

ORDINANCE NO. 10701 AN ORDINANCE AUTHORIZING A MAJORITY OF THE MEMBERS OF THE COMMON COUNCIL OF THE CITY OF SAN DIEGO TO ENTER INTO A LEASE WITH G. H. LEWIS OF CERTAIN PUEBLO LANDS IN SAID CITY.

BE IT ORDAINED By the Common Council of The City of San Diego, as follows: Section 1. A majority of the members of the Common Council of The City of San Diego are hereby authorized and empowered to enter into a lease with G. H. Lewis for the

leasing by said City of Pueblo Lot 1240 of the Pueblo Lands of The City of San Diego. Section 2. That said lease shall provide for a yearly rental of thirty dollars (\$30.00), and shall extend for a period of one year from and after the 11th day of September 1926.

Section 3. That the property hereby leased shall be maintained and used for grazing and pasturage purposes only, and if said land is used for any other purpose than herein specified, or if said rent is not paid as specified in said lease, the said lease may be terminated.

Section 4. This ordinance shall take effect and be in force on the thirty-first day from and after its passage and approval.

Passed and adopted by the Common Council of the City of San Diego, California, this 13th day of September 1926, by the following vote, to-wit:

AYES---Councilmen Bruschi, Heilbron, Held, Maire and Stewart

NOES---None

ABSENT-None

and signed in open session thereof by the President of said Common Council, this 13th day of September 1926.

JOHN L. BACON

President of the Common Council of the City of San Diego, California.

I HEREBY CERTIFY that the foregoing ordinance was by a two-thirds vote of all the members of the said Common Council, present, put on its final passage at its first reading, this 13th day of September 1926.

ALLEN H. WRIGHT

City Clerk of the City of San Diego, California, and Ex-Officio Clerk of the Common Council of the said City of San Diego By FRED W. SICK, Deputy.

(SEAL) I HEREBY APPROVE the foregoing ordinance this 14th day of September 1926. (SEAL) Attest: JOHN L. BACON Mayor of the City of San Diego, California.

ALLEN H. WRIGHT

City Clerk of the City of San Diego, California.

By FRED W. SICK, Deputy.

ORDINANCE NO. 10702

AN ORD INANCE APPROPRIATING THE SUM OF \$1550.00 FROM THE

WATER DEPRECIATION FUND FOR THE PURPOSE OF RENEWING

WATER MAINS AND SERVICES ON DUMAS STREET.

BE IT ORDAINED, By the Common Council of the City of San Diego, as follows:

Section 1. That the sum of One Thousand Five Hundred Fifty Dollars (\$1550.00), or so much thereof as may be necessary, be, and the same is hereby set aside and appropriated out of the Water Depreciation Fund of the City of San Diego, for the purpose, only and exclusively, of renewing water mains and services on Dumas Street, between Chatsworth Boulevard and Rosecrans Street, in the City of San Diego.

Section 2. This ordinance shall take effect and be in force on the thirty-first day from and after its passage and approval.

AUDITOR'S CERTIFICATE. I HEREBY CERTIFY that the appropriation made, or indebtedness incurred, by reason of the provisions of the annexed ordinance, can be made or incurred without the violation of any of the provisions of the Charter of the City of San Diego, California.

Dated Sept. 10 1926.

H. L. MOODY

Auditor of the City of San Diego, California.

Passed and adopted by the Common Council of the City of San Diego, California, this 13th day of September 1926, by the following vote, to-wit:

AYES --- Councilmen Bruschi, Heilbron, Held, Maire and Stewart

NOES---None

Τ

ABSENT-None

and signed in open session thereof by the President of said Common Council, this 13th day of September 1926.

> JOHN L. BACON President of the Common Council of the City of San

 $h = h_{\rm eff}$

·

Diego, California. I HEREBY CERTIFY that the foregoing ordinance was by a two-thirds vote of all the

members of the said Common Council, present, put on its final passage at itsafirst reading, this 13th day of September 1926. ALLEN H. WRIGHT City Clerk of the City of San Diego, California, and Ex-Officio Clerk of the Common Council of the said City of San Diego. (SEAL) By FRED W. SICK, Deputy. I HEREBY APPROVE the foregoing ordinance this 14th day of September 1926. (SEAL) Attest: JOHN L. BACON ALLEN H. WRIGHT Mayor of the City of San Diego, California. City Clerk of the City of San Diego, California. By FRED W. SICK, Deputy. ORDINA NCE NO. 10703 AN ORDINANCE APPROPRIATING THE SUM OF \$300.00 FROM THE RESERVE FUND FOR THE PURPOSE OF TESTING WELLS IN THE RIVERVIEW FARMS BASIN. WHEREAS, it appearing to this Common Council that the public interest, convenience and necessity of The City of San Diego demand certain additional water development immediately in order to protect the public health and safety of The City of San Diego, and the inhabitants thereof, and that said public interest, convenience and necessity will be subserved and said water development hastened by the testing of wells in the Riverview Farms Basin, in the County of San Diego, State of California, NOW, THEREFORE, BE IT ORDANED, By the Common Council of The City of San Diego, as follows: Section 1. That the sum of Three Hundred Dollars (\$300.00), or so much thereof as may be necessary, be, and the same is hereby set aside and appropriated out of the Reserve Fund of The City of San Diego, for the purpose only and exclusively of testing wells in the Riverview Farms Basin. Section 2. This is an ordinance for the immediate preservation of the public peace, health and safety, and one of urgency, and shall take effect and be in force from and after its passage and approval. AUDITOR'S CERTIFICATE. I HEREBY CERTIFY that the appropriation made, or indebtedness incurred, by reason of the provisions of the annexed ordinance, can be made or incurred without the violation of any of the provisions of the Charter of the City of San Diego, California. Dated September 13 1926. H. L. MOODY Auditor of the City of San Diego, California. Passed and adopted by the Common Council of the City of San Diego, California, this 13th day of September 1926, by the following vote, to-wit: AYES --- Councilmen Bruschi, Heilbron, Held, Maire and Stewart NOES---None ABSENT-None and signed in open session thereof by the President of said Common Council, this 13th day of September 1926. JOHN L. BACON President of the Common Council of the City of San Diego, California. I HEREBY CERTIFY that the foregoing ordinance was by a two-thirds vote of all the members of the said Common Council, present, put on its final passage at its first reading, this 13th day of September 1926. ALLEN H. WRIGHT City Clerk of the City of San Diego, California, and Ex-Officio Clerk of the Common Council of the said City of San Diego. (SEAL) By FRED W. SICK, Deputy. I HEREBY APPROVE the foregoing ordinance this 14th day of September 1926. JOHN L. BACON (SEAL) Attest: ALLEN H. WRIGHT Mayor of the City of San Diego, California. City Clerk of the City of San Diego, California. By FRED W. SICK, Deputy. ORDINANCE NO. 10704 AN ORDINANCE GRANTING THE PAN AMERICAN PETROLEUM COMPANY,

50

A CORPORATION, AND TO ITS SUCCESSORS AND ASSIGNS, A FRAN-CHISE AND AUTHORITY TO LAY, CONSTRUCT, OPERATE, MAINTAIN, RENEW, REPAIR AND REMOVE FIVE (5) PIPE LINES IN CERTAIN STREETS AND HIGHWAYS OF THE CITY OF SAN DIEGO, FOR THE

PURPOSE OF TRANSPORTING GASOLINE AND WATER, AND TRANS-MITTING ELECTRIC ENERGY, OR OTHER KINDRED SUBSTANCES, IN, UNDER, ALONG AND ACROSS SAID PUBLIC STREETS AND HIGHWAYS, FOR A TERM OF FORTY (40) YEARS.

WHEREAS, pursuant to the terms and provisions of Ordinance No. 7949 of the Ordinances of The City of San Diego, entitled, "An Ordinance providing for the sale of franchises to lay and maintain oil, refrigeration, hot water, hot air, steam, sea water and any other kind or character of service pipes in the public streets or highways in The City of San Diego, California," approved March 16, 1920, the Pan American Petroleum Company, a corporation, on the 17th day of May, 1926, filed its application for the franchise and authority to construct, connect with other pipe lines, and for a period of forty (40) years, to maintain, operate, repair, alter, change the size of and remove five (5) pipe lines, no one of which shall exceed six (6) inches in internal diameter, together with service connections not exceeding six (6) inch in diameter, leading from said pipe lines to the property line, for the transportation of gasoline and water and the transmission of electric energy or other kindred substances, in, under, along and across certain public streets and highways and portions thereof and intersecting highways in The City of San Diego, State of California; and

WHEREAS, the Common Council of said City, by its Resolution No. 38691, determined and proposed to grant such franchise and authority as applied for in said application, together with a statement that it was proposed to grant the said franchise and authority as applied for, and that bids would be received therefor, and that it would be sold, struck off and awarded to the highest cash bidder therefor; and

WHEREAS, said resolution and said notice have been regularly and duly published and advertised as directed by said Common Council and as required by law; and

WHEREAS, the bond required to be given by the successful bidder by said Resolution No. 38691, in the sum of five hundred dollars (\$500.00), has been given and approved by said Common Council; and

WHEREAS, full publication of said notice has been completed and not less than twenty (20) days nor more than thirty (30) days have elapsed since the completion of said publication; and WHEREAS, on worday, the 50th day of August 1926 at the hear of elever cicles A

WHEREAS, on Monday, the 30th day of August, 1926, at the hour of eleven o'clock A.M. (being the day and date and time set by said notice for the opening of all sealed bids for said franchise and authority), the sealed bid of the Pan American Petroleum Company, a corporation, was in open session opened and publicly declared, and there being no other sealed bid or any oral or other bid made at the time of the opening of said sealed bids, or at all, and the said sealed bid of the Pan American Petroleum Company being the highest cash bid for said franchise and authority, the same was at said time and place so declared, and the said Pan American Petroleum Company was then declared to be the highest bidder for said franchise and authority by said Common Council, and the said franchise was then and there struck off, sold and awarded to said Pan American Petroleum Company; and

51

WHEREAS, by resolution passed and adopted by said Common Council on the 13th day of September, 1926, said Common Council accepted the said bid of the Fan American Petroleum Company and awarded said franchise and authority to said Pan American Petroleum Company, and directed that said Pan American Petroleum Company be granted the said franchise and authority by proper ordinance of final grant of the same, pursuant to the provisions of the City Charter and Ordinance No. 7949 of the ordinances of The City of San Diego; and

WHEREAS, all acts and things essential to the due, proper and legal authorization of this final grant of said franchise and authority have been done by The City of San Diego and said Pan American Petroleum Company, grantee, and in due and proper time, form and manner, NOW, THEREFORE,

BE IT ORDAINED BY the Common Council of The City of San Diego, as follows:

Section 1. That The City of San Diego hereby grants to the Pan American Petroleum Company, a corporation, and its successors and assigns, the franchise and authority to construct, connect with other pipe lines, maintain, operate, repair, alter, change the size of, and remove five (5) pipe lines, no one of which shall exceed six (6) inches in internal diameter, together with service connections not exceeding six (6) inches in diameter, leading from said pipe lines to the property line, along the streets, for the transportation of gasoline and water and the transmission of electric energy or other kindred substances, in, under, along and across the public streets and highways and portions thereof and intersecting highways of The City of San Diego, described as follows, to-wit:

First, - RAILROAD AVENUE: Southeast quarter of block between Sampson and Sicard Streets;

Second, - SICARD STREET: From Railroad Avenue to the Atchison, Topeka and Santa Fe Railroad Company's Right of Way;

For the term of forty (40) years from and after the date of the adoption of this ordinance.

Section 2. Work to construct, connect with other pipe lines, maintain, operate, repair, alter, change the size of pipe lines for the purpose of transporting gasoline and water and the transmission of electric energy or other kindred substances, in conformity with the terms and provisions of this ordinance, or to exercise any other privilege whatever under the terms of this franchise, shall be commenced in good faith within no more than two (2) months from the granting of this franchise, and if not so commenced within said time said franchise so granted shall be declared forfeited by said Common Council. Said work must be completed within not more than one (1) year thereafter, and if not so completed within said time said franchise so granted will be forfeited by said Common Council; provided, that for good cause shown said Common Council may by resolution extend the time for the completion thereof not exceeding three months.

Section 3. The franchise granted by the terms and provisions of this ordinance is upon the following conditions and limitations:

(1) The grantee of said franchise, its successors and assigns, shall file with the Clerk of said The City of San Diego, during the first fifteen days of February of each year after the taking effect of the ordinance granting the said franchise, and during the same period each successive year thereafter until the term of the franchise shall have expired, a statement, verified by the oath of said grantee, its successors or assigns, showing the total gross receipts arising from the use, operation or possession of said franchise for the preceding calendar year (or fraction thereof for the first and last years, as the case may be); and said grantee, or its successors or assigns, shall thereupon pay as a rental for that portion or those portions of the streets, highways, roads or alleys of The City of San Diego exclusively occupied by the grantee of this franchise, to the said City Clerk, for said The City of San Diego, the aggregate sum of two per cent. (2%) of the gross annual receipts, as shown by said statement. The payment of said percentage of gross receipts by said grantee, or its successors or assigns, to The City of San Diego, shall begin upon the taking effect of the ordinance granting this franchise.

Any refusal by said grantee, its successors or assigns, to file said verified statement, or to pay said percentage of said gross annual receipts, as hereinabove provided, within the time above provided, shall constitute a ground for forfeiture of said franchise, and all rights granted thereby.

The Mayor and Common Council of The City of San Diego may, after said statement is made, inspect and examine the books of the grantee of this franchise, or its successors or assigns, at its place of business, and may cause the same to be examined by an expert accountant, and may examine under oath any and all of its officers and agents, for the purpose of ascertaining the gross annual receipts under this franchise.

(2) The grantee of this franchise and its successors and assigns, shall have the right to construct, maintain, operate, renew, repair and remove such traps, manholes, appliances and attachments as may be necessary to properly maintain the pipe lines and service connections constructed under said franchise, and said traps, manholes, appliances and attachments shall at all times be kept flush with the surface of the highway, and so located as to conform to any order of the Common Council in regard thereto, and not to interfere with the use of the highway as a public street or highway.

Said grantee, and its successors and assigns, shall also have the right, subject to such regulations as are now or may hereafter be in force, to make all necessary excavations in said highways for the construction and repair of said pipe lines, service connections, traps, manholes, appliances and attachments, or either or any of them. All pipes, conduits, service connections, traps, manholes, attachments and appliances constructed or maintained under the provisions of this franchise shall be constructed and maintained in accordance and in conformity with all of the laws of the State of California, and such ordinances, rules and regulations now in force or hereafter adopted or prescribed by the Common Council of The City of San Diego; provided, however, that all pipes laid under the terms and provisions of this franchise shall not exceed six (6) inches in diameter.

The work of constructing, connecting with other pipe lines, maintaining, operating, repairing, altering, changing the size of and removing all pipes, service connections, traps, manholes, attachments and appliances shall be conducted with the least possible hindrance to the use of the highways of said City, and as soon as the laying, connstructing, repairing or removing of any pipe, service connection, trap, manhole, attachment or appliance is completed, all portions of the highways which have been excavated or otherwise injured shall be placed in as good condition as the same were in before the constructing, maintaining, operating, renewing, repairing or removal of any pipe, service connection, trap, manhole, attachment or appliance, and to the satisfaction of the Common Council of said City.

That if any portion of said highway shall be damaged by reason of breaks or leaks in any pipe laid or constructed under said franchise, the grantee thereof shall at its own expense repair any such damage, and put such highway in as good condition as it was in before such break or leak, to the satisfaction of the Common Council of said City.

(3) The right to grade, sewer, pave, macedamize or otherwise improve or alter or repair the streets, highways and alleys in The City of San Diego, or to change the grade thereof, shall be reserved to The City of San Diego, such work to be done so as to interfere as little as possible with the rights and privileges enjoyed by the grantee of this franchise, under the terms and provisions thereof.

The grantee, or its successors or assigns, shall change the location of the pipes and conduits or other appliances placed in the City streets so as to comply with any change of grade of said streets or highways ordered by the Common Council of said City, and shall maintain and operate said pipes and conduits at all times in accordance with the ordinances and laws of The City of San Diego relating to the government and control of the use of streets. All changes in the location of pipes, conduits or appliances of any kind or character used in connection with said pipe line which may be required under the terms and provisions of this ordinance, shall be made at the expense of the grantee, or its successors or assigns. The grantee and its successors and assigns, shall waive any and all claims for damages against said City caused by reason of any grading, sewering, paving, macadamizing, or otherwise improving, altering or repairing any of said streets, highways or alleys.

(4) The grantee of this franchise, and its successors and assigns, shall have the right, during the period for which said franchise, is granted, to transport gasoline and water, and transmit electric energy or other kindred substances, through said pipe lines and service connections.

(5) Said grantee shall not sell, transfer nor assign this franchise, or the rights and privileges granted thereby, without the consent of the Common Council by ordinance duly and regularly adopted.

(6) This grant of franchise and authority shall be and is subject to the right of a majority of the electors of The City of San Diego voting at any election at any time thereafter, to repeal, change or modify the said grant, and such right is hereby expressly reserved to said electors.

(7) Any refusal or failure by said grantee, or its successors or assigns, to comply with any of the terms and conditions of this franchise shall constitute ground for forfeiture of said franchise, and all the rights granted hereunder.

(8) In the event that this franchise is forfeited for any reason the grantee, or its successors or assigns, shall thereafter remove all pipes, conduits, attachments, appliances and equipment of every kind and character belonging to said grantee from the streets, highways and alleys in as good condition as they were in prior to such removal. Section 4.¹¹ This ordinance shall take effect and be in force on the thirty-first

Section 4. "This ordinance shall take effect and be in force on the thirty-first day from and after its passage and approval.

Section 5. That the City Clerk of The City of San Diego be, and he is hereby authorized and directed, immediately after the approval of this ordinance, to cause the same to be published once in the city official newspaper of said City, to-wit: The Evening Tribune.

Passed and adopted by the Common Council of the City of San Diego, California, this 13th day of September 1926, by the following vote, to-wit: AYES---Councilmen Bruschi, Heilbron, Held, Maire and Stewart

NOES---None ABSENT-None

52

and signed in open session thereof by the President of said Common Council, this 13th day of September 1926.

JOHN L. BACON

I HEREBY CERTIFY that the foregoing ordinance was by a two-thirds vote of all the members of the said Common Council, present, put on its final passage at its first reading, this 13th day of September 1926.

ALLEN H. WRIGHT City Clerk of the City of San Diego, California, and Ex-Officio Clerk of the Common Council of the said City of San Diego. By FRED W. SICK, Deputy. I HEREBY APPROVE the foregoing ordinance this 14th day of September 1926. (SEAL) Attest: JOHN L. BACON ALLEN H. WRIGHT Mayor of the City of San Diego, California. City Clerk of the City of San Diego, California. By FRED W. SICK, Deputy.

> O R D I N A N C E N O. 1 O 7 O 5 AN ORDINANCE AUTHORIZING A MAJORITY OF THE MEMBERS OF THE HARBOR COMMISSION OF THE CITY OF SAN DIEGO TO LEASE CERT-AIN TIDELANDS IN THE BAY OF SAN DIEGO TO ANTONIO BREGANTE AND ANTONIO BREGANTE, JR., DOING BUSINESS UNDER THE FIRM NAME OF THE SUNSET SEA FOOD COMPANY.

BE IT ORDAINED, By the Common Council of the City of San Diego, as follows:

Section 1. A majority of the members of the Harbor Commission of the City of San Diego are hereby authorized and empowered to lease to Antonio Bregante and Antonio Bregante, Jr., doing business under the firm name and style of "The Sunset Sea Food Company", that certain piece or parcel of tidelands lying in the Bay of San Diego and described as follows:

The Northwest corner of Block 15, Municipal Tidelands, Subdivision

Tract No. 1, being 25 feet on Broadway and 100 feet on Belt Street.

Section 2. The term of said lease shall be five (5) years from and after the 29th day of July, 1926, with the privilege of renewal for an additional five years on the terms provided in the succeeding section.

Section 3. The rental for said premises shall be at the rate of Sixty Dollars (\$60.00) per month for the first five years, and in the event said lease shall be renewed the rental shall be a sum not to exceed Eighty Dollars (\$80.00) per month for the second five years.

Section 4. The lease to be granted by virtue of this ordinance shall contain a provision that the Common Council of the City of San Diego may at any time annul, change or modify said lease or any provision thereof, and said lease shall also contain all other provisions and limitations required by law, as well as reference to and inclusion of the terms and stipulations of lessees' application dated July 29, 1926.

Section 5. This ordinance shall take effect and be in force on the thirty-first day from and after its passage and approval.

Passed and adopted by the Common Council of the City of San Diego, California, this 13th day of September 1926, by the following vote, to-wit: AYES---Councilmen Bruschi, Heilbron, Held, Maire and Stewart NOES---None

.

ABSENT-None

and signed in open session thereof by the President of said Common Council, this 13th day of September 1926.

> JOHN L. BACON President of the Common Council of the City of San Diego, California.

I HEREBY CERTIFY that the foregoing ordinance was by a two-thirds vote of all the members of the said Common Council, present, put on its final passage at its first reading, this 13th day of September 1926.

ALLEN H. WRIGHT

City Clerk of the City of San Diego, California, and Ex-Officio Clerk of the Common Council of the said City of San Diego By FRED W. SICK, Deputy.

(SEAL)

(SEAL) Attest:

I HEREBY APPROVE the foregoing ordinance this 14th day of September 1926.

53

JOHN L. BACON

ALLEN H. WRIGHT Mayor of the City of San Diego, California. City Clerk of the City of San Diego, California. By FRED W. SICK, Deputy.

I HEREBY CERTIFY that the above and foregoing is a full, true and correct copy of Ordinances Nos. 10701, 10702, 10703, 10704 and 10705 of the Ordinances of the City of San Diego, California, as adopted by the Common Council of said City on the 13th day of September 1926 and approved by the Mayor of said City on the 14th day of September 1926.

ALLEN H. WRIGHT

City Clerk of the City of San Diego, California.

Deputy.

O R D I N A N C E N O. 1 O 7 O 6 AN ORDINANCE NAMING A CERTAIN UNNAMED STREET, COMMONLY KNOWN AS UPAS STREET, IN THE CITY OF SAN DIEGO, CALIFOR-NIA.

BE IT ORDAINED, by the Common Council, of the City of San Diego, California, as follows:

Section 1. That the name of that certain unnamed street, commonly known as Upas Street, lying southerly of Block 411, Horton's Addition, and northerly of the northerly line of Upas Street as Upas Street now exists, be and the same is hereby named Curlew Street.

section 2. That all ordinances and parts of ordinances in conflict with the provisions of this ordinance be, and the same are hereby repealed.

section 3. That this Ordinance shall take effect immediately upon its passage and approval.

Passed and adopted by the Common Council of the City of San Diego, California, this 20th day of September 1926, by the following vote, to-wit: AYES---Councilmen Bruschi, Heilbron, Held, Maire and Stewart

NOES---None

ABSENT-None

(SEAL)

and signed in open session thereof by the President of said Common Council, this 20th day of September 1926.

JOHN L. BACON

President of the Common Council of the City of San Diego, California.

I HEREBY CERTIFY that the foregoing ordinance was by a two-thirds vote of all the members of the said Common Council, present, put on its final passage at its first reading, this 20th day of September 1926.

ALLEN H. WRIGHT

City Clerk of the City of San Diego, California, and Ex-Officio Clerk of the Common Council of the said City of San Diego By FRED W. SICK, Deputy. I HEREBY APPROVE the foregoing ordinance this 20th day of September 1926.

(SEAL) Attest: JOHN L. BACON ALLEN H. WRIGHT Mayor of the City of Sam Diego, California. City Clerk of the City of San Diego, California. By FRED W. SICK, Deputy.

> O R D I N A N C E N O. 1 O 7 O 7 AN ORDINANCE ESTABLISHING THE GRADE OF UPAS STREET, IN THE CITY OF SAN DIEGO, CALIFORNIA, BETWEEN THE WESTERLY LINE OF REYNARD WAY AND A LINE DRAWN PARALLEL TO AND DISTANT 115.55 FEET EASTERLY FROM THE NORTHERLY PROLONG-ATION OF THE EASTERLY LINE OF DOVE STREET. CURLEW STREET, IN THE CITY OF SAN DIEGO, CALIFORNIA, BETWEEN THE NORTHER-

LY LINE OF UPAS STREET AND THE SOUTHERLY LINE OF EL PASO

TRACT.

BE IT ORDAINED by the Common Council of the City of San Diego, California, as follows:

Section 1. That the grade of Upas Street, in the City of San Diego, California, between the westerly line of Reynard Way and a line drawn parallel to and distant 115.55 feet easterly from the northerly prolongation of the easterly line of Dove Street, be, and the same is hereby established as follows:

At the intersection of Upas Street with Reynard Way; at the northwest corner, establish the grade at 115.70 feet; at the northeast corner, at 114.90 feet; at the southeast corner, at 113.25 feet; at the southwest corner, at 114.00 feet. At a point on the north line of Upas Street distant 54.72 feet east of the east line of Reynard Way, at 118.72 feet. At a point on the north line of Upas Street distant 20 feet east of the last named point, at 120.04 feet. At the intersection of the north line of Upas Street with the northwesterly line of Curlew Street, at 121.22 feet. At the intersection of the north line of Upas Street with the easterly line of Curlew Street, at 127.00 feet. At the intersection of the south line of Upas Street with the west line of Dove Street, at 118.55 feet. At the intersection of the south line of Upas Street with the east line of Dove Street, at 121.71 feet. At a point on the south line of Upas Street distant 7.97 feet east of the east line of Dove Street, at 122.55 feet. At a point on the south line of Upas Street distant 107.58 feet east of the last named point, at 126.00 feet.

Section 2. That the grade of Curlew Street, in the City of San Diego, California, between the northerly line of Upas Street and the southerly line of El Paso Tract, be, and the same is hereby established as follows: At the intersection of the north line of Upas Street with the northwesterly line of Curlew Street, establish the grade at 121.22 feet. At the intersection of the north line of Upas Street with the easterly line of Curlew Street, at 127.00 feet. At a point on the northwesterly line of Curlew Street distant 20 feet northeasterly from the intersection of the northwesterly line of Curlew Street with the north line of Upas Street, at 122.25 feet. At a point on the northwesterly line of Curlew Street distant 20 feet northeasterly from the last named point, at 123.15 feet. At the intersection of the northwesterly line of Curlew Street, the grade 54 to remain at 137.00 feet. At the intersection of the southeasterly line of Curlew Street with the south line of Block 411, Horton's Addition, establish the grade at 127.21 feet. At a point on the southeasterly line of Curlew Street distant 32.35 feet southwesterly from the southerly line of El Paso Tract, at 137.80 feet. At the intersection of the southeasterly line of Curlew Street with the southerly line of El Paso Tract, the grade to remain at 138.00 feet. Section 3. And the grades of the said streets between the points hereinbefore mentioned, shall have a uniform ascent and descent; all of said grade elevations to be above the datum line of levels as fixed by Ordinance No. 3950 of the Ordinances of said City. Section 4. This Ordinance shall take effect and be in force immediately upon its passage and approval. Passed and adopted by the Common Council of the City of San Diego, California, this 20th day of September 1926, by the following vote, to-wit: AYES---Councilmen Bruschi, Heilbron, Held, Maire and Stewart

NOES---None

this 20th day of September 1926.

ABSENT-None and signed in open session thereof by the President of said Common Council, this 20th day of September 1926.

members of the said Common Council, present, put on its final passage at its first reading,

Diego, California. I HEREBY CERTIFY that the foregoing ordinance was by a two-thirds vote of all the

ALLEN H. WRIGHT City Clerk of the City of San Diego, California, and Ex-Officio Clerk of the Common Council of the said City of San Diego (SEAL) I HEREBY APPROVE the foregoing ordinance this 20th day of September 1926. (SEAL) Attest: JOHN L. BACON ALLEN H. WRIGHT City Clerk of the City of San Diego, California. City Clerk of the City of San Diego, California. By FRED W. SICK, Deputy.

> ORDINANCE NO. 10708 AN ORDINANCE APPROPRIATING THE SUM OF \$3600.00 FROM THE RESERVE FUND OF THE CITY OF SAN DIEGO, FOR THE PURPOSE OF PURCHASING THE EAST 40 FEET OF LOTS 20, 21, 22 AND 23, BLOCK 19, TERALTA, IN THE CITY OF SAN DIEGO, CALIF-

ORNIA. WHEREAS, it appearing to this Common Council that the public interest, convenience and necessity of The City of San Diego demand the installation of a booster pump on the East San Diego distributing system in order to provide adequate pressure to furnish East San Diego territory with an adequate water supply, and in order to protect the public health and safety of the inhabitants of said territory, and that it is necessary to purchase land upon which a booster pump may be installed, NOW, THEREFORE,

BE IT ORDAINED By the Common Council of The City of San Diego, as follows:

Section 1. That the sum of thirty-six hundred dollars (\$3600.00) be, and the same is hereby set aside and appropriated from the Reserve Fund of The City of San Diego, for the purpose only and exclusively of purchasing the east 40 feet of lots 20, 21, 22 and 23, block 19, Teralta, in The City of San Diego, upon which a booster pump for the East San Diego distributing system may be installed.

Section 2. This is an ordinance for the immediate preservation of the public peace, health and safety, and one of urgency, and shall take effect and be in force from and after its passage and approval.

AUDITOR'S CERTIFICATE. I HEREBY CERTIFY that the appropriation made, or indebtedness incurred, by reason of the provisions of the annexed ordinance, can be made or incurred without the violation of any of the provisions of the Charter of the City of San Diego, California.

Dated Sept. 20 1926.

NOES---None ABSENT-None H. L. MOODY

JOHN L. BACON

President of the Common Council of the City of San

Auditor of the City of San Diego, California.

Passed and adopted by the Common Council of the City of San Diego, California, this 20th day of September 1926, by the following vote, to-wit: AYES---Councilmen Bruschi, Heilbron, Held, Maire and Stewart

and signed in open session thereof by the President of said Common Council, this 20th day of September 1926.

JOHN L. BACON

President of the Common Council of the City of San Diego, California.

يعترنه وبالهاية

I HEREBY CERTIFY that the foregoing ordinance was by a two-thirds vote of all the members of the said Common Council, present, put on its final passage at its first reading, this 20th day of September 1926. ALLEN H. WRIGHT

City Clerk of the City of San Diego, California, and Ex-Officio Clerk of the Common Council of the said City of San Diego. By FRED W. SICK, Deputy. I HEREBY APPROVE the foregoing ordinance this 20th day of September 1926. (SEAL) Attest: JOHN L. BACON ALLEN H. WRIGHT City Clerk of the City of San Diego, California. By FRED W. SICK, Deputy.

ORDINANCE NO. 10709

AN ORDINANCE CALLING A SPECIAL ELECTION FOR THE SUBMIS-SION OF A PROPOSITION TO ANNEX TO THE CITY OF SAN DIEGO CERTAIN ADDITIONAL TERRITORY DESIGNATED AS LA MESA COL-ONY TO THE QUALIFIED ELECTORS RESIDING THEREIN.

WHEREAS, on the 3rd day of September, 1926, a petition was filed with the Common Council of The City of San Diego asking that said The City of San Diego annex to said City certain territory described in said petition, and hereinafter designated as La Mesa Colony; and

WHEREAS, it appearing to the satisfaction of said Common Council that the names of one-fourth of the qualified electors residing within the territory described in said petition as shown by the registration of voters of the County of San Diego, in which such territory is situate, appear signed on said petition, as required by Section 2 of the Annexation Act of 1913, NOW, THEREFORE, in pursuance of said Section 2 of said Annexation Act of 1913:

BE IT ORDAINED By the Common Council of The City of San Diego, as follows: Section 1. That a Special Election be, and the same is hereby proclaimed and called, to be held in the said territory hereinafter described, on the 18th day of November, A.D. 1926, at which said election there is hereby submitted to the qualified electors of said hereinafter described territory the following proposition of the Common Council of said City to annex to, incorporate in and make part of The City of San Diego said territory hereinafter described.

PROPOSITION I.

Shall the territory herein designated as La Mesa Colony, and particularly described as follows: All that portion of the County of San Diego, State of California, embraced within the following described boundaries, to-wit:

Beginning at the northwesterly corner of Lot 1, of La Mesa Colony, as shown on Map No. 346, on file in the office of the County Recorder of San Diego County, California; thence easterly along the northerly line of La Mesa Colony to an intersection with the easterly line of Reservoir Drive; thence southerly and southwesterly along the easterly and southeasterly line of Reservoir Drive to an intersection with the northwesterly line of Cajon Avenue; thence northeasterly along the northwesterly line of Cajon Avenue to an intersection with the northwesterly prolongation of the northwesterly line of Lot 24, La Mesa Colony, according to said map; thence southeasterly along the northwesterly prolongation of the northeasterly line of said Lot 24, and southeasterly along the easterly line of Lots 22, 21, 20 and 19, La Mesa Colony, to the southeasterly along the southwesterly line of Lots 22, 21, 20 and 19, La Mesa Colony, to the southeasterly corner of said Lot 19; thence westerly along the goutherly line of Lots 19, 18, 8 and 7, La Mesa Colony, to the southwesterly corner of said Lot 7; thence northerly along the westerly line of La Mesa Colony, according to said Map No. 346, to the place of beginning; be annexed to The City of San Diego?

The property above described after such annexation to be subject to taxation equally with the property within The City of San Diego, to pay the following outstanding bonded indebtedness of The City of San Diego, to-wit:

A bond issue of \$78,000.00, bearing interest at the rate of 4-1/2% per annum, issued by the Common Council of The City of San Diego, for the purpose of refunding the indebtedness of said City in the sum of \$260,000.00, as evidenced by certain municipal bonds for sewer construction, said issue being authorized by Ordinace No. 483 of the ordinances of said City, passed and adopted by the Common Council of said City December 20, 1897, and approved by the Mayor thereof December 21, 1897, in pursuance of an Act of the Legislature of the State of California, approved March 9, 1897, entitled, "An Act authorizing the Common Council, board of trustees, or other governing body of any incorporated city or town other than cities of the first class, to refund its indebtedness, to issue bonds therefor, and to provide for the payment of the same." That the total amount of said bonded indebtedness outstanding at this date is \$78,000.00.

A bonded indebtedness of \$600,000.00, bearing interest at the rate of 4-1/2% per annum, for the acquisition of a water supply, rights of way, water works, pumps, reservoirs, etc. That the total amount of said bonded indebtedness outstanding at this date is \$226,000.00.

A bonded indebtedness of \$37,000.00 for acquiring land and constructing buildings for the Fire Department, bearing interest at the rate of 4-1/2% per annum. That the total amount of said bonded indebtedness outstanding at this date is \$14,000.00.

A bonded indebtedness of \$140,000.00 for sewer improvements, bearing interest at the rate of 4-1/2% per annum. That the total amount of said bonded indebtedness outstanding at this date is \$59,500.00.

A bonded indebtedness of \$199,000.00 for water works improvements, bearing interest at the rate of 4-1/2% per annum. That the total amount of said bonded indebtedness outstanding at this date is \$84,575.00.

A bonded indebtedness of \$75,000.00 for construction and completion of the B Street Conduit, bearing interest at the rate of 4-1/2% per annum. That the total amount of said bonded indebtedness outstanding at this date is \$37,500.00.

A bonded indebtedness of \$54,000.00 for the replacement of the water main in 30th Street, bearing interest at the rate of 4-1/2% per annum. That the total amount of said bonded indebtedness outstanding at this date is \$27,000.00.

A bonded indebtedness of \$59,108.55 for the construction of a water main from 5th Street and University Agenue to the Old Town Reservoir, bearing interest at the rate of 4-1/2% per annum. That the total amount of said bonded indebtedness outstanding at this date is \$30,608.55.

A bonded indebtedness of \$265,891.45 for the general enlargement and extension of the water system of The City of San Diego, bearing interest at the rate of 4-1/2% per annum. That the total amount of said bonded indebtedness outstanding at this date is \$134,391.45. A bonded indebtedness of \$151,933.71, for the construction of certain reservoirs and the repair of other reservoirs, bearing interest at the rate of 4-1/2% per annum. That the total amount of said bonded indebtedness outstanding at this date is \$75,933.71.

55

A bonded indebtedness of \$70,000.00 for the construction of certain boulevards and roads in said City, bearing interest at the rate of 4-1/2% per annum. That the total amount of said bonded indebtedness outstanding at this date is \$32,000.00.

A bonded indebtedness of \$50,000.00 for the construction of seven reinforced concrete culverts, bearing interest at the rate of 4-1/2% per annum. That the total amount of said bonded indebtedness outstanding at this date is \$21,500.00.

A bonded indebtedness of \$65,000.00 for the construction of buildings and the completion of other buildings for the Fire Department of The City of San Diego, bearing interest at the rate of 4-1/2% per annum. That the total amount of said bonded indebtedness outstanding at this date is \$27,000.00.

A bonded indebtedness of \$52,894.54 for the enlargement and extension of the main sewer system of The City of San Diego, bearing interest at the rate of 4-1/2% per annum. That the total amount of said bonded indebtedness outstanding at this date is \$24,394.54.

A bonded indebtedness of \$12,834.58 for the construction of sewers in Florence Heights, bearing interest at the rate of 4-1/2% per annum. That the total amount of said bonded indebtedness outstanding at this date is \$3,334.58. A bonded indebtedness of \$34,112.00 for the La Jolla Sewer system, bearing interest

A bonded indebtedness of \$34,112.00 for the La Jolla Sewer system, bearing interest at the rate of 4-1/2% per annum. That the total amount of said bonded indebtedness outstanding at this date is \$15,112.00.

A bonded indebtedness of \$340,000.00 for the construction of additions to the water system of The City of San Diego, bearing interest at the rate of 4-1/2% per annum. That the total amount of said bonded indebtedness outstanding at this date is \$205,000.00. A bonded indebtedness of \$92,500.00 for the extension and addition to the City's

A bonded indebtedness of \$92,500.00 for the extension and addition to the City's sewer system north of Upas Street and east of Indiana Street, bearing interest at the rate of 4-1/2% per annum. That the total amount of said bonded indebtedness outstanding at this date is \$55,000.00.

A bonded indebtedness of \$26,000.00 for the extension and addition to the City's sewer system north of Juniper Street to University Avenue and east of the City Park; bearing interest at the rate of 4-1/2% per annum. That the total amount of said bonded indebtedness outstanding at this date is \$16,250.00.

A bonded indebtedness of \$74,500.00 for the extension and addition of the City's sewer system in portions of Arnold & Choate's Addition, Mission Hills, Horton's Addition, Palm Heights, Idylwild, Middletown, Middletown Addition, and other adjacent territory, and a gravity line of sewers to carry the sewage handled by the ejector at Fifth Street and University Avenue; bearing interest at the rate of 4-1/2% per annum. That the total amount of said bonded indebtedness outstanding at this date is \$44,500.00.

A bonded indebtedness of \$1,000.000.00 for the improvement of the 1400 acre Public Park, bearing interest at the rate of 4-1/2% per annum. That the total amount of said bonded indebtedness outstanding at this date is \$625,000.00.

A bonded indebtedness of \$1,000,000.00 for a municipal wharf, and other harbor improvements, bearing interest at the rate of 4-1/2% per annum. That the total amount of said bonded indebtedness outstanding at this date is \$650,000.00.

A bonded indebtedness of \$80,000.00 for the extension of the fire system of the City, bearing interest at the rate of 4-1/2% per annum. That the total amount of said bonded indebtedness outstanding at this date is \$52,000.00.

A bonded indebtedness of \$120,000.00 for the extension of the sewer system of the City, bearing interest at the rate of 4-1/2% per annum. That the total amount of said bonded indebtedness outstanding at this date is \$78,000.00.

A bonded indebtedness of \$54,000.00 for the improvement of various streets and highways in The City of San Diego, bearing interest at the rate of 4-1/2% per annum. That the total amount of said bonded indebtedness outstanding at this date is \$34,750.00.

A bonded indebtedness of \$340,000.00 for the extension of the water system of the City, bearing interest at the rate of 4-1/2% per annum. That the total amount of said bond. ed indebtedness outstanding at this date is \$221,000.00.

A bonded indebtedness of \$75,000.00 for the acquisition and equipment of public playgrounds in said City, bearing interest at the rate of 4-1/2% per annum. That the total amount of said bonded indebtedness outstanding at this date is \$48,750.00.

A bonded indebtedness of \$10,000.00 for the construction of a public comfort station, bearing interest at the rate of 4-1/2% per annum. That the total amount of said bonded indebtedness outstanding at this date is 33,000.00.

A bonded indebtedness of \$2,500,000.00 for the acquisition of water works and water rights, including lands, dams, damsites, reservoirs, reservoir sites, rights of way, pipe lines, conduits and water filtering plant for the use of said City, bearing interest at the rate of 4-1/2% per annum. That the total amount of said bonded indebtedness outstanding at this date is \$1,687,500.00.

A bonded indebtedness of \$275,000.00 for the improvement of the water system of The City of San Diego, bearing interest at the rate of 4-1/2% per annum. That the total amount of said bonded indebtedness outstanding at this date is \$192,500.00.

A bonded indebtedness of \$850,000.00 for the improvement of Balboa Park, bearing interest at the rate of 5% per annum. That the total amount of said bonded indebtedness outstanding at this date is \$595,000.00.

A bonded indebtedness of \$705,000.00 for the improvement of the water system of The City of San Diego, bearing interest at the rate of 5% per annum. That the total amount of said bonded indebtedness outstanding at this date is \$494,125.00.

A bonded indebtedness of \$1,500.000.00 for the acquisition of water works and water rights, including lands, dam, dam site, reservoir, reservoir site and rights of way, and the right to use wagon roads, telephone lines and other property rights in connection with said water works and property, bearing interest at the rate of 4-1/2% per annum. That the total amount of said bonded indebtedness outstanding at this date is \$1,050,000.00.

A bonded indebtedness of \$400,000.00 for additional harbor improvements in said That the total amount of said bond-City, bearing interest at the rate of 5% per annum. ed indebtedness outstanding at this date is \$280,000.00.

A bonded indebtedness of \$100,000.00 for the acquisition, construction and completion of the Dulzura Conduit, bearing interest at the rate of 5% per annum. That the total amount of said bonded indebtedness outstanding at this date is \$75,000.00.

A bonded indebtedness of \$682,200.00 for the acquisition, construction and completion of the Lower Otay Dam, bearing interest at the rate of 5% per annum. That the total amount of said bonded indebtedness outstanding at this date is \$526,700.00.

A bonded indebtedness of \$1,000,000.00 for the acquisition, construction and completion of a masonry dam at the Barrett Dam Site, bearing interest at the rate of 5% per annum. That the total amount of said bonded indebtedness outstanding at this date is \$850,000.00.

A bonded indebtedness of \$200,000.00 for the acquisition, construction and comple tion of improvements and extensions to the San Diego-Otay wood-stave pipe line, and for the acquisition, construction and completion of extensions and additions to the water distributing system within the City, bearing interest at the rate of 5% per annum. That the total amount of said bonded indebtedness outstanding at this date is \$170,000.00.

A bonded indebtedness of \$80,000.00 for the improvement of Tide Street in said City, bearing interest at the rate of 5% per annum. That the total amount of said bonded indebtedness outstanding at this date is \$68,000.00.

A bonded indebtedness of \$250,000.00 for the acquisition, construction and completion of a reinforced concrete bulkhead for a solid fill pier in the Bay of San Diego north of the Municipal Pier, and for dredging on either side and at the end of said bulkhead, bearing interest at the rate of 5% per annum. That the total amount of said bonded indebtedness outstanding at this date is \$212,500.00.

A bonded indebtedness of \$500,000.00 for the completion of Barrett Dam, bearing interest at the rate of 5% per annum. That the total amount of said bonded indebtedness outstanding at this date is \$437,500.00.

A bonded indebtedness of \$70,000.00 for the improvement of Imperial Avenue, between 32nd Street and 40th Street, and of 40th Street, from Imperial Avenue to the County Highway, and of Imperial Avenue, through Encanto, bearing interest at the rate of 5% per annum. That the total amount of said bonded indebtedness outstanding at this date is \$55,000.00.

A bonded indebtedness of \$30,000.00 for the improvement of Balboa Park Boulevard, bearing interest at the rate of 5% per annum. That the total amount of said bonded indebted-ness outstanding at this date is \$21,000.00.

A bonded indebtedness of \$325,000.00 for the construction of additions to the water distributing system, and the construction of a steel stand pipe in The City of San Diego, bearing interest at the rate of 5% per annum. That the total amount of said bonded indebtedness outstanding at this date is \$298,000.00.

A bonded indebtedness of \$495,500.00 for the construction of Municipal Pier No. 2, bearing interest at the rate of 5% per annum. That the total amount of said bonded indept-edness outstanding at this date is \$458,000.00. A bonded indeptedness of \$400,000.00 for the acquisition of a second main water

conduit from the Lower Otay Reservoir to the Bonita Wye, in the County of San Diego, State

of California, bearing interest at the rate of 5% per annum. That the total amount of said bonded indebtedness outstanding at this date is \$370,000.00.

57

A bonded indebtedness of \$250,000.00 for the acquisition, construction and completion of certain municipal improvements in the Bay of San Diego, which improvements consist of the dredging out of the bottom of the Bay of San Diego between the foot of Columbia Street and a point approximately the foot of Eighth Street, together with the construction of a bulkhead, and the filling of the tide lands back of said bulkhead, bearing interest at the rate of 5% per annum. That the total amount of said bonded indebtedness outstanding at this date is \$242,000.00.

A bonded indebtedness of \$225,000.00 for the improvement and completion of Municipal Pier No. 2, in the Bay of San Diego, bearing interest at the rate of 5% per annum. That the total amount of said bonded indebtedness outstanding at this date is \$219,000.00.

A bonded indebtedness of \$4,500,000.00 for the acquisition of lands, dam site, reservoir, reservoir site, rights of way, pipe lines, conduits and water filtering plant for a dam, and the acquisition, construction and completion of a dam at El Capitan Dam Site No. 2, on the San Diego River, in the County of San Diego, bearing interest at the rate of 5% per annum. That the total amount of said bonded indebtedness outstanding at this date is \$4,387,500.00.

A bonded indebtedness of \$100,000.00 for the construction of a trunk line sewer in East San Diego, in The City of San Diego, bearing at the rate of 6% per annum. That the tot al amount of said bonded indebtedness outstanding at this date is \$87,500.00.

A bonded indebtedness of \$500,000.00 for the acquisition of an option to purchase the San Dieguito Water System, located in the County of San Diego, State of California, bearing interest at the rate of 4-1/2% per annum. That the total amount of said bonded indebtedness outstanding at this date is \$500,000.00.

That the total amount of the bonded indebtedness authorized and incurred by said The City of San Diego is \$21,276,474.83.

That the total amount of said bonded indebtedness outstanding at this date is \$16,200,924.83.

Section 2. For the purpose of this election, the territory hereinbefore described shall be referred to and designated as La Mesa Colony.

Section 3. Said election shall be held in the district hereinbefore described and referred to herein as La Mesa Colony, on the 18th day of November, 1926, and the said election shall be conducted as in this ordinance, and under and in conformity with an Act of the Legislature of the State of California, entitled, "An Act to provide for the alteration of the boundaries of and for the annexation of territory to municipal corporations, for the incorporation of such annexed territory in and as part hereof, and for the districting, government and municipal control of such annexed territory," approved June 11, 1913, and amendments thereof, and in accordance with the laws of the State of California provided.

Section 4. The ballot provided at said election shall be so printed as to state the proposition set out in Section One of this ordinance, in manner and form following:

"Shall La Mesa Colony be annexed to The City of San Diego, and the property therein be, after such annexation, subject to taxation equally with the property within said City, to pay the following outstanding bonded indebtedness:

			,
Improvement or	Amount of	Outstanding	Maximum
improvements for	bonded in-	at date of	rate of
which said indebt-			interest
edness was incurred.	ness in-	ation of not-	payable.
	curred.	ice.	· · ·
Refunding,	\$ 260,000.00	\$ 78,000.00	4-1/2%
Water,	600,000.00	226,000.00	4 - 1/2%
Fire Improvement,	37,000.00	14,000.00	4 - 1/2%
Sewer Extension,	140,000.00	59,500.00	4-1/2%
Water Improvement,	199,000.00	84,575.00	4-1/2%
B Street Conduit,	75,000.00	37,500.00	4 - 1/2%
- 30th Street Main,	54,000.00	27,000.00	4-1/2%
Water Extension,	59,108.55	30,608.55	4-1/2%
Water Enlargement and Extension		134,391.45	4 - 1/2%
Reservoir,	151.933.71	75,933.71	4 - 1/2%
Boulevard and Road,	70,000.00	32,000.00	4 - 1/2%
Boulevard and Hoad, Concrete Culvert, Fire Department,	50,000,00	21,500,000	4-1/2%
Fire Department,	65,000.00	27,000.00	4-1/2%
Sewer Improvement,	65,000.00 52,894.54	24,394.54	4 - 1/2%
Florence Heights Sewer,	12,834.58	3,334.58	4-1/2%
La Jolla Sewer,	34,112.00	15,112.00	4 - 1/2%
Water Addition,	340,000.00	205,000.00	4-1/2%
North Park Sewer,	92,500.00	55,000.00	4 - 1/2%
Switzer Canyon Sewer,	26,000.00	16,250.00	4 - 1/2%
West Side Sewer,	74,500.00	44,500.00	4 - 1/2%
Park Improvement,	1,000,000.00	625,000.00	4 - 1/2%
Harbor Improvement, 1912,	1,000,000.00	650,000.00	4 - 1/2%
Fire Department,	80,000.00	52,000.00	4 - 1/2%
North and East Sewer Extensions	, 120,000,00	78,000.00	4-1/2%
Street Improvement,	54,000.00	. 34,750.00	4-1/2%
Water Extension, 1913,	340,000.00	221,000.00	4 - 1/2%
Playgrounds Purchase,	75,000.00	4 48,7 50.00	4-1/2%
Municipal Improvement (Comfort		· · ·	
Station),	10,000.00	3,000.00	4-1/2%
Water Improvement, 1913,	2,500,000.00	1,687,500.00	4-1/2%
Water Development,	275,000.00		4 - 1/2%
Park Improvement No. 2,	850,000.00	595,000.00	5%
Water Conservation,	705,000.00	494,125.00	5%
Water Improvement,	1,500,000.00	1,050,000.00	4-1/2%
Harbor Improvement, 1914,	400,000.00	280,000.00	5% 5%
Dulzura Conduit,	100,000.00	75,000.00	5%
Lower Otay Dam,	682,200.00	526,700.00	5%
Barrett Dam,	1,000,000.00	850,000.00	5%
Otay Pipe Line & Distributing			- 1
System,	200,000.00	170,000.00	5%
Tide Street Improvement,	80,000.00	68,000.00	5% 5% 5%
San Diego Pier,	250,000.00	212,500.00	5%
Barrett Dam Completion,	500,000.00	437,500.00	5%
Imperial Avenue Improvement,	70,000.00	55,000.00	5%
Balboa Park Boulevard,	30,000.00	21,000.00	5%
Stand Pipe and Mains,	325,000.00	298,000.00	5%
		•	4 · · ·

58		• *		·
Municipal Fier No. 2, Bonita Pipe Line, Harbor Bulkhead, South Warehouse, El Capitan Dam, Trunk Line Sewer, San Dieguito Water, Total bonded indebtedness o: be Total outstanding indebtednes	eing \$21,276,474.83.	- /	· · · ·	
· · · · · · · · · · · · · · · · · · ·		YES :	:	
"Shall La Mesa Colony I ty therein be, after such an erty within said City, to pa Improvement or improvements for which said indebt- edness was incurred.	nnexation, subject t	o taxation equally w	ith the prop- btedness: Maximum rate of	, : * * *
Refunding, Water, Fire Improvement, Sewer Extension, Water Improvement, B Street Conduit, 30th Street Main, Water Extension, Water Enlargement and Extensions Reservoir, Boulevard and Road, Concrete Culvert, Fire Department, Sewer Improvement, Florence Heights Sewer, La Jolla Sewer, Water Addition, North Park Sewer, Switzer Canyon Sewer, West Side Sewer, Park Improvement, 1912, Fire Department, Harbor Improvement, 1912, Fire Department, North and East Sewer Extensions, Street Improvement, Water Extension, 1913, Playgrounds Purchase, Municipal Improvement (Comfort	151,933.7170,000.0050,000.0065,000.0052,894.5412,834.5834,112.00340,000.0092,500.0026,000.0074,500.001,000,000.001,000,000.0080,000.00	$\begin{array}{r} \textcircled{3} \\ 78,000.00 \\ 226,000.00 \\ 14,000.00 \\ 59,500.00 \\ 84,575.00 \\ 37,500.00 \\ 27,000.00 \\ 27,000.00 \\ 30,608.55 \\ 134,391.45 \\ 75,933.71 \\ 32,000.00 \\ 21,500.00 \\ 21,500.00 \\ 27,000.00 \\ 24,394.54 \\ 3,334.58 \\ 15,112.00 \\ 205,000.00 \\ 55,000.00 \\ 55,000.00 \\ 16,250.00 \\ 44,500.00 \\ 625,000.00 \\ 52,000.00 \\ 52,000.00 \\ 52,000.00 \\ 78,000.00 \\ 34,750.00 \\ 221,000.00 \\ 48,750.00 \end{array}$	$\begin{array}{c} 4-1/2\% \\ 4-1/2$	
Municipal Improvement (Comfort Station), Water Improvement, 1913, Water Development, Park Improvement No. 2, Water Conservation, Water Improvement, Harbor Improvement, 1914, Dulzura Conduit, Lower Otay Dam, Barrett Dam,	10,000.00 $2,500,000.00$ $275,000.00$ $850,000.00$ $705,000.00$ $1,500,000.00$ $400,000.00$ $100,000.00$ $682,200.00$ $1,000,000.00$	3,000.00 1,687,500.00 192,500.00 595,000.00 494,125.00 1,050,000.00 280,000.00 75,000.00 526,700.00 850,000.00	$\begin{array}{c} 4-1/2\%\\ 4-1/2\%\\ 4-1/2\%\\ 5\%\\ 5\%\\ 4-1/2\%\\ 5\%\\ 5\%\\ 5\%\\ 5\%\\ 5\%\\ 5\%\\ 5\%\end{array}$	
Otay Pipe Line & Distributing System, Tide Street Improvement, San Diego Pier, Barrett Dam completion, Imperial Avenue Improvement, Balboa Park Boulevard, Stand Pipe and Mains, Municipal Pier No. 2, Bonita Pipe Line, Harbor Bulkhead, South Warehouse, El Capitan Dam, Trunk Line Sewer, San Dieguito Water, Total bonded indebtedness of	200,000.00 80,000.00 250,000.00 500,000.00 70,000.00 30,000.00 325,000.00 495,500.00 400,000.00 250,000.00 225,000.00 4,500,000.00 100,000.00 500,000.00 500,000.00	87,500.00 500,000.00	5% 5% 5% 5% 5% 5% 5% 5% 5% 5% 5% 6% 4-1/2% incurred being	
Total outstanding bonded in	· · · · · · · · · · · · · · · · · · ·	1		

In addition to the directions which the General Law of the State required to be printed on the ballot, it shall contain the following directions to the voter: "If you desire to vote in favor of the annexation of La Mesa Colony to The City of San Diego, stamp a cross (X) in the voting square at the right of and opposite the word 'Yes,' which is in the square at the right of the first proposition. If you desire to vote against such annexation, stamp a cross (X) in the voting square at the right of and opposite the voting square at the right stamp a cross (X) in the voting square at the right of and opposite the word 'No,' which is in the square at the right of the second proposition." In respects not provided for in this ordinance, the ballot to be used at said election, as to its form, shall conform to the provisions of the General Law of the State

:

:

NO

:

.

of California touching municipal elections, and in accordance with the Act of the Legislature of the State of California of 1913, entitled, "An Act to provide for the alteration of the boundaries of and for the annexation of territory to municipal corporations, for the incorporation of such annexed territory in and as a part thereof, and for the districting, government and municipal control of such annexed territory," approved June 11, 1913, in effect August 10, 1913, and the acts amendatory thereof and supplemental thereto.

Section 5. Electors voting at said election shall indicate their choice on said proposition by stamping a cross (x) in the voting square at the right of the word "Yes," or in the voting square at the right of the word "No."

If an elector shall have stamped a cross (X) in the voting square after the printed word "Yes," the vote of such elector shall be counted in favor of the annexation of the territory referred to in such proposition to The City of San Diego; and if an elector shall have stamped a cross (X) in the voting square after the printed word "No," the vote of such elector shall be counted against such annexation.

Section 6. For the purpose of this said election, the election precinct of said La Mesa Colony is hereby bounded and defined as follows:

All that portion of the County of San Diego, embraced within the following described boundaries:

Beginning at the northwesterly corner of Lot 1, of La Mesa Colony, as shown on Map No. 346, on file in the office of the County Recorder of San Diego County, California; thence easterly along the northerly line of La Mesa Colony to an intersection with the easterly line of Reservoir Drive; thence southerly and southwesterly along the easterly and southeasterly line of Reservoir Drive to an intersection with the northwesterly line of Cajon Avenue; thence northeasterly along the northwesterly line of Cajon Avenue to an intersection with the northwesterly prolongation of the northeasterly line of Lot 24, La Mesa Colony, according to said map; thence southeasterly along the northwesterly prolongation of the northeasterly line of said Lot 24, and southeasterly and southerly along the casterly and easterly line of said Lot 24, and southerly along the easterly line of Lots, 22, 21 20 and 19, La Mesa Colony, to the southeasterly corner of said Lot 19; thence westerly along the southerly line of Lots 19, 18, 8 and 7, La Mesa Colony, to the southwesterly corner of said Lot 7; thence northerly along the westerly line of La Mesa Colony, according to said Map No. 346, to the place of beginning.

The polling place and officers of said election in said precinct are as follows: Polling Flace: Koch Shop, El Cjaon Boulevard, near Acacia Park. Inspector: Chas. A. Weston

Judges: Leo Ferguson and Mrs. Anna Grace Luce.

Section 7. The City Clerk of The City of San Diego is hereby directed to procure and have printed the requisite number of ballots and other printed matter, and to procure water supplies may be necessary for use in said Special Election as may be required by law; and therein is hereby appropriated out of the Special Election Fund the sum of five hundred dollars (\$500.00), to meet the expenditures authorized to be made by said Clerk, and the other expenses incidental to said election.

Section 8. The City Clerk of said City is further hereby directed to cause a notice of this election to the qualified voters of said La Mesa Colony, above described, to be published at least once a week for a period of four (4) successive weeks next preceding the date of said election, after this ordinance goes into effect, such publication to be made in THE LA MESA SCOUT a newspaper of general circulation published in the County of San Diego, outside of The City of San Diego.

Section 9. This ordinance shall take effect and be in force on the thirty-first day from and after its passage and approval.

AUDITOR'S CERTIFICATE. I HEREBY CERTIFY that the appropriation made, or indebtedness incurred, by reason of the provisions of the annexed ordinance, can be made or incurred without the violation of any of the provisions of the Charter of the City of San Diego, California.

Dated Sept. 20 1926.

H. L. MOODY

by C. K. STOUT, Chief Deputy Auditor of the City of San Diego, California.

Passed and adopted by the Common Council of the City of San Diego, California,

this 20th day of September 1926, by the following vote, to wit:

AYES---Councilmen Heilbron, Held, Maire and Stewart

NOES---None

ABSENT-Councilman Bruschi

and signed in open session thereof by the President of said Common Council, this 20th day of September 1926.

JOHN L. BACON

President of the Common Council of the City of San Diego, California.

I HEREBY CERTIFY that the foregoing ordinance was by a two-thirds vote of all the members of the said Common Council, present, put on its final passage at its first passage, this 20th day of September, 1926.

ALLEN H. WRIGHT

City Clerk of the City of San Diego, California, and Ex-Officio Clerk of the Common Council of the said City of San Diego. By FRED W. SICK, Deputy.

(SEAL)

I HEREBY APPROVE the foregoing ordinance this 20th day of September 1926. (SEAL) Attest: JOHN L. BACON

ALLEN H. WRIGHT Mayor of the City of San Diego, California. City Clerk of the City of San Diego, California. By FRED W. SICK, Deputy.

ORDINANCE NO. 10710

AN ORDINANCE CALLING A SPECIALELECTION FOR THE SUB-MISSION OF A CERTAIN ORDINANCE TO THE ELECTORS OF THE CITY OF SAN DIEGO, CALIFORNIA, AND APPROPRIATING THE SUM OF \$7500.00 FROM THE SPECIAL ELECTION FUND TO DE-

FRAY THE EXPENSES THEREOF.

WHEREAS, on the 7th day of September, 1926, a petition was filed with the Common Council of The City of San Diego requesting the submission of a proposed ordinance setting aside and granting to the State of California, as a site for and for the use of the State Teachers College of San Diego for school and educational purposes a certain portion of Balboa Park, in The City of San Diego; and

WHEREAS, it appearing to the satisfaction of said Common Council that said petition is signed by registered electors of The City of San Diego equal in number to fifteen per cent. of the entire vote cast for all condidated for Mayor at the last preceding general election at which a Mayor was elected, and contains a request that said ordinance be submitted forthwith to a vote of the people at a special election; NOW THEREFORE. Section 1. Pursuant to the authority vested in the Common Council of The City of San Diego, California, by Section 2, Chapter IV, Article 1 of the City Charter:

PROCLAMATION IS HEREBY MADE that on Tuesday, the 23rd day of November, A.D. 1926, a Special Election will be held in The City of San Diego, California, for the purpose of Submitting to the vote of the electors of The City of San Diego a certain proposed ordinance, entitled, "An Ordinance setting aside and granting to the State of California as a site for and for the use of the State Teachers College of San Diego for school and educational purposes a certain portion of Balboa Park," which said ordinance is in the words and figures following, to-wit:

> "ORDINANCE NO. AN ORDINANCE SETTING ASIDE AND GRANTING TO THE STATE OF CALIFORNIA AS A SITE FOR AND FOR THE USE OF THE STATE TEACHERS COLLEGE OF SAN DIEGO FOR SCHOOL AND EDUCATIONAL PURPOSES A CERTAIN PORTION OF BALEOA PARK.

WHEREAS, the State of California is desirous of acquiring and using a portion of Balboa Park as a site for and for the use of the State Teachers College of San Diego to be used for school and educational purposes; and

WHEREAS, a petition has been presented to this Council signed by electors equal in number to fifteen per cent. of the entire vote cast for all candidates for Mayor at the last preceding general election at which a mayor was elected, which contains a request that the ordinance accompanying said petition be submitted forthwith to a vote of the people at a special election called for that purpose, NOW, THEREFORE,

BE IT ORDAINED By the Common Council of the City of San Diego as follows:

Section 1. That the City of San Diego set aside and grant to the State of California as a site for and for the use of the State Teachers College of San Diego to be used for school and educational purposes, the following described piece or portion of Balboa Park situate within the city of San Diego, County of San Diego, State of California, to-wit:

Beginning at the intersection of the southerly prolongation of the westerly line of Arizona Street with the southerly line of Upas Street as established by an Act of the California Legislature approved June 20, 1923, entitled, 'An Act dedicating certain portions of Balboa Park, in the City of San Diego, California, for public street purposes;' thence southerly along the southerly prolongation of the westerly line of Arizona Street a distance of 2250 feet; thence at right angles westerly to an intersection with a line drawn parallel to and distant 50 feet easterly (measured at right angles) from that certain line described in Ordinance No. 5312 of the ordinances of said City of San Diego as the course to be followed in the construction of an electric railway by the San Diego Electric Railway Company, a franchise for which was granted by said ordinance; thence northerly along a line drawn parallel to, and on the easterly side of, and distant 50 feet from said line and course of the San Diego Electric Railway Company to an intersection with the southerly line of Upas Street; thence easterly along the southerly line of Upas Street to an intersection with the southerly prolongation of the westerly line of A labama Street; thence southerly along last named prolonged line to an intersection with the southerly line of Upas Street as first defined herein; thence easterly along the southerly line of Upas Street to an intersection with the southerly prolongation of the westerly line of Arizona Street to the point of beginning, containing one hundred and twenty-five acres, more or less, reserving, however, the right to use a strip of such land for a highway or drive one hundred feet in width and extending southerly from the southerly end of Florida Street and as a prolongation thereof southerly through said tract, following the contour of the valley or canyon as nearly as convenient and practicable.

Section 2. This Ordinance shall take effect and be in force on the thirty-first day from and after its passage and approval.

Passed and adopted by the Common Council of the City of San Diego, California, this day of August, 1926, by the following vote, to-wit:

And signed in open session thereof by the President of said Common Council this day of August, 1926.

President of the Common Council of

the City of San Diego, California.

I Hereby Certify that the foregoing ordinance was by a two-thirds vote of all the members of the Common Council, present, put on its final passage at its first reading, this _____day of August, 1926.

City Clerk of the City of San Diego, and ex-Officio Clerk of the Common Council of the City of San Diego." This ordinance is designated on the ballot and submitted to the voters in the manner and form as set out in Section 2 of this ordinance. Bection 2. The manner of holding said Special Election, and the voting for or against the ordinance set out in Section one of this ordinance, shall be as follows: The ballot provided in said Special Election shall be printed so as to state the ordinance set out in Section one of this ordinance, in the manner and form following: FOR THE ORDINANCE setting aside and granting to the State of California : : as a site for and for the use of the State Teachers College of San Diego for: : school and educational purposes a certain portion of Balboa Park. AGAINST THE ORDINANCE setting aside and granting to the State of Calif- : ornia as a site for and for the use of the State Teachers College of San Diego for school and educational purposes a certain portion of Balboa Park. In addition to the directions to voters which the General Law of the State requires to be printed on the ballot, it shall also contain the following directions to the voters: "If you desire to ratify the ordinance contained herein, stamp a cross (X) in the voting square at the right of and opposite the words 'For the ordinance,' etc. If you desire not to ratify the ordinance contained here-in, stamp a cross (X) in the voting square at the right of and opposite the words 'Against the ordinance,' etc."

Electors voting at said election shall indicate their choise on the proposition by stamping a cross (X) in the voting square at the right of the words "For the ordinance," etc., or in the voting square at the right of the words "Against the ordinance," etc. If an elector shall have stamped a cross (X) in the voting square after the words "For the ordinance," etc., his vote shall be counted in favor of said ordinance, and if an elector shall have stamped a cross (X) in the voting square after the ordinance," etc., his vote shall be counted as a vote against said ordinance.

In all respects not provided for in this ordinance, the ballot to be used at said election, as to its form, shall conform to the provisions of the General Law of the State touching municipal elections in such municipalities as is The City of San Diego.

Section 3. For the purpose of holding said election as in this ordinance described, the election precincts of said City are hereby designated and are bounded and defined as in that certain ordinance of said City, numbered Ordinance No. 10350, and entitled, "An Ordinance subdividing The City of San Diego, California, into Election Precincts, and defining the boundaries of such precincts," approved on the 22nd day of January, 1926, and amendments thereto.

Section 4. The polling places and officers of said election in said election precincts are as follows:

> Polling Place: Inspector: Judge: Clerk:

Polling Place: Inspector: Judge: Clerks:

Folling Place: Inspector: Judge: Clerks:

Polling Flace: Inspector: Judge: Clerks:

Folling Place: Inspector: Judge: Clerks:

Polling Place: Inspector:

PRECINCT NO. 1 Dietrich's Store, Sorrento Grace B. Diffendorf Walter L. Diffendorf Frances B. Parks PRECINCT NO. 2 Garage, rear 1261 Cave Street Ray C. Rose Ida H. Specht Florence B. Young, Margaret B. Lord PRECINCT NO. 3 Residence, 7829 Fay Street Charles T. Tichbourne Glenn K. Seymour Katherine Morris, Gladys L. Zader PRECINCT NO. 4 Community House, Silverado St. bet. Draper & Eads Chas. L. Knight Carrie E. Crosby Cora B. Williams;, Anna Dohl PRECINCT NO. 5 South La Jolla Market, 6920 La Jolla Blvd. Horace E. Rhoads George H. Chittick Myrtie M. Lichtenhan, Marion de C. Norcross PRECINCT NO. 6 Store, 3748 Mission Boulevard Josephine Schulze Halla B. Thede Glennie Armstrong, Agnes M. Brunton PRECINCT NO. 7 Ladies' Club House, Pacific Beach Edna W. Martin Anges Lehner Floy H. Churchman, Estella Harris PRECINCT NO. 8 Residence, 4851 Voltaire Street , Mabel P. Shepherd Bessie R. Simpson Georgia L. Northern, Katherine E. Norman PRECINCT NO. 9 Store, 5006 Niagara Avenue Harry D. Colan William D. Waggoner Emily Sutcliffe, Clara E. Jackson PRECINCT NO. 10 Union Congregational Church A. J. Allen Mary E. Brose Anna I. Cox, Harriette G. Christenson PRECINCT NO. 11 Residence, 5025 Narragansett John J. Burke Eva M. Pollard Anna A. Wise, Lula Parmelee PRECINCT NO. 12 Johnson's Garage, 3628 Charles Street Samuel H. Shepard Edward R. Lockhart Alice B. Copeland, Leoline Wright PRECINCT NO. 13 Assembly Hall, Roseville Fred Baker Byrd Taft Eva P. Dale, Eolia Davidson PRECINCT NO. 14 Garage, rear 2380 Rosecrans Street Adam M. Kern Flora I. Allen Carl C. Harness, Lillian K. McCormick PRECINCT NO. 15 North San Diego Club House Florence A. Cottrell Katherine M. Melger Ida E. Kreiss, Ree M. Stockton PRECINCT NO. 16 Bond's Garage, Mission Valley Lillian Bond Augusta Preibisius Jennie Baughman

61

Judge: Clerks:

Polling Place: Inspector: Judge: Clerks:

Polling Flace: Inspector: Judge: Clerks:

Polling Place: Inspector: Judge: Clerk:

Polling Place: Inspector: Judge: Clerks: Polling Place: Inspector: Judge: Clerks:

Polling_Place:

PRECINCT NO. 17 Garage, 4608 Delaware Street John W. Mott * Willanna Book Emma J. Bender, Margaret C. Wood PRECINCT NO. 18 Garage, 1404 Meade Avenue Gail H. Winnek Gertrude Hulstede Inez M. Caldwell, Helen M. Wall PRECINCT NO. 19 Store Building, 4586 Park Boulevard May Martin James A. Creelman Alice B. Raymond, Rosena S. Bentley PRECINCT NO. 20 Garage, 4405 Georgia Street Grace C. Smith N. Millard Fillmore Gertrude Divoort, Marcia N. Hall PRECINCT NO. 21 Store Building, 2205 Adams Avenue Martin O. Harmon Charles Riebel Nell M. Horton, Margaret M. Sprenger PRECINCT NO. 22 Garage, rear 4422 Louisiana Street William T. Martin Helen E. Hughes Martha R. Lyons, Clara Rumney PRECINCT NO. 23 Garage, rear 4352 Hamilton Street Vera C. Kidd Albert Mueller Mary E. Knight, Anna M. Dunning PRECINCT NO. 24 Lawson's Garage, 2625 Adams Avenue Charles Holborn M. Ella Darling Minnie Hions, Hope W. Ames PRECINCT NO. 25 Garage, 2902 Madison Avenue Birdie I. Blackwell Narcissus McClelland Estella H. Kerr, Mila Harmer PRECINCT NO. 26 Garage, rear 4437 Thirtieth Street Eula McDaniel Mabel I. Zimmerman Effie M. Hodge, Agnes Dragon PRECINCT NO. 27 Garage, 4595 32nd Street John Kingswood C. B. Pittman Roberta L. Rose, Mae B. Fauquier PRECINCT NO. 28 Garage, 4663 Iowa Street Clara W. Dean Ethel Donaldson Ida L. Tweedy, Ella P. Himmelman PRECINCT NO. 29 Office, 3328 Adams Avenue Dolly Swift Marie D. Reasoner - Elsie C. Lester, Elsie L. Wahrenbrock PRECINCT NO. 30 Garage, rear 4711 34th Street IoneT. Cleaver . Cora R. Bartley Alice M. Jones, Gertrude C. Corwin PRECINCT NO. 31 Garage, 4907 33rd Street Ethel M. Tracy Anna E. Anderson Mary E. Beilby, Dora M. Unfug PRECINCT NO. 32 Garage, rear 3615 Alexia Place Herman R. Kaul Cora L Morrison Elsie A. Stratton, Etta M. Coughlin PRECINCT NO. 33 Oneira Club House Martha E. Brady Agnes A. Rhoads Anna H. Craig, Anna B. Farrell PRECINCT NO. 34 Garage, 4494 McClintock Street Bernice Howison Henry Fletcher Hattie M. Ireland, Virginia Dammoud PRECINCT NO. 35 White Spot Realty Co., 4810 El Cajon Avenue Thomas C. Shelly Eidth H. Wellman Stella Simon, Elizabeth Holmes Polling Place:PRECINCT NO. 36Inspector:Clarks:Judge:Dertha FeeneyClerks:Euclid Avenue i, H

62

Inspector: Judge: Clerks:

Polling Place: Inspector; Judge: Clerks:

Polling Place: Inspector: Judge: Clerks:

Folling Flace: Inspector: Judge: Clerks:

Polling Place: Inspector: Judge: Clerks:

Polling Place: Inspector: Judge: Clerks:

PRECINCT NO. 37 Polling Place: Real Batate Office, El Cajon & Chamoune Avenues Inspector: Selma N. Douden Judge: Eva C. Kerns Anna A. Wisler, Blanche Dunlap Clerks: PRECINCT NO. 38 Polling Place: Residence, 4137 Highland Avenue Lillie L. Odiorne Inspector: Grace D. Cave Judge: Roxie H. Alexander, Elva Gjuul PÆCINCT NO. 39 Clerks: Polling Place: Public Library Bertha H. Dible Inspector: Frances Valleau Judge: Clara L. Thing, Maude E. Dalton Clerks: PRECINCT NO. 40 Polling Place: Plumbing Shop, 4156 University Avenue Hattie B. Majors Inspector: Nellie C. Conniff Judge: Lillian D. Fenn, Helen M. Worden Clerks: PRECINCT NO. 41 Real Estate Office, El Cajon & Marlborough Avenues Polling Place: Inspector: Joseph Lewis Nora B. Rickard Judge: 🕘 Prances E. Watson, Lida J. Bassett Clerka: PRECINCT NO. 42 Residence, 4130 SSth Street Polling Place: Inspector: Winifred O. Seasons Kittie F. Cadger Jud ze: Minnie M. Rodman, Mabel B. Hayes Clerks: PRECINCT NO. 43 Polling Place: Garage, rear 3648 University Avenue Inspector: Amelia Bell Mary A. King Judge: Pearl T. French, Lillian M. Anderson Clerks: PRECINCT NO. 44 Garage, 4062 Swift Street Polling Place: Margaret Powell Inspector: Judge: Bell A. Kiernan Clerks: Minnie I. Elm, Jessie E. Bashore PRECINCT NO. 45 Residence, 3968 Iowa Street Polling Place: Nina B. Kern Inspector: Judge : Pearl Schatzel Hattie P. Belcher, Alice B. Mitchell Clerks: PRECINCT NO. 46 Garage, rear 4144 Illinois Street Polling Place: Inspector: Mary M. Gabbe Alford B. Partridge Judge: Edith Martin, Bertha K. Jones Clerks: PRECINCT NO. 47 Garage, 4144 30th Street Polling Place: Inspector: Maude M. Sheppard Judge: Lillie S. Cunningham Clerks: Olive Murray, May V. Williams PRECINCT NO. 48 Folling Place: Garage, rear 2746 University Avenue Inspector: Emma L. Fish E. Caroline Phelps Judge: Lula Gay, Leota M. Rees Clerks: -PRECINCT NO. 49 Garage, rear 4182 Texas Street Polling Place: Inspector: Oloreda Kitchen Judge: Edna R. Arnold Reeta Heinsdorfer, Henrietta Brockett Clerks: PRECINCT NO. 50 Polling Place: Garage, rear 3938 Arizona Street Inspector: Sue Y. Ewalt Edith E. May Judge: Clerks: Ruth J. Robinson, Maud Dobbs PRECINCT NO. 51 Garage, rear 3993 Alabama Street Polling Place: Inspector: Katherine K. Lewis Isabel P. Morrow Judge: Daffa M. Grant, Minnie C. Henderson Clerks: PRECINCT NO. 52 Polling Place: Garage, rear 4086 Georgia Street Bessie C. White Inspector: Carrie Diethold Judge: Mary S. White, Carolyn E. Davis Clerks: PRECINCT NO. 53 Library Basement, Park Blvd. & Howard Ave. Polling Place: Marie W. Cole Inspector: Fern L. Bowman Judge: Anna J. Kennedy, Mary C. Loomis Clerks: PRECINCT NO. 54 Polling Place: Garage, rear 4316 Cleveland Avenue William H. Hubbard Inspector: Helen S. Wright Judge: Emma P. Shepherd, Bessie A. Bradley Clerks: PRECONCT NO. 55 St. John's Hall, 4027 Normal Street Folling Flace: Frederick ET Chapin Inspector: Charles D. Ingraham Judge: Mildred L. Weston, William R. Stevenson PRECINCT NO. 56 Boy Scout Hall, Richmond & Cleveland Ave. Clerks: Polling Place: James M. Turner Inspector:

Judge: Clerks:	
Polling Place: Inspector: Judge: Clerks:	
Folling Place: Inspector: Judge: Clerks:	
Polling Place: Inspector: Judge:	

Ella E. Reed Myrtle Powell, Christie F. Naylor PRECINCT NO. 57 Herzbrun's Garage, 1091 Lincoln Avenue Rosina M. Herzbrun Mary M. Glover Evelyn C. Martin, Eva B. Adams PRECINCT NO. 58 White Front Garage, 900 University Avenue Olive E. Loveall Laura E. Willoughby Annie L. Tregea, Minnie Binnard PRECINCT NO. 59 Garage, rear 3904 Third Street Mary R. Wing Delia Durfey M. Ethyl Taggart, Emma G. Morse PRECINCT NO. 60 Garage, rear 222 Lewis Street Rose M. Cameron Lulu Mae Smith Jessie D. Hocking, Ruth Burdett PRECINCT NO. 61 Garage, rear 204 West Washington Street Mary E. Coffield Joseph H. McKenna Lois B. Saum, Myrtle Lykins PRECINCT NO. 62 Garage, rear 4038 Goldfinch Street Estelle Morgan Mildred L. Gregg Pauline Barrows, Aline Morgan PRECINCT NO. 63 Garage, rear 4054 Goldfinch Street Julia F. Wright Nellie O. Porter Mary E. Carrier, Gladys A. Mitchell PRECINCT NO. 64 Garage, rear 4151 Ingalls Street Nellie M. Tubbs Harriet Rogers Agnes C. Rogers, Lily B. Woodward PRECINCT NO. 65 Garage, 1318 Fort Stockton Drive E. J. Jennings Anna C. Fischer Susan A. Smith, Cora Wilson PRECINCT NO. 66 Garage, 1733 Fort Stockton Drive Edward A. Fowler Edward E. Knight Susie M. Woods, Myrtle E. Graham PRECINCT NO. 67 Garage, rear 4262 Sierra Vista Street May R. Hartman Elen Heller ElizabetheB. Willier, Vie E, Mergereau PRECINCT NO. 68 Garage, rear 2255 Fort Stockton Drive ~Keo Kelly Mildred H. Moore Vinnie A. Thompson, Pauline Schiferle PRECINCT NO. 69 Garage, rear 4288 Arguello Street Maggie L. Fulkerson Louie M. Bell Mattie L. Crane, Agnes C. Klinger PRECINCT NO. 70 Garage, rear 3819 California Street Sue J. Edwards Mary E. Harsha Elsie M. Smith, Julia McKinney PRECINCT NO. 71 Winder Street Grocery, 3698 India Street Mae W. Waggoner David S. McPherson Kathryn Schultz, Bertha L. M. Smith PRECINCT NO. 72 Garage, rear 1137 Sutter Street Luella P. Crawford Kathryn R. Bleifuss Bernice O. Keyes, Montez Glover PRECINCT NO. 73 Garage, rear 3931 Falcon Street Guy R. De Burn John K. Smith Cleo J. Zweck, Florence O. Austin PRECINCT NO. 74 Residence, 3620 Front Street Margaret S. Brado Minnie E. Faddis Winnifred Chessman, Louise M. Benbough PRECINCT NO. 75 Garage, 3700 Third Street Nessie M. Clough Clark A. Blodgett Jessie H. Disbrows Hattie Hecker

Clerks:

Polling Place: Inspector: Judge: Clerks:

Polling Place:.... Inspector: Judge: Clerks:

Polling Place: Inspector: Judge: Clerks:

Polling Place: In**spe**ctor: Judge: Clerks:

Polling Place: Inspector: Judge: Clerks:

Polling Place: Inspector: Judge: Clerks: .-ن<u>د ا</u>

.

Polling Place: Inspector: Judge: Clerks: Polling Place: Inspector: Judge: Clerks: Polling Place: Inspector: Jud ge: Clerks: Polling Place: Inspector: Judge: Clerks: Polling Place: Inspector: Judge: Clerks: Polling Place: Inspector: Judge: Clerks: Polling Place: Inspector: Jud ge: Clerks: Polling Place: Inspector: Judge: Clerks: Polling Place: Inspector: Judge: Clerks: Polling Place: Inspector: Jud ge: Clerks:

Polling Flace: Inspector: Judge: Clerks:

Polling Place: Inspector: Judge: Clerks:

Polling Place: Inspector: Judge: Clerks:

PRECINCT NO. 76 Garage, 117 Pennsylvania Ave. E. H. Fosdick Alice E. Smith Aimee M. Short, George W. Eaton PRECINCT NO. 77 Walnut Avenue Garage Garage, 3521 5th Street Mary F. Morse Anna L. Taylor Isabelle P. Nason, Mattie E. Newell PRECINCT NO. 78 Residence, 3733 Sixth Street Cora M. Jope Abram B. Griffin Franc D. Ackley PRECINCT NO. 79 Residence, 3829 Eighth Street George Mather Emma Hayler Mary S. Macdonald, Blanche Parker PRECINCT NO. 80 House, 1221 University Avenue Leota Everman Nellie V. Hallar Etty L. Leach, Edith M. Saville PRECINCT NO. 81 Garage, rear 3702 Vermont Street Frances Bunce Eda R. Miller Annie F. Ross, Hannah Rafferty PRECINCT NO. 82 Garage, rear 1631 Brookes Ave. Jennie E. Heilmann Anna M. Sanders Lillie H. Spaulding, Helen H. Farrell PRECINCT NO. 83 Garage, rear 1601 University Avenue Sarah J. Vickery Katherine Chambers Florence B. Harpst, Cloyd B. Smith PRECINCT NO. 84 Baptist Church (Boys' Bldg.) Georgia & Univ. Ave. Enma S. Fombaugh Nellie D. Burgster Mate E. Goodwin, Celia A. Dunham PRECINCT NO. 85 Garage, rear 2359 University Avenue Robert L. Jones Amos W. Foote Joseph P. Carr, John H. Glasgow PRECINCT NO. 86 Garage, 2418 Wightman Street Louis O. Mix Grover T. Smith Florence G. Horton, M. Evelyn Brown PRECINCT NO. 87 Garage, rear 3595 Arizona Street Grace B. Owings Glenn H. Howard Winifred A: Cave, Annie M. Chapman PRECINCT NO. 88 Wilburn Garage, 3574 28th Street Frank M. Winship Richard A. Jones Amelia M. Rhodes, Clara L. Ruth PRECINCT NO. 89 Garage, 3569 Utah Street Henry W. Foote Addison S. Botkin Isabel Freeman, Ethel M. Lindsay PRECINCT NO. 90 Garage, rear 3720 30th Street Joseph Fitzpatrick Walter T. Blake Lola B. Shattuck, John W. Hayes PRECINCT NO. 91 Garage, 3777 Ray Street Blanche B. Bates Bernice E. Kennedy Süsan A. Norstrom, Marie A. Buskirk PRECINCT NO. 92 Garage, rear 3666 Herman Avenue. Anna R. Spafford Charlotte D. Dehm Hattie Williams, Anna L. Stuart PRECINCT NO. 93 Garage, rear 3604 33rd Street Alethea D. Maier Charlottee M. Page May L. Shaffer, Madeline E. Howard PRECINCT NO. 94 Store, 3209 University Avenue Mattie E. Greene Mamie A. DeBurn Edith H. Boyd, Edna W. Green PRECINCT NO. 95 Garage, rear 3870 Swift Street Estella E. Mills

Pol Ins Jud Cle Pol

Polling Place: Inspector: Judge: Clerks: Polling Place:

Inspector:

Judse: Clerks: Polling Place: Inspector: Judge: Clerks: Polling Place: Inspector: Judge: Clerks: Polling Place: Inspector: Jud ge: Clerks: Polling Place: Inspector: Judge: Clerks: Polling Place: -Inspector: Judge: Clerks: Polling Place: Inspector: Judge:

Katherine F. Rue Cordelia Dishman, Mary Clark PRECINCT NO. 96 Garage, rear 3846 Cherokee Avenue Doris W. Cota Marie Dunne Clara B. Mecham, Bertha Yonachek PRECINCT NO. 97 Garage, rear 3841 41st Street Mary E. Jones Mabel L. Marsh Edith A. Houser, Clara C. Rice PRECINCT NO. 98 Garage, 4253 Wightman Street Louis A. Hussong Alice E. Cox Bettie L. Greear, Louise S. Bailey PRECINCT NO. 99 Garage, rear 3802 Highland Avenue Anna H. Easton Wallace A. French Minnie Greenidge, Elsie A. Dunn PRECINCT NO. 100 Garage, 4564 Wightman Street Emma Spade William Stancel Agnes L. Doyle, Charlotte A. Dickenson PRECINCT NO. 101 Garage, cor. Univ. Ave. & Euclid Ave. Mary B. Boyer Harriett E. Marvin Lucy I. McCollister, Ida Barle PRECINCT NO. 102 Garage, rear 3602 45th Street Floretta Dickenson Laura Faulkner Sarah E. Truax, Frances E. Sherman PRECINCT NO. 103 Garage, rear 3654 42nd Street Hattie Leveille Charles C. Hirons, Katherine A. Stemem, Gertrude M. Jenkins PRECINCT NO. 104 Garage, 3108 Fairmount Avenue John W. David Marguerite M. Mitchell Anna Truitt, Minnie C. Opheim PRECINCT NO. 105 Residence, 3673 Cherokee Avenue Ada B. Beach Ora Bushway Eda M. Sawyer, Nannie L. Bentley PRECINCT NO. 106 Garage, rear 3310 Bancroft St. Purl Willis Ida Solwick Wm. Mathiesen, Florence Daniels PRECINCT NO. 107 3125 Thorn Street Idonia M. Peterson Charlotte Benson Luella B. Mendenhall, Annie P. Clark PRECINCT NO. 108 Garage, rear 3204 Grim Avenue Virgie Simmons Hulda Jerabek Anna L. Bliss, Lillian A. Culver PRECINCT NO. 110 Garage, rear 2944 30th Street John A. Morton Kate M. Baxter Nellie R. Gillis, Dora E. Stringer PRECINCT NO. 111 Residence, 2232 Dale Street Phoebe F. W. Parker Nellie Gillies Nellie Gillies Willemina Cavins, Isabella Jacobs PRECINCT NO. 1122 Garage, 3171 Kalmia Street Mattie D. Walker May Bertha Mackay Clara E. Loveall, Anna C. Morse PRECINCT NO. 113 Residence, 2236 32nd Street Evelyn M. Coxon Nora A. Siefert Nora A. Siefert Harriet M. DeNike, Victoria C. Green Polling Place:Residence, 3168 Grape StreetInspector:Jessie W. WrightJudge:Winnie O. McCraryClerks:Josephine R. Smith, Dean Selwyn PREDINCT NO. 115 Carage, 1635 Fern Street Iva M. Creel Emma E. Shattuck Bertha I. Moen, Mary A. Shields

Clerks:

Polling Place: Inspector: Judge: Clerks:

Polling Flace: Inspector: Judge: Clerks: Polling Place: Inspector: Judge: Clerks: Folling Place: Inspector: Judge: Clerks: Polling Place: Inspector: Judge: Clerks: Polling Place:

Inspector: Judge: Clerks:

Folling Place: Inspector: Judge: Clerks: Polling Place: Inspector: Judge: Clerks: Polling Place: Inspector: Judge: Clerks: Polling Flace: Inspector: Jud ze: Clerks: Polling Place: Inspector: Judge: Clerks: Polling Place: Inspector: Jud ge: Clerks: Polling Place: Inspector:

Judge:

PRECINCT NO. 116 Garage, rear 1500 Fern Street Nell Shell Mayme S. Thompson Edith Davis, Lilyan M. Elliott PRECINCT NO. 117 Garage, rear 1522 Granada Avenue E. Lois Lane Helen M. Blake Blanche M. Parkman, Anna M. Wismer PRECINCT NO. 118 Garage, rear 1307 28th Street Amy C. Puterbaugh Nëttie Priest Lyon Anna E. McHorney, Minnie A. Bradlor PRECINCT NO. 119 Garage, rear 2751 B Street Hattie M. Ziegler Neva D. French E. Mabel Kesler, Minnie M. Brunt PRECINCT NO. 120 Garage, 2580 C Street Cassius C. Pillsbury Charles A. Malette James F. Barnes, Edith S. Richey PRECINCT NO. 121 Garage, 2026 C Street James M. Baldwin Grace Tonkin Vida Patterson, Amy D. Degerman PRECINCT NO. 122 Dome Service Station, 17th & C Streets Charles A. Buss Anna L. Brown Mabel Jones, Susie F. Stephens PRECINCT NO. 123 Heck's Storage, 1031 14th Street Charles E. Comstock Henrietta Ford-Wells Kate Danley, Marietta R. Ferris PRECINCT NO. 124 Garage, 1112 A Street Alexander Lyall Lillie A. Earley Mary P. Damon, Lillian A. Kline PRECINCT NO. 125 Garage, 1304 Broadway Franklin P. Reed Ada D. Perry Elsie Hillger, Edith H. Hinkle PRECINCT NO. 126 Residence, 1010 Broadway George W. Montgomery John C. Hodges Alice M. Murray, Edith De Voe PRECINCT NO. 127 Residence, 1251 Ninth Street Julia C. Boggs Gail Replogle Margaret Hoag, Edmond L. Simmons PRECINCT NO. 128 Garage, rear 1572 Ninth Street Gilbert S. Fox Ida Belle Nichols Katherine Steffens, Nora Gallaghan PRECINCT NO. 129 Residence, 1442 Seventh Street Elisha B. Barstow Luera W. Schellbach Queenie B. Hetzel, Loana DeLamater PRECINCT NO. 130 First Spiritual Temple, 1240 7th Street Daniel C. Beard Lula M. Dake Martha Ball, May Skinner PRECINCT NO. 131 Store, 1255 Fourth Street Robert E. Smith Rush W. Burnside Fred A. Lovejoy, Gus Moller PRECINCT NO. 132 Motor Inn Garage, 1140 2nd Street Bella A. Hall John H. Hanlon La Verne H. Holcomb, Reba H. Mason PRECINCT NO. 133 Vincent Apartments, 1445 Front Street Marie A. H. Perkins Blanch Graydon Catherine L. Mowers, Catherine S. Meek PRECINCT NO. 134 Residence, 1365 First Street James D. Smith Margaret Cesmat Alfred Apps, Mary E. Dowell PRECINCT NO. 135 Masonic Temple, 5th and Ash Streets Frank L. Tebow Ruby Jacob

Clerks:

Polling Place: Inspector: Judge: Clerks:

Polling Place: Inspector: Judge: Clerks:

Polling Place: Inspector: Judge: Clerks:

Polling Place: Inspector: Judge:-Clerks:

Polling Place: Inspector: Judge: Clerks:

Polling Place: Inspector: Judge: Clerks:

Polling Place: Inspector: Judge: Clerks:

1.

Polling Place: Inspector: Judge: Clerks:

Katherine Deasy, Morris Lehman PRECINCT NO. 136 Garage, 246 Cedar Street Lida M. Knefler Alice M. Davis Mollie E. Benson, May E. Stevens PRECINCT NO. 137 West Coast Garage, 1666 First Street Joseph H. Francis Clara E. Bentzel Ocena E. Murray, Jessie F. Hunt PRECINCT NO. 138 Garage, 248 West Fir Street Grace M. Belding Nelle Hoatman Carrie N. Broezel, Henry Bower PRECINCT NO. 139 Garage, 120 Fir Street Ella J. Levete Emily C. Cooper Alice W. Sawyer, Ethel K. Weed PRECINCT NO. 140 Grape Street Garage, 1965 5th Street Flora R. Halsted Georgiana Hill Alder E. Burrell, Ransom H. McFadden PRECINCT NO. 141 Garage, rear 2067 Fourth Street George F. Mahler Anna M. Kennedy Amelia Raaf, Helen A. Davis PRECINCT NO. 142 Store, 2041 First Street Clara H. Schachtmayer Edward W. Ellis Effa C. Hicks, Anna S. Porter PRECINCT NO. 143 Ivy Garage, 2210 First Street Katherine E. Mannix Anna M. Smith Louise W. Campbell, Jean F. Crell PRECINCT NO. 144 Garage, 2425 Third Street Allen T. Hawley Virginia S. Torrance Robt. L. Tuffley, Reuben Snyder PRECINCT NO. 145 Garage, southwest cor. Third & Nutmeg Sts. Otto M. Schmidt Adelaide Lancaster Robert J. Otto, Helen Carney PRECINCT NO. 146 Store, 307 Spruce Street Celia Schiller Julia A. Banta Mary A. Greer, Lela I. Stillman PRECINCT NO. 147 Garage, 3303 Second Street Will E. Hammond Frank Mertzman John A. Hoedemaker, Katherine Mossholder PRECINCT NO. 148 Studio, 2764 India Street Augusta H. Kirkpatrick L. Maude Erwin Genevieve L. Walters, Elsie Jumper PRECINCT NO. 149 Garage, rear 2130 India Street Mary A. Donnelly Cora P. McKenney Viola H. McKern, Caroline M. Colling PRECINCT NO. 150 Garage, 1646 India Street Charles L. Schmucker Frank B. Stillson Fannie F. Gardiner, Fannie M. Turner PRECINCT NO. 151 McClintock Storage Warehouse, Kettner & B Sts. Nelle M. Koop Adeline R. Miller Joseph Marthens, Theresa J. Aillaud PRECINCT NO. 152 Store, 431 Island Avenue Ralph O. Coggeshall Benj. A. Legro Earl L. Thomas, Arthur M. Hurwitz PRECINCT NO. 153 Moreland Garage, 905 Union Street Henry J. Corcoran Anthony Scanlon Austin J. Bailey, Harry E. Lyman PRECINCT NO. 154 . . Office, 739 2nd Street Charles Bosch Margaret E. Bosch Pansy M. Thomas, Charlotte Barton PRECINCT N_0. 155 Lyons Implement Co., 649 Fourth Street

J.

Polling Place: Inspector: Judge: Clerks:

Polling Place: Inspector: ½ Judge: Clerks:

Polling Place: Inspector: Judge: Clerks:

Polling Place

•

Inspector: Judge: Clerks: Polling Place: Inspector: Juage: Clerks: Polling Place: Inspector: Judge: Clerks: Polling Place: Inspector:

Charles E. Morrison Julia E. Way Rilla B. Chenowith, William E. Kennedy PRECINCT NO. 156 Store, 816 6th Street George J. Chambers Joseph A. Daneri John Dixon, Addie M. Meyers PRECINCT NO. 157 Store, 826 Seventh Street Jennie M. Kinney John R. Melrose Anna E. Judkins, E. A. Stephens PRECINCT NO. 158 10th Street Garage, 843 10th Street Millie Chandler Della E. Crolic Frank Baldwin, Henry D. Carnahan PRECINCT NO. 159 Store, 649 Seventh Street Rudolph E. Trognitz Anna E. McKinney Frances Thornton, James C. Hendricks PRECINCT NO. 160 Store, 630 12th Street Ida L. Palmer Chas. H. Terwilliger Anna B. Remmen Ida E. Riley PRECINCT NO. 161 Lincoln Garage, 833 13th Street Alice R. Hageman Laura E. Schick Walter S. Backus, Pansy R. Morse PRECINCT NO. 162 Residence, 1620 F Street Annie J. Riedy Neil R. Bollong Josephine Morris, Ina T. Roth PRECINCT NO. 163 Residence, 904 20th Street Chas. A. Bradt Mabel R. Carlson Gussie G. Pullman, Imogene Huffman PRECINCT NO. 164 Garage, 707 20th Street Ida E. Benoit Frances A. Derbyshire Catherine H. Allen, Emma Johnson PRECINCT NO. 165 Garage, 2403 F Street Elizabeth St. Clair Mattie R. Mitchell Katherine McGinley, Harriet Shippee PRECINCT NO. 166 Residence, 847 21st Street Mary L. Johnston Ephraim W. Hadley Kate M. Rivers, Ethelyn Feigenbaum PRECINCT NO. 167 Garage, 643 26th Street Laura K. Flagg Mary Haslam Lelia Kreeger, Alice P. Young PRECINCT NO. 168 🕆 Residènce, 902 30th Street May E. Creelman

	Juuge:			
	Clerks:		Emma L. Kern, Jennie Thomas	
			PRECINCT NO. 169	*****
	Polling Place:		Garage, 743 33rd Street	
	Inspector:		Horace E. Gillespie	
	Judge:		Cora K. Hoke	, "·
	Clerks:		Jessie M. Beck, Nellie E. Barrows	· · · ·
· ·		•	PRECINCT NO. 170	
	Polling Place:		Barber Shop, 6377 Imperial Avenue	
	Inspector:		Bruce R. Stannard	
	Judge:		Ferna Fishell	
	Clerks:		Peter Eusner, Estella D. Chambers	
•		,	PRECINCT NO. 171	
	Polling Place:		Encanto Realty Co., 6507 Imperial	Avenue
	Inspector:		Prudence B. Strong	
	Jude:		John C. Arnold	
	Clerks:		Margaret C. Randall, E. J. Ayers	
	····)		PRECINCT NO. 172	
	Polling Place:		Club House, Ocean View Heights	
·	Inspector:		Lena M. Fisher	
	Judge:	· · ·	John Birkel	
	Clerks:		Bertha L. Aiken, Henry E. Bennett	· ,
		`	PRECINCT NO. 173	·
	Polling Place:		3372 Imperial Avenue	
	Inspector:		Margaret Peppin	· *
	Judse:	· U .	Lillian Cady	
	Clerks:		Margaret White, Florence Burke	ι
		·	PRECINCT NO. 174	
	Polling Place:		Residence, 3020. Imperial Avenue	
	Inspector:		Harry R. Farr	
	Judge:		Gertrude S. Pike	
	Clerks:		Oliver Smith, Addie B. Blanchard	e

Ó.	<u>}</u>

Polling Place: Inspector: Judge: Clerks: Polling Place: Inspector: Judge: Clerks: Polling Place: Inspector: Judge: Clerks: Polling Place: 🕌 Inspector: Judge: Judge: Clerks: Polling Place: Inspector: Judge: Clerks: Polling Place: Inspector: Judge: Clerks: Polling Place:Garage, 434 22nd StreetInspector:Edward F. Mueller Judge:-Polling Place: Judge: Clerks: Polling Place: Precinct No. 182 Garage, 365 19th Street Pearl Dodd Nellie Hester Ethel R. McCleary, Hetti Precinct No. 182 Garage, 365 19th Street Pearl Dodd Nellie Hester Ethel R. McCleary, Hetti Judge: Clerks: Polling Place: Inspector: Judge: Clerks: Polling Place: Polling Place: Inspector: Judge: Clerks: Polling Place: Inspector:

PRECINCT NO. 175 Garage, 2980 Imperial Avenue Harriet Goodbody Bertha L. Holmes Marie L. Johnston, Wanda M. Kowalow PRECINCT NO. 176 Susie Wright Mary Graham Jennie L. Brakenhoff PRECINCT NO. 177 Barn, 2694 J Street John W. Swenson Joseph Store, 2581 Imperial Avenue Jennie L. Brakenhoff, Minnie L. Gainder John W. Swenson Leon H. Minasian, Clara B. Baskerville PRECINCT NO. 178 Garage, 506 24t Frank H. Briggs George Venters Garage, 506 24th Street Annie E. Haines, Mary Koke PRECINCT NO. 179 Residence, 2239 J Street Thomas P. Jenkins Nellie F. Tate Ina B. Lyckberg, Lula C. Brown PRECINCT NO. 180 Garage, 67 19th Street Maude Shaffer Helen Teuber Alice Donnelly, Nellie T. Mullen PRECINCT NO. 181 Edward F. Mueller Chas. L. Sloane Mary E. Parker, Inez C. Ratcliff Ethel R. McCleary, Hettie J. S. Hunt PARECINCT NO. 185Polling Place:Garage, 244 18th StreetInspector:Benjamin P. ThrockmortonJudge:Lizzie J. LoniganClerks:Martha C. Henderson, Mary K. FlintPolling Place:Residence, 510 14th StreetInspector:Nellie GoodspeedJudge:Bowers L. Rose Bowers L. Rose Neva M. Carter, Ruth H. Lockett PRECINCT NO. 185 Palms Hotel, 509 12th Street John S. McCown Bowers L. Rose Claudia M. Patton Henry Lohmann, James W. Smith PRECINCT NO. 186 Neighborhood House, 1809 National Avenue Mary K. Wallace Helen Hubble, Charlotte K. Martini PRECINCT NO. 187 Plumbing Office, 1755 Kearney Avenue Agnes H. Johnstone Florence R. Fritz Nettie Coffey, Belle N. Marlott PRECINCT NO. 188 Garage, 1902 Julian Avenue Fannie Van Dieken Walter B. Johnson Harry Eckenrode, Rosalie A. DeLano PRECINCT NO. 189 Residence, 1940 Harrison Avenue Louisa M. Fox Helen A. Carson Susan I. Yeargin, Elizabeth E. Merwin PRECINCT NO. 190 Residence, 2265 Woolman Avenue John Fay Annie Branch Josei Ramsay, Jeanette Jones PRECINCT NO. 191 Methodist Hall, 2227 Harrison Avenue Olive H. McGarigle Rosa A. Woods Edna E. Adams, Nellie M. Head PRECINCT NO. 192 Residence, 2265 Kearney Avenue Omer C. Smith Conrad O. G. Sodahl Bertha E. Hasting, Marie C. Peterson PRECINCT NO. 193 Residence, 2235 National Avenue Minnie M. Gill Emma L. Christopher Abbie Gail Karl, Olive L. Crawford PRECINCT NO. 194 Residence, 2635 Newton Avenue S. Gertrude Galloway Helen E. Dobson Edward A. Powell, Emma H. Robinson

Judge: Clerks:

Polling Place: Inspector: Judge: Clerks:

Tolling Place: Inspector: Judge: Clerks:

Polling Place: Inspector: Judge: Clerks:

PRECINCT NO. 195 Residence, 3086 Main Street Rebecca E. Dolson Lizzie Campbell Ina M. Manns, Louise Lehner PRECINCT NO. 196 Residence, 2976 National Avenue Delle Wessler Fannie C. Foote Clara T. Schmid, Rezilia W. Thing PRECINCT NO. 197 2958 Woolman Avenue Hettie L. Forbes Esther D. Martin Kate A. Judd, May F. Melvin PRECINCT NO. 198 Residence, 2870 Webster Avenue Lola B. Wright Mary A. Cassin Etta Love, Carrie L. Switzer PRECINCT NO. 199 Residence, 3184 Woolman Avenue Bess R. Weckerly Ida M. Ireland Mollie McClellan, Cora E. Austin PREGINCT NO. 200 Presbyterian Church, 39th & Franklin Halla D. Lamb Martha L. Partridge Ada F. McCoy, Juanita M. Hill PRECINCT NO. 201 House, 1020 South 35th Street Annie E. Draper BellenGolden Jane A. Alexander, Helen Skinner PRECINCT NO. 202 Residence, 3124 National Avenue Ona D. Herdel Alexander Potter Mae B. Heck, Hannah C. Dickson PRECINCT NO. 203 Store, 3686 Main Street Chas. Schoepfle Minnie M. Barnes Ida Cole, Mary Shappley PRECINCT NO. 204 Club House, 1728 39th Street Howard S. Capwell Margaret D. Beers Bertha E. Smith, Rosalie Wenker PRECINCT NO. 205 House, 701 Raven Street Minnie G. English Joseph B. Smith Florence E. Baker, Julia E. Smith

Section 5. The City Clerk of said The City of San Diego is hereby directed to procure and have printed the requisite number of ballots and sample ballots and copies of ordinance, and other printed matter, and to secure whatever supplies may be necessary for use in said Special Election, and said City Clerk is further directed to cause the ordinance submitted herein to be published in The Evening Tribune, the official newspaper of said City, for a period of five (5) days, and to enclose a printed copy of said ordinance in an envelope with the sample ballot and mail the same to each voter of said City at least ten (10) days prior to the date of the electriction called herein.

prior to the date of the electriction called herein. Section 6. There is hereby appropriated out of the Special Election Fund of The City of San Diego, the sum of Seventy Dive Hundred and no/100 Dollars (\$7,500.00), or so much thereof as may be necessary, to meet the expenditures authorized to be made by said City Clerk, and the other expenses incidental to said special election.

Section 7. The City Clerk of said City is further directed to cause this ordinance to be published once in the said official newspaper of said City, to-wit: The Evening Tribuhe. Section 8. This ordinance shall take effect and be in force on the thirty-first

day from and after its passage and approval. AUDITOR'S CERTIFICATE. I HEREBY CERTIFY that the apporpriation made, or indebtedness incurred, by reason of the provisions of the annexed ordinance, can be made or incurred with cut the violation of any of the provisions of the Charter of the City of San Diego, California. Dated Sept. 20 1926 H. L. MOODY By C. K. STOUT, CHIEF DEPUTY Passed and adopted by the Common Council of the City of San Diego, California. this 20th day of September 1926, by the following vote, to-wit: AYES---Councilmen Heilbron, Held, Maire and Stewart NOES---None ABSENT-Councilman Bruschi and signed in open session thereof by the President of said Common Council, this 20th day of JOHN L. BACON President of the Common Council of the City of San Diego, California I HEREBY CERTIFY that the foregoing ordinance was by a two-thirds vote of all the members of the said Common Council, present, put on its final passage at its first reading, ALLEN H. WRIGHT City Clerk of the City of San Diego, California, and Ex-Officio Cio Clerk of the Common Council of the said City of San Diego this 20th day of September 1926. By FRED W. SICK, Deputy. 1 HEREBY APPROVE the foregoing ordinance this 20th day of September 1926. (SEAL) JOHN L. BACON (SEAL) Attest: ALLEN H. WRIGHT City Clerk of the City of San Diego, California. By FRED W. SICK, Deputy. I HEREBY CERTIFY that the above and foregoing is a full, true and correct copy of Ordinances Nos. 10706, 10707, 10708, 10709 and 10710 of the Ordinances of said City of San Diego, California, as adopted by the Common Council of said City on the 20th day of September 1926 and approved by the Mayor of said City on the 20th day of September 1926 and approved by the Mayor of said City on the 20th day of September 1926. ALLEN H. WRIGHT City Clerk of the City ,of San Diego, California. Deputy.

ORDINANCE NO. 10711 AN ORDINANCE TRANSFERRING THE SUM OF \$2500.00 FROM THE FUEBLO LANDS FUND OF THE CITY OF SAN DIEGO TO THE GEN-ERAL FUND OF SAID CITY. BE IT ORDAINED By the Common Council of The City of San Diego, as follows: Section 1. That the sum of twenty-five hundred dollars (\$2500.00), be, and the same is hereby transferred from the Pueblo Lands Fund of The City of San Diego to the General Fund of said City. Section 2. This ordinance shall take effect and be in force on the thirty-first day from and after its passage and approval. AUDITOR'S CERTIFICATE. I HEREBY CERTIFY that the appropriation made, or indebtedness incurred, by reason of the provisions of the annexed ordinance, can be made or incurred without the violation of any of the provisions of the Charter of the City of San Diego, California. Dated Sept. 27 1926. H. L. MOODY Auditor of the City of San Diego, California. Passed and adopted by the Common Council of the City of San Diego, California, this 27th day of September 1926, by the following vote, to-wit: AYES---Councilmen Heilbron, Held, Maire and Stewart NOES---None ABSENT-Councilman Bruschi and signed in open session thereof by the President of said Common Council, this 27th day of September 1926. JOHN L. BACON President of the Common Council of the City of San Diego, California. I HEREBY CERTIFY that the foregoing or dinance was by a two-thirds vote of all the members of the said Common Council, present, put on its final passage at its first reading, this 27th day of September 1926. ALLEN H. WRIGHT City Clerk of the City of San Diego, California, and Ex-Officio Clerk of the Common Council of the said City of San Diego. (SEAL) By FRED W. SICK, Deputy. I HEREBY APPROVE the foregoing ordinance this 27th day of September 1926. (SEAL) Attest: JOHN L. BACON ALLEN H. WRIGHT Mayor of the City of San Diego, California. City Clerk of the City of San Diego, California. By FRED W. SICK, Deputy. ORDINANCE NO. 10712 AN ORDINANCE APPROPRIATING THE SUM OF \$500.00 FROM THE GENERAL FUND FOR THE PURPOSE OF PURCHASING FURNITURE AND FIXTURES FOR THE OFFICES OF THE OPERATING DEPARTMENT OF THE CITY OF SAN DIEGO. BE IT ORDAINED By the Common Council of The City of San Diego, as follows: Section 1. That the sum of five hundred dollars (\$500.00), or so much thereof as may be necessary, be, and the same is hereby set aside and appropriated out of the General Fund of The City of San Diego, for the purpose only and exclusively of purchasing furniture and fixtures for the offices of the Operating Department, on the second floor of the City Hall. Section 2. This ordinance shall take effect and be in force on the thirty-first day from and after its passage and approval. AUDITOR'S CERTIFICATE. I HEREBY CERTIFY that the appropriation made, or indebtedness incurred, by reason of the provisions of the annexed ordinance, can be made or incurred without the violation of any of the provisions of the Charter of the City of San Diego, California. Dated Sept. 27 1926. H. L. MOODY by C. K. STOUT, Chief Deputy Auditor of the City of San Diego, California. Passed and adopted by the Common Council of the City of San Diego, California, this 27th day of September 1926, by the following vote, to-wit: AYES---Councilmen Heilbron, Held, Maire and Stewart NOES---None ABSENT-Councilman Bruschi. and signed in open session thereof by the President of said Common Council, this 27th day of September 1927.

JOHN L. BACON President of the Common Council of the City of San Diego, California. I HEREBY CERTIFY that the foregoing ordinance was by a two-thirds vote of all the members of the said Common Council, present, put on its final passage at its first reading, this 27th day of September 1926. ALLEN H. WRIGHT City Clerk of the City of San Diego, California, and Ex-Officio Clerk of the Common Council of the said City of San Diego By FRED W. SICK, Deputy. (SEAL) I HEREBY APPROVE the foregoing ordinance this 27th day of September 1926. JOHN L. BACON (SEAL) Attest: Mayor of the City of San Diego, California. ALLEN H. WRIGHT City Clerk of the City of San Diego, California. By FRED W. SICK, Deputy.

ORDINANCE NO. 10713

AN ORDINANCE APPROPRIATING THE SUM OF \$2000.00 FROM THE GENERAL FUND OF THE CITY OF SAN DIEGO, FOR THE PURPOSE OF PURCHASING PARTS FOR, AND OF REPAIRING MOTOR VEHICLE

EQUIPMENT BELONGING TO THE CITY OF SAN DIEGO

BE IT ORDAINED By the Common Council of The City of San Diego, as follows: Section 1. That the sum of two thousand dollars (\$2000.00), or so much thereof as may be necessary, be, and the same is hereby set aside and appropriated out of the General Fund of The City of San Diego, for the purpose only and exclusively of purchasing parts for, and of repairing motor vehicle equipment belonging to The City of San Diego. Section 2. This ordinance shall take effect and be, in force on the thirty-first

Section 2. This ordinance shall take effect and be, in force on the thirty-first day from and after its passage and approval.

AUDITOR'S CERTIFICATE. I HEREBY CORTIFY that the appropriation made, or indebtedness incurred, by reason of the provisions of the annexed ordinance, can be made or incurred

.

without the violation of any of the provisions of the Charter of the City of San Diego, California. Dated Sept. 27 1926 H. L. MOODY

H. L. MOODY by C. K. STOUT, Chief Deputy

Auditor of the City of San Diego, California. Passed and adopted by the Common Council of the City of San Diego, California, this 27th day of September 1926, by the following vote, to-wit: AYES---Councilmen Heilbron, Held, Maire and Stewart NOES---None ABSENT-Councilman Bruschi. and signed in open session thereof by the President of said Common Council, this 27th day

JOHN L. BACON

President of the Common Council of the City of San Diego, California.

I HEREBY CERTIFY that the foregoing ordinance was by a two-thirds vote of all the members of the said Common Council, present, put on its final passage at its first reading, this 27th day of September 1926.

I HEREBY CERTIFY that the above and foregoing is a full, true and y of San Diego correct copy of Ordinances Nos. 10711, 10712 and 10713 of the Ordinances of the City of San Diego, California, as adopted by the Common Council of said City on the 27th day of September 1926 and approved by the Mayor of said City on the 27th day of September 1926.

City Clerk of the City of San Diego, California

igust M.C Deputy

AN ORDINANCE AUTHORIZING PURCHASE IN THE OPEN MARKET WITH-OUT ADVERTISING FOR BIDS, OF ONE SEAGRAVE CENTRIFUGAL 350 GALLON BOOSTER PUMP COMPLETE AND ONE SIX CYLINDER SEAGRAVE MOTOR; AND APPROPRIATING THE SUM OF \$5350.00 FROM SERIES A, ITEM 1111, FIRE DEPARTMENT FUND IN PAYMENT THEREOF.

BE IT ORDAINED, By the Common Council of the City of San Diego, as follows: Section 1. That the Superintendent of the Purchasing Department be, and he is hereby authorized and directed to purchase in the open market, without advertising for bids, one Seagrave centrifugal 350 gallon "booster" pump complete, and one six-cylinder Type "F" Seagrave Motor.

Section 2. That the sum of Five Thousand Three Hundred Fifty Dollars (\$5350.00), or so much thereof as may be necessary, be, and the same is hereby set aside and appropriated out of Series A, item 1111, Fire Department Fund, for the purpose only and exclusively of purchasing one Seagrave centrifugal 350 gallon "booster" pump complete, and one six-cylinder, Type "F", Seagrave motor, the purchase of which is hereinabove authorized.

Section 3. This ordinance shall take effect and be in force on the thirty-first day from and after its passage and approval.

AUDITOR'S CERTIFICATE. I HEREBY CERTIFY that the appropriation made, or indebtedness incurred, by reason of the annexed ordinance, can be made or incurred without the violation of any of the provisions of the Charter of the City of San Diego, California. Dated Sept. 25 1926. H. L. MOODY

Auditor of the City of San Diego, California. Passed and adopted by the Common Council of the City of San Diego, California, this 27th day of September 1926, by the following vote, to-wit: AYES---Councilmen Bruschi, Heilbron, Held, Maire and Stewart

NOES-2-None ABSENT-None

of September 1926.

5 . 1

and signed in open session thereof by the President of said Common Council, this 27th day of September 1926.

JOHN L. BACON

President of the Common Council of the City of San Diego, California.

I HEREBY CERTIFY that the foregoing ordinance was by a two-thirds vote of all the members of the said Common Council, present, put on its final passage at its first reading, this 27th day of September 1926.

ALLEN H. WRIGHT

City Clerk of the City of San Diego, California, and Ex-Offi-

cio Clerk of the Common Council of the said City of San Diego By FRED W. SICK, Deputy. I HEREBY APPROVE the foregoing ordinance this 29th day of September 1926. (SEAL) Attest: ALLEN H. WRIGHT City Clerk of the City of San Diego, California. By FRED W. SICK, Deputy.

> O R D I N A N C E N O. 1 O 7 1 5 AN ORDINANCE INCORPORATING CERTAIN TERRITORY IN UNIVER-SITY HEIGHTS, IN THE CITY OF SAN DIEGO, CALIFORNIA, IN-TO "B" ZONE, AS DEFINED BY ORDINANCE NO. 8924 OF THE ORD-INANCES OF SAID CITY.

FOR THAT WHEREAS, a petition has been filed with the Common Council of The City of San Diego, as contained in Document No. 192482, asking that certain territory in The City of San Diego be incorporated into "B" Zone, as such zone is defined in Ordinance No. 8924 of the ordinances of said City and amendments thereto; and WHEREAS, pursuant to the terms of said ordinance said petition was referred to the

WHEREAS, pursuant to the terms of said ordinance said petition was referred to the City Planning Commission, which said Commission fixed and determined a time and place for hearing the said petition; and

WHEREAS, after due notice duly and regularly given, a hearing was duly held at said time and place, and all persons interested were given an opportunity to appear and be heard before said Planning Commission; and

WHEREAS, said Planning Commission having duly considered said application to zone said property in accordance with the terms and provisions of said Ordinance No. 8924 as amended, and having recommended to the Common Council that said petition be granted; and

WHEREAS, said Common Council being of the opinion that the best interests of the people of The City of San Diego will be subserved by adopting said recommendation, NOW, THERE-FORE,

BE IT ORDAINED, By the Common Council of the City of San Diego, as follows: Section 1. That certain territory situated in the City of San Diego, California, and more particularly described as follows, to-wit:

Commencing at the intersection of the south line of Polk Avenue with the east line of the alley in Block 177, University Heights; thence south along the east line of said alley to an intersection with the north line of Lincoln Avenue; thence southerly in a direct line to the point of intersection of the south line of Lincoln Avenue with the east line of the alley in Block 194, University Heights; thence south along the east line of said alley to an intersection with the north line of University Avenue; thence asst along thennorth line of University Avenus to an intersection with the west line of Georgia Street; thence southeasterly in a direct line to the point of intersection of the east line of University Avenue the north line of University Avenue; thence east along the north line of University Avenue to an intersection with the west line of the alley in Block 195, University Heights; thence north along the west line of said alley to an intersection with the south line of Lincoln Avenue; thence northerly in a direct line to the point of intersection of the north line of Lincoln Avenue with the west line of the alley in Block 176, University Heights; thence north along the west line of said alley to an intersection with the south line of Polk Avenue; thence west along the south line of Polk Avenue to the point or place of beginning,

Be, and the same is hereby incorporated in "B" Zone as said zone is described, defined and bounded by Ordinance No. 8924 of the ordinances of the City of San Diego, entitled "An Ordinance providing for the creation in The City of San Diego, California, of five zones, consisting of various districts, and prescribing the classes of buildings, structures and improvements in said several zones, and the use thereof, defining the terms used herein, and prescribing the penalty for the violation hereof," approved January 23, 1923, and amendments thereto.

Section 2. From and after the date of the taking effect of this ordinance no building, structure or improvement shall be erected, constructed, established, altered or enlarged in the territory hereinabove described in Section One of this ordinance which is designed; arranged or intended to be occupied or used for any purpose other than dwellings, tenements, hotels, lodging or boarding houses, churches, private clubs, public or semi-public institutions of an educational, philanthropic or eleemosynary nature, railroad passenger stations and the usual accessories located on the same lot or parcel of land with any of said buildings, including the office of a physician, dentist or other person authorized by law to practice medicine, and including private garages containing necessary and convenient spaces for automobiles.

Section 3. This ordinance shall take effect and be in force on the thirty-first day from and after its passage and approval.

Passed and adopted by the Common Council of the City of San Diego, California, this 27th day of September 1926, by the following vote, to-wit:

AYES --- Councilmen Bruschi, Heilbron, Held, Maire and Stewart

NOES---None

ABSENT-None

and signed in open session thereof by the President of said Common Council, this 27th day of September 1926.

JOHN L. BACON

President of the Common Council of the City of San Diego, California.

I HEREBY CERTIFY that the foregoing ordinance was by a two-thirds vote of all the members of the said Common Council, present, put on its final passage at its first reading, this 27th day of September 1926.

ALLEN H. WRIGHT City Clerk of the City of San Diego, California, and Ex-Officio Clerk of the Common Council of the said City of San Diego. (SEAL) I HEREBY APPROVE the foregoing ordinance this 29th day of September 1926. (SEAL) Attest: ALLEN H. WRIGHT Mayor of the City of San Diego, California. City Clerk of the City of San Diego, California. By FRED W. SICK, Deputy.

> O R D I N A N C E N O. 1 O 7 1 6 AN ORDINANCE INCORPORATING CERTAIN TERRITORY IN BURLINGAME AND OTHER ADDITIONS, IN THE CITY OF SAN DIEGO, CALIFORNIA, INTO "A" ZONE, AS DEFINED BY ORDINANCE NO. 8924 OF THE OR-DINANCES OF SAID CITY AND AMEND-

MENTS THERETO.

FOR THAT WHEREAS, a petition has been filed with the Common Council of The City of San Diego, as contained in Document No. 190563, asking that certain territory in The City of San Diego be incorporated into "A" Zone, as such zone is defined in Ordinance No. 8924 of

the ordinances of said City and amendments thereto; and

WHEREAS, pursuant to the terms of said ordinance said petition was referred to the City Planning Commission, which said Commission fixed and determined a time and place for hearing the said petition; and

WHEREAS, after due notice duly and regularly given, a hearing was duly held at said time and place, and all persons interested were given an opportunity to appear and be heard before said Planning Commission; and

WHEREAS, said Planning Commission having duly considered said application to zone said property in accordance with the terms and provisions of said Ordinance No. 8924 as amended, and having recommended to the Common Council that said petition be granted; and

WHEREAS, said Common Council being of the opinion that the best interests of the people of The City of San Diego will be subserved by adopting said recommendation, NOW, THEREFORE,

Section 1. That certain territory situated in the City of San Diego, California, and more particularly described as follows, to-wit:

Beginning at the intersection of the northerly line of Pueblo Lot 1139 with the westerly line of Felton Street produced northerly; thence southerly along the westerly line of Felton Street and its northerly production to an intersection with the northerly line of Juniper Street; thence westerly along the northerly line of Juniper Street to an intersection with the easterly line of 32nd Street; thence northerly along the easterly line of 32nd Street to an intersection with the easterly production of the northerly line of the alley lying southerly of Block B, Burlingame; thence westerly along the northerly line of 31st Street; thence westerly production to an intersection with the easterly line of 31st Street; thence westerly along the northerly line of the southeast corner of Lot 10, Block A, Burlingame; thence westerly along the northerly line of 50th Street; thence northerly along the easterly line or 30th Street to an intersection with the easterly production of the northerly line or 30th Street to an intersection with the easterly production of the northerly line of the alley lying south of Lots 1 to 24 inclusive, Block 8, Park Addition; thence westerly along the northerly line of said alley to an intersection with the westerly line of 29th Street; thence southwesterly in a direct line to the southeast corner of the L. P. Delano Tract; thence westerly along the southerly line of the L. P. Delano

Tract to an intersection with the easterly line of Balboa Park; thence northerly along the easterly line of Balboa Park to an intersection with the southerly line of Maple Street; thence easterly along the southerly line of Maple Street and its easterly production to an intersection with the easterly line of 30th Street; thence northerly along the easterly line of 30th Street to an intersection with the northerly line of Pueblo Lot 1138; thence easterly along the northerly line of Pueblo Lot 1138 and the northerly line of Pueblo Lot 1139 to the place of beginning, excepting therefrom Lots 1 to 20 inclusive and Lots 29 to 48 inclusive ind Block 5, and Lots 1 to 20 inclusive in Block 8, and Lots 29 to 48 inclusive in Block 4, all in Park Addition, in the City of San Diego, California;

Be, and the same is hereby incorporated in "A" Zone, as said zone is described, de fined and bounded by Ordinance No. 8924 of the ordinances of the City of San Diego, entitled "An Ordinance providing for the creation in the City of San Diego, California, of five zones, consisting of various districts, and prescribing the classes of buildings, structures and improvements in said several zones, and the use thereof, defining the terms used herein, and prescribing the penalty for the violation hereof," approved January 23, 1923, and amendments thereto.

Section 2. From and after the date of the taking effect of this ordinance no building, structure or improvement shall be erected, constructed, established, altered or enlarge in the territory hereinabove described in Section One of this ordinance which is designed, arranged or intended to be occupied or used for any purpose other than a single family dwelling, together with the usual accessories, save and except a duplex dwelling with the appearance of a single family dwelling, located on the same lot or parcel of land, including a pri vates garage containing space for not more than four (4) automobiles; provided that only one such family dwelling house, or one duplex dwelling house with the appearance of a single family dwelling, shall be erected, constructed, established, altered or enlarged upon any one lot or parcel of land, which said lot or parcel of land shall be not less than forty (40) feet in width, other provisions of said Ordinance No. 8924 as amended, to the contrary notwithstanding; and provided that the above provisions pertaining to the minimum width of lots in said A Zone shall not apply to any lot officially recorded in a map or plat in the Office of the County Recorder of San Diego County prior to the date of the adoption of said Ordinance No. 8924; provided, further, however, that no such single family dwelling or one duplex dwell ing house with the appearance of a single family dwelling shall be erected, constructed, est ablished, altered, or enlarged upon any portion or portions of such recorded lot or lots as shown upon any official map or platerecorded in the Office of the County Recorder of San Diego County unless such portion or portions of such lot or lots shall be not less than forty (40) feet in width; provided, further, that the provisions of said Ordinance No. 8924 and amendments pertaining to the minimum width and depth of lots in A Zoné shall not apply if the Planning Commission is satisfied that the public welfare will be subserved by said exception, and such recommendation meets with the approval of the Common Council.

Section 3. This ordinance shall take effect and be in force on the thirty-first

day from and after its passage and approval. Passed and adopted by the Common Council of the City of San Diego, California, this 27th day of September 1926, by the following vote, to-wit:

AYES---Councilmen Bruschi, "Heilbron, Held, Maire and Stewart

NOES---None

ABSENT-None

and signed in open session thereoflby the President of said Common Council, this 27th day of September 1926.

JOHN L. EACON

President of the Common Council of the City of San Diego, California.

75

I HEREBY CERTIFY that the foregoing ordinance was by a two-thirds vote of all the members of the said Common Council, present, put on its final passage at its first reading, this 27th day of September 1926.

ALLEN H. WRIGHT

City Clerk of the City of San Diego, California, and Ex-Officio Clerk of the Common Council of the said City of San Diego.

(SEAL)

(SEAL) Attest:

By FRED W. SICK, Deputy. I HEREBY APPROVE the foregoing ordinance this 29th day of September 1926.

JOHN L. BACON

ALLEN H. WRIGHT Mayor of the City of San Diego, California. City Clerk of the City of San Diego, California. By FRED W. SICK, Deputy.

> ORDINANCE NO. 10717 AN ORDINANCE APPROPRIATING THE SUM OF \$600.00 FROM THE

FURCHASE, STORE AND WAREHOUSE FUND OF THE CITY OF SAN DIEGO FOR THE PURCHASE OF CERTAIN LAND IN THE MARRON

VALLEY RESERVOIR SITE.

BE IT RESOLVED By the Common Council of The City of Sam Diego, as follows: Section 1. That the sum of six hundred dollars (\$600.00) or so much thereof as may be necessary, be, and the same is hereby set aside and appropriated out of the Purchase, Store and Warehouse Fund, Item R2311 thereof, as provided by Ordinance No. 10231 of the ordinances of The City of San Diego, for the purpose only and exlusively of purchasing the following land in the Marron Valley reservoir site, in the County of San Diego, State of California, to-wit:

The southeast quarter of the southwest quarter, and the southwest quarter of the southeast quarter of Section.23; and west half of the northeast quarter of Section 26; all in Township 18 South, Range 2 East, S.B.B. & M.

Section 2. This ordinance shall take effect and be in force on the thirty-first day from and after its passage and approval.

AUDITOR'S CERTIFICATE. I HEREBY CERTIFY that the appropriation made, or indebtedness incurred, by reason of the provisions of the annexed ordinance, can be made or incurred without the violation of any of the provisions of the Charter of the City of San Diego, California.

Dated Sept. 27 1926.

H. L. MOODY

Auditor of the City of San Diego, California. Passed and adopted by the Common Council of the City of San Diego, California, this 27th day of September 1926, by the following vote, to-wit: AYES---Councilmen Heilbron, Held, Maire and Stewart

NOES---None

ABSENT-Councilman Bruschi

and signed in open session thereof by the President of said Common Council, this 27th day of September 1926.

JOHN L. BACON

President of the Common Council of the City of San Diego, California.

I HEREBY CERTIFY that the foregoing ordinance was by a two-thirds vote of all the members of the said Common Council, present, put on its final passage at its first reading, this 27th day of September 1926.

ALLEN H. WRIGHT City Clerk of the City of San Diego, California, and Ex-Offi-

cio Clerk of the Common Council of the said City of San Diego. By FRED W. SICK, Deputy. I HEREBY APPROVE the foregoing ordinance this 29th day of September 1926. (SEAL) Attest: JOHN L. BACON ALLEN H. WRIGHT CitylCDerk of CThe City of San Diego, California. By FRED W. SICK, Deputy.

I HEREBY CERTIFY that the above and foregoing is a full, true and correct copy of Ordinances Nos. 10714, 10715, 10716 and 10717 of the Ordinances of the City of San Diego, California, as adopted by the Common Council on the 27th day of September 1926 and approved by the Mayor of said City on the 29th day of September 1926.

ALLEN H. WRIGHT

City Clerk of the City_of San Diego, California. Jugust M. Wadstrom Deputy.

O R D I N A N C E N O. 1 O 7 1 8 AN ORDINANCE APPROPRIATING THE SUM OF \$28,000.00 FROM THE PURCHASE, STORE AND WAREHOUSE FUND FOR THE PURPOSE OF FUR-CHASING CAST IRON WATER PIPE

BE IT ORDAINED, By the Common Council of the City of San Diego, as follows:

Section 1. That the sum of Twenty-eighth Thousand Dollars (\$28,000.00), or so much thereof as may be necessary, be, and the same is hereby set aside and appropriated out of the Furchase, Store and Warehouse Fund, for the purpose, only and exclusively, of purchasing cast iron water pipe.

Section 2. This ordinance shall take effect and be in force on the thirty-first day from and after its passage and approval.

AUDITOR'S CERTIFICATE. I HEREBY CERTIFY that the appropriation made, or indebtedness incurred, by reason of the provisions of the annexed ordinance, can be made or incurred without the violation of any of the provisions of the Charter of the City of San Diego, California.

Dated Sept. 20 1926.

H. L. MOODY

Auditor of the City of San Diego, California. Passed and adopted by the Common Council of the City of San Diego, California, this 20th day of September 1926, by the following vote, to-wit: AYES --- Councilmen Bruschi, Heilbron, Held, Maire and Stewart NOES---None ABSENT-None and signed in open session thereof by the President of said Common Council, this 20th day of September 1920. JOHN L. BACON President of the Common Council of the City of San Diego, California. I HEREBY CERTIFY that the foregoing ordinance was by a two-thirds vote of all the members of the said Common Council, present, put on its final passage at its first reading, this 20th day of September 1926. ALLEN H. WRIGHT City Clerk of the City of San Diego, California, and Ex-Officio Clerk of the Common Council of the said City of San Diego (SEAL) By FRED W. SICK, Deputy. I HEREBY APPROVE the foregoing ordinance this 21st day of September 1926. JOHN, L. BACON (SEAL) Attest: ALLEN H. WRIGHT Mayor of the City of San Diego, California. City Clerk of the City of San Diego; California. By FRED W. SICK, Deputy. ORDINANCE NO. 10719

AN ORDINANCE APPROPRIATING THE SUM OF \$1000.00 FROM THE TREE PLANTING FUND FOR THE PURPOSE OF PLANTING AND MAIN-TAINING TREES AND SHRUBS IN THE EL CAJON AVENUE PARKING BE IT ORDAINED By the Common Council of The City of San Diego, as follows: Section 1. That the sum of one thousand dollars (\$1000.00), or so much thereof as may be necessary, be, and the same is hereby set aside and appropriated out of the Tree Planting Fund of The City of San Diego, for the purpose only and exclusively of plantingnand maintaining trees and shrubs in the El Cajon Avenue Parking. Section 2. This ordinance shall take effect and be in force on the thirty-first day from and after its passage and approval. AUDITOR'S CERTIFICATE. I HEREBY CERTIFY that the appropriation made, or indebtedness incurred, by reason of the provisions of the annexed ordinance, can be made or incurred without the violation of any of the provisions of the Charter of the City of San Diego, California. Dated Sept. 20 1926. H. L. MOODY by C. K. STOUT, Chief Deputy Auditor of the City of San Diego, California. Passed and adopted by the Common Council of the City of San Diego, California, this 20th day of September 1926, by the following vote, to-wit: AYES --- Councilmen Heilbron, Held, Maire and Stewart NOES---None ABSENT-Councilman Bruschi and signed in open session thereof by the President of said Common Council, this 20th day of September 1926. JOHN L. BACON President of the Common Council of the City of San Diego, California. I HEREBY CERTIFY that the foregoing ordinance was by a two-thirds vote of all the members of the said Common Council, present, put on its final passage at its first reading, this 20th day of September 1926. ALLEN H. WRIGHT City Clerk of the City of San Diego, California, and Ex-Officio Clerk of the Common Council of the said City of San Diego.

(SEAL)

By FRED W. SICK, Deputy. I HEREBY APPROVE the foregoing ordinance this 21st day of September 1926. JOHN L. BACON SEAL) Attest: Mayor of the City of San Diego, California. ALLEN H. WRIGHT City Clerk of the City of San Diego, California.

By FRED W. SICK, Deputy.

I HEREBY CERTIFY that the above and foregoing is a full, true and correct copy of Ordinances Nos. 10718 and 10719 of the Ordinances of the City of San Diego, California, as adopted by the Common Council of said City on the 20th day of September 1926 and approved by the Mayor of said City on the 21st day of September 1926.

> ALLEN H. WRIGHT City Clerk of the City of San Diego, California.

Deputy:

ORDDINANCE NO. 10720 AN ORDINANCE ESTABLISHING THE GRADE OF THE ALLEY IN BLOCK 220, UNIVERSITY HEIGHTS, IN THE CITY OF SAN DIEGO, CALIF-ORNIA, BETWEEN THE EASTERLY LINE OF VERMONT STREET AND THE WESTERLY LINE OF RICHMOND STREET.

BE IT ORDAINED, by the Common Council, of the City of San Diego, California, as

follows:

Section 1. That the grade of the alley in Block 220, University Heights, in the City of San Diego, California, between the easterly line of Vermont Street and the westerly line of Richmond Street, be and the same is hereby established as follows:

At the intersection of the southerly line of said alley with the easterly line of Vermont Street, establish the grade at 279.55 feet; at the intersection of the northerly line of said alley with the easterly line of Vermont Street at 279.63 feet.

At a point on the northerly line of said alley distant 40 feet easterly from the easterly line of Vermont Street at 280.70 feet; at a point on the northerly line of said alley distant 300 feet easterly from the last named point, at 281.90 feet; at a point on the northerly line of said alley distant 130 feet easterly from the last named point, at 283.80 feet.

At a point on the southerly line of said alley distant 40 feet easterly from the easterly line of Vermont Street at 280.70 feet; at a point on the southerly line of said alley distant 300 feet easterly from the last named point, at 281.90 feet; at a point on the southerly line of said alley distant 130 feet easterly from the last named point, at 283.80 feet.

At the intersection of the southerly line of said alley with the westerly line of Richmond Street, at 281.71; at the intersection of northerly line of said alley with the westerly line of Richmond Street, at 281.42 feet.

Section 2. And the grades of said alley between the points hereinbefore mentioned shall have a uniform ascent and descent; all of said grades to be above the datum line of levels as fixed by Ordinance No. 3950 of the Ordinances of said City.

Section 3. This Ordinance shall take effect and be in force immediately upon its passage and approval.

Passed and adopted by the Common Council of the City of San Diego, California, this 4th day of October 1926, by the following vote, to-wit:

AYES---Councilmen Bruschi, Heilbron, Held, Maire and Stewart

NOES---None

ABSENT-None

and signed in open session thereof by the President of said Common Council, this 4th day of October 1926.

JOHN L. BACON

President of the Common Council of the City of San Diego, California.

I HEREBY CERTIFY that the foregoing ordinance was by a two-thirds vote of all the members of said Common Council, present, put on its final passage at its first reading, this 4th day of October 1926.

ALLEN H. WRIGHT

City Clerk of the City of San Diego, California, and Ex-Officio Clerk of the Common Council of the said City of San Diego.

(SEAL)

ALLEN H. WRIGHT

By FRED W. SICK, Deputy. I HEREBY APPROVE the foregoing ordinance this 4th day of October 1926. (SEAL) Attest:

JOHN L. BACON Mayor of the City of San Diego, California.

City Clerk of the City of San Diego, California. By FRED W. SICK, Deputy.

I HEREBY CERTIFY that the above and foregoing is a full, true and correct copy of Ordinance No. 10720 of the Ordinances of the City of San Diego, California, as adopted by the Common Council of said City on the 4th day of October 1926 and approved by the Common Council of said City on the 4th day of October 1926.

ALLEN H. WRIGHT City Clerk of the City of San Diego, California.

Deputy.

ORDINAANCE NO. 10721 AN ORDINANCE ESTABLISHING THE GRADE OF RUSHVILLE STREET, IN THE CITY OF SAN DIEGO, CALIFORNIA, BETWEEN THE EASTERLY LINE OF LA JOLLA BOULEVARD AND THE WESTERLY LINE OF DRAPER

AVENUE.

Be it ordained, by the Common Council of the City of San Diego, California, as fol-

lows:

Section 1. That the grade of Rushville Street, in the City of San Diego, California, between the easterly line of La Jolla Boulevard and the westerly line of Draper Avenue, be, and the same is hereby established as follows:

At the intersection of the easterly line of La Jolla Boulevard with the southerly line of Rushville Street, the grade to remain at 70.40 feet. At the intersection of the easterly line of La Jolla Boulevard with the northerly line of Rushville Street, at 70.00 feet. At a point on the southerly line of Rushville Street distant 15 feet easterly from the intersection of the westerly production of the southerly line of Rushville Street and the easterly line of La Jolla Boulevard, establish the grade at 71.38 feet. At a point on the southerly line of Rushville Street distant 85 feet easterly from the last named point, at 77.50 feet. At a point on the southerly line of Rushville Street distant 500 feet easterly from the last

named point, at 101.00 feet. At a point on the southerly line of Rushville Street distant 97.27 feet easterly from last named point, at 104.01 feet. At a point on the northerly line of Rushville Street distant 15 feet easterly from the intersection of the westerly production of the northerly line of Rushville Street with the easterly line of La Jolla Boulevard, at 71.21 feet. At a point on the northerly line of Rushville Street distant 85 feet easterly from the last named point, at 77.50 feet. At a point on the northerly line of Rushville Street distant 500 feet easterly from the last named point, at 101.00 feet. At a point on the northerly line of Rushville Street distant 97.34 feet easterly from the last named point at 104.73 feet. At the intersection of the westerly line of Draper Avenue with the northerly line of Rushville Street, at 105.30 feet. At the intersection of the westerly line of praper Avenue with the southerly line of Rushville Street, at 104.07 feet. Section 2. And the grade of said Rushville Street between the points hereinbefore mentioned shall have a uniform ascent and descent; all of said grade elevations to be above the datum line of levels as fixed by Ordinance No. 3950 of the Ordinances of said City. Section 3. This Ordinance shall take effect and be in force immediately upon its passage and approval. Passed and adopted by the Common Council of the City of San Diego, California, this 11th day of October 1926, by the following vote, to-wit: AYES --- Councilmen Heilbron, Held, Maire and Stewart NOES---None ABSENT-Councilman Bruschi and signed in open session thereof by the President of said Common Council, this 11th day of October 1926. JOHN L. BACON President of the Common Council of the City of San Diego, California. I HEREBY CERTIFY that the foregoing ordinance was by a two-thirds vote of all the members of the said Common Council, present, put on its final passage at its first reading, this 11th day of October 1926. ALLEN H. WRIGHT City Clerk of the City of San Diego, California, and Ex-Officio Clerk of the Common Council of the said City of San Diego By FRED W. SICK, Deputy. (SEAL) I HEREBY APPROVE the foregoing ordinance this 11th day of October 1926. JOHN L. BACON (SEAL) Attest: ALLEN H. WRIGHT. . May all the California. By FRED W. SICK, Deputy. ORDINANCE NO. 10722 AN ORDINANCE ESTABLISHING THE GRADE OF THE ALLEY IN BLOCK 49, AMENDED MAP OF CITY HEIGHTS, IN THE CITY OF SAN DIEGO CALIFORNIA, BETWEEN THE NORTHERLY LINE OF WIGHTMAN STREET AND THE SOUTHERLY LINE OF UNIVERSITY AVENUE. BE IT ORDAINED by the Common Council, of the City of San Diego, California, as follows: Section 1. That the grade of the Alley in Block 49, Amended Map of City Heights, in the City of San Diego, California, between the northerly line of Wightman Street and the southerly line of University Avenue, be and the same is hereby established as follows: At the intersection of the westerly line of said alley with the northerly line of Wightman Street, establish the grade at 353.85 feet. At the intersection of the easterly line of said alley with the northerly line of Wightman Street, at 353.97 feet. At a point on the easterly line of said alley distant 40 feet northerly from the northerly line of Wightman Street, at 354.30 feet. At a point on the easterly line of said alley distant 420 feet north-erly from the last named point, at 356.00 feet. At a point on the westerly line of said alley distant 40 feet northerly from the northerly line of Wightman Street, at 354.50 feet. At a point on the westerly line of said alley distant 420 feet northerly from the last named point, at 356.20 feet. At the intersection of the westerly line of said alley with the southerly line of University Avenue, at 357.31 feet. At the intersection of the easterly line of said alley with the southerly line of University Avenue, at 357.46 feet. Section 2. And the grade of the said alley between the points hereinbefore mentioned shall have avuniformasscentnand descent; all of said grade elevations to be above the datum line of levels as fixed by Ordinance No. 3950 of the Ordinances of said City. Section 3. This Ordinance shall take effect and be in force immediately upon its passage and approval. Passed and adopted by the Common Council of the City of San Diego, California, this 11th day of October 1926, by the following vote, to-wit: AYES---Councilmen Heilbron, Held, Maire and Stewart NOES---None ABSENT-Councilman Bruschi and signed in open session thereof by the President of said Common Council, this 11th day of October 1926. JOHN L. BACON President of the Common Council of the City of San Diego, California. I HEREBY CERTIFY that the foregoing ordinance was by a two-thirds vote of all the members of the said Common Council, present, put on its final passage at its first reading, this 11th day of October 1926. ALLEN H. WRIGHT City Clerk of the City of San Diego, California, and Ex-Officio Clerk of the Common Council of the said City of San Diego. By FRED W. SICK, Deputy. (SEAL) I HEREBY APPROVE the foregoing ordinance this 11th day of October 1926. JOHN L. BACON (SEAL) Attest: Mayor of the City of San Diego, California. ALLEN H. WRIGHT City_Clerksof: the City of San Diego, California. By FRED W. SICK, Deputy. ORDINANCEPNO, 10723 AN ORDINANCE ESTABLISHING THE GRADE OF THE ALLEY IN BLOCK 171, UNIVERSITY HEIGHTS, IN THE CITY OF SAN DIEGO CALIFORNIA, BETWEEN THE NORTH LINE OF LINCOLN AVENUE AND THE SOUTH LINE OF POLK AVENUE. BE IT ORDAINED by the Common Council, of the City of San Diego, California, as fol lows: Section 1. That the grade of the alley in Block 171, University Heights, in the City of San Diego, California, between the north line of Lincoln Avenue and the south line of Polk Avenue, be, and the same is hereby established as follows:

ې د بې د د د د د کې د د د د د د د

At the intersection of the west line of said alley and the north line of Lincoln Avenue establish the grade at 318.72/feet; at the intersection of the easterly line of said alley and the north line of Lincoln Avenue, at 318.78 feet.

At a point on the east line of said alley distant 40 feet north of the north line of Lincoln Avenue, establish the grade at 319.20 feet; at a point on the east line of said alley distant 70 feet north of the last named point, at 321.80 feet; at a point on the east line of said alley distant 190 feet north of the last named point, at 326.10 feet; at a point on the east line of said alley distant 240 feet north of the last named point, at 328.00 feet; at appoint on the east line of said alley distant 30 feet north of the last named point, at 327.80 feet

At a point on the west line of said alley distant 40 feet north of the north line of Lincoln Avenue, establish the grade at 319.00 feet; at a point on the west line of said alley distant 70 feet north of the last named point, at 321.50 feet; at a point on the west line of said alley distant 190 feet north of the last named point, at 326.30 feet; at a point on the north line of said alley distant 240 feet north of the last named point, at 328.00 feet: at a point on the west line of said alley distant 30 feet north of the last named point, at 327.80 feet.

At the intersection of the west line of said alley with the south line of Polk Avenue, establish the grade at 326.65 feet; at the intersection of the east line of said alley with the south line of Polk Avenue, at 326.85 feet.

Section 2. And the grades of said alley between the points hereinbefore mentioned shall have a uniform ascent and descent; all of said grade elevations to be above the datum line of levels as fixed by Ordinance No. 3950 of the Ordinances of said City.

Section 3. This Ordinance shall take effect and be in force immediately upon its passage and approval.

Passed and adopted by the Common Council of the City of San Diego, California, this 11th day of "ctober 1926, by the following vote, to-wit: AYES --- Councilmen Heilbron, Held, Maire and Stewart

NOES---None

(SEAL)

lows:

ABSENT-Councilman Bruschi and signed in open session thereof by the President of said Common Council, this 11th day of October 1926.

JOHN L. BACON

President of the Common Council of the City of San Diego, California.

I HEREBY CERTIFY that the foregoing ordinance was by a two-thirds vote of all the members of the said Common Council, present, put on its final passage at its first reading, this 11th day of October 1926.

ALLEN H. WRIGHT

City Clerk of the City of San Diego, California, and Ex-Officio Clerk of the Common Council of the said City of San Diego. By FRED W. SICK, Deputy. I HEREBY APPROVE the foregoing ordinance this 11th day of October 1920. JOHN L. BACON

(SEAL) Attest: ALLEN H. WRIGHT Mayor of the City of San Diego, California. City Clerk of the City of San Diego, California. By FRED W. SICK, Deputy.

> ORDINANCE NO. 10724 AN ORDINANCE ESTABLISHING THE GRADE OF THE ALLEY IN BLOCK 27, UNIVERSITY HEIGHTS IN THE CITY OF SAN DIEGO, CALIFORNIA, BETWEEN THE NORTHERLY LINE OF MADISON AVE-NUE AND THE SOUTHERLY LINE OF GOLDEN GATE

> > DRIVE.

BE IT ORDAINED by the Common Council, of the City of San Diego, California, as fol-

Section 1. That the grade of the Alley in Block 27, University Heights in the City of San Diego, California, between the northerly line of Madison Avenue and the southerly line of Golden Gate Drive, be, and the same is established as follows:

At the intersection of the westerly line of said alley with the northerly line of Madison Avenue, at 351.26 feet; at the intersection of the easterly line of said alley with the northerly line of Madison Avenue at 351.58 feet.

At a point on the easterly line of said alley distant 60 feet northerly from the northerly line of Madison Avenue, at 351.80 feet; at a point on the easterly line of said alley distant 180 feet northerly from the last named point, at 350.80 feet.

At a point on the westerly line of said alley distant 60 feet northerly from the northerly line of Madison Avenue at 351.70 feet; at a point on the westerly line of said alley

distant 180 feet northerly from the last named point, at 350.60 feet. At the intersection of the westerly line of said alley with the southerly line of Golden Gate Drive, at 349.20 feet; at the intersection of the easterly line of said alley with the southerly line of Golden Gate Drive, at 349.30 feet. Section 2. And the grades of said alley between the points hereinbefore mentioned shall have a uniform ascent and descent; all of said grade elevations to be above the datum line of levels as fixed by Ordinance No. 3950 of the Ordinances of said City. Section 5. This Ordinance shall take effect and be in force immediately upon its passage and approval. Passed and adopted by the Common Council of the City of San Diego, California, this 11th day of October 1926, by the following vote, to-wit: AYES---Councilmen Heilbron, Held, Maire and Stewart NOES---None ABSENT-Councilman Bruschi and signed in open session thereof by the President of said Common Council, this 11th day of October 1926. JOHN L. BACON President of the Common Council of the City of San Diego, California. I HEREBY CERTIFY that the foregoing ordinance was by a two-thirds vote of all the members of the said Common Council; present, put on its final passage at its first reading, this 11th day of October 1926. ALLEN H. WRIGHT City Clerk of the City of San Diego, California, and Ex-Officio Clerk of the Common Council of the said City of San Diego i. By FRED W. SICK, Deputy. (SEAL) I HEREBY APPROVE the foregoing ordinance this 11th day of October 1926. JOHN L. BACON-(SEAL) Attest: ALLEN H. WRIGHT Mayor of the City of San Diego, California. By FRED W. SICK, Deputy. ۰.

ORDINANCE NO. 10725 AN ORDINANCE ESTABLISHING THE GRADE OF THE ALLEY IN BLOCK 25, UNIVERSITY HEIGHTS IN THE CITY OF SAN DIEGO, CALIFORNIA, BETWEEN THE NORTHERLY LINE OF MADISON AVENUE AND THE SOUTHER-LY LINE OF ADAMS AVENUE. BE IT ORDAINED, by the Common Council, of the City of San Diego, California, as follows: Section 1. That the grade of the alley in Block 25 University Heights in the City of San Diego, California, between the northerly line of Madison Avenue and the southerly line of Adams Avenue, be, and the same is hereby established as follows: At the intersection of the westerly line of said alley with the northerly line of Madison Avenue establish the grade at 351.40 feet; at the intersection of the easterly line of said alley with the northerly line of Madison Avenue at 351.30 feet. At appoint on the easterly line of said alley distant 330 feet northerly from the northerly line of Madison Avenue at 353.30 feet. At a point on the westerly line of said alley distant 330 feet northerly from the northerly line of Madison Avenue, at 353.00 feet. At the intersection of the westerly line of said alley with the southerly line of Adams Avenue, at 355.60 feet; at the intersection of the easterly line of said alley with the southerly line of Adams Avenue, at 355.56 feet. Section 2. And the grades of said alley between the points hereinbefore mentioned shall have a uniform ascent and descent; all of said grade elevations to be above the datum line of levels as fixed by Ordinance No. 3950 of the Ordinances of said City. Section 3. This Ordinance shall take effect and be in force immediately upon its passage and approval. Passed and adopted by the Common Council of the City of San Diego, California, this llth day of October 1926. JOHN L. BACON President of the Common Council of the City of San Diego, California. I HEREBY CERTIFY that the foregoing ordinance was by a two-thirds vote of all the members of the said Common Council, present, put on its final passage at its first reading, this 11th day of October 1926. ALLEN H. WRIGHT City Clerk of the City of San Diego, California, and Ex-Officio Clerk of the Common Council of the said City of San Diego. By FRED W. SICK, Deputy. (SEAL) I HEREBY APPROVE the foregoing ordinance this 11th day of October 1926. JOHN L. BACON (SEAL) Attest: Mayor of the City of San Diego, California. ALLEN H. WRIGHT City Clerk of the City of San Diego, California. By FRED W. SICK, Deputy. ORDINANCE NO. 10726 AN ORDINANCE ESTABLISHING THE GRADE OF THE ALLEYS IN BLOCK 14, UNIVERSITY HEIGHTS, AND IN BLOCK 14, UNIV-ERSITY HEIGHTS SUBDIVISION OF PUEBLO LOT 1113, IN THE CITY OF SAN DIEGO, CALIFORNIA, BETWEEN THE NORTHERLY LINE OF MADISON AVENUE AND THE SOUTHERLY LINE OF ADAMS AVENUE. BE IT ORDAINED by the Common Council of the City of San Diego, as follows: Section 1. That the grade of the alleys in Block 14, University Heights and in Block 14, University Heights Subdivision of Pueblo Lot 1113, in the City of San Diego, Calif ornia, between the northerly line of Madison Avenue and the southerly line of Adams Avenue, be, and the same is hereby established as follows: At the intersection of the westerly line of said alley with the northerly line of Madison Avenue, establish the grade at 378.20 feet; at the intersection of the easterly line of said alley with the northerly line of Madison Avenue, at 378.20 feet. At a point on the easterly line of said alley distant 240 feet northerly from the northerly line of Madison Avenue, at 379.20 feet. At a point on the westerly line of said alley distant 240 feet northerly from the northerly line of Madison Avenue, at 379.20 feet. At the intersection of the westerly line of said alley with the southerly line of Adams Avenue at 385.40 feet; at the intersection of the easterly line of said alley with the southerly line of Adams Avenue, at 385.70 feet. Section 2. And the grades of said alleys between the points hereinbefore mentione shall have a uniform ascent and descent; all of said grade elevations to be above the datum line of levels as fixed by Ordinance No. 3950 of the Ordinances of said City. Section 3. This Ordinance shall take effect and be in force immediately upon its passage and approval. Passed and adopted by the Common Council of the City of San Diego, California, this llth day of October 1926, by the following vote, to-wit: AYES---Councilmen Heilbron, Held, Maire and Stewart NOES---None ABSENT-Councilman Bruschi and signed in open session thereof by the President of said Common Council, this 11th day of October 1926. JOHN L. BACON President of the Common Council of the City of San Diego, California. I HEREBY CERTIFY that the foregoing ordinance was by a two-thirds vote of all the members of the said Common Council, present, put on its final passage at its first reading, this 11th day of Uctober 1926. ALLEN H. WRIGHT City Clerk of the City of San Diego, California, and Ex-Ufficio Clerk of the Common Council of the said City of San Diego By FRED W. SICK, Deputy. (SEAL) I HEREBY APPROVE the foregoing ordinance this 11th day of October 1926. JOHN L. BACON (SEAL) Attest: Mayor of the City of San Diego, California. ALLEN H. WRIGHT City Clerk of the City of San Diego, California. By FRED W. SICK, Deputy.

80

ORDINANCE NO. 10727

AN ORDINANCE ESTABLISHING THE GRADE OF THE ALLEY IN

BLOCK 4, CITY HEIGHTS ANNEX NO. 1, IN THE CITY OF SAN

DIEGO CALIFORNIA, BETWEEN THE NORTHERLY LINE OF WIGHT-

MAN STREET AND THE SOUTHERLY LINE OF UNIVERSITY AVENUE.

BE IT ORDAINED, by the Common Council, of the City of San Diego, as follows:

Section 1. That the grade of the alley in Block 4, City Heights Annex No. 1, in the City of San Diego, California, between the northerly line of Wightman Street and the southerly line of University Avenue, be, and the same is hereby established as follows:

At the intersection of the westerly line of said alley with the northerly line of Wightman Street establish the grade at 355.29 feet.

At the intersection of the easterly line of said alley with the northerly line of Wightman Street at 355.21 feet.

At the intersection of the easterly line of said alley with the southerly line of University Avenue, at 357.62 feet; at the intersection of the westerly line of said alley with the southerly line of University Avenue, at 357.77 feet.

Section 2. And the grades of said alley between the points hereinbefore mentioned shall have a uniform ascent and descent; all of said grade elevations to be above the datum line of levels as fixed by Ordinance No. 3950 of the Ordinances of said City.

Section 3. This Ordinance shall take effect and be in force immediately upon its passage and approval.

Passed and adopted by the Common Council of the City of San Diego, California, this llth day of October 1926, by the following vote, to-wit:

AYES---Councilmen Heilbron, Held, Maire and Stewart

NOES---None

ABSENT-Councilman Bruschi

and signed in open session thereof by the President of said Common Council, this 11th day of October 1926.

JOHN L. BACON

President of the Common Council of the City of San Diego, California.

I HEREBY CERTIFY that the foregoing ordinance was by a two-thirds vote of all the members of the said Common Council, present, put on its final passage at its first reading, this 11th day of October 1926.

ALLEN H. WRIGHT

City Clerk of the City of San Diego, California, and Ex-Offi-

(SEAL)

cio Clerk of the Common Council of the said City of San Diego. By FRED W. SICK, Deputy I HEREBY APPROVED the foregoing ordinance this 11th day of October 1926. (SEAL) Attest: JOHN L. BACON ALLEN H. WRIGHT Mayor of the City of San Diego, California. City Clerk of the City of San Diego, California. By FRED W. SICK, Deputy.

> ORDINANCE NO. 10728 AN ORDINANCE APPROPRIATING THE SUM OF \$10,000.00 FROM THE EL CAPITAN DAM BOND FUND OF THE CITY OF SAN DIEGO, FOR EXPENSES OF ENGINEERING, SUPERINTENDENCE AND INSPEC-TION IN CONNECTION WITH THE CONSTRUCTION OF THE EL CAP-ITAN PIPE LINE.

BE IT ORDAINED By the Common Council of The City of San Diego, as follows: Section 1. That the sum of ten thousand dollars (\$10,000.00), or so much thereof as may be necessary, be, and the same is hereby set aside and appropriated out of the El Capitan Dam Bond Fund of The City of San Diego, for the purpose only and exlusively of defraying the expenses of engineering, superintendence and inspection in connection with the construction of the El Capitan Pipe Line.

Section 2. This ordinance shall take effect and be in force on the thirty-first day from and after its passage and approval.

AUDITOR'S CERTIFICATE. I HEREBY CERTIFY that the appropriation made, or indebtedness incurred, by reason of the provisions of the annexed ordinance, can be made or incurred without the violation of any of the provisions of the Charter of the City of San Diego, California 10-9-1926.

H. L. MOODY

Auditor of the City of San Diego, California. Passed and adopted by the Common Council of the City of San Diego, California, this 11th day of October 1926, by the following vote, to-wit:

81

AYES --- Councilmen Heilbron, Held, Maire and Stewart NOES---None ABSENT-Councilman Bruschi and signed in open session thereof by the President of said Common Council, this 11th day of October 1926. JOHN L. BACON President of the Common Council of the City of San Diego, California. I HEREBY CERTIFY that the foregoing ordinance was by a two-thirds vote of all the members of the said Common Council, present, put on its final passage at its first reading, this 11th day of October 1926. ALLEN H. WRIGHT City Clerk of the City of San Diego, California, and Ex-Officio Clerk of the Common Council of the said City of San Diego (SEAL) By FRED W. SICH, Deputy. I HEREBY APPROVE the foregoing ordinance this 11th day of October 1926. (SEAL) Attest: JOHN L. BACON ALLEN H. WRIGHT Mayor of the City of San Diego, California. City Clerk of the City of San Diego, California. By FRED W. SICK, Deputy. ORDINANCE NO. 10729 AN ORDINANCE APPROPRIATING THE SUM OF \$2548.60 FROM THE RESERVE FUND OF THE CITY OF SAN DIEGO, IN PAYMENT OF THE SERVICES OF, AND EXPENSES INCURRED BY, A. P. DAVIS, CON-SULTING ENGINEER, IN CONNECTION WITH THE DEVELOPMENT OF AN ADDITIONAL WATER SUPPLY AT SUTHERLAND AND SAN VICENTE. BE IT ORDAINED By the Common Council of The City of San Diego, as follows: Section 1. That the sum of two thousand five hundred forty-eight and 60/100 dollars (\$2548.60) be, and the same is hereby appropriated out of the Reserve Fund of The City

of San Diego, for the purpose only and exclusively of paying A. P. Davis for his services as Consulting Engineer to The City of San Diego, in connection with the development of an additional water supply at Sutherland and San Vicente, and reimbursing the said A. P. Davis for his personal expenses in connection with a visit to said water system, and the preparation and designing of plans for the construction of the Sutherland Dam.

The work performed by Mr. Davis in connection with the development of an additional water supply was authorized by the Common Council of The City of San Diego as an emergency employment, and this Common Council is of the opinion that the public interest and necessity for an additional water supply created an emergency, and that it was necessary to make such employment of said A. P. Davis to care for such emergency, in order that the public peace, health and safety of The City of San Diego might be subserved by securing an additional water supply for the needs of the inhabitants of said City.

Section 2. This ordinance shall take effect and be in force on the thirty-first day from and after its passage and approval.

AUDITOR'S CERTIFICATE. I HEREBY CERTIFY that the appropriation made, or indebtedness incurred, by reason of the provisions of the annexed ordinance, can be made or incurred without the violation of any of the provisions of the Charter of the City of San Diego, California.

Dated 10-11-1926. H. L. MOODY Auditor of the City of San Diego, California. Passed and adopted by the Common Council of the City of San Diego, California, this 11th day of October 1926, by the following vote, to-wit: AYES---Councilmen Heilbron, Held, Maire and Stewart

NOES---None ABSENT-Councilman Bruschi and signed in open session thereof by the President of said Common Council, this 11th day of October 1926.

> JOHN L. BACON President of the Common Council of the City of San Diego, California.

I HEREBY CERTIFY that the foregoing ordinance was by a two-thirds vote of all the members of the said Common Council, present, put on its final passage at its first reading, this llth day of October 1926.

ALLEN H. WRIGHT City Clerk of the City of San Diego, California, and ExtOfficio Clerk of the Common Council of the said City of San Diego (SEAL) I HEREBY CERTIFY the foregoing ordinance this lith day of October 1926. (SEAL) Attest: ALLEN H. WRIGHT City Clerk of the City of San Diego, California. City Clerk of the City of San Diego, California. BytFRED W. SICK, Deputy.

I HEREBY CERTIFY that the above and foregoing is a full, true and correct copy of Ordinances Nos. 10721, 10722, 10723, 10724, 10725, 10726, 10727, 10728 and 10729 of the Ordinances of the City of San Diego, California, as adopted by the Common Council of said City of San Diego, on the Mathaday of October, (1926, and Capproved by the Mayor of said City on the 11th day of October 1926.

> ALLEN H. WRIGHT City Clerk of the City of San Diego, California.

By August M. adtron 2 Deputy.

O R D I N A N C E N O. 1 O 7 3 O AN ORDINANCE APPROPRIATING THE SUM OF \$5000.00 FROM THE RESERVE FUND FOR THE PURPOSE OF MAKING THE INITIAL PAY-MENT FOR THE PURCHASE OF THE NORMAL HEIGHTS WATER DIS-TRIBUTING SYSTEM, AND REPEALING ORDINANCE NO. 10331 OF THE ORDINANCES OF THE CITY OF SAN DIEGO.

WHEREAS, it appearing to this Common Council that the public interest, convenience and necessity of The City of San Diego demand the acquisition of the Normal Heights Water Distribution System, in order to provide water to the inhabitants of the territory supplied with water through said distribution system, and in order to protect the public health and safety of the said inhabitants, NOW, THEREFORE,

BE IT ORDAINED By the Common Council of The City of San Diego, as follows: Section 1. That the sum of five thousand dollars (\$5000.00) be, and the same is hereby set aside and appropriated out of the Reserve Fund of The City of San Diego, for the

purpose only and exclusively of making the initial payment for the acquisition of the Normal Heights water distribution system.

Section 2. That Ordinance No. 10331 of the Ordinances of The City of San Diego, approved on the 7th day of January, 1926, be, and the same is hereby repealed.

Section 3. This is an ordinance for the immediate preservation of the public peace, health and safety, and one of urgency, and shall take effect and be in force from and after its passage and approval.

AUDITOR'S CERTIFICATE. I HEREBY CERTIFY that the appropriation made, or indebtedness incurred, by reason of the provisions of the annexed ordinance, can be made or incurred wi without the violation of any of the provisions of the Charter of the City of San Diego, California.

Dated Sept. 28 1926.

H. L. MOODY

Auditor of the City of San Diego, California. Passed and adopted by the Common Council of the City of San Diego, California, this 4th day of October 1926, by the following vote, to-wit: AYES---Councilmen Bruschi, Heilbron, Held, and Maire

NOES---Councilman Stewart

ABSENT-None

82

and signed in open session thereof by the President of said Common Council, this 4th day of October 1926.

JOHN L. BACON

President of the Common Council of the City of San Diego, California.

I HEREBY CERTIFY that the foregoing ordinance was by a two-thirds vote of all the members of the said Common Council, present, put on its final passage at its first reading, this 4th day of October 1926.

ALLEN H. WRIGHT

City Clerk of the City of San Diego, California, and Ex-Officio Clerk of the Common Council of the said City of San Diego By FRED W. SICK, Deputy.

(SEAL)

I HEREBY APPROVE the foregoing ordinance this 14th day of Oct. 1926. (SEAL) Attest: JOHN L. BACON ALLEN H. WRIGHT Mayor of the City of San Diego, California. City Clerk of the City of San Diego, California. By FRED W. SICK, Deputy.

> O R D I N A N C E N O. 1 O 7 3 1 AN ORDINANCE REGULATING THE DISTRIBUTION OF HANDBILLS AND OTHER NOTICES OF ADVERTISEMENT ON THE PUBLIC STREETS OF THE CITY OF SAN DIEGO; PRESCRIBING PEN-ALTIES FOR THE VIOLATION THEREOF AND REPEALING ORDI-NANCES NOS. 4911 AND 5075 of SAID CITY.

BE IT ORDAINED, By the Common Council of The City of San Diego, as follows: Section 1. That it shall be unlawful to deposit upon any sidewalk, street or in or on any motor vehicle parked upon any street in the City of San Diego, California, any handbill, dodger, poster, circular, notice or other advertising matter, or to post or tack any advertising matter upon any electrical, telegraph or telephone pole, or to deposit any advertising matter in or upon any vacant lot; or to distribute to or among pedestrians along any public street, park or other place, or to distribute to the passengers in any street car, or throw upon or in any street car, or post or affix to any curb or public street, or to any tree or structure within a public park, or upon any fence or gate within such park within the City of San Diego, California, any advertising matter.

Section 2. Any person who shall violate any of the provisions of this ordinance shall be deemed guilty of a misdemeanor, and shall, upon conviction thereof, be punished by a fine not exceeding Two Hundred Dollars (\$200.00), or by imprisonment in the City Jail for not more than one hundred (100) days, or by both such fine and imprisonment.

Section 3. That Ordinance No. 4911 of the Ordinances of the City of San Diego, entitled, "An Ordinance relating to the distribution of handbills in the City of San Diego, California, and prohibiting the use of private mail boxes for other purposes than the depositing of United States Mail," passed and adopted on the 2nd day of December, 1912, be, and the same is hereby repealed.

Section 4. That Ordinance No. 5075 of the ordinances of the City of San Diego, entitled, "An Ordinance regulating the distribution of hand bills and other notices of advertisement on the public streets of the City of San Diego", approved April 19, 1913, be, and the same is hereby repealed.

Section 5. This ordinance shall take effect and be in force on the thirty-first day from and after its passage and approval.

Passed and adopted by the Common Council of the City of San Diego, California, this 4th day of October 1926, by the following vote, to-wit:

AYES---Councilmen Bruschi, Heilbron, Held, Maire and Stewart NOES---None

ABSENT-None

(SEAL)

1

and signed in open session thereof by the President of said Common Council, this 4th day of October 1926.

JOHN L. BACON

President of the Common Council of the City of San Diego, California.

I HEREBY CERTIFY that the foregoing ordinance was by a two-thirds vote of all the members of the said Common Council, present, put on its final passage at its first reading, this 4th day of October 1926.

ALLEN H. WRIGHT

City Clerk of the City of San Diego, California, and Ex-Officio Clerk of the Common Council of the said City of San Diego. By FRED W. SICK, Deputy.

1 HEREBY APPROVE the foregoing ordinance this 14th day of Oct. 1926. (SEAL) Attest: JOHN L. BACON

ALLEN H. WRIGHT Mayor of the City of San Diego, California. City Clerk of the City of San Diego, California. By FRED W. SICK, Deputy.

> O R D I N A N C E N O. 1 O 7 3 2 AN ORDINANCE AMENDING SECTION 7 OF ORDINANCE NO. 4005 OF THE ORDINANCES OF THE CITY OF SAN DIEGO ENTITLED, "AN ORD-INANCE PROVIDING FOR THE MANNER OF HANDLING GASOLINE AT PUBLIC AND PRIVATE GARAGES, IN THE CITY OF SAN DIEGO, ""AP-

PROVED FEBRUARY 25, 1910.

BE IT ORDAINED, By the Common Council of the City of San Diego, as follows: Section 1. That Section 7 of Ordinance No. 4005 of the Ordinances of the City of San Diego entitled, "An Ordinance providing for the manner of handling gasoline at public and private garages, in the City of San Diego", approved February 25, 1910, be, and the same is hereby amended to read as follows:

"Section 7. No person shall store or keep, or permit to be stored or kept, any gasoline for use in or about or in connection with a public garage, except as hereinbefore provided, or in the manner following: All gasoline shall be stored in a tank or tanks outside of the walls of any building. Every such tank shall be constructed of not less than No. 12 gauge galvanized steel, riveted steel to steel joints, and coated with tar or other rust-resisting material, or shall be constructed of iron of not less than three-sixteenths of an inch in thickness, riveted and caulked, and coated with tar or other rust-resisting material. No more than thirty-six hundred gallons of gasoline shall be stored in any public garage. The tankss for storing gasoline in public garages shall be of two denominations, one containing twelve hundred gallons and one containing three thousand gallons; and it shall be the duty of the Fire Marshall to determine if it is for the best interests and safety of the inhabitants of the City of San Diego to install a three thousand gallon tank or three twelve hundred gallonstanks in any public garage; nor shall more than one twelve hundred gallon capacity tank be allowed in connection with, nor shall more than twelve hundred gallons of gasoline be stored for, any private garage. All regulations contained in this ordinance governing storage of gasoline and the installation of gasoline tanks shall also apply to service and filling stations". Section 2. This ordinance shall take effect and be in force on the thirty-first day from and after its passage and approval.

Passed and adopted by the Common Council of the City of San Diego, California, this 4th day of October, 1926, by the following vote, to-wit: AYES---Councilmen Bruschi, Heilbron, Held, Maire and Stewart

84NOES---None ABSENT-None and signed in open session thereof by the President of said Common Council, this 4th day cf October 1926. JOHN L. BACON President of the Common Council of the City of San Diego, California. I HEREBY CERTIFY that the foregoing ordinance was by a two-thirds vote of all the members of the said Common Council, present, put on its final passage at its first reading, this 4th day of October 1926. ALLEN H. WRIGHT City Clerk of the City of San Diego, California, and Ex-Officio Clerk of the Common Council of the said City of San Diego. By FRED W. SICK, Deputy. (SEAL) I HEREBY APPROVE the foregoing ordinance this 14th day of Oct. 1926. JOHN L. BACON (SEAL) Attest: Mayor of the City of San Diego, California. ALLEN H. WRIGHT City Clerk of the City of San Diego, California. By FRED W. SICK, Deputy. ORDINANCE NO. 10733 AND ORDINANCE A PPROPRIATING THE SUM OF \$1140.00 FROM THE WATER DEPRECIATION FUND FOR THE PURPOSE OF REPLACING DEPRECIATED SERVICES IN FREEMAN STREET. BE IT ORDAINED, By the Common Council of the City of San Diego, as follows: Section 1. That the sum of One Thousand One Hundred Forty Dollars (\$1140.00), or so much thereof as may be necessary, be, and the same is hereby set aside and appropriated out of the Water Depreciation Fund for the purpose only and exclusively of replacing depreciated water services in FREEMAN STREET, between Rosecrans Street and Chatsworth Boulevard, in the City of San Diego. Section 2. This Ordinance shall take effect and be in force on the thirty-first day from and after its passage and approval. AUDITOR'S CERTIFICATE. I HEREBY CERTIFY that the appropriation made, or indebtedness incurred, by reason of the provisions of the annexed ordinance, can be made or incurred without the violation of any of the provisions of the Charter of the City of San Diego, California. Dated Oct. 2 1926. H. L. MOODY by C. K. STOUT, Chief Deputy Auditor of the City of San Diego, California. Passed and adopted by the Common Council of the City of San Diego, California, this 4th day of October 1926, by the following vote, to-wit: AYES---Bouncilmen Bruschi, Heilbron, Held, Maire and StewartL. RACOL NOES---None President of the Comm ABSENT-None and signed in open session thereof by the President of said Common Council, this 4th day of October 1926. JOHN L. BACON President of the Common Council of the City of San Diego, California. I HEREBY CERTIFY that the foregoing ordinance was by a two-thirds vote of all the members of the said Common Council, present, put on its final passage at its first reading, this 4th day of October 1926. ALLEN H. WRIGHT City Clerk of the City of San Diego, California, and Ex-Officio Clerk of the Common Council of the said City of San Diego By FRED W. SICK, Deputy. (SEAL) I HEREBY APPROVE the foregoing ordinance this 14th day of Oct. 1926. JOHN L. BACON (SEAL) Attest: Mayor of the City of San Diego, California. ALLEN H. WRIGHT -City Clerk of the City of San Diego, California. By FRED W. SICK, Deputy. ORDINANCE NO. 10734 AN ORDINANCE APPROPRIATING THE SUM OF \$1440.00 FROM THE

WATER DEPRECIATION FUND FOR THE PURPOSE OF RENEWING WATER SERVICES IN DUMAS STREET.

BE IT ORDINED, By the Common Council of the City of San Diego, as follows:

Section 1. That the sum of One Thousand Four Hundred Forty Dollars (31440.00), or so much thereof as may be necessary, be, and the same is hereby set aside and appropriated out of the Water Depreciation Fund for the purpose, only and exclusively, of renewing water services in DUMAS STREET, between Rosecrans Street and Chatsworth Boulevard, in the City of San Diego.

Section 2. This ordinance shall take effect and be in force on the thirty-first day from and after its passage and approval.

AUDITOR'S CERTIFICATE. I HEREBY CERTIFY that the appropriation made, or indebtedness incurred, by reason of the provisions of the annexed ordinance, can beamade or incurred without the violation of any of the provisions of the Charter of the City of San Diego, California. H. L. MOODY

Dated Oct. 2 1926.

by C. K. STOUT, Chf. Deputy Auditor of the City of San Diego, California.

Passed and adopted by the Common Council of the City of San Diego, California, this 4th day of October 1926, by the following vote, to-wit: AYES --- Councilmen Bruschi, Heilbron, Held, Maire and Stewart NOES---None ABSENT-None

and signed in open session thereof by the President of said Common Council, this 4th day of October 1926.

JOHN L. BACON President of the Common Council of the City of San Diego, California.

I HEREBY CERTIFY that the foregoing ordinance was by a two-thirds vote of all the members of the said Common Council, present, put on its final passage at its first reading, this 4th day of October 1926.

ALLEN H. WRIGHT City Clerk of the City of San Diego, California, and Ex-Offi-cio Clerk of the Common Council of the said City of San Diego By FRED W. SICK, Deputy.

I HEREBY APPROVE the foregoing ordinance this 14th day of Oct. 1926. (SEAL) Attest: JOHN L. BACON ALLEN H. WRIGHT Mayor of the City of San Diego, California. City Clerk of the City of San Diego, California. By FRED W. SICK, Deputy.

ORDINANCE NO. 10755 AN ORDINANCE APPROPRIATING THE SUM OF 35169.66 FROM THE STREET IMPROVEMENT FUND FOR THE PURPOSE OF IMPROVING ALABAMA STREET AND MYRTLE AVENUE.

BE IT ORDAINED, By the Common Council of the City of San Diego, as follows: Section 1. That the sum of Three Thousand One Hundred Sixty-nine and 66/10 Dollars (\$3169.66) be, and the same is hereby set aside and appropriated out of the Street Improvement Fund for the purpose of improving Alabama Street and Myrtle Avenue, as provided for in that certain contract on file in the Office of the City Clerk under Document No. 189542.

Section 2. This ordinance shall take effect and be in force on the thirty-first day from and after its passage and approval.

AUDITOR'S CERTIFICATE. I HEREBY CERTIFY that the appropriation made, or indebtedness incurred, by reason of the provisions of the annexed ordinance, can be made or incurred without the violation of any of the provisions of the Charter of the City of San Diego, California.

Dated Oct. 4 1926.

H. L. MOODY

Auditor of the City of San Diego, California. Passed and adopted by the Common Council of the City of San Diego, California, this 4th day of October 1926, by the following vote, to-wit: AYES---Councilmen Brus,chi, Heilbron, Held, Maire and Stewart NOES---None

ABSENT-None

and signed in open session thereof by the President of said Common Council, this 4th day of October 1926.

JOHN L. BACON

President of the Common Council of the City of San Diego, California.

85

I HEREBY CERTIFY that the foregoing ordinance was by a two-thirds vote of all the members of the said Common Council, present, put on its final passage at its first reading, this 4th day of October 1926.

ALLEN H. WRIGHT

(SEAL)

City Clerk of the City of San Diego, California, and Ex-Officio Clerk of the Common Council of the said City of San Diego By FRED W. SICK, Deputy.

I HEREBY APPROVE the foregoing ordinance this 14th day of Oct. 1926. (SEAL) Attest: JOHN L. BACON ALLEN H. WRIGHT Nayor of the City of San Diego, California. City Clerk of the City of San Diego, California. By FRED W. SICK, Deputy.

I HEREBY CERTIFY that the above and foregoing is a full, true and correct copy of Ordinances Nos. 10730, 10731, 10732, 10733, 10734 and 10735 of the Ordinances of the City of San Diego, California, as adopted by the Common Council of said City on the 4th day of October 1926 and approved by the Mayor of said City on the 14th day of October 1926. ALLEN H. WRIGHT

City Clerk of the City of San Diego, California.

Jugust Deputy.

ORDINANCE ESTABLISHING AN OCEAN BEACH INNER FIRE LIMITS.

BE IT ORDAINED, By the Common Council of the City of San Diego, as follows: Section 1. There is hereby established in that part of San Diego, California, known as Ocean Beach, an Ocean Beach Inner Fire Limits, a district comprising all that part of said City included within the following boundaries, to-wit:

Beginning at the most westerly corner of Block 72, Ocean Beach, said corner being on the northeasterly line of Niagara Avenue; thence southeast-

erly along the northeasterly line of Niagara Avenue to the northwesterly line of Bacon Street; thence northeasterly along the northwesterly line of Bacon Street to the center line of the northwesterly and southeasterly alley in Block 72, Ocean Beach; thence southeasterly in a direct line to the point of intersection of the center line of the alley in Block 52, Ocean Beach, with the northwesterly line of DeFoe Street; thence northeasterly along the northwesterly line of DeFoe Street to the center line of the alley in Block 53, Ocean Beach; thence northwesterly in a direct line to the point of intersection of the center line of the alley in Block 73, Ocean Beach, with the southwesterly prolongation of the southwesterly line of Lot 44, Block 73, Ocean Beach; thence northeasterly along the southwesterly prolongation of the southeasterly line of Lot 44, Block 73, Ocean Beach; and along the southeasterly line of said Lot 44, Block 73, to the southwesterly line of Santa Monica Avenue; thence northeasterly in a direct line to the most southerly corner of Lot 5, Block 74, Ocean Beach; thence northeasterly along the southeasterly line of Lot 5, Block 74, Ocean Beach and the northeasterly prolongation of the last described line to an intersection with the southeasterly prolongation of the line between Lots 6 and 7, Block 79, Ocean beach; thence northwesterly along the southeasterly prolongation of the line between Lots 6 and 7, Block 79, Ocean Eeach, and along the said line between Lots 6 and 7 of said Block 79 to the westerly line of Block 79, Ocean Beach; thence southerly along the westerly line of Block 79, Ocean Beach to the northeasterly line of Santa Monica Avenue; thence southerly in a direct line to the most northerly corner of Block 80, Ocean Beach; thence southerly along the westerly line of Block 80, Ocean Beach to the most southerly corner of said Block 80; thence southerly in a direct line to the most northerly corner of Block 72, Ocean Beach; thence southwesterly along the northwesterly line of Block 72, Ocean Beach, to the place of beginning.

Section 2. That every building and structure hereafter erected, altered, remodeled or enlarged within the Ocean Beach Inner Fire Limits, shall be constructed of such mat-

erials and shall meet the same requirements antropy are as required for similar buildings and structures erected, altered, remodeled or enlarged within the Inner Fire Limits No. 1 of San Diego as described in the Building Ordinance of San Diego, California, No. 8852 of the ordinances of said City. Section 3. This ordinance shall take effect and be in force on the thirty-first day from and after its passage and approval. Passed and adopted by the Common Council of the City of San Diego, California, this 6th day of October, 1926, by the following vote, to-wit: AYES---Councilmen Bruschi, Held, and Stewart NOES---None ABSENT-Councilmen Heilbron and Maire. and signed in open session thereof by the President of said Common Council, this 6th day of October 1926. JOHN L. BACON President of the Common Council of the City of San Diego, California. I HEREBY CERTIFY that the foregoing ordinance was by a two-thirds vote of all the members of the said Common Council, present, put on its fina. passage at its first reading, this 6th day of October 1926. ALLEN H. WRIGHT City Clerk of the City of San Diego, California, and Ex-Officio Clerk of the Common Council of the said City of San Diego. By FRED W. SICK, Deputy. (SEAL) I HEREBY APPROVE the foregoing ordinance this 14th day of Oct. 1926. (SEAL) Attest: JOHN L. BACON ALLEN H. WRIGHT Mayor of the City of San Diego, California. City Clerk of the City of San Diego, California. By FRED W. SICK, Deputy. I HEREBY CERTIFY that the above and foregoing is a full, true and correct copy of Ordinance No. 10736 of the Ordinances of the City of San Diego, California, as adopted by the Common Council of said City on the 6th day of October 1926 and approved by the Mayor of said City on the 14th day of October 1926. ALLEN H. WRIGHT City Clerk of the , City of San Diego, California. By Junis Deputy. ORDINANCE NO. 10737 AN ORDINANCE APPROPRIATING THE SUM OF \$10,818.75 FROM THE WATER DEPRECIATION FUND FOR THE PURPOSE OF REPLACING DE-PRECIATED WATER MAINS ON MADISON AVENUE, 31ST STREET, EL CAJON AVENUE. BE IT ORDAINED, By the Common Council of the City of San Diego, as follows: Section 1. That the sum of Five Thousand Six Hundred Fifty-two and 50/100 Dollars (\$5652.50), or so much thereof as may be necessary, be, and the same is hereby set aside and appropriated out of the Water Depreciation Fund for the purpose only and exclusively of replacing depreciated water mains on MADISON AVENUE, east of Kansas Street. Section 2. That the Sum of Two Thousand Mine Hundred Eighty Dollars (\$2980.00), or so much thereof as may be necessary, be, and the same is hereby set aside and appropriate out of the Water Depreciation Fund for the purpose only and exclusively of replacing depreciated water mains on 31ST STREET, between Madison Avenue and Adams Avenue. Section 3. That the sum of Four Thousand One Hundred Eighty-six and 25/100 Dollars (\$4186.25), or so much thereof as may be necessary, be, and the same is hereby set aside and

appropriated out of the Water Depreciation Fund for the purpose only and exclusively of replacing depreciated water mains on EL CAJON AVENUE, east of Boundary Street. Section 4. This ordinance shall take effect and be in force on the thirty-first

Section 4. This ordinance shall take effect and be in force on the thirty-first day from and after its passage and approval.

AUDITOR'S CERTIFICATE. I HEREBY CERTIFY that the appropriation made, or indebtedness incurred, by reason of the provisions of the annexed ordinance, can be made or incurred without the violation of any of the provisions of the Charter of the City of San Diego, California.

Dated 10-9-1926.

86

H. L. MOODY

Auditor of the City of San Diego, California. Passed and adopted by the Common Council of the City of San Diego, California, this llth day of October 1926, by the following vote, to-wit: AYES---Councilmen Heilbron, Held, Maire and Stewart

mbcounclimen nelibion, meld, malle and blewalt
ZSNone
SENT-Councilman Bruschi
d signed in open gession thereof by the President of said Common Council, this 11th day of
tober 1926.
JOHN L. BACON
President of the Common Council of the City of San
•
Diego, California.
I HEREBY CERTIFY that the foregoing ordinance was by a two-thirds vote of all the
mbers of the said Common Council, present, put on its final passage at its first reading,
is 11th day of October 1926.
ALLEN H. WRIGHT
City Clerk of the City of San Diego, California, and Ex-Offi-
cio Clerk of the Common Council of the said City of San Diego
EAL) By FRED W. SICK, Deputy.
I HEREBY APPROVE the foregoing ordinance this 14th day of Oct. 1926.
EAL) Attest: JOHN L. BACON
LEN H. WRIGHT Mayor of the City of San Diego, California.
ty Clerk of the City of San Diego, California.
FRED W. SICK, Deputy.
FRED W. BIOR, Deputy.
ORDINANCEENO. 10738
AN ORDINANCE A PPROPRIATING THE SUM OF \$2500.00 FROM THE
WATER DEPRECIATION FUND FOR THE PURPOSE OF REPLACING DE-
PRECIATED WATER MAINS IN EL CAJON AVENUE AND WATER SERV-
ICES IN ALLEY IN BLOCK 35, CITY HEIGHTS ADDITION.
BE IT ORDAINED, By the Common Council of the City of San Diego, as follows:
Section 1. That the sum of Two Thousand Two Hundred Dollars (\$2200.00), or so
ch thereof as may be necessary, be, and the same is hereby set aside and appropriated out
the water Depreciation Fund for the purpose only and exclusively of replacing depreciated
ch thereof as may be necessary, be, and the same is hereby set aside and appropriated out the water Depreciation Fund for the purpose only and exclusively of replacing depreciated ter mains in EL CAJON AVENUE, from Reed Avenue to Boundary Street, in the City of San Die

Section 2. That the sum of Three Hundred Dollars (\$300.00), or so much thereof as may be necessary, be, and the same is hereby set aside and appropriated out of the Water Depreciation Fund for the purpose only and exclusively of replacing depreciated water services in the ALLEY IN BLOCK 35, CITY HEIGHTS ADDITION, in the City of San Diego.

Section 5. This ordinance shall take effect and be in force on the thirty-first day from and after its passage and approval.

AUDITOR'S CERTIFICATE. I HEREBY CERTIFY that the appropriation made, or indebtedness incurred, by reason of the provisions of the annexed ordinance, can be made or incurred without the violation of any of the provisions of the Charter of the City of San Diego, Calidornia.

Dated 10-9-1926. H. L. MOODY Auditor of the City of San Diego, California. Passed and adopted by the Common Council of the City of San Diego, California, this 11th day of October, 1926, by the following vote, to-wit: AYES---Councilmen Heilbron, Held, Maire and Stewart

NOES---None

ABSENT-Councilman Brugchi

and signed in open session thereof by the President of said Common Council, this 11th day of October 1926.

JOHN L. BACON

President of the Common Council of the City of San Diego, California.

I HEREBY CERTIFY that the foregoing ordinance was by a two-thirds vote of all the members of the said Common Council, present, put on its final passage at its first reading, this 11th day of October 1926.

ALLEN H. WRIGHT

City Clerk of the City of San Diego, California, and Ex-Officio Clerk of the Common Counfil of the said City of San Diego. By FRED W. SICK, Deputy.

(SEAL)

I HEREBY APPROVE the foregoing ordinance this 14 day of Oct. 1926. (SEAL) Attest: JOHN L. BACON ALLEN H. WRIGHT Mayor of the City of San Diego, California. City Clerk of the City of San Diego, California. By FRED W. SICK, Deputy.

> ORDINANCE NO. 10739 AN ORDINANCE AUTHORIZING THE EMPLOYMENT OF A. P. DAVIS AS CONSULTING ENGINEER, FIXING HIS SALARY.

BE IT ORDAINED By the Common Council of The City of San Diego, as follows:

Section 1. That A. P. Davis be, and he is hereby employed as Consulting Engineer for The City of San Diego at a salary of four hundred dollars (\$400.00) per month; said employment to continue at the pleasure of the Common Council.

Section 2. The auties of said Consulting Engineer A. P. Davis shall consist of ad vising the Common Council in writing in matters relating to the development of water and the construction and maintenance of a water development system. It shall also be the duty of said Consulting Engineer A. P. Davis to advise the Manager of Operation when requested so to do on all matters relating to the development, impounding and conservation of water, tosether with the construction of a water development.system.

Section 3. The need for additional water being urgent, and the Common Council being of the opinion that the public interest and necessity of The City of San Diego requires the employment of a Consulting Engineer to advise the Common Council in the development of water, and that the public peace, health and safety will be subserved by the immediate devel opment of an additional water supply, this ordinance is declared to be one of urgency, and one for the immediate preservation of the public peace, health and safety, and shall take effect and be in force from and after its passage and approval.

Passed and adopted by the Common Council of the City of San Diego, California, this 11th day of October 1926.

JOHN L. BACON

President of the Common Council of the City of San Diego, California.

5

I HEREBY CERTIFY that the foregoing ordinance was by a two-thirds vote of all the members of the said Common Council, present, put on its final passage at its first reading, this 11th day of October 1926.

ALLEN H. WRIGHT

City Clerk of the City of San Diego, California, and Ex-Officio Clerk of the Common Council of the said City of San Diego

By FRED W. SICK, Deputy. (SEAL) I HEREBY APPROVE the foregoing ordinance this 14th day of Oct. 1926. JOHN L. BACON (SEAL) Attest: ALLEN H. WRIGHT Mayor of the City of San Diego, California. City Clerk of the City of San Diego, California. By FRED W. SICK, Deputy.

ORDINANCE NO. 10740

AN ORDINANCE TRANSFERRING THE SUM OF \$400.00 FROM ITEM 1111 TO ITEM 1139, SERIES B, POLICE DEPARTMENT FUND.

BE IT ORDAINED, By the Common Council of the City of San Diego, as follows: Section 1. That the sum of Four Hundred Dollars (\$400.00), be, and the same is

hereby transferred from Item 1111, Series B, Police Department Fund to Item 1139, Series B, Police Department Fund.

Section 2. This ordinance shall take effect and be in force on the thirty-first day from and after its passage and approval.

AUDITOR'S CERTIFICATE. I HEREBY CERTIFY that the appropriation made, or indebtedness incurred, by reason of the provisions of the annexed ordinance, can be made or incurred without the violation of any of the provisions of the Charter of the City of San Diego, California.

Dated Oct. 8 1926.

H. L. MOODY

by C. K. STOUT

Auditor of the City of San Diego, California.

Passed and adopted by the Common Council of the City of San Diego, California, this 11th day of October 1926, by the following vote, to-wit: AYES---Councilmen Heilbron, Held, Maire and Stewart NOES---None ABSENT-Councilman Bruschi

and signed in open session thereof by the President of said Common Council, this 11th day of October 1926.

JOHN L. BACON President of the Common Council of the City of San Diego, California. I HEREBY CERTIFY that the foregoing ordinance was by a two-thirds vote of all the members of the said Common Council, present, put on its final passage at its first reading, this 11th day of October 1926. ALLEN H. WRIGHT City Clerk of the City of San Diego, California, and Ex-Officio Clerk of the Common Council of the said City of San Diego (SEAL) By FRED W. SICK, Deputy. I HEREBY APPROVE the foregoing ordinance this 14th day of Oct. 1926. (SEAL) Attest: JOHN L. BACON-Mayor of the City of San Diego, California. ALLEN H. WRIGHT City Clerk of the City of San Diego, California. By FRED W. SICK, Deputy. I HEREBY CERTIFY that the above and foregoing is a full, true and correct copy of Ordinances Nos. 10737, 10738, 10739 and 10740 of the Ordinances of the City of San Diego, California, as adopted by the Common Council of said City on the 11th day of October 1926 and approved by the Mayor of said City on the 14th day of October 1926. ALLEN H. WRIGHT City Clerk of the City of San Diego, California. *trom*Deputy. ORDINANCE NO. 10741 AN ORDINANCE APPROPRIATING THE SUM OF \$1588.70 FROM THE FUNDS HERETOFORE SET ASIDE BY ORDINANCE NO. 10694 OF THE ORDINANCES OF THE CITY OF SAN DIEGO FOR THE PURPOSE OF PURCHASING AND INSTALLING TWENTY TON SCALES AT THE FOOT OF NINTH STREET. BE IT ORDAINED, By the Common Council of the City of San Diego, as follows: Section 1. That the sum of One Thousand Five Hundred Eighty-eight and 70/100 Dollars, (\$1588.70), or so much thereof as may be necessary, be, and the same is hereby set aside and appropriated out of the funds heretofore appropriated by Ordinance No. 10694 Section 1 of the Ordinances of the City of San Diego, for the purpose, only and exclusively, of purchasing and installing a twenty ton scales, including foundation and flooring for same at the foot of Ninth Street, in the City of San Diego. Section 2. This ordinance shall take effect and be in force gap the thirty-first day from and after its passage and approval. AUDITOR'S CERTIFICATE. I HEREBY CERTIFY that the appropriation made, or indebtedness incurred, by reason of the provisions of the annexed ordinance, can be made or incurred without the violation of any of the provisions of the Charter of the City of San Diego, California. H. L. MOODY Dated 10-6-1926 Auditor of the City of San Diego, California. Passed and adopted by the Common Council of the City of San Diego, California, this 6th day of October 1926, by the following vote, to-wit: AYES---Councilmen Bruschi, Held and Stewart NOES---None ABSENT-Councilmen Heilbron and Maire and signed in open session thereof by the President of said Common Council, this 6th day of October 1926. JOHN L. EACON President of the Common Council of the City of San Diego, California. I HEREBY CERTIFY that the foregoing ordinance was by a two-thirds vote of all the members of the said Common Council, present, put on its final passage at its first reading, this 6th day of October 1926. ALIEN H. WRIGHT City Clerk of the City of San Diego, California, and Ex-Officio Clerk of the Common Council of the said City of San Diego (SEAL) By FRED W. SICK, Deputy I HEREBY APPROVE the foregoing ordinance this 14th day of October 1926. JOHN L. BACON (SEAL) Attest:

ALLEN H. WRIGHT Mayor of the City of San Diego City Clerk of the City of San Diego, California. By FRED W. SICK, Deputy.

I HEREBY CERTIFY that the above and foregoing is a full, true and correct copy of Ordinance No. 10741 of the Ordinances of the City of San Diego, California, as adopted by the Common Council of said City on the 6th day of October 1926 and approved by the Mayor of said City on the 14th day of October 1926.

> ALLEN H. WRIGHT City Clerk of the Gity `∂f' San Diego, California.

Celifornie

Deputy

ORDINANCE NO. 10742 AN ORDINANCE ESTABLISHING THE GRADE OF ARENAS STREET, IN THE CITY OF SAN DIEGO, CALIFORNIA, BETWEEN THE EASTERLY LINE OF LA JOLLA BOULEVARD AND THE WESTERLY LINE OF DRAPER

AVENUE

BE IT ORDAINED by the Common Council of the City of San Diego, California, as fol lows:

Section 1. That the grade of Arenas Street, in the City of San Diego, California, between the easterly line of La Jolla Boulevard and the westerly line of Draper Avenue, be, and the same is hereby established as follows:

At the intersection of the northerly line of Arenas Street with the easterly line of La Jolla Boulevard, the grade to remain at 68.50 feet. At the intersection of the southerly line of Arenas Street with the easterly line of La Jolla Boulevard, the grade to remain at 69.00 feet.

At a point on the northerly line of Arenas Street distant 100 feet easterly from the easterly line of La Jolla Boulevard, establish the grade at 77.00 feet. At a point on the northerly line of Arenas Street distant 100.00 feet easterly from the last named point, at 81.50 feet. At a point on the northerly line of Arenas Street distant 260.00 feet easterly from the last named point, at 91.00 feet. At a point on the southerly line of Arenas Street distant 100.002feet easterly from the easterly line of La Jolla Boulevard, establish the grade at 77.00 feet. At a point on the southerly line of Arenas Street distant 100.00 feet easterly from the last named point, at 81.75 feet. At a point on the southerly line of Arenas Street distant 260.00 feet easterly from the last named point, at 91.25 feet.

At the intersection of the northerly line of Arenas Street with the westerly line of Draper,Avenue, the grade to remain at 109.50 feet. At the intersection of the southerly line of Arenas Street with the westerly line of Draper Avenue, the grade to remain at 109.50 feet.

Section 2. And the grade of said Arenas Street between the points hereinbefore mentioned, shall have a uniform ascent and descent; all of said grade elevations to be above the datum line of levels as fixed by Ordinance No. 3950 of the Ordinances of said City.

Section 3. This Ordinance shall take effect and be in force immediately upon its passage and approval.

Passed and adopted by the Common Council of the City of San Diego, California, this 18th day of October 1926, by the following vote, to-wit: AYES---Councilmen Heilbron, Held, Maire and Stewart NGES---None

ABSENT-Councilman Bruschi

and signed in open session thereof by the President of said Common Council, this 18th day of October 1926.

JOHN L. BACON

President of the Common Council of the City of San Diego, California.

I HEREBY CERTIFY that the foregoing ordinance was by a two-thirds vote of all the members of the said Common Council, present, put on its final passage at its first reading, this 18th day of October 1926.

ALLEN H. WRIGHT

City Clerk of the City of San Diego, California, and Ex-Officio Clerk of the Common Council of the said City of San Diego By FRED W. SICK, Deputy.

(SEAL)

1

By FRED W. SICK, Deputy. I HEREBY APPROVE the foregoing ordinance this 18th day of October 1926.

(SEAL) Attest: JOHN L. BACON ALLEN H. WRIGHT Nayor of the City of San Diego, California. City Clerk of the City of San Diego, California. By FRED W. SICK, Deputy.

ORDINANCE NO. 10743

AN ORDINANCE ESTABLISHING THE GRADE OF FERN GLEN, IN THE CITY OF SAN DIEGO, CALIFORNIA, BETWEEN THE EASTERLY LINE

OF LA JOLLA BOULEVARD AND THE WESTERLY LINE OF DRAPER AVE-

NUE

EE IT ORDAINED by the Common Council of the City of San Diego, as follows: Section 1. That the grade of Fern Glen, in the City of San Diego, California, between the easterly line of La Jolla Boulevard and the westerly line of Draper Avenue, be, and

tween the easterly line of La Jolla Boulevard and the weaterly line of Draper Avenue, be, and the same is hereby established as follows: At the intersection of the northerly line of Fern Glen with the easterly line of

La Jolla Boulevard, the grade to remain at 71.50 feet. At the intersection of the southerly line of Fern Glen with the easterly line of La Jolla Boulevard, the grade to remain at 72.00 feet.

At a point on the northerly line of Fern Glen distant 100 feet easterly from the easterly line of La Jolla Boulevard, establish the grade at 77.50 feet. At a point on the northerly line of Fern Glen distant 180.00 feet easterly from the last named point, at 85.00 feet. At a point on the southerly line of Fern Glen distant 100 feet easterly from the east erly line of La Jolla Boulevard, at 77.50 feet. At a point on the southerly line of Fern Glen distant 180 feet easterly from the last named point, at 84.75 feet. At the intersection of the northerly line of Fern Glen with the westerly line of Draper Avenue, the grade to remain at 100.00 feet. At the intersection of the southerly line of Fern Glen with the westerly line of Draper Avenue, the grade to remain at 100.00 feet.

Section 2. And the grade of Fern Glen between the points hereinbefore mentioned shall have a uniform ascent and descent. All of said grade elevations to be above the datum line of levels as fixed by the Ordinance No. 3950 of the Ordinances of said City.

Section 3. This Ordinance shall take effect and be in force immediately upon its passage and approval.

Passed and adopted by the Common Council of the City of San Diego, California, this 18th day of October 1926, by the following vote, to-wit:

AYES---Councilmen Heilbron, Held, Maire and Stewart NOES---None ABSENT-Councilman Bruschi and signed in open session thereof by the Presideny of said Common Council, this 18th day of October 1926. JOHN L. BACON President of the Common Council of the City of San Diego, California. I HEREBY CERTIFY that the foregoing ordinance was by a two-thirds vote of all the members of the said Common Council, present, put on its final passage at its first reading, this 18th day of October 1926. ALLEN H. WRIGHT City Clerk of the City of San Diego, California, and Ex-Officio Clerk of the Common Council of the said City of San Diego. (SEAL) By FRED W. SICK, Deputy. I HEREBY APPROVE the foregoing ordinance this 18th day of October 1926. JOHN L. BACON (SEAL) <u>A</u>ttest: Mayor of the City of San Diego, California. ALLEN H. WRIGHT City Clerk of the City of San Diego, California. By FRED W. SICK, Deputy. ORDINANCE NO. 10744 AN ORDINANCE APPRORRIATING THE, SUM OF \$800.00 FROM THE PUR-CHASE, STORE AND WAREHOUSE FUND OF THE CITY OF SAN DIEGO, FOR THE PURCHASE OF 15,000 STREET IMPROVEMENT BOND FORMS. BE IT ORDAINED By the Common Council of The City of San Diego, as follows: Section 1. That the sum of eight hundred dollars (\$800.00), or so much thereof as may be necessary, be, and the same is hereby set aside and appropriated from Item 22, Series R, Purchase, Store and Warehouse Fund of The City of San Diego, as provided by Ordinance No. 10231, of the Ordinances of The City of San Diego, for the purpose only and exclusively of purchasing fifteen thousand (15,000) Street Improvement Bond forms.

 $\mathcal{O}(\mathbf{0})$ Bection 2. This ordinance shall take effect and be in force on the thirty-first day from and after its passage and approval. AUDITOR'S CERTIFICATE. I HEREBY CERTIFY that the appropriation made, or indebtedness incurred, by reason of the provisions of the annexed ordinance, can be made or incurred without the violation of any of the provisions of the Charter of the City of San Diego, California. H. L. MOODY Dated October 15 1926: by C. K. STOUT, Chief Deputy Auditor of the City of San Diego, California. Passed and adopted by the Common Council of the City of San Wiego, California, this 18th day of October 1926, by the following vote, to-wit: AYES --- Councilmen Heilbron, Held, Maire and Stewart NOES---None ABSENT-Councilman Bruschi and signed in open session thereof by the President of said Common Council, this 18th day of October 1926. JOHN L. BACON President of the Common Council of the City of San Diego, California. I HEREBY CERTIFY that the fore soins ordinance was by a two-thirds vote of all the members of the said Common Council, present, put on its final passage at its first reading, this 18th day of October 1926. ALLEN H. WRIGHT City Clerk of the City of San Diego, California, and Ex-Officio Clerk of the Common Council of the said City of San Diego By FRED W. SICK, Deputy. (SEAL) I HEREBY APPROVE the foregoing ordinance this 22d day of October 1926. JOHN L. BACON (SEAL) Attest: Mayor of the City of San Diego, California. ALLEN H. WRIGHT City Clerk of the City of San Diego, California. By FRED W. SICK, Deputy. ORDINANCE NO. 10745 AN ORDINANCE TERMINATING THE LEASE FROM THE CITY OF SAN DIEGO TO THE CRYSTAL ICE PALACE ASSOCIATION. WHEREAS, on the 26th day of June, 1926, by virtue of Ordinance No. 10600, the Harbor Commission of The City of San Diego was duly authorized to enter into a lease, for a period of ten years, with the Crystal Ice Palace Association, said lease affecting certain of the tide lands of the City of San Diego; and WHEREAS, it now appears that the proposed lessee has failed and neglected to enter into said lease or comply with the terms thereof; and WHEREAS, the Harbor Commission has reported to this body the failure of said proposed lessee to pay rent or begin construction of buildings, and recommended that said lease be cancelled: NOW, THEREFORE, BE IT ORDAINED By the Common Council of The City of San Diego, as follows: Section 1. Ordinance No. 10600 entitled: "An Ordinance authorizing a majority of the members of the Harbor Commission of The City of San Diego to enter into a lease with the Crystal Ice Palace Association for certain tide lands" is hereby repealed, and the lease authorized by said ordinance is hereby terminated. Section 2. This ordinance shall take effect and be in force on the thirty-first day from and after its passage and approval. Passed and adopted by the Common Council of the City of San Diego, California, this 18th day of October 1926, by the following vote, to-wit: AYES --- Councilmen Held, Maire and Stewart NOES---None ABSENT-Councilmen Bruschi and Heilbron and signed in open session thereof by the President of said Common Council, this 18th day of October 1926. L. C. MAIRE President Pro, Tempore of the Common Council of the City of San Diego, California. I HEREBY CERTIFY that the foregoing ordinance was by a two-thirds yote of all the members of the said Common Council, present, put on its final passage at its first reading, this 18th day of October 1926. ALLEN H. WRIGHT

City Clerk of the City of San Diego, California, and Ex-Officio Clerk of the Common Council of the said City of San Diego By FRED W. SICK, Deputy (SEAL) I HEREBY APPROVE the foregoing ordinance this 22d day of October 1926. JOHN L. BACON (SEAL) Attest: Mayor of the City of San Diego, California. ALLEN H. WRIGHT City Clerk of the City of San Diego, California. By FRED W. SICK, Deputy. ORDINANCE NO. 10746 AN ORDINANCE AMENDING AND RE-ENACTING SECTION 58 OF ORD-INANCE NO. 5856, AS AMENDED BY ORDINANCES NOS. 6861 AND 8555, AND ADDING A NEW SECTION THERETO TO BE DESIGNATED AS SECTION 57-1/2. BE IT ORDAINED, By the Common Council of the City of San Diego, as follows: Section 1. That Section 58 of Ordinance No. 5856 of the Ordinances of the City of San Diego, entitled, "An Ordinance establishing rules and regulations for governing all piers, wharves, bulkheads and landings owned and operated by The City of San Diego, California" approved October 14, 1914, as said ordinance is amended by Ordinances No. 6861 and 8555 be amended and re-enacted to read as follows: "Section 58: Monthly charge as follows: Boats carrying twenty passengers or less------ 5.00 Boats carrying more than 20 and less than thirty-one passengers,-----7.50 Boats carrying more than thirty and less than forty-one passengers,----- 10.00 Boats carrying more than forty and less than fifty-one passengers,----- 12.50 Boats carrying more than fifty and less than sixty-one passengers,----- 15.00 Boats having carrying capacity of more than sixty passengers will be subject to special arrangements.

The Harbor Commission shall have the right and authority to deny any boat a landing privilege, if in the judgment of the members of the Commission it is for the best interests of the department.

No vessel of over fifteen (15) tons will be permitted to land at any Municipal float.

No fishing boats will be permitted to land fish except dried fish in bundles ready for shipment and then only when such dried fish shall be removed immediately after being discharged from the boat.

A charge of ten cents (10ϕ) per 100 pounds shall be made for all dried fish transported over a Municipal float.

The chief wharfinger shall have the right and authority to move or order moved any boat at a Municipal float, and all applications for landing privileges must be made to the Chief Wharfinger.

All boats for hire using Municipal floats shall register with the Harbor Master, giving the owner's name, name and number of boat, over all length of same and its carrying capacity. Each boat will be licensed for a period of one year and the cost of the license shall be based upon carrying capacity according to the schedule on file with the Harbor Master. No new license shall be issued to any person in arrears on account of any previous license, and all licenses must be issued and accepted upon the basis of boats charging the going rate of fares as filed with the Harbor Master and approved by the Harbor Commission, and no boats for hire shall land at a Municipal float without first obtaining a license. Licenses will be issued upon payment in advance for the current month and for the last three months of the fiscal year. The time limit for loading and discharging passengers shall not exceed five minutes and operators must be and remain in their boats at all times while said boats are lying at Municipal floats."

Section 2. That the following provisions regulating equipment charges shall be incorporated in said Ordinance No. 5856, as amended by Ordinances No. 6861 and No. 8555, and designated as Section No. 57-1/2:

"Sec. 57-1/2. Equipment charges:

Two wheel hand trucks, per hour,	0 05
Four wheel flat trucks, per hour,	.075
Electric conveyor with operator, per hour,	1.50
Electric stacker with operator, per hour,	
Brown hoist locomotive crane, per hour,	
Minimum charge for locomotive crane, per hour,	5.00
Heavy loads for locomotive crane:	
T + B + + - + - + - + + - + -	1 50

Lifts up to twenty tons, per ton,------ 1.50 Lifts from twenty tons to thirty tons, per ton,----- 2.00 The foregoing charges and rates do not include slings or **crew**:, other than one operator."

Section 3. This ordinance shall take effect and be in force on the thirty-first day from and after its passage and approval.

Passed and adopted by the Common Council of the City of San Diego, California, this 18th day of October 1926, by the following vote, to-wit:

AYES --- Councilmen Heilbron, Held, Maire and Stewart

NOES---None

(SEAL)

ABSENT-Councilman Bruschi

and signed in open session thereof by the President of said Common Council, this 18th day of October 1926.

L. C. MAIRE

President Pro Tempore of the Common Council of the

City of San Diego, California.

I HEREBY CERTIFY that the foregoing ordinance was by a two-thirds vote of all the members of the said Common Council, present, put on its final passage at its first reading, this 18th day of October 1926.

ALLEN H. WRIGHT

City Clerk of the City of San Diego, California, and Ex-Officio Clerk of the Common Council of the said City of San Diego. By FRED W. SICK, Deputy.

I HEREBY APPROVE the foregoing ordinance this 22d day of October 1926. (SEAL) Attest: ALLEN H. WRIGHT Mayor of the City of San Diego; California.

ALLEN H. WRIGHT Mayor of the City of San Diego; California. City Clerk of the City of San Diego, California. By FRED W. SICK, Deputy.

ORDINANCE NO. 10747

AN ORDINANCE REGULATING THE KEEPING OF GOATS WITHIN 75 FEET OF OR ADJACENT TO ANY BUILDING USED OR OCCUPIED FOR DWELLING PURPOSES AND PRESCRIBING THE PENALTY FOR THE VIOLATION THEREOF.

EVIT ORDAINED, By the Common Council of the City of San Diego, as follows: Section 1. It shall be unlawful for any persons owning or having the control or custody of any goats, to permit such goat or goats to run at large or confine same in any enclosure within seventy-five (75) feet of any building (other than that of the owner of the goats) used for residential purposes in the City of San Diego, California.

Section 2. Any person violating any of the provisions of this ordinance shall, upon conviction thereof, be fined in any sum not less than Twenty-five Dollars (325.00) or more than One Hundred Dollars (\$100.00), or be confined in the City Jail for a period not exceeding sixty (60) days.

Section 3. All ordinances or parts of ordinances in conflict herewith are hereby repealed.

Section 4. This ordinance shall take effect and be in force on the thirty-first day from and after its passage and approval.

Passed and adopted by the Common Council of the City of San Diego, California, this 18th day of October 1926, by the following vote, to-wit:

AYES --- Councilmen Heilbron, Held, Maire and Stewart

NOES---None

ABSENT-Councilman Bruschi

and signed in open session thereof by the President of said Common Council, this 18th day of October 1926.

JOHN L. BACON

President of the Common Council of the City of San Diego, California.

I HEREBY CERTIFY that the foregoing ordinance was by a two-thirds vote of all the members of the said Common Council, present, put on its final passage at its first reading, this 18th day of October 1926.

ALLEN H. WRIGHT City Clerk of the City of San Diego, California, and Ex-Officio Clerk of the Common Council of the said City of San Diego

(SEAL).

By FRED W. SICK, Deputy. I HEREBY APPROVE the foregoing ordinance this 22d day of October 1926. JOHN L. BACON . (SEAL) Attest: Mayor of the City of San Diego, California. ALLEN H. WRIGHT City Clerk of the City of San Diego, California. By FRED W. SICK, Deputy.

I HEREBY CERTIFY that the above and foregoing is a full, true and correct copy of <u>SHWXDIHIHIXIHIAAMKHAINKKAINKKAIAAMAMXXBUUMELIIARIHIIXALIIAMXIHIXIALKAIAAMXIMELAAMELIMELAMELIXAI</u> ed by the Common Council of said City on the 18th day of October 1926 and approved by the Mayor of said City on the 18th day of October 1926 - also Ordinances Nos 10744, 10745, 10746 and 10747 of the Ordinances of the City of San Diego, California, as adopted by the Common Council on the 18th day of October 1926 and approved by the Mayor of said City on the 22nd. day of October 1926.

ALLEN H. WRIGHT City Clerk of the City of San Diego, California. By August M. Wadstoo Deputy.

ORDINANCE NO. 10748 AN ORDINANCE PROVIDING FOR THE ISSUANCE OF CERTAIN CITY BONDS.

WHEREAS, in pursuance of a resolution of the Common Council of The City of San Diego, California, entitled, "Resolution No. 38204. A Resolution declaring and determining that the public interest and necessity of The City of San Diego demand the acquisition, construction and completion of certain municipal improvements necessary and convenient to carry out the objects, purposes and powers of the municipality, the cost of which will be too great to be paid out of the ordinary annual income and revenue of the municipality, and reciting the estimated cost of the proposed public improvements," which resolution was passed by the Common Council on the 21st day of June, A. D. 1926, by a two-thirds vote thereof; and

WHEREAS, in pursuance of Ordinance No. 10681 of the ordinances of The City of San Diego, entitled, "An Ordinance calling a Special Election in The City of San Diego, California, and submitting to the voters thereof a proposition for the incurring of a bonded indebtedness, and repealing Ordinance No. 10661, adopted August 2nd, 1926," which said ordinance was passed and adopted by the Common Council, by a two-thirds vote thereof, on the 23rd day of August, A. D. 1926; by which said ordinance there was submitted to the qualified voters of The City of San Diego a proposition for the incurring of a bonded indebtedness by said City for the purpose set forth in said Resolution No. 38204; and

WHEREAS, at the special election held in said City in pursuance of said Ordinance No. 10681, on the 19th day of October, A. D. 1926, two-thirds of all the voters voting at said election authorized the incurring a bonded indebtedness by said City for:

The acquisition, construction and completion of two masonry dams, one to be located at a point known as Sutherland Damsite, on the Santa Ysabel Creek, initiation in the Santa Ysabel known as San Vicente Damsite, on the San Vicente Creek, a tributary of the San Diego River, in said County and State, together with the acquisition of lands, reservoirs, reservoir sites, water rights, water-bearing lands, rights of way, and water pumping plants for dams and reservoirs, and the acquisition, construction and completion of pipe lines and conduits connecting said Sutherland Dam and Reservoir with the San Vicente Dam and Reservoir, and a pipe line and conduit from said San Vicente Reservoir to a connection with the City's distributing water mains to be located at Lakeside, in the County of San Diego, State of California, for the purpose of developing, impounding, conserving, storing and distributing the waters of the Santa Ysabel Creek and its tributaries and the waters of the San Vicente Creek and its tributaries for the use of the inhabitants of The City of San Diego; all as more particularly set forth in that certain report and recommendation of F. A. Rhodes, Manager of Operation, on file in the office of the City Clerk of said City, marked Document No. 190646, and endorsed: "Communication from Manager re additional water supply - Sutherland & San Vicente." The cost of said improvement is estimated at two million dollars (\$2,000,000.00).

NOW, THEREFORE, in order to carry into effect the determination of the voters of said City, as expressed at said special election:

BE IT ORDAINED By the Common Council of The City of San Diego, as follows: Section 1. That bonds of said City to the amount of two million dollars (\$2,000-000.00) shall be issued for the acquisition, construction and completion of two masonry dams one to be located at a point known as Sutherland Damsite, on the Santa Ysabel Creek, in the County of San Diego, State of California, and the other at a point known as San Vicente Damsite, on the San Vicente Creek, a tributary of the San Diego River, in said County and State together with the acquisition of lands, reservoirs, reservoir sites, water rights, waterbearing lands, rights of way and water pumping plants for dams and reservoirs, and the acqui sition, construction and completion of pipe lines and conduits connecting said Sutherland Dam and Reservoir with the San Vicente Dam and Reservoir, and a pipe line and conduit from said San Vicente Reservoir to anconnection with the City's distributing water mains to be located at Lakeside, in the County of San Diego, State of California, for the purpose of developing, impounding, conserving, storing and distributing the waters of the Santa Ysabel Creek and its tributaries and the waters of the San Vicente Creek and its tributaries for the use of the inhabitants of The City of San Diego, as particularly described in Sections one and two of said Ordinance No. 10681, calling said special election. There shall be two thousand (2,000) of said bonds issued, each of which shall be of the denomination of one thousand dollars (\$1,000.00), and they shall be numbered from one (1) to two thousand (2000), consecutively. The order of payment shall begin with the smallest numbered bonds, and shall continue from the less to the greater, fifty (50) of said bonds becoming due and payable annually, until all of said bonds shall have been paid.

The money derived from the sale of these bonds shall be paid in and kept in a separate fund, which shall be known as "Sutherland Dam Bond Fund."

The said bonds and the coupons thereof shall be in substantially the following form:

"UNITED STATES OF AMERICA,

STATE OF CALIFORNIA,

THE CITY OF SAN DIEGO.

<u>31000.00</u>

MUNICIPAL IMPROVEMENT BOND,

SUTHERLAND DAM BOND FUND,

SPECIAL ELECTION OCTOBER 19, 1926.

ENOW ALL MEN BY THESE PRESENTS, That The City of San Diego, a municipal corporation of the State of California, acknowledges itself indebted for value received, and here-by promises to pay to bearer ONE THOUSAND DOLLARS on the first day of December, 19__, with

÷.,

NO.

interest thereon from the date hereof until said principal sum is paid, at the rate of four and one-half per cent. (4-1/2%) per annum, payable semi-annually on the first days of June and December of each year on the presentation and surrender of the respective coupons hereto annexed as they severally become due, both principal and interest of this bond being payable in lawful money of the United States of America, at the office of the Treasurer of said City. or at the East River National Bank of New York City, or any branch of the Bank of Italy in California, at the option of the holder hereof.

This bond is issued for the purpose of acquiring funds with which to pay for the acquisition, construction and completion of two masonry dams, one at the Sutherland Damsite on the Santa Ysabel Creek, and one at the San Vicente Damsite on the San Vicente Creek, in the County of San Diego, State of California, and for the acquisition of lands, reservoirs, reservoir sites, water rights, water-bearing lands, rights of way, and water pumping plants, and for the acquisition, construction and completion of pipe lines and conduits connecting said Sutherland Dam and Reservoir with the San Vicente Dam and Reservoir, and a pipe line and conduit from said San Vicente Reservoir to a connection with the City's distributing water mains to be located at Lakeside, in said County and State, as particularly specified in Sections one and two of Ordinance No. 10681 of the Ordinances of The City of San Diego, adopted by the Common Council of said City on the 23rd day of August, 1926, and issued under and pursuant to, and in full compliance with the Act of the Legislature of the State of California, which became a law February 25, 1901, and amendments thereof, authorizing the incurring of indebtedness by cities for municipal improvements, and the Charter of said City, and the Constitution and other laws of said State; and in full compliance with certain ordinances and proceedings of the Common Council of said City.

It is further certified, recited and declared that all the acts, conditions and things required to exist, happen and be performed precedent to and in the issuance of this bond have existed, happened and been performed in due time, form and manner as required by law; that this issue of bonds have been authorized by the vote of two-thirds ov the duly qualified electors of said City voting at a special election duly and regularly called and held in said City on the 19th day of October, 1926; and that the amount of this bond, together with all other indebtedness of said City does not exceed any limit prescribed by the Constitution of said State, or by any statute or law thereof; and that before the issuance of this bond provision has been duly made as required by the Constitution and laws in that behalf for the collection of an annual tax sufficient to pay the interest on such indebtedness as it falls due, and also to constitute a sinking fund for the payment of the principal thereof on or before maturity and within forty years from the date of this bond.

The full faith and credit of said The City of San Diego are hereby irrevocably pledged for the punctual payment of the principal and interest of this bond. IN WITNESS WHEREOF, said The City of San Diego has caused this bond to be signed

by the Mayor and Treasurer of said City, and contersigned by the Clerk thereof, and attested by the corporate seal of said City hereto attached, and this bond to be dated the first day of December, A. D. 1926.

> Mayor of The City of San Diego. California.

Treasurer of The City of San Diego, California.

Countersigned:

City Clerk of The City of San Diego, California.

· · · · ·

- . .e

ە قىلغانچا سۇرۇش ،

INTEREST COUPON SUTHERLAND DAM BOND FUND.

BOND NO.

INTEREST COUPON NO.

93

SPECIAL ELECTION OCTOBER 19, 1926. , 19 _, The City of San Diego, California, on On the first day of presentation of this coupon at the office of the Treasurer thereof, or at the East River National Bank of New York City, or any branch of the Bank of Italy in California, will pay to bearer Dollars, in lawful money of the United States, for semi-annual interest on above bond.

> Treasurer of The City of San Diego, California.

Section 2. Said bonds shall be made payable to bearer, in lawful money of the United States, and shall bear interest in like lawful money from the date of said bonds un-til paid, at the rate of four and one-half per cent. (4-1/2%) per annum, and shall be paid on presentation and demand at the office of the City Treasurer of The City of San Diego, or at the East River National Bank of New York City, or any branch of the Bank of Italy in Cal-ifornia, at the option of the holder thereof.

The said bonds shall be dated on the first day of December, A. D. 1926, and shall become due in the order of their numbering, and to the amount hereinabove provided, on the first day of December of each year, until all of said bonds shall have been paid. Interest on said bonds shall become due and payable semi-annually on the first day of June and the first day of December, of each year. Said bonds shall each contain the promise of The City of San Diego to pay the amount for which it is issued, with interest as aforesaid, at the time and in the manner above specified, and shall refer to the election authorizing the issuance of such bonds and the purpose for which such indebtedness is incurred. The amount of the principal of each bond shall be printed upon the face thereof in

large figures and with ink of a different color than that of which the body of the bond is printed, and it shall be certified in such bond that all the conditions and requirements of any ordinance of said City, the Charter thereof, and the Ceneral Law of the State of California, touching the incurring of such indebtedness by a municipal corporation, have been fully complied with.

There shall be attached to each bond one coupon for each semi-annual payment of interest accruing thereon, which coupons shall be so arranged to come due, one in each six months until and including the maturity of the principal specified in such bond. Each coupon shall have printed on it the number of the principal bond to which it is attached, and the name of the fund in the aid of which the bond is issued, and such number and name shall be printed in larger type and different colored ink than the body of the coupon, and such coupons shall in addition be numbered from one (1) consecutively up to the last.

Section 3. The Mayor of said City, the City Treasurer and the City Clerk of said City are each hereby authorized and directed for and on behalf of, and as the act and deed of the City, to sign, in his official capacity, each and every of said bond substantially in

the form hereinbefore provided; and the Clerk is in addition directed to affix the corporate seal of said City to each of said bonds, and such signing and sealing shall constitute and is hereby declared to be a sufficient and binding execution of each and every of said bonds by the City. The City Treasurer is also authorized and directed to sign his name as Treasurer of said City to each and every of the coupons attached to each respective bond; provided, that it shall be a sufficient signature of all of such coupons if the signature of the Treasurer is printed upon such coupons, and the signing of the said coupons by the City Treasurer in the manner and form aforesaid shall constitute and be a sufficient and binding execution of each and every of said coupons by said City.

Section 4. For the purpose of paying the principal on said bonds as they shall come due, and the interest thereon as such interest shall accrue, the legislative branch of said City shall, at the time of fixing the general tax levy and in the manner provided by law, levy and collect each year, until such bonds are paid, or until there shall be a sum in the treasury of said City, set apart for that purpose, sufficient to meet all sums coming due for principal and interest on any of said bonds, a tax sufficient to pay the annual interest on such bonds and also such part of the principal thereof as shall become due before the time of fixing the next general tax levy. Said taxes shall be levied and paid in addition to any other tax levied for municipal purposes, and shall be collected at the same time and in the same manner as other municipal taxes are collected, and shall be used for no other purpose than the payment of said bonds and accruing interest.

Section 5. There is hereby established a sinking fund, to be kept by the Treasure er of The City of San Diego for the fund provided in Section one of this ordinance, and the proceeds of the taxes levied as aforesaid shall be paid into such sinking fund as soon as the same shall be collected, and shall remain in such sinking fund until required for the payment of the principal and interest to be made upon said bords and coupons. When the respective payments of principal and interest of said bonds and coupons shall fall due, the Treasurer of said City is authorized and directed to pay out of the moneys in said fund the respective sums of principal and interest as they shall be made thefor and upon the surrender of such bond and coupon.

Section 6. Said bonds shall be sold, and in the following manner, to-wit:

The City Clerk shall, when so directed by the Common Council, cause notice to be published in the official paper of said City for ten (10) days previous to the date of sale hereinafter mentioned, to the effect that sealed bids for the purchase of the whole or any part of such bonds as may be determined by the Common Council, will be received at his office until eleven o'clock A.M. of the day of the meeting of the Common Council next following the completion of such notice, and that said bonds will be sold to the highest bidder or bidders therefor by the Common Council of The City of San Diego. and that the same shall not be sold for less than par. Each bid shall be accompanied by a check certified by a responsible bank equal to one per centum (1%) of the amount of the bid, payable to the City Treasurer of said City, as a guaranty and assurance that the bidder will take so much of said bonds as he shall bid for, and will pay the price bid therefor, should the bonds be awarded to him.

The Common Council shall consider such bids as may have been offered, and shall sell bonds to the highest bidder, provided the right shall be reserved to reject any and all bids.

The successful bidder or bidders shall be required to take so much of said bonds as he shall bid for, and shall be awarded to him by the Common Council, at the rate fixed and upon ten days' notice from the City Clerk that said bonds are executed and ready for delivery. In the event of the failure of any such purchaser to take the amount and number of bonds awarded to him upon his bid by the Common Council for ten days after giving the notice last aforesaid, his check accompanying his bid and the sum for which it is drawn, shall be forfeited to the City, and the money shall be paid into the City Treasury.

In the event of the failure of the Common Council to sell said bonds at the time for which bids have been requested as hereinbefore provided, the same may be sold without any further advertisement to any bidder for the best price that can be obtained, but for not less than par, which shall be construed to mean the face of the bond plus accrued interest to the date of delivery.

Section 7. This ordinance shall take effect and be in force on the thirty-first day from and after its passage and approval.

AUDITOR'S CERTIFICATE. I HEREBY CERTIFY that the appropriation made, or indebtedness incurred, by reason of the provisions of the annexed ordinance, can be made or incurred without the violation of any of the provisions of the Charter of the City of San Diego, California.

Dated October 25 1926.

H. L. MOODY

by C. K. STOUT', Chief Deputy

Auditor of the City of San Diego, California. Passed and adopted by the Common Council of the City of San Diego, California, this 25th day of October 1926, by the following vote, to-wit: AYES---Councilmen Bruschi, Heilbron, Held, Maire and Stewart

NOES---None

ABSENT-None

and signed in open session thereof by the President of said Common Council, this 25th day of October 1926.

L. C. MAIRE President Pro Tempore of the Common Council of the

City of San Diego, California. I HEREBY CERTIFY that the foregoing ordinance was by a two-thirds vote of all the members of the said Common Council, present, put on its final passage at its first reading, this 25th day of October 1926.

ALLEN H. WRIGHT City Clerk of the City of San Diego, California, and Ex-Officio Clerk of the Common Council of the said City of San Diego (SEAL) I HEREBY APPROVE the foregoing ordinance this 25th day of October 1926. (SEAL) Attest: JOHN L. BACON ALLEN H. WRIGHT Mayor of the City of San Diego, California. City Clerk of the City of San Diego, California. By FRED W. SICK, Deputy.

I HEREBY CERTIFY that the above and foregoing is a full, true and correct copy of Ordinance No. 10748 of the Ordinances of the City of San Diego, California, as adopted by the Common Council of said City on the 25th day of October 1926 and approved by the Mayor of said City on the 25th day of October 1926.

AILEN H. WRIGHT City Clerk of the City of San Diego, California.

O R D I N A N C E N O. 10749

AN ORDINANCE AUTHORIZING THE SUB-LEASING BY HARRY M. WEGE-FORTH, OF CERTAIN TIDE LANDS LEASED BY THE CITY OF SAN DIEGO TO A. J. STEEIE, P. H. STEEIE AND H. H. STEELE, AND THEREAFTER ASSIGNED TO HARRY M. WEGEFORTH, AND REPEALING ORDINANCE NO. 9611 OF THE ORDINANCES OF THE CITY OF SAN DIEGO, PASSED AND ADOPTED AUGUST 18, 1924.

BE IT ORDAINED By the Common Council of The City of San Diego, California, as fol-

Section 1. Permission is hereby granted to Harry M. Wegeforth to sub-lease, as hereinafter specified, to the Ryan Flying Corporation and the Campbell Machine Company, certain portions of the tide land lease owned by him by virtue of a duly authorized assignment from A. L. Steele, P. H. Steele and H. H. Steele. Section 2. Harry M. Wegeforth is hereby authorized to sub-lease to the Campbell

Machine, the west one hundred (100) feet of Lots 10 and 11, Block 1 of Municipal Tidelands, for a period beginning August 1, 1926, and ending August 1, 1932, to be used for the purpose of building marine railway tracks and boat repairing.

Section 3. Harry M. Wegeforth is thereby authorized to sub-lease to the Ryan Fly ing Corporation, the northeast portion of the building situated at the foot of Juniper Street and upon the tide land lease described in Section 1 hereof, for an indefinite period and from month to month during the term of the said tide land lease, for use in the construction of aeroplanes.

Section 4. Ordinance No. 9611 entitled: "An ordinance authorizing the assignment to W. G. Titcomb of leases of certain tide lands made by the City of San Diego to A. J. Steele, P.H. Steele and H. H. Steele, and thereafter assigned to Harry M. Wegeforth", passed and adopted August 18, 1924, is hereby repealed.

Section 5. This ordinance shall take effect and be in force on the thirty-first day from and after its passage and approval.

Passed and adopted by the Common Council of the City of San Diego, California, this 25th day of October 1926, by the following vote, to-wit:

AYES---Councilmen Bruschi, Heilbron, Held, Maire and Stewart

NOES---None

lows:

ABSENT-None

and signed in open session thereof by the President of said Common Council, this 25th day of October 1926.

JOHN L. BACON

President of the Common Council of the City of San Diego, California.

95

I HEREBY CERTIFY that the foregoing ordinance was by a two-thirds vote of all the members of the said Common Council, present, put on its final passage at its first reading, this 25th day of October 1926.

ALLEN H. WRIGHT

City Clerk of the City of San Diego, California, and Ex-Officio Clerk of the Common Council of the said City of San Diego By FRED W. SICK, Deputy.

(SEAL)

I HEREBY APPROVE the foregoing ordinance this 30th day of October 1926.

JOHN L. BACON

(SEAL) Attest: ALLEN H. WRIGHT Mayor of the City of San Diego, California. City Clerk of the City of San Diego, California.

By FRED W. SPCK, Deputy.

ORDINANCE NO. 10750

AN ORDINANCE TO REGULATE AUTOMOBILE (CAMPS, AND RESTRICT-

ING THE LOCATION OF SUCH CAMPS TO PLACES APPROVED BY

THE PLANNING COMMISSION OF THE CITY OF SAN DIEGO.

BE IT ORDAINED By the Common Council of The City of San Diego, California, as follows:

Section 1. It shall be unlawful for any person or persons, association or corporation to hereafter establish or maintain in the City of San Diego any automobile camp without complying with the requirements of this ordinance, and obtaining a permit from the Common Council to do so.

Section 2. Any person or persons, association or corporation desiring to establish or maintain an automobile camp in the City of San Diego shall make application to the Common Council for permission to do so. Such application shall set forth the names of the applicants, the general description of the proposed auto camp, including its capacity and conveniences, together with an exact description of the proposed location of such proposed auto

camp. Section 3. The Common Council shall refer the application referred to in Section 2 hereof, to the Planning Commission of The City of San Diego, and authorize and direct said Commission to inquire into the suitability of the proposed location and proposed auto camp. Section 4. The Planning Commission shall immediately and as soon as practicable examine into the location of the proposed auto camp and report to the Common Council its findings and recommendations in the premises. If the Commission finds that the proposed auto camp will not be conducive to the public welfare at the proposed location, or that its pro-posed location will unduly injure the surrounding property for residence purposes, then it may recommend that such application be denied.

Section 5. The establishment or maintenance of an automobile camp without a permit as herein required shall constitute a misdemeanor and be punished by a fine not exceed-ing Five Hundred dollars (\$500.00), or imprisonment in the City Jail for a period not exceed. ing six months, or both.

Section 6. This ordinance shall take effect and be in force on the thirty-first day after its passage and approval.

Passed and adopted by the Common Council of the City of San Diego, California, this 25th day of October 1926, by the following vote, to-wit: AYES --- Councilmen Bruschi, Heilbron, Held, Maire and Stewart

NOES---None

ABSENT-None

and signed in open session thereof by the President of said Common Council, this 25th day of October 1926.

JOHN L. BACON

President of the Common Council of the City of San Diego, California.

I HEREBY CERTIFY that the foregoing ordinance was by a two-thirds vote of all the members of the said Common Council, present, put on its final passage at its first reading, this 25th day of October 1926.

ALLEN H. WRIGHT

City Clerk of the City of San Diego, California, and Ex-Officio Clerk of the Common Council of the said City of San Diego

	96°	z
-	(STAI) BY MED W SICK Downty,	ter and a second se
	(SEAL) I HEREBY APPROVE the foregoing ordinance this 30th day of October 1926. (SEAL) Attest: JOHN L. BACON	
	ALLEN H. WRIGHT Mayor of the City of San Diego, California. City Clerk of the City of San Diego, California.	•
	By FRED W. SICK, Deputy.	
	ORDINANCE NO. 1.0751	1 a.
	AN ORDINANCE AUTHORIZING THE FENTON-PARKER MATERIAL CO. TO ASSIGN ITS LEASE ON LANDS IN LOT 35 RANCHO EX-MISSION LANDS, TO THE FIRST TRUST AND SAVINGS BANK	4 · • 1 ·
	AS TRUSTEE. BE IT ORDAINED By the Common Council of The City of San Diego, California, as fol- lows:	
	Section 1. That the Fenton-Parker Material Corporation be, and hereby is author- ized to assign its lease dated October 4, 1926, covering lands in Lot 35, Rancho Ex-Mission Lands, in the City of San Diego, California, to the First Trust and Savings Bank of San Dieg Section 2. Said assignment to be in writing and to take effect upon the filing of	•
	said assignment, together with an acceptance thereof on the part of the assignee, in the of- fice of the City Clerk, Section 3. This ordinance shall take effect and be in force on the thirty-first	•
	day from and after its passage and approval. Passed and adopted by the Common Council of the City of San Diego, California,	
	this 25th day of October 1926, by the following vote, to-wit: AYESCouncilmen Bruschi, Heilbron, Held, Maire and Stewart	
	NOESNone ABSENT-None and signed in open gession thereof by the President of said Common Council, this 25th day of	,
	October 1926. JOHN L. BACON	
	President of the Common Council of the City of San Diego, California.	1
	(SEAL) By FRED W. SICK, Deputy. I HEREBY APPROVE the foregoing ordinance this 30th day of October 1926. (SEAL) Attest: JOHN L. BACON	-Offi
	ALLEN H. WRIGHT Mayor of the City of San Diego, California. City Clerk of the City of San Diego, California.	í Diego
	By FRED W. SICK, Deputy.	
	ORDINANCE NO. 10752	
	AN ORDINANCE APPROPRIATING THE SUM OF \$1360.00 FROM THE WATER DEPRECIATION FUND FOR THE PURPOSE OF REPLACING DE- PRECIATED WATER MAINS IN ALLEY IN BLOCK 14, CLEVELAND	• •
	HEIGHTS. BE IT ORDAINED. By the Common Council of the City of San Diego, as follows:	
	Section 1. That the sum of One Thousand Three Hundred and Sixty Dollars (\$1360.00 or so much thereof as may be necessary, be, and the same is hereby set aside and appropriate	d,
	out of the Water Depreciation Fund for the purpose only and exclusively of replacing depre- ciated water mains in the Alley in Block 14, Cleveland Heights, in the City of San Diego. Section 2. This ordinance shall take effect and be in force on the thirty-first	•
	day from and after its passage and approval. AUDITOR'S CERTIFICATE. I HEREBY CERTIFY that the appropriation made, or indebted ness incurred, by reason of the provisions of the annexed ordinance, can be made or incurred	
	without the violation of any of the provisions of the Charter of the City of San Diego, Cal- ifornia. Dated 10-19-1926. H. L. MOODY	•
	Auditor of the City of San Diego, California. Passed and adopted by the Common Council of the City of San Diego, California,	
	this 25th day of October 1926, by the following vote, to-wit: AYESCouncilmen Bruschi, Heilbron, Held, Maire and Stewart NOESNone	
	ABSENT-None and signed in open session thereof by the President of said Common Council, this 25th day of	

October 1926. JOHN L. BACON President of the Common Council of the City of San Diego, California. I HEREBY CERTIFY that the foregoing ordinance was by a two-thirds vote of all the members of the said Common Council, present, put on its final passage at its first reading, this 25th day of October 1926. ALLEN H. WRIGHT City Clerk of the City of San Diego, California, and Ex-Officio Clerk of the Common Council of the said City of San Diego By FRED W. SICK, Deputy. (SEAL) I HEREBY APPROVE the foregoing ordinance this 30th day of October 1926. JOHN L. BACON (SEAL) Attest: Mayor of the City of San Diego, California. ALLEN H. WRIGHT City Clerk of the City of San Diego, California. By FRED W. SICK, Deputy. (For Ordinance No. 10753 see page 97 of this book) ORDINANCE NO. 10754 AN ORDINANCE CHANGING THE NAME OF A CERTAIN PORTION OF EVERGREEN STREET, IN THE CITY OF SAN DIEGO, CALIFORNIA. BE IT ORDAINED, by the Common Council, of the City of San Diego, California, as follows: Section 1. That the name of that portion of Evergreen Street contained between the southeasterly prolongation of the northeasterly line of Lot 17 Country Club Terrace and the termination of said Evergreen Street in Wing Street, be, and the same is hereby changed to Shadowlawn Street. Section 2. That all Ordinances and parts of Ordinances in conflict with the provisions of this Ordinance, be, and they same are hereby repealed. Section 3. This Ordinance shall take effect and be in force immediately upon its passage and approval.

· · -.

Passed and adopted by the Common Council of the City of San Diego, California, this 25th day of October 1926, by the following vote, to-wit: AYES --- Councilmen Bruschi, Heilbron, Held, Maire and Stewart NOES---None ABSENT-None and signed in open session thereof by the President of said Common Council, this 25th day of October 1926. L. C. MAIRE President Pro Tempore of the Common Council of the City of San Diego, California. I HEREBY CERTIFY that the foregoing ordinance was by a two-thirds vote of all the members of the said Common Council, present, put on its final passage at its first reading, this 25th day of October 1926. ALLEN H. WRIGHT City Clerk of the City of San Diego, California, and Ex-Officio Clerk of the Common Council of the said City of San Diego. By FRED W. SICK, Deputy. (SEAL) I HEREBY APPROVE the foregoing ordinance this 30th day of October 1926. JOHN L. BACON (SEAL) Attest: ALLEN H. WRIGHT Mayor of the City of San Diego, California. City Clerk of the City of San Diego, California. By FRED W. SICK, Deputy. ORDINANCE NO. 10755 AN ORDINANCE CREATING CERTAIN POSITIONS IN THE OPERAT-ING DEPARTMENT OF THE CITY OF SAN DIEGO, CALIFORNIA, FIXING THE SALARIES APPURTENANT THERETO, AND AUTHORIZ-ING THE PAYMENT OF SUCH SALARIES FROM THE EL CAPITAN DAM BOND FUND. BE IT ORDAINED By the Common Council of The City of San Diego, as follows: Section 1. That there be, and there is hereby created in the Operating Department of The City of San Diego the following positions: 1 Clerk (El Capitan Pipe line construction); 1 Timekeeper (El Capitan Pipe line construction); 3 Inspectors (El Capitan Pipe line construction). Section 2. That the compensation to be paid to the employees appointed to fill the positions hereby created shall be as follows: 1 Clerk (El Capitan Pipe line construction), \$125.00 per Month; 1 Timekeeper (El Capitan Pipe line construction), 115.00 per Month; 3 Inspectors (El Capitan Pipe line construction, leach, 7.50 per Day;] V 2 Automobile allowances, each, 40.00 per Month, Such compensation and automobile allowances shall be payable from the El Capitan Dam Bond Fund . Section 3. This ordinance shall take effect and be in force on the thirty-first day from and after its passage and approval. AUDITOR'S CERTIFICATE. I HEREBY CERTIFY that the appropriation made, or indebtedness incurred, by reason of the provisions of the annexed ordinance, can be made or incurred without the violation of any of the provisions of the Charter of the City of San Diego, California. Dated October 25 1926. H. L. MOODY By C. K. STOUT, Chief Deputy Auditor of the City of San Diego, California. Passed and adopted by the Common Council of the City of San Diego, California, this 25th day of October 1926, by the following vote, to-wit: AYES---Councilmen Bruschi, Heilbron, Held, Maire and Stewart NOES---None ABSENT-None and signed in open session thereof by the President of said Common Council, this 25th day of October 1926. L. C. MAIRE President Prog Tempore of the Common Council of the City of San Diego, California. I HEREBY CERTIFY that the foregoing ordinance was by a two-thirds vote of all the members of the said Common Council, present, put on its final passage at its first reading, this 25th day of October 1926. ALLEN H. WRIGHT

City Clerk of the City of San Diego, California, and Ex-Officio Clerk of the Common Council of the said City of San Diego (SEAL) I HEREBY APPROVE the foregoing ordinance this 30th day of October 1926. (SEAL) Attest: ALLEN H. WRIGHT City Clerk of the City of San Diego, California. By FRED W. SICK, Deputy.

ORDINANCE NO. 10753. (

 \geq

AN ORDINANCE AUTHORIZING THE HARBOR COMMISSION OF THE CITY OF SAN DIEGO TO LEASE CERTAIN PORTIONS OF THE OFFICE AND STORE BUILDING AT THE NORTHEAST COR-NER OF BROADWAY AND HARBOR STREET, IN THE CITY OF SAN DIEGO, CALIFORNIA, TO VARIOUS PERSONS, FIRMS AND CORPORATIONS, AND SPECIFYING THE TERMS AND CON-DITICNS OF SUCH LEASES.

V

1 :

BE IT ORDAINED By the Common Council of The City of San Diego, as follows: Section 1. That the Harbor Commission of The City of San Diego, California, be, and it hereby is authorized and empowered to enter into leases for and on behalf of The City of San Diego, California, affecting the office and store building under construction at the northeast corner of Broadway and Harbor Street, in said City, to the persons, firms and corporations, and on the terms herein specified.

Section 2. That the Harbor Commission be, and it hereby is authorized to enter into a lease with the Star & Crescent Boat Company, a corporation, for the easterly portion of the second floor of said office and store building, as shown in the blue print on file, for a period of five (5) years, with the option of renewal for an additional five (5) years; rental to be at the rate of one hundred and fifty dollars (\$150.00) per month, payable; 98 -

monthly in advance, for the first five years, and beginning on the 1st day of December, 1926. Rental for the second five (5) years to be determined when and if the option to renew is exercised.

Section 3. That the Harbor Commission be, and it hereby is authorized to enter into a lease with the Harbor Supply Company for stores numbered 1, 2, 3, 4, 7 and 8, as shown in the blue print on file, for a period of five (5) years, with the option of renewal for an additional five (5) years; rental to be at the rate of two hundred and fifty dollars (\$250.00) per month, payable monthly in advance, for the first five years and beginning on the lst day of December, 1926. Rental for the second five (5) years to be determined when and if the option to renew is exercised.

Section 4. That the Harbor Commission be, and it hereby is authorized to enter into a lease with the Harbor Cafe Company, a corporation, for stores numbered five and six, as shown in the blue print on file, for a period of five (5) years, with the option of renewal for an additional five (5) years; rental to be at the rate of one hundred and fifty dollars (\$150.00) per month, payable monthly in advance, for the first five (5) years and beginning on the 1st day of December, 1926. Rental for the second five (5) years to be determined when and if the option to renew is exercised.

Section 5. That the Harbor Commission be, and it hereby is authorized to enter into a lease with the Harbor Barber Shop, a co-partnership, for store numbered nine, as shown in the blue print on file, for a period of five (5) years, with an option to renew for an additional five (5) years; rental to be at the rate of thirty-five dollars (\$35.00) per month if two chairs are operated, and not to exceed forty-five dollars (\$45.00) per month if three chairs are operated, for the first five (5) years, rental payable monthly in advance, beginning on the 1st day of December, 1926. Rental for the second five (5) years to be determined when and if the option to renew is exercised.

Section 6. All of the leases herein authorized shall contain the following provision: "This lease shall not be assignable or transferable, nor shall the lessee have the right to sublet the leased premises or any part thereof without the consent of the Common Council by ordinance duly adopted; and there is hereby reserved to the Common Council and the people of the City of San Diego the right and privilege, by ordinance duly adopted, to terminate, change, or modify this lease on such terms, reservations and conditions as are stipulated herein."

Section 7. This ordinance shall take effect and be in force from and after the thirty-first day after its passage and approval.

NOES---None

(SEAL)

ABSENT---None

and signed in open session thereof by the President of said Common Council, this 25th day of October 1926.

President Pro Tempore of the Common Council of the City of San Diego, California. I HEREBY CERTIFY that the foregoing ordinance was by a two-thirds vote of all the members of the said Common Council, present, put on its final passage at its first reading, this 25th day of October, 1926.

> ALLEN H. WRIGHT City Clerk of the City of San Diego, California, and Ex-officio Clerk of the Common Council of the said City of San Diego. By FRED W. SICK Deputy.

I HEREBY APPROVE the foregoing ordinance this 30th day of October 1926. JOHN L. BACON

Mayor of the City of San Diego, California.

L. C. MAIRE

(SEAL) Attest: ALLEN H. WRIGHT City Clerk of the City of San Diego, California. By FRED W. SICK

Deputy.

O R D I N A N C E N O. 1 O 7 5 6. AN ORDINANCE TRANSFERRING THE SUM OF \$150.00 FROM ITEM 23 to ITEM 11, SERIES R, PURCHASE, STORE AND WAREHOUSE FUND.

BE IT ORDAINED By the Common Council of The City of San Diego, as follows:

Section 1. That the sum of one hundred fifty dollars (\$150.00) be, and the same is hereby transferred from Item 23 to Item 11, Series R, Purchase, Store and Warehouse Fund of The City of San Diego, as provided by Section 10 of Ordinance No. 10231 of the ordinances of said City, for the purpose of providing funds for the employment of an extra Clerk in the Purchasing Department of said City.

Section 2. This ordinance shall take effect and be in force on the thirty-first day from and after its passage and approval.

AUDITOR'S CERTIFICATE. I Hereby Certify that the appropriation made, or indebted ness incurred, by reason of the provisions of the annexed ordinance, can be made or incurred without the violation of any of the provisions of the Charter of the City of San Diego, California.

Dated 10-25-1926

H. L. MOODY

Auditor of the City of San Diego, California. Passed and adopted by the Common Council of the City of San Diego, California, this 25th day of October, 1926, by the following vote, to-wit:

AYES --- Councilmen Bruschi, Heilbron, Held, Maire and Stewart.

NOES---None •

ABSENT---None.

and signed in open session thereof by the President of said Common Council, this 25th day of October 1926.

L. C. MAIRE

President Pro Tempore of the Common Council of the City of San Diego, California.

I HEREBY CERTIFY that the foregoing ordinance was by a two-thirds vote of all the members of the said Common Council, present, put on its final passage at its first reading, this 25th day of October 1926.

ALLEN H. WRIGHT

(SEAL)

City Clerk of the City of San Diego, California, and Ex-officio Clerk of the Common Council of the said City of San Diego. By FRED W. SICK,

Deputy.

22.

I HEREBY APPROVE the foregoing ordinance this 30th day of October, 1926. JOHN L. BACON Mayor of the City of San Diego, California.

#SEALO Attest:

ALLEN H. WRIGHT City Clerk of the City of San Diego, California. By FRED W. SICK,

Deputy.

O R D I N A N C E N O. 1 O 7 5 7. AN ORDINANCE OF THE CITY OF SAN DIEGO GRANTING A FRANCHISE AND PRIVILEGE TO THE SAN DIEGO ELECTRIC RAILWAY COMPANY TO MAINTAIN AND OPERATE OVER AND UPON THE PUBLIC STREETS OF THE CITY OF SAN DIEGO AUTO BUSSES OR STAGES OR SELF-PROPELIED VEHICLES CARRYING PASSENGERS FOR HIRE, FOR THE TERM OF TWENTY-FIVE (25) YEARS.

BE IT ORDAINED By the Common Council of the City of San Diego, as follows: Section 1. The Common Council of the City of San Diego does hereby declare that the San Diego Electric Railway Company made application by petition in writing, filed on the 17th day of September, 1926, to the said Common Council for a franchise and privilege, hereinafter described, under the provisions of Ordinance No. 8690, of the ordinances of said City off San Diego; that said application came on regularly on the 20th day of September, 1926, to be heard and considered by said Common Council, and thereupon, upon motion duly made, seconded, passed, carried and adopted, it was resolved by the said Common Council that the public interest and convenience would be subserved by the granting of the said franchise, as in said ordinance No. 8690 provided, and without competitive bids, upon the terms and conditions as provided in said Ordinance No. 8690; and it was then and there further resolved that the said Common Council fix the sum of Fifty Dollars (\$50.00) to be paid by said applicant as consideration for the sale of said franchise, which said sum of Fifty Dollars (\$50.00) was then and there paid to the City Clerk by said applicant. And it was further resolved that there should be published in the Official newspaper of The City of San Diego a notice that the said Common Council proposed to grant the application of said San Diego Electric Railway Company without competive bids, as applied for, or as changed by said Common Council, and that said notice should state that said Common Council proposes to accept the bid of the said applicant for said franchise, and that any person desiring to protest the granting of said franchise should file written objections thereto with the City Clerk on or before a date to be fixed in said notice, which should be not less than ten (10) days from the date of the first publication of said notice, and it was further resolved that said notice should be published in said newspaper at least once a day for five (5) consecutive days, or as often during said period as said newspaper was published.

Section 2. The said Common Council does further declare that pursuant to said resolution there was advertised in The Evening Tribune, a daily newspaper published in the said City, which said newspaper is the official newspaper of the said City, that the said Common Council proposed to grant the application of said San Diego Electric Railway Company for a franchise without competitive bids, as applied for, or as changed by said Common Council; and further that the said Common Council proposed to accept the bid of the said applicant for such franchise and that any person desiring to protest the granting of said franchise should file written objections thereto with the City Clerk on or before the 13th day of October, 1926, which said date was fixed in said notice and was not less than ten (10) days from the date of the first publication of said notice, and the said notice was so published in the said official newspaper of the said City once a day for five consecutive days.

Section 3. That the said Common Council does further declare that upon the date fixed by said notice there were no objections presented to the said Common Council pursuant to said notice.

Section 4. Said Common Council does further declare that ten per cent. (10%) of the sum fixed by said resolution of said Common Council, to-wit: the sum of Fifty Dollars (\$50.00) to be paid by said applicant as consideration for the sale of said franchise, was by said applicant deposited with the City Clerk of said City within twenty-four (24) hours after the said Common Council had decided to accept the application of the said

applicant without competitive bidding.

Section 5. That there is hereby granted to the San Diego Electric Railway Company, its successors or assigns, a franchise and privilege to maintain and operate over and upon the public streets of the City of San Diego and over the route hereinafter described, auto busses or stages, or self-propelled vehicles, carrying passengers for hire.

Section 6. That said franchise and privilege shall continue for a period of twenty-five (25) years from and after the date this ordinance becomes effective.

Section 7. That said franchise and privilege is granted upon the following terms, and subject to the following conditions, to-wit:

(1) That the said Common Council may by resolution from time to time change the route hereinafter described to be followed in transporting passengers, and the termini of said route.

(2) That no fare to be charged for the transporting of passengers between termini or intermediate points on said route shall be charged or collected except such fare as shall first have been authorized by a resolution of the Common Council.

(3) That the schedule to be observed showing the time of departure of auto busses or stages from the termini according to which it is proposed to operate such auto bus or stage shall be fixed from time to time by the Common Council by resolution.

(4) That the transfer points, if transfers are used, and the seating capacity of the motor vehicles used under this franchise may be fixed from time to time by resolution by the Common Council.

(5) That the said San Diego Electric Railway Company shall give and keep in full force and effect at all times during the life of said franchise a policy of insurance in a company authorized to do business in the State of California, insuring the owner or lessee of said auto bus or stage against loss by reason of damage that may result to any person or persons or property from the operation of said auto bus or stage, said policy of insurance to be in limits of five thousand dollars (\$5,000.00) for any one person injured or killed, and subject to such limit for each person; a total liability of ten thousand dollars (\$10,000.00) in case of any one accident resulting in bodily injury or death to more than one person.

Said policy of insurance must also provide insurance to the extent of one thousand dollars (\$1,000.00) for the injury to or destruction of any property of third parties. Said policy shall guarantee payment of any final judgment rendered against the owner or lessee of said auto bus or stage within the limits herein provided, irrespective of the financial responsibility or any act or omission of said auto bus owner or lessee. If, during the life of the franchise hereinabove granted, said policy of insurance shall be cancelled by the issuing company, or the authority of said issuing company to do business in the state of California be revoked, the parties to whom this franchise is granted shall replace said policy with another policy satisfactory to the Common Council, and in default thereof said franchise shall be forfeited.

That the vehicles used under the terms of this franchise shall be at all (6)times adequate and safe for the purpose intended, and sufficiently equipped with skid chains and other safety devices; that the operator or operators employed by the grantee of this franchise shall be at all times competent and have had sufficient experience in driving automobiles in the City of San Diego, and that the driver or drivers shall be at all times physically qualified to drive motor vehicles safely.

(7)That the grantee of this franchise shall permit and allow firemen and policemen in the employ of The City of San Diego, while engaged in the actual discharge of their duties, to ride in any vacant seat on the auto bus or stage owned or operated by such grantes under the terms of this franchise, without paying any sums or sums of money for fare, or otherwise, for riding on said auto bus or stage.

(8) Each and every bus operated under the terms and provisions of this franchise shall be so run and operated as to maintain regular daily schedules, which to the Common Council may seem reasonable and proper, and all such schedules, before becoming operative, shall be approved by the Common Council by resolution.

(9) That the grantee of this franchise shall, during the life of this franchise, pay to The City of San Diego two per cent. (2%) of the gross annual receipts of the person, partnership or corporation arising from the use, operation or possession of this franchise, as a rental for the use of said streets. On or before the last Monday in November of each year the grantee of this franchise shall cause to be filed with the City Auditor a sworn statement of the gross receipts of said company for the preceding year, or the portion of said year during which this franchise is in operation, and the said grantee shall pay the said two per cent. (2%) into the City Treasury during the month of January of each year.

The Common Council during the life of this franchise, shall have the power (10)to investigate the books of the grantee of this franchise, and to examine under oath the officers, agents or employees of the said grantees concerning the annual statement, as hereinbefore provided.

The Police Department of said The City of San Diego is hereby empowered, (11) in case of fire, accident, parades, obstructions on, breaks in, or repairs of streets, or any emergency, or to prevent accidents or congestion, or in case of public necessity, to temporarily divert and reroute the auto busses operated under the terms of this ordinance, upon such streets as in the judgment of said department is necessary.

Section 8. It shall be unlawful for any person to operate an auto bus or stage under the terms of this franchise, unless he shall have been regularly licensed as a chauffeur under the Motor Vehicle Act of the State of California.

Section 9. It shall be unlawful for the grantee of this franchise to

Drive or operate, or cause to be driven or operated, any auto bus or stage (a) while there is attached thereto any trailer or any other passenger-carrying vehicle;

Permit passengers to ride on the running board or fenders of any autocbus (b) or stage;

(c)Refuse to carry any person offering himself or herself at any regular stopping point to be carried, and tendering the fare for the same to any regular stopping place in said route, or between the termini thereof, unless at the time such offer is made the seats of said auto bus or stage are fully occupied; provided, that the grantee of this franchise may refuse transportation to any person, who, at the time the demand is made to be carried, is in an intoxicated condition, or who at such time may be conducting himself in a boisterous manner, or who may at such time be using profane language.

The failure on the part of the grantee of this franchise to operate Section 10. auto bus or stage service in accordance with the terms and conditions of this ordinance for a period of thirty (30) days shall cause a forfeiture of this franchise, and the said Common Council is hereby empowered to declare such forfeiture upon receipt of satisfactory evidence that said grantee has failed to operate under the terms of said franchise for said period of time.

Section 11. The franchise herein granted shall be subject at all times to the right of a majority of the electors of said The City of San Diego, voting at any election at any time hereafter, to repeal change or modify the said grant. Section 12. Whenever it shall appear to the satisfaction of the Common Council

that the public interest, convenience and safety of The City of San Diego demand the repeal, change or modification of this franchise, said Common Council is hereby authorized to repeal, amend or modify this ordinance and the franchise granted herein and hereby.

Section 13. The franchise and privilege herein granted shall be exclusive in the operation and maintenance of auto busses or stages or self-propelled motor vehicles along and upon the following described route in said The City of San Diego, to-wit:

Commencing at the intersection of Euclid Avenue and El Cajon Avenue, thence running easterly along El Cajon Avenue to the intersection of Fifty-Sixth Street and El Cajon Avenue and return along the same route; or upon and over the route or routes hereafter fixed by resolution of the Common Council in accordance with the terms of this ordinance.

This ordinance shall take effect and be in force on the Thirty-Section 14. first day from and after its passage and approval.

Passed and adopted by the Common Council of the City of San Diego, California, this 25th day of October 1926, by the following vote, to-wit: AYES --- Councilmen Bruschi, Heilbron, Held, Maire and Stewart.

NOES---None.

100

.

1

ABSENT---None.

and signed in open session thereof by the President of said Common Council, this 25th day of October 1926.

L. C. MAIRE

President Pro Tempore of the Common Council of the City of San Diego, California.

154

11:

.

I HEREBY CERTIFY that the foregoing ordinance was by a two-thirds vote of all the members of the said Common Council, present, put on its final passage at its first reading, this 25th day of October 1926.

ALLEN H. WRIGHT

City Clerk of the City of San Diego, California, and Ex-officto

Clerk of the Common Council of the said City of San Diego.

(SEAL)

101

By FRED W. SICK

Deputy. I HEREBY APPROVE the foregoing ordinance this 30th day of October, 1926. JOHN L. BACON

Mayor of the City of San Diego, California.

(SEAL) Attest:

ALLEN H. WRIGHT City Clerk of the City of San Diego, California. By FRED W. SICK,

Deputy.

I HEREBY CERTIFY that the above and foregoing is a full, true and correct copy of Ordinances Nos. 10749, 10750, 10751, 10752, 10753, 10754, 10755, 10756 and 10757 of the Ordinances of the City of San Diego, California, as adopted by the Common Council of said City on the 25th day of October, 1926, and approved by the Mayor of said City on the 30th day of October, 1926.

ALLEN H. WRIGHT City Clerk of the City of San Diego, California. addron Deputy.

O R D I N A N C E N O. 1 O 7 5 8. AN ORDINANCE APPROPRIATING THE SUM OF \$5,000.00 FROM THE RESERVE FUND OF THE CITY OF SAN DIE GO, FOR THE PURPOSE OF MAKING INVESTIGATIONS AND PERFORMING THE PRELIMINARY WORK FOR THE CONSTRUCTION OF SUTHERLAND DAM AND CONDUIT TO SAN VICENTE, SAN VICENTE DAM AND PIPE LINE TO LAKESIDE.

WHEREAS, it appearing to this Common Council that the public interest, convenience and necessity of The City of San Diego demand certain additional water development immediately in order to protect the public health and safety of The City of San Diego and the inhabitants thereof, and that said public interest, convenience and necessity will be subserved and said water development hastened by immediate investigations and preliminary work in connection with the construction of the Sutherland Dam and San Vicente Dam; NOW, THEREFORE,

BE IT ORDAINED By the Common Council of The City of San Diego, as follows:

Section 1. That the sum of five thousand dollars (\$5000.00), or so much thereof as may be necessary, be, and the same is hereby set aside and appropriated out of the Reserve Fund of The City of San Diego, for the purpose only and exclusively of making investigations and performing the preliminary work for the construction of the Sutherland Dam and the conduit to San Vicente, and the San Vicente Dam and the pipe line to Lakeside, in the County of San Diego, State of California.

Section 2. This is an ordinance for the immediate preservation of the public peace, health and safety, and one of urgency, and shall take effect and be in force from and after its passage and approval.

AUDITOR'S CERTIFICATE. I Hereby Certify that the appropriation made, or indebtedness incurred, by reason of the provisions of the annexed ordinance, can be made or incurred without the violation of any of the provisions of the Charter of the City of San Diego, California.

Dated November 6, 1926.

H. L. MOODY Auditor of the City of San Diego, California By C. K. STOUT, Chf Deputy. Passed and adopted by the Common Council of the City of San Diego, California, this 8th day of November 1926, by the following vote, to-wit: AYES---Councilmen Bruschi, Heilbron, Held, Maire and Stewart. NOES---None. ABSENT---None. and signed in open session thereof by the President of said Common Council, this 8th dw

and signed in open session thereof by the President of said Common Council, this 8th day of November 1926.

JOHN L. BACON

President of the Common Council of the City of San Diego, California.

I HEREBY CERTIFY that the foregoing ordinance was by a two-thirds vote of all the members of the said Common Council, present, put on its final passage at its first reading, this 8th day of November 1926.

ALLEN H. WRIGHT City Clerk of the City of San Diego, California, and Ex-officio Clerk of the Common Council of the said City of San Diego. By FRED W. SICK Deputy.

I HEREBY APPROVE the foregoing ordinance this 12th day of November 1926. JOHN L. BACON

Mayor of the City of San Diego, California.

(SEAL) Attest:

(SEAL)

ALLEN HI WRIGHT

City Clerk of the City of San Diego, California.

By FRED W. SICK

Deputy.

I HEREBY CERTIFY that the above and foregoing is a full, true and correct copy of Ordinance No. 10758 of the Ordinances of the City of San Diego, California, as adopted by the Common Council of said City on the 28th day of November; 1926, and approved by the Mayor of said City on the 12th day of November, 1926.

> ALLEN H. WRIGHT City Clerk of the City of San Diego, California.

Deputy.

O R D I N A N C E N O. 1 O 7 5 9 AN ORDINANCE AUTHORIZING THE COMMON COUNCIL OF THE CITY OF SAN DIEGO, CALIFORNIA, TO RENEW AND EXTEND A CERTAIN LEASE WITH ROBERT L. MCKELLAR FOR CERTAIN LAND IN EX-MISSION RANCHO FOR A PERIOD OF ONE YEAR.

BE IT ORDAINED By the Common Council of The City of San Diego, California, as follows:

Section 1. That a majority of the members of the Common Council of The City of San Diego are hereby authorized to enter into a contract with Robert L. McKellar for the extension of the oil and gas lease held by him and affecting portions of Lot 32, Ex-Mission Rancho.

Section 2. Such renewal or extension shall be for a period of one year from October 12, 1926, or until October 12, 1927, and shall be in all respects upon the same terms set out in the original lease dated October 11, 1921.

Section 3. The renewal of said lease shall be endorsed upon the original lease and executed by a majority of the Common Council and Robert L. McKellar.

Section 4. This ordinance shall take effect and be in force on the thirtyfirst day from and after its passage and approval.

Passed and adopted by the Common Council of the City of San Diego, California, this 1st day of November, 1926, by the following vote, to-wit: AYES---Councilmen Bruschi, Heilbron, Held, Maire and Stewart.

NOES---None.

102

ABSENT---Nore .

and signed in open session thereof by the President of said Common Council, this 1st day of November 1926.

JOHN L. BACON

President of the Common Council of the City of San Diego, California.

I HEREBY CERTIFY that the foregoing ordinance was by a two-thirds vote of all the members of the said Common Council, present, put on its final passage at its first reading, this 1st day of November 1926.

> ALLEN H. WRIGHT City Clerk of the City of San Diego, California, and ex-officio Clerk of the Common Council of the said City of San Diego.

By Fred W. Sick,

(SEAL)

Deputy.

I HEREBY APPROVE the foregoing ordinance this 12th day of Nov. 1926. JOHN L. BACON

Mayor of the City of San Diego, California.

(SEAL) Attest: ALLEN H. WRICHT City Clerk of the City of San Diego, California. By FRED W. SICK

Deputy.

O R D I N A N C E N O. 1 O 7 6 O. AN ORDINANCE FOR THE RELIEF OF JOHN E. OHLSON

FOR THAT WHEREAS, it appears to the Common Council of the City of San Diego that John E. Ohlson on the first day of January, 1926, was the owner of Lot 25, Block 3, Normal Heights, in the City of San Diego, which said lot was then and now is vacant and unimproved; and

WHEREAS, it appears to this Common Council that by an error of a deputy City Assessor the said lot was assessed for said year 1926 for improvements thereon in the sum of \$580.00, which said improvements did not and do not exist upon the said lot; and it further appearing to this Common Council that by reason of said erroneous assessment there was levied against improvements upon said lot as a charge against said lot on the said valuation of \$580.00 the sum of \$12.99; and

It further appearing to this Common Council that the said John E. Ohlson did on the 17th day of June, 1926, pay to the City Tax Collector of said City the said tax, less 5% for payment in June, the sum of \$12.34; by reason whereof it appears that there is now in the City Treasury of the City of San Diego, justly belonging to said John E. Ohlson, the sum of \$12.34, NOW, THEREFORE,

BE IT ORDAINED, By the Common Council of the City of San Diego, as follows: Section 1. That there is hereby appropriated out of the unappropriated moneys in the General Fund of said City the sum of Twelve and 34/100 Dollars (\$12.34) for the relief and benefit of the said John E. Ohlson; and the City Auditor is hereby authorized to draw his warrant in favor of said John E. Ohlson for said sum, and the City Treasurer is authorized to pay the same.

Section 2. This ordinance shall take effect and be in force on the thirtyfirst day from and after its passage and approval.

AUDITOR'S CERTIFICATE. I Hereby Certify that the appropriation made, or indebtedness incurred, by reason of the provisions of the annexed ordinance, can be made or incurred without the violation of any of the provisions of the Charter of the City of San Diego, California.

Dated 11-1-1926.

H. L. MOODY

Auditor of the City of San Diego, California.

Passed and adopted by the Common Council of the City of San Diego, California, this 1st day of November 1926, by the following vote, to-wit: AYES---Councilmen Bruschi, Heilbron, Held, Maire and Stewart. NOES---None. ABSENT---None.

and signed in open session thereof by the President of said Common Council, this 1st day of November 1926.

L. C. MAIRE

President Pro Tempore of the Common Council of the City of San Diego, California.

I HEREBY CERTIFY that the foregoing ordinance was by a two-thirds vote of all the members of the said Common Council, present, put on its final passage at its first reading, this 1st day of November 1926.

> ALLEN H. WRIGHT City Clerk of the City of San Diego, California, and Ex-Officio Clerk of the Common Council of the said City of San Diego.

> > By FRED W. SICK, Deputy.

(SEAL)

÷.

17

n. F. S. S. I HEREBY APPROVE the foregoing ordinance this 12th day of Nov. 1926 JOHN L. BACON

Mayor of the City of San Diego, California.

103

and the second second

Deputy.

(SEAL) Attest ALLEN H. WRIGHT City Clerk of the City of San Diego, California. By FRED W. SICK,

Deputy.

ORDINANCE, NO., 10761. AN ORDINANCE FOR THE RELIEF OF THE ROMAN CATHOLIC BISHOP OF LOS ANGELES AND SAN DIEGO.

FOR THAT WHEREAS, it appears to the Common Council of the City of San Diego that the Roman Catholic Bishop, John J. Cantwell, of Los Angeles and San Diego, was on the first day of January, 1926, the owner of Lots 3 and 4, Block 44, of City Heights, in the City of San Diego; and that at all times herein mentioned the said lots were and now are improved and in use exclusively for church purposes; and

WHEREAS it further appears to this Common Council that the said Roman Catholic Bishop did for the year 1926 duly file of record his claim for exemption of said Lots 3 and 4, Block 44, City Heights, on the grounds that the lots were then in actual and exclusive use for church purposes only; and

WHEREAS, it further appears to this Common Council that by an error of a deputy in the office of the City Assessor of The City of San Diego the said lots were illegally and improperly assessed after such claim of exemption, and taxes thereon illegally levied in the amount of \$44.88 for said year 1926; and

WHEREAS if further appearing to this Common Council that the said taxes were paid by and on behalf of the said Roman Catholic Bishop on the 2d day of August, 1926, less 2% discount, in the sum of \$43.90; by reason whereof it appears that there is now in the City Treasury of the City of San Diego the sum of 343.90 which belongs to the said Roman Catholic Bishop, NOW, THEREFORE,

BE IT ORDAINED, By the Common Council of the City of San Diego, as follows:

That the sum of Forty-three and 90/100 Dollars X\$43.90) be, and the Section 1. same is hereby appropriated out of the unappropriated moneys in the General Fund of the City of San Diego for the relief and benefit of the said Roman Catholic Bishop; and the City Auditor of said City is hereby authorized and directed to draw his warrant in favor of the said Roman Catholic Bishop in the sum of \$43.90; and the City Treasurer is hereby authorized to pay the same.

Section 2. This ordinance shall take effect and be in force on the thirty-first day from and after its passage and approval.

AUDITOR'S CERTIFICATE. I Hereby Certify that the appropriation made, or indebted ness incurred, by reason of the provisions of the annexed ordinance, can be made or incurred without the violation of any of the provisions of the Charter of the City of San Diego, California.

Dated 11-1-1926.

H. L. MOODY

Auditor of the City of San Diego, California. Passed and adopted by the Common Council of the City of San Diego, California, this 1st day of November 1926, by the following vote, to-wit: AYES --- Councilmen Bruschi, Heilbron, Held, Maire and Stewart. NOES---None.

ABSENT---None.

and signed in open session thereof by the President of said Common Council, this 1st day of November 1926.

L. C. MAIRE

President Pro Tempore of the Common Council of the City of San Diego, California.

I HEREBY CERTIFY that the foregoing ordinance was by a two-thirds vote of all the members of the said Common Council, present, put on its final passage at its first reading, this 1st day of November 1926.

ALLEN H: WRIGHT

City Clerk of the City of San Diego, California, and Ex-Officid Clerk of the Common Council of the said City of San Diego. By FRED W. SICK,

(SEAL)

HEREBY APPROVE the foregoing ordinance this 12th day of Nov. 1926.

JOHN L. BACON Mayor of the City of San Diego, California.

Attest: (SEAL)

ALLEN H. WRIGHT

City Clerk of the City of San Diego, California.

By FRED W. SICK,

Deputy.

ORDINANCE NO. 10762. AN ORDINANCE FOR THE RELIEF OF PANTAGES, MILLS, SHREVE AND COMPANY.

FOR THAT WHEREAS, it is made to appear to this Common Council of the City of San Diego that said Pantages, Mills, Shreve & Company were at all times herein mentioned the owners of Lot 19, Block B and Lot 15, Block F, Resubdivision of Point Loma Heights, in the City of San Diego, California, and of North one-half measured on the east line (less road) of Pueblo Lot 193 of the Pueblo Lands of said City; and

WHEREAS, it appears to this Common Council that on the first day of January, 1926, no improvements existed upon said lots and lands; and it further appearing to this Common Council that by error of a deputy in the office of the City Assessor of the City of San Diego, there was erroheously assessed against each of said Lot 19, Block B, and Lot 15, Block F, Resubdivision of Point Loma Heights, as a valuation of improvements thereon the sum of \$830.00 for the year 1926, respectively; and against the North one-half measured on the East line (Less road) of Pueblo Lot 193 the sum of \$800.00 for improvements thereon; and it further appearing to this Common Council that a tax in the aggregate sum of 355.10 was erroneously levied against the said lots and land for the year 1926 for said erroneously assessed improvements; and

WHEREAS, it appears to this Common Council by the duly verified claim of Pantages. Mills, Shreve & Company that the said Pantages, Mills Shreve & Company did on the 25th day of June, 1926, pay said erroneously levied tax, less 5% discount for payment in June, the sum of Fifty-two and 34/100 Dollars (\$52.34); and it appearing to this Common Council that by reason thereof there is now in the City Treasury of the City of San Diego belonging to the said Pantages, Mills, Shreve & Company the sum of \$52.34 so illegally and erroneously collected, NOW, THEREFORE,

BE IT ORDAINED, By the Common Council of the City of San Diego, as follows: Section 1. That there is hereby appropriated out of the unappropriated moneys in the General Fund of said City the sum of FIFTY-TWO and 34/100 DOLLARS (352.34) for the relief and benefit of said Pantages, Mills, Shreve & Company; and the City Auditor of said City is hereby authorized and directed to dray his warrant in favor of the said Pantages, Mills, Shreve & Company for said sum, and the City Treasurer is hereby authorized to pay the same.

Section 2. This ordinance shall take effect and be in force on the thirtyfirst day from and after its passage and approval.

AUDITOR'S CERTIFICATE. I HEREBY CERTIFY that the appropriation made, or indebtedness incurred, by reason of the provisions of the annexed ordinance, can be made or incurred without the violation of any of the provisions of the Charter of the City of San Diego, California.

Dated 11-1-1926

104

(SEAL)

Auditor of the City of San Diego, California. Passed and adopted by the Common Council of the City of San Diego, California, this 1st day of November 1926, by the following vote, to-wit: AYES---Councilmen Bruschi, Heilbron, Held, Maire and Stewart NOES---None. ABSENT---None. and signed in open session thereof by the President of said Common Council, this 1st

day of November, 1926. L. C. MAIRE

President Pro Tempore of the Common Council of the City of San Diego, California. I HEREBY CERTIFY that the foregoing ordinance was by a two-thirds vote of all the members of the said Common Council, present, put on its final passage at its first reading, this 1st day of November, 1926.

> ALLEN H. WRIGHT City Clerk of the City of San Diego, California, and Ex-officio Clerk of the Common Council of the said City of San Diego. By FRED W. SICK

H. L. MOODY

Deputy. I HEREBY APPROVE the foregoing ordinance this 12th day of Nov. 1926. JOHN L. BACON

Mayor of the City of San Diego, California.

(SEAL) Attest: ALLEN H. WRIGHT City Clerk of the City of San Diego, California. By FRED W. SICK,

Deputy.

O R D I N A N C E N O. 1 O 7 6 3. AN ORDINANCE APPROPRIATING THE SUM OF \$1696.00 FROM THE GENERAL FUND OF THE CITY OF SAN DIEGO, FOR THE PURPOSE OF REBUILDING THE RANCH HOUSE ON THE FOSTER TRACT, SAN DIEGUITO.

BE IT ORDAINED By the Common Council of The City of San Diego, as follows: Section 1. That the sum of sixteen hundred ninety-six dollars (\$1696.00), gor so much thereof as may be necessary, be, and the same is hereby appropriated out of the General Fund of The City of San Diego, for the purpose only and exclusively of building a ranch house on the Foster Ranch, San Dieguito, the house formerly located thereon having been destroyed by fire.

Section 2. This ordinance shall take effect and be in force on the thirty-first day from and after its passage and approval.

AUDITOR'S CERTIFICATE. I Hereby Cértify that the appropriation made, or indebtedness incurred, by reason of the provisions of the annexed ordinance, can be made or incurred without the violation of any of the provisions of the Charter of the City of San

	Diego, California.	
	Dated 11-1-1926.	
	H. L. MOODY	
	Auditor of the City of San Diego, California.	
1911	Passed and adopted by the Common Council of the City of San Diego, California,	
	this 1st day of November, 1926, by the following vote, to-wit:	
	AYES Councilmen Bruschi, Heilbron, Held, Maire and Stewart.	
•	NOESNone.	
	ABSENTNone .	
	and signed in open session thereof by the President of said Common Council, this 1st day	
	of November 1926.	
;	JOHN L. BACON	
	President of the Common Council of the City of	
	San Diego, California.	
.2 +	I HEREBY CERTIFY that the foregoing ordinance was by a two-thirds vote of all	
	the members of the said Common Council, present, put on its final passage at its first	
	reading, this 1st day of November 1926.	
	ALLEN H. WRIGHT	
	City Clerk of the City of San Diego, California, and Ex-officio	
	Clerk of the Common Council of the said City of San Diego. (SEAL) By FRED W. SICK.	
	Deputy. I HEREBY APEROVE the foregoing ordinance this 12th day of Nov. 1926.	
ten i	JOHN L. BACON	•
· · ·	Mayor of the City of San Diego, California.	
1	(SÉAL) Attest:	
	ALLEN H. WRIGHT	
	City Clerk of the City of San Diego, California.	
	By FRED W. SICK,	
		:
	Deputy.	
12 32		

ORDINANCE NO. 10.764.

AN ORDINANCE APPROPRIATING THE SUM OF \$1973.35 FROM THE GENERAL FUND OF THE CITY OF SAN DIEGO, FOR THE PURPOSE OF PAYING GEORGE R. DALEY FOR PATCHING PAVEMENT ON THE STREETS OF THE CITY OF SAN DIEGO.

BE IT ORDAINED By the Common Council of The City of San Diego, as follows: Section 1. That the sum of one thousand nine hundred seventy-three and 35/100 dollars (\$1973.35) be, and the same is hereby set aside and appropriated out of the General Fund of The City of San Diego, for the purpose only and exclusively of paying George R. Daley for patching pavement on the streets of The City of San Diego.

Section 2. This ordinance shall take effect and be in force on the thirty-first day from and after its passage and approval.

AUDITOR'S CERTIFICATE. I Hereby Certify that the appropriation made, or indebtedness incurred, by reason of the provisions of the annexed ordinance, can be made or incurred without the violation of any of the provisions of the Charter of the City of San Diego, California.

Dated 11-1-1926.

H. L. MOODY

105

÷1.

',...

÷.

Auditor of the City of San Diego, California. Passed and adopted by the Common Council of the City of San Diego, California, this 1st day of November, 1926, by the following vote, to-wit: AYES---Councilmen Bruschi, Heilbron, Held, Maire and Stewart. NOES---None.

ABSENT---None.

and signed in open session thereof by the President of said Common Council, this 1st day of November 1926.

JOHN L. BACON

President of the Common Council of the City of San Diego, California.

I HEREBY CERTIFY that the foregoing ordinance was by a two-thirds vote of all the members of the said Common Council, present, put on its final passage at its first reading, this 1st day of November 1926.

ALLEN H. WRIGHT

City Clerk of the City of San Diego, California, and Ex-officio Clerk of the Common Council of the said City of San Diego. By FRED W. SICK

(SEAL)

Deputy. I HEREBY APPROVE the foregoing ordinance this 12th day of Nov. 1926. JOHN L. BACON

Mayor of the City of San Diego, Galifornia.

(SEAL) Attest: ALLEN H. WRIGHT City Clerk of the City of San Diego, California. By FRED W. SICK

Deputy.

I HEREBY CERTIFY that the above and foregoing is a full, true and correct copy of Ordinances Nos. 10759, 10760, 10761, 10762, 10763 and 10764 of the Ordinances of the City of San Diego, California, as adopted by the Common Council of said City on the 1st day of November, 1926, and approved by the Mayor of said City on the 12th day of November, 1926.

ALLEN H. WRIGHT City Clerk of the City of San Diego, California. Deputy.

O R D I N A N C E N O. 1 O 7 6 5. AN ORDINANCE ESTABLISHING THE GRADE OF THE ALLEY IN BLOCK M, UNIVERSITY HEIGHTS SUBDIVISION OF PUEBLO LOT 1113, IN THE CITY OF SAN DIEGO, CALIFORNIA, BETWEEN THE NORTHERLY LINE OF COLLIER STREET AND THE SOUTHERLY LINE OF COPLEY AVENUE.

BE IT ORDAINED By the Common Council, of the City of San Diego, California, as follows: Section 1. That the grade of the Alley in Block M, University Heights Subdivision of Pueblo Lot 1113, in the City of San Diego, California, between the northerly line of Collier Street and the southerly line of Copley Avenue, be, and the same is hereby established as follows:

At the intersection of the westerly line of said alley with the northerly line of Collier Avenue, establish the grade at 390.58 feet; at the intersection of the easterly line of said alley with the northerly line of Collier Avenue, at 390.99 feet.

At a point on the easterly line of said alley distant 40 feet northerly from the northerly line of Collier Avenue at392.80 feet; at a point on the easterly line of said alley distant 220 feet northerly from the last named point, at 394.00 feet.

At a point on the westerly line of said alley distant 40 feet northerly from the northerly line of Collier Avenue, establish the grade at 392.60 feet; at a point on the westerly line of said alley distant 220 feet northerly from the last named point, at 394.00 feet.

At the intersection of the westerly line of said alley with the southerly line of Copley Avenue, establish the grade at 392.88 feet; at the intersection of the easterly line of said alley with the southerly line of Copley Avenue, at 392.91 feet.

Section 2. And the grades of said alley between the points hereinbefore mentioned shall have a uniform ascent and descent; all of said grade elevations to be above the datum line of levels as fixed by Ordinance No. 3950 of the Ordinances of said City.

Section 3. This Ordinance shall take effect and be in force immediately upon its passage and approval.

Passed and adopted by the Common Council of the City of San Diego, California, this 8th day of November, 1926, by the following vote, to-wit: AYES---Councilmen Bruschi, Heilbron, Held, Maire and Stewart.

NOES---Nore .

ABSENT---None.

and signed in open session thereof by the President of said Common Council, this 8th day of November 1926.

President of the Common Council of the City of San Diego, California. I HEREBY CERTIFY that the foregoing ordinance was by a two-thirds vote of all the members of the said Common Council, present, put on its final passage at its first reading, this 8th day of November 1926. ALLEN H. WRIGHT

City Clerk of the City of San Diego, California, and Ex-officio Clerk of the Common Council of the said City of San Diego. By FRED W. SICK

Deputy.

JOHN L. BACON

(SEAL)

106

I HEREBY APPROVE the foregoing ordinance this 12th day of Nov. 1926. JOHN L. BACON Mayor of the City of San Diego, California.

(SEAL) Attest: ALLEN H. WRIGHT City Clerk of the City of San Diego, Galifornia. By FRED W. SICK,

De put y•

O R D I N A N C E N O. 10766. AN ORDINANCE ESTABLISHING THE GRADE OF THE ALLEY IN BLOCK 110, REED AND SWAYNE'S CENTRAL PARK ADDITION, IN THE CITY OF SAN DIEGO CALIFORNIA BETWEEN THE WESTERLY LINE OF 32ND STREET AND THE EASTERLY LINE OF 31ST STREET.

BE IT ORDAINED by the Common Council, of the City of San Diego, California, as follows:

Section 1. That the grade of the Alley in Block 110, Reed and Swayne's Central Park Addition, in the City of San Diego, California, between the westerly line of 32nd Street and the easterly line of 31st Street, be and the same is hereby established as follows:

At the intersection of the southerly line of said alley with the westerly line of 32nd Street, establish the grade at 82.51 feet; at the intersection of the northerly line of said alley with the westerly line of 32nd Street at 82.33 feet.

At a point on the northerly line of said alley distant 50 feet westerly from the westerly line of 32nd Street, establish the grade at 83.00 feet; at a point on the northerly line of said alley distant 110 feet westerly from the last named point, at 81.10 feet; at a point on the northerly line of said alley distant 140 feet westerly from the last named point, at 80.10 feet; at a point on the northerly line of said alley distant 120 feet westerly from the last named point, at 77.80 feet.

At a point on the southerly line of said alley distant 50 feet westerly from the westerly line of 52nd Street, establish the grade at 83.00 feet; at a point on the southerly line of said alley distant 110 feet westerly from the last named point, at 81.30 feet; at a point on the southerly line of said alley distant 140 feet westerly from the last named point, at 80.30 feet; at a point on the southerly line of said alley distant 120 feet westerly from the last named point, at 78.00 feet.

At the intersection of the southerly line of said alley with the easterly line of 31st Street, establish the grade at 77.30 feet; at the intersection of the northerly line of said alley with the easterly line of 31st Street, at 77.20 feet.

Section 2. And the grades of said alley between the points hereinbefore mentioned shall have acuniform ascent and descent; all of said grade elevations to be above the datum line of levels as fixed by Ordinance No. 3950 of the Ordinances of said City. Section 3. This Ordinance shall take effect and be in force immediately upon

its passage and approval. Passed and adopted by the Common Council of the City of San Diego, California,

this 8th day of November 1926, by the following vote, to-wit:

AYES --- Councilmen Bruschi, Heilbron, Held, Maire and Stewart.

NOES--- None.

ABSENT---None.

and signed in open session thereof by the President of said Common Council, this 8th day of November 1926.

JOHN L. BACON

President of the Common Council of the City of San Diego, California.

I HEREBY CERTIFY that the foregoing ordinance was by a two-thirds vote of all the members of the said Common Council, present, put on its final passage at its first.

	ALLEN H. WRIGHT
	City Clerk of the City of San Diego, California, and Ex-Offici
	Clerk of the Common Council of the said City of San Diego.
(SEAL)	By FRED W. SICK,
	Deputy.
I HEREBY APPROV	E the foregoing ordinance this 12th day of Nov. 1926. JOHN L. BACON
(SEAL) Attest:	Mayor of the City of San Diego, California.
ALLEN H. WRICH'	
City Clerk of the City c	f San Diego, California.
By FRED W. SICH	
	Deputy.
	ORDINANCE NO. 100767.
AN OF	DINANCE ESTABLISHING THE GRADE OF THE ALLEY IN BLOCK
46, C	ITY HEIGHTS IN THE CITY OF SAN DIEGO CALIFORNIA BETWEEN
	ORTH LINE OF UNIVERSITY AND THE SOUTH LINE OF POLK
AVENU	
	hy the Common Council, of the City of San Diego, California,
as follows:	
Section 1. Th	at the grade of the alley in Block 46, City Heights, in the City
	, between the north line of University Avenue and the south line ne same is hereby established as follows:

107

At the intersection of the west line of said alley and the north line of University Avenue, establish the grade at 360.10 feet; at the intersection of the east line of said alley and the north line of University Avenue, at 359.90 feet.

At a point on the east line of said alley distant 190.00 feet north of the north line of University Avenue, establish the grade at 360.70 feet.

At a point on the west line of said alley distant 190 feet north of the north line of University Avenue, establish the grade at 360.80 feet. At the intersection of the east line of said alley and the south line of Polk

Avenue establish the grade at 359.30 feet; at the intersection of the west line of said alley and the south line of Polk Avenue establish the grade at 359.40 feet. Section 2. And the grades of said alley between the points hereinbefore mentioned

Section 2. And the grades of said alley between the points hereinbefore mentioned shall have a uniform ascent and descent; all of said grade elevations to be above the datum line of levels as fixed by Ordinance No.3950 of the Ordinances of said City.

Section 3. This Ordinance shall take effect and be in force immediately upon its passage and approval.

Passed and adopted by the Common Council of the City of San Diego, California, this 8th day of November 1926, by the following vote, to-wit: AYES---Councilmen Bruschi, Heilbron, Held, Maire and Stewart. NOES---None.

ABSENT---None.

and signed in open session thereof by the President of said Common Council, this 8th day of November 1926.

JOHN L. BACON

President of the Common Council of the City of San Diego, California.

I HEREBY CERTIFY that the foregoing ordinance was by a two-thirds vote of all the members of the said Common Council, present, put on its final passage at its first reading, this 8th day of November 1926.

> ALLEN H. WRIGHT City Clerk of the City of San Diego, California, and Ex-Officio Clerk of the Common Council of the said City of San Diego. By FRED W. SICK

(SEAL) ·

Deputy.

I HEREBY APPROVE the foregoing ordinance this 12th day of Nov. 1926. JOHN L. BACON

Mayor of the City of San Diego, California.

(SEAL) Attest

ALLEN H. WRIGHT City Clerk of the City of San Diego, California.

By FRED W. SICK

Deputy.

O R D I N A N C E N O. 1 O 7 6 8. AN ORDINANCE ESTABLISHING THE GRADE OF THE ALLEY IN BLOCK 213, UNIVERSITY HEICHTS, IN THE CITY OF SAN DIEGO, CALIF-

ORNIA, BETWEEN THE WESTERLY LINE OF VERMONT STREET AND THE

EASTERLY LINE OF TENTH STREET.

BE IT ORDAINED, by the Common Council, of the City of San Diego, California, as follows:

Section 1. That the grade of the Alley in Block 213, University Heights between the westerly line of Vermont Street and the easterly line of Tenth Street, be and the same is hereby established as follows:

At the intersection of the southerly line of said alley with the westerly line of Vermont Street, establish the grade at 288.35 feet; at the intersection of the northerly mine of said alley with the westerly line of Vermont Street, at 288.57 feet.

At a point on the northerly line of said alley distant 280 feet westerly from the westerly line of Vermont Street, establish the grade at 282.87 feet; at a point on the northerly line of said alley distant 50 feet westerly from the last named point, at 280.70 feet.

At a point on the southerly line of said alley distant 280 feet westerly from the westerly line of Vermont Street establish the grade at 283.01 feet; at a point on the southerly line of said alley distant 50 feet westerly from the last named point, at 280.80 feet.At the intersection of the southerly line of said alley with the easterly line of 10th Street establish the grade at 279.19 feet; at the intersection of the northerly line of said alley with the easterly line of 10th Street, at 278.79 feet.

Section 2. And the grades of said alley between the points hereinbefore mentioned shall have a uniform ascent and descent; all of said grade elevations to be above the datum line of levels as fixed by Ordinance No. 3950 of the Ordinances of said City. Section 3. This Ordinance shall take effect and be in force immediately upon its passage and approval. Passed and adopted by the Common Council of the City of San Diego, California, this 8th day of November 1926, by the following vote, to-wit: AYES --- Councilmen Bruschi, Heilbron, Held, Maire and Stewart. NOES---None. ABSENT --- None . and signed in open session thereof by the President of said Common Council, this 8th day of November 1926. JOHN L. BACON President of the Common Council of the City of San Diego, California. I HEREBY CERTIFY that the foregoing ordinance was by a two-thirds vote of all the members of the said Common Council, present, put on its final passage at its first reading, this 8th day of November 1926. ALLEN H. WRIGHT City Clerk of the City of San Diego, California, and Ex-officio Clerk of the Common Council of the said City of San Diego. (SEAL) By FRED W. SICK, Deputy. I HEREBY APPROVE the foregoing ordinance this 12th day of Nov. 1926. JOHN L. BACON Mayor of the City of San Diego, California. (SEAL) Attest ALLEN H. WRIGHT City Clerk of the City of San Diego, California. By FRED W. SICK, Deputy.

O R D I N A N C E N C. 1 O 7 6 9. AN ORDINAMCE APPROPRIATING THE SUM OF \$2000.00 FROM THE WATER DEPRECIATION FUND FOR THE PURPOSE OF REPLACING DERPRCIATED WATER MAINS IN 30TH STREET, 31ST STREET AND ADAMS AVENUE.

BE IT ORDAINED, By the Common Council of the City of San Diego, as follows: Section 1. That the sum of Twelve Hundred Dollars (\$1200.00) or so much thereof as may be necessary, be, and the same is hereby set aside and appropriated out of the Water Depreciation Fund for the purpose only and exclusively of replacing depreciated water mains in 30TH STREET, between G Street and K Street, in the City of San Diego. Section 2. That the sum of Five Hundred Dollars (\$500.00), or so much thereof

as may be necessary, be, and the same is hereby set aside and appropriated out of the Water Depreciation Fund for the purpose only and exclusively of renewing depreciated water mains in 31st Street, between B Street and Beech Street, in the City of San Diego.

Section 3. That the sum of Three Hundred Dollars (\$300.00), or so much thereof as may be necessary, be, and the same is hereby set aside and appropriated out of the Water Depreciation Fund for the purpose only and exclusively of replacing depreciated water mains in ADAMS AVENUE, between North Avenue and Campus Avenue, in the City of San Diego.

Section 4. This ordinance shall take effect and be in force on the thirtyfirst day from and after its passage and approval.

AUDITOR'S CERTIFICATE. I Hereby Certify that the appropriation made, or indebtedness incurred, by reason of the provisions of the annexed ordinance, can be made or incurred without the violation of any of the provisions of the Charter of the City of San Diego, California.

Bated November 8, 1926.

H. L. MOODY

Auditor of the City of San Diego, California By C. K. STOUT, Chief Deputy.

Passed and adopted by the Common Council of the City of San Diego, California, this 8th day of November, 1926, by the following vote, to-wit: AYES---Councilmen Bruschi, Heilbron, Held, Maire and Stewart. NCES---None.

ABSENT---None.

(SEAL)

108

and signed in open session thereof by the President of said Common Council, this 8th day of November 1926.

JCHN L. BACON

President of the Common Council of the City of San Diego, California.

I HEREBY CERTIFY that the foregoing ordinance was by a two-thirds vote of all the members of the said Common Council, present, put on its final passage at its first reading, this 8th day of November, 1926.

ALLEN H. WRIGHT City Clerk of the City of San Diego, California, and Ex-officio

Clerk of the Common Council of the said City of San Diego. By FRED W. SICK

Deputy.

I HEREBY APPROVE the foregoing ordinance this 12th day of Nov. 1926. JOHN L. BACO N

Mayor of the City of San Diego, California.

(SEAL) Atlest: ALLEN H. WRIGHT City Clerk of the City of San Diego, California. By FRED W. SICK,

Deputy.

O R D I N A N C E N O. 1 O 7 7 O. AN ORDINANCE APPROPRIATING THE SUM OF \$4000.00 FROM THE GENERAL FUND OF THE CITY OF SAN DIEGO, FOR THE PURPOSE OF PAYING THE STATE AND COUNTY TAXES ON THE SAN DIEGUITO WATER SYSTEM

BE IT ORDAINED By the Common Council of the City of San Diego, as follows: Section 1. That the sum of four thousand dollars (\$4000.00), or so much thereof as may be necessary, be, and the same is hereby set aside and appropriated out of the General Fund of The City of San Diego, for the purpose only and exclusively of paying the State and County taxes on the San Dieguito Water System. Section 2. This ordinance shall take effect and be in force on the thirty-first day from and after its passage and approval. AUDITOR'S CERTIFICATE. I Hereby Certify that the appropriation made, or indebtedness incurred, by reason of the provisions of the annexed ordinance, can be made or incurred without the violation of any of the provisions of the Charter of the City of San Diego, California. Dated 11-10-1926 H. L. MOODY Auditor-of the City of San Diego, California. Passed and adopted by the Common Council of the City of San Diego, California, this 8th day of November, 1926, by the following vote, to-wit: AYES --- Councilmen Bruschi, Heilbron, Held, Maire and Stewart. NCES --- None . ABSENT---None. and signed in open session thereof by the President of said Common Council, this 8th day of November 1926. JOHN L. BACON President of the Common Council of the City of San Die go, California. I HEREBY CERTIFY that the foregoing ordinance was by a two-thirds vote of all the members of the said Common Council, present, put on its final passage at its first reading this 8th day of November, 1926. ALLEN H. WRICHT City Clerk of the City of San Diego, California, and Ex-officio Clerk of the Common Council of the said City of San Diego. By FRED W. SICK, (SEAL) Deputy

I HEREBY APPROVE the foregoing ordinance this 12th day of Nov. 1926. JOHN L. BACON

(SEAL) Attest: ALLEN H. WRIGHT City Clerk of the City of San Diego, California. By FRED W. SICK

Deputy.

O R D I N A N C E N O. 1 O 7 7 1. AN ORDINANCE AUTHORIZING PURCHASE IN THE OPEN MARKET, WITHOUT ADVERTISING FOR BIDS, OF 1500 FEET OF LEAD COVERED CABLE; AND APPROPRIATING THE SUM OF \$900.00 FROM SERIES A, ITEM 983, FIRE DEPARTMENT FUND.

BE IT ORDAINED, By the Common Council of the City of San Diego, as follows: Section 1. That the Superintendent of Streets be, and he is hereby authorized and directed to purchase in the open market without advertising for bids 1500 feet of lead covered cable.

Section 2. That the sum of Nine Hundred Dollars (\$900.00), or so much thereof as may be necessary, be, and the same is hereby set aside and appropriated out of Series A, Item 983, Fire Department Fund, for the purpose only and exclusively of purchasing 1500 feet of lead covered cable, the purchase of which is hereinabove authorized.

Section 3. This ordinance shall take effect and be in force on the thirty-first day from and after its passage and approval.

AUDITOR'S CERTIFICATE. I Hereby Certify that the appropriation made, or indebtedness incurred, by reason of the provisions of the annexed ordinance, can be made or incurred without the violation of any of the provisions of the Charter of the City of San Diego, California.

Dated 11-10-1926.

H. L. MOODY

Auditor of the City of San Diego, California. Passed and adopted by the Common Council of the City of San Diego, California, this 8th day of November 1926, by the following vote, to-wit: AYES---Councilmen Bruschi, Heilbron, Held, Maire and Stewart NOES---None.

ABSENT---None.

• •

and signed in open session thereof by the President of said Common Council, this 8th day of November 1926.

JOHN L. BACON

President of the Common Council of the City of San Diego, California.

I HEREBY CERTIFY that the foregoing ordinance was by a dwo-thirds vote of all the members of the said Common Council, present, put on its final passage at its first reading, this 8th day of November 1926.

ALLEN H. WRIGHT

City Clerk of the City of San Diego, California, and Ex-officio Clerk of the Common Council of the said City of San Diego.

(SEAL)

Deputy.

I HEREBY APPROVE the foregoing ordinance this 12th day of Nov. 1926. JOHN L. BACON

Mayor of the City of San Diego, California.

By FRED W. SICK

(SEAL) Attest: ALLEN H. WRIGHT

City Clerk of the City of San Diego, California By FRED W. SICK,

Deputy.

I HEREBY CERTIFY that the above and foregoing is a full, true and correct copy of Ordinances Nos. 10765, 10766, 10767, 10768, 10769, 10770, 10771 of the Ordinances of the City of San Diego, California, as adopted by the Common Council of said City on the 8th day of November, 1926, and approved by the Mayor of said City on the 12th day of November, 1926.

ALLEN H. WRIGHT

City Clerk of the City of San Diego, California.

Deputy

ORDINANCE NO. 10/772.

AN ORDINANCE CHANGING THE NAME OF A PORTION OF WARD ROAD,

IN THE CITY OF SAN DIEGO, CALIFORNIA, TO 38TH STREET.

BE IT ORDAINED, by the Common Council, of the City of San Diego, California, as follows:

Section 1. That the portion of Ward Road lying between the southerly line of Edna Place and the northerly line of the County Highway, known as Route 3, Division 3, as said northerly line exists southerly of Lot 201, Normal Heights, be, and the same is hereby changed to 38th Street.

Section 2. That all ordinances and parts of ordinances in conflict with the provisions of this ordinance, be, and the same are hereby repealed.

Section 3. This ordinance shall take effect and be in force immediately upon its passage and approval.

Passed and adopted by the Common Council of the City of San Diego, California, this 15th day of November 1926, by the following vote, to-wit: AYES---Councilmen Bruschi, Heilbron, Held, Maire and Stewart.

NOES---None.

× .

:

÷

. '

· · ;

. 1 :

ABSENT---None.

and signed in open session thereof by the President of said Common Council, this 15th day of November 1926.

JOHN L. BACON

President of the Common Council of the City of San Diego, Galifornia.

I HEREBY CERTIFY that the foregoing ordinance was by a two-thirds vote of all the members of the said Common Council, present, put on its final passage at its first reading, this 15th day of November, 1926. ALLEN H. WRIGHT City Clerk of the City of San Diego, California, and Ex-officio Clerk of the Common Council of the said City of San Diego. (SEAL) By FRED W. SICK, Deputy. I HEREBY APPROVE the foregoing ordinance this 17th day of Nov. 1926 JOHN L. BACON Mayor of the City of San Diego, California. Attest: (SEAL) ALLEN H. WRIGHT City Clerk of the City of San Diego, California By FRED W. SICK, Deputy. O R'D I N'A N C E' NO. 10773. AN ORDINANCE AUTHORIZING THE PURCHASE IN THE OPEN MARKET, WITHOUT ADVERTISING FOR BIDS, OF ONE SEAGRAVE CENTRIFUGAL 350 G.P.M. "BOOSTER" PUMP, COMPLETE, AND APPROPRIATING THE. SUM OF \$1950.00 FROM THE FIRE DEPARTMENT FUND IN PAYMENT THEREOF. BE IT ORDAINED By the Common Council of The City of San Diego, as follows: Section 1. That the Superintendent of the Purchasing Department of The City of San Diego be, and he is hereby authorized and directed to purchase in the open market, without advertising for bids, one (1) Seagrave Centrifugal 350 G. P. M. "Booster" pump, complete, with pump transmission assembly, compound pressure gauge with couplings, suction hose, troughs and brackets for installation on Seagrave apparatus, for the use of the Fire Department of said City. Section 2. That the sum of nineteen hundred fifty dollars (\$1950.00) or so much thereof as may be necessary, be, and the same is hereby set aside and appropriated out of Item A-92, Fire Department Fund, as provided by Ordinance No. 10231, in payment of said pump and equipment, the purchase of which is hereinabove authorized. Section 3. This ordinance shall take effect and be in force on the thirtyfirst day from and after its passage and approval. AUDITOR'S CERTIFICATE. I Hereby Certify that the appropriation made, or indebtedness incurred, by reason of the provisions of the annexed ordinance, can be made or incurred without the violation of any of the provisions of the Charter of the City of San Diego, California. Dated 11-15-1926. H. L. MOODY Auditor of the City of San Diego, California. Passed and adopted by the Common Council of the City of San Diego, California, this 15th day of November, 1926, by the following vote, to-wit: AYES --- Councilmen Bruschi, Heilbron, Held, Maire and Stewart. NOES---None. ABSENT --- None. and signed in open session thereof by the President of said Common Council, this 15th day of November 1926. JOHN L. BACON President of the Common Council of the City of San Diego, California. I HEREBY CERTIFY that the foregoing ordinance was by a two-thirds vote of all the members of the said Common Council, present, put on its final passage at its first reading, this 15th day of November, 1926. ALLEN H. WRIGHT City Clerk of the City of San Diego, California, and Ex-officio Clerk of the Common Council of the said City of San Diego. (SEAL) By FRED W. SICK Deputy.

I HEREBY APPROVE the foregoing ordinance this 17th day of November 1926. JOHN L. BACON

Mayor of the City of San Diego, California.

(SEAL) Attest: Allen H. Wright

City Clerk of the City of San Diego, California. By FRED W. SICK,

Deputy.

O R D I N A N C E N O. 10774. AN ORDINANCE APPROPRIATING THE SUM OF \$312.96 FROM THE EL CAPITAN DAM BOND FUND IN PAYMENT OF ENGINEERING SERVICES RENDERED BY J. B. LIPPINCOTT.

BE IT ORDAINED By the Common Council of The City of San Diego, as follows: Section 1. That the sum of three hundred twelve and 96/100 dollars (\$312.96) be, and the same is hereby set aside and appropriated out of the El Capitan Dam Bond Fund in payment of engineering services rendered by J. B. Lippincott in connection with the construction of the El Capitan Pipe Line.

Section 2. This ordinance shall take effect and be in force on the thirtyfirst day from and after its passage and approval.

AUDITOR'S CERTIFICATE. I Hereby Certify that the appropriation made, or indebtedness incurred, by reason of the provisions of the annexed ordinance, can be made or incurred without the violation of any of the provisions of the Charter of the City of San Diego, California.

Dated Nov. 15, 1926.

H. L. MOODY

Auditor of the City of San Diego, California.

By C. K. STOUT, Chief Deputy.

,

į.,

Passed and adopted by the Common Council of the City of San Diego, California, this 15th day of November 1926, by the following vote, to-wit: AYES---Councilmen Bruschi, Heilbron, Held, Maire and Stewart. NOES--None ABSENT--None

and signed in open session thereof by the President of said Common Council, this 15th day of November 1926. JOHN L. BACON

President of the Common Council of the City of San Diego, California. I HEREBY CERTIFY that the foregoing ordinance was by a two-thirds vote of all the members of the said Common Council, present, put on its final passage at its first reading, this 15th day of November 1926.

> ALLEN H. WRICHT City Clerk of the City of San Diego, California, and Ex-officio

> > By FRED W. SICK

Clerk of the Common Council of the said City of San Diego.

(SEAL)

Deputy. I HEREBY APPROVE the foregoing ordinance this 17th day of November 1926. JOHN L. BACON Mayor of the City of San Diego, California.

(SEAL) Attest: ALLEN H. WRIGHT

City Clerk of the City of San Diego, California By FRED W. SICK Deputy.

> OLR D I N A N C E N O. 1 O 7 7 5 AN ORDINANCE APPROPRIATING THE SUM OF \$1000.00 FROM THE WATER DEPRECIATION FUND FOR THE PURPOSE OF REPLACINGG DEPRECIATED WATER MAINS IN ALLEY IN BLOCK 48, CITY HEIGHTS, AND PORTION OF 31ST STREET.

BE IT ORDAINED, By the Common Council of the City of San Diego, as follows: Section 1. That the sum of Four Hundred Dollars (\$400.00), or so much thereof as may be necessary, be, and the same is hereby set aside and appropriated out of the Water Depreciation Fund for the purpose only and exclusively of replacing depreciated water mains in the Alley in Block 48, City Heights, in the City of San Diego.

Section 2. That the sum of Six Hundred Dollars (\$600.00), or so much thereof as may be necessary, be, and the same is hereby set aside and appropriated out of the Water Depreciation Fund for the purpose only and exclusively of replacing depreciated water mains in 31st Street, between A Street and B Street, in the City of San Diego.

Section 3. This ordinance shall take effect and be in force on the thirty-first day from and after its passage and approval.

AUDITOR'S CERTIFICATE. I Hereby Certify that the appropriation made, or indebtedness incurred, by reason of the provisions of the annexed ordinance, can be made or incurred without the violation of any of the provisions of the Charter of the City of San Diego, California.

Dated Nov. 15, 1926.

H. L. MOCDY Auditor of the City of San Diego, California. By C. K. STOUT, Chief Deputy. Passed and adopted by the Common Council of the City of San Diego, California, this 15th day of November 1926, by the following vote, to-wit: AYES---Councilmen Bruschi, Heilbron, Held, Maire and Stewart. NOES---None. ABSENT---None.

and signed in open session thereof by the President of said Common Council, this 15th day of November 1926.

JOHN L. BACON

President of the Common Council of the City of San Diego, California.

I HEREBY CERTIFY that the foregoing ordinance was by a two-thirds vote of all the members of the said Common Council, present, put on its final passage at its first reading, this 15th day of November 1926.

ALLEN H. WRIGHT

By FRED W. SICK

City Clerk of the City of San Diego, California, and Ex-Officio Clerk of the Common Council of the said City of San Diego.

(SEAL)

1 . .

.

.

I HEREBY APPROVE the foregoing ordinance this 17th day of November 1926.

JOHN L. BACON

Mayor of the City of San Diego, California.

÷

(SEAL) Attest: ALLEN H. WRIGHT

City Clerk of the City of San Diego, California.

By FRED W. SICK

Deputy.

O R D I N A N C E N O. 1 O 7 7 6. AN ORDINANCE CREATING A TRAFFIC COMMISSION OF THE CITY OF SAN DIEGO, CALIFORNIA.

BE IT ORDAINED By the Common Council of The City of San Diego, as follows: Section 1. That there be, and there is hereby created a Traffic Commission of The City of San Diego. Said Commission shall be composed of five (5) members, consisting of the Mayor, one (1) member of the Common Council, the City Manager of Operation, the Superintendent of the Fire Department, and the Chief of Police. Said Commissioners shall hold office for the term of two (2) years without pay.

Section 2. Said Traffic Commission shall meet once a week, and it shall be the duty of such Traffic Commission to advise the Common Council in all problems relating to the control and supervision of tratfic on the streets of The City of San Diego; to recommend necessary legislation to cure evils resulting in conditions in traffic on said streets of said City, and to investigate and report in writing to the Common Council traffic problems and suggestions for eliminating danger to the people of The City of San Diego caused by congested traffic. All complaints, communications, suggestions and proposed legislative matters relating to the handling of traffic on the streets of The City of 112 San Diego shall be first referred to the Traffic Commission, whose duty it shall be to investigate the same and report to the Common Council in writing the recommendations of said Commission. Section 3. Each member of the Traffic Commission shall be invested with police power, and shall be appointed a special police officer of The City of San Diego to serve without pay; said appointments to be made by the Common Council. Section 4. This ordinance shall take effect and be in force on the thirtyfirst day from and after its passage and approval. Passed and adopted by the Common Council of the City of San Diego, California, this 15th day of November 1926, by the following vote, to-wit: AYES --- Councilmen Bruschi, Heilbron, Held, Maire and Stewart NOES---None. ABSENT---None. and signed in open session thereof by the President of said Common Council, this 15th day of November 1926. JOHN L. BACON President of the Common Council of the City of San Diego, California. I HEREBY CERTIFY that the foregoing ordinance was by a two-thirds vote of all the members of the said Common Council, present, put on its final passage at its first reading, this 15th day of November 1926. ALLEN H. WRIGHT City Clerk of the City of San Diego, California, and Ex-officio Clerk of the Common Council of the said City of San Diego. (SEAL) By FRED W. SICK, Deputy I HEREBY APPROVE the foregoing ordinance this 17th day of November 1926. JOHN L. BACON Mayor of the City of San Diego, California. (SEAL) Attest: ALLEN H. WRIGHT City Clerk of the City of San Diego, California. By FRED W.SICK, Deputy. I HEREBY CERTIFY that the above and foregoing is a full, true and correct copy of Ordinances Nos. 10772, 10773, 10774, 10775 and 10776 of the Ordinances of the City of San Diego, California, as adopted by the Common Council of said City on the 15th day of November, 1926, and approved by the Mayor of said City on the 17th day of November, 1926. ALLEN H. WRIGHT City Clerk of the City of San Diego, California. / Deputy NO. ORDINANCE NO. 10777. AN ORDINANCE ESTABLISHING THE WIDTH OF THE SIDEWALKS ON BOTH SIDES OF COLUMBIA STREET, IN THE CITY OF SAN DIEGO, CALIFORNIA, BETWEEN THE NORTHERLY LINE OF KALMIA STREET AND THE SOUTHERLY LINE OF MAPLE STREET: ON BOTH SIDES OF LAUREL STREET, IN THE CITY OF SAN DIEGO, CALIFORNIA, BE-TWEEN THE EASTERLY LINE OF INDIA STREET AND THE WESTERLY LINE OF STATE STREET, THE RADII OF THE RETURNS AT THE INTERSECTION OF LAUREL STREET WITH COLUMBIA STREET: AT THE NORTHEASTERLY AND SOUTHEASTERLY CORNERS OF THE INTER-SECTION OF LAUREL STREET WITH INDIA STREET: AT THE NORTH-WESTERLY AND SOUTHWESTERLY CORNERS OF THE INTERSECTION OF LAUREL STREET WITH STATE STREET: AT THE SOUTHEASTERLY AND SOUTHWESTERLY CORNERS OF THE INTERSECTION OF COLUMBIA STREET WITH MAPLE STREET: AND THE NORTHEASTERLY AND NORTHWESTERLY CORNERS OF THE INTERSECTION OF COLUMBIA STREET WITH KALMIA STREET. BE IT ORDAINED, by the Common Council, of the City of San Diego, California, as follows: Section 1. That the width of the sidewalks on both sides of Columbia Street, in the City of San Diego, California, between the northerly line of Kalmia Street and the southerly line of Maple Street is hereby established at 12.00 feet. Section 2. That the width of the sidewalks on both sides of Laurel Street, in

the City of San Diego, California, between the easterly line of India Street and the westerly line of State Street, is hereby established at 14.00 feet.

Section 3. That the radii of the returns at the intersection of Laurel Street with Columbia Street; at the northeasterly and southeasterly corners of the intersection of Laurel Street with India Street; at the northwesterly and southwesterly corners of the intersection of Laurel Street with State Street; at the southeasterly and southwesterly corners of the intersection of Columbia Street with Maple Street; and at the northeasterly and northwesterly corners of the intersection of Columbia Street with Kalmia Street; are hereby established at 10.00 feet.

Section 4. That all Ordinances and parts of ordinances in conflict with the provisions of this ordinance be, and the same are hereby repealed.

Section 5. This ordinance shall take effect and be in force immediately upon its passage and approval.

Passed and adopted by the Common Council of the City of San Diego, California, this 22d day of November 1926, by the following vote, to-wit:

AYES --- Councilmen Bruschi, Held, Maire, and Stewart.

NOES---None.

ABSENT---Councilman Heilbron

and signed in open session thereof by the President of said Common Council, this 22d day of November 1926.

JOHN L. BACON

President of the Common Council of the City of

San Diego, California

I HEREBY CERTIFY that the foregoing ordinance was by a two-thirds vote of all the members of the said Common Council, present, put on its final passage at its firstreading, this 22d day of November 1926.

ALLEN H. WRICHT City Clerk of the City of San Diego, California, and Ex-officio Clerk of the Common Council of the said City of San Diego. By FRED W. SICK

(SEAL)

I HEREBY APPROVE the foregoing ordinance this 22d day of November 1926. JOHN L. BACON

Mayor of the City of San Diego, California.

Deputy.

(SEAL) Attest: ALLEN H. WRIGHT

City Clerk of the City of San Diego, California. By FRED W. SICK Deputy.

> O R D I N A N C E NO. 10778 AN ORDINANCE ANNEXING CERTAIN TERRITORY KNOWN AS LA MESA COLONY TO THE CITY OF SAN DIEGO, CALIFORNIA.

WHEREAS, on the 3rd day of September, 1926, a petition was filed with the Common Council of The City of San Diego, asking that said The City of San Diego annex to said City certain territory described in said petition, and designated as La Mesa Colony; and

WHEREAS, said petition contained the names of one-fourth of the qualified electors residing within the territory described in said petition, as shown by the registration of voters of the County of San Diego, in which said territory is situate, as required by Section 2 of the Annexation Act of 1913; and

WHEREAS, pursuant to the terms and provisions of said Annexation Act of 1913, the Common Council at a regular meeting held September 20th, 1926, adopted an Ordinance, No. 10709, entitled, "An Ordinance calling a special election for the submission of a proposition to annex-to The City of San Diego certain additional territory designated as La Mesa Colony to the qualified electors residing therein," which said ordinance was approved by the Mayor of said City on September 20th, 1926, wherein and whereby a Special Election was called in the territory described in said petition, to be held in said territory on the 18th day of November, 1926, for the purpose of submitting to the qualified electors of said territory a proposition to , incorporate in and make a part of The City of San Diego said territory described in said petition; and

WHEREAS, a Special Election was held in said territory on the 18th day of November, A. D. 1926, pursuant to the provisions of said Ordinance No. 10709, and of the terms and provisions of the Annexation Act of 1913; and

WHEREAS, at said Special Election there was submitted to the qualified electors residing in said territory the following proposition:

PROPOSITION -I.

Shall the territory herein designated as La Mesa Colony, and particularly described as follows: All that portion of the County of San Diego, State of California, embraced within the following described boundaries, to-wit:

Beginning at the northwesterly corner of Lot 1, of La Mesa Colony, as shown on Map No. 346, on file in the office of the County Recorder of San Diego County, California; thence easterly along the northerly line of La Mesa Colony to an intersection with the easterly line of Reservoir Drive; thence southerly and southwesterly along the easterly and southeasterly line of Reservoir Drive to an intersection with the northwesterly line of Cajon Avenue; thence northeasterly along the northwesterly line of Cajon Avenue to an intersection with the northwesterly prolongation of the northeasterly line of Lot 24, La Mesa Colony, according to said map; thence southeasterly along the northwesterly prolongation of the northeasterly line of said Lot 24, and southeasterly along the easterly line of Lots 22, 21, 20, and 19, La Mesa Colony, to the southeasterly corner of said Lot 19; thence westerly along the southerly line of Lots 19, 18, 8 and 7, La Mesa Colony, to the southwesterly corner of said Lot 7; thence northerly along the westerly line of La Mesa Colony, according to said Map No. 346, to the place of beginning; be annexed to The City of San Diego?

The property above described after such annexation to be subject to taxation equally with the property within The City of San Diego, to pay the following outstanding bonded indebtedness of The City of San Diego, to-wit:

A bond issue of \$78,000.00, bearing interest at the rate of $4\frac{1}{2}\%$ per annum, issued by the Common Council of The City of San Diego, for the purpose of refunding the indebtedness of said City in the sum of \$260,000.00, as evidenced by certain municipal bonds for sewer construction, said issue being authorized by Ordinance No. 483 of the ordinances of said City, passed and adopted by the Common Council of said City December 20, 1897, and approved by the Mayor thereof December 21, 1897, in pursuance of an Act of the Legislature of the State of California, approved March 9, 1897, entitled, "An Act authorizing the Common Council; board of trustees, or other governing body of any incorporated city or town other than cities of the first class, to refund its indebtedness, to issue bonds therefor, and to provide for the payment of the same." That the total amount of said bonded indebtedness outstanding at this date is \$78,000.00. A bonded indebtedness of \$600,000.00, bearing interest at the rate of 4=1/2% per annum, for the acquisition of a water supply, fights of way, water works, pumps; reservoirs, etc. That the total amount of said bonded indebtedness outstanding at this date is \$226,000.00.

A bonded indebtedness of \$37,000.00 for acquiring land and constructing buildings for the Fire Department, bearing interest at the rate of 4-1/2% per annum, That the total amount of said bonded indebtedness outstanding at this date is \$14,000.00.

A bonded indebtedness of 140,000.00 for sewer improvements, bearing interest at the rate of 4-1/2% per annum. That the total amount of said bonded indebtedness outstanding at this date is 59,500.00.

A bonded indebtedness of \$199,000.00 for water works improvements, bearing interest at the rate of 4-1/2% per annum. That the total amount of said bonded indebtedness outstanding at this date is \$84,575.00.

A bonded indebtedness of \$75,000.00 for construction and completion of the B Street Conduit, bearing interest at the rate of 4-1/2% per annum. That the total amount of said bonded indebtedness outstanding at this date is \$37,500.00.

A bonded indebtedness of \$54,000.00 for the replacement of the water main in 30th Street, bearing interest at the rate of 4-1/2% per annum. That the total amount of said bonded indebtedness outstanding at this date is \$27,000.00

A bonded indebtedness of \$59,108.55 for the construction of a water main from 5th Street and University Avenue to the Old Town Reservoir, bearing interest at the rate of 4-1/2% per annum. That the total amount of said bonded indebtedness outstanding at this date is \$30,608.55.

114

<u>کر ج</u>

and the second second

ALL STORES

Ę.

A bonded indebtedness of \$265,891.45 for the general enlargement and extension of the water system of The City of San Diego, bearing interest at the rate of 4-1/2% per annum. That the total amount of said bonded indebtedness outstanding at this date is \$134,391.45.

A bonded indebtedness of \$151,933.71, for the construction of certain reservoirs and the repair of other reservoirs, bearing interest at the rate of 4-1/2% per annum. That the total amount of said bonded indebtedness outstanding at this date is \$75,933.71.

A boinded indebtedness of \$70,000.00 for the construction of certain boulevards and roads in said City, bearing interest at the rate of 4-1/2% per annum. That the total amount of said bonded indebtedness outstanding at this date is \$32,000.00.

A bonded indebtedness of \$50,000.00 for the construction of seven reinforced concrete culverts, bearing interest at the rate of 4-1/2% per annum. That the total amount of said bonded indebtedness outstanding at this date is \$21,500.00.

A bonded indebtedness of \$65,000.00 for the construction of buildings and the completion of other buildings for the Fire Department of The City of San Diego, bearing interest at the rate of 4-1/2% per annum. That the total amount of said bonded indebtedness outstanding at this date is \$27,000.00.

A bonded indebtedness of \$52,894.54 for the enlargement and extention of the main sewer system of The City of San Diego, bearing interest at the rate of 4-1/2% per annum. That the total amount of said bonded indebtedness outstanding at this date is \$24,394.54.

A bonded indebtedness of \$12,834.58 for the construction of sewers in Florence Heights, bearing interest at the rate of 4-1/2% per annum. That the total amount of said bonded indebtedness outstanding at this date is \$3,334.58.

A bonded indebtedness of 34,112.00 for the La Jolla Sewer system, bearing interest at the rate of 4-1/2% per annum. That the total amount of said bonded indebtedness outstanding at this date is 15,112.00.

A bonded indebtedness of 340,000.00 for the construction of additions to the water system of The City of San Diego, bearing interest at the rate of 4-1/2% per annum. That the total amount of said bonded indebtedness outstanding at this date is 205,000.00.

A bonded indebtedness of \$92,500.00 for the extension and addition to the City's sewer system north of Upas Street and east of Indiana Street, bearing interest at the rate of 4-1/2% per annum. That the total amount of said bonded indebtedness outstanding at this date is \$55,000.00.

A bonded indebtedness of \$26,000.00 for the extension and addition to the City's sewer system north of Juniper Street to University Avenue and east of the CityPark; bearing interest at the rate of 4-1/2% per annum. That the total amount of said bonded indebtedness outstanding at this date is \$16,250.00. A bonded indebtedness of \$74,500.00 for the extension and addition of the City's

A bonded indebtedness of 74,500.00 for the extension and addition of the City's sewer system in portions of Arnold & Choate's Addition, Mission Hills, Horton's Addition, Palm Heights, Idylwild, Middletown, Middletown Addition, and other adjacent territory, and a gravity line of sewers to carry the sewage handled by the ejector at Fifth Street and University Avenue; bearing interest at the rate of 4-1/2% per annum. That the total amount of said bonded indebtedness outstanding at this date is \$44,500.00.

A bonded indebtedness of \$1,000,000.00 for the improvement of the 1400 acre Public Park, bearing interest at the rate of 4-1/2% per annum. That the total amount of said bonded indebtedness outstanding at this date is \$625,000.00.

A bonded indebtedness of \$1,000,000.00 for a municipal wharf, and other harbor improvements, bearing interest at the rate of 4-1/2% per annum. That the total amount of said bonded indebtedness outstanding at this date is \$650,000.00.

A bonded indebtedness of \$80,000.00 for the extension of the fire system of the City, bearing interest at the rate of 4-1/2% per annum. That the total amount of said bonded indebtedness outstanding at this date is \$52,000.00.

A bonded indebtedness of 120,000.00 for the extension of the sewer system of the City, bearing interest at the rate of 4-1/2% per annum. That the total amount of said bonded indebtedness outstanding at this date is 78,000.00.

A bonded indebtedness of \$54,000.00 for the improvement of various streets and highways in The City of San Diego, bearing interest at the rate of 4-1/2% per annum. That the total amount of said bonded indebtedness outstanding at this date is \$34,750.00.

A bonded indebtedness of 340,000.00 for the extension of the water system of the City, bearing interest at the mate of 4-1/2% per annum. That the total amount of said bonded indebtedness outstanding at this date is 321,000.00.

A bonded indebtedness of \$75,000.00 for the acquisition and equipment of public playgrounds in said City, bearing interest at the rate of 4-1/2% per annum. That the total amount of said bonded indebtedness outstanding at this date is \$48,750.00. -- A bonded indebtedness of \$10,000.00 for the construction of a public comfort station, bearing interest at the rate of 4-1/2% per annum. That the total amount of said bonded indebtedness outstanding at this date is \$3,000.00.

A bonded indebtedness of \$2,500,000.00 for the acquistion of water works and water rights, including lands, dams, damsites, reservoirs, reservoir sites, rights of way, pipe lines, conduits and water filtering plant for the use of said City, bearing interest at the rate of 4-1/2% per annum. That the total amount of said bonded indebtedness outstanding at this date is \$1,687,500.00. A bonded indebtedness of \$275,000.00 for the improvement of the water system of

A bonded indebtedness of \$275,000.00 for the improvement of the water system of The City of San Diego, bearing interest at the rate of 4-1/2% per annum. That the total amount of said bonded indebtedness outstanding at this date is \$192,500.00.

A bonded indebtedness of \$850,000.00 for the improvement of Balboa Park, bearing interest at the rate of 5% per annum. That the total amount of said bonded indebtedness outstanding at this date is \$595,000.00.

A bonded indebtedness of \$705,000.00 for the improvement of the water system of The City of San Diego, bearing interest at the rate of 5% per annum. That the total amount of said bonded indebtedness outstanding at this date is \$494,125.00.

A bonded indebtedness of \$1,500,000.00 for the acquisition of water works and water rights, including lands, dam, dam site, reservoir, reservoir site and rights of way, and the right to use wagon roads, telephone lines and other property rights in connection with said water works and property, bearing interest at the rate of 4-1/2%per annum. That the total amount of said bonded indebtedness outstanding at this date is \$1,050,000.00.

A bonded indebtedness of \$400,000.00 for additional harbor improvements in said City, bearing interest at the rate of 5% per annum. That the total amount of said bonded indebtedness outstanding at this date is \$280,000.00.

A bonded indebtedness of \$100000.00 for the acquisition, construction and completion of the Dulzuar Conduit, bearing interest at the rate of 5% per annum. That the total amount of said bonded indebtedness outstanding at this date is \$75,000.00. A bonded indebtedness of \$682,200.00 for the acquisition, construction and

115

completion of the Lower Otay Dam, bearing interest at the rate of 5% per annum. That the total amount of said bonded indebtedness outstanding at this date is \$526,700.00.

A bonded indebtedness of \$1,000,000.00 for the acquistion, construction and completion of a masonry dam at the Barrett Dam Site, bearing interest at the rate of 5% per annum. That the total amount of said bonded indebtedness outstanding at this date is \$850,000.00.

A bonded indebtedness of \$200,000.00 for the acquisition, construction and completion of improvements and extensions to the San Diego-Otay wood-stave pipe line, and for the acquisition, construction and completion of extensions and additions to the water distributing system within the City, bearing interest at the rate of 5% per annum. That the total amount of said bonded indebtedness outstanding at this date is \$170,000.00.

A bonded indebtedness of \$80,000.00 for the improvement of Tide Street in said City, bearing interest at the rate of 5% per annum. That the total amount of said bonded indebtedness outstanding at this date is \$68,000.00.

A bonded indebtedness of \$250,000.00 for the acquisition, construction and completion of a reinforced concrete bulkhead for a solid fill pier in the Bay of San Diego north of the Municipal Pier, and for dredging on either side and at the end of said bulkhead; bearing interest at the rate of 5% per annum. That the total amount of said bonded indebtedness outstanding at this date is \$212,500.00.

A bonded indebtedness of \$500,000.00 for the completion of Barrett Dam, bearing interest at the rate of 5% per annum. That the total amount of said bonded indebtedness outstanding at this date is \$437,500.00.

A bonded indebtedness of \$70,000.00 for the improvement of Imperial Avenue, between 32nd Street and 40th Street, and of 40th Street, from Imperial Avenue to the County Highway, and of Imperial Avenue, through Encanto; bearing interest at the rate of 5% per annum. That the total amount of said bonded indebtedness outstanding at this date is \$55,000.00.

A bonded indebtedness of \$30,000.00 for the improvement of Balboa Park Boulevard, bearing interest at the rate of 5% per annum. That the total amount of said bonded indebtedness outstanding at this date is \$21,000.00.

A bonded indebtedness of \$325,000.00 for the construction of additions to the water distributing system, and the construction of a steel stand pipe in The City of San Diego, bearing interest at the rate of 5% per annum. That the total amount of said bonded indebtedness outstanding at this date is \$298,000.00.

A bonded indebtedness of \$495,500.00 for the construction of Municipal Pier No. 2, bearing interest at the rate of 5% per annum. That the total amount of said bonded indebtedness outstanding at this date is \$458,000.00.

A bonded indebtedness of \$400,000.00 for the acquisition of a second main water conduit from the Lower Otay Reservoir to the Bonita Wye, in the County of San Diego, State of California, bearing interest at the rate of 5% per annum. That the total amount of said bonded indebtedness outstanding at this-date is \$370,000.00.

A bonded indebtedness of \$250,000.00 for the acquisition, construction and completion of certain municipal improvements in the Bay of San Diego, which improvements consist of the dredging out of the botton of the Bay of San Diego between the foot of Columbia Street and a point approximately the foot of Eighth Street, together with the construction of a bulknead, and the filling of the tide lands back of said bulkhead, bearing interest at the rate of 5% per annum. That the total amount of said bonded indebtedness outstanding at this date is \$242,000.00.

A bonded indebtedness of \$225,000.00 for the improvement and completion of Municipal Pier No. 2, in the Bay of San Diego, bearing interest at the rate of 5% per annum. That the total amount of said bonded indebtedness outstanding at this date is \$219,000.00

A bonded indebtedness of \$4,500,000.00 for the acquisition of lands, dam site, reservoir, reservoir site, rights of way, pipe lines, conduits and water filtering plant for a dam, and the acquisition, construction and completion of a dam at El Capitan Dam Site No. 2, on the San Diego River, in the County of San Diego, bearing interest at the rate of 5% per annum. That the total amount of said bonded indebtedness outstanding at this date is \$4,387,500.00.

A bonded indebtedness of \$100,000.00 for the construction of a trunk line sewer in East San Diego, in The City of San Diego, bearing interest at the rate of 6% per annum. That the total amount of said bonded indebtedness outstanding at this date is \$87,500.00.

A bonded indebtedness of \$500,000.00 for the acquisition of an option to purchase the San Dieguito Water System, located in the County of San Diego, State of California, bearing interest at the rate of 4-1/2% per annum. That the total amount of said bonded indebtedness outstanding at this date is \$500,000.00.

That the total amount of the bonded indebtedness authorized and incurred by said The City of San Diego, is \$21,276,474.83.

That the total amount of said bonded indebtedness outstanding at this date is \$16,200,924.83

AND WHEREAS, the election board appointed in said Ordinance No. 10709 made due return of said election to the City Clerk of said The City of San Diego and to the Common Council of said City, all as required by law; and

WHEREAS, on the 22nd day of November, 1926, at a regular meeting next after the expiration of three days from and after the date of said election, the Common Council publicly opened and canvassed the returns of said election, and thereupon caused a record thereof to be made and entered upon its minutes stating the proposition submitted and showing the whole number of votes cast the reon in the territory proposed to be annexed, the number of votes cast therein in favor of annexation, and the number of votes cast therein against the annexation, and by said canvass said Common Council ascertained and determined that a majority of all the votes cast in such outside territory on the question of such annexation was in favor of annexation, whereupon said Common Council duly and regularly adopted Resolution No. 39770 which said resolution declared the result of said Special Election so held on the 18th day of November, A. D 1926; and

WHEREAS, the Common Council by said Canvass and in said resolution declared the result of said election to be as follows:

The whole number of votes cast in said territory on said proposition was Seventythree.

That on the proposition set out on the ballot as follows:

"Shall La Mesa Colony be annexed to The City of San Diego, and the property therein be, after such annexation, subject to taxation equally with the property within said City, to pay the following outstanding bonded indebtedness:

provement or provements for	Amount of bonded in-	Outstanding át date of	Maximu rate o
ich said indebtedness	debted-	first publi-	intere
g incurred.	ness in-	cation of	payabl
	curred	notice	
funding,	\$ 260,000.00	\$ 78,000.00	4-1/2%
ter,	600,000.00	226,000.00	4-1/2%
re Improvement,	37,000.00	14,000.00	4 - 1/2%
wer Extension,	140,000.00	59,500.00	4 - 1/2%
ter Improvement, Street Conduit,	199,000.00 75,000.00	84,575.00 37,500.00	4-1/29 4-1/29
th Street Main,	54,000.00	27,000.00	$\frac{4}{4} - 1/2\%$
ter Extension,	59,108.55	30,608.55	$\frac{1}{4-1}/2\%$
ter Enlargement and Extensions,	265,891.45	.134,391.45	$4 - 1/2^{6}$
servoir,	151,933.71	75,933.71	4-1/29
ulevard and Road,	70,000.00	32,000.00	4-1/29
ncrete Culvert	50,000.00	21,500.00	4-1/2%
re Department,	65,000.00	27,000.00	4 - 1/2
wer Improvement, orence Heights Sewer,	52,894.54 12,83 <u>4</u> .58	24,394.54 3,334.58	4-1/29 4-1/29
Jolla Sewer,	34,112.00	15,112.00	$\frac{1}{4-1/2}$
ter Addition,	340,000.00	205,000.00	$\frac{1}{4-1/2}$
rth Park Sewer,	92,500,00	55,000.00	4 - 1/2
itzer Canyon Sewer,	26,000.00	16,250.00	4 - 1/2
st Side Sewer,	74,500.00	44,500.00	4 - 1/2
rk Improvement,	1,000,000.00	625,000.00	4 - 1/2
rbor Improvement, 1912,	1,000,000.00	6 5 0,000.00	$\cdot 4 - 1/2$
re Department,	80,000.00 120,000.00	52,000.00 78,000.00	4 - 1/2 4 - 1/2
rth and East Sewer Extensions, reet Improvement,	54,000.00	34,750.00	$\frac{4-1}{2}$
ter Extension, 1913,	340,000.00	221,000.00	$\frac{1}{4-1/2}$
aygrounds Purchase,	75,000.00	48,750.00	$\frac{1}{4-1/2}$
nicipal Improvement (Comfort Station),	10,000.00	3,000.00	$4 - 1/2^{2}$
ter Improvement, 1913,	2,500,000.00	1,687,500.00	4 - 1/2
ter Development,	275,000.00	192,500.00	$\frac{4-1}{2}$
rk Improvement No. 2,	850,000.00	595,000.00	5% 5%
ter Conservation,	705,000.00 1,500,000.00	494,125.00 1,050,000.00	$\frac{5\%}{4-1/2}$
ter Improvement, arbor Improvement, 1914,	400,000.00	280,000.00	5%
ilzura Conduit,	100,000.00	75,000.00	5%
wer Otay Dam,	682,200.00	526,700.00	5%
arrett Dam,	1,000,000.00	850,000.00	5%
ay Pipe Line & Distributing System,	200,000.00	170,000.00	5%
de Street Improvement,	80,000.00	68,000.00	5% 50/
an DiegoPier,	250,000.00 500,000.00	212,500.00 437,500.00	5%
arrett Dam Completion, Operial Avenue Improvement,	70,000.00	55,000.00	5%
alboa Park Boulevard,	30,000.00	21,000.00	5%
and Pipe and Mains,	325,000.00	298,000.00	5%
onita Pipe Line,	400,000.00	370,000.00	• 5%
arbor Bulkhead,	250,000.00	242,000.00	5%
outh Warehouse,	225,000.00	219,000.00	5% 501
l Capitan Dam,	4,500,000.00 100,000.00	4,387,500.00	5% 6%
runk Line Sewer, an Dieguito Water	500,000.00	500,000.00	· 4-1/2
an Dieguito Water, Total bonded indebtedness of T			
being $\$21, 276, 474, 83$.	-		
Total outstanding bonded indeb \$16,200,924.83.	Leaness of The City	or sau prego pelu	-б
¥10,000,001,000.	÷		

the vote was Seventy-three VOTES.

116

125-

5

ż

٠

. :

A LA

確認し、これ

That on the proposition set out on the ballot as follows:

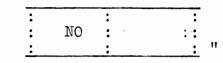
"Shall La Mesa Colony be annexed to The City of San Diego, and the property therein be, after such annexation, subject to taxation equally within the property within said City, to pay the following outstanding bonded indebtedness:

YES

Improvement or improvements for which said indebtedness was incurred.	Amount of bonded in- debtedness incurred.	Outstanding at date of first publi- cation of notice.	Maximum rate of interest payable.
Refunding, Water, Fire Improvement, Sewer Extension, Water Improvement, B Street Conduit, 30th Street Main, Water Extension, Water Enlargement and Extensions, Reservoir, Boulevard and Road, Concrete Culvert, Fire Department, Sewer Improvement, Florence Heights Sewer, La Jolla Sewer,	260,000.00 600,000.00 37,000.00 140,000.00 199,000.00 54,000.00 59,108.55 265,891.45 151,933.71 70,000.00 50,000.00 52,894.54 12,834.58 34,112.00	78,000.00 226,000.00 14,000.00 59,500.00 84,575.00 37,500.00 27,000.00 30,608.55 134,391.45 75,933.71 32,000.00 21,500.00 21,500.00 27,000.00 24,394.54 3,334.58 15,112.00	$\begin{array}{c} 4-1/2\%\\ 4-1/2\%\end{array}$

	Water Addition,	\$	340,000.00	\$ 205,000.00	4-1/2%	
	North Park Sewer,	n	92,500.00	55,000.00	$\frac{1}{4} - \frac{1}{2}\%$	•••
	Switzer Canyon Sewer,		26,000.00	16,250.00	$\frac{1}{2}$	
	West Side Sewer,		74,500.00	44,500.00	$\frac{1}{4} - \frac{1}{2\%}$	
	Park Improvement,		1,000,000.00	625,000.00	4-1/2%	
	Harbor Improvement, 1912,		1,000,000.00	650,000.00	$\frac{1}{4} - \frac{1}{2}$ %	
	Fire Department,		80,000.00	52,000.00	4-1/2%	
	North and East Sewer Extensions,		120,000.00	78,000.00	$\frac{1}{4} - \frac{1}{2}$	
	Street Improvement,		54,000.00	34,750.00	$\frac{1}{4} - \frac{1}{2}$	
	Water Extension, 1913,		340,000.00	221,000.00	$\frac{1}{4} - \frac{1}{2}$	·
	Playgrounds Purchase,		75,000.00	48,750,00.	$\frac{1}{4} - \frac{1}{2}$ %	
·	Municipal Improvement (Comfort Station,)		10,000.00	3,000.00	$\frac{1}{4} - \frac{1}{2}$	
	Water Improvement, 1913,		2,500,000.00	1,687,500.00	$\frac{1}{4-1/2\%}$	
	Water Development,		275,000.00	192,500.00	4-1/2%	
	Park Improvement, No. 2,		850,000.00	595,000.00	5%	
	Water Conservation,		705,000.00	494,125.00	5%	
	Water Improvement,		1,500,000.00	1,050,000.00	4-1/2%	
	Harbor Improvement, 1914,		400,000.00	280,000.00		
	Dulzura Conduit,		100,000.00	75,000.00	5%	
	Lower Otay Dam,		682,200.00	526,700.00	5%	
	Barrett Dam,		1,000,000.00	850,000.00	5% 55% 5% 5% 5% 5%	
	Otay Pipe Line & Distributing System,		200,000.00	170,000.00	5%	
	Tide Street Improvement,		80,000.00	68,000.00	5%	
	San Diego Pier,		250,000.00	212,500.00	5%	
	Barrett Dam Completion,		500,000.00	437,500.00	5%	
	Imperial Avenue Improvement,		70,000.00	55,000.00	5%	
	Balboa Park Boulevard,		30,000.00	21,000.00	5%	
	Stand Pipe and Mains,		325,000.00	298,000.00	5%	
	Municipal Pier No. 2;		495,500.00	458,000.00	5%	
	Bonita Pipe Line,		400,000.00	370,000.00	5%	
	Harbor Bulkhead,		250,000.00	242,000.00	5%	
	South Warehouse,		225,000.00	219,000.00	5%	
	El Capitan Dam,		4,500,000.00	4,387,500.00	5%	
	Trunk Line Sewer,	·	100,0 00. 00	87,500.00	5%	
	San Dieguito Water,	~	500,000.00	500,000.00	4-1/2%	
	Total bonded indebtedness of The	Ci	ty of San Diego.	authorized and	incurred	
	being $521.276.474.83$.					

being \$21,276,474.83. Total outstanding bonded indebtedness of The City of San Diego being \$16,200,924.83.



the vote was None.

That the whole number of votes given in said territory in favor of annexation was Seventy-three and the whole number of votes given in said territory against annexation was none and therefore said proposition favoring annexation received a vote of a majority of all the voters voting at said election; NOW, THEREFORE,

BE IT ORDAINED By the Common Council of The City of San Diego, as follows: Section 1. That the annexation of the following described territory situated in the County of San Diego, State of California, to-wit:

Beginning at the northwesterly corner of Lot 1, of La Mesa Colony, as shown on Map No. 346, on file in the office of the County Recorder of San Diego County, California; thence easterly along the northerly line of La Mesa Colony to an intersection with the easterly line of Reservoir Drive; thence southerly and southwesterly along the easterly and southeasterly line of Reservoir Drive to an intersection with the northwesterly line of Cajon Avenue; thence northeasterly along the northwesterly line of Cajon Avenue to an intersection with the north westerly prolongation of the northeasterly line of Lot 24, La Mesa Colony, according to said map; thence southeasterly along the northwesterly prolongation of the northeasterly line of said Lot 24, and southeasterly and southerly along the northeasterly and easterly line of said Lot 24, and southerly along the easterly line of Lots 22, 21, 20 and 19, La Mesa Colony, to the southeasterly corner of said Lot 19; thence westerly along the southerly line of Lots 19, 18, 8 and 7, La Mesa Colony, to the southwesterly corner of said Lot 7; thence northerly along the westerly line of La Mesa Colony, according to said Map No. 346, to the place of beginning; to The City of San Diego, as authorized and approved by the electors residing within said territory at the Special Election held on November 18th, 1926, be, and the same is hereby approved

Section 2. From and after the date of the filing in the office of the Secretary of State of the State of California, of a certified copy of this ordinance, the territory hereinabove in Section One described shall be to all intents and purposes a part of The City of San Diego, and the property within such annexed territory shall be taxed to pay the bonded indebtedness of The City of San Diego equally with the property within such City as it existed at the date of such annexation.

Section 3. That the City Clerk of said City be, and he is hereby directed to cause this ordinance to be published once in the official newspaper of said City, to-wit: The Evening Tribune.

Section 4. This ordinance shall take effect and be in force on the thirty-first day from and after its passage and approval.

Passed and adopted by the Common Council of the City of San Diego, California, this 22d day of November 1926, by the following vote, to-wit: AYES---Councilmen Bruschi, Heilbron, Held, Maire and Stewart

NOES---None

(SEAL) Attest:

ALLEN H. WRIGHT

ABSENT-None

and signed in open session thereof by the President of said Common Council, this 22d day of November 1926.

JOHN L. BACON

President of the Common Council of the City of San Diego, California.

.

I HEREBY CERTIFY that the foregoing ordinance was by a two-thirds vote of all the members of the said Common Council, present, put on its final passage at its first reading this 22d day of November 1926.

ALLEN H. WRIGHT

City Clerk of the City of San Diego, California, and Ex-Officio Clerk of the Common Council of the said City of San Diego By FRED W. SICK, Deputy.

(SEAL) I HEREBY APPROVE the foregoing ordinance this 22d day of Nov. 1926.

JOHN L. BACON Mayor of the City of San Diego, California.

	Cit By	y Cle FRED	rk W.	of the SICK,	Ci Dep	ty o uty.	f Sa	n Die	ego,	Cal	lifo	rnia	•				,		 				
				, ·	<u>۔</u>																		
										n													
										•	ĩ												
											-				•								
										•					•			•	•.				
										,													
										•													
										•								·		·			
										•			· ·				•	•					
									ς.										•				
					•			•									•						
										•							4	·					
					•			t		•									. 1				
					••••					•	• .												
																				-			
					•	•				, •				·									
						· .				•													
					,					•							·					•	
															•							•	
•								•									·						
			,	•																		÷	
				:																	-	-	
																•							
																					-		
											•												
						. •														•			
		·																					:
								•															
																			• •				

• • • • •

ORDINANCE NO. 10779

AN ORDANCE CALLING A SPECIAL ELECTION FOR THE SUBMISSION OF A PROPOSITION TO ANNEX TO THE CITY OF SAN DIEGO CERTAIN

ADDITIONAL TERRITORY DESIGNATED AS CHOLLAS HEIGHTS TO THE

QUALIFIED ELECTORS RESIDING THEREIN. WHEREAS, on the 16th day of November, 1926, a petition was filed with the Common Council of The City of San Diego asking that said The City of San Diego annex to said City certain territory described in said petition, and hereinafter designated as Chollas Heights: and

WHEREAS, it appearing to the satisfaction of said Common Council that the names of one-fourth of the qualified electors residing within the territory described in said petition as shown by the registration of voters of the County of San Diego, in which such territory is situate, appear signed on said petition, as required by Section 2 of the Annexation Act of 1913, NOW, THEREFORE, in pursuance of said Section 2 of said Annexation Act of 1913:

BE IT ORDAINED By the Common Council of The City of San Diego, as follows:

Section 1. That a Special Election be, and the same is hereby proclaimed and called, to be held in the said territory hereinafter described, on the 18th day of January A. D. 1927, at which said election there is hereby submitted to the qualified electors of said hereinafter described territory the following proposition of the Common Council of said City to annex to, incorporate in and make part of The City of San Diego said territory hereinafter described.

PROPOSITION.

Shall the territory herein designated as Chollas Heights and particularly described as follows:

All that portion of the County of San Diego, State of California, embraced within the following described boundaries, to-wit:

Beginning at the northwest corner of Lot 58 of a portion of the Ex Mission Lands of San Diego (commonly known as Horton's Purchase), according to map thereof No. 283, filed in the office of the County Recorder of said San Diego County March 9, 1878, said point being also on the easterly boundary line of the Pueblo Lands of The City of San Diego; thence easterly along the northerly line of said Lot 58, and the northerly line of Lot 57 of a portion of the Ex Mission Lands of San Diego, according to said map No. 283, to the northwest corner of Alta Vista Suburb, according to map thereof No. 1008, filed in the office of the County Recorder of said San Diego County; thence southerly along the westerly line of said Alta Vista Suburb to the southwest corner of said Alta Vista Suburb; thence easterly along the southerly line of said Alta Vista Suburb to the southeast corner of said Alta Vista Suburb, said point being on the boundary line of The City of San Diego; thence southerly along the easterly line of Lots 61k 66, and 70, of a portion of the Ex Mission Lands of San Diego, according to said map No. 283, to a point on the easterly line of said Lot 70, distant thereon 217.80 feet southerly from the northeast corner of said Lot 70; thence westerly parallel with and distant 217.80 feet at right angles southerly from the northerly line of said Loth70 and the northerly line of Lot 69, of said Ex Mission Lands of San Diego, according to said map No. 283, to the easterly boundary line of the Pueblo Lands of The City of San Diego hereinbefore mentioned; thence northwesterly along said easterly boundary line to the point of beginning; being all of Lots 57, 58, 59, 60, 61, 66, 67, 68, and a portion of Lots 69 and 70 of a portion of the Ex Mission Lands of San Diego, according to said Map No. 283; be annexed to The City of San Diego?

The property above described after such annexation to be subject to taxation equally with the property within The City of San Diego, to pay the following outstanding bonded indebtedness of The City of San Diego, to-wit;

It bond issue of \$78,000.00 bearing interest at the rate of 4-1/2% per annum, issued by the Common Council of The City of San Diego, for the purpose of refunding the indebtedness of said City in the sum of \$260,000.00, as evidenced by certain municipal bonds for sewer construction, said issue being authorized by Ordinance No. 483 of the ordinances of said City, passed and adopted by the Common Council of said ¢ity December 20, 1897, and approved by the Mayor thereof December 21, 1897, in pursuance of an Act of the Legislature of the State of California, approved March 9, 1897, entitled, "An Act authorizing the Common Council, board of trustees, or other governing body of any incorporated city of town other than cities of the first class, to refund its indebtedness, to issue bonds therefor, and to provide for the payment of the same." That the total amount of said bonded indebtedness outstanding at this date is \$78, 000.00

A bonded indebtedness of \$600,000.00 bearing interest at the rate of 4-1/2% per annum, for the acquisition of a water supply, rights of way, water works, pumps, reservoirs, That the total amount of said bonded indebtedness outstanding at this date is etc. \$226,000.00

A bonded indebtedness of \$37,000.00 for acquiring land and constructing buildings for the Fire Department, bearing interest at the rate of 4-1/2% per annum. That the total

amount of said bonded indebtedness outstanding at this date is \$14,000.00

V

ι.

A bonded indebtedness of \$140,000.00 for sewer improvements, bearing interest at That the total amount of said bonded indebtedness outstandthe rate of 4-1/2% per annum. ing at this date is \$59,500.00

A bonded indebtedness of \$199,000.00 for water works improvements, bearing interest at the rate of 4-1/2% per annum. That the total amount of said bonded indebtedness outstanding at this date is \$84,575.00.

A bonded indebtedness of \$75,000.00 for construction and completion of the B Street Conduit, bearing interest at the rate of 4-1/2% per annum. That the total amount of said bonded indebtedness outstanding at this date is \$35,625.00

A bonded indebtedness of \$54,000.00 for the replacement of the water main in 30th Street, bearing interest at the rate of 4-1/2% per annum. That the total amount of said bonded indebtedness outstanding at this date is \$26,650.00.

A bonded indebtedness of \$59,108.55 for the construction of a water main from 5th Street and University Avenue to the Old Town Reservoir, bearing interest at the rate of 4-1/2% per annum. That the total amount of said bonded indebtedness outstanding at this date is \$30,608.55.

A bonded indebtedness of \$265,891.45 for the general enlargement and extension of the water system of The City of San Diego, bearing interest at the rate of 4-1/2% per That the total amount of said bonded indebtedness outstanding at this date is annum. \$133,391.45

A bonded indebtedness of \$151,933.71, for the construction of certain reservoirs and the repair of other reservoirs, bearing interest at the rate of 4-1/2% per annum. That the total amount of said bonded indebtedness outstanding at this date is \$75,933.71.

A bonded indebtedness of \$70,000.00 for the construction of certain boulevards and reads in said City, bearing interest at the rate of 4-1/2% per annum. That the total amount of said bonded indebtedness outstanding at this date is \$32,000.00.

A bonded indebtedness of \$50,000.00 for the construction of seven reinforced concrete culverts, bearing interest at the rate of 4-1/2% per annum. That the total amount of said bonded indebtedness outstanding at this date is \$21,500.00.

A bonded indedness of \$65,000.00 for the construction of buildings and the completion of other buildings for the Fire Department of the City of San Diego, bearing interest at the rate of 4-1/2% per annum. That the total amount of said bonded indebet

That the total amount of said bonded indebetedness outstanding at this date is \$27,000.00.

A bonded indebtedness of \$52,894.54 for the enlargement and extension of the main sewer system of the City of San Diego, bearing interest at the rate of 4-1/2% per annum. That the total amount of said bonded indebtedness outstanding at this date is \$24,394.54.

A bonded indebtedness of \$12,834.58 for the construction of sewers in Florence Heights, bearing interest at the rate of 4-1/2% per annum. That the total amount of said bonded indebtedness outstanding at this date is \$3,334.58.

A bonded indebtedness of \$34,112.00 for the La Jolla Sewer system, bearing interest at the rate of 4-1/2% per annum. That the total amount of said bonded indebtedness outstanding at this date is \$15,112.00.

A bonded indebtedness of \$340,000.00 for the construction of additions to the water system of The City of San Diego, bearing interest at the rate of 4-1/2% per annum. That the total amount of said bonded indebtedness outstanding at this date is \$205,000.00.

A bonded indebtedness of \$92,500.00 for the extension and addition to the City's sewer system north of Upas Street and east of Indiana Street, bearing interest at the rate of 4-1/2% per annum. That the total amount of said bonded indebtedness outstanding at this date is \$55,000.00.

A bonded indebtedness of \$26,000.00 for the extension and addition to the City's sewer system north of Juniper Street to University Avenue and east of the City Park; bearing That the total amount of said bonded indebtedness interest at the rate of 4-1/2% per annum. outstanding at this date is \$16,250.00.

A bonded indebtedness of \$74,500.00 for the extension and addition of the City's sewer system in portions of Arnold & Choate's Addition, Mission Hills, Horton's Addition, Palm Heights, Idylwild, Middletown, Middletown Addition, and other adjacent territory, and a gravity line of sewers to carry the sewage handled by the ejector at Fifth Street and University Avenue; bearing interest at the rate of 4-1/2% per annum. That the total amount That the total amount of said bonded indebtedness outstanding at this date is \$44,500.00.

A bonded indebtedness of \$1,000,000.00 for the improvement of the 1400 acre Public Park, bearing interest at the rate of 4-1/2% per annum. That the total amount of said bonded indebtedness outstanding at this date is \$625,000.00.

A bonded indebtedness of \$1,000,000.00 for a municipal wharf, and other harbor improvements, bearing interest at the rate of 4-1/2% per annum. That the total amount of

said bonded indebtedness outstanding at this date is \$650,000.00. A bonded indebtedness of \$80,000.00 for the extension of the fire system of the City, bearing interest at the rate of 4-1/2% per annum. That the total amount of said bonded indebtedness outstanding at this date is \$52,000.00.

A bonded indebtedness of \$120,000.00 for the extension of the sewer system of the City, bearing interest at the rate of 4-1/2% per annum. That the total amount of said indebtedness outstanding at this date is \$78,000.00.

A bonded indebtedness of \$54,000.00 for the improvement of various streets and highways in The City of San Diego, Bearing interest at the rate of 4-1/2% per annum. That the total amount of said bonded indebtedness outstanding at this date is \$34,750.00.

A bonded indebtedness of \$340,000.00 for the extension of the water system of the City, bearing interest at the rate of 4-1/2% per annum. That the total amount of said bonded indebtedness outstanding at this date is \$221,000.00.

A bonded indebtedness of \$75,000.00 for the acquisition and equipment of public playgrounds in said City, bearing interest at the rate of 4-1/2% permannum. That the total amount of said bonded indebtedness outstanding at this date is \$48,750.00.

A bonded indebtedness of \$10,000.00 for the construction of a public comfort station, bearing interest at the rate of 4-1/2% per annum. That the total amount of said bonded indebtedness outstanding at this date is \$3,000.00.

A bonded indebtedness of \$2,500,000.00 for the acquisition of water works and water rights, including lands, dams, damsites, reservoirs, reservoir sites, rights of way, pipe lines, conduits and water filtering plant for the use of said City, bearing interest That the total amount of said bonded indebtedness outat the rate of 4-1/2% per annum. standing at this date is \$1,687,500.00.

A bonded indebtedness of \$275,000.00 for the improvement of the water system of The City of San Diego, bearing interest at the rate of 4-1/2% per annum. amount of said bonded indebtedness outstanding at this date is \$192,500.00. That the total

A bonded indebtedness of \$850,000.00 for the improvement of Balboa Park, bearing That the total amount of said bonded indebtedness interest at the rate of 5% per annum. outstanding at this date is \$578,750.00.

A bonded indebtedness of \$705,000.00 for the improvement of the water system of The City of San Diego, bearing interest at the rate of 5% per annum. That the total amount of said bonded indebtedness outstanding at this date is \$494,125.00.

A bonded indebtedness of \$1,500,000.00 for the acquisition of water works and water rights, including lands, dam, dam site, reservoir, reservoir site and rights of way, and the right to use wagon roads, telephone lines and other property rights in connection with said water works and property, bearing interest at the rate of 4-1/2% per annum. That the total amount of said bonded indebtedness outstanding at this date is \$1,050,000.00. A bonded indebtedness of \$400,000.00 for additional harbor improvements in said City, bearing interest at the rate of 5% per annum. That the total amount of said bonded indebtedness outstanding at this date is \$280,000.00.

A bonded indebtedness of \$100,000.00 for the acquisition, construction and completion of the Dulzura Conduit, bearing interest at the rate of 5% per annum. That the total amount of said bonded indebtedness outstanding at this date is \$75,000.00.

A bonded indebtedness of \$682,200.00 for the acquisition, construction and completion of the Lower Otay Dam, bearing interest at the rate of 5% per annum. The That the total amount of said bonded indebtedness outstanding at this date is \$526,700.00.

A bonded indebtedness of \$1,000,000.00 for the acquisition, construction and completion of a mesonry dam at the Barrett Dam Site, bearing interest at the rate of 5% per That the total amount of said bonded indebtedness outstanding at this date is annum. \$850,000.00.

A bonded indebtedness of \$200,000.00 for the acquisition, construction and complection of improvements and extensions to the San Diego-Otay wood-stave pipe line, and for the acquisition, construction and completion of extensions and additions to the water distribut ing system within the City, bearing interest at the rate of 5% per annum. That the total amount of said bonded indebtedness outstanding at this date is \$170,000.00. A bonded indebtedness of \$80,000.00 for the improvement of Tide Street in said

City, bearing interest at the rate of 5% per annum. indebtedness outstanding at this date is \$68,000.00. That the total amount of said bonded

A bonded indebtedness of \$250,000,00 for the acquisition, construction and completion of a reinforced concrete bulkhead for a solid fill pier in the Bay of San Diego north of the Municipal Pier, and for dredging on either side and at the end of said bulkhead; bearing interest at the rate of 5% per annum. That the total amount of said bonded indebt-

edness outstanding at this date is\$212,500.00.

A bonded indebtedness of \$500,000.00 for the completion of Barrett Dam, bearing interest at the rate of 5% per annum. That the total amount of said bonded indebtedness outstanding at this date is \$437,500.00.

A bonded indebtedness of \$70,000.00 for the improvement of Imperial avenue, between 32nd Street and 40th Street, and of 40th Street, from Imperial Avenue to the County Highway, and of Imperial Avenue, through Encanto; bearing interest at the ratenof 5% per annum. That the total amount of said bonded indebtedness outstanding at this date is \$55,000.00.

A bonded indebtedness of \$30,000.00 for the improvement of Balboa Park Boulevard, bearing interest at the rate of 5% per annum. That the total amount of said bonded indebtedness outstanding at this date is\$21,000.00.

A bonded indebtedness of \$325,000.00 for the construction of additions to the water distributing system, and the construction of a steel stand pipe in The City of San Diego, bearing interest at the rate of 5% per annum. That the total amount of said bonded indebtedness outstanding at this date is \$298,000.00. A bonded indebtedness of \$495,500.00 for the construction of Municipal Pier No. 2

A bonded indebtedness of \$495,500.00 for the construction of Municipal Pier No. 2, bearing interest at the rate of 5% per annum. That the total amount of said bonded indebtedness outstanding at this date is \$458,000.00. A bonded indebtedness of \$400,000.00 for the acquisition of a secondmain water

A bonded indebtedness of \$400,000.00 for the acquisition of a secondmain water conduit from the Lower Otay Reservoir to the Bonita Wye, in the Connty of San Diego, State of California, bearing interest at the rate of 5% per annum. That the total amount of said bonded indebtedness outstanding at this date is \$370,000.00. A bonded indebtedness of \$250,000,00 for the acquisition, construction and completion of certain municipal impresents in the Decent Connty Provide State

A bonded indebtedness of \$250,000,00 for the acquisition, construction and completion of certain municipal improvements in the Bay of San Diego, which improvements consist of the dredging out of the bottom of the Bay of San Diego between the foot of Columbia Street and a point approximately the foot of Eighth Street, together with the construction of a bulkhead, and the filling of the tide lands back of said bulkhead, bearing interest at the rate of 5% per annum. That the total amount of said bonded indebtedness outstanding at this date is \$242,000.00.

A bonded indebtedness of \$225,000,00 for the improvement and completion of Municipal Pier No. 2, in the Bay of San Diego, bearing interest at the rate of 5% per amnum. That the total amount of said bonded indebtedness outstanding at this date is \$219,000.00

A bonded indebtedness of \$4,500,000.00 for the acquisition of lands, dem site, re reservoir, reservoir site, rights of way, pipe lines, conduits and water filtering plant for a dam, and the acquisition, construction and completion of a dam at El Capitan Dam Site No. 2, on the San Diego River, in the County of San Diego, bearing interest at the rate of 5% per annum. That the total amount of said bonded indebtedness outstanding at this date is \$4,387,500.00.

A bonded indebtedness of \$100,000.00 for the construction of a trunk line sewer in East San Diego, in The City of San Diego, bearing interest at the rate of 6% per annum. That the total amount of said bonded indebtedness outstanding at this date is \$87,500.00.

A bonded indebtedness of \$500,000.00 for the acquisition of an option to purchase the San Dieguito Water System, located in the County of San Diego, State of California, bearing interest at the rate of 4-1/2% per annum. That the total amount of said bonded indebtedness outstanding at this date is \$500,000.000. A bonded indebtedness of \$2,000,000.00 for the acquisition, construction and

A bonded indebtedness of \$2,000,000.00 for the acquisition, construction and completion of two masonry dams, one at the Sutherland Damsite on the Santa Ysabel Creek, in the County of San Diego, State of California, and the other at the San Vicente Damsite, on the San Vicente Creek, a tributary of the San Diego River, in said County and State, together with the acquisition of lands, reservoirs, reservoir sites, water rights, water-bearing lands, rights of way, and water pumping plants for dams and reservoirs, and the acquisition, construction and completion of pipe lines and conduits connecting said Sutherland Dam and Reservoir with the San Vicente Dam and Reservoir, and a pipe line and conduit from said San Vicente Reservoir to a connection with the City's distributing water mains to be located at Lakeside, in said County and State. That the total amount of said bonded indebtedness outstanding at this date is \$2,000,000.00.

That the total amount of the bonded indebtedness authorized and incurred by said The City of San Diego is \$23,276,474.83.

That the total amount of said bonded indebtedness outstanding at this date is \$18,181,449.83.

Section 2. For the purposes of this election, the territory hereinbefore described shall be referred to and designated as Chollas Heights.

Section 3. Said election shall be held in the district hereinbefore described and referred to **ANYELLA ANYELLA ANYELLA**

121

	multerpar corporations, for the incorporation of such annexed territory in and as a part
	thereof, and for the districting, government and municipal control of such annexed territory,"
- 1	approved June 11, 1913, and amendments therof, and in accordance with the laws of the State
	of California provided.
1	

Section 4. The ballot provided at said election shall be so printed as to state the proposition set out in Section one of this ordinance, in manner and form following: "Shall Chollas Heights be annexed to The City of San Diego, and the property therein be, after such annexation, subject to taxation equally with the property within said City, to pay the following out-

standing bonded indebtedness:

Improvement or improvements for which said indebt- edness was incurred			Amount of bonded in- debted- ness in- curred.	Outstanding at date of first publi- cation of no notice.	
Refunding, Water, Fire Improvement, Sewer Extension, Water Improvement, B Street Conduit, 30th Street Main, Water Extension, Water Enlargement & Reservoir, Boulevard and Road,	Extensions,		260,000.00 600,000.00 37,000.00 140,000.00 199,000.00 75,000.00 54,000.00 59,108.55 265,891.45 151,933.71 70,000.00	<pre>\$ 78,000.00 226,000.00 14,000.00 59,500.00 84,575.00 35,625.00 26,650.00 30,608.55 133,391.45 75.933.71 32,000.00</pre>	$\begin{array}{r} 4-1/2\%\\ 4-1/2\%\\ 4-1/2\%\\ 4-1/2\%\\ 4-1/2\%\\ 4-1/2\%\\ 4-1/2\%\\ 4-1/2\%\\ 4-1/2\%\\ 4-1/2\%\\ 4-1/2\%\\ 4-1/2\%\\ 4-1/2\%\\ 4-1/2\%\end{array}$

	<u></u>	an an a state of the	
Concrete Culvert,	50,000.00	21,500.00	4-1/2%
Fire Department,	65,000.00	27,000.00	4 - 1/2%
Sewer Improvement, Florence Heights Sewer,	52,894.54 12,834.58	24,394.54 3,334.58	4-1/2% 4-1/2%
La Jolla Sewer,	34,112.00	15,112.00	4 - 1/2%
Water Addition,	340,000.00	205,000.00	4-1/2%
North Park Sewer,	92.500.00	55,000.00	4 - 1/2%
Switzer Canyon Sewer, West Side Sewer,	26,000.00 74,500.00	16,250.00	4 - 1/2%
Park Improvement,	1,000,000.00	44,500.00 625,000.00	4 -1 /2% 4 - 1/2%
Harbor Improvement, 1912	1,000,000.00	650,000.00	$\frac{1}{4-1/2\%}$
Fire Department,	80,000.00	52,000.00	4 - 1/2%
North & East Sewer Extensions,	120,000.00	78,000.00	4-1/2%
Street Improvement, Water Extension, 1913	54,000.00 340,000.00	34,750.00 221,000.00	4-1/2% 4-1/2%
Playgrounds Purchase,	75,000.00	48,750.00	4-1/2%
Municipal Improvement (Comfort Station),	10,000.00	3,000.00	$\frac{1}{4} - \frac{1}{2}$
Water Improvement, 1913,		1,687,500.00	4 - 1/2%
Water Development,	275,000.00	192,500.00	$\frac{4-1}{2\%}$
Park Improvement No. 2, Water Conservation,	850,000.00 705,000.00	578,750.00 494,125.00	5% 5%
Water Improvement,	1,500,000.00	1,050,000.00	$\frac{3}{4}$ - 1/2%
Harbor Improvement, 1914,	400,000.00	280,000.00	5%
Dulzura Conduit,	100,000.00	75,000.00	5%
Lower Otay Dam,	682,200.00	526,700.00	5% 5% 55% 55%
Barrett Dam, Otay Pipe Line & Distributing System,	፟ ≵, 000.000.00 200,000.00	850,000,00 170,000,00	5% 5%
Tide Street Improvement,	80,000.00	68,000.00	5%
San Diego Pier,	250,000.00	212,500.00	5% 5%
Barrett Dam Completion,	500,000.00	437,500.00	5%
Imperial Avenue Improvement,	70,000.00	55,000.00	5% 5% 5%
Balboa Park Boulevard, Stand Pipe and Mains,	30,000.00 325,000.00	21,000.00	5% 5%
Municipal Pier No. 2,	495,500.00	458,000.00	5%
Bonita Pipe Line,	400,000.00	370,000.00	5% 5% 5%
Harbor Bulkhead,	250,000.00	242,000.00	5%
South Warehouse,	225,000.00	219,000.00 4,387,500.00	5% 5%
El Capitan Dam, Trunk Line Sewer,	4,500,000.00 100,000.00	4,387,500.00 87,500.00	5% 6%
San Dieguito Water,	500,000.00	500,000.00	$\frac{4-1}{2\%}$
Sutherland Dam,		2,000,000.00	4-1/2%
' Total bonded indebtedness of The C	lity of S an Diego	authorized and in-	ourred
being \$23,276,474.83.		••••••••••••••••••••••••••••••••••••••	· · · · · ·
	ing of the Ottom	e Ben Die an	- · ·
Total outstanding bonded indebtedn being \$18,181,449.83.	leas of the City o	i san Diego	
	:	•	•
	: YES	•	•
	•	1	•
	•		
	· ·	· · · · · · · · · · · · · · · · · · ·	
"Shall Chollas Heights	be ann	exed to The City	•
of San Diego, and the property the			
subject to taxation equally with t	the property within		
pay the following outstanding bond	led indebtedness:		
Improvement or	Amount of	Outstanding	Maximum
improvements for	bonded in-	at date of	rate or
which said indebt-	debtednes s	first publi-	interest
edness was incurred.	incurr ëd .	cation of	payable.
		notice.	

				•	
Refunding, Water, Fire Improvement, Sewer Extension, Water Improvement, B Street Conduit, 30th Street Main, Water Extension, Water Enlargement & Extensions, Reservoir, Boulevard and Road Concrete Culvert, Fire Department, Sewer Improvement, Florence Heights Sewer, La Jolla Sewer, Water Addition, North Park Sewer, Switzer Canyon Sewer West Side Sewer,		59,108.55 265,891.45 151,933.71 70,000.00 50,000.00 65,000.00 52,894.54 12,834.58 34,112.00 240,000.00 92,500.00 26,000.00 74,500.00	78,000.00 226,000.00 14,000.00 59,500.00 84,575.00 35,625.00 26,650.00 30,608.55 133,391.45 75,933.71 32,000.00 21,500.00 21,500.00 24,394.54 3,334.58 15,112.00 205,000.00 16,250.00 44,500.00		$\begin{array}{c} 4-1/2\%\\ 4-1/2\%$
Switzer Canyon Sewer			16,250.00		
West Side Sewer, Park Improvement,	1	,000,000.00	625,000.00		4 - 1/2%
Harbor Improvement, 1912,	. l	,000,000.00	650,000.00	(-4 = 1/2%
Fire Department North & East Sewer Extensions,		80,000.00 120,000.00	52,000.00 78,000.00	(4-1/2% 4-1/2%
Street Improvement,		54,000.00	34,750.00		$\frac{1}{4-1/2\%}$
Water Extension, 1913,		340,000.00	221,000.00		4 - 1/2%
Playgrounds Purchase,		75,000.00	48,750.00		4-1/2%

Municipal Improvement (Comfort Station),	10,000.00	3,000100	4-1/2%
Water Improvement, 1913,	2,500,000.00	1,687 ,500.00	4 - 1/2%
Water Development,	275,000.00	192,500.00	4 - 1/2%
Park Improvement No. 2	850,000.00	578,750.00	5%
Water Conservation,	705,000.00	494,125.00	5%
Water Improvement,	1,500,000.00	1,050,000.00	4-1/2%
Harbor Improvement, 1914,	400,000.00		5%
Dulzura Conduit,	100,000.00		5%
Lower Otay Dam,	682,200.00		5% 5%
Barrett Dam,	1,000.000.00	850,000.00	5%
Otay Pipe Line & Distributing System,	200,000.00	170,000.00	50
Tide Street Improvement,	80,000.00	68,000,00	50
	250,000.00		50
San Diego Pier		212,500.00	570 5 <i>0</i> 1
Barrett Dam Completion,	500,000.00	437,500.00	5% F
Imperial Avenue Improvement,	70,000.00	55,000.00	5%
Balboa Park Bouleward	30,000.00	21,000.00	5%
Stand Pipe and Mains,	325,000.00	298,000.00	5%
Municipal Pier No. 2,	495,500.00	458,000.00	5%
Bonita Pipe Line,	400,000@00	370,000.00	5%
Harbor Bulkhead,	250,000.00	242,000.00	5%
South Warehouse,	225,000.00	219,000.00	5%
El C _a pitan Dam,	4,500,000.00	4,387,500.00	5%
Trunk Line Sewer,	100,000.00	87,500.00	6%
San Dieguito Water,	500,000,00	500,000.00	4 - 1/2%
Sutherland Dam,	2,000,000.00	2,000,000.00	4 - 1/2%
		, ,	· · / /*

Total bonded indebtedness of The City of San Diego authorized and incurred being \$23,276,474.83.

Total oufstanding bounded indebtedness of The City of San Diego being \$18, 181, 449.83.

:	:	:
: NO	:	:
:	:	:
:	•	

In addition to thendirections which the General Law of the State requires to be printed on the ballot, it shall contain the following directions to the voter: "If you desire to vote in favor of the annexation of Chollas Heights to the City of San Diego, stamp a cross (X) in the voting square at

the right of and opposite the word "Yes," which is in the square at the right of the first proposition. If you desire to vote against such annexation, stamp a cross (X) in the voting square at the right of and opposite the word "No," which is in the square at the right of the second proposition." In respects not provided for in this ordinance, the ballot to be used at said election, as to its form, shall conform to the provisions of the General Law of the State of California touching municipal elections, and in accordance with the Act of the Legislature of the State of California of 1913, entitled, "An Act to provide for the

alteration of the boundaries of and for the annexation of territory to municipal corporations, for the incorporation of such annexed territory in and as a part thereof, and for the districting, government and municipal control of such annexed territory," approved June 11, 1913, in effect August 10, 1913, and the acts amendatory thereof and supplemental thereto.

Section 5. Electors voting at said election shall indicate their choice on said proposition by stamping a cross (X) in the voting square at the right of the word "Yes," or in the voting square at the right of the word "NO."

If an elector shall have stamped a cross (X) in the voting square after the printed word "Yes," the vote of such elector shall be counted in favor of the annexation of the territory referred to in such proposition to The City of San Diego; and if an elector shall have stamped a cross (X) in the voting square after the printed word "No," the vote of such elector shall be counted against such annexation.

Section 6. For the purpose of this said election, the election precinct of said Chollas Heights, is hereby bounded and defined as follows:

All that portion of the County of San Diego, State of California, embraced within the following described boundaries, to-wit:

Beginning at the northwest corner of Lot 58 of a portion of the Ex Mission Lands of San Diego (commonly known as Horton's Purchase), according to map thereof No. 283, filed in the office of the County Recorder of said San Diego County March 9, 1878, said point being also on the easterly boundary line of the Pueblo Lands of The City of San Diego; thence easterly along the northerly line of said Lot 58, and the northerly line of Lot 57 of a portion of the Ex Mission Lands of San Diego, according to said map No. 283, to the northwest corner of Alta Vista Suburb, according to map thereof No. 1008, filed in the office of the County Recorder of said San Diego County; thence southerly along the westerly line of said Salta Vista Suburb to the southwest corner of said Alta Vista Suburb; thence easterly along the southerly line of said Alta Vista Suburb to the southeast corner of said Alta Vista Suburb, said point being on the boundary line of The City of San Diego; thence southerly along the easterly line of Lots 61, 66 and 70, of a portion of the Ex Mission Lands of San Diego, according to said map No. 283, to a point on the easterly line of said Lot 70, distant thereon 217.80 feet southerly from the northeast corner of said Lot 70; thence westerly parallel with and distant 217.80 feet at right angles southerly from the northerly line of said Lot 70 and the northerly line of Lot 69, of said Ex Mission Lands of San Diego, according to said map No. 283, to the easterly boundary line of the Pueblo Lands of The City of San Diego hereinbefore mentioned; thence northerwesterly along said easterly boundary line to the point of beginning; being all of Lots 57, 58, 59, 60, 61, 66, 67, 68, and a portion of Lots 69, and 70 of a portion of the Ex Mission Lands of San Diego, according to said Map No. 283.

The polling place and officers of said election in said precinct are as follows: Polling Place: Highland Square Tract office, Highland Avenue between National Avenue and Boston Avenue.

Inspector: Oscar J. Albrecht Judges: Harry R. Roberts and Fred Fraysse.

Section 7. The City Clerk of The City of San Diego is hereby directed to procure and have printed the requisite number of ballots and other printed matter, and to procure whatever supplies may be necessary for use in said Special Election as may be required by law; and there is hereby appropriated out of the Special Election Fund the sum of Three Hundred Fifty Dollars (\$350.00), to meet the expenditures authorized to be made by said Clerk, and the other expenses incidental to said election.

Section 8. The City Clerk of said City is further hereby directed to cause a notice of this election to the qualified voters of said Chollas Heights above described, to be published at least once a week for a period of four (4) successive weeks next preceding the date of said election, after this ordinance goes into effect, such publication to be made in La Mesa Scout, a newspaper of general circulation published in the County of San Diego, outside of The Citybof San Diego.

Section 9. This ordinance shall take effect and be in force on the thirty-first day from and after its passage and approval.

Presented by

Form approved by (S. J. Higgins. AUDITOR'S CERTIFICATE. I Hereby Certify that the appropriation made, or indebted ness incurred, by reason of the provisions of the annexed ordinance, can be made or incurred without the violation of any of the provisions of the Charter of the City of San Diego, California.

Dated 11-21, 1926, 102.

H. L. MOODY

Auditor of the City of San Diego, California. Passed and adopted by the Common Council of the City of San Diego, California, this 22d day of November 1926, by the following vote, to-wit: AYES-Councilmen Bruschi, Heilbron, Held, Maire and Stewart. NOES- None.

ABSENT- None.

(1, 1, 2)

(SEAL)

and signed in open session therof by the President of said Common Council, this 22d day of November 1926.

> JOHN L. BACON President of the Common Council of the City of San Diego, California.

I HEREBY CERTIFY that the foregoing ordinance was by a two-thirds vote of all the members of the said Common Council, present, put on its final passage at its first reading, this 22d day of November 1926.

ALLEN H. WRIGHT City Clerk of the City of San Diego, California, and Ex-officio Clerk of the Common Council of the said City of SanDiego. By FRED W. SICK

Deputy.

I HEREBY APPROVE the foregoing ordinance this 22d day of November, 1926. JOHN L. BACON Mayor of the City of San Diego, California.

(SEAL) · Attest: ALLEN H. WRIGHT City Clerk of the City of San Diego, California. By FRED W. SICK

Deputy.

ORDINANCE NO. 10780 AN ORDINANCE ESTABLISHING THE GRADE OF THE ALLEY IN BLOCK 74, PARK VILLAS IN THE CITY OF SAN DIEGO, CALIFORNIA, BETWEEN THE NORTH LINE OF DWIGHT STREET AND THE SOUTH LINE OF LANDIS STREET.

BE IT ORDAINED, by the Common Corncil of the City of San Diego, California, as follows:

Sectionl. That the grade of the alley in block 74, Park Villas, in the City of San Diego, California, between the north line of Dwight Street and the south line of Landis Street. be, and the same is hereby established as follows:

At the intersection of the west line of said alley and the north line of Dwight Street, establish the grade at 291.70 feet; at the intersection of the east line of said alley with the north line of Dwight street at 292.00 feet.

At a point on the east line of said alley distant 50 feet north of the north line of Dwight Street, establish the grade at 292.30 feet; at a point on the east line of said alley distant 170.00 feet north of the last named point, at 297.20 feet; at a point on the east line of said alley distant 150 feet north of the last named point at 299.50 feet; at a point on the east line of said alley distant 170 feet north of the last named point, at 300.35 feet; at a point on the east line of said alley distant 10 feet north of the last point, at 300.52 feet; at a point on the east line of said alley distant 10 feet north of the last named point, at 300,94 feet; at a point on the east line of said alley distant 20 feet north of the last named point, at 302.00 feet.

At the inteffection of the east line of said alley with the south line of Landis Street, establish the grade at 303.80 feet.

At a point on the west line of said alley distant 50 feet north of the north line of Dwight Street, establish the grade at 292.30 feet; at a point on the west line of said alley distant 170.00 feet north of the last named point, at 297.00 feet; at a point on the west line of said alley distant 150 feet north of the last named point, at 299.50 feet; at a point on the west line of said alley distant 170 feet nor th of the last named point, at 300.16 feet; at a point on the west line of said alley distant 10 feet north of the last named point, at 300.74 feet.

At the intersection of the west line of said alley and the south line of Landis Street, at 302.90 feet.

Section 2. And the grades of said alley between the points hereinbefore mentioned shall have a uniform ascent and descent; all of said grade elevations to be above the datum line of levels as fixed bt Ordinance No. 3950 of the Ordinances of said City.

Section 3. This Ordinance shall take effect and be in force immediately upon its passage and approval.

Approved as to form by H. R. Thorp

Deputy City Attorney.

PRESENTED BY CITY ENGINEER.

I HIADA GULGILASTRAT TRA -Passed and adopted by the Common Council of the City of San Diego, California, this 29th day of November 1926, by the following vote, to-wit: AYES- Councilmen Bruschi, Heilbron, Held, Maire and Stewart. NOES- None. ABSENT- None. and signed in open session thereof by the President of said Common Council, this 29th day of November, 1926. JOHN L. BACON President of the Common Council of the City of San Diego, California. I HEREBY CERTIFY that the foregoing ordinance was by a two-thirds vote of all the members of the said Common Council, present, put on its final passage at its first reading. this 29th day of November, 1926. ALLEN H. WRIGHT City Clerk of the City of San Diego, California, and Ex-Officio (SEAL) nClerk of the Common Council of the said City of San Diego. By FRED W. SICK Deputy. I HEREBY APPROVE the foregoing ordinance this 29th day of November 1926. (SEAL) Attest: JOHN L. BACON Mayor of the City of San Diego, California. ALLEN H. WRIGHT City Clerk of the City of San Diego, California. By FRED W. SICK Deputy.

I HEREBY CERTIFY that the above and foregoing is a full, true and correct copy of Ordinance No. 10779 of the Ordinances of the City of San Diego, California, as adopted by the Common Council of said City on the 22d day of November, 1926, and approved by the Mayor of said City on the 22d day of November, 1926, and of Ordinance No. 10780 of the Ordinances of the City of San Diego, California, as adopted by the Common Council of said City on the 29th day of November, 1926, and approved by the Mayor of said City on the 29th day of November, 1926.

ALLEN H. WRIGHT City Clerk of the City of San Diego, California.

adstrom Deputy.

O R D I N A N C E N O . 10781 AN ORDINANCE FIXING AND DECLARING THE BUDGET ALLOWANCES

OF THE CITY OF SAN DIEGO AND THE VARIOUS DEPARTMENTS THE REOF FOR THE FISCAL YEAR BEGINNING JANUARY 1st, 1927, AND CREATING AND ESTABLISHING OFFICES AND EMPLOYMENTS IN SAID DEPARTMENTS, AND FIXING COMPENSATIONS APPURTENANT THE RETO.

BE IT ORDAINED by the Common Council of the City of San Diego as follows: SECTION L. For the fiscal year beginning January 1st, 1927 the budget allowances for the City of San Diego and the various departments thereof, and the offices and employments therein, and the compensations appurtenant thereto, be, and the same are hereby fixed, created and declared to be as follows;

1 70 000

50

INDEX AND SUMMARY, BUDGET ALLOWANCES OF YEAR 1927.

PAGE SECTION	DEPARTMENTS BUREAUS ALLOWANCES
2	Fire Department
3	Police Department
4	Public Health Department
5	City Pound
6	Mount Hope Cemetery
7	Civil Service Department.
8	Operating Department; General Expense \$40,922.00
U .	Engineering 140,497.50
	Inspections 31,229.00
	Planning & Zoning 53,995.00
· · · ·	Public Buildings 19,052.00

		Water Divisions 479,009.50	
		Streets & Bridges 269,940.00	
		Sewers & Drainage 48,660.00	
0		Garbage & Rubbish 171,050.00	
		Vocational Home 5,500.00	
		E S D Water System 22,362.49	
•	•	$N_{11} St. et al 35,000.00 1,267,217.49$	
	. 9	Treasurer and Tax Collector.	
	. 10	•	
,	11	Legal Department	
	12	Auditing Department	
	13 14	Assessor Department	
•	14	City Clerk Department	
	15	Administration Mayor of City 2,970.00.	
<u> </u>		Common Council 4,820.00	
•••		City Justice 6,490.00	
•		General Expenses 105,292.50 119,572.50	
•	16	Special Election Department	
		2,498,185.99	
		Less Estimated Revenue	-
•			
	-	Total City Funds for .90¢ rate 1,228,950.99	
	17	Bond Interest and Sinking Funds	
	. 18	Balboa Park-alone	
•	· 10		
		Zoo Gardens. 23,600.00	
•		Fine Art Gallery 20,000.00	
		S. D. Museum. 10,000.00 200,640.00	
-	19	Public Library	

Playgrounds. 20 61,205.00 Pueblo Lands (Municipal Farm). . . . 21 26,000.00 22 Tree Planting and Maintenance. 13,000.00 23 City Employees. Retirement Fund. 16,300.00 Water Depreciation (Income 10% water sold). . 24 25 Vrooman Act Improvements (Income-Assessments) 26 San Diego Harbor (On own Revenues).

Total for Tax Levy. . .

2,997,085.99

(See printed copy annexed).

SECTION 27. Each department of the City of San Diego shall limit its expenditures to the amount and for the purposes set forth under the respective departmental titles and designations by serial number.

SECTION NO. 28. No transfer from one fund to another shall be made unless by special direction of the Common Council manifested by Ordinance. Every requisition issued with Ordinance No. 5051, in addition to all other matters, shall contain the maximum amount of the charge to be made against the item drawn upon, and no expenditure shall be made which exceeds the maximum figure contained in the requisition therefor, and any claim based upon an amount exceeding the maximum amount contained in said requisition shall be invalid as against the City of San Diego, Each requisition shall be presented to the City Auditor for his approval as to funds before any indebtedness thereon shall be incurred and before any claim based upon said requisition shall be come a legal charge against any item contained in this ordinance. It shall be unlawful for any department to expend during any one month of the ensuing fiscal year more than one-twelfth of the amount allotted to said department for said fiscal year, except as may be by Ordinance of the Common Council otherwise provided, and that except all items contained in this Ordinance prefixed by a (*) shall be exempt from said one-twelfth allotment.

SECTION NO. 29. All moneys deposited to the credit of the General Fund for the installation of new services and extensions in the Water Department, shall, by Auditor's transfer, be credited to Item P-34 of the Operating Department.

All moneys deposited to the credit of the General Fund for upkeep and repair of paved streets, shall, by Auditor's transfer, be credited to Item P-55 of the Operating Department.

All moneys deposited to the credit of the General Fund for the installation of sewer laterals and extensions, shall, by Auditor's transfer, be credited to Item P-63 of the Operating Department.

SECTION NO. 30. There is hereby appropriated out of the General Fund of the City of San Diego to the departments named in the foregoing sections of this ordinance the varions sums of money specified therein, for the purpose of conducting the business of said departments of the city government during the fiscal year beginning January 1st, 1927. SECTION NO. 31. This is an ordinance for the immediate preservation of the public

SECTION NO. 31. This is an ordinance for the immediate preservation of the public peace, health and safety, and one of urgency, and shall take effect and be in force from and after its passage and approval.

The facts constituting the urgency in this case are that by reasons of the provisions of the charter requiring the Common Council and Auditor to estimate the probable expenditures of the various departments for the ensuing fiscal year and the additional fact that the tax rate for said fiscal year shall be based upon said estimated expenditures, it is necessary that an ordinance limiting the amounts to be expended by the various departments should be in effect as of January 1st, 1927.

Respectfully submi	tted,	
	H. L. MOODY,	
ð		City Auditor
Approved:		· .
S. J. HIGGINS City Attorney.	• • • •	
		, P ~
AUDITOR'S ESTIMATE	OF REVENUE FOR	
, FISCAL YEAR, 1927-	- By Departments	
SOURCE OF REVENUE	RECEIVED TO	ESTIMATE FOR
AS ESTIMATED YEAR 1926	SEPT. 30/26	YEAR 1927
TAX COLLECTOR:		· ,
Municipal licenses	43,465.81	50,000.00
All other licenses 8,555.00	8,900.00	
Fees, Delinquent lights, sales	2,109.71	2,500.00
TREASURER:	.,	.,
Interest on money loaned.to Banks40,500.00	35,956.53	40,500.00
2% Franchise, S.D.Cons.Gas Co. 34,602.00	40,983.55	41,000.00
do . S.D.Elect.Ry.Co. 24,273.00	28,427.34	29,500.00
do Pacific Tel. 18,065.00	21,257.37	21,500.00
	132.93	135.00
do , Union.011 Co 130.00 do	102.30	100.00
	•	
	 124 . 15	125.00
do . All other, sundry	23,655,29	26,000.00
Auditor's Estimates & Miscellany.26,150.00		20,000.00
AUDITOR:	17.067.64	13,050.00
State Compensation Insurance 13,280.00	13,067.64 72.50	75.00
Fees, and miscellany 100.00	3,421.31	150.00
Repaid warrants	0,421.01	100.00
CITY CLERK	400 DE	550.00
Fees.and miscellany 300.00	497.75	550.00
CITY JUSTICE:		70.000.00
Violation of Ordinances, etc 35,100.00	36,731.31	38,000.00
SHERIFF:	7 WN3 WO	4 000 00
Balances of Justice fines 4,400.00	3,771.70	4,000.00
HEALTH DEPARTMENT.		97 000 00
Permits and fees 19,700.00	21,753.75	23,000.00
PURCHASE DEPARTMENT:		
Leases and rentals 2,175.00	2,495.42	2,600.00
Sales of rubbish, etc 4,415.00	. 3,321.06	4,500.00
Discarded material, Auctions, etc. 1,270.00	6,112.56	1,400.00
	•	

OPERATING DEPARTMENT Sales of water. 804,815.00 631,565.95 850,000.00 Delinquent bills, penalties 6,875.00 7,665.00 8,000.00 Meter tests and miscellany 3,340.00 6,563.34 7,000.00 Rental of equipment. . . 1,250.00 535.09 1,000.00 Sewer permits. 5,092.00 4,722.50 6,000.00 Engineer permits, maps, stakes2,370.00 1,337.34 2,500.00 Building permits, Boilers, H. Mov18, 940.00 17,447.00 20,000.00 Gas,Elect.permits,licenses 26,750.00 22,942.50 30,000.00 1,075.00 Street, Shops, labor&Material 3,046.43 3,100.00 Comfort station, privilegesetc 1,040.00 324.43 1,000.00 Vocational Home, boarding. 1,065.00 671.50 1,100.00 Pueblo Farmsstock, grain, etc. 12,000.00 12,000.00 12,000.00 City Pound, impounding animals 110.00 137.00 150.00 8,095.00 IMPOUNDING: Morena reservoir 11,050.00 10,000.00 Barrett reservoir 2,100.00 do 2,366.00 2,500.00 do Upper Otay 2,150.00 186.50 300.00 Lower' Otay do 6,080.00 6,218.85 7,000.00 GENERAL INCREASE OF ESTIMATE 11,000.00 -----_____ \$1,200,326.00 \$1,022,082.11 \$1,269,235.00 AUDITOR'S CERTIFICATE. I HEREBY CERTIFY that the appropriation made, or indebtedness incurred, by reason of the provisions of the annexed ordinance, can be made or incurred without the violation of any of the provisions of the Charter of the City of San Diego, California. Dated 11-29-1926., H. L. MOODY Auditor of the City of San Diego, California. Passed and adopted by the Common Council of the City of San Diego, California, this 29th day of November 1926, by the following vote, to-wit: AYES-Councilmen Bruschi, Heilbron, Held, Maire and Stewart. NOES- None. ABSENT- None. and signed in open session thereof by the President of said Common Council, this 29th day of November, 1926. JOHN L. BACON President of the Common Council of the City of San Diego, California. I HEREBY CERTIFY that the foregoing ordinance was by a two-thirds vote of all the members of the said Common Council, present, put on its final passage at its first reading, this 29th day of November, 1926. ALLEN H. WRIGHT . (SEAL) City Clerk of the City of San Diego, California, and Ex- ~ Officio Clerk of the Common Council of the City of San Diego. By FRED W. SICK Deputy. I HEREBY APPROVE the foregoing ordinance this 29th day of November, 1926. JOHN L. BACON Mayor of the City of San Diego, California. (SEAL) Attest: ALLEN H. WRIGHT CITY CLERK OF THE CITY OF SAN DIEGO, CALIFORNIA. By FRED W. SICK Deputy. I HEREBY CERTIFY that the above and foregoing is a full, true and correct copy of Ordinance No. 10781 of the Ordinances of the City of San Diego, California, as adopted by the Common Council of said City on the 29th day of November, 1926, and approved by the Mayor of said City on the 29th day of November, 1926.

	AL	LEN H. WI	\mathtt{RIGHT}		
CIty clerk	of the	City of	San Die	o, Califor	nia.
CIty clerk By Jugus	1 M	n. Ika	detro	Depu	ty.
		C	•		

CONDINANCE NO 1000

127

AN ORDINANCE INCORPORATING CERTAIN TERRITORY IN PACIFIC BEACH IN THE CITY OF SAN DIEGO, CALIFORNIA, INTO B ZONE, AS DEFINED BY ORDINANCE NO. 8924 OF THE ORDINANCES OF SAID CITY.

FOR THAT WHEREAS, a petition has been filed with the Common Council of The City of San Diego, as contained in Document No. 193443, asking that certain territory in Pacific Beach, in the City of San Diego, be incorporated in B Zone, as such zone is defined in Ordinance No. 8924 of the ordinances of said City and amendments thereto; and

WHEREAS, pursuant to the terms of said ordinance said petition was referred to the City Planning Commission, which said Commission fixed and determined a time and place for hearing the said petition; and

WHEREAS, after due notice duly and regularly given, a hearing was duly held at said time and place, and all persons interested ware given an opportunity to appear and be heard before said Planning Commission; and

WHEREAS, said Planning Commission having duly considered said application to zone said property in accordance with the terms and provisions of said Ordinance No. 8924 as amended, and having recommended to the Common Council that said petition be granted; and

WHEREAS, said Common Council being of the opinion that the best interests of the people of the City of San Diego will be subserved by adopting said recommendation, NOW, THEREFORE,

BE IT ORDAINED, By the Common Council of the City of San Diego, as follows

Section 1. That certain territory situated in Pacific Beach, in the City of San Diego, California, and more particularly described as follows, 'to-wit:

Beginning at the intersection of the northerly line of Agate Street with the westerly line of Pacific Beach Vista Tract; thence northerly along the westerly line of Pacific Beach Vista Tract and northerly along the westerly line of the Buena Vista Tract to the northerly line of the Buena Vista Tract; thence easterly along the northerly line of the Parena Vista Tract to the easterly line of the Buena Vista Tract; thence southerly along the easterly line of the Buena Vista Tract to the northerly line of Van Nyys Street; thence westerly along the northerly line of Wan Nuys Street to the westerly line of Allison Street; thence southerly along the westerly line of Allison Street to the northerly line of Agate Street; thence westerly along the northerly line of Agate Street to the place of beginning;

Be, and the same is hereby incorporated in "B" Zone as said zone is described, defined and bounded by Ordinance No. 8924 of the ordinances of the City of San Diego, entitled, "An Ordinance providing for the creation in The City of San Diego, California, of five zones, consisting of various districts, and prescribing the classes of buildings, structures and improvements in said several zones, and the use thereof, defining the terms used herein, and prescribing the penalty for the violation hereof," approved January 23, 1923, and amendments thereto.

Section 2. From and after the date of the taking effect of this ordinance no building, structure or improvement shall be erected constructed, established, altered or enlarged in the territory hereinabove described in Section One of this ordinance which is designed, arranged or intended to be occupied or used for any purpose other than dwellings. tenements, hotels, lodging or boarding houses, churches, private clubs, public or semi-public institutions of an educational, philanthropic or eleemosynary nature; railroad passenger stations and the usual accessories located on the same lot or parcel of land with any of said buildings, including the office of a physician, dentist or other person authorized by law to practice medicine, and including private garages containing necessary yand convenient spaces for automobiles.

Section 3. This ardinance shall take effect and be in force on the thirty-first 🖾 😗 day from and after its passage and approval. Form approved by S. J. HIGGINS Presented by

Passed and adopted by the Common Council of the City of San Diego, California, this 22d day of November, 1926, by the following vote, to-wit: AYES- Councilmen Bruschi, Held, Maire and Stewart. NOES- None. ABSENT- Councilman Heilbron and signed in open session thereof by the President of said Common Council, this 22d day of November, 1926.

JOHN L. BACON President of the Common Council of the City of San Diego, California.

I HEREBY CERTIFY that the foregoing ordinance was by a two-thirds vote of all the members of the said Common Council, present, put on its final passage at its first reading, this 22d day of November, 1926.

(SEAL)

ALLEN H. WRIGHT City Clerk of the City of San Diego, California, and Ex-Officio Clerk of the Common Council of the said City of San Diego. By FRED W. SICK.

Deputy. I HEREBY APPROVE the foregoing ordinance this 29th day of November, 1926. JOHN L. BACON.

- MAYOR OF THE CITY OF SAN DIEGO, CALIFORNIA. (SEAL) Attest: ALLEN H. WRIGHT'

City Clerk of the City of San Diego, California. BY FRED W. SICK.

Deputy.

ORDINANCENO. 10783 AN ORDINANCE INCORPORATING CERTAIN TERRITORY IN UNIVERSITY HEIGHTS, IN THE CITY OF SAN DIEGO, CALIFORNIA, INTO C ZONE, AS DEFINED BY ORDINANCE NO. 8924 OF THE ORDINANCES OF SAID CITY.

FOR THAT WHEREAS, a petition has been filed with the Common Council of The City of San Diego, as contained in Document No. 193719, asking that certain territory in The City of San Diego be incorporated in C Zone, as such zone is defined in Ordinance No. 8924 of the ordinances of said City and amendments thereto; and

WHEREAS, pursuant to the terms of said ordinance said petition was referred to the City Planning Commission, which said Commission fixed and determined a time and place for hearing the said petition; and

WHEREAS, after due notice duly and regularly given, a hearing was duly held at said time and place, and all persons interested were given an opportunity to appear and be heard before said Planning Commission; and

WHEREAS, said Planning Commission having duly considered said application to zon said property in accordance with the terms and provisions of said Ordinance No. 8924 as amended, and having recommended to the Common Council that said petition be granted; and

WHEREAS, said Common Council being of the opinion that the best interests of the people of The City of San Diego will be subserved by adopting said recommendation, NOW, THE REFORE,

BE IT ORDAINED By the Common Council of the City of San Diego, as follows;

SECTION 1. That certain territory situated in the City of San Diego, California, and more particularly described as follows, to-wit:

Beginning at the intersection of the northerly line of Polk Avenue with the easterly line of Park Boulevard; thence northerly along the easterly line of Park Boulevard 1.5 to the southerly line of Howard Avenue; thence easterly along the southerly line of Howard Avenue to the westerly line of the Alley in Block 142, University Heights; thence southerly along the westerly line of the alley in said Block 142, University Heights, to the northerly line of Polk Avenue; thence westerly along the northerly line of Polk Avenue to the place of beginning;

Be, and the same is hereby incorporated in "C" Zone, as said zone is described, defined and bounded by Ordinance No. 8924 of the ordinances of The City of San Diego, entitled, "An Ordinance providing for the creation in the City of San Diego, California, of five zones, consisting of various districts, and prescribing the classes of buildings, structures and improvements in said several zones, and the use thereof, defining the terms used herein, and prescribing the penalty for the violation hereof," approved January 23, 1\$23, and amendments thereto.

Section 2. From and after the date of the taking effect of this ordinance no buildings, structure or improvement shall be erected, constructed, established, altered or enlarged in the territory hereinabove described in Section One of this ordinance which is designed, arranged or intended to be occupied or used for any purpose other than a store or establishment for the conduct of a wholesale or retail business; place of amusement; office or offices; studios, conservatories, dancing academies; carpenter shop, cleaning and dyeing works; painting, paper hanging and decorating store; dressmaking; laundry, millinery

plumbing cherritered-

store; photograph gallery; plumbing shop; furniture, storage, roofing or plastering establighment; tailor, tinsmith; undertaker; upholsterer; dog hospitals; cat hospitals; commercial garages; and other similar enterprises or institutions; or for any purpose permitted by this ordinance in the A Zone or B Zone. Section 3. This ordinance shall take effect and be in force on the thirty-first fay i day from and after its passage and approval. Presented by Form approved by S J. HIGGINS Passed and adopted by the Common Council of the City of San Diego, California, this 22d day of November, 1926, by the following vote, to-wit: AYES-Councilmen Bruschi, Held, Maire and Stewart. NOES- None. ABSENT- Councilman Heilbron. and signed in open session thereof by the President of said Common Council, this 22d day of November, 1926. JOHN L. BACON President of the Common Council of the City of San Diego, California. I HEREBY CERTIFY that the foregoing ordinance was by a two-thirds vote of all the members of the said Common Council, present, put on its final passage at its first reading, this 22d day of November, 1926. ALLEN H. WRIGHT City Clerk of the City of San Diego, California, and Ex-Officio Clerk of the Common Council of the said City of San Diego. (SEAL) By FRED W. SICK Deputy. I HEREBY APPROVE the foregoing ordinance this 29th day of November, 1926. JOHN L. BACON Mayor of the City of San Diego, California. (SEAL) Attest: ALLEN H. WRIGHT City Clerk of the City of San Diego, California. By FRED W. SICK. Deputy. ORDINANCE NO. 10784 AN ORDINANCE AMENDING SECTION 5 OF ORDINANCE NO. 10485 OF THE ORDINANCES OF THE CITY OF SAN DIEGO, ENTITLED, "AN ORDINANCE PRESCRIBING SPECIFICATIONS FOR SIDEWALKS, CURBS AND CONCRETE GUTTERS IN THE CITY OF SAN DIEGO, CALIFORNIA, UNDER PUBLIC PROCEEDINGS, AND REPEALING ORDINANCE NO. 6300 OF THE ORDINANCES OF THE CITY OF SAN DIEGO, CALIFORNIA, APPROVED AUGUST 23RD, 1915, AND REPEALING ALL ORDINANCES AND PARTS OF ORDINANCES IN CONFLICT HEREWITH," APPROVED ON THE 21ST DAY OF APRIL, 1926. BE IT ORDAINED By the Common Council of The City of San Diego, as follows: Section 1. That Section 5 of Ordinance No. 10485 of the ordinances of The City of San Diego, entitled, "An Ordinance prescribing specifications for sidewalks, curbs and concrete gutters in The City of San Diego, California, under public proceedings, and repealing Ordinance No. 6300 of the ordinances of The City of San Diego, California, approved August 23rd, 1915, and repealing all ordinances and parts of ordinances in conflict herewith," approved on' the 21st day of April, 1926, be, and the same is hereby amended to read as follows: "Section 5. SIDEWALK: One-course sidewalks shall be not less than four (4) inches in thickness, unless otherwise specified in special plans and specifications for any particular work. Two-course sidewalks shall be constructed with a concrete base not less than four (4) inches in thickness, with a cement mortar wearing surface of not less than one-half (1/2) inch in thickness, unless otherwise specified in special plans and specifications for any particular work.

129

All sidewalks shall be of the width, and constructed at the locations shown upon the plans, drawings and typical cross-sections for the work. In blocks where cement walks have already been constructed any new work shall be located to conform to the same.

There shall be a risie of one-eighth (1/8) inch per foot in the grade of the sidewalk from the curb line to the property line." Section 2. This ordinance shall take effect and he in force on the thirty-first

Section 2. This ordinance shall take effect and be in force on the thirty-first day from and after its passage and approval Form approved by H. R. THORP Presented by Passed and adopted by the Common Council of the City of San Diego, California, this 22d day of November, 1926, by the following vote, to-wit: AYES-Councilmen Bruschi, Heilbron, Held, Maire and Stewart NOES- None. ABSENT-None . and signed in open session thereof by the President of said Common Council, this 22d day of November, 1926. JOHN L. BACON President of the Common Council of the City of San Diego, California. I HEREBY CERTIFY that the foregoing ordinance was by a two-thirds wote of all the members of the said Common Council, present, put on its final passage at its first reading, this 22d day of November, 1926. ALLEN H. WRIGHT City Clerk of the City of San Diego, California, and Ex-Officio Clerk of the Common Council of the said City of San Diego. (SEAL) By FRED W. SICK Deputy. I HEREBY APPROVE the foregoing ordinance this 29th day of November, 1926. JOHN L. BACON. Mayor of the City of San Diego, California. (SEAL) Attest: ALLEN H. WRIGHT City Clerk of the City of San Diego, California. By FRED W. SICK Deputy.

ORDINANCE NO. 10785 AN ORDINANCE APPROPRIATING THE SUM OF \$2100.00 FROM THE WATER DEPRECIATION FUND FOR THE PURPOSEEOF RE-PLACING CERTAIN DEPRECIATED MAINS AND SERVICES. BE IT ORDAINED By the Common Council of The City of San Diego, as follows: Section 1. That the sum of fourteen hundred dollars (\$1400.00), or so much thereof as may be necessary, be, and the same is hereby set aside and appropriated out of the Water Depreciation Fund of The City of San Diego, for the purpose only and exclusively of replacing depreciated water services in C Street, between 25th Street and 30th Street. Section 2. That the sum of four huncred dollars (\$400.00), or so much thereof as may be necessary, be, and the same is hereby set aside and appropriated out of the Water Depreciation Fund of The City of San Diego, for the purpose only and exclusively of replacing the depreciated water main in Main Street, east of Crosby Street. Section 3. That the sum of three hundred dollars (\$300.00) or so much thereof as may be necessary, be, and the same is hereby set aside and appropriated out of the Water Depreciation Fund of the City of San Diego, for the purpose only and exclusively of replacing the depreciated water services in the alley in block 44, City Heights. Section 4. This ordinance shall take effect and be in force on the thirty-first day from and after its passage and approval. AUDITOR'S CERTIFICATE. I HEREBY CERTIFY that the appropriation made, or indebtedness incurred, by reason of the provisions of the annexed ordinance, can be made or incurred without the violation of any of the provisions of the Charter of the City of Sam Diego, California. Dated Territ 11-22, 1926. nudit a of the HitL. MOODY Diego, Auditor of the Bity of San Diego, California. Passed and adopted by the Common Council of the City of San Diego, California, this 22d day of November 1926, by the following vote, to-wit: AYES-Councilmen Bruschi, Heilbron, Held, Maire and Stewart NOES-None ABSENT- None. and signed in open session thereof by the President of said Common Council, this 22d day of November, 1926. JOHN L. BACON President of the Common Council of the City of San Diego, California. I HEREBY CERTIFY that the foregoing ordinance was by a two-thirds bote of all the members of the said Common Council, present, put on its final passage at its first reading, this 22d day of November, 1926. ALLEN H. WRIGHT City Clerk of the City of San Diego, Califnia, and Ex-officio Clerk of the Common Council of the said City of San Diego. (SEAL) By FRED W. SICK Deputy. I HEREBY APPROVE the foregoing ordinance this 29th day of Nov. 1926. JOHN L. BACON Mayor of the City of San Diego, California. (SEAL) A ttest: ALLEN H. WRIGHT City Clerk of the City of San Diego, California. By FRED W. SICK Deputy. ORDINANCE NO. 10786

30

11

AN ORDINANCE APPROPRIATING THE SUM OF \$2000.00 FROM THE RESERVE FUND OF THE CITY OF SAN DIEGO, FOR THE

FURPOSE OF REPAIRING THE OUTFALL SEWER AT LA JOLLA.

WHEREAS, the public interest and necessity of The City of San Diego demands the immediate repair of the outfall sewer at La Jolla, in order to protect the health of the people residing in that vicinity, NOW, THEREFORE,

BE IT ORDAINED By the Common Council of The City of San Diego, as follows: Section 1. That the sum of two thousand dollars (\$2000.00), or so much thereof as may be necessary, be, and the same is hereby set aside and appropriated out of the Reserve Fund of The City of San Diego, for the purpose only and exclusively of repairing the outfall sewer at La Jolla.

Section 2. This is an ordinance for the immediate preservation of the public peace, health and safety, and one of urgency, and shall take effect and be in force from and after its passage and approval. AUDITOR'S CERTIFICATE. I HEREBY CERTIFY that the appropriation made, or indebtedness incurred, by reason of the provisions of the annexed ordinance, gan be made or incurred without the violation of any of the provisions of the Charter of the City of San Diego, California. Dated 11-22, 1926. H. L. MOODY Auditor of the City of San Diego, California. Passed and adopted by the Common Council of the City of San Diego, California, this 22d day of November, 1926, by the following vote, to-wit: AYES-Councilmen Bruschi, Heilbron, Held, Maire and Stewart NOES- None ABSENT-None . and signed in open session thereof by the President of said Common Council, this 22d day of November, 1926. JOHN L. BACON. PRESIDENT OF THE COmmon Council of the City of San Diego, Calif. I HEREBY CERTIFY that the foregoing ordinance was by a two-thirds vote of all the members of the said Common Council, present, put on its final passage at its first reading, this 22d day of November, 1926. ALLEN H. WRIGHT City Clerk of the City of San Diego, California, and Ex-Officio. Clerk of the Common Council of the Said City of San Diego. (SEAL) By FRED W. SICK Deputy. I HEREBY APPROVE the foregoing ordinance this 29th day of Nov: 1926. JOHN L. BACON Mayor of the City of San Diego, California. (SEAL) Attest: BLLEN H. WRIGHT City Clerk of the City of San Diego, California. By FRED W. SICK, Deputy.

I HEREBY CERTIFY that the above and foregoing is a full, true and correct copy of Ordinance Nos. 10782, 10783, 10784, 10785, 10786, of the Ordinances of the City of San Diego, California, as adopted by the Common Council of said City on the 22d day of November, 1926, and approved by thd Mayor of said City on the 29th day of Nowember, 1926. ALLEN H. WRIGHT

City Clerk of the City of San Diego, California.

131

Deputy.

ORDINANCE^UNO. 10787 AN ORDINANCE AUTHORIZING THE PURCHASE OF SEVEN (7) HORSES, AND APPROPRIATING THE SUM OF \$400.00 FROM THE GENERAL FUND IN PAYMENT THEREOF.

BE IT ORDAINED By the Common Council of The City of San Diego, as follows: Section 1. That the Superintendent of the Purchasing Department of The City of

San Diego be, and he is hereby authorized to purchase seven (7) horses from J. J. Richards. Section 2. That the sum of four hundred dollars (\$400.00), or so much thereof as may be necessary, be, and the same is hereby set aside and appropriated out of the General Fund of The City of San Diego, in payment of said horses, the purchase of which is hereinabove authorized.

Section 3. This ordinance shall take effect and be in force on the thirty-first day from and after its passage and approval.

AUDITOR'S CERTIFICATE. I HEREBY CERTIFY that the appropriation made, or indebtedness incurred, by reason of the provisions of the annexed ordinance, can be made or incurred without the violation of any of the provisions of the Charter of the City of San Diego, California. Dated November 22, 1926.

> H. L. MOODY Auditor of the City of San Diego, California. BY C. K. STOUT.

Chief Deputy. Passed and adopted by the Common Council of the City of San Diego, California, this 23d day of November, 1926, by the following vote, to-wit: AyES-Councilmen Bruschi, Held, Maire and Stewart. NOES- None

ABSENT-Councilman Heilbron.

and signed in open session thereof by the President of said Common Council, this 23d day of November, 1926.

> L. C. MAIRE PRO TEMPORE President, of the Common Council of the City of San Diego, Calif. I HEREBY CERTIFY that the foregoing ordinance was by a two-thirds wote of all the

members of the said Common Council, present, put on its final passage at its first reading, this 23d day of November, 1926.

ALLEN H. WRIGHT

(SEAL)

City Clerk of the City of San Diego, California, and Ex-Officio Clerk of the Common Council of the Said City of San Diego. By FRED W. SICK

Deputy.

I HEREBY APPROVE the foregoing ordinance this 29th day of Nov. 1, 1926. JOHN L. BACON

Mayor of the City of San Diego, California.

(SEAL) Attest:

ALLEN H. WRIGHT City Clerk of the City of San Diego, California. By FRED W. SICK

Deputy.

ORDINANCE NO. 10788 AN ORDINANCE AUTHORIZING THE PURCHASE IN THE OPEN MARKET, WITHOUT ADVERTISING FOR BIDS, OF AMCO IRON CULVERT PIPE AND BAND COUPLINGS, AND APPROPRIATING THE SUM OF \$1442.17 FROM THE PUEBLO LANDS IMPROVES MENT FUND IN PAYMENT THEREOF.

BE IT ORDAINED By the Common Council of The City of San Diego, as follows: Section 1. That the Superintendent of the Purchasing Department of The City of San Diego be, and he hs hereby authorized and directed to purchase in the open market, without advertising for bids, AMCO iron culvert pipe and band couplings. Section 2. That the sum of one thousand four hundred forty-two and 17/100 dollars (\$1442.17), or so much thereof as may be necessary, be, and the same is hereby set aside and appropriated out of Item GG-1343, Pueblo Lands Improvement Fund of The City of San Diego, as provided by Ordinance No. 10231, for the purpose only and exclusively of purchasing said pipe and couplings.

Section 3. This ordinance shall take effect and be in force on the thirty-first day from its passage and approval.

AUDITOR'S CERTIFICATE. I HEREBY CERTIFY that the appropriation made, or indebtedness incurred, by reason of the provisions of the annexed ordinance, can be made or incurred without the violation of any of the provisions of the Charter of the City of San Diego, California. Dated November 22, 1926.

> H. L. MOODY Auditor of the City of San Diego, California. By C. K. STOUT.

Chief Deputy.

Passed and adopted by the Common Council of the City of San Diego, California, this 23d day of November, 1926, by the following vote, to-wit: AYES-Councilmen Bruschi, Held, Maire and Stewart

NOES- None

ABSENT-Councilman Heilbron.

and signed in open session thereof by the President of said Common Council, this 23d day of November, 1926.

L. C. MAIRE PRO TEMPORE L. C. MAIRE President of the Common Council of the City of San Diego, Calif. I HEREBY CERTIFY that the foregoing ordinance was by a two-thirds vote of all the members of the said Common Council, present, put on its final passage at its first reading, this 23d day of November, 1926.

> ALLEN H. WRIGHT City Clerk of the City of San Diego, California, and Ex-Officio

Clerk of the Common Council of the said City of San Diego. By FRED W. SICK.

·Deputy.

I HEREBY APPROVE the foregoing ordinance this 29th day of Nov. 1926. JOHN L. BACON

Mayor of the City of San Diego, California.

(SEAL) Attest: ALLEN H. WRIGHT City Clerk of the City of San Diego, Callfornia. By FRED W. SICK

Deputy.

I HEREBY CERTIFY that the above and foregoing is a full, true and correct copy of Ordinance Nos.10787 and 10788 of the Ordinances of the City of San Diego, California, as adopted by the Common Council of said City on the 23d day of November, 1926, and approved by the Mayor of said City on the 29th day of November, 1926.

ALLEN H. WRIGHT City clerk of the City of San Diego, California. NomDeputy.

ORDINANCE CALLING A SPECIAL ELECTION FOR THE SUB-MISSION OF A PROPOSITION TO ANNEX TO THE CITY OF SAN DIEGO CERTAIN ADDITIONAL TERRITORY DESIGNATED AS LAS ALTURAS ANNEX TO THE QUALIFIED ELECTORS RESIDING THERE-IN.

WHEREAS, on the 9th day of November, 1926, a petition was filed with the Common Council of The City of San Diego asking that said The City of San Diego annex to said City certain territory described in said petition, and hereinafter designated as Las Alturas Annex; and

WHEREAS, it appearing to the satisfaction of said Common Council that the names of one-fourth of the qualified electors residing within the territory described in said petition, as shown by the registration of voters of the County of San Diego, in which such territory is situate, appear signed on said petition, as required by Section 2 of the Annexation Act of 1913, NOW, THEREFORE, in pursuance of said Section 2 of said Annexation Act of 1913;

BE IT ORDAINED By the Common Council of The City of San Diego, as follows:

Section 1. That a special election be, and the same is hereby proclaimed and called, to be held in the said territory hereinafter described, on the 25th day of January 1927, at which said election there is hereby submitted to the qualified electors of said hereinafter described territory the following proposition of the Common Council of said City to annex to, incorporate in and make part of The City of San Diego said territory hereinafter described.

PROPOSITION.

Shall the territory herein designated as Las Alturas Annex and particularly described as follows: All that portion of the County of San Diego, State of California, embraced within the following described boundaries, to-wit:

Beginning at the southeasterly corner of Lot 42, of a portion of the Ex-Mission Lands of San Diego (commonly known as Horton's Purchase), according to map thereof No. 283 filed in the office of the County Recorder of said San Diego County March 9, 1878, said corner being on the westerly line of Lot 15 of the Partition of Rancho Mission of San Diego, according to map thereof made under decree in Superior Court Case No. 348, dated January 7th, 1885, and on file in the office of the County Clerk of San Diego County, California; thence northerly along the westerly line of said Lot 15 to the northwesterly corner thereof; thence easterly along the northerly line of said Lot 15 to the northwesterly corner of Las Alturas No. 2, according to map thereof No. 1866 on file in the office of the County Recorder of said San Diego County; thence southerly along the westerly line of said Las Alturas No. 2 to the southwesterly corner thereof; thence westerly in a direct line to the place of beginning; being the west 40 acres of the north 110 acres of Lot 15 of the said Partition of Rancho Mission of San Diego; be annexed to The City of San Diego?

The property above described after such annexation to be subject to taxation equally with the property within The City of San Diego, to pay the following outstanding bonded indebtedness of The City of San Diego, to-wit:

A bond issue of 278,000.00 bearing interest at the rate of 4-1/2% per annum, issued by the Common Council of The City of San Diego, for the purpose of refunding the indebtedness of said City in the sum of \$260,000.00, as evidenced by certain municipal bonds for sewer construction, said issue being authorized by Ordinance No. 483 of the ordinances of said City, passed and adopted by the Common Council of said City December 20, 1897, and approved by the Mayor thereof December 21, 1897, in pursuance of an Act of the Legislature of the State of California, approved March 9, 1897, entitled, "An Act authorizing the Common Council, board of trustees, or other governing body of any incorporated city or town other than cities of the first class, to refund its indebtedness, to issue bonds therefor, and t_p provide for the payment of the same." That the total amount of said bonded indebtedness outstanding at this date is \$78,000.00. A bonded indebtedness of 500,000.00, bearing interest at the rate of 4-1/2%per annum, for the acquisition of a water supply, rights of way, water works, pumps, reservoirs, etc. That the total amount of said bonded indebtedness outstanding at this date is \$226,000.00. A bonded indebtedness of \$37,000.00 for acquiring land and constructing buildings for the Fire Department, bearing interest at the rate of 4-1/2% per annum. That the total amount of said bonded indebtedness outstanding at this date is 514,000.00. A bonded indebtedness of \$140,000.00 for sewer improvements, bearing interest at the rate of 4-1/2% per annum. That the total amount of said bonded indebtedness outstanding at this date is \$59,500.00. A bonded indebtedness of \$199,000.00 for water works improvements, bearing interest at the rate of 4-1/2% per annum. That the total amount of said bonded indebtedness outstanding at this date is \$84,575.00. A bonded indebtedness of \$75,000.00 for construction and completion of the B Street Conduit, bearing interest at the rate of 4-1/2% per annum. That the total amount of said bondedness outstanding at this date is \$35,625.00.

A bonded indebtedness of \$54,000.00 for the replacement of the water main in 30th Street, bearing interest at the rate of 4-1/2% per annum. That the total amount of said bonded indebtedness outstanding at this date is \$26,650.00. A bonded indebtedness of \$59,108.55 for the construction of a water main from

A bonded indebtedness of 359,108.55 for the construction of a water main from 5th Street and University Avenue to the Old Town Reservoir, bearing interest at the rate of 4-1/2% per annum. That the total amount of said bonded indebtedness outstanding at this date is 330,608.55.

A bonded indebtedness of \$265,891.45 for the general enlargement and extension of the water system of The City of San Diego, bearing interest at the rate of 4-1/2% per annum. That the total amount of said bonded indebtedness outstanding at this date is \$133,391.45.

133

A bonded indebtedness of \$151,933.71, for the construction of certain reservoirs and the repair of other reservoirs, bearing interest at the rate of 4-1/2% per annum. That the total amount of said bonded indebtedness outstanding at this date is \$75,933.71.

A bonded indebtedness of \$70,000.00 for the construction of certain boulevards and roads in said City, bearing interest at the rate of 4-1/2% per annum. That the total amount of said bonded indebtedness outstanding at this date is \$32,000.00.

A bonded indebtedness of \$50,000.00 for the construction of seven reinforced concrete culverts, bearing interest at the rate of 4-1/2% per annum. That the total amount of said bonded indebtedness outstanding at this date is \$21,500.00. A bonded indebtedness of \$65,000.00 for the construction of buildings and the com-

A bonded indebtedness of \$65,000.00 for the construction of buildings and the completion of other buildings for the Fire Department of The City of San Diego, bearing interest at the rate of 4-1/2% per annum. That the total amount of said bonded indebtedness outstanding at this date is \$27,000.00.

A bonded indebtedness of \$52,894.54 for the enlargement and extension of the main sewer system of The City of San Diego, bearing interest at the rate of 4-1/2% per annum. That the total amount of said bonded indebtedness outstanding at this date is \$24,394.54.

A bonded indebtedness of \$12,834.58 for the construction of sewers in Florence Heights, bearing interest at the rate of 4-1/2% per annum. That the total amount of said bonded indebtedness outstanding at this date is \$3,334.58. A bonded indebtedness of \$34,112.00 for the La Jolla Sewer System, bearing interest

A bonded indebtedness of \$34,112.00 for the La Jolla Sewer System, bearing interest at the rate of 4-1/2% per annum. That the total amount of said bonded indebtedness outstanding at this date is \$15,112.00.

A bonded indebtedness of \$340,000.00 for the construction of additions to the water system of The City of San Diego, bearing interest at the rate of 4-1/2% per annum. That the total amount of said bonded indebtedness outstanding at this date is \$205,000.00.

A bonded indebtedness of 92,500.00 for the extension and addition to the City's sewer system north of Upas Street and east of Indiana Street, bearing interest at the rate of 4-1/2% per annum. That the total amount of said bonded indebtedness outstanding at this date is \$55,000.00.

A bonded indebtedness of \$26,000.00 for the extension and addition to the City's sewer system north of Juniper Street to University Avenue and east of the City Park; bearing interest at the rate of 4-1/2% per annum. That the total amount of said bonded indebtedness outstanding at this date is \$16,250.00.

A bonded indebtedness of \$74,500.00 for the extension and addition of the City's sewer system in portions of Arnold & Choate's Addition, Mission Hills, Horton's Addition, Palm Heights, Idylwild, Middletown, Middletown Addition, and other adjacent territory, and a gravity line of sewers to carry the sewage handled by the ejector at Fifth Street and University Avenue; bearing interest at the rate of 4-1/2% per annum. That the total amount of said bonded indebtedness outstanding at this date is \$44,500.00.

A bonded indebtedness of \$1,000,000.00 for the improvement of the 1400 acre Public Park, bearing interest at the rate of 4-1/2% annum. That the total amount of said bonded indebtedness outstanding at this date is \$625,000.00.

A bonded indebtedness of \$1,000,00.00 for a municipal wharf, and other harbor improvements, bearing interest at the rate of 4-1/2% per annum. That the total amount of said bonded indebtedness outstanding at this date is \$650,000.00.

A bonded indebtedness of \$80,000.00 for the extension of the fire system of the City, bearing interest at the rate of 4-1/2% per annum. That the total amount of said bond-ed indebtedness outstanding at this date is \$52,000.00.

A bonded indebtedness of \$120,000.00 for the extension of the sewer system of the City, bearing interest at the rate of 4-1/2% per annum. That the total amount of said bond-ed indebtedness outstanding at this date is \$78,000.00.

A bonded indebtedness of \$54,000.00 for the improvement of various streets and highways in The City of San Diego, bearing interest at the rate of 4-1/2% per annum. That the total amount of said bonded indebtedness outstanding at this is \$34,750.00.

A bonded indebtedness of \$340,000.00 for the extension of the water system of the City, bearing interest at the rate of 4-1/2% per annum. That the total amount of said bonded indebtedness outstanding at this date is \$221,000.00.

A bonded indebtedness of \$75,000.00 for the acquisition and equipment of public playgrounds in said City, bearing interest at the rate of 4-1/2% per annum. That the total amount of said bonded indebtedness outstanding at this date is \$48,750.00.

A bonded indebtedness of \$10,000.00 for the construction of a public comfort station, bearing interest at the rate of 4-1/2% per annum. That the total amount of said bonded indebtedness outstanding at this date is \$3000.00.

A bonded indebtedness of \$2,5005,000.00 for the acquisition of water works and

water rights, including lands, dams, damsites, reservoirs, reservoir sites, rights of way, pipe lines, conduits and water filtering plant for the use of said City, bearing interest at the rate of 4-1/2% per annum. That the total amount of said bonded indebtedness outstanding at this date is \$1,687,500.00.

A bonded indebtedness of \$275,000.00 for the improvement of the water system of The City of San Diego, bearing interest at the rate of 4-1/2% per annum. That the total amount of said bonded indebtedness outstanding at this date is \$192,500.00.

A bonded indebtedness of \$850,000.00 for the improvement of Balboa Park, bearing interest at the rate of 5% per annum. That the total amount of said bonded indebtedness outstanding at this date is \$578,750.00.

A bonded indebtedness of \$705,000.00 for the improvement of the water system of The City of San Diego, bearing interest at the rate of 5% per annum. That the total amount of said bonded indebtedness outstanding at this date is \$494,125.00.

A bonded indebtedness of \$1,500,000.00 for the acquisition of water works and water rights, including lands, dam, dam site, reservoir, reservoir site and rights of way, and the right to use wagon roads, telephone lines and other property rights in connection with said water works and property, bearing interest at the rate of 4-1/2% per annum. That the total amount of said bonded indebtedness outstanding at this date is \$1,050,000.00.

A bonded indebtedness of \$400,000.00 for additional harbor improvements in said City, bearing interest at the rate of 5% per annum, That the total amount of said bonded indebtedness outstanding at this date is \$280,000.00.

A bonded indebtedness of \$100,000.00 for the acquisition, construction and completion of the Dulzura Conduit, bearing interest at the rate of 5% per annum. That the total amount of said bonded indebtedness outstanding at this date is \$75,000.00.

A bonded indebtedness of \$682,200.00 for the acquisition, construction and completion of the Lower Otay Dam, bearing interest at the rate of 5% per annum. That the total amount of said bonded indebtedness outstanding at this date is \$526,700.00.

A bonded indebtedness of \$1,000,00.00 for the acquisition, construction and completion of a masonry dam at the Barrett Dam Site, bearing interest at the rate of 5% per annum. That the total amount of said bonded indebtedness outstanding at this date is \$850,000.00.

۰.

A bonded indebtedness of \$200,000.00 for the acquisition, construction and completion of improvements and extensions to the San Diego-Otay wood-stave pipe line, and for the acquisition, construction and completion of extensions and additions to the water distributing system within the City, bearing interest at the rate of 5% per annum. That the total amount of said bonded indebtedness outstanding at this date is \$170,000.00.

ing system within the City, bearing interest at the rate of 5% per annum. That the total amount of said bonded indebtedness outstanding at this date is \$170,000.00. A bonded indebtedness of \$80,000.00 for the improvement of Tide Street in said City, bearing interest at the rate of 5% per annum. That the total amount of said bonded indebted ness outstanding at this date is \$68,000.00.

A bonded indebtedness of \$250,000.00 for the acquisition, construction and completion of a reinforced concrete bulkhead for a solid fill pier in the Bay of San Diego north of the Municipal Pier, and for dredging on either side and at the end of said bulkhead; bear ing interest at the rate of 5% per annum. That the total amount of said bonded indebtedness outstanding at this date is \$212,500.00.

A bonded indebtedness of \$500,000.00 for the completion of Barrett Dam, bearing interest at the rate of 5% per annum. That the total amount of said bonded indebtedness outstanding at this date is \$437,500.00.

A bonded indebtedness of \$70,000.00 for the improvement of Imperial avenue, between 32nd Street and 40th Street, and of 40th Street, from Imperial Avenue to the County Highway, and of Imperial Avenue, through Encanto; bearing interest at the rate of 5% per annum. That the total amount of said bonded indebtedness outstanding at this date is \$55,000.00.

A bonded indebtedness of \$30,000.00 for the improvement of Balboa Park Boulevard, bearing interest at the rate of 5% per annum. That the total amount of said bonded indebted ness outstanding at this date is \$21,000.00.

A bonded indebtedness of \$325,000.00 for the construction of additions to the water distributing system, and the construction of a steel stand pipe in The City of San Diego, bearing interest at the rate of 5% per annum. That the total amount of said bonded indebted ness outstanding at this date is \$298,000.00.

A bonded indebtedness of \$495,500.00 for the construction of Municipal Pier No. 2, bearing interest at the rate of 5% per annum. That the total amount of said bonded indebted ness outstanding at this date is \$458,000.00.

A bonded indebtedness of \$400,000.00 for the acquisition of a second main water conduit from the Lower Otay Reservoir to the Bonita Wye, in the County of San Diego, State of California, bearing interest at the rate of 5% per annum. That the total amount of said bonded indebtedness outstanding at this date is \$370,000.00.

A bonded indebtedness of \$250,000.00 for the acquisition, construction and completion of certain municipal improvements in the Bay of San Diego, which improvements consist of the dredging out of the bottom of the Bay of San Diego between the foot of Columbia Street and a point approximately the foot of Eighth Street, together with the construction of a bulkhead, and the filling of the tide lands back of said bulkhead, bearing interest at the rate of 5% per annum. That the total amount of said bonded indebtedness outstanding at this date is \$242,000.00.

A bonded indebtedness of \$225,000.00 for the improvement and completion of Municipal Pier No. 2, in the Bay of San Diego, bearing interest at the rate of 5% per annum. That the total amount of said bonded indebtedness outstanding at this date is \$219,000.00.

A bonded indebtedness of \$4,500,000.00 for the acquisition of lands, dam site, res ervoir site, rights of way, pipe lines, conduits and water filtering plant for a dam, and the acquisition, construction and completion of a dam at El Capitan Dam Site No. 2, on the San Diego River, in the County of San Diego, bearing interest at the rate of 5% per annum. That the total amount of said bonded indebtedness outstanding at this date is \$4,387,500.00.

A bonded indebtedness of \$100,000.00 for the construction of a trunk line sewer in East San Diego, in The City of San Diego, bearing interest at the rate of 6% per annum. That the total amount of said bonded indebtedness outstanding at this date is \$87,500.00.

A bonded indebtedness of \$500,000.00 for the acquisition of an option to purchase the San Dieguito Water System, located in the County of San Diego, State of California, bearing interest at the rate of 4-1/2% per annum. That the total amount of said bonded indebted ness outstanding at this date is \$500,000.00.

A bonded indebtedness of \$2,000,000.00 for the acquisition, construction and completion of two masonry dams, one at the Sutherland Damsite on the Santa Ysabel Creek, in the County of San Diego, State of California, and the other at the San Vicente Damsite, on the San Vicente Creek, a tributary of the San Diego River, in said County and State, together with the acquisition of lands, reservoirs, reservoir sites, water rights, water-bearing lands, rights of way, and water pumping plants for dams and reservoirs, and the acquisition, construction and completion of pipe lines and conduits connecting said Sutherland Dam and Reservoir with the San Vicente Dam and Reservoir, and a pipe line and conduit from said San Vicente Reservoir to a connection with the City's distributing water mains to be located at Lakeside in said County and State. That the total amount of said bonded indebtedness outstanding at this date is \$2,000,000.00.

That the total amount of the bonded indebtedness authorized and incurred by said The City of San Diego is \$23,276,474.83.

That the total amount of said bonded indebtedness outstanding at this date is \$18,181,449.83.

Section 2. For the purposes of this election, the territory hereinbefore described shall be referred to and designated as Las Alturas Annex.

Section 3. Said election shall be held in the district hereinbefore described and referred to herein as Las Alturas Annex, on the 25th day of January, 1927, and the said elec tion shall be conducted as in this ordinance, and under and in conformity with an Act of the Legislature of the State of California, entitled, "An Act to provide for the alteration of the boundaries of and for the annexation of territory to municipal corporations, for the incorporation of such annexed territory in and as a part thereof, and for the districting, gov ernment and municipal control of such annexed terfitory," approved June 11, 1913, and amendments thereof, and in accordance with the laws of the State of California provided. Section 4. The ballot provided at said election shall be so printed as to state the proposition set out in Section One of this ordinance, in manner and form following: "Shall Las Alturas Annex be annexed to The City of San Diego, and the property therein be, after such annexation, subject to taxation equally with the property within said City, to pay the following outstanding bonded indebtedness: Amount of Outstanding Maximum Improvement or at date of rate of inbonded inimprovements for first publicaterest paydebtedness which said indebtedable. ness was incurred. incurred. tion of notice. _ _ _ _ _ _ _ _ _ _ _ _ _ $\begin{array}{c} 4-1/2\% \\ 4-1/2\% \\ 4-1/2\% \\ 4-1/2\% \\ 4-1/2\% \\ 4-1/2\% \end{array}$ \$ 260,000.00 \$ 78,000.00 Refunding, 600,000.00 226,000.00 Water, : 37,000.00 14,000.00 Fire Improvement, Sewer Extension, 140,000.00 59,500.00 199,000100 84,575.00 Water Improvement, 35,625.00 4 - 1/2%75,000.00 B Street Conduit, 30th Street Main, 54,000.00 26,650.00 4-1/2% Water Extension, 59,108.55 30,608.55 4 - 1/2%

Water Enlargement & Extensions, 265,891.45 4 - 1/2%133,391.45 Reservoir, 151,933.71 75,933.71 4-1/2% 70,000.00 Boulevard and Road, 32,000.00 4 - 1/2%50,000.00 Concrete Culvert, 21,500.00 4 - 1/2%65,000.00 Fire Department, 27,000.00 4-1/2% 52,894.54 Sewer Improvement, 24,394.54 4-1/2% 12,834.58 3,334.58 Florence Heights Sewer, 4 - 1/2%34,112.00 La Jolla Sewer, 15,112.00 4-1/2% Water Addition, 340,000.00 205,000.00 4 - 1/2%North Park Sewer, 92,500.00 4 - 1/2%55,000.00 Switzer Canyon Sewer, ' 26,000.00 16,250.00 4 - 1/2%74,500.00 4-1/2% West Side Sewer, 44,500.00 1,000,000.00 Park Improvement, 4-1/2% 625,000.00 Fire Department, 1912, North & Eest State 4-1/2% 1,000,000.00 650,000.00 80,000.00 4-1/2% 4-1/2% 52,000.00 North & East Sewer Extensions, 120,000.00 78,000.00 Street Improvement, 54,000.00 34,750.00 4-1/2% 4-1/2% Water Extension, 1913, 340,000.00 221,000.00 Playgrounds Purchase, Municipal Improvement (Comfort Station), :75,000.00 48,750.00 4-1/2%4-1/2%4-1/2%10,000.00

 Water Improvement, 1913, 2,500,000.00 1,687,500.00 4-1/2% 5% 5% Water Development, 275,000.00 192,500.00 Park Improvement No. 2, 850,000.00 **578,750,00** Water Conservation, 705,000.00 494,125.00 Water Improvement, 1,500,000.00 1,050,000.00 4-1/2% Harbor Improvement, 1914, 400,000.00 280,000.00 555555 75,000.00 Dulzura Conduit, 100,000.00 682,200.00 Lower Otay Dam, 526,700.00 . Barrett Dam, 1,000,000.00 850,000.00 200,000.00 Otay Pipe Line & Distributing System, 170,000.00. Tide Street Improvement, 80,000.00 68,000.00 5% 5% 5% 250,000.00 San Diego Pier, 212,500.00 Barrett Dam Completion, 500,000.00 437,500.00 Imperial Avenue Improvement, 70,000.00 5% 55,000.00 30,000.00 Balboa Park Boulevard, 21,000.00 5% Stand Pipe and Mains, 325,000.00 ' 298,000.00 5% Municipal Pier No. 2, 495,500.00 458,000.00 5% Bonita Pipe Ling, Harbor Bulkhead, South Warehouse, Bonita Pipe Line, 370,000.00 400,000.00 5% 250,000.00 242,000.00 5% 225,000.00 219,000.00 5% 4,500,000.00 4,387,500.00 5% 100,000.00 Trunk Line Sewer, 87,500.00 6% San Dieguito Water, 4-1/2% 500,000.00 . 500,000.00 2,000,000.00 Sutherland Dam, 2,000,000.00 4-1/2% Total bonded indebtedness of The City of San Diego authorized and incurred being

'\$

\$23,276,474.83. Total outstanding bonded indebtedness of The City of San Diego being \$18,181,449.83

-		 	·	 	
1	:		:		:
;	:	YES	:	:	
	:		:		:

"Shall Las Alturas Annex be annexed to The City of San Diego, and the property therein be, after such annexation, subject to taxation equally with the property within said City, to pay the following outstanding bonded indebtedness:

mprovement or mprovements for hich said indebt- dness was incurred.	Amount of bonded in- debtedness incurred.	Out standing at date of first publi- cation of notice	Mamimum rate of interest payable.
Refunding,	\$ 260,000.00	78,000.00	4-1/2%
later,	600,000.00	226,000.00	4-1/2%
ire Improvement.,	37,000.00	14,000.00	4-1/2%
Sewer Extension,	140,000.00	59,500.00 ·	4-1/2%
later Improvement,	199,000.00	84,575.00	4-1/2%
Street Conduit,	75,000.00	35,625.00	4-1/2%
50th Street Main,	54,000.00	26,650.00	4-1/2%
Jater Extension,	59 ,1 08.55	30,608.55	4 - 1 / 2%
later Enlargement & Extensions,	265,891.45	133,391.45	4-1/2%
Reservoir,	151,933.71	75,933.71	4-1/2%
Boulevard and Road,	70,000.00	32,000.00	4 - 1/2%
oncrete Culvert,	50,000.00	21,500.00	4-1/2%
ire Department,	65,000.00	27,000.00	4-1/2%
Sewer Improvement	52,894.54	24,394.54	4-1/2%
lorence Heights Sewer,	12,834.58	3,334.58	4 - 1/2%
a Jolla Sewer,	34,112.00	15,112.00	4 - 1/2%
later Addition,	340,000.00	205,000.00	4-1/2%
lorth Park Sewer,	92,500.00	55,000.00	4 - 1/2%
Switzer Canyon Sewer,	26,000.00	16,250,00	4-1/2%
lest Side Sewer,	74,500.00	44,500.00	4-1/2%
ark Improvement,	11,000,000.00	625,000.00	4-1/2%
larbor Improvement, 1912,	1,000,000.00	650,000.00	4 - 1/2%
'ire Department	80,000.00	52,000.00	4-1/2%
North & East Sewer Extensions,	120,000.00	78,000.00	4-1/2%
street Improvement,	54,000.00	34,750.00	4-1/2%
later Extension, 1913,	340,000.00	221,000.00	4 - 1/2%
Playgrounds Purchase,	75,000.00	48,750.00	4-1/2%
Iunicipal Improvement (Comfort Station),	10,000.00	3,000.00	4-1/2%
Mater Improvement, 1913,	2,500,000.00	1,687,500.00	4-1/2%
later Development,	275,000.00	192,500.00	4 - 1/2%
Park Improvement No. 2,	850,000.00	578,750.00	5%
Vater Conservation,	705,000.00		

136

			1 050 000 00	1 7/001
Water Improvement,		1,500,000.00	1,050,000.00	4-1/2%
Harbor Improvement, 1914,		400,000.00	280,000.00	5%
Dulzura Conduit,	•	100,000.00	75,000.00	5%
Lower Otay Dam,	,	682,200.00	526,700.00	5%
Barrett Dam,	,	1,000,000.00	850,000.00	5%
Otay Pipe Line & Distributing	System'	200,000.00	170,000.00	5%
Tide Street Improvement,	••••	80,000.00	68,000.00	5%
Sen Diego Pier,	•	250,000.00	212,500.00	5%
Barrett Dam Completion,	•	500,000.00	437,500.00	5%
Imperial Avenue Improvement,	•	70,000.00	55,000.00	5%
Balboa Park Boulevard,		30,000.00	21,000.00	5%
Stand Pipe and Mains,		325,000.00	298,000.00	5%
Municipal Pier No. 2		495,500.00	458,000.00	5%
Bonita Pipe Line,	•	400,000.00	370,000.00	5%
Harbor Bulkhead,		250,000.00	242,000.00	5%
South Warehouse,		225,000.00	219,000.00	5%
El Capitan Dam,	•	4,500,000.00	4,387,500.00	5%
Trunk Line Sewer,		100,000.00	87,500.00	6%
San Dieguito Water,		500,000.00	500,000.00	4-1/2%
Sutherland Dam,		2,000,000.00	2,000,000.00	4-1/2%
	•			-

Total Bonded indebtedness of The City of San Diego authorized and incurred being \$23,276,474.83.

Total outstanding bonded indebtedness of The City of San Diego being \$18,181,449.83.

•	•	•
: NO	:	:
:		:

In addition to the directions which the General Law of the State requires to be printed on the ballot, it shall contain the following directions to the voter:

printed on the ballot, it shall contain the following directions to the voter: "If you desire to vote in favor of the annexation of Las Alturas Annex to the City of San Diego, stamp a cross (X) in the voting square at the right of and opposite the word 'Yes' which is in the square at the right of the first proposition. If you desire to vote against such annexation, stamp a cross (X) in the voting square at the right of and opposite the word 'No,' which is in the square at the right of the second proposition."

In respects not provided for in this ordinance, the ballot to be used at said election, as to its form, shall conform to the provisions of the General Law of the State of California touching municipal elections, and in accordance with the Act of the Legislature of the State of California of 1913, entitled, "An Act to provide for the alteration of the boundaries of and for the annexation of territory to municipal corporations, for the incorporation of such annexed territory in and as a part thereof, and for the districting, government and municipal control of such annexed territory," approved June 11, 1913, in effect August 10, 1913, and the acts amendatory thereof and supplemental thereto.

Section 5. Electors voting at said election shall indicate their choice on said proposition by stamping a cross (X) in the voting square at the right of the word "Yes," or in the voting square at the right of the word "No,"

If an elector shall have stamped a cross (X) in the voting square after the printed word "Yes," the vote of such elector shall be counted in favor of the annexation of the territory refferred to in such proposition to The City of San Diego; and if an elector shall have stamped a cross (X) in the voting square after the printed word "No," the vote of such elector shall be counted against such annexation.

Section 6. For the purpose of this said election, the election precinct of said Las Alturas Annex is hereby bounded and defined as follows:

Beginning at the southeasterly corner of Lot 42, of a portion of the Ex-Mission Lands of San Diego (commonly known as Horton's Purchase), according to map thereof No.283 filed in the office of the County Recorder of Said San Diego County March 9, 1878, said corner being on the westerly line of Lot 15 of the Partition of Rancho Mission of San Diego, according to map thereof made under decree in Superior Court Case No. 348, dated January 7th, 1885, and on file in the office of the County Clerk of San Diego County, California; thence northerly along the westerly line of said Lot 15 to the northwesterly corner thereof; thence easterly along the northerly line of said Lot 15 to the northwesterly corner of Las Alturas No. 2, according to map thereof No. 1866 on file in the office of the County Recorder of said San Diego County; thence southerly along the westerly line of said Las Alturas No. 2 to the southwesterly corner thereof; thence westerly in a direct line to the place of beginning; being the west 40 acres of the north 110 acres of Lot 15 of the said Partition

of Rancho Mission of San Diego.

The polling place and officers of said election in said precinct are as follows: Polling Place: Store, Southwest corner Imperial Ave. & 53rd St. Inspector: Noble R. Stewart Judges: Harold R. Hauser, John L. Davis

Section 7. The City Clerk of The City of San Diego is hereby directed to procure and have printed the requisite number of ballots and other printed matter, and to procure whatever supplies may be necessary for use in said Special Election as may be required by law; andthere is hereby appropriated out of the Special Election Fund the sum of Three Hundred Fifty Dollars (\$350.00) to meet the expenditures authorized to be made by said Clerk, and the other expenses incidental to said election.

Section 8. The City Clerk of said City is further hereby directed to cause a notice of this election to the qualified voters of said Las Alturas Annex above described, to be published at least once a week for a period of four (4) successive weeks next preceding the date of said election, after this ordinance goes into effect, such publication to be made in La Mesa Scout, a newspaper of general circulation published in the County of San Diego, outside of The City of San Diego.

Section 9. This ordinance shall take effect and be in force on the thirty-first day from and after its passage and approval.

AUDITOR'S CERTIFICATE. I HEREBY CERTIFY that the appropriation made, or indebtedness incurred, by reason of the provisions of the annexed ordinance, can be made or incurred without the violation of any of the provisions of the Charter of the City of San Diego, California. Dated 11.29 1926

> H. L. MOODY Auditor of the City of San Diego, California

Passed and adopted by the Common Council of the City of San Diego, California, this 29th day of November 1926, by the following vote, to-wit: AYES- Councilmen Bruschi, Heilbron, Held, Maire and Stewart NOES- None ABSENT- None and signed in open session thereof by the President of said Common Council, this 29th day of November 1926 JOHN L. BACON President of the Common Council of the City of San Diego, California I HEREBY CERTIFY that the foregoing ordinance was by a two-thirds vote of all the members of the said Common Council, present, put on its finan passage at its first reading, this 29th day of November 1926 ALLEN H. WRIGHT City Clerk of the City of San Diego, California, andEx-officio

Clerk of the Common Council of the Said City of San Diego. By FRED W. SICK Deputy.

I HEREBY APPROVE the foregoing ordinance this 29th day of November, 1926. JOHN L. BACON

(SEAL) ATTEST: Mayor of the City of San Diego, California. ALLEN H. WRIGHT

City Clerk of the City of San Diego, California. By FRED W. SICK

De put y.

I HEREBY CERTIFY that the above and foregoing is a full, true and correct copy of Ordinance No. 10789 of the Ordinances of the City of San Diego, California, and adopted by the Common Council of said City on the 29th day of November, 1926, and approved by the Mayor of said City on the 29th day of November, 1926.

ALLEN H. WRIGHT

City Clerk of the City of San Diego, California. By August Deputy.

137

ORDINANCE CALLING A SPECIAL ELECTION FOR THE SUB) MISSION OF A PROPOSITION TO ANNEX TO THE CITY OF SAN DIEGO CERTAIN ADDITIONAL TERRITORY DESIGNATED AS MARSCENE I PARK ANNEX TO THE QUALIFIED ELECTORS RESIDING THEREIN.

WHEREAS, on the 20th day of November, 1926, a petition was filed with the Common Council of The City of San Diego asking that said The City of San Diego annex to said City certain territory described in said petition, and hereinafter designated as Marscene Lark Annex; and

WHEREAS, it appearing to the satisfaction of said Common Council that the names of one-fourth of the qualified electors residing within the territory described in said petition, as shown by the registration of voters of the County of San Diego, in which such territory is situate, appear signed on said petition, as required by Section 2 of the Annexation Act ' of 1913, NOW, THEREFORE, in pursuance of said Section 2 of said Annexation Act of 1913;

BE IT ORDAINED By the Common Council of The City of San Diego, as follows: Section 1. That a special election be, and the same is hereby proclaimed and called, to be held in the said territory hereinafter described, on the 25th day of January, 1927, at which said election there is hereby submitted to the qualified electors of said hereinafter described territory the following proposition of the Common Council of said City to annex to, incorporate in and make part of The City of San Diego said territory hereinafter described. PROPOSITION.

Shall the territory herein designated as Marscene Park Annex and particularly described as follows: All that portion of the County of San Diego, State of California, embraced within the following described boundaries, to-wit:

Beginning at a point on the easterly boundary line of the Pueblo Lands of The City of San Diego, California, south 17°:00' east, 690.15 feet from the northwest corner of Lot 36 of the subdivision; entitled, "Map of a portion of the Ex-Mission Lands of San Diego, A.E. Horton, Proprietor," filed March 9th, 1878, and recorded in Book 5 of Maps, Page 283, in the office of the County Recorder of said San Diego County, California; thence running east on a line parallel to and distant 660 feet south from the north line of Lots 36,37 and 38 of the said Map of a portion of the Ex-Mission Lands of San Diego, to an intersection with the east line of said Lot 38, said parallel line being also the boundary line of The City of San Diego; thence running south along the said east line of Lot 38 of the said Map of a portion of the Ex-Mission Lands of San Diego, to the southeast corner of said Lot 38, said last described course being also the boundary line of The City of San Diego; thence running west along the south line of said Lot 38 to an intersection with the mortheast erly boundary line of the rightof-way of the San Diego & Arizona Railway (Lakeside Branch); thence northwesterly and westerly along the northeasterly and northerly boundary line of The City of San Diego; said boundary line of said Pueblo Lands being also the Doundary line of the rightof said Pueblo Lands being also the boundary line of the Pueblo Lands of San Diego; thence northerly along the said easterly boundary line of the Pueblo Lands of San Diego; thence of beginning; be annexed to The City of San Diego?

The property above described after such annexation to be subject to taxation equally with the property within The City of San Diego, to pay the following outstanding bounded indebtedness of The City of San Diego, to-wit: A bond issue of \$78,000.00 bearing interest at the rate of 4-1/2% per annum, issued

A bond issue of \$78,000.00 bearing interest at the rate of 4-1/2% per annum, issued by the Common Council of The City of San Diego, for the purpose of refunding the indebtedness of said City in the sum of \$260,000.00, as evidenced by certain municipal bonds for sewer construction, said issue being authorized by Ordinance No. 483 of the ordinances of said City, passed and adopted by the Common Council of said City December 20, 1897, and approved by the Mayor thereof December 21, 1897, in pursuance of an Act of the Legislature of the State of California, approved March 9, 1897, entitled, "An Act authorizing the Common Council, board of trustees, or other governing body of any incorporated city or town other than cities of the first class, to refund its indebtedness, to issue bonds therefor, and to provide for the payment of the same." That the total amount of said bonded indebtedness outstanding at this date is \$78,000.00.

A bonded indebt edness of \$600,000.00, bearing interest at the rate of 4-1/2% per a annum, for the acquisition of a water supply, rights of way, water works, pumps, reservoirs, etc. That the total amount of said bonded indebt edness outstanding at this date is \$226,000.00.

A bonded indebtedness of \$37,000.00 for acquiring land and const fucting buildings

for the Fire Department, bearing interest at the rate of 4-1/2% per annum. That the total amount of said bonded indebtedness outstanding at this date is \$14,000.00.

138

2.

* a. .

÷.,

A bonded indebtedness of \$140,000.00 for sewer improvements, bearing interest at the rate of 4-1/2% per annum. That the total amount of said bonded indebtedness outstanding at this date is \$59,500.00.

A bonded indebtedness of \$199,000.00 for water works improvements, bearing interest at the rate of 4-1/2% per annum. That the total amount of said bonded indebtedness outstanding at this date is \$84,575.00

A bonded indebtedness of \$75,000.00 for construction and completion of the B Street Conduit, bearing interest at the rate of 4-1/2% per annum. That the total amount of said bonded indebtedness outstanding at this date is \$35,625.00.

A bonded indebtedness of \$54,000.00 for the replacement of the water main in 30th Street, bearing interest at the rate of 4-1/2% per annum. That the total amount of said indebtedness outstanding at this date is \$26,650.00

A bonded indebtedness of \$59,108.55 for the construction of a water main from 5th Street and University Avenue to the Old Town Reservoir, bearing interest at the rate of 4-1/2% per annum. That the total amount of said bonded indebtedness outstanding at this date is \$30,608.55

A bonded indebtedness of \$265,891.45 for the general enlargement and extension of the water system of The City of San Diego, bearing interest at the rate of 4-1/2% per annum. That the total amount of said bonded indebtedness outstanding at this date is \$133,391.45.

A bonded indebtedness of \$151,933.71, for the construction of certain reservoirs and the repair of other reservoirs, bearing interest at the rate of 4-1/2% per annum. That the total amount of said bonded indebtedness outstanding at this date is \$75,933.71.

A bonded indebtedness of \$70,000.00 for the construction of certain boulevards and roads in said City, bearing interest at the rate of 4-1/2% per annum. That the total amount of said bonded indebtedness outstanding at this date is \$32,000.00.

A bonded indebtedness of \$50,000.00 for the construction of seven reinforced concrete culverts, bearing interest at the rate of 4-1/2% per annum. That the total amount of said bonded indebtedness outstanding at this date is \$21,500.00

A bonded indebtedness of \$65,000.00 for the construction of buildings and completion of other buildings for the Fire Department of The City of San Diego, bearing interest at the rate of 4-1/2% per annum. That the total amount of said bonded indebtedness outstanding at this date is \$27,000.00.

A bonded indebtedness of \$52,894.54 for the enlargement and extension of the main sewer system of The City of San Diego, bearing interest at the rate of 4-1/2% per annum. That the total amount of said bonded indebtedness outstanding at this date is \$24,394.54.

A bonded indebtedness of \$12,834,58 for the construction of sewers in Florence Heights, bearing interest at the rate of 4-1/2% per annum. That the total amount of said bonded indebtedness outstanding at this date is \$3,334.58.

A bonded indebtedness of \$34,112.00 for the La Jolla Sewer system, bearing interest at the rate of 4-1/2% per annum. That the total amount of said bonded indebtedness outstanding at this date is \$15,112.00.

A bonded indebtedness of \$340,000.00 for the construction of additions to the water system of The City of San Diego, bearing interest at the rate of 4-1/2% per annum. That the total amount of said bonded indebtedness outstanding at this date is \$205,000.00.

A bonded indebtedness of \$92,500.00 for the extension and addition to the City's sewer system north of Upas Street and east of Indiana Street, bearing interest at the rate of 4-1/2% per annum. That the total amount of said bonded indebtedness outstanding at this date is \$55,000.00.

A bonded indebtedness of \$26,000.00 for the extension and addition to the City's sewer system north of Juniper Street to University Avenue and east of the City Park; bearing interest at the rate of 4-1/2% per annum. That the total amount of said bonded indebtedness outstanding at this date is \$16,250.00.

A bonded indebtedness of \$74,500.00 for the extension and addition of the City's sewer system in portions of Arnold & Choate's Addition, Mission Hills, Horton's Addition, Palm Heights, Idylwild, Middletown, Middletown Addition, and other adjacent territory, and a gravity line of sewers to carry the sewage handled by the ejector at Fifth Street and University Avenue; bearing interest at the rate of 4-1/2% per annum. That the total amount of said bonded indebtedness outstanding at this date is \$44,500.00.

A bonded indebtedness of \$1,000.000.00 for the improvement of the 1400 acre Public Park, bearing interest at the rate of 4-1/2% per annum. That the total amount of said bonded indebtedness outstanding at this date is \$625,000.00.

A bonded indebtedness of \$1,000,000.00 for a municipal wharf, and other harbor improvements, bearing interest at the rate of 4-1/2% per annum. That the total amount of said bonded indebtedness outstanding at this date is \$650,000.00.

A bonded indebtedness of \$80,000.00 for the extension of the fire system of the City, ing interest at the rate of 4-1/2% per annum. That the total amount of said bonded indebtedness outstanding at this date is \$52,000.00.

A bonded indebtedness of \$120,000.00 for the extension of the sewer system of the City, bearing interest at the rate of 4-1/2% per annum. That the total amount of said bonded indebtedness outstanding at this date is \$78,000.00.

A bonded indebtedness of \$54,000.00 for the improvement of various streets and highways in The City of San Diego, bearing interest at the rate of 4-1/2% per annum. That the total amount of said bonded indebtedness outstanding at this date is \$34,750.00.

A bonded indebtedness of \$340,000.00 for the extension of the water system of the City, bearing interest at the rate of 4-1/2% per annum. That the total amount of said bonded indebtedness outstanding at this date is \$221,000.00.

Ċ.

14

34 C.35

*. .

A bonded indebtedness of \$75,000.00 for the acquisition and equipment of public playgrounds in said City, bearing interest at the rate of 4-1/2% per annum. That the total emount of said bonded indebtedness outstanding at this date is \$48,750.00.

A bonded indebtedness of \$10,000.00 for the construction of a public comfort station bearing interest at the rate of 4-1/2% per annum. That the total amount of said bonded indebtedness outstanding at this date is \$3,000.00.

A bonded indebtedness of \$2,500,000.00 for the acquisition of water works and water rights, including lands, dams, damsites, reservoirs, reservoir sites, rights of way, pipe lines, conduits and water filtering plant for the use of said City, bearing interest at the rate of 4-1/2% per annum. That the total amount of said bonded indebtedness outstanding at this date **1s** \$1,687,500.00/

A bonded indebtedness of \$275,000.00 for the improvement of the water system of The ¢ity of 3 n Diego, bearing interest at the rate of 4-1/2% per annum. That the total amount of said bonded indebtedness outstanding at this date is \$192,500.00.

A bonded indebtedness of \$850,000.00 for the improvement of Balboa Park, bearing interest at the rate of 5% per annum. That the total amount of said bonded indebtedness out-standing at this date is \$578,750.00.

A bonded indebtedness of \$705,000.00 for the improvement of the water system of The ity of San Diego, bearing interest at the rate of 5% per annum. That the total amount of

said bonded indebtedness outstanding at this date is \$494,125.00.

A bonded indebtedness of \$1,500,000.00 for the acquisition of water works and water rights, including lands, dam, dam site, reservoir, reservoir site and rights of way, and the right to use wagon roads, telephone lines and other property rights in connection with said water works and property, bearing interest at the rate of 4-1/2% per annum. That the total amount of said bonded indebtedness outstanding at this date is \$1,050,000.00.

A bonded indebtedness of \$400,000.00 for additional harbor improvements in said City, bearing interest at the rate of 5% per annum. That the total amount of said bonded indebtedness outstanding at this date is \$280,000.00.

A bonded indebtedness of \$100,000.00 for the acquisition, construction and completion of the Dulzura Conduit, bearing interest at the rate of 5% per annum. That the total amount of said bonded indebtedness outstanding at this date is \$75,000.00.

A bonded indebtedness of \$682,200.00 for the acquisition, construction and completion of the Lower Otay Dem, bearing interest at the rate of 5% per annum. That the total amount of said bonded indebtedness outstanding at this date is \$526,700.00. A bonded indebtedness of \$1,000,000.00 for the acquisition, construction and completion

A bonded indebtedness of \$1,000,000.00 for the acquisition, construction and completion of a masonry dam at the Barrett Dam Site, bearing interest at the rate of 5% per annum. That the total amount of said bonded indebtedness outstanding at this date is \$850,000.00.

A bonded indebtedness of \$200,000.00 for the acquisition, construction and completion of improvements and extensions to the San Diego-Otay wood-stave pipe line, and for the acquisition, construction and completion of extensions and additions to the water distributing system within the City, bearing interest at the rate of 5% per annum. That the total amount of said bonded indebtedness outstanding at this date is \$170,000.00/

A bonded indebtedness of \$80,000.00 for the improvement of Tide Street in said City, bearing interest at the rate of 5% per annum. That the total amount of said bonded indebted ness outstanding at this date is \$68,000.00.

A bonded indebt edness of \$250,000.00 for the acquisition, construction and completion of a reinforced concrete bulkhead for a solid fill pier in the Bay of San Diego north of the Municipal Pier, and for dredging on either side and at the end of said bulkhead; bearing interest at the rate of 5% per annum. That the total amount of said bonded indebt edness outstanding at this date is \$212,500.00.

A bonded indebtedness of \$5007,000.00 for the completion of Barrett Dam, bearing interest at the rate of 5% per annum. That the total amount of said bonded indebtedness outstanding at this date is \$437,500.00.

A bonded indebt edness of \$70,000.00 for the improvement of Imperial avenue, between 32nd Street and 40th Street, and of 40th Street, from Imperial Avenue to the County Highway, and of Imperial Avenue, through Encanto; bearing interest at the rate of 5% per annum. That the total amount of said bonded indebt edness outstanding at this date is \$55,000.00.

A bonded indebtedness of \$30,000.00 for the improvement of Balboa Park Boulevard, bearing interest at the rate of 5% per annum. That the total amount of said bonded indebtedness outstanding at this date is \$21,000.00.

A bonded indebtedness of \$325,000.00 for the construction of additions to the water distributing system, and the construction of a steel stand pipe in The City of S n Diego, bearing interest at the rate of 5% per annum. That the total amount of said bonded indebtedness outstanding at this date is \$298,000.00

A bonded indebtedness of \$495,500.00 for the construction of Municipal Pier No. 2, bearing interest at the rate of 5% per annum. That the total amount of said bonded indebtedness outstanding at this date is \$458,000.00.

ness outstanding at this date is \$458,000.00. A bonded indebtedness of \$400,000.00 for the acquisition of a second main water conduit from the Lower Otay Reservoir to the Bonita Wye, in the County of San Diego, State of California, bearing interest at the rate of 5% per annum. That the total amount of said bonded indebtedness outstanding at this date is \$370,000.00.

A bonded indebtedness of \$250,000.00 for the acquisition, construction and completion of certain municipal improvements in the Bay of San Diego, which improvements consist of the dredging out of the bottom of the Bay of San Diego between the foot of Columbia Street and a point approximately the foot of Eight Street, together with the construction of a bulkhead, and the filling of the tide lands back of said bulkhead, bearing interest at the rate of 5% per annum. That the total amount of said bonded indebtedness outstanding at this date is \$242,000.00.

A bonded indebtedness of \$225,000.00 for the improvement and completion of Municipal Pier No. 2, in the Bay of San Diego, bearing interest at the rate of 5% per annum. That the total amount of said bonded indebtedness outstanding at this date is \$219,000.00/

A bonded indebtedness of \$4,500,000.00 for the acquisition of lands, dam site, reservoir, reservoir site, rights of way, pipe lines, conduits and water filtering plant for a dam, and the acquisition, construction and completion of a dam at El Capitan Dam Site No. 2, on the San Diego River, in the County of San Diego, bearing interest at the rate of 5% per annum. That the total amount of said bonded indebtedness outstanding at this date is \$4,387,500.00.

139

That the total amount of said bonded indebtedness outstanding at this date is \$4,387,500.00. A bonded indebtedness of \$100,000.00 for the construction of a trunk line sewer in East San Diego, in The City of San Diego, bearing interest at the rate of 6% per annum. That the total amount of said bonded indebtedness outstanding at this date is \$87,500.00.

A bonded indebtedness of \$500,000.00 for the acquisition of an option to purchase the San Dieguito Water System, located in the County of San Diego, State of California, bearing interest at the rate of 4-1/2% per annum. That the total amount of said bonded indebtedness outstanding at this date is \$500,000.00.

A bonded indebtedness of \$2,000,000.00 for the acquisition, construction and completion of two masonry dams, one at the Sutherland Damsite on the Santa Ysabel Creek, in the County of San Diego, State of California, and the other at the San Vicente Damsite, on the San Vicente Creek, a tributary of the San Diego River, in said County and State, together with the acquisition of lands; reservoirs, reservoir sites; water rights, water-bearing lands, rights of way, and water pumping plants for dams and reservoirs, and the acquisition, construction and completion of pipe lines and conduits connecting said Sutherland Dam and Reservoir with the San Vicente Dam and Reservoir, and a pipe line and conduit from said San Vicente Reservoir to a connection with the City's distributing water mains to be located at Lakeside, in said County and State. That the total amount of said bonded indebtedness outst anding at this date is \$2,000,000.00.

That the total amount of the bonded indebtedness authorized and incurred by said The City of San Diego is \$23,276,474.83.

That the total amount of said bonded indebtedness outstanding at this date is \$18,181,449.83.

Section 2. For the purposes of this election, the territory hereinbefore described shall be referred to and designated as Marscene Park Annex.

Section 3. Said election shall be held in the district hereinbefore described and referred to herein as Marscene Park Annex. on the 25th day of January, 1927, and the said election shall be conducted as in this ordinance, and under and in conformity with an Act of the Legislature of the State of California, entitled, "An Act to provide for the alteration of the boundaries of and for the annexation of territory to municipal corporations, for the

incorporation of such annexed territory in and as a part thereof, and for the districting, government and municipal control of such annexed territory," approved June 11, 1913, and amendadin amendments thereof, and in accordance with the laws of the State of California provided. Section 4. The ballot provided at said election shall be so printed as to state the proposition set out in Section One of this ordinance, in manner and form following: "Shall Marscent Park Annex be annexed to The City of San Diego, and the property therein be, after such annexation, subject to taxation equally with the property within said City, to pay the following outstanding bonded indebtedness: Amount of Maximum Outstanding Improvement or rate of bonded inat date of improvements for int erest first publidebtedness which said indebt payable, incurred. cation of edness was incurred. notice. 4-1/2% \$ 260,000.00 78,000.00 Refunding, 4-1/2% 226,000.00 600;000.00 Water, 14,000.00 4-1/2% 37,000.00 Fire Improvement, 4-1/2% 59,500.00 140,000.00 Sewer Extension, 4-1/2% 84,575.00 199,000.00 Water Improvement. 4-1/2% 35,625.00 75,000.00 B Street Conduit, 4-1/2% 26,650.00 30th Street Main, 54,000.00 59,108.55 4-1/2% 30,608.55 Water Extension, 4-1/2% 133,391.45 Water Enlargement & Extensions, 265,891.45 4-1/2% 75,933.71 151,933.71 Reservoir, 4-1/2% 32,000.00 Boulevard and Road, 70,000.00 4-1/2% Concrete Culvert, 50,000.00 21,500.00 27,000.00 4-1/2%65,000.00 Fire Department, 4-1/2% 52,894.54 24,394.54 Sewer Improvement 4-1/2% 4-1/2% 3,334.58 12,834.58 Florence Heights Sewer, 34,112.00 15,112.00 La Jolla Sewer; 4-1/2% 4-1/2% 205,000.00 340,000.00 Water Addition, 55,000.00 92,500.00 . North Park Sewer, 4-1/2% 26,000.00 16,250.00 Switzer Canyon Sewer, 4-1/2% 44,500.00 74,500.00 West Side Sewer 4-1/2% 1,000,000.00 625,000.00 Park Improvement 1,000,000.00 650,000.00 4 - 1/2%Harbor Improvement, 1912, 4-1/2% 4-1/2% 4-1/2% 80,000.00 52,000.00 Fire Department, North & East Sewer Extensions. 120,000.00 78,000.00 Street Improvement 54,000.00 34,750.00 4-1/2% Water Extension, 1913, 340,000.00 221,000.00 4-1/2% 75,000.00 48,750.00 Playgrounds Purchase, Municipal Improvement (Comfort Station), 4-1/2% 10,000.00 3,000.00 4-1/2% 1,687,500.00 Water Improvement, 1913, Water Development, 2235006000.00 4-1/2% 5% 5% 275,000.00 192,500.00 Park Improvement No. 2, 850,000.00 578,750.00 705,000.00 494,125.00 Water Conservation, 4-1/2% 1,500,000.00 1,050,000.00 Water Improvement; 555555 400,000.00 280,000.00 Harbor Improvement, 1914, 100,000.00 75,000.00 Dulzura Conduit, 682,200.00 526,700.00 Lower Otay Dam, 1,000,000.00 8.50,000.00 Barrett Dam, Ot ay Pipe Line & Distributing System. 200,000.00 - 170,000.00 55555555 68,000.00 80,000.00 Tide Street Improvement, 212,500.00 San Diego Pier, 250,000,00 Barrett Dam Completion, 500,000.00 437,500.00 55,000.00 70,000.00 Imperial Avenue Improvement, -21,000.00 30,000.00 Balboa Park Boulevard, 298,000.00 325,000.00 Stand Pipe and Mains 495,500.00 458,000.00 Municipal Pier No. 2, 55556 400,000.00 370,000.00 Bonita Pipe Line, 250,000.00 242,000.00 Harbor Bulkhead, 225,000.00 219,000.00 South Warehouse, 4,500,000.00 4,387,500.00. El Capitan Dam, Trunk Line Sewer. 100,000.00 87,500.00

140

1

6 4 1

 San Dieguito Water,
 500,000.00
 500,000.00
 4-1/2%

 Sutherland Dam,
 2,000,000.00
 2,000,000.00
 4-1/2%

 Total bonded indebtedness of The City of San Diego authorized and incurred being

 \$23,276,474.83.

.

Total outstanding bonded indebtedness of The City of San Diego being \$18,181,449.83

YES

"Shall Marscene Park Annex be annexed to The City of San Diego, and the property therein be, after such annexation, subject to taxation equally with the property within said City, to pay the following outstanding bonded indebtedness.

Improvement or improvements for which said indebt- edness was incurred.		Amount of bonded in- debtedness incurred.	Outstanding at date of first publi- cation of notice.	Maximum rate of interest payable.	
Refunding, Water, Fire Improvement, Sewer Extension, Water Improvement, B Street Conduit, 30th Street Main, Water Extension,	 - - - - - - - - - - - - - - - - -	260,000.00 600,000.00 37,000.00 140,000.00 199,000.00 75,000.00 54,000.00 59,108.55	78,000.00 226,000.00 14,000.00 59,500.00 84,575.00 35,625.00 26,650.00 30,608.55	$\begin{array}{c} 4-1/2\% \\ 4-1/2\% \\ 4-1/2\% \\ 4-1/2\% \\ 4-1/2\% \\ 4-1/2\% \\ 4-1/2\% \\ 4-1/2\% \\ 4-1/2\% \\ 4-1/2\% \end{array}$	· –

Water Enlargement & Extensions,	265,891.45	133,391.45	4-1/2%
Reservoir,	151,933.71	75,933.71	4-1/2%
Boulevard and Road,			
	70,000.00	32,000.00	4-1/2%
Concrete Culvert,	50,000.00	21,500.00	4-1/2%
Fire Department,	65,000.00	27,000.00	4-1/2%
Sewer Improvement,	52,894.54	24,394.54	4-1/2%
Florence Heights Sewer,	12,834.58	3,334.58	4-1/2%
La Jolla Sewer,	34,112.00	15,112.00	4-1/2%
Water Addition,	340,000.00	205,000.00	4-1/2%
North Park Sewer,	92,500.00	.55,000.00	4-1/2%
Switzer Canyon Séwer,	26,000.00	16,250.00	4-1/2%
West Side Sewer,	74,500.00	44,500.00	4-1/2%
Park Improvement,	1,000,000.00	625,000.00	4-1/2%
Harbor Improvement, 1912,	1,000,000.00	650,000.00	4-1/2%
Fire Department.,	80,000.00	52,000.00	4 - 1/2%
North & East Sewer Extensions,	120,000.00	78,000.00	4-1/2%
Street Improvement;	54,000.00		4-1/2%
Water Extension, 1913,			
	340,000.00	221,000.00	4-1/2%
Playgrounds Purchase,	75,000.00	48,750.00	4-1/2%
Municipal Improvement (Comfort Station),	10,000.00	3,000.00	4-1/2%
Water Improvement, 1913,	2,500,000.00	1,687,500.00	4-1/2%
Water .Development:	275,000.00	192,500.00	4-1/2%
Park Improvement No. 2,	850,000.00	578,750.00	5% ·
Water Conservation,	705,000.00	494,125.00	5%
Water Improvement,	1,500,000.00	1,050,000.0 0	4-1/2%
Harbor Improvement, 1914,	400,000.00	280,000.00	5% 5% 5% 5%
Dulzura Conduit,	100,000.00	75,000.00	5%
Lower Otay Dam,	682,200.00	526,700.00	. 5%
Barrett Dam,	1,000,000.00	850,000.00	5%
Otay Pipe Line & Distributing System,	200,000.00	170,000.00	5%
Pide Street Improvement,	80,000.00	68,000.00	5%
			5%
San Diggo Pier,	250,000.00	212,500.00	570 FØ
Barrett Dam Completion,	500,000.00	437,500.00	570 r (1
Imperial Avenue Improvement;	70,000.00	55,000.00	5%
Balboa Park Boulevard;	30,000.00	21,000.00	5% 5%
Stand Pipe and Mains,	325,000.00	298,000.00	0/0
Municipal Pier No. 2,	495,500.00	458,000.00	5%
Bonita Pipe Line,	400,000.00	370,000.00	5%
Harbor Bulkhead	250,000.00	242,000.00	5%
South Warehouse,	225,000.00	219,000.00	5%
El Capitan Dam,	4,500,000.00	4,387,500.00	5%
Prunk Line Sewer,	100,000.00	87,500.00	6%
San Dieguit o Water,	500,000.00	500,000.00	4-1/2%
Sutherland D _a m,	2,000,000.00	2,000,000.00	$\frac{1}{4-1}/2\%$
	ity of San Diego	authorized and i	
\$23,276,474.83.			TO WITCOM DOTTE
Wet of out standing handed indebt edue	ad of Who Citra of	Son Diago hain	

Total outstanding bonded indebtedness of The City of San Diego being \$18,181,449.83.

:		:	:
:	NO	•	:
:		:	:
:		:	:

In addition to the directions which the General Law of the State requires to be printed on the ballot, it shall contain the following directions to the voter:

"If you desire to vote in favor of the annexation of Marscene Park Annex to The City of San Diego, stamp a cross (X) in the voting square at the right of and opposite the word 'Yes' which is in the square at the right of the first proposition. If you desire to vote against such annexation, stamp a cross (X) in the voting square at the right of and opposite the word 'No,' which is in the square at the right of the second proposition." In respects not provided for in this ordinance, the ballot to be used at said

election as to its form, shall conform to the provisions of the General Law of the State of California touching municipal elections, and in accordance with the Act of the Legislature of the State of California of 1913, entitled, "An Act to provide for the alteration of the boundaries of and for the annexation of territory to municipal corporations, for the incorporation of such annexed territory in and as a part thereof, and for the districting,

government and municipal control of such annexed territory," approved June 11, 1913, in effect August 10, 1913, and the acts amendatory thereof and supplemental thereto.

Section 5. Electors voting at said election shall indicate their choice on said proposition by stamping a cross (X) in the voting square at the right of the word "Yes," or in the voting square at the right of the word "No." If an elector shall have stamped a cross (X) in the voting square after the printed word "Yes," the vote of such elector shall be counted in favor of the annexation of the territory referred to in such proposition to The City of San Diego; and if an elector shall have stamped a cross (X) in the voting square after the printed word "No," the vote of such elector shall be counted against such annexation.

Section 6. For the purpose of this said election, the election precinct of said Marscene Park Annex is hereby bounded and defined as follows:

Beginning at a point on the easterly boundary line of the Pueblo Lands of The City Beginning at a point on the easterly boundary line of the Fueblo Lands of The City of San Diego, California, south 17° 00' east, 690.15 feet from the northwest corner of Lot 36 of the subdivision, entitled, "Map of a portion of the Ex-Mission Lands of San Diego, A. E. Horton, Proprietor," filed March 9th, 1878, and recorded in Book 5 of Maps, Page 283, in the office of the County Recorder of said San Diego County, California; thence running east on a line parallel to and distant 660 feet south from the north line of Lots 36,37 and 38 of the said Map of a portion of the Ex-Mission Lands of San Diego, to an intersection with the east line of said Lot 38, said parallel line being also the boundary line of The City of San Diego; thence running south along the said east line of Lot 38 of the said Map of a portion of the Ex-Mission Lands of San Diego. to the southeast corner of said Lot 38, said last described Ex-Mission Lands of San Diego, to the southeast corner of said Lot 38, said last described course being also the boundary line of The City of San Diego; thence running west along the south line of said Lot 38 to the southwest corner thereof; thence running north along the westing it ine of said Lot 38 to an intersection with the northeasterly boundary line of the right-ofway of the San Diego & Arizona Railway (Lakeside Branch); thence northwesterly and westerly along the northeasterly and northerly boundary line of said right -of way, to a point of inersection with the easterly boundary line of the Pueblo Lands of San Diego, said boundary line of said Pueblo Lands being also the boundary line of The City of San Diego; thence northerly

142along the easterly boundary line of the Pueblo Lands of San Diego to the place of beginning The polling place and officers of said election in said precinct are as follows: Polling Place: House on 43rd St. bet. "J" St. & S.D. & Ariz. Ry. Inspector: Alfred R. Fox Judges: Charles W. Smith, Mary Meeden Section 7. The City Clerk of The City of San Diego is hereby directed to procure and have printed the requisite number of ballots and other printed matter, and to procure whatever supplies may be necessary for use in said Special Election as may be required by law; and there is hereby appropriated out of the Special Election Fund the sum of Three Hundred Fifty Dollars (\$350.00) to meet the expenditures authorized to be made by said Clerk and the other expenses incidental to said election. Section 8, The City Clerk of said City is further hereby directed to cause a notice of this election to the qualified voters of said Marscene Park Annex above described, to be published at least once a week for a period of four (4) successive weeks next preceding the date of said election, after this ordinance goes into effect, such publication to be made in La Mesa Scout, a newspaper of general circulation published in the County of San Diego, outside of The City of San Diego. Section 9. Phis ordinance shall take effect and be in force on the thirty-first day from and after its passage and approval. AUDITOR'S CERTIFICATE. I HEREBY CERTIFY that the appropriation made, or indebtedness incurred, by reason of the provisions of the annexed ordinance, can be made or incurred without the violation of any of the provisions of the Charter of the City of San Diego, California. Dated 11-29 1926 H. L. MOODY Auditor of the City of San Diego, California Passed and adopted by the Common Council of the City of San Diego, California, this 29th day of November 1926, by the following vote, to-wit: AYES- Councilmen Bruschi, Heilbron, Held, Maire and Stewart NOES- None ABSENT - None and signed in open session thereof by the President of said Common Council, this 29th day of November 1926 JOHN L. BACON President of the Common Council of the City of San Diego, California I HEREBY CERFIFY that the foregoing ordinance was by a two-thirds vote of all the members of the said Common Council, present, put on its final passage at its first reading, this 29th day of November 1926 ALLEN H. WRIGHT City Clerk of the City of San Diego, California, and Ex-officio Clerk of the Common Council of the said City of San Diego. I HEREBY APPROVE the foregoing ordinance this 29th day of November 1926 JOHN L. BACON Mayor of the City of San Diego, California. (SEAL) ATTEST: ALLEN H. WRI GHT City Clerk of the City of San Diego, California. By FRED W. SICK De puty. I HEREBY CERFIFY that the above and foregoing is a full, true and correct copy of Ordinance No. 10790 of the Ordinances of the City of San Diego, California, and adopted by the Common Council of said City on the 29th day of November, 1926, and approved by the Mayor of said City on the 29th day of November, 1926. ALLEN H. WRIGHT City Clerk of the City of San Diego, California. By August Madstrom De puty. ORDINANCE NO. 10791 AN ORDINANCE AMENDING AND RE-ENACTING PARAGRAPH "H" OF SECTION 247, AND ADDING THREE NEW SECTIONS, TO BE NUMBERED 253, 254 AND 255, TO ORDINANCE NO. 8852 OF THE ORDINANCES OF THE CITY OF SAN DIEGO, BEING AN ORDINANCE ENFITLED: "AN ORDINANCE RE-GULATING THE CONSTRUCTION, ERECTION, AIRERATION, REPAIR, DEMOLITICH, MOVING AND THE USE OF BUILD-INGS, STRUCTURES AND PARTS THEREOF; PROVIDING FOR FIRE PROTECTION; ESTABLISHING FIRE LIMITS; RE= GULATING AREAWAYS, SIGNS, BILLBOARDS, MATERIALS, AND THE USE OF STREETS IN CONNECTION WITH CONSTRUCTION, IN THE CITY OF SAN DIEGO, CALIFORNIA," PASSED AND ADOPTED NOVEMBER 6, 1922. BE IT ORDAINED By the Common Council of The City of San Diego, as follows: Section 1. That Paragraph "H" of Section 247 of Ordinance No. 8852 of the ordinances of The City of San Diego, entitled: "An ordinance regulating the construction, erection, alteration, repair, demolition, moving and the use of buildings, structures and parts thereof; providing for fire protection; establishing fire limits; regulating areaways, signs billboards, materials, and the use of streets in connection with construction, in the City of San Diego, California," passed and adopted November 6, 1922, be amended and re-enacted to read as follows: "(H). No sign, whether permanent or temporary, shall be placed or hung in such a way as to project in front of, or obstruct the view of any window. Signs projecting more than twelve (12) inches away from face of building or over public property, must be hung at right angles to face of building or property line, excepting at corner of two intersecting streets, in which case the sign shall be hung so as to make the same angle with both streets. The projection of the latter signs shall not exceed the normal width of sidewalk measured at right angles to the building or property line. 'V' shape signs projecting more than six (6) inches beyond the property line are prohibited." Section 2. That the following new sections, to be numbered 253, 254, and 255, be added to said Ordinance No. 8852;

"Section 253. All steel fire escapes including steel balconies, platforme, stairs, railings, ladders, supports, bolts, gussets, parts and fastenings connected therewith, shall be heavily galvanized after all welding, fabricating and riveting has been completed, and same is ready for final bolting together, assembling and placing. The above also applies to all exterior steel stairs, ornamental balconies, railing fastenings and supports connected therewith.

Section 254. All exposed steel supports, framing, guys, fastenings, ties, turnbuckles and parts for signs and billboards and all exposed steel supports, framing parts and fastenings for radio towers, spires and similar structures including all steel parts and supports of awnings shall be heavily galvanized after fabricating, welding or riveting has been completed, and same is ready for final bolting together or assembling.

Section 255. The following shall be considered the minimum requirements for galvanizing: The galvanizing is to be done by the hot dipped process, using a sufficient number of dips or immersions to thoroughly cover the metal with a uniformly galvanized coating weighing at least two and one-half ounces per square foot surface. The galvanizing shall consist of pure zinc of uniform smooth thickness. Apply after the steel has been thoroughly cleaned of rust, scale, etc. All machine work, die work, punching, drilling, welding, bending, riveting, etc. must be done before galvanizing. Foreign particles embedded in the surfacecoffthe finished product, bare metal, rust or scaly coatings will be sufficient cause for rejection."

Section 3. This ordinance shall take effect and be in force on the thirty-first day from and after its passage and approval.

AUDITOR'S CERVIFICATE. I HEREBY CERTIFY that the appropriation made, or indebtedness incurred, by reason of the provisions of the annexed ordinance, can be made or incurred without the violation of any of the provisions of the Charter of the City of San Diego, California. Dated November 28 1926.

> H. L. MOODY Auditor of the City of San Diego, California By C. K. STOUP

Chief Deputy.

Passed and adopted by the Common Council of the City of San Diego, California, this 29th day of November 1926, by the following vote, to-wit: AYES-Councilmen Bruschi, Heilbron, Held, Maire and Stewart NOES- None

ABSENT - None

and signed in open session thereof by the President of said Common Council, this 29th day of November, 1926.

JOHN L. BACON

President of the Common Council of the City of San Diego, California I HEREBY CERTIFY that the foregoing ordinance was by a two-thirds vote of all the members of the said Common Council, present, put, on its final passage at its first reading, this 29th day of November, 1926.

ALLEN H. WRIGHT.

City Clerk of the City of San Diego, California, and Ex-Officio. Clerk of the Common Council of the said City of San Diego. By FRED W. SICK

(SEAL)

De puty.

1.1

÷

I HEREBY APPROVE the foregoing ordinance this 1st day of Dec. 1926. JOHN L. BACON

Mayor of the City of San Diego, California.

(SEAL) ATTEST:

ALLEN H. WRIGHF City Clerk of the City of San Diego, California. By FRED W. SICK

Deputy.

O R D I N A N C E No. 10792 AN ORDINANCE ESTABLISHING A CITY EMPLOYEES' REFIREMENT SYSTEM FOR THE EMPLOYEES OF THE CITY OF SAN DIEGO.

WHEREAS, Section 28 of Chapter I of Article II of the Charter of The City of San Diego, as adopted on the 7th day of April, 1925, authorized the Common Council to establish by ordinance a retirement system for emphoyees of The City of San Diego, NOW, THEREFORE, BE IT ORDAINED By the Common Council of The City of San Diego, as follows:

Section 1. Definitions The following words and phrases as used in this ordinance un-

less a different meaning is plainly required by the context shall have the following meanings:
 (1) "Retirement System" shall mean the City Employees' Retirement System of San Diego
as defined under Section 2 of this ordinance.

(2) "Employee" shall mean any regular and permanent officer, agent, servant or employee of The City of San Diego whose compensation is paid wholly by the said City except that for the purpose of this ordinance policemen and firemen for whom pensions are provided under Sections 26 and 27 of Chapter I of Article II of the City Charter and elective officers, and officers appointed by the Mayor who serve without pay shall not be considered as employees.

(3) "Member" shall include any person included in the membership of the retirement system as provided in Section 3 of this ordinance.

(4) "Board of Administration" shall mean the Board of Administration of the retirement system as created by Section 28 of Chapter I of Article II of the City Charter.

(5). "Service" shall mean service as an employee as described in Subsection 2 of this Section.

(6) "Prior Service" shall mean service rendered prior to the first day of January, 1927 for which credit is allowable under the provisions of Section 4, Subsection 4, of this preiordinance.

(7) "Membership Service" shall mean service as a member rendered since last becoming a member.

(8) "Creditable Service" shall mean "Prior Service" plus "Membership Service" for which credit is allowable as provided in Section 4, Subsection 5, of this ordinance.

(9) "Beneficiary" shall mean any person in receipt of a pension, an annuity, a retirement allowance or other benefit as provided by this ordinance.

(10) "Regular Interest" shall mean interest at 4 per cent. per annum compounded annually.

(11) "Accumulated Contributions" shall mean the sum of all the amounts deducted from the compensation of a member and credited to his individual account in the Annuity Savings Account together with regular interest thereon provided in Sections 7 and 8 of this ordinance.

of a member. All annuities shall be paid in equal monthly installments. (15) "Persion" shall mean payments for life derived from the moneys provided by the City of San Diego. All pensions shall be paid in equal monthly installments. (16) "Retirement Allowance" shall mean the sum of the annuity and the pension. (17) "Annuity Reserve" shall mean the present value of all payments to be made on account of an annuity or benefit in lieu of an annuity computed upon the basis of such mortality tables as shall be adopted by the Board of Administration and regular interest. (18) "Pension Reserve" shall mean the present value of all payments to be made on account of a pension or benefit in lieu of a pension computed upon the basis of such mortal ity tables as shall be adopted by the Board of Administration and regular interest. Section 2. Name and Date Operative A retirement system is hereby established and placed under the management of the Board of Administration as provided in Section 28 of Chapter I of Article II of the City Charter, for the purpose of providing retirement allowances for employees of The City of San Diego under the provisions of this ordinance. The retirement system shall be known as the "City Employees' Retirement System of San Diego" and by such name all of its business shall be transacted, all of its funds invested and all of its cash and securities and other property held. The retirement system so created shall begin operation as of the first day of January, 1927. Section 3. Membership (1) Membership in the retirement system shall begin not earlier than the first day of January, 1927, and shall consist of the following: (a) All employees who enter or re-enter the service of The City of San Diego after the first day of January, 1927 may become members on their own application, and all such employees who shall complete 6 months of service thereafter shall become members of the retirement system as a condition of their employment. (b) All employees in service on the first day of January, 1927 shall become members as of the said first day of January, 1927 unless within thirty days thereafter any such employee shall file with the Board of Administration on a form prescribed by such Board, a notice that he does not desire to be included in the membership of the system, which notice shall include a duly executed waiver of all present and prospective benefits which would

(12) "Earnable Compensation" shall mean the full rate of the compensation that would

(13) "Average Final Compensation" shall mean the average annual earnable compensation

(14) "Annuity" shall mean payments for life derived from the accumulated contributions

pensation in excess of \$2,400 per annum shall be used as \$2,400 for the purpose of this system.

be payable to an employee if he worked the full normal working time, except that any com-

of a member during his last 10 years of service as an employee.

otherwise inure to him on account of his participation in the retirement system. (2) An employee whose membership in the retirement system is dependent on his own election, and who elects not to become a member, may thereafter apply for and be admitted to membership; but no such employee shall receive prior service credit unless he shall have become a member on or before the first day of January, 1928.

(3) A member in the City Employees' Retirement System shall lose his membership in said system if he shall:

(a) Become a beneficiary;

(b) Die;

(c)Withdraw his accumulated contributions;

(d) Be absent from the City service more than five years;

(e) Cease to become a member by voluntary withdrawal or dismissal from the City service. Nothing herein contained, however, shall be construed as preventing said employee from again becoming a member upon again being employed by the municipality; provided, however, that if said member shall be absent from the service of the City for more than five years, he shall not be entitled to retirement benefits other than those to which a new employee of the municipality may be entitled by reason of employment with the municipality.

(4) It shall be the duty of the head of each department to submit to the Board of Administration a statement showing the name, title, compensation, duties, date of birth and length of service of each member and such information regarding other employees in his department as the Board of Administration may require for the operation of the retirement system.

Section 4. Service Creditable (1) Under such rules and regulations as the Board of Administration shall adopt, each member who was an employee at any time during the year 1926 and who becomes a member during the year 1927 shall file a detailed statement of all service as an employee as defined in this ordinance, rendered, by him prior to January 1, 1927 for which he claims credit and of such other facts as the Board of Administration may require for the proper operation of the retirement system.

(2)O The Board of Administration shall fix and determine by appropriate rules and regulations how much service in a year is equivalent to a year of service, but in no case shall more than one year be creditable for all service in one calendar year, nor shall the Board of Administration allow credit for service for a period of more than one month's duration during which the employee was absent without pay.

(3) Subject to the above restrictions and to such other rules and regulations as the Board of Administration may adopt, the Board of Administration shall verify, as soon as practicable after the filing of such statements of service, the service therein claimed.

(4) Upon verification of the statements of service the Board of Administration shall issue to each member a prior service certificate certifying the aggregate length of service rendered prior to the first day of January, 1927, with which he is credited on the basis of his statement of service. So long as membership continues a prior service certificate shall be final and conclusive for retirement purposes as to such service, provided, however, that any member may, within one year from the date of issuance or modification of such certificate, request the Board of Trustees to modify or correct his prior service certificate.

When membership ceases such prior service certificate shall become void. Should the employee again become a member, such employee shall enter the system as an employee not entitled to prior service credit.

(5) Creditable service at retirement shall consist of the membership service rendered by him since he last became a member, and also if he has a prior service certificate which is in full force and effect, the amount of the service certified on his prior service certificate.

Section 5. Benefits

ł,

ż

Service Retirement Benefit

(1) (a) Any member in service may retire upon his written application to the Board of Administration setting forth at what time, not less than 30 days nor more than 90 days subsequent to the execution and filing thereof, he desires to be retired, provided that the said member at the time so specified for his retirement shall have attained the age of 62 and shall have completed not less than 10 years of creditable service as an employee, and notwithstanding that during such period of notification, he may have separated from service. Allowance on Service Retirement

(2) Upon retirement for service a member shall receive a service retirement allowance which shall consist of:

منع منطقة المنطقة المن منطقة المنطقة ال

(a) An annuity which shall be the actuarial equivalent of his accumulated contributions at the time of his retirement; and

(b) A pension, in addition to his annuity, of like amount; and(c) If he has a prior service certificate in full force and effect an additional pension which shall be equal to 1/140 of his average final compensation multiplied by the number of his years of prior service as certified on his prior service certificate; and

(d) If he has a prior service certificate in full force and effect and has attained age 72, such further pension as may be required to bring his total retirement allowance up to a minimum of three hundred dollars per annum.

Death Benefit

(3) Upon the receipt of proper proofs of the death of a member in service there shall be paid to his estate or to such person having an insurable interest in his life as he shall have nominated by written designation duly executed and filed with the Board of Administration, the amount of his accumlated contributions.

Return of Accumulated Contributions

(4) Should a member cease to be an employee except by death or retirement under the provisions of this ordinance he shall be paid such part of the amount of the accumulated contributions standing to the credit of his individual account in the Annuity Savings Account as he shall demand; provided, however, that the Board of Administration may in its discretion, before ordering a warrent for the payment of said accumulated contribution so demanded by said employee upon his retirement from service other than by death or pursuant to the provisions of this ordinance, require a written notice to be served on said board at least sixty (60) days prior to payment, in order that said board may have time to convert securities in its hands for the payment of such claim, or realize money from such investments as it may have made.

Optional Allowances

(50) Any member may elect to receive his benefit in a retirement allowance payable throughout life, or he may elect to receive the actuarial equivalent, at that time, or his retirement allowance in a lesser retirement allowance payable throughout life with the provisions that:

Option 1. If he dies before he has received in payments the present value of his retirement allowance as it was at the time of his retirement, the balance shall be paid to his legal representative or to such person as he shall nominate by written designation duly acknowledged and filed with the Board of Administration; or

Option 2. Such other form of benefit as shall be certified by the actuary to be of equivalent actuarial value to his retirement allowance, provided that the Board of Administration shall determine that the granting of such optional allowance is consistent with the purpose of the retirement system and shall be necessary or desireable from the point of view of the member.

Section 6 Administration

 \hat{V}_{F}

Board of Administration

(1) The general administration and the responsibility for the proper operation of the retirement system and for making effective the provisions of this ordinance shall be vested in the Board of Administration as provided in Section 28 of Chapter I of Article II of the Charter of The City of San Diego.

(2) Subject to the limitations of the said Section 28 of Chapter I of Article II of the City Charter and of the limitations of this ordinance the Board of Administration shall, from time to time, establish rules and regulations for the administration of the retirement system and the transactions of its business.

(3) The Board of Administration shall engage such actuarial and other services as shall be required to transact the business of the retirement system.

(4) The Board of Administration shall keep in convenient form such data as shall be necessary for actuarial valuation of the various funds of the retirement system and for checking the experience of the system.

(5) The Board of Administration shall keep a record of all its proceedings which sa shall be open to public inspection. It shall prepare annually during the month of January a report showing the fiscal transactions of the retirement system for the preceding fiscal year as provided in Section 12 of Article X of the City Charter, the amount of the accumulated cash and securities of the system, and the last balance sheet showing the financial condition of the system by means of an actuarial valuation of the assets and liabilities of the retirement system. The Board shall submit said report to the Mayor and shall furnish copies thereof to the heads of the various departments for their use and for the use of the members employed therein.

Legal Adviser

(6) The City Attorney of the City of San Diego shall be the legal advisor of the Board of Administration.

Duties of Actuary

(7) The Board of Administration shall designate and actuary who shall be the techni cal adviser of the Board on matters regarding the operation of the retirement system and shall perform such other duties as may be required in connection therewith.

(8) Immediately after the establishment of the retirement system the actuary shall make such investigation of the mortality, service and compensation experience of the members of the system as he shall recommend and the Board of Administration shall authorize, and on the basis of such investigation he shall recommend for adoption by the Board of Administration such tables and such rates as are required in Subsection 9, Paragraphs (a), (b), and (c) of this section. On the basis of such recommendation, the Board of Administration shall adopt tables and certify rates, and as soon as practicable thereafter, the actuary shall make a valuation, based on such tables and rates, of the assets and liabilities of the funds and accounts created by this ordinance.

(9) In the year 1930, and at least once in each five year period thereafter, the actuary shall make an actuarial investigation into the mortality, service and compensation experience of the members and beneficiaries of the retirement system, and shall make a valuation of the assets and liabilities of the funds of the system and taking into account the result of such investigation and valuation, the Board of Administration shall -

(a) adopt for the retirement system such mortality, service and such other tables as shall be deemed necessary;

(b) certify the rates of contribution payable by members under the provisions of this ordinance; and

(c) certify the rates of contribution payable by the City of San Diego under the provisions of this ordinance.

(10) On the basis of such tables as the Board of Administration shall adopt, the actuary shall make an annual valuation of the assets and liabilities of the funds of the system created by this ordinance.

Section 7. Management of Funds (1) The Board of Administration shall be the trustees is of the several funds of the retirement system, and shall have full power to invest and re-invest such funds in bonds of the United States, State of California, municipal corporations, .

counties, or irrigation districts, or in such securities as may be authorized by haw for the investment of funds of municipal corporations; and subject to the restrictions of such laws as may be in effect for the investment of funds of municipal corporations said trustees shall have full power to hold, purchase, sell, assign, transfer and dispose of any of the securities and investments in which the funds shall have been invested, as well as the proceeds of such investments.

(2) The Board of Administration annually shall allow regular interest on the mean amount for the preceding year in each of the accounts of the City Employees' Retirement Fund. The amounts so allowed shall be due and payable to said accounts and shall be annually credited thereto by the Board of Administration from interest and other earnings of the moneys in the retirement system. Any excess of earnings over the amount required to pay interest on on the various accounts in said City Employees' Retirement Fund shall be deductible from the amounts to be comtributed each year by The City of San Diego.

(3) The Treasurer of the City of San Dicgo shall be the custodian of the several funds and accounts of the system. All payments from such funds or accounts shall be made by him only upon the proper warrants signed by the City Auditor after having first been duly authorized by the Board of Administration of the City Empolyees' Retirement Fund.

(4) For the purpose of meeting disbursements for pensions, annuities, and other payments there may be kept available cash, not exceeding ten per centum of the total amount in the several funds of the retirement system, on deposit in one or more banks or trust companies of the City of San Diego, organized under the laws of the State of California or of the United States, provided, that the sum on deposit in any one bank or trust company shall not exceed twenty-five per centum of the paid up capital and surplus of such bank or trust company.

(5) Except as otherwise herein provided, no trustee and no employee of the Board of Administration shall have any direct interest in the gains or profits of any investment made by the Board of Administration, nor as such receive any pay or emolument for his services. No trustee nor employee of the Board shall, directly or indirectly, for himself or as an agent in any manner use the same, except to make such current and necessary payments as are authorized by the Board of Administration; nor shall any trustee or employee of the Board of Administration become an endorser or surety or in any manner an obligor for moneys loan ed by or borrowed from the Board of Administration.

Section 8. Method of Financing (1) All of the assets of the retirement system shall be credited in accordance with the purpose for which they are held to one of two funds, namely, the City Employees' Reitrement Fund, as created by Subsection 7 of Section 28 of Chapter I of Article II of the City Charter, and the retirement system Expense Fund.

(2) City Employees' Retirement Fund

The City Employees! Retirement Fund shall be subdivided into four accounts as follows: The Annuity Savings Account, the Annuity Reserve Account, the Pension Accumulation Account and the Pension Reserve Account.

(3) Annuit y Savings Account

(a) The Annuity Savings Account shall be the account in which shall be accumulated contributions from the compensation of members to provide for their annuities. Upon the basis of such tables as the Board of Administration shall adopt and regular interest, the actuary of the retirement system shall calculate for each age of entrance into membership the constant proportion of compensation which, when deducted from each payment of the prospective earnable compensation of a member entering at any such age prior to his attainment of age 62 and accumulated at regular interest until his attainment of age: 62, shall provide at that time an annuity equal in amount to 1/140 of his average final compensation multiplied by the number of his years of service as a member. Such proportion of compensation shall be limited to a maximum of 5 per cent. for all employees under 50 years of age at the establishment of the system and to a maximum of 5 per cent. for all employees entering the service after January 1, 1927. Such proportion of compensation so limited shall be known as the normal rate of member's contribution. The proportion so computed for a member age 61 shall be applied to a member who attains a greater age before he becomes a member of the rate of the rate of the system.

(b) The Board of Administration shall certify to the head of each department and to the City Auditor the rate of contribution for each member, and the head of each department and the City Auditor shall cause to be deducted from the compensation of each and every member on each and every payroll of such department for each and every payroll period amcunts computed by multiplying the earnable compensation for the payroll period by the rates so certified for each member, provided however that compensation at a rate in excess of \$2,400 per annum shall be considered as \$2,400 for the purposed of computing the amounts to be deducted.

In determining the amount earnable by a member in a payroll period, the Board of Administration may consider the rate of annual compensation payable to such member on the first day of the payroll period as continuing throughout such payroll period and it may omit deductions from compensation for any period less than a full payroll period if an employee was not a member on the first day of the payroll period; and to facilitate the making of deductions it may modify the deduction required by any member by such an amount. as shall not exceed one-tenth of one per centum of the annual compensation upon the basis of which said deduction is to be made. (c) The deductions provided for herein shall be made notwithstanding that the minimum compensation provided for by law for any member shall be reduced thereby. Every member shall be deemed to consent and agree to the deductions made and provided for herein and shall receipt for his full salary or compensation; and payment of salary or compensation less said deductions shall be a full and complete discharge and acquittance of all claims and demands whatsoever for the services rendered by such person during the period covered by such payment except as to the benefits provided under this ordinance. Said head of each department shall certify to the Board of Administration on each and every payroll the amounts to be deducted; and each of said amounts shall be deducted and when deducted shall be paid into said Annuity Savings Account and shall be credited, together with regular interest, to an individual account of the member from whose compensation said deduction was made. (d) In addition to the normal contributions deducted from compensation as hereinbefore provided, subject to the approval of the Board of Administration, any member may redeposit in the Annuity Savings Account by single payment or by an increased rate of contribution any amount or any part thereof which he previously withdrew, or such additional amount as may be computed to provide with his prospective retirement allowance a total retirement allowance not in excess of one-half of his final average compensation on retirement at age 62. Such additional amount so deposited or redeposited shall become a part of his accumulated contributions but they shall not be considered in computing the pension to be provided from the contributions of the City, as provided in Section 5, Subsection (2), subdivision (b). (e) The accumulated contributions of a member withdrawn by him, or paid to his estat or to his designated beneficiary in the event of his death as provided in this ordinance. shall be paid from the Annuity Savings Account. Upon the retirement of a member his accumulated contributions shall be transferred from the Annuity Savings Account to the Annuity Reserve Account.

(4) Annuity Reserve Account

The Annuity Reserve Account shall be the account from which shall be paid all annuities and all benefits in lieu of annuities Payable as provided in this ordinance.

(5) Pension Accumulation Account

(a) The Pension Accumulation Account shall be the account in which shall be accumulated all reserves for the payment of all pensions and other benefits payable from contributions made by The City of San Diego and from which shall be paid all pensions and other benefits on account of members with prior service credit.

(b) On account of each member who is an employee of The City of San Diego, the said City shall pay annually into the Pension Accumulation Account for the preceding fiscal year an amount equal to a certain percentage of the earnable compensation of each member to be known as the "normal contribution", and an additional percentage of his earnable compensation to be known as the "accrued liability contribution". The rates per centum of such contributions shall be fixed on the basis of the liabilities of the retirement system as shown by actuarial valuation. Until the first valuation the normal contribution shall be one and sixteen hundredths per centum, and the accrued liability contribution shall be one and seventythree hundredths per centum of the earnable annual compensation of all members.

(c) On the basis of regular interest and of such mortality and other tables as shall be adopted by the Board of Administration, the actuary engaged by the Board to make each valuation required by this ordinance during the period over which the deficiency contribution is payable, immediately after making such valuation, shall determine the uniform and constant percentage of the earnable compensation of the average new entrant, which, if contributed on the basis of the earnable compensation of such new entrant throughout his entire period of active service would be sufficient to provide for the payment of any pension or other benefit provided by the City that may be payable on his account. The rate per centum so determined shall be known as the "normal contribution" rate. After the accrued liability contribution has ceased to be payable, the normal contribution rate shall be the rate per centum of the earnable compensation of all members obtained by deducting from the total liabilities of the Pension Accumulation Fund the amount of the funds in hand to the credit of that fund and dividing the remainder by one per centum of the present value of the prospective future salaries of all members as computed on the basis of the mortality and service tables adopted by the Board of Administration and regular interest. The normal rate of contribution shall be determined by the actuary after each valuation.

(d) Immediately succeeding the first valuation, the actuary engaged by the Board of Administration shall compute the rate per centum of the total annual compensation of all members which is equivalent to the sinking fund payment that would liquidate at regular interest within a period of thirty years the liability on account of all members and beneficiaries which is not dischargeable by the aforesaid normal contribution made on account of such members during the remainder of their active service. The rate per centum originally so determined shall be known as the "accrued liability contribution" rate.

. (e) The total amount payable in each year to the Pension Accumulation Fund shall be not less than the sum of the rates per centum known as the normal contribution rate and the accrued liability contribution rate of the total compensation earnable by all members during the preceding year; provided however that the aggregate payment by the City of San Diego shall be sufficient, when combined with the amount in the fund to provide the pensions and any other benefits payable out of the fund during the year then current.

(f) The accrued liability contribution shall be discontinueddas soon as the accumulated reserve in the Pension Accumulation Fund shall equal the present value, as actuarially computed and approved by the Board of Administration, of the total liability of such fund less the present value, computed on the basis of the normal contribution rate then in force, of the prospective normal contributions to be received on account of persons who are at that time members.

(g) All pensions and benefits in lieu thereof, with the exception of those payable on account of members who receive no prior service allowance, shall be paid from the Pension Accumulation Account.

(h) Upon the retirement of a member not entitled to credit for prior service, an amount equal to his pension reserve shall be transferred from the Pension Accumulation Account to the Pension Reserve Account.

(6) Pension Reserve Account.

The Persion Reserve Account shall be the account from which shall be paid the pensions to members not entitled to credit for prior service and benefits in lieu thereof.

(7) Expense Fund

The Expense Fund shall be the fund to which shall be credited all money provided by the City of San Diego to pay the administration expenses of the retirement system, and from which shall be paid the expenses necessary in connection with the administration and operation of the system. Annually the Board of Administration shall estimate the amount of money necessary to be paid into the Expense Fund for the ensuing year to provide for the expense of operation of the retirement system and, such estimate shall be submitted to the City Auditor in accordance with Section 1 of Chapter I of Article VI of the City Charter.

(8) Estimate of Appropriations Required

(a) On or before the last day of November in the year 1927 and each year thereafter the Board of Administration shall certify to the City Auditor the amount of the appropriation necessary to pay to the various funds and accounts of the retirement system, the amounts payable by The City of San Diego as enumerated in this ordinance for the year beginning on the succeeding first day of January, and items of appropriation providing such amounts shall be included in the budget ordinance. The amount so appropriated shall be credited to the various funds and accounts of the retirement system.

(b) To cover the requirements of the system for the period prior to the first day of January, 1928, the amount of \$11,000.00 shall be paid into the Pension Accumulation Account of the City Employees' Retirement Fund and the amount of \$4,500.00 shall be paid into the Expense Fund.

Section 9. Guaranty

The creation and maintonance of reserves in the Pension Accumulation Account, the maintenance of annuity reserves and pensiom reserves as provided for, and regular interest creditable to the various accounts as provided in Section 7, Subsection (2) of this ordinance and the payment of all pensions, annuities, retirement allowances, refunds and other benefits grented under the provisions of this ordinance and all expenses in connection with the administration and operation of this retirement system are hereby made obligations of The City of San Diego to the extent that the Charter of said City authorized such obligation; provided, however, that nothing in this ordinance contained shall be construed as imposing any liability in addition to that imposed upon said City by the terms and provisions of Subdivision (3), Section 28, Chapter I, Article II of the Charter of said City. All income, interest and dividends derived from deposits and investments authorized by this article shall be used for the payment of said obligations of the said Gity. Any amounts derived therefrom which, when combined with the regular amount otherwise contributable by the City of San Diego as provided under the provisions of this ordinance exceed the amount required to provide

such obligations, shall be used to reduce the regualr appropriations otherwise required. Section 10. Protection Against Fraud Should any change or error in the records result in any member or beneficiary receiving from the retirement system more or less than he would have been entitled to receive had the records been correct, the Board of Administration shall correct such error, and as far as practicable, shall adjust the payments in such manner that the actuarial equivalent of the benefit to which such member or beneficiary was correctly entitled shall be paid. Section 11. Limitation of Other Statutes If any section or sub-section of this ordinance, or any part of any section of this ordinance, be declared unconstitutional, the remainder of the ordinance shall not thereby be invalid, and the Common Council hereby declares that in the event of any section of part of any section of this ordinance is declared to be unconstitutional, it would have passed the remainder of this ordinance notwithstanding. All provisions of ordinances inconsistent with the provisions of this ordinance are hereby repealed, to the extent of such inconsistency. Section 12. This ordinance shall take effect and be in force on the thirty-first day from and after its passage and approval. AUDITOR'S CERTIFIC ATE. I HEREBY CERTIFY that the appropriation made, or indebtedness incurred, by reason of the provisions of the annexed ordinance, can be made or incurred without the violation of any of the provisions of the Charter of the City of San Diego, California. Dated November 29,1926. H. L. MOODY Auditor of the City of San Diego, California By C. K. STOUR, Chief Deputy. Passed and adopted by the Common Council of the City of San Diego, California, this 29th day of November, 1926, by the following vote, to-wit: AYES-Councilmen Bruschi, Heilbron, Held, Maire and Stewart NOES-None ABSENT -None and signed in open session thereof by the President of said Common Council, this 29th day of November, 1926. JOHN L. BACON President of the Common Council of the City of San Diego, California I HEREBY CERTIFY that the foregoing ordinance was by a two-thirds vote of all the members of the said Common Council, present, put on its final passage at its first reading, this 29th day of November, 1926. ALLEN H. WRIGHT City Clerk of the City of San Diego, California, and Ex-officio (SEAL) Clerk of the Common Council of the said City of San Diego. By FRED W. SICK Deputy. I HEREBY APPROVE the foregoing ordinance this 1st day of Dec. 1926. JOHN L. BACON Mayor of the City of San Diego, California. (SEAL) ATTEST: ALLEN H. WRIGHT City Clerk of the City of San Diego, California. By FRED W. SICK Deputy. ORDIN'ANCE NO. 10793 AN ORDINANCE AUTHORIZING THE COMMON COUNCIL OF THE CITY OF SAN DIEGO TO ENTER INTO A CONTRACT WITH. B. G. JOHNSON AND GLEN W. JOHNSON FOR THE RE2 MOVAL AND DISPOSAL OF GARBAGE COLLECTED WITHIN THE CITY OF SAN DIEGO. BE IT ORDAINED By the Common Council of the City of San Diego, as follows: Section 1. That a majority of the members of the Common Council be, and they are hereby authorized to enter into a contract with B. G. JOHNSON and GLEN W. JOHNSON for the removal and disposal of garbage collected within the City of San Diego. Section 2. Said contract shall be for a periof of ten years, and provide for payment by the contractors of the sum of seventy-five cents (\$0.75) per ton for all garbage received by them; said contractors shall promptly and efficiently remove said garbage, furnish all oincre for hondly d in the are and areast of Mario TT Thome one

148

	necessary containers for handling same, and execute a bond in the sum of Twenty Thousand	
	Dollars (\$20,000) conditioned for the faithful performance of their covenants.	•
	Section 3. Said contract shall provide that it may be terminated by ordinance at any	
	time if the contractors fail or neglect to comply with all terms thereof.	
	Section 4. This ordinance shall take affect and be in force from and after the	
	thirty-first day after its passage and approval.	
	Passed and adopted by the Common Council of the City of Sam Diego, California, this	
·	29th day of November, 1926 by the following vote, to-wit: AYES- Councilmen Bruschi, Heilbron, Held, Maire and Stewart	
	NOES - None	
	ABSENT - None	
	and signed in open session thereof by the President of said Common Council, this 29th day	
	of November, 1926.	
1	JOHN L. BACON	
	President of the Common Council of the City of San Diego, Californi	ia
	I HEREBY CERTIFY that the foregoing ordinance was by a two-thirds vote of all the	
· . `	members of the said Common Council, present, put on its final passage at its first reading,	
12-	this 29th day of November, 1926.	
с, ¹	ALLEN H. WRIGHE	
1.1	City Clerk of the City of San Diego, California, and Ex-officio	
	(SEAL) Clerk of the Common Council of the said City of San Diego.	
	By FRED W. SICK.	
	Deputy.	
	I HEREBY APPROVE the foregoing ordinance this 1st day of Dec., 1926.	
	JOHN L. BACON	
	(SEAL) AFTEST: Mayor of the City of San Diego, California.	
- 1 - 1 	ALLEN H. WRIGHP	
	City Clerk of the City of San Diego, California.	
- 5	BY FRED W. SICK	
	DEPUTY.	
۲.	· · · · · · · · · · · · · · · · · · ·	
-		

ORDINANCE NO. 10794

AN ORDINANCE AUTHORIZING THE CITY ASSESSOR TO APPOINT DEPUTIES AND FIXING THEIR COMPENSATIONS.

BE IT ORDAINED by the Common Council of the City of San Diego as follows:-SECTION11. The City Assessor is hereby authorized to appoint forty five deputies, the services beginning on or after December 10th 1926 and continuing as long as may be necessary to complete the City Assessment for the year 1927 and each of said deputies to be discharged whenever his services can be dispenced with, without jeopardizing the interests of the City.

SECTION 2. The compensation of such deputies shall be as follows:

SECTION 3. This Ordinance shall take effect and be in force on the thirty-first day from and after its passage and approval.

AUDITOR'S CERTIFICATE. I HEREBY CERTIFY that the appropriation made, or indebtedness incurred, by reason of the provisions of the annexed ordinance, can be made or incurred without the violation of any of the provisions of the Charter of the City of San Diego, California.

Dated 11-26, 1926.

H. L. MOODY

Auditor of the City of San Diego, California. Passed and adopted by the Common Council of the City of San Diego, California, this 29th day of November, 1926, by the following vote, to-wit: AYES-Councilment Bruschi, Heilbron, Held, Maire and Stewart MOES- None

ABSENT - None

and signed in open session thereof by the President of said Common Council, this 29th day November, 1926.

JOHN L. BACON

President of the Common Council of the City of San Diego, California. I HEREBY CERTIFY that the foregoing ordinance was by a two-thirds vote of all the members of the said Common Council, present, put on its final passage at its first reading, this 29th day of November, 1926.

ALLEN H, WRIGHT

(SEAL)

City Clerk of the City of San Diego, California, and Ex-officio Clerk of the Common Council of the City of San Diego. By FRED W. SICK

Deputy.

1.11.1.

ję.

х,

.

4) 4)

I HEREBY APPROVE the foregoing ordinance this 1st day of December, 1926. JOHN L. BACON

Mayor of the City of San Diego, California.

(SEAL) ATTEST:

ALLEN H. WRIGHT

City Clerk of the City of San Diego, California.

By FRED W. SICK Deputy.

ORDINAŃCE NO. 10795

AN ORDINANCE INCORPORATING CERTAIN TERRITORY IN BLOCK 142, UNIVERSITY HEIGHTS, IN THE CITY OF SAN DIEGO, CALIFORNIA, INTO "C" ZONE, AS DEFINED BY ORDINANCE NO. 8924 OF THE ORDINANCES OF SAID CITY.

FOR THAT WHEREAS, a petition has been filed with the Common Council of The City of San Diego, as contained in Document No. 193719, asking that certain territory in The City of San Diego be incorporated in C Zone, as such zone is defined in Ordinance No. 8924 of the ordinances of said City and amendments thereto; and

WHEREAS, pursuant to the terms of said ordinance said petition was referred to the City Planning Commission, which said Commission fixed and determined a time and place for hearing the said petition; and

WHEREAS, after due notice duly and regularly given, a hearing was duly held at said time and place, and all persons interested were given an opportunity to appear and be heard before said Planning Commission; and

WHEREAS, said Planning Commission having duly considered said application to zone said property in accordance with the terms and provisions of said Ordinance No. 8924 as amended, and having recommended to the Common Council that said petition be granted; and

WHEREAS, said Common Council being of the opinion that the best interests of the people of The City of San Diego will be subserved by adopting said recommendation, NOW, THEREFORE,

BE IT ORDAINED, By the Common Council of the City of San Diego, as follows:

Section 1. That certain territory situated in the City of San Diego, California, and more particularly described as follows, to-wit;

Beginning at the intersection of the northerly line of Polk Avenue with the easterly line of Park Boulevard; thence northerly along the easterly line of Park Boulevard to the southerly line of Howard Avenue; thence easterly along the southerly line of Howard Avenue to the westerly line of the Alley in Block 142, University Heights; thence southerly along the westerly line of the alley in said Block 142, University Heights, to the northerly line of Polk Avenue; thence westerly along the northerly line of Polk Avenue to the place of beginning;

Be, and the same is hereby incorporated in "C" Zone, as said zone is described, defined and bounded by Ordinance No. 8924 of the ordinances of The City of San Diego, entitled, "An Ordinance providing for the creation in The City of San Diego, California, of five zones, consisting of various districts, and prescribing the classes of buildings, structures and improvements in said several zones, and the use thereof, defining the terms used herein, and prescribing the penalty for the violation hercof," approved January 23, 1923, and amendments thereto.

Section 2. Fron and after the date of the taking effect of this ordinance no building, structure of improvement shall be erected, constructed, established, altered or enlarged

in the territory hereinabove described in Section One of thisoordinance which is designed, arranged or intended to be occupied or used for any purpose other than a store or establishment for the conduct of a wholesale or retail business; place of amusement, office or offices, studios, conservatories, dancing academies, carpenter shop, cleaning and dyeing works, painting, paper hanging and decorating store, dressmaking, laundry, millinery store, photograph gallery, plumbing shop, furniture, storage, roofing or plastering establishment, tailor, tinsmith, undertaker, upholsterer, dog hospitals, cat hospitals, commercial garages and other similar enterprises or institutions, or for any purpose permitted by this ordinance in the A Zone or B Zone. Section 3. This ordinance shall take effect and be in force on the thirty-first day from tand after its passage and approval. Passed and adopted by the Common Council of the City of San Diego, California, this 29th day of November', 1926, by the following vote, to-wit: AYES-Councilmen Bruschi, Heilbron, Held, Maire and Stewart NOES- None ABSENT-None and signed in open session thereof by the President of said Common Council, this 29th day of November, 1926. JOHN L. BACON President of the Common Council of the City of San Diego, California. I HEREBY CERTIFY that the foregoing ordinance was by a two-thirds vote of all the members of the said Common Council, present, put on its final passage at its first reading, this 29th day of November, 1926. ALLEN H. WRIGHT City Clerk of the City of San Diego, California, and Ex-officio (SEAL) Clerk of the Common Council of the said City of San Diego. By FRED W. SICK Deput y. I HEREBY APPROVE the foregoing ordinance this 1st day of Dec. 1926. JOHN L. BACON Mayor of the City of San Diego, California. (SEAL) APTEST: ALLEN H. WRIGHT City Clerk of the City of San Diego, California. By FRED W. SICK Deput.y. NO. ORDINANCE 10796. AN ORDINANCE INCORPORATING CERPAIN TERRITORY IN BLOCK 55, UNIVERSITY HEIGHES, IN THE CITY OF SAN DIEGO, CALIFORNIA, INTO B ZONE, AS DEFINED BY ORDINANCE NO. 8924 OF THE ORDINANCES OF SAID CITY. FOR THAT WHEREAS, a petition has been filed with the Common Council of The City of San Diego, as contained in Document No. 193618, asking that certain territory in The City of San Diego be incorporated in B Zone, as such zone is defined in Ordinance No. 8924 of the ordinances of said City and amendments thereto; and WHEREAS, pursuant to the terms of said ordinance said petition was referred to the City Planning Commission, which said Commission fixed and determined a time and place for hearing the said petition; and WHEREAS, after due notice duly and regularly given, a hearing was duly held at said time and place, and all persons interested were given an opportunity to appear and be heard before said Planning Commission; and WHEREAS, said Planning Commission having duly considered said application to zone said property in accordance with the terms and provisions of said Ofdinance No; 8924 as amended, and having recommended to the Common Council that said petition be granted; and WHEREAS, said Common Council being of the opinion that the best interests of the people of The City of San Diego will be subserved by adopting said recommendation, NOW, THEREFORE, BE IT ORDAINED, By the Common Council of the City of San Diego, as follows: Section11. That certain territory situated in the City of San diego, California, and more particularly described as follows, to-wit: Beginning at the point of intersection of the easterly line of Oregon Street with the southerly line of Madison Avenue; thence easterly along the southerly line of Madison Avenue; thence easterly along the southerly line of Madison Avenue to the westerly line of Idaho Street; thence southerly along the westerly line of Idaho Street to the northerly

line of Monroe Avenue; thence westerly along the northerly line of Monroe Avenue to the easterly line of Oregon Street; thence northerly along the easterly line of Oregon Street to the place of beginning;

Be, and the same is hereby incorporated in "B" Zone as said zone is described, de-fined and bounded by Ordinance No. 8924 of the ordinances of The City of San Diego, entitled, "An Ordinance Providing for the creation in The City of San Diego, California, of five zones, consisting of various districts, and prescribing the classes of buildings, structures and improvements in said several zones, and the use thereof, defining the terms used herein, and prescribing the penalty for the violation hereof", approved January 23, 1923, and amendments thereto.

Section 2. From and after the date of the taking effect of this ordinance no building, structure or improvement shall be erected, constructed, established, altered or enlarged in the territory hereinabove described in Section One of this ordinance which is designed, arranged or intended to be occupied or used for any purpose other than dwellings, tenements, hotels, lodging or boarding houses, churches, private clubs, public or semi-public institutions of an educational, philanthropic or eleemosynary nature, railroad passer ger stations and the usual accessories located on the same lot or parcel of land with any of said buildings, including the office of a physician, dentist or other person authorized by law to practive medicine, and including private garages containing necessary and convenient spaces for automobiles.

Section 3. This ordinance shall take effect and be in force on the thirty-first day from and after its passage and approval.

Passed and adopted by the Common Council of the City of San Diego, California, this 29th day of November, 1926, by the following vote, to-wit: AYES-Councilmen Bruschi, Heilbron, Held, Maire and Stewart

15

NOES- None

× 1

ABSENT - None

and signed in open session thereof by the President of said Common Council, this 29th day of November, 1926.

JOHN L. BACON President of the Common Council of the City of San Diego, California I HEREBY CENTIFY that the foregoing ordinance was by a two-thirds vote of all the members of the said Common Council, present, put on its final passage at its first reading, this 29th day of November, 1926. ALLEN H. WRIGHT

City Clerk of the City of San Diego, California, and Ex-officio Clerk of the Common Council of the said City of San Diego. By FRED W. SICK

Deput y

151

I HEREBY APPROVE the foregoing ordinance this 1st day of Dec., 1926. JOHN L. BACON

Mayor of the City of San Diego, California.

(SEAL) ATTEST: ALLEN H. WRIGHT

(SEAL)

City Clerk of the City of San Diego, California. By FRED W. SICK

Deputy.

O R D I N A N C E N O. 10797 AN ORDINANCE APPROPRIATING THE SUM OF \$550.00 FROM

THE GEMERAL FUND OF THE CITY OF SAN DIEGO, FOR THE RELIEF OF LEO LIPEC.

WHEREAS, On January 31st, 1926, a break occurred in the Dulzura Conduit, a conduit for the conveying of water to The City of San Diego for municipal use, and as a result of said break property belonging to Leo Lipec was damaged in the sum of five hundred fifty dollars (\$550.00); and

WHEREAS, the said Leo Lipec is willing to settle said claim against said City for the sum of five hundred fifty dollars (\$550.00), NOW, THEREFORE, BE IT ORDAINED By the Common Council of The City of San Diego, as follows:

BE IT ORDAINED By the Common Council of The City of San Diego, as follows: Section 1. That the sum of five hundred fifty dollars (\$550.00), be, and the same is hereby appropriated and set aside out of the General Fund of The City of San Diego, or out of any moneys paid into the City Treasury of The City of San Diego from the annual tax collections for the year 1926, for the relief and benefit of Leo Lipec.

Section 2. Upon the execution of a satisfaction and release, releasing The City of San Diego from any future claims for damage arising, or which may have arisen by virtue of said break in said Dulzura conduit, which said release and satisfaction shall be approved by the City Attorney of The City of San Diego, the City Auditor of said City is hereby authorized and directed to draw his warrent upon said General Fund in favor of said Leo Lipec for the sum of five hundred fifty dollars (\$550.00). Section 3. This ordinance shall take effect and be in force on the thirty-first day

Section 3. This ordinance shall take effect and be in force on the fihirty-first day from and after its passage and approval.

AUDITOR'S CERPIFICATE. I HEREBY CERTIFY that the appropriation made, or indebtedness incurred, by reason of the provisions of the annexed ordinance, can be made or incurred without the violation of any of the provisions of the Charter of the City of San Diego, California. Dated 11-29, 1926.

H. L. MOODY

Auditor of the City of San Diego, California Passed and adopted by the Common Council of the City of San Diego, California, this 29th day of November, 1926, by the following vote, to-wit: AYES-Councilmen Bruschi, Heilbron, Held, Maire and Stewart NOES- None

ABSENT - None

and signed in open session thereof by the President of said Common Council, this 29th day of November, 1926.

JOHN L. BACON

President of the Common Council of the City of San Diego, California I HEREBY CERFIFY that the foregoing ordinance was by a two-thirds vote of all the members of the said Common Council, present, put on its final passage at its first reading, this 29th day of November, 1926.

ALLEN H. WRIGHT

(SEAL)

City Clerk of the City of San Diego, Califorani, and Ex-officio Clerk of the Common Council of the Said City of San Diego.

By FRED W. SICK

Deputy. I HEREBI APPROVE THE IDregoing ordinance this ist day of Dec., 1926. JOHN L. BACON Mayor of the City of San Diego, California. (SEAL) ATTEST; ALLEN H. WRIGHT City Clerk of the City of San Diego, California. By FRED W. SICK Deputy. I HEREBY CERFIFY that the above and foregoing is a full, true and correct copy of Ordinances Nos. 10791, 10792, 10793, 10794, 10795, 10796, 10797 of the City of San Diego, California, as adopted by the Common Council of said City on the 29th day of November, 1926 and approved by the Mayor of said City on the 1st day of December, 1926. ALLEN H. WRIGHT City Clerk of the City of San Diego, California. By Jugust m Deputy. ORDINANCE NO. 10798 AN ORDINANCE PROVIDING FOR THE PUNISHMENT OF PERSONS WHO DRIVE, OBERATE, OR FLY AIRCRAFT NOT THEIR OWN WITHOUT THE WRITTEN CONSENT OF THE OWNER THEREOF, OR WHO INJURE OR TAMPER WITH AIRCRAFT OR ANY ACCESSORIES THEREOF WITHOUF THE CONSENT OF THE OWNER. BE IT ORDAINED By the Common Council of The City of San Diego, as follows:

Section 1. Operating Aircraft Without Owner's Consent. It shall be unlawful for any person in the City of San Diego to drive, operate or fly any aircraft not his bwn, as aircraft is defined in Ordinance No. 10035 of the ordinances of The City of San Diego, without the written consent of the owner thereof, whether with or without intent to steal the same; and the consent of the owner of any aircraft to its taking or operation shall not in any case be presumed or implied because of such owner's consent on a previous occasion to the taking or operation of such aircraft by the same or a different person. Section 2. Injuring Aircraft. It shall be unlawful for any person, individually or in association with one or more others, in the City of San Diego, to wilfully break, injure, tamper with or remove any part or parts of any aircraft for the purpose of injuring, defacing or destroying such vehicle, or temporarily or permanently preventing its proper operation. Section 3. Tampering with Aircraft. It shall be unlawful for any person in the City of San Diego, without the written consent of the owner of any aircraft, to climb into or enter such aircraft with the intent to commit any malicious mischief, whether the same be at rest or in motion, or to attempt to manipulate the same or any part thereof, or to set same in motion, or to interfere or tamper with any parachute or other accessory thereof. Section 4. Violation of the terms of this ordinance shall constitute a misdemeanor, and any person found guilty of violating the provisions of this ordinance shall be punished by a fine not exceeding five hundred dollars (\$500.00), or by imprisonment for not exceeding six months, or by both such fine and imprisonment. Section 5. In the opinion of the Common Council an emergency exists, in that persons have herefofore and may continue to tamper with and operate aircraft not their own, thus endangering both the public and the lawful owners and operators of aircraft in the City of San Diego, and this ordinance shall therefore take effect and be in force from and after its passage. Passed and adopted by the Common Council of the City of San Diego, California, this 6th day of December, 1926, by the following vote, to-wit: AYES_Councilment Bruschi, Heilbron, Held, Maire and Stewart NOES-None ABSENT-None and signed in open session thereof by the President of said Common Council, this 6th day of Dec. 1926. JOHN L. BACON President of the Common Council of the City of San Diego, California. I HEREBY CERFIFY that the foregoing ordinance was by a two-thirds vote of all the members of the said Common Council, present; put on its final passage at its first reading, this 6th day of December, 1926. ALLEN H. WRIGHT City Clerk of the City of San Diego, California, and Ex-officio Clerk of the Common Council of the said City of San Diego. (SEAL) By FRED W. SICK Deputy. I HEREBY APPROVE the foregoing ordinance this 6th day of December, 1926. JOHN L. BACON Mayor of the City of San Diego, California. (SEAL) ATTEST: ALLEN H. WRIGHE City Clerk of the City of San Diego, California. BY FRED W. SICK Deputy. ORDINANCE NO.- 10799 AN ORDINANCE ESTABLISHING THE GRADE OF THE ALLEY IN HAWFHORNE TERRACE, IN THE CITY OF SAN DIEGO, CALIFORNIA. BETWEEN THE NORTHERLY LINE OF GRAPE STREET AND THE EASTERLY LINE OF 32ND STREET. BE IT ORDAINED, by the Common Council, of the City of San Diego, California, as follows: Section 1. That the grade of the alley in Hawthorne Terrace, in the City of San Diego, California between the northerly line of Grape Street and the easterly line of 32nd Street, be, and the same is hereby established as follows: At the intersection of the southerly line of said alley with the easterly line of 32nd Street, establish the grade at 282.00 feet; at the intersection of the northerly line of said alley with the easterly lineoof 32nd Street, at 282.00 feet.

152

At a point on the northerly line of said alley distant 83.05 feet easterly from sterly line of 32nd Street, at 281.50 feet.

11 JTG

At a point on the northeasterly line of said alley distant 121.12 feet southeasterly from the last named point, at 278.00 feet; at a point on the northerly line of said alley distant 180.92 feet southeasterly from the last named point, at 275.40 feet.

At the point of intersection of the northerly line of said alley with the line between Lots 1 and 16, Hawthorne Terrace, at 275.30 feet; at the point of intersection of the easterly line of said alley with the line between Lots 1 and 16, Hawthorne Terrace, at 275.20 feet; at a point on the easterly line of said alley distant 23.24 feet southerly from the last named point, at 274.80 feet; at a point on the easterly line of said alley distant 20 feet southerly from the last named point, at 273.40 feet.

At the intersection of the easterly line of said alley with the northerly line of Grape Street, at 271.21 feet; at the intersection of the westerly line of said alley with the northerly line of Grape Street at 271.07 feet.

At a point on the westerly line of said alley distant 25.76 feet northerly from the northerly line of Grape Street at 273.40 feet; at a point on the westerly line of said alley distant 20 feet northerly from the last named point, said point being a point of curve to the left, at 274.80 feet; at a point on a curve to the left, radius 15 feet, distant 12.7 feet from the last named point, at 275.40 feet; at a point on the southerly line of said alley distant 174.99 feet westerly from the last named point, measured along the aforesaid curve and the southerly line of said alley, at 278.00 feet; at a point on the southwesterly line of said alley distant 118.30 feet from the last named point, at 281.50 feet.

Section 2. And the grades of said alley between the points hereinbefore mentioned shall have a uniform ascent and descent; all of said grade elevations to be above the datum line of levels as fixed by Ordinance No. 3950 of the Ordiannces of said City.

Section 3. This Ordinance shall take effect and be in force immediately upon its passage and approval.

Passed and adopted by the Common Council of the City of San Diego, California, this 6th day of December, 1926, by the following vote; to-wit: AYES-Councilmen Bruschi, Heilbron, Held, Maire and Stewart NOES- None ABSENT-None and signed in open session thereof by the President of said Common Council, this 6th day of December, 1926. JOHN L. BACON President of the Common Council of the City of San Diego, California. I HEREBY CERTIFY that the foregoing ordinance was by a two-thirds vote of all the members of the said Common Council, present, put on its final passage at its first reading, this 6th day of Decembers 1926. ALLEN H. WREGHT City Clerk of the City of San Diego, California, and Ex-officid Clerk of the Common Council of the said City of San Diego. (SEAL) By FRED W. SICK De puty. I HEREBY APPROVE The for egoing ordinance this 6th day of December, 1926. JOHN L. BACON Mayor of the City of San Diego; California. (SEAL) ATTEST: ALLEN H. WRIGHT City Clerk of the City of San Diego, California. By FRED W. SICK Deputy. ORDINANCE NO. 10800 AN ORDINANCE ESTABLISHING THE GRADE OF THE EAST AND

153

WEST ALLEY IN BLOCK 2, UNIVERSITY PLACE, IN THE CITY OF SAN DIEGO, CALIFORNIA, BETWEEN THE WESTERLY LINE OF HERERT STREET AND A LINE DISTANT 340 FEET WESTER2 LY FROM THE WESTERLY LINE OF HERBERT STREET.

BE IT ORDAINED, by the Common Council, of the City of San Diego, California, as follows;

Section 1. That the grade of the Bast and west alley in Block 2, University Place, in the City of San Diego, California, between the westerly line of Herbert Street and a line distant 340 feet westerly from the westerly line of Herbert Street, be, and the same is hereby established as follows:

At the intersection of the southerly line of said alley with the westerly line of Herbert Street, establish the grade at 295.36 feet; at the intersection of the northerly line of said alley with the westerly line of Herbert Street, at 295.48 feet.

At a point on the northerly line of said alley distant 20 feet westerly from the westerly line of Herbert Street, at 297.09 feet; at a point on the northerly line of said alley distant 20 feet westerly from the last named point, at 298.21 feet; at a point on the northerly line of saidalley distant 20 feet westerly from the last named point, at 298.34 feet; at a point on the northerly line of said alley distant 200 feet westerly from the last named point, at 294.72 feet; at a point on the northerly line of said alley distant 20 feet westerly from the last named point at 294.11 feet; at a point on the northerly line of said alley distant 20 feet westerly from the last named point, at 293.00 feet; at a point on the northerly line of said alley distant 20 feet westerly from the last named point, at 291.38 feet; at a point on the northerly line of said alley distant 20 feet; at a point on the northerly line of said alley distant 20 feet westerly from the last named point, at 291.38 feet; at a point on the northerly line of said alley distant 20 feet westerly from the last named point, at 289.26 feet.

At a point on the southerly line of said alley distant 20 feet westerly from the westerly line of Herbert Street, at 296.93 feet; at a point on the southerly line of said alley distant 20 feet westerly from the last named point, at 298.02 feet; at a point on the southerly line of said alley distant 20 feet westerly from the last named point, at 298.14 feet; at a point on the southerly line of said alley distant 200 feet westerly from the last named point, at 294.52 feet; at a point on the southerly line of said alley distant 20 feet westerly from the last named point, at 293.91 feet; at a point on the southerly line of said alley distant 20 feet westerly from the last named point, at 292.80 feet; at a point on the southerly line of said alley distant 20 feet westerly from the last named point, at 291.18 feet; at a point on the southerly line of said alley distant 20 feet.

Section 2. And the grades of said alley between the points hereinbefore mentioned shall have a uniform ascent and descent; all of said grade elevations to be above the datum line of levels as fixed by Ordinance No. 3950 of the Ordinances of said City. Section 3. This Ordinance shall take effect and be in force immediately upon its passage and approval. Passed and adopted by the Common Council of the City of San Diego, California, this 6th day of December, 1926, by the following vote, to-wit: AYESS Councilmen Bruschi, Heilbron, Held, Maire and Stewart NOES- None ABSEMT - None. and signed in open sexsion thereof by the President of said Common Council, this 6th day of December, 1926. JOHN L. BACON President of the Common Council of the City of Son Diego, California. I HEREBY CERFIFY That the foregoing ordinance was by a two-thirds vote of all the members of the said Common Council, Present, put on its final passage at its first reading, this 6th day of December, 1926. ALLEN H. WRIGHT Wity Clerk of the City of San Diego, California, and Ex-officio (SEAL) Clerk of the Common Council of the said City of San Diego. By FRED W. SICK Deputy. I HEREBY APPROVE the for egoing ordinance this 6th day of December, 1926. JOHN L. BACON (SEAL) Attest: Mayor of the City of San Diego, California. ALLEN H. WRIGHT City Clerk of the City of San Diego, California. By FRED W. SICK Deputy. ÷. 9 1.5

O R D I N A N C E N Q. 10801 AN ORDINANCE ESTABLISHING THE GRADE OF THE ALLEY IN BLOCK 64, PARK VILLAS, IN THE CITY OF SAN DIEGO CALIFORNIA, BETWEEN THE NORTHERLY LINE OF DWIGHP STREET AND THE SOUTHERLY LINE OF LANDIS STREET.

BE IT ORDAINED, by the Common Council, of the City of San Diego, California, as follows:

Section 1. That the grade of the alley in Block 64, Park Villas, in the City of San Diego, California, between the northerly line of Dwight Street and the southerly line of Landis Street, be, and the same is hereby established as follows;

At the intersection of the westerly line of said alley with the northerly line of Dwight Street, establish the grade at 330.01 feet; at the intersection of the easterly line of said alley with the northerly line of Dwight Street, at 330.40 feet.

At a point on the easterly line of said alley distant 60 feet northerly from the last named point, establish the grade at 332.80 feet; at a point on the easterly line of said alley distant 340 feet northerly from the last named point, at 341.00 feet; at a point on the easterly line of said alley distant 120 feet northerly from the last named point, at 343.30 feet; at a point on the easterly line of said alley distant 40 feet northerly from the last named point, at 343.43 feet; at a point on the easterly line of said alley distant 20 feet northerly from the last named point at 342.57 feet.

At a point on the westerly line of said alley distant 60 feet northerly from the northerly line of Dwight Street, at 332.80 feet; at a point on the westerly line of said alley distant 340 feet northerly from the last named point, at 341.20 feet; at a point on the westerly line of said alley distant 120 feet northerly from the last named point, at 343.30 feet; at a point on the westerly line of said alley distant 40 feet northerly from the last named point, at 343.43 feet; at a point on the westerly line of said alley distant 20 feet northerly from the last named point, at 342.64 feet.

At the intersection of the westerly line of said alley with the southerly line of Landis Street, at 339.60 feet; at the intersection of the easterly line of said alley with the southerly line of Landis Street, at 339.70 feet.

Section 2. And the grades of said alley between the points hereinbefore mentioned shall have a uniform ascent and descent; all of said grade elevations to be above the datum line of levels as fixed by Ordinance No. 3950 of the Ordinances of said City.

Section 3. This Ordinance shall take effect and be in force immediately upon its passage and approval

Passed and adopted by the Common Council of the City of San Diego, California, this 6th day of December, 1926, by the following vote, to-wit:

AYES-Councilmen Bruschi, Heilbron, Held, Maire and Stewart

NOES- None ABSENT- None

54

and signed in open session thereof by the President of said Common Council, this 6th day of December, 1926.

JOHN L. BACON

President of the Common Council of the City of San Diego, California. I HEREBY CERTIFY that the foregoing ordinance was by a two-thirds vote of all the members of the said Common Council, present, put on its final passage at its first reading, this 6th day of December, 1926.

ALLEN H. WRIGHT City Clerk of the City of San Diego, California, and Ex-officio (SEAL) Clerk of the Common Council of the said City of San Diego. BY FRED W. SICK Deputy.

I HEREBY APPROVE the foregoing ordinance this 6th day of December, 1926. JOHN L. BACON

(SEAL) Attest: Mayor of the City of San Diego, California.

ALLEN H. WRIGHT City Clerk of the City of San Diego, California.

Deputy

By FRED'W. SICK

O R D I N A N C E N O. 10802 AN ORDINANCE ESTABLISHING THE GRADE OF THE ALLEY IN BLOCK 73, AMENDED MAP OF DITY HEIGHPS, IN THE CITY OF SAN DIEGO, CALIFORNIA, BETWEEN THE NORHTERLY LINE OF LANDIS STREET AND THE SOUTHERLY LINE OF WIGHTMAN

STREET.

BE IT ORDAINED, BY THE COMMON COUNCIL, of the City of San Diego, California, as follows: Section 1. That the grade of the alley in Block 73, Amended Map of City Heights, in the City of San Diego, California, between the northerly line of Landis Street and the southerly line of Wightman Street, be, and the same is hereby established as follows: At the intersection of the westerly line of said alley with the northerly line of Landis Street, establish the grade at 346.72 feet; at the intersection of the easterly line of said alley with the northerly line of Landis Street, at 346.88 feet. At a point on the easterly line of said alley distant 440 feet northerly from the northerly line of Landis Street, establish the grade at 353.80 feet; at a point on the east erly line of said alley distant 120 feet northerly from the last named point, at 355.00 feet. At a point on the westerly line of said alley distant 440 feet northerly from the northerly line of Landis Street, establish the grade at 354.00.feet; at a point on the west rly line of said alley distant 120 feet northerly from the lastonamed point, at 355.20 feet. At the intersection of the westerly line of said alleyowith the southerly line of Wightman Street, establish the grade at 353.89 feet; at the intersection of the easterly of said alley with the southerly line of Wightman Street, at 353.81 feet. line Section 2. And the grades of said alley between the points hereinbefore mentioned shall have a uniform ascent and descent; all of said grade elevations to be above the datum line of levels as fixed by Ordinance No. 3950 of the Ordinances of said City. Section 3, This Ordinance shall take effect and be in force immediately upon its passage and approval.

155Passed and adopted by the Common Council of the City of San Diego, California, this 6th day of December, 1926, by the following vote, to-wit: AYES- Councilmen Bruschi, Heilbron, Held, Maire and Stewart NOES- None ABSENT - None and signed in open session thereof by the President of said Common Council, this 6th day of December, 1926. JOHN L. BACON President of the Common Council of the City of San Diego, California/ I HEREBY CERTIFY that the foregoing ordinance was by a two-thirds wote of all the members of the said Common Council, present, put on its final passage at its first reading, this 6th day of December, 1926. ALLEN H. WRIGHT City Clerk of the City of San Diego, California, and Ex-officio Clerk of the Common Council of the said City of San Diego. (SEAL) By FRED W. SICK Deputy. I HEREBY APPROVE the foregoing ordinance this 6th day of December, 1926. JOHN L. BACON Mayor of the City of San Diego, California. (SEAL) Attest: ALLEN H. WRIGHT City Clerk of the City of San Diego, California. By FRED W. SICK Deputy ORDINANCE NO. 10803 AN ORDINANCE ESTABLISHING THE GRADE OF CRESCENT DRIVE, IN THE CITY OF SAN DIEGO, CALIFORNIA, BETWEEN THE NORTHWESTERLY LINE OF TRIAS STREET AND THE SOUTHS WESTERLY LINE OF WHITMAN STREET. BE IT ORDAINED, by the Common Council, of the City of San Diego, California, as follows: Section 1. That the grade of Crescent Drive, in the City of San Diego, California, between the northwesterly line of Trias Street and the southwesterly line of Whitman Street, be and the same is hereby established as follows: At the intersection of the northwesterly line of Trias Street and the northeasterly line of Crescent Drive, establish the grade at 233.23 feet; at the intersection of the north-westerly line of Trias Street and the southwesterly line of Crescent Drive, at 228.55 feet. At a point on the northeasterly line of Crescent Drive distant 20 feet northwesterly

from and at right angles to the northwesterly line of Trias Street, establish the grade at 229.20 feet; at a point on the northeasterly line of Crescent Drive distant 130 feet northwesterly from the last named point, at 225.00 feet. At a point on the easterly lineof Crescent Drive distant 39.90 feet northwesterly

from the last named point, at 224.00 feet; at a point on the easterly line of Crescent Drive

distant 38.04 feet northerly from the last named point, at 224.60 feet. At a point on the southeasterly line of Crescent Drive distant 38.04 feet northeaster-ly from the last named point, at 226.40 feet; at a point on the southeasterly line of Crescent Drive distant 118.00 feet northeasterly from the last named point, at 234.80 feet; at a point on the southeasterly line of Crescent Drive distant 12.80 feet northeasterly from the last named point, at 230.60 feet.

At a point on the southwesterly line of Crescent Drive distant 20 feet northwesterly from the northwesterly line of Trias Street, establish the grade at 229.00 feet; at a point on the southwesterly line of Crescent Drive distant 130 feet northwesterly from the last named point, at 225.00 feet;

At a point on the westerly line of Crescent Drive distant 60.95 feet northwesterly from the last named point, at 224.00 feet; at a point on the westerly line of Crescent D_r ive distant 64.98 feet northerly from the last named point, at 224.70 feet.

At a point on the northwesterly line of Crescent Drive distant 64.98 feet northeasterly from the last named point, at 226.50 feet; at a point on the northwesterly line of Crescent Drive distant 106.41 feet northeasterly from the last named point, at 233.70 feet. At the intersection of the northwesterly line of Crescent Drive and the southwesterly line of Whitman Street, establish the grade at 233.50 feet; at the intersection of the south-

easterly line of Crescent Drive and the southwesterly line of Whitman Street, at 238.13 feet.

Section 2. And the grades of said Crescent Drive between the points hereinbefore mentioned shall have a uniform ascent and descent; all of said grade elevations to be above the datum line of levels as fixed by Ordinance No. 3950 of the Ordinance of said City. Section 3. This Ordinance shall take effect and be in force immediately upon its passage and approval.

Passed and adopted by the Common Council of the City of San Diego, California, this 6th day of December, 1926, by the following vote, to-wit: AYES-Councelmen Bruschi, Heilbron, Held, Maire and Stewart NOES- None

ABSENT - None

(SEAL)

and signed in open session thereof by the President of said Common Council, this 6th day of December, 1926.

JOHN L. BACON Common Council of the City of San Diego, California President of the I HEREBY CERTIFY that the foregoing ordinance was by a two-thirds vote of all the members of the said Common Council, present, put on its final passage at its first reading, this 6th day of December, 1926.

ALLEN H. WRIGHT City Clerk of the City of San Diego, California, and Ex-officio Clerk of the Common Council of the said City of San Diego. By FRED W. SICK

Deputy.

I HEREBY APPROVE THE foregoing ordinance this 6th day of December, 1926. JOHN L. BACON (SEAL) Attest: ALLEN H. WRIGHT Mayor of the City of San Diego, California. City Clerk of the City of San Diego, California.

By FRED W. SICK

Deputy.

ORDINANCE NO. 10804 AN ORDINANCE APPROPRIATING THE SUM OF \$1000.00 FROM THE WATER DEPRECIATION FUND FOR THE PURPOSE OF RE-PLACING DEPRECIATED WATER MAINS AND SERVICES ON PORFION OF 30TH STREET AND ALLEY IN BLOCK 191, CITY HEIGHTS.

BE IT ORDAINED, By the Common Council of The City of San Diego, as follows: . Section 1. That the sum of Seven Hundred Dollars (\$700.00), or so much thereof as may be necessary, be, and the same is hereby set aside and appropriated out of the Water Depreciation Fund for the purpose only and exclusively of replacing depreciated water mains on 30TH STREET, between G Street and K Street, in the city of San Diego.-

Section 2. What the sum of Three Hundred Dollars (\$300.00), or so much thereof as may be necessary, be, and the same is hereby set aside and appropriated out of the Water Depreciation Fund for the purpose only and exclusively of replacing depreciated water mains in the ALLEY IN BLOCK 191, CITY HEIGHES, in the City of San Diego.

Section 3. This ordinance shall take effect and be in force on the thirty-first day from and after its passage and approval.

AUDITOR'S CERTIFICATE. I HEREBY CERTIFY that the appropriation made, or indebtedness incurred, by reason of the provisions of the annexed ordinance, can be made or incurred without the violation of any of the provisions of the Charter of the City of San Diego, California.

Dated 12-4, 1926.

-H. L. MOODY

Auditor of the City of San Diego, California. Passed and adopted by the Common Council of the City of San Diego, California, this 6th day of December, 1926, by the following vote, to-wit: AYES-Councilmen Bruschi, Heilbron, Held, Maire and Stewart NOESONone

ABSENT - None

and signed in open session thereof by the President of said Common Council, this 6th day of December, 1926.

JOHN L. BACON

President of the Common Council of the City of San Diego, California I HEREBY CERTIFY that the foregoing ordinance was by a two-thirds vote of all the members of the said Common Council, present, put on its final passage at its first reading, this 6th day of December, 1926.

ALLEN H. WRIGHT

(SEAL)

S. S. S. S. S. S.

and the second s

156

City Clerk of the City of San Diego, California, and Ex-officion Clerk of the Common Council of the said City of San Diego. By FRED W. SICK.

De puty. I HEREBY APPROVE THE for egoing ordinance this 6th day of December, 1926. JOHN L. BACON (SEAL) Attest:

Mayor of the City of San Diego, California.

ALLEN H. WRIGHT City Clerk of the City of San Diego, California. By FRED W. SICK

Deput y.

I HEREBY CERPIFY that the above and foregoing is a full, true and correct copy of Ordinances Nos. 10798, 10799, 10800, 10801, 10802, 10803, 10804 of ordinances of the City of San Diego, California, as adopted by the Common Council of said City on the 6th day of December, 1926 and approved by the Mayor of said City on the 6th day of December, 1926. ALLEN H. WRIGHT

City Clerk of the City of San Diego, California.

m Deput y.

ORDINANCE NO. 10805THE AN ORDINANCE ESTABLISHING THE GRADE OF /ALLEY IN BLOCK 7, REED AND HUBBELL'S ADDITION, IN THE CITY OF SAN DIEGO CALIFORNIA, BETWEEN THE EASTERLY LINE OF 28th Street and the WESTERLY LINE OF 29TH STREET

BE IT ORDAINED, by the Common Council of the City of San Diego, California, as

follows:

Section 1. That the grade of the alley in Block 7, Reed and Hubbell's Addition, in the City of San Diego, California, between the easterly line of 28th Street and the westerly line of 29th Street, be, and the same is hereby established as follows:

At the intersection of the southerly line of said alley with the easterly line of 28th Street, establish the grade at 61.90 feet; at the intersection of the northerly line of said alley with the easterly line of 28th Street, at 62.20 feet.

At a point on the northerly line of said alley distant 20 feet easterly from the easterly line of 28th Street, establish the grade at 63.30 feet; at a point on the northerly line of said alley distant 20 feet easterly from the last named point, at 64.20 feet; at a point on the northerly line of said alley distant 20 feet easterly from the last named point, at 64.48 feet; at a point on the northerly line of said alley distant 80 feet easterly from the last named point, at 64.80 feet; at a point on the northerly line of said alley distant 240 feet easterly from the last named point, at 65.80 feet. At a point on the southerly line of said alley distant 20 feet easterly from the easterly line of 28th Street, at 63.00 Feet; at a point on the southerly line of said alley

distant 20 feet easterly from the last named point, at 63.90 feet; at a point on the southerly line of said alley distant 20 feet easterly from the last named point, at 64.18 feet; at a point on the southerly line of said alley distant 80 feet easterly from the last named point, at 64.50 feet; at a point on the southerly line of said alley distant 240 feet easterly from the last named point, at 65.60 feet. At the intersection of the southerly line of said alley with the westerly line of

29th Street, at 64.73 feet; at the intersection of the northerly line of said alley with

the westerly line of 29th Street, at 65.00 feet. Section 2. And the grades of said alley between the points hereinbefore mentioned shall have a uniform ascent and descent; all of said grade elevations to be above the datum line of levels as fixed by Ordinance No. 3950 of the Ordinance of said City.

Section 3. This Ordinance shall take effect and be in force immediately upon its passage and approval.

Passed and adopted by the Common Council of the City of San Diego, California, this 13th day of December, 1926. JOHN L. BACON President of the Common Council of the City of San Diego, California. I HEREBY CERTIFY that the foregoing ordinance was by a two-thirds vote of all the members of the said Common Council, present, put on its final passage at its first reading, this 13th day of December, 1926. ALLEN H. WRIGHT City Clerk of the City of San Diego, California, and Ex-officio Clerk of the Common Council of the said City of San Diego. By FRED W. SICK

(SEAL)

Deputy. I HEREBY APPROVE the foregoing ordinance this 13th day of December, 1926. JOHN L. BACON

157

(SEAL) Mayor of the City of San Diego, California. Attest: ALLEN H. WRIGHT

City Clerk of the City of San Diego, California. By FRED W. SICK

Deputy.

ORDINANCE NO. 10806 .

AN ORDINANCE ESTABLISHING THE GRADE OF THE ALLEY IN BLOCK 57, UNIVERSITY HEIGHES, IN THE CILY OF SAN DIEGO, CALIFORNIA, BETWEEN THE NORTH LINE OF MONROE AVENUE AND THE SOUTH LINE OF MADISON AVENUE.

BE IT ORDAINED, by the Common Council, of the City of San Diego; California, as follows:

Section 1. That the grade of the alley in Block 57, University Heights, in the City of San Diego, California, between the north line of Monroe Avenue and the south line of Madison Avenue, be, and the same is hereby established as follows:

At the intersection of the east line of saidaalley with the north line of Monroe Avenue, establish the grade at 371.50 feet.

At a point on the east line of said alley distant 200 feet north from the north line of Monroe Avenue, establish the grade at 373.80 fect; at a point on the east line of said alley distant 200 feet north from the last named point, at 375.80 feet.

At the intersection of the east line of said alley with the south line of Madison Avenue, establish the grade at 376.90 feet.

At the intersection of the west line of said alley with the north line of Monroe Avenue, establish the grade at 371.30 feet.

At a point on the west line of said alley distant 200 feet north from the north line of Monroe Avenue, establish the grade at 374.00 feet; at a point on the west line of said alley distant 200 feet notth from the last named point, at 376.00 feet.

At the intersection of the west line of said alley with the south line of Madison Avenue, establish the grade at 377.10 feet.

Section 2. And the grades of said alley between the points hereinbefore mentioned shall have a uniform ascent and descent; all of said grade elevations to be above the datum line of levels as fixed by Ordinance No. 3950 of the Ordinances of said City.

Section 3. This Ordinance shall take effect and be in force immediately upon its passage and approval.

Passed and adopted by the Common Council of the City of San Diego, California, this 13th day of December, 1926, by the following vote, to-wit: AYES-Councilmen Bruschi, Heilbron, Held, Maire and Stewart

NOES- None

ABSEMP - None

and signed in open session thereof by the President of said Common Council, this 13th day of December, 1926.

JOHN L. BACON

President of the Common Council of the City of San Diego, California. I HEREBY CERTIFY that the foregoing ordinance was by a two-thirds vote of all the members of the said Common Council, present, put on its final passage at its first reading, this 13th day of December, 1926.

ALLEN H. WRIGHT

(SEAL)

City Clerk of the City of San Diego, California, and Ex-officio Clerk of the Common Council of the Said City of San Diego. By FRED W. SICK

Deput y I HEREBY APPROVE the foregoing ordinance this 13th day of December, 1926. JOHN L. BACON

(SEAL) Attest: Mayor of the City of San Diego, California.

ALLEN H. WRIGHT

City Clerk of the City of San Diego, California.

By FRED W. SICK

De puty.

ORDINANCE NO. 10807

AN ORDINANCE ESTABLISHING THE GRADE OF THE FOLLOWING STREETS IN THE CITY OF SAN DIEGO CALIFORNIA: ORANGE AVENUE BEWWEEN THE WEST LINE OF EUCLID AVENUE AND THE EAST LINE OF 54TH STREET: 52ND STREET BETWEEN THE EASTERLY PROLONGATION OF THE SOUTH LINE OF ORANGE AVENUE AND THE WESTERLY PROLONGATION OF THE NORTH LINE OF ORANGE AVENUE.

BE IT ORDAINED, by the Common Council, of the City of San Diego, California, as follows:

Section 1. That the grade of Orange Avenue, in the City of San Diego, California, between the west line of Euclid and the east line of 54th Street, be, and the same is hereby established as follows:

At the intersection of Orange Avenue with Euclid Avenue, at the northwest corner, establish the grade at 350.66 feet; at the northeast corner, at 349.50 feet; at the southeast corner at 349.50 feet; at the southwest corner at 350.56 feet.

At a point on the south line of Orange Avenue distant 120 feet east from the east line of Euclid Avenue, establish the grade at 345.00 feet.

At a point on the north line of Orange Avenue distant 120 feet east from the east line of Euclid Avenue; establish the grade at 345.50 feet.

At the intersection of Orange Avenue with 48th Street, at the northwest corner, establish the grade at 343.50 feet; at the northeast corner, at 343.50 feet; at the south east corner, at 343.00 feet; at the southwest corner, at 343.00 feet.

At the intersection of Orange Avenue with Estrella Avenue, at the northwest corner, at 346.50 feet; at the northeast corner, at 346.50 feet; at the southeast corner at 346.00 feet; at the southwest corner at 346.00 feet.

At a point on the south line of Orange Avenue distant 60 feet east of the east line of Estrella Avenue, at 345.50 feet; at a point on the south line of Orange Avenue distant 30 feet east from the last named point, at 344.99 feet; at a point on the south line of Orange Avenue distant 30 feet east from the last named point, at 343.92 feet; at a point on the south line of Orange Avenue distant 30 feet east from the last named point, at 342.33 feet; at a point on the south line of Orange Avenue distant 30 feet east from the last named point, at 340.20 feet; at a point on the north line of Orange Avenue distant 60 feet east from the east line of Estrella Avenue at 345.75 feet; at a point on the morth line of Orange Avenue distant 30 feet east from the last named point, at 343.89 feet; at a point on the north line of Ofeet east from the last named point north line of Orange Avenue distant 30 feet east from the last named point, at 342.12 feet; at a point on the north line of Orange Avenue distant 30 feet east from the last named point, at 339.80 feet.

At the intersection of Orange Avenue with 49th Street, at the northwest corner, establish the grade at 332.00 feet; at the northeast corner at 331.00 feet; at the southeast corner at 332.00 feet; at the southwest corner at 333.00 feet.

At the intersection of Orange Avenue with Winona Avenue, at the northwest corner, establish the grade at 329.00 feet; at the northeast corner, at 328.50 feet; at the southeast corner, at 327.50 feet; at the southwest corner, at 328.00 feet.

At the intersection of Orange Avenue with 50th Street, at the northwest corner, at 323.00 feet; at the northeast corner, at 322.00 feet; at the southeast corner, at 321.00 feet; at the southwest corner, at 322.00 feet.

At the intersection of Orange Avenue with Altadena Avenue, at the northwest corner, at 312.50 feet; at the northeast corner, at 312.50 feet; at the southeast corner, at 311.50 feet; at the southwest corner, at 311.50 feet.

At a point on the south line of Orange Avenue distant 120 feet east from the east line of Altadena Avenue, establish the grade at 312.50 feet; at a point on the south line of Orange Avenue distant 30 feet east from the last named point, at 313.39 feet; at a point on the south line of Orange Avenue distant 30 feet east from the last named point, at 315.54 feet; at a point on the south line of Orange Avenue distant 30 feet east from the last named point, at 318.97 feet; at a point on the south line of Orange Avenue distant 30 feet east from the last named point, at 323.67 feet.

At a point on the north line of Orange Avenue distant 120 feet east from the east line of Altadena Avenue at 313.50 feet; at a point on the north line of Orange Avenue distant 30 feet east from the last named point, at 314.30 feet; at a point on the north line of Orange Avenue distant 30 feet east from the last named point, at 316.21 feet; at a point on the north line of Orange Avenue distant 30 feet east from the last named point, at 319.21 feet; at a point on the north line of Orange Avenue distant 30 feet east from the last named point, at 319.21 feet; at 323.33 feet.

At the intersection of Orange Avenue with 51st Street, at the northwest corner, at 328.00 feet; at the northeast corner, at 331.00 feet; at the southeast corner, at 332.00 feet; at the southwest corner at 329.00 feet.

At a point on the south line of Orange Avenue distant 190 feet east from the east line of 51st Street, at 365.87 feet; at a point on the south line of Orange Avenue distant 20 feet east from the last named point, at 369.27 feet; at a point on the south line of Orange Avenue distant 20 feet east from the last named point, at 372.34 feet; at a point on the south line of Orange Avenue distant 20 feet east from the last named point, at 375.09 feet.

At a point on the north line of Orange Avenue distant 190 feet east from the east line of 51st Street, at 366.52 feet; at a point on the north line of Orange Avenue distant 20 feet east from the last named point, at 370.07 feet; at a point on the north line of Orange Avenue distant 20 feet east from the last named point, at 373.26 feet; at a point on the north line of Orange Avenue distant 20 feet east from the last named point, at 376.06 feet.

At the intersection of the north line of Orange Avenue with the west line of 52nd Street, at 378.50 feet; at the intersection of the south line of Orange Avenue with the west line of 52nd Street, at 377.50 feet; at the intersection of the south line of Orange Avenue with the east line of 52nd Street, at 380.00 feet; at the intersection of the north line of Orange Avenue with the east line of 52nd Street, at 380.50 feet.

At a point on the north line of Orange Avenue distant 60 feet east from the east line of 52nd Street, at 385.43 feet, at a point on the north line of Orange Avenue distant

40 feet east from the last named point, at 388.26 feet; at a point on the north line of Orange Avenue distant 40 feet east from the last named point, at 390.18 feet; at a point on the north line of Orange Avenue distant 40 feet east from the last named point, at 391.18 feet; at a point on the north line of Orange Avenue distant 40 feet east from the last named point, at 391.27 feet; at a point on the north line of Orange Avenue distant 80 feet east from the last named point, at 390.55 feet; at a point on the north line of Orange Avenue di distant 30 feet fast from the last named point, at 390.05 feet; at a point on the north line of Orange Avenue distant 30 feet east from the last named point, at 389.10 feet; at a point on the north line of Orange Avenue distant 30 feet east from the last named point, at 387.70 feet; at a point on the north line of Orange Avenue distant 30 feet east from the last named point, at 385.85 feet; at a point on the north line of Orange Avenue distant 160 feet east from the last named point, at 374,77 feet; at a point on the north line of Orange Avenue distant 20 feet east from the last named point, at 373.52 feet; at a point on the north line of Orange Avenue distant 20 feet east from the last named point, at 372.55 feet; at a point on the north line of Orange Avenue distant 20 feet east from the last named point, at 371.85 feet; at a point on the north line of Orange Avenue distant 20 feet east from the last named point, at 371.43 feet; at a point on the north line of Orange Avenue distant 40 feet east from the last named point, at 370.86 feet; at a point on the north line of Orange Avenue distant 30 feet east from the last named point, at 370.58 feet; at a point on the north line of Orange Avenue distant 30 feet east from the last named point, at 370.59 feet; at a point on the north line of Orange Avenue distant 30 feet east from the last named point, at 370.90 feet; at a point on the north line of Orange Avenue distant 30 feet east from the last named point, at 371.50 feet; at a point on the north line of Orange Avenue distant 100 feet east from the last named point at 374.00 feet; at a point on the north line of Orange Avenue distant 20 feet east from the last named point, at 374.59 feet; at a point on the north line of Orange Avenue, distant 20 feet fast from the last named point, at 375.36 feet; at a point on the north line of Orange Avenue distant 20 feet east from the last named point, at 376.25 feet; at a point on the north line of Oram ge Avenue distant 20 feet east from the last named point, at 377.42 feet; at a point on the north line of Orange Avenue distant 60 feet east from the

last named point, at 381.07 feet; at a point on the north line of Orange Avenue distant 20 feet east from the last named point, at 382.19 feet; at a point on the north line of Orange Avenue distant 20 feet east from the last named point, at 383.11 feet; at a point on the north line of Orange Avenue distant 20 feet east from the last named point, at 383.83 feet; at a point on the north line of Orange Avenue distant 20 feet east from the last named point, at 384.37 feet; at a point on the north line of Orange Avenue distant 180 feet east from the last named point, at 388.27 feet; at a point on the north line of Orange Avenue distant 40 feet east from the last named point, at 388.35 feet; at at point on the north line of Orange Avenue distant 40 feet east from the last named point, at 386.35 feet; at a point on the north line of Orange Avenue distant 40 feet east from the last named point, at 386.87 feet; at a point on the north line of Orange Avenue distant 40 feet east from the last named point, at 383.83 feet; at a point on the north line of Orange Avenue distant 40 feet east from the last named point, at 383.83 feet; at a point on the north line of Orange Avenue distant 40 feet east from the last named point, at 383.83 feet; at a point on the north line of Orange Avenue distant 40 feet east from the last named point, at 383.83 feet; at a point on the north line of Orange Avenue distant 40 feet east from the last named point, at 379.22 feet.

At a point on the south line of Orange Avenue distant 60 feet east from the east line of 52nd Street, at 384.93 feet; at a point on the south line of Orange Avenue distant 40 feet east from the last named point, at 387.76 feet; at a point on the south line of Orange Avenue distant 40 feet east from the last named point, at 389.68 feet; at a point on the south line of Orange Avenue distant 40 feet east from the last named point, at 390.68 feet; at a point on the south line of Orange Avenue distant 40 feet east from the last named point, at 390.77 feet; at a point on the south line of Orange Avenue distant 80 feet east from the last named point at 390.05 feet; at a point on the south line of Orange Avenue distant 30 feet east from the last named point, at 389.55 feet; at a point on the south line of Orange Avenue distant 30 feet east from the last named point, at 388.60 feet; at a point on the south line of Orange Avenue distant 30 feet east from the last named point, at 387.20 feet; at a point on the south line of Orange Avenue distant 30 feet east from the last named point, at 385.35 feet; at a point on themsouth line of Orange Avenue distant 160 feet east from the last named point at 374.27 feet; at a point on the south line of Orange Avenue distant 20 feet east from the last named point, at 373.02 feet; at a point on the south line of Orange Avenue distant 20 feet east from the last named point, at 372.05 feet; at a point on the south line of Orange Avenue distant 20 feet east from the last named point, at 371.35 feet; at a point on the south line of Orange Avenue distant 20 feet east from the last named point, at 370.93 feet; at a point on the south line of Orange Avenue distant 40 feet east from the last named point, at 370.36 feet; at a point on the south line of Orange Avenue distant 30 feet east from the last named point, at 370.08 feet; at a point on the south line of Orange Avenue distant 30 feet east from the last named point, at 370.09 feet; at a point on the south line of Orange Avenue distant 30 feet east from the last named point, at 370.40 feet; at a point on the south line of Orange Avenue distant 30 feet east from the last named point, at 371.00 feet; at a point on the south line of Orange Avenue distant 100 feet east from the last named point; at 373.50 feet; at a point on the south line of Orange Avenue distant 20 feet east from the last named point, at 374.09 feet; at a point on the south line of Orange Avenue distant 20 feet east from the last named point, at 374.86 feet; at a point on the south line of Orange Avenue distant 20 fect east from the last named point, at 375.75 fect; at a point on the south line of Orange Avenue distant 20 feet east from the last named point at 376.92 feet; at a point on the south line of Orange Avenue distant 60 feet east from the last named point, at 380.57 feet; at a point on the south line of Orange Avenue distant 20 feet east from the last named point, at 381.69 feet; at a point on the south line of Orange Avenue distant 20 feet east from the last named point at 382.61 feet; at a point on the south line of Orange Avenue distant 20 feet east from the last named point, at 383.33 feet; at a point on the south line of Orange Avenue distant 20 feet east from the last named point, at 383.87 feet; at a point on the south line of Orange Avenue distant 180 feet east from the last named point, at 387.77 feet; at a point on the south line of Orange Avenue distant 40 feet east from the last named point, at 387.89 feet; at a point on the south line of Orange Avenue distant 40 feet east from the last named point, at 386.53 feet; at a point on the south line of Orange Avenue distant 40 feet east from the last named point, at 385.68 feet; at a point on the south line of Orange Avenue distant 40 feet east from the last named point, at 379.34 feet.

At the intersection of Orange Avenue with 54th Street, at the southwest corner, at 365.00 feet; at the woutheast corner, at 364.00 feet; at the northeast corner, at 363.00 feet; at the northwest corner, at 364.00 feet.

Section 2. That the grade of 52nd Street, in the City of San Diego, California, between the easterly prolongation of the south line of Orange Avenue and the westerly prolongation of the north line of Orange Avenue be, and the same is hereby established as follows:

At the intersection of the west line of 52nd Street with the south line of Orange Avenue, establish the grade at 377.50 feet; at the intersection of the east line of 52nd Street with the easterly prolongation of the south line of Orange Avenue, establish the grade at 377.50 feet; at the intersection of the east line of 52nd Street with the wouth line of Orange Avenue, at 380.00 feet; at the intersection of the west line of 52nd Street with the north line of Orange Avenue, at 378.50 feet; at the intersection of the west line of the west line of 52nd

Street with the westerly prolongation of the north line of Orange Avenue at 379100 feet; at the intersection of the east line of 52nd Street with the north line of Orange Avenue, at 380.50 feet.

Section 3. And the grades of said streets between the points hereinbefore mentioned shall have a uniform ascent and descent; all of said grade elevations to be above the datum line of levels as fixed by Ordinance No. 3950 of the Ordinances of said City.

Section 4. This Ordinance shall take effect and be in force immediately upon its passage and approval.

Passed and adopted by the Common Council of the City of San Diego, California, this 13th day of December, 1926, by the following vote, to-wit: AYES- Councilmen Bruschi, Heilbron, Held, Maire and Stewart

NOES- None

ABSENT - None

(SEAL) Attest:

and signed in open session thereof by the President of said Common Council, this 13th day of December, 1926.

JOHN L. BACON

President of the Common Council of the City of San Diego, California. I HEREBY CERFIFY that the foregoing ordinance was by a two-thirds vote of all the members of the said Common Council, present, put on its final passage at its first reading, this 13th day of December; 1926.

ALLEN H. WRIGHT City Clerk of the City of San Diego, California, and Ex-officio (SEAL) Clerk of the Common Council of the said City of San Diego. BY FRED W. SICK Deputy. I HEREBY APPROVE THE FOREGOING ORDINANCE THIS 13th day of December, 1926.

JOHN L. BACON Mayor of the City of San Diego, California.

ALLEN H. WRIGHF City Clerk of the City of San Diego, California. BY FRED W. SICK DEPUTY.

I HEREBY CERFIFY that the above and foregoing is a full, true and correct copy of Ordinances Nos. 10805, 10806, 10807 of ordinances of the City of San Diego, California, as adopted by the Common Council of said City on the 13th day of December, 1926, and approved by the Mayor of said City on the 13th day of December, 1926.

ALLEN H. WRIGHT City Clerk of the City of San Diego, California. Deput y.

O R D I N A N C E N O. 10808 AN ORDINANCE APPROPRIATING THE SUM OF \$1788.33 from THE RESERVE FUND OF THE CITY OF SAN DIEGO, FOR THE PURPOSE OF PAYING THE CUYAMACA WATER COMPANY CERTAIN SUMS DUE UNDER CONTRACT BETWEEN THE CITY OF SAN DIEGO AND THE CUYAMACA WATER COMPANY.

WHEREAS, The City of San Diego has leased from the Cuyamaca Water Company the water system in Normal Heights, East San Diego, Kensington Park and Teralta; and WHEREAS, in tand by said contract of lease the sum of seventeen hundred eighty-eight

and 33/100 dollars (\$1788.33) is due for the months of November and December, 1926; and WHEREAS, in order that the City may continue to supply the inhabitants of the terri

tory above mentioned with water, it is necessary that said sum be paid immediately, NOW, THEREFORE,

BE IT ORDAINED By the Common Council of The City of San Diego, as follows:

Section 1. That the sum of seventeen hundred eighty-eight and 33/100 dollars (\$1788.33) be, and the same is hereby set aside and appropriated out of the Reserve Fund of The City of San Diego, for the purpose of paying the obligations incurred by The City of San Diego in and by that certain contract between The City of San Diego and the Cuyamaca Water Company as contained in Document No. 195000, on file in the office of the City Clerk of said City, consisting of two payments covering November and December, 1926.

Section 2. This is an ordinance for the immediate preservation of the public peace, health and safety, and one of urgency, and shall take effect and be in force from and after its passage and approval.

AUDITOR'S CERTIFICATE. I HEREBY CERTIFY that the appropriation made, or indebtedness incurred, by reason of the provisions of the annexed ordinance, can be made or incurred without the violation of any of the provisions of the Charter of the City of San Diego, California.

Dated 12-6 1926.

H. L. MOODY

Auditor of the City of San Diego, California. Passed and adopted by the Common Council of the City of San Diego, California, this 6th day of December, 1926, by the following vote, to-wit: AYES-Councilmen Bruschi, Heilbron, Held, Maire and Stewart. NOES- None ABSENT- None and signed in open session thereof by the President of said Common Council, this 6th day of December, 1926. JOHN L. BACON

President of the Common Council of the City of San Diego, California. I HEREBY CERTIFY that the foregoing ordinance was by a two-thirdx vote of all the members of the said Common Council, present, put on its final passage at its first reading, this 6th day of December, 1926.

members of the said Common Council, present, put on its final passage at its first reading, this 6th day of December, 1926. (SEA) (SEA) I HEREBY APPROVE THE foregoing ordinance this 13th day of Dec., 1926. (SEAL) Attest: ALLEN H. WRIGHT

City Clerk of the City of San Diego, California. By FRED W. SICK

Deputy.

AN ORDINANCE APPROPRIATING THE SUM OF \$3000.00 FROM THE RESERVE FUND OF THE CITY OF SAN DIEGO, FOR THE PURPOSE OF PROVIDING FUNDS FOR ENGINEERING, SURVEY-ING, PURCHASE OF MATERIAL, CONSTRUCTION AND EQUIP-MENT FOR THE CONSTRUCTION OF SAN VICENTE AND SUTH-ERLAND DAMS, AND THE INSTALLATION OF A PIPE LINE FROM SAID DAMS TO THE CITY.

WHEREAS, this Common Council is of the opinion that it is immediately necessary, in order to secure additional water for the use of the inhabitants of The City of San Diego, to construct at the earliest possible moment dams and pipe lines at the San Vicente and Sutherland Dam Sites, and that it will be necessary to expend certain moneys for the preparation of engineering plans, specifications, equipment, construction and surveys necessary to prepare such plans and to install water improvements, and that all of said work is immediate ly necessary to protect the public peace, health and safety of the city and of the inhabitants thereof, NOW, THEREFORE,

BE IT ORDAINED By the Common Council of The City of San Diego; as follows:

Section 1. That the sum of three thousand dollars (\$3000.00), or so much there of as may be necessary, be, and the same is hereby set aside and appropriated out of the Reserve Fund of The City of San Diego for the purpose of providing the necessary funds for engineering, surveying, purchase of the necessary material, construction and equipment for the construction of the San Vicente and Sutherland Dams and the installation of a pipe line from said Sutherland and San Vicente Dams to the City of San Diego.

Section 2. This is an ordinance for the immediate preservation of the public peace, health and safety, and one of urgency, and shall take effect and be in force from and after its passage and approval.

AUDIFOR'S CERTIFICATE. I HEREBY CERTIFY that the appropriation made, or indebtedness incurred, by reason of the provisions of the annexed ordinance, can be made or incurred with-out the violation of any of the provisions of the Charter of the City of San Diego, California. Dated December 6, 1926. H. L. MOODY Auditor of the City of San Diego, California. By C. K. STOUF, Chief Deputy. Passed and adopted by the Common Council of the City of San Diego, California, this 6th day of December, 1926, by the following vote, to-wit: AYES-Councilmen Bruschi, Heilbron, Held, Maire and Stewart NOES- None ABSENF - None and signed in open session thereof by the President of said Common Council, this 6th day of December, 1926. JOHN L. BACON President of the Common Council of the City of San Diego, California. I HEREBY CERTIFY that the foregoing ordinance was by a two-thirds vote of all the members of the said Common Council, present, put on its final passage at its first reading, this 6th day of December, 1926. ALLEN H. WRIGHT City Clerk of the City of San Diego, California, and Ex-officio Clerk of the Common Council of the said City of San Diego. (SEAL) By FRED W. SICK Deputy. I HEREBY APPROVE the foregoing ordinance this 13th day of Dec., 1926. JOHN L. BACON (SEAL) Attest: Mayor of the City of San Diego, California. ALLEN H. WRIGHT City Clerk of the City of San Diego, California. By FRED W. SICK Deputy. I HEREBY CERTIFY that the above and foregoing is a full, true and correct copy of Ordinances Nos: 10808, 10809 of ordinances of the City of San Diego, California, as adopted by the Common Council of said City on the 6th day of December, 1926 and approved by the Mayor of said City on the 13th day of December, 1926. ALLEN H. WRIGHT City Clerk of the City of San Diego, California. Deputy. ORDINANCE AUTHORIZING HARRY M. WEGEFORTH TO SUB-LEASE THE REAL ESTATE INCLUDED IN CERTAIN TIDELAND LEASES HELD BY HIM FROM THE CITY OF SAN DIEGO, TO CHARLES E. PAGE, SAMUEL A KING AND GUY M. ALEXANDER,

161

AND FIXING THE AMOUNT OF RENTAL FOR THE BALANCE OF

THE TERM OF SAID LEASES.

WHEREAS, Harry M. Wegeforth istthe owner of two certain tideland leases with The City of San Diego, said leases being dated May 4, 1918 and May 21, 1918, and authorized by Ordinances Nos. 7305 and 7338 respectively; and

WHEREAS, the said Harry M. Wegeforth has heretofore, and on the 27thdday of October, 1926, petitioned the Common Council for leave and permission to sub-lease the premises embraced in such tideland leases, to Charles E. Page, Samuel A. King and Guy M. Alexander, and said petition has been approved by the Common Council, NOW THEREFORE,

BE IT ORDAINED By the Common Council of The City of San Diego, as follows:

Section 1. That HARRY M. WEGEFORTH be, and he hereby is authorized to sub-lease the premises embraced in those two certain tideland leases from The City of San Diego, dated May 4, 1918, and May 21, 1918, and duly authorized by ordinances numbered 7305 and 7338 of The City of San Diego, California, unto CHARLES E. PAGE, SAMUEL A. KING AND GUY M. ALEXANDER, for the balance of the term of said leases, reserving and granting to the said sub-lessees the right and privilege to assign their rights to a corporation to be formed and known as the Gasoline Appliance Company; said sub-leased premises to be used for the purpose of manufacturing gasoline lamps and accessories thereto.

Section 2. That the rental for theppremises described in the lease dated May 4, 1918, and authorized by Ordinance No. 7305 of The City of San Diego, for the remainder of the term therof after April 1, 1921, be, and the same is hereby fixed at the sum of one hundred dollars (\$100.00) per month, payable as specified in said lease.

Section 3. This ordinance shall take effect and be in force on the thirty-first day from and after its passage and approval.

Passed and adopted by the Common Council of the City of San Diego, California, this 13th day of December, 1926, by the following vote, to-wit: AYES-Councilmen Bruschi, Heilbron, Held, Maire and Stewart.

NOES - None

(SEAL)

ABSENT - None

and signed in open session the reof by the President of said Common Council, this 13th day of December, 1926.

JOHN L. BACON

President of the Common Council of the City of San Diego, California. I HEREBY CERTIFY that the foregoing ordinance was by a two-thirds vote of all the members of the said Common Council, present, put on its final passage at its first reading, this 13th day of December, 1925.

ALLEN H. WRIGHT City Clerk of the City of San Diego, California, and Ex-officio Clerk of the Common Council of the said City of San Diego. By FRED W. SICK

Deputy I HEREBY APPROVE the foregoing ordinance this 18th day of December, 1926. JOHN L. BACON (SEAL) Attest: ALLEN H. WRIGHT City Clerk of the City of San Diego, California.

By FRED W. SICK Deputy.

O R D I N A N C E NO. 10811 AN ORDINANCE AUTHORIZING A MAJORITY OF THE MEMBERS OF THE HARBOR COMMISSION OF THE CITY OF SAN DIEGO TO ENTER INFO A LEASE WITH THE SAN DIEGO LUMBER COMPANY FOR CER-TAIN TIDE LANDS.

BE IF ORDAINED By the Common Council of The City of San Diego, California, as follows: Section 1. A majority of the members of the Harbor Commission of The City of San Diego are hereby authorized and empowered to enter into a lease with the SAN DIEGO LUMBER COMPANY for the leasing of the following portion of the tide lands belonging to The City of San Diego, California, to-wit:

That part of the south fromt reclamation area shown by red outline on the map attached to the application on file with the City Clerk, being a tract approximately 225 feet wide by 750 feet long, fronting on the east line of Fifth Street and extending 225 feet easterly therefrom.

Section 2. The lease shall be for a period of twenty (20) years from and after its execution, and said lease shall reserve to the Harbor Commission of The City of San Diego, to the Common Council of The City of San Diego, and the people of the City of San Diego, the right and privilege, by ordinance duly adopted, to terminate, change or modify said lease on such terms, reservations and conditions as may be stipulated in said lease, provided that in the event said lease shall be terminated before the end of the term thereof, the lease shall be reimbursed on the basis of the physical value of improvements made, and not otherwise.

Said lease shall provide for a rental at the rate of one cent $(l\phi)$ per square foot per year for the first five years; one and one-half cents $(1-1/2\phi)$ per square foot for the second five years; two cents (2ϕ) per square foot for the third five years; and two and onehalf cents $(2-1/2\phi)$ per square foot for the fourth and last five years of said term. Rental shall be payable monthly in advance on the first day of each month during the term of the lease, and said rental may be increased or decreased at any time, at the option of the Common Council of the City of San Diego.

Section 3. Said leased premises shall be used for the purpose of the storage and sale of lumber and general building material.

Section 4. Said leaseshall provide that the Common Council may at any time change the boundaries of the land leased and may open streets through said land, in accordance with any plan of Harbor development adopted by said Common Council.

Section 5. Said lease shall not be assignable or transferable except by consent of the Common Council expressed by ordinance duly passed and adopted.

Section 6. Said lease shall contain all terms and reservations required by law. Section 7. This ordinance shall take effect and be in force from and after the thirty-first day after its passage and approval.

Bassed and adopted by the Common Council of the City of San Diego, California, this 13th day of December, 1926, by the following vote, to-wit: AYES-Councilmen Bruschi, Heilbron, Held, Maire and Stewart NOES- None

ABSENT-None

(SÉAL)

and signed in open session thereof by the President of said Common Council, this 13th day of December, 1926.

JOHN L. BACON

President of the Common Council of the City of San Diego, California. I HEREBY CERTIFY that the foregoing ordinance was by a two-thirds vote of all the members of the said Common Council, present, put on its final passage at its first reading, this 13th day of December, 1926.

ALLEN H. WRIGHT

City Clerk of the City of San Diego, California, and Ex-officio Clerk of the Common Council of the said City of San Diego. By FRED W. SICK

Ш

I HEREBY APPROVE the foregoing ordinance this 18th day of Dec. 1926. JOHN L. BACON

(SEAL) Attest: Mayor of the City of San Diego, California.

ALLEN H. WRIGHF City Clerk of the City of San Diego, California. By FRED W. SICK

Deputy.

AN ORDINANCE AUTHORIZING A MAJORITY OF THE MEMBERS OF THE HARBOR COMMISSION OF THE CITY OF SAN DIEGO TO ENTER INTO A LEASE WITH THE SAN DIEGO PLANING MILL FOR CERTAIN TIDE LANDS.

BE IT ORDAINED By the Common Council of The City of San Diego, California, as follows:

Section 1. A majority of the members of the Harbor Commission of The City of San Diego are hereby authorized and empowered to enter into a lease with the SAN DIEGO PLANNING MILL for the leasing of the following portion of the tide lands belonging to The City of San Diego, California, to-wit:

That portion of the South Front reclamation Project shown on the map on file with the application of the San Diego Planing Mill, being a tract approximately 222 feet square and fronting on the continuation of Seventh Street in the City of San Diego, westerly therefrom.

Section 2. The lease shall be for a period of twenty (20) years from and after its execution, and said lease shall reserve to the Harbor Commission of The City of San Diego, to the Common Council of The City of San Diego, and the people of the City of San Diego, the right and privilege, by ordinance duly adopted, to terminate, change or modify said lease on such terms, reservations and conditions as may be stipulated in said lease, provided that in the event said lease shall be terminated before the end of the term thereof, the lessee shall be reimbursed on the basis of the physical value of improvements made, and not otherwise.

Said lease shall provide for a rental at the rate of one cent (1/2) per square foot per year for the first five years; one and one-half cents (1-1/2) per square foot for the second five years; two cents (2) per square foot for the third five years; and two and onehalf cents (2-1/2) per square foot for the fourth and last five years of said term. Rental shall be payable monthly in advance on the first day of each month during the term of the

lease, and said rental may be increased or decreased at any time, at the option of the Common Council of The City of San Diego. Section 3. Said leased premises shall be used for the purpose of the erection and operation of a planing mill, sash and door factory and general sale and storage of lumber and building materials. Section 4. Said lease shall provide that the Common Council may at any time change the boundaries of the land leased and may open streets through said land, in accordance with any plan of Harbor defelopment adopted by said Common Council. Section 5. Said lease shall not be assignable or transferable except by consent of the Common Council expressed by ordinance duly passed and adopted. Section 6. Said lease shall contain all terms and reservations required by law. Section 7. This ordinance shall take effect and be in force from and after the thirtyfirst day after its passage and approval. Passed and adopted by the Common Council of the City of San Diego, California, this 13th day of December, 1926, by the following vote, to-wit: AYES-Councilmen Bruschi, Heilbron, Held, Maire and Stewart NOES- None ABSENT - None and signed in open session thereof by the President of said Common Council, this 13th day of December, 1926. JOHN L. BACON President of the Common Council of the City of San Diego, California. I HEREBY CERFIFY that the foregoing ordinance was by a two-thirds vote of all the members of the said Common Council, present, put on its final passage at its first reading, this 13th day of December, 1926. ALLEN H. WRIGHT City Clerk of the City of San Diego, California, and Ex-officio (SEAL) Clerk of the Common Council of the said City of San Diego. By FRED W. SICK De puty. I HEREBY APPROVE the foregoing ordinance this 18th day of Dec., 1926. JOHN L. BACON Mayor of the City of San Diego, California. (SEAL) Attest: ALLEN H. WRIGHT City Clerk of the City of San Diego, California. By FRED W. SICK Deputy. ORDINANCE NO. 10813 AN ORDINANCE AUFHORIZING A MAJORITY OF THE MEMBERS OF THE HARBOR COMMISSION OF THE CITY OF SAN DIEGO TO ENTER INTO A LEASE WITH THE WESTERN LUMBER COMPANY FOR CERTAIN TIDE LANDS. BE EP ORDAINED, By the Common Council of The City of San Diego, California, as follows: Section 1. A majority of the members of the Harbor Commission of The City of San Diego are hereby authorized and empowered to enter into a lease with the WESTERN LUMBER COMPANY for the leasing of the following portion of the tide lands belonging to The City of San Diego, California, to-wit: Beginning at a point where the westerly line of India Street intersects with the mean high tide line as established by The City of San Diego, California; thence S 0.º 14' 40 West, 780 feet more or less to the northerly line of Harbor Street; thence along the northerly

163

line of Harbor Street 430 feet more or less to a point; thence S 50° 50' East, 140 feet more or less to a point; thence N 33° 05' 40" East, 590 feet more or less to the southerly line of the right of way of the Atchison, Topeka & Santa Fe Railway; thence N 56° 54' 20" West, along the said right of way line 475 feet more or less to the mean high tide line; thence along the said mean high tide line to the point of beginning, as per plat hereto attached.

Section 2. The lease shall be for a period of twenty (20) years from and after its execution, and said lease shall reserve to the Harbor Commission of The City of San Diego, to the Common Council of The City of San Diego, and the people of the City of San Diego the right and privilege, by ordinance duly adopted, to terminate, change or modify said lease on such terms, reservations and conditions as may be stipulated in said lease, provided that in the event said lease shall be terminated before the end of the term thereof, the lessee-shall be reimbursed on the basis of the Physical value of improvements made, and not otherwise. Said lease shall provide for a rental at the rate of one cent $(l\phi)$ per square foot

per year for the first five years; one and one-half cents $(1-1/2\phi)$ per square foot for the

second five years; two cents (2¢) per square foot for the third five years; and two and onehalf cents (2-1/2¢) per square foot for the fourth and last five years of said term. Rental shall be payable monthly in advance on the first day of each month during the term of the lease, and said rental may be increased or decreased at any time, at the option of the Common Council of The City of San Diego.

Section 3. Said leased premises shall be used for the purpose of a lumber yard and building material plant, with such machinery and equipment as is customary and usual in such business.

· Section 4. Said lease shall provide that the Common Council may at any time change the boundaries of the land leased, and may open streets through said land in accordance with any plan of Harbor development adopted by said Common Council.

Section 5. Said lease shall not be assignable or transferable except by consent of the Common Council expressed by ordinance duly passed and adopted.

Section 6. Said lease shall contain all terms and reservations required by law. Section 7. This ordinance shall take effect and be in force from and after the thirty first day after its passage and approval.

Passed and adopted by the Common Council of the City of San Diego, California, this 13th day of December, 1926, by the following vote, to-wit: AYES- Council men Bruschi, Heilbron, Held, Maire and Stewart.

NOES- None

ABSENT- None

and signed in open session thereof by the President of said Common Council, this 13th day of December, 1926.

JOHN L. BACON

President of the Common Council of the City of San Diego, California.

(SEAL)

I HEREBY CERTIFY that the foregoing ordinance was by a two-thirds vote of all the members of the said Common Council, present, put or its final passage at its first reading, this 13th day of December, 1926.

ALLEN H. WRIGHT

City Clerk of the City of San Diego, California, and Ex-officio Clerk of the Common Council of the said City of San Diego. By FRED W. SICK

Deputy.

I HEREBY APPROVE the foregoing ordinance this 18th day of Dec., 1926. JOHN L. BACON (SEAL) Attest:

Mayor of the City of San Diego, California.

ALLEN H. WRIGHT City Clerk of the City of San Diego, California. By FRED W. SICK

Deputy.

ORDINANCE NO. 10814

AN ORDINANCE AUTHORIZING A MAJORITY OF THE MEMBERS OF THE HARBOR COMMISSION OF THE CITY OF SAN DIEGO TO ENTER INPO A LEASE WITH THE KLICKA LUMBER COMPANY FOR CERTAIN TIDE LANDS.

BE IT ORDAINED, BY THE Common Council of The City of San Diego, California, as follows:

Section 1. A majority of the members of the Harbor Commission of The City of San Diego are hereby authorized and empowered to enter into a lease with the KLICKA LUMBER COMPANY for the leasing of the following portion of the tide lands belonging to The City of

San Diego, California, to-wit: Commencing at a point on the United States Bulkhead line which is S 50° 50' East, a distance of 2239.35 feet from Station No. 190; thence N 70° 50' East, 146.84 feet to a point which is the true point of beginning; thence S 50° 50' East, 528.71 feet to a point; thence N 70? 50' East, 658 feet more or less to the southerly line of Belt Street; thence N 56° 54' 20" West along said southerly line of Belt Street, 569.04 feet to a point; thence; S 70° 50! West, 580 feet more or less to the point of beginning.

Section 2. The lease shall be for a period of twenty (20) years from and after its execution, and said lease shall reserve to the Harbor Commission of The City of San Diego, to the Common Council of The City of San Diego, and the people of the City of San Diego the right and privilege, by ordinance duly adopted, to terminate, change or modify said lease on such terms, reservations and conditions as may be stipulated in said lease, provided that in the event said lease shall be terminated before the end of the term thereof, the lessee shall be reimbursed on the basis of the physical value of improvements made, and not otherwise.

Said lease shall provide for a rental at the rate of one cent $(l\phi)$ per square foot per year for the first five years; one and one-half cents $(l-l/2\phi)$ per square foot for the second five years; twocents (2ϕ) per square foot for the third five years; and two and one-half cents $(2-l/2\phi)$ per square foot for the fourth and last five years of said term. Rental shall be payable monthly in advance on the first day of each month during the term of the lease, and said rental may be increased or decreased at any time, at the option of the Common Council of The City of San Diego.

Section 3. Said leased premises shall be used for the purpose of a lumber yard and building material plant, with such machinery and equipment as is customary and usual in such business.

Section 4. Said lease shall provide that the Common Council may at any time change the boundaries of the land leased, and may open streets through said land in accordance with any plan of Harbor development adopted by said Common Council.

Section 5. Said lease shall not be assignable or transferable except by consent of the Common Council expressed by ordinance duly passed and adopted.

Section 6. Said lease shall contain all terms and reservations required by law. Section 7. This ordinance shall take effect and be in force from and after the thirty-first day after its passage and approval.

Passed and adopted by the Common Council of the City of San Diego, California, this. 13th day of December, 1926, by the following vote, to-wit:

AYES - Councilmen Bruschi, Heilbron, Held, Maire and Stewart

NOES- None ABSENT - None

and signed in open session thereof by the President of said Common Council, this 13th day or December, 1926. JOHN L. BACON President of the Common Council of the City of San Diego, California I HEREBY CERTIFY that the foregoing ordinance was by a two-thirds vote of all the members of the said Common Council, present, put on its final passage at its first reading, this 13th day of December, 1926. ALLEN H. WRIGHT City Clerk of the City of San Diego, California, and Ex-officio Clerk of the Common Council of the said City of San Diego. (SEAL) By FRED W. SICK Deputy I HEREBY APPROVE THE foregoing ordinance this 18th day of Dec., 1926. JOHN L. BACON (SEAL) Attest: Mayor of the City of San Diego, California. ALLEN H. WRIGHT City Clerk of the City of San Diego, California. By FRED W. SICK Deputy ORDINANCE NO. 10815 AN ORDINANCE AUTHORIZING THE PURCHASE IN THE OPEN MARKET, WITHOUT ADVERTISING FOR BIDS, OF ONE TRUCK, AND APPROPRIATING THE SUM OF \$800.00 FROM THE TREE PLANTING AND MAINTENANCE FUND IN PAYMEME THEREOF.

BE IT ORDAINED By the Common Council of The City of San Diego, as follows: Section 1. That the Superintendent of the Purchasing Department of the City of San Diego be, and he is hereby authorized and directed to purchase, in the open market, without advertising for bids, one (1) truck, for use in connection with the tree planting and main-

tenance work. Section 2. That the sum of Eight hundred dollars (\$800.00), or so much thereof as may be necessary, be, and the same is hereby set aside and appropriated out of the Tree Planting and Maintenance Bund of The City of San Diego, as provided by Section 22 of Ordinance No. 10231 of the ordinances of said City, for the purpose only and exclusively of purchasing said truck. Section 3. This ordinance shall take effect and be in force on the thirty-first day from and after its passage and approval. AUDITOR'S CERTIFICATE. I HEREBY CERTIFY that the appropriation made, or indebtedness incurred, by reason of the provisions of the annexed ordinance, can be made or incurred without the violation of any of the provisions of the Charter of the City of San Diego, California. Dated 12-13 1926. H. L. MOODY Auditor of the City of San Diego, California Passed and adopted by the Common Council of the City of San Diego, California, this 13th day of December, 1926, by the following vote, to-wit: AYES-Councilmen Bruschi, Heilbron, Held, Maire and Stewart NOES- None ABSENT-None and signed in open session thereof by the President of said Common Council, this 13th day of December, 1926. JOHN L. BACON. President of the Common Council of the City of San Diego, California. I HEREBY CERTIFY that the foregoing ordinance was by a two-thirds vote of all the members of the said Common Council, present, put on its final passage at its first reading, this 13th day of December, 1926. ALLEN H. WRIGHT City Clerk of the City of San Diego, California, and Ex-officion (SEAL) Clerk of the Common Council of the said City of San Diego. By FRED W. SICK Deputy. I HEREBY APPROVE the foregoing ordinance this 18th day of Dec. 1926. JOHN L. BACON (SEAL) Attest: Mayor of the City of San Diego, California. ALLEN H. WRIGHT City Clerk of the City of San Diego, California. By FRED W. SICK Deputy. ORDINANCENO 10816 AN ORDINANCE APPROPRIATING THE SUM OF \$3000.00 PROM THE STREET IMPROVEMENT FUND FOR THE RELIEF OF GEORGE

165

R. DALEY.

BE IT ORDAINED By the Common Council of The City of San Diego, as follows: Section 1. That the sum of three thousand dollars (\$3000.00) be, and the same is hereby set aside and appropriated out of the Street Improvement Fund of The City of

Same is hereby set aside and appropriated but of the Street improvement rund of the City of San Diego, for the purpose only and exclusively of paying George R. Daley for the repair of the pavement on various streets of The City of San Diego during the past six months. Section 2. This ordinance shall take effect and be in force on the thirty-first day from and after its passage and approval.

AUDITOR'S CERTIFICATE. I HEREBY CERTIFY that the appropriation made, or indebtedness incurred, by reason of the provisions of the annexed ordinance, can be made or incurred without the violation of any of the provisions of the Charter of the City of San Diego, California. Dated 12-13 1926.

H. L. MOODY Auditor of the City of San Diego, California. Passed and adopted by the Common Council of the City of San Diego, California, this 13th day of December, 1926, by the following vote, to-wit: AYES-Councilmen Bruschi, Heilbron, Held, Maire and Stewart NOES- None ABSENT - None and signed in open session thereof by the President of said Common Council, this 13th day of December, 1926.

	JOHN L. BACON	
	President of the Common Council of the City of San Diego, California	
•	I HEREBY CERFIFY that the foregoing ordinance was by a two-thirds vote of all the	T
	members of the said Common Council, present, put on its final passage at its first reading,	
	this 13th day of December, 1926.	
	ALLEN H. WRIGHT	
	City Clerk of the City of San Diego, California, and Ex-officio	
	(SEAL) Clerk of the Common Council of the said City of San Diego.	
	By FRED W. SICK .	
	Deputy.	
	I HEREBY APPROVE the for egoing ordinance this 18th day of Dec. 1926.	
	JOHN L. BACON	
·	(SEAL) Attest: Mayor of the City of San Diego, California.	
	ALLEN H. WRIGHT	
	City Clerk of the City of San Diego, California.	
	By FRED W. SICK	
	Deputy.	
	I HEREBY CERTIFY that the above and foregoing is a full, true and correct copy of	
	Ordinances Nos. 10810, 10811,10812, 10813, 10814, 10815, 10816 of Ordinances of the City of	
	San Diego, California, as adopted by the Common Council of said City on the 13th day of	
1	December, 1926 and approved by the Mayor of said City on the 18th day of December, 1926.	
	ALLEN H. WRIGHT	
	City Clerk of the City of San Diego, California.	
	By lugus M- HadstronDe put y.	
	- Current Starting	
	x.	
		1

ORDINANCE NO 10817

AN ORDINANCE ESTABLISHING THE GRADE OF PLAYA DEL NORTE . STREEF, IN THE CITY OF SAN DIEGO, CALIFORNIA, BETWEEN THE WESTERLY LINE OF LA JOLLA BOULEVARD AND A LINE DRAWN AT RIGHT ANGLES SOUTHEASTERLY FROM THE NORTHWESTERLY LINE OF PLAYA DEL NORTE STREET AT A POINT DISTANT 12-40 FEBT SOUTHWESTERLY FROM THE SOUTHEASTERLY CORNER OF LOT 51, . BLOCK 1, LA JOLLA STRAND.

BE IT ORDAINED BY the Common Council of the City of San Diego, California, as follows:

Section 1. That the grade of Playa Del Norta Street, in the City of San Diego, California, between the westerly line of La Jolla Boulevard and a line drawn at right angles southeasterly from the northwesterly line of Playa Del Norte Street at a point distant 12.40 feet southwesterly from the southeasterly corner of Lot 51, Block 1, La Jolla Strand, be, and the same is hereby established as follows:

At the intersection of the westerly line of La Jolla Boulevard with the northwester ly line of Playa Del Norte Avenue, establish the grade at 68.00 feet; at the intersection of the westerly line of La Jolla Boulevard with the southeasterly line of Playa Del Norte Street, at 62.30 feet. At a point on the northwesterly line of Playa Del Norte Street distant 37.78 feet southwesterly from the intersection of the westerly line of La Jolla Boulevard with the northwesterly line of Playa Del Norte Street, at 66.00 feet. At a point on the northwesterly line of Playa Del Norte Street distant 45 feet southwesterly from the last named point, said point being a point of curve on the northwesterly line of Playa Del Norte Street, at 64.60 feet. At a point on the northwesterly line of Playa Del Norte Street distant 12.40 feet southwesterly from the southeasterly corner of Lot 51, Block 1, La Jolla Strand, establish the grade at 59.75 feet. At a point on the southeasterly line of Playa Del Norte Street opposite the last named point and at right angles to the northwesterly line of Playa Del Norte Street, establish the grade at 60.25 feet.

Section 2. And the grade of said Playa Del Norte Street between the points hereinbefore mentioned shall be of uniform ascent and descent; all of said grade elevations to be above the datum line of levels as fixed by Ordinance No. 3950 of the Ordinances of said City. Section. 3. Phis Ordinance shall take effect and be in force immediately upon its

passage and approval.

Passed and adopted by the Common Council of the City of San Diego, California, this 20th day of December, 1926, by the following vote, to-wit: AYES-Councilmen Bruschi, Heilbron, Held, Maire and Stewart NOES - None

ABSENT - None

and signed in open session thereof by the President of said Common Council, this 20th day of December, 1926.

> L. C. MAIRE President Prome of the Common Council of the City of San Diego, California.

I HEREBY CERTIFY that the foregoing ordinance was by a two-thirds vote of all the members of the said Common Council, present, put on its final passage at its first reading, this 20th day of December, 1926.

ALLEN H. WRIGHE

1		City	Clerk of the City of San Diego, California, and Ex-officio
(SEAL)	Cler	k of the Common Council of the said City of San Diego.
	•	· .	BY FRED W. SICK
· · · ·			Deputy.
	T HEREBY	APPROVE THE fore	egoing ordinance this 20th day of December, 1926.
			L. C. MAIRE

(SEAL) Attest: Mayor Pro-Tempore of the City of San Diego, California. ALLEN H. WRIGHT.

City Clerk of the City of San Diego, California. By FRED W. SICK

. Deputy.

ORDINANCE NO. 10818 -AN ORDINANCE ESTABLISHING THE GRADE OF 36TH STREET IN THE CITY OF SAN DIEGO CALIFORNIA BETWEEN THE SOUTHERLY LINE. OF TOMPKINS STREET AND A LINE PARALLEL TO AND DISPANT 155 FEET NORTHERLY FROM THE NORTHERLY LINE OF L STREET.

BE IT ORDAINED by the Common Council, of the City of San Diego, California, as follows: Section 1. That the grade of 36th Street, in the City of San Diego, California, between the southerly line of Tompkins Street and a line parallel to and distant 155 feet northerly from the northerly line of L Street, be and the same is hereby established as follows: At the intersection of 36th Street with TompkinsSStreet, at the southwesterly corner establish the grade at 66.50 feet; at the southeasterly corner, at 66.00 feet; at the northeasterly corner, at 68.50 feet; at the northwesterly corner, at 69.00 feet. At the intersection of 36th Street with L Street, at the southwesterly corner establish the grade at 87.50 feet; at the southeasterly corner, at 87.00 feet; at the northeasterly Corner, at 88.00 feet; at the northwesterly corner, at 88.50 feet At a point on the westerly line of 36th Street distant 155 feet northerly from the northerly line of L Street, establish the grade at 93.00 feet. At a point on the easterly line of 36th Street distant 155 feet northerly from the northerly line of L Street, establish the grade at 92.50 feet. Section 2. And the grades of said 36th Street between the points hereinbefore mentioned shall have a uniform ascent and descent; all of said grade elevations to be above the datum line of levels as fixed by Ordinance No. 3950 of the Ordinances of said City. Section 3. This Ordinance shall take effect and be in force immediately upon its passage and approval. Passed and adopted by the Common Council of the City of San Diego, California, this 20th day of December, 1926, by the following vote, to-wit: AYES-Councilmen Bruschi, Heilbron, Held, Maire and Stewart NOES- None ABSENT-None and signed in open session thereof by the President of said Common Council, this 20th day of December, 1926. L. C. MAIRE President Pro Tempore of the Common Council of the City of San Diego, California.

. .

I HEREBY CERTIFY that the foregoing ordinance was by a two-thirds vote of all the members of the said Common Council, present, put on its final passage at its first reading, this 20th day of December, 1926.

ALLEN H. WRIGHT

(SEAL)

City Clerk of the City of San Diego, California, and Ex-officio Clerk of the Common Council of the said City of San Diego. By FRED W. SICK

Deputy:

167

I HEREBY APPROVE the foregoing ordinance this 20th day of December, 1926. L. C. MAIRE (SEAL) Attest: Mayor Prorperport of the City of San Diego, California. ALLEN H. WRIGHT

City Clerk of the City of San Diego, California. By FRED W. SICK

Deputy.

O R D I N A N C E NO. 10819 AN ORDINANCE ESTABLISHING THE PROPERTY LINE AND CURB LINE GRADES OF TOMPKINS STREET, IN THE CITY OF SAN DIEGO, CALIFORNIA BETWEEN THE WESTERLY LINE OF 36TH STREET AND A LINE PARALLEL TO AND DISTANT 79.31 FEET EASTERLY FROM THE NORTHERLY PROLONGATION OF THE EAST-ERLY LINE OF 36TH STREET.

BE IT ORDAINED by the Common Council, of the City of San Diego, California, as follows: Section 1: That the property line and curb line grades of Tompkins Street, in the City of San Diego, California, between the westerly line of 36th Street and a line parallel to and distant 79.31 feet easterly from the northerly porlongation of the easterly line of 36th Street, be, and the same is hereby established as follows:

At the intersection of the southerly line of Tompkins Street with the westerly line of 36th Street, the grade to remain at 65.60 feet; at the intersection of the northerly line of Tompkins Street with the westerly line of 36th Street, the grade to remain at 69.00 feet; at the intersection of the northerly curb line of Tompkins Street with the westerly line of 36th Street, the grade to remain at 68.00 feet; at the intersection of the southerly curb line of Tompkins Street with the westerly line of 36th Street, the grade to remain at 67.50 feet; at the intersection of the southerly line of Tompkins Street with the easterly line of 36th Street, establish the grade at 65.60 feet.

At the intersection of the southerly line of Tompkins Street with a line parallel to and distant 79.31 feet easterly from the northerly prohongation of the easterly line of 36th Street, at 67.60 feet; at the intersection of the northerly line of Tompkins Street with a line parallel to and distant 79.31 feet easterly from the northerly prolongation of the easterly line of 36th Street, at 71.00 feet.

At the intersection of the northerly line of Tompkins Street with the easterly line of 36th Street, establish the grade at 69.00 feet; at the intersection of the northerly curb line of Tompkins Street with the southerly prolongation of the easterly line of 36th Street, at 68.00 feet.

At the intersection of the northerly curb line of Tompkins Street with a line parallel to and distant 79.31 feet easterly from the northerly prolongation of the easterly lineof 36th Street, at 70.00 feet.

At the intersection of the southerly curb lineoof Tompkins Street with a line parallel to and distant 79.31 feet easterly from the northerly prolongation of the easterly line of 36th Street, at 69.50 feet; at the intersection of the southerly curb line of Tompkins Street with the northerly prolongation of the easterly line of 36th Street, at 67.50 feet.

Section 2. And the grades of said street between the points hereinbefore mentioned shall have a uniform ascent and descent; all of said grade elevations to be above the datum line of levels as fixed by Ordinance No. 3950 of the Ordinances of said City.

Section 3. This Ordinance shall take effect and be in force immediately upon its passage and approval.

Passed and adopted by the Common Council of the City of San Diego, California, this 20th day of December, 1926, by the following vote, to-wit:

AYES- Councilmen Bruschi, Heilfron, Held, Maire and Stewart

NOES- None

(SEAL)

4

ABSENT - None

and signed in open session thereof by the President of said Common Council, this 20th day of December, 1926.

President Pro Tempade of the Common Council of the City of San Diego, California.

I HEREBY CERTIFY that the foregoing ordinance was by a two-thirds vote of all the members of the said Common Council, present, put on its final passage at its first reading, this 20th day of December, 1926.

ALLEN H. WRIGHT City Clerk of the City of San Diego, California, and Ex-officio Clerk of the Common Council of the said City of San Diego. By FRED W. SICK

C. MAIRE

I HEREBY APPROVE The foregoing ordinance this 20th day of December, 1926. L. C. MAIRE

(SEAL) Attest: ALLEN H. WRIGHT City Clerk of the City of San Diego, California.

BY FRED W. SICK

Deputy.

ORDINANCE NO. 10820

AN ORDINANCE APPROPRIATING THE SUM OF \$3750,000 FROM THE GENERAL FUND OF THE CITY OF SAN DIEGO, IN PAY-MENT OF THE MORTGAGE AGAINST LOTS 126 to 129 LAKESIDE FARMS.

WHEREAS, in connection with the development of additional water for The City of San Diego, The City of San Diego purchased Lots 126 to 129, inclusive, of Lakeside Farms, which which said property was subject to a mortgage executed by Alonzo C. Bellows and Elenór M. Bellows, husband and wife, Mortgagors, to S. R. Allen and Alabama Allen, husband and wife, as

168joint tenants, Mortgagees, to secure the payment of a note for \$3500.00, dated December 5th, 1922, payable on or before five years after date, with interest at six per cent. per annum. payable annually; and WHEREAS, it is the desire of the Common Council of The City of San Diego to cancel said mortage at this time, NOW, THEREFORE, BE IT ORDAINED By the Common Council of The City of San Diego, as follows: Section 1. That the sum of thirty-seven hundred fifty dollars (\$3750.00) be, and the same is hereby set aside and appropriated out of the General Fund of The City of San Diego, for the purpose only and exclusively of paying the mortgage against Lots 126 to 129, inclusive, of Lakeside Farms, together with the interest thereon to the date of payment. Section 2. This ordinance shall take effect and be in force on the thirty-first day from and after its passage and approval. AUDITOR'S CERTIFICATE. I HEREBY CERTIFY that the appropriation made, or indebtedness incurred, by reason of the provisions of the annexed ordinance, can be made or incurred without the violation of any of the provisions of the Charter of the City of San Diego, California. Dated 12-18 1926. H. L. MOODY Auditor of the City of San Diego, California Passed and adopted by the Common Council of the City of San Diego, California, this 20th day of December, 1926, by the following vote, to-wit: AYES-Councilmen Bruschi, Heilbron, Held, Maire and Stewart NOES-None ABSENT -None and signed in open session thereof by the President of said Common Council, this 20th day of December, 1926. L. C. MAIRE President Pro Tempore of the Common Council of the City of N San Diego, California. I HEREBY CERTIFY that the foregoing ordinance was by a two-thirds vote of all the members of the said Common Council, present, put on its final passage at its first reading, this 20th day of December, 1926. ALLEN H. WRIGHT City Clerk of the City of San Diego, California, and Ex-officio (SEAL) Clerk of the Common Council of the said City of San Diego. By FRED W. SICK Deputy I HEREBY APPROVE THE FOR EGOING ORDINANCE THIS 20th day of December, 1926. L. C. MAIRE (SEAL) Mayor Promemporer of the City of San Diego, California. Attest: ALLEN H. WRIGHT City Clerk of the City of San Diego, California. By FRED W. SICK De put y. ORDINANCE NO. 10821 AN ORDINANCE AUTHORIZING THE SUPERINTENDENT OF THE PURCHASING DEPARTMENT TO CONTRACT IN THE OPEN MARKET. WITHOUP ADVERTISING FOR BIDS, FOR THE REPAIRING OF THE PAVEMENT ON THE STREETS OF THE CITY OF SAN DIEGO. AND APPROPRIATING THE SUM OF \$2000.00 FROM THE GENERAL FUND IN PAYMENT THEREOF. BE IT ORDAINED By the Common Council of The City of San Diego, as follows: Section 1. That the Superintendent of the Purchasing Department of The City of San Diego be, and he is hereby authorized and directed to contract in the open market, without advertising for bids, for the repairing of the pavement on the streets of the City of San Diego. Section 2. That the sum of Two thousand dollars (\$2000.00), or so much therof as may be necessary, be, and the same is hereby set aside and appropriated out of the General

the repairing of the pavement on the streets of The City of San Diego. Section 3. This ordinance shall take effect and be in force on the thirty-first day from and after its passage and approval.

Fund of The City of San Diego, for the purpose only and exculsively of providing funds for

AUDITOR'S CERTIFICATE. I HEREBY CERTIFY that the appropriation made, or indebtedness incurred, by reason of the provisions of the annexed ordinance, can be made or incurred

without the violation of any of the provisions of the Charter of the City of San Piego, California. Dated 12-18 1926. H. L. MOODY Auditor of the City of San Diego, California. Passed and adopted by the Common Council of the City of San Piego, California, this 20th day of December, 1926, by the following vote, to-wit: AYES_Councilmen Bruschi, Heilbron, Held, Maire and Stewart. NOES-None ABSENT- None and signed in open session thereof by the President of said Common Council, this 20th day of December, 1926. L. C. MAIRE President Promembers of the Common Council of the City of San Diego, California. I HEREBY CERTIFY that the foregoing ordinance was by a two-thirds vote of all the members of the said Common Council, present, put on its final passage at its first reading, this 20th day of December, 1926. ALLEN H. WRIGHT City Clerk of the City of San Diego, California, and Ex-officio (SEAL) Clerk of the Common Council of the said City of San Diego. By FRED W. SICK. . . . Deput y I HEREBY APPROVE the foregoing ordinance this 20th day of December, 1926. L. C. MAIRE. (SEAL) Attest: MayoreProrTempore of the City of San Diego, California. ALLEN H. WRIGHT City Clerk of the City of San Diego, California. By FRED W. SICK Deputy. 5

4, 1

1

en t

ORDINANCE NO. 10822 AN ORDINANCE ESTABLISHING A TIME LIMIT FOR PARKING AUTOMOBILES AT THE FOOT OF BROADWAY, IN THE CITY OF SAN DIEGO, CALIFORNIA.

BE IT ORDAINED, By the Common Council of The City of San Diego, as follows: Section 1. Between the hours of 10 o'clock A.M. and 6 o'clock P.M. of any day; except Sundays and holidays, it shall be unlawful for any operator of any vehicle to park said vehicle on any part of BroadwayStreet, between Atlantic Street and Harbor Street; and on the west side of Harbor Street, from B Street to E Street, for a period longer than sixty (60) minutes.

Section 2. Any person violating any provision of this ordinance shall be guilty of a misdemeanor, and upon conviction thereof shall be punished by a fine not exceeding Fifty Dollars (\$50.00) or by imprisonment in the City Jail for a period not exceeding five (5) days. Section 3. This ordinance shall take effect and be in force on the thirty-first day

from and after its passage and approval.

Passed and adopted by the Common Council of the City of San Diego, California, this 20th day of December, 1926, by the following vote, to-wit: AYES-Councilmen Bruschi, Heilbron, Held, Maire and Stewart NOES- None

ABSENT - None

and signed in open session therof by the President of said Common Council, this 20th day of December, 1926.

L. C. MAIRE

President Propheric of the Common Council of the City of San Diego, California.

I HEREBY CERTIFY that the foregoing ordinance was by a two-thirds vote of all the members of the said common council, present, put on its final passage at its first reading, this 20th day of December. 1926.

ALLEN H. WRIGHT

(SEAL)

City Clerk of the City of San Diego, California, and Ex-officio Clerk of the Common Council of the said City of San Diego. By FRED W. SICK

De put y.

169

I HEREBY APPROVE the foregoing ordinance this 20th day of December, 1926. L. C. MAIRE Mayor Promembore of the City of San Diego, California.

(SEAL) Attest: ALLEN H. WRIGHT

City Clerk of the City of San Diego, California.

By FRED W. SICK

Deputy.

I HEREBY CERTIFY that the above and foregoing is a full, true and correct copy of Ordinances Noss 10817, 10818, 10819, 10820, 10821, 10822 of Ordinances of the City of San Diego, California, as adopted by the Common Council of said City on the 20th day of December, 1926 and approved by the Mayor of said City on the 20th day of December, 1926.

ALLEN H. WRIGHT

City Clerk of the City of San Diego, California.

Deputy.

O R D I N A N C E NO. 10823 AN ORDINANCE AUTHORIZING THE MAYOR OF THE CITY OF SAN DIEGO TO REPRESENT THE CITY OF SAN DIEGO BEFORE CONGRESS IN THE PRESENTATION OF THE CLAIM OF THE CITY . OF SAN DIEGO FOR THE RIGHT TO DIVERT WATERS OF THE COLORADO RIVER, AND APPROPRIATING THE SUM OF \$1300.00 TO BE EXPENDED BY SAID MAYOR IN PRESENTING SAID CLAIM.

BE IT ORDAINED By the Common Council of The City of San Diego, as follows: Section 1. That the Mayor of The City of San Diego be, and he is hereby authorized to represent The City of San Diego before the Congress of the United States, and present to said Congress the claim of The City of San Diego to a portion of the waters of the Colorado River.

Section 2. That the sum of thirteen hundred dollars (\$1300.00) be, and the same is hereby appropriated out of the Reserve Fund of The City of San Diego, for the purpose of providing the necessary expenses in presenting said claim to the said Congress. . Section 3. Upon presentation by the Mayor to the Auditor of claims for moneys expended, or to be expended in the presentation of the City's claim to the waters of the Colorado River before Congress, the Auditor is hereby authorized and directed to draw his warrant in favor of of the Mayor of said City in the sums so expended or to be expended up to but not exceeding said sum of thirteen hundred dollars (\$1300.00). Section 4. The need of The City of San Diego and the inhabitants for more water in order to supply the citizens of San Diego with water for domestic purposes is so great and urgent at this time, that it is deemed necessary by the Common Council, to protect the public peace, health and safety of the citizens of San. Diego, to secure additional water supplies for said City, and that in order to do so it will be necessary to secure some of the waters of the Colorado River for the use of The City of San Diego, and the immediate expenditure of said moneys being necessary in order to secure said water in the shortest.possible time, the appropriation of said money is a matter of urgency; therefore, this ordinance is one of urgency, and one for the immediate preservation of the public peace, health and safety, and shall take effect and be in force from and after its passage and approval. AUDITOR'S CERTIFICATE. I HEREBY CERTIFY that the appropriation made, or indebtedness incurred, by reason of the provisions of the annexed ordinance, can be made of incurred without the violation of any of the provisions of the Charter of the City of San Diego, California. Dated 12-20, 1926.

H. L. MOODY

Auditor of the City of San Diego, California. Passed and adopted by the Common Council of the City of San Diego, California, this

20th day of December, 1926, by the following vote, to-wit: AYES-Councilmen Bruschi, Heilbron, Held, Maire and Stewart

NOES-None

 \mathbf{v}

ABSENT-None

1

and signed in open session thereof by the President of said Common Council, this 20th day of December, 1926.

> L. C. MAIRE President Prorgenoore of the Common Council of the City of SAN DIEGO, CALIFORNIA.

I HEREBY CERTIFY that the foregoing ordinance was by a two-thirds vote of all the members of the said Common Council, present, put on its final passage at its first reading. this 20th day of December, 1926. ALLEN H. WRIGHT City Clerk of the City of San Diego, California, and Ex-officio Clerk of the Common Council of the said City of San Diego. (SEAL) By FRED W. SICK Deputy I HEREBY APPROVE the foregoing ordinance this 27th day of December, 1926. JOHN L. BACON (SEAL) Attest: Mayor of the City of San Diego, California. ALLEN H. WRIGHT City Clerk of the City of San Diego, California. By FRED W. SICK De puty. I HEREBY CERTIFY that the above and foregoing is a full, true and correct copy of Ordinance No. 10823 of ordinances of the City of San Diego, California, as adopted by the Common Council of said City on the 20th day of December, 1926 and approved by the Mayor of said City on the 27th day of December, 1926. ALLEN H. WRIGHT City Clerk of the City of San Diego, California. De put y. ORDINANCE NO. 10824 AN ORDINANCE CHANGING THE NAME OF A PORTION OF CHATSWORTH BOULEVARD, IN THE CITY OF SAN DIEGO, CALIFORNIA, TO CATALINA BOULEVARD. BE IT ORDAINED By the Common Council of The City of San Diego, as follows: Section 1. That the name of Chatsworth Boulevard, in said City, between the norther ly line of La Paloma Street and the northeasterly line of Pueblo Lot 191, more particularly described as follows: That portion of Chatsworth Boulevard described in the deed of Chas. H. Cliff et ux, dated July 1, 1911; that portion of Chatsworth Boulevard described in the deed of the Union Pitle Company, dated July 8, 1911; and that portion of Chatsworth Boulevard described in the deed of W. S. Chamberlain and Mary Wilson Chamberlain, dated December 21, 1911, which said three parcels were accepted and named Chatsworth Boulevard by Ordinance No. 5227 of the ordinances of The City of San Diego, be, and the same is hereby changed to "CATALINA BO ULEVARD. " Section 2. This is an ordinance affecting the improvement of a public street in the City of San Diego, California, and shall take effect and be in force from ant after its passage and approval. Passed and adopted by the Common Council of the City of San Diego, California, this 27th day of December, 1926, by the following vote, to-wit: AYES-Councilmen Bruschi, Heilbron, Held, Maire and Stewart NOES² none ABSENT - None and signed in open session thereof by the President of said Common Council, this 27th day of December, 1926. JOHN L. BACON President of the Common Council of the City of San Diego, California. I HEREBY CERFIFY that the foregoing ordinance was by a two-thirds vote of all the members of the said Common Council, present, put on its final passage at its first reading, this 27th day of December, 1926. ALLEN H. WRIGHT City Clerk of the City of San Diego, California, and Ex-officio (SEAL) Clerk of the Common Council of the said City of San Diego. By FRED W. SICK Deputy I HEREBY APPROVE the foregoing ordinance this 27th day of December, 1926. JOHN L. BACON (SEAL) Attest: Mayor of the City of San Diego, California. ALLEN H. WRIGHE City Clerk of the City of San Diego, California.

> ORDINANCE AUTHORIZING A MAJORITY OFTHE MEMBERS OF THE COMMON COUNCIL OF THE CITY OF SAN DIEGO TO ENTER INTO A LEASE WITH NATHAN L. RANNELS, OF CERTAIN-PUEBLO LANDS OF SAID CITY.

BE IT ORDAINED, By the Common Council of The City of San Diego, as follows: Section 1. That a majority of the members of the Common Council of The City of San Diego are hereby authorized and empowered to enter into a lease with NATHAN L. RANNELS for the leasing to said Nathan L. Rannels of the southeast eighty (80) acres of Pueblo Lot 1355 of the Pueblo Lands of The City of San Diego.

Section 2. That said lease shall provide for a yearly rental of fifty dollars (\$50.00); and said lease shall extend over a period beginning on the first day of January, 1927, and ending on the 31st day of December, 1927.

Section 3. That the property hereby leased shall be maintained and used for grazing purposes only, and that if said land is used for any other purposes than herein specified, or said rent is not paid as specified in said lease, the lease may be terminated.

Section 4. This ordinance shall take effect and be in force on the thirty-first day from and after its passage and approval.

Passed and adopted by the Common Council of the City of San Diego, California, this 27th day of December, 1926, by the following vote, to-wit: AYES-Councilmen Bruschi, Heilbron, Held, Maire and Stewart

NOES- None

70

ABSENT - None

LUCD M. DICK

Deputy.

and signed in open session thereof by the President of said Common Council, this 27th day of December, 1926.

President of the Common Council of the City of San Diego, California. I HEREBY CERTIFY that the foregoing ordinance was by a two-thirds vote of all the members of the said Common Council, present, put on its final passage at its first reading, this 27th day of December, 1926. ALLEN H. WRIGHT City Clerk of the City of San Diego, California, and Ex-officio Clerk of the Common Council of the said City of San Diego. (SEAL) By FRED W. SICK De put y I HEREBY APPROVE the foregoing ordinance this 27th day of December, 1926. JOHN L. BACON (SEAL) Attest: Mayor of the City of San Diego, California. ALLEN H. WRIGHT City Clerk of the City of San Diego, California. By FRED W. SICK Deputy. ORDINANCE NO. 10826 AN ORDINANCE AUTHORIZING A MAJORITY OF THE MEMBERS OF THE COMMON COUNCIL OF THE CITY OF SAN DIEGO TO ENTER INTO A LEASE WITH F. T. SCRIPPS, OF CERTAIN PUEBLO LANDS OF SAID CITY. BE IT ORDAINED By the Common Council of The City of San Diego, as follows: Section 1. That a majority of the members of the Common Council of The City of an Diego be, and they are hereby authorized and empowered to enter into a lease with F. T. SCRIPPS for the leasing to said F. T. Scripps of Pueblo Lot 1324 of the Pueblo Lands of The City of San Diego. Section 2. That said lease shall provide for a yearly rental of eighty dollars \$80.00), and said lease shall extend over a perior of three years, ending December 31st, 1929. Section 3. That the property hereby leased shall be maintained and used for agricul tural purposes only, and if said land is used for any other purposes than herein specified, or said rent is not paid as specified in said lease, the lease may be terminated. Section 4. Thisoordinance shall take effect and be in force on the thirty-first day from and after its passage and approval. Passed and adopted by the Common Council of the City of San Diego, California, this 27th day of December, 1926, by the following vote, to-wit: AYES- Commcilmen Bruschi, Heilbron, Held, Maire and Stewart NOES- None ABSENT - None and signed in open session thereof by the President of said Common Council, this 27th day of December, 1926. JOHN L. BACON President of the Common Council of the City of San Diego, California I HEREBY CERTIFY that the foregoing ordinance was by a two-thirds vote of all the members of the said Common Council, present, put on its final passage at its first reading, this 27th day of December, 1926. ALLEN H. WRIGHT City Clerk of the City of San Diego, California, and Ex-officio (SEAL) Clerk of the Common Council of the said City of San Diego. By FRED W. SICK Deputy. I HEREBY APPROVE THE foregoing ordinance this 27th day of December, 1926. JOHN L. BACON (SEAL) Attest: Mayor of the City of San Diego, California. ALLEN H. WRIGHT City Clerk of the City of San Diego, California. By FRED W. SICK Deputy. I HEREBY CERFIFY that the above and foregoing is a full, true and correct copy of Ordinances Nos. 10824, 10825, 10826 of ordinances of the City of San Diego, California, as adopted by the Common Council of said City on the 27th day of December, 1926, and approved by the Mayor of said City on the 27th day of December, 1926.

> City Clerk of the City of San Diego, California. By Jugust Madstrom Deputy.

JALLEN H. WRIGHT

JOHN L. BACON

O R D I N A N C E NO. 10827 AN ORDINANCE APPROPRIATING THE SUM OF \$63,500.00 FROM THE GENERAL FUND OF THE CITY OF SAN DIEGO, FOR THE PURCHASE OF CERTAIN EQUIPMENT FOR THE OPERATING DEPART-MENT OF SAID CITY.

1

BE IT ORDAINED By the Common Council of The City of San Diego, as follows:

Section 1. That the sum of fifty thousand dollars (\$50,000.00), or so much thereof as may be necessary, be, and the same is hereby set aside and appropriated out of the General Fund of The City of San Diego, for the purpose only and exclusively of purchasing automotive equipment, consisting of motor trucks, tractors, graders, and other motor vehicles, for the use of the Operating Department of Said City.

Section 2. That the sum of three thousand dollars (\$3,000.00), or so much thereof as may be necessary, be, and the same is hereby set aside and appropriated out of the General Fund off said City, for the purpose only and exclusively of purchasing an addressograph machine for the use of the Operating Department of said City.

Section 3. That the sum of five hundred dollars (\$500.00), or so much thereoff as may be necessary, be, and the same is hereby set aside and appropriated out of the General Fund of said City, for the purpose only and exclusively of purchasing adding and typewriting machines for the use of the Operating Department of said City.

Section 4. That the sum of six thousand dollars (\$6000.00), or so much thereof as may be necessary, be, and the same is hereby set aside and appropriated out of the General Fund of said City, for the purpose only and exclusively of purchasing and installing regulating valves and for resanding filters, for the filtration plant of The City of San Diego.

Section 5. That the sum of five hundred dollars (\$500.00), or so much thereof as may be necessary, be, and the same is hereby set aside and appropriated out of the General Fund of The City of San Diego, for the purpose only and exclusively of repairing the trenching machine in the Operating Department of The City of San Diego. Section 6. That the sum of three thousand five hundred dollars (\$3,500.00), or so much thereof as may be necessary, be, and the same is hereby set aside and appropriated out of the General Fund of The City of San Diego, for the purpose only and exclusively of purchasing office equipment and for altering offices at Fifth and F Streets, in said City, for the use of the Water Development Bureau of the Operating Department of said City, Section 7. This ordinance shall take effect and be in force on the thirty-first day from tand after its passage and approval. AUDITOR'S CERFIFICATE. I HEREBY CERFIFY that the appropriation made, or indebtedness incurred, by reason of the provisions of the annexed ordinance, can be made or incurred without the violation of any of the provisions of the Charter of the City of San Diego, California. Dated 12-31-1926. H. L. MOODY Auditor of the City of San Diego, California. Passed and adopted by the Common Council of the City of San Diego, California, this 31st day of December, 1926, by the fullowing vote, to-wit: AYES - Councilmen Bruschi, HeId, Maire and Stewart. NOES - None ABSEMP -Councilman Heilbron. and signed in open session thereof by the President of said Common Council, this 31st day of December, 1926. L. C. MAIRE President Prov Tempore of the Common Council of the City of San Piego, California. I HEREBY CERTIFY that the foregoing ordinance was by a two-thirds vote of all the members of the said Common Council, present, put on its final passage at its first reading, this 31st day of December, 1926. ALIEN H. WREGHT City Clerk of the City of San Diego, California, and Ex-officio Clerk of the Common Council of the said City of Dan Diego. By FRED W. SICK (SEAL) Deputy. I HEREBY APPROVE the foregoing ordinance this 31st day of December, 1926. L. C. MAIRE (SEAL) Attest: Mayord Pro Tempore of the City of San Diego, California. ALLEN H. WRIGHT City Clerk of the City of San Diego, California. By FRED W. SICK De put y. ORDINANCE NO. 10828 AN ORDINANCE APPROPRIATING THE SUM OF \$13,000.00 FROM THE GENERAL FUND OF THE CITY OF SAN DIEGO, FOR THE PURCHASE OF TRAFFIC SIGNALS, SIGNS AND MARKERS FOR THE STREETS OF THE CITY OF SAN DIEGO, CALIFORNIA, AND AUTHORIZING THE PURCHASE THEREOF IN THE OPEN MARKET; WITHOUP ADVERTISING FOR BIDS. BE IT ORDAINED By the Common Council of The City of San Diego, as follows: Section 1. That the Superintendent of the Purchasing Department of The City of San Diego be, and he is hereby authorized and directed to purchase in the open market, without advertising for bids, traffic signals, signs and markers, to be used on the streets of The City of San Diego. Section 2. That the sum of twelve thousand dollars (\$12,000.00), or so much thereof as may be necessary, be, and the same is hereby set aside and appropriated out of the General Fund Fund of The City of San Diego, in payment of said traffic signals, the purchase of which is hereinabove authorized. Section 3. That the sum of one thousand dollars (\$1,000.00), or so much thereof as

172

Section 3. That the sum of one thousand dollars (\$1,000.00), or so much thereof as may be necessary, be, and the same is hereby set aside and appropriated out of the General Fund of said City, im payment of said traffic signs and markers, the purchase of which is hereinabove authorized.

Section 4. This ordinance shall take effect and be in force on the thirty-first day

	from and after its passage and approval.					
'n.	AUDITOR'S CERTIFICATE. I HEREBY CERTIFY THAT the appropriation made, or indebted-					
	ness incurred, by reason of the provisions of the annexed ordinance, can be made or incurred					
	without the violation of any of the provisions of the Charter of the City of San Diego,					
	California.					
	Dated 12-31-1926.					
	H. L. MOODY					
	Auditor of the City of San Diego, California.					
	Passed and adopted by the Common Council of the City of San Diego, California, this					
	31st day of December, 1926, by the following vote, to-wit:					
	AYES-Councilmen Bruschi, Held, Maire, and Stewart					
	NOES - None					
	ABSENN - Councilman Heilbron					
	and signed in open session thereof by the President of said Common Council, this 31st day of					
	December, 1926.					
- 1	L. C. MAIRE					
	President Pror emborte of the Common Council of the City					
	of San Diego, California.					
	I HEREBY CERTIFY that the foregoing ordinance was by a two-thirds vote of all the					
	members of the said Common Council, present, put on its final passage at its first reading, the	h -				
	this alst day of Decombon 1026	l				
	this 21st day of December, 1926,					
	ALLEN H. WRIGHE					
	City Clerk of the City of San Diego, California, and Ex-officio					
	(SEAL) Clerk of the Common Council of the said City of San Diego.					
	By FRED W. SICK					
	De put y.					
	I HEREBY APPROVE the foregoing ordinance this 31st day of December, 1926.					
1	L. C. MAIRE					
	(SEAL) Attest: MayorsPror Felippere of the City of San Diegol; California.					
	ALLEN H. WRIGHP					
	CITY CLERK OF THE CITY OF SAN DIEGO, CALIFORNIA.					
	BY FRED W, SICK DEPUTY					

ORDINANCE NO. 10829

AN ORDINANCE APPROPRIATING THE SUM OF \$450.00 FROM THE GENERAL FUND OF THE CITY OF SAN DIEGO, FOR THE PURPOSE OF REMOVING OLD RETURNS, AND CONSTRUCTING NEW RETURNS AT THE NORTHWEST CORNER OF 30TH AND G STREETS, THE SOUTHEAST CORNER OF 30TH AND G STREETS, AND THE NORTHEAST CORNER OF 30TH AND K STREETS, IN SAID CITY.

BE IF ORDAINED By the Common Council of The City of San Diego, as follows: Section 1. That the sum of fourthhundred fifty dollars (\$450.00), or so much thereof as may be necessary, be, and the same is hereby set aside and appropriated out of the General Fund of The City of San Diego, for the purpose only and exclusively of removing old returns and constructing new returns at the northwest corner of 30th and G Streets, at the southeast corner of 30th and G Streets, and at the northeast corner of 30th and K Streets. in The City of San Diego.

Section 2. This ordinance shall take effect and be in force on the thirty-first day

from and after its passage and approval. AUDITOR'S CERTIFICATE. I HEREBY CERTIFY that the appropriation made, or indebtedness incurred, by reason of the provisions of the annexed ordinance, can be made or incurred without the violation of any of the provisions of the Charter of the City of San Diego, California. Dated 12.31 1926

H. L. MOODY

Auditor of the City of San Diego, California. Passed and adopted by the Common Council of the City of San Diego, California, this 31st day of December, 1926, by the following vote, to-wit: AYES-Councilmen Bruschi, Held, Maire and Stewart NOES- None

ABSENT-Councilman Heilbron.

and signed in open session thereof by the President of said Common Council, this 31st day of December, 1926.

L. C. MAIRE

President Pror Temporte of the Common Council of the City of San Diego, California.

I HEREBY CERTIFY that the foregoing ordinance was by a two-thirds vote of all the members of the said Common Council, present, put on its final passage at its first reading, this 31st day of December, 1926.

ALLEN H. WRIGHT

City Clerk of the City of San Diego, California, and Ex-officio Clerk of the Common Council of the said City of San Diego.

(SEAL)

By FRED W. SICK Deputy.

I HEREBY APPROVE the foregoing ordinance this 31st day of December, 1926. L. C. MAIRE

(SEAL) Attest: Mayere Pror Tempore of the City of San Diego, California. ALLEN H. WRIGHT

City Clerk of the City of San Diego, California. By FRED W. SICK

De put y.

ORDINANCE NO 10830 AN ORDINANCE APPROPRIATING THE SUM OF \$5350.00 FROM THE GENERAL FUND OF THE CITY OF SAN DIEGO, FOR THE RELIEF OF G. R. DALEY.

BE IT ORDAINED By the Common Council of The City of San Diego, as follows: Section 1. What the sum of five thousand three hundred fifty dollars (\$5350.00), or so much thereof as may be necessary, be, and the same is hereby set aside and appropriated out of the General Fund of The City of San Diego, for the purpose only and exclusively of paying G. R. Daley for the repairing of certain streets in The City of San Diego. Section 2. This ordinance shall take effect and be in force on the thirty-first day

from and after its passage and approval.

AUDITOR'S CERTIFICATE. I HEREBY CERTIFY that the appropriation made, or indebtedness incurred, by reason of the provisions of the annexed ordinance, can be made or incurred without thevidlation of any of the provisions of the Charter of the City of San Diego, California. Dated 12-31 1926.

H. L. MOODY Auditor of the City of San Diego, California. . Passed and adopted by the Common Council of the City of San Diego, California, this 31st day of December, 1926, by the following vote, to-wit: AYES-Councilmen Bruschi, Held, Maire and Stewart NOES_ None ABSENT - Councilman Heilbron and signed in open session thereof by the President of said Common Council, this 31st day of December, 1926. L. C. MARIE 1 Presidentr Pror Dempare of the Common Council of the City of San Diego, California. I HEREBY CERTIFY that the foregoing ordinance was by a two-thirds vote of all the members of the said Common Council, present, put on its final passage at its first reading, this 31st day of December, 1926. ALLEN H. WRIGHF City Clerk of the City of San Diego, California, and Ex-officio Clerk of the Common Council of the said City of San Diego. (SEAL) By FRED W. SICK Deputy I HEREBY APPROVE the foregoing ordinance this 31st day of December, 1926. L. C. MAIRE (SEAL) Attest: MayeraProrTempore of the City of San Diego, California. ALLEN H. WRIGHT City Clerk of the City of San Diego, California. By FRED W. SICK Deputy.

ORDINANCE NO. 10831 AN ORDINANCE APPROPRIATING THE SUM OF \$46.00 FROM THE FUNDS HERETOFORE SET ASIDE AND APPROPRIATED BY ORDINANCE NO. 10577 IN PAYMEND OF SERVICES OF A FIRE PATROLMAN ON THE WATERSHEDS OF THE CITY OF SAN DIEGO. BE IF ORDAINED By the Common Council of The City of San Diego, as follows: Section 1. That the sum of forty-six dollars (\$46.00) be, and the same is hereby set aside and appropriated out of the funds heretofore set aside and appropriated by ORDINANCE No. 10577, in payment of services of a fire patrolman on the watersheds of the City of San Diego for the month of November, 1926. Section 2. This ordinance shall take effect and be in force on the thirty-first day from and after its passage and approval. AUDITOR'S CERTIFICATE. I HEREBY CERTIFY that the appropriation made, or indebted-ness incurred, by reason of the provisions of the annexed ordinance, can be made or incurred without the violation of any of the provisions of the Charter of the City of San Diego, California. Dated 12-31 1926. H. L. MOODYT Auditor of the City of San Diego, California. Passed and adopted by the Common Council of the City of San Diego, California, this 31st day of December, 1926, by the following vote, to-wit: AYES-Councilmen Bruschi, Held, Maire and Stewart NOESª None ABSENT - Councilman Heilbron and signed in open session thereof by the President of said Common Council, this 31st -day of December, 1926. L. C. MAIRE. President Pror Stempone of the Common Council of the City of San Diego, California. I HEREBY CERFIFY that the foregoing ordinance was by a two-thirds vote of all the members of the said Common Council, present, put on its final passage at its first reading, this 31st day of December, 1926. ALLEN H. WRIGHT City Clerk of the City of San Diego, California, and Ex-officib Clerk of the Common Council of the said City of San Diego. (SEAL) By FRED W. SICK Deputy: I HEREBY APPROVE the foregoing ordinance this 31st day of Decembers 1926. L. C. MAIRE (SEAL) Attest: Mayer Pro Tempgre of the City of San Diego, California. ALLEN H. WRIGHT City Clerk of the City of San Diego, California By FRED W. SICK Deputy. ORDINANCE NO. 10832 AN ORDINANCE APPROPRIATING THE SUM OF \$350.00 FROM THE GENERAL FUND OF THE CITY OF SAN DIEGO, IN PAYMENT OF THE SERVICES RENDERED BY RALEH T. DORSEY IN CONNECTION WITH THE INSTALLATION OF THE TRAFFIC SIGNALS AND THE LAYING OUT OF UNDERGROUND WORK IN CONNECTION WITH THE SAME. BE IT ORDAINED By the Common Council of The City of San Diego, as follows: . Section 1. That the sum of three hundred fifty dollars (\$350.00), or so much thereof as may be necessary, be, and the same is hereby set aside and appropriated out of the General fund of The City of San Diego, in payment of the services rendered by Ralph T. Dorse in connection with the installation of the traffic signals and the laying out of underground work in connection with the same, in The City of San Diego, California. Section 2. This ordinance shall take effect and be in force on the thirty-first day

from and after its passage and approval.

AUDITOR'S CERTIFICATE. I HEREBY CERTIFY that the appropriation made, or indebt edness incurred, by reason of the provisions of the annexeddordinance, can be made or incurred with out the violation of any of the provisions of the Charter of the City of San Diego, California.

	Dated 12-31 1926.	
	H. L. MOODY	
	Auditor of the City of San Diego, California.	
	p Passed and adopted by the Common Council of the City of San Diego, California, this	
	31st day of December, 1926, by the following vote, to-wit:	
	AYES-Councilmen Bruschi, Held, Maire and Stewart	
	NOES - None	
	ABSENT - Councilman Heilbron	
	and signed in open session thereof by the President of said Common Council, this 31st day	
	of December, 1926.	
	L. C. MAIRE	
	President rerordendors of the Common Council of the City of	
	San Diego, California.	
	I HEREBY CERFIFY that the foregoing ordinance was byya two-thirds vote of all the	
	members of the said Common Council, present, put on its final passage at its first reading,	
	this 31st day of December, 1926.	
	ALLEN H. WRIGHE	
	City Clerk of the City of San Diego, California, and Ex-officio	
	(SEAL) Clerk of the Common Council of the said City of San Diego.	
	By FRED W. SICK	
	Deput y.	
	I HEREBY APPROVE the foregoing ordinance this 31st day of December, 1926.	
	L. C. MAIRE	
- <i>i</i>	(SEAL) Attest: Mayor Promempone of the City of San Diego, California.	
	ALLEN H. WRIGHT	
	City Clerk of the City of San Diego, California.	
	By FRED W. SICK	
	Deputy.	

ORDINANCE APPROPRIATING THE SUM OF \$175.00 FROM THE STREET IMPROVEMENT FUND OF THE CITY OF SAN DIEGO FOR THE PURPOSE OF PURCHASING LANDS EOR THE WIDENING OF HIGHLAND AVENUE, IN THE CITY OF SAN DIEGO.

BE IT ORDAINED By the Common Council of The City of San Diego, as follows: Section 1. That the sum of one hundred seventy-five dollars (\$175.00), or so much thereof as may be necessary, be, and the same is hereby set aside and appropriated out of the Street Improvement Fund of The City of San Diego, for the purpose only and exclusively of purchasing certain lands for the widening of Highland Avenue, in The City of San Diego.

Section 2. This ordinance shall take effect and be in force on the thirty-first day from and after its passage and approval.

AUDITOR'S CERTIFICATE. I HEREBY CERTIFY that the appropriation made, or indebtedness incurred, by reason of the provisions of the annexed ordinance, can be made or incurred without the violation of any of the provisions of the Charter of the City of San Diego, California. Dated 12-31 1926.

H. L. MOODY Auditor of the City of San Diego, California. Passed and adopted by the Common Council of the City of San Diego, California, this

31st day of December, 1926, by the following vote, to-wit: AYES- Councilmen Bruschi, Held, Maire and Stewart NOES- None ABSENTS Councilman Heilbron

and signed in open session thereof by the President of said Common Council, this 31st day of December, 1926.

L. C. MAIRE President Prortempore of the Common Council of the City of San Diego, California.

I HEREBY CERTIFY that the foregoing ordinance was by a two-thirds vote of all the members of the said Common Council, present, put on its final passage at its first reading, this 31st day of December, 1926.

ALLEN H. WRIGHT

City Clerk of the City of San Diego, California, and Ex-officio Clerk of the Common Council of the said City of San Diego.

(SEAL)

By FRED W. SICK Deputy.

I HEREBY APPROVE THE FOREGOING ORDINANCE THIS 31 st day of December, 1926.

L. C. MAIRE

(SEAL) Attest: MayereBrorDempore of the City of San Diego, California.

ALLEN H. WRIGHT CITY Clerk of the City of San Diego, California.

De put y.

By FRED W. SICK

ORDINANCE NO. 10834

AN ORDINANCE APPROPRIATING THE SUM OF \$250.00 FROM THE GENERAL FUND OF THE CITY OF SAN DIEGO, FOR THE PURCHASE OF THE STOCK AND FIXTURES AT THE BERNARDO AND OAK GROVE STORES, HODGES RESERVOIR.

BE IT ORDAINED By the Common Council of The City of San Diego, as follows: Section 1. That the sum of two hundred fifty dollars (\$250.00), or so much thereof as may be necessary, be, and the same is hereby set aside and appropriated out of the General Fund of The City of San Diego, for the purpose only and exclusively of purchasing the stock and fixtures at the Bernardo and OakGrove Stores, at the Hodges Reservoir.

Section 2. This ordinance shall take effect and be in force on the thirty-first day from and after its passage and approval.

AUDITOR'S CERTIFICATE. I HEREBY CERTIFY that the appropriation made, or indebtedness incurred, by reason of the provisions of the annexed ordinance, can be made or incurred without the vialation of any of the provisions of the Charter of the City of San Diego, California.

Dated 12-31 1926.

H. L. MOODY Auditor of the City of San Diego, California Passed and adopted by the Common Council of the City of San Diego, California, this 31st day of December, 1926, by the following vote, to-wit: AYES-Councilmen Bruschi, Held Maire and Stewart NOES- None ABSENT- Councilman Heilbron and signed in open session thereof by the President of said Common Council, this 31st day of December, 1926. L. C. MAIRE PresidentrProrPenpers of the Common Council of the City of San Diego, California, I HEREBY CERTIFY THAT the foregoing ordinance was by a two-thirds vote of all the members of the said Common Council, present, put on its final passage at its first reading, this 31st day of December, 1926. ALLEN H. WRIGHT City Clerk of the City of San Diego, California, and Ex-officio (SEAL) Clerk of the Common Council of the said City of San Diego. By FRED W. SICK Deputy. I HEREBY APPROVE the foregoing ordinance this 31st day of December, 1926. L. C. MAIRE (SEAL) Attest: HayereBrorBempyre of the City of San Diego, California. ALLEN H. WRIGHT City Clerk of the City of San Diego., California. By FRED W. SICK Deputy.

I HEREBY CERTIFY that the above and foregoing is a full, true and correct copy of Ordinances Nos. 10827, 10828, 10829, 10830, 10831, 10832, 10833, 10834 of ordinances of the City of San Diego, California, as adopted by the Common Council of said City of the 31st day of December, 1926 and approved by the Mayor of said City on the 31st day of December, 1926. ALLEN H. WRIGHT City Clerk of the City of San Diego, California. Deputy. ORDINANCE NO. 10835 AN ORDINANCE TRANSFERRING THE SUM OF \$15,000.00 FROM THE RESERVE FUND OF THE CITY OF SAN DIEGO TO THE SAN DIEGUITO WATER FUND. BE IF ORDAINED By the Common Council of The City of San Diego, as follows: Section 1. That the sum of fifteen thousand dollard (\$15,000.00) be, and the same is hereby transferred from the Reserve Fund of The City of San Diego to the San Dieguito Water Fund, for the purpose of providing funds with which to pay the obligations incurred by The City of San Diego by virtue of that certain contract of lease entered into between The City of San Diego and the San Dieguito Water Company on October 5th, 1925, as contained in Document No. 195000, on file in the office of the City Clerk of The City of San Diego, for the year 1926. Section 2. This ordinance shall take effect and be in force on the thirty-first day from and after its passage and approval. AUDITOR'S CERTIFICATE. I HEREBY CERTIFY that the appropriation made, or indebtedness incurred, by reason of the provisions of the annexed ordinance, can be made or incurred without the violation of any of the provisions of the Charter of the City of San Diego, California. Dated 12-24 1926 H. L. MOODY Auditor of the City of San Diego, California. Passed and adopted by the Common Council of the City of San Diego, California, this 27th day of December, 1926, by the following vote, to-wit: AYES-councilmen Brushi, Heilbron, Held, Maire and Stewart NOES - none ABSENT - none and signed in open session thereof by the President of said Common Council, this 27th day of December, 1926. JOHN L. BACON President of the Common Council of the City of San Diego, California. I HEREBY CERTIFY that the foregoing ordinance was by a two-thirds vote of all the members of the said Common Council, present, put on its final passage at its first reading, this 27th day of December, 1926. ALLEN H. WRIGHT City Clerk of the City of San Diego, California, and Ex-officio Clerk of the Common Council of the said City of SanDiego. (SEAL) By FRED W. SICK Deputy. I HEREBY APPROVE THE foregoing ordinance this 3rd day of January, 1927. JOHN L. BACON (SEAL) Attest: Mayor of the City of San Diego, California. ALLEN H. WRIGHT City Clerk of the City of San Diego, California. By FRED W. SICK . Deput y I HEREBY CERFIFY that the above and foregoing is a full, true and correct copy of Ordinance No. 10835 of ordinances of the City of San Diego, California, as adopted by the Common Council of said City on the 27th day of December, 1926 and approved by the Mayor of said City on the 3rd day of January, 1927. ALLEN H. WRIGHT CITY Clerk of the City of San Diego, California. By August tromDe put y.

UKDINANCE NO. 10836 AN ORDINANCE ESTABLISHING THE GRADES OF THE FOLLOWING STREETS IN THE CIFY OF SAN DIEGO, CALIFORNIA, TO-WIT: 1. OCEAN BOULEVARD, BETWEEN THE SOUTHERLY LINE OF THOMAS AVENUE PRODUCED WESTERLY AND THE NORTHERLY LINE OF EMERALD AVENUE PRODUCED WESPEBLY: 2. THOMAS AVENUE BETWEEN THE WESTERLY LINE OF ALLISON STREEP AND A LINE DRAWN PARALLEL TO AND DISTANT 30 FEET WESTERLY FROM THE EASTERLY LINE OF OCEAN BOULEVARD: 3. GRAND AVENUE BETWEEN THE WESTERLY LINE OF ALLISON STREET AND THE WESTERLY LINE OF OCEAN BOULEVARD: 4. HORNBLEND STREET BETWEEN THE WESTERLY LINE OF ALLISON STREET AND THE WESTERLY LINE OF OCEAN BOULEVARD: 5. GARNET STREET BETWEEN THE EASTERLY LINE OF OCEAN BOULEVARD AND THE WESTERLY LINE OF OCEAN BOULEVARD; 6. FELSPAR STREET BETWEEN THE WESTERLY LINE OF ALLISON STREET AND A LINE DRAWN PARALLEL TO AND DISTANT 30 FEED WESTERLY FROM THE EASTERLY LINE OF OCEAN BOULEVARD: 7. EMERALD STREET BETWEEN THE WESTERLY LINE OF ALLISON STREET AND A LINE DRAWN FARALLEL TO AND DISTANT 30 FEET WESTERLY FROM THE EASTERLY LINE OF OCEAN BOULEVARD; 8. BAYARD STREET BETWEEN THE NORTHERLY LINE OF REED AVENUE AND THE SOUTHERLY LINE OF REED AVENUE.

BE IT ORDAINED, by the Common Council, of the City of San Diego, California, as follows:

Section 1. That the grade of Ocean Boulevard in the City of San Diego, California, between the southerly line of Thomas Street produced westerly and the northerly line of Emerald Street produced westerly, be, and the same is hereby established as follows:

At the intersection of the easterly line of Ocean Boulevard and the southerly line of Fhomas Avenue, establish the grade at 5.00 feet; at the intersection of the easterly line of Ocean Boulevard and the northerly line of Thomas Avenue, at 5.00 feet.

At a point on the westerly production of the southerly line of Thomas Avenue distant 30 feet westerly from the easterly line of Ocean Boulevard, at 5.00 feet; at a point on the westerly production of the northerly line of Thomas Avenue distant 30 feet westerly from the easterly line of Ocean Boulevard, at 5.00 feet.

At the intersection of Ocean Boulevard with Grand Avenue, at the northwest corner, at 7.86 feet; at the northeast corner, at 7.78 feet; at the southeast corner, at 6.80 feet; at the southwest corner at 6.88 feet.

At the intersection of Ocean Boulevard with Hornblend Street, at the northwest corner, establish the grade at 11.50 feet; at the northeast corner, at 11.50 feet; at the southeast corner at 11.00 feet; at the southwest corner at 11.00 feet.

At the intersection of Ocean Boulevard with Garnet Street, at the northwest corner establish the grade at 16.00 feet; at the northeast corner, at 16.00 feet; at the southeast corner, at 15.00 feet; at the southwest corner at 16.00 feet.

At the intersection of the easterly line of Ocean Boulevard and the southerly line of Felspar Street, establish the grade at 20.00 feet.

At a point on the southerly line of Felspar Street distant 30 feet westerly from the easterly line of Ocean Boulevard, at 20.00 feet.

At the intersection of the northerly line of Felspar Street and the easterly line of Ocean Boulevard, establish the grade at 21.30 feet.

At a point on the westerly production of the northerly line of Felspar Street distant 30 feet westerly from the easterly line of Ocean Boulevard, establish the grade at 21.30 feet.

At the intersection of the easterly line of Ocean Boulevard and the southerly line of Emerald Street, establish the grade at 25.70 feet.

At a point on the westerly prolongation of the southerly line of Emerald Street distant 30 feet westerly from the easterly line of Ocean Boulevard, extablish the grade at 25.70 feet.

At the intersection of the easterly line of Ocean Boulevard and the northerly line of Emerald Street, establish the grade at 27.00 feet.

At a point on the northerly line of Emerald Street distant 30 feet westerly from the westerly line of Ocean Boulevard, establish the grade at 27.00 feet.

Section 2. That the grade of Thomas Avenue, in the City of San Diego, California, between the westerly line of Allison Street and a line drawn parallel to and distant 30 feet westerly from the easterly line of Ocean Boulevard, be, and the same is hereby established as follows:

At the intersection of the southerly line of Thomas Avenue and the westerly line of Allison Street, the grade to remain at 2.50 feet; at the intersection of the northerly line of Thomas Avenue and the westerly line of Allison Street, the grade to remain at 3.00 feet.

At a point on the southerly line of Thomas Avenue distant 150 feet westerly from the westerly line of Allison Street, at 3.00 feet.

At a point on the northerly line of Thomas Avenue distant 150 feet westerly from the westerly line of Allison Street, at 3.50 feet.

At the intersection of the northerly line of Thomas Avenue and the easterly line of Ocean Boulevard, establish the grade at 5.00 feet; at the intersection of the southerly line of Thomas Avenue and the easterly line of Ocean Boulevard, at 5.00 feet.

At a point on the southerly line of Thomas Avenue produced westerly distant 30 feet westerly from the easterly line of Ocean Boulevard, at 5.00 feet. At a point on the northerly line of Thomas Avenue produced westerly distant 30 feet

westerly from the easterly line of Ocean Boulevard, establish the grade at 5.00 feet. Section 3. That the grade of Grand Avenue, in the City of San Diego, California, between the westerly line of Allison Street and the westerly line of Ocean Boulevard, be, and the same is hereby established as follows:

At the intersection of the westerly line of Allison Street and the northerly line of Grand Avenue, the grade to remain at 7.00 feet; at the intersection of the southerly line of Grand Avenue and the westerly line of Allison Street, the grade to remain at 6.00 feet.

At the intersection of Grand Avenue with Ocean Boulevard, at the northeast corner, establish the grade at 7.78 feet; at the southeast comer at 6.80 feet; at the southwest corner at 6.88 feet; at the northwest corner at 7.86 feet.

Section 4. That the grade of Hornblend Street, in the City of San Diego, California, between the westerly line of Allison Street and the westerly line of Ocean Boulevard, be and the same is hereby established as follows:

At the intersection of the northerly line of Hornblend Street and the westerly line of Allison Street, the grade to remain at 10.00 feet; at the intersection of the southerly line of Hornblend Street and the westerly line of Allison Street, the grade to remain at 9.00 feet.

At the intersection of Hornblend Street with Ocean Boulevard, at the northwest corner, establish the grade at 11.50 feet; at the northeast corner at 11.50 feet; at the southeast corner, at 11.00 feet; at the southwest corner at 11.00 feet.

Section 5. That the grade of Garnet Street, in the City of San Diego, California, between the easterly line of Ocean Boulevard and the westerly line of Ocean Boulevard, be, and the same is hereby established as follows:

At the intersection of the northerly line of Garnet Street and the easterly line of Ocean Boulevard, the grade to remain at 16.00 feet; at the intersection of the southerly line of Garnet Street and the easterly line of Ocean Boulevard, the grade to remain at 15.00 feet.

At the intersection of the southerly line of Garnet Street and the westerly line of Ocean Boulevard, establish the grade at 16.00 feet; at the intersection of the northerly line of Garnet Street and the westerly line of Ocean Boulevard, at 16.00 feet.

Section 6. That the grade of Felspar Street, in the City of San Diego, California between the westerly line of Allison Street and a line drawn parallel to and distant 30 feet westerly from the easterly line of Ocean Boulevard, be, and the same is hereby established as follows:

At the intersection of the northerly line of Felspar Street and the westerly line of Allison Street, the grade to remain at 19.50 feet; at the intersection of the southerly line of Felspar Street and the westerly line of Allison Street the grade to remain at 18.00 feet。

At the intersection of the northerly line of Felspar Street and the easterly line of Ocean Boulevard, establish the grade at 21.30 feet; at the intersection of the southerly line

of Felspar Street and the easterly line of Ocean Boulevard, at 20.00 feet. At a point on the westerly prolongation of the southerly line of Felspar Street distant 30 feet westerly from the easterly line of Ocean Boulevard, establish they'grade at 20.00 feet; at a point on the westerly prolongation of the northerly line of Ocean Boulevard distant 30 feet westerly from the easterly line of Ocean Boulevard, at 21.30 feet. Section 7. That the grade of Emerald Street, in the City of San Diego, California,

between the westerly line of Allison Street and a line drawn parallel to and distant 30 feet

westerly from the easterly line of Ocean Boulevard, be and the same is hereby established as follows:

At the intersection of the southerly line of Emerald Street and the westerly line of Allison Street, the grade to remain at 25.00 feet; at the intersection of the northerly line of Emerald Street and the westerly line of Allison Street, the grade to remain at 26.50.

At a point on the northerly line of Emerald Street distant 200 feet westerly from the westerly line of Allison Street, establish the grade at 25.25 feet; at a point on the northerly line of Emerald Street distant 15.00 feet westerly from the last hamed point at 25.25 feet.

At a point on the southerly line of Emerald Street distant 200 feet westerly from the westerly line of Allison Street establish the grade at 24.00 feet; at a point on the southerly line of Emerald Street distant 15 feet westerly from the last named point, at 24.00 feet.

At the intersection of the northerly line of Emerald Street and the easterly line of Ocean Boulevard, establish the grade at 27.00 feet; at the intersection of the southerly line of Emerald Street and the easterly line of Ocean Boulevard, at 25.70 feet.

At a point on the westerly prolongation of the southerly line of Emerald Street distant 30 feet westerly from the easterly line of Ocean Boulevard, establish the grade at 25.70 feet; at a point on the westerly prolongation of the northerly line of Emerald Street distant 30 feet westerly from the easterly line of Ocean Boulevard, at 27.00 feet.

distant 30 feet westerly from the easterly line of Ocean Boulevard, at 27.00 feet. Section 8. That the grade of Bayard Street, in the City of San Diego, California, between the northerly line of Reed Avenue and the southerly line of Reed Avenue, be, and the same is hereby established as follows:

At the intersection of Reed Avenue with Bayard Street, at the northeast corner, the grade to remain at 5.00 feet; at the southeast corner, the grade to remain at 4.50 feet; at the southwest corner, the grade to remain at 4.50 feet; at the northwest corner the grade to remain at 5.00 feet.

Section 9. And the grades of said streets between the points hereinbefore mentioned shall have a uniform ascent and descent; all of said grade elevations to be above the datum line of levels as fixed by Ordinance No. 3950 of the Ordinances of said City.

Section 10. This Ordinance shall take effect and be in force immediately upon its passage and approval.

Passed and adopted by the Common Council of the City of San Diego, California, this 3rd day of January, 1927, by the following vote, to wit:

AYES-Councilmen Bruschi, Heilbron, Held, Maire and Stewart

NOES-None

ABSENP-None

and signed in open session thereof by the President of said Common Council, this 3rd day of January, 1927.

JOHN L. BACON

President of the Common Council of the City of San Diego, California. I HEREBY CERTIFY that the foregoing ordinance was by a two-thirds vote of all the members of the said Common Council, present, put on its final passage at its first reading, this 3rd day of January, 1927.

City Clerk of the City of San Diego, California, and Ex-officio

(SEAL)

Clerk of the Common Council of the said City of San Diego. By FRED W. SICK Deputy

I HEREBY APPROVE the foregoing ordinance this 3rd day of January, 1927.

JOHN L. BACON

(SEAL) Attest: Mayor of the City of San Diego, California.

A ALLEN H. WRIGHT

City Clerk of the City of San Diego, California.

BY FRED W. SICK

Deputy.

ORDINANCE NO. 10837

AN ORDINANCE CANCELLING THE BOND OF THE SAN DIEGO DISPOSAL COMPANY UPON CERTAIN CONDITIONS.

BE IT ORDAINED By the Common Council of The City of San Diego, as follows: Section 1. That the bond of H. O. Duerr, draing business as the San Diego Disposal Company, executed July 6, 1926, and securing the faithful performance of his contract with The City of San Diego, California, of the same date, is hereby cancelled, and the sureties on said bond are hereby released, PROVIDING that the said H. O. Duerr, doing business as the San Diego Disposal Company, shall apply the sum of \$10,000.00 upon the cost of the plant now in operation at the foot of Ninth Street, in the City of San Diego, California, and file with the Clerk of said City written evidence that \$10,000.00 has be so applied; and PROVIDED further, that the said H. O. Duerr, doing business as the San Diego Disposal Company, shall in writing authorize the Common Council of The City of San Diego, California to take over and operate said plant in case of his failure to comply with the terms of his contract of July 6, 1926. Section 2. This ordinance shall take effect and be in force on the thirty-first day from and after its passage and approval. Passed and adopted by the Common Council of the City of San Diego, California, this 3rd day of January, 1927, by the following vote, to-wit: AYES-Councilmen Bruschi, Heilbron, Held, Maire and Stewart NOES- None ABSENT- None and signed in open session thereof by the President of said Common Council, this 3rd day of January, 1927. JOHN L. BACON President of the Common Council of the City of San Diego, California. I HEREBY CERTIFY that the foregoing ordinance was by a two-thirds vote of all the members of the said Common Council, present, put on its final passage at its first reading, this 3rd day of January, 1927. ALLEN H. WRIGHE City Clerk of the City of San Diego, California, and Ex-officio (SEAL) · Clerk of the Common Council of the said City of San Diego. By FRED W. SICK Deputy. I HEREBY APPROVE The foregoing ordinance this 3rd day of January, 1927. JOHN L. BACON (SEAL) Attest: Mayor of the City of San Diego, California. ALLEN H. WRIGHT CITY CLERK OF THE CITY OF SAN DIEGO, CALIFORNIA BY FRED W. SICK DEPUTY

I HEREBY CERTIFY that the above and foregoing is a full, true and correct copy of Ordinances No. 10836 and 10837 of ordinances of the City of San Diego, California, as adopted by the Common Council of said City on the 23rd day of January;,1927; and approved by the Mayor of said City on the 3rd day of January, 1927.

ALLEY H. WRIGHT City Clerk of the City of San Diego, California. Deputy.

179

O R D I Ň A N C E NO. 10838 AN ORDINANCE INCORPORATING CERTAIN TERRITORY IN NORMAL HEIGHTS, IN THE CITY OF SAN DIEGO, CALIFORNIA, INTO "A" ZONE, AS DEFINED BY ORDINANCE NO. 8924 OF ORDINANCES OF SAID CITY AND AMENIMENTS THERETO.

FOR THAT WHEREAS, a petition has been filed with the Common Council of The City of San Diego, as contained in Document No. 178698, asking that certain territory in The City of San Diego be incorporated in A Zones, as such zone is defined in Ordinance No. 8924 of the ordinances of said City and amendments thereto; and

WHEREAS, pursuant to the terms of said ordinance said petition was referred to the City Planning Commission, which said Commission fixed and determined a time and place for hearing the said petition; and

WHEREAS, after due notice duly and regularly given, a hearing was duly held at said time and place, and all persons interested were given an opportunity to appear and be heard before said Planning Commission; and

WHEREAS, said Planning Commission having duly considered said application to zone said property in accordance with the terms and provisions of said Ordinance No. 8924 as amended, and having recommended to the Common Council that said petition be granted; and

WHEREAS, said Common Council being of the opinion that the best interests of the people of The City of San Diego will be subserved by adopting said recommendation, NOW, THEREFORE,

BE IT ORDAINED, By the Common Council of The City of San Diego, as follows:

Section 1. That certain territory situated in the City of San Diego, California, and more particularly described as follows, to-wit:

Beginning at the northeasterly corner of Lot 20, Block 12, Normal Heights; thence northwesterly on a direct line to the interesection of the easterly line of Villa Lot 57, Normal Heights with the northerly line of Mission Drive; thence northerly on the easterly line of said lot 50 feet to a point; thence in a northwesterly, westerly, southwesterly, southerly and southeasterly direction on a line parallel to and distant 50 feet from the northeasterly northerly, northwesterly, westerly and southwesterly line of Mission Drive to an intersection with the northerly line of Villa Lot 36, Normal Heights; thence in a westerly direction on the northerly line of Villa Lot 36; Normal Heights to the northwesterly corner of said lot; thence southwesterly on the northwesterly line of Villa Lots 33, 34, 35 and 36, Normal Heights, to the southwesterly corner of VillasLot 33, Normal Heights; thence southeasterly on the southwesterly line of Villa Lot 33, Normal Heights to the most northerly corner of Villa Lot' 32, Normal Heights; thence southwesterly on the northwesterly line of Villa Lots 22 to 32 inclusive to the northeasterly line of David Place; thence southeasterly on a direct line to the most northerly corner of Lot 10, Block A, Resubdivision of Villa Lots 1 to 11, Normal Height\$; thence southwesterly on the northwesterly line of said Lot 10 to its intersection with the southeasterly line of Waverly Street; thence in a southwesterly, westerly and northwesterly direction to the most westerly corner of Lot 7, Block A, Resubdivision of Villa Lots 1 to 11 NormalHeights; thence southeasterly on the southwesterly line of said Lot 7 to the most northerly corner of Lot 6, Block A, Resubdivision of Villa Lots 1 to 11, Normal Heights; thence southwesterly along the northwesterly line of said Lot 6 to the most westerly corner of said Lot 6; thence southeasterly along the southwesterly line of Lot 6, Block A, Re-subdivision of Villa Lots 1 to 11, Normal Heights to the most southerly corner of said lot; thence northeasterly on a direct line to the most westerly corner of Lot 12, Block 32, Normal Heights; thence easterly along the southerly line of said Lot 12, to its intersection with the easterly line of said Lot 12; thence northerly along the easterly line of said Lot 12 to its intersection with the southerly line of the east and west alley in Block 32, Normal Heights; thence northeasterly on a direct line to its intersection with the westerly line of the north and south alley in said Block 32; thence northerly along the westerly line of the alley in said Block 32 to its intersection with the southerly line of Jefferson Avenue; thence northwesterly on a direct line to the southeasterly corner of Lot 10, Block 13, Normal Heights; thence northerly along the easterly line of said Lot 10 to its intersection with the southerly line of the east and west alley in said Block 13; thence northeasterly on a direct line to he westerly line of the north and south alley in said Block 13; thence northerly along the westerly line of the north and south alley in said Block 13 to its intersection with the southerly line of McKinley Avenue; thence northeasterly on a direct line to the southwest corner of Lot 28, Block 12, Normal Heights; thence easterly along the southerly line of said Lot 28 and the northerly line of McKinley Avenue to the southeasterly corner of Lot 20, Block 12, Normal Heights; thence northerly along the easterly line of said Lot 20 to the point or place of beginning; excepting from the above all of Lot 6, Block A and Lot 12, Block 32, both in Normal Heights, in the City of San Diego; Be, and the same is hereby incorporated in "A" Zone, as said zone is described, de-fined and bounded by Ordinance No. 8924 of the ordinances of the City of San Diego, entitled, 'An Ordinance providing for the creation in the City of San Diego, California, of five zones, consisting of various districts, and prescribing the classes of buildings, structures and improvements in said several zones, and the use the reof, defining the terms used herein, and prescribing the penalty for the violation hereof," approved January 23, 1923, and amendments thereto. Section 2. From and after the date of the taking effect of this ordinance no building, structure or improvement shall be erected, constructed, established; altered or enlarged in the territory hereinabove described in Section One of this ordinance which is designed, a arranged or intended to be occupied or used for any purpose other than a single family dwell ing, together with the usual accessories, save and except a duplex dwelling with the appearance of a single family dwelling, located on the same lot or parcel of land, including a private garage containing space for not more than four (4) automobiles; provided that's only one such family dwelling house, or one duplex dwelling house with the appearance of a single family dwelling, shall be erected, constructed, established, altered or enlarged upon any one lot or parcel of land, which said lot or parcel of land shall be not less than forty (40) feet in width, other provisions of said ordinance No. 8924, as amended, to the contrary notwithstanting; and provided that the above provisions pertaining to the minimum width of lots in said 'A Zone shall not apply to any lot officially recorded in a map or plat in the Office of the County Recorder of San Diego County prior to the date of the adoption of said ordinance

No. 8924; provided, further, however, that no such single family dwelling or one duplex dwelling house with the appearance of a single family dwelling shall be erected, constructed, established, altered, or enlarged upon any portion or portions of such recorded lotoor lots as shown upon any official map or plat recorded in the Office of the County Recorder of San Diego County unless such portions of such lot or lots shall be not less than forty (40) feet in width; provided, further, that the provisions of said Ordinance No. 8924 and amendments pertaining to the minimum width and depth of lots in A Zone shall not apply if the Planning Commission is satisfied that the public welfare will be subserved by said exception, and such recommendation meets with the approval of the Common Council. Section 3. This ordinance shall take effect and be in force on the thirty-first day from and after its passage and approval. Passed and adopted by the Common Council of the City of San Diego, California, this 3rd day of January, 1927, by the following vote, to-wit: AYES-Councilmen Bruschi, Heilbron, Held, Maire and Stewart NOES - None ABSENT -None and signed in open session thereof by the President of said Common Council, this 3rd day of January, 1927. JOHN L. BACON President of the Common Council of the City of San Diego, California. I HEREBY CERTIFY that the foregoing ordinance was by a two-thirds vote of all the members of the said Common Council, present, put on its final passage at its first reading, this 3rd day of January, 1927. ALLEN H. WRIGHT City Clerk of the City of San Diego, California, and Ex-officio Clerk of the Common Council of the said City of San Diego. (SEAL) By FRED W. SICK Deputy. I HEREBY APPROVE the foregoing ordinance this 5th day of Jan. 1927. JOHN L. BACON (SEAL) Attest:; Mayor of the City of San Diego, California. ALIEN H. WRIGHT City Clerk of the City of San Diego, California. By FRED W. SICK De puty. ORDINANCE NO. 10839 AN ORDINANCE INCORPORATING CERTAIN TERRITORY IN THE CITY OF SAN DIEGO, CALIFORNIA, INTO "B" ZONE, AS DEFINED BY ORDINANCE NO. 8924 OF THE ORDINANCES OF SAID CITY. FOR THAT WHEREAS, petitions have been filed with the Common Council of The City of San Diego, as contained in Document No. 195506 and Document No. 196530, asking that certain territory in The City of San Diego be incorporated in B Zone, as such zone is defined in Ordinance No. 8924 of the ordinances of said City and amendments thereto; and WHEREAS, pursuant to the terms of said ordinance said petitions were referred th the City Planning Commission, which said Commission fixed and determined a time and place for hearing the said petitions; and WHEREAS, after due notice duly and regularly given a hearing was duly held at said time and place, and all persons interested were given an opertunity to appear and be heard before said Planning Commission; and WHEREAS, said Planning Commission having duly considered said applications to zone said property in accordance with the terms and provisions of said Ordinance No. 8924 as amended, and having recommended to the Common Council that said petitions be granted; and WHEREAS, said Common Council being of the opinion that the best interests of the people of The City of San Diego will be subserved by adopting said recommendation, NOW, THEREFORE, BE IT ORDAINED, By the Common Council of The City of San Diego, as follows: Section 1. That certain territory situated in the City of San Diego, California, and more particularly described as follows, to-wit: Beginning at the point of intersection of the northwesterly line of Nutmeg Street with the northeasterly line of Columbia Street; thence northwesterly along the northeasterly line of Columbia Street to the southeasterly line of Redwood Street; thence northeasterly along the southeasterly line of Redwood Street to the southwesterly line of Horton Avenue; thence southeasterly along the southwesterly line of Horton Avenue to the northwesterly line of Palm Street; thence southwesterly along the northwesterly line of Palm Street to the south

180

westerly line of Union Street; thence southeasterly along the southwesterly line of Uninn Street to the northwesterly line of Reynard Way; thence southwesterly along the northwesterly line of Reynard Way to the northwesterly line of Nutmeg Street; thence southwesterly, westerly and southwesterly along the northwesterly, northerly and northwesterly line of Nutmeg Street to the place of beginning; and also

Beginning at a point on the easterly line of 27th Street, distant 100 feet southerly from the southerly line of E Street; thence easterly on a line parallel to and distant 100 feet southerly from the southerly line of E Street to the westerly line of 28th Street; thence northerly along the westerly line of 28th Street to the northeasterly corner of Lot 18, Block 1, Karrle Addition; thence westerly in a direct line to the northwesterly corner of Lot 7, Block 1, Karrle Addition, said corner being on the easterly line of 27th Street; thence southerly along the easterly line of 27th Street to the place of beginning;

Be, and the same is hereby incorporated in "B" Zone as said zone is described, defined and bounded by Ordinance No. 8924 of the ordinances of The City of San Diego, entitled, "An Ordinance providing for the creation in The City of San Diego? California, of five zones, consisting of various districts, and prescribing the classes of buildings, structures and improvements in said several zones, and the use thereof, defining the terms used herein, and prescribing the penalty for the violation hereof," approved January 23, 1923, and amendments the reto.

Section 2. From and after the date of the taking effect of this ordinance no building, structure or improvement shall be erected, constructed, established, altered or enlarged in the territory hereinabove described in Section One of this ordinance which is designed, arragned or intended to be occupied or used for any purpose other than dwellings, tenements, hotels, lodging or boarding houses, churches, private clubs, public or semi-public institutions of an educational, philanthropic or eleemosynary nature, railroad passenger stations and the usual accessories located on the same lot or parcel of land with any of said buildings, including the office of a physician, dentist or other person authorized by law to practice medicine, and including private garages containing necessary and convenient spaces for automobiles.

Section 3. This ordinance shall take effect and be in force on the thirty-first day from and after its passage and approval. Passed and adopted by the Common Council of the City of San Diego, California, this 3rd day of January, 1927, by the following vote, to-wit: AYES-Councilmen Bruschi, Heilbron, Held, Maire and Stewert NOES- None ABSENT - None and signed in open session thereof by the President of said Common Council, this 3rd day of January, 1927. JOHN L. BACON President of the Common Council of the City of San Diego, California. I HEREBY CERTIFY that the foregoing ordinance was by a two-thirds vote of all the members of the said Common Council, present, put on its final passage at its first reading, this 3rd day of January, 1927. ALLEN H., WRIGHT City Clerk of the City of San Diego, California, and Ex-officio Clerk of the Common Council of the said City of San Diego. (SEAL) By FRED W. SICK Deputy. I HEREBY APPROVE the foregoing ordinance this 5th day of Jan 1927 JOHN L. BACON (SEAL) Attest: Mayor of the City. of San Diego, California. ALLEN H. WRIGHT City Clerk of the City of San Diego, California. ByFRED W. SICK Deputy. ORDINANCE NO. 10840 AN ORDINANCE INCORPORATING CERTAIN TERRITORY IN THE CITY OF SAN DIEGO, CALIFORNIA, INTO "B" ZONE, AS DE-FINED BY ORDINANCE NO. 8924 OF THE ORDINANCES OF SAID CITY. FOR THAT WHEREAS, a petition has been filed with the Common Council of The City of San Diego, as contained in Document No. 194899, asking that certain territory in The City of

181

San Diego be incorporated in B Zone, as such zone is defined in Ordinance No. 8924 of the ordinances of said City and amendments theretop and WHEREAS, pursuant to the terms of said ordinance said petition was referredition the City Planning Commission, which said Commission fixed and determined a time and place for

hearing the said petition; and WHEREAS, after due notice duly and regularly given hashearing was duly held at said time and place, and all persons interested were given an opportunity to appear and be heard before said Planning Commission; and

WHEREAS, said Planning Commission having duly considered said application to zone said property in accordance with the terms and provisions of said Ordinance No. 8924 as amended, and having recommended to the Common Council that said petition be granted; and

WHEREAS, said Common Council being of the opinion that the best interests of the people of The City of San'Diego will be subserved by adopting said recommendation, NOW, THEREFORE,

BE IT ORDAINED, By the Common Council of The City of San Diego, as follows: Section 1. That certain territory situated in the City of San Diego, California, and more particularly described as follows, to -wit;

Beginning at the point of intersection of the easterly line of 1st Street with the southerly line of Robinson Avenue; thence easterly along the southerly line of Robinson Avenue to a point distant 150 feet easterly from the easterly line of Third Street; thence southerly along a line parallel to and distant 150 feet easterly from the easterly line of Third Street to the northerly line of Brookes Avenue; thence easterly along the northerly line of Brookes Avenue to 'a point distant 135 feet easterly from the easterly line of Fourth Street; thence southerly along a line parallel to and distant 135 feet easterly from the easterly line of Fourth Street to the northerly line of Walnut Avenue; thence south easterly in a direct line to a point on the southerly line of Walnut Avenue, distant 100 feet easterly from the easterly line of Fourth Street; thence southerly along a line parallel to and distant 100 feet easterly from the easterly line of Fourth Street to an intersection with a line parallel to and distant 150 feet southerly from the southerly line of Thorn Street; thence westerly on a line parallel to and distant 150 feet southerly from the southerly line of Thorn Street to the easterly line of First Street; thence northerly along the easterly line of First Street to the southerly line of Walnut Avenue; thence northeasterly in a direct line to the point of intersection of the northerly line of ^Walnut Avenue with the easterly line of

First Street; thence northerly along the easterly line of First Street to the place of beginning;

Be, and the same is hereby incorporated in "B" Zone as said zone is described, defined and bounded by Ordinance No. 8924 of the ordinances of The City of San Diego, entitled, "An Ordinance providing for the creation in The City of San Diego, California, of five zones, consisting of various districts, and prescribing the classes of buildings, structures and improvements in said several zones, and the use thereof, defining the terms used herein, and prescribing the penalty for the violation hereof," approved January 23, 1923, and amendments thereto. Section 2. From and after the date of the taking effect of this ordinance no building,

structure or improvement shall be erected, constructed, established, altered or enlarged in the territory hereinabove described in Section One of this ordinance which is designed, arranged or intended to be occupied or used for any purpose other than dwellings, tenements, hotels, lodging or boarding houses, churches, private clubs, public or semi-public institutions of an educational, philanthropic or eleemosynary nature, railroad passenger stations and the usual accessories located on the same lot or parcel of land. with any of said buildings, including the office of a physician, dentist or other person authorized by law to practice medicine, and including private garages containing necessary and convenient spaces for automobiles. Section 3. This ordinance shall take effect and be in force on the thirty-first day

from and after its passage and approval.

Passed and adopted by the Common Council of the City of San Diego, California, this Brd day of January 1927, by the following vote, to-wit: AYES-Councilmen Bruschi, Heilbron, Held, Maire and Stewart

NOES-None

ABSENT-None

and signed in open session thereof by the President of said Common Council, this 3rd day of January 1927. JOHN L. BACON

President of the Common Council of the City of San Diego, California,

I HEREBY CERTIFY that the foregoing ordinance was by a two-thirds vote of all the members of the said Common Council, present, put on its final passage at its first reading, this 3rd day of January 1927.

ALLEN H. WRIGHT City Clerk of the City of San Diego, California; and Ex-officio Clerk of the Common Council of the said City of San Diego. By FRED W. SICK

Deputy.

I HEREBY APPROVE the foregoing ordinance this 5th day of Jan 1927. JOHN L. BACON

(SEAL) Attest: Mayor of the City of San Diego, California. ALLEN H. WRIGHT-

City Clerk of the City of San Diego, California. By FRED W. SICK

Deputy.

ORDINANCE NO. 10841

AN ORDINANCE APPROPRIATING THE SUM OF \$120.00 FROM THE PURCHASE, STORE AND WAREHOUSE FUND, FOR THE PURPOSE OF PROVIDING AN AUTOMOBILE ALLOWANCE FOR THE CITY PRINTER FOR THE YEAR 1927.

BE IT ORDAINED By the Common Council of The City of San Diego, as follows: Section 1. That the sum of one hundred twenty dollars (\$120.00) be, and the same is hereby set aside and appropriated out of Item 119, Series R, Purchase, Store and Warehouse Fund, as provided by Ordinance No. 10781 of the ordinances of The City of San Diego, for the purpose only and exclusively of providing an automobile allowance of ten dollars (\$10.00) per month for the City Printer.

Section 2. This ordinance shall take effect and be in force on the thirty-first day from and after its passage and approval.

AUDITOR'S CERTIFICATE. I HEREBY CERTIFY that the appropriation made, or indebtedness incurred, by reason of the provisions of the annexed ordinance, can be made or incurred without the violation of any of **the** provisions of the Charter of the City of San Diego, California.

Dated 1-3-1927

H. L. MOODY

Auditor of the City of San Diego, California. Passed and adopted by the Common Council of the City of San Diego, California, this 3rd day of January 1927, by the following vote, to-wit: AYES-Councilmen Bruschi, Heilbron, Held, Maire and Stewart. NOES-None

ABSENT -None

(SEAL)

182

(SEAL)

and signed in open session thereof by the President of said Common Council, this 3rd day of January 1927.

JOHN L. BACON

President of the Common Council of the City of San Diego, California. I HEREBY CERTIFY that the foregoing ordinance was by a two-thirds vote of all the members of the said Common Council, present, put on its final passage at its first reading, this 3rd day of January 1927.

ALLEN H. WRIGHT

City Clerk of the City of San Diego, California, and Ex-officio Clerk of the Common Council of the said City of San Diego. By FRED W. SICK

I HEREBY APPROVE the foregoing ordinance this 5th day of Jan 1927. JOHN, L. BACON

(SEAL) Attest: Mayor of the City of San Diego, California. ALLEN H. WRIGHT

City Clerk of the City of San Diego, California. By FRED W. SICK

Deputy.

O R D I N A N C E NO. 10842 AN ORDINANCE AUTHORIZING THE PURCHASE IN THE OPEN MARKET WITHOUT ADVERTISING FOR BIDS, OF TWO OAKLAND TOURING CARS FOR THE USE OF THE POLICE DEPARTMENT.

AND APPROPRIATING THE SUM OF \$1990,00 FROM THE POLICE DEPARTMENT FUND IN PAYMENT THE REOF.

BE IF ORDAINED By the Common Council of The City of San Diego, as follows: Section 1. That the Superintendent of the Purchasing Department of The City of San Diego be, and he is hereby authorized and directed to purchase in the open market, without advertising for bids, two Oakland touring cars for the use of the Police Department of said City. Section 2. That the sum of nineteen hundred ninety dollars (\$1990.00), or so much thereof as may be necessary, be, and the same is hereby set aside and appropriated out of Item 92 (New Autos), Series B, Police Department Fund, as provided by Ordinance No. 10781 of the ordinances of said City, in payment of said automobiles, the purchase of which is hereinabove authorized. Section 3. This ordinance shall take effect and be in force on the thirty-first day from and after its passage and approval. AUDITOR'S CERTIFICATE. I HEREBY CERTIFY that the appropriation made, or indebtedness incurred, by reason of the provisions of the annexed ordinance, can be made or incurred without the violation of any of the provisions of the Charter of the City of San Diego, California. Dated Jany 3 1927 H. L. MOODY Auditor of the City of San Diego, California. By C. K. STOUR Chief Deputy Passed and adopted by the Common Council of the City of San Diego, California, this 3rd day of January 1927, by the following vote, to-wit: AYES-Councilmen Bruschi, Heilbron, Held, Maire and Stewart.

NOES- None ABSENT- None

Âη.

د. د بازه د

~⁴`{

. . .

.

. .

and signed in open session thereof by the President of said Common Council, this 3rd day of January 1927.

JOHN L. BACON President of the Common Council of the City of San Diego, California. I HEREBY CERTIFY that the foregoing ordinance was by a two-thirds vote of all the members of the said Common Council, present, put on its final passage at its first reading, this 3rd day of January 1927.

ALLEN H. WRIGHT

(SEAL)

City Clerk of the City of San Diego, California, and Ex-officio Clerk of the Common Council of the said City of San Diego.

183

By FRED W. SICK

Deputy. I HEREBY APPROVE THE foregoing ordinance this 5th day of Jan 1927. JOHN L. BACON

(SEAL) Attest: Mayor of the City of San Diego, California. ALLEN H. WRIGHT City Clark of the City of San Diego, California.

City Clerk of the City of San Diego, California. By FRED W. SICK

Deputy.

O R D I N A N C E NO. 10843 AN ORDINANCE AUTHORIZING SUPERIMTENDENT OF PURCHASING

DEPARTMENT TO CONTRACT IN THE OPEN MARKET, WITHOUT AD-VERTISING FOR BIDS, FOR THE REPATR OF THE SEWER OUTFALL. AT LA JOLLA.

BE IT ORDAINED, By the Common Council of the City of San Diego, as follows: Section 1. That the Superintendent of the Purchasing Department of said City be, and he is hereby authorized and directed to contract in the open market, without advertising for bids, for the **repair** of the sewer out-fall at La Jolla, in the City of San Diego. Section 2. This ordinance shall take effect and be in force on the thirty-first day

from and after its passage and approval.

AUDITOR'S CERTIFICATE. I HEREBY CERTIFY that the appropriation made, or indebtedness incurred, by reason of the provisions of the annexed ordinance, can be made or incurred without the violation of any of the provisions of the Charter of the City of San Diego, California. Dated January 3 1926

> H. L. MOODY Auditor of the City of San Diego, California By C. K. STOUT,

Chief Deputy.

Passed and adopted by the Common Council of the City of San Diego, California, this 3rd day of January 1927, by the fullowing vote, to-wit: AYES- Councilmen Bruschi, Heilbron, Held, Maire and Stewart NOES- None

ABSENT - None

and signed in open session thereof by the Presidnet of said Common Council, this 3rd day of January 1927.

JOHN L. BACON

President of the Common Council of the City of San Diego, California. I HEREBY CERTIFY that the foregoing ordinance was by a two-thirds vote of all the members of the said Common Council, present, put on its final passage at its first reading, this 3rd day of January 1927.

ALLEN H. WRIGHT City Clerk of the City of San Diego, California, and Ex-officio (SEAL) Clerk of the Common Council of the Said City of San Diego. By FRED W. SICK Deputy

I HEREBY APPROVE the foregoing ordinance this 5th day of Jan 1927. JOHN L. BACON

(SEAL) Attest: Mayor of the City of San Diego, California.

ALLEN H. WRIGHT City Clerk of the City of San Diego, California. By FRED W. SICK

Deputy.

O R D I N A N C E NO. 10844

AN ORDINANCE AUTHORIZING THE PURCHASE IN THE OPEN MARKET, WITHOUT ADVERTISING FOR BIDS, OF ONE SIX-CYLINDER, SEAGRAVE TRIPLE COMBINATION CHEMICAL, HOSE AND PUMPING ENGINE, AND ONE SIX-CYLINDER SEAGRAVE MOTOR AND CLUTCH, COMPLETE, AND APPRO-PRIATING THE SUM OF \$17,050.00 FROM THE ITEM §3-FIRE DEPARTMENT FUND IN PAYMENT THEREOF.

BE IT ORDAINED By the Common Countil of The City of San Diego, as follows:

Section 1. Thay the Superintendent of the Purchasing Department of the City of San Diego be, and he is hereby authorized and directed to purchase in the open market, without advertising for bids:

1 - 6 cylinder, 1000 G.P.M. Seagrave Triple Combination Chemical, Hose and Pumping Engine, and

1 - 6 cylinder Seagrave Motor and Clutch, complete. for the use of the Fire Department of said City.

Section 2. That the sum of seventeen thousand fifty dollars (\$17,050.00), or so much thereof as may be necessary, be, and the same is hereby set aside and appropriated out of the Fire Department Fund - Item 93, Series A, - as provided by Ordinance No. 10781 of the ordinances of said City, in payment of said combination chemical, hose and pumping engine, and said motor and clutch, the purchase of which is hereinabove authorized.

Section 3. This ordinance shall take effect and be in force on the thirty-first day from and after its passage and approval. AUDITOR'S CERTIFICATE. I HEREBY CERTIFY that the appropriation made, or indebtedness

AUDITOR'S CERTIFICATE. I HEREBY CERTIFY that the appropriation made, or indebtedness incurred, by reason of the provisions of the annexed ordinance, can be made or incurred without the violation of any of the provisions of the Charter of the City of San Diego, California. Dated January 3 1927

Auditor of the City of San Diego, California.

H. L. MOODY

- a 4. * }

By C. K. STOUT

Chief Deputy .. Passed and adopted by the Common Council of the City of San Diego, California, this 3rd day of January 1927, by the following vote, to-wit: AYES-Councilmen Bruschi, Heilbron, Held, Maire and Stewart NOES-None ABSENT None and signed in open session thereof by the President of said Common Council, this 3rd day of January 1927. JOHN L. BACON President of the Common Council of the City of San Diego, California. I HEREBY CERTIFY that the foregoing ordinance was by a two-thirds vote of all the members of the said Common Council, present, put on its final passage at its first reading, this 3rd day of January 1927. ALLEN H. WRIGHT City Clerk of the City of San Diego, California, and Ex-officio Clerk of the Common Council of the Said City of San Diego. (SEAL)

By FRED W. SICK

De put y.

I HEREBY APPROVE the foregoing ordinance this 5th day of Jan 1927. JOHN L. BACON

(SEAL) Attest: Mayor of the City of San Diego, California.

City Clerk of the City of San Diego, California. By FRED W. SICK

Deputy.

I HEREBY CERFIFY, that the above and foregoing is a full, true and correct copy of Ordinances, Nos. 10838, 10839, 10840, 10841, 10842, 10843 of ordinances of the City of San Diego, California, as adopted by the Common Council of said City on the 3rd day of January, 1927 and approved by the Mayor of said City on the 5th day of January, 1927. Also Ordinance No. 10844 adopted by the Common Council of said City Office 3rd day of January, 1927, and approved by the Mayor of said City ion the 5th day of January, 29.27. Also

Do 12 /. ALIEN H. WRIGHT City Clerk of the City of San Diego, California. we put v.

O R D I N A N C É NO. 10845 AN ORDINANCE ESTABLISHING THE GRADES OF THE FOLLOWING STREETS IN THE CITY OF SAM DIEGO, CALIFORNIA. 1. EL CERRITO DRIVE BETWEEN THE SOUTH LINE OF ADAMS AVENUE AND THE NORTHERLY LINE OF EL CAJON AVENUE. 2. 58TH STREET BETWEEN THE SOUTH LINE OF MADISON AVENUE AND THE NORTHERLY LINE OF EL CAJON AVENUE. 3. ASHBY STREET BETWEEN THE SOUTH LINE OF ADAMS AVENUE AND THS SOUTHERLY TERMINALION IN MADISON AVENUE AND THS SOUTHERLY TERMINALION IN MADISON AVENUE AND ALICE STREET.

4. ALICE STREEP BETWEEN THE SOUTH LINE OF ADAMS AVENUE AND THE NORTHERLY LINE OF EL CAJON AVENUE. 5. 59TH STREET BEFWEEN THE SOUTH LINE OF ADAMS -AVENUE AND THE NORTHERLY LINE OF EL CAJON AVENUE. 6. ESTHER STREET BETWEEN THE SOUTH LINE OF ADAMS AVENUE AND THE NORTHERLY LINE OF EL CAJON AVENUE. 7. 60TH STREET BETWEEN THE NORTH LINE OF ADAMS AVENUE AND THE NORTHERLY LINE OF EL CAJON AVENUE. 8. MADISON AVENUE BETWEEN THE WEST LINE OF EL CERRIPO DRIVE AND THE WEST LINE OF ESTHER STREET. 9. EL CAJON AVENUE BETWEEN THE SOUTHERLY PROLONGA-TION OF THE WEST LINE OF EL CERRIPO DRIVE AND THE SOUTHERLY PROLONGATION OF THE EAST LINE OF 60TH STREET. 10. ADAMS AVENUE BETWEEN THE WEST LINE OF EL CERRITO D DRIVE PRODUCED NORTHERLY AND A LINE DRAWN BARALLEL TO AND DISTANF 150 FEET EAST OF THE NORTHERLY PROLONG-ATION OF THE EAST LINE OF EL CERRITO DRIVE. 11. ADAMS AVENUE BETWEEN THE NORTHEASTERLY PROLONGA

TION OF THE NORTHWESTERLY LINE OF ASHBY STREET AND THE NORTHEASTERLY PROLONGATION OF THE SOUTHEASTERLY LINE OF ASHBY STREET.

Be it Ordained, by the Common Council of the City of San Diego, California, as follows:

Section 1. That the grade of El Cerrito Drive, in the City of San Diego, California between the south line of Adams Avenue and the northerly line of El Cajon Avenue, be and the same is hereby established as follows:

At the intersection of the west line of El Cerrito Drive and the south line of Adams Avenue, establish the grade at 456.00 feet; at the intersection of the easterly line of El Cerrito Drive and the south line of Adams Avenue, at 455.50 feet.

At a point on the east line of El Cerrito Drive distant 25 feet southerly at right angles from the south line of Adams Avenue, establish the grade at 456.33 feet. At a point on the west line of El Cerrito Drive distant 150 feet south from the south line of Adams Avenue, establish the grade at 458.00 feet.

At a point on the east line of El Cerrito Drive at right angles to the west line of El Cerrito Drive from the last named point, at 458.00 feet.

At the intersection of El Cerrito Drive with Madison Avenue, at the northwest corner, establish the grade at 459.50 feet; at the northeast corner at 460.00 feet; at the southeast corner, at 460.50 feet; at the southwest corner, at 460.00 feet.

At a point on the west line of El. Cerrito Drive distant 240 feet south of the south line of Madison Avenue, establish the grade at 463.50 feet; at a point on the west line of El Cerrito Drive distant 220 feet south of the last named point, at 464.00 feet; at a point on the west line of El Cerrito Drive distant 100 feet south of the last named point, at 463.50 feet; at a point on the west line of El Cerrito Drive distant 170 feet south of the last named point, at 461.00 feet.

At a point on the east line of El Cerrito Drive distant 240 feet south of the south line of Madison establish the grade at 464.00 feet at a point on the east line of El Cerrito

8

Drive distant 120 feet south of the last named point, at 464.50 feet; at a point on the east line of El Cerrito Drive distant 100 feet south of the last named point, at 464.00 feet; at a point on the east line of El Cerrito Drive distant 170 feet south from the last named point, at 461.50 feet; at a point on the east line of El Cerrito Drive distant 60.75 feet south of the last named point, at 459.50 feet.

185

1.

At the intersection of the easterly line of El Cerrito Drive and the northerly line of El Cajon Avenue, establish the grade at 462.42 feet; at the intersection of the west line of El Cerrito Drive and the northerly line of El Cajon Avenue, at 457.65 feet.

Section 2. That the grade of 58th Street, in the City of San Diego, California, between the south line of Madison Avenue and the northerly line of El Cajon Avenue, be, and the same is hereby established as follows;

At the intersection of the west line of 58th Street and the south line of Madison Avenue, establish the grade at 462.00 feet; at the intersection of the east line of 58th Street and the south line of Madison Avenue, at 461.50 feet.

At a point on the east line of 58th Street distant 90 feet south of the south line of Madison Avenue, at 466.00 feet; at a point on the east line of 58th Street distant 160 feet south of the last named point, at 469.50 feet; at a point on the east line of 58th Street distant 200 feet south of the last named point, at 472.00 feet; at a point on the east line of 58th Street distant 103.77 feet south of the last named point, at 472.80 feet; at a point on the east line of 58th Street distant 90.98 feet south of the last named point at 473.50 feet.

At the intersection of the easterly line of 58th Street and the northerly line of El Cajon Avenue, establish the grade at 474.400 feet.

At a point on the west line of 58th Street distant 90 feet south of the south line of Madison Avenue establish the grade at 466.00 feet; at a point on the west line of 58th Street distant 160 feet south of the last named point, at 469.50 feet; at a point on the west line of 58th Street distant 200 feet south of the last named point, at 471.50 feet; at a point on the west line of 58th Street distant 107.88 feet south of the last named point, at 472.30 feet; at a point on the west line of 58th Street distant 95 feet south of the last named point, at 473.00 feet.

At the intersection of the westerly line of 58th Street and the northerly line of El Cajon Avenue establish the grade at 472.80 feet; at the intersection of the easterly line of 58th Street and the northerly line of El Cajon Avenue, at 474.40 feet.

Section 3. That the grade of Ashby Street; in the City of San Diego, California, between the south line of Adams Avenue and the northerly line of El Cajon Avenue, be, and the same is hereby established as follows:

At the intersection of the northwesterly line of Ashby Street and the south line of Adams Avenue, establish the grade at 399.00 feet; at the intersection of the southeasterly line of Ashby Street and the south line of Adams Avenue, at 398.00 feet.

At a point on the east line of Ashby Street distant 164.21 feet southwesterly from the south line of Adems Avenue, establish the grade at 405.58 feet; at a point on the east line of Ashby Street distant 20 feet southwesterly from the last named point, at 406.65 feet; at a point on the easterly line of Ashby Street distant 20 feet southwesterly from the last named point, at 408.00 feet; at a point on the easterly line of Ashby Street distant 238.45 feet southerly from the last named point, at 426.00 feet; at a point on the easterly line of Ashby Street distant 20 feet southerly from the last named point, at 427.65 feet; at a point on the easterly line of Ashby Street distant 20 feet southeasterly from the last named point, at 429.59 feet; at a point on the easterly line of Ashby Street distant 123.47 feet southeasterly from the last named point, at 442.50 feet.

At the intersection of the northeasterly line of Ashby Street and the west line of Alice Street, establish the grade at 445.90 feet.

At a point on the westerly line of Ashby Street distant 165.82 feet southerly from the south line of Adams Avenue, establish the grade at 407.50 feet; at a point on the westerly line of Ashby Street distant 314.13 feet southerly from the last named point, at 425.36 feet; at a point on the westerly line of Ashby Street distant 20 feet southerly from the last named point, at 426.80 feet; at a point on the westerly line of Ashby Street distant 20 feet southerly from the last named point, at 428.84 feet; at a point on the westerly line of Ashby Street distant 138.10 feet southerly from the last named point, at 445.00 feet.

At the intersection of the westerly line of Ashby Street and the north line of Madison Avenue, establish the grade at 449.55 feet.

Section 4. That the grade of Alice Street, in the City of San Diego, California, betweenthe south line of Adams Avenue and the northerly line of El Cajon Avenue, be, and the same is hereby established as follows:

At the intersection of the south line of Adams Avenue and the west line of Alice Street, establish the grade at 444.00 feet; at the intersection of the south line of Adams Avenue and the east line of Alice Street, at 444.50 feet;

At a point on the east line of Alice Street distant 230.00 feet south of the south line of Adams Avenue, establish the grade at 456.15 feet; at a point on the east line of Alice Street distant 20 feet south of the last named point, at 457.00 feet; at a point on the east line of Alice Street distant 20 feet south of the last named point, at 457.60 feet; at a point on the east line of Alice Street distant 20 feet south of the last named point, at 457.96 feet; at a point on the east line of Alice Street distant 20 feet south of the last named point, at 458.07 feet; at a point on the east line of Alice Street distant 20 feet south of the last named point, at 457.94 feet; at a point on the east line of Alice Street distant 20 feet south of the last named point, at 457.56 feet; at a point on the east line of Alice Street distant 20 feet south of the last named point, at 456.95 feet; at a point on the east line of Alice Street distant 20 feet south of the last named point, at 456.08 feet; at a point on the east line of Alice Street distant 20 feet south of the last named point, at 454.97 feet; at a point on the east line of Alice Street distant 20 feet south of the last named point, at 453.62 feet; at a point on the east line of Alice Street distant 70 feet south of the last named point, at 448.50 feet; at a point on the east line of Alice Street distant 20 feet south of the last named point, at 447.30 feet; at a point on the east line of Alice Street distant 20 feet south of the last named point, at 446.60 feet; at a point on the east line of Alice Street distant 20 feet south of the last named point, at 446.30 feet; at a point on the east line of Alice Street distant 20 feet south of the last named point, at 446.40 feet. At the intersection of the east line of Alice Street and the north line of Madison

Avenue, establish the grade at 446.90 feet.

· · · · ·

At a point on the west line of Alice Street distant 230 feet south of the south line of Adams Avenue, establish the grade at 455.85 feet; at a point on the west line of Alice Street distant 20 feet south of the last named point, at 456.75 feet; at a point on the west line of Alice Street distant 20 feet south of the last named point, at 457.36 feet; at a point on the west line of Alice Street distant 20 feet south of the last named point, at 457.75 feet; at a point on the west line of Alice Street distant 20 feet south of the last named point, at 457.85 feet; at at point on the west line of Alice Street distant 20 feet south of the last named point, at 457.69 feet; at a point on the west line of Alice Street distant 20 feet south of the last named point, at 457.69 feet; at a point on the west line of Alice Street distant 20 feet south of the last named point, at 457.69 feet; at a point on the west line of Alice Street distant 20 feet south of the last named point, at 457.26 feet; at a point on the west line of Alice Street distant

Street distant 20 feet south of the last named point, at 456.57 feet; at a point on the west line of Alice Street distant 20 feet south of the last named point at 455.61 feet; at a point on the west line of Alice Street distant 20 feet south of the last named point, at 454.39 feet; at a point on the west line of Alice Street distant 20 feet south of the last named point, at 452.90 feet; at a point on the west line of Alice Street distant 70 feet south of the last named point, at 447.30 feet; at a point on the west line of Alice Street distant 21.20 feet south of the last named point, at 445.90 feet.

At the intersection of the west line of Alice Street and the northeasterly line of Ashby Street, at 445.90 feet.

At a point on the southerly prolongation of the westerly line of Alice Street distant 540.0 feet south of the south line of Adams Avenue, establish the grade at 444.40 feet; at a point on the southerly prolongation of the west line of Alice Street distant 20 feet south of the last named point, at 444.20 feet; at a point on the southerly prolongation of the west line of Alice Street distant 20 feet south of the last named point, at 444.60 feet.

At the intersection of the southerly prolongation of the west line of Alice Street with the easterly production of the north line of Madison Avenue, establish the grade at 445.30 feet; at the intersection of the east line of Alice Street with the south line of Madison Avenue, at 448.99 feet; at the intersection of the west line of Alice Street with the south line of Madison Avenue, at 448.00 feet;

At a point on the east line of Alice Street distant 70 feet south of the south line of Madison Avenue, establish the grade at 456.08 feet; at a point on the east line of Alice Street distant 20 feet south of the last named point, at 458.27 feet; at a point on the east line of Alice Street distant 20 feet south of the last named point, at 460.23 feet; at a point on the east line of Alice Street distant 20 feet south of the last named point, at 461.94 feet; at a point on the east line of Alice Street distant 20 feet south of the last named point, at 463.43 feet; at a point on the east line of Alice Street distant 20 feet south of the last named point, at 464.69 feet; at a point on the east line of Alice Street distant 20 feet south of the last named point, at 465.70 feet; at a point on the east line of Alice Street distant 40 feet south of the last named point, at 467.50 feet; at a point on the east line of Alice Street distant 20 feet south of the last named point, at 468.34 feet; at a point on the east line of Alice Street distant 20 feet south of the last named point, at 469.08 feet; at a point on the east line of Alice Street distant 20 feet south of the last named point, at 469.70 feet; at a point on the east line of Alice Street distant 20 feet south of the last named point, at 470.22 feet; at a point on the east line of Alice Street distant 20 feet south of the last named point, at 470.62 feet; at a point on the east line of Alice Street distant 86.03 feet south of the last named point, at 472.38 feet; at a point on the east line of Alice Street distant 81.76 feet south of the last named point, at 473.49 feet.

At the intersection of the easterly line of Alice Street and the northerly line of El Cajon Avenue, establish the grade at 473.08 feet. At a point on the west line of Alice Street distant 70 feet south of the south line

At a point on the west line of Alice Street distant 70 feet south of the south line of Madison Avenue, establish the grade at 456.08 feet; at a point on the west line of Alice Street distant 20 feet south of the last named point, at 458.27 feet; at a point on the west line of Alice Street distant 20 feet south of the last named point, at 460.23 feet; at a point on the west line of Alice Street distant 20 feet south of the last named point, at 461.94 feet; at a point on the west line of Alice Street distant 20 feet south of the last named point; at 463.43 feet; at a point on the west line of Alice Street distant 20 feet south of the last named point, at 464.69 feet; at a point on the west line of Alice Street distant 20 feet south of the last named point, at 465.70 feet; at a point on the west line of Alice Street distant 40 feet south of the last named point, at 467.50 feet; at a point on the west line of Alice Street distant 20 feet south of the last named point, at a point on the west line of Alice Street distant 20 feet; at a point on the west line of Alice Street distant 20 feet south of the last named point, at 469.09 feet; at a point on the west line of Alice Street distant 20 feet south of the last named point, at 470.24 feet; at a point on the west line of Alice Street distant 20 feet south of the last named point, at 470.66 feet; at a point on the west line of Alice Street distant 99.28 feet south of the last named point, at 472.17 feet; at a point on the west line of Alice Street distant 95 feet south of the last named point, at 472.62 feet. At the intersection of the westerly line of Alice Street and the northerly line of

El Gajon Avenue, establish the grade at 474.28 feet.

Section 5. That the grade of 59th Street in the City of San Diego, California, between the south line of Adams Avenue and the northerly line of El Cajon Avenue, be, and the same is hereby established as follows:

At the intersection of the west line of 59th Street and the south line of Adams Avenue, establish the grade at 461.00 feet;

At a point on the west line of 59th Street distant 360.00 feet south of the south line of Adams Avenue, establish the grade at 462.50 feet.

At the intersection of the east line of 59th Street and the south line of Adams Avenue, establish the grade at 460.50 feet.

At a point on the east line of 59th Street distant 360 feet south of the south line of Adams Avenue, establish the grade at 462.00 feet; at the intersection of 59th Street with Madison Avenue, at the northeast corner, at 461.00 feet; at the southeast corner, at 461.50 feet; at the southwest corner, at 461.00 feet; at the northwest corner, at 460.50 feet. At a point on the east line of 59th Street distant 50 feet south of the south line

At a point on the east line of 59th Street distant 50 feet south of the south line of Madison Avenue, establish the grade at 463.09 feet; at a point on the east line of 59th Street distant 20 feet south of the last named point, at 463.66 feet; at a point on the east line of 59th Street distant 20 feet south of the last named point, at 464.10 feet; at a point on the east line of 59th Street distant 20 feet south of the last named point, at 464.40 feet; at a point on the east line of 59th Street distant 20 feet south of the last named point, at 464.57 feet; at a point on the east line of 59th Street distant 20 feet south of the last named point, at 464.60 feet; at a point on the east line of 59th Street distant 20 feet south of the last named point, at 464.60 feet; at a point on the east line of 59th Street distant 20 feet south of the last named point, at 464.50 feet; at a point on the east line of 59th Street distant 77.97 feet south of the last named point, at 463.84 feet; at a point on the easterly line of 59th Street distant 81.76 feet south of the last named point, at 463.16 feet. At the intersection of the easterly line of 59th Street and the northerly line of

į

4

At the intersection of the easterly line of 59th Street and the northerly line of El Cajon Avenue, establish the grade at 463.05 feet. At a point on the west line of 59th Street distant 50 feet south of the south line

At a point on the west line of 59th Street distant 50 feet south of the south line of Madison Avenue, establish the grade at 462.59 feet; at a point on the west line of 59th Street distant 20 feet south of the last named point, at 463.21 feet; at a point on the west line of 59th Street distant 20 feet south of the last named point, at 463.63 feet; at a point on the west line of 59th Street distant 20 feet south of the last named point, at 463.96 feet; at a point on the west line of 59th Street distant 20 feet south of the last named point at 464.18 feet; at a point on the west line of 59th Street distant 20 feet south of the last named point, at 464.27 feet; at a point on the west line of 59th Street distant 20 feet south of the last named point, at 464.27 feet; at a point on the west line of 59th Street distant 20 feet south of the last named point, at 464.23 feet; at a point on the west line of 59th Street distant 86.15 feet south of the last named point, at 463.84 feet; at a point on the westerly line of 59th Street distant 95.00 feet south of the last named point, at 463.41 feet.

· • • •

At the intersection of the westerly line of 59th Street and the northerly line of El Cajon Avenue at 463.90 feet.

187

Section 6. That the grade of Esther Street, in the City of San Diego, California, between the south line of Adams Avenue and the northerly line of El Cajon Avenue, be, and the same is hereby established as follows:

At the intersection of the west line of Esther Street and the south line of Adams Avenue, establish the grade at 434.50 feet; at the intersection of the east line of Esther Street and the south line of Adams Avenue, at 434.00 feet.

At a point on the east line of Esther Street distant 144.96 feet south of the south line of Adams Avenue, establish the grade at 438.71 feet; at a point on the east line of Esther Street distant 20 feet south of the last named point, at 439.36 feet; at a point on the easterly line of Esther Street distant 20 feet south of the last named point, at 440.33 feet; at a point on the east line of Esther Street distant 20 feet south of the last named point, at 441.40 feet; at a point on the east line of Esther Street distant 20 feet south of the last named point, at 442.62 feet; at a point on the east line of Esther Street distant 220 feet south of the last named point, at 457.00 feet.

At a point on the west line of Esther Street distant 145.58 feet south of the south line of Adams Avenue, establish the grade at 438.82 feet; at a point on the west line of Esther Street distant 20 feet south of the last named point, at 439.49 feet; at a point on the west line of Esther Street distant 20 feet south of the last named point, at 440.34 feet; at a point on the west line of Esther Street distant 20 feet south of the last named point, at 441.35 feet; at a point on the west line of Esther Street distant 20 feet south of the last named point, at 442.54 feet; at a point on the west line of Esther Street distant 220 feet south of the last named point, at 456.50 feet.

At the intersection of the west line of Esther Street with the north line of Madison Avenue, at 463.50 feet; at the intersection of the westerly line of Esther Street with the south line of Madison Avenue, at 464.00 feet; at the intersection of the east line of Esther Street with the easterly prolongation of the north line of Madidson Avenue, at 464.00 feet; at the intersection of the east line of Esther Street with the easterly prolongation of the south lineoof Madison Avenue at 464.50 feet.

At a point on the west line of Esther Street distant 83.05 feet south from the south line of Madison Avenue, establish the grade at 464.84 feet; at a point on the westerly side of Esther Street distant 95 feet southerly from the last named point, at 465.84 feet.

At the intersection of the westerly line of Esther Street with the northerly line of El Cajon Avenue, establish the grade at 466.00 feet; at a point on the east line of Esther Street distant 68.82 feet south from the intersection of the east line of Esther Street and the easterly prolongation of the south line of Madison Avenue, at 465.17 feet; at a point on the easterly line of Esther Street distant 81.76 feet southerly from the last named point, at 465.96 feet.

At the intersection of the easterly line of Esther Street and the northerly line of El Cajon Avenue, establish the grade at 466.20. feet.

Section 7. That the grade of 60th Street, in the City of San Diego, California, between the north line of Adams Avenue and the northerly line El Cajon Avenue, be, and the same is hereby established as follows:

At the intersection of the easterly line of 60th Street and the north line of Adams Avenue, establish the grade at 464.50 feet; at the intersection of the north line of Adams Avenue and the northerly prolongation of the westerly line of 60th Street, at 464.00 feet; at at the intersection of the south line of Adams Avenue and the west line of 60th Street, at 464.20 feet; at the intersection of the east line of 60th Street and the easterly prolongation of the south line of Adams Avenue, at 464.70 feet; at the intersection of the east line of 60th Street and the northerly line of El Cajon Avenue, at 467.00 feet; at the intersection of the west line of 60th Street and the northerly line of El Cajon Avenue, at 466.70 feet.

Section 8. That the grade of Madison Avenue, in the City of San Diego, California, between the west line of El Cerrito Drive and the west line of Esther Street, be, and the same is hereby established as follows:

At the intersection of Madison Avenue with El Cerrito Drive, at the northwest corner, establish the grade at 459.50 feet; at the northeast corner at 460.00 feet; at the southeast corner, at 460.50; fat the southwest corner at 460.00 feet.

At a point on the north line of Madison Avenue, distant 235.00 feet east of the east line of Bl Cerrito Drive, establish the grade at 461.28 feet; at a point on the north line of Madison Avenue distant 20 feet east of the last named point, at 461.23 feet; at a point on the north line of Madison Avenue distant 20 feet east of the last named point, at 460.85 feet; at a point on the north line of Madison Avenue distant 20 feet east of the last named point, at 460.15 feet; at a point on the north line of Madison Avenue distant 20 feet east of the last named point, at 459.12 feet; at a point on the north line of Madison Avenue distant 157.72 feet east of the last named point, at 449.64 feet.

At the intersection of the south line of Madison Avenue and the west line of 58th Street, establish the grade at 462.00 feet; at the intersection of the south line of Wadison Avenue and the east line of 58th Street, at 461.50 feet; at the intersection of the south line of Madison Avenue with the west line of Alice Street, at 448.00 feet; at the intersection of the south line of Madison Avenue with the east line of Alice Street, at 448.00 feet; at the intersection of the north line of Madison Ave., with the east line of Alice Street, at 447.50 feet. oast At a point on the northerly line of Madison Avenue distant 10 feet west, of the west line of Alice Street, at 447.89 feet; at a point on the north curb line of Madison Avenue distant 30 feet west of the east line of Alice Street, establish the gutter grade at 446.17 ÉO feet; at a point on the north curb line of Madison Avenue distant 20 feet west of the last named point, establish the gutter grade at 446.21 feet; at a point on the north curb line of Madison Avenue distant 20 feet west of the last named point, establish the gutter grade at 446.71 feet. At a point on thennorth line of Madison Avenue distant 10 feet east of the east line of Alice Street, at 448.17 feet; at a point on the north line of Madison Avenue distant 20 feet east of the last named point, at 449.57 feet; at a point on the north line of Madison Avenue distant 55 feet east of the last named point, at 453.85 feet; at a point on the north line of Madison Avenue distant 20 feet east of the last named point, at 455.29 feet; at a point on the north line of Madison Avenue distant 20 feet east of the last named point, at 456.48 feet; at a point on the north line of Madison Avenue distant 20 feet east of the last named point, at 457.41 feet; at a point on the north line of Madison Avenue distant 20 feet east of the last named point, at 458.09 feet. At a point on the south line of Madison Avenue distant 85 feet east of the east line of Alice Street, establish the grade at 454.46 feet; at a point on the south line of Madison Avenue distant 20 feet east of the last named point, at 455.86 feet; at a point on the south line of Madison Avenue distant 20 feet east of the last named point, at 457.01 feet; at a point on the south line of Madison Avenue distant 20 feet east of the last named point, at 457.92 feet; at a point on the south line of Madison Avenue distant 20 feet east of the last named point, at 458.58 feet.

At the intersection of Madison Avenue with 59th Street, at the northwest corner, establish the grade at 460.50 feet; at the northeast corner, at 461.00 feet; at the southeast corner, at 461.50 feet; at the southwest corner at 461.00 feet.

At the intersection of the north line of Madison Avenue with the west line of Esther Street, establish the grade at 463.50 feet; at the intersection of the south line of Madison Avenue and the west line of Esther Street at 464.00 feet.

Section 9. That the grade of El Cajon Avenue, in the City of San Diego California, between a line drawn at right angles southerly from the northerly line of El Cajon Avenue, from the point of intersection of the northerly line of El Cajon Avenue and the west line of El Cerrito Drive and the southerly prolongation of the east line of 60th Streeet, be, and the same is hereby established as follows:

At the intersection of the northerly 6 ine of El Cajon Avenue and the west line of El Cerrito Drive, establish the grade at 457.00 feet; at the intersection of the northerly line of El Cajon Avenue and the easterly line of El Cerrito Drive, at 462.42 feet.

At a point on the northerly line of El Cajon Avenue distant 68.43 feet easterly from the intersection of the northerly line of El Cajon Avenue and the easterly line of El Cerrito Drive, the grade to remain at 466.50 feet; at a point on the northerly line of El Cajon Avenue distant 50 feet easterly from the last named point, the grade to remain at 469.00 feet.

At the intersection of the Southerly line of El Cajon Avenue and a line drawn at fight angles southerly from the northerly line of El Cajon Avenue from the point of intersection of the northerly line of El Cajon Avenue and the west line of El Cerrito Drive, establish the grade at 457.37 feet.

At a point on the southerly line of El Cajon Avenue distant 149.39 feet easterly from the last named point, the grade to remain at 466.30 feet; at a point on the southerly line of El Cajon Avenue distant 50 feet easterly from the last named point, at 468.90 feet.

At the intersection of the southerly line of El Cajon Avenue and the west line of 58th Street, the grade to remain at 471.00 feet; at the intersection of the southerly line of El Cajon Avenue and the easterly line of 58th Street, the grade to remain at 472.40 feet; at a point on the intersection of the northerly line of El Cajon Avenue and the northerly prolongation of the west line of 58th Street, the grade to remain at 471.30 feet; at the intersection of the northerly line of El Cajon Avenue and the northerly prolongation of the northerly line of El Cajon Avenue and the northerly line of the northerly line of the northerly prolongation of the northerly line of El Cajon Avenue and the northerly prolongation of the northerly line of El Cajon Avenue and the northerly prolongation of the northerly line of El Cajon Avenue and the westerly line of 58th Street, establish the grade at 472.70 feet; at the intersection of the at 472.80 feet; at the intersection of the easterly line of 58th Street, establish the grade at 474.40 feet.

At a point on the northerly line of El Cajon Avenue distant 10 feet easterly from the last named point, at 474.60 feet; at a point on the northerly line of El Cajon Avenue distant 20 feet easterly from the last named point, at 474.77 feet; at a point on the northerly line of El Cajon Avenue distant 20 feet easterly from the last named point, at 474.88 feet; at a point on the northerly line of El Cajon Avenue distant 20 feet easterly from the last named point, at 474.88 feet.

At a point on the southerly line of El Cajon Avenue distant 10 feet easterly from the intersection of the southerly line of El Cajon Avenue and the southerly prolongation of the easterly line of 58th Street, establish the grade at 473.90 feet; at a point on the southerly line of El Cajon Avenue distant 20 feet easterly from the last named point, at 474.30 feet; at a point on the southerly line of El Cajon Avenue distant 20 feet easterly from the last named point, at 474.47 feet; at a point on the southerly line of El Cajon Avenue distant 20 feet easterly from the last named point, at 474.58 feet; at a point on the southerly line of El Cajon Avenue distant 20 feet easterly from the last named point, at 474.58 feet; at a point on the southerly line of El Cajon Avenue distant 20 feet easterly from the last named point, at 474.58 feet.

At the intersection of the northerly line of El Cajon Avenue and the westerly line of Alice Street, establish the grade at 474.28 feet; at the intersection of the northerly line of El Cajon Avenue and the easterly line of Alice Street establish the grade at 473.08 feet; at the intersection of the southerly line of El Cajon Avenue and the southerly prolongation of the easterly line of Alice Street, at 473.70 feet.

At the intersection of the northerly line of El Cajon Avenue and the westerly line of 59th Street, establish the grade at 463.90 feet; at the intersection of the northerly line of El Cajon Avenue and the easterly line of 59th Street, at 463.05 feet.

At a point on the southerly line of El Cajon Avenue distant 260 feet easterly from the intersection of the southerly line of El Cajon Avenue and the southerly prolongation of the easterly line of Alice Street, establish the grade at 464.11 feet; at a point on the southerly line of El Cajon Avenue distant 20 feet easterly from the last named point, at 463.47 feet; at a point on the southerly line of El Cajon Avenue distant 20 feet easterly from the last named point, at 463.00 feet; at a point on the southerly line of El Cajon Avenue distant 20 feet easterly from the last named point, at 462.72 feet; at a point on the southerly line of El Cajon Avenue distant 20 feet easterly from the last named point, at 462.61 feet: at a point on the southerly line of El Cajon Avenue distant 20 feet easterly

462.61 feet; at a point on the southerly line of El Cajon Avenue distant 20 feet easterly frommthe last named point, at 462.69 feet; at a point on the southerly line of El Cajon Avenue distant 20 feet easterly from the last named point, at 462.776 feet; at a point on the southerly line of El Cajon Avenue distant 200 feet easterly from the last named point, at 465.20 feet; at a point on the northerly line of El Cajon Avenue distant 205.00 feet easterly from the intersection of the easterly line of 59th Street and the northerly line of El Cajon Avenue, at 466.00 feet.

At the intersection of the northerly line of El Cajon Avenue and the westerly line of Esther Street, at 466.00 feet; at the intersection of the northerly line of El Cajon Avenue and the easterly line of Esther Street, at 466.20 feet; at the intersection of the northerly line of El Cajon Avenue and the west line of 60th Street, at 466.70 feet; at the intersection of the northerly line of El Cajon Avenue and the east line of 60th Street, at 467.00 feet.

j.

At the intersection of the southerly line of El Cajon Avenue and a line drawn at right angles southerly from the northerly line of El Cajon Avenue from the point of intersection of the northerly line of El Cajon Avenue and the east line of 60th Street, at 466.70 feet.

Section 10. That the grade of Adams Avenue in the City of San Diego, California, between the west line of El Cerrito Drive produced north and a line drawn parallel to and distant 150 feet east from the northerly prolongation of the east line of El Cerrito Drive, be, and the same is hereby established as follows:

At the intersection of the west line of El Cerrito Drive and the south line of Adams Avenue, establish the grade at 456.00 feet; at the intersection of the easterly line of El Cerrito Drive and the south line of Adams Avenue, at 455.50 feet; at the intersection of the northerly line of Adams Avenue and the northerly prolongation of the west line of El Cerrito Drive, at 455.50 feet.

At a point on the north line of Adams Avenue distant 50 feet east of the intersection of the north line of Adams Avenue and the northerly prolongation of the west line of El Cerrito Drive, establish the grade at 455.50 feet; at a point on the north line of Adams Avenue distant 150 feet east of the last named point, at 449.50 feet.

At the intersection of the south line of Adams Avenue and a line drawn southerly at right angles to the north line of Adams Avenue from the last named point, at 450.00 feet.

Section 11. That the grade of Adams Avenue between the northeasterly prolongation of the northwesterly line of Ashby Street and the northeasterly priongation of the southeasterly line of Ashby Street, be, and the same is hereby established as follows:

At the intersection of the northeasterly prolongation of the northwesterly line of Ashby Street with the north line of Adams Avenue, establish the grade at 397.50 feet; at the intersection of the northeasterly prolongation of the southeasterly line of Ashby Street with the north line of Adams Avenue, at 396.50 feet; at the intersection of the northwesterly line of Ashby Street and the south line of Adams Avenue, at 399.00 feet; at the intersection of the southeasterly line of Adams Avenue and the south line of Adams Avenue, at 398.00 feet.

Section 12. And the grades of said streets between the points hereinbefore mentioned shall have a uniforn ascent and descent; all of said grade elevations to be above the datum line of levels as fixed by Ordinance No. 3950 of the Ordinances of said City.

Section 13. This Ordinance shall take effect and be in force immediately upon its passage and approval.

Passed and adopted by the Common Council of the City of San Diego, California, this 10th day of January 1927, by the following vote, to-wit:

AYES-Councilmen Bruschi, Heilbron, Held, Maire and Stewart NOES- None

ABSENT - None

and signed in open session thereof by the President of said Common Council, this 10th day of January, 1927.

L. C. MAIRE

President Pro Tempore of the Common Council of San Diego, California I HEREBY CERFIFY that the foregoing ordinance was by a two-thirds vote of all the members of the said Common Council, present, put on its final passage at its first reading, this 10th day of January, 1927.

ALLEN H. WRIGHT

. L. C. MAIRE

City Clerk of the City of San Diego, California, and Ex-officio Clerk of the Common Council of the City of San Diego. By FRED W. SICK.

Deputy.

189

I HEREBY APPROVE the foregoing ordinance this 10th day of January, 1927.

(SEAL) Attest:

Mayor pro tempore of the City of San Diego, California.

ALLEN H. WRIGHT

City Clerk of the City of San Diego, California

By FRED W. SICK Deputy.

O R D I N A N C E. No. 10846

AN ORDINANCE ESTABLISHING THE GRADE OF LONG BRANCH AVENUE, IN THE CITY OF SAN DIEGO, CALIFORNIA, BE-TWEEN THE NORTHWESTERLY LINE OF VENICE STREET AND A LINE DISTANT 240.80' SOUTHEASTERLY FROM THE SOUTH-EASTERLY LINE OF GUIZOT STREET.

BE IF ORDAINED, by the Common Council, of the City of San Diego, California, as follows:

Section 1. That the grade of Long Branch Avenue, in the City of San Diego, California, between the northwesterly line of Venice Street and a line distant 240.80 feet southeasterly from the southeasterly line of Guizot Street, be, and the same is hereby established as follows:

At the intersection of Long Branch Avenue and Venice Street, at the northerly corner, establish the grade at 134.50 feet; at the westerly corner, at 135.50 feet;

At a point on the southwesterly line of Long Branch Avenue distant 200 feet northwesterly from the northwesterly line of Venice Street, establish the grade at 147.40 feet; at a point on the southwesterly line of Long Branch Avenue distant 30 feet northwesterly from the last named point at 148.50 feet; at a point on the southwesterly line of Long Branch Avenue distant 30 feet northwesterly from the last named point, at 148.30 feet; at a point on the southwesterly line of Long Branch Avenue distant 30 feet northwesterly from the last named point, at 146.80 feet; at a point on the southwesterly line of Long Branch Avenue distant 30 feet northwesterly from the last named point, at 146.00 feet; at a point on the southwesterly line of Long Branch Avenue distant 240.8 feet southeasterly from the southeasterly line of Long Branch Avenue distant 240.8 feet southeasterly from the southeasterly

line of Guizot Street, the grade to remain at 123.00 feet.

At a point on the northeasterly line of Long Branch Avenue distant 200 feet northwesterly from the northwesterly line of Venice Street, establish the grade at 146.40 feet; at a point on the northeasterly line of Long Branch Avenue distant 30 feet northwesterly from the last named point, at 147.50 feet; at a point on the northeasterly line of Long Branch Avenue distant 30 feet northwesterly from the last named point, at 147.30 feet; at a point on the northeasterly line of Long Branch Avenue distant 30 feet northwesterly from the last named point, at 145.80 feet; at a point on the northeasterly line of Long Branch Avenue distant 30 feet northwesterly from the last named point, at 142,90 feet; at a point on the northeasterly line of Long BranchAvenue distant 240.8 feet southeasterly from the southeasterly line of Guizot Street, the grade to remain at 122.00 feet.

Section 2. And the grades of said street between the points hereinbefore mentioned shall have a uniform ascent and descent; all of said grade elevations to be above the datum line of levels as fixed by Ordinance No. 3950 of the Ordinances of said City.

Section 3. This Ordinance shall take effect and be in force immediately upon its passage and approval.

Passed and adopted by the Common Council of the City of San Diego, California, this 10th day of January, 1927, by the following vote, to-wit: AYES-Councilmen Bruschi, Heilbron, Held, Maire and Stewart

NOE**S**- None

ABSENT-Noné

and signed in open sedsion thereof by the President of said Common Council, this 10th day of January, 1927.

L. C. MAIRE

President Pro. Tempore of the Common Council of the City of San Diego, California;

I HEREBY CERFIFY that the foregoing ordinance was by a two-thirds vote of all the members of the said Common Council, present, put on its final passage at its first reading, this 10th day of January 1927.

190									
		А.							
					ALIEN	H. WRIGHT			
(SEAL)	ų	р ⁴ ,	City Cler Clerk of	k of the Ci the Common	ty of San I Council of	iego, Cali	fornia, e ity of Se	and Ec-off an Diego.	icio
	I HEREBY	APPROVE th	e foregoin	g ordinance	this lOth L. C.	day of Jan	Deputy. Nuary, 192	27.	
(SEAL)	Attest: ALLEN H.	WRIGHT		Mayor Pro	Tempore of		f San Die	go, Calif	o mie.
City Cle		City of Sam W. SICK Deput	,	alifornia.	•				
a 1	,						,	· .	
	*	AVENUE, II TWEEN THE A LINE DIS	NCE ESTABL N THE CITY NORTHWEST STANF 440 1	OF SAN DIE ERLY LINE O	GRADE OF LO GO, CALIFOF F ABBOTT ST ESTERLY FRO	NIA, BE- REET AND	€ •		
follows		DAINED, by t	the Common	Council, o	f the City	of San Die	ego, Calif	fornia, as	
ni a , bet	Section ween the om the nor	1. That the northwester thwesterly :	Ly line of	Abbott Str	eet and a l	ine distan	t 440 fee	t northwe	st_
westerly westerl shall ha line of	de to rema At a poi / from the At a poi ly from th Section dve a unif levels as	ntersection in at 2.80 ; nt on the so northweste; nt on the na e northweste 2. And the g orm ascent a fixed by 0: 3. This Ord; val.	feet; at the outhwester rly line of ortheaster and descent rdinance No	he westerly ly line of f Abbott St ly line of of Abbott S said street t; all of s o. 3950 of	corner the Long Branch reet, estab Long Branch treet, esta between th aid grade e the Ordinan	grade to Avenue di lish the g Avenue di blish the e points h levations ces of sai	remain at stant 440 grade at 2 stant 440 grade at ereinbefo to be abo d City.	3.80 feet feet nort 2.00 feet. feet nort 1.80 feet ore mention ove the dat	t. th_ ned tum
AYES-Cou NOES-Nor ABSENT-	y of J anua incilmen B ie None	nd adopted 1 ry, 1927, b ruschi, Heil n session th	y the foll Lbron, Held	owing vote, d, Maire, a	to-wit: nd Stewart		•		
January	1927.				L. C.		-		
-		CERTIFY TH	San Diego VI the fore	, Californi egoing ordi	nance was b	y a two-th	irās vote	of all th	
		id Common Co January, 192		esent, put		l passage H: WRIGHT	at its fi	rst readin	1g,
	(SEAL)	•			ty of San D Council of	iego, Cali the said C D W. SICK			icio
		APPROVE the	foregoing	•	L. C.	day of Jan MAIRE	uary, 192		•
SEAL)	Attest: ALLEN H.				tempore of	the City o	f San Die	go, Califo	ornia.
lity Cle	By FRED			alifornia		•			
		, Deput	·						

AN ORDINANCE -AUFHORIZING A MAJORITY OF THE MEMBER OF THE COMMON COUNCIL OF THE CITY OF SAN DIEGO TO ,

5.3

ENTER INTO A LEASE WITH J. J. RICHERT FOR CERTAIN PUEBLO LANDS OF SAID CITY.

BE IT ORDAINED By the Common Council of The City of San Diego, as follows: Section 1. A majority of the members of the Common Council of The City of San Diego are hereby authorized and empowered to enter into a lease with J. J. RICHERT for the leasing to said J. J. Richert of Pueblo Lots 1279, 1272, 1304, 1306 and 1273 of the Pueblo Lands of said City.

Section 2. That said lease shall provide for a term rental of sixty-five dollars (\$65.00), and shall extend over a period of one year beginning on the 31st day of December, 1926, and ending on the 31st day of December, 1927.

Section 3. That the property hereby leased shall be maintained and used for grazing purposes only, and that if said land is used for any other purpose than herein specified, or said rent is not paid as specified in said lease, the lease may be terminated.

Section 4. That this ordinance shall take effect and be in force on the thirty-first day from and after its passage and approval.

Passed and adopted by the Common Council of the City of San Diego, California, this 10th day of January, 1927, by the following vote, to-wit: AYES-Councilmen Bruschi, Heilbron, Held, Maire and Stewart

NOES None

ABSENT - None

and signed in open session thereof by the President of said Common Council, this 10th day of January, 1927.

L.C. MAIRE

President Pro Tempore of the Common Council of the City of San Diego, California.

City Clerk of the City of San Diego, California, and Ex-officio · Clerk of the Common Council of the said City of San Diego. (SEAL) By FRED W. SICK Deputy. I HEREBY APPROVE the foregoing ordinance this 10th day of January, 1927. L. C. MAIRE (SEAL) Attest: Mayor pro tempore of the City of San Diego, California ALLEN H. WRIGHT City Clerk of the City of San Diego, California. By FRED W. SICK Deputy. ORDINANCE NO. 10849 AN ORDINANCE CREATING THE POSITION OF CHIEF OF DETECTIVES IN THE POLICE DEPARTMENT OF THE CITY OF SAN DIEGO, AND FIXING THE SALARY APPURPENANT THEREPO. BE IT ORDAINED By the Common Council of The City of San Diego, as follows: Section 1. That the position of Chief of Detectives in the Police Department of The City of San Diego be, and the same is hereby created. Section 2. That the compensation to be paid to the person to be appointed to fill the position hereby created shall be two hundred fifty dollars (\$250.00) per month, payable from Item 1111, Series B, Police Department Fund, as provided by Ordinance No. 10781 of the ordinances of said City. Section 3. This ordinance shall take effect and be in force on the thirty-first day from and after its passage and approval. AUDIFOR'S CERTIFICATE. I HEREBY CERTIFY that the appropriation made, or indebtedness incurred, by reason of the provisions of the annexed ordinance, can be made or incurred without the vialation of any of the provisions of the Charter of the City of Dan Diego, California. Dated 1-7-1927 H. L. MOODY Auditor of the City of San Diego, California. Passed and adopted by the Common Council of the City of San Diego, California, this 10th day of January, 1927, by the following vote, to-wit: AYES-Councilmen Bruschi, Heilbron, Held, Maire and Stewart. NOES-None ABSENT - None and signed in open session thereof by the President of said Common Council, this 10th day of January, 1927. L. C. MAIRE President Pro Tempore of the Common Council of the City of San Diego, California. I HEREBY CERTIFY that the foregoing ordinance was by a two-thirds vote of all the members of the said Common Council, present, put on its finallpassage at its first reasing, this 10th day of January, 1927. ALLEN H. WRIGHT City Clerk of the City of San Diego, California, and Ex-officio (SEAL) Clerk of the Common Council of the said City of San Diego.

I HEREBY CERFIFY that the foregoing ordinance was by a two-thirds vote of all the

ALLEN H. WRIGHT

By FRED W. SICK

Mayor pro tempore of the City of San Diego, California.

L. C. MAIRE

Deputy.

members of the said Common Council, present, put on its final passage at its first reading,

this 10th day of January, 1927.

(SEAL) Attest:

. .

ALLEN H. WRIGHT

By FRED W. SICK

City Clerk of the City of San Diego, California.

Deputy.

191

ORDINANCE NO. 10850

AN ORDINANCE DETERMINING AND DECLARING THAT THE PUBLIC

I HEREBY APPROVE the foregoing ordinance this 10th day of January, 1927.

INTEREST, CONVENIENCE AND NECESSITY OF THE CITY OF SAN DIEGO, CALIFORNIA, AND OF THE IUHABITANTS THEREOF, RE-QUIRE THE ACQUISITION OF THE REPARIAN RIGHTS OF CERFAIN LANDS LOCATED IN THE COUNTY OF SAN DIEGO, STATE OF CALIFORNIA, AND DECLARING THE INTENTION OF THE CITY OF SAN DIEGO TO ACQUIRE SAID REPARIAN RIGHTS UNDER EMINENT DOMAIN PROCEEDINGS, AND DIRECTING THE CITY ATTORNEY OF THE CITY OF SAN DIEGO TO COMMENCE AN ACTION IN THE SUPERIOR COURT OF THE COUNTY OF SAN DIEGO, STATE OF CALIFORNIA, FOR THE PURPOSE OF CONDEMNING AND ACQUIRING SAID REPARIAN RIGHTS.

BE IT ORDAINED By the Common Council of the City of San Diego, as follows: Section 1. That the public interest, convenience and necessity of The City of San Diego State of California, and the inhabitants thereof for public use, and for the impounding, conserving and delivering of water to said TheCity of San Diego, for municipal purposes, require the acquisition of all of the riparian rights of the lands hereinafter particularly described in and to the waters of the San Dieguito River.

Section 2. That the public interest, convenience and necessity of said The City of San Diego, and the inhabitants thereof, for the use and purpose of impounding, conserving and delivering water to The City of San Diego and the inhabitants thereof for municipal use, demand the acquisition and taking of the reparian rights hereinafter more particularly described.

Section 3. That the riparian rights to be taken by said City hereinabove feferred to are particularly described as follows:

Those reparian rights in and to the waters of the San Dieguito River appurtenant to the following described property, to-wit:

All that real property situate in the Rancho San Bernardo, in the County of San Diego, State of California, described as follows: Beginning at a point on the east line of the Rancho San Bernardo 5799.1 feet in a southerly direction from the northeast corner of said Rancho; thence running in a westerly direction along the southerly line of the land conveyed by Sarah B. Oaks and David T. Oaks to Fred H. Roberts by deed dated May 31, 1907, recorded in Book 417, page 300, of Deeds, a distance of 600 feet; themce in a northeasterly direction 3230 feet to an intersection with the east line of the Rancho San Bernardo; thence in a southerly direction along the east line of said Rancho to the point of beginning.

Section 4. That the taking and acquiring by said The City of San Diego of the said riparian rights hereinbefore described is deemed necessary to the acquisition, construction and completion of an additional water impounding, and conserving facilities to be used for the purpose of impounding, conserving and delivering water to The City of San Diego and the inhabitants thereof for municipal purposes; that such use is a public use, and that for such public use it is necessary that said The City of San Diego condemn and acquire the said riparian rights hereinbefore described.

Section 5. That the City Attorney of said The City of San Diego be, and he is hereby authorized and directed to commence an action in the Superior Court of the County of San Diego, State of California, in the name and on behalf of said The City of San Diego against all owners and claimants of the above described riparian rights, for the purpose of condemning and acquiring said riparian rights above described, for the use of said City, as aforesaid.

Section 6. That the City Clerk of said The City of San Diego be, and he is hereby authorized and directed, immediately after the approval of this ordinance, to publish this ordinance, or cause the same to be published, once in the official newspaper of said City, to-wit: The Evening Tribune.

Section 7. This is an ordinance for the immediate preservation of the public peace, health and safety, and one of urgency, and shall take effect and be in force from and after its passage and approval.

The facts constituting the emergency in this case are that the supply of water in the water system belonging to The City of San Diego and at present available for municipal use is so limited that immediate action is necessary to make available for municipal use the waters of the San Dieguito River.

AUDITOR'S CERTIFICATE. I HEREBY CERTIFY that the appropriation made, or indebted? ness incurred, by reason of the provisions of the annexed ordinance, can be made or incurred without the violation of any of the provisions of the Charter of the City of San Diego, California. Dated 1-10 1927

H. L. MOODY

Auditor of the City of San Diego, California. Passed and adopted by the Common Council of the City of San Diego, California, this 10th day of January, 1927, by the following vote, to-wit: AYES-Councilmen Bruschi, Heilbron, Held, Maire and Stewart. NOES-None ABSENT - None and signed in open session thereof by the President of said Common Council, this 10th day of January 1927. L. C. MAERE President Pro Tempore of the Common Council of the City of San Diego, California, I HEREBY CERTIFY that the foregoing ordinance was by a two-thirds vote of all the members of the said Common Council, present, put on its final passage at its first reading, this 10th day of January, 1927. ALLEN H. WRIGHT City Clerk of the City of San Diego, California, and Ex-officio (SEAL). Clerk of the Common Council of the said City of San Diego. By FRED W. SICK Deputy. I HEREBY APPROVE the foregoing ordinance this 10th day of January, 1927. L. C. MAIRE (SEAL) Attest: Mayor Pro Tempore of the City of San Diego, California. ALLEN H. WRIGHT City Clerk of the City off San Diego, California. By FRED W. SICK Deputy. ORDINANCE NO. 10851

AN ORDINANCE PROVIDING FOR THE LEASING BY PUBLIC AUCTION OF LAND BELONGING TO THE CITY OF SAN DIEGO NOT DEDICATED

OR RESERVED TO PUBLIC USE.

WHEREAS, the Common Council is of the opinion that certain lands hereinafter described, and which are not dedicated or reserved to the public use, and which are owned by The City of San Diego, should be leased in order to provide income and revenue for said municipality, NOW, THEREFORE,

BE IT ORDAINED BySthe Common Council of The City of San Diego, as follows:

Section 1. That the Superintendent of the Purchasing Department of The City of San Diego be, and he is hereby authorized and directed to sell at public auction a lease of the following described property belonging to The City of San Diego, and which is not dedicated or reserved to the public use by said City:

All that certain real property situated in the County of San Diego, State of California, and particularly described as follows, to-wit: All those certain parcels of land described under the headings: "Parcel 46, "Parcel 47", "Parcel 48", "Parcel 49", "Parcel 50", and "Parcel 54" in that certain trust indenture San Dieguito Water Company to Union Bank & Trust Company of Los Angeles, Trustee, dated July 1, 1924 and recorded August 5, 1924 in the office of the County Recorder of San Diego County, California, in Book 1020 of Deeds, at page 361 et seq.

Said sale of said lease shall be made at public auction after publication of notice thereof for at least three (3) weeks. Said lease shall be for a term of years ending December 31, 1929, and shall be made to the highest responsible bidder.

Said lease shall contain a clause reserving to the Common Council of said City the right to terminate said lease at any time before the expiration of the term provided in said lease upon payment to the lessee of any damages sustained by the lessee by reason of the termination of said lease, except in case the construction of Sutherland Dam by the City makes it necessary, in the opinion of the Common Council, to cancel said lease, and in that event the lessee shall vacate the premises upon reasonable notice and waive all claims for damages by reason of the termination of his lease on that account.

Said lease before being executed on behalf of said City shall be approved by the Common Council, and the execution thereof shall be first authorized by a resolution adopted by said Common Council. Section 2. This ordinance shall take effect and be in force on the thirty-first day from and after its passage and approval. AUDITOR'S CERTIFICATE. I HEREBY CERTIFY that the appropriation made, or indebtedness incurred, by reason of the provisions of the annexed ordinance, can be made or incurred without the violation of any of the provisions of the Charter of the City of San Diego, California. Dated 1-10 1927. H. L. MOODY Auditor of the City of San Diego, California. Passed and adopted by the Common Council of the City of San Diego, California, this 10th day of January, 1927, by the following vote, to-wit; AYES- Councilmen Bruschi, Heilbron, Held, Maire and Stewart NOES- None ABSENT - None and signed in open session thereof by the President of said Common Council, this 10th day of January, 1927. L.C. MAIRE President Pro Tempore of the Common Council of the City of San Diego, California. I HEREBY CERTIFY that the foregoing ordinance was by a two-thirds vote of all the members of the said Common Council, present, put on its final passage at its first reading, this 10th day of January, 1927. ALLEN H. WRIGHT City Clerk of the City of San Diego, California, and Ex-officio (SEAL) Clerk of the Common Council of the said City of / San Diego. BY FRED W. SICK Deputy. I HEREBY APPROVE the foregoing ordinance this 10th day of January, 1927. L. C. MAIRE (SEAL) Attest: Mayor pro tempore of the City of San Diego, California. ALIEN H. WRIGHT City Clerk of the City of San Diego, California. By FRED W. SICK Deputy. O R D I N A N C E NO. 10852 AN ORDINANCE PROVIDING FOR THE LEASING BY PUBLIC AUCTION OF LAND BELONGING TO THE CITY OF SAN DIEGO NOT DEDICATED OR RESERVED TO PUBLIC USE. WHEREAS, the Common Council is of the opinion that certain lands hereinafter described, and which are not dedicated or reserved to the public use, and which are owned by The City of San Diego, should be leased in order to provide income and revenue for said municipality, NOW, THEREFORE, BE E ORDAINED By the Common Council of The City of San Diego, as follows: Section 1. That the Superintendent of the Purchasing Department of The City of San Diego be, and he is hereby authorized and directed to sell_at public auction a lease of the following described property belonging to The Citylof San Diego, and which is not dedicated or reserved to the public use by said City: All that portion of Rancho San Bernardo in the County of San Diego, State of California, lying above the 315 foot contour of Lake Hodges Reservoir and below the 395 foot contour United States Geological Survey datum, particularly described as follows: Beginning at the intersection of the East line of the Mary L. Chapman Tract with the 315 foot contour line of Lake Hodges Reservoir, said intersection known as 315 foot contour point No. 726 as per map No. A 232, filed in the office of the San Dieguito Water Col. 724 So. Spring St., Los Angeles, California; thence following said 315 foot contour line of Lake Hodges Reservoir to 315 foot contour point No. 656; thence S. 47° E. for 1600 feet more or less to a point on the North end of bridge crossing Green Valley Creek; thence S. 14° 30' E. for 350 feet more or less to a point of intersection with the 395 foot contour U.S.G.S. datum; thence following 395 foot contour in a Southeasterly direction crossing Green Valley Creek; thence continuing on said 395 foot contour in a Northwesterly direction crossing the said East line of the Mary L. Chapman Tract and continuing on said 395 foot contour which returns and intersects the East line of the said Mary L. Chapman Fract; thence following the East line of the Mary

1.93

L. Chapman Tract N. 14° 48' E. to the point of beginning; containing 253 acres more or less. Said sale of said lease shall be made at public auction after publication of notice thereof for at least three (3) weeks. Said lease shall be for a term of years ending December 31, 1929, and shall be made to the highest responsible bidder, Said Lease shall provide that the lessee shall agree to prevent live stock from entering the lake from the demised premises. Said lease shall contain a clause reserving to the Common Council of said City the

right to terminate said lease at any time before the expiration of the term provided in said lease upon payment to the lessee of any damages sustained by the lessee by reason of the termination of said lease.

Said lease before being executed on behalf of said City shall be approved by the Common Council, anddthe execution thereof shall be first authorized by a resolution adopted by said Common Council.

Section 2. This ordinance shall take effect and be in force on the thirty-first day

from and after its passage and approval. AUDITOR'S CERTIFICATE. I HEREBY CERTIFY that the appropriation made, or indebtedness incurred, by reason of the provisions of the annexed ordinance, can be made or incurred without the violation of any of the provisions of the Charter of the City of San Diego, California. Dated 1-10 1927

H. L. MOODY

Auditor of the City of San Diego, California, Passed and adopted by the Common Council of the City of San Diego, California, this 10th day of January, 1927, by the following vote, to wit: AYES - Councilmen Bruschi, Heilbron, Held, Maire and Stewart NOES- None ABSENT- None

and signed in open session thereof by the President of said Common Council, this 10th day of January, 1927.

> President Pro Tempore of the Common Council of the City of San Diego, California.

L. C. MAIRE

I HEREBY CERTIFY that the foregoing ordinance was by a two-thirds vote of all the members of the said Common Council, present, put on its final passage at its first reading, this 10th day of January, 1927.

ALLEN H. WRIGHT

(SEAL) City Clerk of the City of San Diego, California, and Ex-officio Clerk of the Common Council of the Said City of San Diego. By FRED W. SICK

Deputy.

I HEREBY APPROVE the foregoing ordinance this 10th day of January, 1927. L. C. MAIRE

(SEAL) Attest: . . Mayor Pro Tempore of the City of San Diego, California. ALLEN H. WRIGHT

City Clerk of the ^City of San Diego, California. By FRED W. SICK

Deputy.

O R D I N A N C E NO. 10853 AN ORDINANCE PROVIDING FOR THE LEASING BY PUBLIC AUCTION OF LAND BELONGING TO THE CITY OF SAN DIEGO NOT DEDICATED OR RESERVED TO PUBLIC USE.

WHEREAS, the Common Council is of the opinion that certain lands hereinafter described, and which are not dedicated or reserved to the public use, and which are owned by The City of San Diego, should be leased in order to provide income and revenue for said municipality, NOW, THEREFORE,

BE IT ORDAINED By the Common Council of The City of San Diego, as follows: Section 1. That the Superintendent of the Purchasing Department of The City of San Diego be, and he is hereby authorized and directed to sell at public auction a lease of the following described property belonging to The City of San Diego, and which is not dedicated or reserved to the public use by said City:

Allt that certain real property situated in the County of San Diego, State of California, and particularly described as follows, to-wit: All that real property particularly described under the heading "Parcel 37" of "Part One" of that certain Indenture entitled: "Lease and Option to Purchase", executed by and between San Dieguito Water Company, a private corporation, and The City of San Diego, a municipal corporation, and dated October 5th, 1925; being all that portion of Rancho San Bernardo in the County of San Diego, State of California, according to Patent Map of said Rancho recorded in Book 2, page 462 of Patents, in the office of the County Recorder of said San Diego County, lying North of Lot 3 of said Rancho, as said Lot 3 is shown on Sheet No. 2 of Miscellaneous Map No. 20 filed May 8, 1919 in said Recorder's office, and bounded and described as follows: Commencing at a point wher the Northerly line of said Lot 3 intersects the Easterly line of a certain unnamed road in said Rancho San Bernardo (said road lying Easterly of Lots Four (4) and Five (5) as said lots and said road are shown on said Sheet No. 2. of Miscellaneous Map No. 20 filed May 8, 1919, in the office of said County Recorder); running thence North along the Easterly line of said unnamed road to the Northerly line of said certain tract of land conveyed to Zenas Sikes by deed from Chas. A. Wetmore, et al., recorded in Book 5, page 261 of Deeds, Official Records of said San Diego County; thence in an Easterly direction along the Northerly line of said track of land so conveyed to Zenas Sikes, by deed as aforesaid, to a point that is North 84-1/4° West 103.64 chains from the Northeast corner of said tract of land so conveyed to 4enas Sikes by deed as aforesaid; running thence South 5° 52' West 4071.6 feet, more or less, to the Northeast corner of said Lot Three (3); thence in a Westerly direction along the Northerly line of said Lot Three (3) to a point of commencement; EXCEPTING therefrom that portion therof lying below an elevation of three hundred thirty (330) feet above sea level according to the United States Geological Survey datum; also EXCEPTING therefrom all that portion thereof lying above an elevation of three hundred ninety-five (395) feet above sea level according to the United States Geological Survey datum; subject to that certain right of way as granted by F. C. Foster to the Pacific Telephone and Telegraph Company, a corporation, by an easement dated December 19, 1916, and recorded in Book 723, at page 375 of Deeds, Official Records of San Diego County, California.

Said sale of said lease shall be made at public auction after publication of notice thereof for at least three (3) weeks. Said lease shall be for a term of years ending December 31, 1929, and shall be made to the highest responsible bidder.

Said lease shall contain a clause reserving to the Common Council of said City the right to terminate said lease at any time before the expiration of the term provided in said lease upon payment to the lessee of any damages sustained by the lessee by reason of the termination of said lease.

Said lease before being executed on behalf of said City shall be approved by the .

Common Council, and the execution thereof shall be first authorized by a resolution adopted by said Common Council

Section 2. This ordinance shall take effect and be in force on the thirty-first day from and after its passage and approval.

AUDITOR'S CERTIFICATE. I HEREBY CERTIFY that the appropriation made, or indebtedness incurred, by reason of the provisions of the annexed ofdinance, can be made or incurred without the violation of any of the provisions of the Charter of the City of San Diego, California. Dated 1-10 1927

H. L. MOODY

Auditor of the City of San Diego, California. Passed and adopted by the Common Council of the City of San Diego; California, this lOth day of January, 1927, by the following vote, to-wit: AYES-Councilmen Bruschi, Heilbron, Held, Maire and Stewart NOES-None ABSENT - None and signed in open session thereof by the President of said Common Council, this lOth day of January, 1927.

L. C. MAIRE

President Pro Tempore of the Common Council of the City of San Diego, California.

I HEREBY CERTIFY That the foregoing ordinance was by a two-thirds vote of all the members of the said Common Council, present, put on its final passage at its first reading, this loth day of January, 1927.

· · · · ·

(SEAL)

ALLEN H. WRIGHT

City Clerk of the City of San Diego, California, and Ex-officio Clerk of the Common Council of the said City of San Diego.

By FRED W. SICK

Deputy.

1.95

I HEKEBY APPROVE the foregoing ordinance this loth day of January, 1927. L. C. MAIRE

(SEAL) Attest: Mayor pro tempore of the City of San Diego, California. ALLEN H. WRIGHT

City Clerk of the City of San Diego, qCalifornia. By FRED W. SICK

Deputy.

O R D I NANCE NO. 10854

AN ORDINANCE PROVIDING FOR THE LEASING BY PUBLIC AUCTION OF LAND BELONGING TO THE CITY OF SAN DIEGO NOT DEDICATED OR RESERVED TO PUBLIC USE.

WHEREAS, the Common Council is of the opinion that certain lands hereinafter described, and which are not dedicated or reserved to the public use, and which are owned by The City of San Diego, should be leased in order to provide income and revenue for said municipality, NOW, THEREFORE,

BE IT ORDAINED By the Common Council of The City of San Diego, as follows:

Section 1. That the Superintendent of the Purchasing Department of The City od San Diego be, and he is hereby authorized and directed to sell at public auction a lease of the following described property belonging to The City of San Diego, and which is not dedicated or reserved to the public use by said City:

That certain real property situated in the County of San Diego, State of California, and particularly described as follows, to-wit: Beginning at the Northeast corner of the "M. Barnett" Tract; thence South 18° 27.75' West 350 feet more or less to an intersection with the Southeasterly line of that road known as Relocation Route No. 3, Division 1, for true point of beginning; thence South 18° 27.75' West 1261.8 feet more or less to an intersection with the 315 foot U.S.G.S. contour line of Hodges Reservoir; thence Northerly, Southerly and Westerly along said 315 foot U.S.G.S. contour of Hodges Reservoir 2300 feet more or less to a point; thence Northwest 350 feet more or less to an intersection with the Southeasterly line of Relocation Route No. 3, Division 1; thence northeasterly along the Southeasterly line of said Relocation Route No. 3, Division 1 to the point of beginning; EXCEFTING therefrom that parcel of land situated above the 330 foot U.S.G.S. contour leased to J.B.Ashby in 1926 and excepting therefrom that parcel of land consisting of one acre more or less with buildings thereon leased to Hopkins in 1926.

Said sale of said lease shall be made at public auction after publication of notice thereof for at least three (3) weeks. Said lease shall be for a term of years ending December 31, 1929, and shall be made to the highest responsible bidder.

Said lease shall contain a clause reserving to the Common Council of said City the right to terminate said lease at any time before the expiration of the term provided in said lease upon payment to the lessee of any damages dustained by the lessee by reason of the termination of said lease.

Said lease before being executed on behalf of said City shall be approved by the Common Council, and the execution thereof shall be first authorized by a resolution adopted by said Common Council.

Section 2. This ordinance shall take effect and be in force on the thirty-first day from and after its passage and approval.

AUDITOR'S CERTIFICATE. I HEREBY CERTIFY that the appropriation made, or indebtedness incurred, by reason of the provisions of the annexed ordinance, can be made or incurred without the violation of any of the provisions of the Charter of the City of San Diego, California.

Dated 1-10 1927.

H. L. MOODY

Auditor of the City of San Diego, Californial Passed and adopted by the Common Council of the City of San Diego, California, this 10th day of January 1927, by the following vote, to-wit: ' AYES-Councilmen Bruschi, Heilbron, Held, Maire and Stewart

NOES- None

ABSENT - None

(SEAL)

(SEAL) Attest:

and signed in open session thereof 2by the President of said Common Council, this 10th day of January, 1927.

L. C. MAIRE

President pro tempore of the Common Council of the City of San Diego, Californial

I HEREBY CERTIFY that the foregoing ordinance was by a two-thirds vote of all the members of the said Common Council, present, put on its final passage at its first reading, this 10th day of January 1927.

ALLEN H. WRIGHT

City Clerk of the ^City of San Diego, California, and Ex-officio Clerk of the Common Council of the said City of San Diego. _

By FRED W. SICK Deputy

I HEREBY APPROVE the foregoing ordinance this loth day of January, 1927.

L. C. MAIRE

Mayor Pro Temporecof the City of San Diego, California.

- ALLEN H. WRIGHP City Clerk of the City of San Diego, California.

By FRED W. SICK

Deputy.

ORDINANCE NO. 10855

AN ORDINANCE APPROPRIATING THE SUM OF \$28,500.00 FROM THE WATER DEPRECIATION FUND FOR THE PURPOSE OF REPLAC-ING DEPRECIATED WATER MAINS IN PORTIONS OF POLK AVENUE AND ALLEY SOUTH OF ADAMS AVENUE AND EAST OF 31SP STREET.

BE IT ORDAINED, By the Common Council of The City of San Diego, as follows: Section 1. That the sum of Twenty Thousand Dollars (\$20,000.00), or so much thereof as may be necessary, be, and the same is hereby set aside and appropriated out of the Water Depreciation Fund for the purpose only and exclusively of replacing depreciated water mains in Polk Avenue, from Euclid Avenue west, in the City of San Diego.

in Polk Avenue, from Euclid Avenue west, in the City of San Diego. Section 2. That the sum of Eight Thousand Five Hundred Dollars (\$8,500.00), or so much therof as may be necessary, be, and the same is hereby set aside and appropriated out of the Water Depreciation Fund for the purpose only and exclusively of replacing depreciated water mains in the Alley south of Adams Avenue and each of 31st Street, in the City of San Diego.

196Section 3. This ordinance shall take effect and be in force on the thirty-first day from and after its passage and approval. AUDIFOR'S CERFIFICATE. I HEREBY CERTIFY that the appropriation made, or indebtedness incurred, by reason of the provisions of the annexed ordinance, can be made or incurred with out the violation of any of the provisions of the Charter of the City of San Diego, Californial Dated 1-10 1927. H. L. MOODY Auditor of the City of San Diego, California. Passed and adopted by the Common Council of the City of San Diego, California, this 10th day of January, 1927, by the following vote, to-wit: AYES- Councilmen Bruschi, Heilbron, Held, Maire and Stewart. NOES- None ABSENT - None. and signed in open session thereof by the President of said Common Council, this 10th day of January 1927. L. C. MAIRE President Pro Tempore of the Common Council of the City of San Diego, California. I HEREBY CERFIFY that the foregoing ordinance was by a two-thirds vote of all the members of the said Common Council, present, put on its final passage at itsefirst reading, this 10th day of January, 1927. ALLEN H. WRIGHT City Clerk of the City of San Diego, California, and Ex-officio Clerk of the Common Council of the said City of San Diego. (SEAL) , By FRED W. SICK Deputy. I HEREBY APPROVE the foregoing ordinance this 10th day of January, 1927. L. C. MAIRE 1 (SEAL) Attest: 'Mayor prottempore of the City of San Diego, California. ALLEN H. WRIGHT City Clerk of the City of San Diego, California. By FRED W. SICK Deputy. I HEREBY CERTIFY, that the above and foregoing is a full, true and correct copy of Ordinances, Nos. 10845, 10846, 10847, 10848, 10849, 10850, 10851, 10852, 10853, 10854, 10855 as adopted by the Common Council of said City on the 10th day of January, 1927 and approved by the Mayor of said City on the 10th day of January, 1927. ALLEN H. WRIGHT City Clerk of the City of San Diego, California. By Cuaust Deputy. ORDINANCE NO. 10856 AN ORDINANCE CREATING THE POSITION OF EXECUTIVE SECRETARY OF THE CITY EMPLOYEES' RETIREMENT SYSTEM OF THE CITY OF SAN DIEGO, AND FIXING THE COMPENSA-TION APPURTENANT THERETO. BE IT ORDAINED By the Common Council of The City of San Diego, as follows: Section 1. That the position of Executive Secretary of the City Employees' Retirement System of The City of San Diego be, and the same is hereby created. Section 2. That the compensation to be paid to the person employed to fill the position hereby created shall be from one hundred fifty dollars (\$150.00) to three hundred dollars (\$300.00) per month, payable from the City Employees' Retirement Fund of The City of San Diego. Section 3. This ordinance shall take effect and be in force on the thirty-first day from and after its passage and approval. AUDITOR'S CERTIFICATE. I HEREBY CERTIFY that the appropriation made, or indebtedness incurred, by hreason of the provisions of the annexed ordinance, can be made or incurred without the violation of any of the provisions of the Charter of the City of San Diego, California. Dated January 10 1927. H. L. MOODY Auditor of the City of San Diego, California.

Chief Deputy. Passed and adopted by the Common Council of the City of San Diego, California, this 11th day of January, 1927, by the following vote, to-wit: AYES_Councilmen Bruschi, Heilbron, Held and Maire NOES-Councilman Stewart ABSENT - None and signed in open session thereof by the President of said Common Council, this 11th day of January, 1927. L. C. MAIRE President pro tempore of the Common Council of the City of San Diego, California. I HEREBY CERTIFY that the foregoing ordinance was by a two-thirds vote of all the members of the said Common Council, present, put on its final passage at its first reading, this 11th day of January 1927. ALLEN H. WRIGHT City Clerk of the City of San Diego, California, and Ex-Officio Clerk of the Common Council of the City of San Diego. (SEAL) By FRED W. SICK Deputy. I HEREBY APPROVEt the foregoing ordinance this 11th day of January, 1927. L. C. MAIRE (SEAL) Attest: Mayor pro tempore of the City of San Diego, California. ALLEN H. WRIGHT' City Clerk of the City of San Diego, California. By FRED W. SICK Deputy.

By C. K. STOUR,

1.97

11 10

O R D I N A N C E NO. 10857 AN ORDINANCE CREATING THE POSITION OF JUNIOR CLERK IN THE PURCHASING DEPARPMENT OF THE CITY OF SAN DIEGO, AND FIXING THE COMPENSATION APPURTENANT THERETO, AND APPROPRIATING THE SUM OF \$1380.00 FROM ITEM 1111, PURCHASE STORE & WAREHOUSE FUNDY IN PAYMENT OF SUCH SALARY.

BE IT ORDAINED By the Common Council of The City of San Diego, as follows: Section 1. That the position of Junior Clerk in the Purchasing Department of The City of San Diego be, and the same is hereby created.

Section 2. That the compensation to be paid to the person appointed to fill the position hereby created shall be one hundred twenty dollars (\$120.00) per month.

Section 3. That the sum of thirteen hundred eighty dollars (\$1380.00) be, and the same, is hereby set aside and appropriated off of Purchase Store & Warehouse Fund of The City of San Diego, for the purpose only and exclusively of providing funds with which to pay the salary of Junior Clerk in the Purchasing Department for eleven and one-half (11-1/2) months of 1927.

Section 4. That this ordinance shall take effect and be in Force on the thirty-first day from and after its passage and approval.

AUDITOR'S CERTIFICATE, I HEREBY CERTIFY that the appropriation made, or indebtedness incurred, by reason of the provisions of the annexed ordinance, can be made or incurred without the violation of any of the provisions of the Charter of the City of San Diego, California. Dated 1-10 1927.

H. L. MOODY

Auditor of the City of San Diego, California.

Passed and adopted by the Common Council of the City of San Diego, California, this 11th day of January, 1927, by the following vote, to-wit:

AYES-Councilmen Bruschi, Heilbron, Held, Maire and Stewart NOES- None

ABSEMT-None

(SEAL)

and signed in open session thereof by the President of said Common Council, this 11th day of January, 1927.

L. C. MAIRE

President pro tempore of the Common Council of the City of San Diego, California.

I HEREBY CERTIFY that the foregoing ordinance was by a two-thirds vote of all the members of the said Common Council, present, put on its final passage at its first reading, this llth day of January, 1927.

ALLEN H. WRIGHT

City Clerk of the City of San Diego, California, and Ex-officio Clerk of the Common Council of the said City of San Diego.

By FRED W. SICK Deputy.

I HEREBY APPROVE the foregoing ordinance this 11th day of January, 1927.

L. C. MAIRE ·

(SEAL) Attest: Mayor Pro tempore of the City of Sam Diego, California. ALLEN H. WRIGHT

City Clerk of the City of San Diego, California.

By FRED W. SICK Deputy

I HEREBY CERTIFY, that the above and foregoing is a full, true and correct copy of Ordinances, Nos. 10856 and 10857 of Ordinances as adopted by the Common Council of said City on the 11th day January, 1927 and approved by the Mayor of said City on the 11th day of January, 1927.

ALLEN HH WRIGHT City Clerk of the City of San Diego, California. crom Deputy.

O R D I N AN CEV NO. 10858 AN ORDINANCE NAMING CERTAIN UNNAMED STREETS, IN THE CITY OF SAN DIEGO, CAL.

BE IT ORDAINED by the Common Council, of the City of San Diego, California, as follows: Section, 1. That certain unnamed streets in the City of San Diego, California be, and the same are hereby named as follows:

That certain unnamed street, being a continuation of West Atlantic Street, extending through Pueblo Lot 326 and Pueblo Lot 327, between Witherby Street and Barnett Avenue, said street being 75 feet in width, be, and the same is hereby named West Atlantic Street.

That the unnamed street extending from the northeasterly line of the above described West Atlantic Street, in an easterly direction through Pueblo Lot 326 to the northwesterly line of Witherby Street, said street being 75 feet in width, be, and the same is hereby named Subway Street.

Section 2. That all Ordinances and parts of Ordinances in conflict with the provisions of this Ordinance be; and the same are hereby repealed.

Section 3. This ordinance shall take effect and be in force immediately upon its passage and approval.

Passed and adopted by the Common Council of the City of San Diego, California, this 17th day of January, 1927, by the following vote, to-wit:

AYES-Councilmen Bruschi, Heilbron, Held, Maire and Stewart -

NOES- None

S

ABSENT-None

and signed in open session thereof by the President of said Common Council, this 17th day of January, 1927.

L. C. MAIRE

PRESIDENT Pro Tempore of the Common Council of the City of

San Diego, California.

I HEREBY CERTIFY that the foregoing ordinance was by a two-thirds vote of all the members of the said Common Council, present, put on its final passage at its first reading, this 17th day of January, 1927.

'ALLEN H. WRIGHT

City Clerk of the City of San Diego, California and Expofficio Clerk of the Common Council of the said City of San Diego. By FRED W. SICK, Deputy.

(SEAL)

I HEREBY APPROVE the foregoing ordinance this 17th day of January, 1927. L. C. MAIRE

Mayor Pro Tempore of the City of San Diego, California.

(SEAL) ATTEST: ALLEN H. WRIGHT City Clerk of the City of San Diego, California. By FRED W. SICK Deputy.

198

4

Ţ

O R D I N AN C E NO. 10859.

AN ORDINANCE ESTABLISHING THE GRADE OF THE ALLEY IN BLOCK 1. O'NEALLS TERRACE, IN THE CITY OF SAN DIEGO, CALIFORNIA, BE-TWEEN THE NORTHERLY LINE OF REDWOOD STREET AND THE SOUTHER-LY LINE OF THORN STREET.

BE IT ORDAINED, by the Common Council, of the City of San Diego, California, as follows:

Section 1. That the grade of the alley in Block 1 O'Nealls Terrace in the City of San Diego, California, between the northerly line of Redwood Street and the southerly line of Thorn Street, be, and the same is hereby established follows:

At the intersection of the westerly line of said alley with the northerly line of Redwood Street, establish the grade at 313.55 feet; at the intersection of the easterly line of said alley with the northerly line of Redwoos Street, at 313.95 feet.

At a point on the easterly line of said alley distant 20 feet northerly from the northerly line of Redwood Street, establish the grade at 314.80 feet; at a point on the east erly line of said alley distant 20 feet northerly from the last named point, at 315.50; at a point on the easterly line of said alley distant 20 feet northerly from the last named point, at 315.80 feet; at a point on the easterly line of said alley distant 360 feet northerly from the last named point, at 317.30 feet; at a point on the easterly line of said alley distant 100 feet northerly from the last named point, at 320.30 feet.

At a point on the westerly line of said alley distant 20 feet northerly from the northerly line of Redwood Street, establish the grade at 314.50 feet; at a point on the west erly line of said alley distant 20 feet northerly from the last named point, at 315.20 feet; at a point on the westerly line of said alley distant 20 feet northerly from the last named point, at 315.50 feet; at a point on the westerly line of said alley distant 360 feet north-erly from the last named point, at 317.30 feet; at a point on the westerly line of said alley distant 100 feet northerly from the last named point, at 320.00 feet. At the intersection of the westerly line of said alley with the southerly line of

Thorn Street, at 321.10 feet; at the intersection of the easterly line of said alley with the southerly line of Thorn Street, at 321.00 feet.

Section 2. And the grades of said alley between the points hereinabefore mentioned shall have a uniform ascent and descent; all of said grade elevations to be above the datum line of levels as fixed by Ordinance No. 3950 of the Ordinances of said City.

Section 3. This Ordinance shall take effect and be in force immediately upon its passage and approval.

Passed and adopted by the Common Council of the City of San Diego, California, this 17th day of January, 1927, by the following vote, to-wit: AYES-Councilmen Bruschi, Heilbron, Held, Maire and Stewart

NOE**S-**None

ABSENT-None

and signed in open session thereof by the President of said Common Council, this 17th day of January, 1927.

L. C. MAIRE

President pro tempore of the Common Council of the City of San Diego, California.

I HEREBY CERTIFY that the foregoing ordinance was by a two-thirds vote of all the members of the said Common Council, present, put on its final passage at its first reading, this 17th day of January, 1927.

ALLEN H. WRIGHT

(SEAL)

City Clerk of the City of San Diego, California, and Ex-officio Clerk of the Common Council of the said City of San Diego.

> By FRED W. SICK Deputy.

I HEREBY APPROVE the foregoing ordinance this 17th day of January, 1927.

L. C. MAIRE

Mayor pro tempore of the City of San Diego, California.

ALLEN H. WRIGHT City Clerk of the City of San Diego, California.

By FRED W. SICK

(SEAL) ATTEST:

Deput y.

O R D I N A N C E NO. 10860

AN ORDINANCE AUTHORIZING A MAJORITY OF THE MEMBERS OF THE COMMON COUNCIL OF THE CITY OF SAN DIEGO TO ENTER INFO A LEASE WITH MRS. S. B. AMES, OF CERTAIN LAND BELONGING TO SAID CITY.

BE IT ORDAINED By the Common Council of The City of San Diego, as follows: Section 1. A majority of the members of the Common Council of The City of San Diego are hereby authorized and empowered to enter into a lease with Mrs. S. B. Ames, for the leasing to said Mrs. S. B. Ames of the following described property:

Lot 151, Morena, in the City of San Diego, County of San Diego, State of California, according to Amended Mappthereof No. 809, on file in the office of the County Recorder of said County.

Section 2. That said lease shall provide for a yearly rental of twenty dollars (\$20,00), and said lease shall extend over a period of one year beginning on the 14th day of September, 1926, and ending on the 14th day of September, 1927.

Section 3. Said lease shall further contain the provision that the same may be terminated at any time upon thirty days' notice by the lessor, with a proportionate refund to the lessee of any rentals paid in advance; and said lease shall further contain the provision that the lessee shall keep the said premises and improvements thereon in good condition and Mreparie, reasonable wear and damage by the elements excepted.

Section 4. This ordinance shall take effect and be in force on the thirty-first day from and after its passage and approval.

Passed and adopted by the Common Council of the City of San Diego, California, this 17th day of January, 1927, by the following vote, to-wit: AYES-Councilmen Bruschi, Heilbron, Held, Maire and Stewart NOES-None ABSENT-None and signed in open session thereof by the President of said Common Council, this 17th day of January, 1927.

L. C. MAIRE

President pro tempore of the Common Council of the City of San Diego, California.

I HEREBY CERTIFY that the foregoing ordinance was by a two-thirds vote of all the members of the said Common Council, present, put on its final passage at its first reading, this 17th day of January, 1927.

ALLEN H. WRIGHT

(SEAL)

City Clerk of the City of San Diego, California, and Ex-officio Clerk of the Common Council of the said City of San Diego. By FRED W. SICK,

Deputy.

I HEREBY APPROVE the foregoing ordinance this 17th day of January, 1927.

L. C. MAIRE

(SEAL) ATTEST: Mayor pro tempore of the City of San Diego, California. ALLEN H. WRIGHT

City Clerk of the City of San Diego, California. By FRED W. SICK

Deputy.

ORDINANCE NO. 10861

AN ORDINANCE AUTHORIZING A MAJORITY OF THE MEMBERS OF THE COMMON COUNCIL OF THE CITY OF SAN DIEGO TO ENTER INTO AN AGREEMENT OF LEASE WITH THE SERVICE GARAGE FOR GARAGE SPACE.

BE IT ORDAINED By the Common Council of The City of San Diego, California, as follows: Section 1. A majority of the members of the Common Council be, and they are hereby authorized and directed to enter into an agreement of lease with the Service Garage, whereby the said Service Garage will lease and let to The City of San Diego for a period of one (1) year, beginning on the first day of January, 1927, and ending on the thirty-first day of December, 1927, that certain space now occupied by the Department of Police of said City and situate in that garage known as the Service Garage, located at Second and G Streets, in said City, at a term rental of three hundred and sixty dollars (\$360.00), payable monthly at the rate of thirty dollars (\$30.00).

Section 2. The premises to be leased are to be occupied by the Police Department of The City of San Diego for garage purposes.

Section 3. This ordinance shall take effect and be in force on the thirty-first day from and after its passage and approval.

AUDITOR'S CERTIFICATE. I HEREBY CERTIFY that the appropriation made, or indebtedness incurred, by reason of the provisions of the annexed ordinance, can be made or incurred with out the violation of any of the provisions of the Charter of the City of San Diego, California. Dated 1-15 1927

H. L. MOODY

Auditor of the City of San Diego, California. Passed and adopted by the Common Council of the City of San Diego, California, this 17th day of January, 1927, by the following vote, to-wit: AYES-Councilmen Bruschi, Heilbron, Held, Maire and Stewart. NOES- None

ABSENT -None

and signed in open session thereof by the President of said Common Council, this 17th day of January, 1927.

L. C. MAIRE

President Pro Tempore of the Common Council of the City of San Diego, California.

I HEREBY CERTIFY that the foregoing ordinance was by a two-thirds vote of all the members of the said Common Council, present, put on its final passage at its first reading, this 17th day of January, 1927.

ALLEN H. WRIGHT

.80

City Clerk of the City of San Diego, California, and Ex-officio (SEAL) Clork of the Common Council of the Said City of San Diego. By FRED W. SICK Deputy. I HEREBY APPROVE the foregoing ordinance this 17th day of January, 1927. L. C. MAIRE (SEAL) ATTEST: Mayor pro tempore of the City of San Diego, California. ALLEN H. WRIGHT City Clerk of the City of San Diego California. By FRED W. SICK Deputy.

ORDINANCE NO. 10862.

AN ORDINANCE APPROPRIATING THE SUM OF \$2,352.80 FROM THE TREE PLANTING AND MAINTENANCE FUND, FOR THE PUR-POSE OF PLANFING THE PARKING SPACES IN EL CAJON AVE-NUE, FROM PARK BOULEVARD EAST.

BE IT ORDAINED By the Common Council of The City of San Diego, as follows: Section 1. That the sum of two thousand three hundred fifty-two and 80/100 dollars (\$2,352.00), or so much thereof as may bennecessary, be, and the same is hereby set aside and appropriated out of the Tree Planting and Maintenance Fund of The City of San Diego, for the purpose only and exclusively of planting the parking spaces in El Cajon Avenue, in said City, from Park Boulevard east to Boundary Street.

Section 2. This ordinance shall take effect and be in force on the thirty-first day from and after its passage and approval.

200	
AUDITOR'S CERTIFICATE. I HEREBY CERTIFY that the appropriation made, or-indebtedness incurred, by reason of the provisions of the annexed ordinance, can be made or incurred with- out the violation of any of the provisions of the Charter of the City of San Diego, Californ Dated 1-14 1927	
H. L. MOODY Auditor of the City of San Diego, California. Passed and adopted by the Common Council of the City of San Diego, California, this	
17th day of January, 1927, by the following vote, to-wit: AYES-Councilmen Bruschi, Heilbron, Held, Maire and Stewart	
NOES- None ABSENT None and signed in open session thereof by the President of said Common Council, this 17th day of	
January, 1927. L. C. MAIRE President pro tempore of the Common Council of the City of	
San Diego, California. I HEREBY CERTIFY That the foregoing ordinance was by a twopthirds vote of all the members of the said Common Council, present, put on its final passage at its first reading,	
this 17th day of January, 1927. ALLEN H. WRIGHT City Clerk of the City of San Diego, California, and Ex-officio	
(SEAL) Clerk of the Common Council of the said City of San Diego. By FRED W. SICK	
DEPUTY. I HEREBY APPROVE the foregoing ordinance this 17th day of January, 1927.	
L. C. MAIRE (SEAL) ATTEST: Mayor pro tempore of the City of San Diego, California ALLEN H. WRIGHT	î.
City Clerk of the City of San Diego, California. By FRED W. SICK	
Deputy.	· .
ORDINANCE AUTHORIZING PURCHASE IN THE OPEN MARKET, WITHOUT ADVERTISING FOR BIDS, OF TWO ONE2MAN GRADERS	
BE IT ORDAINED, By the Common Council of The City of San Diego, as follows: Section 1. That the Superintendent of the Purchasing Department be, and he is here- by authorized and directed to purchase in the open market, without advertising for bids, two one-man graders, funds for the purchase of which have been heretofore set aside and appro- priated by Section One of Ordinance No. 10827 Section 1. of the Ordinances of The City of	
San Diego. Section 2. This ordinance shall take effect and be in force on the thirty-first day from and after its passage and approval.	
AUDITOR'S CERTIFICATE. I HEREBY CERTIFY that the appropriation made, or indebtedness incurred, by reason of the provisions of the annexed ordinance, can be made or incurred with out the violation of any of the provisions of the Charter of the City of San Diego, Californi	<u> </u>
Dated 1-17 1927 H. L. MOODY Auditor of the City of San Diego, California.	
Passed and adopted by the Common Council of the City of San Diego, California, this 17th day of January, 1927, by the following vote, to-wit: AYES-Councilmen Bruschi, Held, Maire and Stewart	
NOES- Councilman Heilbron ABSENT- None	
and signed in open session thereof by the Presidnet of said Common Council, this 17th day of January, 1927. L. C. MAIRE	
President pro tempore of the Common Council of the City of San Diego, California.	
I HEREBY CERTIFY that the foregoing ordinance was by a two-thirds vote of all the members of the said Common Council, present, put on its final passage at its first reading, this 17th day of January, 1927. ALLEN H. WRIGHT	
(SEAL) City Clerk of the City of San Diego, California, and Ex-officio Clerk of the Common Council of the said City of San Diego.	

Deputy. I HEREBY APPROVE the foregoing ordinance this 17th day of January, 1927.

L. C. MAIRE

(SEAL) ATTEST: . . . Mayor pro tempore of the City of San Diego, California. ALLEN H. WRIGHT

City Clerk of the City of San Diego, California.

By FRED W. SICK

1

Deputy.

ORDINANCE NO. 10864

AN ORDINANCE AUTHORIZING THE PURCHASE IN THE OPEN MARKET, WITHOUF ADVERTISING FOR BIDS, OF TWO TRUCKS, ONE ADDRESSOGRAPH MACHINE AND GRAPHOTYPE MACHINE, FIVE TYPEWRITERS, AND ONE CHANGE-MAKING MACHINE FOR THE USE OF THE OPERATING DEPARTMENT OF THE CITY OF SAN DIEGO, AND APPROPRIATING THE SUM OF \$140.00 FROM FUNDS HERETOFORE SET ASIDE AND APPROPRIATED BY ORD-INANCE NO. 10827 FOR THE PURCHASE OF ONE CHANGE-MAKING MACHINE.

BE IT ORDAINED By the Common Council of The City of San Diego, as follows: Section 1. That the Superintendent of the Purchasing Department of The City of San Diego be, and he is hereby authorized and directed to purchase in the open market, without advertising for bids, the following trucks and office equipment for the use of the Operating Department of said City: 1 one-ton truck;

1 five-ton truck

1 addressograph machine and graphotype machine

5 typewriters

1 change-making machine.

Section 2. That said trucks shall be purchased with funds heretofore appropriated and set aside by the terms and provisions of Section 1 of Ordinance No. 10827 of the ordinances of said City, approved December 31, 1926; that saiddaddressograph machine and graphotype machine shall be purchased with funds heretofore appropriated and set aside by the terms and provisions of Section 2 of said Ordinance No. 10827; that said typewriters shall be purchased with funds heretofore appropriated and set aside by the terms of Section 3 of said Ordinance No. 10827.

Section 3. That the sum of one hundred forty dollars (\$140.00), or so much thereof as may be necessary, be, and the same is hereby set aside and appropriated out of the funds heretofore appropriated and set aside by the terms and provisions of Section 2 of said Ordinance No. 10827 for the purpose only and exclusively of purchasing said change-making machine.

Section 4. This ordinance shall take effect and be in force on the thirty-first day from and after its passage and approval. AUDITOR'S CERTIFICATE. I HEREBY CERTIFY that the appropriation made, or indebtedness

AUDIFOR'S CERTIFICATE. I HEREBY CERTIFY that the appropriation made, or indebtedness incurred, by reason of the provisions of the annexed ordinance, can be made or incurred without the violation of any of the provisions of the Charter of the City of San Diego, California. Dated 1-14 1927.

H. L. MOODY

Auditor of the City of San Diego, California. Passed and adopted by the Common Council of the City of San Diego, California, this 17th day of January, 1927, by the following vote, to-wit: AYES-Councilmen Bruschi, Heilbron, Held, Maire and Stewart NOES-None ABSENT-None

and signed in open session thereof by the President of said Common Council, this 17th day of January, 1927.

L. C. MAIRE

President, pro tempore of the Common Council of the City of San Diego, California.

I HEREBY CERTIFY that the foregoing ordinance was by a two-thirds vote of all the members of the said Common Council, present, put on its final passage at its first reading, this 17th day of January, 1927.

ALLEN H. WRIGHT

(SEAL)

City Clerk of the City of San Diego, California, and Ex-officio Clerk of the Common Council of the said City of San Diego. By FRED W. SICK

Deputy. I HEREBY APPROVE the foregoing ordinance this 17th day of January, 1927. L. C. MAIRE

(SEAL) ATTEST: ALLEN H. WRIGHT City Clerk of the City of San Diego, Calfironia. By FRED W. SICK

Deputy.

ORDINANCE AUTHORIZING THE PURCHASE IN THE OPEN AN ORDINANCE AUTHORIZING THE PURCHASE IN THE OPEN MARKET, WITHOUT ADVERTISING FOR BIDS, OF TWO CON-TINENTAL MOTORS, TWO FRONT MEMBER SUPPORTS, TWO REAR MEMBER SUPPORTS NO. 21 C 36, TWO REAR MEMBER SUPPORTS, NO. 21 C 27, AND TWO FANS, COMPLETE, FOR THE USE OF THE OPERATING DEPARTMENT OF THE CITY OF SAN DIEGO.

BE IT ORDAINED By the Common Council of The City of San Diego, as follows: Section 1. That the Superintendent of the Purchasing Department of The City of San Diego be, and he is hereby authorized and directed to purchase in the open market, without advertising for bids

2 L-4 Continental Motors

2 Front member supports

2 Rear member supports, No. 21 C 36

2 Rear member supports, No. 21 C 27

2 Fans, complete,

for the use of the Operating Department of said City. That said equipment shall be purchased with funds heretofore set aside and appropriated by the terms and provisions of Section 1 of Ordinance No. 10827 of the ordinances of said City, approved December 31, 1926.

Section 2. This ordinance shall take effect and be in force on the thirty-first day from and after its passage and approval.

AUDITOR'S CERTIFICATE. I HEREBY CERTIFY that the appropriation made, or indebtedness incurred, by reason of the provisions of the annexed ordinance, can be made or incurred without the violation of any of the provisions of the Charter of the City of San Diego, California. Dated 1-14, 1927.

H. L. MOODY

Auditor of the City of San Diego, California.

Passed and adopted by the Common Council of the City of San Diego, California, this 17th day of January, 1927, by the following vote, to-wit: AWES-Councilmen Bruschi, Heilbron, Held, Maire and Stewart

NOES-None ABSENT-None

and signed in open session thereof by the President of said Common Council, this 17th day of January, 1927.

L. C. MAIRE

- President pro tempore of the Common Council of the City of San Diego, California.

I HEREBY CERPIFY that the foregoing ordinance was by a two-thirds vote of all the members of the said Common Council, present, put on its final passage at its first reading, this 17th day of January, 1927.

ALLEN H. WRIGHT

City Clerk of the City of San Diego, California, and Ex-officio Clerk of the Common Council of the said City of San Diego. By FRED W. SICK

(SEAL)

Deputy.

I HEREBY APPROVE the foregoing ordinance this 17th day of January, 1927. L. C. MAIRE (SEAL) ATTEST: Mayor pro tempore of the City of San Diego, California. ALLEN H. WRIGHT City Clerk of the City of San Diego, California, By FRED W. SICK Deputy. ORDINANCE NO. 10866 AN ORDINANCE APPROPRIATING THE SUM OF \$17,000.00 FROM THE SUTHERLAND DAM BOND FUND OF THE CITY OF SAN DIEGO, FOR THE PURCHASE OF CERTAIN LAND WITHIN THE SAN VICENTE RESERVOIR BASIN. BE IT ORDAINED By the Common Council of The City of San Diego, as follows: Section 1. That the sum of seventeen thousand dollars (\$17,000.00) be, and the same is hereby set aside and appropriated out of the Sutherland Dam Bond Fund of The City of San Diego, for the purpose only and exclusively of purchasing from Henry Frati, Enfrosia Pedrini and Mary Benassi, the following described property within the San Vicente Reservoir Basin, in the County of San Diego, State of California, to-wit: All that portion of the northwest quarter of the south-east quarter and the southwest quarter of the southeast quarter and the southeast quarter of the southeast quarter of Section 30, Pownship 14 South, Range 1 East, S.B.M., (excepting therefrom 17.4 acres sold to L. H. Arnold). Also, all of the west half of the southwest quarter of Section 29, township 14 South, Range 1 East, S.B.M. Section 2. This ordinance shall take effect and be in force on the thirty-first day from and after its passage and approval. AUDITOR'S CERTIFICATE. I HEREBY CERTIFY that the appropriation made, or indebtedness incurred. by reason of the provisions of the annexed ordinance, can be made or incurred with out the violation of any of the provisions of the Charter of the City of San Diego, California. Dated 1-17 1927. H. L. MOODY Auditor of the City of San Diego, California. Passed and adopted by the Common Council of the City of San Diego, California, this 17th day of January, 1927, by the following vote, to-wit: AYES-Councilmen Bruschi, Heilbron, Held, Maire and Stewart NOES-None ABSEM -None and signed in open session thereof by the President of said Common Council, this 17th day of January, 1927. L. C. MAIRE President pro tempore of the Common Council of the City of San Diego, California. I HEREBY CERTIFY that the foregoing ordinance was by a two-thirds vote of all the members of the said Common Council, present, put on its final passage at its first reading, this 17th day of January, 1927. ALLEN H. WRIGHT City Clerk of the City of San Diego, California, and Ex-officio (SEAL) Clerk of the Common Council of the said City of San Diego. By FRED W. SICK Deputy. I HEREBY APPROVE the foregoing ordinance this 17th day of January, 1927. L. C. MAIRE (SEAL) ATTEST: Mayor pro tempore of the City of San Diego, California. ALLEN H. WRIGHT City Clerk of the City of San Diego, California. By FRED W. SICK Deput y. ORDINANCE NO. 10867 AN ORDINANCE APPROPRIATING THE SUM OF \$5850.00 FROM THE SUTHERLAND DAM BOND FUND FOR THE PURCHASE OF CERTAIN PROPERTY AT THE RODEN DAM SITE AND ESCROW CHARGES AND FEES FOR CERTIFICATE OF TITLE TO SAID

BE IT-ORDAINED By the Common Council of The City of San Diego, as follows:

PROPERTY.

· 1

.

Section 1. That the sum of fifty-seven hundred fifty dollars (\$5750.00) be, and the same is hereby set aside and appropriated out of the Sutherland Dam Bond Fund of The City of San Diego, for the purpose only and exclusively of purchasing from Theodore George Schwert and Mildred Nehring the following described property at the Roden Dam Site, in the County of San Diego, State of California, to-wit:

The southwest quarter of the southwest quarter of the northwest quarter of Section 28; the southeast guarter of the southeast guarter of the northeast guarter, and the east half of the southeast guarter of Section 29; the north half of the southeast guarter of the northeast quarter and the northeast quarter of the northeast quarter of Section 32; all in Township 12 South, Range 1 East, S.B.M., containing 160 acres, more or less. Section 2. That the sum of one hundred dollars (\$100.00), or so much thereof as may

be necessary, be, and the same is hereby set aside and appropriated out of the Sutherland Dam Bond Fund for the purpose only and exclusively of paying the escrow charges and fees for certificate of title in connection with the transfer of the above described property to The City of San Diego, as provided for in the option heretofore entered into between The City of San Diego and Théodore George Schwert and Mildred Nehring. Section 2. This ordinance shall take effect and be in force on the thirty-first day

from and after its passage and approval. AUDITOR'S CERTIFICATE. I MEREBY CERTIFY that the appropriation made, or indebtedness incurred, by reason of the provisions of the annexed ordinance, can be made or incurred with out the violation of any of the provisions of the Charter of the City of San Diego, California. Dated 1-17, 1927.

H. L. MOODY

Auditor of the City of San Diego, California.

Passed and adopted by the Common Council of the City of San Diego, California, this 17th day of January, 1927, by the following vote, to-wit:

AYESº Councilmem Bruschi, Heilbron, Held, Maire and Stewart NOES- None ABSENT - None and signed in open session thereof by the President of said Common Council, this 17th day of January, 1927.

L. C. MAIRE

President pro tempore of the Common Council of the City of San Diego, California.

I HEREBY CERTIFY that the foregoing ordinance was by a two-thirds vote of all the members of the said Common Council, present, put on its final passage at its first reading, this 17th day of January, 1927.

ALLEN H. WRIGHT

(SEAL)

(SEAL) ATTEST:

City Clerk of the City of San Diego, California, and ex-officio Clerk of the Common council of the said City of San Diego. By FRED W. SICK

Deputy. I HEREBY APPROVE THE foregoing ordinance this 17th day of January, 1927.

L. C. MAIRE

Mayor pro tempore of the City of San Diego, California.

ALLEN H. WRIGHT City Clerk of the City of San Diego, California.

> By FRED W. SICK Deputy.

> > ORDINANCE NO. 10868 AN ORDINANCE AUTHORIZING A MAJORITY OF THE MEMBERS OF THE COMMON COUNCIL OF THE CITY OF SAN DIEGO TO ENTER . INTO A LEASE WITH GRACE B. DIFFENDORF FOR CERTAIN-PUEBLO LANDS OF SAID CITY.

BE IT ORDAINED By the Common Council of The City of San Diego, as follows: -Section 1. That a majority of the members of the Common Council of The City of San Diego be, and they are hereby authorized and directed to enter into a lease with GRACE B. DIFFENDORF, wherein The City of San Diego leases for pasturage and agricultural purposes only to said Grace B. Diffendorf, certain Pueblo Lands belonging to The City of San Diego and located in the County of san Diego, State of California, particularly described as follows:

That portion of Pueblo Lot 1336 of the Pueblo Lands of The City of San Diego particularly described as follows: Beginning at a point on the Northerly line of Pueblo Lot 1336 distant 330 feet westerly from the Northeast corner of said Pueblo Lot; thence North 89° 42' 40" West along the northerly line of said Pueblo Lot a distance of 811.43 feet to a point; thence South 20° 33' 30" East 446.98 feet to a point; thence South 7° 27' West 551.97 feet to a point; thence South 26° 02' 40" East 613.55 feet to a point; thence South 85° 05' 50" East 368.05 feet to a point; thence South 55° 55' 30" East 492.09 feet to a point on the east-erly line of said Pueblo Lot; thence North 0° 23' 13" East along the easterly line of said Pueblo Lot a distance of 1508 feet to a point; thence North 45° 22' West 460.67 feet to the place of beginning; and

The following described portions of Pueblo Lot 1329 of the Pueblo Lands of The City of San Diego: Beginning at a point on the division line between Pueblo Lots 1329 and 1359, distant 220 feet northerly from the southwest corner of Pueblo Lot 1359; thence North 15° O' West along said division line a distance of 1374 feet to a point; thence South 35° 30' 30" West 497.72 feet to a point; thence South 76° 28' 50" West 210.57 feet to a point; thence South 15° 34' East 335.08 feet to a point; thence South 4° 33' 20" West 396.82 feet to a point; thence South 62° 48' 10" East 560.06 feet to a point; thence North 72° 52' 50" East 309.98 feet to the place of beginning; also, beginning at a point on the easterly line of Pueblo Lot 1329 distant 235 feet southerly from the northwest corner of Pueblo Lot 1357; thence South 15° 26' 10" East along the easterly line of Pueblo Lot 1329 a distance of 260 feet to a point; thence South 76° 30' 40" West, 1059.33 feet to a point; thence North 52° 31' 30" West, 373.37 feet to a point; thence North 61° 44' West 247.26 feet to a point on the northerly line of Pueblo Lot 1329; thence North 74° 59'30" East along the northerly line of Pueblo Lot 1329 a distance of 1464 feet to a point; thence South 39° 26' 30" East 258.11 feet to the place of beginning.

Section 2. Said lease shall extend over a period beginning January 1st, 1927 and end ing on the 31st day of December, 1927.

Section 3. Said lease shall recite that the rental to be paid by the lessee for said premises shall be the sum of Fifty Dollars (\$50.00) for said term, said sum to be paid in advance. Section 4. Said lease shall provide that no fences shall be constructed or removed from said lands without the consent of the Manager of Operation of the City of San Diego. Section 5. Said lease shall also recite that said lessee will peaceable and quietly surrender the possession of said premises together with all improvements of any kind or character not situated on any of said land, to The City of San Diego at the end of said term. Section 6. Said lease shall also recite that said lessee shall have no right or auth ority to assign her interest in said lease or in the lands thereby leased, or to sublet the same same without the consent of the Common Council, in writing, having first been obtained. Section 7. This ordinance shall take effect and be in force on the thirty-first day from and after its passage and approval. Passed and adopted by the Common Council of the City of San Diego, California, this 17th day of January 1927, by the following vote, to-wit: AYES = Councilmen Bruschi, Heilbron, Held, Maire and Stewart NOES- None ABSENT - None and signed in open session thereof by the President of said Common Council, this 17th day of January, 1927. L. C. MAIRE President pro tempore of the Common Council of the City of San Diego, California. I HEREBY CERTIFY that the foregoing ordinance was by a two-thirds vote of all the members of the said Common Council, present, put on its final passage at its first reading, this 17th day of January, 1927. ALLEN H. WRIGHT City Clerk of the City of San Diego, California, and Ex-officio Clerk of the Common Council of the said City of San Diego. (SEAL) By FRED W. SICK -Deputy.

1

I HEREBY APPROVE the foregoing ordinance this 17th day of January, 1927.

L. C. MAIRE Mayor pro tempore of the City of San Diego, California.

(SEAL) ATTEST: ALLEN H. WRIGHT

City Clerk of the City of San Diego, California. By FRED W. SICK

Deputy.

ORDINANCE NO. 10869

AN ORDINANCE AMENDING SECTION 1 OF ORDINANCE NO. 9210 OF THE ORDINANCES OF THE CITY OF SAN DIEGO, ENTITLED, "AN ORDINANCE OF FINAL GRANT TO THE SAN DIEGO ELECTRIC RAILWAY COMPANY, A CORPORATION, AND TO ITS SUCCESSORS AND ASSIGNS, OF A FRANCHISE AND AUTHORITY TO CONSTRUCT, MAINTAIN AND OPERATE FOR A PERIOD OF FIFTY YEARS A STREET AND INTERURBAN RAILWAY UPON CERTAIN STREETS IN THE CITY OF SAN DIEGO, CALIFORNIA," APPROVED OCTOBER 10, 1923.

BE IT ORDAINED BY the Common Council of The City of San Diego, as follows: Section 1. That Section 1 of Ordinance No. 9210 of the ordinances of The City of San Diego, entitled, "AN Ordinance of final grant to the San Diego Electric Railway Company, a corporation, and to its successors and assigns, of a franchise and authority to construct, maintain and operate for a period of fifty years a street and interurban railway upon certain streets in The City of San Diego, California," approved October 10, 1923, be, and the same is hereby amended to read as follows:

"Section 1. That The City of San Diego hereby grants to the San Diego Electric Railway Company, a corporation, and to its successors and assigns, the franchise and authority to construct, maintain and operate for a period of fifty years from the date of taking effect of this ordinance of final grant, an electric street and interurban railway, including side-tracks, turn-outs, cross-overs, switches and curves, and all necessary and incidental adjuncts and appurtenances of operation, together with single or double pole lines for the support of overhead trolley-wire supports and support-arms or span-wires, and to suspend wires to conduct electricity therein to be used in the operation of said railroads for the purposes of carrying persons and freight, goods, wares and merchandise, express and mail matter, for compensation, on, along, under or over the public streets, thoroughfares, highways, public property and private lands in The City of San Diego, California, along the following lines and routes generally described as follows; to-wit:

Commencing at center of south line of intersection of Fifth Street with L Street, thence northerly upon Fifth Street to center of intersection of Fifth' Street xmuith Washington Street, thence westerly on Washington Street to center of intersection of Washington Street, with Hawk Street, thence northerly on Hawk Street to center of intersection of Hawk Street with Lewis Street, thence westerly on Lewis Street and along Fort Stockton Drive to center of intersection with Trias Street; and also

Commencing at center of intersection of Fifth Street with University Avenue, thence easterly upon University Avenue to the eastern boundary limits of The City of San Diego; also Commencing at center of intersection of Market Street with State Street, thence

northerly on State Street to center of intersection of State Street with Ivy Street; also Commencing in the intersection of Market Street with Kettner Boulevard, thence

running northerly upon Kettner Boulevard to Chalmers Street (sometimes Called Chambers Street); thence northwesterly upon and across Block 168, Middletown, across California Street, upon Hancock Street to a point between Mason Street and Smith Street; thence northwesterly across private_right-of-way across Smith Street; thence northwesterly across private-right-of-way across Wallace Street; thence northwesterly across private right-of-way across Taylor Street thence northwesterly across private right-of-way to the intersection of Kurtz Street and Rosecrans Street, across the intersection of Kurtz Street and Rosecrans Street; thence north westerly across private right-of-way to Midway Drive; thence across Midway Drive (produced northerly, thence northwesterly across private right-of-way to the intersection of West Point Loma Boulevard and Bacon Street; thence northerly on West Point Loma Boulevard to the south end of Mission Bay Bridge; thence upon and across said bridge and northerly along Mission Boulevard, in Mission Beach, to its intersection with the northerly line of Pueblo Lot 1803, and running thence northerly along Mission Boulevard to the north line of Pacific Avenue; thence northerly across private property to Reed Avenue; thence northerly on Allison Street to Beryl Avenue; thence on a curve to the left across Block 78 and Block 41 of Ocean Front to Loring Avenue; thence northerly on a private right-of-way or public street across Partition No. 1 of Public Lot 1783 to Turquoise Avenue; thence northerly across Turquoise Avenue, thence northerly on a private right-of-way across Partition No. 2 of Pueblo Lot 1783 to the north line of Pueblo Lot 1783; thence northerly along Electric Avenue in Bird Rock Addition and Bird Rock City-by-the-Sea to the south line of Pueblo Lot 1773; thence northerly on a private right-of-way Through Pueblo Lot 1258 to the south line of Resubdivision of Prospect Park; thence northerly across Draper Avenue; thence on a private right-of-way across Block G of Resubdivision of Prospect Park; thence northerly on a private right-of-way across Block F of said Prospect Park; thence northerly across Bonair Street; thence northerly on a private right-of-way across Block D of said Prospect Park; thence northerly on a private right-of-way across Block G of said Prospect Park; thence northerly across Nautilus Street; thence northerly across private right-of-way across Block A of said Prospect Park; thence northerly on Fay Street to Prospect Street; also,

Commencing at West Point Loma Boulevard and Bacon Street, running thence southwesterly along Bacon Street to Santa Cruz Avenue to center of its intersection with DeFoe Street;also

Commencing at connection with line hereinbefore described at or near intersection of Hancock Street with Witherby Street and curving westerly to and upon Tide Street and Lytton Street to the main entrance of United States Naval Training Station; also

Commencing at center of intersection of Market Street with Third Street; thence northerly on Third Street to center of intersection of Third Street with B Street; also

Commencing at center of intersection of Market Street with First Street; thence northerly on First Street to center of intersection of Laurel Street; also

Commencing at center of intersection of F Street with Twelfth Street; thence northerly on Twelfth Street to and through Balboa Park to and on Indiana Street, and continuing northerly on Indiana Street and Park Boulevard to center of intersection of Park Boulevard and Adams Avenue; thence easterly along Adams Avenue to the eastern boundary of the City of San Diego; also

Commencing at center of east line of intersection of Broadway with California Street; thence easterly forming a railway depot loop, along Broadway to center of intersection of Broadway with 25th Street; thence northerly along 25th Street to B Street; thence easterly along B Street to 28th Street; thence northerly along 28th Street to Beech Street; thence easterly along Beech Street to 30th Street; thence northerly along 30th Street to Ivy Street; thence curving easterly and northerly through block 62 of Seaman and Choate's Addition to and along Fern Street and 30th Street to Upas Street, thence westerly on Upas Street to 30th Street, thence northerly along 30th Street to center of intersection of 30th Street with Adams Avenue; also commencing at center of west line of intersection of Market Street with Atlantic Street, thence easterly along Market Street to center of intersection of Market Street with 25th Street, thence southerly along 25th Street to center of intersection of said 25th Street with Imperial Avenue; also running from said Market Street southerly upon said Atlantic Street to and along the so-called Santa Fe wharf to the ferry slip of San Diego and Coronado Ferry Company on said wharf; also

205

Commencing at center of intersection of 5th Street with K Street, thence easterly along K Street to 10th Street, thence southerly along 10th Street to center of intersection of 10th Street with Imperial Avenue, thence easterly along Imperial Avenue to center of intersection of Imperial Avenue with 34th Street; also

Commencing at center of intersection of K Street with 10th Street, thence easterly along K Street to center of intersection of K Street with 15th Street; also

Commencing at center of intersection of 13th Street with K Street, thence southerly along 13th Street to center of intersection of L Street; also

Commencing at center of intersection of K Street with 15th Street, thence southerly along 15th Street to center of intersection of 15th Street with Imperial Avenue; also Commencing at center of intersection of Broadway with 16th Street, thence southerly

Commencing at center of intersection of Broadway with 16th Street, thence southerly along 16th Street to N Street, curving easterly upon and along Logan Avenue to 26th Street, thence southerly along 26th Street to National Avenue, thence easterly along National Avenue to 32nd Street, thence southerly along 32nd Street to the United States Navy Repair Depot; also

Commencing at center of intersection of F Street with Kettner Boulevard, thence easterly along F Street to center of intersection of F Street with 16th Street; also

Commencing at center of intersection of Kettner Boulevard with B Street, thence easterly along B Street to center of intersection of B Street with 12th Street; also

Commencing at center of intersection of Imperial Avenue with 25th Street, thence southerly along 25th Street to N Street, thence turning southeasterly along Woolman Avenue to a terminus at 39th Street and Woolman Avenue; also

Commencing at the center of the intersection of 26th Street with Sicard Street, thence southwesterly along Sicard Street to southwesterly line of intersection of Sicard Street with Main Street; also

Commencing at the center of the intersection of State and Ivy streets, thence northwesterly along State Street to intersection of State Street with Reynard Way, thence along westerly side of Reynard Way to intersection of Reynard Way with Torrance Street, thence northerly on Goldfinch Street to Sutter Street, thence westerly on Sutter Street to Wellborn Street;

Upon the conditions and limitations set forth in said application and in accordance with the recommendations of the Transportation Committee of The City of San Diego adopted by said Common Council on the 27th day of June, 1923, and which said recommendations are contained in Document No. 152150, on file in the office of said City Clerk, to-wit:

1. PERCENTAGE PAYABLE TO THE CITY. The grantee of said franchise, successors or assigns, shall file with the City Clerk of The City of San Diego during the first fifteen days of Eebruary of each year after the taking effect of the ordinance granting the said franchise and during the same period of each successive year thereafter during the existence of the franchise, a statement verified by the oath of the grantee, successor or assigns, showing the total gross receipts arising from the use, operation and possession of said franchise for the prededing calendar year (or fraction thereof for the first and last years, as the case may be), and shall thereupon pay to the said City Clerk for The City of San Diego the aggregate sum of two per centum of said gross annual receipts as shown by said statement and this franchise being a renewal of a right already in existence the payment of said percentage of gross receipts shall begin upon the taking effect of the ordinance granting this franchise. Any refusal of said grantee, successors or assigns, to file said verified statement and to pay said percentage of said gross annual receipts within the time above provided shall constitute ground for forfeiture of said franchise and all rights granted thereby. The Mayor of the Common Council may after said statement is made inspect and examine the books of the grantee of this franchise and may cause the same to be examined by an expert accountant and may examine under oath any and all of the officers or agents of the railway company for the purpose of ascertaining the gross annual receipts under this franchise.

2. MOTIVE POWER. The railroads shall be operated by means of electricity used through the overhead trolley system or by such means as may hereafter be approved by the Common Council of said City.

3. CONDITION OF STREETS. The owner of the franchise or privilege shall at all times keep that portion of the street occupied by his or its tracks in good condition, constantly in repair, flush with the street and with good crossings, and in the event that the street on which said franchise or privilege is granted shall be paved either by the city or under proceedings authorized by the General Laws of the State, the said owner of said franchise or privilege shall be required to pay for only that portion of any construction in excess of that covered by the specifications for the improvement of the rest of the street and which shall be necessary to provide a safe and suitable foundation for the operation of car lines over a paved street. It is the intent and purpose of this section to relieve the owner of a franchise or privilege to operate street cars on the streets of The City of San Diego of the cost of new surface pavement between the tracks of said owner and for two feet on each side thereof on the streets to be hereafter paved, and to require the owner of said franchise or privilege to lay a suitable foundation for the operation of car lines over a paved street. Nothing herein contained, however, shall relieve the said owner of said franchise or privilege of his or its obligation to keep those portions of the streets occupied by the said owner constantly in repair, flush with the streets and with good crossings, and to keep that portion of the pavement now existing or which may hereafter be placed between the rails, and for two feet on, each side thereof, and between the tracks if there is more than one, in good condition. 4. SINGLE OR DOUBLE TRACKS. That the grantee of this franchise or privilege, successors or assigns, shall have the right to lay and maintain either single or double tracks as the condition of business may warrant, but the laying of a single track shall be deemed a compliance with the conditions of this franchise and shall in no wise impair the right of the grantee, successors or assigns, to subsequently construct and operate a second track under this franchise. 5. CITY'S RIGHT TO ACCESS TO STREETS. That the right to grade, sewer, pave, or otherwise improve or alter or repair the streets, or change the grade thereof, shall be reserved to the said City, such work to be done so as to obstruct the railroads as little as possible. The grantee, successors or assigns, shall shift and reshift the rails so as to avoid the obstruction created thereby, and shall waive any and all claims for damage against said city caused by reason of such grading, paving or improving, or altering or repairing said streets,

6. ROADBED LOCATION. That the location of any tracks shall conform in all cases with the official grade of the streets where the same have been graded, and in other cases to be

laid as near to the natural grade as practicable, and when at any time any part of routes shall be graded or the grade thereof altered or changed by said Common Council, the said railroads shall be made to conform therewith by said grantee, successors or assigns. That turn-outstracks may be so constructed and maintained as to curve off the main track and across the curbs and sidewalks and lead into car-barns, repair-shops, machine-shops, depots and other buildings, but a substantial gutter shall be maintained under such tracks.

and other buildings, but a substantial gutter shall be maintained under such tracks. 7. LOCATION OF TRACKS. That the tracks shall be constructed and laid so that each of them shall be when practicable of equal distance from curb lines, or as nearly so as the condition or width of the street will permit.

8. ENGINEER. That the City Engineer shall give the established grade of the streets along the line of construction and set stakes indicating the grade; he shall see that the tracks are constructed in conformity with the terms and requirements of the franchise, and for such service he shall receive such fees as are provided therefor, and the same shall be paid by the grantee, successors or assigns.

9. TIME LIMIT FOR CONSTRUCTION. Work to construct the railroads not already constructed shall be commenced in good faith within not more than four months from the granting of the franchise, and if not so commenced within said time, said franchise shall be declared forfeited, and the railroads shall be completed within not more than three years from the granting of the franchise, and if not so completed within said time said franchise or privilege so granted shall be forfeited; provided, that for good cause shown the Common Council may by resolution extend the time for completion of construction not exceeding three months.

10. TRANSPORTATION OF FREIGHT. Transportation of freight may be carried on over streets between the hours of eleven o'clock B. M., and six o'clock A.M. only, or at other times which the Common Council may approve.

11. CESSATION OF OPERATION. In case the grantee of the franchise or privilege, successors or assigns, shall cease to operate said railroads for a period of ninety days consecutively after the same shall have been fully constructed and completed, except in case of unavoidable accident, or other matters not within the control of the grantee, successors or assigns, the said franchise or privilege shall be and is hereby declared to be forfeited, and the grantee, successor or assigns, shall remove the tracks and put the streets in good condition.

12. RIGHT TO REPEAL. The grant of the franchise or privilege shall be subject to the right of the majority of the electors of The City of San Diego, voting at any election at any time thereafter to repeal, change or modify the said grant, and the ordinance granting such franchise or privilege shall contain a reservation of such right to repeal, amend or modify said ordinance."

Section 2. This ordinance shall take effect and be in force on the thirty-first day from and after its passage and approval.

Passed and adopted by the Common Council of the City of San Diego, California, this 17th day of January, 1927, by the following vote, to-wit:

AYES - Councilmen Bruschi, Heilbron, Held, Maire and Stewart

NOES- None

ABSENT - None

and signed in open session thereof by the President of said Common Council, this 17th day of Januery 1927.

L. C. MAIRE

President Pro Tempore of the Common Council of the City of San Diego, California.

I HEREBY CERTIFY that the foregoing ordinance was by a two-thirds vote of all the members of the said Common Council, present, put on its final passage at its first reading, this 17th day of January, 1927.

> ALLEN H. WRIGHT City Clerk of the City of San Diego, California, and Ex-officio

(SEAL)

Clerk of the Common Council of the said City of San Diego. By FRED W. SICK

Deputy. I HEREBY APPROVE the foregoing ordinance this 17th day of January 1927.

L. C. MAIRE

(SEAL) ATTEST: Mayor pro tempore of the City of San Diego, California. ALLEN H. WRIGHT City Clark of the City of San Diego, California.

City Clerk of the City of San Diego, California. By FRED W. SICK

Deput y.

I HEREBY CERTIFY, that the above and foregoing is a full, true and correct copy of Ordinances, Nos. 10858, 10859, 10860, 10861, 10862, 10863, 10864, 10865, 10866, 10867, 10868, 10869 of Ordinances as adopted by the Common Council of said City on the 17th day of January 1927 and approved by the Mayor of said City on the 17th day of January, 1927. ALLEN H. WRIGHT

City Clerk of the City of San Diego, California.

Deputy.

O R D I N A N C E N O. 1 O 8 7 O AN ORDINANCE APPROPRIATING THE SUM OF \$10,000.00 FROM THE SUTHERLAND DAM BOND FUND, FOR THE FURPOSE OF DE-FRAYING THE EXPENSES OF ENGINEERING, AND FOR SUPPLIES AND EQUIPMENT FOR THE SUTHERLAND-SAN VICENTE WATER DE-

VELOPMENT PROJECT.

BE IT ORDAINED By the Common Council of The City of Sam Diego, as follows: Section 1. That the sum of ten thousand dollars (\$10,000.00), or so much thereof as may be necessary, be, and the same is hereby set aside and appropriated out of the Suther land Dam Bond Fund of The City of San Diego, for the purpose only and exclusively of providing funds for engineering, and for supplies and equipment for the Sutherland-San Vicente Water Development Project, as authorized at the Special Election held in The City of San Diego on the 19th day of October, 1926.

Section 2. This is an ordinance for the immediate preservation of the public peace, health and safety, and one of urgency, and shall take effect and be in force from and after its passage and approval. In the opinion of the Council an emergency exists in that a delay in the prosecution of this work may cause a loss of the runoff, or a part of the runoff for the season 1927-1928. Therefore, this ordinance shall take effect and be in force from and after its passage and approval.

AUDITOR'S CERTIFICATE. I HEREBY CERTIFY that the appropriation made, or indebtedness incurred, by reason of the provisions of the annexed ordinance, can be made or incurred without the violation of any of the provisions of the Charter of the City of San Diego, California.

Dated 1-22 1927

H. L. MOODY

Auditor of the City of San Diego, California.

Passed and adopted by the Common Council of the City of San Diego, California, this 24th day of January 1927, by the following vote, to-wit: AYES --- Councilmen Bruschi, Heilbron, Held, Maire and Stewart NOES---None ABSENT-None and signed in open session thereof by the President of said Common Council, this 24th day of January 1927. L. C. MAIRE President Pro Tempore of the Common Council of the City of San Diego, California. I HEREBY CERTIFY that the foregoing ordinance was by a two-thirds vote of all the members of the said Common Council, present, put on its final passage at its first reading, this 24th day of January 1927. ALLEN H. WRIGHT City Clerk of the City of San Diego, California, and Ex-Offi-cio Clerk of the Common Council of the said City of San Diego (SEAL) By FRED W. SICK, Deputy. I HEREBY APPROVE the foregoing ordinance this 24th day of January 1927. (SEAL) Attest: L. C. MAIRE ALLEN H. WRIGHT Mayor Pro Tempore of the City of San Diego, Calif-City Clerk of the City of San ornia. Diego, California. By FRED W. SICK, Deputy. ORDINANCE NO. 10871 AN ORDINANCE CREATING THE POSITION OF RESIDENT ENGINEER IN CONNECTION WITH CONSTRUCTION OF SUTHERLAND DAM IN THE OPERATING DEPARTMENT OF THE CITY OF SAN DIEGO, AND FIXING THE COMPENSATION APPURTENANT THERETO. BE IT ORDAINED, By the Common Council of The City of San Diego, as follows: Section 1. That the position of Resident Engineer, in connection with the constru¢tion of the Sutherland Dam, in the Operating Department of The City of San Diego be, and the same is hereby created. Section 2. That the compensation to be paid to the person appointed to fill the position hereby created shall be Two Hundred Seventy-five Dollars (\$275.00) per month, payable from the Sutherland Dam Bond Fund. Section 3. This ordinance shall take effect and be in force on the thirty-first day from and after its passage and approval. AUDITOR'S CERTIFICATE. I HEREBY CERTIFY that the appropriation made, or indebtedness incurred, by reason of the provisions of the annexed ordinance, can be made or incurred without the violation of any of the provisions of the Charter of the City of San Diego, California. Dated 1-22 1927. H. L. MOODY Auditor of the City of San Diego, California. Passed and adopted by the Common Council of the City of San Diego, California, this 24th day of January 1927, by the following vote, to-wit: AYES --- Councilmen Bruschi, Heilbron, Held, Maire and Stewart NOES---None ABSENT-None and signed in open session thereof by the Fresident of said Common Council, this 24th day of January 1927. L. C. MAIRE President Pro Tempore of the Common Council of the City of San Diego, California. I HEREBY CERTIFY that the foregoing ordinance was by a two-thirds vote of all the members of the said Common Council, present, put on its final passage at its first reading, this 24th day of January 1927. ALLEN H. WRIGHT City Clerk of the City of San Diego, Cadifornia, cand Ex+Officio Clerk of the Common Council of the said City of San Diego (SEAL) By FRED W. SICK, Deputy. I HEREBY APPROVE the foregoing ordinance this 24th day of January 1927. (SEAL) Attest: ' L. C. MAIRE ALLEN H. WRIGHT Mayor Pro Tempore of the City of San Diego, California City Clerk of the City of San Diego, California.

ORDINANCE NO. 10872

AN ORDINANCE APPROPRIATING THE SUM OF \$300.00 FROM THE WATER DEPRECIATION FUND FOR THE PURPOSE OF REPLACING DE-PRECIATED WATER MAINS AND SERVICES IN THE ALLEY IN BLOCK

51, PARK VILLAS.

BE IT ORDAINED, By the Common Council of the City of San Diego, as follows:

Section 1. That the sum of Three Hundred Dollars (\$300.00), or so much thereof as may be necessary, be, and the same is hereby set aside and appropriated out of the Water Depreciation Fund for the purpose of replacing depreciated water mains and services in the Alley in Block 51, Park Villas, in the City of San Diego.

Section 2. This ordinance shall take effect and be in force on the thirty-first day from and after its passage and approval.

AUDITOR'S CERTIFICATE. I HEREBY CERTIFY that the appropriation made, or indebtedness incurred, by reason of the provisions of the annexed ordinance, can be made or incurred without the violation of any of the provisions of the Charter of the City of San Diego, California.

Dated 1-22 1927.

By FRED W. SICK, Deputy.

H. L. MOODY

Auditor of the City of San Diego, California.

Passed and adopted by the Common Council of the City of San Diego, California, this 24th day of January 1927, by the following vote, to-wit: AYES---Councilmen Bruschi, Heilbron, Held, Maire and Stewart

NOES---None

ABSENT-None

and signed in open session thereof by the President of said Common Council, this 24th day of January 1927.

L. C. MAIRE

President Pro Tempore of the Common Council of the City of San Diego, California.

I HEREBY CERTIFY that the foregoing ordinance was by a two-thirds vote of all the members of the said Common Council, present, put on its final passage at its first reading, this 24th day of January 1927. 208ALLEN H. WRIGHT City Clerk of the City of San Diego, California, and Ex-Officio Clerk of the Common Council of the said City of San Diego (SEAL) By FRED W. SICK, Deputy. I HEREBY APPROVE the foregoing ordinance this 24th day of January 1927. (SEAL) ATTEST: L. C. MAIRE ALLEN H. WRIGHT Mayor Pro Tempore of the City of San Diego, California. City Clerk of the City of San Diego, California. By FRED W. SICK, Deputy. ORDINANCE NO. 10873 AN ORDINANCE TRANSFERRING THE SUM OF \$129,300.00 FROM SERIES P, ITEM 3239, OPERATING DEPARTMENT FUND TO SERIES BB, SAN DIEGUITO WATER PURCHASE FUND. BE IT ORDAINED, By the Common Council of The City of San Diego, as follows: Section 1. That the sum of One Hundred Twenty-nine Thousand, Three hundred Dollars (\$129,300.00) be, and the same is hereby transferred from Series P. Item 3239, Operating Department Fund to Series BB, San Dieguito Water Purchase Fund. Section 2. This ordinance shall take effect and begin force on the thirty-first day from and after its passage and approval. AUDITOR'S CERTIFICATE. I HEREBY CERTIFY that the appropriation made, or indebtedness incurred, by reason of the provisions of the Charter of the City of San Diego, California. Dated 1-21-1927 H. L. MOODY Auditor of the City of San Diego, California. Passed and adopted by the Common Council of the City of San Diego, California, this 24th day of January 1927, by the following vote, to-wit: AYES --- Councilmen Bruschi, Heilbron, Held, Maire and Stewart NOES---None ABSENT-None and signed in open session thereof by the President of said Common Council, this 24th day of January 1927. L. C. MAIRE President Pro Tempore of the Common Council of the City of San Diego, California. I HEREBY CERTIFY that the foregoing ordinance was by a two-thirds vote of all the members of the said Common Council, present, put on its final passage at its first reading, this 24th day of January 1927. ALLEN H. WRIGHT City Clerk of the City of San Diego, California, and Ex-Officio Clerk of the Common Council of the said City of San Diego (SEAL) By FRED W. SICK, Deputy. I HEREBY APPROVE the foregoing ordinance this 24th day of January 1927. (SEAL) ATTEST: L. C. MAIRE ALLEN H. WRIGHT Mayor Pro Tempore of the City of San Diego, California. City Clerk of the City of San Diego, California. By FRED W. SICK, Deputy. O R D I N A N CN NO. 10874 AN ORDINANCE APPROPRIATING THE SUM OF \$300.00 FROM THE WATER DEPRECIATION FUND FOR THE PURPOSE OF RE-PLACING DEPRECIATED WATER SDRVICES IN ALLEY IN BLOCK 4, CITY HEIGHTS ANNEX. BE IT ORDAINED, By the Common Council of the City of San Diego, as follows: Section 1. That the sum of Three Hundred Dollars (\$300.00), or so much thereof as may be necessary, be, and the same is hereby set aside and appropriated out of the Water Depreciation Fund for the purpose of replacing depreciated water services in the Alley in Block 4, City Heights Annex, in the City of San Diego. Section 2. This ordinance shall take effect and be in force on the thirty-first day from and after its passage and approval. AUDIFOR'S CERFIFICATE. I HEREBY CERFIFY that the appropriation made; or indebtedness incurred, by reason of the provisions of the annexed ordinance, can be made or incurred with out the violation of any of the provisions of the Charter of the City of San Diego, California.

H. L. MCODY

Auditor of the City of San Diego, California. Passed and adopted by the Common Council of the City of San Diego, California, this 24th day of January 1927, by the following vote, to-wit: AYES-Councilmen Bruschi, Heilbron, Held, Maire and Stewart NOES- None ABSENT - None and signed in open session thereof by the President of said Common Council, this 24th day of January 1927. L. C. MAIRE President pro tempore of the Common Council of the City of San Diego, California. I HEREBY CERTIFY that the foregoing ordinance was by a two-thirds vote of all the members of the said Common Council, present, put on its final passage at its first reading, this 24th day of January 1927. ALLEN H. WRIGHT City ClerkCof the City of San Diego, California, and Ex-officio (SEAL) Clerk of the Common Council of the said City of San Diego. I HEREBY APPROVE the foregoing ordinance this 24th day of January 1927. L. C. MAIRE (SEAL) Attest: Mayor pro tempore of the City of San Diego, California. ALLEN H. WRIGHT City Clerk of the City of San Diego, California. By FRED W. SICK Deputy.

Dated 1-22 1927

ORDINANCE NO. 10875 AN ORDINANCE ESTABLISHING THE GRADE OF THE ALLEY IN BLOCK 142, UNIVERSITY HEIGHES, IN THE CITY OF SAN. DIEGO, CALIFORNIA BETWEEN THE NORTH LINE OF POLK AVENUE AND THE SOUTH LINE OF HOWARD AVENUE.

BE IN ORDAINED by the Common Council, of the City of San Diego, California, as follows: Section 1. That the grade of the alley in Block 142, University Heights, in the City of San Diego, California, between the north line of Polk Avenue and the south line of Howard Avenue be, and the same is hereby established as follows:

At the intersection of the east line of said alley with the north line of Polk Avenue establish the grade at 337.93 feet.

At a point on the east line of said alley distant 40 feet north from the north line of Polk Avenue establish the grade at 337.30 feet; at a point on the east line of said alley distant 260 feet north from the last named point, at 336.20 feet; at a point on the east line of said alley distant 140 feet north from the last named point, at 334.40 feet; at a point on the east line of said alley distant 110 feet north from the last named point, at 333.60 feet; at a point on the east line of said alley distant 10 feet north from the last named point, at 333.40 feet; at a point on the east line of said alley distant 10 feet north from the last named point, at 332.66 feet.

At the intersection of the east line of said alley with the south line of Howard Avenue, establish the grade at 329.50 feet; at the intersection of the west line of said alley with the north line of Polk Avenue, establish the grade at 338.14 feet.

At a point on the west line of said alley distant 40' north from the north line of Polk Avenue, establish the grade at 337.10 feet; at a point on the west line of said alley distant 260 feet north from the last named point, at 336.00 feet; at a point on the west line of said alley distant 140 feet north from the last named point, at 334.60 feet; at a point on the west line of said alley distant 110 feet north from the last named point, at 334.05 feet; at a point on the west line of said alley distant 10 feet north of the last named point, at 333.84 feet; at a point on the west line of said alley distant 10 feet north of the last named point, at 333.30 feet.

At the intersection of the west line of said alley and the south line of Howard Avenue, establish the grade at 331.00 feet.

Section 2. And the grades of said alley between the points hereinbefore mentioned shall have a uniform ascent and descent; all of said grade elevations to be above the datum line of levels as fixed by Ordinance No. 3950 of the Ordinances of said City.

Section 3. This Ordinance shall take effect and be in force immediately upon its passage and approval.

Passed and adopted by the Common Council of the City of San Diego, California, this 24th day of January 1927, by the following vote, to-wit: AYES- Councilmen Bruschi, Heilbron, Held, Maire and Stewart

NOES-None

ABSENT - None

and signed in open session thereof by the President of said Common Council, this 24th day of January, 1927.

L. C. MAIRE

President Pro Tempore of the Common Council of the City of San Diego, California.

I HEREBY CERTIFY that the foregoing ordinance was by a two-thirds vote of all the members of the said Common Council, present, put on its final passage at its first reading, this 24th day of January, 1927.

ALLEN H, WRIGHT

(SEAL)

City Clerk of the City of San Diego, California, and Ex-officio Clerk of the Common Council of the said City of San Diego.

By FRED W. SICK

Deputy: I HEREBY APPROVE the foregoing ordinance this 24th day of January, 1927. L. C. MAIRE

(SEAL) Attest: Mayor prottempore of the City of San Diego, California, ALLEN H. WRIGHT

City Clerk of the City of San Diego, Oalifornia.

By FRED W. SICK Deputy.

ORDINANCE NO. 10876.

AN ORDINANCE APPROPRIATING THE SUM OF \$1700.00 FROM

THE WATER DEPRECIATION FUND FOR THE PURPOSE OF IN-STALLING WATER SERVICES IN FORTION OF FIRST STREET EIGHTH STREET, PENNSYLVÁNIA AVENUE, DEL MONTE STREET AND LA VERNE PLACE IN BLOCK 198, CITY HEIGHTS.

BE IT ORDAINED, By the Common Council of the City of San Diego, as follows:

Section 1. That the sum of Six Hundred Dollars (\$600.00), or so much thereof as may be necessary, be, and the same is hereby set aside and appropriated out of the Water Depreciation Fund for the purposes of installing water services in First Street, between Palm Street and Walnut Street, in the City of San Diego, California.

Section 2. That the sum of Two Hundred Dollars (\$200.00), or so much thereof as may be necessary, be, and the same is hereby set aside and appropriated out of the Water Deprecia tion Fund for the purpose of installing water services in Eighth Street, and in Pennaylvania Avenue, in the City of San Diego, California.

Section 3. That the sum of Six Hundred Dollars (\$600.00); or so much thereof as may be necessary, be, and the same is hereby set aside and appropriated out of the Water Depre-ciation Fund for the purpose of installing water services in Del Monte Street, between Defoe Street and the Pacific Ocean.

Section 4. That the sum of Three Hundred Dollars (\$300.00), or so much thereof as may be necessary, be, and the same is hereby set aside and appropriated out of the Water Depre-ciation Fund for the purpose of installing water services in La Verne Place in Block 198, City Heights, in the City of San Diego, California.

Section 5. This ordinance shall take effect and be in force on the thirty-first day from and after its passage and approval.

AUDITOR'S CERTIFICATE. I HEREBY CERTIFY that the appropriation made, or indebtedness incurred, by reason of the provisions of the annexed ofdinance, can be made or incurred with out the violation of any of the provisions of the Charter of the City of San Diego, California. Dated 1-22 1927.

Auditor of the City of San Diego, California.

H. L. MOODY

÷.,

210Passed and adopted by the Common Council of the City of San Diego, California, this 24th day of January 1927, by the following vote, to-wit: AYES-Councilmen Bruschi, Heilbron, Held, Maire and Stewart NOESQ None ABSENT - None and signed in open session thereof by the Presidnet of said Common Council, this 24th day of January 1927. i ke ing L. C. MAIRE President pro tempore of the Common Council of the City of San Diego, California. I HEREBY CERTIFY that the foregoing ordinance was by a two-thirds vote of all the members of the said Common Council, present, put on its final passage at its first reading. this 24th day of January, 1927. ALLEN H. WRIGHT City Clerk of the City of San Diego, California, and Ex-officio (SEAL) Clerk of the Common Council of the said City of San Diego. I HEREBY APPROVE the foregoing ordinance this 24 day of January 1927. L. C. MAIRE Mayor pro tempore of the City of San Diego, California. (SEAL) Attest: ALLEN H. WRIGHT City Clerk of the City of San Diego, California. By FRED W. SICK Deputy. ORDINANCE NO. 10877 AN ORDINANCE APPROPRIATING THE SUM OF THREE THOUSAND DOLLARS (\$3000.00) FROM THE STREET IMPROVEMENT FUND FOR THE PURPOSE OF PLACING PATCHING IN STREET PAVEMENT. BE IT ORDAINED, By the Common Council of the City of, San Diego, as follows: Section 1. That the sum of Three Thousand Dollars (\$3000.00), or so much thereof as may be necessary, be, and the same is hereby set aside and appropriated out of the Street Improvement Fund for the purpose of placing patching in street pavement, in the City of San Diego. Section 2. This ordinance shall take effect and be in force on the thirty-first day from and after its passage and approval. AUDITOR'S CERTIFICATE. I HEREBY CERTIFY that the appropriation made, or indebtedness incurred, by reason of the provisions of the annexed ordinance, can be made or incurred with out the violation of any of the provisions of the Charter of the City of San Diego, California. Dated 1-22 1927. H. L: MOODY Auditor of the City of San Diego, California. Passed and adopted by the Common Council of the City of San Diego, California, this 24th day of January, 1927, by the following vote, to-wit: AYES- Councilmen Bruschi, Heilbron, Held, Maire and Stewart. NOES- None ABSENT - None and signed in open session thereof by the President of said Common Council, this 24th day of January, 1927. L. C. MAIRE President pro tempore of the Common Council of the City of San Diego, California. I HEREBY CERTIEY that the foregoing ordinance was by a two-thirds vote of all the member's of the said Common Council, present, put on its final passage at its first reading, this 24th day of January 1927. ALLEN H. WRIGHT City Clerk of the City of San Diego, California, and Ex-officio (SEAL) Clerk of the Common Council of the said City of San Diego. By FRED W. SICK Deputy. I HEREBY APPROVE the foregoing ordinance this 24th day of January, 1927. L. C. MAIRE (SEAL) Attest: Mayor pro tempore of the City of San Diego, California. ALLEN H. WRIGHT City Clerk of the City of San Diego, California. By FRED W. SICK Deput y.

O R D I N A N C E NO. 10878 AN ORDINANCE APPROPRIATING THE SUM OF \$5000.00 FROM THE RESERVE FUND OF THE CITY OF SAN DIEGO, FOR THE PURPOSE OF MAKING INVESTIGATIONS FOR THE DEVELOPMENT OF ADDITIONAL WATER FOR THE CITY OF SAN DIEGO, CALIFORNIA.

WHEREAS, it appearing to this Common Council that the public interest, convenience and necessity of The City of San Diego demand certain additional water development immediately in order to protect the public health and safety of The City of San Diego and the inhabitants thereof, and that said public interest, convenience and necessity will be subserved and said water development hastened by immediate investigations within the County of San Diego for additional water supply, NOW, THEREFORE,

BE IF ORDAINED By the Common Council of the City of San Diego, as follows:

Section 1. That the sum of five thousand dollars (\$5000.00), or so much thereof as may be necessary, be, ant the same is hereby set aside and appropriated out of the Reserve Fund of The City of San Diego, for the purpose only and exclusively of making investigations for additional water development for The City of San Diego.

Section 2. This is an ordinance for the immediate preservation of the public peace, health and safety, and one of urgency, and shall take effect and be in force from and after its passage and approval.

AUDITORES CERTIFICATE. I HEREBY CERTIFY that thesappropriation made, or indebtedness incurred, by reason of the provisions of the annexed ordinance, can be made or incurred with out the violation of any of the provisions of the Charter of the City of San Diego, California. Dated 1-22 1927.

> H. L. MOODY Auditor of the City of San Diego, California.

Bassed and adopted by the Common Council of the City of San Diego, Galifornia, this 24th day of January 1927, by the following vote, to-wit: AYES-Councilmen Bruschi, Heilbron, Held, Maire and Stewart NOES-None ABSENT-None and signed in open session thereof by the President of the Common Council, this 24th day of January 1927. L. C. MAIRE President pro tempore of the Common Council of the City of San Diego, California. I HEREBY CERTIFY that the foregoing ordinance was by a two-thirds vote of all the members of the said Common Council, present, put on its final passage at its first reading, this 24th day of January, 1927. ALLEN H. WRIGHT

City Clerk of the City of San Diego, California, and Ex-officio Clerk of the Common Council of the said City of San Diego. By FRED W. SICK

(SEAL)

(SEAL)

.

Attest:

Deputy.

211

I HEREBY APPROVE the foregoing ordinance this 24th day of January 1927.

L. C. MAIRE

Mayor pro tempore of the City of San Diego, California.

ALLEN H. WRIGHT City Clerk of the City of San Diego, California. By FRED W. SICK

Deputy.

O R D I N A N C E NO. 10879

AN ORDINANCE ESTABLISHING THE GRADE OF THE FOLLOWING STREETS IN THE CITY OF SAN DIEGO, CALIFORNIA. 1. LORING STREET BETWEEN THE WESTERLY LINE OF CASS STREET AND A LINE DRAWN AT RIGHT ANGLES NORTHERLY FROM THE SOUTHERLY LINE OF LORING STREET PRODUCED WESTERLY FROM A POINT DISTANT 614.43 FEET WESTERLY FROM THE INVERSECTION OF THE SOUTHERLY LINE OF LORING STREET AND THE WESTERLY LINE OF CRYSTAL DRIVE. 2. WILBUR AVENUE BETWEEN THE WESTERLY LINE OF CASS STREET AND ITS WESTERLY TERMINATION IN CRYSTAL DRIVE. 3. BERYL STREET BETWEEN THE WESTERLY LINE OF CASS STREET AND ITS WESTERLY TERMINATION IN DIXIE DRIVE. 4. LAW STREET BETWEEN THE WESTERLY LINE OF CASS STREET AND THE NORTHERLY PRODUCTION OF THE EASTERLY LINE OF OCEAN BOULEVARD.

5. DIXIE DRIVE BETWEEN THE NORTHERLY LINE OF LAW STREET AND IT'S NORTHERLY TERMINATION IN CRYSTAL DRIVE. 6. CRYSTAL DRIVE BETWEEN THE SOUTHERLY LINE OF LORING STREET AND IT'S SOUTHERLY TERMINATION IN OCEAN BOULEVARD. 7. OCEAN BOULEVARD BETWEEN THE WESTERLY PROLONGATION OF THE SOUTHERLY LINE OF LORING STREET AND A LINE DRAWN AT RIGHT ANGLES SOUTHWESTERLY FROM THE NORTHEASTERLY LINE OF OCEAN BOULEVARD FROM A POINT DISTANT 183.19 FEET SOUTH-EASTERLY FROM THE INTERSECTION OF THE NORTHWESTERLY PRO-LONGATION OF THE NORTHEASTERLY LINE OF OCEAN BOULEVARD AND THE WESTERLY PROLONGATION OF THE SOUTHERLY'LINE OF LORING STREET.

8. OCEAN BOULEVARD BETWEEN THE SOUTHERLY LINE OF LAW STREET AND ITS NORTHERLY TERMINATION IN CRYSTAL DRIVE.

Be It Ordained, by the Common Council of the City of San Diego, California, as follows: Section 1. That the grade of Loring Street, in the City of San Diego, California, between the westerly line of Cass Street and a line drawn at right angles northerly from the southerly line of Loring Street produced westerly from a point distant 614.43 feet westerly from the intersection of the southerly line of Loring Street and the westerly line of Crystal Drice, be and the same is hereby established as follows:

At the intersection of the southerly line of Loring Street and the westerly line of Cass Street, establish the grade at 89.50 feet; at the intersection of the northerly line of Loring Street and the westerly line of Cass Street, at 91.00 feet; at the intersection of the northerly line of Loring Street and the easterly line of Bayard Street at 87.50 feet; at the intersection of the northerly line of Loring Street and the westerly line of Bayard Street at 87.00 feet; at the intersection of the southerly line of Loring Street and the easterly line of Bayard Street at 85.00 feet; at the intersection of the southerly line of Loring Street and the westerly line of Bayard Street at 84.00 feet; at the intersection of Loring Street with Allison Street at the northeasterly corner at 73.50 feet; at the southeasterly corner at 72.00 feet; at the southwesterly corner at 71.00 feet; at the northwesterly corner at 72.50 feet. At the intersection of the southerly line of Loring Street and the easterly line of Crystal Drive at 67.00 feet; at a point on the northerly line of Loring Street at right angles northerly from the southerly line of Loring Street from the last named point at 68.00 feet; at the intersection of the southerly line of Loring Street with the westerly line of Crystal Drive at 62.00 feet; at a point on the southerly line of Loring Street distant 160 feet west erly from the intersection of the southerly line of Loring Street and the westerly line of Crystal Drive at 48.50 feet; at a point on the northerly line of Loring Street at right angles northerly from the southerly line of Loring Street from the last named point at 50.00 feet; at a point on the northerly line of Loring Street distant 20 feet westerly from the last named point at 49.00 feet; at a point on the northerly line of Loring Street distant 20 feet westerly from the last named point at 48.11, fat a point on the northerly line of Loring Street distant 20 feet westerly from the last named point at 47.42 feet; at a point on the northerly line of Loring Street distant 20 feet westerly from the last named point at 46.95 feet; at a point on the northerly line of Loring Street distant 20 feet westerly from the last named point at 46.68 feet; at a point on the northerly line of Loring Street distant 20 feet westerly from the last named point at 46.62 feet; at a point on the northerly line of Loring Street at a point distant 20 feet westerly from the last named point at 46.78 feet; at a point on the northerly line of Loring Street distant 20 feet westerly from the last named point at 47.15 feet; at a point on the northerly line of Loring Street distant 20 feet westerly from the last named point at 47.72 feet; at a point on the northerly line of Loring Street distant 20 feet westerly from the last named point at 48.40 feet; at a point on the northerly line of Loring

3

;

Street distant 20 feet westerly from the last named point at 49.50 feet; at a point on the northerly line of Loring Street distant 40 feet westerly from the last named point at 51.70 feet; at a point on the northerly line of Loring Street distant 20 feet westerly from the last named point at 52.61 feet; at a point on the northerly line of Loring Street distant 20 feet westerly from the last named point at 53.14 feet; at a point on the northerly line of Loring Street distant 20 feet westerly from the last named point at 53.28 feet; at a point on the northerly line of Loring Street distant 20 feet westerly from the last named point at 53.06 feet; at a point on the northerly line of Loring Street distant 20 feet west erly from the last named point at 52.44 feet; at a point on the northerly line of Loring Street distant 20 feet westerly from the last named point at 51.44 feet; at a point on the southerly line of Loring Street distant 180 feet westerly from the intersection of the southerly line of Loring Street and the westerly line of Crystal Drive at 47.50 feet; at a point on the southerly line of Loring Street distant 20 feet westerly from the last named point at 46.61 feet; at a point on the southerly line of Loring Street distant 20 feet west erly from the last named point at 45.92 feet; at a point on the southerly line of Loring Street distant 20 feet westerly from the last named point at 45.45 feet; at a point of the southerly line of Loring Street distant 20 feet westerly from the last named point at 45.18 feet; at a point on the southerly line of Loring Street distant 20 feet westerly from the last named point at 45.12 feet; at a point on the southerly line of Loring Street distant 20 feet westerly from the last named point at 45.28 feet; at a point on the southerly line of Loring Street distant 20 feet westerly from the last named point at 45.65 feet; at a point on the southerly line of Loring Street distant 20 feet westerly from the last named point at 46.22 feet; at a point on the southerly line of Loring Street distant 20 feet west erly from the last named point at 46.90 feet; at a point on the southerly line of Loring Street distant 20 feet westerly from the last named point at 48.00 feet; at a point on the southerly line of Loring Street distant 40 feet westerly from the last named point at 50.20 feet; at a point on the southerly line of Loring Street distant 20 feet westerly from the last named point at 51.11 feet; at a point on the southerly line of Loring Street distant 20 feet westerly from the last named point at 51.64 feet; at a point on the southerly line of Loring Street distant 20 feet westerly from the last named point at 51.78 feet; at a point on the southerly line of Loring Street distant 20 feet westerly from the last named point at 51.56 feet; at a point on the southerly line of Loring Street distant 20 feet west erly from the last named point at 50.94 feet; at a point on the southerly line of Loring Street distant 20 feet westerly from the last named point at 49.94 feet;

At the intersection of the southerly line of Loring Street and the easterly line of Ocean Boulevard at 49.00 feet; at a point on the westerly prolongation of the southerly line of Loring Street distant 56.70 feet westerly from the intersection of the southerly line of Loring Street and the easterly line of Ocean Boulevard at 46.00 feet; at a point on the northerly line of Loring Street at right angles northerly from the westerly prolongation of the southerly line of Loring Street from the last named point at 47.50 feet;

Section 2. That the grade of Wilbur Avenue, in the City of San Diego, California, between the westerly line of Cass Street and its westerly termination in Crystal Drive, be and the same is hereby established as follows:

At the intersection of the northerly line of Wilhaur Avenue and the westerly line of Cass Street establish the grade at 81.00 feet; at the intersection of the southerly line of Wilbur Avenue and the westerly line of Cass Street at 80.00 feet; at the intersection of Wilbur Avenue with Bayard Street at the northeast corner at 76.00 feet; at the moutheasterly corner at 75.00 feet; at the southwesterly corner at 74.00 feet; at the northwesterly corner at 75.00 feet;

At the intersection of Wilbur Avenue with Allison Street at the northeasterly corner at 66.00 feet; at the southeasterly corner at 65.00 feet; at the southwesterly corner at 64.50 feet; at the northwesterly corner at 65.50 feet; at a point on the northerly line of Wilbur Avenue distant 262.87 feet westerly from the westerly line of Allison Street at 62.00 feet;

At the intersection of the northerly line of Wilbur Avenue with the southeasterly line of Crystal Drive at 62.00 feet; at the intersection of the southerly line of Wilbur Avenue with the southeasterly line of Crystal Drive at 60.00 feet;

Section 3. That the grade of Beryl Street, in the City of San Diego, California, be tween the westerly line of Cass Street and its westerly termination in Dixie Drive, be and the same is hereby established as follows:

At the intersection of the northerly line of Beryl Street and the westerly line of Cass Street establish the grade at 72.00 feet; at the intersection of the southerly line of Beryl Street and the westerly line of Cass Street at 71.00 feet;

At the intersection of Beryl Street with Bayard Street at the northeasterly corner at 68.00 feet; at the southeasterly corner at 66.00 feet; at the northwesterly corner at 67.00 feet; at the southwesterly corner at 65.50 feet;

At the intersection of Beryl Street with Allison Street at the northeasterly corner at 60.90 feet; at the southeasterly corner at 59.50 feet; at the northwesterly corner at 59.90 feet; at the southwesterly corner at 58.50 feet; at a point in the northerly line of Beryl Street distant 323.44 feet westerly from the westerly line of Allison Street at 43.50 feet; at a point in the southerly line of Beryl Street distant 312.58 feet westerly from the westerly line of Allison Street at 42.50 feet;

At the intersection of the northerly line of Beryl Street with the easterly line of Dixie Drive at 45.00 feet;

At the intersection of the southerly line of Beryl Street with the easterly line of Dixie Drive at 41.00 feet;

Section 4. That the grade of Law Street, in the City of San Diego, California, between the westerly line of Cass Street and the northerly prolongation of the easterly line of Ocean Boulevard, be and the same is hereby established as follows:

At the intersection of the northerly line of Law Street and the westerly line of Cass Street establish the grade at 67.50 feet; at the intersection of the southerly line of Law Street and the westerly line of Cass Street at 66.50 feet;

At the intersection of Law Street with Bayard Street; at the northeasterly corner at 59.50 feet; at the southeasterly corner at 58.50 feet; at the southwesterly corner at 58.00 feet; at the northwesterly corner at 59.00 feet;

At the intersection of Law Street with Allison Street; at the northeasterly corner at 54.80 feet; at the southeasterly corner at 53.50 feet; at the southwesterly corner at 52.50 feet; at the northwesterly corner at 53.80 feet;

At the intersection of the northerly line of Law Street with the easterly line of Dixie Drive at 45.50 feet; at the northerly line of Law Street with the westerly line of Dixie Drive at 42.00 feet;

At the intersection of the northerly line of Law Street with the easterly line of Ocean Boulevard at 33.00 feet; at a point on the westerly prolongation of the northerly line of Law Street distant 60 feet westerly from the intersection of the northerly line of Law Street distant Source and the easterly line of Ocean Boulevard at 30.50 feet; at the intersection of the southerly line of Law Street with the easterly line of Ocean Boulevard at 29.00 feet; Section 5. That the grade of Dixie Drive in the City of San Diego, California, be-

tween the northerly line of Law Street and its northerly termination in Crystal Drive, be and the same is hereby established as follows:

At the intersection of the easterly line of Dixie Drive and the northerly line of Law Street establish the grade at 45.50 feet; at the intersection of the westerly line of Dixie Drive and the northerly line of Law Street at 42.00 feet; at a point on the easterly line of Dixis Drive distant 20 feet northerly at right angles to the northerly line of Law Street at 44.00 feet; at a point on the northeasterly line of Dixie Drive distant 142 feet northwesterly from the last named point at 40.30 feet; at a point on the northeasterly line of Dixie Drive distant 20 feet northwesterly from the last named point at 39.84 feet; at a point on the northeasterly line of Dixie Drive distant 20 feet northwesterly from the last named point at 39.59 feet; at a point on the northeasterly line of Dixie Drive distant 20 feet northwesterly from the last named point at 39.50 feet; at a point on the northeasterly line of Dixie Drive distant 20 feet northwesterly from the last named point at 39.63 feet; at a point on the northeasterly line of Dixie Drive distant 20 feet northwesterly from the last named point at 39.50 feet; at a point on the northeasterly line of Dixie Drive distant 20 feet northwesterly from the last named point at 39.63 feet; at a point on the northeasterly line of Dixie Drive distant 20 feet northwesterly from the last named point at 39.99 feet; at a point on the northeasterly line of Dixie Drive distant 20 feet northwesterly from the last named point at 40.57 feet;

At the intersection of the easterly line of Dixie Drive and the southerly line of Beryl Street at 41.00 feet; at a point on the westerly line of Dixie Drive distant 20 feet northerly at right angles to the northerly line of Law Street at 43.00 feet; at a point on the southwesterly line of Dixie Drive distant 110.37 feet northwesterly from the last named point at 39.79 feet; at a point on the southwesterly line of Dixie Drive distant 20 feet northwesterly from the last named point at 39.12 feet; at a point on the southwesterly line of Dixie Drive distant 20 feet northwesterly from the last named point at 38.68 feet; at a point on the southwesterly line of Dixie Drive distant 20 feet named point at 38.45 feet; at a point on the southwesterly line of Dixie Drive distant 20 feet northwesterly from the last named point at 38.62 feet; at a point on the southwesterly line of Dixie Drive distant 20 feet northwesterly from the last named point at 38.45 feet; at a point on the southwesterly line of Dixie Drive distant 20 feet northwesterly from the last named point at 38.42 feet; at a point on the southwesterly line of Dixie Drive distant 20 feet northwesterly from the last named point at 38.60 feet; at a point on thensouthwesterly line of Dixie Drive distant 20 feet northwesterly from the last named point at 39.00 feet; at a point on the southwesterly line of Dixie Drive distant 39.98 feet northwesterly from the last named point at 40.00 feet;

At the intersection of the easterly line of Dixie Drive and the northerly line of Beryl Street establish the grade at 45.00 feet; at a point on the westerly line of Dixie Drive at right angles westerly from the easterly line of Dixie Drive from the last named point at 44.50 feet; at a point on the westerly line of Dixie Drive distant 221.00 Heet northerly from the last named point at 58.00 feet;

At a point on the easterly line of Dixie Drive distant 231.04 feet northerly from the intersection of the easterly line of Dixie Drive and the northerly line of Beryl Street at 58.50 feet; at the intersection of the easterly line of Dixie Drive and the southerly line of Wilbur Avenue at 60.00 feet; at the intersection of the westerly line of Dixie Drive and the southerly line of Crystal Drive at 59.00 feet;

Section 6. That the grade of Crystal Drive in the City of San Diego, California, between the southerly line of Loring Street and its southerly termination in Ocean Boulevard, be and the same is hereby established as follows:

At the intersection of the easterly line of Crystal Drive and the southerly line of Loring Street establish the grade at 67.00 feet; at the intersection of the westerly line of Crystal Drive with the southerly line of Loring Street at 62.00 feet; at a point on the east erly line of Crystal Drive distant 20 feet southerly at right angles from the westerly prolongation of the southerly line of Loring Street at 65.00 feet; at a point on the westerly line of Crystal Drive distant 20 feet southerly at right angles from the easterly prolongation of the southerly line of Loring Street at 64.00 feet; at the intersection of the southeaster-ly line of Crystal Drive and the northerly line of Wilbur Avenue at 62.00 feet; at a point on the northwesterly line of Crystal Drive opposite the last named point and on a radial line through the last named point at 62.00 feet; at the intersection of the southeasterly line of Crystal Drive and the southerly line of Wilbur Avenue, said point being also in the easterly line of Dixie Drive, at 60.00 feet; at the intersection of the southerly line of Crystall Drive and the westerly line of Dixie Drive at 59.00 feet; at a point on the northerly line of Crystal Drive opposite the last named point and on a radial line through the last named point at 59.00 feet; at a point on the southerly line of Crystal Drive distant 114.60 feet westerly from the intersection of the southerly line of Crystal Drive and the westerly line of Dixie Drive at 52.00 feet; at a point on the northerly line of Crystal Drive opposite the last named point and on a radial linetthrough the last named point at 53.00 feet; at a point on the northwesterly line of Crystal Drive distant 170.48 feet southwesterly from the last named point at 43.40 feet; said point being the termination of Crystal Drive in Ocean Boulevard; at a point on the southerly line of Crystal Drive distant 8.00 feet northerly from the southwesterly corner of Lot 1, Block 5, Nettleship Tye Tract No. 1, Map 1931, filed in the

213

office of the County Recorder of San Diego County, California, said point being the terminad tion of Crystal Drive in Ocean Boulevard at 43.00 feet.

Section 7. That the grade of Ocean Boulevard in the City of San Diego, California, between the westerly prolongation of the southerly line of Loring Street and a line drawn at right angles southwesterly from the northeasterly line of Ocean Bouelvard from a point distant 183.19 feet southeasterly from the intersection of the northwesterly prolongation of the northeasterly line of Ocean Boulevard and the westerly prolongation of the southerly line of Loring Street, be and the same is hereby established as follows:

At the intersection of the easterly line of Ocean Boulevard and the southerly line of Loring Street establish the grade at 49.00 feet; at a point on the westerly prolongation of the southerly line of Loring Street distant 56.20 feet westerly from the intersection of the southerly line of Loring Street and the easterly line of Ocean Boulevard at 46.00 feet; at a point on the northeasterly line of Ocean Boulevard distant 28.19 feet of southeasterly from the intersection of the northwesterly prolongation of the northeasterly line of Ocean Boulevard with the westerly prolongation of the southerly line of Loring Street at 46.00 feet; at a point distant 25 feet southwesterly from and at right angles to the northeasterly line of Ocean Boulevard from the last named point at 45.50 feet; at a point on the northeasterly line of Ocean Boulevard distant 35.22 feet southeasterly from the southwesterly corner of Lot 1, Block 1, Nettleship Tye Tract No. 1, according to Map No. 1931, filed in the office of the County Recorder of the County of San Diego, California, at 44.80 feet; at a point distant 25 feet southwesterly from the last named point and at right angles to the northeasterly line of Ocean Boulevard at 44.30 feet; at a point on the northeasterly line of Ocean Boulevard distant 55.22 feet southeasterly from the southwesterly corner of aforementioned lot 1, at 44.20 feet; at a point distant 25 feet southwesterly from the last named point at right angles to the northeasterly line of Ocean Boulevard at 43.70 feet; at a point on the northeasterly line of Ocean Boulevard distant 75.22 feet southeasterly from the south westerly corner of aforementioned Lot 1 at 43.20 feet; at a point distant 25 feet southwesterly from the last named point and at right angles to the northeasterly line of Ocean Boulevard at 42.70 feet; at a point on the northeasterly line of Ocean Boulevard distant

95.22 feet southeasterly from the southwesterly corner of aforementioned Lot 1 at 41.80 feet; at a point distant 25 feet southwesterly from the last named point and at right angles to the northeasterly line of Ocean Boulevard at 41.30 feet; at a point on the northeasterly line of Ocean Boulevard distant 115.22 feet southeasterly from the southwesterly corner of aforementioned lot loat 40% 00 feet; at a point distant 25 feet southwesterly from and at right angles to the northeasterly line of Ocean Boulevard from the last named point at 39.50 feet; at a point on the northeasterly line of Ocean Boulevard distant 135.22 feet southeast erly from the southwesterly corner of aforementioned Lot 1, at 38.00 feet; at a point distant 25 feet southwesterly from the last named point and at right angles to the northeasterly line of Ocean Boulevard at 37.50 feet.

Section 8. What the grade of Ocean Boulevard, in the City of San Diego, California, between the southerly line of Law Street and its northerly termination in Crystal Drive, be and the same is hereby established as follows:

At the intersection of the northeasterly line of Ocean Boulevard and the northerly line of Law Street establish the grade at 33.00 feet; at a point on the northerly prolongation of the northerly line of Law Street distant 60 feet westerly from the last named point at 30 at 30.50 feet; at a point on the northeasterly line of Ocean Boulevard distant 20 feet northerly from and at right angles to the westerly prolongation of the northerly line of Law Street at 31.50 feet; at a point on the northeasterly line of Ocean Boulevard distant 8.31 feet northwesterly from the last named point at 31.00 feet; at a point on the northeasterly line of Ocean Boulevard distant 20 feet northwesterly from the last named point at 30.20 feet; at a point on the northeasterly line of Qcean Boulevard distant 20 feet northwesterly from the last named point at 29.80 feet; at a point on the northeasterly line of Ocean Boulevard distant 20 feet northwesterly from the last named point at 29.80 feet; at a point on the northeasterly line of Ocean Boulevard distant 20 feet northwesterly from the last named point at 30.10 feet; at a point on the northeasterly line of Ocean Boulevard distant 40 feet northwesterly from the last named point at 31.60 feet; at a point on the northeasterly line of Ocean Boulevard distant 40 feet northwesterly from the last named point at 34.30 feet; at a point on the northeasterly line of Ocean Boulevard distant 20 feet northwesterly from the last named point at 35.60 feet; at a point on the northeasterly line of Ocean Boulevard distant 20 feet northwesterly from the last named point at 36.40 feet; at a point on the northeasterly line of Ocean Boulevard distant 20 feet northwesterly from the last named. point at 37.00 feet; at a point on the northeasterly line of Ocean Boulevard distant 20 feet northwesterly from the last named point at 37.40 feet; at a point on the northwesterly line of Ocean Boulevard distant 180 feet northwesterly from the last named point at 39.00 feet; at a point on the northeasterly line of Ocean Boulevard distant 80 feet northwesterly from the last named point at 41.00 feet; at a point on the northeasterly line of Ocean Boulevard distant 8.00 feet northwesterly from the southwesterly corner of Lot. 1, Block 5, Nettleship Tyee Tract No. 1, according to Map No. 1931 on file in the office of the County Recorder of the County of San Diego, California, said point being the termination of Ocean Boulevard in Crystal Drive at 43.00 feet; at a point on a line drawn parallel to and distant 40.00 feet southwesterly from the northeasterly line of Ocean Boulevard distant 20 feet northwesterly from and at right angles to the westerly prolongation of the northerly line of Law Street at 30.50 feet; at a point on a line drawn parallel to and distant 40 feet southwesterly from the northeasterly line of Ocean Boulevard distant 14.70 feet northwesterly from the last named point at 29.50 feet; at a point on a line drawn parallel to and distant 40 feet southwesterly from the northeasterly lineoof Ocean Boulevard distant 20 feet northwesterly from the last named point at 29.20 feet; at a point on a line drawn parallel to and distant 40 feet south westerly from the northeasterly line of Ocean Boulevard distant 20 feet northwesterly from the last named point at 29.50 feet; at a point on a line drawn parallel to and distant 40. feet southwesterly from the northeasterly line of Ocean Boulevard distant 20 feet northwest erly from the last named point at 30.30 feet; at a point on a line drawn parallel to and distand 40 feet southwesterly from the northeasterly line of Ocean Boulevard distant 60 feet northwesterly from the last named point at 33.70 feet; at a point on a line drawn parallel to and distant 40 feet southwesterly from the northeasterly line of Ocean Boulevard distant 20 feet northwesterly from the last named point at 34.80 feet; at a point on a line drawn parallel to and distant 40 feet southwesterly from the northeasterly line of Ocean Boulevar distant 20 feet northwesterly from the last named point at 35.50 feet; at a point on a line drawn parallel to and distant 40 feet southwesterly from the northeasterly line of Ocean Boulevard distant 20 feet northwesterly from the last named point at 36.00 feet.; at a point on the line drawn parallel to and distant 40 feet southwesterly from the northeasterly line of Ocean Boulevard distant 20 feet northwesterly from the last named point at 36.30 feet; at a point on a line drawn parallel to and distant 40 feet southwesterly from the northeast erly line of Ocean Boulevard distant, 210 feet northwesterly from the last named point at 38.00 feet; at a point on a line drawn parallel to and distant 40 feet southwesterly from the northeasterly line of Ocean Boulevard distant 80 feet northwesterly from the last named point at 40.50 feet; at a point on a line drawn parallel to and distant 40 feet southwesterly from the northeasterly line of Ocean Boulevard distant 51.30 feet northwesterly from the last named point at 43.40 feet; said point being the termination of Ocean Boulevard in Crystal Drive. Section 9. And the grades of said streets between the points hereinbefore mentioned shall have a uniform ascent and descent; all of said grade elevations to be above the datum line of levels as fixed by Ordinance No. 3950 of the Ordinances of said City. Section 10. This Ordinance shall take effect and be in force immediately upon its passage and approval. Passed and adopted by the Common Council of the City of San Diego, California, this 24th day of January 1927, by the following vote, to-wit: AYES-Councilmen Bruschi, Heilbron, Held, Maire and Stewart NOES-None ABSENT-None and signed in open session thereof by the President of said Common Council, this 24th day of January 1927. L. C. MAIRE President pro tempore of the Common Council of the City of San Diego, California. I HEREBY CERTIFY that the foregoing ordinance was by a two-thirds vote of all the members of the said Common Council, present, put on its final passage at its first reading, this 24th day of January 1927. ALLEN H. WRIGHT City Clerk of the City of San Diego, California, and Ex-officio (SEAL) Clerk of the Common Council of the said City of San Diego. By FRED W. SICK ; ; De put y. I HEREBY APPROVE the foregoing ordinance this 24th day of January 1927. L. C. MAIRE Mayor pro tempore of the City of San Diego, California. (SEAL) Attest: ALLEN H. WRIGHT Oity Clerk of the City of San Diego, California. By FRED W. SICK Deputy.

ORDINANCE NO. 10880

AN ORDINANCE ESTABLISHING THE GRADE OF SAN ANTONIO AVENUE, IN THE CITY OF SAN DIEGO CALIFORNIA, BETWEEN THE NORTHERLY LINE OF QUALTROUGH STREET AND THE NORTHERLY LINE OF PERRY STREET, AND BETWEEN THE SOUTHERLY LINE OF OWEN STREET AND THE NORTHERLY LINE OF THE U.S.MILITARY RESERVATION. 215

BE IT ORDAINED, by the Common Council, of the City of San Diego, California, as follows:

Section 1. That the grade of San Antonio Street, in the City of San Diego, California, between the northerly line of Qualtrough Street and the northerly line of Perry Street, be, and the same is hereby establised as follows:

At the intersection of San Antonio Avenue with Qualtrough Street, at the northeasterly corner establish the grade at 1.00 feet; at the southeasterly corner at 1.20 feet; at the southwesterly corner at 2.00 feet.

At the intersection of San Antonio Avenue with Perry Street, at the northeasterly corner, the grade to remain at 4450 feet; at the northwesterly corner, the grade to remain at 5.50 feet.

Section 2. That the grade of San Antonio Avenue, in the City of San Diego, California, between the southerly line of Owen Street and the northerly line of the U.S.Military Reservation be, and the same is hereby established as follows:

At the intersection of San Antonio Avenue with Owen Street, at the southeasterly corner the grade to remain at 10.00 feet; at the southwesterly corner the grade to remain at 11.00 feet.

At a point on the westerly line of San Antonio Avenue distant 125 feet southerly from the southerly line of Owen Street, establish the grade at 7.54 feet; at a point on the westerly line of San Antonio Avenue distant 50 feet southerly from the last named point, at 6.26 feet; at a point on the westerly line of San Antonio Avenue distant 50 feet southerly from the last named point, at 5.18 feet; at a point on the westerly line of San Antonio Avenue distant 50 feet southerly from the last named point, at 4.30 feet.

At a point on the easterly line of San Antonio Avenue distant 125 feet southerly from the southerly line of Owen Street, at 6.54 feet; at a point on the easterly line of San Antonio Avenue distant 50 feet southerly from the last named point, at 5.26 feet; at a point on the easterly line of San Antonio Avenue distant 50 feet southerly from the last named point, at 4.18 feet; at a point on the easterly line of San Antonio Avenue distant 50 feet southerly from the last named point, at 3.30 feet.

At the intersection of San Antonio Avenue with Nichols Street, at the northeasterly corner, at 2.93 feet; at the southeasterly corner, at 2.36 feet; at the southwesterly corner at 3.36 feet; at the northwesterly corner, at 3.93 feet.

At a point on the easterly line of San Antonio Avenue distant 25 feet southerly from the southerly line of Nichols Street, at 2.16 feet; at a point on the easterly line of San Antonio Avenue distant 50 feet southerly from the last named point, at 1.90 feet; at a point on the easterly line of San Antonio Avenue distant 50 feet southerly from the last point, at 1.83 feet; at a point on the easterly line of San Antonio Avenue distant 50 feet southerly from the last named point, at 1.98 feet.

At a point on the westerly line of San Antonio Avenue distant 25 feet southerly from the southerly line of Nichols Street, establish the grade at 3.16 feet; at a point on the westerly line of San Antonio Avenue distant 50 feet southerly from the last named point, at 2.90 feet; at a point on the westerly line of San Antonio Avenue distant 50 feet southerly from the last named point at 2.83 feet; at a point on the westerly line of San Antonio Avenue distant 50 feet southerly from the last named point, at 2.98 feet.

At the intersection of San Antonio Avenue with McCall Street, at the northeasterly corner, establish the grade at 3.00 feet; at the southeasterly corner at 3.50 feet; at the southwesterly corner, at 4.50 feet; at the northwesterly corner at 4.00 feet.

At the intersection of San Antonio Avenue with Lawrence Street, at the northeasterly corner, establish the grade at 6.50 feet; at the southeasterly corner, at 7.00 feet; at the southwesterly corner, at 8.00 feet; at the northwesterly corner, at 7.50 feet.

At the intersection of San Antonio Avenue with Kellogg Street, at the northeasterly corner at 9.50 feet; at the southeasterly corner at 10.00 feet; at the southwesterly corner, at 11.00 feet; at the northwesterly corner, at 10.50 feet.

At the intersection of the easterly line of San Antonio Avenue with the northerly. line of the U.S.Military Reservation, establish the grade at 11.00 feet; at the intersection of the westerly line of San Antonio Avenue with the northerly line of the U.S.Military Reservation, at 12.00 feet.

Section 3. And the grades of said street between the points hereinbefore mentioned shall have a uniform ascent and descent; all of said grade elevations to be above the datum line of levels as fixed by Ordinance No. 3950 of the Ordinances of said City. Section 4. This Ordinance shall take effect and be in force immediately passage and approval. Passed and adopted by the Common Council of the City of San Diego, California, this 24th day of January 1927, by the following vote, to-wit: AYES-Councilmen Bruschi, Heilbron, Held, Maire and Stewart NOES-None ABSENT - None and signed in open session thereof by the President of said Common Council, this 24th day of January 1927. L. C. MAIRE President pro tempore of the Common Council of the City of San Diego, California. I HEREBY CERTIFY that the foregoing ordinance was by a two-thirds vote of all the members of the said Common Council, present, put on its final passage at its first reading, this 24th day of January 1927. ALLEN H. WRIGHT City Clerk of the City of San Diego, California, and Ex-officio (SEAL) Clerk of the Common Council of the said City of San. Diego. By FRED W. SICK DEPUTY. I HEREBY APPROVE the foregoing ordinance this 24th day of January, 1927. L. C. MAIRE Mayor pro tempore of the City of San Diego. California (SEAL) Attest: ALLEN H. WRIGHT City Clerk of the City of San Diego, California. By FRED W. SICK Deputy.

, ,		
	O R D I N A N C E NO. 10881 AN ORDINANCE APPROPRIATING THE SUM OF \$1250.00 FROM THE SUTHERLAND DAM BOND FUND OF THE CITY OF SAN DIEGO, IN PAY- MENT OF THE SERVICES RENDERED BY MESSRS. THOMSON, WOOD & HOFFMAN, IN CONNECTION WITH EXAMINATION AND APPROVAL OF SUTHERLAND DAM BOND ISSUE.	
-	BE IF ORDAINED By the Common Council of The City of San Diego, as follows: Section 1. That the sum of one thousand two hundred fifty dollars (\$1,250.00) be, and the same is hereby set aside and appropriated out of the Sutherland Dam Bond Fund of The City of San Diego, in payment of Professional services rendered by Messrs. Thomson, Wood & Hoffman, Attorneys and Counsellors at Law, of New York City, in connection with an examina- tion of, and approval of, the Sutherland Bonds, authorized at the Special Election held in The City of San Diego on October 19, 1926.	
•	Section 2. This ordinance shall take effect and be in force on the thirty-first day from and after its passage and approval. AUDITOR'S CERTIFICATE. I HEREBY CERTIFY that the appropriation made, or indebtednes incurred, by reason of the provisions of the annexed ordinance, can be made or incurred with out the violation of any of the provisions of the Charter of the City of San Diego, Californ Dated 1-24 1927. H. L. MOODY	a 1
	Auditor of the City of San Diego, California. Passed and adopted by the Common Council of the City of San Diego, California, this 24th day of January 1927, by the following vote, to-wit: AYES-Councilmen Bruschi, Heilbron, Held, Maire and Stewart NOES-None ABSENT - None and signed in open session thereof by the President of said Common Council, this 24th day of	
	L. C. MAIRE President pro tempore of the Common Council of the City of San Diego, California. I HEREBY CERFIFY that the foregoing ordinance was by a two-thirds vote of all the members of the said Common Council, present, put on its final passage at its first meading,	
	this 24th day of January 1927. City Clerk of the City of San Diego, California, and Ex-officio (SEAL) Clerk of the Common Council of the said City of San Diego. By FRED W. SICK Deputy.	
	I HEREBY APPROVE the foregoing ordinance this 24th day of January 1927. L. C. MAIRE (SEAL) Attest: Mayor pro tempore of the City of San Diego, Californi ALLEN H. WRIGHT City Clerk of the City of San Diego, California. By FRED W. SICK Deputy.	a,
	O R D I N A N C E NO. 10882 AN ORDINANCE APPROPRIATING THE SUM OF \$6000.00 FROM THE SUTHERLAND DAM BOND FUND OF THE CITY OF SAN DIEGO, FOR THE PURCHASE OF CERTAIN LAND WITHIN THE SAN VICENTE RESERVOIR BASIN FROM NANI A. ARNOLD.	
	BE IT ORDAINED By the Common Council of the City of San Diego, as follows: Section 1. That the sum of six thousand dollars (\$6000.00) be, and the same is here- by set aside and appropriated out of the Sutherland Dam Bond Fund of The City of San Diego, for the purpose only and exclusively of purchasing the following described property within the San Vicente Reservoir Basin, in the County of San Diego, State of California, from Nani A. Arnold, an option for the purchase of said property having been heretofore obtained by said City:	
	That portion of the south half of the southeast guarter of Section 30, Township 14	

That portion of the south half of the southeast quarter of Section 30, Township 14 South, Range 1 East, S.B.M., described as follows: Beginning at the southwest corner of the southeast quarter of said Section 30; thence north 2° 05' west along the west line of said southeast quarter, 1139.5 feet to the southerly line of the County Highway; thence easterly along said southerly line of said County Highway 225 feet; thence south 55° 47' east 600 feet thence south 55° 47' east 600 feet; thence south 2° 05' east 914 feet to the south line of said Section 30; thence north 89° 45' west along said south line of said Section 30, 684.7 feet to the point of beginning. Section 2. This ordinance shall take effect and be in force on the thirty-first day from and after its passage and approval. AUDIFOR'S CERTIFICATE. I HEREBY CERTIFY that the appropriation made, or indebtedness incurred, by reason of the provisions of the annexed ordinance, can be made or incurred with out the violation of any of the provisions of the Charter of the City of San Diego, California. DATED 1-24 1927. H. L. MOODY Auditor of the City of San Diego, California. Passed and adopted by the Common Council of the City of San Diego, California, this 24th day of January 1927, by the following vote, to-wit: AYES-Councilmen-Bruschi, Heilbron, Held, Maire and Stewart NOES-None ABSENT - None and signed in open session thereof by the President of said Common Council, this 24th day of January 1927. L. C. MAIRE President pro tempore of the Common Council of the City of San Diego, California. I HEREBY CERTIFY that the foregoing ordinance was by a two-thires vote of all the members of the said Common Council, present, put on its final passage at its first reading, this 24th day of January 1927. ALLEN H. WRIGHT City Clerk of the City of San Diego, California, and Ex-officio (SEAL) Clerk of the Common Council of the said City of San Diego. By FRED W. SICK Deputy. I HURE'RY ADE BOVE

I HEREBY APPROVE the foregoing ordinance this 24th day of January 1927. L. C. MAIRE (SEAL) Attest: Mayor pro tempore of the City of San Diego, California. ALLEN H. WRIGHE City Clerk of the City of San Diego, California. By FRED W. SICK Deputy. ORDINANCE NO. 10883 AN ORDINANCE APPROPRIATING THE SUM OF \$1500.00 FROM THE SUTHERLAND DAM BOND FUND OF THE CITY OF SAN DIEGO, FOR THE PURCHASE OF CERFAIN LAND WITHIN THE SAN VICENTE RESERVOIR BASIN FROM HERMAN J. BJORNSTAD. BE II ORDAINED By the Common Council of The City of San Diego, as follows: Section 1. That the sum of fifteen hundred dollars (\$1500.00) be, and the same is hereby set aside and appropriated out of the Sutherland Dam Bond Fund of The City of San Diego, for the purpose only and exclusively of purchasing the following described property within the San Vicente Reservoir Basin, in the County of San Diego, State of California, from Herman J. Bjornstad, an option for the purchase of said property having been heretofore obtained by said City: Commencing at the South Quarter corner of Section 30, Township 14 South, Range 1 East, S.B.M., as said quarter corner is shown on Licensed Survey Map No. 162, thence along the north and south center line of said section, north 2° 05' west 558.50 feet to a point; thence north 58° 52' east 140 feet to the true point of beginning; thence north 58° 52' east 75 feet to a point; thence south 31° 08' east 315 feet to a point; thence south 80° 52! west 75.50 feet to a point; thence north 31° 08' west 106.72 feet to a point; thence north 32° 43' west 180.07 feet to the true point of beginning.

Section 2. This ordinance shall take effect and be in force on the thirty-first day from and after its passage and approval.

AUDITOR'S CERFIFICATE. I HEREBY CERFIFY that the appropriation made, or indebtedness incurred, by reason of the provisions of the annexed ordinance, can be made or incurred with out the violation of any of the provisions of the Charter of the City of San Diego, California. Dated 1-24 1927

> H. L. MOODY Auditor of the City of San Diego, California.

Passed and adopted by the Common Council of the City of San Diego, California, this 24th day of January 1927, by the following vote, to-wit: AYES-Councilmen Bruschi, Heilbron, Held, Maire and Stewart

NOES-None

ABSENT-None

(SEAL)

i. . |

and signed in open session thereof by the President of said Common Council, this 24th day of January 1927.

L.C.MAIRE

President pro tempore of the Common Council of the City of San Diego, California,

I HEREBY CERTIFY that the foregoing ordinance was by a two-thirds vote of all the members of the said Common Council, present, put on its final passage at its first reading, this 24th day of January 1927.

ALLEN H. WRIGHT

City Clerk of the City of San Diego, California, and Ex-officio Clerk of the Common Council of the said City of San Diego.

> · By FRED W. SICK Deputy.

I HEREBY APPROVE THE foregoing ordinance this 24th day of January 1927.

L. C. MAIRE

(SEAL) Attest: Mayor pro tempore of the City of San Diego, Californial ALLEN H. WRICHT

City Clerk of the City of San Diego, California.

By FRED W. SICK Deputy.

ORDINANCE NO. 10884

AN ORDINANCE ANNEXING CERTAIN TERRITORY KNOWN AS

"CHOLLAS HEIGHTS" TO THE CITY OF SAN DIEGO, CALIFORNIA.

WHEREAS, on the 16th day of November, 1926, a petition was filed with the Common Council of The City of San Diego, asking that said The City of San Diego annex to said City certain territory described in said petition, and designated as Chollas Heights; and

WHEREAS, said petition contained the names of one-fourth of the quilified electors residing within the territory described in said petition, as shown by the registration of voters of the County of San Diego, in which said territory is situate, as required by Section 2 of the Annexation Act of 1913; and

WHEREAS, pursuant to the terms and provisions of said Annexation Act of 1913, the Common Council at a regular meeting held November 22nd, 1926, adopted an Ordinance No. 10779, entitled, "An Ordinance calling a special election for the submission of a proposition to annex to The City of San Diego certain additional territory designated as Chollas Heights to the qualified electors residing therein," which said ordinance was approved by the Mayor of said City on November 22nd, 1926, wherein and whereby a Special Election was called in the territory described in said petition, to be held in said territory on the 18th day of January, 1927, for the purpose of submitting to the qualified electors of said territory a proposition to annex to, incorporate in and make a part of The City of San Diego said territory described in said petition; and

WHEREAS; a Special Election was held in said territory on the 18th day of January, A.D. 1927, pursuant to the provisions of said Ordinance No. 10779, and of the terms and provisions of the Annexation Act of 1913; and

WHEREAS, at said Special Election there was submitted to the qualified electors residing in said territory the following proposition:

PROPOSITION.

Shall the territory herein designated as Chollas Heights, and particularly described as follows:

' All that portion of the County of San Diego, State of California, embraced within the following described boundaries, to-wit:

Beginning at the northwest corner of Lot 58 of a portion of the Ex Mission Lands of San Diego (commonly known as Horton's Purchase), according to map thereof No. 283, filed in the office of the County Recorder of said San Diego County March 9, 1878, said point being also on the easterly boundary line of the Pueblo Lands of The City of San Diego; thence easterly along the northerly line of said Lot 58, and the northerly line of Lot 57 of a por tion of the Ex Mission Lands of San Piego, according to said Map No. 283, to the northwest corner of Alta Vista Suburb, according to map thereof No. 1008, filed in the office of the County Recorder of said San Diego County; thence southerly along the westerly line of said Alta Vista Suburb to the southwest corner of said Alta Vista Suburb; thence easterly along the southerly line of said Alta Vista Suburb to the southeast corner of said Alta Vista Suburb, said point being on the boundary line of The City of San Diego; thence southerly along the easterly line of Lots 61,66 and 70, of a portion of the Ex Mission Lands of San Diego, according to said Map No. 283, to a point on the easterly line of said Lot 70, distant thereon 217.80 feet southerly from the northeast corner of said Lot 70; thence westerly parallel with and distant 217.80 feet at right angles southerly from the northerly line of said Lot 70 and the northerly line of Lot 69, of said Ex Mission Lands of San Diego, according to said Map No. 283, to the easterly boundary line of the Pueblo Lands of The City of San Diego hereinbefore mentioned; thence northwesterly along said easterly boundary line to the point of beginning; being all of Lots 57, 58, 59, 60, 61, 66, 67 and 68, and a portion of Lots 69 and 70 of a portion of the Ex Mission Lands of San Diego, according to said Map No. 283; be annexed to The City of San Diego?

The property above described after such annexation to be subject to taxation equally with the property within The City of San Diego, to pay the following outstanding bonded indebtedness of The City of San Diego, to-wit:

A bond issue of \$78,000.00 bearing interest at the rate of 4-1/2% per annum, issued by the Common Council of The City of San Diego, for the purpose of refunding the indebted-ness of said City in the sum of \$260,000.00, as evidenced by certain municipal bonds for sewer construction, said issue being authorized by Ordinance No. 483 of the ordinances of said City, passed and adopted by the Common Council of said City December 20, 1897, and approved by the Mayor thereof December 21, 1897, in pursuance of an Act of the Legislature of the State of California, approved March 9, 1897, entitled, "An Act authorizing the Common Council, board of trustees, or other governing body of any incorporated city or town other there eitigs of the first place to refund its indebtedness. than cities of the first class, to refund its indebtedness, to issue bonds therefor, and to provide for the payment of the same." Bhat the total amount of said bonded indebtedness outstanding at this date is \$78,000.00.

A bonded indebtedness of \$600,000.00, bearing interest at the rate of 4-1/2% per annum, for the acquisition of a water supply, rights of way, water works, pumps, reservoirs etc. That the total amount of said bonded indebtedness outstanding at this date is \$226,000.00. A bonded indebtedness of \$37,000.00 for acquiring land and constructing buildings

for the Fire Department, bearing interest at the rate of 4-1/2% per annum. That the total amount of said bonded indebtedness outstanding at this date is \$14,000.00.

A bonded indebtedness of \$140,000.00 for sewer improvements, bearing interest at the rate of 4-1/2% per annum. That the total amount of said bonded indebtedness outstanding at this date is \$59,500.00.

A bonded indebtedness of \$199,000.00 for water works improvements, bearing interest at the rate of 4-1/2% per annum. That the total amount of said bonded indebtedness outstanding at this date is \$84,575.00.

A bonded indebtedness of \$75,000.00 for construction and completion of the B Street Conduit, bearing interest at the rate of 4-1/2% per annum. That the total amount of said bonded indebtedness outstanding at this date is \$35,625.00. A bonded indebtedness of \$54,000.00 for the replacement of the water main in 30th Street, bearing interest at the rate of 4-1/2% per annum. That the total amount of said

bonded indebtedness outstanding at this date is \$26,650.00.

A bonded indebtedness of \$59,108.55 for the construction of a water main from 5th Street and University Avenue to the Old Town Reservoir, bearing interest at the rate of 401/2% per annum. What the total amount of said bonded indebtedness outstanding at this date is \$30,608.55.

A bonded indebtedness of \$265,891.45 for the general enlargement and extension of the water system of The City of San Diego, bearing interest at the rate of 4-1/2% per annum That the total amount of said bonded indebtedness outstanding at this date is \$133,391.45.

A bonded indebtedness of \$151,933.71 for the construction of certain reservoirs and the repair of other reservoirs, bearing interest at the rate of 4-1/2% per annum. That the total amount of said bonded indebtedness outstanding at this date is \$75,933.71.

A bonded indebtedness of \$70,000.00 for the construction of certain boulevards and roads in said City, bearing interest at the rate of 4-1/2% per annum. That the total amount of said bonded indebtedness outstanding at this date is \$32,000.00.

A bonded indebtedness of \$50,000.00 for the construction of seven reinforced concrete culverts, bearing interest at the rate of 4-1/2% per annum. That the total amount of said bonded indebtedness outstanding at this date is \$21,500.00.

A bonded indebt edness of \$65,000.00 for the construction of buildings and the comple-tion of other buildings for the Fire Department of the City of San Diego, bearing interest at the rate of 4-1/2% per annum. That the total amount of said bonded indebtedness outstand ing at this date is \$27,000.00.

A bonded indebtedness of \$52,894.54 for the enlargement and extension of the main sewer system of The City of San Diego, bearing interest at the rate of 4-1/2% per amnum. That the total amount of said bonded indebtedness outstanding at this date is \$24,394.54.

A bonded indebtedness of \$12,834.58 for the construction of sewers in Florence Heights, bearing interest at the rate of 4-1/2% per annum. That the total amount of said bonded indebtedness outstanding at this date is \$3,334.58. A bonded indebtedness of \$34,112.00 for the La Jolla Sewer system, bearing interest at the rate of 4-1/2% per annum. That the total amount of said bonded indebtedness out-standing at this date is \$15,112.00.

A bonded indebtedness of \$340,000;00 for the construction of additions to the water system of The City of San Diego, bearing interest at the rate of 4-1/2% per annum. That the total amount of said bonded indebtedness outstanding at this date is \$205,000.00.

A bonded indebtedness of \$92,500.00 for the extension and addition to the City's sewer system north of Upas Street and east of Indiana Street, bearing interest at the rate of 4-1/2% per annum. That the total amount of said bonded indebtedness outstanding at this date is \$55,000.00.

A bonded indebtedness of \$26,000.00 for the extension and addition to the City's sewer system north of Juniper Street to University Avenue and east of the City Park; bearing imterest at the rate of 4-1/2% per annum. That the total amount of said bonded indebtedness out-standing at this date is \$16,250.00.

A bonded indebtedness of \$74,500.00 for the extension and addition of the City's sewer system in portions of Arnold & Choate's Addition, Mission Hills, Horton's Addition, Palm Heights, Idylwild, Middletown, Middletown Addition, and other adjacent territory, and a gravity line of sewers to carry the sewage handled by the ejector at Fifth Street and University Avenue; bearing interest at the rate of 4-1/2% per annum. That the total amount of said bonded indebtedness outstanding at this date is \$44,500.00.

219

A bonded indebtedness of \$1,000,000.00 for the improvement of the 1400 acre Public Park, bearing interest at the rate of 4-1/2% per annum. That the total amount of said bonded indebtedness outstanding at this date is \$625,000.00.

A bonded indebtedness of \$1,000,000.00 for a municipal wharf, and other harbor improvements, bearing interest at the rate of 4-1/2% per annum. That the toatl amount of said bonded indebtedness outstanding at this date is \$650,000.00.

A bonded indebtedness of \$80,000.00 for the extension of the fire system of the City, bearing interest at the rate of 4-1/2% per annum? That the total amount of said bonded indebtedness outstanding at this date is \$52,000.00.

A bonded indebtedness of \$120,000.00 for the extension of the sewer system of the City, bearing interest at the rate of 4-1/2% per annum. That the total amount of said bonded indebtedness outstanding at this date is \$78,000.00.

A bonded indebtedness of \$54,000.00 for the improvement of various streets and highways in The City of San Diego, bearing interest at the rate of 4=1/2% per annum. That the total amount of said bonded indebtedness outstanding at this date is \$34,750.00.

A bonded indebtedness of \$340,000.00 for the extension of the water system off the City, bearing interest at the rate of 4-1/2% per annum. That the total amount of said bonded indebtedness outstanding at this date is \$221,000.00.

A bonded indebtedness of \$75,000.00 for the acquisition and equipment of public playgrounds in said City, bearing interest at the rate of 4-1/2% per annum. That the total amount of said bonded indebtedness outstanding at this date is \$48,750.00.

A bonded indebtedness of 10,000.00 for the construction of a public comfort station, bearing interest at the rate of 4-1/2% per annum. That the total amount of said bonded indebtedness outstanding at this date is 3000.00.

A bonded indebtedness of \$2.500,000.00 for the acquisition of water works and water rights, including lands, dams, damsites, reservoirs, reservoir sites, rights of way, pipe lines, conduits and water filtering plant for the use of said City, bearing interest at the rate of 4-1/2% per annum. That the total amount of said bonded indebtedness outstanding at this date is \$1,687,500.00.

A bonded indebtedness of \$275,000.00 for the improvement of the water system of The City of San Diego, bearing interest at the rate of 4-1/2% per annum. That the total amount of said bonded indebtedness outstanding at this date is \$192,500,00.

A bonded indebtedness of \$850,000.00 for the improvement of Balboa Park, bearing interest at the rate of 5% per annum. That the total amount of said bonded indebtedness outstanding at this date is \$578,750.00.

A bonded indebtedness of \$705,000.00 for the improvement of the water system of The City of San Diego, bearing interest at the rate of 5% per annum. That the total amount of said bonded indebtedness outstanding at this date is \$494,125.00.

A bonded indebtedness of \$1,500,000.00nfor the acquisition of water works and water rights, including lands, dam, dam site, reservoir, reservoir site and rights of way, and the right to use wagon roads, telephone lines and other property rights in connection with said water works and property, bearing interest at the rate of 4-1/2% per annum. That the total amount of said bonded indebtedness outstanding at this date is \$1,050,000.00.

A bonded indebtedness of \$400,000.00 for additional harbor improvements in said City, bearing interest at the rate of 5% per annum, That the total amount of said bonded indebtedness outstanding at this date is \$280,000.00. A bonded indebtedness of \$100,000.00 for the acquisition, construction and completion

A bonded indebtedness of \$100,000.00 for the acquisition, construction and completion of the Dulzura Conduit, bearing interest at the rate of 5% per annum. That the total amount of said bonded indebtedness outstanding at this date is \$75,000.00.

A bonded indebtedness of \$682,200.00 for the acquisition, construction and completion of the Lower Otay Dam, bearing interest at the rate of 5% per annum. That the total amount of said bonded indebtedness outstanding at this date is \$526,700.00.

A bonded indebtedness of \$1,000,000.00 for the acquisition, construction and completion of a masonry dam at the Barrett Dam Site, bearing interest at the rate of 5% per annum. That the total amount of said bonded indebtedness outstanding at this date is \$850,000.00.

A bonded indebtedness of \$200,000.00 for the acquisition, construction and completion of improvements and extensions to the San Diego-Otay wood-stave pipe line, and for the acquisition, construction and completion of extensions and additions to the water distributing system within the City, bearing interest at the rate of 5% per annum. That the total amount of said bonded indebtedness outstanding at this date is \$170,000.00.

A bonded indebtedness of \$80,000.00 for the improvement of Tide Street in said City, bearing interest at the rate of 5% per annum. What the total amount of said bonded indebtedness outstanding at this date is \$68,000.00.

A bonded indebtedness of \$250,000.00 for the acquisition, construction and completion of a reinforced concrete bulkhead for a solid fill pier in the Bay of San Diego north of the Municipal Pier, and for dredging on either side and at the end of said bulkhead; bearing interest at the rate of 5% per annum. That the total amount of said bonded indebtedness outstanding at this date is \$212,500.00.

A bonded indebtedness of \$500,000.00 for the completion of Barrett Dam, bearing interest at the rate of 5% per annum. That the total amount of said bonded indebtedness outstanding at this date is \$437,500.00.

A bonded indebtedness of \$70,000.00 for the improvement of Imperial avenue, between 32nd Street and 40th Street, and of 40th Street, from Imperial Avenue to the County Highway, and of Imperial Avenue, through Encanto; bearing interest at the rate of 5% per annum. That the total amount of said bonded indebtedness outstanding at this date is \$55,000.00.

A bonded indebt edness of \$30,000.00 for the improvement of Balboa Park Boulevard, bearing interest at the rate of 5% per annum. That the total amount of said bonded indebt edness out standing at this date is \$21,000.00.

A bonded indebtedness of \$325,000.00 for the construction of additions to the water distributing system, and the construction of a steel stand pipe in The City of San Diego, bearing interest at the rate of 5% per annum. That the total amount of said bonded indebtedness outstanding at this date is \$298,000.00.

A bonded indebtedness of \$495,500.00 for the construction of Municipal Pier No. 2, bearing interest at the rate of 5% per annum. That the total amount of said bonded indebtedness outstanding at this date is \$458,000.00.

A bonded indebtedness of \$400,000.00 for the acquisition of a second main water conduit from the Lower Otay Reservoir to the Bonita Wye, in the County of San Diego, State of California, bearing interest at the rate of 5% per annum. That the total amount of said bomded indebtedness outstanding at this date is \$370,000.00.

A bonded indebtedness of \$250,000.00 for the acquisition, construction and completion of certain municipal improvements in the Bay of San Diego, which improvements consist of the dredging out of the bottom of the Bay of San Diego between the foot of Columbia Street and a point approximately the foot of Eighth Street, together with the construction of a bulkhead, and

and the filling of the tide lands back of said bulkhead, bearing interest at the rate of 5% per annum. That the total amount of said bonded indebtedness outstanding at this date is 242,000.00.

A bonded indebtedness of \$225,000.00 for the improvement and completion of Municipal Pier No. 2, in the Bay of San Diego, bearing interest at the rate of 5% per annum. That the total amount of said bonded indebtedness.outstanding at this date is \$219,000.00.

A bonded indebtedness of \$4,500,000.00 for the acquisition of lands, dam site, reservoir, reservoir site, rights of way, pipe lines conduits and water filtering plant for a dam, and the acquisition, construction and completion of a dam at El Capitan Dam Site No. 2, on the San Diego River, in the County of San Diego, bearing interest at the rate of 5% per annum. That the total amount of said bonded indebtedness outstanding at this date is \$4,387,500.00.

A bonded indebtedness of \$100,000.00 for the construction of a trunk line sewer in East San Diego, in The City of San Diego, bearing interest at the rate of 6% per annum. That the total amount of said bonded indebtedness outstanding at this date is \$87,500.00.

A bonded indebtedness of \$500,000.00 for the acquisition of an option to purchase the San Dieguito Water System, located in the County of San Diego, State of California, bearing interest at the rate of 4-1/2% per annum. That the total amount of said bonded indebtedness outstanding at this date is \$500,000.00.

A bonded indebtedness of \$2,000,000.00 for the acquisition, construction and completion of two masonry dams, one at the Sutherland Damsite on the Santa Ysabel Creek, in the County of San Diego, State of California, and the other at the San Vicente Damsite, on the San Vicente Creek, a tributary of the San Diego River, in said County and State, together with the acquisition of lands, reservoirs, reservoir sites, water rights, waterbearing lands, rights of way, and water pumping plants for dams and reservoirs, and the adquisition, construction and completion of pipe lines and conduits connecting said Sutherland Dam and Reservoir with the San Vicente Dam and Reservoir, and a pipe line and conduit from said San Vicente Reservoir to a connection with the City's distrubuting water mains to be located at Lakeside, in said County and State. That the total amount of said bonded indebtedness outstanding at this date is \$2,000,000.00.

That the total amount of the bonded indebtedness authorized and incurred by said The City of San Diego is \$23,276,474.83.

That the total amount of said bonded indebtedness outstanding at this date is \$18,181,449.83.

AND WHEREAS, the election boards appointed in said Ordinance No. 10779 made due return of said election to the City Clerk of said The City of San Diego, and to the Common Council of said City, all as required by law; and

WHEREAS, on the 24th day of January, 1927, at a regular meeting next after the expiration of three days from and after the date of said election, the Common Council publicly opened and canvassed the returns of said election, and thereupon caused a record thereof to be made and entered upon its minutes stating the proposition submitted and showing the whole number of votes cast thereon in the territory proposed to be annexed, the number of votes cast therein in favor of annexation, and the number of votes cast therein against the annexation, and by said canvass said Common Council ascertained and determined that a major ity of all the votes cast in such outside territory on the question of such annexation was in favor of annexation, whereupon said Common Council duly and regularly adopted Resolution No. <u>40439</u>, which said resolution declared the result of said Special Election so held on the 18th day of January; A.D. 1927; and

WHEREAS, the Common Council by said canvass and in said resolution declared the result of said election to be as follows:

The whole number of votes cast in said territory on said proposition was forty-two (42).

That on the proposition set out on the ballot as follows:

"Shall Chollas Heights be annexed to The City of San Diego, and the property therein be, after such annexation, subject to taxation equally with the property within said City, to pay the following outstanding bonded indebtedness:

Improvement or improvements for which said indebtedness was incurwed.	Amount of bonded in- debtedness incurred.	Out standing at date of first publi- cation of notice.	Maximum rate of interest payable.
Refunding, Water, Fire Improvement; Sewer Extension, Water Improvement, B Street Conduit, 30th Street Main, Water Enlargement & Extensions, Reservoir, Boulevard and Road Concrete Culvert, Fire Department, Sewer Improvement, Florence Heights Sewer; La Jolla Sewer, Water Addition, North Park Sewer, Switzer Canyon Sewer; West Side Sewer, Park Improvement,	260,000.00 600,000.00 37,000.00 140,000.00 199,000.00 75,000.00 54,000.00 59,108.55 265,891.45 151,933.71 70,000.00 50,000.00 52,894.54 12,834.58 34,112.00 340,000.00 92,500.00 26,000.00 1,000,000.00	notice.	payabre. 4-1/2%
Harbor Improvement, 1912, Fire Department, North & East Sewer Extensions, Street Improvement, Water Extension, 1913, Playgrounds Purchase, Municipal Improvement (Comfort Station), Water Improvement, 1913, Water Development, Park Improvement No. 2, Water Conservation,	1,000,000.00 80,000.00 120,000.00 54,000.00 340,000.00 75,000.00 10,000.00 2,500,000.00 275,000.00 850,000.00 705,000.00	650,000.00 52,000.00 78,000.00 34,750.00 221,000.00 48,750.00 3,000.00 1,687,500.00 192,500.00 578,750.00 494,125.00	$\begin{array}{c} 4-1/2\% \\ 4-1/2\% \\ 4-1/2\% \\ 4-1/2\% \\ 4-1/2\% \\ 4-1/2\% \\ 4-1/2\% \\ 4-1/2\% \\ 4-1/2\% \\ 4-1/2\% \\ 5\% \\ 5\% \end{array}$

				-
Water Improvement, Harbor Improvement, 1914, Dulzura Conduit, Lower Otay Dam, Barrett Dam, Otay Pipe Line & Distributing System, Tide Street Improvement, San Diego Pier, Barrett Dam Completion, Imperial Avenue Improvement, Balboa Park Boulevard, Stand Pipe and Mains, Municipal Pier No. 2, Bonita Pipe Line, Harbor Bulkhead, South Warehouse, El Capitan Dam, Trunk Line Sewer, San Dieguito Water, Sutherland Dam, Total bonded indebtedness of The City \$23,276,474.83. Total outstanding bonded indebtedness			-	
The vote was thirty-five (35) votes. That on the proposition set out on th "Shall Chollas Heights be annexed to be, after such annexation, subject to taxatic to pay the following outstanding bonded index	ie ballot as foll The City of San on equally with t	YES : 	property therein	
 Improvement or improvements for which said indebtedness was incurred.	Amount of bonded in- debtedness incurred.	Out standing at date of first publi- cation of notice.	Maximum rate of interest payable.	
Refunding, Water, Fire Improvement, Sever Extension, Water Improvement, B Street Conduit, Soth Street Main, Water Enlargement & Extensions, Reservoir, Boulevard and Road, Concrete Culvert, Fire Department, Sewer Improvement, Florence Heights Sewer; La Jolla Sewer, Water Addition, North Park Sewer; Switzer Canyon Sewer; West Side Sewer, Park Improvement, 1912, Fire Department, North & East Sewer Extensions, Street Improvement, 1913, Playgrounds Purchase, Municipal Improvement (Confort Station), Water Improvement, 1913, Park Improvement, 1913, Park Improvement, 1913, Park Improvement, 1914, Dulzura Conduit; Lower Otay Dam, Barrett Dam, Otay Pipe Line & Distributing System, Tide Street Improvement, Stand Diego Pier, Barrett Dam Completion, Imperial Avenue Improvement, Balbod Park Boulevard, Stand Pipe and Mains, Municipal Pier No. 2, Bonita Pipe Line, Harbor Bulkhead, South Warehouse, Ei Capitan Dam, Trunk Line Sewer, San Dieguito Water, Sutherland Dam, Trunk Line Sewer, Stand Pipe and Mains, Municipal Pier No. 2, Bonita Pipe Line, Harbor Bulkhead, South Warehouse, Ei Capitan Dam, Trunk Line Sewer, San Dieguito Water, Sutherland Dam, Total bonded indebtedness of The City \$25,276,474.83.	260,000.00 600,000.00 37,000.00 140,000.00 199,000.00 54,000.00 59,108.55 265,891.45 151,933.71 70,000.00 50,000.00 65,000.00 52,894.54 12,834.58 34,112.00 340,000.00 92,500.00 1,000,000.00 1,000,000.00 1,000,000.00 54,000.00 10,000.00 10,000.00 275,000.00 1,500,000.00 275,000.00 1,500,000.00 200,000.00 1,500,000.00 200,000.00 200,000.00 200,000.00 200,000.00 200,000.00 325,000.00 325,000.00 325,000.00 250,000.00 250,000.00 250,000.00 250,000.00 250,000.00 250,000.00 250,000.00 250,000.00 250,000.00 250,000.00 250,000.00 250,000.00 250,000.00 200,000	$\begin{array}{c} 226,000.00\\ 14,000.00\\ 59,500.00\\ 84,575.00\\ 35,625.00\\ 26,650.00\\ 30,608.55\\ 133,391.45\\ 75,933.71\\ 32,000.00\\ 21,500.00\\ 21,500.00\\ 21,500.00\\ 24,394.54\\ 3,334.58\\ 15,112.00\\ 205,000.00\\ 55,000.00\\ 55,000.00\\ 625,000.00\\ 625,000.00\\ 625,000.00\\ 52,000.00\\ 625,000.00\\ 52,000.00\\ 78,000.00\\ 78,000.00\\ 44,500.00\\ 52,000.00\\ 52,000.00\\ 52,000.00\\ 52,000.00\\ 52,000.00\\ 52,000.00\\ 52,000.00\\ 52,000.00\\ 52,000.00\\ 52,000.00\\ 52,000.00\\ 52,000.00\\ 52,000.00\\ 52,000.00\\ 52,000.00\\ 52,000.00\\ 52,000.00\\ 52,000.00\\ 52,000.00\\ 526,700.00\\ 55,000.00\\ 55,000.00\\ 212,500.00\\ 55,000.00\\ 212,500.00\\ 55,000.00\\ 212,500.00\\ 55,000.00\\ 219,000.00\\ 200,000\\ 200,00$	4-1/2% 5% 5% 5% 5% 5% 5% 5% 5% 5% 5	

\$23,276,474.83. Total outstanding bonded indebtedness of The City of San Diego being \$18,181,449.83.

.

•

-

-

the vote was seven (7) votes.

That the whole number of votes given in said territory in favor of annexation was thirty-five (35), and the whole number of votes given in said territory against annexation was seven (7); and therefore said proposition favoring annexation received the vote of a majority of all the voters voting at said election, NOW, THEREFORE,

NO

BE IT ORDAINED By the Common Council of The City of San Diego, as follows:

Section 1. That the annexation of the following described territory situated in the County of San Diego, State of California, to-wit: All that portion of the County of San Diego, State of California, embraced within

the following described boundaries, to-wit:

Beginning at the northwest corner of Lot 58 of a portion of the Ex Mission Lands of San Diego (commonly known as Horton's Purchase), according to map thereof No. 283, filed in the office of the County Recorder of said San Diego County March 9, 1878, said point being also on the easterly boundary line of the Pueblo Lands of The City of San Diego; thence easterly along the northerly line of said Lot 58, and the northerly line of Lot 57 of a portion of the Ex Mission Lands of San Diego, according to said Map No. 283, to the northwest corner of Alta Vista Suburb, according to map thereof No. 1008, filed in the office of the County Recorder of said San Diego County; thence southerly along the westerly line of said Alta Vista Suburb to the southwest corner of said Alta Vista Suburb; thence easterly along the southerly line of said Alta Vista Suburb to the southeast corner of said Alta Vista Suburb, said point being on the boundary line of The City of San Diego; thence southerly along the easterly line of Lots 61, 66 and 70, of a portion of the Ex Mission Lands of San Diego, according to said Map No. 283, to a point on the easterly line of said Lot 70, distant thereon 217.80 feet southerly from the northeast corner of said Lot 70; thence westerly parallel with and distant 217.80 feet at right angles southerly from the northerly line of said Lot 70 and the northerly line of Lot 69, of Said Ex:Mission Lands of San Diego, accord ing to said map No. 283, to the easterly boundary line of the Pueblo Lands of The City of San Diego hereinbefore mentioned; thence northwesterly along said easterly boundary line to the point of beginning; being all of Lots 57, 58, 59, 60, 61, 66, 67, 68 and a portion of Lots 69 and 70 of a portion of the Ex Mission Lands of San Diego, according to said Map No. 283; to The City of San Diego, as authorized and approved by the electors residing within said territory, at the Special Election held on January 18th, 1927, be, and the same is hereby approved.

Section 2. From and after the date of the filing in the office of the Secretary of State of the State of the State of California, of a certified copy of this ordinance, the territory hereinabove in Section One described shall be to all intents and purposes a part of The City of San Diego, and the property within such annexed territory shall be taxed to pay the bonded indebtedness of The City of San Diego equally with the property within such City as it existed prior to January 18th, 1927.

Section 3. That the City Clerk of said City be, and he is hereby directed to cause this ordinance to be published once in the official newspaper of said City, to-wit: The Evening Tribune.

Section 4. This ordinance shall take effect and be in force on the thirty-first day from and after its passage and approval.

Passed and adopted by the Common Council of the City of San Diego, California, this 24th day of January 1927, by the following vote, to-wit:

AYES-Councilmen Bruschi, Heilbron, Held, Maire and Stewart

NOES-None ABSENT-None

and signed in open session thereof by the President of said Common Council, this 24th day of January, 1927.

L. C. MAIRE

President pro tempore of the Common Council of the City of San Diego. California.

I HEREBY CERTIFY that the foregoing ordinance was by a two-thirds vote of all the members of the said Common Council, present, put on its final passage at its first reading, this 24th day of January 1927.

ALLEN H. WRIGHT City Clerk of the City of San Diego, California, and Ex-officio (SEAL) Clerk of the Common Council of the said City of San Diego. By FRED W. SICK

Deputy. I HEREBY APPROVE the foregoing ordinance this 24th day of January, 1927.

L. C. MAIRE Mayor pro tempore of the City of San Diego, California. (SEAL) Attest: ALLEN H. WRIGHT City Clerk of the City of San Diego', California. By FRED W. SICK Deputy. I HEREBY CERTIFY, that the above and foregoing is a full, true and correct copy of Ordinances, Nos. 10870, 10871, 10872, 10873, 10874, 10875, 10876, 10877, 10878, 10879, 10880, 10881, 10882, 10883, 10884 of Ordinances as adopted by the Common Council of said City on the 24th day of January, 1927 and approved by the Mayor of said City on the 24th day of January, 1927. ALLEN H. WRIGHT City Clerk of the City of San Diego, California. Deput y. ORDINANCE NO. 10885 AN ORDINANCE ESTABLISHING THE GRADE OF THE ALLEY IN BLOCK 210, UNIVERSITY HEIGHTS, IN THE CITY OF SAN DIEGO, CALIFORNIA, BETWEEN THE NORTH LINE OF UNIVER-SITY AVENUE AND THE SOUTH LINE OF LINCOLN AVENUE. BE IT ORDAINED by the Common Council, of the City of San Diego, California, as follows: Section 1. That the grade of the alley in Block 210, University Heights in the City of San Diego, California, between the north line of University Avenue and the south line of Lincoln Avenue be, and the same is hereby established as follows:

At the intersection of the east line of said alley with the north line of University Avenue, establish the grade at 354.00 feet.

At a point on the east line of said alley distant 60' north from the north line of University Avenue establish the grade at 354.60 feet; at a point on the east line of said alley distant 140.00 feet north from the last named point, at 356.60 feet; at a point on the east line of said alley distant 200 feet north from the last named point, at 358.20 feet.

At a point on the east line of said alley distant 160.00 feet north from the last named point, at 358.80 feet; at a point on the east line of said alley distant 10 feet north from the last named point, at 358.64 feet; at a point on the east line of said alley distant 10 feet north from the last named point, at 358.07 feet; at a point on the east line of said alley distant 10 feet north from the last named point, at 357.09 feet.

At the intersection of the east line of said alley with the south line of Lincoln Avenue, establish the grade at 355.70 feet.

At the intersection of the west line of said alley with the north line of University Avenue, establish the grade at 354.10 feet. At a point on the west line of said alley distant 60 feet north from the north line

At a point on the west line of said alley distant 60 feet north from the north line of University Avenue, establish the grade at 354.60 feet; at a point on the west line of said alley distant 140 feet north from the last named point, at 356.60 feet; at a point on the west line of said alley distant 200 feet north from the last named point, at 358.00 feet; at a point on the west line of said alley distant 160 feet north from the last named point, at 359.00 feet; at a point on the west line of said alley distant 10 feet north of the last named point, at 358.94 feet; at a point on the west line of said alley distant 10 feet north of the last named point, at 358.60 feet; at a point on the west line of said alley distant 10 feet north of the last named point, at 358.10 feet.

At the intersection of the west line of said alley with the southerly line of Lincoln Avenue, establish the grade at 356.70 feet.

Section 2. And the grades of said alley between the points hereinbefore mentioned shall have a uniform ascent and descent; all of said grade elevations to be above the datum line of levels as fixed by Ordinance No. 3950 of the Ordinances of said City.

Section 3. This Ordinance shall take effect and be in force immediately upon its passage and approval.

Passed and adopted by the Common Council of the City of San Diego, California, this 31st day of January 1927, by the following vote, to-wit:

AYES-Councilmen Bruschi, Heilbron, Held, Maire and Stewart

NOES-None

ABSENT-None

and signed in open session thereof by the President of taid Common Council, this 31st day of January, 1927.

L. C. MAIRE

President pro tempore of the Common Council of the City of San Diego, California.

I HEREBY CERTIFY that the foregoing ordinance was by a two-thirds vote of all the members of the said Common Council, present, put on its final passage at its first reading, this 31st day of January, 1927.

ALLEN H. WRIGHT

City Clerk of the City of San Diego, California, and ex-officio Clerk of the Common Council of the said City of San Diego. By FRED W. SICK

(SEAL)

· ' ', .

Deputy.

223

I HEREBY APPROVE the foregoing ordinance this 31st day of January, 1927.

L. C. MAIRE

(SEAL) Attest: Mayor pro tempore of the City of San Diego, California. ZLLEN H. WRIGHT

City Clerk of the City of San Diego, California.

By FRED W. SICK. . Deputy.

> ORDINANCE ESTABLISHING THE GRADE OF THE ALLEY IN BLOCK 16, UNIVERSITY HEIGHTS AND REFEREE'S PARTITION MAP OF PUEBLO LOT 1110, IN THE CITY OF SAN DIEGO, CALIFORNIA BETWEEN THE NORTH LINE OF MADISON AVENUE AND THE SOUTH LINE OF ADAMS AVENUE.

BE IT ORDAINED, by the Common Council, of the City of San Diego, California, as follows: That the grade of the alley in Block 16, University Heights, and Referee's Partition

Map of Pueblo Lot 1110, in the City of San Diego, California, be, and the same is hereby established as follows:

At the intersection of the east line of said alley with the north line of Madison Avenue, establish the grade at 380.20 feet.

At a point on the east line of said alley distant 300 feet north from the north line of Madison Avenue establish the grade at 381.80 feet; at a point on the east line of said alley distant 260 feet north from the last named point, at 384.21 feet; at a point on the east line of said alley distant 10 feet north from the last named point, at 384.18 feet; at a point on the east line of said alley distant 10 feet north from the last named point, at 383.93 feet; at a point on the east line of said alley distant 10 feet north from the last named point, at 383.44 feet.

At the intersection of the east line of said alley with the south line of Adams Avenue, establish the grade at 382.71 feet.

At the intersection of the west line of said alley with the north line of Madison Avenue, establish the grade at 380.00 feet.

At a point on the west line of said alley distant 300 feet north from the north line of Madison Avenue, establish the grade at 381.80 feet; at a point on the west line of said alley distant 260 feet north from the last named point, at 384.21 feet; at a point on the west line of said alley distant 10 feet north from the last named point, at 384.17 feet; at a point on the west line of said alley distant 10 feet north from the last named point, at 383.88 feet; at a point on the west line of said alley distant 10 feet north from the last named point, at 383.34 feet.

At the intersection of the west line of said alley with the south line of Adams Avenue, establish the grade at 382.53 feet.

Section 2. And the grades of said alley between the points hereinbefore mentioned shall have a uniform ascent and descent; all of said grade elevations to be above the datum line of levels as fixed by Ordinance No. 3950 of the Ordinances of said City.

224Section 3. This Ordinance shall take effect and be in force immediately upon its passage and approval. Passed and adopted by the Common Council of the City of San Diego, California, this 31st day of January 1927, by the following vote, to-wit: AYES-Councilmen Bruschi, Heilbron, Held, Maire and Stewart NOES-None ABSENT-None and signed in open session thereof by the President of said Common Council, this 31st day of January 1927. L. C. MAIRE Bresident pro tempore of the Common Council of the City of San Diego, California. I HEREBY CERTIFY that the foregoing ordinance was by a two-thirds vote of all the members of the said Common Council, present, put on its final passage at its first reading, this 31st day of January 1927. ALLEN H. WRIGHT City Clerk of the City of San Diego, California, and Ex-officio Clerk of the Common Council of the said City of San Diego. (SEAL) By FRED W. SICK Deputy. I HEREBY APPROVE The foregoing ordinance this 31st day of January 1927. L. C. MAIRE Mayor pro tempore of the City of San Diego, California. (SEAL) Attest: ALLEN H. WRIGHT City Clerk of the City of San Diego, California. By FRED W. SICK Deputy. ORDINANCE NO. 10887 AN ORDINANCE ACCEPTING THE TERMS, PROVISIONS AND - CONDITIONS, AS HEREIN MODIFIED, OF THAT CERTAIN ORDINANCE PASSED AND ADOPTED BY THE BOARD OF SUR-ERVISORS OF THE COUNTY OF SAN DIEGO ON THE 24TH DAY OF JANUARY, 1927, ENTITLED, "AN ORDINANCE PROVIDING FOR THE JOINT CONSTRUCTION, ERECTION AND OWNERSHIP OF A BUILDING BY THE COUNTY OF SAN DIEGO AND THE CITY OF SAN DIEGO FOR COUNTY AND MUNICIPAL PURPOSES." BE IT ORDAINED by the Common Council of the City of San Diego as follows; THAT WHEREAS, the Board of Supervisors of the County of San Diego, Stateoof California, on the 24th day of January, 1927, passed and adopted an ordinance entitled, "An ordinance providing for the joint construction, erection and ownership of a building by the County of San Diego and the City of San Diego for County and Municipal purposes." and; WHEREAD, prior to the adoption of said ordinance, the Board of Supervisors of the County of San Diego, by Resolution duly adopted, determined and declared that it was necessary that a public building for County purposes be erected by said County within the incorporated City of San Diego, and; WHEREAS, By Resolution duly adopted, the Common Council of the City of San Diego, has determined and declared that it is necessary that a public building be erected, by and in said incorporated city, for Municipal purposes; and WHEREAS, the Board of Supervisors of said County and the Common Council of said City have agreed to join in the construction, erection and ownership of a public building in said incorporated City for County and Municipal purposes, and; WHEREAS, by said agreement it was provided that said building should be jointly con

structed and erected on the site occupied by the County Courthouse, now in use by said County, and described as fractional block "D" of Middletown in San Diego, and fractional block "L" of Horton's Addition to San Diego, or, on the tidelands, at or near the place designated by John Nolen in his report to the City Council and filed with the City Clerk March 1st, 1926, as determined by a vote of the Electors of the County of San Diego at an election to be call ed pursuant to an ordinance to be enacted by the Board of Supervisors of San Diego County providing therefor; and

WHEREAS, the Common Council of the City of San Diego, by Resolution, duly adopted January 11, 1927; fixed and determined the said proposed tideland site as being that area of land shown on the map of the Municipal Tide Lands Sub-division Tract Number One, filed in the office of the City Clerk of the City of San Diego, the 18th day of May, 1916, and particularly bounded and described as follows: Beginning at the point of intersection of the westerly prolongation of the northerly line of Ash Street with the westerly line of Atlantic Street; thence westerly along the westerly prolongation of the northerly line of Ash Street to an intersection with the easterly line of Harbor Street; thence northerly along the easterly line of Harbor Street to an intersection with the southwesterly prolongation of the southeasterly line of Grape Street; thence northeasterly along the southwesterly prolongation of the southeasterly line of Grape Street street and the southeasterly line of Grape Street and the southeasterly line of Grape Street to an intersection with the southwesterly line of Atlantic Street; thence southerly along the westerly line of Atlantic Street to the point of beginning.

THEREFORE, IT IS ORDAINED:

Section 1. That, except as hereinafter provided, each and all of the recitations, declarations, conditions and restrictions expressed and contained in each and every section of said ordinance adopted by said Board of Supervisors on said 24th day of January, 1927, enti entitled, "An ordinance providing for the joint construction, erection and ownership of a building by the County ofqSan Diego and the City of San Diego for County and Municipal purposes." be and the same are hereby adopted; approved, ratified and ordained by the Common Council of the City of San Diego; provided, however, that sections numbered two, three, six, and fourteen of said ordinance shall be changed and modified as set forth and prescribed in the following sections of this ordinance.

į ;

, Section 2. That section number 2 of said ordinance so passed and adopted by said Board of Supervisors is hereby changed and amended to read as follows:

"Said building shall be a Class "A" Building of Steel frame, not to exceed fifteen stories and basements. Details of construction and cost thereof to be determined as hereinafter provided."

Section 3. That section number 3 of said ordinance so passed and adopted by said Board of Supervisors is hereby changed and amended to read as follows: "The cost of the construction and erection of said building shall be paid by the County of San Diego and City of San Diego in equal proportions, and in no event shall either the County of San Diego or the City of San Diego contribute or become liable for more than one-half of the construction and maintenance of said building, and said County of San Diego and said City of San Diego shall, jointly, in equal proportions, out of funds to be provided, as hereinafter authorized, pay all preliminary costs incurred in the matter of entering into the agreement for the construction and erection of said building, such as compensation of engineers, architects, attorneys or other persons employed therein or thereon." Section 4. That section number 6 of said ordinance so passed and adopted by said

225

Board of Supervisors is hereby changed and amended to read as follows:

"The construction and erection of said building shall be accomplished through the agency of a commission to be composed of two members of the Board of Supervisors of San Diego County, two members of the Common Council of the City of San Diego, the Auditor of the County of San Diego, the Auditor of the City of San Diego, and one additional person to be selected by by the preceding designated members, such selection to be ratified by the Board of Supervisors of San Diego County and the Common Council of the City of San Diego. The seventh member of said Commission, so selected, shall be a well known business man of high repute and standing, who shall act as Chairman of said Commission. Said Commission shall employ a Secretary; who shall be paid for his services such sum as said Commission shall determine, provided, however, that the Board of Supervisors of the County of San Diego and the Common Council of the City of San Diego shall each approve the rate of compensation of such secretary before any payment thereof shall be made. The compensation of said secretary as well as the compensation of other persons employed in or about the construction and erection of said building, or in or about the preliminary matters relating thereto, shall be treated as, and deemed to be, a part of the cost of the construction and erection of said building and the funds derived from the sale of bonds shall be available to pay or reimburse payments made therefor. The two members of the Common Council of the City of San Diego, to serve on said

Commission shall be appointed by said Common Council, and the two members of the Board of Supervisors of the County of San Diego, to serve on said Commission shall be appointed by said Board, and should any member of said Commission appointed thereto by reason of being a legislative officer of said County or of said City cease to be such officer, or resign as a member of said Commission, the vacancy occasioned thereby shall be filled by action of the legislative body from which such member was appointed. Should the chairman of said Commission resign or for any reason be unable to perform the duties of his office, his successor shall be appointed by the remaining members of said Commission, and said members, in making such appointment, shall be governed by the qualifications hereinbefore prescribed. Said Commission shall be appointed within ten days from the effective date of the acceptance, by the City Council, of the terms and conditions of this ordinance, and shall immediately thereafter meet and organize. Said Commission shall hold regular weekly meetings, and such special meetings as may be called by the Secretary upon twenty-four hours notice to the members. The business of said commission may be transacted by a majority vote, and five members, including the chairman, shall constitute a voting quorum; provided, that the members counted as, and constituting any quorum, shall include two of the officials of the County of San Diego, and two of the officials of the City of San Diego, who are members of said Commission."

Section 5. That section number 14 of said ordinance so passed and adopted by the said Board of Supervisors is hereby changed and amended to read as follows:

"The joint use and ownership of said building shall continue for such period of time as may be for the best interest of said County and said City, and when it becomes necessary or advisable to discontinue the joint use of said building for County and Municipal governmental purposes, or at such time as the joint use thereof is discontinued, all property jointly acquired and owned under authority of this ordinance, shall, by the joint action of the Board of Supervisors of the County of San Diego, and the Common Council of the City of San Diego, be disposed of and all proceeds of any sale or other disposition thereof shall be distributed to said County and to said City in proportion to the contributions to the construction and erection made by each."

Section 6. This ordinance shall go into effect 30 days after its passage and adoption, provided, that prior to the expiration of said 30 days the Board of Supervisors of the County of San Diego pass an ordinance amending said ordinance entitled, "An ordinance providing for the joint construction, erection and ownership of a building by the County of San Diego and the City of San Diego for County and Municipal purposes." to conform to the changes herein required to be made therein, and when said ordinance has been so amended the agreement there in proposed and contemplated shall be deemed to be in force and operation, and steps shall immediately be taken to accomplish the purpose expressed therein.

Passed and adopted by the Common Council of the City of San Diego, California, this 31st day of January 1927, by the following vote, to-wit: AYES-Councilmen Bruschi, Held, Maire and Stewart NOES-Councilman Heilbron

ABSENT - None	
and signed in open session thereof by the President of said Common Council, this 31st day of	
January 1927.	1
L. C. MAIRE	
President pro tempore of the Common Council of the City of	
San Diego, California.	1
I HEREBY CERFIFY that the foregoing ordinance was by a two-thirds vote of all the	ŀ.
members of the said Common Council, present, put on its final passage at its first reading,	
this 31st day of January 1927.	
ALLEN H. WRIGHT	
City Clerk of the City of San Diego, California, and Ex-officio	
(SEAL) Clerk of the Common Council of the said City of San Diego.	
By FRED W. SICK	1
Deputy.	
I HEREBY APPROVE the foregoing ordinance this 31st day of January 1927.	
(SEAL) Attest: L. C. MAIRE (SEAL) Attest: Mayor pro tempore of the City of San Diego, California.	
ALLEN H. WRIGHT	1
City Clerk of the City of San Diego, California.	
By FRED W. SICK	1 ·
Deputy.	
ORDINANCE NO. 10888	
AN ORDINANCE AUTHORIZING CONTRACT IN THE OPEN MARKET,	
WITHOUT ADVERTISING FOR BIDS, FOR PATCHING OF PAVED	
STREETS IN THE CITY OF SAN DIEGO.	

BE IT ORDAINED, By the Common Council of The City of San Diego, as follows:

Section 1. That the Superintendent of the Purchasing Department be, and he is hereby authorized and directed to contract in the open market, without advertising for bids, for the patching of paved streets in the city of San Diego, to the amount of but not to exceed 6500 square feet. Section 2. This ordinance shall take effect and be in force on the thirty-first day from and after its passage and approval. AUDIFOR'S CERFIFICATE. I HEREBY CERFIFY that the appropriation made, or indebtedness incurred, by reason of the provisions of the annexed ordinance, can be made or incurred without the violation of any of the provisions of the Charter of the City of San Diego, California. Dated 1-31 1927. H. L. MOODY; Auditor of the City of San Diego, California. Passed and adopted by the Common Council of the City of San Diego, California, this 31st day of January 1927, by the following vote, to-wit: AYES-Councilmen Bruschi, Heilbron, Held, Maire and Stewart NOES-None ABSENT-None and signed in open session thereof by the President of said Common Council, this 31st day of January, 1927. L. C. MAIRE President pro tempore of the Common Council of the City of San Diego, California. I HEREBY CERTIFY that the foregoing ordinance was by a two-thirds vote of all the members of the said Common Council, present, put on its final passage at its first reading, this 31st day of January, 1927. ALLEN H. WRIGHT City Clerk of the City of San Diego, California, and ex-officio Clerk of the Common Council of the said City of San Diego. (SEAL) I HEREBY APPROVE the foregoing ordinance this 31st day of January 1927. L. C. MAIRE Mayor Pro tempore of the City of San Diego, California. (SEAL) Attest: ALLEN H. WRIGHT City Clerk of the City of San Diego, California. By FRED W. SICK Deputy. ORDINANCE NO. 10889 AN ORDINANCE AUTHORIZING PURCHASE IN THE OPEN MARKEY, WITHOUT ADVERTISING FOR BIDS, OF ONE ELGIN STREEP SWEEPER: AND APPROPRIATING THE SUM OF \$6500.00 FROM THE FUNDS HEREFOFORE SET ASIDE BY SECTIONCOME OF ORDINANCE NO. 10829 OF ORDINANCES OF CITY OF SAN DIEGO BE IT ORDAINED, By the Common Council of The City of San Diego, as follows: Section 1. That the Superintendent of the Purchasing Department, be, and he is here by authorized and directed to purchase in the open market, without advertising for bids, one Elgin Street Sweeper for the use of the Operating Department of said City. Section 2. That the sum of Six Thousand Five Hundred Dollars (\$6500.00), or so much thereof as may be necessary, be, and the same is hereby set aside and appropriated out of the funds heretofore appropriated by Section One of Ordinance No. 10827 of the Ordinances of the City of San Diego, for the purpose, only and exclusively, of purchasing one Elgin Street Sweeper, the purchase of which is hereinabove authorized. Section 3. This ordinance shall take effect and be in force on the thirty-first day from and after its passage and approval. AUDITOR'S CERTIFICATE. I HEREBY CERTIFY that the approproation made, or indebtedness incurred, by reason of the provisions of the annexed ordinance, can be made or incurred with-out the violation of any of the provisions of the Charter of the City of San Diego, California. Dated 1-31 1927. H. L. MOODY Auditor of the City of San Diego, California, Passed and adopted by the Common Council of the City of San Diego, California, this 31st day of January 1927, by the following vote, to-wit: AYES-Councilmen Bruschi, Heilbron, Held, Maire and Stewart NOES-None

and signed in open session thereof by the President of said Common Council, this 31st day of January 1927. L. C. MAIRE President pro tempore of the Common Council of the City of San Diego, California. I HEREBY CERFIFY that the foregoing ordinance was by a two-thirds vote of all the members of the said Common Council, present, put on its final passage at its first reading, this 31st day of January, 1927. ALLEN H. WRIGHT City Clerk of the City of San Diego, California, and ex-officio Clerk of the Common Council of the said City of San Diego. (SEAL) By FRED W. SICK Deput y. I HEREBY APPROVE the foregoing ordinance this 31st day of January, 1927. L. C. MAIRE (SEAL) Attest: Mayor pro tempore of the City of San Diego, Californi. ALLEN H. WRIGHT City Clerk of the City of San Diego, California. By FRED W. SICK Deputy.

ABSENT-None

O R D I N A N CE NO. 10890 AN ORDINANCE ANNEXING CERTAIN TERRITORY KNOWN AS LAS ALTURAS ANNEX TO THE CITY OF SAN DIEGO, CALIFORNIA.

WHEREAS, on the 9th day of November, 1926, a petition was filed with the Common Council of The City of San Diego, asking that said The City of San Diego annex to said City certain territory described in said petition, and designated as Las Alturas Annex; and WHEREAS, said petition contained the names of one-fourth of the qualified electors residing within the territory described in said petition, as shown by the registration of voters of the County of San Diego, in which said territory is situate, as required by Section 2 of the Annexation Act of 1913; and

WHEREAS, pursuant to the terms and provisions of said Annexation Act of 1913, the Common Council at a regular meeting held November 29th, 1926, adopted an Ordinance No.10789, entitled, "An Ordinance calling a special election for the submission of a proposition to annex to The City of San Diego certain additional territory designated as Las Alturas Annex to the qualified electors residing therein," which said ordinance was approved by the Mayor of said City on November 29th, 1926; wherein and whereby a Special Election was called in the territory described in said petition, to be held in said territory on the 25th day of January, 1927, for the purpose of submitting to the qualified electors of said territory a proposition to annex to; incorporate in and make a part of The City of San Diego said territory described in said petition; and

WHEREAS, a Special Election was held in said territory on the 25th day of January, A.D. 1927, pursuant to the provisions of said Ordinance No. 10789, and of the terms and provisions of the Annexation Act of 1913; and

WHEREAS, at said Special Election there was submitted to the qualified electors residing in said territory the following proposition;

PROPOSITION.

Shall the territory herein designated as Las Alturas Annex and particularly described as follows: All that portion of the County of San Diego, State of California, embraced within the following described boundaries, to-wit:

Beginning at the southeasterly corner of Lot 42, of a portion of the Ex-Mission Lands of San Diego (commonly known as Horton's Purchase), according to map thereof No. 283, filed in the office of the County Recorder of said San Diego County March 9, 1878, said corner being on the westerly line of Lot 15 of the Partition of Rancho Mission of San Diego, according to map thereof made under decree in Superior Court Case No. 348, dated January 7th, 1885, and on file in the office of the County Clerk of San Diego County, California; thence northerly along the westerly line of said Lot 15 to the northwesterly corner thereof; thence easterly along the northerly line of said Lot 15 to the northwesterly corner of Las Alturas No. 2, according to map thereof No. 1866 on file in the office of the County Recorder of said San Diego County; thence southerly along the westerly line of said Las Alturas No. 2 to the southwesterly corner thereof; thence westerly in a direct line to the place of beginning; being the west 40 acres of the north 110 acres of Lot 15 of the said Partition of Rancho Mission of San Diego; be annexed to The City of San Diego?

The property above described after such annexation to be subject to taxation equally with the property within The City of San Diego, to pay the following outstanding bonded indebtedness of The City of San Diego, to-wit:

A bond issue of \$78,000.00 bearing interest at the rate of 4-1/2% per annum, issued by the Common Council of The City of San Diego, for the purpose of refunding the indebtedness of said City in the sum of \$260,000.00, as evidenced by certain municipal bonds for sewer construction, said issue being authorized by Ordinance No. 483 of the ordinances of said City, passed and adopted by the Common Council of said City December 20, 1897, and approved by the Mayor thereof December 21, 1897, in pursuance of an Act of the Legislature of the State of California, approved March 9, 1897, entitled, "An Act authorizing the Common Council, board of trustees, or other governing body of any incorporated city or town other than cities of the first class, to refund its indebtedness, to issue bonds therefor, and to provide for the payment of the same." That the total amount of said bonded indebtedness out standing at this date is \$78,000.00.

A bonded indebtedness of \$600,000.00, bearing interest at the rate of 4-1/2% per annum, for the acquisition of a water supply, rights of way, water works, pumps, reservoirs, etc. That the total amount of said bonded indebtedness outstanding at this date is \$226,000.00

etc. That the total amount of said bonded indebtedness outstanding at this date is \$226,000.00. A bonded indebtedness of \$37,000.00 for acquiring land and constructing buildings for the Fire Department, bearing interest at the rate of 4-1/2% per annum. That the total amount of said bonded indebtedness outstanding at this date is \$14,000.00.

A bonded indebtedness of \$140,000.00 for sever improvements, bearing interest at the rate of 4-1/2% per annum. That the total amount of said bonded indebtedness outstanding at this date is \$59,500.00.

A bonded indebtedness of \$199,000.00 for water works improvements, bearing interest at the rate of 4-1/2% per annum. That the total amount of said bonded indebtednessmoutstanding at this date is \$84,575.00.

A bonded indebtedness of \$75,000.00 for construction and completion of the B Street Conduit, bearing interest at the rate of 4-1/2% per annum. That the total amount of said bonded indebtedness outstanding at this date is \$35,625.00.

bonded indebtedness outstanding at this date is \$35,625.00. A bonded indebtedness of \$54,000.00 for the replacement of the water main in 30th Street, bearing interest at the rate of 4-1/2% per annum. That the total amount of said bonded indebtedness outstanding at this date is \$26,650.00. A bonded indebtedness of \$59,108.55 for the construction of a water main from 5th Street and University Avenue to the Old Town Reservoir, bearing interest at the rate of 4-1/2% per annum. That the total amount of said bonded indebtedness outstanding at this date is \$30,608.55. A bonded indebtedness of \$265,891.45 for the general enlargement and extension of the water system of The City of San Diego, bearing interest at the rate of 4-1/2% per annum. That the total amount of said bonded indebtedness outstanding at this date is \$133,391.45.

A bonded indebtedness of \$151,933.71, for the construction of certain reservoirs and the repair of other reservoirs, bearing interest at the rate of 4-1/2% per annum. That the total amount of said bonded indebtedness outstanding at this date is \$75,933.71.

A bonded indebtedness of \$70,000.00 for the construction of certain boulevards and roads in said City, bearing interest at the rate of 4-1/2% per annum. That the total amount of said bonded indebtedness outstanding at this date is \$32,000.00.

A bonded indebtedness of \$50,000.00 for the construction of seven reinforced concrete culverts, bearing interest at the rate of 4-1/2% per annum. That the total amount of said bonded indebtedness outstanding at this date is \$21,500.00. A bonded indebtedness of \$65,000.00 for the construction of buildings and the comple-

A bonded indebtedness of \$65,000.00 for the construction of buildings and the completion of other buildings for the Fire Department of The City of San Diego, bearing interest at the rate of 4-1/2% per annum. That the total amount of said bonded indebtedness out standing at this date is \$27,000.00.

A bonded indebtedness of \$52,894.54 for the enlargement and extension of the main sewer system of The City of San Diego, bearing interest at the rate of 4-1/2% per annum. That the total amount of said bonded indebtedness outstanding at this date is \$24,394.54.

A bonded indebt edness of \$12,834.58 for the construction of sewers in Florence Heights, bearing interest at the rate of 4-1/2% per annum. That the total amount of said bonded indebt edness out standing at this date is \$3,334:58.

A bonded indebt edness of \$34,112.00 for the La Jolla Sewer system, bearing interest at the rate of 4-1/2% per annum. That the total amount of said bonded indebt edness outstanding at this date is \$15,112.00. A bonded indebtedness of \$340,000.00 for the construction of additions to the water system of The City of San Diego, bearing interest at the rate of 4-1/2% per annum. That the total amount of said bonded indebtedness outstanding at this date is \$205,000.00.

A bonded indebtedness of \$92,500.00 for the extension and addition to the City's sewer system north of Upas Street and east of Indiana Street, bearing interest at the rate of 4-1/2% per annum. That the total amount of said bonded indebtedness outstanding at this date is \$55,000.00.

Å bonded indebtedness of \$26,000.00 for the extension and addition to the City's sewer system north of Juniper Street to University Avenue and east of the City Park; bearing interest at the rate of 4-1/2% per annum. That the total amount of said bonded indebtedness out standing at this date is \$16,250.000.

A bonded indebt edness of \$74,500.00 for the extension and addition of the City's sewer system in portions of Arnold & Choate's Addition, Mission Hills, Horton's Addition, Palm Heights, Idylwild, Middletown, Middletown Addition, and other adjacent terratory, and a gravity line of sewers to carry the sewage handled by the ejector at Fifth Street and University Avenue; bearing interest at the rate of 4-1/2% per annum. That the total amount of said bonded indebt edness out standing at this date is \$44,500.00.

A bonded indebtedness of \$1,000,000.00 for the improvement of the 1400 acre Public Park, bearing interest at the rate of 4-1/2% per annum. That the total amount of said bond ed indebtedness outstanding at this date is \$625,000.00.

A bonded indebtedness of \$1,000,000.00 for a municipal wharf, and other harbor improvements, bearing interest at the rate of 4-1/2% per annum. That the total amount of said bonded indebtedness outstanding at this date is \$650,000.00.

A bonded indebtedness of \$80,000.00 for the extension of the fire system of the City, bearing interest at the rate of 4-1/2% per annum. That the total amount of said-bonded indebtedness outstanding at this date is \$52,000.00.

A bonded indebtedness of \$120,000,000 for the extension of the sewer system of the City, bearing interest at the rate of 4-1/2% per annum. That the total amount of said bond ed indebtedness outstanding at this date is \$78,000.00.

A bonded indebfedness of \$54,000.00 for the improvement of various streets and high ways in The City of San Diego, bearing interest at the rate of 4-1/2% per annum. That the total amount of said bonded indebtedness outstanding at this date is \$34,750.00.

A bonded indebtedness of \$340,000.00 for the extension of the water system of the City, bearing interest at the rate of 4-1/2% per annum. That the total amount of said bonded indebtedness outstanding at this date is \$221,000.00.

A bonded indebtedness of \$75,000.00 for the acquisition and equipment of public playgrounds in said City, bearing interest at the rate of 4-1/2% per annum. That the total amount of said bonded indebtedness outstanding at this date is \$48,750.00.

A bonded indebtedness of \$10,000.00 for the construction of a public comfort station, bearing interest at the rate of 4-1/2% per annum. That the total amount of said bonded indebtedness out standing at this date is \$3000.00.

A bonded indebtedness of \$2,500,000.00 for the acquisition of water works and water rights, including lands, dams, damsites, reservoirs, reservoir sites, rights of way, pipe lines, conduits and water filtering plant for the use of said City, bearing interest at the rate of 4-1/2% per annum. That the total amount of said bonded indebtedness outstanding at this date is \$1,687,500.00.

A bonded indebtedness of \$275,000.00 for the improvement of the water system of The City of San Diego, bearing interest at the rate of 4-1/2% per annum. That the total amount of said bonded indebtedness outstanding at this date is \$192,500.00.

A bonded indebtedness of \$850,000.00 for the improvement of Balboa Park, bearing interest at the rate of 5% per annum. That the total amount of said bonded indebtedness out standing at this date is \$578,750.00.

A bonded indebtedness of \$705,000.00 for the improvement of the water system of The City of San Diego, bearing interest at the rate of 5% per annum. That the total amount of said bonded indebtedness outstanding at this date is \$494,125.00.

A bonded indebt edness of \$1,500,000.00 for the acquisition of water works and water rights, including lands, dam, dam site, reservoir, reservoir site and rights of way, and the right to use wagon roads, telephone lines and other property rights in connection with said water works and property, bearing interest at the rate of 4-1/2% per annum. That the total amount of said bonded indebtedness out standing at this date is \$1,050,000.00.

A bonded indebtedness of \$400,000,00 for additional harbor improvements in said City, bearing interest at the rate of 5% per annum. That the total amount of said bonded indebted ness out standing at this date is \$280,000.00. A bonded indebtedness of \$100,000.00 for the acquisition, construction and completion

A bonded indebtedness of \$100,000.00 for the acquisition, construction and completion of the Dulzura Conduit, bearing interest at the rate of 5% per annum. That the total amount of said bonded indebtedness outstanding at this date is \$75,000.00.

A bonded indebtedness of \$682,200.00 for the acquisition, construction and completion of the Lower Otay Dam, bearing interest at the rate of 5% per annum. That the total amount

of said bonded indebtedness outstanding at this date is \$526,700.00.

A bonded indebtedness of \$1,000,000.00 for the acquisition; construction and completion of a masonry dam at the Barrett Dam Site, bearing interest at the rate of 5% per annum. That the total amount of said bonded indebtedness outstanding at this date is \$850,000.00.

A bonded indebt edness of \$200,000.00 for the acquisition, construction and completion of improvements and extensions to the San Diego-Otay wood-stave pipe line, and for the acquisition, construction and completion of extensions and additions to the water distribut ing system within the City, bearing interest at the rate of 5% per annum. That the total amount of said bonded indebt edness outstanding at this date is \$170,000.00.

A bonded indebtedness of \$80,000.00 for the improvement of Tide Street in said City, bearing interest at the rate of 5% per annum. That the total amount of said bonded indebtedness outstanding at this date is \$68,000.00.

A bonded indebtedness of \$250,000.00 for the acquisition, construction and completion of a reinforced concrete bulkhead for a solid full pier in the Bay of San Diego north of the Municipal Pier, and for dredging on either side and at the end of said bulkhead; bearing interest at the rate of 5% per annum. That the total amount of said bonded indebtedness outstanding at this date is \$212,500.00.

A bonded indebtedness of \$500,000.00 for the completion of Barrett Dam, bearing interest at the rate of 5% per annum. That the total amount of said bonded indebtedness outstanding at this date is \$437,500.00.

A bonded indebtedness of \$70,000.00 for the improvement of Imperial avenue, between 32nd Street and 40th Street, and of 40th Street, from Imperial Avenue to the County Highway, and of Imperial Avenue, through Encanto; bearing interest at the rate of 5% per annum. That the total amount of said bonded indebtedness outstanding at this date is \$55,000.00. 1;

A bonded indebtedness of \$30,000.00 for the improvement of Balboa Park Boulevard, bearing interest at the rate of 5% per annum. That the total amount of said bonded indebtedness outstanding at this date is \$21,000.00.

A bonded indebtedness of \$325,000.00 for the construction of additions to the water distributing system, and the construction of a steel stand pipe in the City of San Diego, bearing interest at the rate of 5% per annum. That the total amount of said bonded indebtedness outstanding at this date is \$298,000.00.

A bonded indebtedness of \$495,500.00 for the construction of Municipal Pier No. 2, bearing interest at the rate of 5% per annum. That the total amount of said bonded indebtedness outstanding at this date is \$458,000.00.

A bonded indebtedness of \$400,000.00 for the adquisition of a second main water conduit from the Lower Otay Reservoir to the Bonita Wye, in the County of San Diego, State of California, bearing interest at the rate of 5% per annum. That the total amount of said bonded intebtedness outstanding at this date is \$370,000.00.

A bonded indebtedness of \$250,000.00 for the adquisition, construction and completion of certain municipal improvements in the Bay of San Diego, which improvements consist of the dredging out of the bottom of the Bay of San Diego between the foot of Columbia Street and a point approximately the foot of Eighth Street, together with the construction of a bulkhead, and the filling of the tide lands back of said bulkhead, bearing interest at the rate of 5% per annum. That the total amount of said bonded indebtedness outstanding at this date is \$242,000.00.

A bonded indebtedness of \$225,000.00 for the improvement and completion of Municipal Pier Nol.2, in the Bay of San Diego, bearing interest at the rate of 5% per annum. That the total amount of said bonded indebtedness outstanding at this date is \$219,000.00.

A bonded indebtedness of \$4,500,000.00 for the acquisition of lands, dam site, reservoir, reservoir site, rights of way, pipe lines, conduits and water filtering plant for a dam, and the acquisition, construction and completion of a dam at El Capitan Dam Site No. 2, on the San Diego River, in the County of San Diego, bearing interest at the rate of 5% per annum. That the total amount of said bonded indebtedness outstanding at this date is \$4,387,500.00.

A bonded indebtedness of \$100,000.00 for the construction of a trunk line sewer in East San Diego, in The City of San Diego, bearing interest at the rate of 6% per annum. That the total amount of said bonded indebtedness outstanding at this date is \$87,500.00.

A bonded indebt edness of \$500,000.00 for the acquisition of an option to purchase the San Dieguito Water System, located in the County of San Diego, State of California, bearing interest at the rate of 4-1/2% per annum. That the total amount of said bonded indebtedness out standing at this date is \$500,000.00.

A bonded indebtedness of \$2,000,000.00 for the acquisition, construction and completion of two masonry dams, one at the Sutherland Damsite on the Santa Ysabel Ereek, in the County of San Diego, State of California, and the other at the San Vicente Damsite, on the San Vicente Creek, a tributary of the San Diego River, in said County and State, together with the acquisition of lands, reservoirs, reservoir sites, water rights, water-bearing lands, rights of way, and water pumping plants for dams and reservoirs, and the acquisition, construction and completion of pipe lines and conduits connecting said Sutherland Dam and Reservoir with the San Vicente Dam and Reservoir, and a pipe line and conduit from said San Vicente Reservoir to a connection with the City's distributing water mains to be located at Lakeside, in the Said County and State. That the total amount of said bonded indebtedness out standing at this date is \$2,000;000.00.

That the total amount of the bonded indebtedness authorized and incurred by said The City of San Diego is \$23,276,474.83.

That the total amount of said bonded indebtedness outstanding at this date is \$18,181,449.83.

AND WHEREAS, the election board appointed in said Ordinance No. 10789 made due return of said election to the City Clerk of said The City of San Diego and to the Common Council of said City, all as required by law; and

WHEREAS, on the 31st day of January, 1927, at a regular meeting next after the expiration of three days from and after the date of said election, the Common Council publicly opened and canvassed the returns of said election, andtthereupon caused a record thereof to be made and extered upon its minutes stating the proposition submitted and showing the whole number of votes cast thereon in the territory proposed to be annexed, the number of votes cast therein in favor of annexation, and the number of votes cast therein against the annexation, and by said canvass said Common Council ascertained and determined that a majority of all the votes cast in such outside territory on the question of such annexation was in favor of annexation, whereupon said Common Council duly and regularly adopted Resolution No. 40505, which said resolution declared the result of said Special Election so held on the 25th day of January, A.D. 1927; and

WHEREAS, the Common Council by said canvass and in said resolution declared the result of said election to be as follows:

The whole number of votes cast in said territory on said proposition was Four (4). That on the proposition set out on the ballot as follows:

"Shall Las Alturas Annex be annexed to The City of San Diego, and the property there in be, after such annexation, subject to taxation equally with the property within said City, to pay the following outstanding bonded indebtedness:

Improvement or improvements for which said indebtedness was incurred.	, , , , ,	 	Amount of bonded in- dobtedness incurred.	Out st anding at date of first pub- lication of notice.	Maximum rate of interest payable.
Refunding, Water, Fire Improvement, Sewer Extension, Water Improvement, B Street Conduit, 30th Street Main, Water Extension, Water Enlargement & Extensions, Reservoir, Boulevard and Road, Concrete Culvert, Fire Department, Sewer Improvement, Florence Heights Sewer, La Jolla Sewer, Water Addition, North Park Sewer, Switzer Canyon Sewer,		•	$\begin{array}{c} 260,000.00\\ 600,000.00\\ 37,000.00\\ 140,000.00\\ 199,000.00\\ 75,000.00\\ 54,000.00\\ 59,108.55\\ 265,891.45\\ 151,933.71\\ 70,000.00\\ 5000.00\\ 5000.00\\ 52,894.54\\ 12,834.58\\ 34,112.00\\ 340,000.00\\ 92,500.00\\ 26,000.00\\ \end{array}$	$\begin{array}{c} \$ & 78,000.00\\ 226,000.00\\ 14,000.00\\ 59,500.00\\ 84,575.00\\ 35,625.00\\ 26,650.00\\ 30,608.55\\ 133,391.45\\ 75,933.71\\ 32,000.00\\ 21,500.00\\ 21,500.00\\ 27,000.00\\ 24,394.54\\ 3,334.58\\ 15,112.00\\ 205,000.00\\ 55,000.00\\ 16,250.00\\ \end{array}$	$\begin{array}{c} 4-1/2\% \\ 4-1/2\% \end{array}$

230			· · · · · · · · · · · · · · · · · · ·
			·····
West Side Sewer, Park Improvement,	74,500.00 1,000,000.00	44,500.00	4-1/2% 4-1/2%
Harbor Improvement, 1912, Fire Department,	1,000,000.00	650,000.00 52,000.00	4-1/2% 4-1/2%
North & East Sewer Extensions, Street Improvement,	. 120,000.00 54,000.00	78,000.00 34,750.00	4-1/2% 4-1/2%
Water Extension, 1913, Playgrounds Purchase,	340,000.00 75,000.00	221,000.00 48,750.00	4-1/2% 4-1/2%
Municipal Improvement: (Comfort Station), Water Improvement, 1913,	10,000.00 2,500,000.00	3,000.00 1,687,500.00	4-1/2% 4-1/2%
Water Development, Park Improvement No. 2,	275,000.00 850,000.00	192,500.00 578,750.00	4-1/2% 5%
Water Conservation, Water Improvement,	705,000.00 1,500,000.00	494,125.00 1,050,000.00	5% 5% 4-1/2%
Harbor Improvement, 1914, Dulzura Conduit,	400,000.00	280,000.00 75,000.00	
Lower Otay Dam,	682,200.00 1,000,000.00	526,700.00 850,000.00	5% 5% 5% 5%
Barrett Dam, Otay Pipe Line & Distributing System,	200,000.00	170,000.00	5% 5%
Fide Street Improvement, San Diego Pier,	80,000.00 250,000.00	68,000.00 212,500.00	5% 5%
Barrett Dam Completion, Imperial Avenue Improvement,	500,000.00 70,000.00	437,500.00 55,000.00	5% 5%
Balboa Park Boulevard, Stand Pipe and Mains,	30,000.00 325,000.00	2 1, 000,00 298,000,00	5% 5%
Municipal Pier No. 2, Bonita Pipe L _i ne,	495,500.00 400,000.00	458,000 .00 370,000.00	5% 5%
Harbor Bulkhead, South Warehouse,	250,000.00 225,000.00	242,000.00 219,000.00	5% 5% 5% 6%
El Capitan Dam, Trunk Line Sewer,	4,500,000.00	4,387,500.00 87,500.00	5% 6%
San Dieguito Water, Sutherland Dam,	500,000.00 2.,000,000.00	500,000.00 2,000,000.00	$\frac{4-1}{2\%}$ $\frac{4-1}{2\%}$
Total bonded indebtedness of The Cit; \$23,276,474.83.			
Total outstanding bonded indebtednes	s of The City o	f San Diego being	\$18,181,449 .8 3
		YES :	•
the vote was Four (4) Votes.			
"Shall Las Alturas Annex be annexed t in be, after such annexation, subject to tax to pay the following outstanding bonded inder Improvement or improvements	ation equally w: btedness: Amount of	ith the property Outstanding	within said Cit; Maximum
in be, after such annexation, subject to tax to pay the following outstanding bonded inde Improvement or improvements for which said indebtedness	ation equally w btedness:	ith the property	within said Cit;
in be, after such annexation, subject to tax to pay the following outstanding bonded indef Improvement or improvements for which said indebtedness was incurred.	ation equally with btedness: Amount of bonded ing debtedness incurred.	ith the property Out standing at date of first pub- lication of notice.	Within said Cit; Maximum rate of interest payable.
in be, after such annexation, subject to tax to pay the following outstanding bonded indef Improvement or improvements for which said indebtedness was incurred. Refunding, Water,	ation equally was btedness: Amount of bonded in9 debtedness incurred. 260,000.00 600,000.00	<pre>ith the property Out standing at date of first pub- lication of notice. \$ 78,000.00 226,000.00</pre>	Within said Cit; Maximum rate of interest payable. 4-1/2% 4-1/2%
in be, after such annexation, subject to tax to pay the following outstanding bonded indef Improvement or improvements for which said indebtedness was incurred. Refunding, Water, Fire Improvement, Sewer Extension,	at ion equally with bt edness: Amount of bonded ing debtedness incurred. 260,000.00 600,000.00 37,000.00 140,000.00	ith the property Out standing at date of first pub- lication of notice.	Within said Cit; Maximum rate of interest payable. 4-1/2% 4-1/2% 4-1/2% 4-1/2%
<pre>in be, after such annexation, subject to tax to pay the following outstanding bonded indef Improvement or improvements for which said indebtedness was incurred. Refunding, Water, Fire Improvement, Sewer Extension, Water Improvement, B Street Conduit,</pre>	at ion equally with bt edness: Amount of bonded in9 debtedness incurred. 260,000.00 600,000.00 37,000.00 140,000.00 199,000.00 75,000.00	ith the property Out standing at date of first pub- lication of notice.	Within said Cit; Maximum rate of interest payable. 4-1/2% 4-1/2% 4-1/2% 4-1/2% 4-1/2% 4-1/2% 4-1/2%
<pre>in be, after such annexation, subject to tax to pay the following outstanding bonded indef Improvement or improvements for which said indebtedness was incurred. Refunding, Water, Fire Improvement, Sewer Extension, Water Improvement, B Street Conduit, 30th Street Main, Water Extension,</pre>	at ion equally with bt edness: Amount of bonded in9 debtedness incurred. 260,000.00 600,000.00 37,000.00 140,000.00 199,000.00 199,000.00 54,000.00 59,108.55	ith the property Out standing at date of first pub- lication of notice.	Maximum rate of interest payable. 4-1/2% 4-1/2% 4-1/2% 4-1/2% 4-1/2% 4-1/2% 4-1/2% 4-1/2% 4-1/2% 4-1/2%
<pre>in be, after such annexation, subject to tax to pay the following outstanding bonded index Improvement or improvements for which said indebtedness was incurred. Refunding, Water, Fire Improvement, Sewer Extension, Water Improvement, B Street Conduit, 30th Street Main, Water Extension, Water Extension, Water Enlargement & Extensions, Reservoir,</pre>	at ion equally with bt edness: Amount of bonded in debtedness incurred. 260,000.00 600,000.00 37,000.00 140,000.00 199,000.00 54,000.00 59,108.55 265,891.45 151,933.71	ith the property Out standing at date off first pub- lication of notice.	Maximum rate of interest payable. 4-1/2% 4-1/2% 4-1/2% 4-1/2% 4-1/2% 4-1/2% 4-1/2% 4-1/2% 4-1/2% 4-1/2% 4-1/2% 4-1/2%
<pre>in be, after such annexation, subject to tax; to pay the following outstanding bonded index Improvement or improvements for which said indebtedness was incurred. Refunding, Water, Fire Improvement, Sewer Extension, Water Improvement, B Street Conduit, 30th Street Main, Water Extension, Water Extension, Water Enlargement & Extensions, Reservoir, Boulevard and Road, Concrete Cillyert,</pre>	at ion equally with bt edness: Amount of bonded in9 debtedness incurred. 260,000.00 600,000.00 37,000.00 140,000.00 199,000.00 199,000.00 54,000.00 59,108.55 265,891.45 151,933.71 70,000.00 50,000.00	ith the property Out standing at date off first pub- lication of notice.	Maximum rate of interest payable.
<pre>in be, after such annexation, subject to tax to pay the following outstanding bonded index Improvement or improvements for which said indebtedness was incurred. Refunding, Water, Fire Improvement, Sewer Extension, Water Improvement, B Street Conduit, 30th Street Main, Water Extension, Water Extension, Water Enlargement & Extensions, Reservoir, Boulevard and Road, Concrete Cirlwert, Fire Department, Sewer Improvement,</pre>	at ion equally with bt edness: Amount of bonded in9 debtedness incurred. 260,000.00 600,000.00 37,000.00 140,000.00 140,000.00 199,000.00 199,000.00 54,000.00 59,108.55 265,891.45 151,933.71 70,000.00 50,000.00 65,000.00 52,894.54	ith the property Out standing at date off first pub- lication of notice.	Maximum rate of interest payable. 4-1/2% 4-1/2% 4-1/2% 4-1/2% 4-1/2% 4-1/2% 4-1/2% 4-1/2% 4-1/2% 4-1/2% 4-1/2% 4-1/2% 4-1/2% 4-1/2% 4-1/2%
<pre>in be, after such annexation, subject to tax to pay the following outstanding bonded inder Improvement or improvements for which said indebtedness was incurred. Refunding, Water, Fire Improvement, Sewer Extension, Water Improvement, B Street Conduit, 30th Street Main, Water Extension, Water Enlargement & Extensions, Reservoir, Boulevard and Road, Concrete Cintvert, Fire Department, Sewer Improvement, Fire Department, Sewer Improvement, Florence Heights Sewer, La Jolla Sewer,</pre>	at ion equally with bt edness: Amount of bonded in debtedness incurred. 260,000.00 600,000.00 37,000.00 140,000.00 140,000.00 199,000.00 54,000.00 59,108.55 265,891.45 151,933.71 70,000.00 50,000.00 52,894.54 12,834.58 34,112.00	ith the property Out standing at date off first pub- lication of notice.	Maximum rate of interest payable. 4-1/2% 4-1/2% 4-1/2% 4-1/2% 4-1/2% 4-1/2% 4-1/2% 4-1/2% 4-1/2% 4-1/2% 4-1/2% 4-1/2% 4-1/2% 4-1/2% 4-1/2% 4-1/2%
<pre>in be, after such annexation, subject to tax to pay the following outstanding bonded inde Improvement or improvements for which said indebtedness was incurred. Refunding, Water, Fire Improvement, Sewer Extension, Water Improvement, B Street Conduit, 30th Street Main, Water Extension, Water Extension, Water Enlargement & Extensions, Reservoir, Boulevard and Road, Concrete Chivert, Fire Department, Sewer Improvement, Fire Department, Sewer Improvement, Florence Heights Sewer, La Jolla Sewer, Water Additon, North Park Sewer,</pre>	at ion equally with bt edness: Amount of bonded in debtedness incurred. 260,000.00 600,000.00 37,000.00 140,000.00 140,000.00 199,000.00 59,108.55 265,891.45 151,933.71 70,000.00 50,000.00 52,894.54 12,834.58 34,112.00 340,000.00 92,500.00	ith the property Out standing at date off first pub- lication of notice.	Maximum rate of interest payable. 4-1/2% 4-1/2% 4-1/2% 4-1/2% 4-1/2% 4-1/2% 4-1/2% 4-1/2% 4-1/2% 4-1/2% 4-1/2% 4-1/2% 4-1/2% 4-1/2% 4-1/2% 4-1/2% 4-1/2% 4-1/2% 4-1/2%
<pre>in be, after such annexation, subject to tax: to pay the following outstanding bonded inde Improvement or improvements for which said indebtedness was incurred. Refunding, Water, Fire Improvement, Sewer Extension, Water Improvement, B Street Conduit, 30th Street Main, Water Extension, Water Enlargement & Extensions, Reservoir, Boulevard and Road, Concrete Chivert, Fire Department, Sewer Improvement, Fire Department, Sewer Improvement, Florence Heights Sewer, La Jolla Sewer, Water Additon, North Park Sewer, Switzer Canyon,</pre>	at ion equally with bt edness: Amount of bonded in debtedness incurred. 260,000.00 600,000.00 37,000.00 140,000.00 140,000.00 54,000.00 59,108.55 265,891.45 151,933.71 70,000.00 50,000.00 52,894.54 12,834.58 34,112.00 340,000.00	ith the property Out standing at date off first pub- lication of notice.	Maximum rate of interest payable. 4-1/2% 4-1/2% 4-1/2% 4-1/2% 4-1/2% 4-1/2% 4-1/2% 4-1/2% 4-1/2% 4-1/2% 4-1/2% 4-1/2% 4-1/2% 4-1/2% 4-1/2% 4-1/2% 4-1/2% 4-1/2% 4-1/2%
<pre>in be, after such annexation, subject to tax: to pay the following outstanding bonded index for which said indebtedness was incurred. Refunding, Water, Fire Improvement, Sewer Extension, Water Improvement, B Street Conduit, 30th Street Main, Water Extension, Water Extension, Water Enlargement & Extensions, Reservoir, Boulevard and Road, Concrete Chivert, Fire Department, Sewer Improvement, Florence Heights Sewer, La Jolla Sewer, Water Canyon, West Side Sewer, Park Improvement, Fark Improvement,</pre>	at ion equally with bt edness: Amount of bonded in9 debtedness incurred. 260,000.00 600,000.00 37,000.00 140,000.00 140,000.00 199,000.00 54,000.00 59,108.55 265,891.45 151,933.71 70,000.00 50,000.00 52,894.54 12,834.58 34,112.00 340,000.00 92,500.00 26,000.00 74,500.00 1,000,000.00	ith the property Out standing at date off first pub- lication of notice.	<pre>Maximum rate of interest payable. 4-1/2%</pre>
<pre>in be, after such annexation, subject to tax: to pay the following outstanding bonded indef Improvement or improvements for which said indebtedness was incurred. </pre>	at ion equally with bt edness: Amount of bonded in debtedness incurred. 260,000.00 600,000.00 37,000.00 140,000.00 199,000.00 54,000.00 59,108.55 265,891.45 151,933.71 70,000.00 50,000.00 52,894.54 12,834.58 34,112.00 340,000.00 92,500.00 26,000.00 1,000,000.00 1,000,000.00 80,000.00	ith the property Out standing at date off first pub- lication of notice.	<pre>within said Cit; Maximum rate of interest payable. 4-1/2%</pre>
<pre>in be, after such annexation, subject to tax to pay the following outstanding bonded index Improvement or improvements for which said indebtedness was incurred. Refunding, Water, Fire Improvement, Sewer Extension, Water Improvement, B Street Conduit, 30th Street Main, Water Extension, Water Extension, Water Enlargement & Extensions, Reservoir, Boulevard and Road, Concrete Chilvert, Fire Department, Sewer Improvement, Florence Heights Sewer, La Jolla Sewer, Water Additon, North Park Sewer, Switzer Canyon, West Side Sewer, Park Improvement, 1912, Fire Department, North & East Sever extensions, Street Improvement,.</pre>	at ion equally with bt edness: Amount of bonded in debtedness incurred. 260,000.00 600,000.00 37,000.00 140,000.00 199,000.00 199,000.00 59,108.55 265,891.45 151,933.71 70,000.00 50,000.00 50,000.00 52,894.54 12,834.58 34,112.00 340,000.00 92,500.00 26,000.00 1,000,000.00 1,000,000.00 120,000.00 54,000.00	ith the property Out standing at date off first pub- lication of notice.	<pre>within said Cit Maximum rate of interest payable. 4-1/2%</pre>
<pre>in be, after such annexation, subject to tax to pay the following outstanding bonded inde Improvement or improvements for which said indebtedness was incurred. Refunding, Water, Fire Improvement, Sewer Extension, Water Improvement, B Street Conduit, 30th Street Main, Water Extension, Water Extension, Water Extension, Water Enlargement & Extensions, Reservoir, Boulevard and Road, Concrete Cillwert, Fire Department, Sewer Improvement, Florence Heights Sewer, La Jolla Sewer, Water Additon, North Park Sewer, Switzer Canyon, West Side Sewer, Park Improvement, 1912, Fire Department, North & East Sewer extensions, Street Improvement, Water Extension, 1913, Playgrounds Purchase,</pre>	at ion equally with bt edness: Amount of bonded in9 debtedness incurred. 260,000.00 600,000.00 37,000.00 140,000.00 199,000.00 75,000.00 54,000.00 59,108.55 265,891.45 151,933.71 70,000.00 50,000.00 50,000.00 52,894.54 12,834.58 34,112.00 340,000.00 92,500.00 26,000.00 1,000,000.00 1,000,000.00 1,000,000.00 54,000.00 1,000,000.00 54,000.00 54,000.00 54,000.00	ith the property Out standing at date off first pub- lication of notice.	<pre>within said Cit Maximum rate of interest payable. 4-1/2% 4-1</pre>
<pre>in be, after such annexation, subject to tax to pay the following out standing bonded inde Improvement or improvements for which said indebtedness was incurred. Refunding, Water, Fire Improvement, Sewer Extension, Water Improvement, B Street Conduit, Soth Street Main, Water Extension, Water Extension, Water Enlargement & Extensions, Reservoir, Boulevard and Road, Concrete Chivert, Fire Department, Sewer Improvement, Sewer Improvement, Florence Heights Sewer, La Jolla Sewer, Water Additon, North Park Sewer, Switzer Canyon, West Side Sewer, Park Improvement, 1912, Fire Department, Morth & East Sewer extensions, Street Improvement, 1913, Playgrounds Purchase, Municipal Improvement (Comfort Station), Water Improvement, 1913,</pre>	at ion equally with bt edness: Amount of bonded in debtedness incurred. 260,000.00 600,000.00 37,000.00 140,000.00 199,000.00 54,000.00 59,108.55 265,891.45 151,933.71 70,000.00 50,000.00 52,894.54 12,834.58 34,112.00 340,000.00 52,500.00 1,000,000.00 1,000,000.00 1,000,000.00 120,000.00 54,000.00 120,000.00 54,000.00 10,000.00 25,000.00 26,000.00 10,000.00 25,000.00	ith the property Out standing at date off first pub- lication of notice.	<pre>within said Cit Maximum rate of interest payable. 4-1/2% 4-1</pre>
<pre>in be, after such annexation, subject to tax to pay the following outstanding bonded inde Improvement or improvements for which said indebtedness was incurred. Refunding, Water, Fire Improvement, Sewer Extension, Water Improvement, B Street Conduit, 30th Street Main, Water Extension, Water Extension, Water Extension, Water Enlargement & Extensions, Reservoir, Boulevard and Road, Concrete Chilvert, Fire Department, Sewer Improvement, Florence Heights Sewer; La Jolla Sewer, Water Additon, North Park Sewer, Switzer Canyon, West Side Sewer, Park Improvement, 1912, Fire Department, Mater Extension, 1913, Playgrounds Purchase, Municipal Improvement (Comfort Station), Water Improvement, 1913, Playgrounds Purchase, Municipal Improvement (Comfort Station), Water Improvement, 1913, Playgrounds Purchase, Municipal Improvement, 1913, Plays Addition, 1913, Plays Additi</pre>	at ion equally with bt edness: Amount of bonded in debtedness incurred. 260,000.00 600,000.00 37,000.00 140,000.00 199,000.00 54,000.00 59,108.55 265,891.45 151,933.71 70,000.00 50,000.00 52,894.54 12,834.58 34,112.00 340,000.00 52,894.54 12,834.58 34,112.00 340,000.00 92,500.00 26,000.00 1,000,000.00 1,000,000.00 1,000,000.00 120,000.00 54,000.00 10,000.00 2,500,000.00 275,000.00 275,000.00	ith the property Out standing at date off first pub- lication of notice.	<pre>within said Cit Maximum rate of interest payable. 4-1/2% 4-1</pre>
<pre>in be, after such annexation, subject to tax to pay the following outstanding bonded inde Improvement or improvements for which said indebtedness was incurred. Refunding,</pre>	at ion equally with bt edness: Amount of bonded in9 debtedness incurred. 260,000.00 600,000.00 37,000.00 140,000.00 199,000.00 54,000.00 59,108.55 265,891.45 151,933.71 70,000.00 50,000.00 50,000.00 52,894.54 12,834.58 34,112.00 340,000.00 92,500.00 26,000.00 1,000,000.00 1,000,000.00 1,000,000.00 1,000.00 254,000.00 1,000.00 1,000.00 2,500.00 10,000.00 2,500.00 2,500.00 10,000.00 2,500.00 10,000.00 2,500.00 10,000.00 2,500.00 10,000.00 2,500.00 10,000.00 2,500.00 2,500.00 10,000.00 2,500.00 2	ith the property Out standing at date off first pub- lication of notice.	<pre>within said Cit Maximum rate of interest payable. 4-1/2% 4-1</pre>
<pre>in be, after such annexation, subject to tax; to pay the following outstanding bonded inded Improvement or improvements for which said indebtedness was incurred. Refunding, Water, Fire Improvement, Sewer Extension, Water Improvement, B Street Conduit; 30th Street Main, Water Extension; Water Extension; Water Extension; Water Extension; Water Extension; Water Extension; Boulevard and Road, Concrete Chlvert; Fire Department, Sewer Improvement, Florence Heights Sewer; La Jolla Sewer, Water Additon, North Park Sewer, Switzer Canyon, West Side Sewer, Park Improvement, 1912, Fire Department, North & East Sewer extensions; Street Improvement, 1913, Playgrounds Purchase, Municipal Improvement (Comfort Station), Water Improvement, 1913, Playgrounds Purchase, Municipal Improvement (Comfort Station), Water Improvement, 1913, Playgrounds Purchase, Municipal Improvement, 1913, Water Improvement, 1914, Park Improvement, 1914, Dulzura Conduit,</pre>	at ion equally with bt edness: Amount of bonded in9 debtedness incurred. 260,000.00 600,000.00 37,000.00 140,000.00 199,000.00 59,000.00 59,108.55 265,891.45 151,933.71 70,000.00 50,000.00 52,894.54 12,834.58 34,112.00 340,000.00 92,500.00 26,000.00 1,000,000.00 1,000,000.00 1,000,000.00 1,000,000.00 240,000.00 10,000.00 250,000.00 250,000.00 250,000.00 10,000.00 250,000.00 10,000.00 1,500,000.00 1,500,000.00 100,000.00	ith the property Out standing at date off first pub- lication of notice. 78,000.00 226,000.00 14,000.00 59,500.00 84,575.00 35,625.00 26,650.00 30,608.55 133,391.45 75,933.71 32,000.00 21,500.00 21,500.00 21,500.00 21,500.00 24,394.54 3,334.58 15,112.00 205,000.00 16,250.00 16,250.00 44,500.00 55,000.00 52,000.00 52,000.00 34,750.00 221,000.00 3,000.00 1,687,500.00 192,500.00 1,687,500.00 1,050,000.00 280,000.00 75,000.00	<pre>within said Cit Maximum rate of interest payable. 4-1/2% 4-1</pre>
<pre>in be, after such annexation, subject to tax to pay the following outstanding bonded inded Improvement or improvements for which said indebtedness was incurred. Refunding, Water, Fire Improvement, Sewer Extension, Water Improvement, B Street Conduit, 30th Street Main, Water Extension, Water Enlargement & Extensions, Reservoir, Boulevard and Road, Concrete Chlwert, Fire Department, Sewer Improvement, Florence Heights Sewer, La Jolla Sewer, Water Additon, North Park Sewer, Switzer Canyon, West Side Sewer, Park Improvement, 1912, Fire Department, Morth & East Sewer extensions, Street Improvement, 1913, Playgrounds Purchase, Municipal Improvement (Comfort Station), Water Improvement, Park Improvement, 1913, Playgrounds Purchase, Municipal Improvement, 1913, Water Improvement, 1913, Water Improvement, 1914, Mater Improvement, 1914, Dulzura Conduit, Lower Ctay Dam, Barrett Dam; Barrett Pam;</pre>	at ion equally with bt edness: Amount of bonded in debtedness incurred. 260,000.00 600,000.00 37,000.00 140,000.00 199,000.00 59,108.55 265,891.45 151,933.71 70,000.00 50,000.00 52,894.54 12,834.58 34,112.00 340,000.00 52,894.54 12,834.58 34,112.00 340,000.00 92,500.00 1,000,000.00 1,000,000.00 1,000,000.00 1,000.00 1,000.00 26,000.00 1,000.00 1,000.00 1,000.00 1,000.00 1,000.00 1,500,000.00 1,500,000.00 1,500,000.00 1,000	ith t he property Out st anding at date off first pub- lication of notice.	<pre>within said Cit Maximum rate of interest payable. 4-1/2%</pre>
<pre>in be, after such annexation, subject to tax; to pay the following outstanding bonded inded Improvement or improvements for which said indebtedness was incurred. Refunding, Water, Fire Improvement, Sewer Extension, Water Improvement, B Street Conduit; 30th Street Main, Water Extension; Water Extension; Water Extension; Water Extension; Water Extension; Water Enlargement & Extensions, Reservoir, Boulevard and Road, Concrete Chivert; Fire Department, Sewer Improvement, Florence Heights Sewer; La Jolla Sewer, Water Additon, North Park Sewer; Switzer Canyon, West Side Sewer, Park Improvement, 1912, Fire Department, North & East Sewer extensions, Street Improvement, 1913, Playgrounds Purchase, Municipal Improvement (Comfort Station), Water Improvement, 1913, Playgrounds Purchase, Municipal Improvement (Comfort Station), Water Improvement, 1913, Playgrounds Purchase, Municipal Improvement, 1914, Park Improvement, 1914, Puzura Conduit,</pre>	at ion equally with bt edness: Amount of bonded in9 debtedness incurred. 260,000.00 600,000.00 37,000.00 140,000.00 199,000.00 59,108.55 265,891.45 151,933.71 70,000.00 50,000.00 52,894.54 12,834.58 34,112.00 340,000.00 52,894.54 12,834.58 34,112.00 340,000.00 52,000.00 1,000,000.00 1,000,000.00 1,000,000.00 1,000.00	ith the property Out standing at date off first pub- lication of notice.	<pre>within said Cit; Maximum rate of interest payable. 4-1/2%</pre>
<pre>in be, after such annexation, subject to tax to pay the following outstanding bonded inded Improvement or improvements for which said indebtedness was incurred. Refunding,</pre>	at ion equally with bt edness: Amount of bonded in9 debtedness incurred. 260,000.00 600,000.00 37,000.00 140,000.00 199,000.00 54,000.00 59,108.55 265,891.45 151,933.71 70,000.00 50,000.00 52,894.54 12,834.58 34,112.00 340,000.00 52,894.54 12,834.58 34,112.00 340,000.00 92,500.00 26,000.00 1,000,000.00 1,000,000.00 1,000,000.00 1,000,000.00 250,000.00 1,000,000.00 250,000.00 1,000,000.00 250,000.00 1,000,000.00 250,000.00 20,000.00 20,000.00 20,000.00	ith t he property Out st anding at date off first pub- lication of notice. 78,000.00 226,000.00 14,000.00 59,500.00 84,575.00 35,625.00 26,650.00 30,608.55 133,391.45 75,933.71 32,000.00 21,500.00 24,394.54 3,334.58 15,112.00 205,000.00 16,250.00 16,250.00 44,500.00 55,000.00 55,000.00 52,000.00 52,000.00 34,750.00 221,000.00 34,750.00 221,000.00 1,687,500.00 1,687,500.00 1,050,000.00 280,000.00 1,050,000.00 280,000.00 1,050,000.00 212,500.00 1,050,000.00 280,000.00 1,050,000.00 212,500.00 170,000.00 212,50	<pre>within said Cit; Maximum rate of interest payable. 4-1/2%</pre>
<pre>in be, after such annexation, subject to tax to pay the following outstanding bonded inded Improvement or improvements for which said indebtedness was incurred. Refunding, Water, Fire Improvement, Sewer Extension, Water Improvement, B Street Conduit, 30th Street Main, Water Extension, Water Extension, Water Extension, Water Extension, Water Enlargement & Extensions, Reservoir, Boulevard and Road, Concrete Chilvert, Fire Department, Sewer Improvement, Florence Heights Sewer, La Jolla Sewer, Water Additon, North Park Sewer, Switzer Canyon, West Side Sewer, Park Improvement, 1912, Fire Department, North & East Sewer extensions, Street Improvement, 1913, Playgrounds Purchase, Municipal Improvement (Comfort Station), Water Improvement, 1913, Water Improvement, 1913, Water Improvement, 1914, Water Improvement</pre>	at ion equally with bt edness: Amount of bonded in9 debtedness incurred. 260,000.00 600,000.00 37,000.00 140,000.00 199,000.00 59,108.55 265,891.45 151,933.71 70,000.00 50,000.00 50,000.00 50,000.00 52,894.54 12,834.58 34,112.00 340,000.00 92,500.00 26,000.00 1,000,000.00 1,000,000.00 1,000,000.00 1,000,000.00 240,000.00 1,000,000.00 250,000.00 275,000.00 1,500,000.00 275,000.00 1,500,000.00 1,000,000.00 20,000.00 1,000,000.00 20,000.00 1,000,000.00 20,000.00 1,000,000.00 20,000.00 1,000,000.00 20,000.00 1,000,000.00 20,000.00 1,000,000.00 20,000.00 1,000,000.00 20,000.00 20,000.00 20,000.00 20,000.00 20,000.00 20,000.00 20,000.00 20,000.00 20,000.00 20,000.00 20,000.00 20,000.00	ith t he property Out st anding at date off first pub- lication of notice.	<pre>within said Cit; Maximum rate of interest payable. 4-1/2% 5% 5%</pre>

•

• • • • •

.

ji .

÷3-;

Municipal Pier No. 2,	495,500.00 458,000.00	5%
Bonita Pipe Line,	400,000.00 370,000.00	5%
Harbor Bulkhead,	250,000.00 242.000.00	- 5%
South Warehouse,	225,000.00 219,000.00	5%
El Capitan Dam,	4,500,000.00 4,387,500.00	5%
Trunk Line Sewer,	100,000.00 87,500.00	6%
San Dieguito Water,	500,000.00 500,000.00	4-1/2%
Sutherland Dam,	2,000,000.00 2,000,000.00	4-1/2%
Total bonded indebtedness of The City	of San Diego authorized and	incurred being
\$23,276,474.83.	4	

Total outstanding bonded indebtedness of The City of San Diego being \$18,181,449.83.

:	:	
: NO	:	:
:	:	:);

the vote was None.

That the whole number of votes given in said territory in favor of annesation was four (4); and the whole number of votes given in said territory against annexation was none; and therefore said proposition favoring annexation received a vote of a majority of all the voters voting at said election; NOW, THEREFORE,

BE IT ORDAINED By the Common Council of The City of San Diego, as follows:

Section 1. That the annexation of the following described territory situated in the County of San Diego, State of California, to-wit:

Beginning at the southeasterly corner of Lot 42, of a portion of the Ex-Mission Lands of San Diego (commonly known as Horton's Purchase), according to map thereof No. 283, filed in the office of the County Recorder of said San Diego County March 9, 1878, said corner being on the westerly line of Lot 15 of the Partition of Rancho Mission of San Diego, according to map thereof made under decree in Superior Court Case No. 348, dated January 7th, 1885, and on file in the office of the County Clerk of San Diego County, California; thence northerly along the westerly line of said Lot 15 to the northwesterly corner thereof; thence easterly along the northerly line of said Lot 15 to the northwesterly corner of Las Alturas No. 2, according to map thereof No. 1866 on file in the office of the County Recorder of said San Diego County; thence southerly along the westerly line of said Las Alturas No. 2 to the southwesterly corner thereof; thence westerly in a direct line to the place of beginning; being the west 40 acres of the north 110 acres of Lot 15 of the said Partition of Rancho Mission of San Diego; to The City of San Diego, as authorized and approved by the electors residing within said territory at the Special Election held on January 25th, 1927, be, and the same is hereby approved.

Section 2. From and after the date of the filing in the office of the Secretary of State of the State of California, of a certified copy of this ordinance, the territory hereinabove in Section One described shall be to all intents and purposes a part of The City of San Diego, and the property within such annexed territory shall be taxed to pay the bonded indebtedness of The City of San Diego equally with the property within such City as it exist ed at the date of such annexation.

Section 3. That the City Clerk of said City be, and he is hereby directed to cause this ordinance to be published once in the official newspaper of said City, to-wit: The Evening Tribune.

Section 4. This ordinance shall take effect and be in force on the thirty-first day from and after its passage and approval.

Passed and adopted by the Common Council of the City of San Diego, California, this 31st day of January 1927, by the following vote, to-wit: AYES Councilmen Heilbron, Held, Maire and Stewart.

NOES-None

ABSENT - Councilman Bruschi

and signed in open session thereof by the President of said Common Council, this 31st day of January 1927.

L. C. MAIRE

President pro tempore of the Common Council of the City of San Diego, California.

I HEREBY CERFIFY that the foregoing ordinance was by a two-thirds vote of all the members of the said Common Council; present, put on its final passage at its first reading, this 31st day of January, 1927.

ALLEN H. WRIGHT

(SEAL)

City Clerk of the City of San Diego, California, and Ex-officio Clerk of the Common Council of the said City of San Diego.

By FRED W. SICK Deputy.

January 1927 I HEREBY APPROVE the foregoing ordinance nis Jist day or L. C. MAIRE Mayor pro tempore of the City of San Diego. California. (SEAL) Attest: ALLEN H. WRIGHT City Clerk of the City of San Diego, California. By FRED W. SICK

· Deput y.

ORDINANCE NO. 10891 AN ORDINANCE ANNEXING CERTAIN TERRITORY KNOWN AS MARSCEME PARK ANNEX TO THE CITY OF SAN DIEGO, CALIFORNIA.

WHEREAS, on the 20th day of November, 1926, a petition was filed with the Common Council of The City of San Diego asking that said The City of San Diego annex to said City certain territory described in said petition, and designated as Marscene Park Annex; and

WHEREAS, said petition contained the names of one-fourth of the qualified electors residing within the territory described in said petition, as shown by the registration of voters of the County of San Diego, in which said territory is situate, as required by Section 2 of the Annexation Act of 1913; and

WHEREAS, pursuant to the terms and provisions of said Annexation Act of 1913, the Common Council at a regular meeting held November 29th, 1926, adopted an Ordinance, No. 10790, entitled," "An Ordinance calling a special election for the submission of a proposition to annex to The City of San Diego certain additional territory designated as Marscene Park Annex to the qualified electors residing therein," which said ordinance was approved by the Mayor of said City on November 29th, 1926, wherein and whereby a Special Election was called in the territory described in said petition, to be held in said territory on the 25th day of January, 1927, for the purpose of submitting to the qualified electors of said territory a proposition

to annex to; incorporate in and make a part of The City of San Diego said territory describ ed in said petition; and

WHEREAS, a Special Election was held in said territory on the 25th day of January, A.D. 1927, pursuant to the provisions of said Ordinance No. 10790, and of the terms and provisions of the Annexation Act of 1913; and

WHEREAS, at said Special Election there was submitted to the qualified electors residing in said territory the following proposition:

PROPOBITION.

Shall the territory herein designated as Marscene Park Annex and particularly described as follows: All that portion of the County of San Diego, State of California, embraced within the following described boundaries, to-wit:

Beginning at a point on the easterly boundary line of the Pueblo Lands of The City of San Diego, California, south 17° 00' east, 690.15 feet from the northwest corner of Lot 36 of the subdivision, entitled, "Map of a portion of the Ex-Mission Lands of San Diego, A. E. Horton, Proprietor," filed March 9th, 1878, and recorded in Book 5 of Maps, Page 283, in the office of the County Recorder of said San Diego County, California; thence running east on a line parallel to and distant 660 feet south from the north line of Lots 36, 37 and 38 of the said Map of a portion of the Ex-Mission Lands of San Diego, to an intersection with the east line of The City of San Diego; thence running south along the said east line of Lot 38 of the said Map of a portion of the Ex-Mission Lands of San Diego, to the southeast corner of said Lot 38, said last described course being also the boundary line of The City of San Diego; thence running west along the south line of said Lot 38 to the southwest corner thereof; thence running north along the west line of said Lot 38 to an intersection with the northeasterly boundary line of the right-of-way of the San Diego & Arizona Railway (Lakeside Branch); thence northwesterly and westerly along the northeasterly and northerly boundary line of said right-of-way, to a point of intersection with the easterly boundary line of the Pueblo Lands of San Diego, said boundary line of said Pueblo Lands being also the boundary line of The City of San Diego; thence northerly along the said easterly boundary line of the Pueblo Lands of San Diego to the place of beginning; be annexed to The City of San Diego?

The property above described after such annexation to be subject to taxation equally with the property within The City of San Diego, to pay the following out standing bonded indebtedness of The City of San Diego, to-wit:

A bond issue of \$78,000.00 bearing interest at the rate of 4-1/2% per annum, issued by the Common Council of The City of San Diego, for the purpose of refunding the indebted-ness of said city in the sum of \$260,000.00, as evidenced by certain municipal bonds for sewer construction, said issue being authorized by Ordinance No. 483 of the ordinances of said City, passed and adopted by the Common Council of said City December 20, 1897, and ap-proved by the Mayor thereof December 21, 1897, in pursuance of an Act of the Legislature of the State of California, approved March 9, 1897, entitled, "An Act authorizing the Common Council, board of trustees, or other governing body of any incorporated city or town other then added a second state of the first closes to refer the second state of the second state than cities of the first class, to refund its indebtedness, to issue bonds therefor, and to provide for the payment of the same." That the total amount of said bonded indebtedness out standing at this date is \$78,000.00.

A bonded indebtodness of \$600,000.00, bearing interest at the rate of 4-1/2% per annum, for the acquisition of a water supply, rights of way, water works, pumps, reservoirs, etc., That the total amount of said bonded indebtedness outstanding at this date is \$226,000.00/

A bonded indebtedness of \$37,000.00 for acquiring land and constructing buildings for the Fire Department, bearing interest at the rate of 4-1/2% per annum. That the total amount of said bonded indebtedness out standing at this date is \$14,000.00.

A bonded indeptedness of \$140,000.00 for sewer improvements, bearing interest at the rate of 4-1/2% per annum. That the total amount of said bonded indebtedness out standing at this date is \$59,500.00.

A bonded indebtedness of \$199,000.00 for water works improvements, bearing interest at the rate of 4-1/2% per annum. That the total amount of said bonded indebtedness outstanding at this date is \$84,575.00.

A bonded indebtedness of \$75,000.00 for construction and completion of the B Street Conduit, bearing interest at the rate of 4-1/2% per annum. That the total amount of said bonded indebtedness outstanding at this date is \$35,625.00.

A bonded indebtedness of \$54,000.00 for the replacement of the water main in 30th Street, bearing interest at the rate of 4-1/2% per annum. That the total amount of said bonded indebtedness out standing at this date is \$26,650.00. A bonded indebtedness of \$59,108.55 for the construction of a water main from 5th

Street and University Avenue to the Old Town Reservoir, bearing interest at the rate of 4-1/2% per annum. That the total amount of said bonded indebtedness outstanding at this date is \$30,608.55.

A bonded indebtedness of \$265,891,45 for the general enlargement and extension of the water system of The City of San Diego, bearing interest at the rate of 4-1/2% per annum.

That the total amount of said bonded indebtedness outstanding at this date is \$133,391.45.

A bonded indebtedness of \$151,933,71, for the construction of certain reservoirs and

A bonded indebtedness of \$151,933,71, for the construction of certain reservoirs and the repair of other reservoirs, bearing interest at the rate of 4-1/2% per annum. That the total amount of said bonded indebtedness outstanding at this date is \$75,933.71. A bonded indebtedness of \$70,000.00 for the construction of certain boulevards and roads in said City, bearing interest at the rate of 4-1/2% per annum. That the total amount of said bonded indebtedness outstanding at this date is \$32,000.00. A bonded indebtedness of \$50,000.00 for the construction of seven reinforced concrete culverts, bearing interest at the rate of 4-1/2% per annum. That the total amount of said bonded indebtedness of \$50,000.00 for the construction of seven reinforced concrete culverts, bearing interest at the rate of 4-1/2% per annum. That the total amount of said bonded indebtedness outstanding at this date is \$21,500.00. A bonded indebtedness of \$65,000.00 for the construction of buildings and the complet-ion of other buildings for the Fire Department of The City of San Diego, bearing interest at the rate of 4-1/2% per annum. That the total amount of said

the rate of 4-1/2% per annum. That the total amount of said bonded indebtedness outstanding at this date is \$27,000.00.

A bonded indebtedness of \$52,894.54 for the enlargement and extension of the main sewer system of The City of San Diego, bearing interest at the rate of 4-1/2% per annum. That the total amount of said bonded indebtedness outstanding at this date is \$24,394.54. A bonded indebtedness of \$12,834.58 for the construction of sewers in Florence Heights,

bearing interest at the rate of 4-1/2% per annum. That the total amount of said bonded in-debtedness outstanding at this date is \$3,334.58.

A bonded indebt edness of \$34,112.00 for the La Jolla Sewer system, bearing interest at the rate of 4-1/2% per annum. That the total amount of said bonded indebt edness outstanding at this date is \$15,112.00.

A bonded indebtedness of \$340,000.00 for the construction of additions to the water system of The City of San Diego, bearing interest at the rate of 4-1/2% per annum. That the total amount of said bonded indebtedness out standing at this date is \$205,000.00.

A bonded indebt edness of \$92,500.00 for the extension and addition to the City's sewer system north of Upas Street and east of Indiana Street, bearing interest at the rate of 4-1/2% per annum. That the total amount of said bonded indebtedness outstanding at this date is \$55,000.00.

A bonded indebtedness of \$26,000.00 for the extension and addition to the City's sewer system north of Juniper Street to University Avenue and east of the City Park; bearing interest at the rate of 4-1/2% per annum. That the total amount of said bonded indebtedness out standing at this date is \$16,250.00.

A bonded indebtedness of \$74,500.00 for the extension and addition of the City's sewer system in portions of Arnold & Choate's Addition, Mission Hills, Horton's Addition, Palm Heights, Idylwild, Middletown, Middletown Addition, and other adjacent terratory, and a gravity line of sewers to carry the sewage handled by the ejector at Fifth Street and University Avenue; bearing interest at the rate of 4-1/2% per annum. That the total mamount of said bonded indebtedness outstanding at this date is \$44,500.00. A bonded indebtedness of \$1,000,000 for the improvement of the 1400 acre Public

Park, bearing interest at the rate of 4-1/2% per annum. That the total amount of said bonded indebtedness out standing at this date is \$625,000.00.

A bonded indebtedness of \$1,000,000.00 for a municipal wharf, and other harbor im-provements, bearing interest at the rate of 4-1/2% per annum. That the total amount of said bonded indebtedness outstanding at this date is \$650,000.00.

A bonded indebtedness of \$80,000;00 for the extension of the fire system of the City, bearing interest at the rate of 4-1/2% per annum. That the total amount of said bonded indebtedness out standing at this date is \$52,000.00.

A bonded indebtedness of \$120,000.00 for the extension of the sewer system of the City, bearing insterst at the rate of 4-1/2% per annum. That the total amount of said bonded indebtedness outstanding at this date is \$78,000.00.

A bonded indebtedness of \$54,000.00 for the improvement of various streets and highways in The City of San Diego, bearing interest at the rate of 4-1/2% per annum. That the total amount of said bonded indebtedness outstanding at this date is \$34,750.00.

A bonded indebtedness of \$340,000.00 forrthe extension of the water system of the City, bearing interest at the rate of 4-1/2% per annum. That the total amount of said bonded indebtedness outstanding at this date is \$221,000.00.

A bonded indebtedness of \$75,000.00 for the acquisition and equipment of public playgrounds in said City, bearing interest at the rate of 4-1/2% per annum. That the total amount of said bonded indebtedness outstanding at this date is \$48,750.00.

A bonded indebtedness of \$10,000.00 for the construction of a public comfort station, bearing interest at the rate of 4-1/2% per annum. That the total amount of said bonded indebtedness outstanding at this date is \$3000.00.

A bonded indebtedness of \$2,500,000.00 for the acquisition of water works and water rights, including lands, dams, damsites, reservoirs, reservoir sites, rights of way, pipe lines, conduits and water filtering plant for the use of said City, bearing interest at the rate of 4-1/2% per annum. That the total amount of said bonded indebtedness outstanding at this date is \$1,687,500.00.

A bonded indebtedness of \$275,000.00 for the improvement of the water system of The City of San Diego, bearing interest at the rate of 4-1/2% per annum. That the total amount

of said bonded indebtedness out standing at this date is \$192,500.00. A bonded indebtedness of \$850,000.00 for the improvement of Balboa Park, bearing in-terest at the rate of 5% per annum. That the total amount of said bonded indebtedness outstanding at this date is \$578,750.00.

A bonded indebtedness of \$705,000.00 for the improvement of the water system of The City of San Diego, bearing interest at the rate of 5% per annum. That the total amount of said bonded indebtedness outstanding at this date is \$494.125.00.

A bonded indebtedness of \$1,500,000.00 for the acquisition of water works and water rights, including lands, dam, dam site, reservoir, reservoir site and rights of way, and the right to use wagon roads, telephone lines and other property rights in connection with said water works and property, bearing interest at the rate of 4-1/2% per annum. That the total amount of said bonded indebtedness out standing at this date is \$1,050,000.00.

A bonded indebtedness of \$400,000.00 for additional harbor improvements in said City, bearing interest at the rate of 5% per annum. That the total amount of said bonded indebted-ness out standing at this date is \$280,000.00. A bonded indebtedness of \$100,000.00 for the acquisition, construction and completion

of the Dulzura Conduit, bearing interest at the rate of 5% per annum. That the total amount of said bonded indebtedness outstanding at thissdate is \$75,000.00. A bonded indebtedness of \$682,200.00 for the acquisition, construction and completion

of the Lower Otay Dam, bearing interest at the rate of 5% per annum. That the total amount

of said bonded indebtedness out standing at this date is \$526,700.00. A bonded indebtedness of \$1,000,000.00 for the acquisition, construction and complet ion of a masonry dam at the Barrett Dam Site, bearing interest at the rate of 5% per annum. That the total amount of said bonded indebtedness outstanding at this date is \$850,000.00.

A bonded indebtedness of \$200,000.00 for the acquisition, construction and completion of improvements and extensions to the San Diego-Otay wood-stave pipe line, and for the acqu sition, construction and completion of extensions and additions to the water distributing system within the City, bearing interest at the rate of 5% per annum. That the total amount of said bonded indebtedness out standing at this date is \$170,000.00.

A bonded indebtedness of \$80,000.00 for the improvement of Tide Street in said City, bearing interest at the rate of 5% per annum. That the total amount of said bonded indebted-ness outstanding at this date is \$68,000.00. A bonded indebtedness of \$250,000.00 for the acquisition, construction and completion of the acquisition of the second terms of terms of the second terms of the second terms of the second terms of the second terms of terms of the second terms of the second terms of the second terms of terms of the second terms of the second terms of terms of terms of terms of terms of the second terms of terms

of a reinforced concrete bulkhead for a solid fill pier in the Bay of San Diego north of the Municipal Pier, and for dredging on either side and at the end of said bulkhead; bearing in-terest at the rate of 5% per annum. That the total amount of said bonded indebtedness out-standing at this date is \$212,500,00. A bonded indebtedness of \$500,000.00 for the completion of Barrett Dam, bearing in-terest at the rate of 5% per annum. That the total amount of said bonded indebtedness out-standing at this date is \$437,500,00. A bonded indebtedness of \$70,000,00 for the improvement of Imperial avenue, between 32nd Street and 40th Street, and of 40th Street, from Imperial Avenue to the County Highway, and of Imperial Avenue, through Encanto; bearing interest at the rate of 5% per annum. That the total amount of said bonded indebtedness out standing at this date is \$55;000.00. A bonded indebtedness of \$30,000.00 for the improvement of Balboa Park Boulevard, bearing interest at the rate of 5% per annum. That the total amount of said bonded indebtedness of a bonded indebtedness of \$20,000.00 for the improvement of Balboa Park Boulevard, bearing interest at the rate of 5% per annum. That the total amount of said bonded indebtedness distributing system, and the construction of a steel stand pipe in The City of San Diego, of a reinforced concrete bulkhead for a solid fill pier in the Bay of San Diego north of the

distributing system, and the construction of a steel stand pipe in The City of San Diego, bearing interest at the rate of 5% per annum. That the total amount of said bonded indebted ness outstanding at this date is \$298,000.00. A bonded indebtedness of \$495,500.00 for the construction of Municipal Pier No. 2, bearing interest at the rate of 5% per annum. That the total amount of said bonded indebted-ness out standing at this date is \$458,000.00.

A bonded indebtedness of \$400,000.00 for the acquisition of a second main water A conduit from the Lower Otay Reservoir to the Bonita Wye, in the County of San Diego, State of California, bearing interest at the rate of 5% per annum. That the total amount of said bonded indebtedness out standing at this date is \$370,000.00.

234

A bonded indebtedness of \$250,000.00 for the acquisition, construction and complet. ion of certain municipal improvements in the Bay of San Diego, which improvements consist of the dredging out of the bottom of the Bay of San Diego between the foot of Columbia Strept and a point approximately the foot of Eighth Street, together with the construction of a bulkhead, and the filling of the tide lands back of said bulkhead, bearing interest at the rate of 5% per annum. That the total amount of said bonded indebtedness outstanding at this date is \$242,000.00.

A bonded indebtedness of \$225,000.00 for the improvement and completion of Municipal Pier No. 2, in the Bay of San Diego, bearing interest at the rate of 5% per annum. That the total amount of said bonded indebtedness outstanding at this date is \$219,000.00.

A bonded indebredness of \$4,500,000.00 for the acquisition of lands, dam site, re-servoir, reservoir site, rights of way, pipe lines, conduits and water filtering plant for a dam, and the acquisition, construction and completion of a dam at El Capitan Dam Site No. 2, on the San Diego River, in the County of San Diego, bearing interest at the rate of 5% per annum. That the total amount of said bonded indebtedness outstanding at this date is \$4,387,500.00.

A bonded indebtedness of \$100,000.00 for the construction of a trunk line sewer in East San Diego, in The City of San Diego, bearing interest at the rate of 6% per annum. That the total amount of said bonded indebtedness outstanding at this date is \$87,500.00.

A bonded indebtedness of \$500,000.00 for the acquisition of an option to purchase the San Dieguito Water System, located in the County of San Diego, State of California, bearing interest at the rate of 4-1/2% per annum. That the total amount of said bonded in-debtedness outstanding at this date is \$500,000.00. A bonded indebtedness of \$2,000,000.00 for the acquisition, construction and complet-

ion of two masonry dams, one at the Sutherland Damsite on the Santa Ysabel Creek, in the County of San Diego, State of Galifornia, and the other at the San Vicente Damsite, on the San Vicente Creek, a tributary of the San Diego River, in said County and State, together with the acquisition of lands, reservoirs, reservoir sites, water rights, water-bearing lands, rights of way, and water pumping plants for dams and reservoirs, and the acquisition, construction and completion of pipe lines and conduits connecting said Sutherland Dam and Reservoir with the San Vicente Dam and Reservoir, and a pipe line and conduit from said San Vicente Reservoir to a connection with the City's distributing water mains to be located at Lakeside, in said County and Statel That the total amount of said bonded indebtedness out-standing at this date is \$2,000,000.00. That the total amount of the bonded indebtedness authorized and incurred by said

The City of San Diego is \$23,276,474.83.

That the total amount of said bonded indebtedness outstanding at this date is \$18,181,449.83.

AND WHEREAS, the election board appointed in said Ordinance No. 10790 made due return of said election to the City Clerk of said The City of San Diego and to the Common Council of said City, all as required by law; and

WHEREAS, on the 31st day of January, 1927, at a regular meeting next after the expiration of three days from and after the date of said election, the Common Council publicly opened and canvassed the returns of said election, and thereupon caused a record thereof to be made and entered upon its minutes stating the proposition submitted and showing the whole number of votes cast thereon in the territory proposed to be annexed, the number of votes cast therein in favor of annexation, and the number of votes cast therein against the annex ation, and by said canvass said Common Council ascertained and determined that a majority of all the votes cast in such outside territory on the question of such annexation was in favor of annexation, whereupon said Common Council duly and regularly adopted Resolution No. 40506 , which said resolution declared the result of said Special Election so held on the 25th day of January, A.D. 1927; and

WHEREAS, the Common Council by said canvass and in said resolution declared the result of said election to be as follows:

The whole number of votes cast in said territory on said proposition was Five (5). That on the proposition set out on the ballot as follows:

"Shall Marscene Park Annex be annexed to The City of San Diego, and the property therein be, after such annexation, subject to taxation equally with the property within said City, to pay the following out standing bonded indebt edness:

Improvement or improvements	Amount of	Outstanding	Maximum	
for which said indebtedness	bonded in-	at date of	rate of	
was incurred.	debtedness	first publi-	interest	
	incurred.	cation of	pavable.	

Refunding,	\$ 260,000.00 \$	78,000.00	4-1/2%
Water,	4 200,000.00 4 600,000.00	226,000,00	4-1/2%
Fire Improvement,	37,000,00	14,000,00	$\frac{4-1}{2\%}$
Sewer Extension,	140,000,00	59,500.00	4-1/2%
Water Improvement;	199,000,00	84,575.00	4-1/2%
B Street Conduit,	75,000.00	35,625.00	$\frac{1}{4-1/2\%}$
30th Street Main,	54,000.00	26,650.00	4-1/2%
Water Extension,	59,108.55	30,608.55	4-1/2%
Water Enlargement & Extensions,	265,891.45	133,391.45	4-1/2%
Roservoir,	151,933.71	75,933.71	4-1/2%
Boulevard and Road,	70,000.00	32,000.00 .	4-1/2%
Concrete Culvert,	50,000.00	21,500.00	4-1/2%
Fire Department,	65,000.00	27,000.00	4-1/2%
Sewer Improvement,	.52,894.54	24,394.54	4-1/2%
Florence Heights Sewer,	12,834.58	3,334.58	4-1/2%
La Jolla Sewer,	3,4,112.00	15,112.00	4-1/2%
Water Addition,	340,000.00	205,000.00	4-1/2%
North Park Sewer,	92,500.00	55,000.00	4-1/2%
Switzer Canyon Sewer,	26,000.00	16,250.00	4-1/2%
West Side Sewer,	74,500.00	44,500.00	4-1/2%
Park Improvement,	1,000,000.00	625,000.00	4-1/2%
Harbor Improvement, 1912,	1,000,000.00	650,000.00	4-1/2%
Fire Department,	80,000.00	52,000.00	4-1/2%
North & East Sower Extensions,	120,000.00	78,000.00	4-1/2%
Street Improvement,	54,000.00	34,750.00	4-1/2%
			· ·

notice.

,

,	Water Extension, 1913,	340,000.00	221,000.00	4-1/2%	
	Playgrounds Purchase,	75,000.00	48,750.00	4-1/2%	
	Municipal Improvement (Comfort Station)),	10,000.00	3,000.00	4-1/2%	
	Water Improvement, 1913,	2,500,000.00	1,687,500.00	4-1/2%	
	Water Development	275,000.00	192,500.00	4-1/2%	
	Park Improvement No. 2,	850,000.00	578,750.00	5%	
		705,000.00	494,125.00	5%	
	Water Conservation,		1,050,000.00	4-1/2%	
	Water Improvement,	1,500,000.00			
	Harbor Improvement, 1914,	400,000.00	280,000.00	50	
	Dulzura Conduit,	100,000.00	75,000.00	5% 5% 5%	
	Lower Otay Dam,	682,200.00	526,700.00	5%	
	Barrett Dam,	1,000,000.00	850,000.00	5%	1
	Otay Pipe Line & Distributing System,	200m000.00	170,000.00	5%	
· •	Tide_Street Improvement,	80,000.00	68,000.00	5%	
	San Diego Pier,	250,000.00	212,500.00	5%	:
	Barrett Dam Completion,	500,000.00	437,500.00	5%	
,	Imperial Avenue Improvement,	70,000.00	55,000.00	5%	
	Balboa Park Boulevard,	30,000.00	21,000.00	5%	
	Stand Pipe and Mains,	325,000.00	298,000.00	5%	
	Municipal Pier No. 2,	495,500.00	458,000.00	5%	* e +
	Bonita Pipe Line,	400,000.00	370,000.00	5%	
	Harbor Bulkhead,	250,000,00	242,000.00	5%	
	South Warehouse,	225,000.00	219,000.00	5%	
	El Capitan Dam,	4,500,000.00	4,387,500.00	5%	
	Trunk Line Sewer,	100,000.00	87,500.00	6%	
	San Dieguito Water,	500,000.00		4-1/2%	
	Sutherland Dam,	2,000,000.00	2,000,000.00	4-1/2%	
	Total bonded indebt edness of The Cit	v of San Diego	authorized and in	ncurred being	
	\$23,276,474.83.	•			
	Total outstanding bonded indebtednes	s of The City c	of San Diego being	g \$18,181,4 49	.83.
			_		2
		:	YES :	:	
		<u>:</u>	:		2
	The vote was Five (5) VOTES.		· ·		
,	That on the proposition set out on t	he ballot as fo	ollows:		
	"Shall Marscene Park Annex be annexe	d to The City o	of San Diego, and	the property	
	therin be, after such annexation, subject to	taxation oqual	lly with the prope	erty within s	aid
	City, to pay the following out standing bonde	d indebtedness:	:		
		Ann a such a C	Out at an I in a		
	Improvement or improvements	Amount of	Out st and ing	Maximum	.
	for which waid indebtedness	bonded in-	at date of	rate of	
	was incurred.	debtedness	first publi-		
		incurred.	cation of	payable.	
			noti ce.		
	Refunding,	260,000.00	\$ 78,000.00	4-1/2%	
	Water,	600,000.00	<pre></pre>	4-1/2%	
	Water, Fire Improvement,	600,000.00 37,000.00	<pre>\$ 78,000.00 226,000.00 14,000.00</pre>	4-1/2% 4-1/2%	
	Water, Fire Improvement, Sewer Extension,	600,000.00 37,000.00 140,000.00	<pre>\$ 78,000.00 226,000.00 14,000.00 59,500.00</pre>	4-1/2% 4-1/2% 4-1/2%	
	Water, Fire Improvement, Sewer Extension, Water Improvement,	600,000.00 37,000.00 140,000.00 199,000.00	<pre>\$ 78,000.00 226,000.00 14,000.00 59,500.00 84,575.00</pre>	4-1/2% 4-1/2% 4-1/2% 4-1/2%	
	Water, Fire Improvement, Sewer Extension, Water Improvement, B Street Conduit,	600,000.00 37,000.00 140,000.00 199,000.00 75,000.00	<pre></pre>	4-1/2% 4-1/2% 4-1/2% 4-1/2% 4-1/2%	
	Water, Fire Improvement, Sewer Extension, Water Improvement, B Street Conduit, 30th Street Main,	600,000.00 37,000.00 140,000.00 199,000.00 75,000.00 54,000.00	<pre>\$ 78,000.00 226,000.00 14,000.00 59,500.00 84,575.00 35,625.00 26,650.00</pre>	4-1/2% 4-1/2% 4-1/2% 4-1/2% 4-1/2% 4-1/2%	
	Water, Fire Improvement, Sewer Extension, Water Improvement, B Street Conduit, 30th Street Main, Water extension,	$\begin{array}{r} 600,000.00\\ 37,000.00\\ 140,000.00\\ 199,000.00\\ 75,000.00\\ 54,000.00\\ 59,108.55\end{array}$	<pre>\$ 78,000.00 226,000.00 14,000.00 59;500.00 84,575.00 35,625.00 26,650.00 30,608.55</pre>	$\begin{array}{c} 4-1/2\% \\ 4-1/2\% \\ 4-1/2\% \\ 4-1/2\% \\ 4-1/2\% \\ 4-1/2\% \\ 4-1/2\% \\ 4-1/2\% \end{array}$	
	Water, Fire Improvement, Sewer Extension, Water Improvement, B Street Conduit, 30th Street Main, Water extension, Water Enlargement & Extensions,	600,000.00 37,000.00 140,000.00 199,000.00 75,000.00 54,000.00 59,108.55 265,891.45	<pre>\$ 78,000.00 226,000.00 14,000.00 59,500.00 84,575.00 35,625.00 26,650.00 30,608.55 133,391.45</pre>	$\begin{array}{c} 4-1/2\% \\ 4-1/2\% \\ 4-1/2\% \\ 4-1/2\% \\ 4-1/2\% \\ 4-1/2\% \\ 4-1/2\% \\ 4-1/2\% \\ 4-1/2\% \\ 4-1/2\% \end{array}$	
	Water, Fire Improvement, Sewer Extension, Water Improvement, B Street Conduit, 30th Street Main, Water extension, Water Enlargement & Extensions, Reservoir,	$\begin{array}{c} 600,000.00\\ 37,000.00\\ 140,000.00\\ 199,000.00\\ 75,000.00\\ 54,000.00\\ 59,108.55\\ 265,891.45\\ 151,933.71 \end{array}$	78,000.00 226,000.00 14,000.00 59,500.00 84,575.00 35,625.00 26,650.00 30,608.55 133,391.45 75,933.71	$\begin{array}{c} 4-1/2\% \\ 4-1/2\% \\ 4-1/2\% \\ 4-1/2\% \\ 4-1/2\% \\ 4-1/2\% \\ 4-1/2\% \\ 4-1/2\% \\ 4-1/2\% \\ 4-1/2\% \\ 4-1/2\% \end{array}$	
	Water, Fire Improvement, Sewer Extension, Water Improvement, B Street Conduit, 30th Street Main, Water extension, Water Enlargement & Extensions, Reservoir, Boulevard and Road,	$\begin{array}{c} 600,000.00\\ 37,000.00\\ 140,000.00\\ 199,000.00\\ 75,000.00\\ 54,000.00\\ 59,108.55\\ 265,891.45\\ 151,933.71\\ 70,000.00\\ \end{array}$	78,000.00 226,000.00 14,000.00 59,500.00 84,575.00 35,625.00 26,650.00 30,608.55 133,391.45 75,933.71 32,000.00	$\begin{array}{c} 4-1/2\% \\ 4-1/2\% \\ 4-1/2\% \\ 4-1/2\% \\ 4-1/2\% \\ 4-1/2\% \\ 4-1/2\% \\ 4-1/2\% \\ 4-1/2\% \\ 4-1/2\% \\ 4-1/2\% \\ 4-1/2\% \end{array}$	
	Water, Fire Improvement, Sewer Extension, Water Improvement, B Street Conduit, 30th Street Main, Water extension, Water Enlargement & Extensions, Reservoir, Boulevard and Road, Concrete Culvert,	$\begin{array}{c} 600,000.00\\ 37,000.00\\ 140,000.00\\ 199,000.00\\ 75,000.00\\ 54,000.00\\ 59,108.55\\ 265,891.45\\ 151,933.71\\ 70,000.00\\ 50,000.00\end{array}$	78,000.00 226,000.00 14,000.00 59,500.00 84,575.00 35,625.00 26,650.00 30,608.55 133,391.45 75,933.71 32,000.00 21,500.00	$\begin{array}{c} 4-1/2\% \\ 4-1/2\% \\ 4-1/2\% \\ 4-1/2\% \\ 4-1/2\% \\ 4-1/2\% \\ 4-1/2\% \\ 4-1/2\% \\ 4-1/2\% \\ 4-1/2\% \\ 4-1/2\% \\ 4-1/2\% \\ 4-1/2\% \end{array}$	
	Water, Fire Improvement, Sewer Extension, Water Improvement, B Street Conduit, 30th Street Main, Water extension, Water Enlargement & Extensions, Reservoir, Boulevard and Road, Concrete Culvert, Fire Department,	$\begin{array}{c} 600,000.00\\ 37,000.00\\ 140,000.00\\ 199,000.00\\ 75,000.00\\ 54,000.00\\ 59,108.55\\ 265,891.45\\ 151,933.71\\ 70,000.00\\ 50,000.00\\ 65,000.00\\ \end{array}$	78,000.00 226,000.00 14,000.00 59,500.00 84,575.00 35,625.00 26,650.00 30,608.55 133,391.45 75,933.71 32,000.00 21,500.00 27,000.00	$\begin{array}{c} 4-1/2\% \\ 4-1/2\% \\ 4-1/2\% \\ 4-1/2\% \\ 4-1/2\% \\ 4-1/2\% \\ 4-1/2\% \\ 4-1/2\% \\ 4-1/2\% \\ 4-1/2\% \\ 4-1/2\% \\ 4-1/2\% \\ 4-1/2\% \\ 4-1/2\% \end{array}$	
	Water, Fire Improvement, Sewer Extension, Water Improvement, B Street Conduit, 30th Street Main, Water extension, Water Enlargement & Extensions, Reservoir, Boulevard and Road, Concrete Culvert, Fire Department, Sewer Improvement,	$\begin{array}{c} 600,000.00\\ 37,000.00\\ 140,000.00\\ 199,000.00\\ 75,000.00\\ 54,000.00\\ 59,108.55\\ 265,891.45\\ 151,933.71\\ 70,000.00\\ 50,000.00\\ 65,000.00\\ 52,894.54 \end{array}$	78,000.00 226,000.00 14,000.00 59,500.00 84,575.00 35,625.00 26,650.00 30,608.55 133,391.45 75,933.71 32,000.00 21,500.00 27,000.00 24,394.54	$\begin{array}{c} 4-1/2\% \\ 4-1/2\% \\ 4-1/2\% \\ 4-1/2\% \\ 4-1/2\% \\ 4-1/2\% \\ 4-1/2\% \\ 4-1/2\% \\ 4-1/2\% \\ 4-1/2\% \\ 4-1/2\% \\ 4-1/2\% \\ 4-1/2\% \\ 4-1/2\% \end{array}$	
	Water, Fire Improvement, Sewer Extension, Water Improvement, B Street Conduit, 30th Street Main, Water extension, Water Enlargement & Extensions, Reservoir, Boulevard and Road, Concrete Culvert, Fire Department, Sewer Improvement, Florence Heights Sewer,	$\begin{array}{c} 600,000.00\\ 37,000.00\\ 140,000.00\\ 199,000.00\\ 75,000.00\\ 54,000.00\\ 59,108.55\\ 265,891.45\\ 151,933.71\\ 70,000.00\\ 50,000.00\\ 65,000.00\\ 52,894.54\\ 12,834.58\end{array}$	78,000.00 226,000.00 14,000.00 59,500.00 84,575.00 35,625.00 26,650.00 30,608.55 133,391.45 75,933.71 32,000.00 21,500.00 27,000.00 24,394.54 3,334.58	$\begin{array}{c} 4-1/2\% \\ 4-1/2\% \\ 4-1/2\% \\ 4-1/2\% \\ 4-1/2\% \\ 4-1/2\% \\ 4-1/2\% \\ 4-1/2\% \\ 4-1/2\% \\ 4-1/2\% \\ 4-1/2\% \\ 4-1/2\% \\ 4-1/2\% \\ 4-1/2\% \\ 4-1/2\% \end{array}$	
	Water, Fire Improvement, Sewer Extension, Water Improvement, B Street Conduit, 30th Street Main, Water extension, Water Enlargement & Extensions, Reservoir, Boulevard and Road, Concrete Culvert, Fire Department, Sewer Improvement, Florence Heights Sewer, La Jolla Sewer,	$\begin{array}{c} 600,000.00\\ 37,000.00\\ 140,000.00\\ 199,000.00\\ 75,000.00\\ 54,000.00\\ 59,108.55\\ 265,891.45\\ 151,933.71\\ 70,000.00\\ 50,000.00\\ 50,000.00\\ 52,894.54\\ 12,834.58\\ 34,112.00\end{array}$	78,000.00 226,000.00 14,000.00 59,500.00 84,575.00 35,625.00 26,650.00 30,608.55 133,391.45 75,933.71 32,000.00 21,500.00 21,500.00 24,394.54 3,334.58 15,112.00	$\begin{array}{c} 4-1/2\% \\ 4-1/2\% \\ 4-1/2\% \\ 4-1/2\% \\ 4-1/2\% \\ 4-1/2\% \\ 4-1/2\% \\ 4-1/2\% \\ 4-1/2\% \\ 4-1/2\% \\ 4-1/2\% \\ 4-1/2\% \\ 4-1/2\% \\ 4-1/2\% \\ 4-1/2\% \\ 4-1/2\% \end{array}$	
	Water, Fire Improvement, Sewer Extension, Water Improvement, B Street Conduit, 30th Street Main, Water extension, Water Enlargement & Extensions, Reservoir, Boulevard and Road, Concrete Culvert, Fire Department, Sewer Improvement, Florence Heights Sewer,	$\begin{array}{c} 600,000.00\\ 37,000.00\\ 140,000.00\\ 199,000.00\\ 75,000.00\\ 54,000.00\\ 59,108.55\\ 265,891.45\\ 151,933.71\\ 70,000.00\\ 50,000.00\\ 65,000.00\\ 52,894.54\\ 12,834.58\end{array}$	78,000.00 226,000.00 14,000.00 59,500.00 84,575.00 35,625.00 26,650.00 30,608.55 133,391.45 75,933.71 32,000.00 21,500.00 21,500.00 24,394.54 3,334.58 15,112.00 205,000.00	$\begin{array}{c} 4-1/2\% \\ 4-1/2\% \\ 4-1/2\% \\ 4-1/2\% \\ 4-1/2\% \\ 4-1/2\% \\ 4-1/2\% \\ 4-1/2\% \\ 4-1/2\% \\ 4-1/2\% \\ 4-1/2\% \\ 4-1/2\% \\ 4-1/2\% \\ 4-1/2\% \\ 4-1/2\% \end{array}$	

North Park Sewer, Switzer Canyon Sewer, West Side Sewer, Park Improvement,

.

.

.

·

•

3

92,500.00 26,000.00 74,500.00 1,000,000.00

	Water Addresses	010,000.00		
	North Park Sewer,	92,500.00	55,000.00	
	Switzer Canyon Sewer,	26,000.00	16,250.00	
	West Side Sewer,	74,500.00	44,500.00	
	Park Improvement,	1,000,000.00	625,000.00	
	Harbor Improvement, 1912,	1,000,000.00	650,000.00	
	Fire Department,	80,000.00	52,000.00	
د	North & East Sewer Extensions,	120,000.00	78,000.00	
1	Street Improvement,	54,000.00	34,750.000	
	Water Extension, 1913,	340,000.00	221,000.00	·
	Playgrounds Purchase,	75,000,00	48,750.00	
	Municipal Improvement (Comfort Station),	10,000.00	3,000.00	
•.	Water Improvement, 1913,	2,500,000.00	1,687,500.00	
	Water Development,	275,000.00	192,500.00	
	Park Improvement No. 2,	850,000.00	578,750.00	
	Water Conservation,	705,000.00	494,125.00	
	Water Improvement,	1,5 00,000.00	1,050,000.00	
	Harbor Improvement, 1914,	400,000.00	280,000.00	
	Dulzura Conduit,	100:000.00	75,000.00	
	Lower Otay Dam,	682,200.00	526,700.00	
	Barrett Dam,	1,000,000.00	850,000.00	
	Otay Pipe Line & Distributing System,	200,000.00	170,000.00	
	Tide Street Improvement;	80,000.00	68,000,00	
	San Diego Pier,	250,000.00	212,500.00	
	Barrett Dam Completion,	500,000.00	437,500.00	
	Imperial Avenue Improvement,	70,000.00	55,000.00	
	Balboa Park Boulevard,	30,000.00	21,000.00	
	Stand Pipe and Mains,	325,000.00	298,000.00	
	Municipal Pier No. 2,	495,500.00	458,000.00	
	Bonita Pipe Line,	400,000.00	370,000.00	
	Harbor Bulkhead,	250,000.00	242,000.00	
	South Warehouse,	225,000.00	219,000.00	
	El Capitan Dam,	4,500,000.00	4,387,500.00	

Ş.

-

6% 100,000.00 87,500.00 Trunk Line Sower, San Dieguito Water, 2,000,000.00 2,000,000.00 of San Diego arthur 4-1/2%4-1/2% Sutherland Dam. Total bonded indebtedness of The City of San Diego authorized and incurred being \$23,276,474.83. Total outstanding bonded indebtedness of The City of San Diego being \$18,181,449.83 the vote was None. That the whole number of votes given in said territory in favor of annexation was five (5), and the whole number of votes given in said territory against annexation was None; and therefore said proposition favoring annexation received a vote of a majority of all the voters voting at said election; NOW, THEREFORE, BE IT ORDAINED By the Common Council of The City of San Diego, as follows: Section 1. That the annexation of the following described territory situeated in the County of San Diego, State of California, to-wit: Beginning at a point on the easterly boundary line of the Pueblo Lands of The City of San Diego, California, south 17° 00' east, 690.15 feet from the northwest corner of Lot 36 of the subdivision, entitled, 'Map of a portion of the ExoMission Lands of San Diego, A. E. Horton, Proprietor," filed March 9th, 1878, and recorded in Book 5 of Maps, Page 283, in the office of the County Recorder of said San Diego County, California; thence running east on a line parallel to and distant 660 feet south from the north line of Lots 36,37 -and 38, of the said Map of a portion of the Ex-Mission Lands of San Diego, to an intersection with the east line of said Lot 38, said parallel line being also the boundary line of The City of San Diego; themee running south along the said east line of Lot 38 of the said Map of a portion of the Ex-Mission Lands of San Diego, to the southeast corner of said Lot 38, said last described course being also the boundary line of The City of SanDiego; thence running west along the south line of said Lot 38 to the southwest corner thereof; thence running north along the west line of said Lot 38 to an intersection with the northeasterly boundary line of the right-of-wayof the San Diego & Arizona Railway (Lakeside Branch); the te northwesterly and westerly along the northeasterly and northerly boundary line of said right -of-way, to a point of intersection with the easterly boundary line of the Pueblo Lands of San Diego, said boundary kine of said Pueblo Lands being also the boundary line of the City of San Diego; thence northerly along the said easterly boundary line of the Pueblo Lands of San Diego to the place of beginning; to The City of San Diego, as authorized and approved by the electors residing within said territory at the Special Election held on January 25, 1927, be, and the same is hereby approved. Section 2. From and after the date of the filing in the office of the Secretary of State of California of a certified copy of this ordinance, the territory hereinabove in Section One described shall be to all intents and purposes a part of The City of San Diego, and the property within such annexed territory shall be taxed equally with the Property within said City as it existed at the date of such annexation. Section 3. That the City Clerk of said City be, and he is hereby directed to cause this ordinance to be published once in the official newspaper of said City, to-wit: The Evening Tribune. Section 4. This ordinance shall take effect and be in force on the thirty-first day from and after its passage and approval. Passed and adopted by the Common Council of the City of San Diego, California, this 31st day of January 1927, by the following vote, to-wit: Ayes -- Councilmen Heilbron, Held, Maire and Stewart. Noes--None. Absent--Councilman Bruschi. and signed in open session there of by the President of saidCommon Council, this 31st day of January 1927. L. C. MAIRE President Pro Tempore of the Common Council of the City of San Diego, California. I hereby certify that the foregoing ordinance was by a two-thirds vote, of all the members of the said Common Council, present, put on its final passage at its first reading this 31st day of January 1927, ALLEN H. WRIGHT City Clerk of the City of San Diego, California, and Ex-Officio Clerk of the Common Council of the said City of

(SEAL)

San Diego. BY FRED W. SICK, DEPUTY.

I HEREBY approve the foregoing ordinance this 31st day of January 1927

L. C. MAIRE

Mayor Pro Tempore of the City of San Diego, California.

(SEAL) ATTEST:

ALLEN H. WRIGHT, City Clerk of the City of San Diego, California. BY FRED W. SIČK, DEPUFY.

> ORDINANCE NO. 10892 AN ORDINANCE APPROPRIATING THE SUM OF \$5,000.00 FROM. THE EL CAPITAN DAM BOND FUND OF THE CITY OF SAN DIEGO, FOR THE PURPOSE OF PROVIDING FUNDS FOR ENGINEERING, INSPECTION AND SUPERVISION IN CONNECTION WITH THE CONSTRUCTION OF THE EL CAPITAN PIPE LINE.

BE IT ORDAINED By the Common Council of The City of San Diego, as follows: Section 1. That the sum of five thousand dollars (\$5000.00), or so much thereof as may be necessary, be, and the same is hereby set aside and appropriated out of the El Capitan Dam Bond Fund of The City of San Diego, for the purpose of providing funds for engineering, inspection and supervision in connection with the construction of the El Capitan pipe line.

Section 2. This ordinance shall take effect and be in force on the thirty-first day from and after its passage and approval.

AUDITOR'S CERTIFICATE. I HEREBY CERTIFY that the appropriation made, or indebtedness incurred, by reason of the provisions of the annexed ordinance, can be made or incurred without the violation of any of the provisions of the Charter of the City of San Diego, California. Dated 1-31-1927.

H. L. MOODY Auditor of the City of San Diego, California.

Passed and adopted by the Common Council of the City of San Diego, California, this 31st day of January 1927, by the following vote, to-wit: AYES-Councilmen Heilbron, Held, Maire and Stewart NOES- None ABSENT - Councilman Bruschi and signed in open session thereof by the President of said Common Council, this 31st day of January 1927. L. C. MAIRE President pro tempore of the Common Council of the City of San Diego, California. I HEREBY CERTIFY that the foregoing ordinance was by a two-thirds vote of all the members of the said Common Council, present, put on its final passage at its first reading, this 31st day of January, 1927. ALLEN H. WRIGHT City Clerk of the City of San Diego, California, and Ex-officio (SEAL) Clerk of the Common Council of the said City of San Diego. By FRED W. SICK Deputy. I HEREBY APPROVE the foregoing ordinance this 31st day of January, 1927. L. C. MAIRE (SEAL) Attest: Mayor pro tempore of the City of San Diego, California. ALLEN H. WRIGHT City Clerk of the City of San Diego, California. By FRED W. SICK

Deputy.

ORDINANCE NO. 10893

AN ORDINANCE APPROPRIATING THE SUM OF \$5,000.00 FROM THE RESERVE FUND OF THE CITY OF SAN DIEGO, FOR THE PURPOSE OF REPAIRING THE MISSION BEACH SEWER OUTRALL.

WHEREAS, the public interest and necessity of The City of San Diego, and the inhabitants thereof, require the immediate repair of the Mission Beach Sewer Outfall, in order to protect the public health of the people served by the Mission Beach Sewer System, NOW, THERE-FORE,

BE IT ORDAINED By the Common Council of The City of San Diego, as follows:

Section 1. That the sum of five thousand dollars(\$5000.00), or so much thereof as may be necessary, be, and the same is hereby set aside and appropriated out of the Reserve Fund of The City of San Diego, for the purpose only and exclusively of repairing the Mission Beach Sewer Outfall.

Section 2. This is an ordinance for the immediate preservation of the public peace, health and safety, and one of urgency, and shall take effect and be in force from and after its passage and approval.

AUDITOR'S CERTIFICATE. I HEREBY CERTIFY that the appropriation made, or indebtedness incurred, by reason of the provisions of the annexed ordinance, can be made or incurred without the viblation of any of the provisions of the Charter of the City of San Diego, California. Dated 1-31-1927.

H. L. MOODY

Auditor of the City of San Diego, California. Passed and adopted by the Common Council of the City of San Diego, California, this 31st day of January 1927, by the following vote, to-wit: AYES-Councilmen Heilbron, Held, Maire and Stewart

NOES-None

ABSENT - Councilman Bruschi

and signed in open session thereof by the President of said Common Council, this 31st day of January, 1927.

L. C. MAIRE

President Pro Tempore of the Common Council of the City of San Diego, California.

I HEREBY CERTIFY that the foregoing ordinance was by a two-thirds vote of all the members of the said Common Council, present, put on its final passage at its first reading, this 31st day of January, 1927.

ALLEN H. WRIGHT

City Clerk of the City of San Diego, California, and Ex-officio Clerk of the Common Council of the said City of San Diego. By FRED W. SICK I HEREBY APPROVE the foregoing ordinance this 31st day of January, 1927. L. C. MAIRE (SEAL) Attest: Mayor pro tempore of the City of San Diego, Califonia. ALLEN H. WRIGHT City Clerk of the City of San Diego, California. By FRED W. SICK Deputy. I HEREBY CERTIFY, that the above and foregoing is a full, true and correct copy of Ordinances Nos. 10885, 10886, 10887, 10888, 10889, 10890, 10891, 10892, 10893, of Ordinances as adopted by the Common Council of said City on the 31st day of January, 1927.

ALLEN H. WRIGHT City Clerk of the City of San Diego, California.

ORDINANCE APPROPRIATING THE SUM OF \$2000.00 FROM THE SUTHERLAND DAM BOND FUND OF THE CITY OF SAN DIEGO; FOR THE PURPOSE OF MEETING THE EXPENSES OF LABOR AND MATERIAL PERFORMED AND FURNISHED IN CONNECTION WITH THE PRELIMINARY WORK FOR THE CONSTRUCTION OF THE SUTHERLAND DAM FOR THE MONTH OF JANUARY, 1927.

BE IT ORDAINED By the Common Council of The City of San Diego, as follows:

Section 1. That the sum of two thousand dollars (\$2000.00), or so much thereof as may be necessary, be, and the same is hereby set aside and appropriated out of the Sutherlan Dam Bond Fund of The City of San Diego, for the purpose of meeting the payroll of the men performing labor, and for material furnished, in connection with the preliminary work of pre the damsite for the immediate construction of the Sutherland Dam, for the month of January, 1927.	paring
Section 2. This is an ordinance for the immediate preservation of the public peace health and safety, and one of urgency, and shall take effect and be in force from and after its passage and approval.	
The facts constituting the urgency in this case are that work has been performed an material has been furnished for the preliminary work of preparing the damsite for the immedi construction of Sutherland Dam, and that there is no money available to meet the payroll and to cover the cost of material for this work, and in order to continue the preliminary work for the construction of the Sutherland Dam, the money appropriated hereby should be immedia ly available.	at e
AUDITOR'S CERTIFICATE. I HEREBY CERTIFY that the appropriation made, or indebtedne incurred, by reason of the provisions of the annexed ordinance, can be made or incurred wit out the violation of any of the provisions of the Charter of the City of San Diego, Californ Dated 2-2-1927.	h-
H. L. MOODY Auditor of the City of San Diego, California. Passed and adopted by the Common Council of the City of San Diego, California, this 2d day of February, 1927, by the following vote, to-wit: AYES-Councilmen Bruschi, Heilbran, Held, Maire and Stewart NOES-None ABSENT-None	4
and signed in open session thereof by the President of said Common Council, this 2d day of February, 1927.	
L. C. MAIRE President pro tempore of the Common Council of the City of	
San Diego, California. I HEREBY CERTIFY that the foregoing ordinance was by a two-thirds vote of all the members of the said Common Council, present, put on its final passage at its first reading, this 2d day of February, 1927.	
ALLEN H. WRIGHT City Clerk of the City of San Diego, California, and Ex-officio Clerk of the Common Council of the said City of San Diego. BY FRED W. SICK	
Deputy. I HEREBY APPROVE the foregoing ordinance this 2d day-of February, 1927.	
L. C. MAIRE (SEAL) Attest: ALLEN H. WRIGHT Mayor pro tempore of the City of San Diego, Californi	a
City Clerk of the City of San Diego, California. By FRED W. SICK	
Deputy.	
I HEREBY CERTIFY that the above and foregoing is a full, true and correct copy of Ordinance No. 10894 of the Ordinances of the City of San Diego, California, as adopted by th Common Council of said City on the 2d day of February, 1927 and approved by the Mayor of sai City on the 2d day of February, 1927. ALLEN H. WRIGHT	
City Clerk of the City of San Diego, California.	
By ungust Madstrom Deputy.	
O R D I N AN CE NO. 10895 AN ORDINANCE APPROPRIATING THE SUM OF \$1000.00 FROM THE PARK DEPARTMENT FUND OF THE CITY OF SAN DIEGO, IN PAYMENT OF SERVICES AND EXPENSES OF JOHN NOLEN, CITY PLANNER.	
BE IT ORDAINED by the Common Council of the City of San Diego, as follows: Section 1. That the sum of one thousand dollars (\$1000.00), or so much thereof as may be necessary, be, and the same is hereby set aside and appropriated out of Item C-95, Park Department Fund of the City of San Diego, as provided by Section 18 of Ordinance No. 10781 of the ordinances of said City, for the purpose only and exclusively of providing fund	a a

with which to pay for the services of John Nolen, CityyPlanner, of Cambridge, Massachusetts, and for his expenses en route to San Diego and return. Section 2. This ordinance shall take effect and be in force on the thirty-first day from and after its passage and approval. AUDITOR'S CERTIFICATE. I HEREBY CERTIFY that the appropriation made, or indebt edness incurred, by reason of the provisions of the annexed ordinance, can be made or incurred with out the violation of any of the provisions of the Charter of the City of San Diego, California. Dated 1-22 1927. H. L. MOODYY Auditor of the City of San Diego, California. Passed and adopted by the Common Council of the City of San Diego, California, this 7th day of February, 1927. Stewart AYES-Councilmen Bruschi, Heilbron, Held, Maire and / L. C. MAIRE President pro tempore of the Common Council of the City of NOES-None San Diego, California. ANSENT-None I HEREBY CERTIFY that the foregoing ordinance was by a two-thirds vote of all the members of the said Common Council, present, put on its final passage at its first reading, this 7th day of February, 1927. ALLEN H. WRIGHT City Clerk of the City of San Diego, California, and Ex-officio (SEAL) Clerk of the Commonicouncil of the said City of San Diego. By FRED W. SICK Deputy. I HEREBY APPROVE the foregoing ordinance this 7th day of February, 1927. L. C. MAIRE (SEAL) Attest: Mayor pro tempore of the City of San Diego, California. ALLEN H. WRIGHT City Olerk of the City of San Diego, California. By FRED W. SICK Deputy.

ORDINANCE NO. 10896 AN ORDINANCE APPROPRIATING THE SUM OF \$1530.00 FROM THE WATER DEPRECIATION FUND FOR THE PURPOSE OF RE-PLACING DEPRECIATED WATER MAINS IN GEORGIA STREET

BE IT ORDAINED, By the Common Council of the City of San Diego, as follows: Section 1. That the sum of One Thousand Five Hundred Thirty Dollars (\$1530.00), or so much thereof as may be necessary, be, and the same is hereby set aside and appropriated out of the Water Depreciation Fund, for the purpose only and exclusively of replacing depreciated water mains in Georgia Street, between University Avenue and Madison Avenue, in the City of San Diego.

Section 2. This ordinance shall take effect and be in force on the thirty-first day from and after its passage and approval.

AVDITOR'S CERTIFICATE. I HEREBY CERTIFY that the appropriation made, or indebtedness incurred, by reason of the provisions of the annexed ordinance, can be made or incurred without the viblation of any of the provisions of the Charter of the City of San Diego, California. Dated 2-2-1927.

H. L. MOODY Auditor of the City of San Diego, California. Passed and adopted by the Common Council of the City of San Diego, California, this 7th day of February, 1927, by the following vote, to-wit: AYES-Councilmen Bruschi, Heilbron, Held, Maire and Stewart NOES-None ABSEMP - None

and signed in open session thereof by the President of said Common Council, this 7th day of February, 1927.

L. C. MAIRE

President pro tempore of the Common Council of the City of San Jiego, California.

I HEREBY CERTIFY that the foregoing ordinance was by a two-thirds vote of all the members of the said Common Council, present, put on its final passage at its first reading, this 7th day of February, 1927.

ALLEN H. WRIGHT

(SEAL)

City Clerk of the City of San Diego, California, and Ex-officio Clerk of the Common Council of the said City of San Diego. By FRED W. SICK

Deputy. I HEREBY APPROVE the foregoing ordinance this 7th day of February, 1927.

L. C. MAIRE

(SEAL) Attest: Mayor pro tempore of the City of San Diego, California. ALLEN H. WRIGHT City Clerk of the City of San Diego, California.

By FRED W. SICK

Deputy.

ORDINANCE NO. 10897

AN ORDINANCE ESTABLISHING THE GRADE OF THE ALLEY IN BLOCK 64, OLIVE HILL, AND A PORTION OF LOT 35, BLOCK M. TERALFA, IN THE CITY OF SAN DIEGO, CALIFORNIA, BE-TWEEN THE NORTH LINE OF MEADE AVENUE AND THE SOUTH-WESTERLY LINE OF MONROE AVE.

BE IT ORDAINED by the Common Council of the City of San Diego, California, as follows: Section 1. That the grade of the alley in Block 64 Olive Hill and a portion of Lot 35, Block M, Teralta, in the City of San Diego, California, between the north line of Meade Avenue and the southwesterly line of Monroe Avenue, be, and the same is hereby established as follows:

At the intersection of the west line of said alley with the north line of Meade Avenue establish the grade at 369.86 feet; at the intersection of the east line of said alley with the north line of Meade Avenue, at 369.60 feet.

At a point on the east line of said alley distant 60 feet north from the north line of Meade Avenue, establish the grade at 370.50 feet; at a point on the east line of said alley distant 300 feet north from the last named point at 371.50 feet.

At a point on the west line of said alley distant 60 feet north from the north line of Meade Avenue establish the grade at 370.70 feet; at a point on the west line of said alley distant 300 feet north from the last named point, at 371.70 feet.

At the intersection of the west line of said alley with the southwesterly line of Avenue. at 371.00 feet: at the intersection of the east line of said alley with the

southwesterly line of Monroe Avenue, at 370.80 feet. Section 2. And the grades of said alley between the points hereinbefore mentioned shall have a uniform ascent and descent; all of said grade elevations to be above the datum line of levels as fixed by Ordinance No. 3950 of the Ordinances of said City. Section 3. This Ordinance shall take effect and be in force immediately upon its passage and approval. Passed and adopted by the Common Council of the City of San Diego, California, this 7th day of February, 1927, by the following vote, to-wit: AYES-Councilmen Bruschi, Heilbron, Held, Maire and Stewart NOES-None ABSENT -None and signed in open session thereof by the President of said Common Council, this 7th day of February, 1927. . L. C. MAIRE President Pro Tempore of the Common Council of the City of San Diego, California. I HEREBY CERTIFY that the foregoing ordinance was by a two-thirds vote of all the members of the said Common Council, present, put on its final passage at its first reading, this 7th day of February, 1927. ALLEN H. WRIGHT City Clerk of the City of San Diego, California, and Ex-officio (SEAL) Clerk of the Common Council of the said City of San Diego. By FRED W. SICK Deput y. I HEREBY APPROVE the foregoing ordinance this 7th day of February, 1927. - L. C. MAIRE Mayor Pro tempore of the City of San Diego, California. (SEAL) Attest: ALLEN H. WRIGHT City Clerk of the City of San Diego, California. BY FRED, W. SICK DEPURY.

ORDINANCE ESTABLISHING THE GRADES OF THE FOLLOWING STREETS IN THE CITY OF SAN DIEGO CALIFORNIA, EITHTEENTH STREET BERWEEN THE SOUTH LINE OF N STREET AND THE SOUTH LINE OF SHERMANS ADDITION: NINEREENTH STREET BERWEEN THE SOUTH LINE OF N STREET AND THE SOUTH LINE OF SHERMANS ADDITION.

BE IT ORDAINED by the Common Council, of the City of San Diego, California, as follows: Section 1. That the grade of 18th Street, in the City of San Diego, California between the south line of N.Street and the southerly line of Sherman's Addition, be, and the same is hereby established as follows:

At the intersection of the west line of 18th Street and the south line of N Street the grade to remain at 23.00 feet; at the intersection of the south line of N Street and the northerly prolongation of the east line of 18th Street, establish the grade at 24.50 feet. At the intersection of the east line of 18th Street and the southwesterly line of

Kearney Avenue, establish the grade at 22.60 feet.

At the intersection of the east line of 18th Street and the southerly line of Sherman's Addition, establish the grade at 21.50 feet; at the intersection of the west line of 18th Street and the southerly line of Sherman's Addition, at 21.50 feet.

Section 2. That the grade of 19th Street, in the City of San Diego, California, between the south line of N Street and the southerly line of Sherman's Addition, be, and the same is hereby established as follows:

At the intersection of N Street with 19th Street, at the southeast corner, the grade to remain at 27.00 feet; at the southwest corner, the grade to remain at 27.00 feet; at the intersection of the east line of 19th Street with the southerly line of Sherman's Addition, establish the grade at 24.80 feet; at the intersection of the west line of 18th Street with the southerly line of Sherman's Addition, establish the grade at 23.65 feet.

Section 3. And the grades of said streets between the points hereinbefore mentioned shall have a uniform ascent and descent; all of said grade elevations to be above the datum line of levels as fixed by Ofdinance No. 3950 of the Ordinances of said City.

Section 4. This Ordinance shall take effect and be in force immediately upon its passage and approval.

Passed and adopted by the Common Council of the City of San Diego, California, this 7th day of February 1927, by the following vote, to-wit:

AYES-Councilmen Bruschi, Heilbron, Held, Maire and Stewart

NOES-None

ABSENT-None

and signed in open session thereof by the President of said Common Council, this 7th day of February, 1927.

L. C. MAIRE

President pro tempore of the Common Council of the City of San Diego, California.

I HEREBY CERTIFY that the foregoing ordinance was by a two-thirds vote of all the members of the said Common Council, present, put on its final passage at its first reading, this 7th day of Bebruary, 1927.

ALLEN H. WRIGHT

(SEAL)

City Clerk of the City of San Diego, California, and Ex-officio Clerk of the Common Council of the said City of San Diego. By FRED W. SICK

Deputy.

I HEREBY APPROVE the foregoing ordinance this 7th day of February, 1927.

L. C. MAIRE

(SEAL) Attest: Mayor pro tempore of the City of San Diego, California.

ALLEN H. WRIGHT City Clerk of the City of San Diego, California.

> By FRED W. SICK Deputy.

> > O R D I N A N C E NO. 10899 AN ORDINANCE APPROPRIATING THE SUM OF \$1500.00 FROM SERIES R, ITEM 22, PURCHASE, STORE & WAREHOUSE FUND, FOR THE PURPOSE OF PURCHASING ONE CARLOAD OF SULPHATE OF ALUMINA.

BE IT ORDAINED, By the Common Council of the City of San Diego, as follows: Section 1. That the sum of One Thousand Five Hundred Bollars (\$1500.00), or so much

thereof as may be necessary, be, and the same is hereby set aside and appropriated out of Series R, Item 22, Purchase, Store & Warehouse Fund for the purpose only and exclusively of purchasing one carboad of Sulphate of Alumina.

Section 2. This ordinance shall take effect and be in force on the thirty-first day from and after its passage and approval.

AUDITOR'S CERTIFICATE. I HEREBY CERTIFY that the appropriation made, of indebtedness incurred, by reason of the provisions of the annexed ordinance, can be made or incurred without the violation of any of the provisions of the Charter of the City of San Diego, California. Dated 2-2-1927.

H. L. MOODY

Auditor of the City of San Diego, California. Passed and adopted by the Common Council of the City of San Diego, California, this 7th day of February, 1927, by the following vote, to-wit: AYES-Councilmen Bruschi, Heilbron, Held, Maire and Stewart NOES-None ABSENT - None and signed in open session thereof by the President of said Common Council, this 7th day of February, 1927.

L. C. MAIRE

President pro tempore of the Common Council of the City of San Diego, California.

I HEREBY CERTIFY that the foregoing ordinance was by a two-thirds vote of all the members of the said Common Council, present, put on its final passage at its first reading, this 7th day of February, 1927.

ALLEN H. WRIGHT

(SEAL)

City Clerk of the City of San Diego, California, and Ex-officio Clerk of the Common Council of the said City of San Diego.

By FRED W. SICK

Deputy.

I HEREBY APPROVE the foregoing ordinance this 7th day of February, 1927. L. C. MAIRE (SEAL) Attest: Mayor pro tempore of the City of San Diego, California. ALLEN H. WRIGHT City Of San Diego, California

City Clerk of the City of San Diego, California. By FRED W. SICK

De put y.

ORDINANCE NO. 10900

AN ORDINANCE APPROPRIATING THE SUM OF \$5000.00 FROM THE EL CAPITAN DAM BOND FUND OF THE CITY OF SAN DIEGO, FOR THE PURPOSE OF PROVIDING FUNDS FOR ENGINEERING, IN-SPECTION AND SUPERVISION IN CONNECTION WITH THE CONSTRUCTION OF THE EL CAPITAN PIPE LINE, AND REPEALING ORDINANCE NO. 10892 OF THE ORDINANCES OF SAID CITY, APPROVED JANUARY 31, 1927.

BE IT ORDAINED By the Common Council of The City of San Diego, as follows: Section 1. That the sum of five thousand dollars (\$5000.00), or so much thereof as may be necessary, be, and the same is hereby set aside and appropriated out of the El Capitan Dam Bond Fund of The City of San Diego, for the purpose of providing funds for engineering, inspection and supervision in connection with the construction of the El Capitan pipe line.

Section 2. That Ordinance No. 10892 of the ordinances of The City of San Diego, entitled, "An Ordinance appropriating the sum of \$5,000.00 from the El Capitan Dam Bond Fund of The City of San Diego, for the purpose of providing funds for engineering, inspection and supervision in connection with the construction of the El Capitan pipe line," approved January 31, 1927, be, and the same is hereby repealed.

Section 3. This is an ordinance for the immediate preservation of the public peace, $\frac{4v}{b}$ health and safety, and one of urgency, and shall take effect and be in force from and after $\frac{1}{b}$ its passage and approval.

The facts constituting the urgency in this case are that certain engineering and inspection work has been performed in connection with the construction of the El Capitan pipe line, and no funds are available at the present time to meet the expense of such engineering, inspection and supervision, and in order to continue the construction of said El Capitan pipe line, it is necessary that funds may be made immediately available for this work.

AUDITOR'S CERTIFICATE. I HEREBY CERTIFY that the appropriation made, or indebtedness incurred, by reason of the provisions of the annexed ordinance, can be made or incurred without the violation of any of the provisions of the Charter of the City of San Diego, California. Dated 2-7-1927.

H. L. MOODY

Auditor of the City of San Diego, California. Passed and adopted by the Common Council of the City of San Diego, California, this 7th day of February, 1927, by the following vote, to-wit: AYES-Councilmen Bruschi, Heilbron, Held, Maire and Stewart NOES- None ABSENT- None

and signed in open session thereof by the President of said Common Council, this 7th day of February, 1927.

L. C. MAIRE

President pro tempore of the Common Council of the City of San Diego, California.

San Diego, Galifornia. I HEREBY CERTIFY that the foregoing ordinance was by a two-thirds vote of all the members of the said Common Council, present, put on its final passage at its first reading, this 7th day of February, 1927.

ALLEN H. WRIGHT

(SEAL)

City Clerk of the City of San Diego, California, and Ex-officio

Clerk of the Common Council of the said City of San Diego. By FRED W. SICK

Deputy.

I HEREBY APPROVE the foregoing ordinance this 7th day of February, 1927.

L. CL MAIRE

(SEAL) Attest: ALLEN H. WRIGHT Mayor pro tempore of the City of San Diego, California.

City Clerk of the City of San Diego, California.

By FRED W. SICK Deputy.

ORDINANCE NO. 10901

AN ORDINANCE APPROPRIATING THE SUM OF \$920.00 FROM THE WATER DEPRECIATION FUND FOR THE PURPOSE OF REPLACING DEPRECIATED WATER SERVICES IN 29TH STREET AND JUNIPER STREET.

BE IT ORDAINED, By the Common Council of The City of San Diego, as follows:

Section 1. That the sum of Nine Hundred Twenty Dollars (\$920.00), or so much thereof as may be necessary, be, and the same is hereby set aside and appropriated out of the Water Depreciation Fund for the purpose, only and exclusively, of replacing depreciated water services in 29th Street and in Juniper Street.

Section 2. This ordinance shall take effect and be in force on the thirty-first day from and after its passage and approval.

AUDITOR'S CERTIFICATE. I HEREBY CERTIFY that the appropriation made, or indebtedness incurred, by reason of the provisions of the annexed ordinance, can be made or incurred without the violation of any of the provisions of the Charter of the City of San Diego, California. Dated 2-7-1927

H. L. MOODY

Auditor of the City of San Diego, California.

Passed and adopted by the Common Council of the City of San Diego, California, this 7th day of February, 1927, by the following vote, to-wit: AYES-Councilmen Bruschi, Heilbron, Held, Maire and Stewart

NOES- None

ABSENT - None

and signed in open session thereof by the President of said Common Council, this 7th day of February, 1927.

L. C. MAIRE

President pro tempore of the Common Council of the City of San Diego, California.

I HEREBY CERFIFY that the foregoing ordinance was by a two-thirds vote of all the members of the said Common Council, present, put on its final passage at its first reading, this 7th day of February, 1927.

ALLEN H. WRIGHT

(SEAL)

242

City Clerk of the City of San Diego, California, and Ex-officio Clerk of the Common Council of the said City of San Diego. By FRED W. SICK

Deputy.

I HEREBY APPROVE the foregoing ordinance this 7th day of Bebruary, 1927. L. C. MAIRE

(SEAL) Attest: Mayor pro tempore of the City of San Diego, California. ALLEN H. WRIGHT

City Clerk of the City of San Diego, California. By FRED W. SICK

Deputy.

• O R D I N A N C E NO. 10902 AN ORDINANCE AUTHORIZING THE SUPERINTENDENT OF THE PURCHASING DEPARTMENT TO PURCHASE IN THE OPEN MARKET, WITHOUT ADVERTISING FOR BIDS, ONE OLSEN LATEST IM-PROVED DIRECT MOTOR DRIVEN UNIVERSAL TESTING MACHINE, AND APPROPRIATING THE SUM OF \$4,750.00 FROM THE SUTHÉR-LAND DAM BOND FUND IN PAYMENT THEREOF.

BE IT ORDAINED By the Common Council of The City of San Diego, as follows: Section 1. That the Superintendent of the Purchasing Department of The City of San Diego be, and he is hereby authorized and directed to purchase in the open market, without advertising for bids, one (1) Olsen Latest improved Direct Motor Driven Universal Testing Machine; to be of the three-screw type, 200,000 capacity, with accessories, including gear drive arrangement.

Section 2. That the sum of four thousand seven hundred fifty doklars (\$4,750.00), of so much thereof as may be necessary, be, and the same is hereby set aside and appropriated out of the Sutherland Dam Bond Fund of The City of San Diego, for the purpose only and exclusively of purchasing the Testing Machine above described.

Section 3. This ordinance shall take effect and be in force on the thirty-first day from and after its passage and approval.

AUDITOR'S CERTIFICATE. I HEREBY CERTIFY that the appropriation made; or indebtedness incurred, by reason of the provisions of the annexed ordinance, can be made or incurred without the violation of any of the provisions of the Charter of the City of San Diego, California. Dated 2-7-1927.

H.L.MOODY

Auditor of the City of San Diego, California. Passed and adopted by the Common Council of the City of San Diego, California, this 7th day of February 1927, by the following vote, to-wit: AYES-Councilmen Bruschi, Heilbron, Held, Maire and Stewart NOES- None ABSENT- None and signed in open session thereof by the President of said Common Council, this 7th day of

L. C. MAIRE

President pro tempore of the Common Council of the City of San Diego, California.

I HEREBY CERTIFY that the foregoing ordinance was by a two-thirds vote of all the members of the said Common Council, present, put on its final passage at its first reading, this 7th day of February 1927.

ALLEN H. WRIGHT

City Clerk of the City of San Diego, California, and Ex-officio (SEAL) Clerk of the Common Council of the said City of San Diego. By FRED W. SICK

Deputy. I HEREBY APPROVE the foregoing ordinance this 7th day of February, 1927.

L. C. MAIRE

(SEAL) Attest: Mayor pro tempore of the City of San Diego, California.

ALLEN H. WRIGHT City Clerk of the City of San Diego, California.

By FRED W. SICK

February 1927.

Deputy.

ORDINANCE NO. 10903

AN ORDINANCE AUTHORIZING THE PURCHASE IN THE OPEN MARKER, WITHOUT ADVERTISING FOR BIDS, OF ONE ONE-TON TRUCK EQUIPPED WITH METAL BODY AND ONE OAKLAND TOURING CAR, FOR THE USE OF THE OPERATING DEPARTMENT OF THE CITY OF SAN DIEGO, AND APPROPRIATING THE NECESSARY FUNDS IN PAYMENT THEREOF FROM SECTION L OF ORDINANCE NO. 10827 OF THE ORDINANCES OF SAID CITY.

BE IT ORDAINED By the Common Council of The City of San Diego, as follows:

Section 1. That the Superintendent of the Purchasing Department of The City of San. Diego be, and he is hereby authorized and directed to purchase in the open market, without advertising for bids; One (1) one-ton truck equipped with metal body; and One (1) Oakland touring car;

for the use of the Operating Department of The City of San Diego; the funds for the purchase of said truck and Oakland touring car to be taken from the funds heretofore appropriated and set aside by Section 1 of Ordinance No. 10827 of the ordinances of said City, approved

December 31, 1926. Section 2. This ordinance shall take effect and be in force on the thirty-first day

AUDITOR'S CERTIFICATE. I HEREBY CERTIFY that the appropriation made, or indebt edness incurred, by reason of the provisions of the annexed ordinance, can be made or incurred without the violation of any of the provisions of the Charter of the City of San Diego, California. Dated 2-7-1927. H. L. MOODY Auditor of the City of San Diego, California. Passed and adopted by the Common Council of the City of San Diego, California, this 7th day of February 1927, by the following vote, to-wit: AYES-Councilmen Bruschi, Heilbron, Held, Maire and Stewart NOES- None ABSENT - None and signed in open session thereof by the President of said Common Council, this 7th day of February, 1927. L. C. MAIRE President pro tempore of the Common Council of the City of San Diego, California. I HEREBY CERPIFY that the foregoing ordinance was by a two-thirds vote of all the members of the said Common Council, present, put on its final passage at its first reading, this 7th day of February, 1927. ALLEN H. WRIGHT City Clerk of theCity of San Diego, California, and Ex-officio Clerk of the Common Council of the said City of San Diego. (SEAL) By Fred W. Sick Deputy. I HEREBY APPROVE the foregoing ordinance this 7th day of February, 1927. L. C. MAIRE Mayor pro tempore of the City of San Diego, California, (SEAL) Attest: ALLEN H. WRIGHT City Clerk of the City of San Diego, California. By FRED W. SICK Deputy. ORDINANCE NO. 10904 AN ORDINANCE ESPABLISHING THE GRADES OF THE FOLLOWING STREETS IN THE CITY OF SAN DIEGO CALIFORNIA. 1. WEST ATLANTIC'STREET BETWEEN THE NORTHWESTERLY LINE OF WITHERBYSSREEF AND THE SOUTHERLY LINE OF BARNETT AVENUE, PRODUCED EASTERLY. 2. WITHERBY STREET BETWEEN THE SOUTHWESTERLY LINE OF KURTZ STREET AND THE NORTHEASTERLY LINE OF WATER STREET PRODUCED NORTHWESTERLY. 3. SUBWAY STREEP BETWEEN THE NORTHWESTERLY LINE OF WITHERBY STREET AND THE NORTHEASTERLY LINE OF WEST ATLANTIC STREET. 4. EMORY STREEP BETWEEN THE SOUTHWESTERLY LINE OF HANCOCK SUREET AND THE SOUTHWESTERLY LINE OF CALIFORNIA STREET. BE IT ORDAINED by the Common Council, of the City of San Diego, California, as follows: Prøduced easterly Section 1. That the grade of West Atlantic Street, in the City of San Diego, California, between the northwesterly line of Witherby Street and the southerly line of Barnett Avenue, be, and the same is hereby established as follows: At the intersection of West Atlantic Street with Witherby Street at the most northerly corner, the grade to remain at 1.00 feet; at the most westerly corner the grade to remain at 0.00 feet. At a point non the northeasterly line of West Atlantic Street distant 50 feet north-

243

westerly from the intersection of the northeasterly line of West Atlantic Street and the northwesterly line of Witherby Street, establish the grade at 1.36 feet.

At a point on the southwesterly line of West Atlantic Street distant 50 feet northwesterly from the intersection of the southwesterly line of West Atlantic Street and the northwesterly line of Witherby Street, at 1.52 feet; at a point on the southwesterly line of West Atlantic Street distant 270 feet northwesterly from the last named point, at 1.00 feet.

At the intersection of the southwesterly line of West Atlantic Street and the southerly line of Barnett Avenue, establish the grade at 0.52 feet.

At the intersection of the northeasterly line of West Atlantic Street and the southerly line of Subway Street, establish the grade at 1.29 feet; at the intersection of the northeast erly line of West Atlantic Street and the northerly line of Subway Street, at 1.00 feet; at the intersection of the northeasterly line of West Atlantic Street with the southerly line

of Barnett Avenue, produced leasterly at 0.69 feet. Section 2. That the grade of Witherby Street, in the City of San Diego, California, between the southwesterly line of Kurtz Street and the northeasterly line of Water Street produced northwesterly be, and the same is hereby established as follows:

At the intersection of the southeasterly line of Witherby Street and the southwesterly line of Kurtz Street, establish the grade at 2.75 feet.

At a point on the southwesterly line of Kurtz Street produced northwesterly distant 50 feet northwesterly from the intersection of the southeasterly line of Witherby Street and the southwesterly line of Kurtz Street at 2.20 feet;

At a point on the southeasterly line of Witherby Street distant 108.98 feet from the intersection of the southeasterly line of Witherby Street with the southwesterly line of Kurtz Street, establish the grade at 2.40 feet.

At the intersection of the southeasterly line of Witherby Street with the northeasterly line of West Atlantic Street, establish the grade at 1.75 feet; at the intersection of the northwesterly line of Witherby Street with the northeasterly line of West Atlantic Street, at 1.50 feet.

At the intersection of the northwesterly line of Witherby Street with the southerly line of Subway Street, establish the grade at 1.20 feet:

At a point on the northwesterly line of Witherby Street produced northeasterly distant 70 feet northeasterly from the intersection of the northwesterly line of Witherby Street and the southerly line of Subway Street, at 1.40 feet.

At the intersection of the northwesterly line of Witherby Street with the southwesterly line of West Atlantic Street, establish the grade at 1.60 feet; at the intersection of the southeasterly line of Witherby Street with the southwesterly line of West Atlantic Street, at 1.75 feet.

At the intersection of the southeasterly line of Witherby Street with the northeasterly line of Water Street, establish the grade at 4.00 feet; at the intersection of the northwesterly line of Witherby Street and the northwesterly prolongation of the northeasterly line of Water Street, at 4000 feet.

Section 3. That the grade of Subway Street, in the City of San Diego, California, between the northwesterly line of Witherby Street and the northeasterly line of West Atlantic Street be, and the same is hereby established as follows: At the intersection of the southerly line of Subway Street with the northeasterly line of West Atlantic Street, establish the grade at 1.29 feet; at the intersection of the northerly line of Subway Street with the northeasterly line of West Atlantic Street, at 1.00 feet. At the intersection of the southerly line of Subway Street with the northwesterly line of Witherby Street, establish the grade at 1.20, feet. At a point on the northeasterly prolongation of the northwesterly line of Witherby Street distant 70 feet northeasterly from the intersection of the northwesterly line of w Witherby Street and the southerly line of Subway Street, establish the grade at 1.40 feet. Section 4. That the grade of Emory Street, in the City of San Diego, California, between the southwesterly line of Hancock Street and the southwesterly line of California Street, be, and the same is hereby established as follows: At the intersection of the northwesterly line of Emory Street and the southwesterly line of Hancock Street, establish the grade at 41.24 feet; at the intersection of the north westerly line of Emory Street and the northeasterly line of Hancock Street, at 42.00 feet. At the intersection of the northwesterly line of Emory Street with the southwesterly line of California Street establish the grade at 43.20 feet. At the intersection of the southeasterly line of Emory Street with the southwesterly line of Hancock Street, establish the grade at 41.74 feet; at the intersection of the northeasterly prolongation of the southeasterly line of Emory Street with the southeasterly prolongation of the northeasterly line of Hancock Street, at 42.80 feet. Section 5. And the grades of said streets between the points hereinbefore mentioned shall have a uniform ascent and descent; all of said grade elevations to be above the datum line of levels as fixed by Ordinance 3950 of the Ordinances of said City. Section 6. This Ordinance shall take effect and be in force immediately upon its passage and approval. Passed and adopted by the Common Council of the City of San Diego, California, this 7th day of February 1927, by the following vote, to-wit: AYES-Councilmen Bruschi, Heilbron, Held, Maire and Stewart NOES- None ABSENT -None and signed in open session thereof by the President of said Common Council, this 7th day of February, 1927. L. C. MAIRE President pro tempore of the Common Council of the City of San Diego, California. I HEREBY CERTIFY that the foregoing ordinance was by a two-thirds vote of all the members of the said Common Council, present, put on its final passage at its first reading, this 7th day of February, 1927. ALLEN H. WRIGHT City Clerk of the City of San Diego, California, and Ex-officio (SEAL) Clerk of the Common Council of the said City of San Diego. By FRED W. SICK Deputy. I HEREBY APPROVE the foregoing ordinance this 7th day of February, 1927. L. C. MAIRE (SEAL) Attest: Mayor pro tempore of the City of San Diego, California. ALLEN H. WRIGHT City Clerk of the City of San Diego, California. By FRED W. SICK Deputy.

à

ORDINANCE NO. 10905

AN ORDINANCE ESTABLISHING THE GRADE OF THE ALLEY IN BLOCK 201, UNIVERSITY HEIGHTS, IN THE CITY OF SAN DIEGO, CALIFORNIA, BETWEEN THE NORTH LINE OF UNIVER-SITY AVENUE AND THE SOUTH LINE OF LINCOLN AVENUE.

BE IT ORDAINED by the Common Council, of the City of San Diego, California, as follows: Section 1. That the grade of the alley in Block 201, University Heights, in the City of San Diego, California, between the north line of University Avenue and the south line of Lincoln Avenue, be, and the same is hereby established as follows:

At the intersection of the easterly line of said alley and the northerly line of Univer University Avenue establish the grade at 305.79 feet.

At a point on the easterly line of said alley distant 50 feet northerly from the northerly line of University Avenue, establish the grade at 306.00 feet; at a point on the easterly line of said alley distant 50 feet northerly from the last named point, at 307.20 feet; at g point on the easterly line of said alley distant 140 feet northerly from the last named point, at 311.00 feet; at a point on the easterly line of said alley distant 60 feet northerly from the last named point, at 313.00 feet; at a point on the easterly line of said alley distant 60 feet northerly from the last named point, at 314.20 feet; at a point on the easterly line of said alley distant 80 feet northerly from the last named point, at 316.50 feet; at a point on the easterly line of said alley distant 60 feet northerly from the last named point on the easterly from the last named point, at 316.50 feet; at a point on the easterly line of said alley distant 60 feet northerly from the last named point, at 317.40 feet; at a point on the easterly line of said alley distant 80 feet

At the intersection of the easterly line of said alley and the southerly line of Lincoln Avenue establish the grade at 320.40 feet.

At the intersection of the westerly line of said alley and the northerly line of University Avenue, establish the grade at 305.33 feet.

At a point on the westerly line of said alley distant 100 feet northerly from the northerly line of University Avenue, establish the grade at 307.00 feet; at a point on the westerly line of said alley distant 140 feet northerly from the last named point, at 310.70 feet; at a point on the westerly line of said alley distant 60 feet northerly from the last named point, at 312.70 feet; at a point on the westerly line of said alley distant 60 feet northerly from the last named point, at 314.00 feet; at a point on the westerly line of said alley distant 80 feet northerly from the last named point, at 316.20 feet; at a point on the westerly line of said alley distant 60 feet northerly from the last named point, at 317.20 feet; at a point on the westerly line of said alley distant 80 feet northerly from the last named point, at 319.00 feet.

At the intersection of the westerly line of said alley and the southerly line of Lincoln Avenue, establish the grade at 319.70 feet.

Section 2. And the grades of said alley between the points hereinbefore mentioned

23

· 12-.

244

-[/

shall have a uniform ascent and descent; all of said grade elevations to be above the datum line of levels as fixed by Ordinance No. 3950 or the Ordinances of said City. Section 3. This Ordinance shall take effect and be in force immediately upon its passage and approval. Passed and adopted by the Common Council of the City of San Diego, California, this 7th day of February 1927, by the following vote, to-wit: AYES-Councilmen Bruschi, Heilbron, Held, Maire and Stewart NOES-None ABSENT-None and signed in open session thereof by the President of said Common Council, this 7th day of February, 1927. L.C. MAIRE President protempore of the Common Council of the City of San Diego, California. I HEREBY CERTIFY that the foregoing ordinance was by a two-thirds vote of all the members of the said Common Council, present, put on its final passage at its first reading, this 7th day of February, 1927. ALLEN H. WRIGHT City Olerk of the City of San Diego, California, and Ex-officio (SEAL) Clerk of the Common Council of the said City of San Diego. By FRED W. SICK Deput y. I HEREBY APPROVE the foregoing ordinance this 7th day of February, 1927. L. C. MAIRE Mayor pro tempore of the City of San Diego, California, (SEAL) Attest: ALLEN H. WRIGHT City Clerk of the City of San Diego, California. By FRED W. SICK . Deput y. ORDINANCE NO. 10906 AN ORDINANCE ESTABLISHING THE GRADE OF THE ALLEY RUNNING EASTERLY AND WESTERLY THROUGH BLOCK 112, UNIVERSITY HEIGHPS, BETWEEN THE EASPERLY LINE OF OHIO SFREET AND THE WESTERLY LINE OF ILLINOIS STREEF: AND THE ALLEY RUNNING NORTHERLY AND SOUTH-ERLY THROUGH BLOCK 112, UNIVERSITY HEIGHTS, BETWEEN THE SOUTHERLY LINE OF MEADE AVENUE AND THE NORTHERLY LINE OF THE ALLEY RUNNING EASTERLY AND WESPERLY THROUGH

245

SAID BLOCK 112, UNIVERSITY HEIGHTS, IN THE CITY OF SAN DIEGO, CALIFORNIA.

BE IT ORDAINED by the Common Council, of the City of San Diego, California, as follows: Section 1. That the grade of the alley running easterly and westerly through Block 112 University Heights, in the City of San Diego, California, between the easterly line of Ohio Street and the westerly line of Illinois Street, be, and the same is hereby established as follows:

At the intersection of the easterly line of Ohio Street and the southerly line of said alley, establish the grade at 366.20 feet.

At a point on the southerly line of said alley distant 160 feet easterly from the easterly line of Ohio Street, establish the grade at 368.30 feet.

At the intersection of the southerly line of said alley and the westerly line of Illinois Street, establish the grade at 369.10 feet.

At the intersection of the easterly line of Ohio Street and the northerly line of said alley, establish the grade at 366.40 feet.

At the intersection of the northerly line of said alley and the westerly line of the alley running northerly and southerly in said Block 112, establish the grade at 368.20 feet; at the intersection of the northerly line of said alley and the easterly line of the alley running northerly and southerly in said Block 112, at 368.50 feet.

At the intersection of the northerly line of said alley and the westerly line of Illinois Street, establish the grade at 369.30 feet.

Section 2. That the grade of the alley running northerly snd southerly in Block 112 University Heights, in the City of San Diego, California, between the southerly line of Meade Avenue and the northerly line of the alley running easterly and westerly through said Block 112, University Heights, in the City of San Diego, California, be, and the same is hereby established as follows:

At the intersection of the southerly line of Meade Avenue and the westerly line of

said alley, establish the grade at 376.20 feet.

At a point on the westerly line of said alley distant 180 feet southerly from the southerly line of Meade Avenue, establish the grade at 372.40 feet; at a point on the westerly line of said alley distant 80 feet southerly from the last named point, at 371.40 feet; at a point on the westerly line of said Alley distant 140 feet southerly from the last named point, at 368.60 feet.

At the intersection of the westerly line of said alley and the northerly line of the alley running easterly and westerly through said block 112, University Heights, establish the grade at 368.20 feet.

At the intersection of the southerly line of Meade Avenue and the easterly line of said alley, establish the grade at 376.50 feet.

At a point on the easterly line of said alley distant 180 feet southerly from the southerly line of Meade Avenue, establish the grade at 372.60 feet; at a point on the easterly line of said alley distant 80 feet southerly from the last named point, at 371.20 feet; at a point on the easterly line of said alley distant 80 feet southerly from the last named point at 368.9'; At the intersection of the easterly line of said alley and the northerly line of the alley running easterly and westerly through said Block 112 University Heights, establish the grade at 368.50 feet.

, Section 3. And the grades of said alleys between the points hereinbefore mentioned shall have a uniform ascent and descent; all of said grade elevations to be above the datum line of levels as fixed by Ordinance No. 3950 of the Ordinances of said City.

Section 4. This Ordinance shall take effect and be in force immediately upon its passage and approval.

Passed and adopted by the Common Council of the City of San Diego, California, this 7th day of February, 1927, by the following vote to-wit:

AYES-Councilmen Bruschi, Heilbron, Held, Maire, and Stewart

NOES-None

ABBENT - None

and signed in open session thereof by the President of said Common Council, this 7th day of February, 1927. L. C. MAIRE President pro tempore of the Common Council of the City of San Diego, California. I HEREBY CERFIFY that the foregoing ordinance was by a two-thirds fote of all the members of the said Common Council, present, put on its final passage at its first reading, this 7th day of February, 1927. ALLEN H. WRIGHT City Clerk of the City of San Diego, California, and Ex-officio (SEAL) Clerk of the Common Council of the said City of San Diego. By FRED W. SICK Deputy. I HEREBY APPROVE the foregoing ordinance this 7th day of February, 1927. L. C. MAIRE (SEAL) Attest: Mayor pro tempore of the City of San Diego, California. ALLEN H. WRIGHT City Olerk of the City of San Diego, California. By FRED W. SICK Deputy. ORDINANCE NO. 10907 AN ORDINANCE APPROPRIATING THE SUM OF \$30,000.00 FROM ITEM 22, SERIES R, PURCHASE, STORE & WAREHOUSE FUND FOR THE PURPOSE OF PURCHASING CAST IRON WATER PIPE. BE IT ORDAINED, By the Common Council of The City of San Diego, as follows: Section 1. That the sum of Thirty Thousand Dollars (\$30,000.00), or so much thereof as may be necessary, be, and the same is hereby set aside and appropriated out of Item 22, Series R. Purchase, Store & Warehouse Fund, for the purpose, only and exclusively, of purchasing cast iron water pipe. Section 2. This ordinance shall take effect and be in force on the thirty@first day from and after its passage and approval. AUDITOR'S CERTIFICATE. I HEREBY CERTIFY that the appropriation made, or indebtedness incurred, by reason of the provisions of the annexed ordinance, can be made or incurred without the violation of any of the provisions of the Charter of the City of San Diego, California. Dated 2-7-1927. H. L. MOODY Auditor of the City of San Diego, California. Passed and adopted by the Common Council of the City of San Diego, California, this 7th day of February, 1927, by the following vote, to-wit: AYES-Councilmen Bruschi, Heilbron, Held, Maire and Stewart NOES-None ABSENT - None and signed in open session thereof by the President of said Common Council, this 7th day of February, 1927. L. C. MAIRE President pro tempore of the Common Council of the City of San Diego, California. I HEREBY CERPIFY that the foregoing ordinance was by a two-thirds vote of all the members of the said Common Council, present, put on its final passage at its first reading, this 7th day of February, 1927. ALLEN H. WRIGHT City Clerk of the City of San Diego, California, and Ex-officio (SEAL) Clerk of the Common Council of the said City of San Diego. By FRED W. SICK Deputy. I HEREBY APPROVE the foregoing ordinance this 7th day of February, 1927. L. C. MAIRE (SEAL) Attest: Mayor pro tempore of the City of San Diego, California. ALLEN H. WRIGHT City Clerk of the City of San Diego, California. By FRED W. SICK Deputy.

246

ORDINANCE NO. 10908

AN ORDINANCE APPROPRIATING THE SUM OF \$145,468.00 FROM THE SUTHERLAND DAM BOND FUND OF THE CITY OF SAN DIEGO FOR THE PURPOSE OF RENEWING AND PURCHASING OPTIONS ON CERTAIN WATER-BEARING LANDS IN THE SAN PASQUAL VALLEY.

WHEREAS, The City of San Diego has entered into option agreements for the purchase of certain water-bearing lands in the San Pasqual Valley with the owners thereof for the purpose of purchasing riparian rights to the waters of the Santa Ysabel Creek, San Dieguito River and Black Canyon Creek, in order that the waters of said creeks may be diverted at Sutherland Dam Site and carried intohThe City of San Diego for use by the inhabitants thereof; and

WHEREAS, the present options obtained under said agreements expire on or before June, 1927, and it is desirous of renewing said options for an additional period of two years with each of said owners, NOW, THEREFORE, BE IF ORDAINED By the Common Council of The City of San Diego, as follows:

BE IF ORDAINED By the Common Council of The City of San Diego, as follows: Section 1. That the sum of one hundred forty-five thousand, four hundred sixty-eight dollars(\$145,468.00) be, and the same is hereby set aside and appropriated out of the Sutherland Dam Bond Fund of The City of San Diego, For the purpose only and exclusively of renewing and purchasing certain options for the purchase of water-bearing lands in the San Pasqual Valley along the San Dieguito River, in the County of San Diego, State of California. Section 2. That the Manager of Operation of said City be, and he is hereby authorized and directed to serve written notice of the intention of The City of San Diego to renew the options now held by said City on said San Pasqual Valley lands upon the following named owners thereof: Peter Georgeson; Janet Eleanor Prentice, Helen Sheldon Glithero, fformerly Helen

Sheldon Prentice, Janet Elizabeth Prentice, and George G. Prentice, as guardian of the person and estate of Hillyer Prentice, a minor; C. G. Marchus; Henry Johnson; George G. Prentice; Everett Peet and Mary E. Peet; F. Herbert Judson; and Edward H. Webb and Cora Belle Webb. Section 3. Upon the delivery to the City of agreements renewing the options now held by the City for additional period of two years by the owners of said San Pasqual lands, the City Auditor is hereby authorized and directed to draw his warrants in favor of the owners of said lands, in the following named amounts, payable to the following named persons:

(1) To Peter Georgeson, for the sum of seventeen thousand five hundred fifty dollars (\$17,550.00); the renewal agreement to give the City an additional two years' time within w which to purchas the land more particularly described in that certain option agreement between The City of San Diego and the said Peter Georgeson, on file in the office of the City Clerk of said City, and contained in Document No. 200104;

(2) To Janet Eleanor Prentice, Helen Sheldon Glithero, formerly Helen Sheldon Prent ice, Janet Elizabeth Prentice, and George G. Prentice, as guardian of the person and estate of Hillyer Prentice, a minor, for the sum of Twenty-five Thousand dollars (\$25,000.00); the renewal agreement to give the City an additional two years' time within which to purchase the land more particularly described in that Certain option agreement between The City of San Diego end the said Janet Eleanor Prentice, Helen Sheldon Glithero, formerly Helen Sheldon Prentice, Janet Elizabeth Prentice, and George G. Prentice, as guardian of the person and estate of Hillyer Prentice, a minor, on file in the office of the City Clerk of said City, and contained in Document No. 200109;

(3) To C. G. Marchus, for the sum of eleven thousand nine hundred fifty dollars (\$11,950.00); the renewal agreement to give the City an additional two years' time within which to purchase the land more particularly described in that certain option agreement between The City of San Diego and the C. G. Marchus, on file in the office of the City Clerk of said City, and contained in Document No. 200107;

(4) To Henry Johnson, for the sum of Two thousand nine hundred fifty dollars (\$2,950.00); the renewal agreement to give the City an additional two years' time within which to purchase the land more particularly described in that certain option agreement between The City of San Diego and the said Henry Johnson, on file in the office of the City Clerk of said City, and contained in Document No. 200103;

(5) To George G. Prentice, for the sum of two hundred dollars (\$200.00); the renewal agreement to give the City an additional two years' time within which to purchase the land more particularly described in that certain option agreement between The City of San Diego and the said George G. Prentice, on file in the office of the City Clerk of said City, and contained in Document No. 200108;

(6) To Everett Peet and Mary E. Peet, husband and wife, for the sum of nine thousand nine hundred fifty dollars (\$9,950.00); the renewal agreement to give the City an additional two years' time within which to purchase the land more particularly described in that certain option agreement between The City of San Diego and the said Everett Peet and Mary E. Peet, on file in the office of the City Clerk of said City, and contained in Document No. 200105;

(7) To F. Herbert Judson, for the sum of eleven thousand nine hundred eighteen dollars (\$11.918.00); the renewal agreement to give the City an additional two years' time within which to purchase the land more particularly described in that certain option agreement between The City of San Diego and the said F. Herbert Judson, on file in the office of the City Clerk of said City, and contained in Document No. 193523;

(8) To Edward H. Webb and Cora Belle Webb, husband and wife; for the sum of forty-nihe thousand nine hundred fifty dollars (\$49,950.00); the renewal agreement to give the City an additional two years' time within which to purchase the land more particularly described in that certain option agreement between The City of San Diego and the said Edward H. Webb and Cora Belle Webb, on file in the office of the City Clerk of said City, and contained in Document No. 200106;

Section 4. That the City Auditor be, and he is hereby authorized and directed to draw his warrant in favor of Ray Trussell for the sum of sixteen thousand dollars upon the delivery to the City of a signed agreement giving the City a two years! option to purchase the lands owned by the said Ray Trussell which are riparian to the waters of the San Dieguito River, the Santa Ysabel Creek and the Black Canyon Creek, the purchase price of said lands not to exceed the sum of eighty thousand dollars.(\$80,000.00); the said Ray Trussell to agree in said option agreement, upon the payment of said eighty thousand dollars (\$80,000.00) to said Ray Trussell to deliver to said City a good and sufficient grant deed conveying said land to said City, together with a certificate of title showing the title to be in the grantor at the date of such conveyance.

Section 5. This is an ordinance for the immediate preservation of the public peace, health and safety, and one or urgency, and shall take effect and be in force from and after its passage and approval. The facts constituting the urgency in this case are that the City is desirous of constructing Sutherland Dam immediately, in order that an additional water supply may be conveyed to The City of San Diego for the use of the inhabitants, and that it is legally necessary, in order to protect said City's interests, to secure permission for the construction of said dam from riparian owners of the waters which will be impounded and diverted by said Sutherland Dam.

AUDIFOR'S CERFIFICATE. I HEREBY CERTIFY that the appropriation made, or indebtedness

incurred, by reason of the provisions of the annexed ordinance, can be made or incurred with out the violation of any of the provisions of the Charter of the City of San Diego, California. Dated Febry 7 1927.

H. L. MOODY Auditor of the City of San Diego, California. By C. K. STOUT,

Chief Deputy.

247

Passed and adopted by the Common Council of the City of San Diego, California, this 7th day of February 1927, by the following vote, to-wit: AYES-Councilmen Bruschi, Heilbron, Held, Maire and Stewart NOES-None

ABSENT -None

りょ

and signed in open session thereof by the President of said Common Council, this 7th day of February, 1927.

L. C. MAIRE President pro tempore of the Common Council of the City of San Diego, California.

I HEREBY CERTIFY that the foregoing ordinance was by a two-thirds vote of all the members of the said Common Council, present, put on its final passage at its first reading, this 7th day of February, 1927.

ALLEN H. WRIGHT

(SEAL)

City Clerk of the City of San Diego, California, and Ex-officio Clerk of the Common Council of the said City of San Diego.

By FRED W. SICK

Deputy.

I HEREBY APPROVE the foregoing ordinance this 7th day of February, 1927. L. C. MAIRE

(SEAL) Attest:

Mayor pro tempore of the City of San Diego, California

ALLEN H. WRIGHT City Clerk of the City of San Diego, California. By FRED W. SICK Deputy.

> ORDINANCE AUTHORIZING A MAJORITY OF THE MEMBERS OF THE COMMON COUNCIL OF THE CITY OF SAN DIEGO TO ENTER INTO AN AGREEMENT OF LEASE WITH THE I. T. DAVIDSON REALTY COMPANY FOR OFFICE ROOMS IN THE PACIFIC BUILDING IN THE CITY OF SAN DIEGO, CALIFORNIA.

BE IT ORDAINED By the Common Council of The City of San Diego; as follows: Section 1. Thatha majority of the members of the Common Council of The City of San Diego be, and they are hereby authorized and empowered to enter into an agreement of lease with the I. T. Davidson Realty Company, whereby the said I. T. Davidson Realty Company will lease and let to The City of San Diego for a period of three (3) years beginning January 1st, 1927, and ending December 31st, 1929, the entire second floor (with the exception of rooms numbered 201 and 202) of the Pacific Building, situated on Lot F, Block 61, Horton's Addition, in The City of San Diego, California, at a rental of one hundred twenty-five dollars (\$125.00) per month, payable monthly on the first day of each and every month. Section 2. The premises to be leased are to be used and occupied by the Engineering

Section 2. The premises to be leased are to be used and occupied by the Engineering Department of The City of San Diego for the conduct of the business and affairs of the said department.

Section 3. This ordinance shall take effect and be in force on the thirty-first day from and after its passage and approval.

Passed and adopted by the Common Council of the City of San Diego, California, this 7th day of February 1927, by the following vote, to-wit:

AYES-Councilmen Bruschi, Heilbron, Held, Maire and Stewart

NOES- None ABSENT-None

and signed in open session thereof by the President of said Common Council, this 7th day of February, 1927.

L. C. MAIRE

President pro tempore of the Common Council of the City of San Diego, California.

I HEREBY CERTIFY that the foregoing ordinance was by a two-thirds vote of all the members of the said Common Council, present, put on its final passage at its first reading, this 7th day of February, 1927.

(SEAL)

ALLEN H. WRIGHT

City Clerk of the City of San Diego, California, and ex-officio Clerk of the Common Council of the said City of San Diego. By FRED W. SICK

Deputy. I HEREBY Approve the foregoing ordinance this 7th day of February, 1927.

L. C. MAIRE

(SEAL) Attest: ALLEN H. WRIGHT

City Clerk of the City of San Diego, California. By FRED W. SICK

Deputy.

ORDINANCE NO. 10910

AN ORDINANCE AMENDING SECTIONS 36, 171, 173 AND 205-1/2 OF ORDINANCE NO. 10350 OF THE ORDINANCES OF THE CITY OF SAN DIEGO, ENTITLED, "AN ORDINANCE SUBDIVIDING THE CITY OF SAN DIEGO, CALIFORNIA, INTO ELECTION PRECINCTS, AND DEFINING THE BOUNDARIES OF SUCH PRECINCTS," APPROVED JANUARY 22, 1926.

BE IT ORDAINED By the Common Council of The City of San Diego, as follows: Section 1. That Section 36 of Ordinance No. 10350 of the ordinances of The City of San Diego, entitled, "An Ordinance subdividing The City of San Diego, California, into election precincts, and defining the boundaries of such precincts," approved on the 22nd day of January, 1926, be, and the same is hereby amended to read as follows: "Section 36. PRECINCT THIRTY-FIVE.

Includes all that portion of The City of San Diego embraced within the following described boundaries: Beginning at the intersection of the center line of 48th Street with the northerly boundary of said City, and running thence easterly, northerly, and easterly to an intersection with the easterly line of Reservoir Drive; thence southerly and southwesterly along the easterly and southeasterly line of Reservoir Drive to an intersection with the northwesterly line of Cajon Avenue; thence northeasterly along the northwesterly line of Cajon Avenue to an intersection with the northwesterly prolongation of the northwesterly line of Lot 24, La Mesa Colony, according to said map; thence southeasterly along the northwesterly along the northeasterly and easterly line of said Lot 24, and southeasterly and southerly along the northeasterly and easterly line of said Lot 24, and southeasterly along the easterly line of Lots 22, 21, 20 and 19, La Mesa Colony, to the southeasterly corner of said Lot 19; thence westerly along the southerly line of Lots 19, 18, 8 and 7, La Mesa Colony, to the southwesterly corner of said Lot 7; thence southerly to an intersection with the center line of University Avenue; thence westerly along the center line of University Avenue to the center line of 48th

Section 2. That Section 171 of said Ordinance No. 10350 be, and the same is hereby amended to read as follows:

"Section 171. PRECINCT ONE HUNDRED SEVENTY.

Includes all that portion of The City of San Diego embraced within the following described boundaries; Beginning at a point on the north line of Lot 15 of Rancho Mission San Diego, according to Partition Map thereof, distant 40 chains east from the northwest corner of said Lot 15, and running thence south 20 chains; thence west 40 chains to the southeast corner of Lot 42 of Horton's Purchase, of Ex-Mission Lands of San Diego, according to Map No. 283, Records of San Diego County; thence north along the east line of said Lot 42, of Horton's Purchase, to the northeast corner of said Lot 42; thence west along the north line of of Lots 42 and 43 of said Horton's Purchase to the northwest corner of said Lot 43; thence north along the west lines of Lots 40, 31 and 28 of said Horton's Purchase, to the northwest corner of said Lot 28; thence easterly along the northerly line of Lot 28 and 29 of said Horton's Purchase and said northerly line prolonged easterly, to the easterly line of Lot 18 of said Rancho Mission of San Diego; thence northerly along the easterly line of said Lot 18 to the northeast corner thereof, said corner being also in the Fourth Standard Parallel South of the S. B. B. L; thence east along said standard parallel to the southwest corner of Section 35, Township 16 South, Range 2 West, S. B. M., said corner being also in the boundary of said City; thence east and south along said boundary to the center being also in the boundary of said southwesterlyialong saidcoenterlline to an intersection with the center line of 65th Street; thence southerly along said center line of 65th Street to the boundary line of The City of San Diego; thence southwesterly, northerly and westerly along said City boundary line to the place of beginning."

249

Section 3. That Section 173 of Ordinance No. 10350 be, and the same is hereby amended to read as follows:

"Section 173. PRECINCT ONE HUNDRED SEVENTY-TWO.

Includes all that portion of The City of San Diego embraced within the following described boundaries; Beginning at the northeast corner of Lot 42 of Horton's Purchase of Ex-Mission Lands of San Diego; according to Map thereof No. 283, Records of San Diego County, and running thence south along the east line of said Lot 42 to the southeast corner thereof; thence west along the south line of said Lot 42 to its intersection with the east line of Ocean View Heights, as shown on Map No. 1341, Records of San Diego County; thence south along the east line of said Ocean View Heights, to intersection with the north line of Lot 54 of said Horton's Purchase; thence east along said north line to the east line of the west half of said Lot 54; thence south along said east line to an intersection with the easterly prolongation of the north line of Highland Park Addition, according to Map No. 414, Records of San Diego County; thence westerly along said prolonged line and the north line of said Highland Park Addition, to the northwest corner thereof; thence south along the west line of said Highland Park Addition 330 feet to the southwest corner thereof; thence easterly along the south line of said Highland Park Addition to the southeast corner thereof, being the northeast corner of Lot 62 of said Horton's Purchase; thence south along the east line of said Lot 62 to theesoutheast corner thereof; thence westerly along the south line of said Lot 62 to the southwest corner thereof; thence south along the east line of Lot 66 to the southeast corner thereof; thence south along the east line of Lot 70 of Horton's Purchase of Ex-Mission Lands of San Diego a distance of 217.80 feet to a point; thence west along a line parallel to and distant 217.80 feet south from the north line of said lot 70 and lot 69 of said Hortoh's Purchase of Ex Mission Lands of San Diego to the easterly boundary line of the Pueblo Lands of The City of San Diego; thence northerly along said easterly line of the Pueblo Lands of The City of San Diego to the northwest corner of Lot 48 of Horton's Purchase of Ex Mission Lands of San Diego; thence easterly along the northerly lot lines of Lots 48, 49, 50 and 51 of said Horton's Purchase, to the northeast corner of said Lot 51; thence northerly along the west line of Lot 43 of said Horton's Purchase to the northwest corner thereof; thence easterly along the north line of said Lot 43 and the north line of Lot 42, of said Horton's Purchase, to the place of beginning."

Section 4. That Section 205-1/2 of said Ordinance No. 10350 be, and the same is hereby amended to read as follows:

"Section 205-1/2. PRECINCT TWO HUNDRED FIVE.

Includes all that portion of The City of San Diego embraced within the following described boundaries: Beginning at the northwesterly corner of Horton's Purchase, according to Map thereof No. 283, Becords of San Diego County, and running thence easterly along the north line of said Horton's Parchase to the northeast corner thereof; thence southerly along the east line of said Horton's Purchase to the southeast corner of Lot 16, according to said map; thence westerly along lot lines to the southwest corner of Lot 17, said Horton's Purchase; thence westerly along lot lines to an intersection with the boundary of The City of San Diego; thence westerly along the south line of Lots 39 and 38 of said Horton's Purchase to the southwest corner of said Lot 38; thence running north along the west line of said Lot 38 to an intersection with the northeasterly boundary line of the right-of-way of the San Diego & Arizona Railway (Lakeside Branch); thence northwesterly and westerly along the northeasterly and northary line of the Pueblo Lands of San Diego; said boundary line of said Pueblo Lands being also the boundary line of The City of San Diego; thence northerly along the said easterly boundary line of the Pueblo Lands of San Diego; thence northerly along the said easterly boundary line of the Pueblo Lands of San Diego; thence of beginning."

Section 5. This is an ordinance for the immediate preservation of the public peace, health and safety, and one of urgency, and shall take effect and be in force from and after its passage and approval.

The facts constituting the urgency in this case are that the Charter of The City of San Diego provides for the holding of a Primary Election in said City on the 22nd day of March, 1927, and in order to give the inhabitants of the territory recently annexed to The City of San Diego an opportunity to vote at said Primary, and in order to carry out the terms and provisions of the Charter of The City of San Diego, the amendment of the ordinance subdividing The City of San Diego into election precincts is immediately necessary. Passed and adopted by the Common Council of the City of San Diego, California, this 7th day of February, 1927, by the following vote, to-wit: AYES-Councilmen Bruschi, Heilbron, Held, Maire and Stewart NOES-None ABSENT-None and signed in open session thereof by the President of said Common Council, this 7th day of February, 1927. L. C. MAIRE President protempore of the Common Council of the City of San Diego, California. I HEREBY CERTIFY that the foregoing ordinance was by a two-thirds vote of all the members of the said Common Council, present, put on its final passage at its first reading, this 7th day of February, 1927. ALLEN H. WRIGHT City Clerk of the City of San Diego, California, and Ex-officio (SEAL) Clerk of the Common Council of the said City of San Diego. By FRED W. SICK Deputy. I HEREBY APPROVE the foregoing ordinance this 7th day of February, 1927. L. C. MAIRE (SEAL) Attest: Mayor pro tempore of the City of San Diego, California. ALLEN H. WRIGHT City Clerk of the City of San Diego, California. By FRED W. SICK Deputy.

I HEREBY CERFIFY that the above and foregoing is a full, true and correct copy of Ordinances Nos. 10895, 10896, 10897, 10898, 10899, 10900, 10901, 10902, 10903, 10904, 10905, 10906, 10907, 10908, 10909, 10910, of the Ordinances of the City of San Diego, California, as adopted by the Common Council of said City on the 7th day of February, 1927 and approved by t by the Mayor of said City on the 7th day of February, 1927. ALLEN H. WRIGHT City Clerk of the City of San Diego, California. Doput y. Bij me. 24. ORDINANCE/ NO. 10911 AN ORDINANCE AUTHORIZING PURCHASE IN THE OPEN MARKER. WITHOUT ADVERTISING FOR BIDS, OF CERTAIN AUTOMOTIVE EQUIPMENT, AND APPROPRIATING THE SUM OF \$27,000.00 FROM THE FUNDS HEREFOFORE SET ASIDE AND APPROPRIATED BY ORDINANCE NO. 10827 OF THE ORDINANCES OF THE CITY OF. SAN DIEGO. BE IT ORDAINED, By the Common Council of The City of San Diego, as follows: , Section 1. That the Superintendent of the Purchasing Department of said City, be, and he is hereby authorized and directed to purchase in the open market, without advertising for bids; automotive equipment as follows; 1 - 5-ton G.M.C. Truck equipped with dump body and hoist, 1 - 3 1/2 ton Federal truck equipped with cab and hoist, 1 - 3 1/2 ton United truck equipped with cab and hoist, 1 - 3, 1/2 ton White truck equipped with cab and hoist, 1 - 2 1/2 ton Mack truck equipped with cab, 1 - 2 ton Moreland truck, 6-cylinder, with dump body and hoist, 1 - 1 ton Moreland truck, with cab, 1 - 1 ton Reo truck with cab. Section 2. That the sum of Twenty-seven Thousand Dollars (\$27,000.00), or so much thereof as may be, necessary, be, and the same is hereby set aside and appropriated out of the funds heretofore set aside and appropriated by Ordinance No. 10827 of the ordinances of The City of San Diego, for the purpose only and exclusively of purchasing automotive equipment, the purchase of which is hereinabove authorized. Section 3. This ordinance shall take effect and be in force on the thirty-first day from and after it sppassage and approval. AUDITOR'S CERTIFICATE. I HEREBY CERTIFY that the appropriation made, or indebt edness incurred, by reason of the provisions of the annexed ordinance, can be made or incurred without the violation of any of the provisions of the Charter of the City of San Diego, California. Dated 2-9 1927. H. L. MOODY. Auditor of the City of San Diego, California. Passed and adopted by the Common Council of the City of San Diego, California, this 9th day of February, 1927, by the following vote, to-wit: AYES-Councilmen Bruschi, Heilbron, Held, Maire and Stewart NOES- None ABSENT - None and signed in open session thereof by the President of said Common Council, this 9th day of February, 1927. L. C. MAIRE President pro tempore of the Common Council of the City of - San Diego, California. I HEREBY CERTIFY that the foregoing ordinance was by a two-thirds vote of all the members of the said Common Council, present, put on its final passage at its first reading, this 9th day of February, 1927. ALLEN H. WRIGHT City Clerk of the City of San Diego, California, and Ex-officio (SEAL) Clerk of the Common Council of the said City of San Diego. By FRED W. SICK . Deputy. I HEREBY APPROVE the foregoing ordinance this 9th day of February, 1927. L. C. MAIRE (SEAL) Mayor pro tempore of the City of San Diego, California. Attest: ALLEN H. WRIGHT City Clerk of the City of San Diego, California. By FRED W. SICK

I HEREBY CERFIFY that the above and foregoing is a full, true and correct copy of Ofdinance No. 10911, of the Ordinances of the City of San Diego, California, as adopted by the Common Council of said City on the 9th day of February, 1927 and approved by the Mayor of said city on the 9th day of February, 1927.

Deput y.

ALLEN H. WRIGHT • City Clerk of the City of San Diego, California.

/Deput y.

ORDINANCE NO. 10912

AN ORDINANCE A PPROPRIATING THE SUM OF \$665.00 FROM THE RE-SERVE FUND OF RTHE CITY OF SAN DIEGO FOR THE PURPOSE OF EM-PLOYING AN ADDITIONAL PUBLIC HEALTH NURSE FOR THREE MONTHS

WHEREAS, the growth of the City by reason of recent annexations of East San Diege and Normal Heights and other territory has so increased the necessary work of the Health Department of The City of San Diego that it is unable with its present force to properly care for the health of the city by providing the necessary regulations for communicable and contagious diseases, that it is now necessary to employ an additional health nurse to insure such regulation, NOW, THEREFORE,

BE IT ORDAINED By the Common Council of The City of San Diego, as follows:

Section 1. That the Health Officer of The City of San Diego be, and he is hereby authorized to employ an additional Public Health Nurse during the months of February, March and April, 1927. The salary of said Public Health Nurse is hereby fixed at \$150.00 per month, together with an automobile allowance of not to exceed \$40.00 per month.

Section 2. That the sum of six hundred sixty-five dollars (\$665.00) be, and the same is hereby appropriated out of the Reserve Fund of The City of San Diego, for the use and purpose only and exclusively of paying the salary of said Public Health Nurse, together with the automobile allowance herein provided. Section 3. This ordinance is one of urgency, and one for the immediate preservation of the public peace, health and safety, and shall take effect and be in force from and after its passage and approval.

AUD ITOR'S CERTIFICATE. I HEREBY CERTIFY that the appropriation made, or indebtedness incurred, by reason of the provisions of the annexed ordinance, can be made or incurred without the violation of any of the provisions of the Charter of the City of San Diego, California.

Dated 2-14 1927.

H. L. MOODY Auditor of the City of San Diego, California.

251

Passed and adopted by the Common Council of the City of San Diego, California, this 14th day of February 1927, by the following vote, to-wit: AYES---Councilmen Bruschi, Heilbron, Held, Maire and Stewart NOES---None ABSENT-None

L. C. MAIRE President Pro Tempore of the Common Council of the City of San Diego, California.

I HEREBY CERTIFY that the foregoing ordinance was by a two-thirds vote of all the members of the said Common Council, present, put on its final passage at its first reading, this 14th day of February 1927.

ALLEN H. WRIGHT

City Clerk of the City of San Diego, California, and Ex-Officio Clerk of the Common Council of the said City of San Diego By FRED W. SICK, Deputy.

(SEAL)

(SEAL) Attest:

I HEREBY APPROVE the foregoing ordinance this 14th day of February 1927. est: RIGHT Mayor Pro. Tempore of the City of San Diego, Calif-

ALLEN H. WRIGHT City Clerk of the City of San Diego, California. By FRED W. SICK, Deputy. Mayor Pro. Tempore of the City of San Diego, Cali ornia.

ORDINANCE CALLING A SPECIAL ELECTION FOR THE SUBMISSION OF A PROPOSITION TO ANNEX TO THE CITY OF SAN DIEGO CERTAIN ADDITIONAL TERRITORY DESIG-NATED AS LA MESA HEIGHT'S TO THE QUALIFIED ELECTORS RESIDING THEREIN.

WHEREAS, on the 5th day of February, 1927, a petition was filed with the Common Council of the City of San Diego asking that said The City of San Diego annex to said City certain territory described in said petition, and hereinafter designated as La Mesa Heights; and

WHEREAS, it appearing to the satisfaction of said Common Council that the names of one-fourth of the qualified electors residing within the territory described in said petition, as shown by the registration of voters of the County of San Diego, in which such territory is situate, appear signed on said petition, as required by Section 2 of the Annexation Act of 1913, NOW, THEREFORE, in pursuance of said Section 2 of said Annexation Act of 1913; BE IT ORDAINED BY the Common Council of The City of San Diego, as follows:

Section 1. That a Special Election be, and the same is hereby proclaimed and called, to be held in the said Territory hereinafter described on the day of April, 1927, at which said election there is hereby submitted to the qualified electors of said hereinafter described territory the following proposition of the Common Council of said City to annex to, incorporate in and make part of The City of San Diego said territory hereinafter described. PROPOSITION

Shall the territory herein designated as La Mesa Heights and particularly described as follows: All that portion of the County of San Diego, State of California, embraced within the following described boundaries, to-wit:

Beginning at the intersection of the easterly boundary line of The City of San Diego with the north line of Section 23, Township 16 South, Range 2 West, S. B. M., said point being also on the easterly line of Reservoir Drive; thence east along the east line of said Section 23, and the north line of Section 24, Township 16 South, Range 2 West, S.B.M., to an intersection with the northerly line of Alvarado Avenue; thence easterly along said northerly line of Alvarado Avenue to an intersection with the westerly boundary line of the City of La Mesa; thence southerly, westerly, southerly, westerly and southerly along the westerly and northerly boundary lines of said City of La Mesa to the southeast corner of Lot 20 of Partitionoof Rancho Mission of San Diego, according to map thereof made under decree of Superior Court Case No. 348, filed in the office of the County Clerk of San Diego County,

California; thence west along the south line of said Lot 20 to the southwest corner thereof; thence north along the west line of said Lot 20 to an intersection with the southerly line of Chollas Road; thence westerly along the southerly line of Chollas Road to an intersection with the easterly boundary line of The City of San Diego; thence northerly, easterly and northerly along the easterly, southerly and easterly boundary line of the City of San Diego to the point or place of beginning; be annexed to The City of San Diego?

In addition to the directions which the General Law of the State requires to be printed on the ballot, it shall contain the following directions to the voter:

"If you desife to vote in favor of the annexation of La Mesa Heights to "he fity of San Diego, stamp a cross (X) in the voting square at the right of and opposite the word 'Yes,' which is in the square at the right of the first proposition. If you desire to vote against such annexation, stamp a cross (X) in the voting square at the right of and opposite the word 'No', which is in the square at the right of the second proposition."

In respects not provided for in this ordinance, the ballot to be used at said election, as to its form, shall conform to the provisions of the General Law of the State of California touching municipal elections, and in accordance with the Act of the Legislature of the State of California of 1913, entitled, "An Act to provide for the alteration of the boundaries of and for the annexation of territory to municipal corporations, for the incorporation of such annexed territory in and as a part thereof, and for the districting, government and municipal control of such annexed territory," approved June IN, 1913, in effect August 10, 1913, and the acts amendatory thereof and supplemental thereto.

Section 5. Electors voting at said election shall indicate their choice on said proposition by stamping a cross (X) in the voting square at the right of the word "Yes", or in the voting square at the right of the word "No."

If an elector shall have stamped a cross (X) in the voting square after the printed word "Yes", the vote of such elector shall be counted in favor of the annexation of the territory referred to in such proposition to The City of San Diego; and if an elector shall have stamped a cross (X) in the voting square after the printed word "No," the vote of such elector shall be counted against such annexation.

Section 6. For the purpose of this said election, the election precinct of said La Hesa Heights is hereby bounded and defined as follows:

Beginning at the intersection of the easterly boundary line of The City of San Diego with the north line of Section 23, Township 16 South, Range 2 West, S. B. M., said point being also on the easterly line of Reservoir Drive; thence east along the east line. of said Section 23, and the north line of Section 24, Township 16 South, Range 2 west, S. B. M., to an intersection with the northerly line of Alvarado Avenue; thence easterly along said northerly line of Alvarade Avenue to an intersection with the westerly boundary line of the City of La Mesa; thence southerly, westerly, southerly, westerly and southerly along the westerly and northerly boundary lines of said City of La Mesa to the southeast corner of Lot 20 of Partition of Rancho Mission of San Diego, according to map thereof made under decree of Superior Court Case No. 348, filed in the office of the County Clerk of SandDiego County, California; thence west along the south line of said Lot 20 to the southwest corner thereof; thence north along the west line of said lot 20 to an intersection with the southerly line of Chollas Road; thence westerly along the southerly line of Chollas Road to an intersection with the easterly boundary line of The City of San Diego; thence sortherly, easterly and northerly along the easterly, southerly and easterly boundary line of The City of San Diego to the point or place of beginning; be annexed to The City of Sa Diego?

252

The polling place and officers of said election in said precinct are as follows: Polling Place: Inspector: Judges:

The property above described after such annexation to be subject to taxation equal ly with the property within The City of San Diego, to pay the following outstanding bonded indebtedness out The City of San Diego, to-wit:

A bond issue of \$71,500.00, bearing interest at the rate of 4-1/2% per annum, issued by the Common Council of The City of San Diego, for the purpose of refunding the indebt edness of said City in the sum of \$260,000.00, as evidenced by certain municipal bonds for sewer construction, said issue being authorized by Ordinance No. 483 of the ordinances of said City, December 20, 1897, and approved by the Mayor thereof December 21, 1897, in pursuance of an Act of the Legislature of the State of California, approved March 9, 1897, entitled, "An Act authorizing the Common Council, board of trustees, or other governing body of any incorporated city or town other than cities of the first class, to refund its indebtedness, to issue bonds therefor, and to provide for the payment of the same." That the total amount of said bonded indebtedness outstanding at this date is \$71,500.00.

A bonded indebtedness of 600,000.00, bearing interest at the rate of 4-1/2% per annum, for the acquisition of a water supply, fights of way, water works, pumps, reservoirs,

etc. That the total amount of said bonded indebtedness outstanding at this date is \$226,000.00. A bonded indebtedness of \$37,000.00 for acquiring land and constructing buildings for the Fire Department, bearing interest at the rate of 4-1/2% per annum. That the total amount of said bonded indebtedness outstanding at this date is \$14,000.00. A bonded indebtedness of \$140,000.00 for sewer improvements, bearing interest at

the rate of 4-1/2% per annum. That the total amount of said bonded indebtedness outstanding at this date is \$59,500.00.

A bonded indebtedness of \$199,000.00 for water works improvements, bearing interest at the rate of 4-1/2% per annum. That the total amount of said bonded indebtedness outstand ing at this date is \$84,575.00.

A bonded indebtedness of \$75,000.00 for construction and completion of the B Street Conduit, bearing interest at the rate of 4-1/2% per annum. That the total amount of said bonded indebtedness outstanding at this date \$35,625.00. A bonded indebtedness of \$54,000.00 for the replacement of the water main in 30th

Street, bearing interest at the rate of 4-1/2% per annum. That the total amount of said bonded indebtedness outstanding at this date is \$25,650.00.

A bonded indebtedness of \$59,108.55 for the construction of a water main from 5th Street and University Avenue to the Old Town Reservoir, bearing interest at the rate of 4-1/2% per annum. That the total amount of said bonded indebtedness outstanding at this date is \$30,608.55.

A bonded indebtedness of \$265,891.45 for the general enlargement and extension of the water system of The City of San Diego, bearing interest at the rate of 4-1/2% per annum. That the total amount of said bonded indebtedness outstanding at this date is \$133,391.45.

A bonded indebtedness of \$151,933.71, for the construction of certain reservoirs and the repair of other reservoirs, bearing interest at the rate of 4-1/2% per annum. That the total amount of said bonded indebtedness outstanding at this date is \$75,933.71.

A bonded indebtedness of \$70,000.00 for the construction of certain boulevards and roads in said City, bearing interest at the rate of 4-1/2% per annum. That the total amount of said bonded indebtedness outstanding at this date is \$32,000.00.

A bonded indebtedness of \$50,000.00 for the construction of seven reinforced concrete culverts, bearing interest at the rate of 4-1/2% per annum. That the total amount of said bonded indebtedness outstanding at this date is \$21,500.00.

A bonded indebtedness of \$65,000.00 for the construction of buildings and the completion of other buildings for the Fire Department of The City of San Diego, bearing interest at the rate of 4-1/2% per annum. That the total amount of said bonded indebtedness outstanding at this date is \$27,000.00.

A bonded indebtedness of \$52,894.54 for the enlargement and extension of the main sewer system of The City of San Diego, bearing interest at the rate of 4-1/2% per annum. That the total amount of said bonded indebtedness outstanding at this date is \$24,394.54.

A bonded indebtedness of \$12,834.58 for the construction of sewers in Florence Heights, bearing interest at the rate of 4-1/2% per annum. That the total amount of said bonded indebtedness outstanding at this date is \$3,334.58.

A bonded indebtedness of \$34,112.00 for the La Jolla Sewer system, bearing interest at the rate of 4-1/2% per annum. That the total amount of said bonded indebtedness outstanding at this date is \$15,112.00.

A bonded indebtedness of \$340,000.00 for the construction of additions to the water system of The City of San Diego, bearing interest at the rate of 4-1/2% per annum. That the total amount of said bonded indebtedness outstanding at this date is \$197,000.00.

A bonded indebtedness of \$92,500.00 for the extension and addition to the City's sewer system north of Upas Street and east of Indiana Street, bearing interest at the rate of 4-1/2% per annum. That the total amount of said bonded indebtedness outstanding at this date is \$52,500.00.

A bonded indebtedness of \$26,000.00 for the extension and addition to the City's sewer system north of Juniper Street to University Avenue and east of the City Park; bearing interest at the rate of 4-1/2% per annum. That the total amount of said bonded indebted ness outstanding at this date is \$15,600.00.

A bonded indebtedness of \$74,500.00 for the extension and addition of the City's sewer system in portions of Arnold & Choate's Addition, Mission Hills, Horton's Addition, Palm Heights, Idylwild, Middletown, Middletown Addition, and other adjacent territory, and a gravity line of sewers to carry the sewage handled by the ejector at Fifth Street and University Avenue; bearing interest at the rate of 4-1/2% per annum. That the total amount of said bonded indebtedness outstanding at this date is \$42,500.00.

A bonded indebtedness of 1,000,000.00 for the improvement of the 1400 acre Public Park, bearing interest at the rate of 4-1/2% per annum. That the total amount of said bonded indebtedness outstanding at this date is \$600,000.00.

253

A bonded indebtedness of \$1,000,000.00 for a municipal wharf, and other improvements, bearing interest at the rate of 4-1/2% per annum. That the total amount of said bonded indebtedness outstanding at this date is \$627,000.00. A bonded indebtedness of \$80,000.00 for the extension of the fire system of the City,

A bonded indebtedness of \$80,000.00 for the extension of the fire system of the City, bearing interest at the rate of 4-1/2% per annum. That the total amount of said bonded indebtness outstanding at this date is \$50,000.00.

A bonded indebtedness of \$120,000.00 for the extension of the sewer system of the City, bearing interest at the rate of 4-1/2% per annum. That the total amount of said bonded indebtedness outstanding at this date is \$75,000.00.

A bonded indebtedness of \$54,000.00 for the improvement of various streets and highways in The City of San Diego, bearing interest at the rate of 4-1/2% annum. That the total amount of said bonded indebtedness outstanding at this date is \$33,375.00.

As bonded indebtedness of \$340,000.00 for the extension of the water system of the City, bearing interest at the rate of 4-1/2% per annum. That the total amount of said bonded indebtedness outstanding at this date is \$213,500.00.

A bonded indebtedness of \$75,00.00 for the acquisition and equipment of public playgrounds in said City, bearing interest at the rate of 4-1/2% per annum. That the total amount of said bonded indebtedness outstanding at this date is \$46,875.00.

A bonded indebtedness of 0,000.00 for the construction of a public comfort station, bearing interest at the rate 4-1/2% per annum. That the total amount of said bonded indebtedness outstanding at this date is 3000.00.

A bonded indebtedness of \$2,500%,000.00 for the acquisition of water works and water rights, including lands, dams, damsites, reservoirs, reservoir sites, rights of way, pipe lines, conduits and water filtering plant for the use of said City, bearing interest at the rate of 4-1/2% per annum. That the total amount of said bonded indebtedness outstanding at this date is \$1,625,000.00.

A bonded indebtedness of \$275,000.00 for the improvement of the water system of The City of San Diego, bearing interest at the rate of 4-1/2% per annum. That the total amount of said bonded indebtedness outstanding at this date is \$185,625.00.

A bonded indebtedness of \$850,000.00 for the improvement of Balboa Park, bearing interest at the rate of 5% per annum. That the total amount of said bonded indebtedness outstanding at this date is \$573,750.00.

A bonded indebtedness of \$705,000.00 for the improvement of the water system of The City of San Diego, bearing interest at the rate of 5% per annum. That the total amount of said bonded indebtedness outstanding at this date is \$493,500.00. A bonded indebtedness of \$1,500,000.00.for the acquisition of water works and water

A bonded indebtedness of \$1,500,000.00.for the acquisition of water works and water rights, including lands, dam, dam site, reservoir, reservoir site and rights of way, and the right to use wagon roads, telephone lines and other property rights in connection with said water works and property, bearing interest at the rate of 4-1/2% per annum. That the total amount of said bonded indebtedness outstanding at this date is \$1,050,000.00.

A bonded indebtedness of \$400,000.00 for additional harbor improvements in said City, bearing interest at the rate of 5% per annum. That the total amount of said bonded indebtedness outstanding at this date is \$280,000.00.

A bonded indebtedness of \$100,000.00 for the acquisition, construction and completion of the Dulzura Conduit, bearing interest at the rate of 5% per annum. That the total amount of said bonded indebtedness outstanding at this date is \$75,000.00.

A bonded indebtedness of \$682,200.00 for the acquisition, construction and completion of the Lower Otay Dam, bearing interest at the rate of 5% per annum. That the total amount of said bonded indebtedness outstanding at this date is \$524,700.00.

A bonded indebtedness of \$1,000,000.00 for the acquisition, construction and completion of a masonry dam at the Barrett Dam Site, bearing interest at the rate of 5% per annum. That the total amount of said bonded indebtedness outstanding at this date is \$850,000.00.

A bonded indebtedness of \$200,000.00 for the acquisition, construction and completion of improvements and extensions to the San Diego-Otay wood-stave pipe line, and for the acquisition, construction and completion of extensions and additions to the water distributing system within the City, bearing interest at the rate of 5% per annum. That the total amount of said bonded indebtedness outstanding at this date is \$170,000.00.

A bonded indebtedness of \$80,000.00 for the improvement of Tide Street in said City, bearing interest at the rate of 5% per annum. That the total amount of said bonded indebtedness outstanding at this date is \$68,000.00.

A bonded indebtedness of \$250,000.00 for the acquisition, construction and completion of a reinforced concrete bulkhead for a solid fill pier in the Bay of San Diego north of the Municipal Pier, and for dredging on either side and at the end of said bulkhead; bearing interest at the rate of 5% per annum. That the total amount of said bonded indebtedness outstanding at this date is \$212,500.00.

A bonded indebtedness of \$500,000.00 for the completion of Barrett Dam, bearing interest at the rate of 5% per annum. That the total amount of said bonded indebtedness outstanding at this date is \$437,500.00.

A bonded indebtedness of \$70,000.00 for the improvement of Imperial Avenue, between 32nd Street and 40th Street, and of 40th Street, from Imperial Avenue to the County Highway, and of Imperial Avenue, through Encanto, bearing interest at the rate of 5% per annum. That the total amount of said bonded indebtedness outstanding at this date is \$55,000.00.

A bonded indebtedness of \$30,000.00 for the improvement of Balboa Park Boulevard, bearing interest at the rate of 5% per annum. That the total amount of said bonded indebted ness outstanding at this date is \$21,000.00.

A bonded indebtedness of \$325,000.00 for the construction of additions to the water distributing system, and the construction of a steel stand pipe in The City of San Diego, bearing interest at the rate of 5% per annum. That the total amount of said bonded indebted ness outstanding at this date is \$298,000.00.

A bonded indebtedness of \$495,500.00 for the construction of Municipal Pier No. 2, bearing interest at the rate of 5% per annum. That the total amount of said bonded indebted ness outstanding at this date is \$458,000.00.

A bonded indebtedness of \$400,000.00 for the acquisition of a second main water conduit from the Lower Otay Reservoir to the Bonita Wye, in the County of San Diego, State of California, bearing interest at the rate of 5% per annum. That the total amount of said bonded indebtedness outstanding at this date is \$370,000.00.

A bonded indebtedness of \$250,000.00 for the acquisition, construction and completion of certain municipal improvements in the Bay of San Diego, which improvements consist of the dredging out of the bottom of the Bay of San Diego between the foot of Columbia Street and a point approximately the foot of Eighth Street, together with the construction of a bulkhead, and the filling of the tide lands back of said bulkhead, bearing interest at the rate of 5% per annum. That the total amount of said bonded indebtedness outstanding at this date is \$234,000.00.*

A bonded indebtedness of \$225,000100 for the improvement and completion of Municipal Pier No. 2, in the Bay of San Diego, bearing interest at the rate of 5% per annum. That the total amount of said bonded indebtedness outstanding at this date is \$213,000.00. 254

A bonded indebtedness of \$4,500,00.00 for the acquisition of lands, dam site, reservoir, reservoir site, rights of way, pipe lines, conduits and water filtering plant for a dam, and the acquisition, construction and completion of a dam at El Capitan Dam Site No. 2, on the San Diego River, in the County of San Diego, bearing interest at the rate of 5% per annum. That the total amount of said bonded indebtedness outstanding at this date is \$4,275,000.00.

A bonded indebtedness of \$100,000.00 for the construction of a trunk line sewer in East San Diego, in The City of San Diego, bearing interest at the rate of 6% per annum. That the total amount of said bonded indebtedness outstanding at this date is \$87,500.00.

A bonded indebtedness of \$500,000.00 for the acquisition of an option to purchase the San Dieguito Water System, located in the County of San Diego, State of California, bearing interest at the rate of 4-1/2% per annum. That the total amount of said bonded indebtedness outstanding at this date is \$475,000.00.

A bonded indebtedness of \$2,000,000.00 for the acquisition, construction and completion of two masonry dams, one at the Sutherland Damsite on the Santa Ysabel Creek, in the County of San Diego, State of California, and the other at the San Vicente Damsite, on the San Vicente Creek, a tributary of the San Diego River, in said County and State, together with the acquisition of lands, reservoirs, reservoir sites, water rights, water-bearing lands, rights of way, and water pumping plants for dams and reservoirs, and the acquisition, construction and completion of pipe lines and conduits connecting said Sutherland Dam and Reservoir with the San Vicente Dam and Reservoir, and a pipe line and conduit from said San Vicente Reservoir to a connection with the City's distributing water mains to be located at Lakeside, in said County and State. That the total amount of said bonded indebtedness outstanding at this date is \$2,000,000.00.

That the total amount of the bonded indebtedness authorized and incurred by said The City of San Diego is \$23,276,474.83.

That the total amount of said bonded indebtedness outstanding at this date is \$17,868,549.83.

Section 2. For the purposes of this election, the territory hereinbefore described shall be referred to and designated as La Mesa Heights.

Section 3. Said election shall be held in the district hereinbefore described and referred to herein as La Mesa Heights on the 12th day of April, 1927, and the said election shall be conducted as in this ordinance, and under and in conformity with an Act of the Legislature of the State of California, entitled, "An Act to provide for the alteration of the boundaries of and for the annexation of territory to municipal corporations, for the incorporation of such annexed territory in and as a part thereof, and for the districting, government and municipal control of such annexed territory," approved June 11, 1913, and amendments thereof, and in accordance with the laws of the State of California provided.

Section 4. The ballot provided at said election shall be so printed as to state the proposition set out in Section One of this ordinance, in manner and form following:

"Shall La Mesa Heights be annexed to The City of San Diego, and the property therein be, after such annexation, subject to taxation equally with the property within said City, to pay the following outstanding bonded indebtedness:

	· .	
Improvement or		anding Maximum
improvements for		ate of rate of
which said indebt-		publi- interest
edness was incurred.		on of pa ya ble
	curred notic	J⊖ •
·		
		500 00 · · · · /04
Refunding,		,500.00 4-1/2%
Water,	•	,000.00 4-1/2%
Fire Improvement,	37,000.00 14	,000.00 4-1/2%
Sewer Extension,	140,000.00 59	,500.00 4-1/2%
Water Improvement,	199,000.00 84	,575.00 4-1/2%
B Street Conduit,	75,000.00 35	625.00 4-1/2%
30th Street Main,		,650.00 4-1/2%
Water Extension,		,608.55 4-1/2%
Water Enlargement & Extensions, /		,391.45 4-1/2%
÷		,933.71 4-1/2%
Reservoir, Devlamment and Deed		4 - 1/2%
Boulevard and Road,		
Concrete Culvert,	•	
Fire Department,		,000.00 4-1/2%
Sewer Improvement,	•	,394.54 4-1/2%
Tlananca Haighta Sewer	12 834 58 3	334.58 4-1/2%

1 101 01100 110 10100 00 100 J	· - · · · · · · · · · · · · · · · ·	-		, i i i i i i i i i i i i i i i i i i i	
La Jolla Sewer,	34,112.00	15,112.00	4-1/2%		
Water Addition,	340,000.00	197,000.00	4-1/2%		
North Park Sewer,	92,500.00	52,500.00	4-1/2%	· .	
Switzer Canyon Sewer,	26,000.00	15,600.00	4-1/2%		
West Side Sewer,	74,500.0 0	42,500.00	4-1/2%		
Park Improvement,	1,000,000.00	600,000.00	4-1/2%		
Harbor Improvement, 1912,	1,000,000.00	627,000.00	4-1/2%		
Fire Department,	80,000.00	50,000.00	4-1/2%		
North & East Sewer Extensions,	120,000.00	75,000.00	4-1/2%		
Street Improvement,	54,000.00	33,375.00	4-1/2%		
Water Extension, 1913,	340,000.00	213,500.00	4-1/2%		
Playgrounds Purchase,	75,000.00	46,875.00	4-1/2%		
Municipal Improvement (Comfort Station)	10,000.00	3,000,00	4-1/2%		
Water Improvement, 1913,	2,500,000.00	1,625,000.00	4-1/2%		
Water Deveopment,	275,000.00	185,625.00	4-1/2%		i i i
Park Improvement, No. 2,	850,000.00	573,750.00	5%		
Water Conservation,	705,000.00	4 9 3,500.00	5%		
Water Improvement,	1,500,000.00	1,050,000.00	4-1/2%		
Harbor Improvement, 1914,	400,000.00	280,000.00	5%		
Dulzura Conduit,	100,000.00	75,000.00	5%		
Lower Otay Dam,	682,200.00	524,700.00	5%		
Barrett Dam,	1,000,000.00	850,000.00	5%		
Otay Pipe Line & Distributing System,	200,000.00	170,000.00	5% 5%		
Tide Street Improvement,	80,000.00	68,000.00	5%	· .	
San Diego Pier,	250,000.00	212,500.00	5%		
Barrett Dam Completion,	500,000.00	437,500.00	5% 5%		
Imperial Avenue Improvement,	70,000.00	55,000.00	5%		
Balboa Park Boulevard,	30,000.00	21,000.00	5%		
Stand Pipe and Mains,	325,000.00	298,000.00	5%		
Municipal Pier No. 2,	495,500.00	458,000.00	5% 5%		· · · · ·
Bonita Pipe Line,	400,000.00	370,000.00	5%		• •
Tour of the Manual	•	-	-		

250,000.00 Harbor Bulkhead, 234,000.00 5% 213,000.00 5% South Warehouse, 225,000.00 El Capitan Dam, 4,275,000.005 5% 4,500,000.00 6% Trunk Line Sewer, 87,500.00 100,000.00 San Dieguito Water, 4-1/2% 500,000.00 475,000.00 2,000,000.00 2,000,000.00 Sutherland Dam, 4 - 1/2%Total bonded indebtedness of The City of San Diego authorized and incurred being \$23,276,474.83. Total bonded indebtedness of The City of San Diego being \$17,868,549.83. YES "Shall La Mesa Heights be annexed to The City of San Diego, and the property therein be, after such annexation, subject to taxation equally with the property within said City, to-pay the following outstanding bonded indebtedness: Improvement or Amount of Outstanding Maximum at date of . garate of improvements bonded infor which said debtedfirst publiinterest cation of indebtedness ness inpayable was incurred. curred. notice. $\begin{array}{r} 4-1/2\% \\ 4-1/2\% \\ 4-1/2\% \\ 4-1/2\% \end{array}$ 260,000.00 71,500.00 Refunding, 226,000.00 Water, 600,000.00 Fire Improvement, 37,000.00 14,000.00 4-1/2% 4-1/2% 140,000.00 59,500.00 Sewer Extension, 199,000.00 Water Improvement, 84,575.00 4-1/2% B Street Conduit, 75,000.00 35,625.00 30th Street Main, 4 - 1/2%54,000.00 25,650.00 Water Extension, 59,108.55 30,608.55 4 - 1/2%4-1/2% 4-1/2% Water Enlargement & Extensions, 265,891.45 133,391.45 Reservoir, 151,933.71 ~75,933.71 Boulevard and Road, 70,000.00 32,000.00 4-1/2% 50,000.00 Concrete Culvert, 21,500.00 4-1/2%65,000.00 27,000.00 Fire Department, 4-1/2% Sewer Improvement, 52,894.54 24,394.54 4 - 1/2%3,334.58 4-1/2% 4-1/2% Florence Heights Sewer; 12,834.58 La Jolla **S**ewer 34,112.00 15,112.00 197,000.00 340,000.00 4-1/2% Water Addition, 52,500.00 92,500.00 4 - 1/2%North Park Sewer, 4-1/2% Switzer Canyon Sewer, _26,000.00 15,600.00 4-1/2% 74,500.00 42,500.00 West Side Sewer, Park Improvement, 1,000,000.00 600,000.00 4-1/2% 4-1/2% Harbor Improvement, 1912, 1,000,000.00 627,000.00 4-1/2% 80,000.00 50,000.00 Fire Department, 4-1/2% North & East Sewer Extensions, 120,000.00 75,000.00 ł 4-1/2% Street Improvement, 54,000.00 33,375.00 340,000.00 213,500.00 4-1/2% Water Extension, 1913, 4-1/2% **75,000.00** h 46,875.00 Playgrounds Purchase, Municipal Improvement (Comfort Station) 4-1/2% 10,000.00 3,000.00 4-1/2% 2,500,000.00 Water Improvement, 1913, 1,625,000.00 275,000.00 185,625.00 4-1/2% Water Development, 5% 5% 850,000.00 573,750.00 Park Improvement No. 2, 705,000.000 493,500.00 Water Conservation, 1,050,000.00 280,000.00 / 2% 1,500,000.00 4-1 Water Improvement, Harbor Improvement, 1914, 5% 400,000.00 5% Dulzura Conduit, 100,000.00 75,000.00 5% 682**,**200.00 -524,700.00 Lower Otay Dam, 55555 1,000,000.00 850,000.00 Barrett Dam, Otay Pipe Line & Distributing System, 200,000.00 170,000.00 80,000.00 . 68,000100 Tide Street Improvement, 250,000.00 -212,500.00 San Diego Pier; 5% Barrett Dam Completion, 500,000.00 437,500.00

Imperial Avenue Improvement,	70,000.00	55,000.00	5%	
Balboa Park Boulevard,	30,000.00	21,000.00	5%	
Stand Pipe and Mains,	325,000.00	298,000.00	5%	
Municipal Pier No. 2,	495,500.00	458,000.00	5%	
Bonita Pipe Line,	400,000.00	370,000.00	5%	•
Harbor Bulkhead,	250,000.00	234,000.00	5% 5%	
South Warehouse,	225,000.00	213,000.00	5%	
El Capitan Dam,	4,500,000.00	4,275,000.00	5%	
Trunk Line Sewer,	100,000.00	87,500.00	6%	
San Dieguito Water,	500,000.00	475,000.00	4 - 1/2%	
Sutherland Dam,	2,000,000.00	2,000,000.00	4-1/2%	
Total bonded indebtedness	of The City of San	Diego authorized	and incurred	being
\$23,276,474.83.				

Total outstanding bonded indebtedness of The City of San Diego being \$17,868,549.83.

-		<u>.</u>	
•		•	• •
•		•	•
•	NO	•	•
•	no	•	•
		•	 •

255

In addition to the directions which the General Law of the State requires to be printed on the ballot, it shall contain the following directions to the voter: "If you desire to vote in favor of the annexation of La Mesa

Heights to The City of San Diego, stamp a cross (X) in the voting square at the right of and opposite the word 'Yes,' which is in the square at the right of the first proposition. If you desire to vote against such annexation, stamp a cross (X) in the voting square at the right of and opposite the word 'No,' which is in the square at the right of the second proposition."

In respects not provided for in this ordinance, the ballot to be used at said election, as to its form, shall conform to the propovisions of the General Law of the State of California touching municipal elections, and in accordance with the Act of the Legislature of the State of California of 1913, entitled, "An Act to provide for the alteration of the boundaries of and for the annexation of territory to municipal corporations, for the incorporation of such annexed territory in and as a part thereof, and for the districting, government and municipal control of such annexed territory," approved June 11, 1913, in effect August 10, 1913, and the acts amendatory thereof and supplemental thereto.

Section 5. Electors voting at said election shall indicate their choise on said proposition by stamping a cross (X) in the voting square at the right of the word "Yes," or in the voting square at the right of the word "No."

If an elector shall have stamped a cross (X) in the voting square after the printed word "Yes," the vote of such elector shall be counted in favor of the annexation of the territory referred to in such proposition to The City of San Diego; and if an elector shall have stamped a cross (X) in the voting square after the printed word "No," the vote of such elector shall be counted against such annexation.

Section 6. For the purpose of this said election, the election precinct of said La Mesa Heights is hereby bounded and defined as follows:

Beginning at the intersection of the easterly boundary line of The City of San Diego with the north line of Section 23, Township 16 South, Range 2 West, S. B. M., said point being also on the easterly line of Reservoir Drive; thence east along the east line of said Section 23, and the north line of Section 24, Township 16, South, Range 2 West, S. B. M., to an intersection with the northerly line of Alvarado Avenue; thence easterly along said northerly line of Alvarado Avenue to an intersection with the westerly boundary line of the City of La Lesa; thence southerly, westerly, southerly, westerly and southerly along the westerly and northerly boundary lines of said City of La Mesa to the southeast corner of Lot 20 of Partition of Rancho Mission of San Diego, according to map thereof made under decree of Superior Court Case No. 348, filed in the office of the County Clerk of San Diego County, California; thence west along the south line of said Lot 20 to the southwest corner thereof; thence north along the west line of said Lot 20 to an intersection with the southerly line of Chollas Road; thence westerly along the southerly line of Chollas Road to an intersection with the easterly boundary line of The City of San Diego; thence northerly, easterly and northerly along the easterly and easterly boundary line of the City of San Diego to the point or place of beginning.

The polling place and officers of said election in said precinct are as follows: Polling Place: La Mesa Heights Elementary School Inspector: Elenor L. Mannen

Judges: C. Mary Ballantine, Maude M. Haughawout

Section 7. The City Clerk of The City of San Diego is hereby directed to procure and have printed the requisite number of ballots and other printed matter, and to procure whatever supplies may be necessary for use in said Special Election as may be required by law; and there is hereby appropriated out of the Special Election Fund the sum of Three Hundred Fifty and no/100 Dollars (\$350.00) to meet the expenditures authorized to be made by said Clerk, and the other expenses incidental to said election.

Section 8. The City Clerk of said City is hereby directed to cause a notice of this election to the qualified voters of said La Mesa Heights above described, to be publighed at least once a week for a period of four (4) successive weeks next preceding the date of said election, after this ordinance goes into effect, such publication to be made in The Chula Vista Star , a newspaper of general circulation published in the County of San Diego, outside of The City of San Diego.

Section 9. This ordinance shall take effect and be in force on the thirty-first day from and after its passage and approval.

AUDITOR'S CERTIFICATE. I HEREBY CERTIFY that the appropriation made, or indebtedness incurred, by reason of the provisions of the annexed ordinance, can be made or incurred without the violation of any of the provisions of the Charter of the City of San Diego, California.

Dated 2-14 1927

H. L. MOODY

Auditor of the City of San Diego, California. Passed and adopted by the Common Council of the City of San Diego, California, this 14th day of February, 1927, by the following vote, to-wit: AYES---Councilmen Bruschi, Heilbron, Held, Maire and Stewart NOES---None ABSENT-None and signed in open session thereof by the President of said Common Council, this 14th day of February 1927.

L. C. MAIRE

President Pro Tempore of the Common Council of the City of San Diego, California.

I HEREBY CERTIFY that the foregoing ordinance was by a two-thirds vote of all the members of the said Common Council, present, put on its final passage at its first reading, this 14th day of February 1927.

ALLEN H. WRIGHT City Clerk of the City of San Diego, California, and Ex-Officio Clerk of the Common Council of the said City of San Diego (SEAL) I HEREBY APPROVE the foregoing ordinance this 14th day of February 1927. (SEAL) Attest: ALLEN H. WRIGHT Mayor Pro Tempore of the City of San Diego, California City Clerk of the City of San Diego, California. By FRED W. SICK, Deputy.

ORDINANCE NO. 10914

AN ORDINANCE APPROPRIATING THE SUM OF \$160.00 FROM THE WATER DEPRECIATION FUND FOR THE PURPOSE OF REPLACING DEPRECIATED WATER SERVICES IN PORTION OF SANTA MONICA

AVENUE.

BE IT ORDAINED, By the Common Council of The City of San Diego, as follows: Section 1. That the sum of One Hundred Sixty Dollars (\$160.00), or so much thereof as may be necessary, be, and the same is hereby set aside and appropriated out of the Water Depreciation Fund for the purpose only and exclusively of replacing depreciated water services in Santa Monica Avenue, between Bacon Street and Abbott Street, in the City of San Diego.

Section 2. This ordinance shall take effect and be in force on the thirty-first day from and after its passage and approval.

AUDITOR'S CERTIFICATE. I HEREBY CERTIFY that the nomination made, or indebtedness incurred, by reason of the provisions of the annexed ordinance, can be made or incurred without the violation of any of the provisions of the Charter of the City of San Diego, California.

Dated 2-14 1927

H. L. MOODY

Auditor of the City of San Diego, California.

Passed and adopted by the Common Council of the City of San Diego, California, this 14th day of February 1927, by the following vote, to-wit:

AYES---Councilmen Bruschi, Heilbron, Held, Maire and Stewart NOES---None ABSENT-None and signed in open session thereof by the President of said Common Council, this 14th day of February 1927. L. C. MAIRE President Pro Tempore of the Common Council of the City of San Diego, California. I HEREBY CERTIFY that the foregoing ordinance was by a two-thirds vote of all the members of the said Common Council, present, put on its final passage at its first reading, this 14th day of February 1927. ALLEN H. WRIGHT City Clerk of the City of San Diego, California, and Ex-Officio Clerk of the Common Council of the said City of San Diego. (SEAL) By FRED W. SICK, Deputy. I HEREBY APPROVE the foregoing ordinance this 14th day of February 1927. (SEAL) ATTEST: L. C. MAIRE ALLEN H. WRIGHT Mayor Pro Tempore of the City of San Diego, California City Clerk of the City of San Diego, California. By FRED W. SICK, Deputy. ORDINANCE NO. 10915 AN ORDINANCE AUTHORIZING A MAJORITY OF THE MEMBERS OF THE COMMON COUNCIL OF THE CITY OF SAN DIEGO TO ENTER INTO A LEASE WITH THE UNITED STATES GOVERNMENT, OF CERTAIN PUEBLO LANDS OF SAID CITY. BE IT ORDAINED By the Common Council of The City of San Diego, as follows: Section 1. That a majority of the members of the Common Council of The City of San Diego are hereby authorized and empowered to enter into a lease with the United States Government for the leasing to said United States Government of Pueblo Lot 1316 of the Pueblo Lands of The City of San Diego. Section 2. That said lease shall provide for a yearly rental of one hundred dollars (\$100.00), and said lease shall extend over a period of fifteen years, beginning on the 18th day of March, 1927, and ending on the 18th day of March, 1942. Section 3. That the property hereby leased shall be maintained and used as a Cavalry Post. Section 4. This ordinance shall take effect and be in force on the thirty-first day from and after its passage and approval. Passed and adopted by the Common Council of the City of San Diego, California, this 14th day of February 1927, by the following vote, to-wit: AYES---Councilmen Bruschi, Heilbron, Held, Maire and Stewart NOES---None ABSENT-None and signed in open session thereof by the President of said Common Council, this 14th day of February 1927. L. C. MAIRE President Pro Tempore of the Common Council of the. City of San Diego, California. I HEREBY CERTIFY that the foregoing ordinance was by a two-thirds vote of all the members of the said Common Council, present, put on its final passage at its first reading, this 14th day of February 1927. ALLEN H. WRIGHT City Clerk of the City of San Diego, California, and Ex-Officio Clerk of the Common Council of the said City of San Diego. (SEAL) By FRED W. SICK, Deputy. I HEREBY APPROVE the foregoing ordinance this 14th day of February 1927. (SEAL) Attest: L. C. MAIRE ALLEN H. WRIGHT Mayor Pro Tempore of the City of San Diego, California City Clerk of the City of San Diego, California. By FRED W. SICK, Deputy.

ORDINANCE NO. 10916

AN ORDINANCE ESTABLISHING THE GRADE OF THE FOLLOWING STREETS

IN THE CITY OF SAN DIEGO, CALIFORNIA, TO-WIT:

1. 55TH STREET, between the south line of Adams Avenue and a line drawn parallel

to and distant 200 feet south from the south line of Madison Avenue.

2. SIESTA DRIVE, between the east line of 55th Street and its westerly termination;

3. MADISON AVENUE, between the east line of 55th Street and its westerly termina-

4. CAJON WAY, between the southerly line of Siesta Drive and its southerly termination in Madison Avenue;

BE IT ORDAINED by the Common Council of the City of San Diego, California, as follows:

Section 1. That the grade of 55th Street in the City of San Diego, California, between the south line of Adams Avenue and a line drawn parallel to and distant 200 feet south from the south line of Madison Avenue, be, and the same is hereby established as follows:

At the intersection of the west line of 55th Street and the south line of Adams Avenue establish the grade at 433.00 feet; at the intersection of the east line of 55th Street and the south line of Adams Avenue establish the grade at 433.50 feet; at a point on the east line of 55th Street distant 160 feet south of the south line of Adams Avenue at 434.50 feet; at a point on the west line of 55th Street distant 160 feet south from the south line of Adams Avenue at 434.00 feet; at the intersection of the west line of 55th Street and the northerly line of Siesta Drive at 432.25 feet; at the intersection of the west line of 55th Street and the southerly line of Siesta Drive at 431.50 feet; at the intersection of the east line of 55th Street and the easterly prolongation of the northerly line of Siesta Drive at 432.75 feet; at the intersection of the east line of 55th Street and the easterly prolongation of the southerly line of Siesta Drive at 432.00 feet; at a point on the easterly line of 55th Street distant 140 feet: south of the intersection of the easterly line of 55th Street and the easterly prolongation of the intersection of the south line of 55th Street and the easterly prolongation of the intersection of the south of 55th Street and the easterly line of Siesta Drive at 432.00 feet; at a point on the easterly line of 55th Street distant 140 feet: south of the intersection of the south of 55th Street and the easterly prolongation of the southerly line of Siesta Drive at 430.25 feet; at a point on the west line of 55th Street distant 140 feet south of the south line of Siesta Drive at 429.75 feet;

At the intersection of 55th Street with Madison Avenue; at the northeast corner at 427.00 feet; at the southeast corner at 425.25 feet; at the southwest corner at 424.75 feet; at the northwest corner at 426.50 feet; at a point on the east line of 55th Street distant 50 feet south of the south line of Madison Avenue at 421.95 feet; at a point on the east line of Medican Avenue distant 20 feet south of last named point at 420.7 feet; at a point on the east line of Medican Avenue distant 20 feet south of the last named point at 258

419.65 feet; at the point on the east line of Medicon Avenue distant 20 feet south of the last named point at 418.73 feet; at a point on the east line of Medicin Avenue distant 20 feet south of the last named point at 418.67 feet; at a point on the east line of Medicon 55 Avenue distant 20 feet south of the last named point at 418.76 feet; at a point on the east line of Medicin Avenue distant 20 feet south of the last named point at 419.02 feet; at a point on the east line of Medicon Avenue distant 30 feet south of the last named point at 419.52 feet; at a point on the west line of 55th Street distant 50 feet south of the south line of Madison Avenue at 421.45 feet; at a point on the west line of Medicon Avenue distant 20 feet south of the last named point at 419.52 feet; at a point on the west line of Medicon Avenue distant 20 feet south of the last named point at 420.22 feet; at a point on the west line of Medicon Avenue distant 20 feet south of the last named point at 420.25 feet; at a point on the west line of Medicon Avenue distant 20 feet south of the last named point at 420.25 feet; at a point on the west line of Medicon Avenue distant 20 feet south of the last named point at 420.25 feet; at a point on the west line of Medicon Avenue distant 20 feet south of the last named point at 418.26 feet; at a point on the west line of Medicon Avenue distant 20 feet south of the last named point at 418.17 feet; at a point on the west line of Medicon Avenue distant 20 feet named point at 418.26 feet; at a point on the west line of Medicon Avenue distant 30 feet south of the last named point at 419.02 feet;

55th

Section 2. That the grade of Siesta Drive in the City of San Diego, California, between the west line of 55th Street and its westerly termination, be, and the same is hereby established as follows:

At the intersection of the northerly line of Siesta Drive and the west line of 55th Street establish the grade at 431.75 feet; at the intersection of the southerly line of Siesta Drive and the west line of 55th Street at 431.25 feet; at a point on the northerly line of Siesta Drive distant 65 feet westerly from the west line of 55th Street at 425.90 feet; at a point on the northerly line of Siesta Drive distant 20 feet westerly from the last name point at 424.21 feet; at a point on the northerly line of Siesta Drive distant 20 feet westerly from the last named point at 422.75 feet; at a point on the northerly line of Siesta Drive distant 20 feet westerly from the last named point at 421.52 feet; at a point on the northerly line of Siesta Drive distant 20 feet westerly from the last named point at 420.53 feet; at a point on the northerly line of Siesta Drive distant 20 feet westerly from the last named point at 419.74 feet; at a point on the northerly line of Siesta Drive distant 20 feet westerly from the last named point at 419.20 feet; at a point on the northerly line of Siesta Drive distant 32.14 feet westerly from the last named point at 418.50 feet; at a point on the northerly line of Siesta Drive distant 86.16 feet westerly from the last named point at 417.50 feet; at a point on the northerly line of Siesta Drive distant 84.50 feet westerly from the last named point at 416.29 feet; at a point on the northerly line of Siesta Drive distant 20 feet westerly from the last named point at 415.89 feet; at a point on the northerly line of Siesta Drive distant 20 feet westerly from the last named point at 415.27 feet; at a point on the westerly line of Siesta Drive distant 56.55 feet from the last named point at 413.19 feet; at a point on the northwesterly line of Siesta Drive distant 20 feet southwesterly from the last named point at 412.57 feet; at a point on the northwesterly line of Siesta Drive digtant 20 feet southwesterly from the last named point at 412.15 feet; at a point on the north westerly line of Siesta Drive distant 20 feet southwesterly from the last named point at 411,94 feet; at a point on the westerly line of Siesta Drive distant 20 feet southwesterly from the last named point at 411.94 feet; at a point on the southwesterly line of Siesta Drive distant 20 feet southeasterly from the last named point at 412.14 feet; at a point on the southwesterly line of Siesta Drive distant 20 feet southeasterly from the last named point at 412.56 feet; at a point on the southeasterly line of Siesta Drive distant 104.50 feet southwesterly from the intersection of the southerly line of Siesta Drive and the west line of Cajon Way at 416.50 feet; at the intersection of the southerly line of Siesta Drive and the westerly line of Cajon Way at 418.00 feet; at the intersection of the southerly line of Siesta Drive and the easterly line of Cajon Way at 419.00 feet; at a point on the southerly line of Siesta Drive distant 17.22 feet easterly from the intersection of the southerly line of Siesta Drive and the easterly line of Cajon Way at 419.34 feet; at a point on the southerly line of Siesta Drive distant 20 feet easterly from the last named point at 419.83 feet; at a point on the southerly line of Siesta Drive distant 20 feet easterly from the last named point at 420.55 feet; at a point on the southerly line of Siesta Drive distant 20 feet easterly from the last named point at 421.50 feet; at a point on the southerly line of Siesta Drive distant 20 feet easterly from the last named point at 422.67 feet; at a point on the southerly line of Siesta Drive distant 20 feet easterly from the last named point at 424.06 feet; at a point on the southerly line of Siesta Drive distant 20 feet easterly from the last named point at 425.66 feet;

Section 3. That the grade of Madison Avenue in the City of San Diego, California, between the east line of 55th Street and its westerly termination, be, and the same is hereby established as follows:

At the intersection of Madison Avenue with 55th Street; at the northeast corner establish the grade at 427.00 feet; at the southeast corner at 426.25 feet; at the southwest corner at 424.75 feet; at the northwest corner at 425.50 feet;

At the intersection of the northwesterly line of Madison Avenue and the easterly line

or cajon way at 418.50 reet;

At a point on the southeasterly line of Madison Avenue distant 109.94 feet southwesterly from the intersection of the southeasterly line of Madison Avenue and the west line of Madison Avenue at 420.00 feet; at a point on the southeasterly line of Madison Avenue dis tant 40 feet southwesterly from the last named point at 418.70 feet; at a point on the south easterly line of Madison Avenue distant 40 feet southwesterly from the last named point at 418.00 feet; at a point on the southwesterly line of Madison Avenue distant 135.01 feet southwesterly from the last named point at 416.50 feet; at a point on the westerly line of Madison Avenue, said point being on the westerly line of Cajon Way, distant 83.39 feet northerly from the last named point at 416.80 feet;

Section 5. That the grade of Cajon Way, in the City of San Diego, California, between the southerly line of Siesta Drive and its southerly termination in Madison Avenue, be, and the same is hereby established as follows:

At the intersection of the westerly line of Cajon Way and the southerly line of Siesta Drive at 418.00 feet; at the intersection of the easterly line of Cajon Way and the southerly line of Siesta Drive at 419.00 feet; at a point on the westerly line of Cajon Way distant 32.47 feet southerly from the intersection of the northeasterly prolongation of the southeasterly line of Siesta Drive and the northerly prolongation of the westerly line of Cajon Way at 418.30 feet; at a point on the westerly line of Cajon Way, "said point being also the termination of the westerly line of Madison Avenue," distant 258.08 feet southerly from the last named point at 416.80 feet; at a point on the easterly line of Cajon Way distant 266.27 feet southerly from the intersection of the southerly line of Siesta Drive and the easterly line of Cajon Way at 417.60 feet; at a point on the northeasterly line of Cajon Way distant 26.51 feet southeasterly from the last named point at 417.80 feet; at a point on the northeasterly line of Cajon Way, "said point being also the termination of Madison Avenue", distant 26.50 feet southeasterly from the last named point at 418.50 feet.

Section 5. And the grade of said streets between the points hereinbefore mentioned shall have a uniform ascent and descent; all of said grade elevations to be above the datum line of levels as fixed by Ordinance No. 3950 of the Ordinances of said City.

Section 6. This Ordinance to take effect and be in force immediately upon its passage and approval.

Passed and adopted by the Common Council of the City of San Diego, California, this 14th day of February 1927, by the following vote, to-wit: AYES --- Councilmen Bruschi, Heilbron, Held, Maire and Stewart NOES---None ABSENT-None and signed in open session thereof by the President of said Common Council, this 14th day of February 1927. L. C. MAIRE President of the Common Council of the City of San Diego, California. I HEREBY CERTIFY that the foregoing ordinance was by a two-thirds vote of all the members of the said Common Council, present, put on its final passage at its first reading, this 14th day of February 1927. ALLEN H. WRIGHT City Clerk of the City of San Diego, California, and Ex-Officio Clerk of the Common Council of the said City of San Diego. (SEAL) By FRED W. SICK, Deputy. I HEREBY APPROVE the foregoing ordinance this 14th day of February 1927. (SEAL) ATTEST: L. C. MAIRE PRO TEMPORE ALLEN H. WRIGHT Mayor, of the City of San Diego, California. City Clerk of the City of San Diego, California. By FRED W. SICK, Deputy. ORDINANCE NO. 10917 AN ORDINANCE ESTABLISHING THE GRADES OF THE FOLLOWING STREETS IN THE CITY OF SAN DIEGO, CALIFORNIA. 1. SUTHERLAND STREET BETWEEN A LINE DRAWN PARALLEL TO AND DISTANT 13 FEET NORTH-EASTERLY FROM THE NORTHEASTERLY LINE OF WEST ATLANTIC STREET AND A LINE DRAWN PARALLEL TO AND DISTANT 13 SOUTHWESTERLY FROM THE SOUTHWESTERLY LINE OF WEST ATLANTIC STREET. from the northe northe street between a line DRAWN PARALLEL TO AND DISTANT 13 FEET NORTHEASTER-LY_LINE OF WEST ATLANTIC STREET AND A LINE DRAWN PARALLEL TO AND DISTANT 13 FEET SOUTHWESTER LY FROM THE SOUTHWESTERLY LINE OF WEST ATLANTIC STREET. 3. ESTUDILLO STREET BETWEEN A LINE DRAWN PARALLEL TO AND DISTANT 13 FEET NORTHEAST erly FROM THE NORTHEASTERLY LINE OF WEST ATLANTIC STREET AND A LINE DRAWN PARALLEL TO AND DIS TANT 13 FEET SOUTHWESTERLY FROM THE SOUTHWESTERLY LINE OF WEST ATLANTIC STREET. 4. WRIGHT STREET BETWEEN A LINE DRAWN PARALLEL TO AND DISTANT 13 FEET NORTHEASTER LY FROM THE NORTHEASTERLY LINE OF WEST ATLANTIC STREET AND A LINE DRAWN PARALLEL TO AND DIS-TANT 13 FEET SOUTHWESTERLY FROM THE SOUTHWESTERLY LINE OF WEST ATLANTIC STREET. 5. BANDINI STREET BETWEEN A LINE DRAWN PARALLEL TO AND DISTANT 13 FEET NORTHEAST-ERLY FROM THE NORTHEASTERLY LINE OF WEST ATLANTIC STREET AND A LINE DRAWN PARALLEL TO AND DIS-TANT 13 FEET SOUTHWESTERLY FROM THE SOUTHWESTERLY LINE OF WEST ATLANTIC STREET. COUTS STREET BETWEEN A LINE DRAWN PARALLEL TO AND DISTANT 13 FEET NORTHEASTERLY 6. FROM THE NORTHEASTERLY LINE OF WEST ATLANTIC STREET AND A LINE DRAWN PARALLEL TO AND DISTANT 13 FEET SOUTHWESTERLY FROM THE SOUTHWESTERLY LINE OF WEST ATLANTIC STREET. BE IT ORDAINED by the Common Council, of the City of San Diego, California, as follows: Section 1. That the grade of Sutherland Street in the City of San Diego, California. between a line drawn parallel to and distant 13 feet northeasterly from the northeasterly line of West Atlantic Street and a line drawn parallel to and distant 13 feet southwesterly from the southwesterly line of West Atlantic Street, be and the same is hereby established as follows: At a point on the southeasterly line of Sutherland Street distant 13 feet northeast erly from the northeasterly line of West Atlantic Street establish the grade at 4.75 feet. At the intersection of the southeasterly line of Sutherland Street with the northeasterly line of West Atlantic Street establish the grade at 4.75 feet; at the intersection of the southeasterly line of Sutherland Street and the southwesterly line of West Atlantic Street, at 4.75 feet. At a point on the southeasterly line of Sutherland Street distant 13 feet southwesterly from the southwesterly line of West Atlantic Street establish the grade at 4.75 feet. At a point on the northwesterly line of Sutherland Street distant 13 feet southwesterly from the southwesterly line of West Atlantic Street establish the grade at 4.50 feet. At the intersection of the northwesterly line of Sutherland Street with the southwesterly line of West Atlantic Street establish the grade at 4.50 feet; at the intersection

of the northwesterly line of Sutherland Street with the northeasterly line of West Atlantic Street, at 4.50 feet. At a point on the northwesterly line of Sutherland Street distant 13 feet northeasterly from the northeasterly line of West Atlantic Street establish the grade at 4.50 feet.

259

Section 2. That the grade of Noell Street, in the City of San Diego, California, between a line drawn parallel to and distant 13 feet northeasterly from the northeasterly line lantic Street and a line drawn parallel to and distant 13 feet southwesterly from the southwesterly line of West Atlantic Street, be, and the same is hereby established as follows:

At a point on the southeasterly line of Noell Street distant 13 feet northeasterly from the northeasterly line of West Atlantic Street establish the grade at 3.50 feet.

At the intersection of the southeasterly line of Noell Street with the northeasterly line of West Atlantic Street establish the grade at 3.50 feet; at the intersection of the southeasterly line of Noell Street with the southwesterly line of West Atlantic Street establish the grade at 3.50 feet.

At a point on the southeasterly line of Noell Street distant 13 feet southwesterly from the southwesterly line of West Atlantic Street establish the grade at 3.50 feet.

At a point on the northwesterly line of Noell Street distant 13 feet southwesterly from the southwesterly line of West Atlantic Street establish the grade at 3.50 feet.

At the intersection of the northwesterly line of Noell Street with the southwesterly line of West Atlantic Street establish the grade at 3.5 feet. At the intersection of the northwesterly line of Noell Street with the northeasterly line of West Atlantic Street estab lish the grade at 3.50 feet.

At a point on the northwesterly line of Noell Street distant 13 feet northeasterly from the northeasterly line of West Atlantic Street, establish the grade at 3.50 feet.

Section 3. That the grade of Estudillo Street, in the City of San Diego, California, between a line drawn parallel to and distant 13 feet northeasterly from the northeaster ly line of West Atlantic Street and a line drawn parallel to and distant 13 feet southwester ly from the southwesterly line of West Atlantic Street be, and the same is hereby established as follows:

At a point on the southeasterly line of Estudillo Street distant 13 feet northeast erly from the northeasterly line of West Atlantic Street, establish the grade at 3.95 feet.

At the intersection of the southeasterly line of Estudillo Street with the northeasterly line of West Atlantic Street establish the grade at 3.95 feet; at the intersection of the southeasterly line of Estudillo Street with the southwesterly line of West Atlantic

260

Street establish the grade at 3.95 feet.

At a point on the southeasterly line of Estudillo Street distant 13 feet southwesterly from the southwesterly line of West Atlantic Street, establish the grade at 3.95 feet.

At a point on the northwesterly line of Estudillo Street distant 13 feet southwesterly from the southwesterly line of West Atlantic Street, establish the grade at 3.70 feet. At the intersection of the northwesterly line of Estudillo Street with the southwesterly line of West Atlantic Street establish the grade at 3.70 feet; at the intersection of the northwesterly line of Estudillo Street with the northeasterly line of West Atlantic

Street, at 3.70 feet.

At a point on the northwesterly line of Estudillo Street distant 13 feet northeasterly from the northeasterly line of West Atlantic Street, establish the grade at 3.70 feet.

Section 4. That the grade of Wright Street, in the City of San Diego, California, between a line drawn parallel to and distant 13 feet northeasterly from the northeasterly line of West Atlantic Street and a line drawn parallel to and distant 13 feet southwesterly from the southwesterly line of West Atlantic Street be, and the same is hereby established as follows:

At a point on the southeasterly line of Wright Street distant 13 feet northeasterly from the northeasterly line of West Atlantic Street, establish the grade at 2.80 feet.

At the intersection of the southeasterly line of Wright Street and the northeasterly line of West Atlantic Street, establish the grade at 2.80 feet; at the intersection of the southeasterly line of Wright Street with the southwesterly line of West Atlantic Street, at 2.80 feet.

At a point on the southeasterly line of Wright Street distant 13 feet southwesterly from the southwesterly line of West Atlantic Street, establish the grade at 2.80 feet.

At a point on the northwesterly line of Wright Street distant 13 feet southwesterly from the southwesterly line of West Atlantic Street establish the grade at 2.60 feet. At the intersection of the northwesterly line of Wright Street with the southwest-

erly line of West Atlantic Street establish the grade at 2.60 feet; at the intersection of the northwesterly line of Wright Street with the northeasterly line of West Atlantic Street, at 2.60 feet.

At a point on the northwesterly line of Wright Street distant 13 feet northeasterly from the northeasterly line of West Atlantic Street, establish the grade at 2.60 feet.

Section 5. That the grade of Bandini Street, in the City of San Diego, California, between a line drawn parallel to and distant 13 feet northeasterly from the northeasterly line of West Atlantic Street and a line drawn parallel to and distant 13 feet southwesterly from the southwesterly line of West Atlantic Street, be, and the same is hereby established as follows:

At a point on the southeasterly line of Bandini Street distant 13 feet northeasterly from the northeasterly line of West Atlantic Street, establish the grade at 1.70 feet.

At the intersection of the southeasterly line of Bandini Street with northeasterly line of West Atlantic Street establish the grade at 1.70 feet; at the intersection of the southeasterly line of Bandini Street with the southwesterly line of West Atlantic Street establish the grade at 1.70 feet.

At a point on the southeasterly line of Bandini Street distant 13 feet southwesterly from the southwesterly line of West Atlantic Street establish the grade at 1.70 feet. At a point on the northwesterly line of Bandini Street distant 13 feet southwest-

erly from the southwesterly line of West Atlantic Street, establish the grade at 1.70 feet. At the intersection of the northwesterly line of Bandini Street with the southwest

erly line of West Atlantic Street establish the grade at 1.70 feet; at the intersection of the northwesterly line of Bandini Street with the northeasterly line of West Atlantic Street, at 1.70 feet.

At a point on the northwesterly line of Bandini Street distant 13 feet northeasterly from the northeasterly line of West Atlantic Street, establish the grade at 1.70 feet.

Section 6. That the grade of Couts Street in the City of San Diego, California, between a line drawn parallel to and distant 13 feet northeasterly from the northeasterly line of West Atlantic Street and a line drawn parallel to and distant 13 feet southwesterly from the southwesterly line of West Atlantic Street, be, and the same is hereby established as follows:

At a point on the southeasterly line of Couts Street distant 13 feet northeasterly from the northeasterly line of West Atlantic Street establish the grade at 2.70 feet.

At the intersection of the southeasterly line of Couts Street with the northeasterly line of West Atlantic Street establish the grade at 2.70 feet; at the intersection of the southeasterly line of Couts Street with the southwesterly line of West Atlantic Street, at 2.70 feet.

At a point on the southeasterly line of Couts Street distant 13 feet southwesterly from the southwesterly line of West Atlantic Street, establish the grade at 2.70 feet. At a point on the northwesterly line of Couts Street distant 13 feet southwesterly

from the southwesterly line of West Atlantic Street, establish the grade at 3.00 feet.

At the intersection of the northwesterly line of Couts Street with the southwesterly line of West Atlantic Street establish the grade at 3.00 feet; at the intersection of the northwesterly line of Couts Street with the northeasterly line of West Atlantic Street establish the grade at 3.00 feet.

At a point on the northwesterly line of Couts Street distant 13 feet northeasterly from the northeasterly line of West Atlantic Street, establish the grade at 3.00 feet.

Section 7. And the grades of said streets between the points hereinbefore mentioned shall have a uniform ascent and descent; all of said grade elevations to be above the datum line of levels as fixed by Ordinance No. 3950 of the Ordinances of said City.

Section 8. This Ordinance shall take effect and be in force immediately upon its passage and approval.

Passed and adopted by the Common Council of the City of San Diego, California, this 14th day of February 1927, by the following vote, to-wit:

AYES --- Councilmen Bruschi, Heilbron, Held, Maire and Stewart

NOES---None

ABSENT-None

and signed in open session thereof by the President of said Common Council, this 14th day of February 1927.

L. C. MAIRE

President of the Common Council of the City of San Diego, California.

I HEREBY CERTIFY that the foregoing ordinance was by a two-thirds vote of all the members of the said Common Council, present, put on its final passage at its first reading, this 14th day of February 1927.

ALLEN H. WRIGHT

City Clerk of the City of San Diego, California, and Ex-Officio Clerk of the Common Council of the said City of San Diego. By FRED W. SICK, Deputy.

(SEAL)

I HEREBY APPROVE the foregoing ordinance this 14th day of February 1927. (SEAL) ATTEST: ALLEN H. WRIGHT City Clerk of the City of San Diego, California. By FRED W. SICK, Deputy.

ORDINANCE NO. 10918

AN ORDINANCE A PPROPRIATING THE SUM OF \$9,200.00 FROM THE SUTHERLAND DAM BOND FUND OF THE CITY OF SAN DIEGO FOR THE PURPOSE OF PURCHASING OPTION ON CERTAIN WATER-BEARING LANDS IN THE SAN PASQUAL VALLEY, IN THE COUNTY OF SAN DIEGO, STATE OF CALIFORNIA.

BE IT ORDAINED By the Common Council of The City of San Diego, as follows: Section 1. That the sum of nine thousand, two hundred dollars (\$9,200.00) b

Section 1. That the sum of nine thousand, two hundred dollars (\$9,200.00) be, and the same is hereby set aside and appropriated out of the Sutherland Dam Bond Fund of The City of San Diego, for the purpose only and exclusively of purchasing an option for the term of two years from and after June 1st, 1927, for the purchase of the following described waterbearing lands situated in the San Pasqual Valley in the County of San Diego, State of California, from Lillian P. Judson, Rebecca C. Judson and Bernice Judson, the total purchase price of said lands not to exceed the sum of forty-six thousand dollars (\$46,000.00), to-wit:

The southwest quarter of the southwest quarter of Section 36, Township 12 south, Range 1 West, San Bernardino Meridian, and the south half of the southeast quarter of Section 35, Township 12 south, Range 1 West, San Bernardino Meridian, EXCEPTING a strip forty (40) feet wide along the west side thereof.

Also, commencing at a sycamore tree fourteen (14) inches in diameter, set for the northwest corner of the south half of the northwest quarter of Section 35, Township 12 South Range 1 west, San Bernardino Meridian; thence running east along old fence 1639.3 feet; thence south 0° 31' east 296.1 feet for point of commencement; thence by true course variation 14° 35' east south 0° 51' east 178 feet; thence north 84° 53' east 1020 feet; thence south 0° 37' east 359.2 feet; thence south 85° 39' west 1981 feet; thence north 1° 49' west 455.5 feet; thence north 85° 4' east 665.5 feet; thence north 74° 47' east 315.5 feet to the point of commencement.

Also, the east sixteen (16) acres of south half of the northwest quarter of the southeast quarter of Section 35, Township 12 South, Range 1 west, San Bernardino Meridian.

All of the foregoing lands being in the County of San Diego, California, according to United States Government Survey.

Section 2. That the City Auditor of said City be, and he is hereby authorized and directed to draw his warrant in favor of Lillian P. Judson, Rebecca C. Judson and Bernice Judson for the sum of nine thousand two hundred dollars (\$9,200.00), upon the delivery to the City of a signed agreement giving the City a two-year option to purchase the lands hereinabove described owned by the said Lillian F. Judson, Rebecca C. Judson and Bernice Judson which are riparian to the waters of the San Dieguito River and the Santa Isabel and Black Canyon Creeks; the purchase price of said lands not to exceed the sum of forty-six thousand dollars (\$46,000.00); the said Lillian F. Judson and Bernice Judson to agree in said option agreement upon the payment of said forty-six thousand dollars (\$46,000.00) to deliver to said City a good and sufficient grant deed conveying said land to said City, together with a certificate of title showing the title to be in the grantors at the date of said conveyance.

Section 3. This is an ordinance for the immediate preservation of the public peace, health and safety, and one of urgency, and shall take effect and be in force from and after its passage and approval.

The facts constituting the urgency in this case are that the City is desirous of constructing Sutherland Dam immediately, in order that an additional water supply may be conveyed to The City of San Diego for the use of the inhabitants, and that it is legally necessary in order to protect said City's interests to secure permission for constructing said dam from riparian owners of the waters which will be impounded and diverted by said Sutherland Dam.

AUDITOR'S CERTIFICATE. I HEREBY CERTIFY that the appropriation made, or indebtedness incurred, by reason of the provisions of the annexed ordinance, can be made or incurred without the violation of any of the provisions of the Charter of the City of San Diego, California.

Dated 2-14 1927.

H. L. MOODY

Auditor of the City of San Diego, California. Passed and adopted by the Common Council of the City of San Diego, California, this 14th day of February 1927, by the following vote, to-wit: AYES---Councilmen Bruschi, Heilbron, Held, Maire and Stewart NOES---None ABSENT-None and signed in open session thereof by the President of said Common Council, this 14th day of February 1927. L. C. MAIRE President Pro Tempore of the Common Council of the City of San Diego, California. I HEREBY CERTIFY that the foregoing ordinance was by a two-thirds vote of all the members of the said Common Council, present, put on its final passage at its first reading, 14th day of February 1927. ALLEN H. WRIGHT City Clerk of the City of San Diego, California, and Ex-Officio Clerk of the Common Council of the said City of San Diego By FRED W. SICK, Deputy. (SEAL) I HEREBY APPROVE the foregoing ordinance this 14th day of February 1927. L. C. MAIRE (SEAL) ATTEST: Mayor Pro Tempore of the City of San Diego, California ALLEN H. WRIGHT City Clerk of the City of San Diego, California. By FRED W. SICK, Deputy. ORDINANCE NO. 10919 AN ORDINANCE APPROPRIATING THE SUM OF \$5,000.00 FROM THE SUTHERLAND DAM BOND FUND OF THE CITY OF SAN DIEGO, FOR THE PURPOSE OF DEFRAYING THE EXPENSE OF MAKING STUDY OF THE UNDERGROUND WATERS OF THE SAN PASQUAL VALLEY. BE IT ORDAINED By the Common Council of The City of San Diego, as follows: Section 1. That the sum of five thousand dollars (\$5000.00), or so much thereof as may be necessary, be, and the same is hereby set aside and appropriated out of the Sutherland Dam Bond Fund of The City of San Diego, for the purpose only and exclusively of providing funds with which to make a study of the underground waters of the San Pasqual Valley, in the County of San Diego, State of California; the said sum to include the salaries of engineers,

262the cost of equipment and all necessary supplies, and legal services in connection with the said work. Section 2. This ordinance shall take effect and be in force on the thirty-first day from and after its passage and approval. AUDITOR'S CERTIFICATE. I HEREBY CERTIFY that the appropriation made, or indebtedness incurred, by reason of the provisions of the annexed ordinance, can be made or incurred without the violation of any of the provisions of the Charter of the City of San Diego, California. Dated 2-14 1927. H. L. MOODY Auditor of the City of San Diego, California. Passed and adopted by the Common Council of the City of San Diego, California, this 14th day of February 1927, by the following vote, to-wit: AYES =-- Council Bruschi, Heilbron, Held, Maire and Stewart NOES---None BSENT--None and signed in open session thereof by the President of said Common Council, this 14th day of February 1927. L. C. MAIRE President Pro Tempore of the Common Council of the City of San Diego, California. I HEREBY CERTIFY that the foregoing ordinance was by a two-thirds vote of all the members of the said Common Council, present, put on its final passage at its first reading, this 14th day of February 1927. ALLEN H. WRIGHT City Clerk of the City of San Diego, California, and Ex-Officio Clerk of the Common Council of the said City of San Diego By FRED W. SICK, Deputy. (SEAL) I HEREBY APPROVE the foregoing ordinance this 14th day of February 1927. L. C. MAIRE (SEAL) ATTEST: Mayor Pro Tempore of the City of San Diego, California. ALLEN H. WRIGHT City Clerk of the City of San Diego, California. By FRED W. SICK, Deputy. I HEREBY CERTIFY that the above and foregoing is a full, true and correct copy of Ordinances Nos. 10912, 10913, 10914, 10915, 10916, 10917, 10918 and 10919 of the Ordinances of the City of San Diego, California, as adopted by the Common Council of said City on the 14th day of February 1927 and approved by the Mayor Pros Tempore of said City on the 14th day of February 1927. ALLEN H. WRIGHT City Clerk of the City of San Diego, California. Deputy. ORDINANCE'NO. 10920 AN ORDINANCE AUTHORIZING A MAJORITY OF THE MEMBERS OF 'THE COMMON COUNCIL OF THE CITY OF SAN DIEGO TO ENTER INTO A LEASE WITH FRANCIS NORMAN STEIGERWALD, ADMINISTRATOR OF THE ESTATE OF W. F. STEIGERWALD, DECEASED, FOR CERTAIN PUEBLO LANDS OF THE CITY OF SAN DIEGO. BE IT ORDAINED By the Common Council of The City of San Diego, as follows: Section 1. A majority of the members of the Common Council of The City of San Diego are hereby authorized and empowered to enter into a lease with Francis Norman Steigerwald, as Administrator of the Estate of W. F. Steigerwald, deceased, for the leasing to said Francis Norman Steigerwald of that portion of Pueblo Lot 1311 of the Pueblo Lands of The City of San Diego, particularly described as follows, to-wit: Beginning at a point which bears South 28° 23' 30" West, 167.38 feet from the most Southerly corner of Lot 18, of the Subdivision of a portion of Pueblo Lot 1311, according to the Map thereof on file in the office of the City Engineer of The City of San Diego, California, said Map being file No. 1081-L; thence South 0° 52' 30" West, a distance 75.89 feet to a point; thence South 89° 07' 30" East, a distance of 126.05 feet to a point; thence North 10° 19' East, a distance of 164.61 feet to a point; thence South 61° 24' West. a distance of 175.79 feet to the point of beginning. Section 2. Said lease shall extend over a period from the 1st day of January, 1927, to and including the 31st day of December, 1927. Section 3. Said lease shall provide for a monthly rental of twenty-five dollars (\$25.00), payable in advance on the first day of each month during said term. Section 4. That the property hereby leased shall be used for camping and amusement grounds, and the maintenance thereon of a store and restaurant, and if said land is used for any other purpose than herein specified, or said rent is not paid as specified in said lease, the lease may be terminated. Section 5. This ordinance shall take effect and be in force on the thirty-first day from and after its passage and approval. Passed and adopted by the Common Council of the City of San Diego, California, this 31st day of February 1927, by the following vote, to-wit: AYES --- Councilmen Bruschi, Heilbron, Held, Maire and Stewart NOES---None ABSENT-None and signed in open session thereof by the President of said Common Council, this 21st day of February 1927. L. C. MAIRE President Pro Tempore of the Common Council of the City of San Diego, California. I HEREBY CERTIFY that the foregoing ordinance was by a two-thirds vote of all the members of the said Common Council, present, put on its final passage at its first, reading, this 21st day of February 1927. ALLEN H. WRIGHT City Clerk of the City of San Diego, California, and Ex-Officio Clerk of the Common Council of the said City of San Diego. By FRED W. SICK, Deputy. (SEAL) I HEREBY APPROVE the foregoing ordinance this 21st day of February 1927. L. C. MAIRE (SEAL) ATTEST: Mayor Pro Tempore of the City of San Diego, Calif-ALLEN H. WRIGHT City Clerk of the City of San Diego, ornia. California. By FRED W. SICK, Deputy.

ORDINANCE NO. 10921

AN ORDINANCE APPROPRIATING THE SUM OF \$1750.00 FROM THE

SAN DIEGO HARBOR FUND FOR THE PURPOSE OF CONSTRUCTING A STORM DRAIN AT THE WEST END OF KAIMIA STREET.

BE IT ORDAINED, By the Common Council of The City of San Diego, as follows:

Section 1. That the sum of One Thousand Seven Hundred Fifty Dollars (\$1750.00), or so much thereof as may be necessary, be, and the same is hereby set aside and appropriated out of the San Diego Harbor Fund for the purpose only and exclusively of constructing a storm drain at the west end of Kalmia Street, in the City of San Diego.

Section 2. This ordinance shall take effect and be in force on the thirty-first day from and after its passage and approval.

AUDITOR'S CERTIFICATE. I HEREBY CERTIFY that the appropriation made, or indebtedness incurred, by reason of the provisions of the annexed ordinance, can be made or incurred without the violation of any of the provisions of the Charter of the City of San Diego, California.

H. L. MOODY

263

Auditor of the City of San Diego, California. Passed and adopted by the Common Council of the City of San Diego, California, this 21st day of February 1927, by the following vote, to-wit: AYES---Councilmen Bruschi, Heilbron, Held, Maire and Stewart

NOES---None ABSENT-None

Dated 2-18 1927.

and signed in open session thereof by the President of said Common Council, this 21st day of February 1927.

L. C. MAIRE

President Pro Tempore of the Common Council of the City of San Diego, California.

I HEREBY CERTIFY that the foregoing ordinance was by a two-thirds vote of all the members of the said Common Council, present, put on its final passage at its first reading, this 21st day of February 1927.

ALLEN H. WRIGHT

City Clerk of the City of San Diego, California, and Ex-Officio Clerk of the Common Council of the said City of San Diego. By FRED W. SICK, Deputy.

(SEAL)

I HEREBY APPROVE the foregoing ordinance this 21st day of February 1927.

L. C. MAIRE

(SEAL) ATTEST: Mayor Pro Tempore of the City of San Diego, California. ALLEN H. WRIGHT City Clerk of the City of San Diego, California. By FRED W. SICK, Deputy.

> ORDINANCE NO. 10922 AN ORDINANCE AUTHORIZING THE PURCHASE IN THE OPEN MARKET,

WITHOUT ADVERTISING FOR BIDS, OF ONE DODGE BROTHERS SCREEN

COMMERCIAL AUTOMOBILE, AND APPROPRIATING THE SUM OF \$1065.00

FROM THE SUTHERLAND DAM BOND FUND IN PAYMENT THEREOF.

BE IT ORDAINED BY the Common Council of The City of San Diego, as follows; Section 1. That the Superintendent of the Purchasing Department of The City of San Diego be, and he is hereby authorized and directed to purchase in the open market without advertising for bids, one (1) Dodge Brothers Screen Commercial Automobile, Body Model No. 562, for the use of the Operating Department in connection with the Sutherland Dam construction work.

Section 2. That the sum of one thousand sixty-five dollars (\$1065.00), or so much thereof as may be necessary, be, and the same is hereby set aside and appropriated out of the Sutherland Bond Fund of The City of San Diego, for the purpose only and exclusively of purchasing the automobile hereinabove described.

Section 3. This ordinance shall take effect and be in force on the thirty-first day from and after its passage and approval.

AUDITOR'S CERTIFICATE. I HEREBY CERTIFY that the appropriation made, or indebtedness incurred, by reason of the provisions of the annexed ordinance, can be made or incurred without the violation of any of the provisions of the Charter of The City of San Diego, California.

Dated 2-19 1927.

H. L. MOODY

Auditor of the City of San Diego, California. Passed and adopted by the Common Council of the City of San Diego, California, this 21st day of February 1927, by the following vote, to-wit: AYES---Councilmen Bruschi, Heilbron, Held, Maire and Stewart

	Allo - Councilmon Diaconi, activiti, activ, activ and broad t	
:	NOESNone	
	ABSENT-None	
	and signed in open session thereof by the President of said Common Council, this 21st day of	
	February 1927.	
	L. C. MAIRE	. ~
	President Pro Tempore of the Common Council of the	
	City of San Diego, California.	
	I HEREBY CERTIFY that the foregoing ordinance was by a two-thirds vote of all the	
	members of the said Common Council, present, put on its final passage at its first reading,	
	this 21st day of February 1927.	
	ALLEN H. WRIGHT	
	City Clerk of the City of San Diego, California, and Ex-Offi-	
	City Clerk of the City of San Diego, California, and Ex-Citt	
	cio Clerk of the Common Council of the said City of San Diego.	
	(SEAL) By FRED W. SICK, Deputy.	
-,	I HEREBY APPROVE the foregoing ordinance this 21st day of February, 1927.	
	(SEAL) ATTEST: L. C. MAIRE	
	ALLEN H. WRIGHT Mayor Pro Tempore of the City of San Diego, Californi	.a.
	City Clerk of the City of San Diego, California.	
	By FRED W. SICK, Deputy.	
	ORDINANCE NO. 10923	
	AN ORDINANCE APPROPRIATING THE SUM OF \$800.00 FROM THE RE-	
	SERVE FUND IN PAYMENT OF SERVICES OF A. P. DAVIS, CONSULT-	
	ING ENGINEER, FOR THE MONTHS OF DECEMBER, 1926, AND JANUARY,	
	1927.	
	BE IT ORDAINED By the Common Council of The City of San Diego, as follows:	
	Section 1. That the sum of eight hundred dollars (\$800.00) be, and the same is	
	Section 1. That the sum of eight hundred dollars (pool.oo, be, and the same is	
	hereby set aside and appropriated out of the Reserve Fund of The City of San Diego, in pay-	
	ment of services rendered by A. P. Davis, Consulting Entineer, in connection with the Suther	
	land-San Vicente Water Development Projects, during the months of December, 1926, and Januar	,
	1927.	

Section 2. This is an ordinance for the immediate preservation of the public peace, health and safety, and one of urgency, and shall take effect and be in force from and after its passage and approval. AUDITOR'S CERTIFICATE. I HEREBY CERTIFY that the appropriation made, or indebtedness incurred, by reason of the provisions of the annexed ordinance, can be made or incurred without the violation of any of the provisions of the Charter of the City of San Diego, California. Dated 2-19 1927 H. L. MOODY Auditor of the City of San Diego, California. Passed and adopted by the Common Council of the City of San Diego, California, this 21st day of February 1927, by the following vote, to-wit: AYES --- Councilmen Bruschi, Heilbron, Held, Maire and Stewart NOES---None ABSENT-None and signed in open session thereof by the President of said Common Council, this 21st day of February 1927. L. C. MAIRE President Pro Tempore of the Common Council of the City of San Diego, California. I HEREBY CERTIFY that the foregoing ordinance was by a two-thirds vote of all the members of the said Common Council, present, put on its final passage at its first reading, this 21st day of February 1927. ALLEN H. WRIGHT City Clerk of the City of San Diego, California, and Ex-Officio Clerk of the Common Council of the said City of San Diego. (SEAL) By FRED W. SICK, Deputy. I HEREBY APPROVE the foregoing ordinance this 21st day of February 1927. (SEAL) ATTEST: L. C. MAIRE Mayor Pro Tempore of the City of San Diego, California ALLEN H. WRIGHT City Clerk of the City of San Diego, California. By FRED W. SICK, Deputy. ORDINANCE NO. 10924 AN ORDINANCE REGULATING INTERIOR AND EXTERIOR PLASTERING: PROVIDING FOR PROPER SUPPORTS AND MATERIALS THEREFOR: PRO-VIDING FOR THE LICENSING OF PLASTER CONTRACTORS: AND PRE-SCRIBING PENALTIES FOR THE VIOLATION OF THIS ORDINANCE WITH-IN THE CITY OF SAN DIEGO, CALIFORNIA. SEE PRINTED COPY ATTACHED ORDINANCE NO. 10925 AN ORDINANCE APPROPRIATING THE SUM OF \$1500.00 FROM THE RESERVE FUND OF THE CITY OF SAN DIEGO, FOR THE PURCHASE AND LAYING OF WATER PIPE FOR LA JOLLA, AND AUTHORIZING THE PURCHASE IN THE OPEN MARKET, WITHOUT ADVERTISING FOR BIDS, OF 2000 FEET OF FOUR-INCH SCREW PIPE. WHEREAS, the public interest and necessity require the purchase and laying of water pipe in order to supply the inhabitants of La Jolla with water, because of the fact that due to the recent floods the water mains furnishing this community with water were wash ed away; and WHEREAS, it is necessary that said pipe be purchased and laid immediately in order to protect the health and safety of the people residing in La Jolla, NOW, THEREFORE, BE IT ORDAINED By the Common Council of The City of San Diego, as follows: Section 1. That the sum of fifteen hundred dollars (\$1500.00), or so much thereof as may be necessary, be, and the same is hereby set aside and appropriated out of the Reserve Fund of The City of San Diego, for the purpose only and exclusively of purchasing and laying 2000 feet of four-inch screw pipe, with fittings and appurtenances. Section 2. That the Superintendent of the Purchasing Department of The City of San Diego be, and he is hereby authorized and directed to purchase in the open market, without advertising for bids, 2000 feet of four-inch screw pipe, with fittings and appurtenances. Section 3. This is an ordinance for the immediate preservation of the public peace, health and safety, and one of urgency, and shall take effect and be in force from and after its passage and approval. AUDITOR'S CERTIFICATE. I HEREBY CERTIFY that the appropriation made, or indebtedness incurred, by reason of the provisions of the annexed ordinance, can be made or incurred

264

without the violation of	of any of the pr	rovisions of t	he Charter of t	he City of San	Diego, Cal-
ifornia.			-		
Dated 2-21 19	27.		H. L. MOODY	÷	•.
				Diego, Califor	
Passed and ad	lopted by the Co	ommon Council (of the City of	San Diego, Cali	fornia,
this 21st day of Februa				0	-
AYESCouncilmen Bruse					
NOESNone		•			
ABSENT-None		•		·	
and signed in open sess	ion thereof by	the President	of said Common	Council, this	21st day of
February 1927.	i on onoroor og		or dara common	oounorry unit	NIDO ARY OI
10010019 1000			L. C. MAIRE		
		President P		he Common Counc	il of the
			Diego, Califor		
T HEREN CER	TIFY that the fo				of all the
members of the said Con					
this 21st day of Februa		iesent, put on	tta iinat pass	age at 103 1113	t Idaulia,
this fist day of rebrue			ALLEN H. WR	TOUM	
		amle of the Cit.			a Pro Officia
				California, an	
(SEAL)	CIO CIEL	rk of the commo		he said City of	Sau Diego.
		ing and in-noa		SICK, Deputy.	
	ROVE the forego:	ing orainance			•
(SEAL) ATTEST:	•		L. C. MAIRE		
ALLEN H. WRIGHT		Mayor Fro T	empore of the C	ity of San Dieg	o, California
City Clerk of the City			,		·
By FRED W. SICK, Deputy	7•		, .		
-					

ORDINANCE NO. 10926

AN ORDINANCE APPROPRIATING THE SUM OF \$20,000.00 FROM

THE RESERVE FUND FOR THE PURPOSE OF REPAIRING PIPE

LINES, CULVERTS, DRAINS, CATCH-BASINS, STREETS AND ROADS DAMAGED BY THE RECENT STORMS.

WHEREAS, the public interest and convenience of The City of San Diego and the inhabitants thereof require the immediate repair of pipe lines, culverts, drains, catch-basins telephone lines, streets and roads which have been damaged by the recentratorms, in order to protect the public peace, health and safety, NOW, THEREFORE, BE IT ORDAINED By the Common Council of The City of San Diego, as follows:

Section 1. That the sum of fourteen thousand dollars (\$14,000.00), or so much thereof as may be necessary, be, and the same is hereby set aside and appropriated out of the Reserve Fund of The City of San Diego, for the purpose only and exclusively of repairing the following pipe lines, telephone lines and road:

Del Mar-La Jolla Pipe Line,	Estimated	cost,	\$2200.00
Bonita Pipe line,	Estimated	cost,	1500.00
Otay-San Diego Pipe Line,	Estimated	cost,	2000.00
Hodges Conduit,	Estimated	cost,	6200.00
Telephone line repairs,	Estimated	cost,	1100.00
Morena Reservoir Road repairs.	Estimated	cost.	1000.00

Section 2. That the sum of six thousand dollars (\$6000.00), or so much thereof as may be necessary, be, and the same is hereby set aside and appropriated out of the Reserve Fund of The City of San Diego, for the purpose only and exclusively of repairing various streets, culverts, drains, catch-basins and paving in The City of San Diego, which were damaged by the recent storm.

Section 3. This is an ordinance for the immediate preservation of the public peace, health and safety, and one of urgency, and shall take effect and be in force from and after its passage and approval.

AUDITOR'S CERTIFICATE. I HEREBY CERTIFY that the appropriation made, or indebtedness incurred, by reason of the provisions of the annexed ordinance, can be made or incurred without the violation of any of the provisions of the Charter of the City of San Diego, California.

Dated 2-21 1927.

H. L. MOODY

Auditor of the City of San Diego, California. Passed and adopted by the Common Council of the City of San Diego, California, this 21st day of February 1927, by the following vote, to-wit:

AYES---Councilmen Bruschi, Heilbron, Held, Maire and Stewart

NOES---None

ABSENT-None

and signed in open session thereof by the President of said Common Council, this 21st day of February 1927.

L. C. MAIRE

President Pro Tempore of the Common Council off the City of San Diego, California.

I HEREBY CERTIFY that the foregoing ordinance was by a two-thirds vote of all the members of the said Common Council, present, put on its final passage at its first reading, this 21st day of February 1927.

ALLEN H. WRIGHT

City Clerk of the City of San Diego, California, and Ex-Officio Clerk of the Common Council of the said City of San Diego. By FRED W. SICK, Deputy. (SEAL) I HEREBY APPROVE the foregoing ordinance this 21st day of February 1927. L. C. MAIRE (SEAL) ATTEST: Mayor Pro Tempore of the City of San Diego, California ALLEN H. WRIGHT City Clerk of the City of San Diego, California. By FRED W. SICK, Deputy.

I HEREBY CERTIFY that the above and foregoing is a full, true and correct copy of Ordinances Nos. 10920, 10921, 10922, 10923, 10924, 10925, 10926 of the Ordinances of the City of San Diego, California, adopted by the Common Council of said City on the 21st day of Feb-ruary 1927 and approved by the Mayor Pro Tempore of said City on the 21st day of February, 1927.

> ALLEN H. WRIGHT City Clerk of the City of, San Diego, California. Deputy.

ORDI/NANCE NO. 10927AN ORDINANCE DETERMINING AND DECLARING THAT THE PUBLIC IN-TEREST, CONVENIENCE AND NECESSITY OF THE CITY OF SAN DIEGO, CALIFORNIA, AND OF THE INHABITANTS THEREOF, REQUIRE THE AC-QUISITION OF THE RIPARIAN OR OTHER RIGHTS OF CERTAIN LANDS LOCATED IN THE COUNTY OF SAN DIEGO, STATE OF CALIFORNIA, AND DECLARING THE INTENTION OF THE CITY OF SAN DIEGO TO ACQUIRE SAID RIPARIAN OR OTHER RIGHTS UNDER EMINENT DOMAIN PROCEED-INGS, AND DIRECTING THE CITY ATTORNEY OF THE CITY OF SAN DIEGO TO COMMENCE AN ACTION IN THE SUPERIOR COURT OF THE COUNTY OF SAN DIEGO, STATE OF CALIFORNIA, FOR THE PURPOSE OF CONDEMN-ING AND ACQUIRING SAID RIPARIAN OR OTHER RIGHTS.

BE IT ORDAINED By the Common Council of The City of San Diego, as follows: Section 1. That the public interest, convenience and necessity of The City of San Diego, State of California, and the inhabitants thereof for public use, and for the impounding, conserving and delivering of water to said The City of San Diego, for municipal purposes, require the acquisition of all of the riparian or other rights of the lands hereinafter particularly described in and to the waters of the San Dieguito River.

Section 2. That the public interest, convenience and necessity of said The City of San Diego, and the inhabitants thereof, for the use and purpose of impounding, conserving and delivering water to the City of San Diego and the inhabitants thereof for municipal use. demand the acquisition and taking of the riparian or other rights hereinafter more particularly described.

Section 3. That the riparian or other rights to be taken by said City hereinabove referred to are particularly described as follows:

Those riparian or other rights in and to the waters of the San Dieguito River appurtenant to the following described property, to-wit: The Northeast Quarter (N.E.1/4) of the Northeast Quarter (N.E.1/4) of Section 31; and the South fifteen (15) acres of the South east Quarter (S.E.1/4) of the Southeast Quarter (S.E.1/4) of Section 30; all in Township 12 South, Range 1 West, S.B.M., in the County of San Diego, State of California.

266

Section 4. That the taking and acquiring by said The City of San Diego of the said riparian or other rights hereinbefore described is deemed necessary to the acquisition, construction and completion of additional water impounding and conserving facilities to bee used for the purpose of impounding, conserving and delivering water to The City of San Diego and the inhabitants thereof for municipal purposes; that such use is a public use, and that for such public use it is necessary that said The City of San Diego condemn and acquire the said riparian or other rights hereinbefore described.

Section 5. That the City Attorney of said The City of San Diego be, and he is hereby authorized and directed to commence an action in the Superior Court of the County of San Diego, State of California, in the name and on behalf of said The City of San Diego against all owners and claimants of the above described riparian or other rights, for the purpose of condemning and acquiring said riparian or other rights above described, for the use of said City, as aforesaid.

Section 6. That the City Clerk of said The City of San Diego be, and he is hereby authorized and directed, immediately after the approval of this ordinance, to publish this ordinance, or cause the same to be published, once in the official newspaper of said City, to-wit: The Evening Tribune.

Section 7. This is an ordinance for the immediate preservation of the public peace, health and safety, and one of urgency, and shall take effect and be in force from and after its passage and approval.

The facts constituting the emergency in this case are that the supply of water in the water system belonging to The City of San Diego and at present available for municipal use is so limited that immediate action is necessary to make available for municipal use the waters of the San Dieguito River.

AUDITOR'S CERTIFICATE. I HEREBY CERTIFY that the appropriation made, or indebtedness incurred, by reason of the provisions of the annexed ordinance, can be made or incurred without the violation of any of the provisions of the Charter of the City of San Diego, California.

Auditor of the City of San Diego, California. Passed and adopted by the Common Council of the City of San Diego, California, this 24th day of February 1927, by the following vote, to-wit: AYES --- Councilmen Brugchi, Heilbron, Held, Maire and Stewart NOES---None ABSENT-None

and signed in open session thereof by the President of said Common Council, this 24th day of February 1927. L. C. MAIRE

H. L. MOODY

President Pro Tempore of the Common Council of the City of San Diego, California.

ł

I HEREBY CERTIFY that the foregoing ordinance was by a two-thirds vote of all the members of the said Common Council, present, put on its final passage at its first reading, this 24th day of February 1927.

ALLEN H. WRIGHT City Clerk of the City of San Diego, California, and Ex-Offi-

cio Clerk of the Common Council of the said City of San Diego.

(SEAL)

Dated 2-24 1927.

By FRED W. SICK, Deputy.

I HEREBY APPROVE the foregoing ordinance this 24th day of February 1927.

L. C. MAIRE

(SEAL) ATTEST: Mayor Pro Tempore of the City of San Diego, California. ALLEN H. WRIGHT City Clerk of the City of San Diego, California. By FRED W. SICK, Deputy.

I HEREBY CERTIFY that the above and foregoing is a full, true and correct copy of Ordinance No. 10927 of the Ordinances of the City of San Diego, California, as adopted by the Common Council of said City on the 24th day of February 1927, and approved by the Mayor Pro Tempore of said City on the 24th day of February 1927.

ALLEN H. WRIGHT City_Clerk of the City) of San Diego, California. Deputy.

ORDINANČE NO. 10928 AN ORDINANCE ESTABLISHING THE GRADE OF THE EASTERLY AND WESTERLY ALLEY AND THE NORTHERLY AND SOUTHERLY ALLEY IN BLOCK P, VALLE VISTA TERRACE, IN THE CITY OF SAN DIEGO, CALIFORNIA.

BE IT ORDAINED BY THE COMMON COUNCIL OF THE CITY OF SAN DIEGO, as follows:

Section 1. That the grade of the alley running easterly and westerly in Block P, Valle Vista Terrace, in the City of San Diego, California, be, and the same is hereby established as follows:

At the intersection of the easterly line of Panorama Street with the southerly line of said alley, said point being the northwesterly corner of Lot 17, of said Block P, establish the grade elevation at 359.65 feet;

At a point on the southerly line of said alley, distant 60 feet easterly from the last named point, at 360.70 feet; at the intersection of the southerly line of said alley with the westerly line of the northerly and southerly alley in said block establish the grade elevation at 360.20 feet; at the intersection of the southerly line of said alley with the easterly line of the northerly and southerly alley in said block, establish the grade elevation at 360.00 feet; at a point on the southerly line of said alley distant 57.75 feet easterly from the easterly line of the northerly and southerly alley in said block, establish the grade elevation at 359.30 feet; at the intersection of the southerly line of said alley with the westerly line of Panorama Street, said point being the northeasterly corner of Lot 21 in said Block P, establish the grade elevation at 357.14 feet.

At the intersection of the easterly line of Panorama Street with the northerly line of said alley, said point being the most westerly corner of Lot 18 of said Block P, establish the grade elevation at 359.68 feet; at a point on the northerly line of said alley distant 60 feet easterly from the last named point, at 361.00 feet; at a point on the northerly line of said alley, distant 62.00 feet easterly from the last named point, at 360.00 feet; at a point on the northerly line of said alley distant 57.75 feet easterly from the last named point, at 359.30 feet; at the intersection of the northerly line of said alley with the west erly line of Panorama Street, said point being the most southeasterly corner of Lot 20, in said Block P, establish the grade elevation at 357.44 feet.

Section 2. That the grade of the alley running northerly and southerly in said Block P, Valle Vista Terrace, be, and the same is hereby established as follows:

. .

At the intersection of the easterly line of said alley with the northerly line of Cliff Street, establish the grade elevation at 356.08 feet; at a point on the easterly line of said alley, distant 30 feet northerly from the northerly line of Cliff Street, establish

the grade elevation at 357.00 feet; at the intersection of the easterly line of said alley with the southerly line of the easterly and westerly alley in said Block P, establish the grade elevation at 360.00 feet; At the intersection of the westerly line of said alley with the northerly line of Cliff Street, establish the grade elevation at 356.04 feet; at a point on the westerly line of said alley distant 30 feet northerly from the northerly line of Cliff Street, establish the grade elevation at 356.80 feet; at the intersection of the westerly line of said alley with the southerly line of the easterly and westerly alley in said Block P, establish the grade elevation at 360.20 feet. Section 3. And the grades of said alleys between the points hereinbefore mentioned shall have a uniform ascent and descent. All of said grade elevations to be above the datum line of levels as fixed by Ordinance No. 3950 of the ordinances of said city. Section 4. This ordinance shall take effect and be in force immediately upon its passage and approval. Passed and adopted by the Common Council of the City of San Diego, California, this 28th day of February 1927, by the following vote, to-wit: YES----Councilmen Bruschi, Heilbron, Held, Maire and Stewart NOES---None ABSENT-None and signed in open session thereof by the President of said Common Council, this 28th day of February 1927. LLLC. MAIRE President Pro Tempore of the Common Council of the City of San Diego, California. I HEREBY CERTIFY that the foregoing ordinance was by a two-thirds vote of all the members of the said Common Council, present, put on its final passage at its first reading, this 28th day of February 1927. ALLEN H. WRIGHT City Clerk of the City of San Diego, California, and Ex-Officio Clerk of the Common Council of the said City of San Diego. (SEAL) By FRED W. SICK, Deputy. I HEREBY APPROVE the foregoing ordinance this 28th day of February 1927. (SEAL) ATTEST: L. C. MAIRE ALLEN H. WRIGHT Mayor Pro Tempore of the City of San Diego, California City Clerk of the City of San Diego, California. By FRED W. SICK, Deputy. ORDINANCE NO. 10929 AN ORDINANCE AUTHORIZING THE HARBOR COMMISSION OF THE CITY OF SAN DIEGO TO ENTER INTO AN AGREEMENT OF LEASE FOR CERTAIN TIDE LANDS OF THE CITY OF SAN DIEGO, WITH THE SAN DIEGO WHOLESALE TERMINAL MARKET COMPANY, A CORP-ORATION. BE IT ORDAINED By the Common Council of The City of San Diego, as follows: Section 1. That the Harbor Commission of The City of San Diego be, and it hereby is authorized and empowered to enter into a lease agreement with the San Diego Wholesale Terminal Market Company, a corporation, for that portion of the tidelands of The City of San Diego described as follows: Commencing at a point on the U. S. Bulkhead Line as established in 1912, said point being distant 2848.38 feet and bearing south 50° 50' east from Station 109 of said Bulkhead Line; thence north 70° 50' a distance of 200.62 feet to the true place of beginning thence continuing north 70° 50' east a distance of 558.18 feet to a point of curve whose center distant 100 feet bears south 19° 10' east; thence along said curve to the right a distance of 91.19 feet to a point; thence south 56° 55' east a distance of 458.88 feet to a point of curve whose center distant 30 feet bears south 33° 05' west; thence along the last described curve to the right a distance of 66.89 feet to a point; thence south 70° 50' west a distance of 614.81 feet to a point of curve whose center distant 100 feet bears north 19? 10' west; thence to the right along the last described curve a distance of 101.81 feet to a point; thence north 50° 50' west a distance of 419.14 feet to a point of curve whose center distant 30 feet bears north 39° 10' east; thence to the right along the last described curve a distance of 63.70 feet to the true place of beginning; containing an area of 311,046 square feet.

267

Section 2. Said lease shall be for a period of twenty-five (25) years and at the rental herein provided, and shall reserve to the Common Council and to the people of The City of San Diego the right and privilege, by ordinance duly adopted, to terminate, change or Modify said lease as provided by law.

Section 3. Said lease shall provide for an annual rental which is payable in equal monthly installments on the first day of each and every month in advance. Said rental shall be as follows: For the first five years, the sum of one and one-half cents $(1-1/2\vec{q})$ per square foot per year; for the second five years, the sum of three cents $(3\vec{q})$ per square foot per year; for the third five years, the sum of four cents $(4\vec{q})$ per square foot per year; for the fourth five years, the sum of five cents $(5\vec{q})$ per square foot per year; and for the fifth five years, the sum of six cents $(6\vec{q})$ per square foot per year.

Section 4. Said lease shall provide that the leased premises shall be used for a wholesale public market only, and the lessee shall have the privilege of sub-leasing portions or spaces for the purposes of a public market to persons desiring the same. Any other use of the leased premises, consistent with the general purposes of the lease, may be approved and permitted by the Harbor Commission.

Section 5. Said lease shall provide that the Common Council may at any time change the boundaries of the land leased, and open streets through the same in accordance with any general plan of harbor development adopted by said Common Council.

Section 6. Said lease shall not be assignable or transferable as a whole without the consent of the Common Council, and shall contain all the terms and reservations required by the general laws.

Section 7. Said lease shall be upon the express condition that work begin in the improvement of the premises hereby leased within ninety (90) days and be completed within one year from the date thereof, and that the sum of two hundred and fifty thousand dollars (\$250,000.00) be spent in such improvements, and failure to comply with these requirements shall terminate the lease at the option of the Common Council.

Section 8. This ordinance shall take effect and be in force on the thirty-first day from and after its passage and approval.

Passed and adopted by the Common Council of the City of San Diego, California, 28th day of February 1927, by the following vote, to-wit:

AYES --- Councilmen Bruschi, Heilbron, Held, and Maire.

NOES---Councilman Stewart

ABSENT-None

and signed in open session thereof by the President of said Common Council, this 28th day of February 1927.

L. C. MAIRE President Pro Tempore of the Common Council of the City of San Diego, California. I HEREBY CERTIFY that the foregoing ordinance was by a two-thirds vote of all the members of the said Common Council, present, put on its final passage its first reading, this 28th day of February 1927. ALLEN H. WRIGHT City Clerk of the City of San Diego, California, and Ex-Officio Clerk of the Common Council of the said City of San Diego (SEAL) By FRED W. SICK, Deputy. I HEREBY APPROVE the foregoing ordinance this 28th day of February 1927. L. C. MAIRE (SEAL) LATTEST

Mayor Pro Tempore of the City of San Diego, California. ALLEN H. WRIGHT City Clerk of the City of San Diego, California. By FRED W. SICK, Deputy.

> ORDINANCE NO. 10930 AN ORDINANCE ESTABLISHING THE GRADE OF EVERGREEN STREET, BETWEEN THE NORTHEASTERLY LINE OF WHITTIER STREET AND THE SOUTHWESTERLY LINE OF YONGE STREET, IN THE CITY OF SAN DIEGO, CALIFORNIA.

BE IT ORDAINED BY THE COMMON COUNCIL of the City of San Diego, as follows: Section 1. That the grade of Evergreen Street, in the City of San Diego, California, between the northeasterly line of Whittier Street and the southwesterly line of Yonge Street, be, and the same is hereby established as follows:

At the intersection of the northwesterly line of Evergreen Street with the northeasterly line of Whittier Street, establish the grade elevation at 146.00 feet; at the intersection of the southeasterly line of Evergreen Street with the northeasterly line of Whittier Street, establish the grade elevation at 145.50 feet; at a point on the southeasterly line of Evergreen Street, distant 25 feet northeasterly from the northeasterly line of Whittier Street, establish the grade elevation at 144.44 feet; at a point on the southeasterly line of Evergreen Street, distant 150 feet northeasterly from the last named point, estaglish the grade elevation at 138.06 feet; at a point on the northwesterly line of Evergreen Street, distant 25 feet northeasterly from the northeasterly line of Whittier Street, establish the grade elevation at 143.25 feet; at a point on the northwesterly line of Evergreen Street, 24 distant 150 feet northeasterly from the last named point, establish the grade elevation at 139.00 feet.

At the intersection of Evergreen Street with Xenophon Street; at the southwesterly corner, establish the grade elevation at 138.35 feet; at the southeasterly corner, establish the grade elevation at 136.32 feet; at the northeasterly corner establish the grade elevation at 133.96 feet; at the northwesterly corner, establish the grade elevation at 135.63 feet.

At a point on the northwesterly line of Evergreen Street, distant 25 feet northeasterly from the northeasterly line of Xenophon Street, establish the grade elevation at 133.50 feet; at a point on the northwesterly line of Evergreen Street, distant 55 feet northeasterly from the last named point, EVERGREEN STREET: establish the grade elevation at 127.00 feet; at the intersection of the northwesterly line of Evergreen Street with the southwesterly line of Yonge Street, establish the grade elevation at 103.00 feet.

At a point on the southeasterly line of Evergreen Street, distant 25 feet northeasterly from the northeasterly line of Xenophon Street, establish the grade elevation at 132.50 feet; at a point on the southeasterly line of Evergreen Street, distant 55 feet northeasterly from the last named point, establish the grade elevation at 126.00 feet; At the intersection of the southeasterly line of Evergreen Street with the southwesterly line of Yonge Street, establish the grade elevation at 102.00 feet.

Section 2. And the grades of said Evergreen Street, between the points hereinbefore mentioned shall have a uniform ascent and descent.

All of said grade elevations shall be above the datum line of levels as fixed by Ordinance No: 3950 of the Ordinances of said City.

Section 3. This ordinance shall take effect and be in force immediately upon its passage and approval.

Passed and adopted by the Common Council of the City of San Diego, California, this 28th day of February 1927, by the following vote, to-wit: AYES---Councilmen Bruschi, Heilbron, Held, Maire and Stewart

NOES---None

268

ABSENT-None

and signed in open session thereof by the President of said Common Council, this 28th day of February 1927.

L. C. MAIRE President Pro Tempore of the Common Council of the City of San Diego, California. I HEREBY CERTIFY that the foregoing ordinance was by a two-thirds vote of all the members of the said Common Council, present, put on its final passage at its first reading, this 28th day of February 1927. ALLEN H. WRIGHT City Clerk of the City of San Diego, California, and Ex-Officio Clerk of the Common Council of the said City of San Diego By FRED W. SICK, Deputy. (SEAL) I HEREBY APPROVE the foregoing ordinance this 28th day of February 1927. L. C. MAIRE (SEAL) ATTEST: Mayor Pro Tempore of the City of San Diego, California ALLEN H. WRIGHT City Clerk of the City of San Diego, California. By FRED W. SICK, Deputy.

ORDINANCE NO. 10931

AN ORDINANCE A PPROPRIATING THE SUM OF \$2150.00 FROM THE RESERVE FUND OF THE CITY OF SAN DIEGO, FOR THE PURPOSE OF PROVIDING FUNDS FOR THE REPAIR OF THE ISOLATION AND MISSION VALLEY HOSPITALS, FOR THE EMPLOYMENT OF ADDITION-AL NURSES FOR QUARANTINE WORK OF THE HEALTH DEPARTMENT, AND FOR AUTOMOBILE ALLOWANCES FOR SUCH ADDITIONAL NURSES

WHEREAS, the Isolation Hospital and the Mission Valley Hospital were greatly damaged by the recent flood in Mission Valley, and it is impossible to isolate and care for patients in said hospitals until the same have been repaired; and

WHEREAS, in order to provide the necessary quarantine of persons suffering from contagious diseases in The City of San Diego during the period required for the repair of the said hospitals, it is necessary that additional nurses be employed; and WHEREAS, it is necessary that funds be made immediately available for the repair of the Mission Valley Hospital and Isolation Hospital and for the employment of additional nurses for quarantime work, and for the automobile allowances for such additional nurses, in order to protect the public health of the inhabitants of The City of San Diego, NOW, THEREFORE,

BE IT ORDAINED By the Common Council of the City of San Diego, as follows: Section 1. That the sum of two thousand one hundred fifty dollars (\$2,150.00), or so much thereof as may be necessary, be, and the same is hereby set aside and appropriated out of the Reserve Fund of The City of San Diego, for the purpose only and exclusively of providing funds for the repair of the Mission Valley Hospital and Isolation Hospital in Mission Valley, in The City of San Diego, and for the employment of additional nurses to take charge of quarantine work, and to supervise the care of persons suffering from contagious diseases who are housed in private homes, and for automobile allowances for such nurses.

Section 2. This is an ordinance for the immediate preservation of the public peace, health and safety, and one of urgency, and shall take effect and be in force from and after its passage and approval.

AUDITOR'S CERTIFICATE. I HEREBY CERTIFY that the appropriation made, or indebtedness incurred, by reason of the provisions of the annexed ordinance, can be made or incurred without the violation of any of the provisions of the Charter of the City of San Diego, California.

Dated 2-28 1927.

H. L. MOODY

Auditor of the City of San Diego, California. Passed and adopted by the Common Council of the City of San Diego, California, this 28th day of February 1927, by the following vote, to-wit: AYES---Councilmen Bruschi, Heilbron, Held, Maire and Stewart NOES---None

ABSENT-None

and signed in open session thereof by the President of said Common Council, this 28th day of February 1927.

L. C. MAIRE

President Pro Tempore of the Common Council of the City of San Diego, California.

269

I HEREBY CERTIFY that the foregoing ordinance was by a two-thirds vote of all the members of the said Common Council, present, put on its final passage at its first reading, this 28th day of February 1927.

ALLEN H. WRIGHT

(SEAL)

City Clerk of the City of San Diego, California, and Ex-Officio Clerk of the Common Council of the said City of San Diego. By FRED W. SICK, Deputy.

I HEREBY APPROVE the foregoing ordinance this 28th day of February 1927. (SEAL) ATTEST: A LLEN H. WRIGHT City Clerk of the City of San Diego, California. By FRED W. SICK, Deputy.

> O R D I N A N C E N O. 1 O 9 3 2 AN ORDINANCE CREATING THE POSITION OF STREET BOND DEPUTY IN THE OFFICE OF THE CITY TREASURER OF THE CITY OF SAN DIEGO, FIXING THE COMPENSATION APPURTENANT THERETO, AND APPROPRIATING THE SUM OF \$1500.00 FROM THE GENERAL FUND FOR THE PURPOSE OF PROVIDING FUNDS FOR THE PAYMENT OF SUCH COMPENSATION DURING 1927.

BE IT ORDAINED, By the Common Council of The City of San Diego, as follows: Section 1. That the position of Street Bond Deputy in the office of the City Treasurer of The City of San Diego be, and the same is hereby created.

Section 2. That the compensation to be paid to the employee appointed to fill the position hereby created shall be one hundred fifty dollars (\$150.00) per month, payable from the General Fund of said City.

Section 3. That the sum of fifteen hundred dollars (\$1500.00) be, and the same is hereby appropriated out of the General Fund of The City of San Diego for the purpose only and exclusively of providing funds for the payment of the compensation of such additional Street Bond Deputy during 1927.

Section 4. This ordinance shall take effect and be in force on the thirty-first day from and after its passage and approval.

AUDITOR'S CERTIFICATE. I HEREBY CERTIFY that the appropriation made, or indebtedness incurred, by reason of the provisions of the annexed ordinance, can be made or incurred without the violation of any of the provisions of the Charter of the City of San Diego, Cal-

ifornia. Dated 2-28 1927. H. L. MOODY Auditor of the City of San Diego, California. Passed and adopted by the Common Council of the City of San Diego, California, this 28th day of February 1927, by the following vote, to-wit: AYES --- Councilmen Bruschi, Heilbron, Held, Maire and Stewart NOES---None ABSENT-None and signed in open session thereof by the President of said Common Council, this 28th day of February 1927. L. C. MAIRE President Pro Tempore of the Common Council of the City of San Diego, California. I HEREBY CERTIFY that the foregoing ordinance was by a two-thirds vote of all the members of the said Common Council, present, put on its final passage at its first reading, this 28th day of February 1927. ALLEN H. WRIGHT City Clerk of the City of San Diego, California, and Ex-Officio Clerk of the Common Council of the said City of San Diego By FRED W. SICK, Deputy. (SEAL) I HEREBY APPROVE the foregoing ordinance this 28th day of February 1927. L. C. MAIRE (SEAL) ATTEST: Mayor Pro Tempore of the City of San Diego, California ALLEN H. WRIGHT City Clerk of the City of San Diego, California. By FRED W. SICK, Deputy.

270

ORDINANCE NO. 10933

AN ORDINANCE APPROPRIATING THE SUM OF \$18,818.00 FROM THE SUTHERLAND DAM BOND FUND OF THE CITY OF SAN DIEGO FOR THE PURPOSE OF PURCHASING OPTIONS ON CERTAIN WATER BEARING LANDS IN THE SAN PASQUAL VALLEY, IN THE COUNTY OF SAN DIEGO, STATE OF CALIFORNIA.

BE IT ORDAINED By the Common Council of The City of San Diego, as follows:

Section 1. That the sum of twelve thousand dollars (\$12,000.00) be, and the same is hereby set aside and appropriated out of the Sutherland Dam Bond Fund of The City of San Diego, for the purpose only and exclusively of purchasing an option for the term of two years and four months from and after February 28th, 1927, for the purchase of the following described water-bearing lands situated in the San Pasqual Valley, in the County of San Diego, State of California, from Mary B. Judson, the total purchase price of said lands not to exceed the sum of sixty thousand dollars (\$60,000.00), to-wit:

The south 37 rods of east 54.7 rods of southeast quarter of northwest quarter; the east 54.7 rods of northeast quarter of southwest quarter; the west four (4) acres of south half of northwest quarter of southeast quarter; the easterly 27.35 acres of southeast quarter of southwest quarter, all in Section 35, Township 12 south, Range 1 west, San Bernardino Meridian.

Also, the south half of northwest quarter and the north half of southwest quarter, in Section 1, Township 13 south, Range 1 west, San Bernardino Meridian;

Also, Lots One (1), two (2) and three (3) of Section 2, Township 13 south, Range 1 West, San Bernardino Meridian.

All of the foregoing being in the County of San Diego, State of California, according to United States Government Survey.

Section 2. That the sum of Three thousand nine hundred eighteen dollars (\$3,918.00) be, and the same is hereby set aside and appropriated out of the Sutherland Dam Bond Fund of The City of San Diego, for the purpose only and exclusively of purchasing an option for the term of two years and four months from and after February 28th, 1927, for the purchase of the following described water-bearing lands situated in the San Pasqual Valley, in the County of San Diego, State of California, from Louisa Dyer, Winfield Scott Dyer, Leslie L. Dyer, William H. Dyer, David S. Dyer, James B. Dyer, Benjamin H. Dyer, Eunice J. Dyer, Fred A. Dyer and Otis V. Dyer, the total purchase price of said lands not to exceed the sum of nineteen thousand five hundred ninety dollars (\$19,590.00), to-wit:

The northwest quarter of the southeast quarter and the northeast quarter of the northeast quarter, and the west half of the northeast quarter of Section 33, Township 12 south, Range 1 west, San Bernardino Meridian. All the foregoing being the County of San Diego, State of California, according to United States Government Survey.

Section 3. That the sum of two thousand dollars (\$2,000.00) be, and the same is hereby set aside and appropriated out of the Sutherland Dam Bond Fund of The City of San Diego, for the purpose only and exclusively of purchasing an option for the term of two years and four months from and after the 28th Day of February, 1927, for the purchase of the following described water-bearing lands situated in the San Pasqual Valley in the County of San Diego, State of California, from Lucie R. Dyer, the total purchase price of said lands not to exceed the sum of ten thousand dollars (\$10,000.00), to-wit:

The southeast quarter of northeast quarter of Section 33, Township 12 south, Range 1 west, San Bernardino Meridian;

EXCEPTING therefrom that portion thereof, if any, included within the lines of that parcel of land described in the deed from William H. Dyer and Lucia R. Dyer, husband and wife, to San Pasqual Union School District, by deed recorded in Book 789, page 45, of Deeds, in the office of the County Recorder of San Diego County, described as follows:

Beginning at an iron pipe that marks the point of intersection of the northerly line of the County Boulevard with the line between Sections 33 and 34, Township 12 south, Range 1 west, San Bernardino Meridian, and running north 00° 53' west along the line between said Sections 33 and 34, 628 feet; thence south 89° 07' west 110 feet; thence south 00° 53' east 315.4 feet; thence north 81° 07' east 92.9 feet; thence south 00° 53' east 307.5 feet; thence south 44° 07' west 25.5 feet; thence north 89° 07' east 36 feet to point of beginning, and being a part of the east half of the northeast quarter of Section 53, Township 12 south, Range 1 west, San Bernardino Meridian.

All the foregoing being in the County of San Diego, State of California, according to United States Government Survey.

Section 4. That the sum of nine hundred dollars (\$900.00) be, and the same is hereby set aside and appropriated out of the Sutherland Dam Bond Fund of The City of San Diego, for the purpose only and exclusively of purchasing an option for the term of two years and four months from and after February 28th, 1927, for the purchase of the following described water-bearing lands situated in the San Pasqual Valley, in the County of San Diego, State of California, from Eugene Boyle and Eunice J. Boyle, his wife, the total purchase price of said lands not to exceed the sum of four thousand five hundred dollars (\$4500.00), to-wit:

The west one-third of the east half of northeast quarter of Section 32, Township 12 south, Range 1 west, San Bernardino Meridian;

Also, the west half of the northeast quarter of Section 32, Township 12 south, Range 1 west, San Bernardino Meridian, EXCEPTING therefrom that portion thereof conveyed by Elbert Ward and Mary Ellen Ward to Sm. H. Smith, June 22, 1894, by deed recorded in Book 229, page 498 of Deeds, described as follows: Commencing at a point 25 feet north from the center of the road which crosses the west line of the northeast quarter of Section 32, Township 12 south, Range 1 west, at the southwest corner of the northwest quarter of said northeast quarter, and running thence north on said west line 8 rods; thence east at right angles with said west line, 10 rods; thence south and parallel with said west line, 8 rods; thence west to point of commencement.

ALSO, EXCEPTING that portion thereof described as follows: Commencing at a point 25 feet south of the center of said road and 20 feet east of said west line of the said northeast quarter, and running thence south and parallel with said west line of said northeast quarter 20 rods; thence east at right angles with said west line, 24 rods; thence north and parallel with said west line of said northeast quarter, 20 rods; thence west to point of commencement.

ALSO, EXCEPTING that portion thereof described as follows: Beginning at the southwest corner of the northeast quarter of Section 32, Township 12 south, Range 1 west, San Bernardino Meridian, said point being marked by a cement monument and running north 0° 41' west along the westerly side of said northeast quarter, a distance of 939 feet, more or less, to a point 355 feet southerly from the center line of the County as said Highway is shown on a map in the County Surveyor's Office, and known as "County Highway Commission Boulevard Route No. 15, Division No. 1;" thence east 464 feet; thence south 0° 41' east 939 feet, more or less, to the southerly line of northeast quarter, said point being marked by a one-half inch iron bolt; thence west 464 feet to the point of beginning.

Section 5. That the City Auditor of said City be, and he is hereby authorized and directed to draw his warrant in favor of Mary B. Judson for the sum of twelve thousand dollars (\$12,000.00) upon the delivery to the City of a signed agreement giving the City a two-year and four months option to purchase the lands hereinabove described owned by the said Mary B. Judson which are riparian to the waters of the San Dieguito River and the Santa Ysabel and Black Canyon Creeks; the purchase price of said lands not to exceed the sum of sixty thousand dollars (\$60,000.00); the said Mary B. Judson to agree in said option agreement upon the payment of said sixty thousand dollars (\$60,000.00) to deliver to said City a good and sufficient grant deed conveying said land to said City, together with a certificate of title showing the title to be in the grantor at the date of said conveyance.

That the City Auditor of said City be, and he is hereby further authorized and directed to draw his warrant in favor of Louisa Dyer, Winffeld Scott Dyer, Leslie L. Dyer, William H. Dyer, David S. Dyer, James B. Dyer, Benjamin H. Dyer, Eunice J. Dyer, Fred A. Dyer and Otis V. Dyer for the sum of three thousand nine hundred eighteen dollars (\$3,918.00) upon the delivery to the City of arsigned agreement giving the City a two-year and four-months option to purchase the lands herein above described, owned by the said persons which are riparian to the waters of the San Dieguito River and the Santa Ysabel and Black Canyon Creeks; the purchase price of said lands not to exceed the sum of nineteen thousand, five hundred ninety dollars (\$19,590.00); the said persons above named to agree in said option agreement upon the payment of said nineteen thousand, five hundred ninety dollars (\$19,590.00) to deliver to said City a good and sufficient grant deed conveying said land to said City, together with a certficate of title showing the title to be in the grantors at the date of said conveyance.

That the City Auditor of said City be, and he is hereby further authorized and directed to draw his warrant in favor of Lucie R. Dyer for the sum of two thousand dollars (\$2000.00) upon the delivery to the City of a signed agreement giving the City a two-year and four-months option to purchase the lands hereinabove described owned by the said Lucie R. Dyer, which are riparian to the waters of the San Dieguito River and the Santa Ysabel and Black Canyon Creeks; the purchase price of said lands not to exceed the sum of ten thousand dollars (\$10,000.00); the said Lucie R. Dyer to agree in said option agreement upon the payment of said ten thousand dollars (\$10,000.00) to deliver to said City a good and sufficient grant deed conveying said land to said City, together with a certificate of title showing the title to be in the grantor at the date of said conveyance.

That the City Auditor of said City be, and he is hereby further authorized and directed to draw his warrant in favor of Eugene Boyle and Eunice J. Boyle, his wife, for the sum of nine hundred dollars (\$900.00), upon the delivery to the City of a signed agreement giving the City a two-year and four-months option to purchase the lands hereinabove described owned by the said Eugene Boyle and Eunice J. Boyle, his wife, which are riparian to the waters of the San Dieguito River and the Santa Ysabel and Black Canyon Creeks; the purchase price of said lands not to exceed the sum of Four thousand five hundred dollars (\$4,500.00); the said Eugene Boyle and Eunice J. Boyle, his wife to agree in said option agreement upon the payment of said Forty-five hundred dollars (\$4500.00) to deliver to said City a good and sufficient grant deed conveying said land to said City, together with a certificate of title showing the title to be in the grantors at the date of said conveyance.

Section 3. This is an ordinance for the immediate preservation of the public peace, health and safety, and one of urgency, and shall take effect and be in force from and after its passage and approval.

The facts constituting the urgency in this case are that the City is desirous of constructing Sutherland Dam immediately, in order that an additional water supply may be conveyed to The City of San Diego for the use of the inhabitants, and that it is legally necessary in order to protect said City's interests to secure permission for constructing said dam from riperian owners of the waters which will be impounded and diverted by said Sutherland Dam.

AUDITOR'S CERTIFICATE. I HEREBY CERTIFY that the appropriation made, or indebtedness incurred, by reason of the provisions of the annexed ordinance, can be made or incurred without the violation of any of the provisions of the Charter of the City of San Diego, California.

> Dated 2-28 1927. Auditor of the City of San Diego, California.

Passed and adopted by the Common Council of the City of San Diego, California, this 28th day of February 1927, by the following vote, to-wit:

AYES---Councilmen Bruschi, Heilbron, Held, Maire and Stewart NOES---None

ABSENT-None

and signed in open session thereof by the President of said Common Council, this 28th day of February 1927.

L. C. MAIRE

President Pro Tempore of the Common Council of the City of San Diego, California.

271

I HEREBY CERTIFY that the foregoing ordinance was by a two-thirds vote of all the members of the said Common Council, present, put on its final passage at its first reading, this 28th day of February 1927.

ALLEN H. WRIGHT

City Clerk of the City of San Diego, California, and Ex-Officio Clerk of the Common Council of the said City of San Diego.

,	(SEAL) By FRED W. SICK, Deputy.
	I HEREBY APPROVE the foregoing ordinance this 28th day of February 1927.
	(SEAL) ATTEST: L. C. MAIRE
	ALLEN H. WRIGHT Mayor Pro Tempore of the City of San Diego, California.
	City Clerk of the City of San Diego, California.
	By FRED W. SICK, Deputy.
	ORDINANCE NO. 10934
	AN ORDINANCE CREATING CERTAIN POSITIONS IN THE OPERATING
	DEPARTMENT OF THE CITY OF SAN DIEGO FOR THE SUTHERLAND-
	SAN VICENTE WATER DEVELOPMENT PROJECTS, AND FIXING THE SAL-
	ARIES AND AUTOMOBILE ALLOWANCES IN CONNECTION
	THEREWITH
	BE IT ORDAINED BY the Common Council of The City of San Diego, as follows:
	Section 1. That the following positions in the Operating Department of The City
	of San Diego, in connection with the Sutherland-San Vicente Water Development Projects, be,
	and the same are hereby created, namely:
· .	1 Regident Engineer.
	l Assistant Resident Engineer.
	2 Field Engineers
	l Testing Engineer
	6 Draftsmen
	1 Cost Accountant
¥ ; *	
	3 Chiefs of Party
	2 Topographers
	6 Transitmen
,	6 Head Chainmen
	10 Rear Chainmen
	2 Recorders
	6 Rodmen
	o formen

2723 Levelmen 10 Inspectors 1 Cook 1 Flunkey. Section 2. That the compensation to be paid to the employees appointed to fill the positions hereby created shall be as follows: 1 Resident Engineer, \$275.00 per month at 17 l Assistant Resident Engineer, 225.00 per month 11 2 Field Engineers, 225.00 per month 11 200.00 per month l Testing Engineer, -11 2 Draftsmen, 180.00 per month 11 2 Draftsmen, 165.00 per month 1Ť. 2 Draftsmen, 150.00 per month 11 175.00 per month 1 Cost Accountant, 11 115.00 per month 2 Stenographer-Clerks, 11 3 Chiefs of Party, 200.00 per month 11 2 Topographers, 200.00 per month 11 150.00 per month 6 Transitmen, 11 125.00 per month 6 Head Chainmen, Ħ 115.00 per month 10 Rear Chainmen, , 1**1** 2 Recorders, 125.00 per month 11 125.00 per month 6 Rodmen, 11 135.00 per month 3 Levelmen, 11 7.50 per day 10 Inspectors, 11 100.00 per month 1 Cook, 75.00 personth 1 Flunkey, п 40.00 per month 6 Auto Allowances, That the compensation and automobile allowances hereby established shall be payable from the Sutherland Dam Bond Fund of The City of San Diego. Section 3. This is an ordinance for the immediate preservation of the public peace, health and safety, and one of urgency, and shall take effect and be in force from and after its passage and approval. The facts constituting the urgency in this case are as follows: In order to start the construction of Sutherland Dam immediately so as to provide an additional supply of water for The City of San Diego and its inhabitants, it is necessary that certain positions be created immediately, and the necessary employees appointed to carry on this work. AUDITOR'S CERTIFICATE. I HEREBY CERTIFY that the appropriation made, or indebtedness incurred, by reason of the provisions of the annexed ordinance, can be made or incurred without the violation of any of the provisions of the Charter of the City of San Diego, Cal ifornia. H. L. MOODY Dated 2-19 1927. Auditor of the City of San Diego, California. Passed and adopted by the Common Council of the City of San Diego, California, this 28th day of February 1927, by the following vote, to-wit: AYES---Councilmen Bruschi, Heilbron, Held, Maire and Stewart NOES---None ABSENT-None and signed in open session thereof by the President of said Common Council, this 28th day of February 1927. L. C. MAIRE President Pro Tempore of the Common Council of the City of San Diego, California. I HEREBY CERTIFY that the foregoing ordinance was by a two-thirds vote of all the members of the said Common Council, present, put on its final passage at its first reading, this 28th day of February 1927. ALLEN H. WRIGHT City Clerk of the City of San Diego, California, and Ex-Officio Clerk of the Common Council of the said City of San Diego By FRED W. SICK, Deputy. (SEAL) I HEREBY APPROVE the foregoing ordinance this 28th day of February 1927. L. C. MAIRE (SEAL) ATTEST: PMayorent Pro Tempore of the City of San Diego, Cal-ALLEN H. WRIGHT City Clerk of the City of San Diego, ifornia. California. By FRED W. SICK, Deputy. I HEREBY CERTIFY that the above and foregoing is a full, true and correct copy of Ordinances Nos. 10928, 10929, 10930, 10931, 10932, 10933 and 10934 of the Ordinances of the

City of San Diego, California, as adopted by the Common Council of said City on the 28th day of February and approved by the Mayor Pro Tempore of said City on the 28th day of February 1927. ALLEN H. WRIGHT

> O R D I N A N C E N O. 1 O 9 3 5 AN ORDINANCE APPROPRIATING THE SUM OF \$2500.00 FROM THE SUTHERLAND DAM BOND FUND OF THE CITY OF SAN DIEGO, FOR ENGINEERING AND OTHER WORK IN CONNECTION WITH THE CON-STRUCTION OF SUTHERLAND DAM FOR THE MONTH OF FEBRUARY,

City Clerk of the City_of/San Diego, California.

Deputy

By mrs.36

1927. BE IT ORDAINED By the Common Council of The City of San Diego; as follows:

Section 1. That the sum of two thousand five hundred dollars (\$2,500.00), or so much thereof as may be necessary, be, and the same is hereby set aside and appropriated out of the Sutherland Dam Bond Fund of The City of San Diego, for the purpose only and exclusively of paying the payroll for engineering and other work performed in connection with the construction of Sutherland Dam for the month of February, 1927.

Section 2. This is an ordinance for the immediate preservation of the public peace, health and safety, and one of urgency, and shall take effect and be in force from and after its passage and approval.

The facts constituting the urgency in this case are that certain engineering and other work has been performed in connection with the Sutherland Dam, and no funds are avail able at the present time to meet the payrolls for this work, and in order to continue the construction of said Sutherland Dam, it is necessary that funds may be made immediately available for these payrolls.

AUDITOR'S CERTIFICATE. I HEREBY CERTIFY that the appropriation made, or indebted ness incurred, by reason of the provisions of the annexed ordinance, can be made or incurred without the violation of any of the provisions of the Charter of the City of San Diego, California.

Dated 3-2-1927. H. L. MOODY Auditor of the City of San Diego, California. Passed and adopted by the Common Council of the City of San Diego, California, this 2d day of March 1927, by the following vote, to-wit: AYES---Councilmen Bruschi, Heilbron, Held, Maire and Stewart NOES---None ABSENT-None and signed in open session thereof by the President of said Common Council, this 2d day of March 1927. L. C. MAIRE President Pro Tempore of the Common Council of the City of San Diego, California. I HEREBY CERTIFY that the foregoing ordinance was by a two-thirds vote of all the members of the said Common Council, present, put on its final passage at its first reading, this 2d day of March 1927. ALLEN H. WRIGHT City Clerk of the City of San Diego, California, and Ex-Officio Clerk of the Common Council of the said City of San Diego. (SEAL) By FRED W. SICK, Deputy. I HEREBY APPROVE the foregoing ordinance this L²d cday of March 1927. EST: Mayor Pro Tempore of the City of San Diego, California. (SEAL) ATTEST: ALLEN H. WRIGHT City Clerk of the City of San Diego, California. By FRED W. SICK, Deputy. ORDINANCE NO. 10936 AN ORDINANCE APPROPRIATING THE SUM OF \$800.00 FROM THE RE-SERVE FUND OF THE CITY OF SAN DIEGO, FOR THE PURPOSE OF RE-PAIRING NATIONAL AVENUE AND OTHER STREETS IN THE TERRITORY EAST OF 42ND STREET DAMAGED BY THE RECENT STORM. WHEREAS, National Avenue and other streets in the territory east of 42nd Street were so seriously damaged during the recent storms as to make them dangerous to public travel; and recent stream WHEREAS, in order to protect the public safety, it is necessary that said streets be immediately repaired, NOW, THEREFORE, BE IT ORDAINED By the Common Council of The City of San Diego, as follows: Section 1. That the sum of eight hundred dollars (\$800.00), or so much thereof as may be necessary, be, and the same is hereby set aside and appropriated out of the Reserve Fund of The City of San Diego, for the purpose only and exclusively of repairing National Avenue and other streets in the territory east of 42nd Street, in The City of San Diego, dam aged by the recent storm. Section 2. This is an ordinance for the immediate preservation of the public peace, health and safety, and one of urgency, and shall take effect and be in force from and after its passage and approval. AUDITOR'S CERTIFICATE. I HEREBY CERTIFY that the appropriation made, or indebtedness incurred, by reason of the provisions of the annexed ordinance, can be made or incurred without the violation of any of the provisions of the Charter of the City of San Diego, California. Dated 3-2-1927 H. L. MOODY Auditor of the City of San Diego, California. Passed and adopted by the Common Council of the City of San Diego, California, this 2d day of March 1927, by the following vote, to-wit: AYES---Councilmen Bruschi, Heilbron, Held, Maire and Stewart NOES---None ABSENT-None and signed in open session thereof by the President of said Common Council, this 2d day of March 1927. L. C. MAIRE President Pro Tempore of the Common Council of the City of San Diego, California. I HEREBY CERTIFY that the foregoing ordinance was by a two-thirds vote of all the members of the said Common Council, present, put on its final passage at its first reading, this 2d day of March 1927. ALLEN H. WRIGHT City Clerk of the City of San Diego, California, and Ex-Officio Clerk of the Common Council of the said City of San Diego.

(SEAL)

By FRED W. SICK, Deputy.

I HEREBY APPROVE the foregoing ordinance this 2d day of March 1927. Pro Tempore L. C. MAIRE Mayor/of the City of San Diego, California. (SEAL) ATTEST: ALLEN H. WRIGHT City Clerk of the City of San Diego, California. By FRED W. SICK, Deputy.

ORDINA NCE NO. 10937

AN ORDINANCE APPROPRIATING THE SUM OF \$20,000.00 FROM THE SUTHERLAND DAM BOND FUND OF THE CITY OF SAN DIEGO, FOR THE PURPOSE OF PROVIDING FUNDS FOR ENGINEERING, INSPECTION AND SUPERVISION OF WORK IN CONNECTION WITH THE CONSTRUCTION OF THE SUTHERLAND DAM.

BE IT ORDAINED By the Common Council of The City of San Diego, as follows: Section 1. That the sum of twenty thousand dollars (\$20,000.00), or so much there of as may be necessary, be, and the same is hereby set aside and appropriated out of the Sutherland Dam Bond Fund of The City of San Diego, for the purpose only and exclusively of providing funds for engineer, inspection and supervision of work in connection with the construction of the Sutherland Dam.

Section 2. This ordinance shall take effect and be in force on the thirty-first day from and after its passage and approval.

AUDITOR'S CERTIFICATE. I HEREBY CERTIFY that the appropriation made, or indebtedness incurred, by reason of the provisions of the annexed ordinance, can be made or incurred without the violation of any of the provisions of the Charter of the City of San Diego, California.

Dated 3-2-1927.

H. L. MOODY

Auditor of the City of San Diego, California.

Passed and adopted by the Common Council of the City of San Diego, California, this 2d day of March 1927, by the following vote, to-wit: AYES---Councilmen Bruschi, Heilbron, Held, Maire and Stewart NOES---None ABSENT-None

and signed in open session thereof by the President of said Common Council, this 2d day of March 1927. L. C. MAIRE President Pro Tempore of the Common Council of the City of San Diego, California. I HEREBY CERTIFY that the foregoing ordinance was by a two-thirds vote of all the members of the said Common Council, present, put on its final passage at its first reading, this 2d day of March 1927. ALLEN H. WRIGHT City Clerk of the City of San Diego, California, and Ex-Officio Clerk of the Common Council of the said City of San Diego. (SEAL) By FRED W. SICK, Deputy. I HEREBY APPROVE the foregoing ordinance this 2d day of March 1927. (SEAL) ATTEST: L. C. MAIRE ALLEN H. WRIGHT Mayor Pro Tempore of the City of San Diego, California City Clerk of the City of San Diego, California. By FRED W. SICK, Deputy. ORDINANCE NO. 10938 AN ORDINANCE APPROPRIATING THE SUM OF \$500.00 FOR THE PUR-CHASE OF MATERIAL FOR THE REPAIR OF THE BRIDGE CROSSING MISSION VALLEY OPPOSITE MURRAY CANYON. WHEREAS, the bridge crossing Mission Valley opposite Murray Canyon, in The City of San Diego, was seriously damaged during the recent storm; and WHEREAS, in order to protect the public safety, it is necessary that said bridge be immediately repaired, NOW, THEREFORE, BE IT ORDAINED By the Common Council of The City of San Diego, as follows: Section 1. That the sum of five hundred dollars (\$500.00), or so much thereof as may be necessary, be, and the same is hereby set aside and appropriated out of the Reserve Fund of The City of San Diego, for the purpose only and exclusively of purchasing necessary material for the bridge crossing Mission Valley opposite Murray Canyon, in The City of San Diego, damaged by the recent storm. Section 2. This is an ordinance for the immediate preservation of the public peace, health and safety, and one of urgency, and shall take effect and be in force from and after its passage and approval. AUDITOR'S CERTIFICATE. I HEREBY CERTIFY that the appropriation made, or indebtedness incurred, by reason of the provisions of the annexed ordinance, can be made or incurred without the violation of any of the provisions of the Charter of the City of San Diego, California. Dated 3-2-1927. H. L. MOODY Auditor of the City of San Diego, California. Passed and adopted by the Common Council of the City of San Diego, California, this 2d day of March 1927, by the following vote, to-wit: AYES --- Councilmen Bruschi, Heilbron, Held, Maire and Stewart NOES---None ABSENT-None and signed in open session thereof by the President of said Common Council, this 2d day of March 1927. L. C. MAIRE President Pro Tempore of the Common Council of the City of San Diego, California. I HEREBY CERTIFY that the foregoing ordinance was by a two-thirds vote of all the members of the said Common Council, present, put on its final passage at its first reading, this 2d day of March 1927. ALLEN H. WRIGHT "City Clerk of the City of San Diego, California, and Ex-Officio Clerk of the Common Council of the said City of San Diego. (SEAL) By FRED W. SICK, Deputy. I HEREBY APPROVE the foregoing ordinance this 2d day of March 1927. (SEAL) ATTEST: L. C. MAIRE ALLEN H. WRIGHT Mayor Pro Tempore of the City of San Diego, California. City Clerk of the City of San Diego, California. By FRED W. SICK, Deputy. ORDINANCE NO. 10939

> ORDINANCE A PPROPRIATING THE SUM OF \$2,000.00 FROM THE RESERVE FUND OF THE CITY OF SAN DIEGO, FOR THE PURPOSE OF REPAIRING THE FOOTINGS OF THE BRIDGE ACROSS TEXAS STREET

> > AND ADAMS AVENUE.

WHEREAS, the footings of the bridge on Adams Avenue, at Texas Street, in The City of San Diego, were seriously damaged during the recent storm; and

WHEREAS, in order to protect the public safety, it is necessary that the fostings of said bridge be immediately repaired, NOW, THEREFORE,

BE IT ORDAINED By the Common Council of The City of San Diego, as follows:

Section 1. That the sum of two thousand dollars (\$2000.00), or so much thereof as may be necessary, be, and the same is hereby set aside and appropriated out of the Reserve Fund of The City of San Diego, for the purpose only and exclusively of repairing the footings of the bridge on Adams Avenue, at Texas Street, in The City of San Diego, damaged by the recent storm.

Section 2. This is an ordinance for the immediate preservation of the public peade, health and safety, and one of urgency, and shall take effect and be in force from and after its passage and approval.

AUDITOR'S CERTIFICATE. I HEREBY CERTIFY that the appropriation made, or indebtedness incurred, by reason of the provisions of the annexed ordinance, can be made or incurred without the violation of any of the provisions of the Charter of the City of San Diego, California.

Dated 3-2-1927

AN

H. L. MOODY

Auditor of the City of San Diego, California. Passed and adopted by the Common Council of the City of San Diego, California, this 2d day of March 1927, by the following vote, to-wit: AYES --- Councilmen Brugchi, Heilbron, Held, Maire and Stewart NOES---None ABSENT-None and signed in open session thereof by the President of said Common Council, this 2d day of March 1927. L. C. MAIRE

President Pro Tempore of the Common Council of the City of San Diego, California.

I HEREBY CERTIFY that the foregoing ordinance was by a two-thirds vote of all the members of the said Common Council, present, put on its final passage at its first reading, this 2d day of March 1927.

ALLEN H. WRIGHT

City Clerk of the City of San Diego, California, and Ex-Officio Clerk of the Common Council of the said City of San Diego. By FRED W. SICK, Deputy.

(SEAL)

I HEREBY APPROVE the foregoing ordinance this 2d day of March 1927.

(SEAL) ATTEST: ALLEN H. WRIGHT City Clerk of the City of San Diego, California. By FRED W. SICK, Deputy. E. C. MAIRE Mayor Pro Tempore of the City of San Diego, California.

ORDINANCE NO. 10940

AN ORDINANCE APPROPRIATING THE SUM OF \$1000.00 FROM THE RE-SERVE FUND OF THE CITY OF SAN DIEGO, FOR THE PURPOSE OF RE-PAIRING CERTAIN PROPERTY BELONGING TO THE CITY OF SAN DIEGO OPPOSITE SUNSET CLIFFS SUBDIVISION.

WHEREAS, certain property belonging to The City of San Diego opposite the Sunset Cliffs Subdivision was so seriously damaged by the recent storm as to make it dangerous to public travel; and

WHEREAS, in order to protect the public safety, it is necessary that the said property be immediately repaired, NOW, THEREFORE,

BE IT ORDAINED By the Common Council of The City of San Diego, as follows:

Section 1. That the sum of one thousand dollars (\$1000.00), or so much thereof as may be necessary, be, and the same is hereby set aside and appropriated out of the Reserve Fund of The City of San Diego, for the purpose only and exclusively of repairing the property belonging to The City of San Diego opposite Sunset Cliffs Subdivision, damaged by the recent storm.

Section 2. This is an ordinance for the immediate preservation of the public peace, health and safety, and one of urgency, and shall take effect and be in force from and after its passage and approval.

AUDITOR'S CERTIFICATE. I HEREBY CERTIFY that the appropriation made, or indebtedness incurred, by reason of the provisions of the annexed ordinance, can be made or incurred without the violation of any of the provisions of the Charter of the City of San Diego, California.

Dated 3-2-1927.

H. L. MOODY

Auditor of the City of San Diego, California. Passed and adopted by the Common Council of the City of San Diego, California, this 2d day of March 1927, by the following vote, to-wit: AYES---Councilmen Bruschi, Heilbron, Held, Maire and Stewart NOES---None ABSENT-None

and signed in open session thereof by the President of said Common Council, this 2d day of March 1927.

L. C. MAIRE

President Pro Tempore of the Common Council of the City of San Diego, California.

I HEREBY CERTIFY that the foregoing ordinance was by a two-thirds vote of all the members of the said Common Council, present, put on its final passage at its first reading, this 2d day of March 1927.

ALLEN H. WRIGHT City Clerk of the City of San Diego, California, and Ex-Officio Clerk of the Common Council of the said City of San Diego. By FRED.W. SICK, Deputy.

I HEREBY APPROVE the foregoing ordinance this 2d day of March 1927. (SEAL) ATTEST: L. C. MAIRE

ALLEN H. WRIGHT Mayor Pro Tempore of the City of San Diego, California City Clerk of the City of San Diego, California. By FRED W. SICK, Deputy.

ORDINANCE NO. 10941 AN ORDINANCE CHANGING THE NAME OF A PORTION OF HARBOR VIEW DRIVE TO HARBOR VIEW PLACE AND OF RICE STREET FOR ITS ENTIRE LENGTH TO HARBOR VIEW DRIVE, IN THE CITY OF SAN DIEGO, CALIFORNIA. BE IT ORDAINED by the Common Council of the City of San Diego, California, as follows: Section 1. That the name of Harbor View Drive, in the City of San Diego, California, between Rice Street and Armada Terrace, be, and the same is hereby changed to Harbor View Place. Section 2. That the name of Rice Street, in the City of San Diego, California, for its entire length be, and the same is hereby changed to Harbor View Drive. Section 3. This Ordinance shall take effect and be in force immediately upon its passage and approval. Passed and adopted by the Common Council of the City of San Diego, California, this 2d day of March 1927, by the following vote, to-wit: AYES---Councilmen Bruschi, Heilbron, Held, Maire and Stewart NOES---None

ABSENT-None

2

. *

÷ .

(SEAL)

and signed in open session thereof by the President of said Common Council, this 2d day of March 1927.

L. C. MAIRE

President Pro Tempore of the Common Council of the City of San Diego, California.

I HEREBY CERTIFY that the foregoing ordinance was by a two-thirds vote of all the members of the said Common Council, present, put on its final passage at its first reading, this 2d day of March 1927.

ALL ALLEN H. WRIGHT City Clerk of the City of San Diego, California, and Ex-Officio Clerk of the Common Council of the said City of San Diego (SEAL) I HEREBY APPROVE the foregoing ordinance this 2d day of March 1927. (SEAL) ATTEST: L. C. MAIRE ALLEN H. WRIGHT Mayor Pro Tempore of the City of San Diego, California City Clerk of the City of San Diego, California. By FRED W. SICK, Deputy.

276ORDINANCE NO. 10942 AN ORDINANCE DEFINING AND DECLARING THE PLAN OF HARBOR IM-PROVEMENT FOR THE BAY OF SAN DIEGO, WITHIN THE CITY OF SAN DIEGO. BE IT ORDAINED, By the Common Council of the City of San Diego, as follows: Section 1. That the Harbor of the Bay of San Diego, in the City of San Diego, be developed in accordance with the plan shown upon that certain blueprint annexed hereto and made a part hereof and marked Exhibit "A"; and in accordance with the recommendations contained in that certain report of the Harbor Commission of the City of San Diego dated March 14, 1924, a copy of which said report is attached hereto, made a part hereof, and marked Exhibit "B". Section 2. This ordinance shall take effect and be in force on the thirty-first day from and after its passage and approval. Passed and adopted by the Common Council of the City of San Diego, California, this 2nd day of March 1927, by the following vote, to-wit: AYES --- Councilmen Bruschi, Heilbron, Held, Maire and Stewart NOES---None ABSENT-None and signed in open session thereof by the President of said Common Council this 2nd day of March 1927. L. C. MAIRE President Pro Tempore of the Common Council of the City of San Diego, California. I HEREBY CERTIPY that the foregoing ordinance was by a two-thirds vote of all the members of the said Common Council, present, put on its final passage at its first reading, this 2nd day of March 1927. ALLEN H. WRIGHT City Clerk of the City of San Diego, California, and Ex-Offi-- cio Clerk of the Common Council of the said City of San Diego. (SEAL) By FRED W. SICK, Deputy. I HEREBY APPROVE the foregoing ordinance this 2d day of March 1927. (SEAL) ATTEST: L. C. MAIRE Mayor Pro Tempore of the City of San Diego, Calif-ALLEN H. WRIGHT City Clerk of the City of San Diego, ornia. California. By FRED W. SICK, Deputy. I HEREBY CERTIFY that the above and foregoing is a full, true and correct copy of Ordinances Nos. 10935, 10936, 10937, 10938, 10939, 10940, 10941 and 10942 of the Ordinances of the City of San Diego, California, as adopted by the Common Council of said City on the 2nd day of March 1927 and approved by the Mayor Pro Tempore of said City on the 2nd day of March 1927. ALLEN H. WRIGHT City_Clerk of the City of /San Diego, California. By mrs. 34. ORDINANCE NO. 10943 AU ORDINANCE APPROPRIATING THE SUM OF \$885.00 FROM THE WATER DEPRECIATION FUND FOR THE PURPOSE OF RE-PLACING WATER SERVICES IN PORTION OF CITY HEIGHTS AND CITY HEIGHTS ANNEX NO. 1. BE IT ORDAINED, By the Common Council of The City of San Diego, as follows: Section 1. That the sum of Four Hundred Fifty Dollars (\$450.00), or so much thereof as may be necessary, be, and the same is hereby set aside and appropriated out of the Water Depreciation Fund for the purpose of replacing water services in Alley in Block 4, City Heights Annex No. 1. Section 2. That the sum of Four Hundred Thirty-five Dollars (\$435.00), or so much thereof as may be necessary, be, and the same is hereby set aside and appropriated out of the Water Depreciation Fund for the purpose of replacing water services in Alley in Block 49, City Height s. Section 3. This ordinance shall take effect and be in force and effect on the thirty-

first day from and after its passage and approval. AUDITOR'S CERTIFICATE. I HEREBY CERTIFY that the appropriation made, or indebtedness incurred, by reason of the provisions of the annexed ordinance, can be made or incurred with out the violation of any of the provisions of the ^Charter of the City of ^San Diego, California. Dated 3-5 1927.

H. L. MOODY Auditor of the City of San Diego, California. Passed and adopted by the Common Council of the City of San Diego, California, this 7th day of March, 1927, by the following vote, to-wit: AYES-Councilmen Bruschi, Heilbron, Held, Maire and Stewart NOES-None ABSEIL -None and signed in open session thereof by the President of said Common Council, this 7th day of March, 1927. JOHN L. BACON President of the Common Council of the City of San Diego, California. I HEREBY CERTIFY that the foregoing ordinance was by a two-thirds vote of all the members of the said Common Council, present, put on its final passage at its first reading, this 7th day of March, 1927. ALLEN H. WRIGHT City Clerk of the City of San Diego, California, and ex-officio Clerk of the Common Council of the said City of San Diego. (SEAL) By FRED W. SICK Deputy. I HEREBY APPROVE the foregoing ordinance this 7th day of March, 1927. JOHN L. BACON Mayor of the City of San Diego, California. (SEAL) Attest: ALLEN H. WRIGHT City Clerk of the City of San Diego, California. By FRED W. SICK Deputy.

ORDINANCE AUTHORIZING PURCHASE IN THE OPEN MARKET, WITHOUT ADVERTISING FOR BIDS, OF ONE THREE-QUARTER TON INTERNATIONAL TRUCK; AND APPROPRIATING THE SUM OF \$900.00 FROM FUNDS HEREFOFORE APPROPRIATED BY SECTION 6 OF ORDINANCE NO. LO827 OF ORDINANCES OF CITY OF SAN DIEGO.

BE ET ORDAINED, By the Common Council of The City of San Diego, as follows: Section 1. That the Superintendent of the Purchasing Department be; and he is hereby authorized and directed to purchase in the open market, without advertising for bids, one three-quarter ton International Truck.

Section 2. That the sum of Nine Hundred Dollars (\$900.00), or so much thereof as may be necessary, be, and the same is hereby set aside and appropriated out of funds heretofore set aside and appropriated by Section 1 of Ordinance No. 10827 of the Ordinances of The City of San Diego, for the purpose only and exclusively of purchasing one three-quarter ton-International Truck, the purchase of which is hereinabove authorized. Section 3. This ordinance shall take effect and be in force on the thirty-first day

Section 3. This ordinance shall take effect and be in force on the thirty-first day from and after its passage and approval. AUDITOR'S CERTIFICATE. I HEREBY CERTIFY that the appropriation made, or indebtedness

AUDITOR'S CERTIFICATE. I HEREBY CERTIFY that the appropriation made, or indebtedness incurred, by reason of the provisions of the annexed ordinance, can be made or incurred without the violation of any of the provisions of the Charter of the City of San Diego, California. Dated 3-5 1927.

Auditor of the City of San Diego, California. Passed and adopted by the Common Council of the City of San Diego, California, this 7th day of March, 1927, by the following vote, to-wit: AYES-Councilmen Bruschi, Heilbron, Held, Maire and Stewart NOES-None ABSENT-None

and signed in open session thereof by the President of said Common Council, this 7th day of March, 1927.

JOHN L. BACON

H. L. MOODY

President of the Common Council of the City of San Diego, California. I HEREBY CERFIFY that the foregoing ordinance was by a two-thirds vote of all the members of the said Common Council, present, put on its final passage at its first reading, this 7th day of March, 1927.

ALLEN H. WRIGHT

City Clerkhof the City of San Diego, California, and Ex-Officio Clerk of the Common Council of the said City of San Diego.

(SEAl)

cil of the said City of Sa By FRED W. SICK

Deputy.

11) 14. j

÷ . . .

I HEREBY APPROVE the foregoing ordinance this 7th day of March, 1927. JOHN L. BACON

(SEAL) Attest: Mayor of the City of San Diego, California.

City Clerk of the ^City of San Diego, ^California. By FRED W. SICK

Deputy.

ORDINANCE PROVIDING FOR THE LEASING OF LOP 2, BLOCK 440 OF OLD SAN DIEGO, TO E. C. PALMER.

BE IT ORDAINED, By the Common Council of The City of San Diego, as follows: Section 1. That a majority of the members of the Common Council of The City of San Diego be, and they are hereby authorized to lease Lot 2 of Block 440 of Old San Diego, in the City of San Diego, State of California, to E. C. Palmer, for a term of one year from and after March 3rd, 1927, at a rental of twenty dollars (\$20.00), payable in advance, which said sum shall be accepted as rental for the entire term.

Section 2. This ordinance shall take effect and be in force on the thirty-first day from and after its passage and approval.

Passed and adopted by the Common Council of the City of San Diego, California, this 7th day of March, 1927, by the following vote, to-wit: AVES-Councilmen Bruschi Heilbron Held Maire and Stewart

AYES-Councilmen Bruschi, Heilbron, Held, Maire and Stewart NOES-Hone

ABSENT-None and signed in open session thereof by the President of said Common Council, this 7th day of March, 1927. JOHN L. BACON President of the Common Council of the City of San Diego, California. I HEREBY CERFIFY that the foregoing ordinance was by a two-thirds vote of all the members of the said Common Council, present, put on its final passage at its first reading, this 7th day of March, 1927. ALLEN H. WRIGHT City Clerk of the City of San Diego, California, and Ex-officio (SEAL) Clerk of the Common Council of the said City of San Diego. By FRED W. SICK Deput y. I HEREBY APPROVE the foregoing ordinance this 7th day of March, 1927. JOHN L. BACON Mayor of the City of San Diego, California. (SEAL) Attest: ALLEN H. WRIGHT City Clerk of the City of San Diego, California. By FRED W. SICK Deputy. ORDINANCE NO. 10946 AN ORDINANCE AP ROPRIATING THE SUM OF \$1010.00 FROM THE WATER DEPRECIATION FUND FOR THE PURPOSE OF RE-PLACING MAINS ON PLAYA DEL SUR, GRAVILLA, KOLMAR, . ROSEMONT, ELECTRIC AVENUE AND NEPTUNE PLACE. BE IT ORDAINED, By the Common Council of The City of San Diego, as follows:

Section 1. That the sum of One Thousand Ten Dollars (\$1010.00), or so much thereof as may be necessary, be, and the same is hereby set aside and appropriated out of the Water Depreciation Fund for the purpose, only and exclusively, of replacing depreciated water mains on Playa del Sur, Gravilla Street, Kolmar Street, Rosemont Street, Electric Avenue and Neptine Place, in the City of San Diego. Section 2. This ordinance shall take effect and be in force on the thirty-first day from and after its passage and approval. AUDITOR'S CERTIFICATE. I HEREBY CERTIFY that the appropriation made, or indebtedness incurred, by reason of the provisions of the annexed ordinance, can be made or incurred without the violation of any of the provisions of the Charter of the City of San Diego, California. Dated 3-5 1927. H. L. MOODY Auditor of the City of San Diego, California. Passed and adopted by the Common Council of the City of San Diego, California, this 7th day of March, 1927, by the following vote, to-wit: AYES-Councilmen Bruschi, Heilbron, Held, Maire and Stewart NOES-None ABSEIT -None and signed in open session thereof by the President of said Common Council, this 7th day of March, 1927. JOHN L. BACON President of the Common Council of the City of San Diego, California. I HEREBY CERFIFY that the foregoing ordinance was by a two-thirds vote of all the members of the said Common Council, present, put on its final passage at its first reading, this 7th day of March, 1927. ALLEN H. WRIGHT City Clerk of the City of San Diego, California, and ex-officio Clerk of the Common Council of the said City of San Diego. (SEAL) By FRED W. SICK Deputy. I HEREBY APPROVE 'the foregoing ordinance this 7th day of March, 1927. JOHN L. BACON (SEAL) Attest: Mayor of the City of San Diego, California. ALLEN H. WRIGHT City Clerk of the City of San Diego, California. By FRED W. SICK Deputy. ORDINANCE NO. 10947 AN ORDINANCE APPROPRIATING THE SUM OF \$120.00 FROM THE WATER DEPRECIATION FUND FOR THE PURPOSE OF RE-PLACING DEPRECIATED WATER MAINS IN DEL MONTE AVENUE. BE IT ORDAINED, By the Common Council of The City of San Diego, as follows: Section 1. That the sum of One Hundred Twenty Pollars (\$120.00), or so much thereof as may be necessary, be, and the same is hereby set aside and appropriated out of the Water Depreciation Fund for the purpose only and exclusively of replacing depreciated water mains in Del Monte Avenue, between Ebers Street and Froude Street, in the City of San Diego. Section 2. This ordinance shall take effect and be in force on the thirty-first day from and after its passage and approval. AUDITOR'S CERTIFICATE. I HEREBY CERTIFY that the appropriation made, or indebtedness incurred, by reason of the provisions of the annexed ordinance, can be made or incurred with out the violation of any of the provisions of the Charter of the City of San Diego, California. Dated 3-5 1927. H. L. MOODY Auditor of the City of San Diego, California. Passed and adopted by the Common Council of the City of San Diego, California, this 7th day of March, 1927, by the following vote, to-wit: AYES-Councilmen Bruschi, Heilbron, Held, Maire and Stewart HOES-None ABSEITT-None and signed in open session thereof by the President of said Common Council, this 7th day of March, 1927. JOHN L. BACON . President of the Common Council of the City of San Diego, California I HEREBY CERFIFY that the foregoing ordinance was by a two-thirds vote of all the members of the said Common Council, present, put on its final passage at its first reading, this 7th day of March, 1927. ALLEH H. WRIGHT City. Clerk of the City of San Diego, California, and ex-officio Clerk of the Common Council of the said City of San Diego. (SEAL) By FRED W. SICK, Deputy. I HEREBY APPROVE the foregoing ordinance this 7th day of March, 1927. JOHN L. BACON Mayor of the City of San Diego, California. (SEAL) Attest: ALLEN H. WRIGHT City Clerk of the City of San. Diego, California. By FRED W. SICK . Deputy. . ORDINANCE 10. 10948 AH ORDINANCE GRANTING TO THE UNION OIL COMPANY OF CALIFORNIA, A CORPORATION, AND TO ITS SUCCESSORS AND ASSIGNS, A FRANCHISE AND AUTHORITY TO LAY, CON-STRUCT, OPERATE, MAINTAIN, RENEW, REPAIR AND REMOVE AN OIL PIPE LINE ON CERPAIN STREETS OF THE CITY OF SAU DIEGO, CALIFORNIA, FOR THE TRANSPORT AT ION OF PETROLEMA OIL AND IT'S BY-PRODUCT'S ALONG SAID STREET'S, FOR A TERM OF FIFTY YEARS. WHEREAS, pursuant to the terms and provisions of Ofdinance No. 7949 of the ordinances of The City of San Diego, entitled, "An Ordinance providing for the sale of franchises to lay and maintain oil, refrigeration, hot water, hot air, steam, sea water and any other kind

278

or character of service pipes in the public streets or highways in The City of San Diego; California," approved March 16, 1920, the Union Oil Company of California, a corporation, on the 22nd day of October, 1926, filed its application for the franchise and authority to con-struct, and for a period of fifty (50) years to maintain, operate, repair, renew and remove a pipe line, not exceeding eight (8) inches in diameter, together with service connections not exceeding eight inches in diameter, leading from said pipe line to the property line, for the transportation of petroleum oil and its by-products, in, under, along and across certain public streets and highways and portions the reof and intersecting highways in The City of San Diego, State of-California; and

WHEREAS, the Common Council of said City, by its Resolution No. 39977, determined and proposed to grant such franchise and authority as applied for in said application, together with a statement that it was proposed to grant the said franchise and authority as applied for, and that bids would be received therefor, and that it would be sold, struck off and awarded to the highest cash bidder therefor; and

WHEREAS, said resolution and said notice have been regularly and duly published and advertised as directed by said Common Council and as required by law; and

WHEREAS, the bond required to be given by the successful bidder by said Resolution No. 39977, in the sum of five hundred dollars (\$500.00), has been given and approved by said Common Council; and

WHEREAS, full publication of said notice has been completed and not less than twenty (20) days nor more than thirty (30) days have elapsed since the completion of said publication; and

WHEREAS, on Monday, the 31st day of January, 1927, at the hour of ten o'clock A.M. (being the day and date and time set by said notice for the opening of all sealed bids for said franchise and authority), the sealed bid of the Union Oil Company of California, a corporation, was in open session opened and publicly declared, and there being no other sealed bid or any oral or other bid made at the time of the opening of said sealed bids, or at all, and the said sealed bid of the Union Oil Company of California being the highest cash bid for said franchise and authority, the same was at said time and place so declared, and the said Union Oil Company of California was then declared to be the highest bidder for said franchise and authority by said Common Council, and the said franchise was then and there struck off, sold and awarded to said Union Oil Company of California; and

WHEREAS, by resolution passed and adopted by said Common Council on the 7th day of March, 1927, said Common Council accepted the said bid of the Union Oil Company of California and awarded said franchise and authority to said Union Oil Company of California, and directed that said Union Oil Company of California be granted the said franchise and authority by proper ordinance of final grant of the same, pursuant to the provisions of the City Charter and Ordinance No. 7949 of the ordinances of the City of San Diego; and

WHEREAS, all acts and things essential to the due, proper and legal authorization of this final grant of said franchise and authority have been done by The City of San Diego and said Union Oil Company, grantee, and in due and proper time, form and manner, NOW, THEREFORE BE IT ORDAINED By the Common Council of The City of San Diego, as follows:

Section 1. That the City of San Diego hereby grants to the Union Oil Company of California, a corporation, and its successors and assigns, the franchise and authority to lay, construct, operate, maintain, renew, repair and remove a pipe line, not exceeding eight (8) inches in diameter, together with service connections not exceeding eight (8) inches in diameter leading from said pipe line to the property line, along the streets, for the transportation of petroleum oil and its by-products, in, under, along and across the following described public highways and portions thereof and intersecting highways of The City of San Diego, to-wit:

Sixteenth Street, from the northeasterly line of Newton Avenue to the southerly line of Logan Avenue; that certain alley running northwest and southeast through Blocks 137 and 138 of Mannassee and Schiller's Addition, as per Map No. 209, filed July 11, 1870, in the office of the County Recorder of San Diego County, California; from the northwesterly line of Sigsbee Street to the northwesterly terminus of said alley at the south line of Sherman's Addition, as per Map No. 856, filed February 18, 1899, in the office of said County Recorder of said San Diego County; for the term of fifty (50) years from and after the date of the adopteion of this ordinance.

Section 2. Work to construct, lay, operate, maintain, renew, repair and remove pipe lines for the purpose cof transporting petroleum oil and its by-products, in conformity with the terms and provisions of this ordinance, or to exercise any other privilege whatever under the terms of this franchise, shall be commenced in good faith within not more than two (2) months from the granting of this franchise, and if not so commenced within said time said franchise so granted shall be declared forfeited by said Common Council. Said work must be completed within not more than one year thereafter, and if not so completed within said time said franchise so granted will be forfeited by said Common Council; provided, that for good cause shown said Common Council may by resolution extend the time for the completion thereof

279

. . .

not exceeding three (3) months.

Section 3. The franchise granted by the terms and provisions of this ordinance is upon the following conditions and limitations:

(1) The grantee of said franchise, its successors and assigns, shall file with the Clerk of said The City of San Diego, during the first fifteen days of February of each year after the taking effect of the ordinance granting the said franchise and during the same period each successive years thereafter until the term of the franchise shall have expired, a statement, verified by the oath of said grantee, its successors or assigns, showing the total gross receipts arising from the use, operation or possession of said franchise for the preceding calendar year (or fraction thereof for the first and last years, as the case may be); and said grantee, or its successors or assigns, shall thereupon pay, as a rental for that portion or those portions of the streets, highways, roads or alleys of The City of San Diego exclusively occupied by the grantee of this franchise, to the said City Clerk, for said The City of San Diego, the aggregate sum of two per cent. (2%) of the gross annual receipts, as shown by said statement. The payment of said percentage of gross receipts by said grantee, or its successors or assigns, to The City of San Diego, shall begin upon the taking effect of the ordinance granting this franchise.

Any refusal by said grantee, it's successors or assigns, to file said verified statement, or to pay said percentage of said gross annual receipts, as hereinabove provided, within the time above provided, shall constitute a ground for forfeiture of said franchise, and all rights granted thereby.

The Mayonand Common Council of The City of San Diego may, after said statement is made, inspect and examine the books of the grantee of this franchise, or its successors or assigns at its place of business, and may cause the some to be examined by an expert accountant, and may examine under oath any and all of its officers and agents, for the purpose of ascertaining the gross annual receipts under this franchise.

o' '

(2) The grantee of this franchise and its successors and assigns shall have the right to construct, maintain, operate, renew, repair and remove such traps, manholes, appliances and attachments as may be necessary to properly maintain oil pipes and service connections constructed under this franchise, and said traps, manholes, appliances and attachments shall at all times be kept flush with the surface of the highway, and so located as to conform to any order of the Common Council in regard thereto, and not to interfere with the use of the highway as a public street or highway.

Said grantee, and its successors and assigns, shall also have the right, subject to to such regulations as are now or may hereafter be in force, to make all necessary excavations in said highways for the construction and repair of said pipe lines, service connections, traps, manholes, appliances and attachments, or either or any of them. All pipes, conduits, service connections, traps, manholes, attachments and appliances constructed or mainteined under the provisions of this franchise shall be constructed and maintained in accordance and in conformity with all of the laws of the State of California, and such ordinances, rules ard regulations now in force or hereafter adopted or prescribed by the Common Council of The City of San Diego; provided, however, that all pipes laid under the terms and provisions of this franchise shall not exceed eight (8) inches in diameter.

The work of laying, repairing, constructing and removing all pipes, service connections, traps, manholes, attachments and appliances shall be conducted with the least possible hindrance to the use of the highways of said City, and as soon as the laying, constructing, repairing or removing of any pipe, service connection, trap, manhole, attachment or appliances is completed, all portions of the highways which have been excavated or otherwise injured shall be placed in as good condition as the same were in before the constructing, maintaining, operating, renewing, repairing or removal of any pipe, service connection, trap, manhole, attachment or appliance, and to the satisfaction of the Common Council of said City.

That if any portion of said highway shall be damaged by reason of breaks or leaks in any pipe laid or constructed under said franchise, the grantee thereof shall at its own expense repair any such damage, and put such highway in as good condition as it was in before such break or leak, to the satisfaction of the Common Council of said City.

(3) The right to grade, sewer, pave, macadamize or otherwise improve or alter or repair the streets, highways and alleys in The City of San Diego, or to change the grade thereof, shall be reserved to The City of San Diego, such work to be done so as to interfere as little as possible with the rights and privileges enjoyed by the grantee of this franchise, under the terms and provisions thereof.

The grantee, or its successors or assigns, shall change the location of the pipes and conduits or other appliances placed in the City streets so as to comply with any change of grade of said streets or highways ordered by the Common Council of said City, and shall maintain and operate said pipes and conduits at all times in accordance with the ordinances and laws of The City of San Diego relating to the government and control of the use of the streets. All changes in the location of pipes, conduits or appliances of any kind or character used in connection with said pipe line which may be required by the terms and provisions of this ordinance shall be made at the expense of the grantee, or its successors or assigns. The grantee and its successors and assigns, shall waive any and all claims for damages against said City caused by reason of any grading, sewering, paving, macadamizing or otherwise improving, altering or repairing any of said streets, highways or alleys.

(4) The grantee of this franchise, and its successors and assigns shall have the right, during the period for which said franchise is granted, to transport petroleum oil and its by-products through said pipe lines and service connections.

(5) Said grantee shall not sell, transfer nor assign this franchise, or the rights and privileges granted thereby, without the consent of the Common Council by ordinance duly and regularly adopted.

(6) This grant of franchise and authority shall be and is subject to the right of a majority of the electors of The City of San Diego, voting at any election at any time thereafter, to repeal, change or modify the said grant, and such right is hereby expressly reserved to said electors.

(7) Any refusal or failure by said grantee, or its successors or assigns, to comply with any of the terms and conditions of this franchise shall constitute ground for forfeiture of said franchise, and all the rights granted hereunder.

(8) In the event that this franchise is forfeited for any reason the grantee, or its successors or assigns, shall thereafter remove all pipes, conduits, attachments, appliances and equipment of every kind and character belonging to said grantee from the streets, high-ways and alleys of The City of San Diego, and put the streets, highways and alleys in as good condition as they were in prior to such removal.

Section 5. This ordinance shall take effect and be in forde on the thirty-first day from and after its passage and approval.

Passed and adopted by the Common Council of the City of San Diego, California, this 7th day of March, 1927, by the following vote, to-wit:

AYES-Councilmen Bruschi, Heilbron, Held, Maire and Stewart

NOES-None ABSENT-None

and signed in open session thereof by the President of said Common Council, this 7th day of March, 1927. JOHN L. BACON President of the Common Council of the City of San Diego, California I HEREBY CERTIFY that the foregoing ordinance was by a two-thirds vote of all the members of the said Common Council, present, put on its final passage at its first reading, this 7th day of March, 1927. ALLEN H. VRIGHT City Clerk of the City of San Diego, California, and Ex-officio (SEAL) Clerk of the Common Council of the said City of San Diego. By FRED W. SICK Deputy. I HEREBY APPROVE the foregoing ordinance this 7th day of March, 1927. JOHN L. BACON (SEAL) Mayor of the City of San Diego, California. Attest: ALLEN H. WRIGHT City Clerk of the City of San Diego, California. By FRED W. SICK Deputy.

> ORDINANCE APPROPRIATING THE SUM OF \$50,000.00 FROM THE SUTHERLAND DAM BOND FUND OF THE CITY OF SAN DIEGO, FOR THE PURPOSE OF PROVIDING LABOR, EQUIPMENT AND APPURTENANCES FOR THE INSTALLATION OF A PUMPTING PLANT AL RIVERVIEW, ON THE SAN DIEGO RIVER.

BE IT ORDAINED By the Common Council of The City of San Diego, as follows:

Section 1. That the sum of fifty thousand dollars (\$50,000.00), or so much thereof as may be necessary, be, and the same is hereby set aside and appropriated our of the Sutherland Dam Bond Fund of The City of San Diego, for the purpose only and exclusively of provid ing the labor, equipment and appurtenances necessary for the installation of a pumping plant at Riverview, on the San Diego River, in the County of San Diego, State of California. Section 2. This ordinance shall take effect and be in force on the thirty-first day from and after its passage and approval. AUDITOR'S CERTIFICATE. I HEREBY GERTIFY that the appropriation made, or indebtedness incurred, by reason of the provisions of the annexed ordinance, can be made or incurred without the violation of any of the provisions of the Charter of the City of San Diego, California. Dated 3-7-1927. H. L. MOODY Auditor of the City of San Diego, California. Passed and adopted by the Common Council of the City of San Diego, California, this 7th day of March, 1927, by the following vote, to-wit: AYES-Councilmen Bruschi, Heilbron, Held, Maire and Stewart HOE S-None ABSEIT-None and signed in open session thereof by the President of said Common Council, this 7th day of March, 1927. JOHN L. BACON President of the Common Council of the City of San Diego, California I HEREBY CERTIFY that the foregoing ordinance was by a two-thirds vote of all the members of the said Common Council, present, put on its final passage at its first reading, this 7th day of March, 1927. ALLEN H. WRIGHT City Clerk of the City of San Diego, California, and ex-officio (SEAL) Clerk of the Common Council of the said City of San Diego. By FRED W. SICK Deputy. I HEREBY APPROVE THE foregoing ordinance this 7th day of March, 1927. JOHN L. BACON Mayor of the City of San Diego, California. (SEAL) Attest: ALLEN H. WRIGHT City Clerk of the City of San Diego, California. By FRED W. SICK Deputy. ORDINANCE NO. 10950 AN ORDINANCE APPROPRIATING THE SUM OF \$1000.00 FROM THE RESERVE FUND OF THE CITY OF SAN DIEGO, FOR THE PURPOSE OF REPAIRING THE ELECTRIC WIRING SYSTEM AT THE CITY JAIL AND POLICE STATION. WHEREAS, the electric wiring system at the City Jail and Police Station in The City of San Diego is in an unsafe and dangerous condition; and WHEREAS, in order to protect the public safety, it is necessary that said system be immediately repaired, and that funds be made immediately available therefor, NOW, THEREFORE BE IT ORDAINED By the Common Council of The City of San Diego, as follows: Section 1. That the sum of one thousand dollars (\$1000.00), or so much thereof as may be necessary, be, and the same is hereby set aside and appropriated out of the Reserve Fund of The City of San Diego, for the purpose only and exclusively of repairing the electric wiring system at the City Jail and Police Stateion. Section 2. This is an ordinance for the immediate preservation of the public pease, health and safety, and one of urgency, and shall take effect and be in force from and after its passage and approval. AUDIT OR'S CERTIFICATE. I HEREBY CERTIFY that the appropriation made, or indebtedness incurred, by reason of the provisions of the annexed ordinance, can be made or incurred without the violation of any of the provisions of the Charter of the City of San Diego, California. Dated 3-7-1927. H. L. MOODY

Auditor of the City of San Diego, California. Passed and adopted by the Common Council of the City of San Diego, California, this 7th day of March, 1927, by the following vote, to-wit: AYES-Councilmon Bruschi, Heilbron, Held, Maire and Stewart NOES-None ABSENT-None and signed in open session thereof by the President of said Common Council, this 7th day of March, 1927. JOHN L. BACON President of the Common Council of the City of San Diego, California. I HEREBY CERFIFY that the foregoing ordinance was by a two-thirds vote of all the members of the said Common Council, present, put on its final passage at its first reading, this 7th day of March, 1927. ALLEN H. WRIGHT City Clerk of the City of San Diego, California, and Ex-officio Clerk of the Common Council of the said City of San Diego. By FRED W. SICK (SEAL) Deputy. I HEREBY APPROVE the foregoing ordinance this 7th day of March, 1927. JOHN L. BACON (SEAL) Attest: Mayor of the City of San Diego, California. ALLEN H. WRIGHT City Clerk of the City of San Diego, California. By FRED W. SICK Deputy. A O R D I N A N C E NO. 10951 AN ORDINANCE GRANFING TO THE SAN DIEGO AND ARIZONA RAILWAY COMPANY, A CORPORATION, PERMISSION TO CON-STRUCT, OPERATE AND MAINTAIN SPUR TRACKS ON N STREET BETWEEN THIRTY-FIRST STREET AND A SIDE TRACK OF THE . SAN DIEGO AND ARIZONA RAILWAY COMPANY.

281

BE IT ORDAINED by the Common Council of the City of San Diego, as.follows: Section 1. Permission is hereby granted to the San Diego and Arizona Railway Company, a corporation, to lay down, construct, operate and maintain an industrial railway spur track upon and along N Street in the City of San Diego, State of California, extending from the side track of San Diego and Arizona Railway Company located on N Street, to the easterly property line of Thirty-first Street over and beyond the southerly curb line of N Street at location particularly shown upon blue print map attached hereto, marked Exhibit "A" and by reference thereto incorporated herein and made a part hereof, and to change the location of the end of said side track as now in place so as to connect with said spur track to be constructed as shown on said blue print marked Exhibit "A", hereto attached.

This permission is granted and accepted on the following express conditions: First: That said spur track shall be kept and maintained at the official grade of such streets over which the same shall pass, as such official grade is now or may hereafter be established or changed, and the City hereby reserves the right to grade, curb, sever, macademize have gutter culvert or otherwise improve or repair or reimprove any part of

macadamize, pave, gutter, culvert, or otherwise improve or repair or reimprove any part of said streets over which said spur track may be laid, and to lay down or relay pipes for water, gas, electrical conduit, sewers, or other purposes;

Second: That said Company shall pave or repave, and keep in repair said street, or streets, between the rails of each track, and also between the tracks, and for at least two feet on each side thereof;

Third: That said railway company shall allow any other person doing business along the line of said spurs to use the same upon such compensation as the Common Council shall determine to be reasonable for such privilege.

Fourth: That all cars shall be operated upon such spur track in such manner as to cause the least possible obstruction to ordinary public travel along or across the same, and no cars shall be allowed to remain on said spur track for a longer period of time than is necessary to expeditiously load or unload the same;

Fifth: The rights and privileges granted by this ordinance are made upon the further condition that said spur shall be at all times subject to regulation of the Common Council, and the City may at all times insist and have the right, at the election of said Common Council, to take over the said spur from the said railway company, its successors and assigns, on the payment of the appraised value thereof, one of the appraisers to be named by the said Common Council, one by the said railway company, and in case they cannot agree, those two to name a third; provided, that nothing herein contained shall be so construed as to prevent the Common Council from altering, amending or repealing this grant, or amending or repealing this ordinance in any and all respects;

Sixth: That said The City of San Diego shall have the right to use said spur track at any time, without cost to said The City of San Diego;

Seventh: That the permission granted by this Ordinance shall be revocable at the will of the Common Council of The City of San Diego.

Section 2. It is expressly provided that nothing herein contained shall be construed to extend the permit or time of any franchise heretofore granted either to petitioner or to any other steam railway company.

Section 3. The above permission is granted upon the further express condition that said San Diego and Arizona Railway Company shall pay to The City of San Diego the sum of Twenty-five Dollars (\$25.00) per year, payable in advance, as rental for each year that said spur track is in place. This rental shall be subject to change at the pleasure of the said Common Council.

Section 4. This ordinance shall take effect and be in force on the thirty-first day from and after its passage and approval.

Passed and adopted by the Common Council of the City of San Diego, California, this 7th day of March, 1927, by the following vote, to-wit:

AYES-Councilmen Bruschi, Heilbron, Held, Maire and Stewart

NOES-None

282

ABSEIT -None

and signed in open session thereof by the President of said Common Council, this 7th day of March, 1927.

JOHN L. BACON

Deputy.

President of the Common Council of the City of San Diego, California. I HEREBY CERTIFY that the foregoing ordinance was by a two-thirds vote of all the members of the said Common Council, present, put on its final passage at its first reading, this 7th day of March, 1927.

ALLEN H. WRIGHE

City Clerk of the City of San Diego, California, and Ex-Officio Clerk of the Common Council of the said City of San Diego. By ERED W. SICK

(SEAL)

HEREBY APPROVE the foregoing ordinance this 7th day of March, 1927. JOHN L. BACON test: Mayor of the City of San Dicgo. California.

(SEAL) Attest: ALLEN H. WRIGHE

City Clerk of the City of San Diego, California.

By FRED W. SICK

Deputy.

O R D I N A N C E 40. 10952 AN ORDINANCE APPROPRIATING THE SUM OF \$6000.00 FROM THE RESERVE FUND OF THE CITY OF SAN DIEGO, FOR THE PURPOSE OF PROVIDING FUNDS FOR EMERGENCY WORK OCCASIONED BY THE RECENT FLOODS, AND FOR THE PURPOSE OF PAYING THE CLAIM OF F. A. EINER FOR CASEMENT'S AROUND THE WELLS AT THE RIVERVIEW PUMPING PLANT.

WHEREAS, the public interest and necessity demands the immediate repair of trucks and equipment used by the Operating Department in emergency work occasioned by the recent floods; and

WHEREAS, the public interest and necessity also demanded that casements be installed around the wells at the Riverview Pumping Plant, at Riverview, in the County of San Diego, State of California; and

WHEREAS, said work of installing said casements was ordered by the Manager of Operation in order to preserve said wells from damage by the recent flood along the San Diego River; and

WHEREAS, it is necessary that funds be made immediately available for all of the said work, NOW, THEREFORE,

BÉ IT ORDAINED By the Common. Council of The City of San Diego, as follows:

Section 1. That the sum of five thousand dollars (\$5000.00), or so much thereof as may be necessary, be, and the same is hereby set aside and appropriated out of the Reserve Fund of The City of San Diego, for the use and purpose only and exclusively of repairing aut b trucks damaged by the recent floods, and for emergency work occasioned by said floods, and for the repair of other equipment in use by the Operating Department of said City for such emergency work, and for such incidental work as may be necessary to repair damages to city property occasioned by said floods.

Section 2. That the sum of one thousand dollars (\$1000.00), or so much thereof as may be necessary, be, and the same is hereby set aside and appropriated out of the Reserve Fund of The City of San Diego, for the purpose only and exclusively of paying the claim of F. A. Einer for casements installed around the wells at the Riverview Punping Plant, on the San Diego River, in the County of San Diego, State of California, under order of the Manager of Operation to preserve said wells from damage by the recent floods.

Section 3. This is an ordinance for the immediate preservation of the public peace, health and safety, and one of urgency, and shall take effect and be in force from the after its passage and approval. AUDIFOR'S CERFIFICATE. I HEREBY CERFIFY that the appropriation made, or indebtedness

AUDITOR'S CERFIFICATE. I HEREBY CERFIFY that the appropriation made, or indebtedness incurred, by reason of the provisions of the amnexed ordinance, can be made or incurred without the violation of any of the provisions of the Charter of the City of San Diego, California. Dated 3-7-1927.

H. L. MOODY Auditor of the City of San Diego, California. Passed and adopted by the Common Council of the City of San Diego, California, this

7th day of March, 1927, by the following vote, to-wit: AYES-Councilmen Bruschi, Heilbron, Held, Maire and Stewart NOES-None ABSENT-None

and signed in open session thereof by the President of said Common Council, this 7th day of March, 1927.

JOHN L. BACON

President of the Common Council of the City of San Diego, California. I HEREBY CERTIFY that the foregoing ordinance was by a two-thirds vote of all the members of the said Common Council, present, put on its final passage at its first reading, this 7th day of March, 1927.

ALLEN H. WRIGHT

City Clerk of the City of San Diego, Galifornia, and ex-officio Clerk of the Common Council of the said City of San Diego. By FRED V. SICK

(SEAL)

(SEAL) Attest:

Deputy.

I HEREBY APPROVE the foregoing ordinance this 7th day of March, 1927.

JOHN L. BACON

'Mayor of the City of San Diego, California.

ALLEN H. WRIGHT City Clerk of the City of San Diego, California. By FRED W. SICK

· Deputy.

I HEREBY CERTIFY that the above and foregoing is a full, true and correct copy of Ordinances Nos. 10943, 10944, 10945, 10946, 10947, 10948, 10949, 10950, 10951, 10952, of the Ordinances of the City of San Diego as adopted by the Common Council of said City and approved by the Mayor of said City on the 7th, day of March, 1927.

ALLEN H. WRIGHT City Clerk of the City of San Diego, California. Deputy.

OR D I N A N C E NO. 10953 AN ORDINANCE ESTABLISHING THE GRADE OF GEORGIA STREET, IN THE CITY OF SAN DIEGO, CALIFORNIA, BETWEEN THE NORTH-ERLY LINE OF CYPRESS AVENUE AND THE SOUTHERLY LINE OF ROBINSON AVENUE.

BE IT QRDAINED by the Common Council of the City of San Diego, as follows: Section 1. That the grade of Georgia Street, in the City of San Diego, California, between the northerly line of Cypress Avenue and the southerly line of Robinson Avenue, be, and the same is hereby extablished as follows: • At the intersection of the westerly line of Georgia Street with the northerly line of

Cypress Avenue, establish the grade elevation at 284.00 feet; at a point on the westerly line of Georgia Street, distant 280.00 feet northerly from the northerly line of Cypress Avenue, establish the grade elevation at 288.00 feet.

At a point on the westerly line of Georgia Street, distant 200 feet northerly from the last named point, establish the grade elevation at 296.00 feet; at the intersection of the westerly line of Georgia Street with the southerly line of Robinson Avenue, establish the grade elevation at 312.00 feet.

At the intersection of the easterly line of Georgia Street with the northerly line of Cypress Avenue, establish the grade elevation at 283.00 feet; at the intersection of the easterly line of Georgia Street with the southerly line of Florida Court, establish the grade elevation at 285.87 feet; at the intersection of the easterly line of Georgia Street with the northerly line of Florida Court, establish the grade elevation at 286.44 feet; at a point on the easterly line of Georgia Street, distant 39.26 feet northerly from the northerly line of Florida Court, establish the grade elevation at 287.00 feet; at the intersection of the easterly line of Georgia Street with the southerly line of Georgia Court, establish the grade elevation at 293.46 feet; at a point on the easterly line of Georgia Street, distant 28.52 feet northerly from the southerly line of Georgia Court, establish the grade elevation at 295.00 feet; at the intersection of theneasterly line of Georgia Street, distant 28.52 feet northerly from the southerly line of Georgia Street with the northerly line of Georgia Court, establish the grade elevation at 295.12 feet; at the intersection of the easterly line of Georgia Street with the southerly line of Robinson Avenue, establish the grade elevation at 311.00 feet.

Section 2. And the grades of said Georgia Street, between the points hereinbefore mentioned shall have a uniform ascent and descent.

All of said grade elevations to be above the datum line of levels, as fixed by Ordinance No. 3950 of the ordinances of said City.

Section 3. This ordinance shall take effect and be in force immediately upon its passage and approval.

284	
	L .
Passed and adopted by the Common Council of the City of San Diego, California, this 14th day of March, 1927; by the following vote, to-wit: AYES-Councilmen Bruschi, Heilbron, Held, Maire and Stewart NOES-None ABSENT-None and signed in open session thereof by the President of said Common Council, this 14th day of March, 1927.	
JOHN L. BACON President of the Common Council of the City of San Diego, Californi I HEREBY CERFIFY that the foregoing ordinance was by a two-thirds vote of all the members of the said Common Council, present, put on its final passage at its first reading, this 14th day of March, 1927. (SEAL) (SEAL) LIEN H. WRIGHT City Clerk of the City of San Diego, California, and ex-officio Clerk of the Common Council of the said City of San Diego. By FRED W. SICK,	
Deputy. I HEREBY APPROVE the foregoing ordinance this 14th day of March, 1927. JOHN L. BACON (SEAL) Attest: ALLEN H. WRIGHT	
City Clerk of the City of San Diego, Californai. By FRED W. SICK, Deputy.	
ORDINANCE ESTABLISHING THE GRADE OF THE ALLEY IN and AMENDED PLAT OF BLOCK 6, HILLCREST ADDITION, /IN THE CITY OF SAN DIEGO, HILLCREST. CALIFORNIA, BETWEEN THE NORTHERLY LINE OF UNIVERSITY AVENUE AND THE SOUTHERLY LINE OF WASHINGTON STREET.	
AND AMENDED PLAT BE IT ORDAINED by the Common Council, of the City of San Diego, California, as foll Section 1. That the grade of the Alley in Block 6, Hillcrest Addition, in the City of San Diego, California, between the northerly line of University Avenue and the southerly line of Washington Street, be, and the same is hereby established as follows: At the intersection of the easterly line of said alley and the northerly line of University Avenue, establish the grade at 281.30 feet. At a point on the easterly line of said alley distant 460 feet northerly from the northerly line of University Avenue, establish the grade at 284.00 feet. At the intersection of the easterly line of said alley and the southerly line of Washington Street, establish the grade at 286.07 feet. At the intersection of the westerly line of said alley and the northerly line of Washington Street, establish the grade at 281.00 feet. At a point on the vesterly line of said alley distant 460.00 feet northerly from the northerly line of University Avenue establish the grade at 282.70 feet. At a point on the vesterly line of said alley distant 460.00 feet northerly from the northerly line of University Avenue establish the grade at 285.90 feet. At the intersection of the westerly line of said alley and the southerly line of Washington Street, establish the grade at 285.90 feet. Section 2. And the grades of said alley between the points hereinbefore mentioned shall have a uniform ascent and descent; all of said grade elevations to be above the datum line of levels as fixed by Ordinance No. 3950 of the Ordinances of said City. Section 3. This Ordinance shall take effect and be in force immediately upon its passage and adopted by the Common Council of the City of San Diego, California, this	ø₩s:_/
14th day of March, 1927, by the following vote, to-wit: AYES-Counci Imen Bruschi, Heilbron, Held, Maire and Stewart NOES-None ABSENT-None and signed in open session thereof by the President of said Common Council, this 14th day of	
JOHN L. BACON President of the Common Council of the City of San Diego, Californi. I HEREBY CERFIFY that the foregoing ordinance was by a two-thirds vote of all the members of the said Common Council, present, put on its final passage at its first reading, this 14th day of March, 1927.	· ·
ALLEN H. WRIGHT City Clerk of the City of San Diego, California, and ex-officio	

(SEAL)

Clerk of the Common Council of the said City of San Diego. By FRED W. SICK,

Deputy. I HEREBY APPROVE the foregoing ordinance this 14th day of March, 1927. JOHN L. BACON

Mayor of the City of San Diego, California. (SEAL) Attest: ALLEN H. WRIGHT City Clerk of the City of San Diego, California.

rk of the C. By FRED W. SICK, Deputy.

ORDINANCE NO. 10955

AN ORDINANCE ESTABLISHING THE GRADE OF JACKDAW STREET, IN THE CITY OF SAN DIEGO, CALIFORNIA, BEFWEEN THE NORTH-ERLY LINE OF BROOKES AVENUE AND THE SOUTHERLY LINE OF WALNUT AVENUE.

BE IT ORDAINED, by the Common Council of the City of San Diego, as follows: Section 1. That the grade of Jackdaw Street, in the City of San Diego, California, between the northerly line of Brookes Avenue and the southerly line of Walnut Avenue, be, and the same is hereby established as follows:

At the intersection of the easterly line of Jackdaw Street with the northerly line of Brookes Avenue, the grade elevation to remain at 247.00 feet; at the intersection of the we sterly line of Jackdaw Street with the northerly line of Brookes Avenue, the grade elevation to remain at 247.50 feet; at the intersection of the easterly line of Jackdaw Street with the southerly line of Brookes Avenue, establish the grade elevation at 247.50 feet; at the intersection of the westerly line of Jackdaw Street with the southerly line of Brookes Avenue, establish the grade elevation at 248.00 feet.

285

At a point on the westerly line of Jackdaw Street, distant 20 feet southerly from the southerly line of Brookes Avenue, establish the grade elevation at 248.20 feet; at a point on the westerly line of Jackdaw Street, distant 40 feet southerly from the last named point, at 248.30 feet; at a point on the westerly line of Jackdaw Street, distant 40 feet southerly from the last named point, establish the grade elevation at 247.80 feet; at a point on the westerly line of Jackdaw Street, distant 40 feet southerly from the last named point, establish the grade elevation at 246.70 feet; at a point on the westerly line of Jackdaw Street, distant 40 feet southerly from the last named point, establish the grade elevation at 245.00 feet; at a point on the vesterly line of Jackdaw Street, distant 20 feet southerly from the last named point, establish the grade elevation at 243.65 feet; at a point on the westerly line of Jackdaw Street, distant 20 feet southerly from the last named point, establish the grade elevation at 243.65 feet; at a point on the westerly line of Jackdaw Street, distant 20 feet southerly from the last named point, establish the grade elevation at 243.65 feet; at a point on the westerly line of Jackdaw Street, distant 20 feet southerly from the last named point, establish the grade elevation at 241.60 feet.

At a point on the easterly line of Jacksaw Street, distant 20 feet southerly from the southerly line of Brookes Avenue, establish the grade elevation at 248.00 feet; at a point on the easterly line of Jackdaw Street, distant 40 feet southerly from the last named point, establish the grade elevation at 248.62 feet; at a point on the easterly line of Jackdaw Street, distant 40 feet southerly from the last named point, establish the grade elevation at 248.50 feet; at a point on the easterly line of Jackdaw Street, distant 40 feet southerly from the last named point, establish the grade elevation at 247.62 feet; at a point on the easterly line of Jackdaw Street, distant 40 feet southerly from the last named point, establish the grade elevation at 246.00 feet; at a point on the easterly line of Jackdaw Street, distant 20 feet southerly from the last named point, establish the grade elevation at 246.00 feet; at a point on the easterly line of Jackdaw Street, distant 20 feet southerly from the last named point, establish the grade elevation at 246.00 feet; at a point on the easterly line of Jackdaw Street, distant 20 feet southerly from the last named point, establish the grade elevation at 244.65 feet; at a point on the easterly line of Jackdaw Street, distant 20 feet southerly from the last named point, establish the grade elevation at 242.60 feet.

At the intersection of Jackdaw Street with Walnut Avenue; at the northeasterly corner, establish the grade elevation at 233.00 feet; at the northwesterly corner, establish the grade elevation at 232.00 feet; at the southwesterly corner, establish the grade elevation at 231.00 feet; at the southeasterly corner, establish the grade elevation at 252.00 feet.

Section 2. And the grades of said Jackdaw Street, between the points hereinbefore mentioned shall have a uniform ascent and descent.

·All of said grade elevations to be above the datum line of levels as fixed by Ordinance No. 3950 of the ordinances of said City.

Section 3. This ordinance shall take effect and be in force immediately upon its passage and approval.

Passed and adopted by the Common Council of the City of San Diego, California, this 14th day of March, 1927, by the following vote, to-wit:

AYES-Councilmen Bruschi, Heilbron, Held, Maire and Stewart

NOES-None ABSENT-None

and signed in open session thereof by the President of said Common Council, this 14th day of March, 1927.

JOHN L. BACON

President of the Common Council of the City of San Diego, California I HEREBY GERFIFY that the foregoing ordinance was by a two-thirds vote of all the members of the said Common Council, present, put on its final passage at its first reading, this 14th day of March, 1927.

ALLEH H. WRIGHT

City Clerk of the City of San.Diego, California, and Ex-Officio Clerk of the Common Council of the said City of San Diego. By FRED W. SICK I HEREBY APPROVE the foregoing ordinance this 14th day of March, 1927. JOHN L. BACON (SEAL) Attest: ALLEN H. WRIGHT. City Clerk of the City of San Diego, California.

By FRED W. SICK Deputy.

ORDINA.NCE NO. 10960

AN ORDINANCE ESTABLISHING THE GRADES OF THE FOLLOWING STREETS IN THE CITY OF SAN DIEGO, CALIFORNIA. L. LORING STREEF BETWEEN THE EASTERLY LINE OF CASS STREEF AND THE EASTERLY LINE OF NORTH.SHORE HIGHLANDS, ACCORDING .TO MAP NO. 1969, FILED IN THE OFFICE OF THE COUNTY RECORD-ER OF SAN DIEGO COUNTY, CALIFORNIA, PRODUCED NORTHWESTERLY.

WILBUR AVENUE BETWEEN THE EASTERLY LINE AND THE NORTHERLY LINE OF BERYL STREET. 3. BERYL STREET BETWEEN THE EASTERLY LINE OF CASS STREET AND THE MORTHERLY PROLONGATION OF THE EASTERLY LINE OF INGRAHAM STREET. 4. LAW STREET BETWEEN THE EASTERLY LINE OF CASS STREET AND THE ESATERLY LINE OF GRESHAM STREET. 5. MISSOURI STREET BETWEEN THE WESTERLY LINE OF DAWES STREET AND THE EASTERLY LINE OF GRESHAM SPREEF. 6. EVERTS STREET.BETWEEN THE SOUTHERLY LINE OF DIAMOND STREET AND THE NORTHERLY LINE OF LORING STREEF. 7. FANUEL STREET BETWEEN THE SOUTHERLY LINE OF DIAMOND STREET AND THE MORTHERLY LINE OF LORING STREET. 8. GRESHAM STREET BETWEEN THE SOUTHERLY LINE OF DIAMOND STREET AND THE NORTHERLY LINE OF LORING STREET. 9. INGRAHAM STREET BETWEEN THE SOUTHERLY LINE OF BERYL STREET AND THE SOUTHERLY LINE OF LORING STREET. 10. MONMOUTH DRIVE BETWEEN THE NORTHEASTERLY LINE OF INGRAHAM STREEP AND THE EASTERLY LINE OF NORTH SHORE HIGHLANDS, ACCORD-ING TO MAP NO. 1969, FILED IN THE OFFICE OF THE COUNTY RECORD-ER OF SAN DIEGO COUNTY, CALIFORNIA. 11. THE UNNAMED LANE IN BLOCK 20, NORTH SHORE HIGHLANDS, ACCORDING TO MAR NO. 1969 FILED IN THE OFFICE OF THE COUNTY RECORDER OF SAN DIEGO COUNTY, CALIFORNIA, BETWEEN WILBUR AVENUE AND INGRAHAM STREET.

BE IT ORDAINED by the Common Council of the City of San Diego, California, as follows:

الاعلاما المسلالين

ار میکند. در منطق و ولود اور

Section 1. That the grade of Loring Street, in the City of San Diego, California between the easterly line of Cass Street and the easterly boundary line of North Shore-Highlands, according to Map No. 1969, filed in the office of the County Recorder of San Diego County, California, produced northwesterly, be and the same is hereby established as follows:

At the intersection of the northerly line of Loring. Street with the easterly line of Cass Street, the grade elevation to remain at 91.50 feet; at the intersection of the southerly, line of Loring Street with the easterly line of Cass Street, the grade elevation to remain at 90.50 feet.

At a point on the northerly line of Loring Street distant 280 feet easterly from the easterly line of Cass Street, establish the grade at 97.00 feet; at a point on the southerly line of Loring Street distant 280 feet easterly from the easterly line of Cass Street, at 96.00 feet.

At the intersection of Loring Street with Dawes Street, at the northwesterly corner, establish the grade at 104.80 feet; at the northeasterly corner at 107.04 feet; at the southeasterly corner, at 106.04 feet; at the southwesterly corner at 103.80 feet.

At the intersection of Loring Street with Everts Street, at the northwesterly corner establish the grade at 120.94 feet; at the northeasterly corner at 123.04 feet. At the intersection of the southerly line of Loring Street with the westerly line of Everts Street, establish the grade at 119.66 feet; at the intersection of the southerly line of Loring Street with the easterly line of Everts Street, at 122.31 feet.

At the intersection of Loring Street with Fanuel Street, at the northwesterly cornet, establish the grade at 136.46 feet; at the northeasterly corner at 138.40 feet; at the intersection of the southerly line of Loring Street with the westerly line of Fanuel Street, at 135.19 feet; at the intersection of the southerly line of Loring Street with the easterly line of Fanuel Street, at 137.60 feet.

At a point on the northerly line of Loring Street distant 220 feet easterly from the intersection of the northerly line of Loring Street with the easterly line or Fanuel Street establish the grade at 142.70 feet; at a point on the northerly line of Loring Street distant 40 feet easterly from the last named point, at 143.40 feet; at a point on the northerly line of Loring Street distant 40 feet easterly from the last named point, at 143.80 feet.

At a point on the southerly line of Loring Street distant 210 feet easterly from the intersection of the southerly line of Loring Street and the easterly line of Fanuel Street establish the grade at 141.70 feet.

At a point on the southerly line of Loring Street distant 40 feet easterly from the last named point, at 142.40 feet; at a point on the southerly line of Loring Street distant 40 feet easterly from the last named point, at 142.80 feet.

At the intersection of Loring Street and Gresham Street, at the northwesterly cornet, establish the grade at 145.10 feet; at the northeasterly corner at 145.30 feet; at the intersection of the southerly line of Loring Street with the westerly line of Gresham Street, at 144.05 feet; at the intersection of the southerly line of Loring Street with the easterly line of Gresham Street at 144.35 feet; at the intersection of the southerly line of Loring Street with the southwesterly line of Ingraham Street, at 146.50 feet.

At the intersection of the southerly line of Loring Street with the northeasterly line of Ingraham Street, establish the grade at 150.00 feet.

At a point on the southerly line of Loring Street distant 342 feet easterly from the intersection of the southerly line of Loring Street with the northeasterly line of Ingraham Street establish the grade at 224.50 feet.

. At a point on the southerly line of Loring Street distant 30 feet easterly from the last named point, at 227.80 feet; at a point on the southerly line of Loring Street distant 80 feet easterly, from the last named point, at 231.00 feet; at a point on the southerly line of Loring Street distant 100 feet easterly from the last named point, at 236.00 feet.

At the intersection of the southerly line of Loring Street with the easterly line of North Shore Highlands, according to Map No. 1969, filed in the office of the County Recorder of San Diego County, California, establish the grade at 242.00 feet.

At a point on the northerly line of Loring Street distant 424.52 feet easterly from the intersection of the northerly line of Loring Street with the easterly line of Greshom Street, establish the grade at 147.50 feet.

At a point on the northerly line of Loring Street distant 101 feet easterly from the last named point, at 150.50 feet; at a point on the northerly line of Loring Street distant 312 feet easterly from the last named point, at 218.30 feet; at a point on the northerly line of Loring Street distant 30 feet easterly from the last named point, at 224.50 feet; at a point on the northerly line of Loring Street distant 30 feet easterly from the last named point, at 227.80 feet; at a point on the northerly line of Loring Street distant 80 feet easterly from the last named point, at 231.00 feet; at a point on the northerly line of Loring Street distant 100 feet easterly from the last named point, at 236.00 feet.

At the intersection of the northerly line of Loring Street with the easterly line of said North Shore Highlands, produced N.Wly. at 242.00 feet.

Section 2. That the grade of Wilbur Avenue, in the City of San Diego, California, between the easterly line of Dawes Street and the northerly line of Beryl Street, be, and the same is hereby established as follows:

At the intersection of the northerly line of Wilbur Avenue with the easterly line of Dawes Street, establish the grade at 95.02 feet; at the intersection of the southerly line of Wilbur Avenue with the easterly line of Dawes Street, at 94.02 feet.

At the intersection of the northerly line of Wilbur Avenue with the westerly line of Everts Street, establish the grade at 107.72 feet; at the intersection of the northerly line of Wilbur Avenue with the easterly line of Everts Street, at 109.31 feet.

At the intersection of the southerly line of Wilbur Avenue with the westerly line of Everts Street, establish the grade at 106.72 feet; at the intersection of the southerly line of Wilbur Avenue with the easterly line of Everts Street, at 108.31 feet.

At the intersection of the northerly line of Wilbur Avenue with the westerly line of Fanuel Street, establish the grade at 122.19 feet; at the intersection of the northerly line of Wilbur Avenue with the easterly line of Fanuel Street, at 124.25 feet; at the intersection of the southerly line of Wilbur Avenue with the westerly line of Fanuel Street at 121.19 feet; at the intersection of the southerly line of Wilbur Avenue with the easterly line of Fanuel Street at 123.25 feet.

At the intersection of the northerly line of Wilbur Avenue with the westerly line of Gresham Street, establish the grade at 128.25 fleet; at the intersection of the northerly line of Wilbur Avenue with the easterly line of Gresham Street, at 129.08 feet; at the intersection of the southerly line of Wilbur Avenue with the westerly line of Gresham Street, at 127.25 feet; at the intersection of the southerly line of Wilbur Avenue with the easterly line of Gresham Street, at 128.08 feet.

At a point on the northerly line of Wilbur Avenue distant 190 feet easterly from the intersection of the northerly line of Wilbur Avenue with the easterly line of Gresham Street establish the grade at 129.80 feet; at a point on the northerly line of Wilbur Avenue distant 50 feet easterly from the last named point, at 129.50 feet.

At a point on the easterly line of Wilbur Avenue distant 50 feet easterly from the last named point, at 128,80 feet.

At the intersection of the northerly line of Wilbur Avenue with the westerly line of the unnamed Lane in Block 20 of said North Shore Highlands, according to Map No. 1969, establish the grade at 123.61 feet; at the intersection of the northerly line of Wilbur Avenue with the easterly line of said unnamed Lane in Block 20, establish the grade at 123.36 feet, at a point on the Ely. line of Wilbur Ave. dist. 229.08 ft. Sly. from Wly. line of said unnamed lane, at 118.0'.

287

At the intersection of the easterly line of Wilbur Avenue with the northerly line of Beryl Street, extablish the grade at 117.66 feet.

At a point on the southerly line of Wilbur Avenue distant 190 feet easterly from the intersection of the southerly line of Wilbur Avenue, with the easterly line of Gresham Street, establish the grade at 128.80 feet; at a point on the southerly line of Wilbur Avenue distant 50 feet easterly from the last named point, at 128.50 feet; at a point on the southerly line of the southerly line of Wilbur Avenue distant 50 feet easterly from the last named point, at 128.60 feet; at a point on the southerly line of the southerly line of Wilbur Avenue distant 50 feet easterly from the last named point, at 128.60 feet; at a point on the southerly line of Wilbur Avenue distant 50 feet easterly from the last named point, at 127.60 feet; at a point on the Wly. line of Wilbur Ave. dist. 342.42' SEly. from last named point, at 118.02 feet.

At the intersection of the westerly line of Wilbur Avenue with the northerly line of, Beryl Street, establishin he grade at 116.66 feet.

Section 3. That the grade of Beryl Street, in the City of San Diego, California, between the easterly line of Cass Street and the northerly prolongation of the easterly line of Ingraham Street, be, and the same is hereby established as follows:

• At the intersection of the northerly line of Beryl Street with the easterly line of Cass Street, the grade elevation to remain at 73.00 feet; at the intersection of the southerly line of Beryl Street with the easterly line of Cass Street the grade elevation to remain at 72.50 feet.

At the intersection of Beryl Street with Dawes Street, at the northwesterly corner, establish the grade at 82.60 feet; at the southwesterly corner at 81.60 feet; at the southeasterly corner at 83.56 feet; at the northeasterly corner at 84.56 feet.

At the intersection of the northerly line of Beryl Street with the westerly line of Events Street, establish the grade at 98.16 feet; at the intersection of the southerly line of Beryl Street with the westerly line of Events Street, at 97.16 feet; at the intersection of the southerly line of Beryl Street with the easterly line of Events Street, at 99.38 feet; at the intersection of the northerly line of Beryl Street with the easterly line of Events Street, at 100.38 feet.

At the intersection of the northerly line of Beryl Street with the westerly line of Fanuel Street, establish the grade at 109.62 feet; at the intersection of the southerly line of Beryl Street with the westerly line of Fanuel Street, at 108.62 feet; at the intersection of the southerly line of Beryl Street with the easterly line of Fanuel Street, at 109.63 feet; at the intersection of the northerly line of Beryl Street with the easterly line of Fanuel Street, at 110.63 feet.

At the intersection of the northerly line of Beryl Street with the westerly line of Gresham Street, establish the grade at 112.37 feet; at the intersection of the southerly line of Beryl Street with the westerly line of Gresham Street, at 111.37 feet; at the intersection of the southerly line of Beryl Street with the easterly line of Gresham Street, at 111.67 feet; at the intersection of the northerly line of Beryl Street with the easterly line of Gresham Street at 112.75 feet.

At the intersection of the northerly line of Beryl Street with the westerly line of Wilbur Avenue, establish the grade at 116.66 feet; at the intersection of the southerly line of Beryl Street with the westerly line of Haines Street, at 115.83 feet; at the intersection of the southerly line of Beryl Street with the easterly line of Haines Street, at 116.33 feet.

At the intersection of the northerly line of Beryl Street with the easterly line of Wilbur Avenue, at 117.66 feet.

At the intersection of the northerly line of Beryl Street with the westerly line of Ingraham Street, establish the grade at 124.60 feet; at the intersection of the southerly line of Beryl Street with the westerly line of Ingraham Street, at 124.67 feet; at the intersection of the southerly line of Beryl Street with the easterly line of Ingraham Street at 127.70 feet; at the intersection of the northerly line of Beryl Street with the northeasterly line of Ingraham Street, at 128.70 feet.

Section 4. That the grade of Law Street, in the City of San Diego, California, between the easterly line of Cass Street and the easterly line of Gresham Street, be, and the same is hereby established as follows:

At the intersection of the northerlyline of Law Street with the easterly line of Cass Street, the grade elevation to remain at 68.50 feet; at the intersection of the southerly line of Law Street with the easterly line of Cass Street, the grade elevation to remain at 67.50 feet.

At the intersection of Law Street with Dawes Street, at the northwesterly corner, establish the grade at 75.50 feet; at the southwesterly corner, at 74.50 feet; at the southeasterly corner, at 75.88 feet; at the northeasterly corner at 76.88 feet. At the intersection of the northerly line of Law Street with the westerly line of

At the intersection of the northerly line of Law Street with the westerly line of Everts Street, establish the grade at 86.43 feet; at the intersection of the southerly line of Law Street with the westerly line of Everts Street at 85.43 feet; at the intersection of the southerly line of Law Street with the easterly line of Everts Street, at 86.92 feet; at the intersection of the northerly line of Law Street with the easterly line of Everts Street, at 87.92 feet.

At the intersection of the northerly line of Law Street with the westerly line of Fanuel Street, establish the grade at 94.58 feet; at the intersection of the southerly line of Law Street with the westerly line of Fanuel Street, at 93.58 feet; at the intersection of the southerly line of Law Street with the easterly line of Fanuel Street at 94.74 feet; at the intersection of the northerly line of Law Street with the easterly line of Fanuel Street at 95.74 feet.

At the intersection of the northerly line of Law Street with the westerly line of Gresham Street, establish the grade at 99.76 feet; at the intersection of the southerly line of Law Street with the westerly line of Gresham Street, at 98.76 feet; at the intersection of the southerly line of Law Street with the easterly line of Gresham Street, at 99.12 feet; at the intersection of the northerly line of Law Street with the easterly line of Gresham Street at 100.12 feet.

Section 5. That the grade of Missouri Street, in the City of San Diego, California, between the westerly line of Dawes Street and the easterly line of Gresham Street, be, and the same is hereby established as follows:

At the intersection of Missouri Street with Daves Street, at the northwesterly corner, establish the grade at 60.00 feet; at the southwesterly corner at 59.00 feet; at the southeasterly corner, at 60.28 feet; at the northeasterly corner at 61.28 feet.

At the intersection of the northerly line of Missouri Street with the westerly line of Everts Street, establish the grade at 68.08 feet; at the intersection of the southerly

288

7÷

. .

1

A. 1. 1997 -

1

line of Missouri Street with the westerly line of Everts Street, at 67.08 feet; at the intersection of the southerly line of Missouri Street with the easterly line of Everts Street, at 67.89 feet; at the intersection of the northerly line of Missouri Street with the easterly line of Everts Street, at 68.89 feet.

At the intersection of the northerly line of Missouri Street with the westerly line of Fanuel Street, establish the grade at 75.11 feet; at the intersection of the southerly line line of Missouri Street with the westerly line of Fanuel Street, at 74.11 feet; at the intersection of the southerly line of Missouri Street with the easterly line of Fanuel Street, at 75.15 feet; at the intersection of the northerly line of Missouri Street with the easterly line of Fanuel Street, at 76.15 feet.

At the intersection of the northerly line of Missouri Street with the westerly line of Gresham Street, establish the grade at 78.35 feet; at the intersection of the southerly line of Missouri Street with the westerly line of Gresham Street, at 77.35 feet; at the intersection of the southerly line of Missouri Street with the easterly line of Gresham Street, at 77.65 feet; at the intersection of the northerly line of Missouri Street with the easterly line of Gresham Street at 78.65 feet.

Section 6. That the grade of Everts Street, in the City of San Diego, California, between the southerly line of Diamond Street and the northerly line of Loring Street, be, and the same is hereby established as follows:

At the intersection of the easterly line of Everts Street with the southerly line of Diamond Street, establish the grade at 61.00 feet; at the intersection of the westerly line of Everts Street with the southerly line of Diamond Street, at 60.50 feet; at the intersection of the westerly line of Everts Street with the northerly line of Diamond Street, at 62.08 feet; at the intersection of the easterly line of Everts Street with the northerly line of Diamond Street, at 62.53 feet.

At the intersection of the easterly line of Everts Street with the southerly line of Missouri Street, establish the grade at 66.96 feet; at the intersection of the westerly line of Everts Street with the southerly line of Missouri Street, at 66.92 feet; at the intersection of the westerly line of Everts Street with the northerly line of Missouri Street, at 69.32 feet; at the intersection of the easterly line of Everts Street with the northerly line of Missouri Street, at 69.42 feet.

At the intersection of the easterly line of Everts Street with the southerly line of Chalcedony Street, at 77.08 feet; at the intersection of the westerly line of Everts Street with the southerly line of Chalcedony Street, at 76.18 feet; at the intersection of the westerly line of Everts Street with the northerly line of Chalcedony Street, at 78.78 feet; at the intersection of the easterly line of Everts Street with the northerly line of Chalcedony Street, at 79.72 feet.

At the intersection of the easterly line of Everts Street with the southerly line of Law Street, establish the grade at 85.78 feet; at the intersection of the westerly line of Everts Street with the southerly line of Law Street, at 85.22 feet; at the intersection of the westerly line of Everts Street with the northerly line of Law Street, at 88.06 feet; at the intersection of the easterly line of Everts Street with the northerly line of Law Street, at 88.61 feet.

At the intersection of the easterly line of Everts Street with the southerly line of Beryl Street, at 97.89 feet; at the intersection of the westerly line of Everts Street with the southerly line of Beryl Street at 96.94 feet; at the intersection of the westerly line of Everts Street with the northerly line of Beryl Street, at 99.82 feet; at the intersection of the easterly line of Everts Street with the northerly line of Beryl Street at 100;72 feet.

At the intersection of the easterly line of Everts Street with the southerly line of Wilbur Avenue, establish the grade at 106.78 feet; at the intersection of the westerly line of Everts Street with the southerly line of Wilbur Avenue, at 106.68 feet; at the intersection of the westerly line of Everts Street with the northerly line of Wilbur Avenue, at 109.67 feet; at the intersection of the easterly line of Everts Street with the northerly line of Wilbur Avenue at 109.76 feet.

At the intersection of the easterly line of Everts Street with the southerly line of Loring Street, at 120.24 feet; at the intersection of the westerly line of Everts Street with the southerly line of Loring Street, at 119.33 feet; at the intersection of the westerly line of Everts Street with the northerly line of Loring Street, at 121.50 feet; at the intersection of the easterly line of Everts Street with the northerly line of Loring Street, at 122.5 feet.

Section 7, That the grade of Fanuel Street, in the City of San Diego, California, between the southerly line of Diamond Street and the northerly line of Loring Street, be, and the same is hereby established as follows:

At the intersection of the easterly line of Fanuel Street with the southerly line of Diamond Street, the grade elevation to remain at 66.00 feet; at the intersection of the west erly line of Fanuel Street with the moutherly line of Diamond Street the grade elevation to remain at 65.50 feet; at the intersection of the westerly line of Fanuel Street xith xites grade at 67.28 feet; at the intersection of the easterly line of Fanuel Street with the northerly line of Diamond Street, at 67.78 feet. At the intersection of the easterly line of Fanuel Street with the southerly line of Missouri Street, establish the grade at 74.22 feet; at the intersection of the westerly line of Fanuel Street with the southerly line of Missouri Street, at 73.72 feet; at the intersection of the westerly line of Fanuel Street with the northerly line of Missouri Street at 76.28 feet; at the intersection of the easterly line of Fanuel Street with the northerly line of Missouri Street, at 76.78 feet. At the intersection of the easterly line of Fanuel Street with the southerly line of Chalcedony Street, establish the grade at 83.22 feet; at the intersection of the westerly line of Fanuel Street with the southerly line of Chalcedony Street, at 82.22 feet; at the intersection of the westerly line of Fanuel Street with the northerly line of Chalcedony Street, at 84.92 feet; at the intersection of the easterly line of Fanuel Street with the northerly line of Chalcedony Street, at 85.92 feet. At the intersection of the easterly line of Fanuel Street with the southerly line of Law Street, establish the grade at 93.58 feet; at the intersection of the westerly line of Fanuel Street with the southerly line of Law Street, at 93.08 feet; at the intersection of the westerly line of Fanuel Street with the northerly line of Law Street, at 96.35 feet; at the intersection, of the easterly line of Fanuel Street with the northerly line of Law Street, at 96.85 feet. At the intersection of the easterly line of Fanuel Street with the southerly line of Beryl Street, establish the grade at 108.15 feet; at the intersection of the westerly line of Fanuel Street with the southerly line of Beryl Street, at 107.65 feet; at the intersection of the westerly line of Fanuel Street with the northerly line of Beryl Street, at lll.17 feet; at the intersection of the easterly line of Fanuel Street with the northerly line of Beryl Street, at 111.71 feet.

At the intersection of the easterly line of Fanuel Street with the southerly line of Wilbur Avenue, establish the grade at 121.79 feet; at the intersection of the westerly line of Fanuel Street with the southerly line of Wilbur Avenue, at 120.83 feet; at the intersection of the westerly line of Fanuel Street with the northerly line of Wilbur Avenue, at 124.26 feet; at the intersection of the easterly, line of Fanuel Street with the northerly line of Wilbur Avenue, at 125.26 feet.

At the intersection of the easterly line of Fanuel Street with the southerly line of Loring Street, at 135.74 feet; at the intersection of the westerly line of Fanuel Street with the southerly line of Loring Street, at 134.74 feet; at the intersection of the westerly line of Fanuel Street with the northerly line of Loring Street, at 137.00 feet; at the intersection of the easterly line of Eanuel Street with the northerly line of Loring Street, at 138.00 feet.

Section 8. That the grade of Gresham Street, in the City of San Diego, California, between the southerly line of Diamond Street and the northerly line of Loring Street be, and the same is hereby established as follows:

At the intersection of the easterly line of Gresham Street with the southerly line of Diamond Street the grade elevation to remain at 70.00 feet; at the intersection of the westerly line of Gresham Street with the southerly line of Diamond Street the grade elevation to remain at 69.50 feet; at the intersection of the westerly line of Gresham Street with the northerly line of Diamond Street, at 71.18 feet; at the intersection of the easterly line of Gresham Street with the northerly line of Diamond Street, at 70.95 feet.

At the intersection of the easterly line of Gresham Street with the southerly line of Missouri Street, establish the grade at 77.05 feet; at the intersection of the westerly line of Gresham Street with the southerly line of Missouri Street, at 76.82 feet; at the intersection of the westerly line of Gresham Street with the northerly line of Missouri Street, at 79.43 feet; at the intersection of the easterly line of Gresham Street with the northerly line of Missouri Street, at 79.18 feet.

At the intersection of the easterly line of Gresham Street with the southerly line of Chalcedony Street, establish the grade at 88.32 feet; at the intersection of the westerly line of Gresham Street with the southerly line of Chalcedony Street, at 87.07 feet; at the intersection of the westerly line of Gresham Street with the northerly line of Chalcedony Street, at 89.96 feet; at the intersection of the easterly line of Gresham Street with the northerly line of Chalcedony Street, at 90.58 feet.

At the intersection of the easterly line of Gresham Street with the southerly line of Law Street, establish the grade at 98.42 feet; at the intersection of the westerly line of Gresham Street with the southerly line of Law Street at 98.04 feet; at the intersection of the westerly line of Gresham Street with the northerly line of Law Street, at 101.11 feet; at the intersection of the esterly line of Gresham Street with the northerly line of Law Street at 100.74 feet.

At the intersection of the easterly line of Gresham Street with the southerly line of Beryl Street, establish the grade at 110.76 feet; at the intersection of the westerly line of Gresham Street with the southerly line of Beryl Street, at 110.39 feet; at the intersection of the westerly line of Gresham Street with the northerly line of Beryl Street, at 113.95 feet; at the intersection of the easterly line of Gresham Street with the northerly line of Beryl Street at 114.00 feet.

At the intersection of the easterly line of Gresham Street with the southerly line of Wilbur Avenue, establish the grade at 126.50 feet, at the intersection of the westerly line of Gresham Street with the southerly line of Wilbur Avenue, at 126.05 feet; at the intersection of the westerly line of, Gresham Street with the northerly line of Wilbur Avenue, at 150.02 feet; at the intersection of the easterly line of Gresham Street with the northerly line of Wilbur Avenue 130.47 feet.

At the intersection of the easterly line of Gresham Street with the southerly line of Loring Street establish the grade at 142.73 feet; at the intersection of the westerly line of Gresham Street with the southerly line of Loring Street, at 142.68 feet; at the intersection of the westerly line of Gresham Street with the northerly line of Loring Street, at 145.20 feet; at the intersection of the easterly line of Gresham Street with the northerly line of Loring Street, at 145.20 feet.

Section 9. That the grade of Ingraham Street, in the City of San Diego, California, between the southerly line of Beryl Street and the southerly line of Loring Street, be, and the same is hereby established as follows:

At the intersection of the easterly line of Ingraham Street with the southerly line of Beryl Street, establish the grade at 127.7 feet; at the intersection of the westerly line of Ingraham Street with the southerly line of Beryl Street, at 124.67 feet; at the intersection of the westerly line of Ingraham Street with the northerly line of Beryl Street, at 124.60 feet; at the intersection of the northeasterly line of Ingraham Street with the northerly line of Beryl Street, at 127.70 feet.

At a point on the northeasterly line of Ingraham Street distant 34.92 feet northwesterly from the intersection of the northeasterly line of Ingraham Street with the northerly line of Beryl Street establish the grade at 127.50 feet; at a point on the northeasterly lin of Ingraham Street distant 65.78 feet northwesterly from the last named point, at 130.00 feet; at a point on the northeasterly line of Ingraham Street distant 133.11 feet northwesterly from the last named point, at 137.00 feet; at a point on the northeasterly line of Ingraham Street. distant 95 feet northwesterly from the last named point, at 140.00 feet; at a point on the northeasterly line of Ingraham Street distant. 25 feet northwesterly from the last named point, at 140.50 feet; at a point on the northeasterly line of Ingraham Street distant 25 feet northwesterly from the last named point, at 140.90 feet; at a point on the northeast erly line of Ingraham Street distant 25 feet northwesterly from the last named point, at 141.00 feet.; at a point on the northeasterly line of Ingraham Street distant 25 feet northwesterly from the last named point, at 140.80 feet. At the intersection of the northeasterly line of. Ingraham Street with the southeasterly line of Monmouth Drive, establish the grade at 140.10 feet; at the intersection of the northeasterly line of Ingraham Street with the northwesterly line of Mormouth Drive, at 135.20 feet. At a point on the northeasterly line of Ingraham Street distant 78 feet northwesterly from the intersection of the northeasterly line of Ingraham Street with the northwesterly line of MonMouth Drive, at 136.00 feet; at a point on the northeasterly line of Ingraham Street distant 250.59 feet northwesterly from the last named point, at 148.50 feet.

289

At the intersection of the northeasterly line of Ingraham Street with the southerly line of Loring Street, establish the grade at 150.00 feet.

At a point on the southwesterly line of Ingraham Street distant 43.25 feet northerly along the westerly line of Ingraham Street from the intersection of the westerly line of Ingraham Street with the northerly line of Beryl Street establish the grade at 129.00 feet; at a point on the southwesterly line of Ingraham Street distant 103.12 feet northwesterly from the last named point, at 136.00 feet; at a point on the southwesterly line of Ingraham Street distant 95 feet northwesterly from the last named point, at 139.40 feet; at a point on the southwesterly line of Ingraham Street distant 25 feet northwesterly from the last named point, at 140.00 feet; at a point on the southwesterly line of Ingraham Street distant 25

feet northwesterly from the last named point, at 140.50 feet; at a point on the southwesterly line of Ingraham Street distant 25 feet northwesterly from the last named point, at 140.60 feet; at a point on the southwesterly line of Ingraham Street distant 25 feet northwesterly from the last named point, at 140.60 feet; at a point on the southwesterly line of Ingraham Street distant 60.55 feet northwesterly from the last named point, at 140.00 feet.

the intersection of the southwesterly line of Ingraham Street with the southeasterly line of the unnamed Lane in Block 20, said North Shore Highlands at 135.35 feet; at the intersection of the southwesterly line of Ingraham Street with the northwesterly line of said unnamed Lane, at 135.05 feet.-

At a point on the southwesterly line of Ingraham Street distant 10 feet northwesterly from the intersection of the southwesterly line of Ingraham Street with the northwesterly line of the unnamed Lane in said Block 20, at 134.70 feet; at a point on the southwesterly line of Ingraham Street distant 80 feet northwesterly from the last named point, at 135.50 feet; at a point on the southwesterly line of Ingraham Street distant 214.04 feet northwesterly from the last named point, at 145.00 feet. At the intersection of the southwesterly line of Ingraham Street with the southerly

line of Loring Street, establish the grade at 146.50 feet. Section 10. That the grade of Monmouth Drive, in the City of San Diego, California, between the northeasterly line of Ingraham Street and the easterly line of North Shore Highlands, according to map No. 1969, filed in the office of the County Recorder of San Diego County, California, be, and the same is hereby established as follows ;

At the intersection of the southeasterly line of Monmouth Drive with the northeasterly line of Ingraham Street, establish the grade at 140.10 feet; at the intersection of the northwesterly line of Mommouth Drive with the northeasterly line of Ingraham Street, at 135.20 feet.

At a point on the northwesterly line of Monmouth Drive distant 79.05 feet easterly from the intersection of the northwesterly line of Monmouth Drive with the northeasterly line of Ingraham Street, establish the grade at 140.50 feet at a point on the northwesterly line of Monmouth Drive distant 197.62 feet northeasterly from the last named point, at 169.00 feet; at a point on the northwesterly line of Monmouth Drive distant 93.44 feet easterly from the last named point, at 173.50 feet.

At the intersection of the northeasterly line of Mormouth Drive with the easterly line of said North Shore Highlands, establish the grade at 186.00 feet.

At a point on the southeasterly line of Monmouth Drive distant 33.28 feet northerly along the easterly line of said Monmouth Drive from the point of intersection of the easterly line of Mormouth Drive with the northeasterly line of Ingraham Street, establish the grade at 144.00 feet; at a point on the southeasterly line of Monmouth Drive distant 172.27 feet northeasterly from the last named point, at 168.00 feet.

At a point on the southwesterly line of Monmouth Drive distant 37.38 feet easterly from the last named point, at 173.00 feet.

At the intersection of the southwesterly line of Mommouth Drive with the easterly

line of said Morth Shore Highlands, establish the grade at 189.27 feet. Section 11. That the grade of the unnamed Lane in Block 20, North Shore Highlands, according to Map No. 1969, filed in the office of the County Recorder of San Diego, County, California, between Wilbur Avenue and Ingrahom Street be, and the same is hereby established as follows:

At the intersection of the morthwesterly line of said unnamed Lane with the northeasterly line of Wilbur Avenue, establish the grade at 123.81 feet; at the intersection of the southeasterly line of said unnamed Lane with the northeasterly line of Wilbur Avenue, at 123.56 feet; at the intersection of the southeasterly line of said unnamed Lane with the southwesterly line of Ingraham Street at 135.60 feet; at the intersection of the northwester ly line of said unnamed Land with the southwesterly line of Ingraham Street, at 135.30 feet.

Section 12. And the grades of said streets and lane between the points hereinbefore mentioned shall have a uniform ascent and descent; all of said grade elevations to be above the datum line of levels as fixed by Ordinance No. 3950 of the Ordinances of said City.

Section 13. This Ordinance shall take effect and be in force immediately upon its passage and approval.

Passed and adopted by the Common Council of the City of San Diego, California, this 14th day of March, 1927, by the following vote, to-wit:

AYES-Councilmen Bruschi, Heilbron, Held, Maire and Stewart

NOES-None

ABSENT-None and signed in open session thereof by the President of said Common Council, this 14th day of March, 1927.

JOHN L. BACON

President of the Common Council of the City of San Diego, California, I HEREBY CERFIFY that the foregoing ordinance was by a two-thirds vote of all the members of the said Common Council, present, put on its final passage at its first reading this 14th day of March, 1927. ALLEN H. WRIGHT City Clerk of the City of San Diego, California, and Ex-Officio Clerk of the Common Council of the said City of San Diego. (SEAL) By FRED W. SICK, Deputy. I HEREBY APPROVE the foregoing ordinance this 14th day of March, 1927. JOHN L. BACON Mayor of the City of San Diego, California. (SEAL) Attest: AELEN H. WRIGHT City Clerk of the City of San Diego, California. By FRED W. SICK, Deputy.

ORDINANCE NO. 10957 AN ORDINANCE ESTABLISHING THE GRADE OF THE ALLEY IN BLOCK 223, UNIVERSITY HEIGH'S, BETWEEN THE EASTERLY LINE OF VERMONT STREET AND A LINE DRAWN PARALLEL TO AND DISTANT 440 FEFT EASTERLY FROM THE EASTERLY LINE . OF VERMONE SPREET, IN THE CITY OF SAN DIEGO, CALIFORNIA.

BE IT ORDAINED by the Common Council of the City of San Diego, as follows: Section 1. That the grade of the Alley in Block 223, University Heights, in the City of San Diego, California, between the easterly line of Vermont Street and a line drawn parallel to and distant 440 feet easterly from the easterly line of Vermont Street, be, and the same is hereby established as follows:

At the intersection of the northerly line of said alley with the easterly line of Vermont Street, establish the grade at 283.90 feet; at a point on the northerly line of said alley, distant 20 feet easterly from the easterly line of Vermont Street, establish the grade at 284.60 feet; at a point on the northerly line of said alley, distant 20 feet easterly from the last named point, establish the grade at 285.00 feet; at a point on the northerly line of said alley, distant 220 feet easterly from the last named point, establish the grade at 287.10 feet; at a point on the northerly line of said alley, distant 100 feet easterly from the last named point, establish the grade at 288.20 feet; at a point on the northerly line of said alley, distant 20 feet easterly from the last named point, establish the grade at 288.10 feet; at a point on the northerly line of said alley, distant 20 feet easterly from the last named point, establish the grade at 287.60 feet; at a point on the northerly line of said alley, distant 40 feet easterly from the last named point, establish the grade at 285.80 feet; at the intersection of the southerly line of said alley with the easterly line of Vermont Street, establish the grade at 283.60 feet; at a point on the southerly line of said alley, distant 20 feet easterly from the easterly line of Vermont Street, establish the grade at 284.40 feet; at a point on the southerly line of said alley, distant 20 feet easterly from the last named point, establish the grade at 284.80 feet; at a point on the southerly line of said alley, distant 220 feet easterly from the last named point, establish the grade at 286.90 feet; at a point on the southerly line of said alley, distant 100 feet easterly from the last named point, establish the grade at 288.00 feet; at a point on the southerly line of said alley, distant 20 feet easterly from the last named point, establish the grade at 287.90 feet; at a point on the southerly line of said alley, distant 20 feet easterly from the last named point, establish the grade at 287.40 feet; at a point on the southerly line of said alley, distant 40 feet easterly from the last named point, establish the grade at 285.60 feet. Section 2. And the grades of said alley, between the points hereinbefore mentioned, shall have a uniform ascent and descent. All of said grade elevations to be above the datum line of levels as fixed by Ordinance No. 3950 of the ordinances of said City. Section 3. This ordinance shall take effect and be in force immediately upon its passage and approval. Passed and adopted by the Common Council of the City of San Diego, California, this 14th day of March, 1927, by the following vote, to-wit: AYES-Councilmen Bruschi, Heilbron, Held, Maire and Stewart NOES-None ABSENT-None and signed in open session thereof by the President of said Common Council, this 14th day of Marcy, 1927. JOHN L. BACON President of the Common Council of the City of San Diego, California I HEREBY CERTIFY that the foregoing ordinance was by a two-thirds vote of all the members of the said Common Council, present, put on its final passage at its first reading, this 14th day of March, 1927. ALLEN H. WRIGHT City Clerk of the City of San Diego, California, and Ex-Officio (SEAL) Clerk of the Common Council of the said City of San Diego. By FRED W. SICK, Deputy. I HEREBY APPROVE the foregoing ordinance this 14th day of March, 1927. JOHN L. BACON (SEAL) Mayor of the City of San Diego, California. Attest: ALLEN H. WRIGHT City Clerk of the City of San Diego, California. By FRED W. SICK., Deputy. ORDINANCE NO. 10958 AN ORDINANCE ESTABLISHING THE GRADE OF THE ALLEY RUNNING EASTERLY AND WESTERLY THROUGH BLOCK 107, UNIVERSITY HEIGHTS, BETWEEN THE EASTERLY LINE OF OREGON STREET AND THE WESTERLY LINE OF IDAHO STREET, AND THE ALLEY RUNNING NORTHERLY AND SOUTHERLY THROUGH SAID BLOCK 107, BETWEEN THE SOUTHERLY LINE OF MEADE AVENUE AND THE

291

NORTHERLY LINE OF THE ALLEY RUNNING EASTERLY AND WEST-ERLY THROUGH SAID BLOCK 107, IN THE CITY OF SAN DIEGO, CALIFORNIA.

BE IT ORDAINED by the Common Council of the City of San Diego, as follows:

Section 1. That the grade of the alley running easterly and westerly through Block 107, University Heights, between the easterly line of Oregon Street and the westerly line of Idaho Street, in the City of San Diego, California, be and the same is hereby established as follows:

At the intersection of the easterly line of Oregon Street with the southerly line of said alley, establish the grade at 375.40 feet; at the intersection of the easterly line of Oregon Street with the northerly line of said alley, establish the grade at 375.40 feet; at the intersection of the northerly line of said alley with the westerly line of the alley ru running northerly and southerly in said Block, establish the grade at 376.18 feet; at the intersection of the northerly line of said alley with the easterly line of the alley running northerly and southerly in said block, establish the grade at 376.24 feet; at the intersection of the northerly line of said alley with the westerly line of Idaho Street, establish the grade at 376.20 feet; at the intersection of the southerly line of said alley with the westerly line of Idaho Street, establish the grade at 376.20 feet.

Section 2. That the grade of the alley running northerly and southerly in Block 107, said University Heights, between the southerly line of Meade Avenue and the northerly line of the alley running easterly and westerly through said Block 107, in the City of San Diego, California, be, and the same is hereby established as follows:

At the intersection of the southerly line of Meade Avenue with the easterly line of said alley, establish the grade at 376.40 feet; at a point on the easterly line of said alley, distant 220 feet southerly from the southerly line of Meade Avenue, establish the grade at 377.00 feet; at the intersection of the easterly line of said alley with the northerly line of the alley running easterly and westerly in said Block 107, establish the grade at 376.24 feet.

At the intersection of the southerly line of Meade Avenue with the westerly line of said alley, establish the grade at 376.40 feet; at a point on the westerly line of said

292alley, distant 220 feet southerly from the southerly line of Meade Avenue, establish the grade at 377.00 feet; at the intersection of the westerly line of said alley with the northerly line of the alley running easterly and westerly in said Block 107, establish the grade at 376.18 feet. Section 3. And the grades of said alleys, between the points hereinbefore mentioned, shall have a uniform ascent and descent. All of said grade elevations to be above the datum line of levels as fixed by Ordinance No. 3950 of the ordinances of said City. Section 4. This ordinance shall take effect and be in force immediately upon its passage and approval. Passed and adopted by the Common Council of the City of San Diego, California, this 14th day of March, 1927, by the following vote, to-wit: AYES-Councilmen Bruschi, Heilbron, Held, Maire and Stewart NOES-None ABSENT -None and signed in open session thereof by the President of said Common Council, this 14th day of March, 1927. JOHN L. BACON . President of the Common Council of the City of San Diego, California. I HEREBY CERTIFY that the foregoing ordinance was by a two-thirds vote of all the members of the said Common Council, present, put on its final passage at its first reading, this 14th day of March, 1927. ALLEN H. WRIGHT City Clerk of the City of San Diego, California, and ex-officio Clerk of the Common Council of the said City of San Diego. (SEAL) 🕆 By FRED W. SICK Deputy. I HEREBY APPROVE the foregoing ordinance this 14th day of March, 1927. JOHN L. BACON Mayor of the City of San Diego, California. (SEAL) Attest: ALLEN H. WRIGHT City Clerk of the City of San Diego, California. By FRED W. SICK, Deputy. ORDINANCE NO. 10959 AN ORDINANCE ESTABLISHING THE GRADE OF REDWOOD STREET, BETWEEN THE NORTHERLY LINE OF FORTIETH STREET AND THE SOUTHERLY LINE OF CENTRAL AVENUE, IN THE CITY OF SAN DIEGO, CALIFORNIA. BE IT ORDAINED, by the Common Council of the City of San Diego, as follows: Section 1. That the grade of Redwood Street, in the City of San Diego, California, between the northerly line of Fortieth Street and the southerly line of Central Avenue, be, and the same is hereby established as follows: At the intersection of Redwood Street with Fortieth Street; at the northeasterly corner, establish the grade elevation at 303.00 feet; at the northwesterly corner, at 302.00 feet; at the southeasterly corner, at 303.00 feet; at the southwesterly corner, at 302.00 feet. At a point on the easterly line of Redwood Street, distant 180 feet southerly from the southerly line of Fortieth Street, at 305.46 feet. At a point on the easterly line of Redwood Street, distant 20 feet southerly from the last named point, at 305.46 feet; at a point on the easterly line of Redwood Street, distant 20 feet southerly from the last named point, at 304.93 feet; at a point on the easterly line of Redwood Street, distant 20 feet southerly from the last named point, at 303.85 feet; at a point on the easterly line of Redwood Street, distant 20 feet southerly from the last named point, at 302.24 feet. At a point on the westerly line of Redwood Street, distant 180 feet southerly from the southerly line of Fortieth Street, at 304.46 feet; at a point on the westerly line of Redwood Street, distant 20 feet southerly from the last named point, at 304.52 feet; at a point on the westerly line of Redwood Street, distant 20 feet southerly from the last named point, at 304.18 feet; at a point on the westerly line of Redwood Street, distant 20 feet southerly from the last named point, at 303.42 feet; at a point on the westerly line of Redwood Street, distant 20 feet southerly from the last named point, at 302.24 feet. At the intersection of Redwood Street with Central Avenue; at the northwesterly corner, at 299.50 feet; at the northeasterly corner, at 298.40 feet; at the southeasterly corner, at 298.20 feet; at the southwesterly corner, at 299.00 feet. Section 2. And the grades of said Redwood Street, between the points hereinbefore mentioned shall have a uniform ascent and descent. All of said grade elevations shall be above the datum line of levels as fixed by ordinance No. 3950 of the Ordinances of said City. Section 3. This Ordinance shall take effect and be in force immediately upon its passage and approval. Passed and adopted by the Common Council of the City of San Diego, California, this 14th day of March, 1927, by the following vote, to-wit: AYES-Councilmen Bruschi, Heilbron, Held, Maire and Stewart NOES-None ABSENT-None and signed in open session thereof by the President of said Common Council, this 14th day of March, 1927. JOHN L. BACON President of the Common Council of the City of San Diego, California. I HEREBY CERFIFY that the foregoing ordinance was by a two-thirds vote of all the members of the said Common Council, present, put on its final passage at its first reading, this 14th day of March, 1927. ALLEN H. WRIGHT City Clerk of the City of San Diego, California, and ex-officio Clerk of the Common Council of the said City of San Diego. (SEAL) By FRED W. SICK., De put y. I HEREBY APPROVE the foregoing ordinance this 14th day of March, 1927. JOHN L. BACON (SEAL) Attest: Mayor of the City of San Diego, California. ALLEN H. WRIGHT City Clerk of the City of San Diego, California. By FRED W. SICK, Deputy.

O R D I N A N C E NO. HO956 AN ORDINANCE ESTABLISHING THE GRADE OF LORING STREET, BET WEEN THE EAST LINE OF CASS STREET AND THE WEST LINE OF CASS STREET: WILBUR AVENUE, BET WEEN THE EAST LINE OF CASS STREET AND THE WEST LINE OF CASS STREET: BERYL STREET, BET WEEN THE EAST LINE OF CASS STREET AND THE WEST LINE OF CASS STREET, AND LAW STREET, BET WEEN THE EAST LINE OF CASS STREET AND THE WEST LINE OF CASS STREET, IN THE CITY OF SAN DIEGO, CALIFORNIA. 293

BE IT ORDAINED, by the Common Council of the City of San Diego, as follows: Section 1. That the grade of Loring Street, in the City of San Diego, California, between the east line of Cass Street and the west line of Cass Street, be, and the same is hereby established as follows:

At the intersection of the northerly line of Loring Street with the westerly line of Cass Street, the grade elevation to remain at 91.00 feet; at the intersection of the southerly line of Loring Street with the westerly line of Cass Street, the grade elevation to remain at 89.50 feet; at the intersection of the southerly line of Loring Street with the easterly line of Cass Street, establish the grade elevation at 90.50 feet; at the intersection of the northerly line of Loring Street with the easterly line of Cass Street, establish the grade elevation at 91.50 feet.

Section 2. That the grade of Wilbur Avenue, in the City of San Diego, California, be tween the east line of Cass Street and the west line of Cass Street, be, and the same is hereby established as follows:

At the intersection of the northerly line of Wilbur Avenue with the westerly line of Cass Street, the grade elevation to remain at 81.00 feet; at the intersection of the southerly line of Wilbur Avenue with the westerly line of Cass Street, the grade elevation to remain at 80.00 feet; at the intersection of the southerly line of Wilbur Avenue with the easterly line of Cass Street, establish the grade elevation at 81.50 feet; at the intersection of the northerly line of Wilbur Avenue with the easterly line of Cass Street, establish the grade elevation at 82.00 feet.

Section 3. That the grade of Beryl Street, in the City of San Diego, California between the east line of Cass Street and the west line of Cass Street, be, and the same is hereby established as follows:

At the intersection of the northerly line of Beryl Street with the westerly line of Cass Street, the grade elevation to remain at 72.00 feet; at the intersection of the southerly line of Beryl Street with the westerly line of Cass Street, the grade elevation to remain at 71.00 feet; at the intersection of the southerly line of Beryl Street with the easterly line of Cass Street, establish the grade elevation at 72.50 feet; at the intersection of the northerly line of Beryl Street with the easterly line of Cass Street, establish the grade elevation at 73.00 feet.

Section 4: That the grade of Law Street, in the City of San Diego, California, between the east line of Cass Street and the west line of Cass Street, be, and the same is hereby established as follows:

At the intersection of the northerly line of Law Street with the westerly line of Cass Street, the grade elevation to remain at 67.50 feet; at the intersection of the southerly line of Law Street with the westerly line of Cass Street, the grade elevation to remain at 66.50 feet; at the intersection of the southerly line of Law Street with the easterly line of Cass Street, establish the grade elevation at 67.50 feet; at the intersection of the northerly line of Law Street with the easterly line of Cass Street, establish the grade elevation at 68.50 feet.

Section 5. And the grades of said Loring Street, Wilbur Avenue, Beryl Street and Law Street, between the points hereinbefore mentioned, shall have a uniform ascent and descent.

All of said grade elevations to be above the datum line of levels as fixed by Ordinance No. 3950 of the ordinances of said City. Section 6. This ordinance shall take effect and be in force immediately upon its

passage and approval.

Passed and adopted by the Common Council of the City of San Diego, California, this 14th day of March, 1927, by the following vote, to-wit: AYES-Councilmen Bruschi, Heilbron, Held, Maire and Stewart

NOES-None

ABSENT-None.

19

and signed in open session thereof by the President of said Common Council, this 14th day of March, 1927.

JOHN L. BACON

President of the Common Council of the City of San Diego, California. I HEREBY CERTIFY that the foregoing ordinance was by a two-thirds vote of all the members of the said Common Council, present, put on its final passage at its first reading this 14th day of March, 1927. ALLEN H. WRIGHT City Clerk of the City of San Diego, California, and Ex-officio (SEAL) Clerk of the Common Council of the said City of San Diego. By ERED W. SICK Deputy. I HEREBY APPROVE the foregoing ordinance this 14th day of March, 1927. JOHN L. BACON (SEAL) Attest: Mayor of the City of San Diego, California. ALLEN H. WRIGHT City Clerk of the City of San Diego, Californial By FRED W. SICK Deputy.

ORDINANCE NO. 10961

AN ORDINANCE ESTABLISHING THE GRADE OF PACIFIC AVENUE, IN THE CITY OF SAN DIEGO, CALIFORNIA, BETWEEN THE WEST-ERLY LINE OF MISSION BOULEVARD PRODUCED NORTHERLY AND THE EASTERLY LINE OF OCEAN BOULEVARD.

BE IT ORDAINED by the Common Council of the City of San Diego, California, as follows: Section 1. That the grade of Pacific Avenue, in the City of San Diego, California, between the westerly line of Mission Boulevard produced northerly and the easterly line of Ocean Boulevard, be, and the same is hereby established as follows:

At the intersection of the southerly line of Pacific Avenue with the westerly line of Mission Boulevard, the grade to remain at -1.85 feet; at the intersection of the northerly line of Pacific Avenue with the westerly line of Mission Boulevard produced northerly, the grade to remain at -1.60 feet.

At a point on the northerly line of Pacific Avenue distant 150 feet westerly from the last named point, establish the grade at 0.00 feet; at the intersection of the northerly line of Pacific Avenue with the northerly prolongation of the easterly line of Strand Way, establish the grade at 3.00 feet; at the intersection of the northerly line of Pacific Avenue with the northerly prolongation of the westerly line of Strand Way, establish the grade at 3.30 feet. At a point on the southerly line of Pacific Avenue distant 150 feet westerly from the intersection of said southerly line of Pacific Avenue with the westerly line of Mission Boulevard, establish the grade at 0.00 feet; at the intersection of the southerly line of Pacific Avenue with the easterly line of Strand Way, establish the grade at 3.00 feet; at the intersection of the southerly line of Pacific Avenue with the westerly line of Strand Way, establish the grade at 3.30 feet. At the intersection of the southerly line of Pacific Avenue with the easterly line of Ocean Boulevard, establish the grade at 5.00 feet; at the intersection of the northerly line of Pacific Avenue with the easterly line of Ocean Boulevard, establish the grade at 5.00 feet. Section 2. And the grades of said street between the points hereinbefore mentioned shall have a uniform ascent and descent; all of said grade elevations to be above or below the datum line of levels as fixed by Ordinance No. 3950 of the Ordinances of said City. Section 3. This ordinance shall take effect and be in force immediately upon its passage and approval. Passed and adopted by the Common Council of the City of San Diego, California, this 14th day of March, 1927, by the following vote, to-wit: AYES-Councilmen Brushci, Heilbron, Held, Maire and Stewart NOES-None ABSENT -None and signed in open session thereof by the President of said Common Council, this 14th day of March, 1927. JOHN L. BACON President of the Common Council of the City of San Diego, California. I HEREBY CERTIFY that the foregoing ordinance was by a two-thirds vote of all the members of the said Common Council, present, put on its final passage at its first reading, this 14th day of March, 1927. ALLEN H. WRIGHT City Clerk of the City of San Diego, California, and Ex-officio (SEAL) Clerk of the Common Council of the said City of San Diego. By FRED W. SICK Deput y. I HEREBY APPROVE the foregoing ordinance this 14th day of March, 1927. JOHN L. BACON Mayor of the City of San Diego, California. (SEAL) Attest: ALLEN H. WRIGHT City Clerk of the City of San Diego, California. By FRED W. SICK Deput y. ORDINANCE NO. 10962 AN. ORDINANCE ESTABLISHING THE GRADE OF THE ALLEY IN BLOCK 45, SHERMAN'S ADDITION, AND THE ALLEY IN UN-NUMBERED BLOCK IN LINCOLN PARK LYING EAST OF AND -ADJACENT TO SAID BLOCK 45, SHERMANS' ADDITION, BE-TWEEN THE EASTERLY LINE OF 22ND STREET AND THE WEST-ERLY LINE OF 24TH STREET, IN THE CITY OF SAN DIEGO, CALIFORNIA. BE IT ORDAINED by the Common Council of the City of San Diego, as follows: Section 1. That the grade of the alley in Block 45, Sherman's Addition and the alley

Section 1. That the grade of the alley in Block 45, Sherman's Addition and the alley in unnumbered block in Lincoln Park, lying east of and adjacent to said Block 45, Sherman's Addition, between the easterly line of 22nd Street and the westerly line of 24th Street, in the City of San Diego, California, be, and the same is hereby established as follows: At the intersection of the northerly line of the alley in said Block 45, Sherman's

Addition, with the easterly line of 22nd Street, establish the grade at 88.12 feet; at a point on the northerly line of said alley, distant 40 feet easterly from the easterly line of 22nd Street, establish the grade at 91.60 feet;

At a point on the northerly line of said alley, distant 20 feet easterly from the last named point, establish the grade at 92.90 feet; at a point on the northerly line of said alley, distant 20 feet easterly from the last named point, establish the grade at 93.40 feet; at a point on the northerly line of said alley distant 20 feet easterly from the last named point, establish the grade at 93.10 feet; at a point on the northerly line of said alley, distant 20 feet easterly from said last named point, establish the grade at 92.10 feet; at a point on the northerly line of said alley, distant 210 feet easterly from the last named point, establish the grade at 77.00 feet; at the intersection of the southerly line of said alley with the easterly line of 22nd Street, establish the grade at 86.90 feet; at a point on the southerly line of said alley, distant 40 feet easterly from the easterly line of 22nd Street, establish the grade at 90.40 feet; at a point on the southerly line of said alley, distant 20 feet easterly from the last named point, establish the grade at 91.80 feet; at a point on the southerly line of said alley, distant 20 feet easterly from the last named point, establish the grade at 92.40 feet; at a point on the southerly line of said alley, distant 20 feet easterly from the last named point, establish the grade at 92.20 feet; at a point on the southerly line of said alley, distant 20 feet easterly from the last named point, establish the grade at 91.20 feet; at a point on the southerly line of said alley, distant 210 feet easterly from the last named point, establish the grade at 76.00 feet.

At the intersection of the southerly line of the alley in the unnumbered block in Lincoln Park, lying east of and adjacent to Block 45, Sherman's Addition, with the westerly line of 24th Street, establish the grade at 71.80 feet; at the intersection of the northerly line of the alley in said unnumbered block, Lincoln Park, with the westerly line of 24th Street, establish the grade at 72.30 feet.

Section 2. And the grades of said alleys, between the points hereinbefore mentioned, shall have a uniform ascent and descent;

All of said grade elevations to be above the datum line of levels as fixed by Ordinance No. 3950 of the Ordinances of said City.

Section 3. This ordinance shall take effect and be in force immediately upon its passage and approval.

Pa

7. N. Y.

÷.

Passed and adopted by the Common Council of the City of San Diego, California, this 14th day of March, 1927, by the following vote, to-wit: AYES-Councilmen Bruschi, Heilbron, Held, Maire and Stewart NOES-None ABSENT-None and signed in open session therof by the President of said Common Council, this 14th day of March, 1927.

JOHN L. BACON

President of the Common Council of the City of San Diego, California. I HEREBY CERFIFY that the foregoing ordinance was by a two-thirds vote of all the members of the said Common Council, present, put on its final passage at its first reading, this 14th day of March, 1927.

ALLEN H. WRIGHT City Clerk of the City of San Diego, California, and ex-officio (SEAL) I HEREBY APPROVE the foregoing ordinance this 14th day of March, 1927. JOHN L. BACON

(SEAL) Attest: Mayor of the City of San Diego, California.

ALLEN H. WRIGHT City Clerk of the City of San Diego, California. By FRED W. SICK

Deputy.

O R D I N A N C E NO. 10963 AN ORDINANCE ESTABLISHING THE GRADE OF THE ALLEY IN BLOCK 223, SAN DIEGO LAND & TOWN COMPANY'S ADDITION, BET WEEN THE NORTHWESTERLY LINE OF SICARD STREET AND THE SOUTHEASTERLY LINE OF SAMPSON STREET, IN THE CITY OF SAN DIEGO, CALIFORNIA.

BE IT ORDAINED by the Common Council of the City of San Diego, as follows:

Section 1. That the grade of the alley in Block 223, San Diego Land & Town Company's Addition, between the northwesterly line of Sicard Street and the southeasterly line of Sampson Street, in the City of San Diego, California, be, and the same is hereby established as follows:

At the intersection of the northeasterly line of said alley with the northwesterly line of Sicard Street, establish the grade at 75.00 feet; at a point on the northeasterly line of said alley, distant 140 feet northwesterly from the northwesterly line of Sicard Street, establish the grade at 77.80 feet; at a point on the northeasterly line of said alley, distant 120 feet northwesterly from the last named point, establish the grade elevation at 79.00 feet;

At the intersection of the southwesterly line of said alley with the northwesterly line of Sicard Street, establish the grade at 74.80 feet; at a point on the southwesterly line of said alagy, distant 140 feet northwesterly from the northwesterly line of Sicard Street, establish the grade at 77.80 feet; at a point on the southwesterly line of said alley, distant 120 feet northwesterly from the last named point, establish the grade at 79.00 feet;

At the intersection of the southwesterly line of said alley with the southeasterly line of Sampson Street, establish the grade at 83.40 feet; at the intersection of the northeasterly line of said alley with the southeasterly line of Sampson Street, establish the grade at 83.60 feet.

Section 2. And the grade of said alley, between the points hereinbefore mentioned, shall have a uniform ascent and descent;

All of said grade elevations to be above the datum line of levels as fixed by Ordinance No. 3950 of the ordinances of said City.

Section 3. This ordinance shall take effect and be in force immediately upon its passage and approval.

Passed and adopted by the Common Council of the City of San Diego, California, this 14th day of March, 1927, by the following vote, to-wit: AYES-Councilmen Bruschi, Heilbron, Held, Maire and Stewart

NOES-None ABSENT-None

and signed in open session thereof by the President of said Common Council, this 14th day of March, 1927.

JOHN L. BACON

President of the Common Council of the City of San Diego, California I HEREBY CERTIFY that the foregoing ordinance was by a two-thirds vote of all the members of the said Common Council, present, put on its final passage at its first reading, this 14th day of March, 1927. ALLEN H. WRIGHT City Clerk of the City of San Diego, California, and ex-officio (SEAL) Clerk of the Common Council of the said City of San Diego. By FRED W. SICK Deputy. I HEREBY APPROVE the foregoing ordinance this 14th day of March, 1927. JOHN L. BACON Mayor of the City of San Diego, California. (SEAL) Attest: ALLEN H. WRIGHT City Clerk of the City of San Diego, California. By FRED W. SICK Deputy.

ORDINANCE NO. 10964

AN ORDINANCE ESTABLISHING THE GRADE OF THE ALLEY IN BLOCK 50, UNIVERSITY HEIGHTS, BETWEEN THE NORTHERLY LINE OF MONROE AVENUE AND THE SOUTHEASTERLY LINE OF MISSION AVENUE, IN THE CITY OF SAN DIEGO, CALIFORNIA.

BE IT ORDAINED by the Common Council of the City of San Diego, as follows: Section 1. That the grade of the alley in Block 50, University Heights, in the City of San Diego, California, between the northerly line of Monroe Avenue and the southeasterly line of Mission Avenue, be, and the same is hereby established as follows:

At the intersection of the easterly line of said alloy with the northerly line of Monroe Avenue, establish the grade at 337.60 feet; at a point on the easterly line of said

alley, distant 350 feet northerly from the northerly line of Monroe Avenue, establish the grade at 341.00 feet; at a point on the easterly line of said alley, distant 20 feet northerly from the last named point, establish the grade at 340.90 feet; at a point on the easterly line of said alley distant 20 feet northerly from the last named point, establish the grade at 340.50 feet; At the intersection of the westerly line of said alley with the northerly line of Monroe Avenue, establish the grade at 337.50 feet; at a point on the westerly line of said alley distant 350 feet northerly from the northerly line of Monroe Avenue, establish the grade at 340.80 feet; at a point on the westerly line of said alley, distant 20 feet northerly from the last named point, establish the grade at 340.70 feet; at a point on the westerly line of said alley, distant 20 feet northerly from the last named point, establish the grade at 340.20 feet; at the intersection of the westerly line of said alley with the southeasterly line of Mission Avenue, establish the grade at 339.80 feet; at the intersection of the east erly line of said alley with the southeasterly line of Mission Avenue, establish the grade at 339.80 feet. Section 2. And the grades of said alley, between the points hereinbefore mentioned, shall have a uniform ascent and descent; All of taid grade elevations to be above the datum line of levels as fixed by Ordinance No. 3950 of the ordinances of said City. Section 3. This ordinance shall take effect and be in force immediately upon its passage and approval. Passed and adopted by the Common Council of the City of San Diego, California, this 14th day of March, 1927, by the following vote, to-wit: AYES-Councilmen Bruschi, Heilbron, Held, Maire and Stewart NOES-None ABSENT PNone and signed in open session thereof by the President of said Common Council, this 14th day of March, 1927. JOHN L. BACON _President of the Common Council of the City of San Diego, California. I HEREBY CERTIFY that the foregoing ordinance was by a two-thirds vote of all the members of the said Common Council, present, put on its final passage at its first reading, this 14th day of March, 1927. ALLEN H. WRIGHT City Clerk of the City of San Diego, California, and Ex-officio (SEAL) Clerk of the Common Council of the said City of San Diego. By FRED W. SICK Deputy. I HEREBY APPROVE the foregoing ordinance this 14th day of March, 1927. JOHN L. BACON (SEAL) Attest: Mayor of the City of SanDiego, California. ALLEN H. WRIGHT City Clerk of the City of San Diego, California. By FRED W. SICK Deputy. ORDINANCE NO, 10965 AN ORDINANCE NAMING 47TH STREET, IN THE CITY OF SAN DIEGO. BE IT ORDAINED, By the Common Council of The City of San Diego, as follows: Section 1. That that certain un-named public highway in the City of San Diego forty(40) feet in width located along and upon the westerly forty (40) feet of Lot 62, Horton's Purchase of Ex-Mission Lands, according to Map No. 283 thereof, on file in the Office of the County Recorder of San Diego County, California, from the north line of said Lot 62 to the south line thereof, be, and the said public highway is hereby named 47TH STREET. Section 2. This ordinance shall take effect and be in force from and after its passage and approval. Passed and adopted by the Common Council of the City of San Diego, California, this 14th day of March, 1927, by the following vote, to-wit: AYES-Councilmen Bruschi, Heilbron, Held, Maire and Stewart NOES-None ABSENT-None and signed in open session thereof by the President of said Common Council, this 14th day of March, 1927. JOHN L. BACON President of the Common Council of the City of San Diego, California. I HEREBY CERTIFY that the foregoing ordinance was by a two-thirds vote of all the

members of the said Common Council, present, put on its final passage at its first reading, this 14th day of March, 1927. ALLEN H. WRIGHT City Clerk of the City of San Diego, California, and Ex-Officio (SEAL). Clerk of the Common Council of the said City of San Diego. By FRED W. SICK Deputy. I HEREBY APPROVE the foregoing ordinance this 14th day of March, 1927. JOHN L. BACON Mayor of the City of San Diego, California. (SEAL) Attest: ALLEN H. WRIGHT City Clerk of the City of San Diego, California. By FRED W. SICK Deputy.

ORDINANCO NO. 10966 AN ORDINANCE APPROPRIATING THE SUM OF \$800.00 FROM THE WATER DEPRECIATION FUND FOR THE PURPOSE OF REPLACING DEPRECIATED WATER MAINS ON PORTION OF OLIVETAS STREET.

BE IT ORDAINED, By the Common Council of the City of San Diego, as follows: Section 1. That the sum of Eight Hundred Dollars (\$800.00), or so much thereof as may be necessary, be, and the same is hereby set aside and appropriated out of the Water Depreciation Fund for the purpose only and exclusively of replacing depreciated water mains on Olivetas Street, south of Pearl Street, in the City of San Diego. Section 2. This ordinance shall take effect and be in force on the thirty-first day

from and after its passage and approval.

AUDITOR'S CERTIFICATE. I HEREBY CERFIFY that the appropriation made, or indebtedness incurred. by reason of the provisions of the annexed ordinance, can be made or incurred without the violation of any of the provisions of the Charter of the City of San Diego, California. Dated 3-14-1927. H. L. MOODY Auditor of the City of San Diego, California. Passed and adopted by the Common Council of the City of San Diego, California, this 14th day of March, 1927, by the following vote, to-wit: AYES-Councilmen Bruschi, Heilbron, Held, Maire and Stewart NOES-None ABSENT-None and signed in open session therof by the President of said Common Council, this 14th day of March, 1927. 22 JOHN L. BACON President of the Common Council of the City of San Diego, California I HEREBY CERTIFY that the foregoing ordinance was by a two-thirds vote of all the members of the said Common Council, present, put on its final passage at its first reading, this 14th day of March, 1927. ALLEN H. WRIGHT City Clerk of the City of San Diego, California, and Ex-officio (SEAL) Clerk of the Common Council of the said City of San Diego. By FRED W. SICK Deputy. I HEREBY APPROVE the foregoing ordinance this 14th day of March, 1927. JOHN L. BACON Mayor of the City of San Diego, California. (SEAL) Attest: ALLEN HL WRIGHT City Clerk of the City of San Diego, California. By FRED W. SICK Deputy. I HEREBY CERTIFY that the above and foregoing is a full, true and correct copy of Ordinances Noss 10953, 10954, 10955, 10956, 10957, 10958, 10959, 10960, 10961, 10962, 10963 10964, 10965, 10966, of the Ordinances of the City of San Diego as adopted by the Common Council of said City on the 14th day of March, 1927 and approved by the Mayor of said City on the 14th day of March, 1927. ALLEN H. WRIGHT City Clerk of the City of San Diego, California. By mrs. St. ORDINANCE NO. 10967 AN ORDINANCE APPROPRIATING THE SUM OF \$9000.00. FROM THE SUTHERLAND DAM BOND FUND OF THE CITY WOF SAN DIEGO, FOR THE PURPOSE OF PURCHASING AN OPTION ON CERTAIN WATER BEARING LAND IN THE SAN PASQUAL VALLEY, IN THE COUNTY OF SAN DIEGO, STATE OF CALIFORNIA, FROM EUGENE BOYLE AND EUNICE J. BOYLE, AND REPEALING SECTION 4 OF ORDINANCE NO. 10933 OF THE ORDINANCES OF SAID CITY. BE IT ORDAINED By the Common Council of The City of San Diego, as follows: Section 1. That the sum of nine thousand dollars (\$9000.00) be, and the same is hereby set aside and appropriated out of the Sutherland Dam Bond Fund of The City of San Diego, for the purpose only and exclusively of purchasing an option for the term of two years and four months from and after February 28th, 1927, for the purchase of the following described water-bearing lands situated in the San Pasqual Valley, in the County of San Diego, State of California, from Eugene Boyle and Eunice J. Boyle, his wife, the total purchase price of said lands not to exceed the sum of forty-five thousand dollars (\$45,000.00), to-wit: The west one-third of the wast half of northeast quarter of Section 32, Township 12 south, Range 1 west, San Bernardino Meridian; Also, the west half of the northeast quarter of Section 32, Township 12 south, Range 1 west, San Bernardino Meridian, EXCEPTING therefrom that portion thereof conveyed by Elbert

297

Range 1 west, at the southwest corner of the northwest quarter of said northeast quarter, and running thence north on said west line 8 rods; thence east at right angles with said west line, 10 rods; thence south and parallel with said west line, 8 rods; thence west to point of commencement.

Ward and Mary Ellen Ward to Wm. H. Smith, June 22, 1894, by deed recorded in Book 229, page 498, of Deeds, described as follows: Commencing at a point 25 feet north from the center of the road which crosses the west line of the northeast quarter of Section 32, Township 12 south

Also, EXCEPTING that portion thereof described as follows: Commencing at a point 25 feet south of the center of said road and 20 feet east of said west line of the said northeast quarter, and running thence south and parallel with said west line of said northeast quarter 20 rods; thence east at right angles with said west line, 24 rods; thence north and parallel with said west line of said northeast quarter. 20 rods; thence of said northeast quarter, 20 rods; thence of said northeast quarter.

Also, EXCEPTING that portion thereof described as follows: Beginning at the southwest corner of the northeast quarter of Section 32, Township 12 south, Range 1 west, San Bernardino Meridian, said point being marked by a cement monument and running north 0° 41' west along the westerly side of said northeast quarter; a distance of 939 feet, more or less, to a point 355 feet southerly from the center line of the County Highway as said Highway is shown on a map in the County Surveyor's Office, and known as "County Highway Commission Boulevard Route No. 15, Division No. 1"; thence east 464 feet; thence south 0° 41' east 939 feet, more or less, to the southerly line of northeast quarter, said point being marked by a one-half inch iron bolt; thence west 464 feet to the point of beginning.

Section 2. That the City Auditor of said City be, and he is hereby authorized and directed to draw his warrant in favor of Eugene Boyle and Eunice J. Boyle, his wife, for the sum of nine thousant dollars (\$9000.00), upon the delivery to the City of a signed agreement giving the City a two-year and four-months option to purchase the lands hereinabove described owned by the said Eugene Boyle and Eunice J. Boyle, his wife, which are riparian to the wate of the San Dieguito River and the Santa Ysabel and Black Canyon Creeks; the purchase price of said lands not to exceed the sum of Forty-five thousand dollars (\$45,000.00); the said Eugene Boyle and Eunice J. Boyle, his wife, to agree in said option agreement upon the payment of said Forty-five thousand dollars (\$45,000.00) to deliver to said City a good and sufficient grant deed conveying said land to said City, together with a certificate of title

v .1

0.,1

showing the title to be in the grantors at the date of said conveyance. Section 3. That Section 4 of Ordinance No. 10933 of the ordinance of The City of San Diego, entitled, "An Ordinance appropriating the sum of \$18,818.00 from the Sutherland Dam Bond Fund of The City of San Diego for the purpose of purchasing options on certain water-bearing lands in the San Pasqual Valley, in the County of San Diego, State of California," approved on the 28th day of February, 1927, be, and the same is hereby repealed. Section 4. This is an ordinance for the immediate preservation of the public peace, health and safety, and one of urgency, and shall take effect and be in force from and after its passage approval. The facts constituting the urgency in this case are that the City is desirous of consturcting Sutherland Dam immediately, in order that an additional water supply may be conveyed to The City of San Diego for the use of the inhabitants, and that it is legally necessary in order to protect said City's interests to secure permission for constructing said dam from riparian owners of the waters which will be impounded and diverted by said Sutherland Dam. AUDITOR'S CERTIFICATE. I HEREBY CERTIFY that the appropriation made, or indebtedness incurred, by reason of the provisions of the annexed ordinance, can be made or incurred without the violation of any of the provisions of the Charter of the City of San Diego, California. Dated 3-7-1927. H. L. MOODY Auditor of the City of San Diego, California. Passed and adopted by the Common Council of the City of San Diego, California, this 14th day of March, 1927, by the following vote, to-wit: AYES-Councilmen Bruschi, Heilbron, Held, Maire and Stewart NOES-None ABSENT-None and signed in open session thereof by the President of said Common Council, this 14th day of March, 1927. JOHN L. BACON President of the Common Council of the Gity of San Diego, California. I HEREBY CERTIFY that the foregoing ordinance was by a two-thirds vote of all the members of the said Common Council, present, put on its final passage at its first reading, this 14th, day of March, 1927. ALLEN H. WRIGHT City Clerk of the City of San Diego, California, and ex-officio Clerk of the Common Council of the said City of San Diego. (SEAL) By FRED W. SICK Deputy. I HEREBY APPROVE the foregoing ordinance this 21sday of March, 1927. JOHN L. BACON Mayor of the City of San Diego, California. (SEAL) ATTEST: ALLEN H. WRICHT City Clerk of the City of San Diego, California. By FRED W. SICK Deputy. I HEREBY CERTIFY that the above and foregoing is a full, true and correct copy of Ordinance No. 10967 of the Ordinances of the City of San Diego, California as adopted by the Common Council of said City on the 14th day of March, 1927 and approved by the Mayor of said City on the 21st day of March, 1927. ALLEN H. WRIGHT City_Clerk of the City of San Diego, California. By mrs. est. Byllugus O R D I N A N C E NO. 10968 AN ORDINANCE ESTABLISHING THE GRADE OF THE ALLEY IN BLOCK 4, WATKINS & BIDDLE'S ADDITION, BETWEEN THE EASTERLY LINE OF FERN STREET AND THE WESTERLY LINE OF 31st STREET, IN THE CITY OF SAN DIEGO, CALIFORNIA. BE IT ORDAINED by the Common Council of the City of San Diego, California, as follows: Section 1. That the grade of the alley in Block 4, Watkins & Biddle's Addition, in the City of San Diego, California, between the easterly line of Fern Street and the westerly

·····

line of 31st Street, be, and the same is hereby established as follows: At the intersection of the northerly line of said alley with the easterly line of Fern Street, establish the grade at 278.15 feet; at a point on the northerly line of said

alley, distant 100 feet easterly from the easterly line of Fern Street, establish the grade at 273.80 feet; at a point on the northerly line of said alley, distant 20 feet easterly from the last named point, establish the grade at 273.10 feet; at a point on the northerly line of said alley distant 20 feet easterly from the last named point, establish the grade at 272.60 feet; at a point on the northerly line of said alley, distant 20 feet easterly from the last named point, establish the grade at 272.30 feet; at a point on the northerly line of said alley, distant 20 feet easterly from the last named point, establish the grade at 272.30 feet; at a point on the northerly line of said alley, distant 20 feet easterly from the last named point, establish the grade at 272.40 feet; at a point on the northerly line of said alley, distant 20 feet easterly from the last named point, establish the grade at 272.70 feet; at a point on the northerly line of said alley, distant 20 feet easterly from the last named point, establish the grade at 272.40 feet; at a point on the northerly line of said alley, distant 20 feet easterly from the last named point, establish the grade at 272.70 feet; at a point on the northerly line of said alley, distant 40 feet easterly from the last named point, establish the grade at 273.70 feet; at a point on the northerly line of said alley, distant 140 feet easterly from the last named point, establish the grade at 278.00 feet; at a point on the northerly line of said alley, distant 100 feet easterly from the last named point, establish the grade at 273.70 feet; at a point on the northerly line of said alley, distant 140 feet easterly from the last named point, establish the grade at 278.00 feet; at a point on the northerly line of said alley, distant 100 feet easterly from the last named point, establish the grade at 279.30 feet;

At the intersection of the southerly line of said alley with the easterly line of Fern Street, establish the grade at 277.92 feet; at a point on the southerly line of said alley, distant 100 feet easterly from the easterly line of Fern Street, establish the grade at 273.60 feet; at a point on the southerly line of said alley, distant 20 feet easterly from the last named point, establish the grade at 272.80 feet; at a point on the southerly line of said alley, distant 20 feet easterly from the last named point, establish the grade at 272.30 feet; at a point on the southerly line of said alley, distant 20 feet easterly from the last named point, establish the grade at 272.00 feet; at a point on the southerly line of said alley, distant 20 feet easterly from the last named point, establish the grade at 272.00 feet; at a point on the southerly line of said alley, distant 20 feet easterly from the last named point, establish the grade at 272.00 feet; at a point on the southerly line of said alley, distant 20 feet easterly from the last named point, establish the grade at 272.00 feet; at a point on the southerly line of said alley, distant 20 feet easterly from the last named point, establish the grade at 272.10 feet; at a point on the southerly line of said alley, distant 20 feet easterly from the last named point, establish the grade at 272.40 feet; at a point on the southerly line of said alley, distant 40 feet easterly from the last named point, establish the grade at 273.40 feet; at a point on the southerly from the last named point, establish the grade at 273.40 feet; at a point on the southerly

line of said alley, distant 140 feet easterly from the last named point, establish the grade at 277.70 feet; at a point on the southerly line of said alley, distant 100 feet easterly from the last named point, establish the grade at 279.10 feet; at the intersection of the southerly line of said alley with the westerly line of 31st Street, establish the grade at 280.00 feet; At the intersection of the northerly line of said alley with the westerly line of 31st Street, establish the grade at 280.20 feet. Section 2. And the grade of said alley, between the points hereinbefore mentioned, shall have a uniform ascent and descent; All of said grade elevations to be above the datum line of levels as fixed by Ordinance No. 3950 of the ordinances of said City. Section 3. This ordinance shall take effect and be in force immediately upon its passage and approval. Passed and adopted by the Common Council of the City of San Diego, California, this 21st day of March, 1927, by the following vote, to-wit: AYES-Councilmen Bruschi, Heilbron, Held, Maire and Stewart NOES-None ABSENT-None and signed in openesession thereof by the President of said Common Council, this 21st day of March, 1927. JOHN L. BACON president of the Common Council of the City of San Diego, California. I HEREBY CERTIFY that the foregoing ordinance was by a two-thirds vote of all the members of the said Common Council, present, put on its final passage at its first reading, this 21st day of March, 1927. ALLEN HI WRIGHT City Clerk of the City of San Diego, California, and ex-officid (SEAL) Clerk of the Common Council of the said City of San Diego. By FRED W. SICK, Deputy. I HEREBY APPROVE the foregoing ordinance this 21st day of March, 1927. JOHN L. BACON (SEAL) Attest: Mayor of the City of San Diego, California. ALLEN H. WRICHT City Clerk of the City of San Diego, California. By FRED W. SICK / Deputy. O R D I N AN C E NO. 10969 AN ORDINANCE ESTABLISHING THE GRADES OF THE FOLLOWING STREETS IN THE CITY OF SAN DIEGO, CALIFORNIA. 1. GILCHER STREET BETWEEN THE NORTHWESTERLY LINE OF EL CAJON AVENUE AND THE SOUTH LINE OF AROSA STREET. 2. SORIA DRIVE BETWEEN THE WESTERLY LINE OF GILCHER STREET AND THE SOUTH LINE OF AROSA STREET. 3. ADAMS AVENUE BETWEEN THE EAST LINE OF EL RETIRO AND THE WEST LINE OF EL RETIRO, ACCORDING TO MAP NO. 1996, FILED IN THE OFFICE OF THE COUNTY RECORDER OF SAN DIEGO COUNTY, CALIFORNIA. 4. AROSA STREET BETWEEN THE EAST LINE OF EL RETIRO AND THE WEST LINE OF EL RETIRO ACCORDING TO MAP NO. 1996, FILED IN THE OFFICE OF THE COUNTY RECORDER OF SAN DIEGO COUNTY, CALIFORNIA. BE IT ORDAINED by the Common Council, of the City of San Diego, California, as follows: Section 1. That the grade of Gilcher Street, in the City of San Diego, California, be-tween the northwesterly line of El Cajon Avenue and the south line of Arosa Street be, and the same is hereby established as follows:

At the intersection of the westerly line of Gilcher Street with the northwesterly line of El Cajon Avenue, establish the grade at 465.60 feet; at the intersection of the easterly line of Gilcher Street and the northwesterly line of El Cajon Avenue, at 465.40 feet.

At the intersection of the southerly line of Soria Drive and the westerly line of Gilcher Street, establish the grade at 464.75 feet; at the intersection of the westerly line of Gilcher Street and the northerly line of Soria Drive, at 464.25 feet. At a point on the easterly line of Gilcher Street distant 80 feet northerly from the northwesterly line of El Cajon Avenue, establish the grade at 464.40 feet.

At the intersection of Gilcher Street with Adams Avenue, at the southeast corner, establish the grade at 463.50 feet; at the southwest corner, at 463.50 feet; at the northwest corner at 463.25 feet; at the northeast corner at 463.25 feet.

At a point on the west line of Gilcher Street distant 700.00 feet north of the intersection of the north line of Adams Avenue and the west line of Gilcher Street, establish the grade at 461.00 feet.

At a point on the east line of Gilcher Street distant 700 feet north from the intersection of the north line of Adams Avenue and the east line of Gilcher Street, at 461.00 feet.

At the intersection of the east line of Gilcher Street and the south line of Arosa Street, establish the grade at 458.00 feet; at the intersection of the west line of Gilcher Street and the south line of Arosa Street, at 458.50 feet.

Section 2. That the grade of Soria Drive, in the City of San Diego, California, between the westerly line of Gilcher Street and the south line of Arosa Street, be, and the same is hereby established as follows:

At the intersection of the southerly line of Soria Drive and the westerly line of Gilcher Street, establish the grade at 464.75 feet; at the intersection of the northerly line of Soria Drive with the westerly line of Gilcher Street, at 464.25 feet.

At a point on the northerly line of Soria Drive distant 60.32 feet westerly from the intersection of the northerly line of Soria Drive and the westerly line of Gilcher Street, establish the grade at 464.50 feet.

At a point on the southerly line of Soria Drive distant 77.62 feet horthwesterly from the intersection of the southerly line of Soria Drive and the westerly line of Gilcher Street, establish the grade at 464.50 feet.

At the intersection of Soria Drive with Adams Avenue, at the southwest corner, establish the grade at 465.75 feet; at the southeast corner at 465.50 feet; at the northeast corner at 465.25 feet; at the northwest corner at 465.50 feet.

At a point on the east line of Soria Drive distant 600 feet north of the intersection of the east line of Soria Drive and the north line of Adams Avenue establish the grade at 460.50 feet.

At a point on the west line of Soria Drive distant 600 feet north of the intersection of the west line of Soria Drive and the north line of Adams Avenue, establish the grade at 460.50 feet.

At the intersection of the east line of Soria Drive and the south line of Arosa Street, establish the grade at 457.00 feet; at the intersection of the west line of Soria Drive with the south line of Arosa Street at 456.50 feet.

Section 3. That the grade of Adams Avenue, in the City of San Diego, California, between the east line of El Retiro and the west line of El Retiro, according to map No. 1996, filed in the office of the County Recorder of San Diego County, California, be, and the same is hereby established as follows:

At the intersection of the northerly line of Adams Avenue and the east line of said El Retiro, establish the grade at 465.00 feet; at the intersection of the south line of Adams Avenue and the east line or said El Retiro, at 465.00 feet.

At the intersection of Adams Avenue with Gilcher Street, at the southeast corner, establish the grade at 463.50 feet; at the northeast corner, at 463.25 feet; at the northwest corner, at 463.25 feet; at the southwest corner at 463.50 feet. At the intersection of Adams Avenue with Soria Drive, at the southeast corner establish the grade at 465.50 feet; at the southwest corner at 465.75 feet; at the northwest corner at 465.50 feet; at the NE corner at 465.25'.

At the intersection of the south line of Adams Avenue and the west line of said El Retiro, establish the grade at 466.50 feet; at the intersection of the north line of Adams Avenue and the west line of said El Retiro, at 466.25 feet.

Section 4. That the grade of Arosa Street, in the City of San Diego, California, between the east line of El Retiro and the west line of El Retiro according to Map Nol 1996, filed in the office of the County Recorder of San Diego County, California, be, and the same is hereby established as follows:

At the intersection of the south line of Arosa Street and the east line of said El Retiro, establish the grade at 455.75 feet.

At a point on the south line of Arosa Street distant 15 feet west of the intersection of the east line of said El Retiro and the south line of Arosa Street, establish the grade at 455.50 feet; at the intersection of the south line of Arosa Street and the east line of Gilcher Street, at 458.00 feet; at the intersection of the south line of Arosa Street and the west line of Gilcher Street at 458.50 feet; at the intersection of the south line of Arosa Street and the east line of Soria Drive, establish the grade at 457.00 feet; at the intersection of the south line of Arosa Street and the west line of Soria Drive, at 456.50 feet.

At the intersection of the south line of Arosa Street and the west line of said El Retiro establish the grade at 445.00 feet; at the intersection of the north line of Arosa Street and the east line of said El Retiro, at 455.25 feet.

At a point on the north line of Arosa Street distant 15 feet west of the intersection of Arosa Street and the east line of said El Retiro, establish the grade at 455.00 feet; at a point on the north line of Arosa Street distant 100 feet west of the last named point at 457.50 feet; at a point on the north line of Arosa Street distant 60 feet west of the last named point, at 458.00 feet; at a point on the north line of Arosa Street distant 230 feet west of the last named point, at 456.50 feet; at a point on the north line of Arosa Street distant 50 feet west of the last named point, at 456.00 feet.

At the intersection of the north line of Arosa Street and the west linë of said El Retiro, establish the grade at 454.50 feet.

Section 5. And the grades of said streets between the points hereinbefore mentioned shall have a uniform ascent and descent; all of said gradelevations shall be above the datum line of levels as fixed by Ordinance No. 3950 of the Ordinances of said City.

Section 6. This Ordinance shall take effect and be in force immediately upon its passage and approval.

Passed and adopted by the Common Council of the City of San Diego, California, this 21st day of March, 1927, by the following vote, to-wit:

AYES-Councilmen Bruschi, Heilbron, Held, Maire and Stewart. NOES-None

ABSENT-None

and signed in open session thereof by the President of said Common Council, this 21st day of March, 1927.

JOHN L. BACON

President of the Common Council of the City of San Diego, California. I HEREBY CERTIFY that the foregoing ordinance was by a two-thirds vote of all the members of the said Common Council, present, put on its final passage at its first reading, this 21st day of March, 1927.

ALLEN H. WRIGHT

1

PresiCity Clerk of the City of San Diego, California, and ex-Officio Clerk of the Common Council of the said City of San Diego.

BY FRED W. SICK,

Deputy.

£

I HEREBY APPROVE the foregoing ordinance this 21st day of March, 1927.

JOHN L. BACON

Mayor of the City of San Diego, California.

ALLEN H. WRIGHT

(SEAL) Attest:

City Clerk of the City of San Diego, Californial

By FRED W. SICK

Deputy.

ORDINANCE NO. 10970

AN ORDINANCE ESTABLISHING THE GRADE OF THE ALLEY IN BLOCK 45, PARK VILLAS, BETWEEN THE NORTHERLY LINE OF LANDIS STREET AND THE SOUTHERLY LINE OF WICHTMAN STREET, IN THE CITY OF SAN DIEGO, CALIFORNIAN

BE IT ORDAINED, by the Common Council of the City of San Diego, as follows: Section 1. That the grade of the Alley in Block 45, Park Villas, between the northerly line of Landis Street and the southerly line of Wightman Street, in the City of San Diego, California, be and the same is hereby established as follows:

At the intersection of the easterly line of said alley with the northerly line of Landis Street, establish the grade at 337.70 feet;

At a point on the easterly line of said alley, distant 40 feet northerly from the northerly line of Landis Street, establish the grade at 338.60 feet; at a point on the easterly line of said alley, distant 160 feet northerly from the last named point, at 340.70 feet; at a point on the easterly line of said alley, distant 200 feet northerly from the last named point, establish the grade at 344.20 feet; at a point on the easterly line of said alley, distant 100 feet northerly from the last named point, establish the grade at 345.20 feet; at a point on the easterly line of said alley, distant 80 feet northerly from the last named point, establish the grade at 345.80 feet; at the intersection of the easterly line of said alley with the southerly line of Wightman Street, establish the grade at 345.40 feet;

At the intersection of the westerly line of said alley with the northerly line of Landis Street, establish the grade at 337.80 feet; at a point on the westerly line of said alley, distant 40 feet northerly from the northerly line of Landis Street, establish the grade at 338.60 feet; at a point on the westerly line of said alley, distant 160 feet northerly from the last named point, establish the grade at 340.70 feet; at a point on the westerly line of said alley, distant 200 feet northerly from the last named point, establish the grade at 344.20 feet; at a point on the westerly line of said alley, distant 100 feet northerly from the last named point, establish the grade at 345.20 feet; at a point on the westerly line of said alley distant 80 feet northerly from the last named point, establish the grade at 345.80 feet; at the intersection of the westerly line of said alley with the southerly line of Wightman Street, establish the grade at 345.40 feet.

Section 2. And the grades of said alley, between the points hereinbefore mentioned shall have a uniform ascent and descent; all of said grade elevations to be above the datum line of levels as fixed by Ordinance No. 3950 of the ordinances of said City.

Section 3. This ordinance shall take effect and be in force immediately upon its passage and approval.

Passed and adopted by the Common Council of the City of San Diego, California, this 21st day of March, 1927, by the following vote, to-wit:

AYES-Councilmen Bruschi, Heilbron, Held, Maire and Stewart NOES-None

ABSENT-None

and signed in open session thereof by the President of said Common Council, this 21st day of March, 1927.

JOHN L. BACON

President of the Common Council of the City of San Diego, California. I HEREBY CERTIFY that the foregoing ordinance was by a two-thitds vote of all the members of the said Common Council, present, put on its final passage at its first reading, this 21st day of Marcy, 1927.

ALLEN H. WRIGHT City Clerk of the City of San Diego, California, and Ex-officio Clerk of the Common Council of the said City of San Diego. By FRED W. SICK

Deputy.

301

. I HEREBY APPROVE the foregoing ordinance this 21st day of March, 1927.

(SEAL) Attest:

JOHN L. BACON Mayor of the City of San Diego, California.

ALLEN H. WRIGHT

City Clerk of the City of San Diego, California.

· By FRED W. SICK · Deputy.

ORDINANCE NO. 10971

AN ORDINANCE ESTABLISHING THE GRADES OF THE FOLLOWING. STREETS IN THE CITY OF SAN DIEGO, CALIFORNIA: 1. SOLEDAD AVENUE BETWEEN THE WESTERLY LINE OF HILLSIDE DRIVE AND A LINE DRAWN SOUTHWESTERLY ON A RADIAL LINE FROM THE INTERSECTION OF THE NORTHEASTERLY LINE OF SOLEDAD AND THE SOUTHEASTERLY LINE OF THE ALLEY LYING NORTHWESTERLY FROM LOT 71, LA JOLLA HILLS, ACCORDING TO MAP NO. 1479, FILED IN THE OFFICE OF THE COUNTY RECORDER OF SAN DIEGO COUNTY, CALIFORNIA. .2. THE ALLEY LYING NORTHWESTERLY OF LOT 71, LA JOLLA HILLS, ACCORDING TO MAP NO. 1479, FILED IN THE OFFICE OF THE COUNTY RECORDER OF SAN DIEGO COUNTY, CALIFORNIA, BETWEEN THE NORTHEASTERLY LINE OF SOLEDAD AVENUE AND THE SOUTHWESTERLY LINE OF LOOKOUT DRIVE. 3. LOOKOUT DRIVE BETWEEN THE NORTHERLY LINE OF SOLEDAD AVENUE AND A LINE DRAWN AT RIGHT ANGLES NORTHEASTERLY TO THE SOUTHWESTERLY LINE OF LOOKOUT DRIVE, EROM THE POINT OF INTERSECTION OF THE SOUTHEASTERLY LINE OF THE ALLEY LYING NORTHWESTERLY OF LOT ZL, LA JOLLA HILLS ACCORDING TO MAP NO. 1479, FILED IN THE OFFICE OF THE COUNTY RECORDER OF SAN DIEGO COUNTY, CALIFORNIA, AND

THE SOUTHEASTERLY LINE OF LOOKOUT DRIVE.

BE IT ORDAINED, by the Common Council of the City of San Diego, California, as follows: Section 1. That the grade of Soledad Avenue, in the City of San Diego, California, between the westerly line of Hillside Drive and a line drawn southwesterly on a radial line from the intersection of the northeasterly line of Soledad Avenue and the southeasterly line of the alley lying northwesterly from Lot 71 La Jolla Hills, according to Map No. 1479 filed in the office of the County Recorder of San Diego County, California, be, and the same is hereby established as follows:

At the intersection of Soledad Avenue with Hillside Drive, at the northwest corner, establish the grade at 213.75 feet; at the northeast corner at 214.20 feet; at the southeast corner at 217.50 feet; at the southwest corner at 221.60 feet.

At a point on the northwesterly line of Soledad Avenue distant 122.83 feet northeasterly from the intersection of the northwesterly line of Soledad Avenue and the easterly line of Hillside Drive, establish the grade at 203.50 feet.

At the intersection of the northwesterly line of Soledad Avenue and the westerly line of Lookout Drive, establish the grade at 197.50 feet; at the intersection of the northerly line of Soledad Avenue and the easterly line of Lookout Drive, at 200.50 feet.

At a point on the northerly line of Soledad Avenue distant 299 feet easterly from the intersection of the northerly line of Soledad Avenue and the easterly line of Lookout Drive at 210.50 feet; at a point on the northerly line of Soledad Avenue distant 50 feet easterly from the last named point at 212.40 feet; at a point on the northerly line of Soledad Avenue distant 15 feet easterly from the last named point, at 212.60 feet.

At the intersection of the northerly line of Soledad Avenue and the northwesterly line of the alley lying northwesterly of Lot 71, said La Jolla Hills, establish the grade at 212.20 feet; at the intersection of the northerly line of Soledad Avenue and the southeasterly line of said alley at 210.40 feet.

At a point on the southeasterly line of Soledad Avenue distant 145.73 feet northeasterly from the intersection of the southeasterly line of Soledad Avenue and the easterly line of

Hillside Drive, at 203.50 feet; at a point on the southeasterly line of Soledad Avenue distant 58.00 feet northeasterly from the last named point, at 200.50 feet; at a point on the southeasterly line of Soledad Avenue distant 20 feet northeasterly from the last named point, at 199.80 feet; at a point on the southeasterly line of Soledad Avenue distant 20 feet northeasterly from the last named point, at 199.40 feet; at a point on the southeasterly line of Soledad Avenue distant 20 feet northeasterly from the last named point, at 199.40 feet.

302

At a point on the **goutherly** line of Soledad Avenue distant 20 feet easterly from the last named point, at 199.70 feet; at a point on the southerly line of Soledad Avenue distant 65.86 feet easterly from the last named point, at 201.50 feet; at a point on the southerly line of Soledad Avenue distant 299 feet easterly from the last named point, at 211.00 feet; at a point on the southwesterly line of Soledad Avenue distant 37.38 feet southeasterly from the last named point, at 212.70 feet; at a point on the southwesterly line of Soledad Avenue distant 11.21 feet southeasterly from the last named point, at 212.90 feet; at a point on the southwesterly line of Soledad Avenue distant 11.21 feet southeasterly from the last named point, at 212.60 feet; at a point on the southwesterly line of Soledad Avenue distant 11.21 feet southeasterly from the last named point, at 211.60 feet; at a point on the south westerly line of Soledad Avenue distant 11.21 feet . southeasterly from the last named point, at 210.00 feet.

Section 2. That the grade of the alley lying northwesterly of Lot 71, La Jolla Hills, according to Map No. 1479 filed in the office of the County Recorder of San Diego County California between the northeasterly line of Soledad Avenue and the southwesterly line of Lookout Drive, be, and the same is hereby established as follows:

At the intersection of the northerly line of said alley and the northeasterly line of Soledad Avenue, establish the grade at 211.70 feet; at the intersection of the southerly line of said alley and the northeasterly line of Soledad Avenue, at 209.90 feet.

At a point on the northerly line of said alley distant 3.51 feet easterly from the intersection of the northerly line of said alley and the northeasterly line of Soledad Avenue, at 211.60 feet; at a point on the northerly line of said alley distant 15.00 feet easterly from the last named point, at 210.50 feet; at a point on the northerly line of said alley distant 15 feet easterly from the last named point, at 208.50 feet.

At the intersection of the northwesterly line of said alley and the southwesterly line of Lookout Drive, establish the grade at 192.00 feet; at the intersection of the south easterly line of said alley and the southwesterly line of Lookout Drive, at 194.30 feet.

Section 3. That the grade of Lookout Drive, in the City of San Diego, California, between the northerly line of Soledad Avenue and a line drawn at right angles northeasterly to the southwesterly line of Lookout Drive from the point of intersection of the southeasterly line of the alley lying northwesterly of Lot 71, La Jolla Hills, according to Map No. 1479, filed in the office of the County Recorder of San Diego County, California, and the southe easterly line of Lookout Drive, be, and the same is hereby established as follows:

At the intersection of the southwesterly line of Lookout Drive and the northwesterly line of Soledad Avenue, establish the grade at 197.50 feet; at the intersection of the northeasterly line of Lookout Drive and the northerly line of Soledad Avenue, at 200.50 feet. At a point on the northeasterly line of Lookout Drive distant 69.69 feet northwesterly

from the intersection of the northeasterly line of Lookout Dr. and the northerly line of Soledad Avenue, establish the grade at 193.00 feet; at a point on the easterly line of Lookout Drive distant 64.30 feet northerly from the last named point, at 188.00 feet, at a point on the easterly line of said alley lying northwesterly of said Lot 71, La Jolla Hills, at 194.80 feet.

At a point on the westerly line of Lookout Drive distant 79.03 feet northeasterly from the intersection of the northwesterly line of Soledad Avenue and the westerly line of Lookout Drive, establish the grade at 192.50 feet; at a point on the westerly line of Lookout Drive, establish the grade at 152.50 feet, at a point on the westerly line of Lookout Drive distant 67.70 feet northerly from the last named point, at 188.50 feet; at a point on the westerly line of Lookout Drive distant 143.60 feet northerly from the last named point, at 181.00 feet; at a point on the westerly line of Lookout Drive distant 246.60 feet northerly from the last named point, at 172.00 feet; at a point on the westerly line of Lookout Drive distant 20 feet northerly from the last named point, at 170.80 feet; at a point on the westerly line of Lookout Drive distant 20 feet northerly from the last named point, at 168.80 feet; at a point on the westerly line of Lookout Drive distant 45.20 feet northerly from the last named point, at 164.30 feet; at a point on the northwesterly line of Lookout Drive distant 89.60 feet northeasterly from the last named point, at 156.70 feet at a point on the northwesterly line of Lookout Drive distant 20 feet northeasterly from the last named point, at 155.40 feet; at a point on the northwesterly line of Lookout Drive

distant 20 feet northeasterly from the last named point, at 154.80 feet. At the intersection of the easterly line of Lookout Drive and the northwesterly line of Boulevard Place, establish the grade at 153.00 feet; at the intersection of the easterly line of Lookout Drive and the southeasterly line of Boulevard Place, at 154.75 feet.

At a point on the northeasterly line of Lookout Drive distant: 39.49 feet southeasterly from the intersection of the easterly line of Lookout Drive and the southeasterly line of Boulevard Place, establish the grade at 159.00 feet.

At a point on the easterly line of Lookout Drive distant 109.20 feet southeasterly from the last named point, establish the grade at 165.60 feet; at a point on the easterly line of Lookout Drive distant 137.50 feet southerly from the last named point, at 175.30 feet; at a point on the easterly line of Lookout Drive distant 20 feet southerly from the last named point, at 176.40 feet; at a point on the easterly line of said Lookout Drive distant 20 feet southerly from the last named point, at 176.90 feet; at a point on the easterly line of Lookout Drive distant 25 feet southerly from the last named point, at 177.50 feet; at a point on the northwesterly line of Lookout Drive distant 49.26 feet southeasterly from the last named point, at 180.10 feet; at a point on the northwesterly line of Lookout Drive distant 145.00 feet northeasterly from the last named point, at 184.40 feet; at a point on the northeasterly line of Lookout Drive distant 187.38 feet easterly from the last named point, at 188.25 fect; at a point on the northeasterly line of Lookout Drive distant 50.04 feet southeasterly from the last named point, at 189.50 feet; at a point on the northeasterly line of Lookout Drive distant 24.93 feet southeasterly from the last named point, at 193.00 feet; at a point on the northeasterly line of Lookout Drive distant17.74 feet southeasterly from the last named point, at 195.30 feet.

Section 4. And the grades of said streets and alley between the points hereinbefore mentioned shall have a uniform ascent and descent; all of said grade elevations to be above the datum line of levels as fixed by Ofdinance No. 3950 of the Ordinances of said City.

Section 5. This Ordinance shall take effect and be in force immediately upon its passage and approval.

Passed and adopted by the Common Council of the City of San Diego, California, this 21st day of March, 1927, by the following vote, to-wit: AYES-Councilmen Bruschi, Heilbron, Held, Maire and Stewart NOES-None ABSENT-None

and signed in open session thereof by the President of said Common Council, this 21st day of March, 1927.

JOHN L. BACON President of the Common Council of the City of San Diego, California. I HEREBY CERFIFY that the foregoing ordinance was by a two-thirds vote of all the members of the said Common Council, present, put on its final passage at its first reading, this 21st day of March, 1927. ALLEN H. WRIGHT City Clerk of the City of San Diego, California, and Ex-Officio

Clerk of the Common Council of the said City of San Diego. By FRED W. SICK Deputy.

303

I HEREBY APPROVE the foregoing ordinance this 21st day of March, 1927. JOHN L. BACON

(SEAL) Attest: ALLEN H. WRIGHT

(SEAL)

. Mayor of the City of San Diego, California.

City Clerk of the City of San Diego, California. By FRED W. SICK

Deputy.

ORDINANĆE NO. 10972

AN ORDINANCE ESTABLISHING THE GRADES OF THE FOLLOWING STREETS IN THE CITY OF SAN DEIGO, CALIFORNIA. 1. GOLDFINCH STREET BETWEEN THE SOUTH LINE OF WALNUT AVENUE AND THE NORTH LINE OF UPAS STREET. 2. GOLDFINCH STREET BETWEEN THE SOUTH LINE OF THORN STREET AND THE NORTH LINE OF SPRUCE STREET. 3. FAIRFIELD DRIVE BETWEEN THE NORTH LINE OF THORN STREET AND ITS NORTHERLY TERMINATION IN GOLDFINCH STREET AND UPAS STREET. 4. FAICON STREET BETWEEN THE SOUTH LINE OF THORN STREET AND THE SOUTH LINE OF REDWOOD STREET. 5. REDWOOD STREET BETWEEN THE WEST LINE OF FALCON STREET AND THE SOUTH LINE OF REDWOOD STREET. 6. THORN STREET BETWEEN THE EAST LINE OF HAWK STREET AND THE EAST LINE OF GOLDFINCH STREET.

BE IT ORDAINED by the Common Council of the City of San Diego, California, as follows: Section 1. That the grade of Goldfinch Street, in the City of San Diego, California between the south line of Walnut Avenue and the north line of Upas Street, be, and the same is hereby established as follows:

At the intersection of the northeasterly line of Goldfinch Street and the southerly line of Walnut Avenue, establish the grade at 236.50 feet; at the intersection of the southwesterly line of Goldfinch Street with the southerly line of Walnut Avenue, at 237.00 feet.

At a point on the northeasterly line of Goldfinch Street distant 166.09 feet southeasterly from the intersection of the northeasterly line of Goldfinch Street and the southerly line of Walnut Avenue, establish the grade at 238.60 feet; at a point on the easterly line of Goldfinch Street distant 53.91 feet southerly from the last named point, at 239.00 feet; at a point on the easterly line of Goldfinch Street distant 30 feet southerly from the last named point, at 238.60 feet; at a point on the easterly line of Goldfinch Street distant 20 feet southerly from the last named point, at 238.10 feet; at a point on the easterly line of Goldfinch Street distant 20 feet southerly from the last named point, at 237.40 feet; at a point on the easterly line of Goldfinch Street distant 20 feet southerly from the last named point, at 236.20 feet; at a point on the easterly line of Goldfinch Street distant named point, at 236.20 feet; at a point on the easterly line of Goldfinch Street distant 20 feet southerly from the last named point, at 234.50 feet.

At the intersection of the easterly line of Goldfinch Street with the northerly line of Upas Street, the grade elevation to remain at 224.00 feet.

At a point on the southwesterly line of Goldfinch Street distant 180.65 feet southeasterly from the intersection of the southwesterly line of Goldfinch Street and the southerly line of Walnut Avenue, establish the grade at 239.00 feet.

At a point on the westerly line of Goldfinch Street distant 39.35 feet southerly from the last named point, at 239.50 feet; at a point on the westerly line of Goldfinch Street distant 30 feet southerly from the last named point, at 239.00 feet; at a point on the westerly line of Goldfinch Street distant 20 feet southerly from the last named point, at 238.60 feet; at a point on the westerly line of Goldfinch Street distant 20 feet southerly from the last named point, at 237.80 feet; at a point on the westerly line of Goldfinch Street distant 20 feet southerly from the last named point, at 236.60 feet; at a point on the westerly line of Goldfinch Street distant 20 feet southerly from the last named point, at 235.10 feet.

At the intersection of the westerly line of Goldfinch Street and the northerly line of Upas Street, the grade elevation to remain at 224.00 feet.

Section 2. That the grade of Goldfinch Street, in the City of San Diego, California, between the south line of "horn Street and the north line of Spruce Street, be, and the same is hereby established as follows:

At the intersection of the east line of Goldfinch Street and the south line of Thorn Street, the grade elevation to remain at 195.00 feet; at the intersection of the west line of Goldfinch Street and the south line of Thorn Street the grade elevation to remain at 196.00 feet.

At a point on the west line of Goldfinch Street distant 20 feet south of the intersection of the west line of Goldfinch Street and the south line of Thorn Street, establish the grade at 191.90 feet; at a point on the west line of Goldfinch Street distant 80 feet south of the last named point, at 187.50 feet.

At the intersection of the west line of Goldfinch Street with the north line of Spruce Street, establish the grade at 163.50 feet.

At a point on the east line of Goldfinch Street distant 20 feet south of the intersection of the east line of Goldfinch Street and the south line of Thorn Street, establish the grade at 190.90 feet; at a point on the east line of Goldfinch Street distant 80.00 feet south of the last named point, at 186.50 feet.

At the intersection of the east line of Goldfinch Street and the north line of Spruce Street, at 162.50 feet.

Section 3. That the grade of Fairfield Drive, in the City of San Diego, California between the north line of Thorn Street and its northerly termination in Goldfinch Street and Upas Street, be, and the same is hereby established as follows:

At the intersection of the northeasterly line of Fairfield Drive and the northerly line of Thorn Street, establish the grade at 167.00 feet; at the intersection of the southwesterly line of Fairfield Drive and the northerly line of Thorn Street, at 167.00 feet.

At a point on the southwesterly line of Fairfield Drive distant 120.21 feet northwesterly from the intersection of the southwesterly line of Faiffield Drive and the northerly line of Thorn Street, at 180.50 feet; at a point on the southwesterly line of Fairfield Drive

distant 88.90 feet northwesterly from the last named point, at 192.50 feet; at a point on the southwesterly line of Fairfield Drive distant 159.11 feet northwesterly from the last named point, at 216.00 feet.

At the intersection of the southwesterly line of Fairfield Drive and the easterly line of Goldfinch Street, establish the grade at 216.00 feet.

At a point on the northeasterly line of Fairfield Drive distant 150.29 feet northwesterly from the intersection of the northeasterly line of Fairfield Drive and the northerly line of Thorn Street, at 181.50 feet; at a point on the northeasterly line of fairfield Drive distant 111.10 feet northwesterly from the last named point, at 192.50 feet; at a point on the northwesterly line of Fairfield Drive distant 132.02 feet northwesterly from the last named point, at 215.00 feet;

At the intersection of the northeasterly line of Fairfield Drive and the southerly line of Upas Street, establish the grade at 221.50 feet.

Section 4. That the grade of Falcon Street, in the City of San Diego, California, be tween the south line of Thorn Street and the south line of Redwood Street, be, and the same is hereby established as follows:

At the intersection of the east line of Falcon Street and the south line of Thorn Street establish the grade at 162.50 feet; at the intersection of the west line of Falcon Street and the south line of Thorn Street at 162.50 feet; at the intersection of Falcon Street with Spruce Street, at the northeast corner, at 127.60 feet; at the southeast corner at 123.50 feet; at the southwest corner at 124.00 feet; at the northwest corner at 132.20 feet.

At a point on the east line of Falcon Street distant 260.00 feet south of the intersection of the south line of Spruce Street and the west line of Falcon Street, establish the grade at 97.50 feet.

At a point on the west line of Falcon Street distant 260 feet south of the intersection of the east line of Falcon Street and the south line of Spruce Street, at 97.00 feet.

At the intersection of Falcon Street with Redwood Street, at the northeast corner establish the grade at 93.00 feet; at the southeast corner at 91.75 feet; at the southwest corner at 93.00 feet; at the northwest corner at 95.00 feet.

Section 5. That the grade of Redwood Street in the City of San Diego California be-tween the west line of Falcon. Street and the east line of Reynard Way, be, and the same is hereby established as follows:

At the intersection of Redwood Street with Falcon Street, at the northwest corner, establish the grade at 95.00 feet; at the northeast corner at 91.25 feet; at the southeast corner at 91.75 feet; at the southwest corner at 93.00 feet.

At a point on the north line of Redwood Street distant 20 feet east from the intersection of the east line of Falcon Street and the north line of Redwood Street, establish the grade at 89.50 feet.

At a point on the south line of Redwood Street distant 20 feet east of the east line of Falcon Street and the south line of Redwood Street, establish the grade at 91.00 feet.

At the intersection of Redwood Street with Reynard Way, at the northwest corner, establish the grade at 84.60 feet; at the northeast corner at 83.80 feet; at the southeast .corner at 82.80 feet; at the southwest corner at 84.00 feet.

Section 6. That the grade of Thorn Street, in the City of San Diego, California, between the east line of Hawk Street and the east line of Goldfinch Street be, and the same is hereby established as follows: .

At the intersection of the north line of Thorn Street with the east line of Hawk Street establish the grade at 209.00 feet; at the intersection of south line of Thorn Street with the east line of Hawk Street, at 208.00 feet.

At a point on the south line of Thorn Street distant 120 feet east of the intersection of the south line of Thorn Street and the east line of Hawk Street, establish the grade at 203,000 feet; at a point on the north line of Thorn Street distant 120 feet east of the intersection of the north line of Thorn Street and the east line of Hawk Street, at 204.00 fest.

At the intersection of Thorn Street with Goldfinch Street, at the northwest corner, establish the grade at 196.00 feet; at the southwest corner at 195.00 feet; at the southeast corner the grade elev. to remain at 195.00 feet; at the northeast corner the grade elev. to remain at 196.00 feet.

Section 7. And the grades of said streets between the points hereinbefore mentioned shall have a uniform ascent and descent; all of said grade elevations to be above the datum line of levels as fixed by Ordinance No. 3950 of the Ordinances of said City.

Section 8. This Ordinance shall take effect and be in force immediately upon its passage and approval.

Passed and adopted by the Common Council of the City of San Diego, California, this 21st day of March, 1927, by the following vote, to-wit: AYES-Councilmen Bruschi, Heilbron, Held, Maire and Stewart

NOES-None ABSENT-None

and signed in open session thereof by the President of said Common Council, this 21st day of March, 1927. JOHN L. BACON President of the Common Council of the City of San Diego, California. I HEREBY CERTIFY that the foregoing ordinance was by a two-thirds vote of all the members of the said Common Council, present, put on its final passage at its first' reading, this 21st day of March, 1927. ALLEN H. WRIGHT City Clerk of the City of San Diego, California, and Ex-Officio Clerk of the Common Council of the said City of San Diego. (SEAL) By FRED W. SICK Deput y. I HEREBY APPROVE the foregoing ordinance this 21st day of March, 1927. JOHN L. BACON (SEAL) Attest: Mayor of the City of San Diego, California. ALLEN H. WRIGHT City Clerk of the City of San Diego, California. By FRED W. SICK Deputy. I HEREBY CERTIFY that the above and foregoing is a full, true and correct copy of Ordinances Nos. 10968, 10969, 10970, 10971, 10972, of the Ordinances of the City of San Diego, California as adopted by the Common Council of said City on the 21st day of March, 1927, and approved by the Mayor of said City on the 21st day of March, 1927. ALLEN H. WRIGHT City Clerk of the City of San Diego, California. - By mr. st.

O R D I N A N C E NO. 10973 AN ORDINANCE ESTABLISHING A SET-BACK LINE ON THE SOUTH SIDE OF LANDIS STREET, BETWEEN MARLBOROUGH AVENUE AND 42ND STREET, IN THE CITY OF SAN DIEGO, CALIFORNIA.

BE IT ORDAINED By the Common Council of The City of San Diego, as follows: Section 1. Pursuant to the terms and provisions of Ordinance No. 8924 of the ordinances of The City of San Diego, there is hereby established a set-back line on the south side of LANDIS STREET, between Marlborough Avenue and 42nd Street, in the City of San Diego, California.

From and after the date that this ordinance takes effect, it shall be unlawful for any person, firm or corporation to erect or construct in the City of San Diego, on the south side of Landis Street, between Marlborough Avenue and 42nd Street, any building or structure, or any portion thereof, within ten (10) feet of the property line adjacent to Landis Street, on the south side of said Landis Street, between Marlborough Avenue and 42nd Street; it being the intent of this ordinance to prohibit the erection or construction of buildings or structures nearer to the front lot line on the said south side of Landis Street, between Marlborough Avenue and 42nd Street, than ten (10) feet.

Section 2. This ordinance shall take effect and be in force on the thirty-first day from and after its passage and approval.

Passed and adopted by the Common Council of the City of San Diego, California, this 28th day of March, 1927, by the following vote, to-wit:

AYES-Councilmen Bruschi, Heilbron, Held, Maire and Stewart NOES-None

ABSENT-None

(SEAL)

and signed in open session thereof by the President of said Common Council, this 28th day of March, 1927.

JOHN L. BACON

President of the Common Council of the City of San Diego, California. I HEREBY CERTIFY that the foregoing ordinance was by a two-thirds vote of all the members of the said Common Council, present, put on its final passage at its first reading, this 28th day of March, 1927.

ALLEN H. WRIGHT

City Clerk of the City of San Diego, California, and Ex-Officio Clerk of the Common Council of the said City of San Diego. By FRED W. SICK,

Deputy.

305

I HEREBY APPROVE the foregoing ordinance this 28th day of March, 1927.

JOHN L. BACON

(SEAL) Attest: Mayor of the City of San Diego, California.

ALLEN H. WRIGHT

City Clerk of the City of San Diego, California. By FRED W. SICK,

Deputy.

ORDINANCE NO. 10974

AN ORDINANCE ESTABLISHING THE GRADE OF 44TH STREET BETWEEN THE NORTHERLY LINE OF EL CAJON AVENUE AND THE NORTHERLY LINE OF ORANGEWOOD, ACCORDING TO MAP NO. 1239, ON FILE IN THE OFFICE OF THE COUNTY RECORDER OF SAN DIEGO COUNTY, CALIFORNIA.

BE IT ORDAINED by the Common Council, of the City of San Diego, California, as follows: Section 1. That the grade of 44th Street, in the City of San Diego, California, between the northerly line of El Cajon Avenue and the northerly line of Orangewood, according to Map No. 1239, on file in the office of the County Recorder of San Diego County, California, be, and the same is hereby established as follows:

At the intersection of the easterly line of 44th Street with the northerly line of El Cajon Avenue, establish the grade at 353.39 feet.

At a point on the easterly line of said 44th Street distant 360 feet northerly from the northerly line of El Cajon Avenue, establish the grade at 355.90 feet; at a point on the easterly line of said 44th Street distant 20 feet northerly from the last named point, at 356.00 feet; at a point on the easterly line of said 44th Street distant 20 feet northerly from the last named point, at 355.97 feet; at a point on the easterly line of 44th Street distant 20 feet northerly from the last named point, at 355.84 feet; at a point on the easterly line of 44th Street distant 20 feet northerly from the last named point, at 355.60 feet.

At the intersection of the easterly line of said 44th Street with the easterly prolongation of the southerly line of Meade Avenue, establish the grade at 352.34 feet; at the intersection of the easterly line of said 44th Street with the easterly prolongation of the northerly line of Meade Avenue, at 352.94 feet.

At the intersection of the easterly line of 44th Street with the northerly line of said Orangewood, establish the grade at 356.19 feet.

At the intersection of the westerly line of 44th Street with the northerly line of El Cajon Avenue, establish the grade at 352.56 feet.

At a point on the westerly line of 44th Street distant 361.27 feet northerly from the northerly line of El Cajon Avenue, establish the grade at 355.48 feet; at a point on the westerly line of 44th Street distant 20 feet northerly from the last named point, at 355.58 feet; at a point on the westerly line of 44th Street distant 20 feet northerly from the last named point, at 355.57 feet; at a point on the westerly line of 44th Street distant 20 feet northerly from the last named point, at 355.43 feet; at a point on the westerly line of 44th Street distant 20 feet Street distant 20 feet northerly from the last named point, at 355.43 feet; at a point on the westerly line of 44th

At the intersection of the westerly line of 44th Street with the southerly line of Meade Avenue, establish the grade at 351.87 feet; at the intersection of the westerly line of 44th Street with the northerly line of Meade Avenue at 352.37 feet.

At the intersection of the westerly line of 44th Street with the northerly line of said Orangewood, establish the grade at 355.05 feet.

Section 2. And the grades of said street between the points hereinbefore mentioned shall have a uniform ascent and descent; all of said grade elevations to be above the datum line of levels as fixed by Ordinance No. 3950 of the Ordinances of said City.

Section 3. This Ordinance shall take effect and be in force immediately upon its passage and approval.

306	
Passed and adopted by the Common Council of the City of San Diego, California, this 28th day of March, 1927, by the following vote, to-wit: AYES-Councilmen Bruschi, Heilbron, Held, Maire and Stewart NOES-None ABSENT-None and signed in open session thereof by the President of said Common Council, this 28th day of March, 1927.	
JOHN L. BACON President of the Common Council of the City of San Diego, California I HEREBY CERTIFY that the foregoing ordinance was by a two-thirds vote of all the members of the said Common Council; present, put on its final passage at its first reading, this 28th day of March, 1927. ALLEN H. WRIGHT	
(SEAL) City Clerk of the City of San Diego, California, and Ex-Officio Clerk of the Common Council of the said City of San Diego. By FRED W. SICK Deputy.	
I HEREBY APPROVE the foregoing ordinance this 28th day of March, 1927. JOHN L. BACON (SEAL) Attest: Mayor of the City of San Diego, California.	
ALLEN H. WRIGHT City Clerk of the City of San Diego, California. By FRED W. SICK	
Deputy. ORDINANCE ESTABLISHING THE GRADE OF MARFINEZ STREET, IN THE CITY OF SAN DIEGO, CALIFORNIA, BETWEEN THE NORTH- ERLY LINE OF RICE STREET AND THE NORTHERLY PROLONGATION	•
OF THE EASTERLY LINE OF BANGOR STREETY BE IT ORDAINED by the Common Council, of the City of San Diego, California, as follows	a •
Section 1. That the grade of Martinez Street, in the City of San Diego, California, between the northerly line of Rice Street and the northerly prolongation of the easterly line of Bangor Street, be, and the same is hereby established as follows: At the intersection of the easterly line of Martinez Street with the northerly line	а.
of Rice Street, establish the grade at 193.00 feet. At a point on the easterly line of Martinez Street distant 20 feet northerly from the northerly line of Rice Street, establish the grade at 193.20 feet; at a point on the easterly line of Martinez Street distant 20 feet northerly from the last named point, at 193.20 feet at a point on the easterly line of Martinez Street distant 20 feet northerly from the last named point, at 192.70 feet; at a point on the easterly line of Martinez Street distant 20	
feet northerly from the last named point, at 192.00 feet; at a point on the easterly line of Martinez Street distant 137 feet northerly from the last named point, at 185.50 feet; at a point on the easterly line of Martinez Street distant 13 feet northerly from the last named point, at 185.40 feet; at a point on the northeasterly line of Martinez Street distant 42.31 feet northwesterly from the last named point, at 185.00 feet; at a point on the northeasterly line of Martinez Street distant 184.56 feet northwesterly from the last named point, at	
176.50 feet; at a point on the northeasterly line of Martinez Street distant 114.60 feet northwesterly from the last named point; at 171.00 feet; at a point on the northerly line of Martinez Street distant 104.60 feet westerly from the last named point, at 164.50 feet; at a point on the northeasterly line of Martinez Street distant 73.67 feet northwesterly from the the last named point; at 160.00 feet.	No

At the intersection of the northeasterly line of Martinez Street with the northerly prolongation of the easterly line of Bangor Street, establish the grade at 152.00 feet; at the intersection of the westerly line of Martinez Street with the northerly line of Rice Street, establish the grade at 194.00 feet.

At a point on the westerly line of Martinez Street distant 20 feet mortherly from the northerly line of Rice Street, establish the grade at 194.30 feet; at a point on the west-erly line of Martinez Street distant 20 feet northerly from the last named point, at 194.30 feet; at a point on the westerly line of Martinez Street distant 20 feet northerly from the last named point, at 193.90 feet; at a point on the westerly line of Martinez Street distant 20 feet northerly from the last named point, at 193.00 feet; at a point on the westerly line of Martinez Street distant 137 feet northerly from the last named point, at 185.00 feet; at a point on the southwesterly line of Martinez Street distant 181.30 feet northwesterly from the last named point, at 176.00 feet; at a point on the southwesterly line of Martinez Street distant 105.80 feet northwesterly from the last named point, at 170.50 feet; at a point on

the southerly line of Martinez Street distant 111.40 feet westerly from the last named point, at 165.0 feet; at appoint on the southwesterly line of Martinez Street distant 80.33 feet northwesterly from the last named point, at 159.50 feet.

At the intersection of the southwesterly line of Martinez Street with the easterly line of Bangor Street, establish the grade at 152.00 feet.

Section 2. And the grades of said street between the points hereinbefore mentioned shall have a uniform ascent and descent; all of said grade elevations to be above the datum line of levels as fixed by Ordinance No. 3950 of the Ordinances of said City.

Section 3, This Ordinance shall take effect and be in force immediately upon its passage and approval.

Passed and adopted by the Common Council of the City of San Diego, California, this 28th day of March, 1927, by the following vote, to-wit: AYES-Councilmen Bruschi, Heilbron, Held, Maire and Stewart

NOES-None

ABSEM -None

and signed in open session thereof by the President of said Common Council, this 28th day of March, 1927.

JOHN L. BACON

President of the Common Council of the City of San Diego, California. I HEREBY CERTIFY that the foregoing ordinance was by a two-thirds vote of all the members of the said Common Council, present, put on its final passage at its first reading, this 28th day of March, 1927.

ALLEN H. WRIGHT

(SEAL)

City Clerk of the City of San Diego, Cabifornia, and Ex-Officio Clerk of the Common Council of the said City of San Diego. By FRED W. SICK

Deputy. I HEREBY APPROVE the foregoing ordinance this 28th day of March, 1927. JOHN L. BACON

MAYOR OF THE CITY OF SAN DIEGO, CALIFORNIA.

_	(SEAL) Attest:	
	ALLEN H. WRIGHT	
	City Clerk of the City of San Diego, California.	
	By FRED W. SICK	
	Deputy.	
	O R D.I N A N C E NO. 10976 AN ORDINANCE ESTABLISHING THE GRADE OF THE ALLEY IN	
	BLOCK 3, BLAIR'S HIGHLAND ADDITION, IN THE CITY OF	
	SAN DIEGO, CALIFORNIA, BETWEEN. THE SOUTHERLY LINE	
	OF REDWOOD STREET AND THE NORTHERLY LINE OF PAIM STREET.	
	BE IT ORDAINED by the Common Council of the City of San Diego, California, as follows	 =
	Section 1. That the grade of the alley in Block 3, Blair's Highland Addition, in the	
	City of San Diego, California, between the southerly line of Redwood Street and the northerly line of Palm Street be, and the same is hereby established as follows:	¥
	At the intersection of the westerly line of said alley with the southerly line of	
	Redwood Street, establish the grade at 319.00 feet; at the intersection of the easterly line	
	of said alley with the southerly line of Redwood Street, establish the grade at 319.10 feet.	
	At a point on the easterly line of said alley distant 20 feet southerly from the	
	southerly line of Redwood Street, establish the grade at 319.70 feet;	ł
	At a point on the westerly line of said alley distant 20 feet southerly from the	
·	southerly line of Redwood Street, establish the grade at 319.40 feet. At the intersection of the westerly line of said alley with the northerly line of	
,	Palm Street, establish the grade at 312.96 feet; at the intersection of the easterly line of	
	said alley with the northerly line of Palm. Street, establish the grade at 313.16 feet.	
	Section 2. And the grades of said alley between the points hereinbefore mentioned	
	shall have a uniform ascent and descent; all of said grade elevations to be above the datum	
	line of levels as fixed by Ordinance No. 3950 of the Ordinance's of said City.	
	Section 3. This Ordinance shall take effect and be in force immediately upon its	
	passage and approval. Passed and adopted by the Common Council of the City of San Diego, California, this	
	28th day of March, 1927, by the following vote, to-wit:	
	AYES-Councilmen Bruschi, Heilbron, Held, Maire and Stewart	
	NOES-None	
	ABSENT -None	
	and signed in open session thereof by the President of said Common Council, this 28th day of	- - -
	March, 1927.	
	JOHN L. BACON President of the Common Council of the City of San Diego, California.	
	I HEREBY CERTIFY that the foregoing ordinance was by a two-thirds vote of all the	
	members of the said Common Council, present, put on its final passage at its first reading,	
	this 28th day of March, 1927.	
^т .	ALLEN H. WRIGHT	
	City Clerk of the City of San Diego, California, and Ex-Officio	
	(SEAL) Clerk of the Common Council of the City of San Diego. By FRED W. SICK	
	Deputy.	ľ
	I HEREBY APPROVE the foregoing ordinance this 28th day of March, 1927.	, '
	JOHN L. BACON	
	(SEAL) Attest: Mayor of the City of San Diego, California.	
	ALLEN H. WRIGHT	ľ
	City Clerk of the City of San Diego, California, By FRED W. SICK	
	Deputy.	
•		
	ORDINANCE NO. 10977	1
	AN ORDINANCE ESTABLISHING THE GRADE OF THE ALLEY IN BLOCK 9. SUBDIVISION OF LOUS 20 70 50 BLOCK N	
	BLOCK 9, SUBDIVISION OF LOTS 20 TO 50, BLOCK N., TERALTA, BETWEEN THE SOUTHERLY LINE OF ORANGE AVENUE	
	AND THE NORTHERLY LINE OF POLK AVENUE.	

BE IT ORDAINED by the Common Council, of the City of San Diego, California, as follows: Section 1. That the grade of the alley in Block 9, Subdivision of Lots 20 to 50, Block N, Teralta, in the City of San Diego, California, between the southerly line of Orange Avenue and the northerly line of Polk Avenue, be, and the same is hereby established as follows:

At the intersection of the easterly line of said alley with the southerly line of Orange Avenue, establish the grade at 372.45 feet.

At a point on the easterly line of said alley distant 60 feet southerly from the southerly line of Orange Avenue, establish the grade at 372.70 feet; at a point on the easterly line of said alley distant 240 feet southerly from the last named point, at 370.70 feet; at a point on the easterly line of said alley distant 200 feet southerly from the last named point, at 368.20 feet.

At the intersection of the easterly line of said alley with the northerly line of Polk Avenue, establish the grade at 366.35 feet; at the intersection of the westerly line of said alley with the southerly line of Orange Avenue at 372.65 feet.

At a point on the westerly line of said alley distant 60 feet southerly from the southerly line of Orange Avenue, establish the grade at 373.00 feet; at a point on the westerly line of said alley distant 240 feet southerly from the last named point, at 371.00 feet; at a point on the westerly line of said alley distant 200 feet southerly from the last named point, at 368.50 feet.

At the intersection of the westerly line of said alley with the northerly line of Polk Avenue, establish the grade at 366.65 feet.

Section 2. And the grades of said alley between the points hereinbefore mentioned shall have a uniform ascent and descent; all of said grade elevations to be above the datum line of levels as fixed by Ordinance No. 3950 of the Ordinances of said City.

Section 3. This Ordinance shall take effect and be in force immediately upon its passage and approval.P

308	
Passed and adopted by the Common Council of the City of San Diego, California, this 28th day of March, 1927, by the following vote, to-wit: AYES-Councilmen Bruschi, Heilbron, Held, Maire and Stewart NOES-None	
ABSEM -None and signed in open session thereof by the President of said Common Council, this 28th day o	T T
March, 1927. JOHN L. BACON	
President of the Common Coundil of the City of San Diego, ^C alifornia I HEREBY CERTIFY that the foregoing ordinance was by'a two-thirds vote of all the members of the said Common Council, present, put on its final passage at its first reading, this 28th day of March, 1927. ALLEN H. WRIGHT	
(SEAL) City Clerk of the City of San Diego, California, and Ex-Officio Clerk of the Common Council of the said Gity of San Diego. By FRED W. SICK Deputy.	
I HEREBY APPROVE the foregoing ordinance this 28th day of March, 1927. JOHN L. BACON	
.(SEAL) Attest: . Mayor of the City of San Diego, Californial ALLEN H. WRIGHT	
City Clerk of the City of San Diego, California. By FRED W. SICK	
Deputy.	
O R D I N A N C E NO. 10978 AN ORDINANCE APPROPRIATING THE SUM OF \$5000.00 FROM THE RESERVE FUND OF THE CITY OF SAN DIEGO, FOR THE PURPOSE OF REPAIRING THE DULZURA CONDUCT.	
WHEREAS, the public interest and necessity demand the immediate repair of the Dulzur Conduit, in order to save water now wasting from the Barrett Dam; and WHEREAS, it is necessary that funds be made immediately available therefor,	8
NOW, THEREFORE, BE IT ORDAINED By the Common Council of The City of San Diego, as follows: Section 1. That the sum of five thousand dollars (\$5000.00), or so much thereof as may be necessary, be, and the same is hereby set aside and appropriated out of the Reserve Fund of The City of San Diego, for the purpose only and exclusively of repairing the Dulzura Conduit.	
Section 2. This is an ordinance for the immediate preservation of the public peace, health and safety, and one of urgency, and shall take effect and be in force from and after its passage and approval.	
AUDITOR'S CERTIFICATE. I HEREBY CERTIFY that the appropriation made, or indebtednes incurred, by reason of the provisions of the annexed ordinance, can be made or incurred with out the violation of any of the provisions of the Charter of the City of San Diego, Califor Dated 3-28 1927.	h-
Auditor of the City of San Diego, California.	
Passed and adopted by the Common Council of the City of San Diego, California, this 28th day of March, 1927, by the following vote, to-wit: AYES-Councilmen Bruschi, Held, Maire and Stewart	
NOES-None ABSENT-Councilman Heilbron	L.
and signed in open session thereof by the President of said Common Council, this 28th day of March, 1927.	
JOHN L. BACON President of the Common Council of the City of San Diego, California I HEREBY CERTIFY that the foregoing ordinance was by a two-thirds vote of all the members of the said Common Council, present, put on its final passage at its first reading, this 28th day of March, 1927.	
ALLEN H. WRIGHT City Clerk of the City of San Diego, California, and Ex-Officio Clerk of the Common Council of the said City of San Diego. By FRED W. SICK	
Deputy.	<u>.</u>

EBY APPROVE the foregoing ordinance this 28th day of March, 1927.

JOHN L. BACON (SEAL) Attest: Mayor of the City of San Diego, California. ALLEN H. WRIGHT City Clerk of the City of San Diego, California. . By FRED W. SICK Deputy. I HEREBY CERTIFY that the above and foregoing is a full, true and correct copy of Ordinances Nos. 10973, 10974, 10975, 10976, 10977, 10978, of the Ordinances of the City of San Diego, California, as adopted by the Common Council of said City on the 28th day of March, 1927, and approved by the Mayor of said City on the 28th day of March, 1927. ALLEN H. WRIGHT City Clerk of the City of San Diego, California. By Deputy. By mrs.34 ORDINANCE NO. 10979 AN ORDINANCE AUTHORIZING THE PURCHASE IN THE OPEN MARKEF, WITHOUT ADVERTISING FOR BIDS, OF ONE 10-20. MCCORMICK DEERING TRACTOR, AND APPROPRIATING THE SUM OF \$2100.00 FROM THE PARK DEPARTMENT FUND IN PAYMENT THEREOF. BE IT ORDAINED By the Common Council of The City of San Diego, as follows: Section 1. That the Superintendent of the Purchasing Department of the City of San Diego be, and he is hereby authorized and directed to purchase in the open market, without

advertising for bids, one (1) 10-20 McCormick Deering Tractor - "ALWAPRAC," for the use of the Park Department of said City. Section 2. That the sum of twenty-one hundred dollars (\$2100.00), or so much thereof as may be necessary, be, and the same is hereby set aside and appropriated out of Item C-12431, Park Department Fund of The City of Sam Diego, for the purpose only and exclusively of purchasing the tractor above described. Section 3. This ordinance shall take effect and be in force on the thirty-first day from and after its passage and approval. AUDIDOR'S CERTIFICATE. I HEREBY CERTIFY that the appropriation made, or indebtedness incurred, uby reason of the provisions of the annexed ordinance, land bemadetor ficurred without the violation of any of the provisions of the Charter of the City of San Diego, California. Dated 3-21 1927. H. L. MOODY Auditor of the City of San Diego, California. Passed and adopted by the Common Council of the City of San Diego, California, this 21st day of March, 1927, by the following vote, to-wit: AYES-Councilmen Bruschi, Heilbron, Held, Maire and Stewart NOES-None ABSENT -None and signed in open session thereof by the President of said Common Council, this 21st day of March, 1927. JOHN L. BACON President of the Common Council of the City of San Diego, California. I HEREBY CERTIFY that the foregoing ordinance was by a two-thirds vote of all the members of the said Common Council, present, put on its final passage at its first reading, this 21st day of March, 1927. ALLEN H. WRIGHT City Clerk of the City of San Diego, California, and Ex-Officio (SEAL) Clerk of the Common Council of the said City of San Diego. By FRED W. SICK Deputy. I HEREBY APPROVE the foregoing ordinance this 29th day of March, 1927. JOHN L. BACON (SEAL) Attest: Mayor of the City of San Diego, California. ALLEN H. WRIGHT City Clerk of the City of San Diego, California. By FRED W. SICK Deputy. I HEREBY CERTIFY that the above and foregoing is a full, true and correct copy of Ordinance No. 10979, of the Ordinances of the City of San Diego, California, as adopted by the Common Council of said City on the 21st day of March, 1927, and approved by the Mayor of said City on the 29th day of March, 1927. ALLEN H. WRIGHT City_Clerk of the City of San Diego, California. adstron Deput y. By ma 24. ORDINANCE NO. 10980 AN ORDINANCE INCORPORATING CERTAIN TERRIFORY IN THE CITY OF SAN DIEGO, CALIFORNIA, INTO "B" ZONE, AS DEFINED BY ORDINANCE NO. 8924 OF THE ORDINANCES OF SAID CITY. FOR THAT WHEREAS, a petition has been filed with the Common Council of The City of San Diego, as contained in Document No. 199182, asking that certain territory in The City of San Diego be incorporated in B Zone, as such zone is defined in Ordinance No. 8924 of the ordinances of said City and amendments thereto; and WHEREAS, pursuant to the terms of said ordinance said petition was referred to the City Planning Commission, which said Commission fixed and determined a time and place for hearing the said petition; and

WHEREAS, after due notice duly and regularly given, a hearing was duly held at said time and place, and all persons interested were given an opportunity to appear and be heard before said Planning Commission; and

WHEREAS, said Planning Commission having duly considered said application to zone said operty in accordance with the terms and provisions of said Ordinance No. 8924 as amended,

and having recommended to the Common Council that said petition be granted; and

WHEREAS, said Common Council being of the opinion that the best interests of the people of The City of San Diego will be subserved by adopting said recommendation, NOW, THEREEVORE, BE IT ORDAINED, By the Common Council of The City of San Diego, as follows: Section 1. That certain territory situated in the City of San Diego, California, and

more particularly described as follows, to-wit:

Beginning at the intersection of the easterly line of Louisiana Street with the southerly line of Adams Avenue; thence casterly along the said southerly line of Adams Avenue to the westerly line of Arizona Street; thence southerly along the said westerly line of Arizona Street to the northerly line of Madison Avenue; thence westerly along the said northerly line of Madison Avenue to the easterly line of Louisiana Street; thence northerly along the said easterly line of Louisiana. Street to the place of beginning; excepting therefrom Lots 1, 2, 3, 4, 5, 6 and 25, Block 19, and Lots 1 to 10, Block 18, University Heights

Be, and the same is hereby incorporated in "B" Zone as said zone is described, defined and bounded by Ordinance No. 8924 of the ordinances of The City of San Diego, entitled, "An Ordinance providing for the creation bn the City of San Diego, California, of five zones, consisting of various districts, and prescribing the classes of buildings, structures and improvements in said several zones, and the use thereof, defining the terms used herein, and prescribing the penalty for the violation hereof," approved January 23, 1923, and amendments thereto.

Section 2. From and after the date of the taking effect of this ordinance no building, structure or improvement shall be erected, constructed, established, altered or enlarged in the territory hereinabove described in Section One of this ordinance which is designed, arranged or intended to be occupied or used for any purpose other than dwellings, tenements, hotels, lodging or boarding houses, churches, private clubs, public or semi-public institutions of an educational, philanthropic or eleemosynary nature, railroad passenger stations and the usual accessories located on the same lot or parcel of land with any of said build, ings, including the office of a physician, dentist or other person authorized by law to

310practice medicine and including private garages containing necessary and convenient spaces for automobiles. Section 3. This ordinance shall take effect-and be in force on the thirty-first day from and after its passage and approval. Passed and adopted by the Common Council of the City of San Diego, California, this 21st day of March, 1927, by the following vote, to-wit: AYES-Councilmen Bruschi, Heilbron, Held, Maire and Stewart NOES-None ABSENT-None and signed in open session thereof by the President of said Common Council, this 21st day of March, 1927. JOHN L. BACON President of the Common Council of the City of San Diego, Californial I HEREBY CERTIFY that the foregoing ordinance was by a two-thirds vote of all the members of the said Common Council, present, put on its final passage at its first reading, this 21st day of March, 1927. ALLEN H. WRIGHT . City Clerk of the City of San Diego, California, and Ex-Officio (SEAL) Clerk of the Common Council of the said City of San Diego. By FRED W. SICK Deputy. I HEREBY APPROVE the foregoing ordinance this 30th day of March, 1927. JOHN L. BACON Mayor of the City of San Diego, California. (SEAL) Attest: ALLEN H. WRIGH City Clerk of the City of San Diego, California. By FRED WO SICK Deputy. ORDINANCE NO. 10981 AN ORDINANCE FOR THE RELIEF OF SAM W. LOTHLEN. WHEREAS, Sam W. Lothlen was on May 1st, 1926, charged with the violation of the Traffic Ordinance of The City of San Diego, and he did on said day deposit with the Clerk of the Police Court the sum of \$25.00 as bail; and WHEREAS, at the trial of said case held on March 8th, 1927, the said Sam W. Lothlen was found not guilty, and his bail was ordered to be returned to him; and WHEREAS, due to mistake said sum of \$25.00 was deposited in the City Treasury of said
City by the Clerk of the Police Court; and that therefore the City of San Diego has in its
possession the sum of \$25.00 legally belonging to the said Sam W. Lothlen, NOW, THEREFORE, BE IT ORDAINED By the Common Council of The City of San Diego, as follows: Section 1. That the sum of twenty-five dollars (\$25.00) be, and the same is hereby
appropriated out of the General Fund of The City of San Diego for the relief and benefit of the said Sam W. Lothlen. . Section 2. This ordinance shall take effect and be in force on the thirty-first day from and after its passage and approval. AUDITOR'S CERTIFICATE. I HEREBY CERTIFY that the appropriation made, or indebtedness incurred, by reason of the provisions of the annexed ordinance, can be made or incurred with-out the violation of any of the provisions of the Öharter of the City of San Diego, California. DATED 3-21 1927. H. L. MOODY Auditor of the City of San Diego, California. Passed and adopted by the Common Council of the City of San Diego, California, this 21st day of March, 1927, by the following vote, to-wit: AYES-Councilmen Bruschi, Heilbron, Held, Maire and Stewart NOES-None ABSENT-None and signed in open session thereof by the President of said Common Council, this 21st day of March, 1927. JOHN L. BACON President of the Common Council of the City of San Diego, California. I HEREBY CERTIFY that the foregoing ordinance was by a two-thirds vote of all the members of the said Common Council, present, put on its final passage at its first reading, this 21st day of March, 1927. ALLEN H. WRIGHT City Clerk of the City of San Diego, California, and Ex-Officio (SEAL) Clork of the Common Council of the said City of San Diego.

By FRED W. SICK

Deputy. I HEREBY APPROVE the foregoing ordinance this 30th day of March, 1927.

JOHN L. BACON Mayor of the City of San Diego, California.

ALLEN H. WRIGHT City Clerk of the City of San Diego, California.

By FRED W. SICK

(SEAL) Attest:

Deputy.

ORDINANCE NO. 10982

AN ORDINANCE AUTHORIZING THE SUPERINTENDENT OF THE PURCHASING DEPARTMENT TO CONTRACT IN THE OPEN MARKET, WITHOUT ADVERTISING FOR BIDS, FOR ARCHITECTURAL SERVICES ON THE LOGAN HEIGHTS BRANCH LIBRARY, AND APPROPRIATING THE SUM OF \$900.00 FROM THE LIBRARY DEPARTMENT FUND IN PAYMENT OF SUCH SERVICES.

BE IT ORDAINED By the Common Council of The City of San Diego, as follows: Section 1. That the Superintendent of the Purchasing Department of The City of San Diego be, and he is hereby authorized and directed to contract in the open market, without advertising for bids, for architectural services in connection with the construction of the Logan Heights Branch Library, in The City of San Diego.

out advertising for bids, for architectural services in connection with the construction of the Logan Heights Branch Library, in The City of San Diego. Section 2. That the sum of nine hundred dollars (\$900.00), or so much thereof as may be necessary, be, and the same is hereby set aside and appropriated out of Item E-95, Library Department Fund, as provided by Ordinance No. 10781 of the ordinances of said City, for the purpose only and exclusively of paying for the architectural services on said branch library.

Section 3. This ordinance shall take effect and be in force on the thirty-first day from and after its passage and approval. AUDITOR'S CERTIFICATE. I HEREBY CERTIFY that the appropriation made, or indebtedness incurred, by reason of the provisions of the annexed ordinance, can be made or incurred with out the violation of any of the provisions of the Charter of the City of San Diego, California. Dated 3-21 1927. H. L. MOODY Auditor of the City of San Diego, California. Passed and adopted by the Common Council of the City of San Diego, California, this 21st day of March, 1927, by the following vote, to-wit: AYES-Councilmen Bruschi, Heilbron, Held, Maire and Stewart NOES-None ABSENT-None. and signed in open session thereof by the President of said Common Council, this 21st day of March, 1927. JOHN L. BACON President of the Common Council of the City of San Diego, California. I HEREBY CERTIFY that the foregoing ordinance was by a two-thirds vote of all the members of the said Common Council, present, put on its final passage at its first reading, this 21st day of March, 1927. ALLEN H. WRIGHT City Clerk of the City of San Diego, California, and Ex-Officio Clerk of the Common Council of the said City of San Diego. (SEAL) By FRED W. SICK Deputy. I HEREBY APPROVE the foregoing ordinance this 30th day of March, 1927. JOHN L. BACON (SEAL) Attest: Mayor of the City of San Diego, California. ALLEN H. WRIGHT City Clerk of the City of San Diego, California. By FRED W. SICK Deputy. ORDINANCE NO. 10983 AN ORDINANCE APPROPRIATING THE SUM OF \$345.00 OUT OF . THE GENERAL FUND OF THE CITY OF SAN DIEGO, IN PAYMENT OF SERVICES OF COMMISSIONERS APPOINTED IN THE MATTER OF OPENING PARK BOULEVARD AND ROBINSON AVENUE, MONROE AVENUE, OHIO STREET, ILLINOIS STREET, BOUNDARY STREET, AND ALLEYS IN BLOCKS 60, 62 AND 63, UNIVERSITY HEIGHTS, IN THE CITY OF SAN DIEGO, CALIFORNIA, AND JEWELL STREET IN PACIFIC BEACH, IN SAID CITY. WHEREAS, in the prosecution of proceedings for the opening and extending of the following streets and alleys in The City of San Diego, California, to-wit: Park Boulevard and Robinson Avenue, through Pueblo Lot 1125; Monroe Avenue, Ohio Street, Illinois Street, Boundary Street, and Alleys in Blocks 60, 62 and 63, University Heights, through that certain parcel of land marked 3, according to the Partition Map of the East One-Half of Pueblo Lot G (Fractional), in Superior Court Case 7646, on file in the office of the County Clerk of San Diego County, California; Jewell Street, through Lot 47, Pacific Beach; E. A. Sears, F. B. Thompson and Hal G. Hotchkiss were appointed as Commissioners to assess the benefits and

311

damages; and to have general supervision of the proposed work and improvement; and WHEREAS, said Commissioners filed the bonds required by law, and performed all the services required of them by law in connection with said proceedings; and

WHEREAS, before the final completion thereof, said proceedings were ordered to be abandoned by the Common Council of said City; and

WHEREAS, Said Common Council is of the opinion that the said Commissioners, having performed all the services required of them, are entitled to the compensation allowed by law for such services, NOW, THEREFORE,

BE IT ORDAINED By the Common Council of The City of San Diego, as follows:

Section 1. That the sum of one hundred fifteen dollars (\$115.00) be, and the same is hereby set aside and appropriated out of the General Fund of The City of San Diego, in payment of the services of E. A. Sears, Commissioner in the matter of opening and extending Park Boulevard and Robinson Avenue, through Pueblo Lot 1125; Monroe Avenue, Ohio Street, Illinois Street, Boundary Street and Alleys in Blocks 60, 62 and 63, University Heights, through that certain parcel of land marked 3, according to the Partition Map of the East One-Half of Pueblo Lot G (Fractional); and Jewell Street, through Lot 47, Pacific Beach.

Section 2. That the sum of one hundred fifteen dollars (\$115.00) be, and the same is hereby set aside and appropriated out of the General Fund of The City of San Diego, in payment of the servides of F. B. Thompson, as Commissioner in the matter of opening and extending Park Boulevard and Robinson Avenue, through Pueblo Lot 1125; Monroe Avenue, Ohio Street, Illinois Street, Boundary Street and Alleys in Block 60, 62, and 63, University Heights, through that certain parcel of land marked 3, according to the Partition Map of the East One-Half of Pueblo Lot G (Fractional); and Jewell Street, through Lot 47, Pacific Beach.

Section 3. That the sum of one hundred fifteen dollars (\$115.00) be, and the same is hereby set aside and appropriated out of the General Fund of The City of San Diego, in payment of the services of HallG. Hotchkiss, as Commissioner in the matter of opening and extending Park Boulevard and Robinson Avenue, through Pueblo Lot 1125; Monroe Avenue, Ohio Street, Illinois Street, Boundary Street and Alleys in Blocks 60, 62 and 63, University Heights, through that certain parcel of land marked 3, according to the Partition Map of the East One-Half of Pueblo Lot G (Fractional); and Jewell Street, through Lot 47, Pacific Beach. Section 4. This ordinance shall take effect and be in force on the thrity-first day from and after its passage and approval.

AUDITOR'S CERTIFICATE. I HEREBY CERTIFY that the appropriation made, or indebtedness incurred, by reason of the provisions of the annexed ordinance, can be made or incurred without the violation of any of the provisions of the Charter of the City of San Diego, California. Dated 3-21 1927.

> H. L. MOODY Auditor of the City. of San Diego, California.

Passed and adopted by the Common Council of the City of San Diego, California, this 21st day of March, 1927, by the following vote, to-wit:

AYES-Councilmen Bruschi, Heilbron, Held, Maire and Stewart

NOE SONone ABSENT-None

÷.

绘

and signed in open session thereof by the President of said Common Council, this 21st day of March, 1927.

JOHN L. BACON

Clerk of the Common Council of the said City of San Diego.

President of the Common Council of the City of San Diego, California. I HEREBY CERTIFY that the foregoing ordinance was by a two-thirds vote of all the members of the said Common Council, present, put on its final passage at its first reading, this 21st day of March, 1927.

ALLEN H. WRIGHT City Clerk.of the City of San Diego, California, and Ex-Officio

(SEAL)

By FRED W. SICK

Deputy. I HEREBY APPROVE the foregoing ordinance this 30th day of March, 1927. JOHN L. BACON

Attest: Mayor of the City of San Diego, California. (SEAL)

ALLEN H. WRIGHT

City Clerk of the City of San Diego, California.

By FRED W. SICK Doputy.

> ORDINANCE NO. 10984 AN ORDINANCE APPROPRIATING THE SUM OF \$37.50 FROM ANY . MONEYS ON HAND IN THE CITY TREASURY FROM 1926 TAXES, IN PAYMENT OF PREMIUMS ON BONDS OF COMMISSIONERS IN THE MATTER/OF A PORTION OF ACRE LOT 47, PACIFIC BEACH. OPENING AND EXTENDING JEWELL STREET ACROSS

WHEREAS, pursuant to the directions of Resolution Ordering Work No. 37211 of the Common Council of The City of San Diego, bonds were issued for the Commissioners appointed in the matter of the opening and extending of Jewell Street across a portion of Acre Lot 47, Pacific Beach, in The City of San Diego; and

WHEREAS, said opening proceeding has been abandoned, and there are claims against The City of San Diego in the amount of \$37.50 for premiums on the bonds for said Commissioners, NOW, THEREFORE,

BE IT ORDAINED By the Common Council of The City of San Diego, as follows:

Section 1. That the sum of thirty-seven and 50/100 dollars (\$37.50) be, and the same is hereby set aside and appropriated out of any moneys on hand in the City Treasury of said City from 1926 taxes, for the purpose only and exclusively of paying Herbert N. Neale & Son premiums on bonds of E. A. Sears, F. B. Thompson and Hal G. Hotchkiss, Commissioners in the matter of opening and extending Jewell Street across a portion of Acre Lot 47, Pacific Beach, in The City of San Diego, California.

Section 2. This ordinance shall take effect and be in force on the thirty-first day in from and after its passage and approval.

AUDITOR'S CERTIFICATE. I HEREBY CERTIFY that the appropriation made, or indebtedness incurred, by reason of the provisions of the annexed ordinance, can be made or incurred with out the violation of any of the provisions of the Charter of the City of San Diego, California. Dated 3-21 1927.

H. L. MOODY

Auditor of the City of San Diego, California.

Passed and adopted by the Common Council of the City of San Diego, California, this 21st day of March, 1927, by the following vote, to-wit: AYES-Councilmen Bruschi, Heilbron, Held, Maire and Stewart

NOES-None ABSEMP-None

and signed in open session thereof by the President of said Common Council, this 21st day of March, 1927.

JOHN L. BACON

President of the Common Council of the City of San Diego, California. I HEREBY CERTIFY that the foregoing ordinance was by a two-thirds vote of all the members of the said Common Council, present, put on its final passage at its first reading, this 21st day of March, 1927.

ALLEN H. WRIGHT

City Clerk of the City of San Diego, California, and Ex-Officio (SEAL) Clerk of the Common Council of the said City of .San Diego. By FRED W. SICK

Deput y.

I HEREBY APPROVE the foregoing ordinance this 30th day of March, 1927.

JOHN L. BACON Mayor of the City of San Diego, California.

(SEAL) Attest: ALLEN H. WRIGHT

City Clerk of the City of San Diego, California.

By FRED W. SICK

🔄 DeputyI

ORDINANCE NO. 10985

AN ORDINANCE APPROPRIATING THE SUM OF \$5000.00 FROM THE RESERVE FUND OF THE CITY OF SAN DIEGO, FOR THE PURPOSE OF DISMANTLING THE EAST SAN DIEGO FILTER PLANT AND TRANSFERRING THE SAME TO THE LOWER OT AY PLANT, AND ALSO FOR OVERHAULING THE LOWER OT AY FILTER PLANT.

WHEREAS, the public interest and necessity of The City of San Diego demand that measures be taken immediately to overhaul the Otay Filter Plant, so that the sanitary condition of the City's water supply may be satisfactorily maintained during the coming summer; and

WHEREAS, it will be impossible to use six units of the Otay Filter Plant during the process of overhauling, and in order to continue the filtration of the water used by The City of San Diego and the inhabitants thereof, it is necessary that the East San Diego Filter Plant be dismantled and moved to the Lower Otay Plant; and

WHEREAS, in order to carry on the work herein outlined, it is necessary that funds be made immediately available therefor, NOW, THEREFORE, BE IT ORDAINED BY the Common Council of The City of San Diego, as follows;

Section 1. That the sum of five thousand dollars (\$5000.00), or so much thereof as may be necessary, be, and the same is hereby set aside and appropriated out of the Reserve Fund of The City of San Diego, for the purpose only and exclusively of: (1) Dismantling the East San Diego Filter Plant, transferring the same to Lower Otay, and installing the units in the Lower Otay Filter Plant;

(2) Altering the Lower Otay Filter House; and

(3) Reconditioning the filters, and the installation of rate controllers and rate flow indicators.

That said sum hereby appropriated shall include the cost of labor necessary in dismantling, hauling and installing the filter tanks; piping and operating tables, together with the necessary electrical connections from tables to the switchboard; and also the cost of installing concrete piers and making the necessary alterations to the Lower Otay Filter House; and also the cost of sand and gravel for reconditioning the filters and for the addition of rate controllers and rate flow indicators.

Section 2. This is an ordinance for the immediate preservation of the public peace, health and safety, and one of urgency, and shall take effect and be in force from and after its passage and approval.

AUDITOR'S CERTIFICATE. I HEREBY CERTIFY that the appropriation made, or indebtedness incurred, by reason of the provisions of the annexed ordinance, can be made or incurred without the violation of any of the provisions of the Charter of the City of San Diego, California. Dated 3-19 1927.

H. L. MOODY

Auditor of the City of San Diego, California. Passed and adopted by the Common Council of the City of San Diego, California, this 21st day of March, 1927, by the following vote, to-wit: AYES-Councilmen Bruschi, Heilbron, Held, Maire and Stewart NOES-None

ABSENT -None

(SEAL)

and signed in openasession thereof by the President of said Common Council, this 21st day of March, 1927.

JOHN L. BACON

President of the Common Council of the City of San Diego, California. I HEREBY CERTIFY that the foregoing ordinance was by a two-thirds vote of all the members of the said Common Council, present, put on its final passage at its first reading, this 21st day of March, 1927.

ALLEN H. WRIGHT

City Clerk of the City of San Diego, California, and Ex-Officio

Clerk of the Common Council of the said City of San Diego. By FRED W. SICK

Deputy.

I HEREBY APPROVE the foregoing ordinance this 30th day of March, 1927.

JOHN L. BACON

(SEAL) Attest: Mayor of the City of San Diego, California.

ALLEN H. WRIGHT

City Clerk of the City of San Diego, California. By FRED W. SICK

Deputy.

ORDINANCE NO. 10986

AN ORDINANCE APPROPRIATING THE SUM OF \$3500.00 FROM THE STREET IMPROVEMENT FUND OF THE CITY OF SAN DIEGO FOR THE PURPOSE OF REPAIRING PAVED STREETS IN THE CITY OF SAN DIEGO, CALIFORNIA.

BE IT ORDAINED By the Common Council of The City of San Diego, as follows: Section 1. That the sum of thirty-five hundred dollars (\$3500.00), or so much thereof as may be necessary; be, and the same is hereby set aside and appropriated out of the Street Improvement Fund of The City of San Diego, for the purpose only and exclusively of repairing the paved streets in The City of San-Diego.

Section 2. Due to the fact that many streets in The City of San Diego were damaged during the recent floods, and that such streets at the present time are in a condition dangerous to the public travel, it is necessary that the same be immediately repaired. This ordinance is therefore declared to be one of urgency, and one for the immediate preservation of the public peace and safety, and shall take effect and be in force from and after its passage and approval.

AUDITOR'S CERTIFICATE. I HEREBY CERTIFY that the appropriation made, or indebtedness incurred, by reason of the provisions of the annexed ordinance, can be made or incurred without the violation of any of the provisions of the Charter of the City of San Diego, California. DATED 3-19 1927.

H. L. MOODY

Auditor of the City of San Diego, California.

Passed and adopted by the Common Council of the City of San Diego, California, this 21st day of March, 1927, by the following vote, to-wit:
AYES-Councilmen Bruschi, Heilbron, Held, Maire and Stewart
NOES-None
ABSENT -None
and signed in open session thereof by the President of the Common Council, this 21st day of March, 1927.
JOHN L. BACON
 President of the Common Council of the City of San Diego, California. I HEREBY CERTIFY that the foregoing ordinance was by a two-thirds vote of all the members of the said Common Council, present, put on its final passage at its first reading, this 21st day of March, 1927.
ALLEN H. WRIGHT
City Clerk of the City of San Diego, California, and Ex-Officio
(SEAL) Clerk of the Common Council of the said City of San Diego. By Fred W. Sick
Deputy.
I HEREBY APPROVE THE FOREGOING ORDINANCE THIS 30 DAY OF MARCH, 1927. JOHN L. BACON
(SEAL) Attest: Mayor of the City of San Diego, California. ALLEN H. WRIGHT
City Clerk of the City of San Diego, California.
By FRED W. SICK
De put y.
ORDINANCE APPROPRIATING THE SUM OF \$3000.00 FROM THE WATER DEPRECIATION FUND OF THE CITY OF SAN DIEGO,
FOR THE PURPOSE OF REPLACING DEPRECIATED WATER MAINS
IN MISSION BEACH, IN SAID CITY OF SAN DIEGO.

314 BE IT ORDAINED By the Common Council of The City of San Diego, as follows: Section 1. That the sum of three thousand dollars (\$3000,00), or so much thereof as may be necessary, be, and the same is hereby set aside and appropriated out of the Water Depreciation Fund of The City of San Diego, for the purpose only and exclusively of replacing depreciated water mains in Mission Beach, in said City of San Diego. Section 2. That this ordinance shall take effect and be in force on the thirty-first day from and after its passage and approval. AUDITOR'S CERTIFICATE, I HEREBY CERTIFY that the appropriation made, or indebtedness incurred, by reason of the provisions of the annexed ordinance, can be made or incurred without the violation of any of the provisions of the Charter of the City of San Diego, Califordia. Dated 3-19, 1927 H. L. MOODY Auditor of the City of San Diego, California. Passed and adopted by the Common Council of the City of San Diego, California, this 21st day of March, 1927, by the following vote, to-wit: AYES-Councilmen Bruschi, Heilbron, Held, Maire and Stewart NOES-None ABSENT-None and signed in open session thereof by the President of said Common Council, this 21st day of March, 1927. JOHN L. BACON President of the Common Council of the City of San Diego, California. I HEREBY CERTIFY that the foregoing ordinance was by a two-thirds vote of all the members of the said Common Council, present, put on its final passage at its first reading, this 21st day of March, 1927. ALLEN H. WRIGHT City Clerk of the City of San Diego, California, and Ex-Officio (SEAL) Clerk of the Common Council of the said City of San Diego. By FRED W. SICK Deputy. I HEREBY APPROVE the foregoing ordinance this 30th day of March, 1927. JOHN L. BACON Mayor of the City of San Diego, California. (SEAL) Attest: ALLEN H. WRIGHT City Clerk of the City of San Diego, California. By FRED W. SICK Deput yl. O R D I N A N C E NO. 10988 AN ORDINANCE APPROPRIATING THE SUM OF \$5000.00 FROM ITEM P-34, OPERATING DEPARTMENT FUND OF THE CITY OF SAN DIEGO, FOR THE PURPOSE OF REPAIRING PAVED STREETS IN THE CITY OF SAN DIEGO, CALIFORNIA. BE IT ORDAINEDBBy the Common Council of the City of San Diego, as follows: Section 1. That the sum of five thousand dollars (\$5000.00), or so much thereof as may be necessary; be; and the same is hereby set aside and appropriated out of Item P-34, Operating Department Fund of The City of San Diego, as provided by Ordinance No. 10781 of the ordinances of said City, for the purpose only and exclusively of repairing paved streets in The City of San Diego; California. Section 2. This ordinance shall take effect and be in force on the thirty-first day from and after its passage and approval. AUDITOR'S CERTIFICATE. I HEREBY CERTIFY that the appropriation made, or indebtedness incurred, by reason of the provisions of the annexed ordinance, can be made or incurred with out the violation of any of the provisions of the Charter of the City of San Diego, California. Dated 3-21 1927. H. L. MOODY Auditor of the City of San Diego, California. Passed and adopted by the Common Council of the City of San Diego, California, this 21 st day of March, 1927, by the following vote, to-wit: AYES-Councilmen Bruschi, Heilbron, Held, Maire and Stewart NOES-None ABSENT-None and signed in open session thereof by the President of said Common Council, this 21st day of March, 1927. JOHN L. BACON

President of the Common Council of the City of San Diego, California.

I HEREBY CERTIFY that the foregoing ordinance was by a two-thirds vote of all the members of the said Common Council, present, put on its final passage at its first reading, this 21st day of March, 1927.
ALLEN H. WRIGHT
City Clerk of the City of San Diego, California, and Ex-Officio
(SEAL) Clerk of the Common Council of the said City of San Diego.
By FRED W. SICK
Deputy.
I HEREBY APPROVE the foregoing ordinance this 30th day of March, 1927. JOHN L. BACON
(SEAL) Attest: Mayor of the City of San Diego, California.
ALLEN H. WRIGHT
City Clerk of the City of San Diego, California.
By FRED W. SICK
Deputy.
ORDINANCE APPROPRIATING THE SUM OF \$1,030,000.00
FROM THE SUTHERLAND DAM BOND FUND FOR THE CONSTRUC-
TION OF THE SUTHERLAND DAM, AND FOR ENGINEERING,
INSPECTION, SUPPLIES, SUPERVISION AND EXTRAS IN
CONNECTION THEREWITH.
BE IT ORDAINED By the Common Council of The City of San Diego; as follows:
Section 1. That the sum of one million dollars (\$1,000,000.00), or so much thereof
as may be necessary, be, and the same is hereby set aside and appropriated out of the
Sutherland Dam Bond Fund of The City of San Diego, for the purpose only and exclusively of
·

constructing the Sutherland Dam, in accordance with the terms and provisions of that certain contract for said work contained in Document No. 200858, on file in the office of the City Clerk of said City.

Section 2. That the sum of thirty thousand dollars (\$30,000.00), or so much thereof as may be necessary, be, and the same is hereby set aside and appropriated out of the Sutherland Dam Bond Fund of The City of San Diego, for the purpose only and exclusively of providing funds for engineering, supplies, inspection and supervision in connection with the construction of the Sutherland Dam.

Section 3. This ordinance shall take effect and be in force on the thirty-first day from and after its passage and approval.

AUDITOR'S CERTIFICATE. I HEREBY CERTIFY that the appropriation made, or indebtedness incurred, by reason of the provisions of the annexed ordinance, can be made or incurred without the violation of any of the provisions of the Charter of the City of San Diego, California. Dated 3-17 1927.

H. L. MOODY Auditor of the City of San Diego, California. Passed and adopted by the Common Council of the City of San Diego, California, this 21st day of March, 1927, by the following vote, to-wit: AYES-Councilmen Bruschi, Heilbron, Held, Maire and Stewart NOES-None ABSENT-None and signed in open session thereof by the President of said Common Council, this 21st day

JOHN L. BACON President of the Common Council of the City of San Diego, California. I HEREBY CERTIFY that the foregoing ordinance was by a two-thirds vote of all the members of the said Common Council, present, put on its final passage at its first reading, this 21st day of March, 1927.

ALLEN H. WRIGHT

Mayor of the City of San Diego, California.

(SEAL)

of March, 1927.

City Clerk of the City of San Diego, California, and Ex-Officio Clerk of the Common Council of the said City of San Diego. By FRED W. SICK

315

Deputy. I HEREBY APPROVE the foregoing ordinance this 30th day of March, 1927. JOHN L. BACON

(SEAL) Attest: ALLEN H. WRIGHT

City Clerk of the City of San Diego, California. By FRED W. SICK

Deputy.

ORDINANCE NO. 10990

AN ORDINANCE APPROPRIATING THE SUM OF \$8000.00 FROM THE RESERVE FUND OF THE CITY OF SAN DIEGO, FOR THE PURPOSE OF CONSTRUCTING A NEW SETTLING BASIN FOR THE MISSION VALLEY PUMPING PLANT, INSTALLING WATER TREATMENT PLANT, RELAYING PIPE LINES, BUILDING PRO-TECTION WORKS, AND FOR REMOVING OLD SEPTIC TANK AND INSTALLING NEW SANITARY DI SPOSAL PLANT, AT SAID MISSION VALLEY PUMPING PLANT, IN THE CITY OF SAN DIEGO.

WHEREAS, the public interest and necessity of The City of San Diego demand the construction of the following improvements, in order to place the Mission Valley Pumping Plant on the San Diego River, in The City of San Diego, in a condition to supply the inhabitants of The City of San Diego with water from said river; and

WHEREAS, in order to protect the public peace, health and safety of the inhabitants of said City, it is necessary that funds be made immédiately available for such work, NOW, THEREFORE,

BE IT ORDAINED, By the Common Council of The City of San Diego, as follows:

Section 1. That the sum of eight thousand dollars (\$8000.00), or so much thereof as may be necessary, be, and the same is hereby set aside and appropriated out of the Reserve Fund of The City of San Diego, for the purpose only and exclusively of:

(1) Constructing a new settling basin for the Mission Valley Pumping Plant, on the San Diego River, in The City of San Diego.

(2) Installing a water treatment plant for the purpose of removing all objectionable crenothex from the water pumped from said river:

(3) Relaying the pipe lines from the pumps . to the sump, which pipes were washed out

during the recent flood;

(4) Building protection works in the San Diego River to prevent the destruction of the sump by future floods;

(5) Removing old septic tank, and installing new sanitary disposal plant for the pumphouse and keeper's home.

Section 2. This is an ordinance for the immediate preservation of the public peace, health and safety, and one of urgency, and shall take effect and be in force from and after its passage and approval.

AUDITOR'S CERTIFICATE. I HEREBY CERTIFY that the appropriation made, or indebtedness incurred, by reason of the provisions of the annexed ordinance, can be made or incurred without the violation of any of the provisions of the Charter of the City of San Diego, California. Dated 3-17 1927

H. L. MOODY

Auditor of the City of San Diego, California. Passed and adopted by the Common Council of the City of San Diego, California, this 21st day of March, 1927, by the following vote, to-wit: AYES-Councilmen Bruschi, Heilbron, Held, Maire and Stewart

NOES-None

ABSEM -None

and signed in open session thereof by the President of said Common Council, this 21st day of March, 1927.

JOHN L. BACON

President of the Common Council of the City of San Diego, California. I HEREBY CERTIFY that the foregoing ordinance was by a two-thirds vote of all the members of the said Common Council, present, put on its final passage at its first reading, this 21st day of March, 1927.

> ALLEN H. WRIGHT City Clerk of the City of San Diego, California, and Ex-Officio

Clerk of the Common Council of the said City of San Diego. (SEAL) By FRED W. SICK I HEREBY APPROVE the foregoing ordinance this 30th day of March, 1927. JOHN L. BACON Mayor of the City of San Diego, California. (SEAL) Attest: ALLEN H. WRIGHT

City Clerk of the City of San Diego, California. By FRED W. SICK Deputy.

I HEREBY CERTIFY that the above and foregoing is a full, true and correct copy of Ordinances Nos. 10980, 10981, 10982, 10983, 10984, 10985, 10986, 10987, 10988, 10989, 10990, of the Ordinances of the City of San Diego, California, as adopted by the Common Council of said City on the 21st day of March, 1927, and approved by the Mayor of said City on the 30th day of March, 1927.

ALLEN H. WRIGHT City Clerk of the City of San Diego, California. addron Deputy. By mr. 24.

ORDINANCE NO. 10991 AN ORDINANCE APPROPRIATING THE SUM OF \$20,054.50 FROM THE RESERVE FUND OF THE CITY OF SAN DIEGO, FOR THE RELIEF OF M. M. GILCHRIST.

WHEREAS, it appearing to this Common Council that the public interest, convenience and necessity of The City of San Diego demanded the purchase of certain lands along the San Diego River, in order to hasten the water development for The City of San Diego, and to provide The City of San Diego and its inhabitants with additional water; and

WHEREAS, The City of SanDiego did purchase a portion of Tract B of the Rancho El Cajon, which said property was subject to a mortgage; and

WHEREAS, in order to clear said property of said mortgage, it is necessary that funds be made immediately available therefor, NOW, THEREFORE, BE IT ORDAINED, By the Common Council of the City of San Diego, as follows:

Section 1. That the sum of twenty thousand fifty-four and 50/100 dollars (\$20,054.50) be, and the same is hereby set aside and appropriated out of the Reserve Fund of The City of San Diego, for the purpose only and exclusively of paying the amount of the mortgage held by M. M. Gilchrist against a portion of Tract B, Rancho El Cajon, Together with interest due thereon.

Section 2. This is an ordinance for the immediate preservation of the public peace, health and safety, and one of urgency, and shall take effect and be in force from and after its passage and approval.

AUDITOR'S CERTIFICATE. I HEREBY CERTIFY that the appropriation made, or indebtedness incurred, by reason of the provisions of the annexed ordinance, can be made or incurred with out the violation of any of the provisions of the Charter of the City of San Diego, California. Dated 3-21 1927.

H. L. MOODY

Auditor of the City of San Diego, California. Passed and adopted by the Common Council of the City of San Diego, California, this 24th day of March, 1927, by the following vote, to-wit: AYES-Councilmen Bruschi, Heilbron, Held and Maire NOES-None ABSEM -Counci lman Stewart

and signed in open session thereof by the President of the said Common Council, this 24th day of March, 1927.

L. C. MAIRE

President pro tempore of the Common Council of the City of San Diego, California.

I HEREBY CERTIFY that the foregoing ordinance was by a two-thirds vote of all the members of the said Common Council, present, put on its final passage at its first reading, this 24th day of March, 1927.

ALLEN H. WRIGHE

By FRED W. SICK

Deputy.

City Clerk of the City of San Diego, California, and Ex2Officio Clerk of the Common Council of the said City of San Diego.

I HEREBY APPROVE the foregoing ordinance this 30th day of March, 1927. JOHN L. BACON

Mayor of the City of San Diego, California. (SEAL) Attest:

ALLEN H. WRIGHT City Clerk of the City of San Diego, California.

By FRED W. SICK

(SEAL)

Deput y.

ORDINANCE NO. 10992 AN ORDINANCE APPROPRIATING THE SUM OF \$130,555.92 FROM THE EL CAPITAN DAM BOND FUND OF THE CITY OF SAN DIEGO, FOR THE CONSTRUCTION OF THE EL CAPITAN PIPE LINE AND FOR EXTRAS NECESSARY THERETO.

BE IT ORDAINED By the Common Council of The City of San Diego, as follows: Section 1. That the sum of one hundred fourteen thousand four hundred & forty-three & 31/100 (\$114,443.31), or so much thereof as may be necessary, be, and the same is hereby set aside and appropriated out of the El Capitan Dam Bond Fund of The City of San Diego, for the purpose only and exclusively of constructing the El Capitan Pipe Line, in accordance with the terms and provisions of those certain contracts for said work contained in Documents numbered 189100 and 189101, on file in the office of the City Clerk of said City.

Section 2. That the sum of six thousand dollars (\$6000.00) or so much thereof as may be necessary, be, and the same is hereby set aside and appropriated out of the El Capitan Dam Bond Fund of The City of San Diego, for the purpose only and exclusively of providing funds for engineering, supplies, inspection and supervision in connection with the construction of the El Capitan Pipe Line.

Section 3. That the sum of six hundred twenty-five and 98/100 dollars (\$625.98), or so much thereof as may be necessary, be, and the same is hereby set aside and appropriated out of the El Capitan Dam Bond Fund of The City of San Diego, for the purpose only and exclusively of paying for extra work authorized by the Engineer in charge of the construction of the El Capitan Pipe Line, pursuant to the terms of Paragraphs VI and VII of the contract for the construction of the El Capitan Pipe Line, which extra work was necessitated on account of a change of the work due to unforeseen conditions.

Section 4. That the sum of nine thousand, four hundred eighty-six and 63/100 dollars (\$9,486.63), or so much the reof as may be necessary, be, and the same is hereby set aside and appropriated out of the El Capitan Dam Bond Fund of The City of San Diego, for the purpose only and exclusively of doing extra work in connection with the installation of the El Capitan pipe line, which extra work is necessitated by the recent floods, and which said extra work consists of the following:

WOr	ĸ	orae	Э1
Num	Ъe	rs	

1 5

8 9

11

12 14

15

16

17

18

19

25

rk Order				•
mbers	Labor & Materials	Amount		,
	Frames & Covers from Dec. 11 to Jan. 10,	. \$ 499 . 44	٠	
I.	Correction since payment under Resolution No. 40173			
· · · · ·	As previously paid, \$281.76			
	As corrected, 282.36			
	Amount now due,	. \$.60		
	As previously paid, \$281.76 As corrected, 282.36 Amount now due, Extra steel from Dec. 11 to Jan. 10,	.\$ 768.29		
	Correction since payment under Resolution No. 40173		,	
	As previously paid, \$1683.62	, .	•	
	As corrected, 1684.73			
	As previously paid, \$1683.62 As corrected, 1684.73 Amount now due,	\$ 1.11		
	Extra work adjusting bell-holes between Station			
	1100+00 to Station 1000+00,	\$ 1 59.58		
	Excavation for stop valve, air valve, blow-off,	•		
	and manhole boxes and excavation for concrete anchors;		•	
	installation of a storm water drain across pipe line,		••	
	Excavation at Station 1104+00 in Alvarado Canyon,	, \$ 1320 ,03		
	Extra work cleasning mud and water from ditch at	4	• •	
	Reservoir, between Stations 1318+25 and Station 1319+83, .	•\$ 371 . 58		
	Extra work pumping water, cleaning ditch and bell-holes	H		
	between $tations 1102+00$ and $1110+00c$, \$ 11 60 . 47	•	
· .	Extra work repairing road in Gorge between Stations	H .		
	810+00 and Station 910+00,	.\$2851.17	•	
1	Replacing 12" concrete pipe to 12" C.I. heavy water			
	pipe at Stational211+00,	, \$ <mark>248.12</mark>		
•	Excavation for Manhole, blow-off air valve and stop		•	
	valve boxes and anchors (This order to cover all labor	Anton mm		
\$	from Jan. 11, 1927 to Feb. 10, 1927),	\$TT09•77	•	
•	Labor and materials repairing road between Station			
	590-00 and Stations10-00, and Rent of Pumps, teams			
•	and equipment repairing road between Station 590+00	A ATH AF		
	and Station 810+00,	\$ 417.45		
Geot	ion 5. This ordinance shall take effect, and be in force on			57
DHC (*	LON DE INIS UNALMANCE SHALL GAKE ELLECGE ANA DE LA LUYCE UN	יידר הדד נה איי	‴⊥⊥ເລຍ ແລ	. v

Section 5. This ordinance shall take effect, and be in force on the thirty-first day from and after its passage and approval.

AUDITOR'S CERTIFICATE, I HEREBY CERTIFY that the appropriation made, or indebtedness incurred, by reason of the provisions of the annexed ordinance, can be made or incurred without the violation of any of the provisions of the Charter of the City of San Diego, California. Dated 3-19-1927.

Auditor of the City of San Diego, California. Passed and adopted by the Common Council of the City of San Diego, California, this 24th day of March, 1927, by the following vote, to-wit: AYES-Councilmen Bruschi, Heilbron, Held and Maire NOES-None ABSENT-Councilman Stewart

and signed in open session thereof by the President of said Common Council, this 24th day of March, 1927.

L. C. MAIRE

H. L. MOODY

President pro tempore of the Common Council of the City of San Diego, California.

I HEREBY CERTIFY that the foregoing ordinance was by a two-thirds vote of all the members of the said Common Council, present, put on its final passage at its first reading, this 24th day of March. 1927.

ALLEN H. WRIGHT City Clerk of the City of San Diego, California, and Ex-Officio (SEAL()= Clerk of the Common Council of the said City of San Diego. By FRED W. SICK Deputy. I HEREBY APPROVE the foregoing ordinance this 30th day of March, 1927. JOHN L. BACON Mayor of the City of San Diego, California. (SEAL) Attest: ALLEN H. WRIGHT City Clerk of the City of San Diego, California. By FRED W. SICK Deputy. I HEREBY CERTIFY that the above and foregoing is a full, true and correct copy of Ordinances Nos. 10991 and 10992 of the Ordinances of the City of San Diego, California, as

adopted by the Common Council of said City on the 24th day of March, 1927, and approved by the Mayor of the said City on the 30th day of March, 1927. ALLEN H. WRIGHT

City Clerk of the City of, San Diego, California.

O R D I N A-N C E NO. 10993 AN ORDINANCE AUTHORIZING PURCHASE IN THE OPEN MARKET, WITHOUT ADVERFISING FOR BIDS, OF ONE 3/4 TON INTER-MATIONAL TRUCK WITH EXPRESS BODY: AND APPROPRIATING THE SUM OF \$900.00 FROM FUNDS HERETOFORE APPROPRIATED BY SECTION 1 OF ORDINANCE NO. 10827 OF ORDINANCES OF CITY OF SAN DIEGO. BE IT ORDAINED, By the Common Council of The City of San Diego, as follows: . Section 1. That the Superintendent of the Purchasing Department be, and he is hereby authorized and directed to purchase in the open market, without advertising for bids, one 3/4 ton International truck with express body. Section 2: That the sum of Nine Hundred Dollars (\$900.00), or so much thereof as may be necessary, be, and the same is hereby set aside and appropriated out of the funds hereto fore appropriated by Section 1 of Ordinance No. 10827 of the Ordinances of The City of San Diego, for the purpose of purchasing one 3/4 ton International truck with express body, the purchase of which is hereinabove authorized. Section 3. This ordinance shall take effect and be in force on the thirty-first day from and after its passage and approval. AUDITOR'S CERTIFICATE. I HEREBY CERTIFY that the appropriation made, or indebtedness incurred, by reason of the provisions of the annexed ordinance, can be made or incurred with out the violation of any of the provisions of the Charter of the City of San Diego, California. Dated 3-28 1927. H. L. MOODY Auditor of the City of San Diego, California. Passed and adopted by the Common Council of the City of San Diego, California, this 28th day of March, 1927, by the following vote, to-wit: AYES-Councilmen Bruschi, Held, Maire and Stewart NOES-None ABSEMT -Councilman Heilbron and signed in open session thereof by the President of said Common Council, this 28th day of March, 1927. JOHN L. BACON President of the Common Council of the City of San Diego, California. I HEREBY CERTIFY that the foregoing ordinance was by a two-thirds vote of all the members of the said Common Council, present, put on its final passage at its first reading, this 28th day of March, 1927. · · ALLEN H. WRIGHT City Clerk of the City of San Diego, California, and Ex-Officio (SEAL) Clerk of the Common Council of the said City of San Diego. By FRED W. SICK Deputy. I HEREBY APPROVE the foregoing ordinance this 30th day of March, 1927. JOHN L. BACON (SEAL) Attest: Mayor of the City of Sah Diego, California. ALLEN H. WRIGHT City Clerk of the City of San Diego, California. By FRED W. SICK . Deputy. ORDINANCE NO. 10994 AN ORDINANCE AUTHORIZING THE HARBOR COMMISSION OF THE CITY OF SAN DIEGO TO EMPER INTO A LEASE WITH O. J. HALL FOR CERTAIN OF THE TIDE LANDS OF THE CITY OF SAN DIEGO. BE IT ORDAINED, By the Common Council of The City of San Diego, California, as follows: Section 1. That the Harbor Commission of The City of San Diego be, and it hereby is authorized and empowered to enter into a lease with O. J. Hall affecting the following described portion of the tide lands of The City of San Diego: All of Block 15 of Municipal Tide Lands Subdivision, except 25 x 100 feet on the Northwest corner of said block. Section 2. Said lease shall be for a period of five years, and shall provide for an

annual rental, payable in equal monthly installments in advance, as follows: For the first two years, the sum of two and one-half cents (2-1/2¢) per square foot per year; and for the last three years, the sum of four cents (4¢) per square foot per year. Section 3. Said lease shall reserve to the Common Council and the people of the City of San Diego the right to change, modify or terminate said lease as provided by law.

	Section 4. Said lease shall not be assignable without the consent of the Common Council
	by ordinance duly expressed.
	Section 5. The demised premises are to be used for an oil and service station, in-
	cluding the storage of automobiles, and for no other purposes.
	Section 6. This ordinance shall take effect and be in force on the thirty-first day
ļ	after its passage and approval.
	Passed and adopted by the Common Council of the City of San Diego, California, this
	28th day of March, 1927; by the following vote, to-wit:
	AYES-Councilmen Bruschi, Held, Maire and Stewart
	NOES-None
	ABSENT-Councilman Heilbron
	and signed in Open session thereof by the President of said Common Council, this 28th day
	of March, 1927.
	JOHN L. BACON
	President of the Common Council of the City of San Diego, Californial
ł	I HEREBY CERTIFY that the foregoing Ordinance was by a two-thirds vote of all the
	members of the said Common Council, present, put on its final passage at its first reading,
	this 28th day of March, 1927.
	ALLEN H. WRIGHT
	City Clerk of the City of San Diego, California, and Ex-Officio
	(SEAL) Clerk of the Common Council of the said City of San Diego.
	By FRED W. SICK
	Deputy.
	I HEREBY APPROVE the foregoing ordinance this 30th day of March, 1927.
	JOHN L. BACON
	(SEAL) Attest: Mayor of the City of San Diego, California.
	ALLEN H. WRIGHT
	City Clerk of the City of San Diego, California.
	By FRED W. SICK
	Dy I HED W. Deputy.
	Tehro A.

O R D I N A N C E NO. 10995 AN ORDINANCE AMENDING ORDINANCE NO. 10680 OF THE ORDINANCES OF THE CITY OF SAN DIEGO, ENFITLED, "AN ORDINANCE REGULATING TRAVEL AND TRAFFIC UPON THE PUBLIC STREETS OF THE CITY OF SAN DIEGO, AND REPEALING ORDINANCE NO. 10173 OF THE ORDINANCES OF SAID CITY, APPROVED OCTOBER 7, 1925, AND ALL OTHER ORDINANCES IN CONFLICT HEREWITH," APPROVED SEPTEMBER 3, 1926, BY AMENDING SECTIONS 1, 22 AND 24 THEREOF.

BE IT ORDAINED By the Common Council of The City of San Diego, as follows: Section 1. That Section 1 of Ordinance No. 10680 of the ordinances of The City of San Diego, entitled, "An Ordinance regulating travel and traffic upon the public streets of The City of San Diego, and repealing Ordinance No. 10173 of the ordinances of said City, approved October 7, 1925, and all other ordinances in conflict herewith," approved September 3, 1926, be, and the same is hereby amended to read as follows:

"Section 1. Whenever in this ordinance the following terms are used, they shall be deemed and construed to have the meaning ascribed to them in this section:

STREET. Every avenue, boulevard, highway, roadway, lane, alley, strip, path, square, of place used by and laid out for the use of the public.

ROADWAY. That portion of a street between the regularly established curb lines.

PRIVATE DRIVEWAYS. That portion of the street between the property line and the curb line set aside with the approval of the Manager of Operation of The City of San Diego as a means of ingress and egress to private property.

INTERSECTION. The area embraced within the prolongation of the property lines of two or more streets which join at an angle, whether or not one such street crosses another.

CROSSWALK. That portion of the roadway included within the prolongation of curb and property lines at street intersections and such other places authorized herein and designated by boundary lines upon the surface of the roadway.

SAFETY ZONE. That portion of a roadway reserved exclusively for the use of pedestrians. LOADING ZONE. That space adjacent to a curb, reserved for the use of vehicles in the loading or unloading of passengers or materials and designated and marked as herein authorized.

VEHICLES. Every device in, upon, or by which any person or property is, or may be transported or drawn upon a public. highway; excepting devices moved by human power; or used exclusively upon stationary rails or tracks; provided; that for the purpose of this act a bicycle shall be deemed a vehicle.

STREET CAR. Any device travelling exclusively upon rails.

PEDESTRIAN. Any person afoot.

OPERATOR. Any person who is in actual physical control of a vehicle or street car. CONGESTED DISTRICT. All streets included in that portion of The City of San Diego, bounded and described as follows:

Beginning at the intersection of the west line of Fourth Street with the north line of A Street; thence east to the east line of Sixth Street; thence south to the north line of B Street; thence east to the east line of Eighth Street; thence south to the north line of Broadway; thence east to the east line of Twelfth Street; thence south to the south line of Broadway; thence west to the east line of Eighth Street; thence south to the south line of Broadway; thence west to the east line of Sixth Street; thence south to the south line of Broadway; thence west to the east line of Sixth Street; thence south to the south line of F Street; thence west to the west line of Fourth Street; thence north to the south line of F Street; thence west to the west line of Fourth Street; thence north to the north line of F Street; thence west to the west line of First Street; thence north to the north line of B Street; thence east to the west line of Fourth Street; thence north to the north line of B Street; thence east to the west line of Fourth Street; thence north to the north line of B Street; thence of the west line of Fourth Street; thence north to the north line of A Street, to the point or place of beginning.

TWO HOUR PARKING ZONE. All streets included in those portions of The City of San Diego bounded and described as follows:

(1) Beginning at the intersection of the west line of Fourth Street with the north line of A Street; thence north to the north line of Ash Street; thence east to the east line of Seventh Street; thence south to the north line of B Street; thence east to the west line of Ninth Street; thence south to the north line of B Street; thence east to the east line of Tenth Street; thence south to the north line of Broadway; thence west to the east line of Eighth Street; thence north to the north line of B Street; thence west to the east line of Sixth Street; thence north to the north line of A Street; thence west to the west line of Fourth Street; thence north to the north line of A Street; thence west to the west line of Sixth Street; thence north to the north line of A Street; thence west to the west line of Fourth Street, to the point or place of beginning.

(2) Beginning at the intersection of the east line of Sixth Street with the south line of Market Street; thence north to the south line of F Street; thence east to the east line of Eighth Street; thence north to the south line of Broadway; thence east to the east line of Tenth Street; thence south to the south line of F Street; thence west to the east line of Ninth Street; thence south to the south line of G Street; thence west to the east line of Eighth Street; thence south to the north line of Market Street; thence west to the east line

west line of Sixth Street;

(5) Both sides of University Avenue, between the east line of Twenty-eighth Street and the west line of Grim Avenue;

(6) Both sides of Fifth Street, between the north line of Robinson Avenue and the south line of Washington Street;

(7) Both sides of Thirtieth Street, between the north line of Wightman Street and the south line of Lincoln Avenue.

THIRTY MINUTE PARKING ZONE. On Mission Boulevard, between Toulon Court and Santa Clara Place.

RIGHT OF WAY. The privilege of the immediate use of the street.

PARK. To stand a vehicle for a period of time greater than is reasonably necessary for the actual loading and unloading of persons or materials.

TRAFFIC. The use of the streets for purposes of travel by pedestrians, vehicles and street cars, both singly and together.

BUSINESS DISTRICT. Any block in which fifty per cent. (50%) or more of the frontage is used for retail or wholesale business purposes; and when so established by the Common Council

of The City of San Diego, by resolution, any block immediately adjacent to any such block." Section 2. That Section 22 of said Ordinance No. 10680 of the ordinances of said City, approved September 3, 1926, be, and the same is hereby amended to read as follows:

"Section 22. STANDING PROHIBITED IN SPECIFIED PLACES. Except to avoid conflict with other traffic, or in compliance with the directeion of a police officer of a traffic signal. it shall be unlawful for the operator of a vehicle to stand said vehicle in the following places:

(1) In an intersection.

(2) In any cross-walk.

(3) At any place in the roadway where the two right wheels of the vehicle are more than one (1) foot distant from the regularly established curb line, excepting where diagonal parking is permitted.

(4) In any place where the standing of a vehicle will obstruct the use of any driveway. (5))At any curb within fifteen (15) feet of a fire hydrant, unless attended by some licensed operator or chauffeur capable of operating the same; provided, however, that it shall be unlawful for the operator or chauffeur, or any person operating any taxicab, or other vehicle for hire, to stand or permit to remain standing said taxicab or vehicle for. hire within fifteen (15) feet of a fire hydrant, or to solicit business from a taxicab or other vehicle for hire which is standing on the streets of The City of San Diego within fifteen (15) feet of a fire hydrant, or to use any portion of the public streets of said City within fifteen (15) feet of a fire hydrant for the purpose of soliciting business for a taxicab or other vehicle for hire, or to operate a taxicab or other vehicle for hire in any way, or in any manner which may or will interfere with the use of said fire hydrant by the members of the San Diego Fire Department or employees of The City of San Diego lawfully authorized to use said fire hydrant; provided, further, that nothing in this section contained shall be construed as prohibiting the operator or chauffeur of a taxicab, or vehicle for hime from stopping said vehicle within fifteen (15) feet of a fire hydrant for the purpose of discharging passengers, if by so stopping said operator or chauffeur or other person in charge of said taxicab or vehicle for hire does not interfere with the use of said fire hydrant by members of the San Diego. Fire Department, or employees of the municipality lawfully

authorized to use the same. 6) At any place between a safety zone and the nearest curb, or any place within twenty (20) feet of a point on the curb immediately opposite the mid-block end of any safety zone.

(.7) On Broadway, between Fourth and Fifth Streets.

(8) On the east side of Third Street, between Broadway and Plaza Street. (9) On the west side of Fourth Street, between Broadway and Plaza Street.

(10) San Fernando Place, between Mission Boulevard and Strand Way. (11) Ventura Place between Mission Boulevard and Strand Way.

(12) It shall be unlawful for the owner or person in control of any vehicle to allow such vehicle to stand or to be left standing or parked at any point on the east side of Bay Side Lane in Mission Beach; and further, it shall be unlawful for the owner or person in control of any vehicle to allow such vehicle to stand or to be left standing or parked at any point on the west side of Strand Way in Mission Beach.

(13) It shall be unlawful for the owner or person in control of any vehicle to allow such vehicle to stand or to be left standing or parked at any point on the north side of any street, court, or place within the area included in and bounded by Mission Boulevard on the west, Yarmouth Court on the north, the west shore line of Mission Bay on the east, and San Diego Place on the south of said area, in that certain subdivision in The City of San Diego known as Mission Beach Subdivision.

(14) It shall be unlawful for the owner or person in control of any vehicle to allow such vehicle to stand, or to be left standing or parked at any point on the south side of any street, court or place within the area included in and bounded by Mission Boulevard on the east, Zanzibar Court on the north, the ocean shore line on the west, and Anacapa Court on the south of said area, in that certain subdivision in The City of San Diego known as Mission Beach Subdivision.

(15) Mission Boulevard is hereby declared to be a one-way street, the east side of which shall be used for northbound traffic only, and the west side of said boulevard shall be used for south bound traffic only."

Section 3. That Section 24 of said Ordinance No. 10680 of the ordinances of said City,

approved September 3, 1926, be, and the same is hereby amended to read as follows: "Section 24. PARKING TIME LIMITS. Subject to the provisions of Sections 24 and 25 of this ordinance, between the hours of 8:00 o'clock A.M. and 6:00 o'clock P.M. of any day, except Sundays and holidays, it shall be unlawful for the operator of any vehicle to park said vehicle in any part of the Congested District, or any business district, for a period of time longer than sixty (60) minutes, and further provided that no vehicle shall remain standing within the Congested District, or upon any paved street within The City of San Diego between the hours of 1:00 o'clock A.M. and 5:00 o'clock A.M. of any day.

Subject to the provisions of Sections 24 and 25 of this ordinance, between the hours of 8:00 o'clock A.M. and 6:00 o'clock P.M. of any day, except Sundays and holidays, it shall be unlawful for the operator of any vehicle to park said vehicle in any part of the two-hour parking district for a period of time honger than two (2) hours, and provided further that no vehicle shall remain standing within said two-hour parking district between the hours of 1:00 o'clock A.M. and 5:00 o'clock A.M. of any day;

Subject to the provisions of Sections 24 and 25 of this ordinance, it shall be unlawful for the operator of any vehicle to park said vehicle in any part of the thirty-minute parking district for a period of time longer than thirty (30) minutes, and provided further, that no vehicle shall remain standing within said thirty (30) minute parking district between the hours of 1:00 o'clock A. M. and 5:00 o'clock A. M. of any day.

It is further provided that the Common Council is hereby empowered and authorized by resolution to establish parking restrictions conforming with those in the Congested District, and to restrict and prohibit trucking on any street in The City of San Diego whenever said Common Council deems it necessary for the safety and convenience of the public, and this ordinance shall be applicable in such zones and restricted areas when such resolution or resolutions are passed; and when such restricted areas are posted by the Manager of Operation, it is hereby expressly declared to be unlawful for any person to park vehicles or to use the streets for trucking purposes in any area prohibited by resolution of the Common Council, passed in accordance with the provisions of this section of this ordinance. Upon the passing of such resolution herein authorized, it shall be the duty of the Manager of Operation to erect and maintain signs along the streets indicating the areas so restricted as to parking and so limited as to trucking."

Section 4. This is an ordinance for the immediate preservation of the public peace, health and safety, and one of urgency, and shall take effect and be in force from and after its passage and approval.

The facts constituting the urgency in this case are these, that the increase of traffic prolems are such as to warrant immediate action on the part of the Common Council, in order to immediately safeguard the public peace, health and safety.

Passed and adopted by the Common Council of the City of San Diego, California, this 28th day of March, 1927, by the following vote, to-wit: AYES-Councilmen Bruschi, Held, Maire and Stewart NOES-None ABSENT-Gouncilman Heilbron and signed in open session thereof by the President of said Common Council, this 28th day

JOHN L. BACON President of the Common Council of the City of San Diego, California. I HEREBY CERTIFY that the foregoing ordinance was by a two-thirds vote of all the members of the said Common Council, present, put on its final passage at its first reading, this 28th day of March, 1927.

ALLEN H. WRIGHT

321

City Clerk of the City of San Diego, California, and Ex-Officio Clerk of the Common Council of the said City of San Diego. By FRED W. SICK

Deputy., I HEREBY APPROVE the foregoing ordinance this 30th day of March, 1927. JOHN L. BACON

(SEAL) Attest:. Mayor of the City of San Diego, California. ALLEN H. WRIGHT

City Clerk of the City of San Diego, California. By FRED W. SICK

Deputy.

of March, 1927.

(SEAL)

I HEREBY CERTIFY that the above and foregoing is a full, true and correct copy of Ordinances Nos. 10993, 10994, 10995, of the Ordinances of the City of San Diego, California as adopted by the Common Council of said City on the 28th day of March, 1927, and approved by the Mayor of said City on the 30th day of March, 1927.

ALLEN H. WRIGHT City Clerk of the City of San Diego, California. 20 m Deputy. By Dire 34.

O R D I N A N C E NO. 10996 AN ORDINANCE ESTABLISHING THE GRADE OF COLUMBIA STREET, IN THE CITY OF SAN DIEGO, CALIFORNIA, BETWEEN THE SOUTH-ERLY LINE OF MARKET STREET AND A LINE DRAWN PARALLEL TO AND DISTANT 123 FEET SOUTH OF THE SOUTHERLY LINE OF MARKET STREET.

BE IT ORDAINED by the Common Council, of the City of San Diego, California, as follows: Section 1. That the grade of Columbia Street, in the City of San Diego, California, between the southerly line of Market Street and a line drawn parallel to and distant 123 feet south of the southerly line of Market Street, be, and the same is hereby extablished as follows:

At the intersection of the easterly line of Columbia Street with the southerly line of Market Street, the grade elevation to remain at 5.50 feet; at the intersection of the westerly line of Columbia Street with the southerly line of Market Street, the grade elevation to remain at 5.30 feet.

At a point on the westerly line of Columbia Street distant 20 feet southerly from the southerly line of Market Street, establish the grade at 4.50 feet; at a point on the westerly line of Columbia Street distant 55.00 feet southerly from the last named point, at 3.28 feet.

At a point on the easterly line of Columbia Street distant 35 feet southerly from the southerly line of Market Street, the grade elevation to remain at 5.50 feet; at a point on the easterly line of Columbia Street distant 50 feet southerly from the last named point, establish the grade at 3.30 feet; at a point on the easterly line of Columbia Street distant 18 feet southerly from the last named point, at 3.00 feet.

Section 2. And the grades of said street between the points hereinbefore mentioned shall have a uniform ascent and descent; all of said grade elevations to be above the datum line of levels as fixed by Ordinance No. 3950 of the Ordinances of said City.

Section 3. This Ordinance shall take effect and be in force immediately upon its passage and approval.

Passed and adopted by the Common Council of the City of San Diego, California, this 4th day of April, 1927, by the following vote, to-wit:

	ATES-Councilmen Bruschi, Helloron, Hela, Maire and Stewart
	NOES-None
	ABSENT-None
	and signed in open session thereof by the President of said Common Council, this 4th day of April, 1927.
	JOHN L. BACON
	President of the Common Council of the City of San Diego, California;
	I HEREBY CERFIFY that the foregoing ordinance was by a two-thirds vote of all the
	members of the said Common Council, present, put on its final passage at its first reading,
	this 4th day of April, 1927.
	ALLEN H. WRIGHT
	City Clerk of the City of San Diego, California, and Ex-Officio
	(SEAL) Clerk of the Common Council of the said City of San Diego.
	By FRED W. SICK
	Deputy. I HEREBY APPROVE the foregoing ordinance this 4th day of April, 1927.
	JOHN L. BACON
Ì	(SEAL) Attest: Mayor of the City of San Diego, California.
	ALLEN H. WRIGHT
	City Clerk of the City of San Diego, California.
	By FRED W. SICK
	Deputy.
	ORDINANCE ESTABLISHING THE GRADE OF MANSFIELD STREET,
	IN THE CITY OF SAN DIEGO, CALIFORNIA, FOR ITS ENTIRE
	LENGTH IN INDIAN HILLS, ACCORDING TO MAP NO. 1974, FILED
	IN THE OFFICE OF THE COUNTY RECORDER OF SAN DIEGO COUNTY,
	CALIFORNIA.

BE IT ORDAINED, by the Common Council, of the City of San Diego, California, as follows:

Section 1. That the grade of Mansfield Street, in the City of San Diego, California, for its entire length in Indian Hills, according to Map No. 1974, filed in the office of the County Recorder of San Diego County, California, be and the same is hereby established as follows:

At the intersection of the southeasterly line of Mansfield Street with the easterly prolongation of the northerly line of Cromwell Place, establish the grade at 392.65 feet. At a point on the southeasterly line of Mansfield Street distant 52.68 feet north-

easterly from the intersection of the southeasterly line of Mansfield Street with the easterly prolongation of the northerly line of Cromwell Place, establish the grade at 391.67 feet.

At a point on the southeasterly line of Mansfield Street distant 72.84 feet northerly from the last named point, establish the grade at 390.50 feet; at a point on the southeasterly line of Mansfield Street distant 90.29 feet northerly from the last named point, at 389.30; at a point on the southeasterly line of Mansfield Street distant 128.38 feet northeasterly from the last named point, at 387.40 feet; at a point on the southeasterly line of Mansfield Street distant 15.31 feet northeasterly from the last named point, at 387.30 feet; at a point on the northeasterly line of Mansfield Street distant 65.50 feet northwesterly from the last named point, at 387.50 feet; at a point on the northwesterly line of Mansfield Street distant 65.50 feet southwesterly from the last named point, at 387.80 feet; at a point on the northwesterly line of Mansfield Street distant 15.31 feet southerly from the last named point, at 387.90 feet; at a point on the northwesterly line of Mansfield Street 128.38 feet southwesterly from the last named point, at 389.80 feet; at a point on the northwesterly line of Mansfield Street distant 124.68 feet southerly from the last named point, at 390.50 feet; at a point on the northwesterly line of Mansfield Street distant 42.17 feet southerly from the last named point, at 391.35 feet; at a point on the northwesterly line of Mansfield Street distant 52.09 feet southwesterly from the last named point, at 392.31 feet.

At the intersection of the northwesterly line of Mansfield Street with the northerly line of Cromwell Place, establish the grade at 392.43 feet.

Section 2. And the grades of said street between the points hereinbefore mentioned shall have a uniform ascent and descent; all of said grade elevations to be above the datum line of levels as fixed by Ordinance No. 3950 of the Ordinances of said City.

Section 3. This Ordinance shall take effect and be in force immediately upon its passage and approval.

Passed and adopted by the Common Council of the City of San Diego, California, this 4th day of April, 1927, by the following vote, to-wit: AYES-Councilmen Bruschi, Held, Maire, Heilbron and Stewart

NOES-None

(SEAL)

ABSENT-None

and signed in open session thereof by the President of said Common Council, this 4th day of April, 1927.

JOHN L. BACON

President of the Common Council of the City of San Diego, California I HEREBY CERTIFY that the foregoing ordinance was by a two-thirds vote of all the. members of the said Common Council, present, put on its final passage at its first reading, this 4th day of April, 1927.

> ALLEN H. WRIGHT City Clerk of the City of San Diego, California, and Ex-Officio Clerk of the Common Council of the said City of San Diego. By FRED W. SICK

> > Deputy.

I HEREBY APPROVE the foregoing ordinance this 4th day of April, 1927.

JOHN L. BACON

Mayor of the City of San Diego, California. (SEAL) Attest:

ALLEN H. WRIGHT City Clerk of the City of San Diego, California. By FRED W. SICK

Deputy.

ORDINANCE NO. 10998 AN ORDINANCE PROVIDING FOR THE LEASING BY PUBLIC AUCTION OF LAND BELONGING TO THE CITY OF SAN DIEGO, NOT DEDICATED OR RESERVED TO PUBLIC USE.

WHEREAS, the Common Council is of the opinion that certain lands hereinafter descrited, and which are not dedicated or reserved to the public use, and which are owned by The City of San Diego, should be leased in order to provide income and revenue for said munici-

pality, NOW, THEREFORE,

BE IT ORDAINED By the Common Council of the City of San Diego, as follows:

Section 1. That the Superintendent of the Purchasing Department of The City of San Diego be, and he is hereby authorized and directed to sell at public auction a lease of the following described property belonging to The City of San Diego, and which is not dedicated of reserved to the public use by said City:

All that portion of the Rancho San Bernardo, in the County of San Diego, State of California, lying above the 330-foot contour of Hodges Reservoir and below the 395-foot contour of Hodge's Reservoir, U.S.G.S. datum, more particularly described as follows: Beginning at a point on the easterly boundary of that certain parcel of land commonly known as "Bernardo Acre", which parcel is situate at the easterly approach to the Bernardo Bridge crossing Hodges Reservoir, said point being the intersection of the said 330-foot contour with the easterly line of that certain highway known as Relocation Route #3, Division #1; thence following the 330-foot contourgin an easterly, southeasterly, northeasterly and east-erly direction for a distance of 4800 feet, more or less, to a point; thence following a line drawn due south a distance of 135 feet, more or less, to an intersection with the said 395-foot contour; thence following the 395-foot contour in a southerly and then a northwesterly direction to an intersection with the easterly line of that certain highway known as Relocation Route #3, Division #1; thence following the easterly line of said highway to the point of beginning; EXCEPTING THEREFROM all easements and rights-of-way of record.

Said sale of said lease shall be made at public auction after publication of notice thereof for at least three (3) weeks. Said lease shall be for a term of years ending December 31st, 1929, and shall be made to the highest responsible bidder.

Said lease shall contain a clause reserving to the Common Council of said City the right to terminate said lease at any time before the expiration of the term provided in said lease upon payment to the lessee of any damages sustained by the lessee by reason of the termination of said lease.

Said lease before being executed on behalf of said City shall be approved by the Common Council, and the execution thereof shall be first authorized by a resolution adopted by said Common Council. Section 2. This ordinance shall take effect and be in force on the thirty-first day from and after its passage and approval. Passed and adopted by the Common Council of the City of San Diego, California, this 4th day of April, 1927, by the following vote, to-wit: AYES-Councilmen Bruschi, Heilbron, Held, Maire and Stewart NOES-None ABSENT-None And signed in open session thereof by the President of said Common Council, this 4th day of April: 1927. JOHN L. BACON President of the Common Council of the City of San Diego, California I HEREBY CERTIFY that the foregoing ordinance was by a two-thirds vote of all the members of the said Common Council, present, put on its final passage at its first reading, this 4th day of April, 1927. ALLEN H. WRIGHT City Clerk of the City of San Diego, California, and Ex-Officio (SEAL) Clerk of the Common Council of the said City of San Diego. By FRED W. SICK Deput y. I HEREBY APPROVE the foregoing ordinance this 4th day of April, 1927. JOHN L. BACON Mayor of the City of San Diego, California. (SEAL) Attest: ALLEN H. WRIGHT City Clerk of the City of San Diego, California. By FRED W. SICK Deputy. ORDINANCE NO. 10999 AN ORDINANCE PROVIDING FOR THE LEASING BY PUBLIC

AUCTION OF LAND BELONGING TO THE CITY OF SAN DIEGO NOT DEDICATED OR RESERVED TO PUBLIC USE.

WHEREAS, the Common Council is of the opinion that certain lands hereinafter described, and which are not dedicated or reserved to the public use, and which are owned by the City of San Diego, should be leased in order to provide income and revenue for said municipality, NOW, THEREFORE,

BE IT ORDAINED By the Common Council of the City of San Diego, as follows:

Section 1. That the Superintendent of the Purchasing Department of The City of San Diego be, and he is hereby authorized and directed to sell at public auction a lease of the following described property belonging to The City of San Diego, and which is not dedicated or reserved to the public use by said City:

All that portion of the Rancho San Bernardo, in the County of San Diego, State of California, more particularly described as follows:

That certain tract of land, of the nominal area of one acre, more or less, contiguous to and just below the 330-foot contour of Hodges Reservoir, U.S.G. datum, and south of a highway known as "Relocation Route #3, Division #1", and comprising a portion of Parcel 14, as said parcel is described in a lease and option to the City of San Diego by the San Dieguito Water Company, which lease is on file in the Recorder's Office of the County of San Diego, State of California; together with the buildings thereon, commonly known as the Barnett Ranch buildings; EXCEPTING THEREFROM the barn and corral heretofore leased to T. A. Evans; and also EXCEPTING THEREFROM the westerly twenty (20) feet and the northerly thirty (30) feet of land adjoining said barn and corral, with the right of ingress and egress.

Said sale of said lease shall be made at public suction after publication of notice thereof for at least three (3) weeks. Said lease shall be for a term of years ending November 30th, 1929, and shall be made to the highest responsible bidder.

Said lease shall contain a clause reserving to the Common Council of said City the right to terminate said lease at any time before the expiration of the term provided in said lease upon payment to the lessee of any damages sustained by the lessee by reason of the termination of said lease.

Said lease before being executed on behalf of said City shall be approved by the Common Council, and the execution thereof shall be first authorized by a resolution adopted by said Common Council.

Section 2. This ordinance shall take effect and be in force on the thirty-first day

rom and arter it's passage and approvar.
Passed and adopted by the Common Council of the City of San Diego, California, this
4th day of April, 1927, by the following vote, to-wit:
AYES-Councilmen Bruschi, Heilbron, Held, Maire and Stewart
NOES-None
ABSENT-None
and signed in open session thereof by the President of said Common Council, this 4th day of
April, 1927.
JOHN L. BACON
President of the Common Council of the City of San Diego, California.
I HEREBY CERFIFY that the foregoing ordinance was by a two-thirds vote of all the
members of the said Common Council, present, put on its final passage at its first reading,
this 4th day of April, 1927.
ALLEN H. WRIGHF
City Clerk of the City of San Diego, California, and Ex-Officio
(SEAL) Clerk of the Common Council of the said City of San Diego.
By FRED W. SICK
Deput y.
I HEREBY APPROVE the foregoing ordinance this 4th day of April, 1927.
JOHN L. BACON
ALLEN H. WRIGHT
City Clerk of the City of San Diego, California.
By FRED W. SICK
Deput y.

ORDINANCE NO. 11000. AN ORDINANCE PROVIDING FOR THE LEASING BY PUBLIC AUCTION OF LAND BELONGING TO THE CITY OF SAN DIEGO NOT DEDICATED OR RESERVED TO PUBLIC USE.

WHEREAS, the Common Council is of the opinion that certain lands hereinafter described, and which are not dedicated or reserved to the public use, and which are owned by The City of San Diego, should be leased in order to provide income and revenue for said municipality, NOW. THERFORE.

BE IT ORDAINED By the Common Council of The City of San Diego, as follows:

Section 1. That the Superintendent of the Purchasing Department of The City of San Diego be, and he is hereby authorized and directed to sell at public auction a lease of the following described property belonging to The City of San Diego, and which is not dedicated or reserved to the public use by said City:

All that real property situate in the County of San Diego, State of California, and more particularly described as follows:

Lots One Hundred and Twenty-six (126), One Hundred and Twenty-seven (127), One Hundred and Twenty-eight (128) and One Hundred and Twenty-nine (129) of Lakeside Farms, in the County of San Diego, State of California, according to Map thereof No. 1204 on file in the Recorder's office of the County of San Diego, State of California.

Said sale of said lease shall be made at public auction after publication of notice thereof for at least three (3) weeks. Said lease shall be for a term of years ending December 31st, 1929, and shall be made to the highest responsible bidder.

Said lease shall contain a clause reserving to the Common Council of said City the right to terminate said lease at any time before the expiration of the term provided in said lease upon payment to the lessee of any damages sustained by the lessee by reason of the termination of said lease.

Said lease before being executed on behalf of said City shall be approved by the Common Council, and the execution thereof shall be first authorized by a resolution adopted by said Common Council.

Section 2. This ordinance shall take effect and be in force on the thirty-first day from and after its passage and approval.

Passed and adopted by the Common Council of the City of San Diego, California, this 4th day of April, 1927, by the following vote, to-wit: AYES-Councilmen Bruschi, Heilbron, Held, Maire and Stewart

NOES-None

(SEAL)

324

ABSENT-None

and signed in open session thereof by the President of said Common Council, this 4th day of April, 1927.

JOHN L. BACON

President of the Common Council of the City of San Diego, California I HEREBY CERTIFY that the foregoing ordinance was by a two-thirds vote of all the members of the said Common Council, present, put on its final passage at its first reading, this 4th day of April, 1927.

ALLEN H. WRIGHT

City Clerk of the City of San Diego, California, and Ex-Officio Clerk of the Common Council of the said City of San Diego. By FRED W. SICK

Deputy.

I HEREBY APPROVE the foregoing ordinance this 4th day of Aprol, 1927.

JOHN L. BACON

(SEAL) Attest: Mayor of the City of San Diego, California.

ALLEN H. WRIGHT

City Clerk of the City of San Diego, California.

By FRED W. SICK

Deputy.

ORDINANCE NO. 11001 AN ORDINANCE PROVIDING FOR THE LEASING BY PUBLIC AUCTION OF LAND BELONGING TO THE CITY OF SAN DIEGO NOT DEDICATED OR RESERVED TO PUBLIC USE.

WHEREAS, the Common Council is of the opinion that certain lands hereinafter describ ed, and which are not dedicated or reserved to the public use, and which are owned by The City of San Diego, should be leased in order to provide income and revenue for said municipality, NOW, THEREFORE,

BE IT ORDAINED By the Common Council of The City of San Diego, as follows:

Section 1. That the Superintendent of the Purchasing Department of the City of San Diego be, and he is hereby authorized and directed to sell at public auction a lease of the following described property belonging to The City of San Diego, and which is not dedicated or reserved to the public use by said City:

All that portion of the Rancho San Bernardo, in the County of San Diego, State of California, lying above the 330-foot contour and below the 395-foot contour of Hodges Reservoir, U.S.G.S. datum, more particularly described as follows: Beginning at the intersection of the east line of the Mary L. Chapman Tract with the 315-foot contour of Hodges Reservoir, said intersection being known as 315-foot contour point #726 as per map No. 232, filed in the office of the San Dieguito Water Company, 724 South Spring Street, Los Angeles, California; thence following the 315-foot contour line to the 315-foot contour point #656; thence South 47° East a distance of 1600 feet, more or less, to a point on the north end of a certain bridge crossing Green Valley Creek; thence following a line drawn at an angle North 75° 30' East to an intersection with the 395-foot contour of Hodges Reservoir; thence continuing on the 395-foot contour in a northwesterly direction, crossing the east line of the Mary L. Chapman Tract, and continuing on the 395-foot contour, which returns and intersects the said the gold East line of the Mary L. Chapman Tract; thence continuing from the last mentioned point of intersection, following the east line of the Mary L. Chapman Tract, North 11° 48' East, to the point of beginning.

Said sale of said lease shall be made at public auction after publication of notice thereof for atlleast three (3) weeks. Said lease shall be for a term of years ending December 31, 1929, and shall be made to the highest responsible bidder.

Said lease shall contain a clause reserving to the Common Council of said City the right to terminate said lease at any time before the expiration of the term provided in said lease upon payment to the lessee of any damages sustained by the lessee by reason of the termination of said lease.

Said lease before being executed on behalf of said City shall be approved by the Common Council, and the execution thereof shall be first authorized by a resolution adopted

by said Common Council. Section 2. This ordinance shall take effect and be in force on the thirty-first day from and after its passage and approval. Passed and adopted by the Common Council of the City of San Diego, California, this 4th day of April, 1927, by the following vote, to-wit: AYES-Councilmen Bruschi, Heilbron, Held, Maire and Stewart NOES-None ABSENT-None and signed in open session thereof by the President of said Common Council, this 4th day of April, 1927. JOHN L. BACON President of the Common Council of the City of San Diego, California. I HEREBY CERTIFY that the foregoing ordinance was by a two-thirds vote of all the members of the said Common Council, present, put on its final passage at its first reading, this 4th day of April, 1927. ALLEN H. WRIGHT City Clerk of the City of San Diego, California, and Ex-Officio (SEAL) Clerk of the Common Council of the said City of San Diego. By FRED W. SICK Deputy. I HEREBY APPROVE the foregoing ordinance this 4th day of April, 1927. JOHN L. BACON (SEAL) Attest: Mayor of the City of San Diego, California. ALLEN H. WRIGHT City Clerk of the City of San Diego, California. By FRED. W. SICK. Deput y. ORDINANCE NO. 11002 AN ORDINANCE PROVIDING FOR THE LEASING BY PUBLIC AUCTION OF LAND BELONGING TO THE CITY OF SAN DIEGO NOT DEDICATED OR RESERVED TO PUBLIC USE. WHEREAS, the Common Council is of the opinion that certain lands hereinafter described, and which are not dedicated or reserved to the public use, and which are owned by The City of San Diego, should be leased in order to provide income and revenue for said municipality, NOW, THEREFORE, BE IT ORDAINED By the Common Council of The City of San Diego, as follows: Section 1. That the Superintendent of the Purchasing Department of The City of San Diego be, and he is hereby authorized and directed to sell at public auction a lease of the following described property belonging to The City of San Diego, and which is not dedicated or reserved to the public use by said City: All that portion of the Rancho San Bernardo, in the County of San Diego, State of California, more particularly described as follows: The land occupied by the "Barnett barn and corral", together with the barn and corral; also the westerly twenty (20) feet and the Northerly thirty (30) feet of land adjoining said barn and corral, with a right of ingress and egress; said tract of land lying below the 330-foot contour of Hodges Reservoir, U.S.G.S. datum, and South of a highway known as Relocation Route #3, Division #1, and comprising a portion of Parcel 14, as said parcel is described in a lease-option to The City of San Diego by the San Dieguito Water Company, said lease being on file in the Recorder's office of the County of San Diego, State of California. Said sale of said lease shall be made at public auction after publication of notice thereof for at least three (3) weeks. Said lease shall be for a term of years ending November 30, 1929, and shall be made to the highest responsible bidder. Said lease shall contain a clause reserving to the Common Council of said City the right to terminate said lease at any time before the expiration of the term provided in said lease upon payment to the lessee of any damages sustained by the lessee by reason of the termination of said lease. Said lease before being executed on behalf of said City shall be approved by the Common Council, and the execution thereof shall be first authorized by a resolution adopted by said Common Council.

325

Section 2. This ordinance shall take effect and be in force on the thirty-first day from and after its passage and approval.

Passed and adopted by the Common Council of the City of San Diego, California, this 4th day of April, 1927, by the following vote, to-wit: AYES-Councilmen Bruschi, Heilbron, Held, Maire and Stewart

NOES-Nône ABSENT -None and signed in open session thereof by the President of said Common Council, this 4th day of April, 1927. JOHN L. BACON President of the Common Council of the City of San Diego, California. I HEREBY CERTIFY that the foregoing ordinance was by a two-thirds vote of all the members of the said Common Council, present, put on its final passage at its first reading, this 4th day of April, 1927. ALLEN H. WRIGHT City Clerk of the City of San Diego, California, and Ex-Officio Clerk of the Common Council of the said City of San Diego. (SEAL) By FRED W. SICK Deputy. I HEREBY APPROVE the foregoing ordinance this 4th day of April, 1927. JOHN L. BACON Mayor of the City of San Diego, California. (SEAL) Attest: ALLEN H. WRIGHT City Clerk of the City of San Diego, California. By FRED W. SICK, Deputy. ORDINANCE NO. 11003 AN ORDINANCE AUTHORIZING A MAJORITY OF THE MEMBERS .

OF THE COMMON COUNCIL TO LEASE TO JOHN ZWECK PUEBLO LOT 1360 OF THE PUEBLO LANDS OF THE CITY OF SAN DIEGO.

BE IT ORDAINED By the Common Council of The City of San Diego, as follows: Section 1. That a majority of the members of the Common Council be, and they are headeby hereby authorized to lease to John Zweck, Pueblo Lot 1360 of the Pueblo Lands of The City of | San Diego, for one year from and after the 23rd day of March, 1927, at a rental of fifteen dollars (\$15.00) per year, payable in advance. Section 2. This ordinance shall take effect and be in force on the thirty-first day from and after its passage and approval. Passed and adopted by the Common Council of the City of San Diego, California, this 4th day of April, 1927, by the following vote, to-wit: AYES-Councilmen Bruschi, Heilbron, Held, Maire and Stewart NOES-None ABSENT -None and signed in open session thereof by the President of said Common Council, this 4th day of April, 1927. JOHN L. BACON President of the Common Council of the City of San Diego, California I HEREBY CERTIFY that the foregoing ordinance was by a two-thirds vote of all the members of the said Common Council, present, put on its final passage at its first reading, this 4th day of April, 1927. ALLEN H. WRIGHT City Clerk of the City of San Diego, California, and Ex-Officio (SEAL) Clerk of the Common Council of the said City of San Diego. By FRED W. SICK Deputy. I HEREBY APPROVE the foregoing ordinance this 4th day of April, 1927. JOHN L. BACON Mayor of the City of San Diego, California. (SEAL) Attest: ALLEN H. WRIGHT City Clerk of the City of San Diego, California. By FRED W. SICK Deputy. ORDINANCE NO. 11004 AN ORDINANCE PROHIBITING SOLICITING FOR SALE REAL ESTATE, PROPERTY OR ANY COMMODITY NOT INCLUDED UNDER THE GENERAL LICENSE ORDINANCE OF THE CITY OF SAN DIEGO ON ANY PUBLIC. STREET, PUBLIC PARK, OR OTHER PUBLIC PROPERTY, OR IN STREET CARS, OR AT BEACHES, UNLESS SPECIFICALLY AUTHORIZED BY ACTION OF THE COMMON COUNCIL. BE IT ORDAINED By the Common Council of The City of San Diego, as follows: Section 1. It shall be unlawful for any person, for himself or for any other person, firm or corporation, to solicit for sale or sell any real property or any personal property not authorized to be sold by the terms and provisions of Ordinance No. 7983 of the ordinances of The City of San Diego, entitled: "An Ordinance providing for licensing and regulating the carrying on of certain professions, businesses, trades, callings and occupations, in the City of San Diego, California", on any public street, public park, or public place, or in street cars, or on the public beaches in the City of San Diego, without first having secured the consent of the Common Council of The City of San Diego. Section 2. Any person violating any of the terms, requirements, regulations or provisions of this ordinance shall be guilty of a misdemeanor, and shall be fined therefor a sum not to exceed five hundred dollars (\$500.00), or imprisonment in the City Jail for a period not to exceed six (6) months, or he may be punished by both such fine and imprisonment; and in the event that any fine imposed hereunder is not paid, then by imprisonment in said City Jail at the trate of one day for each two dollars (\$2.00) of such unpaid fine. Section 3. This ordinance shall take effect and be in force on the thirty-first day from and after its passage and approval. Passed and adopted by the Common Council of the City of San Diego, California, this 4th day of April, 1927, by the following vote, to-wit: AYES-Councilmen Bruschi, Heilbron, Held, Maire and Stewart NOES-None ABSENT-None and signed in open session thereof by the President of said Common Council, this 4th day of April, 1927. JOHN L. BACON President of the Common Council of the City of San Diego, California.

members of the said Common Council, present, put on its final passage at its first reading, this 4th day of April, 1927.
ALLEN H. WRIGHT
City Clerk of the City of San Diego, California, and Ex-Officio
(SEAL) Clerk of the Common Council of the said City of San Diego. By FRED W. SICK
Deputy.
I HEREBY APPROVE the foregoing ordinance this 4th day of April, 1927. JOHN L. BACON
(SEAL) Attest: Mayor of the City of San Diego, California.
ALLEN H. WRIGHT
City Clerk of the City of San Diego, California.
By FRED W. SICK
Deputy.
ORDINANCE NO. 11005
AN ORDINANCE ESTABLISHING THE GRADE OF HILLSIDE DRIVE
IN THE CITY OF SAN DIEGO, CALIFORNIA, BETWEEN THE
NORTHERLY LINE OF SOLEDAD AVENUE AND THE SOUTHERLY
LINE OF LA JOLLA HILLS' NO. 2, ACCORDING TO THE AMEND-
ED MAP THEROF NO. 1713, ON FILE IN THE OFFICE OF THE
COUNTY RECORDER OF THE COUNTY OF SAN DIEGO, CALIFORNIA. BE IT ORDAINED, by the Common Council of the City of San Diego, California, as
follows:

I HEREBY CERTIFY that the foregoing ordinance was by a two-thirds vote of all the

Section 1. That the grade of Hillside Drive in the City of San Diego, California, be tween the northerly line of Soledad Avenue and the southerly line of La Jolla Hills No. 2, according to Amended Map thereof No. 1713, on file in the office of the County, of San Diego, California, be, and the same is hereby established as follows:

At the intersection of the northerly line of Soledad Avenue and the easterly line of Hillside Drive establish the grade at 213.50 feet; at the intersection of the northerly line of Soledad Avenue and the westerly line of Hillside Drive at 213.25 feet; at the intersection of the southerly line of Soledad Avenue and the easterly line of Hillside Drive at 218.75 feet; at the intersection of the southerly line of Soledad Avenue and the westerly line of Hillside Drive at 221.60 feet; at a point on the easterly line of Hillside Drive distant 62.54 feet southerly from the intersection of the easterly line of Hillside Drive and the southerly line of Soledad Avenue at 227.02 feet; at a point on the easterly line of Hillside Drive distant 66.50 feet southeasterly from the last named point at 234.80 feet; at a point on the northeasterly line of Hillside Drive distant 67.5 feet southeasterly from the last named point at 243.75 feet; at a point on the northeasterly line of Hillside Drive distant 42.24 feet southeasterly from the last named point at 247.64 feet; at a point on the northeasterly line of Hillside Drive distant 50.89 feet southeasterly from the last named point at 250.39 feet; at a point on the northeasterly line of Hillside Drive distant 32.00 feet southeasterly from the last named point at 255.75 feet; at a point on the northerly line of Hillside Drive distant 53.22 feet easterly from the last named point at 259.32 feet; at a point on the northerly line of Hillside Drive distant 56.13 feet easterly from the last named point at 264.02 feet; at a point on the northerly line of Hillside Drive distant 42.50 feet easterly from the last named point at 267.75 feet; at a point on the northwesterly line of Hillside Drive at 51.92 feet northeasterly from the last named point at 269.28 feet; at a point on the northwesterly line of Hillside Drive distant 71.13 feet northeasterly from the last named point at .272.25 feet; at a point on the northwesterly line of Hillside Drive distant 13.50 feet northeasterly from the last named point at 273.00 feet; at a point on the westerly line of Hillside Drive distant 27.30 feet northerly from the last named point at 274.00 feet; at a point on the westerly line of Hillside Drive distant 23.00 feet northerly from the last named point at 274.80 feet; at a point on the westerly line of Hillside Drive distant 19.59 feet northerly from the last named point at 276.00 feet; at a point on the westerly line of Hillside Drive distant 29.00 feet northerly from the last named point at 276.80 feet; at a point on the northwesterly line of Hillside Drive distant 56.20 feet nor northeasterly from the last named point at 278.17 feet; at a point on the northwesterly line of Hillside Drive distant 97.04 feet northeasterly from the last named point at 270.15 feet at a point on the northerly line of Hillside Drive distant 7.00 feet easterly from the last named point at 280.15 feet; at a point on the northerly line of Hillside Drive at 23.96 feet easterly from the last named point at 280.60 feet; at a point on the northerly line of Hill side Drive distant 22.00 feet easterly from the last named point at 281.20 feet; at a point on the northeasterly line of Hillside Drive distant .178.19 feet southeasterly from the last named point at 290.15 feet; at a point on the northeasterly line of Hillside Drive distant 7.00 feet southeasterly from the last named point at 290.35 feet; at a point on the northeasterly line of Hillside Drive distant 259.35 feet southeasterly from the last named point at 322.00 feet; at a point on the easterly line of Hillside Drive distant 84.83 feet southerly from the last named point at 331.18 feet; at a point on the easterly line of Hillside Drive distant 29.06 feet southerly from the last named point at 334.84 feet; at a point on the southerly line of Hillside Drive distant 163.28 feet southwesterly from the last named point at 350.61 feet; at a point on the southerly line of Hillside Drive distant 29.89 feet westerly from the last named point at 353.00 feet; at a point on the southerly line of Hill side Drive distant 20.31 feet westerly from the last named point at 355.49 feet; at a point on the southeasterly line of Hillside Drive at 53.22 feet southwesterly from the last named point at 363.05 feet; at a point on the southeasterly line of Hillside Drive distant 35.01 feet southwesterly from the last named point at 367.74 feet; at a point on the southerly line of Hillside Drive distant 69.57 feet westerly from the last named point at 374.94 feet; at a point on the southerly line of Hillside Drive distant 24.91 feet westerly from the last named point at 377.00 feet; at a point on the southerly line of Hillside Drive distant 20.31 feet westerly from the last named point at 378.89 feet; at a point on the easterly line of Hillside Drive distant 74.23 feet southwesterly from the last named point at 387.04 feet; at a point on the northerly line of Hillside Drive distant 40.38 feet southeasterly from the last named point at 392.57 feet; at a point on the northerly line of Hillside Drive distant 13.33 feet easterly from the last named point at 394.80 feet; at a point on the northerly line of Hillside Drive distant 17.25 feet easterly from the last named point at 397.03 feet at a point on the northeasterly line of Hillside Drive distant 56,81 feet southeasterly from the last named point at 403.90 feet; at a point on the northeasterly line of Hillside Drive at 50.00 feet southeasterly from the last named point at 408.59 feet; at a point on the northeasterly line of Hillside Drive distant 154.84 feet southeasterly from the last named point at 427.00 feet; at a point on the northeasterly line of Hillside Drive distant 93.08 feet southeasterly from the last named point at 434.07 feet; at a point on the northeasterl line of Hillside Drive distant 50 feet southeasterly from the last named point at 437.37 feet; at a point on the northerly line of Hillside Drive distant 77.11 feet northeasterly from the last named point at 444.83 feet; at a point on the northwesterly line of Hillside Drive distant 47.44 feet northeasterly from the last named point at 449.44 feet; at a point on the northeasterly line of Hillside Drive distant 146.37 feet easterly from the last named point at 458.60 feet; at a point on the northeasterly line of Hillside Drive 51.45 feet southeasterly from the last named point at 461,75 feet; at a point on the northerly line of Hillside Drive distant 203.83 feet southeasterly from the last named point at 468.11 feet; At the intersection of the northeasterly line of Hillside Drive and the southerly line of La Jolla Hills No. 2, according to the Amended Map thereof No. 1713, filed in the office of the County Recorder of the County of San Diego, California, at 472.25 feet; at a point on the westerly line of Hillside Drive distant 43.07 feet southeasterly from the intersection of the westerly line of Hillside Drive and the southerlylline of Soledad Avenue at 227.02 feet; at a point on the westerly line of Hillside Drive distant 114.69 feet south erly from the last named point at 235.30 feet; at a point on the westerly line of Hillside Drive distant 51.84 feet southerly from the last named point at 240.86 feet; said point being the intersection of the southwesterly line of Hillside Drive and the westerly line of La Jolla Hills, according to Map No. 1479, on file in the office of the County Recorder of San Diego County, California; at a point on the southwesterly line of Hillside Drive distant 41.01 feet southeasterly from the last named point at 244.25 feet; at a point on the southwesterly line of Hillside Drive distant 41.34 feet southeasterly from the last named point

the last named point at 259.82 feet; at a point on the southerly line of Hillside Drive distant 85.98 feet easterly from the last named point at 264.52 feet; at a point on the southeasterly line of Hillside Drive distant 65.00 feet northeasterly from the last named

at 248.14 feet; at a point on the southwesterly line of Hillside Drive distant 50.89 feet southeasterly from the last named point at 252.89 feet; at a point on the southwesterly line of Hillside Drive distant 35.68 feet southeasterly from the last named point at 256.25 feet; at a point on the southwesterly line of Hillside Drive distant 58.60 feet southeasterly from

point at 268.25 feet; at a point on the southeasterly line of Hillside Drive distant 50.88 feet northeasterly from the last named point at 270.15 feet; at a point on the southeasterly line of Hillside Drive distant 42.58 feet northeasterly from the last named point at 272.45 feet; at a point on the southeasterly line of Hillside Drive distant 7.00 feet northeasterly from the last named point at 272.75 feet; at a point on the easterly line of Hillside Drive distant 102.21 feet northeasterly from the last named point at 274.00 feet; at a point on the easterly line of Hillside Drive distant 12.00 feet northerly from the last named point at 275.30 feet; at a point on the easterly line of Hillside Drive distant 30.59 feet northerly from the last named point at 275.60 feet; at a point on the easterly line of Hillside Drive distant 16.23 feet northerly from the last named point at 276.00 feet; at a point on the easterly line of Hillside Drive distant 31.80 feet northerly from the last named point at 276.97 feet; at a point on the southerly line of Hillside Drive distant 50.74 feet northeasterly from the last named point at 278.95 feet; at a point on the southerly line of Hillside Drive distant 3.46 feet easterly from the last named point at 279.05 feet; at a point on the southerly line of Hillside Drive distant 23.96 feet easterly from the last named point at 280.20 feet; at a point on the southerly line of Hillside Drive distant 18.00 feet easterly from the last named point at 280.72 feet; at a point on the southerly line of Hillside Drive distant 6.40 feet easterly from the last named point at 280.80 feet; at a point on the southwesterly line of Hillside Drive distant 154.96 feet southeasterly from the last named point at 289.95 feet; at a point on the southwesterly line of Hillside Drive distant 5.00 feet southeasterly from the last named point at 290.55 feet; at a point on the southwesterly line of Hillside Drive distant 259.35 feet southeasterly from the last named point at 321.80 feet; at a point on the westerly line of Hillside Drive distant 68.38 feet southerly from the last named point at .330.78 feet; at a point on the westerly line of Hillside Drive distant 29.06 feet southerly from the last named point at 333.87 feet;

1

At a point on the northerly line of Hillside Drive distant .109.84 feet southwesterly from the last named point at 349.61 feet; at a point on the northerly line of Hillside Drive distant 20.11 feet westerly from the last named point at 353.00 feet; at a point on the northerly line of Hillside Drive distant 29.69 feet westerly from the last named point at 356.29 feet; at a point on the northwesterly line of Hillside Drive distant 77.78 feet westerly from the last named point at 363.85 feet; at a point on the northwesterly line of Hillside Drive distant 35.01 feet southwesterly from the last named point at 367.24 feet; at a point on the northerly line of Hillside Drive distant 51.19 feet southwesterly from the last named point at 374.44 feet; at a point on the northerly line of Hillside Drive distant 19.01 feet westerly from the last named point at 377.00 feet; at a point on the northerly line of Hillside Drive distant 29.69 feet westerly from the last named point at 379.69 feet; at a point on the westerly line of Hillside Drive distant 108.48 feet southwesterly from the last named point at 388.24 feet; at a point on the southwesterly line of Hillside Drive distant 80.75 feet southeasterly from the last named point at 393.77 feet; at a point on the southerly line of Hillside Drive distant 20.67 feet easterly from the last named point at 395.20 feet; at a point on the southerly line of Hillside Drive distant 1.2.75 feet easterly from the last named point at 396.53 feet;

At the intersection of the southwesterly line of Hillside Drive and the northwesterly line of Valdez Drive at 397.92 feet; at the intersection of the southwesterly line of Hillside Drive and the southeasterly line of Valdez Drive at 403.65 feet;

At a point on the southwesterly line of Hillside Drive distant 47.86 feet southeasterly from the intersection of the southwesterly line of Hillside Drive and the southeasterly line of Valdez Drive at 408.59 feet; at a point on the southwesterly line of Hillside Drive distant 154.84 feet southeasterly from the last named point at 427.00 feet; at a point on the southwesterly line of Hillside Drive distant 93.08 feet southeasterly from the last named point on 434.07 feet; at a point on the southwesterly line of Hillside Drive distant 50.00 feet southeasterly from the last named point at 438.37 feet; at a point on the southeasterly line of Hillside Drive distant 119.18 feet easterly from the last named point at 445.83 feet; at a point on the southeasterly line of Hillside Drive distant 47.44 feet northeasterly from the last named point at 448.44 feet;

At the intersection of the southwesterly line of Hillside Drive and the northwesterly line of Gravina Drive establish the grade at 452.46 feet; at a point on the southwesterly line of Hillside Drive distant 53.11 feet southeasterly from the intersection of the southwesterly line of Hillside Drive and the northwesterly line of Gravina Drive at 457.60 feet; at the intersection of the southwesterly line of Hillside Drive and the southeasterly line of Gravina Drive at 462.25 feet;

At a point on the southerly line of Hillside Drive distant 237.85 feet southwesterly from the intersection of the southwesterly line of Hillside Drive and the southeasterly line of Gravina Drive at 468.11 feet;

At the intersection of the southwesterly line of Hillside Drive and the southerly line of La Jolla Hills No. 2, according to Amended Map thereof, No. 1713, filed in the office of the County Recorder of the County of San Diego, California, at 471.00 feet; Section 2. And the grade of said street between the point hereinbefore mentioned

shall have a uniform ascent and descent; all of said grade elevations to be above the datum line of levels as fixed by Ordinance No. 3950 of the Ordinances of said City. Section 3. This Ordinance to take offect and be in force immediately upon its passage and approval. Passed and adopted by the Common Council of the City of San Diego, California, this 4th day of April, 1927, by the following vote, to-wit: AYES-Councilmen Bruschi, Heilbron, Held, Maire and Stewart NOES-None ABSENT-None and signed in open session thereof by the President of said Common Council, this 4th day of April, 1927. JOHN L. BACON President of the Common Council of the City of San Diego, California. I HEREBY CERTIFY that the foregoing ordinance was by a two-thirds vote of all the members of the said Common Council, present, put on its final passage at its first reading, this 4th day of April, .1927. ALLEN H. WRIGHT City Clerk of the City of San Diego, California, and Ex-Officio (SEAL) Clerk of the Common Council of the said City of San Diego. By FRED W. SICK De put y. I HEREBY APPROVE the foregoing ordinance this 4th day of April, 1927. JOHN L. BACON Mayor of the City of San Diego, California. (SEAL). Attest: ALLEN H. WRIGHT City Clerk of the City of San Diego, California. By FRED W. SICK Deputy.

ORDINANCE NO. 11006 AN ORDINANCE ESTABLISHING THE GRADE OF THE ALLEY IN BLOCK 198, UNIVERSITY HEIGHTS, IN THE CITY OF SAN DIEGO, CALIFORNIA, BETWEEN THE NORTHERLY LINE OF UNIVERSITY AVENUE AND THE SOUTHERLY LINE OF LINCOLN AVENUE.

BE IT ORDAINED by the Common Council of the City of San Diego, California, as follows: Section 1. That the grade of the alley in Block 198, University Heights, in the City of San Diego, California, between the northerly line of University Avenue and the southerly line of Lincoln Avenue, be, and the same is hereby established as follows: At the intersection of the easterly line of said alley with the northerly line of

STORES .

University Avenue, establish the grade at 290.75 feet.

At a point on the easterly line of said alley distant 20 feet northerly from the northerly line of University Avenue, establish the grade at 291.50 feet; at a point on the easterly line of said alley distant 20 feet northerly from the last named point, at 291.90 feet; at a point on the easterly line of said alley distant 340 feet northerly from the last named point, at 294.50 feet; at a point on the easterly line of said alley distant 140 feet northerly from the last named point, at 296.10 feet; at a point on the easterly line of said alley distant 20 feet northerly from the last named point, at 296.00 feet; at a point on the easterly line of said alley distant 20 feet northerly from the last named point, at 295.40 feet; at a point on the easterly line of said alley distant 20 feet northerly from the last named point, at 294.30 feet.

At the intersection of the easterly line of said alley with the southerly line of Lincoln Avenue, establish the grade at 292.60 feet; at the intersection of the westerly line of said alley with the northerly line or University Avenue establish the grade at 289.75 feet.

At a point on the westerly line of said alley distant 20 feet northerly from the northerly line of University Avenue, establish the grade at 291.20 feet; at a point on the westerly line of said alley distant 20 feet northerly from the last named point, at 291.60 feet; at a point on the westerly line of said alley distant 340 feet northerly fron the last named point, at 294.20 feet; at a point on the westerly line of said alley distant 140 feet northerly from the last named point, at 295.80 feet; at a point on the westerly line of said alley distant 20 feet northerly from the last named point, at 295.70 feet; at a point on the westerly line of said alley distant 20 feet northerly from the last named point, at 295.10 feet; at a point on the westerly line of said alley distant 20 feet northerly from the last named point, at 294.00 feet.

At the intersection of the westerly line of said alley with the southerly line of Lincoln Avenue, establish the grade at 292.30 feet.

Section 2. And the grades of said alley between the points hereinbefore mentioned shall have a uniform ascent and descent; all of said grade elevations to be above the datum line of levels as fixed by Ordinance No. 3950 of the Ordinances of said City.

Section 3. This Ordinance shall take effect and be in force immediately upon its passage and approval.

Passed and adopted by the Common Council of the City of San Diego, California, this 4th day of April, 1927, by the following vote, to-wit: AYES-Councilmen Bruschi, Heilbron, Held, Maire and Stewart

NOES-None

ABSENT-None

(SEAL)

and signed in open session thereof by the President of said Common Council, this 4th day of April, 1927.

JOHN L. BACON

President of the Common Council of the City of San Diego, California I HEREBY CERTIFY that the foregoing ordinance was by a two-thirds vote of all the members of the said Common Council, present, put on its final passage at its first reading, this 4th day of April, 1927.

ALLEN H. WRIGHT

City Clerk of the City of San Diego, California, and Ex-Officio Clerk of the Common Council of the said City of San Diego.

> By FRED W. SICK Deput y.

I HEREBY APPROVE the foregoing ordinance this 4th day of April, 1927.

JOHN L. BACON

Mayor of the City of San Diego, California.

(SEAL) Attest: ALLEN H. WRIGHT

City Clerk of the City of San Diego, California. By FRED W. SICK

Deputy.

ORDINANCE NO. 11007

AN ORDINANCE AUTHORIZING THE PURCHASE IN THE OPEN MARKER, WITHOUT ADVERTISING FOR BIDS OF ONE FORD TRUCK, AND APPROPRIATING THE SUM OF \$527.20 FROM THE PLAYGROUND DEPARTMENT FUND IN PAYMENT THEREOF.

BE IT ORDAINED By the Common Council of the City of San Diego, as follows:

Section 1. That the Superintendent of the Burchasing Department of The City of San Diego be, and he is hereby authorized and directed to purchase in the open market, with out advertising for bids, one Ford truck, for the use of the Playground Department of said City.

Section 2. That the sum of five hundred twenty-seven and 20/100 dollars(\$527.20), or so much thereof as may be necessary, be, and the same is hereby set aside and appropriated out of Item M-92, Playgound Department Fund, as provided by Ordinance No. 10781 of the Ordinances of said City, for the purpose only and exclusively of purchasing the truck above described.

Section 3. This ordinance shall take effect and be in force on the thirty-first day from and after its passage and approval.

AUDITOR'S CERTIFICATE. I HEREBY CERTIFY that the appropriation made, ar indebtedness incurred, by reason of the provisions of the annexed ordinance, can be made of incurred without the violation of any of the provisions of the Charger of the City of San Diego, California. Dated 4-4-1927.

> H. L. MOODY Auditor of the City of San Diego, California.

330Passed and adopted by the Common Council of the City of San Diego, California, this 4th day of April, 1927, by the following vote, to-wit: AYES-Councilmen Bruschi, Heilbron, Held, Maire and Stewart NOES-None ABSENT-None and signed in open session thereof by the President of said Common Council, this 4th day of April, 1927. JOHN L. BACON President of the Common Council of the City of San Diego, California. I HEREBY CERTIFY that the foregoing ordinance was by a two-thirds vote of all the members of the said Common Council, present, put on its final passage at its first reading, this 4th day of April, 1927. ALLEN H. WRIGHT City Clerk of the City of San Diego, California, and Ex-Officio . Clerk of the Common Council of the said City of San Diego. (SEAL) By FRED W. SICK Deput y. I HEREBY APPROVE the foregoing ordinance this 4th day of April, 1927. JOHN L. BACON Mayor of the City of San Diego, California. (SEAL) Attest: ALLEN H. WRIGHT City Clerk of the City of San Diego, California. By FRED W. SICK Deputy. I HEREBY CERTIFY that the above and foregoing is a full, true and correct copy of Ordinances Nos. 10996, 10997, 10998, 10999, 11000, 11001, 11002, 11003, 11004, 11005, 11006, 11007, of the Ordinances of the City of San Diego, California, as adopted by the Common Council of said City on the 4th day of April, 1927, and approved by the Mayor of said City on the 4th day of April, 1927. ALLEN HI WRIGHT City Clerk of the City of San Diego, California. Madstrom Deputy. By ma. 34. O R D I N A'N C E NO. 11008 AN ORDINANCE ESTABLISHING THE GRADE OF THE ALLEY IN BLOCK 247, UNIVERSITY HEIGHTS, IN THE CITY OF SAN DIEGO, CALIFORNIA, BETWEEN THE NORTHERLY LINE OF MYRTLE AVENUE AND THE SOUTHERLY LINE OF CYPRESS AVENUE. BE IT ORDAINED by the Common Council of the City of San Diego, California, as follows: Section 1. That the grade of the alley in Block 247, University Heights in the City of San Diego, California, between the northerly line of Myrtle Avenue and the southerly line of Cypress Avenue, be and the same is hereby established as follows: At the intersection of the easterly line of said alley with the northerly line of Myrtle Avenue, establish the grade at 301.25 feet. At a point on the easterly line of said alley distant 20 feet northerly from the northerly line of Myrtle Avenue, establish the grade at 301.70 feet; at a point on the easterly line of said alley distant 20 feet northerly from the last named point, at 302.10 feet; at a point on the easterly line of said alley distant 20 feet northerly from the last named point, at 302.30 feet; at a point on the easterly line of said alley distant 470 feet northerly from the last named point, at 305.80 feet; at a point on the easterly line of said alley distant 70 feet northerly from the last named point, at 305.30 feet; at a point on the easterly line of said alley distant 20 feet northerly from the last named point, at 305.10 feet; at a point on the easterly line of said alley distant 20 feet northerly from the last named point, at 304.50 feet; at a point on the easterly line of said alley distant 20 feet northerly from the last named point, at 303.40 feet; at a point on the easterly line of said alley distant 20 feet northerly from the last named point, at 301.70 feet. At the intersection of the easterly line of said alley with the southerly line of Cypress Avenue, establish the grade at 299.85 feet. At the intersection of the westerly line of said alley with the northerly line of Myrtle Avenue establish the grade at 300.85 feet. At a point on the westerly line of said alley distant 20 feet northerly from the

mortherly line of Myrtle Avenue, establish the grade at 201.50 feet; at a point on the westerly line of said alley distant 20 feet northerly from the last named point, at 301.90 feet;

at a point on the westerly line of said alley distant 20 feet northerly from the last named point, at 302.10 feet; at a point on the westerly line of said alley distant 470 feet northerly from the last named point, at 305.40 feet; at a point on the westerly line of said alley distant 70 feet northerly from the last named point, at 305.10 feet; at a point on the westerly line of said alley distant 20 feet northerly from the last named point, at 304.90 feet; at a point on the westerly line of said alley distant 20 feet northerly from the last named point, at 304.40 feet; at a point on the westerly line of said alley distant 20 feet nor therly from the last named point, at 303.40 feet; at a point on the westerly line of said alley distant 20 feet northerly from the last named point, at 301.70 feet. At the intersection of the westerly line of said alley with the southerly line of

Cypress Avenue, establish the grade at 299.75 feet.

Section 2. And the grades of said alley between the points hereinbefore mentioned shall have a uniform ascent and descent; all of said grade elevations to be above the datum line of levels as fixed by Ordinance No. 3950 of the Ordinances of said City.

Section 3. This Ordinance shall take effect and be in force immediately upon its passage and approval.

Passed and adopted by the Common Council of the City of San Diego, California, this llth day of April, 1927, by the following vote, to-wit: AYES-Councilmen Bruschi, Heilbron, Held, Maire and Stewart

NOES-None

ABSENT-None

and signed in open session thereof by the President of said Common Council, this 11th day of April, 1927.

JOHN L. BACON President of the Common Council of the City of San Diego, California. I HEREBY CERTIFY that the foregoing ordinance was by a two-thirds vote of all the members of the said Common Council, present, put on its final passage at its first reading, this llth day of April, 1927.

ALLEN H. WRIGHT.

(SEAL)

City Clerk of the City of San Diego, California, and Ex-Officio Clerk of the Common Council of the said City of San Diego. By FRED W. SICK

Deputy.

33-

I HEREBY APPROVE the foregoing ordinance this llth day of April, 1927. JOHN L. BACON AL) Attest: Mayor of the City of San Diego, California.

(SEAL) Attest: ALLEN H. WRIGHT

City Clerk of the City of San Diego, California.

By FRED W. SICK Deputy.

ORDINANCE NO. 11009

AN ORDINANCE PROVIDING FOR THE EXECUTION OF A CONTRACT BETWEEN THE CITY OF SAN DIEGO AND THE SAN DIEGUITO WATER COMPANY, RATIFYING AND CONFIRMING AND APPROVING THE AGREEMENT OF LEASE AND OPTION TO FURCHASE ENTERED INTO BETWEEN SAID CITY AND SAID WATER COMPANY OCTOBER 5, 1925, AND AUTHORIZING A MAJORITY OF THE COUNCIL OF SAID CITY TO EXECUTE SAID CONTRACT OF RATIFICATION, APPROVAL AND CON-FIRMATION.

BE IT ORDAINED by the Common Council of The City of San Diego, as follows:

Section 1. That the City of San Diego make and enter into a contract with San Dieguito Water Company substantially in the form as set forth in the proposed form of contract on file in the office of the Clerk of said City, being Document No. 205107, ratifying, approving, and confirming that certain written Agréement of Lease and Option to Purchase heretofore, to-wit, on the 5th day of October, 1925, executed by the City of San Diego and said San Dieguito Water Company, which agreement is on file in the office of the Clerk of said City, being Document No. 177947; and

BE IT FURTHER ORDAINED, that a majority of the City Council of said City be, and they are hereby authorized and directed to execute said contract, substantially in the form as set for th in said Document No. 205107 on file in the office of the City Clerk as aforesaid, in the name of and as the act and deed of the City of San Diego; and the City Clerk of said City is hereby authorized and directed to attest the execution of said contract so to be executed as aforesaid, and to affix thereto the seal of said City.

Section 2. That the City Clerk of said City be and he is hereby authorized and directed to cause this ordinance to be published once in the official newspaper of said City, to-wit, The Evening Tribune.

Section 3. This ordinance shall take effect and be in force on the thirty-first day from and after its passage and approval.

BUDITORISCERTIFICATE.the HEREBY CERTIFY that heigpropriation made, loroindebtedness incurred, by reason of the provisions of the annexed ordinance, canbbe made or incurred with out the violation of any of the provisions of the Charter of the City of San Diego, California. Dated 4-13-1927

H. L. MOODY

Auditor of the City of San Diego, California. Passed and adopted by the Common Council of the City of San Diego, California, this 13th day of April, 1927, by the following vote, to-wit: AYES-Councilment Bruschi, Held, Maire and Stewart NOES-None ABSENT-Councilman Heilbron

and signed in open session thereof by the President of said Common Council, this 13th day of April, 1927.

L. C. MAIRE

President pro tempore of the Common Council of the City of San Diego, California.

I HEREBY CERTIFY that the foregoing ordinance was by a two-thirds vote of all the members of the said Common Council, present, put on its final passage at its first reading, this 13th day of April, 1927.

ALLEN H. WRIGHT

(SEAL)

City Clerk of the City of San Diego, California, and Ex-Officio Clerk of the Common Council of the said City of San Diego.

By FRED W. SICK Deputy. I HEREBY APPROVE the foregoing ordinance this 13th day of April, 1927. L. C. MAIRE (SEAL) Attest: Mayor pro tempore of the City of San Diego, California. ALLEN H. WRIGHT City Clerk of the City of San Diego, California. By FRED W. SICK Deputy.

I HEREBY CERTIFY that the above and foregoing is a full, true and correct copy of Ordinance No. 11008, of the Ordinances of the City of San Diego, California, as adopted by the Common Council of said City on the 11th day of April, 1927 and approved by the Mayor on the 11th day of April, 1927; and of Ordinance No. 11009 of the Ordinances of the City of San Diego, California, as adopted by the Common Council of said City on the 13th day of April, 1927, and approved by the Mayor on the 13th day of April, 1927.

> ALLEN H. WRIGHT City Clerk of the City of San Diego, California.

O R D I N A N C E NO. 11010 AN ORDINANCE ESTABLISHING THE GRADES OF THE FOLLOWING STREETS, IN THE CITY OF SAN DIEGO, CALIFORNIA. 1. RENO STREET BETWEEN THE SOUTHERLY LINE OF UNIVERSITY AVENUE AND ITS TERMINATION IN ESTRELLA AVENUE. 2. ESTRELLA AVENUE BETWEEN THE SOUTHERLY LINE OF UNIVERSITY AVENUE AND ITS TERMINATION IN RENO STREET.

BE IT ORDAINED by the Common Council, of the City of San Diego, California, as follows: Section 1. That the grade of Reno Street, in the City of San Diego, California, between the southerly line of University Avenue and its termination in Estrella Avenue, be, and the same is hereby established as follows:

At the intersection of the easterly line of Reno Street with the southerly line of University Avenue, establish the grade at 342.79 feet.

At a point on the easterly line of Reno Street distant 29 feet southerly from the intersection of the easterly line of said Reno Street with the southerly line of University Avenue, establish the grade at 344.00 feet.

At a point on the northerly line of Reno Street distant 305.34 feet easterly from the last named point, establish the grade at 345.40 feet; at a point on the northerly line of Reno Street distant 200 feet easterly from the last named point, at 344.80 feet; at a point on the northerly line of Reno Street distant 80 feet easterly from the last named point, at 343.60 feet; at a point on the northerly line of Reno Street distant 40 feet easterly from the last named point, at 342.60 feet; at a point on the northerly line of Reno Street distant 20 feet easterly from the last named point, at 342.00 feet; at a point on the northerly line of Reno Street distant 20 feet easterly from the last named point, at 340.80 feet; at a point on the northerly line of Reno Street distant 14.10 feet easterly from the last named point, at 339.40 feet; at a point on the northerly line of Reno Street distant 14.10 feet easterly from the last named point, at 337.40 feet; at a point on the northerly line of Reno Street distant 2.46 feet easterly from the last named point, said point being the intersection of the said northerly line of Reno Street with the northwesterly prolongation of the lot line between lots 132 and 133 of Block 2, Resubdivision of Blocks 1 to 12, inclusive of Faimount Addition, according to Map No. 1035 on file in the office of the County Recorder of San Diego County, California, establish the grade at 337.10 feet.

At the intersection of the westerly line of Reno Street with the southerly line of University Avenue establish the grade at 341.70 feet.

At a point on the westerly line of said Reno Street distant 73.70 feet easterly from the intersection of the said westerly line of Reno Street with the southerly line of University Avenue, establish the grade at 343.50 feet.

At a point on the southerly line of Reno Street distant 322.92 feet easterly from the last named point, at 344.40 feet; at a point on the southerly line of Reno Street distant 200 feet easterly from the last named point, at 343.80 feet; at a point on the southerly line of Reno Street distant 120 feet easterly from the last named point, at 342.00 feet; at a point on the southerly line of Reno Street distant 100 feet easterly from the last named point, at 339.00 feet; at a point on the easterly line of Reno Street distant 47.14 feet northeasterly from the last named point, said point being at the intersection of the said easterly line of Reno Street with the lot line between lot 132 and 133 of Block 2, of said Resubdivision of Blocks 1 to 12 inclusive, of Fairmount Addition, establish the grade at 336.90 feet.

Section 2. That the grade of Estrella Avenue, in the City of San Diego, California, between the southerly line of University Avenue and its termination in Reno Street, be, and the same is hereby established as follows:

At the intersection of the westerly line of Estrella Avenue with the southerly line of University Avenue, establish the grade at 326.00 feet.

At a point on the westerly line of said Estrella Avenue distant 27.43 feet southerly from the southerly line of University Avenue, establish the grade at 327.30 feet; at a point on the westerly line of Estrella Avenue distant 20 feet southerly from the last named point, at 328.10 feet; at a point on the westerly line of Estrella Avenue distant 20 feet southerly from the last named point, at 328.60 feet; at a point on the westerly line of Estrella Avenue distant 20 feet southerly from the last named point, at 329.00 feet; at a point on the westerly line of Estrella Avenue distant 100 feet southerly from the last named point, at 330.30 feet; at a point on the westerly line of Estrella Avenue distant 75 feet southerly from the Last named point, at 331.80 feet; at a point on the westerly line of Estrella Avenue distant 82.70 feet southerly from the last named point, at 335.80 feet; at a point on the westerly line of Estrella Avenue distant 11.64 feet southerly from the last named point said point being the intersection of the said westerly line of Estrella Avenue with the northwesterly prolongation of the lot line between lots 132 and 133, of Block 2 of Resubdivision of Blocks 1 to 12 inclusive of Fairmount Addition, according to map No. 1035 on file in the office of the County Recorder of San Diego County, California, establish the grade at 337.10 feet.

At the intersection of the easterly line of Estrella Avenue with the southerly line of University Avenue, establish the grade at 324.70 feet.

At a point on the easterly line of Estrella Avenue distant 26.08 feet southerly from the southerly line of University Avenue, establish the grade at 326.40 feet; at a point on the easterly line of Estrella Avenue distant 20 feet southerly from the last named point, at 327.40 feet; at a point on the easterly line of Estrella Avenue distant 20 feet southerly from the last named point, at 328.00 feet; at a point on the easterly line of Estrella Avenue distant 20 feet southerly from the last named point, at 328.40 feet; at a point on the easterly line of Estrella Avenue distant 95 feet southerly from the last named point, at 329.60 feet; at a point on the easterly line of Estrella Avenue distant 75 feet southerly from the last named point, at 331.20 feet; at a point on the easterly line of Estrella Avenue distant 72.62 feet southerly from the last named point, at 334.60 feet; at a point on the easterly line of Estrella Avenue distant 50.24 feet southerly from the last named point, said point being at the intersection of the said easterly line of Estrella Avenue with the lot line between lots 132 and 133 of Block 2 of Resubdivision of Blocks 1 to 12 inclusive of Fairmount Addition, establish the grade at 336.90 feet.

Section 3. And the grades of said streets between the points hereinbefore mentioned shall have a uniform ascent and descent; all of said grade elevations to be above the datum line of levels as fixed by Ordinance No, 3950 of the Ordinances of said City.

Section 4. This Ordinance shall take effect and be in force immediately upon its passage and approval.

Passed and adopted by the Common Council of the City of Sah Diego, California, this 18th day of April, 1927, by the following vote, to-wit:

AYES-Councilmen Bruschi, Heilbron, Held, Maire and Stewart

NOES-None

ABSENT-None

and signed in open session thereof by the President of said Common Council, this 18th day of April, 1927.

JOHN L. BACON President of the Common Council of the City of San Diego, Californial I HEREBY CERTIFY that the foregoing ordinance was by a two-thirds vote of all the members of the said Common Council, present, put on its final passage at its first reading, this 18th day of April, 1927.

ALLEN H. WRIGHT City Clerk of the City of San Diego, California, and Ex-Officio Clerk of the Common Council of the said City of San Dieg. By FRED W. SICK

Deputy. I HEREBY APPROVE the foregoing ordinance this 18th day of April, 1927. JOHN L. BACON (SEAL) Attest: Mayor of the City of San Diego, California. ALLEN H. WRIGHT

City Clerk of the City of San Diego, California.

Deputy.

By FRED W. SICK

I HEREBY CERFIFY that the above and foregoing is a full, true and correct copy of Ordinance No. 11010, of the Ordinances of the City of San Diego, California, as adopted by the Common Council of said City on the 18th day of April, 1927, and approved by the Mayor on the 18th day of April, 1927.

ALLEN H. WRIGHT

City Clerk of the City of San Diego, California. By Juquel m. Madetrom Deputy. By main. St.

O R D I N A N C E NO. 11011 AN ORDINANCE APROPRIATING THE SUM OF \$500.00 FROM THE RESERVE FUND OF THE CITY OF SAN DIEGO, FOR THE PURPOSE OF REPLACING THE POWER LINE AT THE MISSION VALLEY PUMPING, PLANT.

WHEREAS, the power line at the Mission Valley Pumping Plant was destroyed by the recent storms: and

WHEREAS, before the Mission Valley Pumping Plant can be placed in operation, a new power line must be installed; and

WHEREAS, the public interest and necessity require the immediate operation of said Mission Valley Pumping Plant in order to furnish a supply of water to The City of San Diego and the inhabitants thereof, NOW, THEREFORE,

BE IT ORDAINED By the Common Council of The City of San Diego, as follows:

Section 1. That the sum of five hundred dollars (\$500.00), or so much thereof as may be necessary, be, and the same is hereby set aside and appropriated out of the Reserve Fund of The City of San Diego, for the purpose only and exclusively of installing a new power line at the Mission Valley Pumping Plant.

Section 2. This is an ordinance for the immediate preservation of the public peace, health and safety, and one of urgency; and shall take effect and be in force from and after its passage and approval.

AUDITOR'S CERTIFICATE. I HEREBY CERTIFY that the appropriation made, or indebtedness incurred, by reason of the provisions of the annexed ordinance, can be made or incurred without the violation of any of the provisions of the Charter of the City of San Diego, California.

Dated 4-4-1927.

(SEAL)

H. L. MOODY

Auditor of the City of San Diego, California. Passed and adopted by the Common Council of the City of San Diego, California, this 4th day of April, 1927, by the following vote, to-wit: AYES-Councilmen Bruschi, Heilbron, Held, Maire and Stewart NOES-None

ABSENT-None

and signed in open session thereof by the President of said Common Council, this 4th day of April, 1927.

JOHN L. BACON

President of the Common Council of the City of San Diego, California. I HEREBY CERTIFY that the foregoing ordinance was by a two-thirds vote of all the members of the said Common Council, present, put on its final passage at its first readi this 4th day of April, 1927. ALLEN H. WRIGHT City Clerk of the City of San Diego, California, and Ex-Officio (SEAL) Clerk of the Common Council of the said City of San Diego. By FRED W. SICK Deputy. I HEREBY CERTIFY, that the above and foregoing bill was by me presented to the Mayor of the City of San Diego, California, for his approval on the 6th day of April, 1927, and that he did not return it with his disapproval at any time within ten (10) days after having received it as aforesaid. ALLEN H. WRIGHT City Clerk of the City of San Diego, California. (SEAL) By FRED W. SICK, Deputy. O R D I N A N C E NO. 11012 AN ORDINANCE ACCEPTING THE TERMS, PROVISIONS AND CONDITIONS OF AN ORDINANCE ADOPTED BY THE BOARD OF SUPERVISORS OF THE COUNTY OF SAN DIEGO ON THE 4th DAY OF APRIL, 1927, ENTITLED "AN ORDINANCE PROVIDING FOR THE JOINT CONSTRUCTION, ERECTION AND OWNERSHIP OF A BUILDING BY THE COUNTY OF SAN DIEGO AND THE CITY OF SAN DIEGO FOR COUNTY AND MUNICIPAL PURPOSES", AS AMENDED. Section 1. Be it ordained by the Common Council of the City of San Diego that an ordinance, passed and adopted by the Board of Supervisors on the 4th day of April, 1927, .

amending an ordinance entitled, "An ordinance providing for the joint construction, erection and ownership of a building by the County of San Diego and the City of San Diego for County and Municipal purposes" as amended, providing for the filling of vacancies upon the Commission created under the terms of said ordinance, is hereby adopted, ratified and approved, and the provisions thereof are hereby adopted and approved. Passed and adopted by the Common Council of the City of San Diego, California, this 4th day of April, 1927, by the following vote, to-wit: AYES-Councilmen Bruschi, Heilbron, Held, Maire and Stewart. NOES-None ABSENT-None and signed in open session thereof by the President of said Common Council, this 4th day of April, 1927. JOHN L. BAC ON President of the Common Council of the City of San Diego, California. I HEREBY CERTIFY that the foregoing ordinance was by a two-thirds vote of all the members of the said Common Council, present, put on its final passage at its first reading, this 4th day of April, 1927. ALLEN H. WRIGHT City Clerk of the City of San Diego, California, and Ex-Officio (SEAL) Clerk of the Common Council of the said City of San Diego. By FRED W. SICK, Deputy. I HEREBY CERFIFY, that the above and foregoing bill was by me presented to the Mayor of the City of San Diego, California, for his approval on the 6th day of April, 1927, and that he did not return it with his disapproval at any time within ten (10) days after having received it as aforesaid. ALLEN H. WRIGHT City Clerk of the City of San Diego, California. (SEAL) By FRED W. SICK, Deputy. ORDINANCE NO. 11013 AN ORDINANCE APPROPRIATING THE SUM OF \$5000.00 FROM THE RESERVE FUND OF THE CITY OF SAN DIEGO, FOR THE PURCHASE OF CERTAIN LANDS ALONG THE SAN DIEGUITO RIVER. WHEREAS, it appearing to this Common Council of The City of San Diego that the public interest, convenience and necessity of The City of San Diego demand certain additional water development immediately in order to protect the public health and safety of The City of San Diego and the inhabit ants thereof, and that said public interest, convenience and necessity will be subserved by the purchase of certain lands along the San Dieguito River, in the County of San Diego, State of California, NOW, THEREFORE, BE IT ORDAINED By the Common Council of The City of San Diego, as follows: Sections 1. That the sum of five thousand dollars (\$5000.00) be, and the same is hereby set aside and appropriated out of the Reserve Fund of The City of San Diego, for the purpose only and exclusively of purchasing the southeast quarter of Section 22, Township 12 South, Range 2 East, S.B.M., from E. V. Bortscherer, an option to purchase said property having been heretofore obtained. Section 2. This is an ordinance for the immediate preservation of the public peace, health and safety, and one of urgency, and shall take effect and be in force from and after its passage and approval. AUDITOR'S CERTIFICATE. I Hereby Certify that the appropriation made, or indebtedness incurred, vby reasone of the provisions of the annexed ordinance, Coantbe madehor Cincurre Cawith Dut the violation of any of the provisions of the Charter of The City of San Diego, California. Dated Apr'1 4 1927. H. L. MOODY Auditor of the City of San Diego, California. By C. K. SFOUR, Chief Deputy. Passed and adopted by the Common Council of the City of San Diego, California, this 4th day of April, 1927, by the following vote, to-wit: AYES-Councilmen Bruschi, Heilbron, Held, Maire and Stewart NOES-None ABSEM -None and signed in open session thereof by the President of said Common Council, this 4th day of April, 1927. JOHN L. BACON President of the Common Council of the City of San Diego, California. I HEREBY CERTIFY that the foregoing ordinance was by a two-thirds vote of all the members of the said Common Council, present, put on its final passage at its first reading, this 4th day of April, 1927. ALLEN H. WRIGHT City Clerk of the City of San Diego, California, and Ex-Officio (SEAL) Clerk of the Common Council of the said City of San Diego. By FRED W. SICK Deputy. I HEREBY CERTIFY, that the above and foregoing bill was by me presented to the Mayor of the City of San Diego, California, for his approval on the 6th day of April, 1927, and that he did not return it with his disapproval at any time within ten (10) days after having received it as aforesaid. ALLEN H. WRIGHT (SEAL) City Clerk of the City of San Diego, California. By FRED W. SICK Deputy. I HEREBY CERTIFY that the above and foregoing is a full, true and correct copy of Ordinances Nos. 11011, 11012, 11013, of the Ordinances of the City of San Diego, California as adopted by the Common Council of said City on the 4th day of April, 1927 and returned to the Office of the City Clerk without the signature of the Mayor of said City. ALLEN H, WRIGHT City Clerk of the City of San Diego, California. mar. st.

334

ŵ,

ORDINANCE NO. 11014 AN ORDINANCE APPROPRIATING THE SUM OF \$1600.00 FROM THE WATER DEPRECIATION FUND FOR THE PURPOSE OF RE-PLACING DEPRECIATED MAINS OR SERVICES ON CERTAIN STREET S.

BE IT ORDAINED, By the Common Council of The City of San Diego, as follows: Section 1. That the sum of Five hundred Twenty-five Dollars (\$525.00), or so much thereof as may be necessary, be, and the same is hereby set aside and appropriated out of the Water Depreciation Fund for the purpose of replacing depreciated water mains in GIRARD STREET, from Silverado to Torrey Road. Section 2. That the sum of Three Hundred Dollars (\$300.00), or so much thereof as may

be necessary, be, and the same is hereby set aside and appropriated out of the Water Depre-ciation Fund for the purpose of replacing depreciated water mains in ALLEY IN BLOCK 46, CITY HEIGHTS.

Section 3. That the sum of Four Hundred Seventy-five Dollars (\$475.00), or so much thereof as mayybe necessary, be; and the same is hereby set aside and appropriated out of the Water Depreciation Fund for the purpose of replacing depreciated water, mains in REDWOOD STREET, COLUMBIA STREET and UNION STREET.

Section 4. That the sum of Three Hundred Dollars (\$300.00), or so much thereof as may be necessary, be, and the same is hereby set aside and appropriated out of the Water Depreciation Fund for the purpose of replacing depreciated water services in the ALTEY IN BLOCKE73, CITY HEIGHTS.

Section 5. This ordinance shall take effect and be in force on the thirty-first day from and after its passage and approval.

AUDITOR'S CERTIFICATE. I Hereby Certify that the appropriation made, or indebtedness incurred, by reason of the provisions of the annexed ordinance, can be made or incurred without the violation of any of the provisions of the Charter of the City of San Diego, California. Dated 4-9-1927.

H. L. MOODY Auditor of the City of San Diego, California. Passed and adopted by the Common Council of the City of San Diego, California, this llth day of April, 1927, by the following vote, to-wit: AYES-Councilmen Bruschi, Heilbron, Held, Maire and Stewart NOES-None ABSENT-None

and signed in open session thereof by the President of said Common Council, this 11th day of April. 1927.

JOHN L. BACON

President of the Common Council of the City of San Diego, California. I HEREBY CERTIFY that the foregoing ordinance was by a two-thirds vote of all the members of the said Common Council, present, put on its final passage at its first reading, this 11th day of April, 1927.

ALLEN H. WRIGHT-

City Clerk of the City of San Diego, California, and Ex-Officio Clerk of the Common Council of the said City of San Diego. By FRED W. SICK

335

Deputy. I HEREBY APPROVE THE foregoing ordinance this 19th day of April, 1927. JOHN L. BACON (SEAL) Attest:

Mayor of the City of San Diego, California.

ALLEN H. WRIGHT City Clerk of the City of San Diego, California. By FRED W. SICK

Deputy.

O R D I N A N C E NO. 11015

AN ORDINANCE AUTHORIZING THE SUPERINTENDENT OF THE PURCHASING DEPARTMENT OF THE CITY OF SAN DIEGO TO CONTRACT IN THE OPEN MARKET WITHOUT ADVERTISING FOR BIDS, FOR THE REMOVAL OF TWO FILTER UNITS FROM EAST SAN DIEGO TO THE LOWER OF AY FILTER PLANT.

BE IT ORDAINED By the Common Council of The City of San Diego, as follows: Section 1. That the Superintendent of the Purchasing Department of The City of San Diego be, and he is hereby authorized and directed to contract in the open market, without advertising for bids, with the California Jewel Filter Company, for the removal of two filter units from their present location at East San Diego to the Lower Otay Filter Plant; said contract to cover the removal and installation, together with all necessary changes in equipment now installed at the Lower Otay Plant. That said work shall be paid for out of funds heretofore set aside and appropriated by Ordinance No. 10985.

Section 2. This ordinance shall take effect and be in force on the thirty-first day from and after its passage and approval.

AUDITOR'S CERTIFICATE. I Hereby Certify that the appropriation made, or indebtedness incurred, by reason of the provisions of the annexed ordinance, can be made or incurred without the violation of any of the privisions of the Charter of the City of San Diego, California. Dated 4-9 1927.

H. L. MOODY

Auditor of the City of San Diego, California.

Passed and adopted by the Common Council of the City of San Diego, California, this llth day of April, 1927, by the following vote, to-wit:

AYES-Councilmen Bruschi, Heilbron, Held, Maire and Stewart

NOES-None

(SEAL)

(SEAL)

ABSENT-None

and signed in open session thereof by the President of said Common Council, this 11th day of April. 1927.

JOHN L. BACON

President of the Common Council of the City of San Diego, California. I HEREBY CERTIFY that the foregoing ordinance was by a two-thirds vote of all the members of the said Common Council, present, put on its final passage at its first reading, this 11th day of April, 1927.

> ALLEN H. WRIGHT City Olerk of The City of San Diego, California, and Ex-Officio Clerk of the Common Council of the said City of San Diego.

By FRED W. SICK

Deputy.

I HEREBY APPROVE the foregoing ordinance this 19th day of April, 1927. JOHN L. BACON Mayor of the City of San Diego, California. (SEAL) Attest: ALLEN H. WRIGHT City Clerk of the City of San Diego. California. By FRED W. SICK Deputy. O R D I N A N C E NO. 11016 AN ORDINANCE APPROPRIATING THE SUM OF \$39.10 FROM THE GENERAL FUND FOR THE RELIEF AND BENEFIT OF ROBERT B. TURNER. BE IT ORDAINED By the Common Council of The City of San Diego, as follows: Section 1. That the sum of thirty-nine and 10/100 dollars (\$39.10) be, and the same is hereby appropriated out of the General Fund of The City of San Diego for the relief and benefit of Robert B. Turner. Section 2. That upon the filing with the City Auditor of a release and satisfaction in full of all claims for damages, executed by Robert B. Turner, which said release and satisfaction bears the approval of the City Attorney as to legal form, the City Auditor is hereby directed to draw his warrant in favor of the said Robert B. Turner in the said sum of thirty-nine and 10/100 dollars (\$39.10). Section 3. This ordinance shall take effect and be in force on the thirty-first day from and after its passage and approval. AUDITOR'S CERTIFICATE. I Hereby Certify that the appropriation made, or indebtedness incurred, by reason of the provisions of the annexed ordinance, can be made or incurred with out the violation of any of the provisions of the Charter of the City of San Diego, California. Dated April 11 1927. H. L. MOODY Auditor of the City of San Diego, California. By C. K. STOUT, Chief Deputy. Passed and adopted by the Common Council of the City of San Diego, California, this llth day of April, 1927, by the following vote, to-wit: AYES-Councilmen Bruschi, Heilbron, Held, Maire and Stewart. NOES-None ABSEMP-None and signed in open session thereof by the President of 'said Common Council, this 11th day of April, 1927. JOHN L. BACON President of the Common Council of the City of San Diego, California. I HEREBY CERTIFY that the foregoing ordinance was by a two-thirds vite of all the members of the said Common Council, present, put on its final passage at its first reading, this 11th day of April, 1927. ALLEN H. WRIGHT City Clerk of the City of San Diego, California, and Ex-Officio (SEAL) Clerk of the Common Council of the said City of San Diego. By FRED W. SICK Deputy. I HEREBY AEPROVE the foregoing ordinance this 19th day of April, 1927. JOHN L. BACON (SEAL) Attest: Mayor of the City of San Diego, California. ALLEN H. WRIGHT City Clerk of the City of San Diego, California. By FRED W. SICK Deputy. ORDINANCE NO. 11017 - AN ORDINANCE GRANTING AN EXTENSION OF THE WHARF FRANCHISE HELD BY THE CHAS. R. MCCORMICK LUMBER COMPANY OF DELAWARE, AS SUCCESSOR OF CHAS. R. MCCORMICK AND COMPANY, FOR A PERIOD OF TIME TO. EXPIRE AUGUST 1, 1936. WHEREAS, by Ordinance No. 4498, entitled: "An Ordinance granting to Chas. R. McCormick

r 1

Not a

and Company, a corporation, a franchise for the construction and maintenance of a wharf into the Bay of San Diego, and prescribing the terms of said grant", approved August 4, 1911, the said Company was granted the right to construct and maintain a wharf at a certain point de-

scribed in said ordinance and under the terms and conditions also contained in said ordinancle until the first day of August, 1925; and

WHEREAS, the Chas. R. McCormick Lumber Company of Deleware, a corporation, is the successor in interest of the said Chas. R. McCormick and Company, and has applied for an ex-tentsion of said wharf franchise up to the first day of August, 1936, and it appears to the Common Council that said application ought to be granted; NOW, THEREFORE,

BE IT ORDAINED By the Common Council of The City of San Diego, as follows:

Section 1. That the wharf franchise heretofore and by Ordinance No. 4498 granted to Chas. R. McCormick and Company, be, and the same is hereby extended to the first day of August, 1936, and that the Chas. R. McCormick Lumber Company of Delaware, as successor of the said Chas. R. McCormick and Company, be, and it hereby is, upon accepting the terms of said franchise, authorized and empowered to enjoy the privileges therein granted.

Section 2. That said franchise shall be upon the same terms and conditions as specified in the said Ordinance No. 4498, except as to rental therefor, which is hereby fixed at the sum of Fifty Dollars (\$50.00) per month, payable monthly in advance.

Section 3. That the Chas. R. McCormick Lumber Company of Delaware, file in the office of the City Clerk an acceptance of all the terms of said franchise as extended and modified herein.

Section 4. This ordinance shall take effect and be in force on the thirty-first day from and after its passage and approval.

Passed and adopted by the Common Council of the City of San Diego, California, this llth day of April, 1927, by the following vote, to-wit: AYES-Councilmen Bruschi, Held, Maire and Stewart

NOES-None

ABSENT-Councilman Heilbron

and signed in open session thereof by the President of said Common Council, this 11th day of April, 1927.

L. C. MAIRE

President pro tempore of the Common Council of The City of San Diego, California. I HEREBY CERTIFY that the foregoing ordinance was by a two-thirds vote of all the members of the said Common Council, present, put on its final passage at its first reading, this lith day of April, 1927. ALLEN H. WRIGHT

City Clerk of the City of San Diego, California, and Ex-Officio Clerk of the Common Council of the said City of San Diego. By FRED W. SICK

Deputy.

I HEREBY APPROVE the foregoing ordinance this 19th day of April, 1927. JOHN L. BACON AL) Attest: Mayor of the City of San Diego, California.

(SEAL) Attest: ALLEN H. WRIGHT

(SEAL)

City Clerk of the City of San Diego, California. By FRED W. SICK Deputy.

I HEREBY CERTIFY that the above and foregoing is a full, true and correct copy of Ordinances Nos. 11014, 11015, 11016, 11017, of the Ordinances of the City of San Diego, California, as adopted by the Common Council of said City on the 11th day of April, 1927, and approved by the Mayor of said City on the 19th day of April, 1927.

ALLEN H. WRIGHT

City Clerk of the City of San Diego, California.

By August M. Wadstrom Deputy. By man. M.

ORDINANCE AUTHORIZING THE SUPERIMTENDENT OF THE PURCHASING DEPARTMENT TO CONTRACT IN THE OPEN MARKET, WITHOUT ADVERTISING FOR BIDS, FOR THE CONSTRUCTION OF A SPUR TRACK FOR THE HARBOR DEPARTMENT, AND APPROPRIAT-ING THE SUM OF \$1200.00 IN PAYMENT THEREOF.

BE IT ORDAINED Bytthe Common Council of The City of San Diego, as follows:

Section 1. That the Superintendent of the Purchasing Department of The City of San Diego be, and he is hereby authorized and directed to contract in the open market, without advertising for bids, with the Atchison, Topeka & Santa Fe Railroad Company for the construction of a spur track to service the Harbor Shop and Store Yard of the Harbor Department of The City of San Diego.

Section 2. That the sum of twelve hundred dollars (\$1200.00), or so much thereof as may be necessary, be, and the same is hereby set aside and appropriated out of the San Diego Harbor Fund of The City of San Diego, as provided by Section 26 of Ordinance No. 10781 of the ordinances of said City, for the purpose only and exclusively of paying for the construction of the spur track above described.

Section 3. This ordinance shall take effect and be in force on the thirty-first day from and after its passage and approval.

AUDITOR'S CERTIFICATE. I Hereby Certify that the appropriation made, or indebtedness incurred, by reason of the provisions of the annexed ordinance, can be made or incurred without the violation of any of the provisions of the Charter of the City of San Diego, California. Dated April 18, 1927.

H. L. MOODX Auditor of the City of San Diego, California. By C. K. STOUN,

Chief Deputy. Passed and adopted by the Common Council of the City of San Diego, California, this 18th day of April, 1927, by the following vote, to-wit: AYES-Councilmen Bruschi, Heilbron, Held, Maire and Stewart NOES-None

ABSENT -None

and signed in open session there of by the President of said Common Council, this 18th day of April, 1927.

JOHN L. BACON

President of the Common Council of the City of San Diego, California. I HEREBY CERTIFY that the foregoing ordinance was by a two-thirds vote of all the ers of the said Common Council, present, put on its final passage at its first reading this 18th day of April, 1927. ALLEN H. WRIGHT City Clerk of the City of San Diego, California, and Ex-Officio (SEAL) Clerk of the Common Council of the said City of San Diego. By FRED W. SICK Deputy. I HEREBY APPROVE the foregoing ordinance this 18th day of April-1927. JOHN L. BACON (SEAL) Attest: Mayor of the City of San Diego, California. ALLEN H. WRIGHT City Clerk of the City of San Diego, California. By FRED W. SICK, Deputy. OR DINANCE NO. 11019 AN ORDINANCE INCORPORATING CERTAIN TERRITORY IN MARINE -VIEW, IN THE CITY OF SAN DIEGO, CALIFORNIA, INTO "A" ZONE, AS DEFINED BY ORDINANCE NO. 8924 OF THE ORDINANCES

OF SAID CITY AND AMENDMENTS THERETO.

FOR THAT WHEREAS, a petition has been filed with the Common Council of The City of San Diego, as contained in Document No. 200294, asking that certain territory in The City of San Diego be incorporated in A Zone, as such zone is defined in Ordinance No. 8924 of the ordinances of said City and amendments thereto; and

WHEREAS, pursuant to the terms of said ordinance said petition was referred to the City Planning Commission, which said Commission fixed and determined a time and place for hearing the said petition; and

WHEREAS, after due notice duly and regularly given, a hearing was duly held at said time and place, and all persons interested were given an opportunity to appear and be heard before said Planning Commission; and

WHEREAS, said Planning Commission having duly considered said application to zone said property in accordance with the terms and provisions of said Ordinance NoI 8924 as amended, and having recommended to the Common Council that said petition be granted; and

WHEREAS, said Common Council being of the opinion that the best interests of the people of The City of San Diego will be subserved by adopting said recommendation, NOW, THEREFORE,

BE IT ORDAINED, By the Common Council of the City of San Diego, as follows: Section 1. That certain territory situated in the City of San Diego, California, and more particularly described as follows, to-wit:

Beginning at the intersection of the northerly line of Walnut Avenue and the easterly line of Kite Street; thence northerly along the said easterly line of Kite Street to the southerly line of Brookes Avenue; thence easterly along the said southerly line of Brookes Avenue to the westerly line of Ibis Street; thence southerly along the said westerly line of Ibis Street to the northerly line of Walnut Avenue; thence westerly along the said northerly line of Walnut Avenue to the place of beginning;

Be, and the same is hereby incorporated in "A" Zone, as said zone is described, defined and bounded by Ordinance No. 8924 of the ordinances of The City of San Diego, entitled, "An Ordinance providing for the creation in the City of San Diego, California, of five zones, consisting of various districts, and prescribing the classes of buildings, structures and improvements in said several zones, and the use thereof, defining the terms used herein, and prescribing the penalty for the violation hereof," approved January 23, 1923, and amendments thereto.

Section 2. From and after the date of the taking effect of this ordinance no building, structure or improvement shall be erected, constructed, established, altered or enlarged in the territory hereinabove described in Section One of this ordinance which is designed, arranged or intended to be occupied or used for any purpose other than a single family dwell ing, together with the usual accessories, save and except a duplex dwelling with the appear-ance of a single family dwelling, located on the same lot or parcel of land, including a private garage containing space for not more than four (4) automobiles; provided that only one such family dwelling house, or one duplex dwelling house with the appearance of a single family dwelling, shall be erected, constructed, established, altered or enlarged upon any one lot or parcel of land, which said lot or parcel of land shall be not less than forty (40) feet in width; other provisions of said Ordinance No. 8924, as amended, to the contrary notwithstanding; and provided that the above provisions pertaining to the minimum width of lots in said A Zone shall not apply to any lot officially recorded in a map or plat in the Office of the County Recorder of San Diego County prior to the date of the adoption of said Ordinance No. 8924; provided, further, however, that no such single family dwelling or one duplex dwelling house with the appearance of a single family dwelling shall be erected, constructed, established, altered, or enlarged upon any portion or portions of such recorded lot or lots as shown upon any official map or plat recorded in the Office of the County Recorder of San Diego County unless such portion or portions of such lot or lots shall be not less than forty (40) feet in width; provided, further, that the provisions of said Ordinance No. 8924 and amendments pertaining to the minimum width and depth of lots in A Zone shall not apply if the Planning Commission is satisfied that the public welfare will be subserved by said exception, and such recommendation meets with the approval of the Common Council.

Section 3. This ordinance shall take effect and be in force on the thirty-first day from and after its passage and approval.

Passed and adopted by the Common Council of the City of San Diego, California, this 18th day of April, 1927, by the following vote, to-wit: AYES-Councilmen Bruschi, Heilbron, Held, Maire and Stewart NOES-None

ABSEMP-None

and signed in open session thereof by the President of said Common Council, this 18th day of April, 1927.

JOHN L. BACON

President of the Common Council of the City of San Diego, California. I HEREBY CERTIFY that the foregoing ordinance was by a two-thirds vote of all the members of the said Common Council, present, put on its final passage at its first reading, this 18th day of April, 1927.

ALLEN H. WRIGHT

City Clerk of the City of San Diego, California, and Ex-Officio Clerk of the Common Council of the said City of **S**an Diego.

(SEAL)

By FRED W. SICK

Deputy.

I HEREBY APPROVE the foregoing ordinance this 18th day of April, 1927. JOHN L. BACON

(SEAL) Attest: Mayor of the City of San Diego, California. ALLEN H. WRIGHT

City Clerk of the City of San Diego, California.

By FRED W. SICK

Deputy.

O R D I N A N C E NO. 11020 AN ORDINANCE SETTING ASIDE AND DEDICATING CERTAIN LANDS IN THE CITY OF SAN DIEGO, CALIFORNIA, FOR A PUBLIC PARK.

WHEREAS, The City of San Diego is the owner of the hereinafter described pieces and parcels of land in Old Town, in The City of San Diego; and

WHEREAS, it is the desire of the people of The City of San Diego to reserve forever the said lands for the public use and enjoyment, and to that end to have said lands reserved and dedicated forever to the public use as and for a public park in said City, NOW, THEREFORE,

BE IT ORDAINED By the Common Council of The City of San Diego, as follows:

Section 1. That those certain pieces and parcels of land belonging to and owned by The City of San Diego, California, located and being in said The City of San Diego, County of San Diego, State of California, and particularly described as follows, to-wit:

Block 437; Block 448; South half of Block 447; Lots 2, 3 and 4, Block 449; and Lot 1, Block 467, all in Old Town, in said City; be, and the same are hereby set aside and donated,

given, granted and dedicated for the public use of the people of said The City of San Diego forever to be used as a public park in said City, and that the same shall be hereafter used for no other purpose. That said described lands be, and the same are hereby declared now and forever to be held in trust by said The City of San Diego, for the use and purpose of a free public park, and for no other use or different purposes whatever. Section 2. That the City Clerk of said City of San Diego be, and he is hereby authorized and directed to file for record in the office of the County Recorder of said County of San Diego, State of California, a certified copy of this ordinance. Section 3. That 11 ordinances or parts of ordinances in conflict herewith be, and the same are hereby repealed. Section 4. That the City Clerk of The City of San Diego be, and he is hereby authorized and directed immediately after the approval of this ordinance to cause the same to be published once in the City official newspaper of said City, to-wit: The Evening Tribune. Section 5. This ordinance shall take effect and be in force on the thirty-first day from and after its passage and approval. Passed and adopted by the Common Council of the City of San Diego, California, this 18th day of April, 1927, by the following vote, to-wit: AYES-Councilmen Bruschi, Heilbron, Held, Maire and Stewart NOES-None ABSENT-None and signed in open session thereof by the President of said Common Council, this 18th day of April, 1927. JOHN L. BACON President of the Common Council of the City of San Diego, California. I HEREBY CERTIFY that the foregoing ordinance was by a two-thirds votecof all the members of the said Common Council, present, put on its final passage at its first reading, this 18th day of April, 1927. ALLEN H. WRIGHT City Clerk of the City of San Diego, California, and Ex-Officio Clerk of the Common Council of the said City of San Diego. (SEAL) By FRED W. SICK Deputy. I HEREBY APPROVE the foregoing ordinance this 18th day of April, 1927. JOHN L. BACON (SEAL) Attest: Mayor of the City of San Diego, California. ALLEN H. WRIGHT City Clerk of the City of San Diego, California. By FRED W. SICK Deput y ORDINANCE NO. 11021. AN ORDINANCE AMENDING SECTION 2 OF ORDINANCE NO.7180 OF THE CITY OF SAN DIEGO, CALIFORNIA, ENFITLED: "AN ORDINANCE PROHIBITING FORNICATION IN THE CITY OF SAN DIEGO, CALIFORNIA, AND THE VISITING OR BEING PRESENT IN ANY HOUSE, HOTEL, ROOM OR APARTMENT IN SAID CITY FOR THE PURPOSE OF FORNICATION, AND PROVIDING A PEN-AITY FOR THE VIOLATION OF SAID ORDINANCE." BE IT ORDAINED By the Common Council of The City of San Diego, California, as follows Section 1. That Section 2 of Ordinance No. 7180 of the ordinances of The City of San Diego, entitled: "An ordinance prohibiting fornication in the City of San Diego, California, and the visiting or being present in any house, hotel, room or apartment in said City, for the purpose of fornication, and providing a penalty for the violation of said ordinance", be, and the same is hereby amended to read as follows: "Section 2. That it shall be unlawful for any person to visit or be present in any

339

•)

house, hotel, room, apartment, or place in The City of San Diego, California, for the purpose of engaging in sexual intercourse with any other person unless the said persons shall, at the time, bear to each other the relationship of husband and wife."

Section 2. This is an ordinance for the immediate preservation of the public peace, health, morals and safety, and one of emergency, and shall take effect and be in force from and after its passage and approval.

Passed and adopted by the Common Council of the City of San Diego, California, this 18th day of April, 1927, by the following vote, to-wit: AYES-Councilmen Bruschi, Heilbron, Held, Maire and Stewart

NOES-None ABSEMP -None and signed in open session thereof by the President of said Common Council, this 18th day of April, 1927. JOHN L. BACON President of the Common Council of the City of San Diego, California. I HEREBY CERTIFY that the foregoing ordinance was by a two-thirds vote of all the members of the said Common Council, present, put on its final passage at its first reading, this 18th day of April, 1927. . ALLEN H. WRIGHT City Clerk of the City of San Diego, California, and Ex-Officio Clerk of the Common Council of the said City of San Diego. (SEAL) · By FRED W. SICK Deputy. 1. 5 I HEREBY APPROVE the foregoing ordinance this 18th day of April, 1927. . JOHN L. BACON (SEAL) Attest: Mayor of the City of San Diego, California. ALLEN H. WRIGHE City Clerk of the City of San Diego, California. By FRED W. SICK Deputy. ORDINANCE NO. 11022 AN ORDINANCE CALLING A SPECIAL ELECTION FOR THE SUB-MISSION OF A PROPOSITION TO ANNEX TO THE CITY OF SAN DIEGO CERTAIN ADDITIONAL TERRITORY DESIGNATED AS VALENCIA PARK TO THE QUALIFIED ELECTORS RESIDING THEREIN.

WHEREAS, on the 7th day of April, 1927, a petition was filed with the Common Council of the City of San Diego asking that said The City of San Diego annex to said City certain territory described in said petition, and hereinafter designated as Valencia Park; and

WHEREAS, it appearing to the satisfaction of said Common Council that the names of one-fourth of the qualified electors residing within the territory described in said petition, as shown by the registration of voters of the County of San Diego, in which such territory is situate, appear signed on said petition, as required by Section 2 of the Annexation Act of 1913, NOW, THEREFORE, in pursuance of said Section 2 of said Annexation Act of 1913;

BE IT ORDAINED By the Common Council of The City of San Diego, as follows:

Section 1. That a Special Election be, and the same is hereby proclaimed and called, to be held in the said territory hereinafter described on the 21st day of June, 1927, at which said election there is hereby submitted to the qualified electors of said hereinafter described territory the following proposition of the Common Council of said City to annex, to, incorporate in and make part of The City of San Diego said territory hereinafter descrided. PROPOSITION

Shall the Territory herein designated as Valencia Park, and particularly described as follows: All that portion of the County of San Diego, State of California, embraced within the following described boundaries, to-wit:

Beginning at the northeast corner of Lot 15 of the Rancho Mission of San Diego, according to the Partition Map thereof on file in the office of the County Clerk of San Diego County, in the action of Luco, et al. vs. Commercial Bank, et al.; thence westerly along the northerly line of said Lot 15, being along the southerly boundary line of The City of San Diego, as now established, 995.4 feet, more or less, to the easterly boundary line of said City; thence southerly along said easterly line of said City, 1323.65 feet, more or less, to a point on the northerly line of Valencia Park, Unit No. 1, according to the Map thereof No. 1985, filed in the office of the County Recorder of San Diego County; thence westerly along the northerly line of said Valencia Park, Unit No. 1, to the northwest corner thereof; thence southerly along the westerly line of said Valencia Park, Unit No. 1, and continuing southerly along the westerly line of Valencia Park, Unit No. 2, according to the Map thereof No. 2008, filed in the office of said County Recorder, to the southwest corner of said Valencia Park, Unit No. 2; thence easterly, northeasterly and southerly along the southerly line of said Valencia Park, Unit No. 2; to the southeast corner of said Valencia Park, Unit No. 2; thence northerly along the easterly line of said Valencia Park, Unit No. 2, and continuing northerly along the easterly line of Las Alturas Villa Sites, according to Map thereof No. 501, on file in the office of said County Recorder, and continuing northerly along the easterly line of said Valencia Park, Unit No. 1, and along the easterly line of said Lot 15 of the Rancho Mission of San Diego, to the point or place of beginning; be annexed to The City of San Diego?

The property above described after such annexation to be subject to taxation equally with the property within The City of San Diego, to pay the following outstanding bonded indebtedness of The City of San Diego, to-wit: A bond issue of \$71,500.00 bearing interest at the rate of 4-1/2% per annum, issued

by the Common Council of The City of San Diego, for the purpose of refunding the indebtedness of said City in the sum of \$260,000.00 as evidenced by certain municipal bonds for sewer construction, said issue being authorized by Ordinance No. 483 of the ordinances of said City, passed and adopted by the Common Council of said City December 20, 1897, and approved by the Mayor thereof December 21, 1897, in pursuance of an Act of the Legislature of the State of California, approved March 9, 1897, entitled, "An Act authorizing the Common Council, board of trustees, or other governing body of any incorporated city or town other than cities of the first class, to refund its indebtedness, to issue bonds therefor, and to provide for the payment of the same." That the total amount of said bonded indebtedness outstanding at this date is \$71,500.00.

A bonded indebtedness of \$600,000.00, bearing interest at the rate of 4-1/2% per annum, for the acquisition of a water supply, rights of way, water works, pumps, reservoirs, etc. That the total amount of said bonded indebtedness outstanding at this date is \$226.000.00

A bonded indebtedness of \$37,000.00 for acquiring land and constructing buildings for the Fire Department, bearing interest at the rate of 4-1/2% per annum. That the total amount of said bonded indebtedness outstanding at this date is \$14,000.00. A bonded indebtedness of \$140,000.00 for sewer improvements, bearing interest at the

rate of 4-1/2% per annum. That the total amount of said bonded indebtedness out standing at this date is \$59,500.00.

A bonded indebtedness of \$199,000.00 for water works improvements, bearing interest at the rate of 4-1/2% per annum. That the total amount of said bonded indebtedness out standing at this date is \$84,575.00

A bonded indebtedness of \$75,000.00 for construction and completion of the B Street Conduit, bearing interest at the rate of 4-1/2% per annum. That the total amount of said

bonded indebtedness outstanding at this date is \$35,625.00. A bonded indebtedness of \$54,000.00 for the replacement of the water main in 30th Street, bearing interest at the rate of 4-1/2% per annum. That the total amount of said

bonded indebtedness outstanding at this date is \$25,650.00.

A bonded indebtedness of \$59,108.55 for the construction of a water main from 5th Street and University Avenue to the Old Town Reservoir, bearing interest at the rate of 4-1/2% per annum. That the total amount of said bonded indebtedness outstanding at this date is \$30,608.55.

A bonded indebtedness of \$265,891.45 for the general enlargement and extension of the water system of The City of San Diego, bearing interest at the rate of 4-1/2% per annum. That the total amount of said bonded indebtedness outstanding at this date is \$133,391.45.

A bonded indebt edness of \$151,933.71, for the construction of certain reservoirs and the repair of other reservoirs, bearing interest at the rate of 4-1/2% per annum. That the total amount of said bonded indebt edness out standing at this date is \$75,933.71.

A bonded indebtedness of \$70,000.00 for the construction of certain boulevards and roads in said City, bearing interest at the rate of 4-1/2% per annum. That the total amount of said bonded indebtedness outstanding at this date is \$32,000.00.

A bonded indebtedness of \$50,000.00 for the construction of seven reinforced concrete culverts, bearing interest at the rate of 4-1/2% per annum. That the total amount of said

bonded indebtedness outstanding at this date is \$21,500.00. A bonded indebtedness of \$65,000.00 for the construction of buildings and the completion of other buildings for the Fire Department of The City of San Diego, bearing interest at the rate of 4-1/2% per annum. That the total amount of said bonded indebtedness outstanding at this date is \$27,000.00.

ليرتده ا

÷4.

275

A bonded indebtedness of \$52,894.54 for the enlargement and extension of the main sewer system of The City of San Diego, bearing interest at the rate of 4-1/2% per annum. That the total amount of said bonded indebtedness outstanding at this date is \$24,394.54.

A bonded indebtedness of \$12,834.58 for the construction of sewers in Florence Heights, bearing interest at the rate of 4-12/% per amum. That the total amount of said bonded indebtedness out standing at this date is \$3,334.58.

A bonded indebtedness of \$34,112.00 for the La Jolla Sewer system, bearing interest at the rate of 4-1/2% per annum. That the total amount of said bonded indebtedness out standing at this date is \$15,112.00.

341

A bonded indebtedness of \$340,000.00 for the construction of additions to the water system of The City of San Diego, bearing interest at the rate of 4-1/2% per annum. That the total amount of said bonded indebtedness outstanding at this date is \$197,000.00.

A bonded indebtedness of \$92,500.00 for the extension and addition to the City's sewer system north of Upas Street and east of Indiana Street, bearing interest at the rate of 4-1/2% per annum. That the total emount of said bonded indebtedness out standing at this date is \$52,500.00.

A bonded indebtedness of \$26,000.00 for the extension and addition to the City's sewer system north of Juniper Street to University Avenue and east of the City Park; bearing interest at the rate of 4-1/2% per annum. That the total amount of said bonded indebtedness outstanding at this date is \$15,600.00.

A bonded indebtedness of \$74,500.00 for the extension and addition of the City's sewer system in portions of Arnold & Choate's Addition, Mission Hills, Horton's Addition, Palm Heights, Idylwild, Middletown, Middletown Addition, and other adjacent territory, and a gravity line of sewers to carry the sewage handled by the ejector at Fifth Street and University Avenue; bearing interest at the rate of 4-1/2% per annum. That the total amount of said bonded indebtedness outstanding at this date is \$42,500,000. A bonded indebtedness of \$1,000,000.00 for the improvement of the 1400 acre Public

A bonded indebtedness of \$1,000,000.00 for the improvement of the 1400 acre Public Park, bearing interest at the rate of 4-1/2% per annum. That the total amount of said bonded indebtedness outstanding at this date is \$600,000.00.

A bonded indebtedness of 1,000,000.00 for a municipal wharf, and other harbor improvements, bearing interest at the rate of 4-1/2% per annum. That the total amount of said bonded indebtedness outstanding at this date is \$627,000.00.

A bonded indebtedness of \$80,000.00 for the extension of the fire system of the City, bearing interest at the rate of 4-1/2% per annum. That the total amount of said bonded indebtedness outstanding at this date is \$50,000.00.

A bonded indebtedness of \$120,000.00 for the extension of the sewer system of the City, bearing interest at the rate of 4-1/2% per annum. That the total amount of said bonded indebtedness outstanding at this date is \$75,000.00.

A bonded indebtedness of \$54,000.00 for the improvement of various streets and highways in The City of San Diego, bearing interest at the rate of 4-1/2% per annum. That the total amount of said bonded indebtedness outstanding at this date is \$33,375.00.

A bonded indebtedness of \$340,000.00 for the extension of the water system of the City, bearing interest at the rate of 4-1/2% per annum. That the total amount of said bonded indebtedness out standing at this date is \$213,500.00.

A bonded indebtedness of \$75,000.00 for the acquisition and equipment of public playgrounds in said City, bearing interest at the rate of 4-1/2% per annum. That the total amount of said bonded indebtedness out standing at this date is \$46,875.00.

A bonded indebtedness of \$10,000.00 for the construction of a public comfort station, bearing interest at the rate of 4-1/2% per annum. That the total amount of said bonded indebtedness outstanding at this date is \$3,000.00.

A bonded indebtedness of \$2,500,000.00 for the acquisition of water works and water rights, including lands, dams, damsites, reservoirs, reservoir sites, rights of way, pipe lines, conduits and water filtering plant for the use of said City, bearing interest at the rate of 4-1/2% per annum. That the total amount of said bonded indebtedness outstanding at this date is \$1,625,000.00.

A bonded indebtedness of \$275,000.00 for the improvement of the water system of The City of San Diego, bearing interest at the rate of 4-1/2% per annum. That the total amount of said bonded indebtedness outstanding at this date is \$185,625.00.

A bonded indebtedness of \$850,000.00 for the improvement of Balboa Park, bearing interest at the rate of 5% per annum. That the total amount of said bonded indebtedness outstanding at this date is \$573,750.00.

A bonded indebtedness of \$705,000.00 for the improvement of the water system of The City of San Diego, bearing interest at the rate of 5% per annum. That the total amount of said bonded indebtedness outstanding at this date is \$493,500.00.

A bonded indebt edness of \$1,500,000.00 for the acquisition of water works and water rights, including lands, dam, dam site, reservoir, reservoir site and rights of way, and ther right to use wagon roads, telephone lines and other property rights in connection with said water works and property, bearing interest at the rate of 4-1/2% per annum. That the total amount of said bonded indebt edness out standing at this date is \$1,050,000.00.

A bonded indebtedness of \$400,000.00 for additional harbor improvements in said City, bearing interest at the rate of 5% per annum, That the total amount of said bonded indebtedness outstanding at this date is \$280,000.00.

A bonded indebt edness of \$100,000.00 for the acquisition, construction and completion of the Dulzura Conduit, bearing interest at the rate of 5% per annum. That the total amount

of said bonded indebtedness outstanding at this date is \$75,000.00.

A bonded indebtedness of \$682,200.00 for the acquisition, construction and completion of the Lower Otay Dam, bearing interest at the rate of 5% per annum. That the total amount of said bonded indebtedness outstanding at this date is \$524,700.00.

A bonded indebtedness of \$1,000,000.00 for the acquisition, construction and completion of a masonry dam at the Barrett Dam Site, bearing interest at the rate of 5% per annum. That the total amount of said bonded indebtedness outstanding at this date is \$850,000.00.

A bonded indebtedness of \$200,000.00 for the acquisition, construction and completion of improvements and extensions to the San Diego-Otay wood-stave pipe line, and for the acquisition, construction and completion of extensions and additions to the water distributing system within the City, bearing interest at the rate of 5% per annum. That the total amount of said bonded indebtedness outstanding at this date is \$170,000.00.

A bonded indebtedness of \$80,000.00 for the improvement of Tide Street in said City, bearing interest at the rate of 5% per annum. That the total amount of said bonded indebtedness outstanding at this date is \$68,000.00. A bonded indebtedness of \$250,000.00 for the acquisition, construction and completion

A bonded indebtedness of \$250,000.00 for the acquisition, construction and completion of a reinforced concrete bulkhead for a solid fill pier in the Bay of San Diego north of the Municipal Pier, and for dredging on either side and at the end of said bulkhead; bearing interest at the rate of 5% per annum. That the total amount of said bonded indebtedness outstanding at this date is \$212,500.00.

A bonded indebtedness of \$500,000.00 for the completion of Barrett Dam, bearing interest at the rate of 5% per amum. That the total amount of said bonded indebtedness outstanding at this date is \$437,500.00.

A bonded indebtedness of \$70,000.00 for the improvement of Imperial Avenue, between 32nd Street and 40th Street, and of 40th Street, from Imperial Avenue to the County Highway, and of Imperial Avenue, through Encanto; bearing interest at the rate of 5% per annum. That the total amount of said bonded indebtedness outstanding at this date is \$55,000.00.

A bonded indebtedness of \$30,000.00 for the improvement of Balboa Park Boulevard, bearing interest at the rate of 5% per annum. That the total amount of said bonded indebtedness outstanding at this date is \$21,000.00.

A bonded indebtedness of \$325,000.00 for the construction of additions to the water distributing system, and the construction of a steel stand pipe in The City of San Diego, bearing interest at the rate of 5% per annum. That the total amount of said bonded indebtedness outstanding at this date is \$298,000.00.

A bonded indebtedness of \$495,500.00 for the construction of Municipal Pier No. 2, bearing interest at the rate of 5% per annum. That the total amount of said bonded indebtedness outstanding at this date is \$458,000.00.

A bonded indebtedness of \$400,000.00 for the acquisition of a second main water conduit from the Lower Otay Reservoir to the Bonita Wye, in the County of San Diego, State of California, bearing interest at the rate of 5% per annum. That the total amount of said bonded indebtedness out standing at this date is \$370,000.00.

A bonded indebtedness of \$250,000.00 for the acquisition, construction and completion of certain municipal improvements in the Bay of San Diego, which improvements consist of the dredging out of the bottom of the Bay of San Diego between the foot of Columbia Street and a point approximately the foot of Eighth Street, together with the construction of a bulkhead, and the filling of the tide lands back of said bulkhead, bearing interest at the rate of 5% per annum. That the total amount of said bonded indebtedness outstanding at this date is \$234,000.00.

A bonded indebtedness of \$225,000.00 for the improvement and completion of Municipal Pier No. 2, in the Bay of San Diego, bearing interest at the rate of 5% per annum. That the total amount of said bonded indebtedness outstanding at this date is \$213,000.00.

A bonded indebtedness of \$4,500,000.00 for the acquisition of lands, dam site, reservoir, reservoir site, rights of way, pipe lines, conduits and water filtering plant for a dam, and the acquisition, construction and completion of a dam at El Capitan Dam Site No. 2, on the San Diego River, in the County of San Diego, bearing interest at the rate of 5% per a annum. That the total amount of said bonded indebtedness outstanding at this date is \$4,275,000.00.

A bonded indebtedness of \$100,000.00 for the construction of a trunk line sewer in East San Diego, in The City of San Diego, bearing interest at the rate of 6% per annum. That the total amount of said bonded indebtedness outstanding at this date is \$87,500.00.

A bonded indebuedness of \$500,000.00 for the acquisition of an option to purchase the San Dieguito Water System, located in the County of San Diego, State of California, bearing interest at the rate of 4-1/2% per annum. That the total amount of said bonded indebtedness out standing at this date is \$475,000.00.

A bonded indebtedness of \$2,000,000.00 for the acquisition, construction and completion of two masonry dams, one at the Sutherland Damsite on the Santa Ysabel Creek, in the County of San Diego, State of Chlifornia, and the other at the San Vicente Damsite, on the San Vicente Creek, a tributary of the San Diego River, in said County and State, together with the acquisition of lands, reservoirs, reservoir sites, water rights, water-bearing lands, rights of way, and water pumping plants for dams and reservoirs, and the acquisition, construction and completion of pipe lines and conduits connecting said Sutherland Dam and Reservoir with the San Vicente Dam and Reservoir, and a pipe line and conduit from said San Vicente Reservoir to a connection with the City's distributing water mains to be located at Lakeside, in said County and State. That the total amount of said bonded indebtedness outstanding at this date is \$2,000,000.00.

That the total amount of the bonded indebtedness authorized and incurred by said The City of San Diego is \$23,276,474.83.

That the total amount of said bonded indebtedness out standing at this date is \$17,868,549.83.

Section 2. For the purposes of this election, the territory hereinbefore described shall be referred to and designated as Valencia Park.

Section 3. Said election shall be held in the district hereinbefore described and referred to herein as Valencia Park on the 21st day of June, 1927, and the said election shall be conducted as in this ordinance, and under and in conformity with an Act of the Legislature of the State of California, entitled, "An Act to provide for the alteration of the boundaries of and for the Cannexation of territory to municipal corporations, for the incorporation of such annexed territory in and as a part thereof, and for the districting, government and municipal control of such annexed territory," approved June 11, 1913, and amendments thereof, and in accordance with the laws of the State of California provided.

Section 4. The ballot provided at said election shall be so printed as to state the proposition set out in Section One of this ordinance, in manner and form following: "Shall Valencia Park be annexed to The City of San Diego, and the property therein be, after such annexation, subject to taxation equally with the property within said City, to pay the following out standing bonded indebtedness:

4					
Improvement or improvements. for which said indebtedness was incurred.		Amount of bonded in- debtedness incurred.	Outstanding at date of first pub- lication of notice.	Maximum rate of interest payable.	
Refunding, Water, Fire Improvement, Sewer Extension, Water Improvement, B Street Conduit, 30th Street Main, Water Extension, Water Enlargement & Extensions, Reservoir, Boulevard and Road, Concrete Culvert, Fire Department, Sewer Improvement, Florence Heights Sewer, La Jolla Sewer, Water Addition, North Park Sewer,	·	$ \begin{array}{c} \$ & 260,000.00 \\ 600,000.00 \\ 37,000.00 \\ 140,000.00 \\ 199,000.00 \\ 75,000.00 \\ 54,000.00 \\ 59,108.55 \\ 265,891.45 \\ 151,933.71 \\ 70,000.00 \\ 50,000.00 \\ 50,000.00 \\ 52,894.54 \\ 12,834.58 \\ 34,112.00 \\ 340,000.00 \\ 92,500.00 \end{array} $	$\begin{array}{c} \$ & 71,500.00\\ 226,000.00\\ 14,000:00\\ 59,500.00\\ 84,575.00\\ 35,625.00\\ 25,650.00\\ 30,608.55\\ 133,391.45\\ 75,933.71\\ 32,000.00\\ 21,500.00\\ 21,500.00\\ 27,000.00\\ 24,394.54\\ 3,334.58\\ 15,112.00\\ 197,000.00\\ 52,500.00\\ \end{array}$	$\begin{array}{c} 4-1/2\%\\ 4-1/2\%\\ 4-1/2\%\\ 4-1/2\%\\ 4-1/2\%\\ 4-1/2\%\\ 4-1/2\%\\ 4-1/2\%\\ 4-1/2\%\\ 4-1/2\%\\ 4-1/2\%\\ 4-1/2\%\\ 4-1/2\%\\ 4-1/2\%\\ 4-1/2\%\\ 4-1/2\%\\ 4-1/2\%\\ 4-1/2\%\\ 4-1/2\%\\ 4-1/2\%\end{array}$	

. ·		
\$	Switzer Canyon Sewer, \$ 26,000.00 \$ 15,600.00 4-1/2%	
	West Side Sewer, $74,500.00$ $42,500.00$ $4-1/2\%$	
	Park Improvement, $1,000,000.00$ 600,000.00 $4-1/2\%$	•
	Harbor Improvement, 1912, 1,000,000.00 627,000.00 4-1/2%	
	Fire Department., 80,000.00 50,000.00 4-1/2%	
	North & East Sewer Extensions, 120,000.00 75,000.00 4-1/2%	
	Street Improvement, 54,000.00 33,375.00 4-1/2%	
	Water Extension, 1913, . 340,000.00 213,500.00 4-1/2%	
	Playgrounds Purchase, 75,000.00 46,875.00 4-1/2%	
	Municipal Improvement (Comfort Station), 10,000.00 3,000.00 4-1/2%	
	Water Improvement, 1913, 2,500,000.00 1,625,000.00 4-1/2%	
•	Water Development, $275,000.00$ 185,625.00 $4-1/2\%$	
	Park Improvement No. 2, . 850,000.00 573,750.00 5%	
	Water Improvement, 1,500,000.00 1,050,000.00 4-1/2%	
	Harbor Improvement, 1914, 400,000.00 280,000.00 5%	
	Dulzura Conduit, 100,000.00 75,000.00 5%	
	Lower Otay Dam, 682,200.00 524,700.00 5%	
	Barrett Dam, 1,000,000.00 850,000.00 5%	
	Otay Pipe Line & Distributing System, 200,000.00 170,000.00 5%	
	Tide Street Improvement, 80,000.00 68,000.00 5%	
	San Diego Pier, 250,000.00 212,500.00 5%	
	Barrett Dam completion, 500,000.00 437,500.00 5%	
	Dulzura Conduit,100,000.0075,000.005%Lower Otay Dam,682,200.00524,700.005%Barrett Dam,1,000,000.00850,000.005%Otay Pipe Line & Distributing System,200,000.00170,000.005%Tide Street Improvement,80,000.0068,000.005%San Diego Pier,250,000.00212,500.005%Barrett Dam completion,500,000.00437,500.005%Imperial Avenue Improvement,70,000.0055,000.005%	
	Balboa Park Boulevard, 30,000.00 21,000.00 5%	
	St and Pipe and Mains, 325,000.00 298,000.00 5%	
j	Municipal Pier No. 2, 495,500.00 458,000.00 5%	
	Bonita Pipe Line, $400,000.00$ $370,000.00$ 5%	
	Harbor Bulkhead, $250,000.00$ $234,000.00$ 5%	
	El Capitan Dam, 4,500,000.00 4,275,000.00 5% Trunk Line Sewer, 100,000.00 87,500.00 6%	
	500 000 00 475 000 00 41/2%	
	San Dieguito Water, 500,000.00 475,000.00 4-1/2%	
	Sutherland Dam, 2,000,000.00 2,000,000.00 4-1/2%	
	Sutherland Dam, 2,000,000.00 2,000,000.00 4-1/2% Total bonded indebtedness of The City of San Diego authorized and incurred being	
	Sutherland Dam, 2,000,000.00 2,000,000.00 4-1/2% Total bonded indebtedness of The City of San Diego authorized and incurred being \$23,276,474.83.	
	Sutherland Dam, 2,000,000.00 2,000,000.00 4-1/2% Total bonded indebtedness of The City of San Diego authorized and incurred being	
	Sutherland Dam, 2,000,000.00 2,000,000.00 4-1/2% Total bonded indebtedness of The City of San Diego authorized and incurred being \$23,276,474.83.	
	Sutherland Dam, Total bonded indebtedness of The City of San Diego authorized and incurred being \$23,276,474.83. Total outstanding bonded indebtedness of The City of San Diego being \$17,868,549.83.	
	Sutherland Dam, 2,000,000.00 2,000,000.00 4-1/2% Total bonded indebtedness of The City of San Diego authorized and incurred being \$23,276,474.83.	
	Sutherland Dam, Total bonded indebtedness of The City of San Diego authorized and incurred being \$23,276,474.83. Total outstanding bonded indebtedness of The City of San Diego being \$17,868,549.83.	
	Sutherland Dam, Total bonded indebtedness of The City of San Diego authorized and incurred being \$23,276,474.83. Total outstanding bonded indebtedness of The City of San Diego being \$17,868,549.83.	
	Sutherland Dam, Total bonded indebtedness of The City of San Diego authorized and incurred being \$23,276,474.83. Total outstanding bonded indebtedness of The City of San Diego being \$17,868,549.83.	
	Sutherland Dam, Total bonded indebtedness of The City of San Diego authorized and incurred being \$23,276,474.83. Total outstanding bonded indebtedness of The City of San Diego being \$17,868,549.83. "Shall Valencia Park be annexed to The City of San Diego, and the property therein be, after such annexation, subject to taxation equally with the property within said City,	
	Sutherland Dam, Total bonded indebtedness of The City of San Diego authorized and incurred being \$23,276,474.83. Total outstanding bonded indebtedness of The City of San Diego being \$17,868,549.83.	
	Sutherland Dam, Total bonded indebtedness of The City of San Diego authorized and incurred being \$23,276,474.83. Total outstanding bonded indebtedness of The City of San Diego being \$17,868,549.83. "Shall Valencia Park be annexed to The City of San Diego, and the property therein be, after such annexation, subject to taxation equally with the property within said City, to pay the following outstanding bonded indebtedness:	
	Sutherland Dam, Potal bonded indebtedness of The City of San Diego authorized and incurred being \$23,276,474.83. Total outstanding bonded indebtedness of The City of San Diego being \$17,868,549.83. "Shall Valencia Park be annexed to The City of San Diego, and the property therein be, after such annexation, subject to taxation equally with the property within said City, to pay the following outstanding bonded indebtedness: Improvement or improvements Maximum	
	Sutherland Dam, Total bonded indebtedness of The City of San Diego authorized and incurred being \$23,276,474.83. Total outstanding bonded indebtedness of The City of San Diego being \$17,868,549.83. "Shall Valencia Park be annexed to The City of San Diego, and the property therein be, after such annexation, subject to taxation equally with the property within said City, to pay the following outstanding bonded indebtedness: Improvement or improvements for which said indebtedness w Sutherland Dam, 2,000,000 2,000,000 4-1/2% San Diego authorized and incurred being ?	
	Sutherland Dam, 2,000,000 2,000,000 4-1/2% Total bonded indebtedness of The City of San Diego authorized and incurred being \$23,276,474.83. Total outstanding bonded indebtedness of The City of San Diego being \$17,868,549.83. "Shall Valencia Park be annexed to The City of San Diego, and the property therein be, after such annexation, subject to taxation equally with the property within said City, to pay the following outstanding bonded indebtedness: Improvement or improvements for which said indebtedness v. bonded in- at date of rate of was incurred. Sutherland Dam, 2,000,000 2,000,000 4-1/2% Total bonded in- at date of rate of first publi- interest	
	Sutherland Dam, Total bonded indebtedness of The City of San Diego authorized and incurred being \$23,276,474.83. Total outstanding bonded indebtedness of The City of San Diego being \$17,868,549.83. "Shall Valencia Park be annexed to The City of San Diego, and the property therein be, after such annexation, subject to taxation equally with the property within said City, to pay the following outstanding bonded indebtedness: Improvement or improvements for which said indebtedness v was incurred. Total outstanding bonded indebtedness first publi- interest incurred. Cation of Total outstanding bonded. Total outstanding bonded indebtedness first publi- interest incurred. Subject of San Diego being \$17,868,549.83. The City of San Diego, and the property therein be, after such annexation, subject to taxation equally with the property within said City, to pay the following outstanding bonded indebtedness: Subject to taxation equally with the property within said City, to pay the following out standing bonded indebtedness: Subject to taxation equally with the property within said City, to pay the following out standing bonded indebtedness: Subject to taxation equally with the property within said City, to pay the following out standing bonded indebtedness: Subject to taxation equally with the property within said City, to pay the following out standing bonded indebtedness: Subject to taxation equally with the property within said City, to pay the following out standing bonded indebtedness: Subject to taxation equally with the property within said City, Subject to taxation equally with the property within said City, subject to taxation equally with the property the subject to taxation equally with the property within taxing the subject to taxation equally with the property the subject to tax	
	Sutherland Dam, 2,000,000 2,000,000 4-1/2% Total bonded indebtedness of The City of San Diego authorized and incurred being \$23,276,474.83. Total outstanding bonded indebtedness of The City of San Diego being \$17,868,549.83. "Shall Valencia Park be annexed to The City of San Diego, and the property therein be, after such annexation, subject to taxation equally with the property within said City, to pay the following outstanding bonded indebtedness: Improvement or improvements for which said indebtedness v. bonded in- at date of rate of was incurred. Sutherland Dam, 2,000,000 2,000,000 4-1/2% Total bonded in- at date of rate of first publi- interest	
	Sutherland Dam, Total bonded indebtedness of The City of San Diego authorized and incurred being \$23,276,474.83. Total outstanding bonded indebtedness of The City of San Diego being \$17,868,549.83. "Shall Valencia Park be annexed to The City of San Diego, and the property therein be, after such annexation, subject to taxation equally with the property within said City, to pay the following outstanding bonded indebtedness: Improvement or improvements for which said indebtedness v was incurred. Total outstanding bonded indebtedness first publi- interest incurred. Cation of Total outstanding bonded. Total outstanding bonded indebtedness first publi- interest incurred. Subject of San Diego being \$17,868,549.83. The City of San Diego, and the property therein be, after such annexation, subject to taxation equally with the property within said City, to pay the following outstanding bonded indebtedness: Subject to taxation equally with the property within said City, to pay the following out standing bonded indebtedness: Subject to taxation equally with the property within said City, to pay the following out standing bonded indebtedness: Subject to taxation equally with the property within said City, to pay the following out standing bonded indebtedness: Subject to taxation equally with the property within said City, to pay the following out standing bonded indebtedness: Subject to taxation equally with the property within said City, to pay the following out standing bonded indebtedness: Subject to taxation equally with the property within said City, Subject to taxation equally with the property within said City, subject to taxation equally with the property the subject to taxation equally with the property within taxing the subject to taxation equally with the property the subject to tax	
	Sutherland Dam, Total bonded indebtedness of The City of San Diego authorized and incurred being \$23,276,474.83. Total outstanding bonded indebtedness of The City of San Diego being \$17,868,549.83. "Shall Valencia Park be annexed to The City of San Diego, and the property therein be, after such annexation, subject to taxation equally with the property within said City, to pay the following outstanding bonded indebtedness: Improvement or improvements for which said indebtedness v was incurred. Maximum debtedness v was incurred. Total bonded indebtedness v Total outstanding bonded indebtedness first publi- interest incurred. Total outstanding bonded indebtedness v bonded in- at date of payable. notice.	
	Sutherland Dam, 2,000,000.00 2,000,000.00 4-1/2% Total bonded indebtedness of The City of San Diego authorized and incurred being \$23,276,474.83. Total outstanding bonded indebtedness of The City of San Diego being \$17,868,549.83. Impose the following outstanding bonded to the City of San Diego, and the property therein be, after such amexation, subject to taxation equally with the property within said City, to pay the following outstanding bonded indebtedness: Improvement or improvements for which said indebtedness was incurred. Amount of Outstanding Maximum therest incurred. Refunding, \$ 260,000.00 \$ 71,500.00 \$ 4-1/2%	
	Sutherland Dam, 2,000,000.00 2,000,000.00 4-1/2% Total bonded indebtedness of The City of San Diego authorized and incurred being \$23,276,474.83. Total outstanding bonded indebtedness of The City of San Diego being \$17,868,549.83. Impose the standing bonded indebtedness of The City of San Diego, and the property therein impose the following outstanding bonded indebtedness: Improvement or improvements for which said indebtedness incurred. Amount of for which said indebtedness incurred. Refunding, \$260,000.00 \$260,000.00 \$71,500.00 \$71,500.00 \$71,500.00 \$71,500.00 \$71,2%	
	Sutherland Dam, 2,000,000.00 2,000,000.00 4-1/2% Total bonded indebtedness of The City of San Diego authorized and incurred being \$23,276,474.83. Total outstanding bonded indebtedness of The City of San Diego being \$17,868,549.83.	
	Sutherland Dam, 2,000,000.00 2,000,000.00 4-1/2% Total bonded indebtedness of The City of San Diego authorized and incurred being \$23,276,474.83. Total outstanding bonded indebtedness of The City of San Diego being \$17,868,549.83. "Shall Valencia Fark be annexed to The City of San Diego, and the property therein be, after such annexation, subject to taxation equally with the property within said City, to pay the following outstanding bonded indebtedness: Improvement or improvements for which said indebtedness v Amount of Outstanding Maximum at debtedness first publi- interest incurred. Refunding, \$260,000.00 \$71,500.00 \$4-1/2% Water, 600,000.00 \$71,500.00 \$4-1/2% Fire Improvement, 37,000.00 \$226,000.00 \$4-1/2%	
	Sutherland Dem,2,000,000.002,000,000.004-1/2%Total bonded indebtedness of The City of San Diego authorized and incurred being\$23,276,474.83.Total outstanding bonded indebtedness of The City of San Diego being \$17,868,549.83	
	Sutherland Dam,2,000,000.002,000,000.004-1/2%Total bonded indebtedness of The City of San Diego authorized and incurred being\$23,276,474.83.Total outstanding bonded indebtedness of The City of San Diego being \$17,868,549.83	
	Sutherland Dam,2,000,0002,000,000 $4-1/2\%$ Total bonded indebtedness of The City of San Diego authorized and incurred being\$23,276,474.83.Total outstanding bonded indebtedness of The City of San Diego being \$17,868,549.83	
	Sutherland Dam,2,000,000.002,000,000.004-1/2%Total bonded indebtedness of The City of San Diego authorized and incurred being\$23,276,474.83.Total outstanding bonded indebtedness of The City of San Diego being \$17,868,549.83	
	Sutherland Dam,2,000,000.002,000,000.004-1/2%Total bonded indebtedness of The City of San Diego authorized and incurred being\$23,276,474.83.Total outstanding bonded indebtedness of The City of San Diego being \$17,868,549.83	
	Sutherland Dam,2,000,000.002,000,000.004-1/2%Total bonded indebtedness of The City of San Diego authorized and incurred being\$23,276,474.83.Total outstanding bonded indebtedness of The City of San Diego being \$17,868,549.83	
	Sutherland Dam,2,000,0002,000,0004-1/2%Total bonded indebtedness of The City of San Diego authorized and incurred being\$23,276,474.83.Total outstanding bonded indebtedness of The City of San Diego being \$17,868,549.83	
	Sutherland Dam, 2,000,000.00 2,000,000.00 4-1/2% Total bonded indebtedness of The City of San Diego authorized and incurred being \$23,276,474.83.	
	Sutherland Dam, 2,000,000.00 2,000,000.00 4-1/2% Total bonded indebtedness of The City of San Diego authorized and incurred being \$23,276,474.63.	
	Sutherland Dam, 2,000,000.00 2,000,000.00 4-1/2% Total bonded indebtedness of The City of San Diego authorized and incurred being \$23,276,474.83.	

Florence Heights Sewer,	12,834.58	3,334.58	4-1/2%
La Jolla Sewer,	34,112.00	15,112.00	4-1/2%
Water Addition,	340,000.00	197,000.00	4-1/2%
North Park Sewer,	92,500.00	52,500.00	4-1/2%
Switzer Canyon Sewer,	26,000.00	15,600.00	4 - 1/2%
West Side Sewer,	74,500.00	42,500.00	4-1/2%
Park Improvement,	1,000,000.00	600,000.00	4-1/2%
Harbor Improvement, 1912,	1,000,000.00	627,000.00	4-1/2%
Fire Department,	80,000.00	50,000.00	4-1/2%
North & East. Sewer Extensions,	120,000.00	75,000.00	4 - 1/2%
Street Improvement,	54,000.00	33,375.00	4-1/2%
Water Extension, 1913,	340,000.00	213,500.00	4-1/2%
Playgrounds Purchase,	75,000.00	46,875.00	4-1/2%
Municipal Improvement (Comfort Station),	10,000.00 .	3,000.00	4 -1/ 2%
Water Improvement, 1913,	2,500,000,00	1,625,000.00	4-1/2%
Water Development,	275,000.00	185,625.00	4-1/2%
Park Improvement No. 2,	850,000.00	. 573,750.00	5%
Water Conservation,	705,000,00	493,500.00	5%
Water Improvement,	1,500,000.00	1,050,000.00	4-1/2%
Harbor Improvement, 1914,	400,000.00	280,000.00	5%
Dulzura Conduit,	100,000.00	75,000.00	5%
Lower Otay Dam,	682,200.00	524,700.00	5%
Barrett Dam,	1,000,000.00	850,000.00	5%
Otay Pipe Line & Distributing System,	200,000.00	170,000.00	5% 5%
Tide Street Improvement,	80,000.00	68,000.00	5%
		·	

					•	·····
San Diego Pier,	•	. \$	250,000.00	\$	212,500.00	5%
Barrett Dam Completion,	•	⁻	500,000.00	· ·	437,500,00	5%
Imperial Avenue Improvement,	× •		70,000.00		55,000.00	5%
Balboa Park Boulevard,	r		30, 000,00		21,000.00	5%
Stand Pipe and Mains, .			325,000.00	·	298,000.00	5%
Municipal Pier No. 2, .	•		495,500.00		458,000,00	. 5%
Bonita Pipe Line, .			400,000.00		370,000.00	5%
Harbor Bulkhead,			250,000.00		234,000.00	5%
South Ware house,	•		225,000.00		213,000.00	5%
El Capitan Dam,			,500,000.00	•	4,275,000.00	5%
Trunk Line Sewer,			100,000.00		. 87,500,00	~ 6%
San Dieguito Water,	•		500,000.00		475,000.00	4-1/2%
Sutherland Dam;			,000,000.00		2,000,000.00	4-1/2%
Total bonded indebtednes	ss of ∏he	.City	of San Diego	author	ized and incurr	ed being
\$23,276,474.83.	•		•	_		

Total outstanding bonded indebtedness of The City of San Diego being \$17,868,549.83

NO

:11

In addition to the directions which the General Law of the State requires to be printed on the ballot, it shall contain the following directions to the voter:

"If you desire to vote in favor of the annexation of Valencia Park to The City of San Diego, stamp a cross (X) in the voting square at the right of and opposite the word 'Yes,' which is in the square at the right of the first proposition. If you desire to vote against such annexation, stamp a cross (X) in the voting square at the right of and opposit the word 'No,' which is in the square at the right of the second proposition."

In respects not provided for in this ordinance, the ballot to be used at said election; as to its form, shall conform to the provisions of the General Law of the State of California touching municipal elections, and in accordance with the Act of the Legislature of the State of California of 1913, entitled, "An Act to provide for the alteration of the boundaries of and for the annexation of territory to municipal corporations, for the incorporation of such annexed territory in and as a part thereof, and for the districting, government and municipal control of such annexed territory," approved June 11, 1913, in effect August 10, 1913, and the acts amendatory thereof and supplemental thereto.

Section 5. Electors voting at said election shall indicate their choice on said proposition by stamping a cross (X) in the voting square at the right of the word "Yes," or in the voting square at the right of the word "No."

If an elector shall have stampted a cross (X) in the voting square after the printed word "Yes," the vote of such elector shall be counted in favor of the annexation of the territory referred to in such proposition to The City of San Diego; and if an elector shall have stamped a cross (X) in the voting square after the printed word "No," the vote of such elector shall be counted against such annexation.

Section 6. For the purpose of this said election, the election precinct of said Valencia Park is hereby bounded and defined as follows:

Beginning at the northeast corner of Lot 15 of the Rancho Mission of San Diego, according to the Partition Map thereof on file in the office of the County Clerk of San Diego County, in the action of Luco, et al. vs. Commercial Bank, et al.; thence westerly along the northerly line of said Lot 15, being along the southerly boundary line of The City of San Diego, as now established, 995.4 feet, more or less, to the easterly boundary line of said City; thence southerly along said easterly line of said City, 1323.65 feet, more or less, to a point on the northerly line of Valencia Park, Unit No. 1, according to the Map thereof No. 1985, filed in the office of the County Recorder of San Diego County; thence westerly along the northerly line of said Valencia Park, Unit No. 1, to the northwest corner thereof thence southerly along the westerly line of said Valencia Park, Unit No. 1, and continuing southerly along the westerly line of Valencia Park, Unit No. 2, according to the Map thereof No. 2008, filed in the office of said County Recorder, to the southwest corner of said Valencia Park, Unit No. 2; thence easterly, northeasterly and southerly along the southerly line of said Valencia Park, Unit No. 2, to the southeast corner of said Valencia Park, Unit No. 2; thence northerly along the easterly line of said Valencia Park, Unit No. 2, and continuing northerly along the easterly line of Las Alturas Villa Sites, according to Map thereof No. 501, on file in the office of said County Recorder, and continuing northerly along the easterly line of said Valencia Park, Unit No. 1, and along the easterly line of said Lot 15 of the Rancho Mission of. San Diego, to the point or place of beginning. The polling place and officers of said election in said precinct are as follows:

Polling Place: Office corner Las Flores Terrace and Trinidad Way. Inspector: Charles W. Francis Judges: Frank R. Foster and Don L. Yale

4

Section 7. The City Clerk of The City of San Diego is hereby directed to procure and have printed the requisite number of ballots and other printed matter, and to procure what-ever supplies may be necessary for use in said Special Election as may be required by law; and there is hereby appropriated out of the Special Election Fund the sum of Three Hundred Dollars (\$300.00) to meet the expenditures authorized to be made by said Clerk, and the other expenses incidental to said election.

Section 8. The City Clerk of said City is further hereby directed to cause a notice of this election to the qualified voters of said Valencia Park above described, to be published at least once a week for a period of four (4) successive weeks next preceding the date of said election, after this ordinance goes into effect, such publication to be made in The La Mesa Scout a newspaper of general circulation published in the County of San Dieg , outside of The City of San Diego.

Section 9, This ordinance shall take effect and be in force on the thirty-first day from and after its passage and approval.

AUDITOR'S CERFIFICATE. I Hereby Certify that the appropriation made, or indebtedness incurred, by reason of the provisions of the annexed ordinance, can be made or incurred without the violation of any of the provisions of the Charter of the City of San Diego, California. Dated April 18 1927.

> H. L. MOODY Auditor of the City of San Diego, California. By C. K. STOUT, Chief Deputy.

Passed and adopted by the Common Council of the City of San Diego, California, this 18th day of April, 1927, by the following vote, to-wit: AYES-Councilmen Bruschi, Heilbron, Held, Maire and Stewart NOES-None ABSENT-None and signed in open session thereof by the President of said Common Council, this 18th day of April, 1927.

JOHN L. BACON President of the Common Council of the City of San Diego, California. I HEREBY CERTIFY that the foregoing ordinance was by a two-thirds vote of all the members of the said Common Council, present, put on its final passage at its first reading, this 18th day of April, 1927.

ALLEN H. WRIGHT City Clerk of the City of San Diego, California, and Ex-Officio Clerk of the Common Council of the said City of San Diego. (SEAL) By FRED W. SICK Deputy.

I HEREBY APPROVE the foregoing ordinance this 18th day of April-1927. JOHN L. BACON

Mayor of the City of San Diego, California.

345

ALLEN H. WRIGHE City Clerk of the City of San Diego, California. By FRED W. SICK

(SEAL) Attest:

Deputy.

I HEREBY CERTIFY that the above and foregoing is a full, true and correct copy of Ordinances Nos. 11018, 11019, 11020, 11021, 11022, of the Ordinances of the City of San Diego, California, as adopted by the Common Council of said City on the 18th day of April, 1927, and approved by the Mayor of said City on the 18th day of April, 1927.

ALLEN H. WRIGHT By <u>August M. Wadstrom</u> Deputy. By <u>By Minne</u> . City Clerk of the City of San Diego, California.

ORDINANCE NO. 11023 . AN ORDINANCE AUTHORIZING THE HARBOR COMMISSION OF THE CITY OF SAN DIEGO TO ENPER INTO A LEASE WITH THE RICHFIELD OIL COMPANY FOR CERTAIN TIDE LANDS. OF THE CITY OF SAN DIEGO.

BE IT ORDAINED By the Common Council of The City of San Diego, as follows: Section 1. That the Harbor Commission of said City be, and it hereby is authorized and empowered to enter into a lease with the Richfield Oil Company for that certain portion of the tide lands of The City of San Diego, described as follows:

Commencing at an iron pin located 13 feet southwesterly from and at right angles to the center line of Colton Avenue and 13 feet northwesterly from and at right angles to the center line of Crosby Street; thence S. 39° 18' 15" W. along a line distant 13 feet from and parallel to the center line of said Crosby Street to the southwesterly prolongation thereof, a distance of 721.74 feet to a point; thence N. 51° 37' 50" W. a distance of 117 feet to a point; thence S. 39° 18' 15" W. a distance of 26.27 feet to a point on the Mean High Tide Line of the Bay of San Diego, as per Map of same filed in the Recorder's office of San Diego County, California December 14, 1922, the last mentioned point on the Mean High Tide Line being the true point of beginning of the following described property: thence S.39° 18' 15" W. a distance of 218.17 feet to a point on the U.S.Bulkhead Line as established in 1912, said point being N. 50° 50' W. a distance of 820.74 feet from Station No. 110 of said Bulkhead Line; thence continuing S. 39° 18' 15"W. a distance of 1000 feet to a point on the U.S. Pierhead Line, said point being N. 50° 50' W. a distance of 875.72 feet from Station No. 206 of said Pierhead Line; thence N. 50° 50' W. along said Pierhead Line 65 feet to a point; thence N. 39º 18' 15" E. 1000 feet to the aforementioned Bulkhead Line; thence continuing N. 39º 18' 15" E. a distance of 218.38 feet to a point on the aforementioned Mean High Tide Line; thence S. 50° 38' 50" E. along said Mean High Tide Line a distance of 65 feet to the true point of beginning; being a strip of land 65 feet wide extending from the Mean High Tide Line to the U.S.Pierhead Line.

Section 2. Said lease shall be for a period of five years from and after February 1, 1926, and shall provide for rental at the rate of fifty dollars (\$50.00) per month, payable monthly in advance on the first day of each and every month of the term. Section 3. Said lease shall further provide that it may be changed or modified at any time during its term by the Common Council or the people of The City of San Diego, and shall contain all of the restrictions provided by general law.

Section 4. The demised premises shall be used for the purpose of a wharf and pipe lines for receiving and delivering gasoline shipments by water.

Section 5. The lease hereby authorized shall not be transferable without the consent of the City of San Diego expressed by ordinance.

Section 6. This ordinance shall take effect and be in force on the thirty-first day from and after its passage and approval.

Passed and adopted by the Common Council of the City of San Diego, California, this 18th day of April, 1927, by the following vote, to-wit: AYES-Councilmen Bruschi, Heilbron, Held, Maire and Stewart

NOES-None

(SEAL)

ABSENT-None

and signed in open session thereof by the President of said Common Council, this 18th day of April, 1927. . .

JOHN L. BACON President of the Common Council of the City of San Diego, California, I HEREBY CERFIFY that the foregoing ordinance was by a two-thirds vote of all the members of the said Common Council, present, put on its final passage at its first reading, this 18th day of April, 1927.

> ALLEN H. WRIGHT City Clerk of the City of San Diego, California, and Ex-Officio Clerk of the Common Council of the said City of San Diego. By FRED W. SICK

Deputy.

I HEREBY APPROVE the foregoing ordinance this 21st day of April, 1927. JOHN L. BACON

(SEAL) Attest:

Mayor of the City of San Diego, California.

ALLEN H. WRIGHT City Clerk of the City of San Diego, California. By FRED W. SICK

Deputy.

O R D I N AN C E NO. 11024 AN ORDINANCE GRANTING SHORE BOAT PRIVILEGES AT THE FOOT OF FIFTH STREEP IN THE CITY OF SAN DIEGO, CALI-FORNIA, TO THE UNITED WATER TAXI COMPANY, AND PRO-VIDING FOR THE REGULATION OF SAID BUSINESS BY THE HARBOR COMMISSION OF THE CITY OF SAN DIEGO.

BE IT ORDAINED By the Common Council of the City of San Diego, California, as follows:

Section 1. That the United Water Taxi Company be, and it hereby is authorized to conduct the business of operating shore boats from the wharf of the Star and Crescent Boat Company; and from the Santa Fe wharf at the foot of Market Street, and from the float at the foot of Broadway, in the City of San Diego, for a period of five years from and after the passage and approval of this ordinance.

Section 2. The said The United Water Taxi Company shall maintain ticket offices on the float at the foot of Market Street, in the City of San Diego, and furnish and maintain suitable landing floats at the foot of Fifth Street and at the Santa Fe wharf at the foot of Market Street, at which all Navy boats will be allowed to land free of charge.

Section 3. The operations of the United Water Taxi Company shall at all times be under the supervision and control of the Harbor Commission of The City of San Diego, which said Commission may make any reasonable regulation of said business consistent with the public safety and welfare.

Section 4. This privilege and authority is granted upon the condition that the grantee pay to The City of San Diego the sum of one hundred and fifty dollars (\$150.00) per month on the first day of each month in advance, which sum may, during the duration of this grant, be increased by order of the Harbor Commission of the Common Council of The City of San Diego.

Section 5. If at any time the floats maintained by the grantee herein shall interfere with harbor development, the grantee shall, upon reasonable notice, move the same at its own expense, as required by the Harbor Commission.

Section 6. This ordinance shall take effect and be in force on the thirty-first day after its passage and approval.

Passed and adopted by the Common Council of the City of San Diego, California, this 18th day of April, 1927, by the following vote, to-wit: AYES-Councilmen Bruschi, Heilbron, Held, Maire and Stewart

NOES-None ABSENT-None

(SEAL)

and signed in open session thereof by the President of said Common Council, this 18th day of April, 1927.

JOHN L. BACON

President of the Common Council of the City of San Diego, California. I HEREBY CERTIFY that the foregoing ordinance was by a two-thirds vote of all the members of the said Common Council, present, put on its final passage at its first reading, this 18th day of April, 1927.

> ALLEN H. WRIGHT City Clerk of the City of San Diego, California, and Ex-Officio Clerk of the Common Council of the said City of San Diego. By FRED W. SICK

Deputy. I HEREBY APPROVE the foregoing ordinance this 21st day of April, 1927. JOHN L. BACON

, Mayor of the City of San Diego, California. (SEAL) Attest: ALLEN H. WRIGHT

Cify Clerk of the City of San Diego, California. By FRED W. SICK Deputy.

> O R D I N A N C E NO. 11025 AN ORDINANCE APPROPRIATING THE SUM OF \$1500.00 FROM THE GENERAL FUND FOR THE PURPOSE OF EXTENDING THE SEWER OUTFALL AT THE FOOT OF BERMUDA STREEP.

BE IT ORDAINED, By the Common Council of The City of San Diego, as follows: Section 1. That the sum of One Thousand Five Hundred Dollars (\$1500.00), or so much thereof as may be necessary, be, and the same is hereby set aside and appropriated out of the General Fund of The City of San Diego, for the purpose, only and exclusively, of extending the sewer outfall at the foot of Bermuda Street, in the City of San Diego, California.

Section 2. This ordinance shall take effect and be in force on the thirty-first day from and after its passage and approval.

AUDITOR'S CERTIFICATE. I Hereby Certify that the appropriation made, or indebtedness incurred, by reason of the provisions of the annexed ordinance, can be made or incurred without the violation of any of the provisions of the Charter of The City of San Diego, California. Dated April 18 1927.

> H. L. MOODY Auditor of the City of San Diego, California. By C. K. STOUT, Chief Deputy.

Passed and adopted by the Common Council of the City of San Diego, California, this 18th day of April, 1927, by the following vote, to-wit: AYES-Councilmen Bruschi, Heilbron, Held, Maire and Stewart NOES-None ABSENT- None and signed in open session thereof by the President of said Common Council, this 18th day of April, 1927. JOHN L. BACON

President of the Common Council of the City of San Diego, California.

I HEREBY CERTIFY that the foregoing ordinance was by a two-thirds vote of all the members of the said Common Council, present, put on its final passage at its first reading, this 18th day of April, 1927. ALLEN H. WRIGHT City Clerk of the City of San Diego, California, and Ex-Officio Clerk of the Common Council of the said City of San Diego. (SEAL) By FRED W. SICK Deputy. I HEREBY APPROVE the foregoing ordinance this 21st day of April, 1927. JOHN L. BACON (SEAL) Attest: Mayor of the City of San Diego, California. ALLEN H. WRIGHT City Clerk of the City of San Diego, California. By FRED W. SICK Deput y. I HEREBY CERTIFY that the above and foregoing is a full, true and correct copy of Ordinances Nos. 11023, 11024, 11025, of the Ordinances of the City of San Diego, California, as adopted by the Common Council of said City on the 18th day of April, 1927, and approved by the Mayor of said City on the 21st day of April, 1927. ALLEN H. WRIGHT City Clerk of the City of San Diego, California. Hadstrom Deputy. By mrs H.

O R D I N A N C E NO. 11026 AN ORDINANCE CREATING THE POSITION OF CAPTAIN OF POLICE IN THE POLICE DEPARTMENT OF THE CITY OF SAN DIEGO, AND FIXING THE SALARY APPURTENANT THERETO.

BE IT ORDAINED, By the Common Council of The City of San Diego, as follows: Section 1. That the position of Captain of Police in the Police Department of The City of San Diego be, and the same is hereby created.

Section 2. That the compensation to be paid to said Captain of Police shall be Two Hundred Fifty Dollars (\$250.00) per month, payable out of Item 1111, Series B, Police Department Fund of said City.

Section 3. This ordinance shall take effect and be in force on the thirty-first day from and after its passage and approval.

AUDITOR'S CERTIFICATE. I Hereby Certify that the appropriation made, or indebtedness incurred, by reason of the annexed ordinance, can be made or incurred without the violation of any of the provisions of the Charter of the City of San Diego, California. Dated 4-16-1927.

H. L. MOODY

347

Auditor of the City of San Diego, California. Passed and adopted by the Common Council of the City of San Diego, California, this 18th day of April, 1927, by the following vote, to-wit: AYES-Councilmen Bruschi, Heilbron, Held, Maire and Stewart

NOES-None ABSENT-None

and signed in open session thereof by the President of said Common Council, this 18th day of April, 1927.

JOHN L. BACON

President of the Common Council of the City of San Diego, California. I HEREBY CERTIFY that the foregoing ordinance was by a two-thirds vote of all the members of the said Common Council, present, put on its final passage at its first reading, this 18th day of April, 1927.

ALLEN H. WRIGHT

City Clerk of the City of San Diego, California, and Ex=Officio Clerk of the Common Council of the said City of San Diego.

(SEAL)

(SEAL) Attest:

By FRED W. SICK

JOHN L. BACON

Mayor of the City of San Diego, California.

Deputy. I HEREBY APPROVE the foregoing ordinance this 20th day of April, 1927.

ALLEN H. WRIGHT City Clerk of the City of San Diego, California. By FRED W. SICK Deputy.

I HEREBY CERTIFY that the above and foregoing is a full, true and correct copy of Ordinance No. 11026, of the Ordinances of the City of San Diego, California, as adopted by the Common Council of said City on the 18th day of April, 1927, and approved by the Mayor of said City on the 20th day of April, 1927.

> ALLEN H. WRIGHT City Clerk of the City of San Diego, California.

ORDINANCE NO. 11027 AN ORDINANCE APPROPRIATING THE SUM OF \$1200.00 FROM THE RESERVE FUND OF THE CITY OF SAN DIEGO, FOR THE PURPOSE OF PROVIDING COMPENSATION FOR EMPLOYEES OF THE CITY OF SAN DIEGO ENGAGED TO AID THE CITY CIERK IN CORRECTING THE ASSESSMENT ROLL FOR THE YEAR 1927.

BE IT ORDAINED By the Common Council of The City of San Diego, as follows: Section 1. That the sum of twelve hundred dollars (\$1200.00), or so much thereof as may be necessary, be, and the same is hereby set aside and appropriated out of the Reserve Fund of The City of San Diego for the purpose only and exclusively of providing compensation for additional employees of The City of San Diego engaged for the purpose of aiding the City

348		
Clerk in correcting the assessment roll for the year Section 2. This ordinance shall be effective and approval. It is one of urgency, and one for the and safety. The reasons constituting such urgency of The City of San Diego in equalizing the assessme many changes in said roll that it is necessary to a the City Clerk to enter said changes in said assess sufficient to return said roll to the City Auditor. AUDITOR'S CERTIFICATE. I Hereby Certify the incurred, by reason of the provisions of the annexe out the violation of any of the provisions of the City Dated 4-25-1927.	ve from and after the date of he preservation of the publi are as follows: The Board ent roll for the year 1927 a employ additional help in or sment roll and complete the hat the appropriation made, ed ordinance, can be made or	c peace, health of Equalization withorized so der to enable same in time or indebtedness incurred with-
	-wit : Stewart	ifornia, this
	n its final passage at its i	of all the
(SEAL) City Clerk of the City Clerk of the Common Cou	ALLEN H. WRIGHF of San Diego, California, a ncil of the said City of Sa By FRED W. SICK, Depu	n Diego.
I HEREBY APPROVE the foregoing ordinance the (SEAL) Attest: Mayor of ALLEN H. WRIGHT City Clerk of the City of San Diego, California. By FRED W. SICK, Deputy.		
I HEREBY CERTIFY that the above and foregoin Ordinance No. 11027 of the Ordinances of the City of the Common Council of said City on the 25th day of of the said City on the 25th day of April, 1927.	of San Piego, California, as	adopted by
City Cle By Ing	erk of the City of San Diego	Deput y.
ORDINANCE ORDINANCE AMENDING AND RE-ENAG ORDINANCE NO. 9668 OF THE CITY OF OCTOBER 14, 1924 AND APPROVED OCT TITIED: "AN ORDINANCE AUTHORIZING WILLIAM S. PHILLIPS TO E. A. EDMO CORPORATION, OF A LEASE OWNED BY OF A CERTAIN PORTION OF THE TIDE SAN DIEGO; AND INCREASING THE REI AUTHORIZING THE SUBLETTING THEREO	TING SECTION 2 OF F SAN DIEGO, PASSED FOBER 16, 1924, EN- G THE TRANSFER BY ONDS COMPANY, A WILLIAM S. PHILLIPS, LANDS OF THE BAY OF NT AL THEREOF, AND	
BE IT ORDAINED By the Common Council of Th	he City of San Diego, Califo	rnia, as
follows: Section 1. That Section 2 of Ordinance No. October 14, 1924 and approved October 16, 1924, and transfer by William S. Philling to E. A. Edmonds Co.	9668 of the City of San Die d entitled: "An Ordinance au	go, passed thorizing the

transfer by William 5. Phillips to E. A. domonds company, a by William S. Phillips, of a certain portion of the tide lands of the Bay of San Diego; and increasing the rental there of, and authorizing the subletting thereof", be amended and reenacted to read as follows: "Section 2. That the rental for said premises from and after the taking effect of this ordinance shall be and is hereby fixed at two and one-half cents $(2-1/2\phi)$ per square foot per year until August 1st, 1925, or until such other and further time as rentals of tide lands in the Bay of San Diego may be readjusted to a scale adopted by the Harbor Commission of The City of San Diego. All rentals shall be paid monthly in advance on the first day of each and every month." Section 2. This ordinance shall take effect and be in force on the thirty-first day from and after its passage and approval. Passed and adopted by the Common Council of the City of San Diego, California, this 25th day of April, 1927; by the following vote, to-wit: AYES-Councilmen Bruschi, Heilbron, Held, Maire and Stewart NOE S-None ABSEM -None and signed in open session thereof by the President of said Common Council, this 25th day of April, 1927. JOHN L. BACON President of the Common Council of the City of San Diego, California. I HEREBY CERFIFY that the foregoing ordinance was by a two-thirds vote of all the members of the said Common Council, present, put on its final passage at its first reading, this 25th day of April, 1927. ALLEN H. WRIGHT City Clerk of the City of San Diego, California, and Ex-Officio Clerk of the Common Council of the said City of San Diego. (SEAL)

By FRED W. SICK Deputy. I HEREBY APPROVE the foregoing ordinance this 26th day of April, 1927. JOHN L. BACON

• (SEAL) Mayor of the City of San Diego, California. Attest: ALLEN H. WRIGHT City Clerk of the City of San Diego, California.

By FRED W. SICK

Deputy.

O R D I N A N C E NO. 11029 AN ORDINANCE PROVIDING FOR THE LEASING BY PUBLIC AUCTION OF LAND BELONGING TO THE CITY OF SAN DIEGO, NOT DEDICATED OR RESERVED TO PUBLIC USE.

WHEREAS, the Common Council of The City of San Diego is of the opinion that the land herein described, and which is not dedicated or reserved to public use, and is owned by The City of San Diego, should be leased to provide income and revenue for the City, NOW, THEREBORE,

BE IT ORDAINED By the Common Council of The City of San Diego, as follows:

Section 1. That the Superintendent of the Purchasing Department of The City of San Diego be, and he hereby is authorized and directed to sell at public auction a lease of the following described property belonging to The City of San Diego, to-wit:

Those portions of Lots 11 and 12 of Block 159, Middletown, shown by the record in the office of the City Clerk of the City of San Diego.

Section 2. Said sale shall be at public auction after publication of notice there of for at lease three weeks, and said lease shall be for a period to expire November 1, 1927. Said lease shall be sold to the highest responsible bidder.

Section 3. The lease herein authorized shall provide that the Common Council of The City of San Diego shall have the right at any time before the expiration thereof, to terminate said lease upon payment to the Lessee of any damages caused by such termination.

Section 4. Said lease, before execution on behalf of the City of San Diego, shall be approved by the Common Council and the execution thereof authorized by resolution.

Section 5. This ordinance shall take effect and be inforce on the thirty-first day from and after its passage and approval. .

AUDITOR'S CERTIFICATE. I Hereby Certify that the appropriation made, or indebtedness incurred, by reason of the provisions of the annexed ordinance, can be made or incurred with out the violation of any of the provisions of the Charter of the City of San Diego, California. Dated 4-23-1927.

H. L. MOODY

Auditor of the City of San Diego, California. Passed and adopted by the Common Council of the City of San Diego, California, this 25th day of April, 1927, by the following vote, to-wit: AYES-Councilmen Bruschi, Heilbron, Held, Maire and Stewart NOES-None ABSENT-None and signed in open session thereof by the President of said Common Council, this 25th day of

JOHN L. BACON

President of the Common Council of the City of San Diego, California I HEREBY CERTIFY that the foregoing ordinance was by a two-thirds vote of all the members of the said Common Council, present, put on its final passage at its first reading, this 25th day of April, 1927.

ALIEN H. WRIGHT City Clerk of the City of San Diego, California, and Ex-Officio (SEAL) Clerk of the Common Council of the said City of San Diego. By FRED W. SICK

Deputy. I HEREBY APPROVE the foregoing ordinance this 26th day of April, 1927. JOHN L. BACON

(SEAL) Attest: Mayor of the City of San Diego, California. ALLEN H. WRIGHT

City Clerk of the City of San Diego, California. By FRED W. SICK

De put y.

April, 1927.

ORDINKANCE NO. 11030

AN ORDINANCE ESTABLISHING THE GRADE OF THE ALLEY IN BLOCK 74, UNIVERSITY HEIGHES, IN THE CITY OF SAN_DIEGO, CALIFORNIA, BETWEEN THE NORTHERLY LINE OF MEADE AVENUE AND THE SOUTHERLY LINE OF MONROE AVENUE.

BE IT ORDAINED, by the Common Council, of the City of San Diego, California, as follows:

Section 1. That the grade of the alley in Block 74, University Heights in the City of San Diego, California, between the northerly line of Meade Avenue and the southerly line of Monroe Avenue, be, and the same is hereby established as follows:

At the intersection of the easterly line of said alley with the northerly line of Meade Avenue, establish the grade at 328.80 feet.

At a point on the easterly line of said alley distant 80 feet northerly from the northerly line of Meade Avenue, establish the grade at 330.20 feet; at a point on the easterly line of said alley distant 360 feet northerly from the last named point, at 331.00 feet; at a point on the easterly line of said alley distant: 140 feet northerly from the last named point, at 333.80 feet.

At the intersection of the easterly line of said alley with the southerly line of Monroe Avenue, establish the grade at 333.60 feet.

At the intersection of the westerly line of said alley with the northerly line of Meade Avenue, establish the grade at 328.35 feet.

At a point on the westerly line of said alley distant 40 feet northerly from the northerly line of Meade Avenue, establish the grade at 329.00 feet; at a point on the west-erly line of said alley distant 320 feet northerly from the last named point, at 330.00 feet; at a point on the westerly line of said alley distant 80 feet northerly from the last named point, at 330.60 feet; at a point on the westerly line of said alley distant 140 feet northerly from the last named point, at 333.50 feet.

350At the intersection of the westerly line of said alley with the southerly line of Monroe Avenue establish the grade at 332.80 feet. Section 2. And the grades of said alley between the points hereinbefore mentioned shall have a uniform ascent and descent; all of said grade elevations to be above the datum line of levels as fixed by Ordinance No. 3950 of the Ordinances of said City. Section 3. This Ordinance shall take effect and be in force immediately upon its passage and approval. Passed and adopted by the Common Council of the City of San Diego, California, this 25th day of April, 1927, by?the following vote, to-wit: AYES-Councilmen Bruschi, Heilbron, Held, Maire and Stewart NOES-None ABSEMP-None and signed in open session thereof by the President of said Common Council, this 25th day of of April, 1927. JOHN L. BACON President of the Common Council of the City of San Diego, California I HEREBY CERTIFY that the foregoing ordinance was by a two-thirds vote of all the members of the said Common Council, present, put on its final passage at its first reading, this 25th day of April, 1927. ALLEN H. WRIGHT City Clerk of the City of San Diego, California, and Ex-Officio (SEAL) Clerk of the Common Council of the said City of San Diego. By FRED W. SICK Deput y. I HEREBY APPROVE the foregoing ordinance this 26th day of April-1927. JOHN L. BACON Mayor of the City of San Diego, California. (SEAL) Attest: ALLEN H. WRIGHT City Clerk of the City of San Diego, California. BY FRED W. SICK Deputy. ORDINANCE NO. 11031 AN ORDINANCE APPROPRIATING THE SUM OF \$11,937.00 FROM THE WATER DEPRECIATION FUND FOR THE PURPOSE OF REPLAC-ING DEPRECIATED MAINS ON CERTAIN STREETS. BE IT ORDAINED, By the Common Council of The City of San Diego, as follows: Section 1. That the sum of Nine Thousand Nine Hundred and Twenty-two Dollars (\$9,922.00), or so much the roof as may be necessary, be, and the same is here by set aside and appropriated out of the Water Depreciation Fund for the purpose of replacing depreciated water mains in GEORGIA STREET, between Madison Avenue and University Avenue. Section 2. That the sum of Five Hundred and Fifty Dollars (\$550,00), or so much thereof as may be necessary, be, and the same is hereby set aside and appropriated out of the Water Depreciation Fund for the purpose of replacing depreciated water mains in MONFECITO WAY, between Jackdaw Street and Ibis Street. Section 3. That the sum of Seven Hundred Dollars (\$700.00), or so much thereof as may be necessary, be, and the same is hereby set aside and appropriated out of the Water Depreciation Fund for the purpose of replacing depreciated water mains in MADISON AVENUE, between Hawley Boulevard and 35th Street. Section 4. That the sum of Seven Hundred and Sixty-five Dollars (\$765.00), or so much there of as may be necessary, be, and the same is here by set aside and appropriated out of the Water Depreciation Fund for the purpose of replacing depreciated water mains in MADI SON AVENUE, between 31 st Street and the Alley east of 31st Street. Section 5. This ordinance shall take effect and be inforce on the thirty-first day from and after its passage and approval. AUDITOR'S CERTIFICATE. I Hereby Certify that the appropriation made, or indebtedness incurred, by reason of the provisions of the annexed ordinance, can be made or incurred without the violation of any of the provisions of the Charter of the City of San Diego, California, Dated April 22, 1927. H. L. MOODY Auditor of the City of San Diego, California. By C. K. STOUT Chf. Dep. Passed and adopted by the Common Council of the City of San Diego, California, this

25th day of April, 1927, by the following vote, to-wit:

	AYES-Councilmen Bruschi, Heilbron, Held, Maire and Stewart	
	NOES-None ABSENT-None	
	and signed in open session thereof by the President of said Common Council, this 25th day	
	of April, 1927.	
	JOHN L. BACON President of the Common Council of the City of San Diego, Californis	
	I HEREBY CERTIFY that the foregoing ordinance was by a two-thirds vote of all the	2.0
	members of the said Common Council, present, put on its final passage at its first reading, this 25th day of April, 1927.	
	ALLEN H. WRICHT	
	City Clerk of the City of San Diego, California, and Ex-Officio	
	(SEAL) Clerk of the Common Council of the said City of San Diego. By FRED W. SICK	
•	De put y.	
	I HEREBY APPROVE the foregoing ordinance this 26th day of April, 1927.	
	JOHN L. BACON (SEAL) Attest: Mayor of the ^C ity of San Diego, California.	-
	ALLEN H. WRIGHT	
	City ^C lerk of the City of San Diego, ^C alifornia. By FRED W. SICK	
	Deputy.	:

•

ORDINANCE AUTHORIZING THE HARBOR COMMISSION OF THE CITY OF SAN DIEGO TO ENTER INFO A LEASE WITH THE SPRECKELS COMMERCIAL COMPANY FOR CERTAIN TIDE LANDS OF THE CITY OF SAN DIEGO FOR A PERIOD OF FIFTEEN YEARS.

BE IT ORDAINED By the Common Council of The City of San Diego, as follows: Section 1. That the Harbor Commission of The City of San Diego be, and they are hereby authorized and empowered to enter into an agreement of lease with the Spreckels Commercial Company, a corporation, for certain of the tide lands of the City of San Diego, described as follows:

That certain portion of the tide lands of The City of San Diego, approximately 200 feet by 450 feet in dimension, shown upon the blue print map attached to the application of the Spreckels Commercial Company, on file in the office of the City Clerk of said City, under Document No. 196056.

Section 2. Said lease shall be for a period of fifteen years from and after the first day of November, 1926.

Section 3. Said lease shall provide for rental at the rate of one and one-half cents (1-1/2c) per square foot per year for the first five years, payable monthly, in equal installments, in advance. Rental for the remainder of the term to be fixed at the expiration of the said first five years.

Section 4. Said lease shall provide that the demised premises to be used for the purpose of storing and selling and dealing in building materials, grain, hay, coal, coke, wood, fertilizers and other merchandise of a similar nature, and for no other purpose. And the Lessee shall have, and it is hereby granted the right to construct and maintain an **apron** wharf not to exceed 58 feet in width by 300 feet in length, paralleling the bulkhead lengthwise and opposite the property leased to it.

Section 5. Said lease shall not be assignable nor transferable without the consent of the Common Council by ordinance duly expressed.

Section 6. Said lease shall reserve to the Common Council and the people of the City of San Diego the right to modify, terminate or change said lease at any time during the term thereof, and shall be in all respects subject to the restrictions imposed by law.

Section 7. This ordinance shall take effect and be in force on the thirty-first day from and after its passage and approval.

Passed and adopted by the Common Council of the City of San Diego, California, this 25th day of April, 1927, by the following vote, to-wit:

AYES-Councilmen Bruschi, Heilbron, Held, Maire and Stewart

NOES-None

ABSENT -None

(SEAL)

and signed in open session thereof by the President of said Common Council, this 25th day of April, 1927.

JOHN L. BACON

President of the Common Council of the City of San Diego, California. I HEREBY CERTIFY that the foregoing ordinance was by a two-thirds vote of all the members of the said Common Council, present, put on its final passage at its first reading, this 25th day of April, 1927.

> ALLEN H. WRIGHT City Clerk of the City of San Diego, California, and Ex-Officio Clerk of the Common Council of the said City of San Diego. By FRED W. SICK,

Deputy.

351

. I HEREBY APPROVE the foregoing ordinance this 26th day of April-1927. JOHN L. BACON

(SEAL) Attest: Mayor of the City of San Diego, California. ALLEN H. WRIGHT City Clerk of the City of San Diego, California.

By FRED W. SICK

Deputy.

ORDINANCE AUTHORIZING THE SUPERINTENDENT OF THE PURCHASING DEPARTMENT TO SELL, AT PUBLIC AUCTION SIX RANGE COWS AND ONE DURHAM BULL, BELONGING TO THE OPERATING DEPARTMENT OF THE CITY OF SAN DIEGO.

BE IT ORDAINED By the Common Council of The City of San Diego, as follows:

Section 1. That the Superintendent of the Purchasing Department of The City of San Diego be, and he is hereby authorized and **directed** to sell, at public auction, after advertising for five days, six (6) range cows and one (1) Durham Bull, belonging to the Operating Department of The City of San Diego, and which is unnecessary for the use of said City.

Section 2. This ordinance shall take effect and be in force on the thirty-first day from and after its passage and approval.

AUDITOR'S CERTIFICATE. I Hereby Certify that the appropriation made, or indebtedness incurred, by reason of the provisions of the annexed or dinance, can be made or incurred without the violation of any of the provisions of the Charter of the City of San Diego, California. Dated 4-25-1927.

> H. L. MCODY -Eventions of the Chaudiforeof^Dtheofity of San Diego, California.

Passed and adopted by the Common Council of the City of San Diego, California, this 25th day of April, 1927, by the following vote, to-wit: AYES-Councilmen Bruschi, Heilbron, Held, Maire and Stewart NOES-None

ABSEM -None

and signed in open session thereof by the President of said Common Council, this 25th day of April, 1927.

JOHN L. BACON

Deputy.

President of the Common Council of the City of San Diego, California. I HEREBY CERFIFY that the foregoing ordinance was by a two-thirds vote of all the members of the said Common Council, present, put on its final passage at its first reading, this 25th day of April, 1927.

ALLEN H. WRIGHT City Clerk of the City of San Diego, California, and Ex-Officio Clerk of the Common Council of the said City of San Diego. By FRED W. SICK

(SEAL)

I HE REBY APPROVE the foregoing ordinance this 26th day of April-1927. JOHN L. BACON Attest: Mayor of the City of San Diego Califor

(SEAL) Attest: ALLEN H. WRIGHT Mayor of the City of San Diego, California.

City Clerk of the City of San Diego, California. By FRED W. SICK

Deputy.

O R D I N A N C E NO. 11034 AN ORDINANCE AUTHORIZING THE PURCHASE IN THE OPEN MARKET, WITHOUT ADVERPISING FOR BIDS, OF 850 FEET OF 24", 14'GAUGE RIVETED STEEL JOINT PIPE, AND APPROPRIATING THE SUM OF \$1650.00 FROM ORDINANCE NO. 10990. OF THE ORDINANCES OF SAID CITY IN PAYMENT THEREOF.

BE IT ORDAINED, By the Common Council of The City of San Diego, as follows: Section 1. That the Superintendent of the Purchasing Department of The City of San Diego be, and he is hereby authorized and directed to purchase in the open market, without advertising for bids, 850 feet of 24", 14 gauge riveted steel joint pipe for the reconditioning of the sump in Mission Valley; the sum of One Thousand Six Hundred Fifty Dollars (\$1650.00), or so much thereof as may be necessary, for the purchase of said pipe to be taken from the funds heret ofore appropriated and set aside by Ordinance No. 10990 of the ordinances of said City, approved March 21st, 1927.

Section 2. This ordinance shall take effect and be in force on the thirty-first day from and after its passage and approval.

AUDITOR'S CERTIFICATE. I Hereby Certify that the appropriations and or indebtedness incurred, by reason of the provisions of the annexed ordinance, can be made or incurred with out the violation of any of the provisions of the Charter of the City of San Diego, California. Dated 4-25-1927.

H. L. MOODY Auditor of the City of San Diego, California. Passed and adopted by the Common Council of the City of San Diego, California, this 25th day of April, 1927, by the following vote, to-wit: AYES-Councilmen Bruschi, Heilbron, Held, Maire and Stewart NOES-None

ABSENT-None

and signed in open session thereof by the president of said Common Council, this 25th day of April, 1927.

JOHN L. BACON

President of the Common Council of the City of San Diego, California. I HEREBY CERTIFY that the foregoing ordinance was by a two-thirds vote of all the members of the said Common Council, present, put on its final passage at its first reading, this 25th day of April, 1927.

ALLEN H. WRIGHT City Clerk of the City of San Diego, California, and Ex-Officio Clerk of the Common Council of the said City of San Diego. By FRED W. SICK

De put y.

I HEREBY APPROVE the foregoing ordinance this 26th day of April, 1927. JOHN L. BACON

(SEAL) Attest: Mayor of the City of San Diego, California.

ALLEN H. WRICHT

City Clerk of the City of San Diego, California. By FRED W. SICK

Deputy.

ORDINANCE NO. 11035

AN ORDINANCE APPROPRIATING THE SUM OF \$301.94 FROM THE STREET IMPROVEMENT FUND FOR THE PURPOSE OF RE-PAIRING HARASTHY STREET, BETWEEN CALIFORNIA STREET AND KURTZ STREET, IN THE CITY OF SAN DIEGO.

BE IT ORDAINED, By the Common Council of The City of San Diego, as follows: Section 1. That the sum of Three Hundred One and 94/100 Dollars (\$301.94), or so much thereof as may be nexeccary, be, and the same is hereby set aside and appropriated out of the Street Improvement Fund for the purpose only and exclusively of repairing HARASTHY STREET, between California Street and Kurtz Street, in the City of San Diego. Section 2. This ordinance shall take effect and be in force on the thirty-first day from and after its passage and approval. AUDITOR'S CERTIFICATE. I Hereby Certify that the appropriation made, or indebtedness incurred, by reason of the provisions of the annexed ordinance, can be made or incurred without the violation of any of the provisions of the Charter of the City of San Diego, California. Dated 4-25-1927. H. L. MOODY Auditor of the City of San Diego, California. Passed and adopted by the Common Council of the City of San Diego, California, this 25th day of April, 1927, by the following vote, to-wit: AYES-Councilmen Bruschi, Heilbron, Held, Maire and Stewart NOES-N_ne ABSENT -None and signed in open session thereof by the President of said Common Council, this 25th day of April, 1927. JOHN L. BACON President of the Common Council of the City of San Diego, California. I HEREBY CERPIFY that the foregoing ordinance was by a two-thirds vote of all the members of the said Common Council, present, put on its final passage at its first reading, this 25th day of April, 1927. . ALLEN H. WRIGHT City Clerk of the City of Sans Diego, California, and Ex-Officio Clerk of the Common Council of the said City of San Diego. (SEAL) By FRED W. SICK Deputy.

I HEREBY APPROVE the foregoing ordinance this 26th day of April, 1927.

JOHN L. BACON

(SEAL) Attest: ALLEN H. WRIGHT

Mayor of the City of San Diego, California.

353

ALLEN H. WRIGHT City Clerk of the City of San Diego, California. By FRED W. SICK

Deputy.

ORDINANCE NO. 11036

AN ORDINANCE APPROPRIATING THE. SUM OF \$1260.00 FROM THE WATER DEPRECIATION FUND FOR THE PURPOSE OF RE-PLACING DEPRECIATED WATER SERVICES IN BANCROFT STREEF, ALLEY IN BLOCK 64, PARK VILLAS; AND CURLEW STREEF.

BE IT ORDAINED, By the Common Council of The City of San Diego, as follows: Section 1. That the sum of Nine Hundred Dollars (\$900.00), or so much thereof as may be necessary, be, and the same is hereby set aside and appropriated out of the Water Depreciation Fund for the purpose only and exclusively of replacing depreciated water services in BANCROFT STREET, from 32nd Street to 33rd Street, in the City of San Diego. Section 2. That the sum of Two Hundred Twenty-five Dollars (\$225.00), or so much

Section 2. That the sum of Two Hundred Twenty-five Dollars (\$225.00), or so much thereof as may be necessary, be, and the same is hereby set aside and appropriated out of the Water Depreciation Fund for the purpose only and exclusively of replacing.depreciated water services in ALLEY IN BLOCK 64, PARK VILLAS, in the City of San Diego. Section 3. That the sum of One Hundred Thirty-five Dollars (\$135.00), or so much

Section 3. That the sum of One Hundred Thirty-five Dollars (\$135.00), or so much thereof as may be necessary, be, and the same is hereby set aside and appropriated out of the Water Depreciation Fund for the purpose only and exclusively of replacing depreciated water services in CURLEW STREEF, between Pennsylvania Avenue and Reynard Way, in the City of San Diego.

Section 4. This ordinance shall take effect and be inforce on the thirty-first day from and after its passage and approval.

AUDITOR'S CERTIFICATE. I Hereby Certify that the appropriation made, or indebretneds incurred, by reason of the provisions of the annexed ordinance, can be made or incurred without the violation of any of the provisions of the Charter of the City of San Diego, California. Dated. 4-25-1927.

H. L. MOODY

Auditor of the City of San Diego, California. Passed and adopted by the Common Council of the City of San Diego, California, this 25th day of April, 1927; by the following vote, to-wit: AYES-Councilmen Bruschi, Heilbron, Held, Maire and Stewart NOES-None ABSEMT-None

and signed in Open session thereof by the President of said Common Council, this 25th day of April, 1927.

JOHN L. BACON

President of the Common Council of the City of San Diego, California I HEREBY CERTIFY that the foregoing ordinance was by a two-thirds vote of all the members of the said Common Council, present, put on its final passage at its first reading, this 25th day of April, 1927.

ALLE N H. WRIGHT

City Clerk of the City of San Diego, California, and Ex-Officio Clerk of the Common Council of the said City of San Diego.

(SEAL)

By FRED W. SICK Deput y.

I HEREBY APPROVE the foregoing ordinance this 26th day of April, 1927. JOHN L. BACON

(SEAL) Attest: Mayor of the City of San Diego, California.

City Clerk of the City of San Diego, California. By FRED W. SICK

Deputy.

ORDINANCE NO. 11037

AN ORDINANCE APPROPRIATING THE SUM OF \$8,000.00 FROM THE FUNDS HEREFOFORE SET ASIDE BY ORDINANCE NO.10937, APPROVED MARCH 2, 1927, FOR THE PURPOSE OF PROVIDING FUNDS FOR ENGINEERING. INSPECTION AND SUPERVISION.

TOGETHER WITH EXPENSES INCIDENTAL THEREFO, OF WORK IN CONNECTION WITH THE CONSTRUCTION OF THE SAN VICENTE-SUTHERLAND WATER PROJECTS.

BE IT ORDAINED By the Common Council of "he City of San Diego, as follows: Section 1. That the sum of eight thousand dollars (\$8000.00), or so much thereof as may be necessary, be, and the same is hereby set aside and appropriated out of the funds heretofore set aside and appropriated by Ordinance No. 10937 of the ordinances of said City, entitled, "An Ordinance appropriating the sum of \$20,000.00 from the Sutherland Dam Bond Fund of The City of San Diego, for the purpose of providing funds for engineering, inspection and supervision of work in connection with the construction of the Sutherland Dam," approved March 2, 1927, for the purpose only and exclusively of providing funds for engineering, inspection and superivision, together with incidental expenses in connection with such engineering, inspection and superivision, of the work in connection with the construction of the San Vicente-Sutherland water projects.

Section 2. This is an ordinance for the immediate preservation of the public peace, health and safety, and one of urgency, and shall take effect and be in force from and after its passage and approval.

The facts constituting the urgency in this case are that the immediate construction of the San Vicente-Sutherland water projects is necessary in order to supply The City of San Diego and its inhabitants with additional water supply, and it is necessary that funds be immediately provided for engineering, inspection and supervision for this work.

AUDITOR'S CERTIFICATE. I Hereby Certify that the appropriation made, or indebtedness incurred, by reason of the provisions of the annexed ordinance, can be made or incurred without the violation of any of the provisions of the Charter of the City of San Diego, California. Dated 4-25-1927.

Auditor of the City of San Diego, California.

Passed and adopted by the Common Council of the Vity of San Diego, California, this 25th day of April, 1927, by the following vote, to-wit: AYES-Councilmem Bruschi, Heilbron, Held, Maire and Stewart NOES-None ABSENT-None and signed in open session thereof by the President of said Common Council, this 25th day of April, 1927. JOHN L. BACON President of the Common Council of the City of San Diego, California.

I HEREBY COERTIFY that the for egoing ordinance was by a two-thirds vote of all the members of the said Common Council, present, put on its final passage at its first reading, this 25th day of April, 1927. ALLEN H. WRIGHT

(SEAL) City Clerk of the City of San Diego, California, and Ex-Officio Clerk of the Common Council of the said City of San Diego. By FRED W. SICK Deputy.

I HEREBY APPROVE the foregoing ordinance this 26th day of April, 1927. JOHN L. BACON

(SEAL) Attest: . Mayor of the City of San Diego, California.

ALLEN H. WRIGHT City Clerk of the City of San Diego, California. By FRED W. SICK . Deputy.

I HEREBY CERTIFY that the above and foregoing is a full, true and correct copy of Ordinances Nos. 11028, 11029, 11030, 11031, 11032, 11033, 11034, 11035, 11036, 11037, of the Ordinances of the City of San Diego, California as adopted by the Common Council of said City the 25th day of April, 1927 and approved by the Mayor of said City on the 26th day of April, 1927.

ALLEN H. WRIGHT City Clerk of the City of San Diego, California. Deput y.

O R D I N A N C E NO. 11038 AN ORDINANCE NAMING CERPAIN UNNAMED PUBLIC HIGHWAYS, IN THE CITY OF SAN DIEGO, CALIFORNIA.

BE IT ORDAINED by the Common Council, of the City of San Diego, California, as follows:

Section 1. That that certain unnamed public highway, commonly known as Linda Vista Road, in the City of San Diego, California, from the easterly line of Block C, Silver Terrace, according to Map No. 695 filed in the office of the Recorder of San Diego County, California, to the southeasterly line of Pueblo Lot 297 of the Pueblo Lands of the City of San Diego, California, as the same lies across Blocks C, 12, 11A, 11, B, and A of said Silver Terrace, be, and the same is hereby named Linda Vista Road.

Section 2. That that certain public highway, commonly known as Linda Vista Road, in the City of San Diego, California, from the southerly line of the alley in Block A of Silver Terrace, according to Map No. 695, filed in the office of the Recorder of San Diego County, California, to the westerly line of Pueblo Lot 1100 of the Pueblo Lands of the City of San Diego, as the same lies across Block A of said Silver Terrace and across Block D of Additon to Silver Terrace, according to Map No. 430 filed in the office of the Recorder of San Diego County, California, be, and the same is hereby named Greenwood Street.

Section 3. This Ordinance shall take effect and be in force immediately upon its passage and approval.

Section 4. That all ordinances and parts of ordinances in conflict with the provisions of this ordinance be, and the same are hereby repealed.

Passed and adopted by the Common Council of the City of San Diego, California, this 29th day of April, 1927, by the following vote, to-wit:

AYES-Councilmen Bruschi, Heilbron, Held, Maire and Stewart

NOES-None

ABSENT-None and signed in open session thereof by the President of said Common Council, this 29th, day of April, 1927.

			~			<i>a</i>	
		President of	fthe Common	Council of the	City of San D	iego. ^C alif	ornia.
	T THE DEED T O EDGET O						
	I HEREBY CERTIF	i that the Id	oregoing oral	nance was by a	two-unirus vo		ne
memberra o	f the said Comm	on Council:	present put	on its final n	assage at its -	first readi	ng
			Processi jour				
This 29th	day of April,	1927.					I
	:		•	ALLE	N H. WRIGHT		
		0:4- 01	مباء محادثات كأش		o, California,	and The Off	i o i o
		· CIUN CI	ALK OL THE AT	MADDIA DEUCHIGR	o, callorida,		TOTO
(SEAL)		Clerk o	f the Common	Council of th	e said City of	San Diego.	
(· · · · · ·	រ ឆ្នាំ	RED W. SICK	6	
14 C			•	D'A T			
		•	•		Dep	uty.	
	I HEREBY APPROV	E the forego	เทต กุพสีเทลทด์ค	this 29th day	of April 192	7	
	I HUMBEL WITKOW	a due rorego.					
	•				L. BACON		
(SEAL)	Attest:		Ma.vor	of the City o	f San Diego, C	alifornia.	
, ,		·					
	ALLEN H. WRIGHT						
City Cler	k of the City o	f San Diego.	California.	•			
	By FRED W. SICK						
	DA TUTO Nº OTOV		· .	•			
		Deputy.			•		1
		- 0					
					•		

I HEREBY CERFIFY that the above and for egoing is a full, true and correct copy of Ordinance No. 11038 of the Ordinances of the ^City of San Diægo, California as adopted by the Common ^Council of said City the 29th day of April, 1927 and approved by the Mayor of said City on the 29th day of April, 1927.

ALIEN H. WRIGHT City Clerk of the City of San Diego, California. By Manual M. Manastrom Deputy.

ORDINANCE NO. 11039 AN ORDINANCE APPROPRIATING THE SUM OF \$3,000.00 FROM THE RESERVE FUND OF THE CITY OF SAN DIEGO, FOR THE PURPOSE OF PURCHASING CERTAIN EQUIPMENT FOR THE EL CAPITAN PIPE LINE, AND AUTHORIZING THE PURCHASE THERE-OF IN THE OPEN MARKET, WITHOUT ADVERTISING FOR BIDS.

WHEREAS, the public interest and necessity of The City of San Diego demand that water furnished to The City of San Diego and its inhabitants through the El Capitan pipe line be treated in order to make the same safe for domestic use; and

WHEREAS, in order to treat said water it is necessary that a Chlorinating plant be immediately installed in connection with said pipe line, and that funds be made available immediately for this work, NOW, THEREFORE,

BE IT ORDAINED By the Common Council of The City of San Diego, as follows:

Section 1. That the sum of three thousand dollars (\$3,000.00), or so much thereof as may be necessary, be, and the same is hereby set aside and appropriated out of the Reserve Fund of The City of San Diego, for the purpose only and exclusively of purchasing two (2) Wallace & Tierman Chhorinator, Type MSVM. with 3 pipe line connections and one hard-rubber valve maniford, at a total cost of \$2900.00 f.o.b. Newark, New Jersey.

Section 2. That the Superintendent of the Purchasing Department of said City be, and he is hereby authorized and directed to purchase, in the open market, without advertising for hids, the equipment hereinabove in Section 1 described.

Section 3. This is an ordinance for the immediate preservation of the public peace, health and safety, and one of urgency, and shall take effect and be in force from and after its passage and approval.

AUDITOR'S CERTIFICATE. I Hereby Certify that the appropriation made, or indebtedness incurred, by reason of the provisions of the annexed ordinance, can be made or incurred with out the violation of any of the provisions of the Charter of the City of San Diego, California. Dated 4-25-1927.

H. L. MOODY Auditor of the City of San Diego, California. Passed and adopted by the Common Council of the City of San Diego, California, this 25th day of April, 1927, by the following vote, to-wit: AYES-Councilmen Bruschi, Heilbron, Held, Maire and Stewart NOE S-None

ABSEM -None

(SEAL)

and signed in open session thereof by the President of said Common Council, this 25th day of April, 1927.

JOHN L. BACON

President of the Common Council of the City of San Diego, California I HEREBY CERTIFY that the foregoing ordinance was by a two-thirds vote of all the members of the said Common Council, present, put on its final passage at its first reading, this 25th day of April, 1927.

ALLEN H. WRIGHT

City Clerk of the City of San Diego, California, and Ex-Officio Clerk of the Common Council of the said City of San Diego. By FRED W. SICK

Deput y.

355

I HEREBY APPROVE the for egoing ordinance this 30th day of April, 1927. JOHN L. BACON (SEAL)

Mayor of the City of San Diego, California. Attest:

ALLEN H. WRIGHT City Clerk of the City of San Diego, California. By FRED W. SICK,

Deputy.

I HEREBY CERTIFY that the above and foregoing is a full, true and correct copy of Ordinance No. 11039 of the Ordinances of the City of San Diego, California, as adopted by the Common Council of said City on the 25th day of April, 1927 and approved by the Mayor of said City on the 30th day of April, 1927.

ALLEN H. WRIGHT City Clerk of the City of , San Diego, California. By August By mr. 2.

AN CERMONO. 11040

AN ORDINANCE INCREASING THE RENTAL OF CERTAIN TIDE LANDS OF THE CITY OF SAN DIEGO LEASED TO THE SAN DIEGO PACKING COMPANY.

BE IT ORDAINED By the Common Council of The City of San Diego, as follows: Section 1. That pursuant to the right reserved to the Common Council, and upon recommendation of the Harbor Commission of The City of San Diego, the rent reserved to The City of San Diego in that certain lease of tide lands dated November 21, 1917, by The City of San Diego to the San Diego Packing Company, be, and the same is hereby increased to the sum of twenty-five dollars (\$25.00) per month from January 1st, 1927, to January 1st, 1928, or until further action of the Common Council.

Section 2. this ordinance shall take effect and be in force on the thirty-first day from and after it's passage and approval.

· Passed and adopted by the Common Council of the City of San Diego, California, this 29th day of April, 1927, by the following vote, to-wit: AYES-Councilmen Bruschi, Heilbron, Held, Maire and Stewart

NOE S-None

(SEAL)

ABSENT-None

and signed in open session thereof by the President of said Common Council, this 29th day of April, 1927.

JOHN L. BACON

President of the Common Council of the City of San Diego, California. I HEREBY CERTIFY that the foregoing ordinance was by a two-thirds vote of all the members of the said Common Council, present, put on its final passage at its first reading, this 29th day of April, 1927.

> ALLEN H. WRIGHT City Clerk of the City of San Diego, California, and Ex-Officio Clerk of the Common Council of the said City of San Diego. By FRED W. SICK

> > Deputy.

356I HEREBY APPROVE the foregoing ordinance this 30th day of April, 1927. JOHN L. BACON Mayor of the City of San Diego, California. (SEAL) Attest: ALLEN H. WRIGHT City Clerk of the City of San Diego, California. By FRED W. SICK Doput y. ORDINANCE NO. 11041 AN ORDINANCE INCREASING THE RENTAL OF CERTAIN TIDE LANDS. OF THE CITY OF SAN DIEGO LEASED TO K. HOVDEN COMPANY. BE IT ORDAINED By the Common Council of the City of San Diego, as follows: Section 1. That pursuant to the right reserved to the Common Council, and upon recommendation of the Harbor Commission of The City of San Diego, the rent reserved to The City of San Diego in that certain lease of tide lands dated May 21st, 1918, by The City of Son Diego to K. Hovden Company, be, and the same is hereby increased to the sum of thirty-five dollars (\$35.00) per month from January 1st, 1927, to January 1st, 1928, or until further action of the Common Council. Section 2. This ordinance shall take effect and be inforce on the thirty-first day from and after its passage and approval. Passed and adopted by the Common Council of the City of San Diego, California, this 29th day of April, 1927, by the following vote, to-wit: AYES-Councilmen Bruschi, Heilbron, Held, Maire and Stewart NOES-None ABSEM -None and signed in open session thereof by the President of said Common Council, this 29th day of April, 1927. JOHN L. BACON President of the Common Council of the City of San Diego, California I HEREBY CERFIFY that the foregoing ordinance was by a two-thirds wote of all the members of the said Common Council, present, put on its final passage at its first reading, this 29th day of April, 1927. ALLEN H. WRIGHT City Clerk of the City of San Diego, California, and Ex-Officio Clerk of the Common Council of the said City of San Diego. (SEAL) By FRED W. SIC K Deput y. I HEREBY APPROVE the foregoing ordinance this 30th day of April, 1927. JOHN L. BACON Mayor of the City of San Diego, California. (SEAL) Attest: ALLEN H. WRIGHT City Clerk of the City of San Diego, California. By FRED W. SIC K Deput y. ORDINANCE NO. 11042 AN ORDINANCE AUTHORIZING THE HARBOR COMMISSION OF THE CITY OF SAN DIEGO TO ENTER INTO A LEASE WITH THE CAMPBELL MACHINE COMPANY FOR CERTAIN OF THE TIDE LANDS OF THE CITY OF SAN DIEGO, AND CANCELLING THE LEASE NOW HELD AND OWNED BY SAID CAMPBELL MACHINE COMPANY. BE IT ORDAINED By the Common Council of the City of San Diego, California, as follows: Section 1. That the Harbor Commission of The City of San Diego be, and it hereby is authorized and empowered to lease to the Campbell Machine Company that portion of the tidelands of the City of San Diego designated in red upon the map attached to the application of the Campbell Machine Company; dated May 11, 1926, which said application and map are here by referred to for a description of the lands leased. Section 2. Said lease shall be for a period of time to expire May 1st, 1941, unless sooner terminated as herein provided.

経営

Section 3. Said lease shall provide for a rental of fifty dollars (\$50.00) per month for the first five years, or until a new and different rental is fixed, payable monthly in advance on the first day of each month during the term.

Section 4. The demised premises are to be used for the construction and maintenance of buildings necessary for boat-building and a general machine shop and for the storage of materials used in boat-building. And the lessee is granted the privilege of constructing and maintaining marine ways in front of the bulkhead between Station 46 + 90 and 48 + 90. Section 5. Said lease shall contain all the restrictions and reservations required by law and shall not be assignable or transferable in whole or in part without the consent of the Common Council duly expressed by ordinance. Section 6. Said lease shall reserve to the people of the City of San Diego and the Common Council of The City of San Diego, the right at any time to cancel, modify or terminate the same as provided by law. Section 7. That certain lease dated May 8th 1926 and authorized by OrdinancesNos.652 and . . . 6448 be, and the same are hereby cancelled. Section 8. This ordinance shall take effect and be in force on the thirty-first day from and after its passage and approval. Passed and adopted by the Common Council of the City of San Diego, California, this 29th day of April, 1927, by the following vote, to-wit: AYES-Councilmen Bruschi, Heilbron, Held, Maire and Stewart. NOES-None ABSEIT -None and signed in open session thereof by the President of said Common Council, this 29th day of April, 1927. JOHN L. BACON President of the Common Council of the City of San Diego, California. I HEREBY CERTIFY that the foregoing ordinance was by a two-thirds vote of all the members of the said Common Council, present, put on its final passage at its first reading, this 29th day of April, 1927. ALIEN H. WRIGHT City Clerk of the City of San Diego, California, and Ex-Officio (SEAL) Clerk of the Common Council of the said City of San Diego. By FRED W. SICK Deputy.

I HEREBY APPROVE the foregoing ordinance this 30th day of April, 1927. JOHNAL. BACON Mayor of the City of San Diego, California. (SEAL) Attest: ALLEN H. WRIGHT City Clerk of the City of San Diego, California. By FRED W. SICK Deputy. ORDINANCE NO. 11043 AN ORDINANCE APPROPRIATING THE SUM OF \$500.00 FROM THE RESERVE FUND OF THE CITY OF SAN DIEGO, FOR THE PURPOSE OF BULKHEADING MORENA SPILLWAY. WHEREAS, the necessity of conserving as much water as possible in the Morena Reservoir, for the health and safety of the people of The City of San Diego, requires the immediate construction of a bulkhead in the Morena Spillway, so as to hold and impound the greatest supply of water possible; and WHEREAS, in order to construct said bulkhead immediately, it is necessary that funds be provided therefor, NOW, THEREFORE, BE IT ORDAINED By the Common Council of The City of San Diego, as follows: Section 1. That the sum of five hundred dollars (\$500.00), or so much thereof as may be necessary, be, and the same is hereby set aside and appropriated out of the Reserve Fund of The City of San Diego, for the purpose only and exclusively of bulkheading the Morena Spillway. Section 2. This is an ordinance for the immediate preservation of the public peace, health and safety, and one of urgency, and shall take effect and be in force from and after its passage and approval. AUDITOR'S CERTIFICATE. I Hereby Certify that the appropriation made, or indebtedness incurred, by reason of the provisions of the annexed ordinance, can be made or incurred with out the violation of any of the provisions of the Charter of the City of San Diego, California. Dated April 29, 1927. H. L. MOODY Audit or of the City of San Diego, California. By C. K.STOUT Ohf. Deputy. Passed and adopted by the Common Council of the City of San Diego, California, this 29th day of April, 1927, by the following vote, to-wit: AYES-Councilmen Bruschi, Heilbron, Held, Maire and Stewart NOES-None ABSENT-None and signed in open session the reof by the President of said Common Council, this 29th day of April, 1927. JOHN L. BACON President of the Common Council of the City of San Diego, California I HEREBY CERTIFY that the foregoing ordinance was by a two-thirds vote of all the members of the said Common Council, present, put on its final passage at its first reading, this 29th day of April; 1927. ALLEN H. WRIGHT City Clerk of the City of San Diego, California, and Ex-Officio (SEAL) Clerk of the Common Council of the said City of San Diego. By FRED W. SICK Deputy. I HEREBY APPROVE the foregoing ordinance this 30th day of April, 1927. JOHN L. BAC ON (SEAL) Attest: Mayor of the City of San Diego, California. ALLEN H. WRIGHT City Clerk of the City of San Diego, California. By FRED W. SICK, Deputy. O R D I N A N C E NO. 11044 AN ORDINANCE APPROPRIATING THE SUM OF \$250.00 FROM

AN ORDINANCE APPROPRIATING THE SUM OF \$250.00 FROM THE WATER DEPRECIATION FUND OF THE CITY OF SAN DEIGO, FOR THE PURPOSE OF REPLACING A FIRE HYDRANT AT CURTIS STREET AND CHATSWORTH BOULEVARD, IN SAID CITY.

BE IT ORDAINED By the Common Council of The City of San Diego, as follows:

Section 1. That the sum of two hundred fifty dollars (\$250.00), or so much thereof as may be necessary, be, and the same is hereby set aside and appropriated out of the Water Depreciation Fund of The City of San Diego, for the purpose only and exclusively of replacing a fire hydrant at the corner of Curtis Street and Chatsworth Boulevard, in said City.

Section 2. This ordinance shall take effect and be in force on the thirty-first day from and after its passage and approval.

AUDITOR'S CERTIFICATE. I Hereby Certify that the appropriation made, or indebtedness incurred, by reason of the provisions of the annaxed of dihanded, yeah benmedegor incufred without the violation of any of the provisions of the Charter of the City of San Diego, California. Dated 4-29-1927.

> H. L. MOODY Auditor of the City of San Diego, California.

Passed and and adopted by the Common Council of the City of San Diego, California, this 29th day of April, 1927, by the following vote, to-wit: AYES-Councilmen Bruschi, Heilbron, Held, Maire and Stewart

NOES- None

(SEAL)

ABSENT-None

and signed in open session thereof by the President of said Common Council, this 29th day of April, 1927.

JOHN L. BACON

President of the Common Council of the City of San Diego, California.

I HEREBY CERTIFY that the foregoing ordinance was by a two-thirds vote of all the members of the said Common Council, present, put on its final passage at its first reading, this 29th day of April, 1927.

ALLEN H. WRIGHT

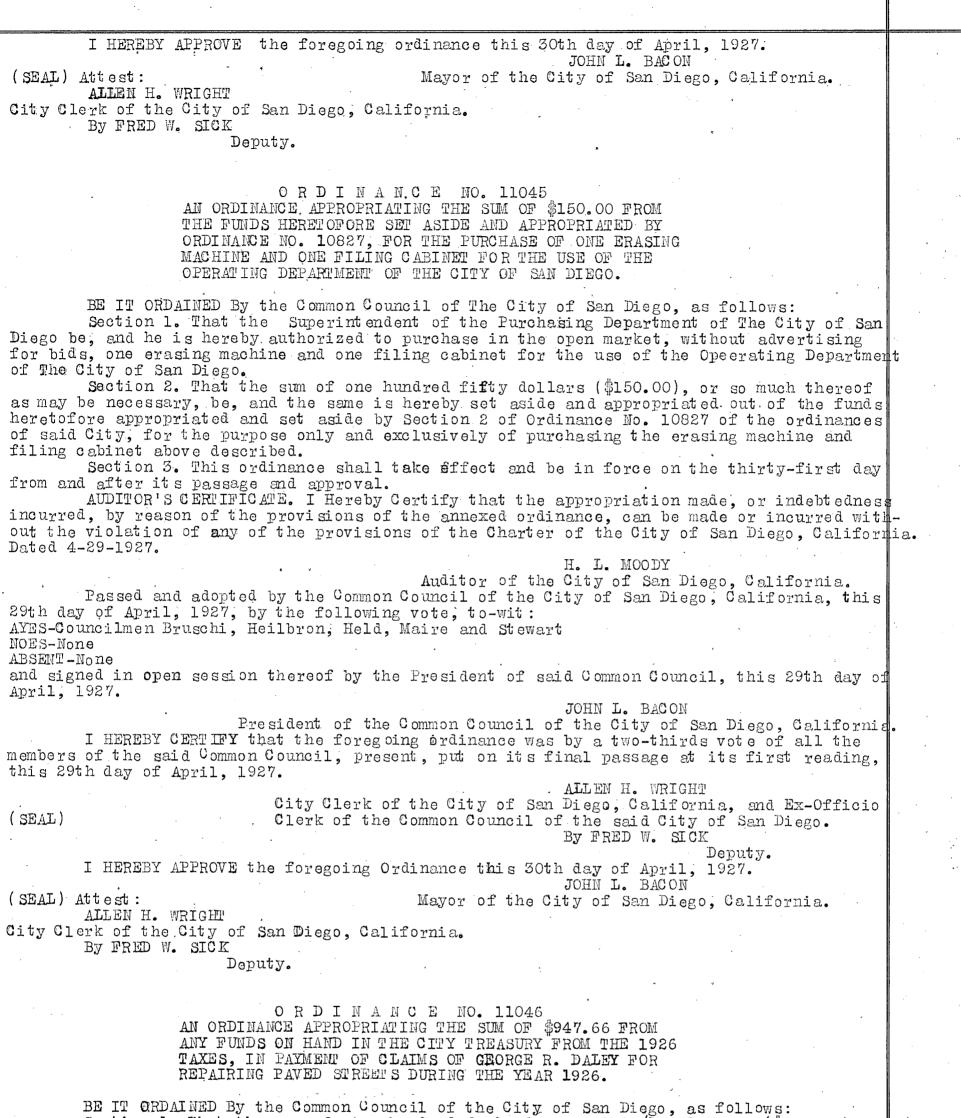
City Clerk of the City of San Diego, California, and Ex-Officio Clerk of the Common Council of the said City of San Diego.

By FRED W. SICK

Deputy.

357

(SEAL)



Section 1. That the sum of nine hundred forty-seven and 66/100 dollars (\$947.66), or

so much thereof as may be necessary, nbe, and the same is hereby set aside and appropriated out of any moneys on hand in the City Treasury from the 1926 taxes, for the purpose only and exclusively of paying the claims of George R. Daley for repairing paved streets in The City of San Diego during the year 1926. Section 2. This ordinance shall take effect and be in force on the thirty-first day

from and after its passage and approval.

AUDITOR'S CERTIFICATE. I Hereby Certify that the appropriation made, or indebtedness incurred, by reason of the provisions of the annexed ordinance, can be made or incurred without the violation of any of the provisions of the Charter of the City of San Diego, California. Dated 4-29-1927.

H. L. MOODY

Pro Auditor of the City of San Diego, California. Passed and adopted by the Common Council of the City of San Diego, California, this 29th day of April, 1927, by the following vote, to-wit: AYES-Councilmen Bruschi, Heilbron, Held, Maire and Stewart NOES-None ABSENT-None and signed in open session thereof by the President of said Common Council, this 29th day of April, 1927. JOHN L. BACON

President of the Common Council of the City of San Diego, California. I HEREBY CERFIFY that the foregoing ordinance was by a two-thirds vote of all the members of the said Common Council, present, put on its final passage at its first reading, this 29th day of April, 1927.

> ALLEN H. WRIGHT City Clerk of the City of San Diego, California, and Ex-Officio Clerk of the Common Council of the said City of San Diego. By FRED W. SICK

> > Deputy.

I HEREBY APPROVE the foregoing ordinance this 30th day of April, 1927. JOHN L. BACON

(SEAL) Attest:

Mayor of the City of San Diego, California.

ALLEN H. WRIGHT City Clerk of the City of San Diego, California. By FRED W. SICK

Deputy.

ORDINANCE NO. 11047

AN ORDINANCE CREATING THE POSITION OF DEPUTY CITY CLERK IN THE CITY CLERK'S DEPARTMENT OF THE CITY OF SAN DIEGO AND FIXING THE SALARY APPURTENANT THERETO: AND APPROPRIATING THE SUM OF \$1120.00 FROM THE GEN-ERAL FUND.

BE IT ORDAINED, By the Common Council of The City of San Diego, as follows: Section 1. That the position of Deputy City Clerk in the City Clerk's Department of The City of San Diego be, and the same is hereby created.

Section 2. That the compensation to be paid to said Deputy City Clerk shall be One Hundred Forty Dollars (\$140.00) per month.

Section 3. That the sum of Eleven Hundred Twenty Dollars be, and the same is hereby set aside and appropriated out of the General Fund for the purpose, only and exclusively, of providing funds for payment of salary of above created position.

Section 4. This ordinance shall take effect and be in force on the thirty-first day from and after its passage and approval.

AUDITOR'S CERTIFICATE. I Hereby Certify that the appropriation made, or indebtedness incurred, by reason of the provisions of the annexed ordinance, can be made or incurred without the violation of any of the provisions of the Charter of the City of San Diego, California. Dated April 29, 1927.

> H. L. MOODY Auditor of the City of San Diego, California. By C. K. STOUT,

Chf. Deputy.

Passed and adopted by the Common Council of the City of San Diego, California, this 29th day of April, 1927, by the following vote, to-wit: AYES-Councilmen Bruschi, Heilbron, Held, Maire and Stewart NOES-None

ABSENT-None

and signed in open session thereof by the President of said Common Council, this 29th day of April, 1927.

JOHN L. BACON

President of the Common Council of the City of San Diego, Callfornia. I HEREBY CERTIFY that the foregoing ordinance was by a two-thirds vote of all the members of the said Common Council, present, put on its final passage at its first reading, this 29th day of April, 1927.

ALLEN H. WRIGHT

City Clerk of the City of San Diego, California, and Ex-Officio Clerk of the Common Council of the said City of San Diego.

(SEAL)

By FRED W. SICK Deput y.

I HEREBY APPROVE the foregoing ordinance this 30th day of April, 1927. JOHN L. BACON .

Mayor of the City of San Diego, California.

(SEAL) Attest: ALLEN H. WRIGHT City Clerk of the City of San Diego, California. . By FRED W. SICK

Deputy.

ORDINANCE NO. 11048

AN ORDINANCE DIRECTING THE MANAGER OF OPERATION TO PREPARE PLANS AND SPECIFICATIONS FOR THE REPAIR OF THE SPILLWAY AT LAKE HODGES, AND APPROPRIATING THE SUM OF \$1000.00 FROM THE RESERVE FUND OF THE CITY OF SAN DIEGO TO DEFRAY THE EXPENSES OF PREPARING SUCH PLANS AND SPECIFICATIONS.

WHEREAS, the spillway at Lake Hodges was damaged by the recent floods, and in order to protect the dam which serves said spillway from further damage by storms, it is necessary that the same be immediately repaired; and

WHEREAS, it is necessary that funds be made immediately available for the preparation of plans and specifications for the repair of said spillway in accordance with the recommendations of A.P.Davis, Consulting Engineer, NOW, THEREFORE, BE IT ORDAINED By the Common Council of The City of San Diego, as follows:

Section 1. That the Manager of Operation of The City of San Diego be, and he is hereby authorized and directed to prepare immediately plans and specifications for the repair of the spillway at Lake Hodges, in accordance with the recommendations of A.P.Davis, Consulting Engineer, contained in Document No. 20518, on file in the office of the City Clerk of said City.

Section 2. That the sum of one thousand dollars (\$1000.00), or so much thereof as may be necessary, be, and the same is hereby set aside and appropriated out of the Reserve Fund of The City of San Diego, for the purpose only and exclusively of defraying the expenses of preparing the said plans and specifications.

Section 3. This is an ordinance for the immediate preservation of the public peace, health and safety, and one of urgency, and shall take effect and be in force from and after its passage and approval. .

AUDITOR'S CERTIFICATE. I Hereby Certify that the appropriation made, or indebredness incurred, by reason of the provisions of the annexed ordinance, can be made or incurred without the violation of any of the provisions of the Charter of the City of San Diego, California. Dated 4-29-1927.

H. L. MOODY

Auditor of the City of San Diego, California.

360Passed and adopted by the Common Council of the City of San Diego, California, this 29th day of April, 1927, by the following vote, to-wit: AYES Councilmen Bruschi, Heilbron, Held, Maire and Stewart NOES-None ABSENT-None and signed in open session thereof by the President of said Common Council, this 29th day of April, 1927. JOHN L. BACON President of the Common Council of the City of San Diego, California. I HEREBY CERTIFY that the foregoing ordinance was by a two-thirds vote of all the members of the said Common Council, present, put on its final passage at its first reading, this 29th day of April, 1927. ALLEN H. WRIGHT City Clerk of the City of San Diego, California, and Ex-Officio Clerk of the Common Council of the said City of San Diego. (SEAL) By FRED W. SICK Deputy. I HEREBY APPROVE THE FOREGOING ORDINANCE THIS 30th DAY OF APRIL, 1927. JOHN L. BACON Mayor of the City of San Diego., California. (SEAL) Attest: ALLEN H. WRIGHT City Clerk of the City of San Diego, California. By FRED W. SICK Deputy. O R D I N A N C E NO. 11049 AN OR DI NANCE APPROPRIATING THE SUM OF \$4,860.00 FROM THE SUTHERLAND, BOND FUND OF THE CITY OF SAN DIEGO, FOR THE PURPOSE OF PURCHASING AN OPTION OF CERFAIN WATER-BEARING LANDS IN THE SAN PASQUAL VALLEY, IN THE COUNTY OF SAN DIEGO, STATE OF CALIFORNIA. BE IT ORDAINED, By the Common Council of The City of San Diego, as follows: Section 1. That the sum of four thousand, eight hundred sixty dollars (\$4,860.00) be, and the same is hereby set aside and appropriated out of the Sutherland Dam Bond Fund of The City of San Diego, for the purpose only and exclusively of purchasing an option for the term of two years and three months from and after April 1st, 1927, for the purchase of the following described water-bearing lands situated in the San Pasqual Valley in the County of San Diego, State of California, from F. M. White and Y. M. White, his wife, the total pur chase price of said lands not to exceed twenty-four thou sand three hundred dollars (\$24,300.00), to-wit: All that real property situate in the Rancho San Bernardo, described as follows: Beginning at a point on the east line of the Rancho San Bernardo 5799.1 feet inca southerly direction from the northeast corner of said Rancho; thence running in a westerly direction along the southerly line of the land conveyed by Sarah B. Oaks and David T. Oaks to Fred H. Roberts by deed dated May 31, 1907, recorded in Book 417, Page 300, of Deeds, a distance of 600 feet; thence in a northeasterly direction 3230 feet to an intersection with the east line of the Rancho San Bernardo; thence in a southerly direction along the east line of said Rancho to the point of beginning. Also, Lots Four (4), Five (5) and Six (6); the Southeast quarter of the Southwest quarter and the Southwest quarter of the Southeast Quarter, all in Section 6, Township 13 South, Range 1 West, San Bernardino Meridian. All of the foregoing being in the County of San Diego, State of California, according to United Stated Government Survey. Section 2. That the City Auditor of said City be, and he is here by authorized and directed to draw his warrant in favor of F. M. White and Y. M. White, for the sum of four thousand, eight hundred sixty dollars (\$4,860.00), upon the delivery to the City of a signed agreement giving the City a two years and three months option to purchase the lands hereinabove described owned by the said F. M. White and Y. M. White which are riparian to the waters of the San Dieguito River and the Santa Ysabel and Black Canyon Creeks; the purchase price of said lands not to exceed the sum of twenty-four thou sand, three hundred dollars (\$24,300.00); the said F. M. White and Y. M. White to agree in said option agreement upon the payment of said twenty-four thousand three hundred dollars (\$24,300.00) to deliver to said City a good and sufficient grant deed conveying said land to said City, together with a certificate of title showing the title to be in the grantors at the date of said conveyance.

Section 3. This is an ordinance for the immediate preservation of the public peace, health and safety, and one of urgency, and shall take effect and be in force from and after its passage and approval. The facts constituting the urgency in this case are that the City is desirous of constructing Sutherland Dam immediately, in order that an additional water supply may be config. veyed to The City of San Diego for the use of the inhabitants, and that it is legally necessary in order to protect said City's interests to secure permission for constructing said dam from riparian owners of the waters which will be impounded and diverted by said Sutherland Dam. AUDIFOR'S CERTIFICATE. I Hereby Certify that the appropriation made, or indebtedness incurred, by reason of the provisions of the annexed ordinance, can be made or incurred with-out the violation of any of the provisions of the Charter of the City of San Diego, California. Dated 4-4-1927. H. L. MOODY Auditor of the City of San Diego, California. Passed and adopted by the Common Council of the City of San Diego, California, this 29th day of April, 1927, by the following vote, to-wit: AYES-Councilmen Heilbron, Held, Maire and Stewart NOES-None ABSENT-Councilman Bruschi and signed in open session thereof by the President of said Common Council, this 29th day of April, 1927. JOHN L. BACON President of the Common Council of the City of San Diego, California. I HEREBY CERTIFY that the foregoing ordinance was by a two-thirds vote of all the members of the said Common Council, present, put on its final passage at its first reading, this 29th day of April, 1927. ALLEN H. WRIGHT City Clerk of the City of San Diego, California, and Ex-Officio Clerk of the Common Council of the said City of San Diego. (SEAL) By FRED W. SICK Deputy.

I HEREBY APPROVE the foregoing ordinance this 30th day of April, 1927.

JOHN L. BACON

(SEAL) Attest: ALLEN H. WRIGHT Mayor of the City of San Diego, California.

City Clerk of the City of San Diego, California. By FRED W. SICK

Deputy.

O R D I N A N C E NO. 11050 AN ORDINANCE CREATING THE POSITION OF DEPUTY CITY AUDITOR IN THE AUDITING DEPARTMENT OF THE CITY OF

SAN DIEGO AND FIXING THE SALARY APPURTENANT THERE-TO; AND APPROPRIATING THE SUM OF \$1400 FROM THE GENERAL FUND.

BE IT ORDAINED, By the Common Council of The City of San Diego, as follows: Section 1. That the position of Deputy City Auditor in the Auditing Department of The City of San Diego be, and the same is hereby created.

Section 2. That the compensation to be paid to said Deputy City Auditor shall be One Hundred Seventy-five Dollars (\$175.00) per month.

Section 3. That the sum of Fourteen Hundred Dollars (\$1400.00) be, and the same is hereby set aside and appropriated out of the General Fund for the purpose, only and exclusively, of providing funds for payment of salary of above created position.

Section 4. This ordinance shall take effect and be in force on the thirty-first day from and after its passage and approval.

AUDIFOR'S CERFIFICATE. I Hereby Certify that the appropriation made, or indebtedness incurred, by reason of the provisions of the annexed ordinance, can be made or incurred without the violation of any of the provisions of the Charter of the City of San Diego, California. Dated April 11, 1927.

> H. L. MOODY Auditor of the City of San Diego, California. By C. K. STOUF,

> > Chief Deputy.

361

Passed and adopted by the Common Council of the City of San Diego, California, this 29th day of April, 1927, by the following vote, to-wit: AYES-Councilmen Heilbron, Held, Maire and Stewart

NOES-None

·(SEAL)

ABSENT-Councilman Bruschi

and signed in open session thereof by the President of said Common Council, this 29th day of April, 1927.

JOHN L. BACON

President of the Common Council of the City of San Diego, California. I HEREBY CERTIFY that the foregoing ordinance was by a two-thirds vote of all the members of the said Common Council, present, put on its final passage at its first reading, this 29th day of April, 1927.

ALLEN H. WRIGHT

City Clerk of the City of San Diego, California, and Ex-Officio Clerk of the Common Council of the said City of San Diego. By FRED W. SICK

· Deput y.

I HEREBY APPROVE the foregoing ordinance this 30th day of April, 1927. JOHN L. BACON

(SEAL) Attest: Mayor of the City of San Diego, California. ALLEN H. WRIGHT

City Clerk of the City of San Diego, California.

By FRED W. SICK Deputy.

> O R D I N A N C E NO. 11051 AN ORDINANCE APPROPRIATING THE SUM OF \$680,274.00 FROM THE SUTHERLAND DAM BOND FUND OF THE CITY OF SAN DIEGO, FOR THE PURPOSE OF CARRYING ON THE WORK AUTHORIZED BY THE THE SUTHERLAND-SAN VICENTE DAM BOND ISSUE.

BE IT ORDAINED By the Common Council of The City of San Diego, as follows: Section 1. That the sum of one thousand, two hundred dollars (\$1,200.00), or thereof as may be necessary, be and the same is hereby set aside and appropriated out of the Sutherland Dam Bond Fund of The City of San Diego, for the purpose only and exclusively of making the twenty per cent. (20%) first payment on riparian lands in the San Pasqual Valley, to be used in connection with the Sutherland water development project. Section 2. That the sum of two hundred thousand dollars (\$200,000.00), or so much thereof as may be necessary, be, and the same is hereby set aside and appropriated out of the Sutherland Dam Bond Fund of The City of San Diego, for the purpose only and exclusively of providing funds for preliminary engineering for the construction of, for the construction of, and for engineering during construction, inspection and supervision of the pipe line between San Vicente and Lakeside, as authorized by the Sutherland San Vicente Dam Bond issue, including the expenses incidental thereto. Section 3. That the sum of twenty thousand dollars (\$20,000.00), or so much thereof as may be necessary, be, and the same is hereby set aside and appropriated out of the Suther land Dam Bond Fund of The City of San Diego, for the purpose only and exclusively of providing funds for preliminary engineering for the construction of, and for the construction of, and for the engineering during construction, inspection and supervision of a diversion dam at the San Vicente Dam Site, including the expenses incidental thereto, as authorized by the Sut he rland-San Vicente Dam Bond issue. Section 4. That the sum of four hundred fifty-nine thousand, seventy-four dollars (\$459,074.00), or so much thereof as may be necessary, be, and the same is hereby set aside and appropriated out of the Sutherland Dam Bond Fund of The City of San Diego, for the purpose only and exclusively of providing funds for preliminary engineering for the construction of, and for the construction of, and for engineering during construction, inspection and supervision of the conduit between Sutherland and San Vicente, including the expenses incidental thereto, as authorized by the Sutherland-San Vicente Dam Bond issue.

Section 5. This ordinance shall take effect and be in force on the thirty-first day from and after its passage and approval.

AUDITOR'S CERFIFICATE. I Hereby Certify that the appropriation made, or indebtedness incurred, by reason of the provisions of the annexed ordinance, can be made or incurred without the violation of any of the provisions of the Charter of the City of San Diego, California. Dated 4-29-1927. H. L. MOODY Auditor of the City of San Diego, California. Passed and adopted by the Common Council of the City of San Diego, California, this 29th day of April, 1927, by the following vote, to-wit: AYES-Councilmen Heilbron, Held, Maire and Stewart NOES-None ABSENT-Councilman Bruschi and signed in open session thereof by the President of said Common Council, this 29th day of April, 1927. JOHN L. BACON President of the Common Council of the City of San Diego, California. I HEREBY CERTIFY that the foregoing ordinance was by a two-thirds vote of all the members of the said Common Council, present, put on its final passage at its first reading, this 29th day of April, 1927. ALLEN HL WRIGHE City Clerk of the City of San Diego, California, and Ex-Officio Clerk of the Common Council of the said City of San Diego. (SEAL) By FRED W. SICK Deput y. I HEREBY APPROVE the foregoing ordinance this 30th day of April, 1927. JOHN L. BACON Mayor of the City of San Diego, California. (SEAL) Attest: ALLEN H. WRIGHT City Clerk of the City of San Diego, California. By FRED W. SICK Deput y. ORDINANCE NO. 11052 AN ORDINANCE APPROPRIATING THE SUM OF \$8000.00 FROM THE RESERVE FUND OF THE CITY OF SAN DIEGO, FOR THE PURPOSE OF REPAIRING ROADS IN MISSION VALLEY DAMAGED BY THE RECENT FLOODS. WHEREAS, the public interest and necessity of The City of San Diego, and the inhabi tants require the immediate repair of roads in Mission Valley damaged by the recent floods, i in order to make them safe for public travel; and WHEREAS, in order to repair said roads, it is necessary that funds may be made immediately available, NOW, THEREFORE, BE IT ORDAINED By the Common Council of "The City of San Diego, as follows: Section 1. That the sum of eight thousand dollars (\$8000.00), or so much thereof as may be necessary, be, and the same is hereby set aside and appropriated out of the Reserve Fund of The City of San Diego, for the purpose only and exclusively of repairing the roads in Mission Valley damaged by the recent floods. Section 2. This is an ordinance for the immediate preservation of the public peace, health and safety, and one of urgency, and shall take effect and be in force from and after its passage and approval. AUTITOR'S CERTIFICATE. I Hereby Certify that the appropriation made, or indebtedness incurred, by reason of the provisions of the annexed ordinance, can be made or incurred without the violation of any of the provisions of the Charter of the City of San Diego, California. Dated 4-29-1927. H. L. MOODY Auditor of the City of San Diego, California. Passed and adopted by the Common Council of the City of San Diego, California, this 29th day of April, 1927, by the following vote, to-wit: AYES-Councilmen Bruschi, Heilbron, Held, Maire and Stewart NOES-None ABSEM -None and signed in open session thereof by the President of said Common Council, this 29th day of April, 1927. JOHN L. BACON President of the Common Council of the City of San Diego, California. I HEREBY CERTIFY that the foregoing ordinance was by a two-thirds vote of all the members of the said Common Council, present, put on its final passage at its first reading,

362

this 29th day of Ap		
		ALLEN H. WRIGHT
	City Clerk of the City of San	Diego, California, and Ex-Officio
(SEAL)	Clerk of the Common Council of	
		By FRED W. SICK
		Deputy.
I HEKEBY AF		JOHN L. BACON
(SEAL) Attest: ALLEN H. WF		ty of San Diego, California.
City Clerk of the	City of San Diego, California.	
By FRED W.		•
	Deputy.	
Ordinances Nos. 110 11051, 11052, of th Common Council of s		11046, 11047, 11048, 11049, 11050, California, as adopted by the
		· · · · · · · · · · · · · · · · · · ·
		🕶 🖉 🕺
á.	- And - A	

O R D I N A N C E NO. 11053 AN ORDINANCE INCORPORATING A PORTION OF JEFFERSON STREET, IN THE CITY OF SAN DIEGO, CALIFORNIA, INTO A ZONE, AS DEFINED BY ORDINANCE NO. 8924 OF THE ORDINANCES OF SAID CITY.

FOR THAT WHEREAS, a petition has been filed with the Common Council of The City of San Diego, as contained in Document No. 200575, asking that certain territory in The City of San Diego be incorporated in A Zone, as such zone is defined in Ordinance No. 8924 of the ordinances of said City and amendments thereto; and

363

WHEREAS, pursuant to the terms of said ordinance said petition was referred to the City Planning Commission, which said Commission fixed and determined a time and place for hearing the said petition; and

WHE REAS, after due notice duly and regularly given, a hearing was duly held at said time and place, and all persons interested were given an opportunity to appear and be heard before said Planning Commission; and

WHEREAS, said Planning Commission having duly considered said application to zone said property in accordance with the terms and provisions of said Ordinance No. 8924 as amended, and having recommended to the Common Council that said petition be granted; and

WHEREAS, said Common Council being of the opinion that the best interests of the people of The City of San Diego will be subserved by adopting said recommendation, NOW, THEREFORE,

BE IT ORDAINED By the Common Council of The City of San Diego, as follows:

Section 1. That certain territory situated in the City of San Diego, California, and more particularly described as follows, to-wit:

Beginning at the intersection of the southeasterly line of Witherby Street and the northeasterly line of Middletown; thence southeasterly along said northeasterly line of Middletown to the southeasterly line of Wright Street; thence southwesterly along the southeasterly line of Wright Street to the northeasterly line of Jefferson Street; thence southeasterly along the northeasterly line of Jefferson Street to the northwesterly line of Henry Street; thence southeasterly in a direct line to the intersection of the southwesterly line of Jefferson Street and the westerly line of California Street; thence southerly along the westerly line of California Street to the southeasterly line of Lot 8, Block 202, Middletown; thence southwesterly along the southeasterly line of said Lot 8, Block 202, to the most southerly corner of said Lot 8, Block 202; thence northwesterly along a line parallel to and distant 100 feet southwesterly from the southwesterly line of Jefferson Street; thence northeasterly along the southeasterly line of Witherby Street; thence northeasterly along the southeasterly line of Witherby Street; thence

Be, and the same is hereby incorporated in "A" Zone, as said zone is described, defined and bounded by Ordinance No. 8924 of the ordinances of "he City of San Diego, entitled, "An Ordinance providing for the creation in the City of San Diego, California, of five zones, consisting of various districts, and prescribing the classes of buildings, structures and improvements in said several zones, and the use thereof, defining the terms used herein, and prescribing the penalty for the violation hereof," approved January 23, 1923, and amendments thereto.

Section 2. From and after the date of the taking effect of this ordinance no building, structure or improvement shall be erected, constructed, established, altered or enlarged in the territory hereinabove described in Section One of this ordinance which is designed, arranged or intended to be occupied or used for any purpose other than a single family dwell ing, together with the usual accessories, save and except a duplex dwelling with the appear-ance of a single family dwelling, located on the same lot or parcel of land, including a private garage containing space for not more than four (4) automobiles; provided that only one such family dwelling house, or one duplex dwelling house with the appearance of a single family dwelling, shall be erected, constructed, established, altered or enlarged upon any one lot or parcel of land, which said lot or parcel of land shall be not less than forty (40) feet in width, other provisions of said Ordinance No. 8924, as amended, to the contrary notwithstanding; and provided that the above provisions pertaining to the minimum width of lots in said A Zone shall not apply to any lot officially recorded in a map or plat in the Office of the County Recorder of San Diego County prior to the date of the adoption of said ordinance No. 8924; provided, further, however, that no such single family dwelling or one duplex dwelling house with the appearance of a single family dwelling shall be erected, constructed established, altered, or enlarged upon any portion or portions of such recorded lot or lots as shown upon any official map or plat recorded in the Office of the County Recorder of San Diego County unless such portion or portions of such lot or lots shall be not less than forty (40) feet in width; provided, further, that the provisions of said Ordinance No. 8924 and amendments pertaining to the minimum width and depth of lots in A Zone shall not apply if the Planning Commission is satisfied that the public welfare will be subserved by said exception, and such recommendation meets with the approval of the Common Council Section 3. This ordinance shall take effect and be in force on the thirty-first day from and after its passage and approval. Passed and adopted by the Common Council of the City of San Diego, California, this 2d day of May, 1927, by the following vote, to-wit: AYES-Councilmen Bruschi, Dowell, Maire, McMullen and Seifert NOES-None ABSENT-None and signed in open session thereof by the President of said Common Council, this 2d day of May, 1927. HARRY C. CLARK President of the Common Council of the City of San Diego, California. I HEREBY CERTIFY that the foregoing ordinance was by a two-thirds vote of all the members of the said Common Council, present, put on its final passage at its first reading, this 2d day of May, 1927. ALLEN H. WRIGHT City Clerk of the City of San Diego, California, and Ex-Officio Clerk of the Common Council of the said City of San Diego. (SEAL) By FRED W. SICK Deputy. I HEREBY APPROVE the foregoing ordinance this 4th day of May, 1927. HARRY C. CLARK Mayor of the City of San Diego, California. (SEAL) Attest: ALLEN H. WRIGHT City Clerk of the City of San Diego, California. By FRED W. SICK Deputy.

I HEREBY CERFIFY that the above and foregoing is a full, true and correct copy of Ordinance No. 11053, of the Ordinances of the City of San Diego, California, as adopted by the Common Council of said City on the 2d day of May, 1927, and approved by the Mayor of said City on the 4th day of May, 1927.

ALLEN H. WRIGHT City Clerk of the City of San Diego, California. n Deputy. By must.

O R D I N A N C E NO. 11054 AN ORDINANCE APPROPRIATING THE SUM OF \$250.00 FROM THE RESERVE FUND OF THE CITY OF SAN DIEGO, FOR THE PURPOSE OF PROVIDING COMPENSATION FOR EMPLOYEES OF THE CITY OF SAN DEIGO ENGAGED TO AID THE CITY CLERK IN CORRECTING THE ASSESSMENT ROLD FOR THE YEAR 1927.

BE IF ORDAINED By the Common Council of the City of San Diego, as follows: Section 1. That the sum of Two Hundred and Fifty Dollars (\$250.00), or so much thereof as may be necessary, be, and the same is hereby set aside and appropriated out of the Reserve Fund of The City of San Diego for the purpose only and exclusively of providing compensation for additional employees of The City of San Diego engaged for the purpose of aiding the City Clerk an correcting the assessment roll for the year 1927.

Section 2. This ordinance shall be effective from and after the date of its passage and approval. It is one of urgency, and one for the preservation of the public peace, health and safety. The feasons constituting such urgency are as follows: The Board of Equalization of The City of San Diego in equalizing the assessment roll for the year 1927 authorized so many changes in said roll that it was necessary to employ additional help in order to enable the City Clerk to enter said changes in said assessment roll and complete the same instime sufficient to return said roll to the City Auditor.

AUDITOR'S CERTIFICATE. I Hereby Certify that the appropriation made, or indebtedness incurred, by reason of the provisions of the annexed ordinance, can be made or incurred with out the violation of any of the provisions of the Charter of the City of San Diego, California. Dated May 2, 1927.

H. L. MOODY Auditor of the ^City of ^San Diego, California. By C. K. STOUT

Chf. Doputy.

Passed and adopted by the Common Council of the City of San Diego, California, this 2d day of May, 1927, by the following vote, to-wit: AYES-Councilmen Bruschi, Dowell, Maire, McMullen and Seifert NOES-None

ABSENT-None and signed in open session thereof by the President of said Common Council, this 2d day of May, 1927.

HARRY C. CLARK,

President of the Common Council of the City of San Diego, California I HEREBY CENFIFY that the foregoing ordinance was by a two-thirds vote of all the members of the said Common Council, present, put on its final passage at its first reading, this 2d day of May, 1927.

ALLEN H. WRIGHT City Clerk of the City of San Diego, California, and Ex-Officio (SEAL) Clerk of the Common Council of the said City of San Diego. By FRED W. SICK

Deputy. I HEREBY APPROVE the foregoing ordinance this 2d day of May, 1927. HARRY C. CLARK

(SEAL) Attest: ALLEN H. WRIGHT Mayor of the City of San Diego, California.

City Clerk of the City of San Diego, California. By FRED W. SICK

Deputy.

I HEREBY CERFIFY that the above and foregoing is a full, true and correct copy of Ordinance No. 11054, of the Ordinances of the City of San Diego, California, as adopted by the Common Council of said City on the 2d day of May, 1927, and approved by the Mayor of said City on the 2d day of May, 1927.

> ALLEN H. WRIGHT. City Clerk of the City of San Diego, California.

> > Venuiv.

O R D I N A N C E NU. 11055 AN ORDINANCE INCORPORATING CERTAIN TERRITORY IN SOUTH PARK ADDITION, IN THE CITY OF SAN DIEGO, CALIFORNIA, INTO A ZONE, AS DEFINED BY ORDINANCE NO. 8924 OF THE ORDINANCES OF SAID CITY.

FOR THAT WHEREAS, petitions have been filed with the Common Council of The City of San Diego, as contained in Documents No. 200748 and No. 201036, acking that certain territory in The City of San Diego be incorporated in A Zone, as such zone is defined in Ordinance No. 8924 of the ordinances of said City and amendments thereto; and

WHEREAS, pursuant to the terms of said ordinance said petitions were referred to the City Planning Commission, which said Commission fixed and determined a time and place for hearing the said petitions; and

WHEREAS, after due notice duly and regularly given, a hearing was duly held at said time and place, and all persons interested were given an opportunity to appear and be heard before said Planning Commission; and WHEREAS, said Planning Commission having duly considered said applications to zone

WHEREAS, said Planning Commission having duly considered said applications to zone said property in accordance with the terms and provisions of said Ordinance No. 8924 as amended, and having recommended to the Common Council that said petitions be granted; and WHEREAS, said Common Council being of the opinion that the best interests of the piople of The City of San Diego will be subserved by adopting said recommendation, NOW, THEREFORE,

BE IT ORDAINED By the Common Council of the City of San Diego, as follows: Section 1. That certain territory situated in themCity of San Diego, California, and

365

more particularly described as follows, to-wit: Beginning at the intersection of the northerly line of Beech Street and the easterly

line of Granada Avenue; thence northerly along the easterly line of Granada Avenue to the southerly line of Date Street; thence easterly along the southerly line of Date Street to the westerly line of 29th Street; thence southerly along the westerly line of 29th Street to the northerly line of Beech Street; thence westerly along the northerly line of Beech Street to the place of beginning;

Be, and the same is hereby incorporated in "A" Zone, as said zone is described, defined and bounded by Ordinance No. 8924 of the ordinances of The City of San Diego, entitled, "An Ordinance providing for the creation in the City of San Diego, California; of five zones, consisting of various districts, and prescribing the classes of buildings, structures and improvements in said several zones, and the use thereof; defining the terms used herein, and prescribing the penalty for the violation hereof," approved January 23, 1923, and amendments thereto.

Section 2. From and after the date of the taking effect of this ordinance no building, structure or improvement shall be erected, constructed, established, altered or enlarged in the territory hereinabove described in Section One of this ordinance which is designed, arranged or intended to be occupied or used for any purpose other than a single family dwell ing, together with the usual accessories, save and except a duplex dwelling with the appearance of a single family dwelling, located on the same lot or parcel of land, including a private garage containing space for not more than four (4) automibiles; provided that only one such family dwelling house, or one duplex dwelling house with the appearance of a single family dwelling, shall be erected, constructed; established, altered, or enlarged upon any one lot or parcel of land, which said lot or parcel of land shall be not less than forty (40) feet in width, other provisions of said Ordinance No. 8924, as amended, to the contrary notwithstanding; and provided that the above provisions pertaining to the minimum width of lots in said A Zone shall not apply to any lot officially recorded in a map of plat in the Office of the County Recorder of San Diego County prior to the date of the adoption of said Ordinance No. 8924; provided, further, however, that no such single family dwelling or one duplex dwelling house with the appearance of a single family dwelling shall be erected, constructed, established, altered, or enlarged upon any portion or portions of such recorded lot or lots as shown upon any official map or plat recorded in the Office of the County Recorder of San Diego County unless such portion or portions of such lot or lots shall be not less than forty (40) feet in width; provided, further, that the provisions of said Ordinance No. 8924 and emendments pertaining to the minimum width and depth of lots in A Zone shall not apply if the Planning Commission is satisfied that the public welfare will be subserved by said exception, and such recommendation meets with the approval of the Common Council.

Section 3. This ordinance shall take effect and be in force on the thirty-first day from and after its passage and approval.

Passed and adopted by the Common Council of the City of San Diego, California, this 2d day of May, 1927, by the following vote, to-wit: AYES-Councilmen Bruschi, Dowell, Maire, McMullen and Seifert NOES-None ABSENT-None and signed in open session thereof by the President of said Common Council, this 2d day of May, 1927.

HARRY C. CLARK President of the ^Common Council of the City of ^San Diego, California I HEREBY CERTIFY that the foregoing ordinance was by a two-thirds vote of all the members of the said Common Council, present, put on its final passage at its first reading, this 2d day of May, 1927.

ALLEN H. WRIGHM^{*} City Clerk of the City of San Diego, California, and Ex-Officio (SEAL) Clerk of the Common Council of the said City of San Diego. By FRED W. SICK Deputy.

I HEREBY APPROVE the foregoing ordinance this 4th day of May, 1927.

HARRY C. CLARK

(SEAL) Attest:

Mayor of the City of San Diego, California.

ALLEN H. WRIGHL City Clerk of the City of San Diego, California.

By FRED W. SICK

I HEREBY CERTIFY that the above and foregoing is a full, true and correct copy of Ordinance No. 11055, of the Ordinances of the City of San Diego, California, as adopted by the Common Council of said City on the 2d day of May, 1927, and approved by the Mayor of said City on the 4th day of May, 1927.

> ALLEN H. WRIGHT City Clerk of the City of San Diego, California.

> > /Deput y.

ORDINANCE NO. (11056 AN ORDINANCE NAMING LA JOLLA CANYON DRIVE.

BE IT ORDAINED; By the Common Council of The City of San Diego, as follows:

Section 1. That that certain public highway now being constructed through and along the canyon now called La Jolla Canyon, commonly known as Hog Canyon, be, and the said highway is hereby named LA JOLLA CANYON DRIVE.

Section 2. All ordinance and parts of ordinances in conflict herewith are hereby repealed.

Section 3. This ordinance shall take effect and be in force immediately upon its passage and approval.

Passed and adopted by the Common Council of the City of San Diego, California, this 9th day of May, 1927, by the following vote, to-wit:

AYES-Councilmen Bruschi, Dowell, Maire, McMullen and Seifert

NOES-None

ABSENT-None

and signed in open session thereof by the President of said Common Council, this 9th day of May, 1927. HARRY C. CLARK

President of the Common Council of the City of San Diego, California. I HEREBY CERTIFY that the foregoing ordinance was by a two-thirds vote of all the members of the said Common Council, present, put on its final passage at its first reading, this 9th day of May, 1927.

ALLEN H. WRIGHT City Clerk of the City of San Diego, California, and Ex-Officio Clerk of the Common Council of the said City of San Diego. By FRED W. SICK

Deputy.

I HEREBY APPROVE the foregoing ordinance this 9th day of May, 1927.

HARRY C. CLARK (SEAL) Attest: Mayor of the City of San Diego, California. ALLEN H. WRIGHT

City Clerk of the City of San Diego, California. By FRED W. SICK Deputy.

> ORDINANCE NO. 11057 AN ORDINANCE ESTABLISHING THE GRADE OF THE ALLEY IN BLOCK 39, LA JOLLA PARK; IN THE CITY OF SAN DIEGO, CALIFORNIA, BETWEEN THE SOUTHERLY LINE OF WALL STREET. AND THE NORTHERLY LINE OF SILVERADO STREET.

BE IT ORDAINED by the Common Council, of the City of San Diego, California, as Follows:

Section 1. That the grade of the alley in Block 39, La Jolla Park, in the City of San Diego, California, between the southerly line of Wall Street and the northerly line of Silverado Street, be, and the same is hereby established as follows:

At the intersection of the southerly line of Wall Street with the easterly line of said alley, establish the grade at 104.60 feet; at the intersection of the southerly line of Wall Street with the westerly line of said alley, at 104.40 feet.

At a point on the westerly line of said alley distant 220 feet southerly from the southerly line of Wall Street establish the grade at 108.00 feet; at a point on the westerly line of said alley distant 80 feet southerly from the last named point, at 109.00 feet; at a point on the westerly line of said alley distant 150 feet southerly from the last named point, at 109.50 feet.

At a point on the easterly line of said alley distant 220 feet southerly from the southerly line of Wall Street, establish the grade at 108.00 feet; at a point on the easterly line of said alley distant 80 feet southerly from the last named point, at 109.20 feet; at a point on the easterly line of said alley distant 150 feet southerly from the last named point, at 109.80 feet.

At the intersection of the easterly line of said alley with the northerly line of Silverado Street, establish the grade at 109.50 feet; at the intersection of the westerly line of said alley with the northerly line of Silverado Street, establish the grade at 109.31 feet.

Section 2. And the grades of said alley between the points hereinbefore mentioned shall have a uniform ascent and descent; all of said grade elevations to be above the datum line of levels as fixed by Ordinance No. 3950 of the Ordinances of said City.

Section 3. This Ordinance shall take effect and be in force immediately upon its passage and approval.

Passed and adopted by the Common Council of the City of San Diego, California, this 9th day of Mey, 1927, by the following vote, to-wit: AYES-Councilmen Bruschi, Dowell, Maire, McMullen and Seifert

NOES-None

A-BSENT-None

366

(SEAL)

and signed in open session thereof by the President of said Common Council, this 9th day of Máy, 1927.

HARRY C. CLARK

President of the Common Council of the City of San Diego. California I HEREBY CERTIFY that the foregoing ordinance was by a two-thirds vote of all the members of the said Common Council, present, put on its final passage at its first reading, this 9th day of May, 1927.

- ALLEN H. WRIGHT

(SEAL) Clerk of the Common Council of the said City of San Diego. By FRED W. SICK Deputy. I HEREBY APPROVE the foregoing ordinance this 9th day of May, 1927. HARRY C. CLARK (SEAL) Attest: Mayor of the City of San Diego, California. ALLEN H. WRIGHT City Clerk of the City of San Diego, California. By FRED W. SICK

City Clerk of the City of San Diego, California, and Ex-Officio

Deputy.

O R D I N A N C E NO. 11058

AN ORDINANCE ESTABLISHING THE GRADE OF THE ALLEY IN BLOCK 187, UNIVERSITY HEIGHTS IN THE CITY OF SAN DIEGO, CALIFORNIA, BETWEEN THE EASTERLY LINE OF 10TH STREET AND THE WESTERLY LINE OF VERMONT STREET.

BE IT ORDAINED by the Common Council, of the City of San Diego, California, as follows:

Section 1. That the grade of the alley in Block 187, University Heights, in the City of San Diego, California, between the easterly line of 10th Street and the westerly line of Vermont Street be, and the same is hereby established as follows:

At the intersection of the easterly line of 10th Street with the northerly line of said alley establish the grade at 284.60 feet; at the intersection of the easterly line of loth Street with the southerly line of said alley, at 284.50 feet. At a point on the southerly line of said alley distant $_{i}$ 120 feet westerly from the

westerly line of Vermont Street, establish the grade at 287.00 feet.

At a point on the northerly line of said alley distant 120 feet westerly from the westerly line of Vermont Street establish the grade at 287.00 feet. At the intersection of the westerly line of Vermont Street with the northerly line of said alley, establish the grade at 288.80 feet; at the intersection of the westerly line of Vermont Street with the southerly line of said alley, at 288.70 feet. Section 2. And the grades of said alley between the points hereinbefore mentioned shall have a uniform ascent and descent; all of said grade elevations to be above the datum line of levels as fixed by Ordinance No. 3950 of the Ordinances of said City. Section 3. This Ordinance shall take effect and be in force immediately upon its passage and approval. Passed and adopted by the Common Council of the City of San Diego, California, this 9th day of May, 1927, by the following vote, to-wit: AYES-Councilmen Bruschi, Dowell, Maire, McMullen and Seifert NOES-None ABSENT-None and signed in open session thereof by the President of said Common Council, this 9th day of May, 1927. HARRY C. CLARK President of the Common Council of the City of San Diego, California. I HEREBY CERTIFY that the foregoing ordinance was by a two-thirds vote of all the members of the said Common Council, present, put on its final passage at its first reading, this 9th day of May, 1927. ALLEN H? WRIGHT City Clerk of the City of San Diego, California, and Ex-Officio Clerk of the Common Council of the said City of San Diego. (SEAL) By FRED W. SICK Deputy. I HEREBY APPROVE the foregoing ordinance this 9th day of May, 1927. HARRY C. CLARK Mayor of the City of San Diego, California. (SEAL) Attest: ALLEN H. WRIGHT City Clerk of the City of San Diego, California. By FRED W. SICK, Deputy. O R D I N A N C E NO. 11059 AN ORDINANCE APPROPRIATING THE SUM OF \$200.00 FROM THE WATER DEPRECIATION FUND FOR THE PURPOSE OF RE-PLACING WATER SERVICES ON OHIO STREET AT LINCOLN A VENUE. BE IT ORDAINED, By the Common Council of The City of San Diego, as follows: Section 1. That the sum of Two-Hundred Dollars (\$200.00), or so much thereof as may be necessary, be, and the same is hereby set aside and appropriated out of the Water Depreciation Fund for the purpose only and exclusively of replacing water services on Ohio Street at Lincoln Avenue, in the City of San Diego. Section 2. This ordinance shall take effect and be in force on the thirty-first day from and after its passage and approval. AUDITOR'S CERTIFICATE. I Hereby Certify that the appropriation made, or indebtedness incurred, by reason of the provisions of the annexed ordinance, can be made or incurred with out the violation of any of the provisions of the Charter of the City of San Diego, California. Dated May 5, 1927. H. L. MOODY Auditor of the City of San Diego, California. By C. K. STOUT Chf.Deputy Passed and adopted by the Common Council of the City of San Diego, California, this 9th day of May, 1927, by the following vote, to-wit: AYES-Councilmen Bruschi, Dowell, Maire, McMullen and Seifert NOES-None ABSENT-None and signed in open session thereof by the President of said Common Council, this 9th day of May, 1927. HARRY C. CLARK President of the Common Council of the City of San Diego, California, I HEREBY CERTIFY that the foregoing ordinance was by a two-thirds vote of all the members of the said Common Council, present, put on its final passage at its first reading,

this 9th day of May, 1927.

ALLEN H. WRIGHT

(SEAL)

City Clerk of the City of San Diego, California, and Ex-Officio Clerk of the Common Council of the said City of San Diego.

By FRED W. SICK

Deputy.

367

I HEREBY APPROVE the foregoing ordinance this 9th day of May, 1927.

HARRY C. CLARK

(SEAL) Attest:

Mayor of the City of San Diego, California.

ALLEN H. WRIGHT

City Clerk of the City of San Diego, California.

By FRED W. SICK

Deputy.

O R D I N A N C E NO. 11060 AN ORDINANCE FIXING THE RATE AND LEVYING TAXES FOR

MUNICIPAL PURPOSES FOR THE FISCAL YEAR 1927.

BE IT ORDAINED by the Common Council of the City of San Diego, as follows: Section 1. That it is necessary in order to raise sufficient Revenue to carry on the different departments of the municipal government for the fiscal year, to levy the tax hereinafter fixed.

Section 2. In pursuance of said necessity there is hereby fixed the rate of one dollar and ninety nine cents (\$1.99) on each one hundred dollars valuation of property on the assesment roll of the City of San Diego for the year 1927, and said rate is hereby levied on all taxable property, both real and personal, in the City of San Diego; and which levy is apportioned to the several funds of said City as follows:

 GENERAL CITY GOVERNMENT		
To the General Fund,	.89900	
Park Improvement, SPECIAL TAX FUNDS	.13610	
Library	.07300	
Playgrounds,	,03070	
Pueblo Lands Improvement,	.01000	
City Employee's Retirement,	.00977	
BOND INTEREST AND SINKING FUNDS		
(Bonds issued prior to November 8, 1910)		
To the Refunding Bond Interest and Sinking Fund,	.00590	
To the Water Bond Interest and Sinking Jung	•01490	
To the Fire Improvement Bond Interest and Sinking Fund,		
To the Water Improvement Bond Interest and Sinking Fund,	.00522	
To the B - Street Conduit Bond Interest and Sinking Fund,		
To the 30th Street Main Bond Interest and Sinking fund,	.00149	
To the Water Extension Bond Interest and Sinking Fund	.00170	
To the Water Enlargement and Extension Bond Int. & Sinking Fd,	.00760	
To the Boulevard and Road Bond Interest and Sinking Fund,	.00200	
To the Concrete Culvert Bond Interest and Sinking Fund,	.00140 ·	
To the Sewer Improvement Bond Interest and Sinking Fund,	.00152 -	
To the Florence Heights Sewer Bond Interest and Sinking Fund,	.00040 -	
To the La Jolla Bond Interest and Sinking Fund	.00099 -	
To the Water Addition Bond Interest and Sinking Fund,	.01073 -	
To the North Park Sewer Bond Interest and Sinking Fund,	.00293 -	
To the Switzer Canyon Sewer Bond Interest and Sinking Fund,	.00081 - .00236 -	
To the Park Improvement Bond Interest and Sinking Fund,	.03140	
To the Harbor Improvement-1912-Bond Interest and Sinking Fund,	.03200	
To the Fire Department Bond Interest and Sinking Fund	.00256 -	
To the North & East Side Sewer Extension Bond Int. & Sinking Fd	.00384 -	
To the Street Improvement Bond Interest and Sinking Fund,	.00175	
To the Water Extension-1913-Bond Interest and Sinking Fund,	.01090	
To the Playgound Purchase Bond Interest and Sinking Fund,	.00240 .00037 -	
To the Water Improvement-1913-Bond Interest and Sinking Fund,	.08170 -	
To the Water Developement Bond Interest and Sinking Fund	.00917	
To the Park Improvement No. 2 Bond Interest and Sinking Fund.	.02975	
To the Water Conservation Bond Interest and Sinking Fund,	.02494	
To the Water, City of San Diego, Bond Interest & Sinking Fund,	.05053	
To the Harbor, Issue of 1914, Bond Interest and Sinking Fund,	.01430 .00373	
To the Lower Otay Dam Bond Interest and Sinking Fund,	.02581	-
To the Barrett Dam Bond Interest and Sinking Fund.	.03989	
To the Otay Pipe line Bond Interest and Sinking Fund.	.00798	
To the Tide Street Improvement Bond Interest and Sinking Fund	.00320	
To the San Diego Pier Bond Interest and Sinking Fund, To the Barrett Dam No. 2 Bond Interest and Sinking Fund,	.00997	
To the Emperial Avenue Improvement Bond Interest and Sinking Fund,	.02051 .00459	
To the Balboa Park Boulevard Bond Interest and Sinking Fund,	.00239	•
To the Standpipe and Mains Bond Interest and Sinking Fund,	.01426	•
To the Municipal Pier No. 2 Bond Interest and Sinking Fund	.02110	
To the Bonita Pipe line Bond Interest and Sinking Fund,	.01700	
To the Harbor Bulkhead Bond Interest and Sinking Fund,	.01190	
To the El Capitan Dam Bond Interest and Sinking Fund,	.01000	••
To the San Dieguito Water Bond Interest and Sinking Fund,	.02760	
To the Trunk and Outfall Sewer Bond Interest and Sinking Fund	.00458	
To the Sutherland Dam Bond Interest and Sinking Fund,	.11073	
SECTION 3. Whereas, Section 2. Chapter 1 of Article VI of the City Chert	er require	s
the tax rate to be fixed and levied on or before the second Monday of May in eac	h year, an	ıd
Section 10 of said Charter requires that said taxes so levied shall become due a the first Monday in June of each year, and this ordinance now being enacted in o		
cure and preserve to the City its rightful revenues, and for the immediate prese	rvation of	2
the public peace, health and safety, an urgency is hereby declared to exist, and	this ordi	_
nance shall be in effect immediately from and after its passage and approval.		
AUDIMODIS CERTIFICAME I Homoby Contify that the appropriation made on	indobtodne	000

368

оņ

AUDITOR'S CERTIFICATE. I Hereby Certify that the appropriation made, or indebtedness incurred, by reason of the provisions of the annexed ordinance, can be made or incurred with out the violation of any of the provisions of the Charter of the City of San Diego, California. Dated 5-9-1927 H. L. MOODÝ Auditor of the City of San Diego, California. Passed and adopted by the Common Council of the City of San Diego, California, this 9th day of May, 1927, by the following vote, tO-wit: AYES-Councilmen Bruschi, Dowell, Maire, McMullen and Seifert NOES-None ABSENT-None and signed in open session thereof by the President of said Common Council, this 9th day of May, 1927. HARRY C. CLARK President of the Common Council of the City of San Diego, California. I HEREBY CERTIFY that the foregoing ordinance was by a two-thirds vote of all the members of the said Common Council, present, put on its final passage at its first reading. this 9th day of May, 1927. ALLEN H. WRIGHT City Clerk of the City of San Diego, California, and Ex-Officio Clerk of the Common Council of the City of San Diego. (SEAL) By FRED W. SICK Deputy. I HEREBY APPROVE the foregoing ordinance this 9th day of May, 1927. HARRY C. CLARK Mayor of the City of San Diego, California. (SEAL) Attest: ALLEN H. WRIGHT City Clerk of the City of San Diego, California. By FRED W. SICK, Deputy.

O R D I N A N C E NO. 11061 AN ORDINANCE APPROPRIATING THE SUM OF \$2500.00 FROM THE GENERAL FUND OF THE CITY OF SAN DIEGO, IN PAYMENT. OF THE CITY OF SAN DIEGO'S PORTION OF THE EXPENSE OF IMPROVING UPAS STREET, REDWOOD STREET, PALM STREET. NUTMEG STREET, 32ND STREET, BANCROFT STREET, 33RD STREET, FELTON STREET AND PUBLIC RIGHTS OF WAY, UNDER RESOLUTION OF INTENTION NO. 37948, PASSED AND ADOPTED JUNE 1, 1926.

BE IT ORDAINED By the Common Council of The City of San Diego, as follows: Section 1. That the sum of two thousand five hundred dollars (\$2500.00) be, and the same is hereby set aside and appropriated out of the General Fund of The City of San Diego, for the purpose only and exclusively of paying the City of San Diego's portion of the expense of improving Upas Street, Redwood Street, Palm Street, Nutmeg Street, 32nd Street, Bancroft Street, 33rd Street, Felton Street and public rights of way, within the limits and as particularly described in Resolution of Intention No. 37948, passed and adopted by the Common Council of said City on June 1st, 1926.

Section 2. This ordinance shall take effect and be in force on the thirty@first day from and after its passage and approval.

AUDITOR'S CERTIFICATE. I Hereby Certify that the appropriation made, or indebtedness incurred, by reason of the provisions of the annexed ordinance, can be made or incurred with out the violation of any of the provisions of the Charter of the City of San Diego, California. Dated 5-9-1927.

H. L. MOODY

369

Auditor of the City of San Diego, California. Passed and adopted by the Common Council of the City of San Diego, California, this 9th day of May, 1927, by the following vote, to-wit: AYES-Councilmen Bruschi, Dowell, Maire, McMullen and Seifert NOES-None ABSENT-None and signed in open session thereof by the President of said Common Council, this 9th day of May. 1927.

HARRY C. CLARK

President of the Common Council of the City of San Diego, California I HEREBY CERTIFY that the foregoing ordinance was by a two-thirds vote of all the members of the said Common Council, present, put on its final passage at its first reading, this 9th day of May, 1927.

ALLEN H. WRIGHT

City Clerk of the City of San Diego, California, and Ex-Officio Clerk of the Common Council of the said City of San Diego. By FRED W. SICK

Deputy. I HEREBY APPROVE the foregoing ordinance this 9th day of May, 1927. HARRY C. CLARK

(SEAL) Attest:

(SEAL)

Mayor of the City of San Diego, California.

ALLEN H. WRIGHT City Clerk of the City of San Diego, California. By FRED W. SICK

Deputy.

O R D I N A N C E NO. 11062

AN ORDINANCE CREATING POSITIONS FOR SIX (6) MOTORCYCLE PATROLMEN IN THE POLICE DEPARTMENT OF THE CITY OF SAN DIEGO, FIXING THE COMPENSATION APPURTENANT THERETO, PRO-VIDING FOR MOTORCYCLE ALLOWANCE FOR EACH OF SAID PATROL-MEN, AND APPROPRIATING THE SUM OF \$12,000.00 FROM THE GENERAL FUND IN PAYMENT OF SUCH COMPENSATION AND MOTOR-CYCLE ALLOWANCES FOR THE BALANCE OF THE YEAR 1927.

BE IT ORDAINED By the Common Council of The City of San Diego, as follows: Section 1. That there be, and there is hereby created in the Police Department of The City of San Diego the following new positions, to-wit: Six (6) Motorcycle Patrolmen. Section 2. That the compensation to be paid to each of said Motorcycle Patrolmen shall be one hundred ninety dollars (\$190.00) per month, and that sixty dollars (\$60.00) per month shall be allowed to each of said Motorcycle Patrolmen for upkeep and maintenance of motorcycle used in such work.

Section 3. That the sum of twelve thousand dollars (\$12,000.00), or so much thereof as may be necessary, be, and the same is hereby set aside and appropriated out of the General Fund of The City of San Diego, for the purpose only and exclusively of paying the salaries and motorcycle allowances of such Motorcycle Patrolmen for the last eight months of the year 1927.

Section 4. It is necessary that additional motorcycle patrolmen be appointed to protect and safeguard the lives and property of the inhabitants of The City of San Diego, and that the positions hereinabove mentioned by immédiately created; This ordinance is therefore declared to be one of urgency, and one for the immediate preservation of the public peace, health and safety, and shall take effect and be in force from and after its passage and approval.

AUDITOR'S CERTIFICATE. I Hereby Certify that the appropriation made, or indebtedness incurred, by reason of the provisions of the annexed ordinance, can be made or incurred with out the violation of any of the provisions of the Charter of the City of San Diego, California. Dated 5-9-1927.

H. L. MOODY

Auditor of the City of San Diego, California. Passed and adopted by the Common Council of the City of San Diego, California, this 9th day of May, 1927, by the following vote, to-wit: AYES-Councilmen Bruschi, Dowell, Maire, McMullen and Seifert NOES-None

ABSENT-None

and signed in open session thereof by the President of said Common Council, this 9th day of May, 1927.

HARRY C. CLARK

President of the Common Council of the City of San Diego, California

 370^{-1}

I HEREBY CERTIFY that the foregoing ordinance was by a two-thirds vote of all the members of the said Common Council, present, put on its final passage at its first reading, this 9th day of May, 1927.

(SEAL) City Clerk of the City of San Diego, California, and Ex-Officio Clerk of the Common Council of the said City of San Diego. By FRED W. SICK

I HEREBY APPROVE the foregoing ordinance this 9th day of May, 1927. HARRY C. CLARK

Mayor' of the City of San Diego. California.

Deputy.

(SEAL) Attest: Mayor ALLEN H. WRIGHT City Clerk of the City of San Diego, California. By FRED W. SICK

Deputy.

ORDINANCE NO. 11063

AN ORDINANCE APPROPRIATING THE SUM OF \$40,000.00 FROM THE GENERAL FUND OF THE CITY OF SAN DIEGO, FOR THE PUR-POSE OF ERECTING A FIRE STATION IN THE WOOLMAN AVENUE DISTRICT, A FIRE STATION IN NORMAL HEIGHTS, AND A FIRE STATION IN THE "FIVE POINTS" DISTRICT, IN THE CITY OF SAN DIEGO, CALIFORNIA.

BE IT ORDAINED By the Common Council of The City of San Diego, as follows: Section 1. That the sum of forty thousand dollars (\$40,000.00), or so much thereof as may be necessary, be, and the same is hereby set aside and appropriated out of the General Fund of The City of San Diego, for the purpose only and exclusively of erecting a Fire Station in the district east of 30th Btreet and south of Imperial Avenue, a Fire Station in Normal Heights, and a Fire Station in the "Five Points" district, in the City of San Diego.

Section 2. This ordinance shall take effect and be in force on the thirty-first day from and after its passage and approval.

AUDITOR'S CERTIFICATE. I Hereby Certify that the appropriation made, or indebtedness incurred, by reason of the provisions of the annexed ordinance, can be made or incurred without the violation of any of the provisions of the Charter of the City of San Diego, California. Dated 5-9-1927.

H. L. MOODY

Auditor of the City of San Diego, California. Passed and adopted by the Common Council of the City of San Diego, California, this 9th day of May, 1927, by the following vote, to-wit: AYES-Councilmen Bruschi, Dowell, Maire, McMullen and Seifert

NOES-None ABSENT-None

(SEAL)Attest:

and signed in open session thereof by the President of said Common Council, this 9th day of May, 1927.

HARRY C. CLARK

President of the Common Council of the City of San Diego, California. I HEREBY CERTIFY that the foregoing ordinance was by a two-thirds vote of all the members of the said Common Council, present, put on its final passage at its first reading, this 9th day of May, 1927.

ALLEN H. WRIGHT City Clerk of the City of San Diego, California, and Ex-Officio (SEAL) Clerk of the Common Council of the said City of San Diego. By FRED W. SICK

Deputy. I HEREBY APPROVE the foregoing ordinance this 9th day of May, 1927. HARRY C. CLARK

Mayor of the City of San Diego, California.

ALLEN H. WRIGHT City Clerk of the City of San Diego, California. By FRED W. SICK

Deputy.

ORDINANCE NO. 11064

AN ORDINANCE APPROPRIATING THE SUM OF \$2000.00 FROM THE GENERAL FUND OF THE CITY OF SAN DIEGO, FOR THE

PURPOSE OF PROVIDING ADDITIONAL DEPUTIES IN THE STREET BOND BUREAU OF THE TREASURER AND TAX COLLECTOR'S OFFICE, AND FOR ADVERTISING AND PRINTING FOR SUCH STREET BOND BUREAU OF THE TREASURER AND TAX COLLECTOR'S OFFICE.

BE IT ORDAINED By the Common Council of The City of San Diego, as follows: Section 1. That the sum of one thousand dollars (#1000.00) be, and the same is hereby set aside and appropriated out of the General Fund of The City of San Diego for the purpose only and exclusively of providing additional deputies in the Street Bond Bureau of the Treasurer and Tax Collector's Office of the City of San Diego for the year 1927.

Section 2. That the sum of one thousand dollars (\$1000.00) be, and the same is hereby set aside and appropriated out of the General fund of The City of San Diego, for the purpose only and exclusively of providing funds for advertising and printing for the Street Bond Bureau of the Treasurer and Tax Collector's Office of said City for the year 1927.

Section 3. This ordinance shall take effect and be in force on the thirty-first day from and after its passage and approval.

AUDITOR'S CERTIFICATE. I Hereby Certify that the appropriation made, or indebtedness incurred, by reason of the provisions of the annexed ordinance, can be made or incurred without the violation of any of the provisions of the Charter of the City of San Diego, California. Dated 5-9-1927.

> H. L. MOODY Auditor of the City of San Diego, California.

Passed and adopted by the Common Council of the City of San Diego, California, this 9th day of May, 1927, by the following vote, to-wit: AYES-Councilmen Bruschi, Dowell, Maire, McMullen and Seifert NOES-None ABSENT-None and signed indopen session thereof by the President of said Common Council, this 9th day of May. 1927.

HARRY C. CLARK President of the Common Council of the City of San Diego, California. I HEREBY CERTIFY that the foregoing ordinance was by a two-thirds vote of all the members of the said Common Council, present, put on its final passage at its first reading, this 9th day of May, 1927.

ALLEN H. WRIGHT

371

(SEAL)

City Clerk of the City of San Diego, California, and Ex-Officio Clerk of the Common Council of the said City of San Diego.

By FRED W. SICK

Deputy. I HEREBY APPROVE the foregoing ordinance this 9th day of May, 1927. HARRY C. CLARK

(SEAL) Attest:

Mayor of the City of San Diego, California.

ALLEN H. WRIGHT City Clerk of the City of San Diego, California. By FRED W. SICK

Deputy.

O R D I N A'N C E NO. 11065

AN ORDINANCE CREATING THE POSITION OF CLERK IN THE CIVIL SERVICE DEPARTMENT, FIXING THE COMPENSATION APPURTENANT THERETO, AND APPROPRIATING THE SUM OF \$850.00 FROM THE GENERAL FUND OF THE CITY OF SAN DIEGO FOR THE PURPOSE OF PAYING SUCH COMPENSATION, AND FOR THE PURCHASE OF ADDITIONAL FILING CASES FOR THE USE OF THE CIVIL SERVICE DEPARTMENT.

BE IT ORDAINED By the Common Council of The City of San Diego, as follows: Section 1. That the position of Clerk in the Civil Service Department of The City of San Diego be, and the same is hereby created.

Section 2. That the compensation to be paid to such Clerk shall be one hundred ten dollars (\$110.00) per month, payable from the General Fund of The City of San Diego.

Section 3. That the sum of eight hundred dollars (\$800.00); or so much thereof as may be necessary, be, and the same is hereby set aside and appropriated out of the General Fund of The City of San Diego, for the purpose only and exclusively of paying the salary of the Clerk in the Civil Service Department, which position is hereby created, for the balance of the year 1927.

Section 4. That the sum of fifty dollars (\$50.00) be, and the same is hereby set aside and appropriated out of the General Fund of The City of San Diego, for the purpose only and exclusively of purchasing additional filing cases in the office of the Civil Service Commission of said City.

Section 5. This ordinance shall take effect and be in force on the thirty-first day from and after its passage and approval.

AUDITOR'S CERTIFICATE, I Hereby Certify that the appropriation made, or indebtedness incurred, by reason of the provisions of the annexed ordinance, can be made of incurred without the violation of any of the provisions of the Charter of the City of San Diego, California. Dated 5-9-1927.

H. L. MOODY

Auditor of the City of San Diego, California. Passed and adopted by the Common Council of the City of San Diego, California, this 9th day of May, 1927, by the following vote, to-wit: AYES= Councilmen Bruschi, Dowell, Maire, McMullen and Seifert

NOES-None ABSENT-None

and signed in open session thereof by the President of said Common Council, this 9th day of May. 1927.

HARRY C. CLARK

President of the Common Council of the City of San Diego, California. I HEREBY CERTIFY that the foregoing ordinance was by a two-thirds vote of all the members of the said Common Council, present, put on its final passage at its first reading. this 9th day of May, 1927. ALLEN H. WRIGHT City Clerk of the City of San Diego, California, and Ex-Officio Clerk of the Common Council of the said City of San Diego. (SEAL) By FRED W. SICK Deputy. I HEREBY APPROVE the foregoing ordinance this 9th day of May, 1927. HARRY CI. CLARK (SEAL) Attest: Mayor of the City of San Diego, California. ALLEN H. WRIGHT City Clerk of the City of San Diego, Californial By FRED W. SICK Deputy. I HEREBY CERTIFY that the above and foregoing is a full, true and correct copy of Ordinances Nos. 11056, 11057, 11058, 11059, 11060, 11061, 11062, 11063, 11064, 11065, of the Ordinances of the City of San Diego, California, as adopted by the Common Council on the 9th day of May, 1927 and approved by the Mayor of said City on the 9th day of May, 1927. ALLEN H. WRIGHT City Clerk of the City of San Diego, California. Deputy. By mrs. sh

O R D I N A N C E NO. 11066 AN ORDINANCE OF THE COMMON COUNCIL OF THE CITY OF SAN DIEGO PROVIDING FOR THE ELECTION BY SAID CITY. TO AVAIL ITSELF OF THE PROVISIONS OF AN ACT OF THE LEGISLATURE OF THE STATE OF CALIFORNIA ENTITLED, "AN ACT TO PROVIDE FOR THE LEVY AND COLLECTION OF TAXES BY AND FOR THE USE OF MUNICIPAL CORPORATIONS AND CITIES INCORPORATED UNDER THE LAWS OF THE STATE OF CALIFORNIA, EXCEPT MUNICIPAL CORPORATIONS OF THE FIRST CLASS, AND TO PROVIDE FOR THE CONSOLIDATION AND ABOLITION OF CER-TAIN MUNICIPAL OFFICES, AND TO PROVIDE THAT THEIR DUTIES MAY BE PERFORMED BY CERTAIN OFFICERS OF THE COUNTY, AND FIXING THE COMPENSATION TO BE ALLOWED FOR SUCH COUNTY OFFICERS FOR THE SERVICES SO RENDERED TO SUCH MUNICIPAL CORPORATION," APPROVED MARCH 27, 1895, STATUTES 1895, Page 219. TOGETHER WITH THE AMENDMENTS THEREOF AND SUPPLE-MENTS THERETO.

WHEREAS a petition has been presented to this Council signed by electors equal in number to 15 per cent. of the entire vote cast for all candidates for Mayor at the last preceding general election at which a Mayor was elected, which contains a request that the ordinance accompanying said petition be submitted forthwith to a vote of the people at a special election called for that purpose, now therefore,

BE IT ORDAINED by the Common Council of the City of San Diego as follows:

Section 1. That said City of San Diego does hereby elect that the duties of assessing property and collecting taxes provided by the law to be performed by the Assessor and Tax Collector of said City of San Diego, shall be performed by the County Assessor, and the County Tax Collector, respectively, of the County of San Diego, said county being the county in which said City of San Diego is situated.

Section 2. That this election is made and said City of San Diego does hereby elect to avail itself of the provisions of an Act of the legislature of the State of California, entitled, "AN ACT TO PROVIDE FOR THE LEVY AND COLLECTION OF TAXES, BY AND FOR THE USE OF MUNICIPAL CORPORATIONS AND CITIES INCORPORATED UNDER THE LAWS OF THE STATE OF CALIFORNIA, EXCEPT MUNICIPAL CORPORATIONS OF THE FIRST CLASS, AND TO PROVIDE FOR THE CONSOLIDATION AND ABOLITION OF CERTAIN MUNICIPAL OFFICES, AND TO PROVIDE THAT THEIR DUTIES MAY BE PERFORMED BY CERTAIN OFFICERS OF THE COUNTY, AND FIXING THE COMPENSATION TO BE ALLOWED THE SERVICES SO RENDERED TO SUCH MUNICIPAL CORPORATIONS," Approved March 27, 1895, Statutes 1895, Page 219, together with the amendments thereof and supplements thereto.

Section 3. That this election is made in relation to the assessing of property and collecting of taxes, but that the provisions of said act in relation to the duties of the Treasurer of said City are not elected by said City to be made use of.

Section 4. That the City Clerk of said City is hereby directed to prepare and certify in due form a copy of this ordinance and to file said certified copy of said ordinance with the Auditor of the County of San Diego on or before the first Monday in the month of February, 1928.

Section 5. That the City Clerk of said City shall cause this ordinance to be published according to law in the City Official Newspaper printed and published in the said City of San Diego, and thereupon and thereafter this ordinance shall be in full force and effect as provided by law.

Passed and adopted by the Common Council of the City of San Diego, California, this 2d day of May, 1927, by the following vote, to-wit:.

AYES-Councilmen Bruschi, Dowell, Maire, McMullen and Seifert

NOES-None ABSENT-None

372

and signed in open session thereof by the President of said Common Council, this 2d day of May, 1927.

HARRY C. CLARK President of the Common Council of the City of San Diego, California. I HEREBY CERTIFY that the foregoing ordinance was by a two-thirds vote of all the members of the said Common Council, present, put on its final passage at its first reading, this 2d day of May, 1927.

ALLEN H. WRIGHT

(SEAL)

City Clerk of the City of San Diego, California, and Ex-Officio Clerk of the Common Council of the said City of San Diego. By FRED W. SICK

HARRY C. CLARK

Deputy.

Deputy

By mrs. 34.

(SEAL) Attest: ALLEN H. WRIGHT City Clerk of the City of San Diego, California. By FRED W. SICK

I HEREBY APPROVE the foregoing ordinance this 10th day of May. 1927.

Deputy.

I HEREBY CERTIFY that the above and foregoing, is a full, true and correct copy of Ordinance No. 11066 of the Ofdinances of the City of San Diego, California, as adopted by the Common Council of said City on the 2d day of May, 1927 and approved by the Mayor of said City on the 10th day of May, 1927.

> ALLEN H. WRIGHT City Clerk of the City-of San Diego, California.

O R DOIN A N C E NO. 11067 AN ORDINANCE APPROPRIATING THE SUM OF \$500.00 FROM THE GENERAL FUND OF THE CITY OF SAN DIEGO, FOR THE PURPOSE OF PURCHASING FILING CASES AND OFFICE EQUIP-MENT FOR THE GENERAL OFFICES OF THE OPERATING DEPART-MENT OF SAID CITY.

BE IT ORDAINED By the Common Council of the City of San Diego, as follows: Section 1. That the sum of five hundred dollars (\$500.00), or so much thereof as may be necessary, be, and the same is hereby set aside and appropriated out of the General Fund of The City of San Diego, for the purpose only and exclusively of purchasing filing cases and office equipment for the General Offices of the Operating Department of said City.

Section 2. This ordinance shall take effect and be in force on the thirty-first day from and after its passage and approval. AUDITOR'S CERTIFICATE. I Hereby Certify that the appropriation made, or indebtedness incurred, by reason of the provisions of the annexed ordinance, can be made or incurred without the violation of any of the provisions of the Charter of the City of San Diego. California. Dated 5-9-1927. H. L. MOODY Auditor of the City of San Diego. California. Passed and adopted by the Common Council of the City of San Diego, California, this 9th day of May, 1927, by the following vote, to-wit: AYES-Councilmen Bruschi, Dowell, Maire, McMullen and Seifert NOES-None ABSENT-None and signed in open session thereof by the President of said Common Council, this 9th day of May. 1927. HARRY C. CLARK President of the Common Council of the City of San Diego, California. I HEREBY CERTIFY that the foregoing ordinance was by a two-thirds vote of all the members of the said Common Council, present, put on its final passage at its first reading. this 9th day of May, 1927. ALLEN H. WRIGHT City Clerk of the City of San Diego, California, and Ex-Officio (SEAL) Clerk of the Common Council of the said City of San Diego. By FRED W. SICK Deputy. I HEREBY APPROVE the foregoing ordinance this 9th day of May, 1927. HARRY C. CLARK (SEAL) Attest: Mayor of the City of San Diego, California. ALLEN H. WRIGHT City Clerk of the City of San Diego. California. By FRED W. SICK Deputy. I HEREBY CERTIFY that the above and foregoing, is a full, true and correct copy of Ordinance No.11067 of the Ordinances of the City of San Diego, California, as adopted by the Common Council of said City on the 9th day of May, 1927 and approved by the Mayor of said City on the 9th day of May, 1927. ALLEN H. WRIGHT City Clerk of the City of San Diego, California. Deputy. By mu. 24, ORDINANCE NO. 11068 AN ORDINANCE REPEALING ORDINANCE NO. 10253 OF THE ORDINANCES OF THE CITY OF SAN DIEGO, APPROVED DECEMBER 7TH, 1925, AND CANCELLING LEASE BETWEEN THE CITY OF SAN DIEGO AND ORANGE AND LEMON PRODUCTS CO., A CORPORATION, EXECUTED ON THE 1ST-DAY OF APRIL, 1926. WHEREAS, pursuant to Ordinance No. 10253 of the ordinances of The City of San Diego, entitled, "An Ordinance authorizing a majority of the members of the Harbor Commission of The City of San Diego to enter into a lease with Orange and Lemon Products Co., Inc., a corporation, for certain tide lands," approved December 7th, 1925, The City of San Diego leased to Orange and Lemon Products Company, a corporation, a portion of Block 19, Municipal Tidelands Subdivision Tract No. 1, for a period of twenty-five years; and WHEREAS, the Orange and Lemon Products Company has failed, and gone out of business, and forfeited and abandoned said lease, and said corporation is no longer entitled to law-

fully do business, NOW, THEREFORE, BE IT ORDAINED By the Common Council of The City of San Diego, as follows:

Section 1. That Ordinance No. 10253 of the ordinances of The City of San Diego, entitled, "An Ordinance authorizing a majority of the members of the Harbor Commission of The City of San Diego to enter into a lease with Orange and Lemon Products Co., Inc., a corporation, for certain tide lands," approved on the 7th day of December, 1925, be, and the same is hereby repealed.

Section 2. That that certain lease executed on the 1st day of April, 1926, by and between The City of San Diego and Orange and Lemon Products Co., a corporation, pursuant to the authority of Ordinance No. 10253 of the ordinances of said City, wherein and whereby The

	City of San Diego leases to said Orange and Lemon Products Company, a corporation, a portion
	of Block 19 of Municipal Tidelands Subdivision Tract No. 1, for a period of twenty-five years,
	be, and the same is hereby cancelled.
	Section 3. This ordinance shall take effect and be in force on the thirty-first
	day from and after its passage and approval.
	Passed and adopted by the Common Council of the City of San Diego, California, this
	16th day of May 1927, by the following vote, to-wit:
	AYESCouncilmen Bruschi, Dowell, Maire McMullen and Seifert
	NOESNone
• .	ABSENT-None
	nd signed in open session thereof by the President of said Common Council, this 16th day of
•	May 1927.
	HARRY C. CLARK
	President of the Common Council of the City of San
	Diego, California.
	I HEREBY CERTIFY that the foregoing ordinance was by a two-thirds vote of all the
	members of the said Common Council, present, put on its final passage at its first reading,
	this 16th day of May 1927.
	ALLEN H. WRIGHT
	City Clerk of the City of San Diego, California, and Ex-Offi-
	cio Clerk of the Common Council of the said City of San Diego.
	(SEAL) By FRED W. SICK, Deputy.
	I HEREBY APPROVE the foregoing ordinance this 16th day of May 1927.
	(SEAL) ATTEST: HARRY C. CLARK
	ALLEN H. WRIGHT Mayor of the City of San Diego, California.
	City Clerk of the City of San Diego, California.
	By FRED W. SICK, Deputy.

374

ORDINANCE NO. 11069 AN ORDINANCE ESTABLISHING THE GRADES OF THE FOLLOWING STREETS IN THE CITY OF SAN DIEGO, CALIFORNIA, TO-WIT: 1. SUNSET CLIFFS BOULEVARD BETWEEN THE NORTHERLY LINE OF HILL STREET AND THE SOUTHERLY LINE OF AZURE VISTA, ACCORDING TO MAP NO. 1980, FILED IN THE OFFICE OF THE COUNTY RECORDER OF SAN DIEGO COUNTY, CALIFORNIA. 2. CORDOVA STREET BETWEEN THE SOUTHERLY LINE OF HILL STREET AND THE NORTHERLY LINE OF LADERA STREET. 3. CORNISH DRIVE BETWEEN THE SOUTHERLY LINE OF HILL STREET AND THE SOUTHERLY LINE OF AZURE VISTA, ACCORDING TO MAP NO. 1981, FILED IN THE OFFICE OF THE COUNTY RECORDER OF SAN DIEGC COUNTY, CALIFORNIA. 4. HILL STREET BETWEEN THE WESTERLY LINE OF SUNSET CLIFFS BOULEVARD AND THE EAST-ERLY LINE OF AZURE VISTA, ACCORDING TO MAP NO. 1981, FILED IN THE OFFICE OF THE COUNTY RE-CORDER OF SAN DIEGO/COUNTY, CALIFORNIA, PRODUCED NORTHERLY. 5. MARSELLES STREET BETWEEN THE EASTERLY LINE OF CORDOVA STREET AND THE WESTERLY LINE OF CORNISH DRIVE. 6. MONACO STREET BETWEEN THE EASTERLY LINE OF SUNSET CLIFFS BOULEVARD AND THE EAST-ERLY LINE OF AZURE VISTA, ACCORDING TO MAP NO. 1981, FILED IN THE OFFICE OF THE COUNTY RE-CORDER OF SAN DIEGO COUNTY, CALIFORNIA. BRINDISI STREET BETWEEN THE EASTERLY LINE OF CORDOVA STREET AND THE WESTERLY 7. LINE OF CORNISH DRIVE. 8. ALGECIRAS STREET BETWEEN THE EASTERLY LINE OF CORDOVA STREET AND THE WESTERLY LINE OF CORNISH DRIVE AND BETWEEN THE EASTERLY LINE OF CORNISH DRIVE AND THE EASTERLY LINE OF AZURE VISTA, ACCORDING TO MAP NO. 1981, FILED IN THE OFFICE OF THE COUNTY RECORDER OF SAN DIEGO COUNTY, CALIFORNIA. 9. CARMELO STREET BETWEEN THE EASTERLY LINE OF SUNSET CLIFFS BOULEVARD AND THE WESTERLY LINE OF CORNISH DRIVE. 10. CASITAS STREET BETWEEN THE EASTERLY LINE OF CORDOVA STREET AND THE WESTERLY LINE OF CORNISH DRIVE AND BETWEEN THE EASTERLY LINE OF CORNISH DRIVE AND THE EASTERLY LINE OF AZURE VISTA. 11. LADERA STREET BETWEEN THE EASTERLY LINE OF SUNSET CLIFFS BOULEVARD AND THE WESTERLY LINE OF CORNISH DRIVE. 12. THE ALLEY IN BLOCK C AZURE VISTA, BETWEEN THE EASTERLY LINE OF CORNISH DRIVE AND THE EASTERLY LINE OF AZURE VISTA. 13. THE ALLEY IN BLOCK E AZURE VISTA BETWEEN THE EASTERLY LINE OF CORDOVA STREET . 14. THE ALLEY IN BLOCK F AZURE VISTA, BETWEEN THE WESTERLY LINE OF CORNISH DRIVE AND THE EASTERLY LINE OF CORDOVA STREET. THE ALLEY IN BLOCK G AZURE VISTA, BETWEEN THE EASTERLY LINE OF CORDOVA STREET 15. AND THE WESTERLY LINE OF CORNISH DRIVE. THE ALLEY IN BLOCK H AZURE VISTA BETWEEN THE EASTERLY LINE OF CORDOVA STREET 16'. AND THE WESTERLY LINE OF CORNISH DRIVE. 17. THE ALLEY IN BLOCK I AZURE VISTA BETWEEN THE EASTERLY LINE OF CORDOVA STREET AND THE WESTERLY LINE OF CORNISH DRIVE. 18. THE ALLEY IN BLOCK J, AZURE VISTA, BETWEEN THE EASTERLY LINE OF CORDOVA STREET AND THE WESTERLY LINE OF CORNISH DRIVE. 19. THE ALLEY IN BLOCK K, AZURE VISTA, BETWEEN THE EASTERLY LINE OF CORDOVA STREET AND THE WESTERLY LINE OF CORNISH DRIVE. 20. THE ALLEY IN BLOCK L, AZURE VISTA, BETWEEN THE SOUTHERLY LINE OF HILL STREET AND THE NORTHERLY LINE OF MONACO STREET. 21. THE ALLEY IN BLOCK M, AZURE VISTA BETWEEN THE SOUTHERLY LINE OF MONACO STREET AND THE NORTHERLY LINE OF CARMELO STREET. 22. THE ALLEY IN BLOCK N, AZURE VISTA BETWEEN THE SOUTHERLY LINE OF CARMELO STREET AND THE NORTHERLY LINE OF LADERA STREET. BE IT ORDAINED by the Common Council, of the City of San Diego, California, as follows: Section 1. That the grade of Sunset Cliffs Boulevard, in the City of San Diego, California, between the northerly line of Hill Street and the southerly line of Azure Vista, be and the same is hereby established as follows: At the intersection of the northerly line of Hill Street and the easterly line of Sunset Cliffs Boulevard, establish the grade at 42.80 feet; at the intersection of the north erly line of Hill Street and the westerly line of Sunset Cliffs Boulevard, at 40.00 feet; at the intersection of the southerly line of Hill Street and the easterly line of Sunset Cliffs Boulevard, at 41.50 feet; at the intersection of the southerly line of Hill Street and the westerly line of Sunset Cliffs Boulevard, at 40.00 feet.

At a point on the westerly line of Sunset Cliffs Boulevard distant 679.85 feet southerly from the intersection of the southerly line of Hill Street and the westerly line of Sunset Cliffs Boulevard, establish the grade at 36.50 feet; at a point on the westerly line of Sunset Cliffs Boulevard distant 80 feet southerly from the last named point, at 36.50 feet; at a point on the westerly, line of Sunset Cliffs Boulevard distant 130.05 feet southerly from the last named point, at 38.25 feet; at a point on the westerly line of Sunset Cliffs Boulevard distant 145.52 feet southerly from the last named point, at 40.07 feet; at a point on the westerly line of Sunset Cliffs Boulevard distant 87.27 feet southerly from the last named point, at 41.50 feet; at a point on the westerly line of Sunset Cliffs Boulevard distant 30.74 feet southerly from the last named point, at 42.08 feet; at a point on the westerly line of Sunset Cliffs Boulevard distant 40 feet southerly from the last named point, at 42.85 feet; at a point on the westerly line of Sunset Cliffs Boulevard distant 467.81 feet southerly from the last named point, at 53.00 feet; at a point on the westerly line of Sunset Cliffs Boulevard distant 80.66 feet southerly from the last named point, at 54.50 feet; at a point on the westerly line of Sunset Cliffs Boulevard distant 173.91 feet southerly from the last named point, at 58.16 feet; at a point on the westerly line of Sunset Cliffs Boulevard distant 112.77 feet southerly from the last named point, at 60.60 feet; at a point on the westerly line of Sunset Cliffs Boulevard distant 20.50 feet souther-ly from the last named point, at 60.98 feet; at a point on the westerly line of Sunset Cliffs Boulevard distant 20.50 feet southerly from the last named point, at 61.20 feet; at a point on the westerly line of Sunset Cliffs Boulevard distant 20.50 feet southerly from the last named point, at 61.29 feet; at a point on the westerly line of Sunset Cliffs Boulevard distant 20.50 feet southerly from the last named point, at 61.22 feet; at a point on the westerly line of Sunset Cliffs Boule vard distant 183.79 feet southerly from the last named point, at 60100 feet.

At the intersection of the westerly line of Sunset Cliffs Boulevard with the southerly line of Azure Vista, establish the grade at 59.00 feet.

At the intersection of the easterly line of Sunset Cliffs Boulevard with the northerly line of Monaco Street, establish the grade at 37.00 feet; at the intersection of the easterly line of Sunset Cliffs Boulevard with the southerly line of Monaco Street, at 37.00 feet.

At a point on the easterly line of Sunset Cliffs Boulevard distant 359.0 feet southerly from the intersection of the easterly line of Sunset Cliffs Boulevard with the southerly line of Monaco Street, establish the grade at 41.50 feet; at a point on the easterly line of Sunset Cliffs Boulevard distant 40 feet southerly from the last named point, at 42.08 feet; at a point on the easterly line of Sunset Cliffs Boulevard distant 40 feet southerly from the last named point, at 42.85 feet.

375

At the intersection of the easterly line of the easterly line of the easterly kine to sume the source of the set of the easterly line of the easterly line of the source of the easterly line of the source of the source of the easterly line of the source of the source of the easterly line of the source of the source of the easterly line of the source o

At a point on the easterly line of Sunset Cliffs Boulevard distant 274.51 feet southerly from the intersection of the easterly line of Sunset Cliffs Boulevard and the southerly line of Carmelo Street, establish the grade at 60.60 feet; at a point on the easterly line of Sunset Cliffs Boulevard distant 20 feet southerly from the last named point, at 60.98 feet; at a point on the easterlylline of Sunset Cliffs Boulevard distant 20 feet southerly from the last named point, at 61.20 feet; at a point on the easterly line of Sunset Cliffs Boulevard distant 20 feet southerly from the last named point, at 61.29 feet; at a point on the easterly line of Sunset Cliffs Boulevard distant 20 feet; at a point on the easterly line of Sunset Cliffs Boulevard distant 20 feet; at a point on the easterly line of Sunset Cliffs Boulevard distant 20 feet; at a last named point, at 61.22 feet.

At the intersection of the easterly line of Sunset Cliffs Boulevard with the northerly line of Ladera Street, establish the grade at 60.00 feet; at the intersection of the easterly line of Sunset Cliffs Boulevard produced southerly with the southerly line of Azure Vista, at 60.75 feet.

Section 2. That the grade of Cordova Street, in the City of San Diego, California, between the southerly line of Hill Street and the northerly line of Ladera Street, be, and the same is hereby established as follows:

At the intersection of the westerly line of Cordova Street and the southerly line of Hill Street, establish the grade at 60.50 feet; at the intersection of the easterly line of Cordova Street and the southerly line of Hill Street, at 62.00 feet; at the intersection of the easterly line of Cordova Street and the northerly line of Marseilles Street, at 64.50 feet; at the intersection of the easterly line of Cordova Street with the southerly line of Marseilles Street, at 65.00 feet; at the intersection of the easterly line of Cordova Street with the northerly line of the alley in Block F, Azure Vista, at 66.00 feet; at the intersection of the easterly line of Cordova Street with the southerly line of the alley in Block F, Azure Vista, at 66.00 feet; at the intersection of the easterly line of Cordova Street with the northerly line of Monaco Street, at 65.00 feet; at the intersection of the easterly line of Cordova Street with the southerly line of Monaco Street at 65.64 feet; at the intersection of the easterly line of Cordova Street with the northerly line of Brindisi Street, at 68.00 feet; at the intersection of the easterly line of Cordova Street with the southerly line of Brindisi Street at 69.00 feet; at the intersection of the easterly line of Cordova Street with the northerly line of Algeciras Street at 72.00 feet; at the intersection of the easterly line of Cordova Street with the southerly line of Algeciras Street at 73.00 feet; at the intersection of the easterly line of Cordova Street with the northerly line of Carmelo Street at 84.00 feet; at the intersection of the easterly line of Cordova Street with the southerly line of Carmelo Street at 85.80 feet; at the intersection of the easterly line of Cordova Street with the northerly line of Casitas Street at 92.00 feet; at the intersection of the easterly line of Cordova Street with the southerly line of Casitas Street at 92.00 feet; at the intersection of the easterly line of Cordova Street with the northerly line of Ladera Street at 84.91 feet.

At a point on the westerly line of Cordova Street distant 210.36 feet southerly from the intersection of the westerly line of Cordova Street and the southerly line of Hill Street, establish the grade at 63.00 feet; at a point on the westerly line of Cordova Street distant 106.93 feet southerly from the last named point, at 64.00 feet; at a point on the westerly line of Cordova Street distant 130.88 feet southerly from the last named point, at 65.00 feet; at a point on the westerly line of Cordova Street distant 15.46 feet southerly from the last named point, at 65.00 feet.

At the intersection of the westerly line of Cordova Street with the northerly line of Monaco Street, establish the grade at 63.94 feet; at the intersection of the westerly line of Cordova Street with the southerly line of Monaco Street, at 64.00 feet.

At a point on the westerly line of Cordova Street distant 318.55 feet southerly from the intersection of the westerly line of Cordova Street and the southerly line of Monaco Street, establish the grade at 67.00 feet; at a point on the westerly line of Cordova Street distant 74.15 feet southerly from the last named point, at 68.00 feet; at a point on the westerly line of Cordova Street distant 233.57 feet southerly from the last named point, at 71.00 feet; at a point on the westerly line of Cordova Street distant 81.58 feet southerly from the last named point, at 72.00 feet.

At the intersection of the westerly line of Cordova Street with the northerly line of Carmelo Street, establish the grade at 83.00 feet; at the intersection of the westerly line of Cordova Street with the southerly line of Carmelo Street at 84.80 feet.

At a point on the westerly line of Cordova Street distant 264.37 feet southerly from the intersection of the westerly line of Cordova Street and the southerly line of Carmelo Street, establish the grade at 91.00 feet; at a point on the westerly line of Cordova Street distant 90.38 feet southerly from the last named point, at 91.00 feet.

At the intersection of the westerly line of Cordova Street with the northerly line of Ladera Street, establish the grade at 85.00 feet.

Section 3. That the grade of Cornish Drive, in the City of San Diego, California between the southerly line of Hill Street and the southerly line of Azure Vista be, and the same is hereby established as follows:

At the intersection of the westerly line of Cornish Drive and the southerly line of Hill Street, establish the grade at 140.00 feet; at the intersection of the easterly line of Cornish Drive and the southerly line of Hill Street at 141.00 feet; at the intersection of the westerly line of Cornish Drive with the northerly line of the alley in Block E Azure Vista at 143.50 feet.

At a point on the easterly line of Cornish Drive opposite and at right angles from the last named point, at 144.50 feet; at the intersection of the westerly line of Cornish Drive with the southerly line of the alley in said Block E at 143.50 feet.

At a point on the easterly line of Cornish Drive opposite at right angles to the last named point, at 144.50 feet.

At the intersection of the westerly line of Cornish Drive with the northerly line Marseilles Street, establish the grade at 141.50 feet.

At a point on the easterly line of Cornish Drive opposite at right angles from the last named point, at 142.50 feet; at the intersection of the westerly line of Cornish Drive with the southerly line of Marseilles Street, at 140.00 feet.

At a point on the easterly line of Cornish Drive opposite at right angles to the last named point, at 141.00 feet.

At the intersection of the easterly line of Cornish Drive with the northerly line of Monaco Street, establish the grade at 129.56 feet; at the intersection of the westerly line of Cornish Drive with the northerly line of Monaco Street, at 129.00 feet; at the inter section of the westerly line of Cornish Drive with the southerly line of Monaco Street, at 129.00 feet; at the intersection of the easterly line of Cornish Drive with the southerly line of Monaco Street at 129.56 feet; at the intersection of the westerly line of Cornish Drive with the northerly line of Brindisi Street, establish the grade at 142.00 feet. At a point on the easterly line of Cornish Drive opposite at right angles from the last named point, at 143.00 feet.

At the intersection of the westerly line of Cornish Drive with the southerly line of Brindisi Street at 146.00 feet.

At a point on the easterly line of Cornish Drive opposite at right angles from the last named point, at 147.00 feet.

At the intersection of the westerly line of Cornish Drive with the northerly line of the alley in Block H, Azure Vista, establish the grade at 153.00 feet. At a point on the easterly line of Cornish Drive opposite at right angles to the last named point, at 154.00 feet; at the intersection of the westerly line of Cornish Drive with the southerly line of the alley in Block H, Azure Vista, at 153.00 feet; at a point on the easterly line of Cornish Drive opposite at right angles to the last named point, at 154.00 feet; at the intersection of the westerly line of Cornish Drive with the northerly line of Algeciras Street, at 151.00 feet; at a point on the easterly line of Cornish Drive opposite at right angles to the last named point, at 152.00 feet; at the intersection of the westerly line of Cornish Drive with the southerly line of Algeciras Street, at 149.00 feet; at a point on the easterly line of Cornish Drive opposite at right angles to the last named point, at 150.00 feet; at the intersection of the easterly line of Cornish Drive with the northerly line of Algeciras Street, at 148.19 feet; at the intersection of the easterly line of Cornish Drive with the southerly line of Algeciras Street, at 146.76 feet; at the intersection of the westerly line of Cornight Drive with the northerly line of Carmelo Street, at 143.00 feet; at a point on the easterly line of Cornish Drive opposite at right angles to the last named point, at 144.00 feet: at the intersection of the westerly line of Cornish Drive with the southerly line of Carmelo Street, at 140.80 feet; at a point on the easterly line of Cornish Drive opposite at right angles to the last named point, at 141.80 feet; at the intersection of the westerly line of Cornish Drive with the northerly line of Casitas Street, at 135.00 feet; at a point on the easterly line of Cornish Drive opposite at right angles to the last named point, at 136.00 feet; at the intersection of the westerly line of Cornish Drive with the southerly line of Casitas Street at 134.00 feet; at a point on the easterly line of Cornish Drive opposite at right angles to the last named point, at 135.00 feet; at the intersection of the easterly line of Cornish Drive with the northerly line of Casitas Street at 134.77 feet; at the intersection of the easterly line of Cornish Drive with the southerly line of Casitas Street, at 133.78 feet; at the intersection of the westerly line of Cornish Drive with the northerly line of Ladera Street, at 130.00 feet; at the intersection of the easterly line of Cornish Drive with the southerly line of Azure Vista, at 129.82 feet; at the intersection of the southerly prolongation of the westerly line of Cornish Drive with the southerly line of Azure Vista, at 127.50 feet.

Section 4. That the grade of Hill Street, in the City of San Diego, California, between the westerly line of Sunset Cliffs Boulevard and the easterly line of Azure Vista, according to Map No. 1981 filed in the office of the County Recorder of San Diego County, California, produced northerly, be, and the same is hereby established as follows:

At the intersection of the northerly line of Hill Street and the westerly line of Sunset Cliffs Boulevard, establish the grade at 40.00 feet; at the intersection of the southerly line of Hill Street and the westerly line of Sunset Cliffs Boulevard, at 40.00 feet; at the intersection of the southerly line of Hill Street and the easterly line of Sunset Cliffs Boulevard, at 42.72 feet; at the intersection of the northerly line of Hill Street and the easterly line of Sunset Cliffs Boulevard, at 46.00 feet.

At the intersection of the northerly line of Hill Street and the westerly line of Cordova Street, establish the grade at 57.30 feet; at the intersection of the southerly line of Hill Street and the westerly line of Cordova Street at 57.94 feet; at the intersection of the southerly line of Hill Street and the easterly line of Cordova Street, at 63.17 feet; at the intersection of the northerly line of Hill Street and the easterly Aine of Cordova Street at 64.00 feet.

At a point on the northerly line of Hill Street distant 223.28 feet easterly from the intersection of the northerly line of Hill Street and the easterly line of Cordova Street, establish the grade at 80.90 feet.

At the intersection of the northerly line of Hill Street and the westerly line of Devonshire Drive, establish the grade at 86.26 feet; at the intersection of the northerly line of Hill Street and the southeasterly line of Novaro Street, at 93.20 feet.

At a point on the northerly line of Hill Street distant 426.86 feet easterly from the intersection of the northerly line of Hill Street and the easterly line of Cordova Street, at 96147 feet; at a point on the northerly line of Hill Street distant 20 feet easterly from the last named point, at 98.17 feet; at a point on the northerly line of Hill Street distant 20 feet easterly from the last named point, at 100.17 feet; at a point on the northerly line of Hill Street distant 80 feet easterly from the last named point, at 108.83 feet; at a point on the northerly line of Hill Street distant 20 feet easterly from the last named point, at 111.16 feet; at a point on the northerly line of Hill Street distant 20 feet easterly from the last named point, at 113.84 feet.

At the intersection of the westerly line of Cornish Drive with the northerly line of Hill Street, establish the grade at 136.98 feet; at the intersection of the northerly line of Hill Street and the easterly line of Cornish Drive at 143.86 feet; at the intersection of the northerly line of Hill Street and the northerly prolongation of the easterly line of said Azure Vista at 162.02 feet.

At a point on the southerly line of Hill Street distant 233.32 feet easterly from the intersection of the southerly line of Hill Street and the easterly line of Cordova Street, establish the grade at 80.92 feet; at a point on the southerly line of Hill Street distant 203.58 feet easterly from the last named point, at 96.47 feet; at a point on the southerly line of Hill Street distant 20 feet easterly from the last named point, at 98.47 feet; at a point on the southerly line of Street distant 20 feet easterly from the last named point, at 100.17 feet; at a point on the southerly line of Hill Street distant 80 feet easterly from the last named point, at 108.83 feet; at a point on the southerly line of Hill Street distant 20 feet easterly from the last named point, at 113.84 feet.

÷

At the intersection of the southerly line of Hill Street and the westerly line of Cornish Drive, establish the grade at 136.54 feet; at the intersection of the southerly line of Hill Street and the easterly line of Cornish Drive at 142.2 feet; at the intersection of the southerly line of Hill Street and the easterly line of Azure Vista, at 162.02 feet.

Section 5. That the grade of Marseilles Street, in the City of San Diego, California, between the easterly line of Cordova Street and the westerly line of Cornish Drive, be and the same is hereby established as follows:

At the intersection of the northerly line of Marseilles Street and the easterly line of Cordova Street, establish the grade at 64.50 feet; at the intersection of the southerly line of Marseilles Street and the easterly line of Cordova Street, at 65.00 feet.

At a point on the southerly line of Marsielles Street distant 127.90 feet westerly from the northeasterly corner of Lot 12, Block F, Azure Vista, establish the grade at 66.00 feet; at a point on the southerly line of Marseilles Street distant 509.60 feet easterly from the last named point, at 104.94 feet; at a point on the southerly line of Marseilles Street distant 20 feet easterly from the last named point, at 106.60 feet; at a point on the southerly line of Marseilles Street distant 20 feet easterly from the last named point, at 108.50 feet; at a point on the southerly line of Marseilles Street distant 20 feet easterly from the last named point, at 110.64 feet; at a point on the southerly line of Marsilles Street distant 20 feet easterly from the last named point, at 113.04 feet; at a point on the southerly line of Marseilles Street distant 210 feet easterly from the last named point, at 139.50 feet.

At the intersection of the southerly line of Marseilles Street and the westerly line of Cornish Drive, establish the grade at 140.00 feet.

At a point on the northerly line of Marseilles Street distant 106.40 feet westerly from the southeast corner of Lot 24, Block E, Azure Vista, establish the grade at 66.64 feet; at a point on the northerly line of Marseilles Street distant 488.15 feet easterly from the last named point, at 103.94 feet; at a point on the northerly line of Marseilles Street distant 20 feet easterly from the last named point, at 105.60 feet; at a point on the northerly line of Marseilles Street distant 20 feet easterly from the last named point, at 107.50 feet; at a point on the northerly line of Marseilles Street distant 20 feet easterly from the last named point, at 109.64 feet; at a point on the northerly line of Marseilles Street distant 20 feet easterly from the last named point, at 112.04 feet; at a point on the northerly line of Marseilles Street distant 210 feet easterly from the last named point, at 138.50 feet.

At the intersection of the northerly line of Marseilles Street and the westerly line of Cornish Drive, establish the grade at 141.50 feet.

Section 6. That the grade of Monaco Street, in the City of San Diego, California, between the easterly line of Sunset Cliffs Boulevard and the easterly line of Azure Vista, according to Map No. 1981, filed in the office of the Recorder of San Diego County, California, be, and the same is hereby established as follows:

At the intersection of the easterly line of Sunset Cliffs Boulevard with the southerly line of Monaco Street, establish the grade at 37.00 feet; at the intersection of the easterly line of Sunset Cliffs Boulevard with the northerly line of Monaco Street, at 37.00 feet.

At a point on the northerly line of Monaco Street distant 150 feet westerly from the westerly line of the alley in Block L of said Azure Vista, at 39.00 feet; at a point on the southerly line of Monaco Street opposite at right angles from the last named point, at 39.00 feet; at the intersection of the southerly line of Monaco Street with the westerly line of Cordova Street, at 63.85 feet; at the intersection of the northerly line of Monaco Street with the westerly line of Cordova Street, at 63.00 feet; at the intersection of the northerly line of Monaco Street with the easterly line of Cordova Street, at 66.00 feet; at the intersection of the southerly line of Monaco Street with the easterly line of Cordova Street, at 69.30 feet; at the intersection of the southerly line of Monaco Street with the westerly line of Cornish Drive, at 126.00; at the intersection of the northerly line of Monaco Street with the westerly line of Cornish Drive at 127.00 feet; at the intersection of the northerly line of Monaco Street with the easterly line of Cornish Drive, at 132.00 feet; at the intersection of the southerly line of Monaco Street with the easterly line of Cornish Drive, a 132.00 feet; at the intersection of the southerly line of Monaco Street with the easterly line of said Azure Vista, at 145.00 feet; at the intersection of the northerly line of Monaco Street with the easterly line of said Azure Vista, at 145.00 feet.

Section 7. That the grade of Brindisi Street, in the City of San Diego, California, between the easterly line of Cordova Street and the westerly line of Cornish Drive, be, and the same is hereby established as follows:

At the intersection of the northerly line of Brindisi Street and the easterly line of Cordova Street, establish the grade at 68.00 feet; at the intersection of the southerly line of Brindisi Street and the easterly line of Cordova Street, at 69.00 feet.

At a point on the southerly line of Brindisi Street distant 91.09 feet westerly from the northeast corner of Lot 10, Block H, Azure Vista, establish the grade at 72.37 feet; at a point on the southerly line of said Brindisi Street distant 251.71 feet easterly from the last named point, at 97.94 feet; at a point on the southerly line of Brindisi Street distant 20 feet easterly from the last named point, at 100.03 feet; at a point on the southerly line of Brindisi Street distant 20 feet easterly from the last named point, at 102.26 feet; at a point on the southerly line of Brindisi Street distant 20 feet easterly from the Image named point, at 104.63 feet; at a point on the southerly line of Brindisi Street distant 20 feet easterly from the last named point, at 107.13 feet; at a point on the southerly line of Brindisi Street distant 293.28 feet easterly from the last named point, at 144.71 feet.

At the intersection of the southerly line of Brindisi Street and the westerly line of Cornish Drive, establish the grade at 146.00 feet.

At a point on the northerly line of Brindisi Street distant 54.17 feet westerly from the southeast corner of Lot 20, Block G, Azure Vista, establish the grade at 69.00 feet; at a point on the northerly line of Brindisi Street distant 275 feet easterly from the last named point, at 96.94 feet; at a point on the northerly line of Brindisi Street distant 20 feet easterly from the last named point, at 99.03 feet; at a point on the northerly line of Brindisi Street distant 20 feet easterly from the last named point, at 101.26 feet; at a point on the northerly line of Brindisi Street distant 20 feet easterly from the last named point, at 103163 feet; at a point on the northerly line of Brindisi Street distant 20 feet easterly from the last named point, at 106.13 feet; at, a point on the northerly line of Brindisi Street distant 263.94 feet easterly from the last named point, at 140.00 feet.

377

At the intersection of the northerly line of Brindisi Street and the westerly line of Cornish Drive, establish the grade at 142.00 feet.

Section 8. That the grade of Algeciras Street, in the City of San Diego, California, between the easterly line of Cordova Street and the westerly line of Cornish Drive, and between the easterly line of Cornish Drive and the easterly line of Azure Vista, according to Map No. 1981, filed in the office of the Recorder of San Diego County, California, be, and the same is hereby established as follows:

At the intersection of the southerly line of Algeciras Street with the easterly line of Cordova Street, establish the grade at 73.00 feet; at the intersection of the northerly line of Algeciras Street with the easterly line of Cordova Street, at 72.00 feet.

At a point on the northerly line of Algeciras Street distant 53.67 feet westerly from the southeasterly corner of Lot 20, Block H, said Azure Vista, at 73.00 feet; at a point on the northerly line of Algeciras Street distant 290.55 feet easterly from the last named point, at 104.66 feet; at a point on the northerly line of Algeciras Street distant 20 feet easterly from the last named point, at 106.92 feet; at a point on the northerly line of Algeciras Street distant 20 feet easterly from the last named point, at 109.35 feet; at a point on the northerly line of Algeciras Street distant 20 feet easterly from the last named point, at 111.97 feet; at a point on the northerly line of Algeciras Street distant 20 feet easterly from the last named point, at 114.76 feet; at a point on the northerly line of Algeciras Street distant 230 feet easterly from the last named point on the northerly line of

At a point on the southerly line of Algeciras Street distant 101.31 feet westerly from the northeasterly corner of Lot 9, Block I, said Azure Vista, establish the grade at 73.85 feet; at a point on the southerly line of Algeciras Street distant 278.15 feet easterly from the last named point, at 104.16 feet; at a point on the southerly line of Algeciras Street distant 20 feet easterly from the last named point, at 106.42 feet; at a point on the southerly line of Algeciras Street distant 20 feet easterly from the last named point, at 108.85; at a point on the southerly line of Algeciras Street distant 20 feet easterly from the last named point, at 111.47 feet; at a point on the southerly line of Algeciras Street distant 20 feet easterly from the last named point, at 114.26 feet; at a point on the souther378

ly line of Algeciras Street distant 230 feet easterly from the last named point, at 147.50 feet.

At the intersection of the southerly line of Algeciras Street with the westerly line of Cornish Drive, establish the grade at 149.00 feet; at the intersection of the northerly line of Algeciras Street with the westerly line of Cornish Drive, at 151.00 feet; at the intersection of the northerly line of Algeciras Street with the easterly line of Cornish Drive, at 148.19 feet; at the intersection of the southerly line of Algeciras Street with the easterly line of Cornish Drive, at 146.76 feet.

At a point on the southerly line of Algeciras Street distant 110.74 feet westerly from the easterly line of said Azure Vista, establish the grade at 150.00 feet; at a point on the northerly line of Algeciras Street distant 110 feet westerly from the easterly line of said Azure Vista, at 150.00 feet.

At the intersection of the northerly line of Algeciras Street with the easterly line of said Azure Vista, establish the grade at 170.00 feet; at the intersection of the southerly line of Algeciras Street with the easterly line of said Azure Vista, at 170.00 feet.

Section 9. That the grade of Carmelo Street, in the City of San Diego, between the easterly line of Sunset Cliffs Boulevard and the westerly line of Cornish Drive, be, and the same is hereby established as follows:

At the intersection of the northerly line of Carmelo Street and the easterly line of Sunset Cliffs Boulevard, establish the grade at 53.00 feet; at the intersection of the southerly line of Carmelo Street and the easterly line of Sunset Cliffs Boulevard, at 54.50 feet.

At a point on the southerly line of Carmelo Street distant 149.90 feet westerly from the intersection of the southerly line of Carmelo Street and the westerly line of the alley in Block N, Azure Vista, establish the grade at 56.00 feet.

At a point on the northerly line of Carmelo Street distant 150 feet westerly from the intersection of the northerly line of Carmelo Street and the westerly line of the alley in Block M, Azure Vista, at 55.00 feet.

At the intersection of the northerly line of Carmelo Street and the westerly line of Cordova Street, establish the grade at 81.00 feet; at the intersection of the southerly line of Carmelo Street and the westerly line of Cordova Street, at 82.00 feet; at the intersection of the southerly line of Carmelo Street and the easterly line of Cordova Street, at 87.65 feet; at the intersection of the northerly line of Carmelo Street and the easterly line of Cordova Street, at 86.00 feet;

line of Cordova Street, at 86.00 feet; At a point on the northerly line of Carmelo Street distant 306.13 feet easterly from the intersection of the northerly line of Carmelo Street and the easterly line of Cordova Street, establish the grade at 111.64 feet.

At a point on the northerly line of Carmelo Street distant 20 feet easterly from the last named point, at 113.47 feet; at a point on the northerly line of Carmelo Street distant 20 feet easterly from the last named point, at 115.59 feet; at a point on the north erly line of Carmelo Street distant 20 feet easterly from the last named point, at 118.01 feet; at a point on the northerly line of Carmelo Street distant 20 feet easterly from the last named point, at 120.72 feet; at a point on the northerly line of Carmelo Street distant 138.41 feet easterly from the last named point, at 140.50 feet.

At the intersection of the northerly line of Carmelo Street and the westerly line of Cornish Drive, establish the grade at 143.00 feet;

At a point on the southerly line of Carmelo Street distant 298.31 feet easterly from the intersection of the southerly line of Carmelo Street and the easterly line of Cordova Street, at 112.64 feet; at a point on the southerly line of Carmelo Street distant 20 feet easterly from the last named point, at 114.47 feet; at a point on the southerly line of Carmelo Street distant 20 feet easterly from the last named point, at 116.59 feet; at a point on the southerly line of Carmelo Street distant 20 feet easterly from the last named point, at 119.01 feet; at a point on the southerly line of Carmelo Street distant 20 feet easterly from the last named point, at 121.72 feet; at a point on the southerly line of Carmelo Street distant 120.03 feet easterly from the last named point, at 138.87 feet; at the intersection of the southerly line of Carmelo Street and the westerly line of Cornish Drive, at 140.80 feet.

Section 10. That the grade of Casitas Street, in the City of San Diego, California, between the easterly line of Cordova Street and the westerly line of Cornish Drive, and between the easterly line of Cornish Drive and the easterly line of Azure Vista, according to Map No. 1981, filed in the office of the County Recorder of San Diego County California, be, and the same is hereby established as follows:

At the intersection of the northerly line of Casitas Street with the easterly line of Cordova Street, establish the grade at 92.00 feet; at the intersection of the southerly line of Casitas Street with the easterly line of Cordova Street, at 92.00 feet. At a point on the southerly line of Casitas Street distant 94.48 feet westerly from the northeasterly corner of Lot 6, Block K, of said Azure Vista, at 95.54 feet; at a point on the southerly line of Casitas Street distant 366.14 feet easterly from the last named point, at 132.47 feet; at a point on the northerly line of Casitas Street distant 84.86 feet westerly from the southeasterly corner of Lot 13, Block J, of said Azure Vista, at 93.00 feet; at a point on the northerly line of Casitas Street distant 386.61 feet easterly from the last named point, at 132.00 feet. At the intersection of the northerly line of Casitas Street with the westerly line of Cornish Drive, at 135.00 feet; at the intersection of the southerly line of Casitas Street with the westerly line of Cornish Drive, at 134.00 feet; at the intersection of the southerly line of Casitas Street with the easterly line of Cornish Drive, at 133.78 feet; at the intersection of the northerly line of Casitas Street with the easter ly line of Cornish Drive, at 134.77 feet. At a point on the northerly line of Casitas Street distant 110 feet westerly from the easterly line of said Azure Vista, at 137.00 feet; at a point on the southerly line of Casitas Street distant 110 feet westerly from the easterly line of said Azure Vista, at 137.00 feet. At the intersection of the southerly line of Casitas Street with the easterly line of said Azure Vista, at 159.00 feet; at the intersection of the northerly line of Casitas Street with the easterly line of said Azure Vista at 159.00 feet.

Section 11. That the grade of Ladera Street, in the City of San Diego, California, between the easterly line of Sunset Cliffs Boulevard produced northerly and the westerly line of Cornish Drive produced southerly, be, and the same is hereby established as follows:

At the intersection of the northerly line of Ladera Street with the easterly line of Sunset Cliffs Boulevard, establish the grade at 60.00 feet; at the intersection of the southerly line of Ladera Street with the southerly prolongation of the easterly line of Sunset Cliffs Boulevard, at 60.75 feet.

At a point on the northerly line of Ladera Street distant 172.29 feet westerly from the southeasterly corner of Lot 17, Block N of Azure Vista, according to Map No. 1981 on file in the office of the Recorder of San Diego County California, at 61.00 feet; at the intersection of the northerly line of Ladera Street with the westerly line of Cordova Street, at 83.00 feet; at a point on the southerly line of Ladera Street opposite at right angles from the last named point, at 82.00 feet; at the intersection of the northerly line of Ladera Street with the easterly line of Cordova Street, at 86.00 feet; at a point on the southerly line of Ladera Street opposite at right angles to the last named point, at 85.00 feet; at a point on the northerly line of Ladera Street distant 65.51 feet easterly from the southwesterly corner of Lot 7, Block K, said Azure Vista, at 128.00 feet; at a point on the southerly line of Ladera Street opposite at right angles from the last named point, at 127.00 feet; at the intersection of the northerly line of Ladera Street with the westerly line of Cornish Drive, at 130.00 feet; at the intersection of the southerly line of Ladera Street with the southerly prolongation of the westerly line of Cornish Drive at 127.50 feet.

Section 12. That the grade of the alley in Block C, Azure Vista, in the City of San Diego, California, between the easterly line of Cornish Drive and the easterly line of Azure Vista, be, and the same is hereby established as follows:

At the intersection of the southerly line of the Alley in Block C, Azure Vista and the easterly line of Cornish Drive, establish the grade at 139.20 feet. At the intersection of the northerly line of said alley and the easterly line of Cornish Drive, at 139.20 feet; at the intersection of the northerly line of said alley and the easterly line of Azure Vista, at 152.00 feet at the intersection of the southerly line of said alley and the easterly line of Azure Vista, at 152.00 feet.

Section 13. That the grade of the alley in Block E, Azure Vista, in the City of San Diego, California, between the easterly line of Cordova Street and the westerly line of Cornish Drive, be, and the same is hereby established as follows:

At the intersection of the northerly line of the alley in Block E, Azure Vista and the easterly line of Cordova Street, establish the grade at 63.26 feet.

At a point on the northerly line of said alley distant 296.82 feet easterly from the intersection of the northerly line of said alley and the easterly line of Cordova Street, establish the grade at 84.00 feet; at a point on the northerly line of said alley distant 180.00 feet easterly from the last named point, at 95.00 feet.

At the intersection of the northerly line of said alley and the westerly line of Cornish Drive, establish the grade at 143.50 feet; at the intersection of the southerly line of said alley and the easterly line of Cordova Street, at 63.26 feet.

At a point on the southerly line of said alley distant 296.82 feet easterly from the intersection of the southerly line of said alley and the easterly line of Cordova Street, establish the grade at 84.00 feet; at a point on the southerly line of said alley distant 180 feet easterly from the last named point, at 95.00 feet.

At the intersection of the southerly line of said alley and the westerly line of Cornish Drive, establish the grade at 143.50 feet.

Section 14. That the grade of the alley in Block F, Azure Vista, in the City of San Diego, California, between the westerly line of Cornish Drive and the easterly line of Cordova Street be, and the same is hereby established as follows:

At the intersection of the northerly line of said Alley and the westerly line of Cornish Drive, establish the grade at 134.80 feet.

At a point on the northerly line of said alley distant 680 feet westerly from the intersection of the northerly line of said alley and the westerly line of Cornish Drive, establish the grade at 77.00 feet.

At the intersection of the northerly line of said alley and the easterly line of Cordova Street, establish the grade at 66.00 feet; at the intersection of the southerly line of said alley with the westerly line of Cornish Drive, at 134.40 feet; at a point on the southerly line of said alley distant 680 feet westerly from the intersection of the southerly line of said alley and the northerly line of Cornish Drive, at 77.00 feet; at the intersect tion of the southerly line of said alley and the easterly line of Cordova Street, at 66.00 feet.

Section 15. That the grade of the alley in Block G, Azure Vista, according to Map No. 1981 filed in the office of the Recorder of San Diego County, California, in the City of San Diego, California, between the easterly line of Cordova Street and the westerly line of Cornish Drive, be, and the same is hereby established as follows:

At the intersection of the northerly line of said alley with the easterly line of Cordova Street, establish the grade at 66.84 feet; at the intersection of the southerly line of said alley with the easterly line of Cordova Street, at 66.84 feet.

At a point on the southerly line of **a**lley distant 187.52 feet easterly from the easterly line of Cordova Street, establish the grade at 83.50 feet; at a point on the southerly line of said alley distant 140 feet easterly from the last named point, at 95.00 feet; at a point on the southerly line of said alley distant 140 feet easterly from the last named point, at 110.00 feet.

At the intersection of the southerly line of said alley with the westerly line of Cornish Drive, establish the grade at 135.65 feet; at a point on the northerly line of said alley distant 196.98 feet easterly from the easterly line of Cordova Street, at 83.50 feet; at a point on the northerly line of said alley distant 140 feet easterly from the last named point, at 95.00 feet; at a point on the northerly line of said alley distant 140 feet easterly from the last named point, at 110.00 feet; at the intersection of the northerly line of said alley with the westerly line of Cornish Drive, at 135.34 feet.

Section 16. That the grade of the alley in Block H, Azure Vista, in the City of San Diego, California, between the easterly line of Cordova Street and the westerly line of Cornish Drive, be, and the same is hereby established as follows: At the intersection of the northerly line of said alley with the westerly line of Cornish Drive, establish the grade at 153.00 feet; at the intersection of the southerly line of said alley with the westerly line of Cornish Drive, at 153 feet; at a point on the southerly line of said alley distant 380 feet westerly from the westerly line of Cornish Drive, at 98.50 feet; at a point on the southerly line of said alley distant 150 feet westerly from the last named point, at 85.00 feet; at a point on the northerly line of said alley distant 380 feet westerly from the westerly line of Cornish Drive, at 98.50 feet; at a point on the northerly line of said alley distant 150 feet westerly from the last named point, at 85.00 feet; at the intersection of the northerly line of said alley with the easterly line of the last named point, at 85.00 feet; at a point on the northerly line of said alley distant of cordova Street, at 70.47 feet; at the intersection of the southerly line of the easterly line of Cordova Street, at 70.47 feet.

379

Section 17. That the grade of the alley in Block I, Azure Vista, in the City of San Diego, California, between the easterly line of Cordova Street and the westerly line of Cornish Drive, be, and the same is hereby established as follows:

At the intersection of the northerly line of said alley and the easterly line of Cordova Street, establish the grade at 78.30 feet; at the intersection of the southerly line of said alley and the easterly line of Cordova Street, at 78.60 feet; at a point on the nor therly line of said alley distant 208.89 feet easterly from the intersection of the northerly line of said alley and the easterly line of Cordova Street, at 95.80 feet; at a point on the northerly line of said alley distant 300 feet easterly from the last named point, at 129.50 feet; at the intersection of the northerly line of said alley and the westerly line of Cornish Drive, at 146.40 feet; at a point on the southerly line of said alley distant 206.58 feet easterly from the intersection of the southerly line of said alley and the easterly line of Cordova Street, at 95.80 feet; at a point on the southerly line of said alley and the easterly line of Cordova Street, at 95.80 feet; at a point on the southerly line of said alley distant 300 feet easterly from the last named point, at 129.50 feet; at the intersection of the southerly line of said alley and the westerly line of Cornish Drive, at 146.10 feet.

Section 18. That the grade of the alley in Block J, Azure Vista, in the City of San Diego, California, between the easterly line of Cordova Street and the westerly line of Cornish Drive, be, and the same is hereby established as follows:

At the intersection of the northerly line of said alley and the easterly line of

Cordova Street, establish the grade at 88.62 feet; at the intersection of the southerly line of saie alley and the easterly line of Cordova Street, at 88.83 feet; at a point on the northerly line of said alley distant 83.66 feet easterly from the intersection of the northerly line of said alley and the easterly line of Cordova Street, at 99.50 feet; at a point on the southerly line of said alley opposite at right angles to the last named point, at 99.50 feet; at a point on the southerly line of said alley distant 250 feet easterly from the last named point, at 123.00 feet; at a point on the northerly line of said alley opposite at right angles to the last named point at 123.00 feet; at the intersection of the northerly line of said alley and the westerly line of Cornish Drive, at 138.20 feet; at the intersection of the southerly line of said alley with the westerly line of Cornish Drive, at 137.95 feet.

Section 19. That the grade of the alley in Block K, Azure Vista, in the City of San Diego, California, between the easterly line of Cordova St., and the westerly line of Cornish Drive, be, and the same is hereby established as follows:

At the intersection of the northerly line of said alley and the easterly line of Cordova Street, establish the grade at 88.90 feet; at the intersection of the southerly line of said alley and the easterly line of Cordova Street, at 88.60 feet; at a point on the northerly line of said alley distant 133.73 feet easterly from the intersection of the northerly line of said alley and the easterly line of Cordova Street, at 101.00 feet; at a point on the northerly line of said alley distant 100 feet easterly from the last named point, at 118.00 feet; at the intersection of the northerly line of said alley and the westerly line of Cornish Drive, at 132.00 feet.

At a point on the southerly line of said alley distant 126.25 feet easterly from the intersection of the southerly line of said alley with the easterly line of Cordova Street, establish the grade at 101.00 feet; at a point on the southerly line of said alley distant 100 feet easterly from the last name point, at 118.00 feet; at the intersection of the southerly line of said alley and the westerly line of Cornish Drive, at 132.00 feet.

Section 20. That the grade of the alley in Block L, Azure Vista, in the City of San Diego, California, between the southerly line of Hill Street and the northerly line of Monado Street, be, and the same is hereby established as follows:

At the intersection of the easterly line of said alley and the southerly line of Hill Street establish the grade at 50.05 feet; at the intersection of the westerly line of said alley and the southerly line of Hill Street, at 49.75 feet;

At a point on the easterly line of said alley distant 371.04 feet southerly from the intersection of the easterly line of said alley and the southerly line of Hill Street, establish the grade at 56.00 feet; at the intersection of the easterly line of said alley and the northerly line of Monaco Street, at 52.15 feet; at a point on the westerly line of said alley distant 372.76 feet southerly from the intersection of the westerly line of said alley and the southerly line of Hill Street, at 56.00 feet; at a point on the westerly line of said alley distant 200 feet southerly from the last named point, at 53.20 feet; at the intersection of the westerly line of said alley and the northerly line of Monaco Street, at 51.85 feet;

Section 21. That the grade of the Alley in Block M, Azure Vista, in the City of San Diego, California, according to Map No. 1981, filed in the office of the Recorder of San Diego County, California, between the southerly line of Monaco Street and the northerly line of Carmelo Street, be, and the same is hereby established as follows:

At the intersection of the easterly line of said alley and the southerly line of Monaco Street, establish the grade at 52.50 feet; at a point on the easterly line of said alley distant 41.99 feet southerly from the intersection of the easterly line of said alley and the southerly line of Monaco Street, at 52.50 feet; at a point on the easterly line of said alley distant 445.19 feet southerly from the last named point, at 58.00 feet; at a point on the easterly line of said alley distant 420.00 feet southerly from the last named point, at 68.40 feet; at the intersection of the easterly line of said alley and the northerly line of Carmelo Street, at 70.00 feet; at the intersection of the westerly line of said alley and the southerly line of Monaco Street establish the grade at 51.75 feet; at a point on the westerly line of said alley distant 485.27 feet southerly from the intersection of the westerly line of said alley and the southerly line of Monaco Street, at 58.00 feet; at a point on the westerly line of said alley distant 485.27 feet southerly from the intersection of the westerly line of said alley and the southerly line of Monaco Street, at 58.00 feet; at a point on the westerly line of said alley distant 420.00 feet southerly from the last named point, at 68.40 feet; at the intersection of the westerly line of said alley with the northerly line of Carmelo Street, at 68.75 feet.

Section 22. That the grade of the alley in Block N, Azure Vista, according to Map No. 1981, filed in the office of the Recorder of San Diego County, California, between the southerly line of Carmelo Street and the northerly line of Ladera Street, be, and the same is hereby established as follows:

At the intersection of the westerly line of said alley and the southerly line of Carmelo Street, establish the grade at 69.55 feet.

At a point on the westerly line of said alley distant 35 feet southerly from the intersection of the westerly line of said alley and the southerly line of Carmelo Street, at 71.60 feet; at a point on the westerly line of said alley distant 242.20 feet southerly from the last named point, at 79.80 feet; at a point on the westerly line of said alley distant 182.15 feet southerly from the last named point, at 79.00 feet; at a point on the westerly line of said alley distant 96.82 feet southerly from the last named point, at 74.80 feet; at the intersection of the westerly line of said alley and the northerly line of Ladera Street, at 73.15 feet.

At the intersection of the easterly line of said alley and the southerly line of Carmelo Street, establish the grade at 70.80 feet.

At a point on the easterly line of said alley distant 35 feet southerly from the intersection of the easterly line of said alley and the southerly line of Carmelo Street at 71.70 feet; at a point on the easterly line of said alley distant 237.71 feet southerly from the last named point, at 79.80 feet; at a point on the easterly line of said alley distant 180.50 feet southerly from the last named point, at 79.00 feet; at a point on the easterly line of said alley distant 96.82 feet southerly from the last named point, at 74.80 feet. At the intersection of the easterly line of said alley and the northerly line of Ladera Street, establish the grade at 74.00 feet.

Section 23. And the grades of said streets between the points hereinbefore mentioned shall have a uniform ascent and descent; all of said grade elevations to be above the datum line of levels as fixed by Ordinance No. 3950 of the Ordinances of said City.

Section 24. This Ordinance shall take effect and be in force immediately upon its passage and approval.

Passed and adopted by the Common Council of the City of San Diego, California, this 16th day of May 1927, by the following vote, to-wit:

AYES---Councilmen Bruschi, Dowell, Maire, McMullen and Seifert

NOE S---None

380

ABSENT-None

and signed in open session thereof by the President of said Common Council, this 16th day of May 1927.

HARRY C. CLARK President of the Common Council of the City of San Diego, California. I HEREBY CERTIFY that the foregoing ordinance was by a two-thirds vote of all the members of the said Common Council, present, put on its final passage at its first reading, this 16th day of May 1927.

ALLEN H. WRIGHT

City Clerk of the City of San Diego, California, and Ex-Officio Clerk of the Common Council of the said City of San Diego. By FRED W. SICK, Deputy.

(SEAL)

I HEREBY APPROVE the foregoing ordinance this 16th day of May 1927.

(SEAL) ATTEST: ALLEY H. WRIGHT City Clerk of the City of San Diego, California. By FRED W. SICK, Deputy. HARRY C. CLARK Mayor of the City of San Diego, California.

ORDINANCE NO. 11070

AN ORDINANCE ESTABLISHING THE GRADE OF ALBATROSS STREET, IN THE CITY OF SAN DIEGO, CALIFORNIA, BETWEEN A LINE PAR-ALLEL TO AND DISTANT 15 FEET NORTHERLY FROM THE WESTERLY PROLONGATION OF THE NORTHERLY LINE OF PALM STREET AND THE SOUTHERLY LINE OF OLIVE STREET.

BE IT GRDAINED by the Common Council, of the City of San Diego, California, as follows:

Section 1. That the grade of Albatross Street, in the City of San Diego, California, between a line parallel to and distant 15 feet northerly from the westerly prolongation of the northerly line of Palm Street and the southerly line of Olive Street, be, and the same is hereby established as follows:

At the intersection of the easterly line of Albatross Street with the northerly line of Palm Street, establish the grade at 214.50 feet.

At a point on the easterly line of Albatross Street distant 15 feet northerly from the northerly line of Palm Street, establish the grade at 214.60 feet; at the point of intersection of the westerly line of Albatross Street with a line parallel to and distant 15 feet northerly from the westerly prolongation of the northerly line of Palm Street, at 214.00 feet.

At a point on the westerly line of Albatross Street distant 81.39 feet southerly from the last named point, at 213.50 feet; at a point on the westerly line of Albatross Street distant 263.79 feet southerly from the last named point, at 205.30 feet; at a point on the westerly line of Albatross Street distant 35.89 feet southwesterly from the last named point, at 203.80 feet.

At the intersection of the westerly line of Albatross Street with the northerly line of Olive Street, establish the grade at 203.60 feet; at the intersection of the easterly line of Albatross Street with the southerly line of Palm Street, at 214.00 feet;

At a point on the easterly line of Albatross Street distant 278.79 feet southerly from the southerly line of Palm Street, at 206.00 feet.

At the intersection of Albatross Street with Olive Street, at the northeasterly corner, at 205.20 feet; at the southeasterly corner at 204.00 feet; at the southwesterly corner at 203.46 feet.

Section 2. And the grades of said street between the points hereinbefore mentioned shall have a uniform ascent and descent; all of said grade elevations to be above the datum line of levels as fixed by Ordinance No. 3950 of the Ordinances of said City.

Section 3. This Ordinance shall take effect and be in force immediately upon its passage and approval.

Passed and adopted by the Common Council of the City of San Diego, California, this 16th day of May 1927, by the following vote, to-wit:

AYES---Councilmen Bruschi, Dowell, Maire, McMullen and Seifert

NOES---None

ABSENT-None and signed in open session thereof by the President of said Common Council, this 16th day of May 1927.

HARRY C. CLARK

President of the Common Council of the City of San

Diego, California.

I HEREBY CERTIFY that the foregoing ordinance was by a two-thirds vote of all the members of the said Common Council, present, put on its final passage at its first reading, this 16th day of May 1927.

ALLEN H. WRIGHT

City Clerk of the City of San Diego, California, and Ex-Offi-

	cio Clerk of the Common Council of the said City of San Diego.
	(SEAL) By FRED W. SICK, Deputy.
	I HEREBY APPROVE the foregoing ordinance this 16th day of May 1927.
	(SEAL) ATTEST: HARRY C. CLARK
•	ALLEN H. WRIGHT Mayor of the City of San Diego, California.
	City Clerk of the City of San Diego, California.
	By FRED W. SICK, Deputy.
	ORDINANCE NO. 11071
	AN ORDINANCE ESTABLISHING THE GRADE OF THE ALLEY IN
	BLOCK 17, UNIVERSITY HEIGHTS AND REFEREE'S PARTITION
	MAP OF FUEBLO LOT 1110, IN THE CITY OF SAN DIEGO, CAL-
	IFORNIA, BETWEEN THE NORTHERLY LINE OF MADISON AVENUE
	AND THE SOUTHERLY LINE OF ADAMS AVENUE.
	BE IT ORDAINED by the Common Council, of the City of San Diego, California, as
	follows:
	Section 1. That the grade of the alley in Block 17, University Heights, and Ref-
	eree's partition map of Pueblo Lot 1110, in the City of San Diego, California, between the
	northerly line of Madison Avenue and the southerly line of Adams Avenue, be, and the same is
	hereby established as follows:
	At the intersection of the northerly line of Madison Avenue with the easterly line
	of said alley establish the grade at 374.80 feet.
	At a point on the easterly line of said alley distant 20 feet northerly from the
	northerly line of Madison Avenue, establish the grade at 375.70 feet; at a point on the east-
	erly line of said alley distant 20 feet northerly from the last named point, at 376.40 feet;
	at a point on the easterly line of said alley distant 20 feet northerly from the last named
	point, at 376.80 feet; at a point on the easterly line of said alley distant 160 feet norther-
	ly from the last named point, at 377.40 feet; at a point on the easterly line of said alley
	distant 340 feet northerly from the last named point, at 380.60 feet; at a point on the east-
	erly line of said alley distant 10 feet northerly from the last named point, at 380.40 feet;
	at a point on the easterly line of said alley distant 10 feet northerly from the last named
	at a point on the sadienty tine of sala area area area area to reat northering field the rate handa

point, at 379.90 feet; at a point on the easterly line of said alley distant 10 feet norther ly from the last named point, at 379.00 feet. At the intersection of the easterly line of said alley with the southerly line of Adams Avenue, establish the grade at 377.36 feet. At the intersection of the westerly line of said alley with the northerly line of Madison Avenue establish the grade at 374.40 feet. At a point on the westerly line of said alley distant 20 feet northerly from the northerly line of Madison Avenue, establish the grade at 375.20 feet; at a point on the west erly line of said alley distant 20 feet northerly from the last named point, at 375.80 feet; at a point on the westerly line of said alley distant 20 feet northerly from the last named point, at 376.00 feet; at a point on the westerly line of said alley distant 160 feet northerly from the last named point, at 377.10 feet; at a point on the westerly line of said alley distant 240 feet northerly from the last named point, at 379.10 feet; at a point on the west erly line of said alley distant 100 feet northerly from the last named point, at 380.20 feet; at a point on the westerly line of said alley distant 22 feet northerly from the last named point, at 380.10 feet. At the intersection of the westerly line of said alley with the southerly line of Adams Avenue, establish the grade at 376.76 feet. Section 2. And the grades of said alley between the points hereinbefore mention-ed shall have a uniform ascent and descent; all of said grade elevations to be above the datum line of levels as fixed by Ordinance No. 3950 of the Ordinances of said City. Section 3. This Ordinance shall take effect and be in force immediately upon its passage and approval. Passed and adopted by the Common Council of the City of San Diego, California, this 16th day of May 1927, by the following vote, to-wit: AYES---Councilmen Bruschi, Dowell, Maire, McMullen and Seifert NOES---None ABSENT-None and signed in open session thereof by the President of said Common Council, this 16th day of May 1927. HARRY C. CLARK President of the Common Council of the City of San Diego, California. I HEREBY CERTIFY that the foregoing ordinance was by a two-thirds vote of all the members of the said Common Council, present, put on its final passage at its first reading, this 16th day of May 1927. ALLEN H. WRIGHT City ClerkCoff the City of San Diego, California, and Ex-Officio Clerk of the Common Council of the said City of San Diego. By FRED W. SICK, Deputy. (SEAL) I HEREBY APPROVE the foregoing Ordinance this 16th day of May 1927. HARRY C. CLARK (SEAL) ATTEST: Mayor of the City of San Diego, California. ALLEN H. WRIGHT City Clerk of the City of San Diego, California. By FRED W. SICK, Deputy. ORDINANCE NO. 11072 AN ORDINANCE ESTABLISHING THE GRADE OF OLIVE STREET, IN THE CITY OF SAN DIEGO, CALIFORNIA, BETWEEN THE EASTERLY LINE OF BRANT STREET AND THE WESTERLY LINE OF ALBATROSS STREET. BE IT ORDAINED by the Common Council, of the City of San Diego, California, as follows: Section 1. That the grade of Olive Street, in the City of San Diego, California, between the easterly line of Brant Street and the westerly line of Albatross Street, be, and the same is hereby established as follows: At the intersection of the northerly line of Olive Street with the easterly line of Brant Street, establish the grade at 190,00 feet. At a point on the northerly line of Olive Street distant 34.47 feet easterly from the easterly line of Brant Street, establish the grade at 191.50 feet; at a point on the northerly line of Olive Street distant 150.25 feet easterly from the last named point, at 201.50 feet; at a point on the northerly line of Olive Street distant 22.78 feet northeasterly from the last named point at 203.00 feet. At the intersection of the northerly line of Olive Street with the westerly line of Albatross Street, establish the grade at 203.60 feet; at the intersection of the southerly line of Olive Street with the easterly line of Brant Street, at 188.00 feet. At a point on the southerly line of Olive Street distant 10.46 feet northeasterly

from the intersection of the southerly line of Olive Street distant 10.48 feet northeasterly Street, at 188.50 feet; at a point on the southerly line of Olive Street distant 31.26 feet

northeasterly from the last named point, 189.70 feet; at a point on the southerly line of Olive Street distant 10.46 feet easterly from the last named point, at 190.30 feet; at a point on the southerly line of Olive Street distant 10.46 feet easterly from the last named point, at 191.00 feet; at a point on the southerly line of Olive Street distant 28 feet easterly from the last named point, at 192.70 feet; at a point on the southerly line of Olive Street distant 17 feet easterly from the last named point, at 194.10 feet.

At the intersection of the southerly line of Olive Street with the westerly line of Barnson Place, at 198.00 feet; at the intersection of the southerly line of Olive Street with the easterly line of Barnson Place, at 202.45 feet; at the intersection of the southerly line of Olive Street with the westerly line of Albatross Street, at 203.46 feet.

Section 2. And the grades of said streets between the points hereinbefore mentioned shall have a uniform ascent and descent; all of said grade elevations to be above the datum line of levels as fixed by Ordinance No. 3950 of the Ordinances of said City.

Section 3. This Ordinance shall take effect and be in force immediately after its passage and approval.

Passed and adopted by the Common Council of the City of San Diego, California, this 16th day of May 1927, by the following vote, to-wit:

AYES---Councilmen Bruschi, Dowell, Maire, McMullen and Seifert

NOES---None

ABSENT-None

and signed in open session thereof by the President of said Common Council, this 16th day of May 1927.

HARRY C. CLARK

President of the Common Council of the City of San Diego, California.

I HEREBY CERTIFY that the foregoing ordinance was by a two-thirds vote of all the members of the said Common Council, present, put on its final passage at its first reading, this 16th day of May 1927.

ALLEN H. WRIGHT

City Clerk of the City of San Diego, California, and Ex-Officio Clerk of the Common Council of the said City of San Diego. (SEAL)

By FRED W. SICK, Deputy.

I HEREBY APPROVE the foregoing ordinance this 16th day of May 1927. (SEAL) ATTEST: HARRY C. CLARK ALLEN H. WRIGHT Mayor of the City of San Diego, California. City Clerk of the City of San Diego, California. By FRED W. SICK, Deputy.

> ORDINANCE NO. 11073 AN ORDINANCE ESTABLISHING THE GRADE OF BRANT STREET, IN THE CITY OF SAN DIEGO, CALIFORNIA, BETWEEN THE WESTERLY PROLONGATION OF THE NORTHERLY LINE OF OLIVE STREET AND THE SOUTHERLY LINE OF NUTMEG STREET.

BE IT ORDAINED by the Common Council of the City of San Diego, California, as follows:

Section 1. _That the grade of Brant Street, in the City of San Diego, California, between the westerly prolongation of the northerly line of Olive Street and the southerly line of Nutmeg Street, be, and the same is hereby established as follows:

At the intersection of the easterly line of Brant Street with the northerly line of Olive Street, establish the grade at 190.00 feet; at the intersection of the westerly line of Brant Street with the westerly prolongation of the northerly line of Olive Street, at 189.50 feet.

At a point on the westerly line of Brant Street distant 88.95 feet southerly from the intersection of the westerly line of Brant Street with the westerly prolongation of the

northerly line of Olive Street, establish the grade at 188.00 feet. At the intersection of the easterly line of Brant Street with the southerly line of Olive Street, establish the grade at 188.00 feet; at the intersection of the easterly line of Brant Street with the northwesterly line of Barnson Place at 186.70 feet; at the intersection of the easterly line of Brant Street with the southeasterly line of Barnson Place, at 186.20 feet; at the intersection of Brant Street with Nutmeg Street, at the northeasterly corner at 185.80 feet; at the southeasterly corner, at 185.00 feet; at the southwesterly corner at 184.50 feet; at the northwesterly corner at 185.00 feet.

Section 2. And the grades of the said street between the points hereinbefore mentioned shall have a uniform ascent and descent; all of said grade elevations to be above the datum line of levels as fixed by Ordinance No. 3950 of the Ordinances of said City.

Section 3. This Ordinance shall take effect and be in force immediately upon its passage and approval.

Passed and adopted by the Common Council of the City of San Diego, California, this 16th day of Mayh 1927, by the following vote, to wit:

AYES---Councilmen Bruschi, Dowell, Maire, McMullen and Seifert

NOES---None

ABSENT-None

and signed in open session thereof by the President of said Common Council, this 16th day of May 1927.

HARRY C. CLARK

President of the Common Council of the City of San Diego, California.

feet

I HEREBY CERTIFY that the foregoing ordinance was by a two-thirds vote of all the members of the said Common Council, present, put on its final passage at its first reading, this 16th day of May 1927.

ALLEN H. WRIGHT

City Clerk of the City of San Diego, California, and Ex-Officio Clerk of the Common Council of the said City of San Diego. By FRED W. SICK, Deputy. (SEAL) I HEREBY APPROVE the foregoing ordinance this 16th day of May 1927. HARRY C. CLARK (SEAL) ATTEST: Mayor of the City of San Diego, California. ALLEN H. WRIGHT City Clerk of the City of San Diego, California. By FRED W. SICK, Deputy.

> ORDINANCE NO. 11074 AN ORDINANCE ESTABLISHING THE GRADE OF BARNSON PLACE IN THE CITY OF SAN DIEGO, CALIFORNIA, BETWEEN THE EASTERLY LINE OF BRANT STREET AND THE SOUTHERLY LINE OF OLIVE

STREET.

BE IT ORDAINED by the Common Council, of the City of San Diego, California, as fol

lows:

Section 1. That the grade of Barnson Place, in the City of San Diego, California, between the easterly line of Brant Street and the southerly line of Olive Street, be, and the same is hereby established as follows:

At the intersection of the easterly line of Brant Street with the northwesterly line of Barnson Place, establish the grade at 186.70 feet.

At a point on the northwesterly line of Barnson Place distant 48.12 feet northeast erly from the intersection of the easterly line of Brant Street with the northwesterly line Barnson Place, establish the grade at 187.60 feet; at a point on the northwesterly line of þf Barnson Place distant 20 feet northeasterly from the last named point, at 188.30 feet; at a point on the northwesterly line of Barnson Place distant 45.62 feet northeasterly from the last named point, at 190.80 feet; at a point on the northwesterly line of Barnson Place distant 103.06 feet northeasterly from the last named point, at 195.50 feet; at a point on the westerly line of Barnson Place distant 18 feet northeasterly from the last named point, at196.70 a point on the westerly line of Barnson Place distant 66.21 feet northerly from the last named point, at 199.90 feet.

At the intersection of the westerly line of Barnson Place with the southerly line of Olive Street, establish the grade at 198.00 feet; at the intersection of the easterly line of Brant Street with the southeasterly line of Barnson Place, establish the grade at 186.20 feet.

At a point on the southeasterly line of Barnson Place distant 76.54 feet northeast erly from the intersection of the easterly line of Brant Street with the southeasterly line of Barnson Place, establish the grade at 187.70 feet; at a point on the southeasterly line of Barnson Place distant 25 feet northeasterly from the last named point, at 188.40 feet; at a point on the southeasterly line of Barnson Place distant 45.62 feet northeasterly from the last named point, at 190.70 feet; at a point on the southeasterly line of Barnson Place distant 58.92 feet northeasterly from the last named point, at 193.40 feet; at a point on the southeasterly line of Barnson Place distant 29 feet northeasterly from the last named point, at 195.10 feet; at a point on the southeasterly line of Barnson Place distant 23.42 feet northeasterly from the last named point, at 196.20 feet; at a point on the easterly line of Barnson Place distant 23.42 feet northeasterly from the last named point, at 196.70 feet; at

384a point on the easterly line of Barnson Place distant 71 feet northerly from the last named point, at 200.40 feet. At the intersection of the easterly line of Barnson Place with the southerly line of Olive Street establish the grade at 202.45 feet. Section 2. And the grades of said street between the points hereinbefore mention ed shall have a uniform ascent and descent; all of said grade elevations to be above the datum line of levels as fixed by Ordinance No. 3950 of the Ordinances of said City. Section 3. This Ordinance shall take effect and be in force immediately upon its passage and approval. Passed and adopted by the Common Council of the City of San Diego, California, this 16th day of May 1927, by the following vote, to-wit: AYES --- Councilmen Bruschi, Dowell, Maire, McMullen and Seifert NOES---None ABSENT-None and signed in open session thereof by the President of said Common Council, this 16th day of May 1927. HARRY C. CLARK President of the Common Council of the City of San Diego, California. I HEREBY CERTIFY that the foregoing ordinance was by a two-thirds vote of all the members of the said Common Council, present, put on its final passage at its first reading, this 16th day of May 1927. ALLEN H. WRIGHT City Clerk of the City of San Diego, California, and Ex-Officio Clerk of the Common Council of the said City of San Diego (SEAL) By FRED W. SICK, Deputy. I HEREBY APPROVE the foregoing ordinance this 16th day of May 1927. (SEAL) ATTEST: HARRY C. CLARK ALLEN H. WRIGHT Mayor of the City of San Diego, California. City Clerk of the City of San Diego, California. By FRED W. SICK, Deputy. ORDINANCE NO. 11075 AN ORDINANCE ESTABLISHING THE GRADE OF PALM STREET, IN THE CITY OF SAN DIEGO, CALIFORNIA, BETWEEN THE EASTERLY AND WESTERLY LINES OF FIRST STREET. BE IT ORDAINED, by the Common Council, of the City of San Diego, as follows: Section 1. That the grade of Palm Street, in the City of San Diego, California, between the easterly and westerly lines of First Street, be, and the same is hereby established as follows: At the intersection of Falm Street with First Street, at the southwesterly corner the grade to remain at 245.50 feet; at the northwesterly corner, the grade to remain at 247.00 feet; at the northeasterly corner establish the grade at 248.50 feet; at the southeasterly corner establish the grade at 247.50 feet. Section 2. And the grades of said street between the points hereinbefore mentioned shall have a uniform ascent and descent; all of said grade elevations to be above the datum line of levels as fixed by Ordinance No. 3950 of the Ordinances of said City. Section 3. This Ordinance shall take effect and be in force immediately upon its passage and approval. Passed and adopted by the Common Council of the City of San Diego, California, this 16th day of May 1927, by the following vote, to-wit: AYES --- Councilmen Bruschi, Dowell, Maire, McMullen and Seifert NOES---None ABSENT-None and signed in open session thereof by the President of said Common Council, this 16th day of May 1927. HARRY C. CLARK President of the Common Council of the City of San (SEAL) Diego, California. I HEREBY CERTIFY that the foregoing ordinance was by a two-thirds vote of all the members of the said Common Council, present, put on its final passage at its first reading, this 16th day of May 1927. ALLEN H. WRIGHT City Clerk of the City of San Diego, California, and Ex-Officio Clerk of the Common Council of the said City of San Diego

(SEAL)

I HEREBY APPROVE the foregoing ordinance this 16th day of May 1927 EST: HARRY C. CLARK (SEAL) ATTEST: ALLEN H. WRIGHT Mayor of the City of San Diego, California. City Clerk of the City of San Diego, California. By FRED W. SICK, Deputy.

O R D I N A N C E NO. 11076

AN ORDINANCE ESTABLISHING THE GRADE OF OAK CREST DRIVE IN THE CITY OF SAN DIEGO, CALIFORNIA, BETWEEN THE NORTH-ERLY LINE OF UNIVERSITY AVENUE AND THE EASTERLY LINE OF WINONA AVENUE.

By FRED W. SICK, Deputy.

BE IT ORDAINED by the Common Council. of the City of San Diego, California, as follows:

Section 1. That the grade of Oak Crest Drive in the City of San Diego, California, between the northerly line of University Avenue and the easterly line of Winona Avenue, be, and the same is hereby established as follows:

At the intersection of the northeasterly line of Oak Crest Drive with the northerly line of University Avenue, establish the grade at 304.10 feet. At a point on the northeasterly line of Oakcrest Drive distant 19.81 feet westerly

from the intersection of the northeasterly line of Oak Crest Drive and the northerly line of University Avenue, establish the grade at 305.60 feet; at a point on the northeasterly line of Oak Crest Drive distant 20 feet westerly from the last named point, at 307.40 feet; at a point on the northeasterly line of Oak Crest Drive distant 20 feet westerly from the last named point, at 309.60 feet; at a point on the northeasterly line of OakCrest Drive distant 20 feet northwesterly from the last named point, at 312.60 feet; at a point on the north-easterly line of OakCrest Drive distant 40 feet northwesterly from the last named point, at 320.20 feet; at a point on the northeasterly line of Oak Crest Drive distant 20 feet north-

westerly from the last named point, at 323.60 feet; at a point on the northeasterly line of Oak Crest Drive distant 30.78 feet northwesterly from the last named point, at 326.80 feet; at a point on the northeasterly line of Oak Crest Drive distant 96.60 feet northwesterly from the last named point, at 335.40 feet; at a point on the northeasterly line of Oak Crest Drive distant 24.15 feet northwesterly from the last named point, at 337.30 feet; at a point on the northeasterly line of Oak Crest Drive distant 24.15 feet northwesterly from the last named point, at 338.90 feet; at a point on the northeasterly line of Oak Crest Drive distant 20 feet northwesterly from the last named point, at 339.90 feet; at a point on the northeast erly line of OakS Crest Drive distant 20 feet northwesterly from the last named point, at 340.60 feet; at a point on the northeasterly line of Oak Crest Drive distant 20 feet northwesterly from the last named point, at 341.10 feet; at a point on the northeasterly line of Oak Crest Drive distant 136.35 feet northwesterly from the last named point, at 343.50 feet; at a point on the northeasterly line of Oak Crest Drive distant 500 feet northwesterly from the last named point, at 347.50 feet; at a point on the northeasterly line of Oak Crest Drive distant 100 feet northwesterly from the last named point, at 348.00 feet.

385

÷.

t., مينهزرة

At the intersection of the northerly line of Oak Crest Drive with the easterly line of Winona Avenue, establish the grade at 347.00 feet. At the intersection of the southwesterly line of Oak Crest Drive with the northerly

line of University Avenue, establish the grade at 327.30 feet.

At a point on the southwesterly line of Oak Crest Drive distant 26.77 feet easterly from the intersection of the southwesterly line of Oak Crest Drive with the northerly line of University Avenue, establish the grade at 325.80 feet; at a point on the southwesterly line of Oak Crest Drive distant 20 feet northeasterly from the last named point, at 324.50 feet; at a point on the southwesterly line of Oak Crest Drive distant 20 feet northeasterly from the last named point, at 323.10 feet; at a point on the southwesterly line of Oak Crest Drive distant 20 feet northeasterly from the last named point, at 321.80 feet; at a point on the southwesterly line of Oak Crest Drive distant 20 feet northeasterly from the last named point, at 320.80 feet; at a point on the southwesterly line of Oak Grest Drive distant 20 feet northeasterly from the last named point, at 320.30 feet; at a point on the southwesterly line of Oak Crest Drive distant 20 feet northeasterly from the last named point, at 320.40 feet; at a point on the southwesterly line of Oak Crest Drive distant 20 feet northerly from the last named point, at 321.10 feet; at a point on the southwesterly line of Oak Crest Drive distant 20 feet northerly from the last named point, at 322.40 feet; at a point on the southwesterly line of Oak Crest Drive distant 20 feet northerly from the last named point. at 324.60 feet; at a point on the southwesterly line of Oak Crest Drive distant 20.19 feet northerly from the last named point, at 327.10 feet; at a point on the southwesterly line of Oak Crest Drive distant 31.70 feet northwesterly from the last named point, at 331.40 feet; at a point on the southwesterly line of Oak Crest Drive distant 15.85 feet northwesterly from the last named point, at 333.50 feet; at a point on the southwesterly line of Oak Crest Drive distant 15.85 feet northwesterly from the last named point, at 335.40 feet; at a point on the southwesterly line of Oak Crest Drive distant 15.85 feet northwesterly from the last named point, at 337.00 feet; at a point on the southwesterly line of Oak Crest Drive distant 15.85 feet northwesterly from the last named point, at 338.30 feet; at a point on the southwesterly line of Oak Crest Drive distant 20 feet northwesterly from the last named point. at 339.70 feet; at a point on the southwesterly line of Oak Crest Drive distant 20 feet northwesterly from the last named point, at 340.60 feet; at a point on the southwesterly line of Oak Crest Drive distant 20 feet northwesterly from the last named point, at 341.20 feet; at a point on the southwesterly line of Oak Crest Drive distant 134.20 feet northwesterly from the last named point. at 344.00 feet.

At the intersection of the southwesterly line of Oak Crest Drive with the easterly line of 50th Street, establish the grade at 345.50 feet; at the intersection of the southwesterly line of Oak Crest Drive with the westerly line of 50th Street, at 347.40 feet.

At a point on the southwesterly line of Oak Crest Drive distant 74.95 feet northwesterly from the last named point, at 348.00 feet; at a point on the southwesterly line of Oak Crest Drive distant 100 feet northwesterly from the last named point, at 347.50 feet.

At the intersection of the southerly line of Oak Crest Drive with the easterly line of Winona Avenue, establish the grade at 346.00 feet.

Section 2. And the Grades of said street between the points hereinbefore mentioned shall have a uniform ascent and descent; all of said grade elevations to be above the datum line of levels as fixed by Ordinance No. 3950 of the Ordinances of said City.

Section 3. This Ordinance shall take effect and be in force immediately upon its passage and approval.

Passed and adopted by the Common Council of the City of San Diego. California, this 16th day of May, 1927, by the following vote, to-wit:

AYES-Councilmen Bruschi, Dowell, Maire, McMullen and Stewart

NOES-None . ABSENT-Mone

and signed in open session thereof by the President of said Common Council. this 16th day of May, 1927. HARRY C. CLAFK President of the Common Council of the City of San Diego, California. I HEREBY CERTIFY that the foregoing ordinance was by a two-thirds vote of all the members of the said Common Council, present, put on its final passage at its first reading, this 16th day of May, 1927. ALLEN H. WRIGHT City Clerk of the City of San Diego, California, and Ex-Officio (SEAL) Clerk of the Common Council of the said City of San Diego. By FRED W. SICK, Deputy. I HEREBY APPROVE the foregoing ordinance this 16th day of May, 1927. HARRY C. CLARK (SEAL) Attest: Mayor of the City of San Diego. California. ALLEN H. WRIGHT City Clerk of the City of San Diego, California. By FRED W. SICK Deputy. O'R D I N A N C E NO. 11077 AN ORDINANCE AUTHORIZING HARRY M. WEGEFORTH TO SUBLEASE A PORTION OF THE TIDELAND LEASE NOW OWNED BY HIM TO THE ALL METAL AIRPLANE CORPORATION FOR A PERIOD OF FIVE YEARS. BE IT ORDAINED By the Common Council of the City of San Diego, California, as follows:

Section 1. That Harry M. Wegeforth be, and he is hereby authorized to sublease to the All Metal Airplane Corporation, for a period of five (5) years, that portion of the tideland

386lease from The City of San Diego to the said Harry M. Wegeforth, described as follows: The North one-half of the building known as the Steele Packing Plant, which is situated at the foot of Juniper Street, upon the tide lands of The City of San Diego. Section 2. The premises herein described and the sublease of which is hereby authorized are to be used for the purpose of building airplanes and all purposes incident thereto, but not otherwise. Section 3. This ordinance shall take effect and be in force on the thirty-first day from and after its passage and approval. Passed and adopted by the Common Council of the City of San Diego, California, this 16th day of May, 1927, by the following vote, to-wit: AYES-Councilmen Bruschi, Dowell, Maire, McMullen and Seifert NOES-None ABSENT-None and signed in open session thereof by the President of said Common Council, this 16th day of May, 1927. HARRY C. CLARK President of the Common Council of the City of San Diego, California. I HEREBY CERTIFY that the foregoing ordinance was by a two-thirds vote of all the members of the said Common Council, present, put on its final passage at its first reading, this 16th day of May, 1927. ALLEN H. WRIGHT City Clerk of the City of San Diego, California, and Ex-Officio (SEAL) Clerk of the Common Council of the said City of San Diego. By FRED W. SICK Deputy. I HEREBY APPROVE the foregoing ordinance this 16th day of May, 1927. HARRY C. CLARK Mayor of the City of San Diego, California. (SEAL) Attest: ALLEN H. WRIGHT City Clerk of the City of San Diego. California. By FRED W. SICK Deputy. O R D I N A N C E NO. 11078 AN ORDINANCE CHANGING THE NAME OF . CHESTNUT STREET, IN THE CITY OF SAN DIEGO, CALIFORNIA, BETWEEN THE NORTH-WESTERLY LINE OF WITHERBY STREET AND A LINE DRAWN PAR-ALLEL TO AND DISTANT 154.87 FEET NORTHWESTERLY FROM THE NORTHWESTERLY LINE OF WITHERBY STREET. BE IT ORDAINED, by the Common Council, of the City of San Diego, California, as follows: Section 1. That the name of Chestnut Street, in the City of San Diego, California, between the northwesterly line of Witherby Street and a line drawn parallel to and distant 154.87 feet northwesterly from the northwesterly line of Witherby Street, be, and the same is hereby changed to Aloha Place. Section 2. That this ordinance shall take effect and be in force immediately upon its passage and approval. Passed and adopted by the Common Council of the City of San Diego, California, this 16th day of May, 1927, by the following vote, to-wit: AYES-Councilmen Bruschi, Dowell, Maire, McMullen and Seifert NOES-None ABSENT-None and signed in open session thereof by the President of said Common Council, this 16th day of May, 1927. HARRY C. CLARK President of the Common Council of the City of San Diego, California. I HEREBY CERTIFY THAT The foregoing ordinance was by a two-thirds vote of all the members of the said Common Council, present, put on. its final passage at its first reading, this 16th day of May. 1927. ALLEN H. WRIGHT City Clerk of the City of San Diego, California, and Ex-Officio Clerk of the Common Council of the said City of San Diego. (SEAL) By FRED W. SICK Deputy. I HEREBY APPROVE the foregoing ordinance this 16th day of May. 1927.

> HARRY C. CLARK Mayor of the City of San Diego, California.

> > ويتبادق

-

(SEAL) Attest: ALLEN H. WRIGHT

- 26² 134-

rri∖ ∕

, . .

. .

City Clerk of the City of San Diego, California. By FRED W. SICK

Deputy.

ORDINANCE NO. 11079

NAMING THE UNNAMED STREET EXTENDING WEST FROM 30TH STREET BETWEEN LAUREL STREET AND MAPLE STREET IN BLOCK 4, PARK ADDITION, IN THE CITY OF SAN DIEGO, CALIFORNIA.

BE IT ORDAINED By the Common Council of the City of San Diego. California. as follows:

Section 1. That the unnamed street.extending west from 30th Street between Laurel Street and Maple Street, in Block 4, Park Addition, in the City of San Diego, California, be, and the same is hereby named "Maple Court."

Section 2. That all ordinances and parts of ordinances in conflict with the provisions of this ordinance be, and the same are hereby repealed.

Section 3. This Ordinance shall take effect and be in force immediately upon its passage and approval.

Passed and adopted by the Common Council of the City of San Diego. California. this 16th day of May, 1927, by the following vote, to-wit: AYES-Councilmen Bruschi, Dowell, Maire, McMullen and Seifert NOES-None ABSENT-None and signed in open session thereof by the President of said Common Council, this 16th day of May. 1927.

HARRY C. CLARK President of the Common Council of the City of San Diego, California. I HEREBY CERTIFY that the foregoing ordinance was by a two-thirds vote of all the members of the said Common Council, present, put on its final passage at its first reading, this 16th day of May. 1927. ALLEN H. WRIGHT

> City Clerk of the City of San Diego, California, and Ex-Officid Clerk of the Common Council of the said City of San Diego. By FRED W. SICK

> > Deputy.

I HEREBY APPROVE the foregoing ordinance this 16th day of May, 1927. HARRY C. CLARK (SEAL) Attest: Mayor of the City of San Diego, California.

ALLEN H. WRIGHT

(SEAL)

City Clerk of the City of San Diego, California.

By FRED W. SICK Deputy.

O R D I N A N C E NO. 11080

AN ORDINANCE APPROPRIATING THE SUM OF \$12,500.00 FROM THE GENERAL FUND OF THE CITY OF SAN DIEGO, IN PAYMENT OF THE CITY OF SAN DIEGO'S PROPORTION OF THE COST OF THE 16" WATER MAIN TO BE CONSTRUCTED IN 54TH STREET, IN SAID CITY, BETWEEN EL CAJON AVENUE AND THE BONITA PIPE LINE.

BE IT ORDAINED By the Common Council of The City of San Diego, as follows: Section 1. That the sum of twelve thousand, five hundred dollars (\$12,500.00) be, and the same is hereby set aside and appropriated out of the General Fund of The City of San Diego, for the purpose only and exclusively of paying the City of San Diego's proportion of the cost of the 16" water main to be constructed in 54th Street, in said City, between El Cajon Avenue and the Bonita pipe line. Section 2. This ordinance shall take effect and be in force on the thirty-first day

from and after its passage and approval.

AUDITOR'S CERTIFICATE. I Hereby Certify that the appropriation made, or indebtedmess incurred, by reason of the provisions of the annexed ordinance, can be made or incurred without the violation of any of the provisions of the Charter of the City of San Diego, California.

Dated May 16, 1927.

H. L. MOODY

Auditor of the City of San Diego, California. By C. K. STOUT,

Chf. Deputy.

Passed and adopted by the Common Council of the City of San Diego, California, this 16th day of May, 1927, by the following vote, to-wit: AYES-Councilmen Bruschi, Dowell, Maire, McMullen and Seifert

NOES-None

ABSENT-None

(SEAL)

and signed in open session thereof by the President of said Common Council, this 16th day of May, 1927.

HARRY C. CLARK

President of the Common Council of the City of San Diego, California. I HEREBY CERTIFY that the foregoing ordinance was by a two-thirds vote of all the members of the said Common Council, present, put on its final passage at its first reading, this 16th day of May, 1927.

ALLEN H. WRIGHT

City Clerk of the City of San Diego, California, and Ex-Officio Clerk of the Common Council of the said City of San Diego.

By FRED W. SICK

Deputy. I HEREBY APPROVE the foregoing ordinance this 16th day of May, 1927. HARRY C. CLARK (SEAL) Attest: Mayor of the City of San Diego, California.

ALLEN H. WRIGHT

City Clerk of the City of San Diego. California. By FRED W. SICK

Deputy.

O R D I N A N C E NO. 11081

AN ORDINANCE APPROPRIATING THE SUM OF \$1000.00 FROM THE STREET IMPROVEMENT FUND FOR THE PURPOSE OF PAV-ING PORTIONS OF ADAMS AVENUE, BETWEEN BOUNDARY STREET AND ALABAMA STREET.

BE IT ORDAINED By the Common Council of The City of San Diego, as follows: Section 1. That the sum of one thousand dollars (\$1000.00) or so much thereof as may be necessary, be, and the same is hereby set aside and appropriated out of the Street Improvement Fund of The City of San Diego, for the purpose only and exclusively of paving portions of Adams Avenue, between Boundary Street and Alabama Street. Section 2. This ordinance shall take effect and be in force on the thirty-first day

from and after its passage and approval. AUDITOR'S CERTIFICATE. I Hereby Certify that the appropriation made, or indebted-ness incurred, by reason of the provisions of the annexed ordinance, can be made or incurred without the violation of any of the provisions of the Charter of the City of San Diego, California

Dated May 16, 1927.

H. L. MOODY

Auditor of the City of San Diego, California.

By C. K. STOUT

Chf. Deputy.

	388
•	Passed and adopted by the Common Council of the City of San Diego, California, this 16th day of May, 1927, by the following vote, to-wit: AYES-Councilmen Bruschi, Dowell, Maire, McMullen and Seifert NOES-None ABSENT=None and signed in open session thereof by the President of said Common Council, this 16th day of May, 1927.
	HARRY C. CLARK President of the Common Council of the City of San Diego, California. I HEREBY CERTIFY that the foregoing ordinance was by a two-thirds vote of all the members of the said Common Council, present, put on its final passage at its first reading, this 16th day of May, 1927. ALLEN H. WRIGHT
	(SEAL) (SEAL) City Clerk of the City of San Diego, California, and Ex-Officib Clerk of the Common Council of the said City of San Diego. By FRED W. SICK Deputy.
18. 16. 18. 17. 18. 18. 18. 18. 18. 18. 18. 18. 18. 18	I HEREBY APPROVE the foregoing ordinance this 16th day of May, 1927. HARRY C. CLARK (SEAL) Attest: ALLEN H. WRIGHT City Clerk of the City of San Diego, California.
10 11 WAY	By FRED W. SICK Deputy.
and the second sec	O R D I N A N C E NO. 11082 AN ORDINANCE APPROPRIATING THE SUM OF \$10,200.00 FROM THE GENERAL FUND OF THE CITY OF SAN DIEGO, FOR THE PUR- POSE OF PAVING A FOADWAY THROUGH MOUNTAIN VIEW PARK AND FOR PAVING IN MISSION HILLS PARK, IN THE CITY OF SAN DIEGO, CALIFORNIA.
	BE IT ORDAINED By the Common Council of The City of San Diego, as follows: Section 1. That the sum of three thousand two hundred dollars (\$3,200.00), or so much thereof as may be mecessary, be, and the same is hereby set aside and appropriated out of the General Fund of The City of San Diego, for the purpose only and exclusively of paving a roadway through Mountain View Park, in The City of San Diego, California. Section 2. That the sum of seven thousand dollars (\$7000.00), or so much thereof as may be necessary, be, and the same is hereby set aside and appropriated out of the General Fund of The City of San Diego, for the purpose only and exclusively of constructing paving in the Mission Hills Park, in The City of San Diego, California. Section 3. This ordinance shall take effect and be in force on the thirty-first
	day from and after its passage and approval. AUTITOR'S CERTIFICATE. I Hereby Certify that the appropriation made, or indebted- ness incurred, by reason of the provisions of the annexed ordinance, can be made or incurred without the violation of any of the provisions of the Charter of the City of San Diego, California. Dated 5.16.1927.
	H. L. MOODY Auditor of the City of San Diego, California. Passed and adopted by the Common Council of the City of San Diego, California, this 16th day of May, 1927, by the following vote, to-wit: &YES-Councilmen Bruschi, Dowell, Maire, McMullen and Seifert NOES-None
	ABSENT-None and signed in open session thereof by the President of said Common Council, this 16th day of May, 1927. HARRY C. CLARK
	President of the Common Council of the City of San Diego, California. I HEREBY CERTIFY that the foregoing ordinance was by a two-thirds vote of all the members of the said Common Council, present, put on its final passage at its first reading, this 16th day of May, 1927. ALLEN H. WRIGHT
	(SEAL) City Clerk of the City of San Diego, California, and Ex-Officio Clerk of the Common Council of the said City of San Diego. By FRED W. SICK

Deputy.

I HEREBY APPROVE the foregoing ordinance this 16th day of May, 1927. HARRY C. CLARK (SEAL) Attest: ALLEN H. WRIGHT City Clerk of the City of San Diego, California. By FRED W. SICK

Deputy.

O R D I N A N C E NO. 11083 AN ORDINANCE APPROPRIATING THE SUM OF \$10,000.00 FROM THE GENERAL FUND OF THE CITY OF SAN DIEGO, FOR THE PURPOSE OF MAKING REPAIRS TO LAKE HODGES SPILLWAY.

BE IT ORDAINED By the Common Council of the City of San Diego, as follows: Section 1. That the sum of ten thousand dollars (\$10,000.00), or so much thereof as may be necessary, be, and the same is hereby set aside and appropriated out of the General Fund of The City of San Diego, for the purpose only and exclusively of making er emergency repairs to the Lake Hodges spillway.

Section 2. This is an ordinance for the immediate preservation of the public peace health and safety, and one of urgency, and shall take effect and be in force from and after its passage and approval. The facts constituting the urgency in this case are that the recent storms caused damage to the Lake Hodges dam and spillway, and unless such spillway is immediately repaired, further damage will be caused to said dam.

AUDITOR'S CERTIFICATE. I Hereby Certify that the appropriation made. or indebtedness incurred, by reason of the provisions of the annexed ordinance, can be made or incurred without the violation of any of the provisions of the Charter of the City of San Diego, California. Dated 5-16-1927. H. L. MOODY Auditor of the City of San Diego, California. Passed and adopted by the Common Conncil of the City of San Diego, California, this 16th day of May, 1927, by the following vote, to-wit: AYES-Councilmen Bruschi, Dowell, Maire, McMullen and Seifert NOES-None ABSENT-None and signed in open session thereof by the President of said Common Council, this 16th day of May, 1927. HARRY C. CLARK President of the Common Council of the City of San Diego, California. I HEREBY CERTIFY that the foregoing ordinance was by a two-thirds vote of all the members of the said Common Council, present, put on its final passage at its first reading, this 16th day of May, 1927. ALLEN H. WRIGHT City Clerk of the City of San Diego, California, and Ex-Officio (SEAL) Clerk of the Common Council of the said City of San Diego. By FRED W. SICK Deputy. I HEREBY APPROVE the foregoing ordinance this 16th day of May, 1927. HARRY C. CLARK (SEAL) Attest: Mayor of the City of San Diego, California. ALLEN H. WRIGHT City Clerk of the City of San Diego, California. By FRED W. SICK Deputy. ORDINANCE NO. 11084 AN ORDINANCE APPROPRIATING THE SUM OF \$2000.00 FROM THE GENERAL FUND OF THE CITY OF SAN DIEGO. FOR THE PURPOSE OF PAYING FOR LABOR AND MATERIAL FOR CLEARING THE SPILLWAY AT MORENA DAM, AND REPAIRING THE ROADWAY FROM MORENA CAMP TO MORENA DAM. BE IT ORDAINED By the Common Council of The City of San Diego, as follows: Section 1. That the sum of two thousand dollars (\$2000.00), or so much thereof as may be necessary, be, and the same is hereby set aside and appropriated out of the General Fund of The City of San Diego, for the purpose of paying for the labor and material for clearing the spillway at Morena Dam, and repairing the roadway from Morena Camp to Morena Dam. Section 2. This ordinance shall take effect and be in force on the thirty-first day from and after its passage and approval. AUDITOR'S CERTIFICATE. I Hereby Certify that the appropriation made, or indebtedness incurred, by reason of the provisions of the annexed ordinance, can be made or incurred without the violation of any of the provisions of the Charter of the City of San Diego; California. Dated 5-16-1927. H. L. MOODY Auditor of the City of San Diego, California. Passed and adopted by the Common Council of the City of San Diego, California, this 16th day of May, 1927, by the following vote, to-wit: AYES-Councilmen Bruschi, Dowell, Maire, McMullen and Seifert NOES-None ABSENT-None and signed in open session thereof by the President of said Common Council, this 16th day of May, 1927. HARRY C. CLARK President of the Common Council of the City of San Diego, California I HEREBY CERTIFY that the foregoing ordinance was by a two-thirds vote of all the members of the said Common Council, present, put on its final passage at its first reading, this 16th day of May, 1927. ALLEN H. WRIGHT

389

City Clerk of the City of San Diego, California

Ex-Offici and (SEAL) Clerk of the Common Council of the said City of San Diego. By FRED W. SICK Deputy. I HEREBY APPROVE the foregoing ordinance this 16th day of May, 1927. HARRY C. CLARK (SEAL) Attest: Mayor of the City of San Diego. California. ALLEN H. WRIGHT City Clerk of the City of San Diego, California. By FRED W. SICK Deputy.

> ORDINANCE NO. 11085 . AN ORDINANCE APPROPRIATING THE SUM OF \$1000.00 FROM THE GENERAL FUND OF THE CITY OF SAN DIEGO, FOR THE PURPOSE OF CLEANING UP VACANT LOFS IN SALD CITY.

BE IT ORDAINED By the Common Council of the City of San Diego, asifollows:

Section 1. That the sum of one thousand dollars (\$1000.00), or so much thereof as may be necessary, be, and the same is hereby set aside and appropriated out of the General Fund of The City of San Diego, for the purpose only and exclusively of cleaning up vacant lots in The City of San Diego, California.

Section 2. This ordinance shall take effect and be in force on the thirty-first day from and after its passage and approval.

390AUDITOR'S CERTIFICATE. I Hereby Certify that the appropriation made, or indebtedness incurred, by reason of the provisions of the annexed ordinance, can be made or incurred without the violation of any of the provisions of the Charter of the City of San Diego, Califomia. Dated 5-16-1927. H. L. MOODY Auditor of the City of San Diego, California. Passed and adopted by the Common Council of the City of San Diego, California, this 16th day of May, 1927, by the following vote, to-wit: AYES-Councilmen Bruschi, Dowell, Maire, McMullen and Seifert NOES-None ABSENT-None and signed in open session thereof by the President of said Common Council, this 16th day of May, 1927. HARRY C. CLARK President of the Common Council of the City of San Diego, California. I HEREBY CERTIFY that the foregoing ordinance was by a two-thirds vote of all the members of the said Common Council, present, put on its final passage at its first reading, this 16th day of May. 1927. ALLEN H. WRIGHT City Clerk of the City of San Diego, California, and Ex-Officio Clerk of the Common Council of the said City of San Diego. (SEAL) By FRED W. SICK Deputy. I HEREBY APPROVE the foregoing ordinance this 16th day of May, 1927. HARRY C. CLARK (SEAL) Attest: Mayor of the City of San Diego, California. ALLEN H. WRIGHT City Clerk of the City of San Diego. California. By FRED W. SICK, Deputy. O R D I N A N C E NO. 11086 AN ORDINANCE APPROPRIATING THE SUM OF \$1000.00 FROM THE GENERAL FUND OF THE CITY OF SAN DIEGO, FOR THE PURPOSE OF PAYING WOLF & DAVIDSON FOR THE INSTALLA-TION OF A HEATING SYSTEM IN THE OFFICES LEASED BY THE OPERATING DEPARTMENT IN THE PACIFIC BUILDING. BE IT ORDAINED By the Common Council of the City of San Diego, as follows: Section 1. That the sum of one thousand dollars (\$1000.00), or so much thereof as may be necessary, be, and the same is hereby set aside and appropriated out of the General Fund of The City of San Diego, for the purpose only and exclusively of paying Wolf & Davidson for the installation of a heating system in the offices leased by the Operating Department of said City in the Pacific Building, in accordance with the agreement heretofore entered into between the said Wolf & Davidson and The City of San Diego, which agreement is contained in Document No. 204425, on file in the office of the City Clerk of said City. Section 2. This ordinance shall take effect and be in force on the thirty-first day from and after its passage and approval. AUDITOR'S CERTIFICATE. I Hereby Certify that the appropriation made, or indebtedness incurred, by reason of the provisions of the annexed ordinance, can be made or incurred without the violation of any of the provisions of the Charter of the City of San Diego, California. Dated 5-16-1927. H. L. MOODY Auditor of the City of San Diego. California. Passed and adopted by the Common Council of the City of San Diego, California, this 16th day of May, 1927, by the following vote, to-wit: AYES-Councilmen Bruschi, Dowell, Maire, McMullen and Seifert NOES-None ABSENT-None and signed in open session thereof by the Presidnet of said Common Council, this 16th day of May. 1927. HARRY C. CLARK President of the Common Council of the City of San Diego, California. I HEREBY CERTIFY that the foregoing ordinance was by a two-thirds vote of all the members of the said Common Council, present, put on its final passage at its first reading, this 16th day of May, 1927. ALLEN H. WRIGHT City Clerk of the City of San Diego, California, and Ex-Officio (SEAL) Clerk of the Common Council of the said City of San Diego. By FRED W. SICK Deputy. I HEREBY APPROVE the foregoing ordinance this 16th day of May, 1927. HARRY C. CLARK Mayor of the City of San Diego, California. (SEAL) Attest: ALLEN H. WRIGHT City Clerk of the City of San Diego, California. By FRED W. SICK Deputy. O R D I N A N C E NO. 11087 AN ORDINANCE APPROPRIATING THE SUM OF \$500.00 FROM THE GENERAL FUND OF THE CITY OF SAN DIEGO. FOR THE PURPOSE, ONLY AND EXCLUSIVELY OF PREPARING ZONING MAPS FOR THE CITY.

BE IT ORDAINED By the Common Council of The City of San Diego, as follows: Section 1. That the sum of five hundred dollars (\$500.00), be, and the same is hereby set aside and appropriated out of the General Fund of The City of San Diego, for the purpose only and exclusively of providing funds to be used by the Planning Commission of said City in preparing zoning maps of The City of San Diego.

Section 2. This ordinance shall take effect and be in force on the thirty-first day from and after its passage and approval.

AUDITOR'S CERTIFICATE. I Hereby Certify that the appropriation made, or indebtedness incurred, by reason of the provisions of the annexed ordinance, can be made or incurred without the violation of any of the provisions of the Charter of the City of San Diego. California. Dated 5-16-1927. H. L. MOODY Auditor of the City of San Diego, California. Passed and adopted by the Common Council of the City of San Diego, California, this 16th day of May, 1927, by the following vote, to-wit: AYES Councilmen Bruschi, Dowell, Maire, McMullen and Seifert NOES- None ABSENT-None and signed in open session thereof by the President of said Common Council, this 16th day of May. 1927. HARRY C. CLARK President of the Common Council of the City of San Diego. California. I HEREBY CERTIFY that the foregoing ordinance was by a two-thirds vote of all the members of the said Common Council, present, put on its final passage at its first reading, this 16th day of May, 1927. ALLEN H. WRIGHT City Clerk of the City of San Diego, California, and Ex-Officio (SEAL) Clerk of the Common Council of the said City of San Diego. By FRED W. SICK Deputy. I HEREEY APPROVE the foregoing ordinance this 16th day of May, 1927. HARRY C. CLARK (SEAL) Attest: Mayor of the City of San Diego, California. ALLEN H. WRIGHT City Clerk of the City of San Diego, California. By FRED W. SICK Deputy. ORDINANCE NO. 11088 / AN ORDINANCE APPROPRIATING THE SUM OF \$17,000.00 FROM THE GENERAL FUND OF THE CITY OF SAN DIEGO, FOR THE PURPOSE OF PAVING CAMP KEARNY-OCEAN HIGH-WAY, IN THE CITY OF SAN DIEGO, CALIFORNIA. BE IT ORDAINED By the Common Council of The City of San Diego, as follows: Section 1. That the sum of seventeen thousand dollars (\$17,000.00), or so much thereof as may be necessary, be, and the same is hereby set aside and appropriated out of the General Fund of The City of San Diego, for the purpose only and exclusively of paving the Camp Kearny-Ocean Highway, in the City of San Diego, California. Section 2. This ordinance shall take effect and be in force on the thirty-first day from and after its passage and approval. AUDITOR'S CERTIFICATE. I Hereby Certify that the appropriation made, or indebtedness incurred, by reason of the provisions of the annexed ordinance, can be made or incurred without the violation of any of the provisions of the Charter of the City of San Diego. California. Dated 5-16-1927. H. L. MOODY Auditor of the City of San Diego, California. Passed and adopted by the Common Council of the City of San Diego, California, this 16th day of May, 1927, by the following vote, to-wit: AYES-Councilmen Bruschi, Dowell, Maire, McMullen and Seifert NOES-None ABSENT-None and signed in open session thereof by the President of said Common Council, this 16th day of May, 1927. HARRY C. CLARK President of the Common Council of the City of San Diego, California. I HEREBY CERTIFY that the foregoing ordinance was by a two-thirds vote of all the members of the said Common Council, present, put on its final passage at its first reading, this 16th day of May, 1927. ALLEN H. WRIGHT City Clerk of the City of San Diego, California, and Ex-Officip

(SEAL)

City Clerk of the City of San Diego, California, and Ex-Off Clerk of the Common Council of the said City of San Diego.

391

By FRED W. SICK Deputy. I HEREBY APPROVE the foregoing ordinance this 16th day of May, 1927. HARRY C. CLARK (SEAL) ATTEST: ALLEN H. WRIGHT City Clerk of the City of San Diego, California. By FRED W. SICK

Deputy.

ORDINANCE NO. 11089

AN ORDINANCE APPROPRIATING THE SUM OF \$2000.00 FROM THE DEPRECIATION FUND OF THE CITY OF SAN DIEGO, FOR THE PURPOSE OF REPLACING THE DEPRECIATED WATER MAINS IN UPAS STREET, BETWEEN ALBERT STREET AND VERMONT STREET.

BE IT ORDAINED By the Common Council of the City of San Diego, as follows: Section 1. That the sum of two thousand dollars (\$2000.00), or so much thereof as may be necessary, be, and the same is hereby set aside and appropriated out of the Water Depreciation Fund of The City of San Diego, for the purpose only and exclusively of replacing the depreciated water mains in Upas Street, between Albert Street and Vermont Street, in said City.

Section 2. This ordinance shall take effect and be in force on the thirty-first day from and after its passage and approval.

392AUDITOR'S CERTIFICATE. I Hereby Certify that the appropriation made, or indebtedness incurred, by reason of the provisions of the annexed ordinance, can be made or incurred without the violation of any of the provisions of the Charter of the City of San Diego, California. Dated 5-16-1927. H. L. MOODY Auditor of the City of San Diego, California. Passed and adopted by the Common Council of the City of San Diego, California, this 16th day of May, 1927, by the following vote, to-wit: AYES-Councilmen Bruschi. Dowell, Maire, McMullen and Seifert NOE S-None ABSENT-None and signed in open session there of by the President of said Common Council, this 16th day of May. 1927. HARRY C. CLARK President of the Common Council of the City of San Diego, California. I HEREBY CERTIFY that the foregoing ordinance was by a two-thirds vote of all the members of the said Common Council, present, put on its final passage at its first reading, this 16th day of May, 1927. ALLEN H. WRIGHT City Clerk of the City of San Diego, California, and Ex-Officio (SEAL) Clerk of the Common Council of the said City of San Diego. By FRED W. SICK Deputy. I HEREBY APPROVE the foregoing ordinance this 16th day of May, 1927. HARRY C. CLARK (SEAL) Attest: Mayor of the City of San Diego, California. ALLEN H. WRIGHT City Clerk of the City of San Diego. California. By FRED W. SICK Deputy. O R D I N A N C E NO. 11090 AN ORDINANCE APPROPRIATING THE SUM OF \$27,500.00 FROM THE GENERAL FUND OF THE CITY OF SAN DIEGO, FOR THE PUR-POSE OF REPAIRING SEWER SYSTEM AND INSTALLING SEWER OUT-FALL. BE IT ORDAINED By the Common Council of The City of San Diego, as follows: Section 1. That the sum of twenty thousand dollars (\$20,000.00), or so much thereof as may be necessary, be, and the same is hereby set aside and appropriated out of the General Fund of The City of San Diego, for the purpose only and exclusively of installing a sewer outfall through the Marine Corps Base, in The City of San Diego, California. Section 2. That the sum of five thousand dollars (\$5,000.00), or so much thereof as may be necessary, be, and the same is hereby set aside and appropriated out of the General Fund of The City of San Diego, for the purpose only and exclusively of paying for labor and material for the repairing of the Mission Beach Sewer outfall, in The City of San Diego. Section 3. That the sum of two thousand, five hundred dollars (\$2,500:00), or so much thereof as may be necessary, be, and the same is hereby set aside and appropriated out of the General Fund of The City of San Diego, for the purpose only and exclusively of paying for labor and material for the repairing of the sewer system of The City of San Diego. Section 4. This ordinance shall take effect and be in force on the thirty-first day from and after its passage and approval. AUDITOR'S CERTIFICATE. I Hereby Certify that the appropriation made, or indebtedness incurred, by reason of the provisions of the annexed ordinance, can be made or incurred with out the violation of any of the provisions of the Charter of the City of San Diego. California. Dated 5.16.1927. H. L. MOODY Auditor of the City of San Diego, California. Passed and adopted by the Common Council of the City of San Diego, California, this 16th day of May, 1927, by the following vote, to-wit: AYES-Councilmen Bruschi, Dowell, Maire, McMullen and Seifert NOES-None ABSENT-None and signed in open session thereof by the President of said Common Council. this 16th day

of May, 1927.		
	HARRY C. CLARK	
I HEREBY CERTIFY the	ident of the Common Council of the City of San Diego, California. At the foregoing ordinance was by a two-thirds vote of all the Douncil, present, put on its final passage at its first reading,	
	ALLEN H. WRIGHT	
(SEAL)	City Clerk of the City of San Diego, California, and Ex-Officio Clerk of the Common Council of the said City of San Diego. By FRED W. SICK	
T UNDERDY ADDOUR + he	Deputy.	
I HEREDI APPROVE UNG	e foregoing ordinance this 16th day of May, 1927. HARRY C. CLARK	
(SEAL) Attest: A/LLEN H. WRIGHT	Mayor of the City of San Diego, California.	
City Clerk of the City of Sar By FRED W. SICK	n Diego, California.	
Deput	zy.	
I HEREBY CERTIFY that the above and foregoing is a full, true and correct copy of Ordinances Nos. 11068, 11069, 11070, 11071, 11072, 11073, 11074, 11075, 11076, 11077, 11078, 11079, 11080, 11081, 11082, 11083, 11084, 11085, 11086, 11087, 11088, 11089, 11090, of the		
City on the 16th day of May, May, 1927.	n Diego, California, as adopted by the Common Council of said 1927 and approved by the Mayor of said City on the 16th day of	
may, 1007.	ALLEN H. WRIGHT	
	City Clerk of the City of San Diego, California.	
	By Jugust M. Wadstrom_ Deputy.	
	By Mrs. St.	

1200

O R D I N A N C E NO. 11091 AN ORDINANCE AUTHORIZING THE HARBOR COMMISSION OF THE CITY OF SAN DIEGO TO ENTER INTO AN AGREEMENT OF LEASE FOR CERTAIN TIDE LANDS OF THE CITY OF SAN DIEGO, WITH ROSCOE C. BULGER.

BE IT ORDAINED By the Common Council of the City of San Diego, as follows: Section 1. That the Harbor Commission of The City of San Diego be, and it hereby is authorized and empowered to enter into a lease with Roscoe C. Bulger for that portion of the tide lands of The City of San Diego, described as follows:

A portion of Block 19 of Municipal Tidelands Subdivision Tract No. 1, 100 feet by 200 feet, particularly described as follows: Beginning at the Northwest corner of said Block 19, running from Belt Street 100 feet east along F Street; thence south 200 feet; thence west 100 feet to Belt Street; thence north 200 feet to the point of beginning; giving a frontage of 100 feet on F Street, and 200 feet on Belt Street; as per map of said Subdivision adopted by the Common Council of the City of San Diego on September 15, 1915, and filed in the office of the City Clerk of said City under Document No. 93116.

Section 2. Said lease shall be for a term of twenty-five (25) years from and after the date of its execution, and said lease shall reserve to the Common Council of The Citỹ of San Diego, and to the people of the City of San Diego the right and privilege, by ordinance duly adopted, to terminate, change or modify said lease or the terms thereof on such terms and conditions as are specified in said lease.

Section 3. Said lease shall provide for rental at the rate of 2-1/2 cents per square foot per year for the first two years of the term, and four cents per square foot per year for the following three years; payable in equal installments on the first day of each month. The rental for the balance of the term shall be fixed by the Common Council of The City of San Diego.

Section 4. Said leased premises are to be used for the operation of a factory already constructed thereon, for the manufacture of fruit juices, crystallized orange and lemon peel and other similar food stuffs.

Section 5. Said lease shall provide that there shall be no filling of any portion of the premises with material other than material removed from the bottom of the Bay of San Diego.

Section 6. This ordinance shall take effect and be in force on the thirty-first day from and after its passage and approval.

Passed and adopted by the Common Council of the City of San Diego, California, this 16th day of May, 1927, by the following vote, to-wit: AYES-Councilmen Bruschi, Maire, McMullen, and Seifert

NOES-Councilman Dowell

ABSENT-None

and signed in open session thereof by the President of said Common Council, this 16th day of May, 1927.

HARRY C. CLARK

President of the Common Council of the City of San Diego, California. I HEREBY CERTIFY that the foregoing ordinance was by a two-thirds vote of all the members of the said Common Council, present, put on its final passage at its first reading, this 16th day of May, 1927.

ALLEN H. WRIGHT

City Clerk of the City of San Diego, California, and Ex-Officio (SEAL) Clerk of the Common Council of the said City of San Diego. By FRED W. SICK

Deputy. I HEREBY APPROVE the foregoing ordinance this 18th day of May, 1927. HARRY C. CLARK Mayor of the City of San Diego, California. (SEAL) Attest: ALLEN H. WRIGHT

City Clerk of the City of San Diego, California. By FRED W. SICK

Deputy.

I HEREBY CERTIFY that the above and foregoing is a full, true and correct copy of Ordinance Nol 11091 of the Ordinances of the City of San Diego, California, as adopted by the Common Council of said City on the 16th day of May, 1927 and approved by the Mayor of said City on the 18th day of May, 1927.

By August M. Wadstrom Deputy.

ALLEN H. WRIGHT City_Clerk of the City of San Diego, California.

ORDINANCE NO. 11092 AN ORDINANCE ESTABLISHING THE GRADE OF ALBERTA PLACE, IN THE CITY OF SAN DIEGO, CALIFORNIA, FOR ITS ENTIRE LENGTH IN ALBERTA ADDITION, ACCORDING TO MAP NO. 2012, ON FILE IN THE OFFICE OF THE COUNTY RECORDER OF SAN DIEGO COUNTY. CALIFORNIA.

BE IT ORDAINED by the Common Council, of the City of San Diego, California, as follows:

Section 1. That the grade of Alberta Place, in the City of San Diego, California, for its entire length in Alberta Addition, according to Map No. 2012 filed in the office of the Recorder of San Diego County, California, be and the same is hereby established as follows:

At the intersection of the northerly line of Alberta Place with the westerly line of Hawk Street, establish the grade at 265.72 feet.

At a point on the northerly line of said Alberta Place distant 150 feet westerly from the weaterly line of Hawk Street, establish the grade at 267.62 feet; at a point on the northerly line of Alberta Place distant 50 feet westerly from the last named point, at 268.80 feet; at a point on the northerly line of Alberta Place distant 40 feet westerly from the last named point, at 269.48 feet; at a point on the northerly line of Alberta Place distant 20 feet westerly from the last named point at 269.85 feet; at a point on the northerly line of Alberta Place distant 20 feet westerly from the last named point, at 269.90 feet; at a point on the northerly line of Alberta Place distant 20 feet westerly from the last named point, at 269.74 feet; at a point on the northerly line of Alberta Place distant 20 feet westerly from the last named point, at 269.24 feet; at a point on the northerly line, of Alberta Place distant 20 feet westerly from the last named point, at 268.56 feet; atVa point on the northerly line of Alberta Place distant 60 feet westerly from the last named point, at 265.57 feet; at a point on the northerly line of Alberta Place distant 34 feet westerly from the last named point, at 263.60 feet; at a point on the northerly line of Alberta Place distant 29.34 feet westerly from the last named point, at 262.00 feet; at a point on the northerly line of Alberta Place distant 16.16 feet northwesterly from the last named point, at 261,28 feet; at a point on the northerly line of Alberta Place distant 21.10 feet northwesterly from the last named point, at 260.86 feet; at a point on the northerly line of Alberta Place distant 21.10 feet southwesterly from the last named point, at 260.49 feet; at a point on the northerly line of Alberta Place distant 21.10 feet southwesterly from the last named point, at 260.33 feet; at a point on the southerly line of Alberta Place distant 21.10 feet southeasterly from the last named point, at 260.60 feet; at a point on the southerly line of Alberta Place distant 21.10 feet southeasterly from the last named point, at 260.88 feet; at a point on the southerly line of Alberta Place distant 21.08 feet northeasterly from the last named point, at 261.15 feet; at a point on the southerly line of Alberta Place distant 16.16 feet northeasterly from the last named point, at 261.97 feet; at a point on the southerly line of Alberta Place distant 29.34 feet easterly from the last named point, at 264.30 feet; at a point on the southerly line of Alberta Place distant 34 feet easterly from the last named point, at 266.13 feet; at a point on the southerly line of Alberta distant 40 feet easterly from the last named point, at 268.19 feet; at a point on the southerly line of Alberta Place distant 20 feet easterly from the last named point, at 269.08 feet; at a point on the southerly line of Alberta Place distant 20 feet easterly from the last named point, at 269.68 feet at a point on the southerly line of Alberta Place distant 20 feet easterly from the last named point, at 270.04 feet; at a point on the southerly line of Alberta Place distant 20 feet easterly from the last named point, at 270.13 feet; at a point on the southerly line of Alberta Place distant 20 feet easterly from the last named point, at 269.86 feet; at a point on the southerly line of Alberta Place distant 110 feet easterly from the last named point, at 267.38 feet; at a point on the southerly line of Alberta Place distant 50 feet easterly from the last named point, at 266.91 feet; at a point on the southerly line of Alberta Place distant 50 feet easterly from the last named point, at 266.21 feet. At the intersection of the southerly line of Alberta Place with the westerly line of Hawk Street, establish the grade at 265.78 feet. Section 2. And the grades of said street between the points hereinbefore mentioned shall have a uniform ascent and descent; all of said grade elevations to be above the dat um line of levels as fixed by Ordinance No. 3950 of the Ordinances of said City. Section 3. This Ordinance shall take effect and be in force immediately upon its passage and approval. Passed and adopted by the Common Council of the City of San Diego, California, this 23rd day of May 1927, by the following vote, to-wit: AYES---Councilmen Bruschi, Dowell, Maire, McMullen and Seifert NOES---None ABSENT-None and signed in open session thereof by the President of said Common Council, this 23rd day of May 1927. HARRY C. CLARK President of the Common Council of the City of San Diego, California. I HEREBY CERTIFY that the foregoing ordinance was by a two-thirds vote of all the members of the said Common Council, present, put on its final passage at its first reading, this 23rd day of May 1927. ALLEN H. WRIGHT City Clerk of the City of San Diego, California, and Ex-Officio Clerk of the Common Council of the said City of San Diego By FRED W. SICK, Deputy (SEAL) I HEREBY APPROVE the foregoing ordinance this 23rd day of May 1927. (SEAL) ATTEST: HARRY C. CLARK Mayor of the City of San Diego, California. ALLEN H. WRIGHT City Clerk of the City of San Diego, California. By FRED W. SICK, Deputy. ORDINANCE NO. 11093 AN ORDINANCE APPROPRIATING THE SUM OF \$37.50 FROM ANY MONEYS ON MAND IN THE CITY TREASURY FROM 1925 TAXES, IN PAYMENT OF PREMIUMS ON BONDS ISSUED FOR THE OPEN-OF THE ALLEYS IN BLOCKS 15 and 22, BIRD ROCK ADDITION,

AND BLOCKS 14, 15, 16 and 17, BIRD ROCK CITY BY THE SEA, IN THE CITY OF SAN DIEGO, CALIFORNIA.

WHEREAS, pursuant to the directions of Resolution Ordering Work No. 34546, of the Common Council of The City of Sam Diego, bonds were issued for the Commissioners appointed for the opening and extending of the alleys in Blocks 15 and 22, Bird Rock Addition, and Blocks 14, 15, 16 and 17, Bird Rock City by the Sea; and WHEREAS, said opening proceeding has been abandoned, and there are claims against The City of San Diego in the amountof \$37.50 for premiums on the bonds for said Commissioners, NOW, THEREFORE,

BE IT ORDAINED By the Common Council of The City of San Diego, as follows:

Section 1. That the sum of twenty-five dollars (\$25.00) be, and the same is here by set aside and appropriated out of any moneys on hand in the City Treasury of said City from 1925 Taxes, for the purpose only and exclusively of paying Gilman A. Gist Agency for premiums on bonds of E. A. Sears and F. B. Thompson, Commissioners in the matter of opening and extending alleys in Blocks 15 and 22, Bird Rock Addition, and Blocks 14, 15, 16 and 17, Bird Rock City by the Sea, in The City of San Diego, California.

Section 2. That the sum of twelve and 50/100 dollars (\$12.50) be, and the same is hereby set aside and appropriated out of any moneys on hand in the City Treasury of said City from 125 Taxes, for the purpose only and exclusively of paying Herbert N. Neale for premium on bond of Hal. G. Hotchkiss, Commissioner in the matter of opening and extending alleys in Blocks 15 and 22, Bird Rock Addition, and Blocks 14, 15, 16 and 17, Bird Rock City by the Sea, in The City of San Diego, California.

Section 3. This ordinance shall take effect and be in force on the thirty-first day from and after its passage and approval.

AUDITOR'S CERTIFICATE. I HEREBY CERTIFY that the appropriation made, or indebted ness incurred, by reason of the provisions of the Charter of the City of San Diego, California.

Dated 5-23 1927

H. L. MOODY

Auditor of the City of San Diego, California.

Passed and adopted by the Common Council of the City of San Diego, California, this 23rd day of May 1927, by the following vote, to-wit: AYES---Councilmen Bruschi, Dowell, Maire, McMullen and Seifert NOES---None

ABSENT-None

and signed in open session thereof by the President of said Common Council, this 23rd day of May 1927.

HARRY C. CLARK President of the Common Council of the City of San Diego, California. I HEREBY CERTIFY that the foregoing ordinance was by a two-thirds vote of all the members of the said Common Council, present, put on its final passage at its first reading, this 23rd day of May 1927. ALLEN H. WRIGHT City Clerk of the City of San Diego, California, and Ex-Officio Clerk of the Common Council of the said City of San Diego (SEAL) By FRED W. SICK, Deputy I HEREBY APPROVE the foregoing ordinance this 23rd day of May 1927. (SEAL) ATTEST: HARRY C. CLARK ALLEN H. WRIGHT Mayor of the City of San Diego, California. City Clerk of the City of San Diego, California. By FRED W. SICK, Deputy. ORDINANCE NO. 11094 AN ORDINANCE APPROPRIATING THE SUM OF \$1400.00 FROM THE PURCHASE, STORE AND WAREHOUSE FUND FOR THE PURPOSE OF PURCHASING FORTY TONS OF SULPHATE OF ALUMINA BE IT ORDAINED By the Common Council of The City of San Diego, as follows: Section 1. That the sum of fourteen hundred dollars (\$1400.00), or so much thereof as may be necessary, be, and the same is hereby set aside and appropriated out of Item R-22, Purchase, Store and Warehouse Fund, as provided by Ordinance No. 10781, for the purpose only and exclusively of purchasing forty (40) tons of Sulphate of Alumina. Section 2. This ordinance shall take effect and be in force on the thirty-first day from and after its passage and approval. AUDITOR'S CERTIFICATE. I HEREBY CERTIFY that the appropriation made, or indebtedness incurred, by reason of the provisions of the annexed ordinance, can be made or incurred without the violation of any of the provisions of the Charter of the City of San Diego, California. Dated 5-23-1927 H. L. MOODY Auditor of the City of San Diego, California. Passed and adopted by the Common Council of the City of San Diego, California, this 23rd day of May 1927, by the following vote, to-wit: AYES---Councilmen Bruschi, Dowell, Maire McMullen and Seifert NOES---None ABSENT-None and signed in open session thereof by the President of said Common Council, this 23rd day of May 1927. HARRY C. CLARK President of the Common Council of the City of San Diego, California. I HEREBY CERTIFY that the foregoing ordinance was by a two-thirds vote of all the members of the said Common Council, present, put on its final passage at its first reading, this 23rd day of May 1927. ALLEN H. WRIGHT City Clerk of the City of San Diego, California, and Ex-Officio Clerk of the Common Council of the said City of San Diego. By FRED W. SICK, Deputy. (SEAL) AND M. ATTHEREBY APPROVE the foregoing ordinance this 23rd day of May 1927 (SEAL) ATTEST: HARRY C. CLARK Mayor of the City of San Diego, California. ALLEN H. WRIGHT City Clerk of the City of San Diego, California. By FRED W. SICK, Deputy. ORDINANCE NO. 1 1 0 9 5 AN ORDINANCE APPROPRIATING THE SUM OF \$7,180.00 FROM THE WATER DEPRECIATION FUND FOR THE PURPOSE OF REPLACING WATER MAINS OR SERVICES ON PORTIONS' OF ELM, GROVE, GEORG-

395

IA, BANCROFT AND LONG BRANCH STREETS AND LOGAN AVE-

NUE.

BE IT ORDAINED, By the Common Council of The City of San Diego, as follows: Section 1. That the sum of Two Thousand Four Hundred Eighty-five Dollars (\$2,485.00), much thereof as may be necessary, be, and the same is hereby set aside and appropriated out of the Water Depreciation Fund for the purpose of replacing depreciated water services on LOGAN AVENUE, between 26th and 32nd Streets. Section 2. That the sum of Two Hundred Forty Dollars (\$240.00), or so much thereof as may be necessary, be, and the same is hereby set aside and appropriated out of the Water Depreciation Fund for the purpose of replacing depreciated water services on ELM STREET, between 30th and Granada Streets. Section 3. That the sum of One Thousand Five Dollars (\$1005.00), or so much thereof as may be necessary, be, and the same is hereby set aside and appropriated out of the Water Depreciation Fund for the purpose of replacing depreciated water services on GROVE STREET, from A Street to Date Street. Section 4. That the sum of Three Hundred Twenty Dollars (\$320.00), or so much thereof as may be necessary, be, and the same is hereby set aside and appropriated out of the Water Depreciation Fund for the purpose of replacing depreciated water services on GEORGIA STREET, from Robinson Avenue to Myrtle Avenue. Section 5. That the sum of Four Hundred Dollars (\$400.00), or so much thereof as may be necessary, be, and the same is hereby set aside and appropriated out of the Water Depreciation Fund for the purpose of replacing depreciated water services on BANCROFT STREET, from Ivy to Kalmia Street. Section 6. That the sum of One Thousand One Hundred Eighty Dollars (\$1,180.00), or so much thereof as may be necessary, be, and the same is hereby set aside and appropriated out of the Water Depreciation Fund for the purpose of replacing depreciated water services on LONG BRANCH STREET, between Abbott Street and Venice Street. Section 7. That the sum of One Thousand Five Hundred Fifty Dollars (\$1550.00), or so much thereof as may be necessary, be, and the same is hereby set aside and appropriated out of the Water Depreciation Fund for the purpose of replacing depreciated water mains on LOGAN AVENUE, between 31st Street and 32nd Street.

Section 8. This ordinance shall take effect and be in force on the thirty-first day from and after its passage and approval.

AUDITOR'S CERTIFICATE. I HEREBY CERTIFY that the appropriation made, or indebtedness incurred, by reason of the provisions of the annexed ordinance, can be made or incurred without the violation of any of the provisions of the Charter of the City of San Diego, California.

H. L. MOODY Dated 5-23-1927 Auditor of the City of San Diego, California. Passed and adopted by the Common Council of the City of San Diego, California, this 23rd day of May 1927, by the following vote, to-wit: AYES---Councilmen Bruschi, Dowell, Maire, Mc^Mullen and Seifert NOES---None ABSENT-None and signed in open session thereof by the President of said Common Council, this 23rd day of May 1927. HARRY C. CLARK President of the Common Council of the City of San Diego, California. I HEREBY CERTIFY that the foregoing ordinance was by a two-thirds vote of all the members of the said Common Council, present, put on its final passage at its first reading, this 23rd day of May 1927. ALLEN H. WRIGHT City Clerk of the City of San Diego, California, and Ex-Officio Clerk of the Common Council of the said City of San Diego. (SEAL) By FRED W. SICK, Deputy. I HEREBY APPROVE the foregoing ordinance this 23rd day of May 1927. (SEAL) ATTEST: HARRY C. CLARK ALLEN H. WRIGHT Mayor of the City of San Diego, California. City Clerk of the City of San Diego, California. By FRED W. SICK, Deputy. ORDINANCE NO. 11096 AN ORDINANCE APPROPRIATING THE SUM OF \$5000.00 FROM THE RESERVE FUND OF THE CITY OF SAN DIEGO, FOR THE PURPOSE OF REPAIRING AND RESTORING THE SAN DIEGO ZOOLOGICAL EXHIBIT IN BALBOA PARK. WHEREAS, THE recent floods have seriously damaged the Zoological Exhibit in Balboa Park, in the City of San Diego, and rendered the same unfit and unsafe for the use of the public; and WHEREAS, unless the same is restored the health and safety of the visiting public will be jeopardized, and in order to make said exhibition available for public use it will be necessary to restore the damage done to said exhibition by the recent floods, NOW, THEREFORE, BE IT ORDAINED By the Common Council of The City of San Diego, as follows: Section 1. That the sum of five thousand dollars (\$5000.00) be, and the same is hereby set aside and appropriated out of the Reserve Fund of The City of San Diego, for the purpose only and exclusively of restoring the zoological exhibit in Balboa Park, in The City of San Diego, to a condition where it will be safe for public exhibition purposes. Said money so set aside and appropriated shall be used only and exclusively for the purpose of restoring the zoological exhibit to one of safety, so that the public may visit said exhibit without danger. Section 2. This is an ordinance for the immediate preservation of the public peace, health and safety, and one of urgency, and shall take effect and be in force from and after its passage and approval. AUDITOR'S CERTIFICATE. I Hereby Certify that the appropriation made, or indebted ness incurred, by reason of the provisions of the annexed ordinance, can be made or incurred without the violation of any of the provisions of the Charter of the City of San Diego, California. Dated May 23, 1927. H. L. MOODY Auditor of the City of San Diego, California. By C. K. STOUT, Chf. Deputy. Passed and adopted by the Common Council of the City of San Diego, California, this 23rd day of May, 1927, by the following vote, to-wit: AYES-Councilmen Bruschi, Dowell, Maire, McMullen and Seifert NOES-None ABSENT-None and signed in open session thereof by the President of said Common Council, this 23rd day of May, 1927. HARRY C. CLARK President of the Common Council of the City of San Diego, California. I HEREBY CERTIFY that the foregoing ordinance was by a two-thirds vote of all the members of the said Common Council, present, put on its final passage at its first reading, this 23rd day of May, 1927. ALLEN H. WRIGHT City Clerk of the City of San Diego, California, and Ex-Officio Clerk of the Common Council of the said City of San Diego. (SEAL) By FRED W. SICK Deputy. I HEREBY APPROVE the foregoing ordinance this 23rd day of May, 1927. HARRY C. CLARK Mayor of the City of San Diego, California. (SEAL) Attest: ALLEN H. WRIGHT City Clerk of the City of San Diego, California. By FRED W. SICK Deputy.

ORDINANCE NO. 11097

AN ORDINANCE APPROPRIATING THE SUM OF \$2200.00 FROM THE GENERAL FUND OF THE CITY OF SAN DIEGO, IN PAYMENT OF ALTERATIONS AND IMPROVEMENTS IN THE OFFICES OF THE CITY TREASURER AND TAX COLLECTOR AND CITY AUDITOR AND ASSESSOR OF THE CITY OF SAN DIEGO.

BE IT ORDAINED By the Common Council of the City of San Diego, as follows: Section 1. That the sum of twenty-two hundred dollars (\$2200.00), or so much thereof as may be necessary, be, and the same is hereby set aside and appropriated out of the General Fund of The City of San Diego, for the purpose only and exclusively of paying for alterations and improvements in the office of the City Tax Collector and Treasurer and

City Auditor and Assessor of The City of San Diego. Section 2. This ordinance shall take effect and be in force on the thirty-first day from and after its passage and approval. AUDITOR'S CERTIFICATE. I Hereby Certify that the appropriation made, or indebtedness incurred, by reason of the provisions of the annexed ordinance, can be made or incurred without the violation of any of the provisions of the Charter of the City of San Diego, California. Dated 5-23-1927. H. L. MOODY Auditor of the City of San Diego, California. Passed and adopted by the Common Council of the City of San Diego, California, this 23rd day of May, 1927, by the following vote, to-wit: AYES-Councilmen Bruschi, Dowell, Maire, McMullen and Seifert NOES-None ABSENT-None and signed in open session thereof by the President of said Common Council, this 23rd day of May, 1927. HARRY C. CLARK President of the Common Council of the City of San Diego, California. I HEREBY CERTIFY that the foregoing ordinance was by a two-thirds vote of all the members of the said Common Council, present, put on its final passage at its first reading, this 23rd day of May, 1927. ALLEN H. WRIGHT City Clerk of the City of San Diego, California, and Ex-Officip (SEAL) Clerk of the Common Council of the said City of San Diego. By FRED W. SICK Deputy. I HEREBY APPROVE the foregoing ordinance this 23rd day of May, 1927. HARRY C. CLARK (SEAL) ATTEST: Mayor of the City of San Diego, California. ALLEN H. WRIGHT City Clerk of the City of San Diego, California. By FRED W. SICK Deputy. ORDINANCE NO. 11098 AN ORDINANCE APPROPRIATING THE SUM OF \$1500.00 FROM THE SUTHERLAND DAM BOND FUND OF THE CITY OF SAN DIEGO, FOR THE PURPOSE OF PAYING THE FREIGHT ON A COMPRESSION MACHINE, AND IN PAYMENT OF LABOR AND MATERIAL FOR THE INSTALLATION OF SAID COMPRESSION MACHINE. BE IT ORDAINED By the Common Council of the City of San Diego, as follows: Section 1. That the sum of fifteen hundred dollars (\$1500.00), or so much thereof as may be necessary, be, and the same is hereby set aside and appropriated out of the Sutherland Dam Bond Fund of The City of San Diego, for the purpose only and exclusively of paying the freight on a 200,000 pound compression Olsen Testing machine, and also in payment of labor and material for the installation of said compression machine. Section 2. This ordinance shall take effect and be in force on the thirty-first day from and after its passage and approval. AUDITOR'S CERTIFICATE. I Hereby Certify that the appropriation made, or indebtedness incurred, by reason of the provisions of the annexed ordinance, can be made or incurred without the violation of any of the provisions of the Charter of the City of San Diego, California. Dated 5-23-1927. H. L. MOODY Auditor of the City of San Diego, California. Passed and adopted by the Common Council of the City of San Diego, California, this 23rd day of May, 1927, by the following vote, to-wit: AYES-Councilmen Bruschi, Dowell, Maire, McMullen and Seifert

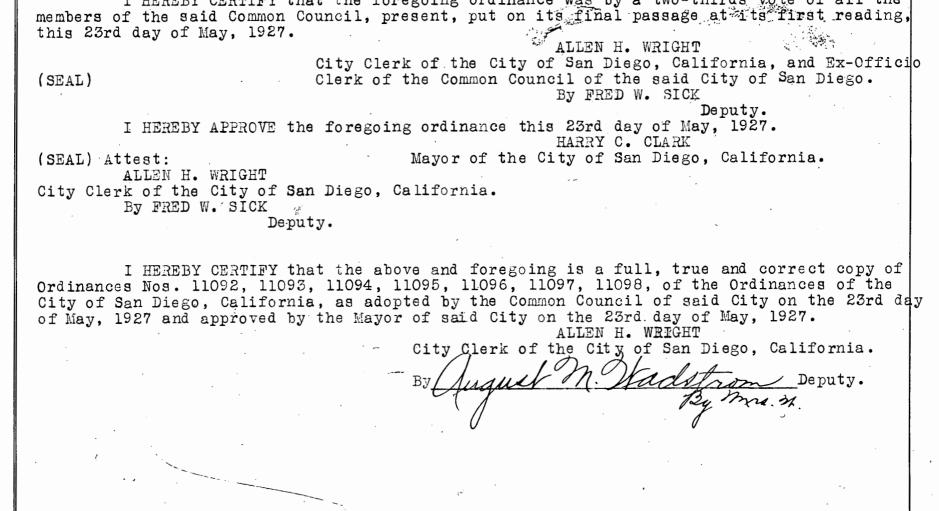
NOES-None ABSENT-None

and signed in open session thereof by the President of said Common Council, this 23rd day of May, 1927.

HARRY C. CLARK

397

President of the Common Council of the City of San Diego, California. I HEREBY CERTIFY that the foregoing ordinance was by a two-thirds vote of all the



398

ORDINANCE NO. 11099 AN ORDINANCE AUTHORIZING THE PURCHASE IN THE OPEN MARKET, WITHOUT ADVERTISING FOR BIDS, OF A LOT IN NORMAL HEIGHTS, FOR THE PURPOSE OF ERECTING A FIRE STATION THEREON, AND APPROPRIATING THE SUM OF \$2500.00 FROM THE FUNDS HERETOFORE APPROPRIATED BY ORDINANCE NO. 11063 IN PAYMENT THEREOF.

BE IT ORDAINED By the Common Council of the City of San Diego, as follows: Section 1. That the Superintendent of the Furchasing Department of the City of San Diego be, and he is hereby authorized and directed to purchase in the open market, without advertising for bids, a lot in Normal Heights, in The City of San Diego, for the purpose of erecting thereon a fire station.

Section 2. That the sum of twenty-five hundred dollars (\$2500.00), or so much thereof as may be necessary, be, and the same is hereby set aside and appropriated out of the funds heretofore appropriated and set aside by Ordinance No. 11063, for the purpose only and exclusively of purchasing a lot in Normal Heights.

Section 3. This ordinance shall take effect and be in force on the thirty-first day from and after its passage and approval.

AUDITOR'S CERTIFICATE. I Hereby Certify that the appropriation made, or indebtedness incurred, by reason of the provisions of the annexed ordinance, can be made or incurred without the violation of any of the provisions of the Charter of the City of San Diego, California. Dated May 23, 1927.

> H. L. MOODY Auditor of the City of San Diego, California. By C. K. STOUT,

Chf. Deputy.

Passed and adopted by the Common Council of the City of San Diego, California, this 23rd day of May, 1927, by the following vote, to-wit: AYES-Councilmen Bruschi, Dowell, Maire, McMullen and Seifert NOE SONone

ABSENT-None

(SEAL)

and signed in open session thereof by the President of said Common Council, this 23rd day of May, 1927.

HARRY C. CLARK

President of the Common Council of the City of San Diego, California. I HEREBY CERTIFY that the foregoing ordinance was by a two-thirds vote of all the members of the said Common Council, present, put on its final passage at its first reading, this 23rd day of May, 1927.

> ALLEN H. WRIGHT City Clerk of the City of San Diego, California, and Ex-Officio Clerk of the Common Council of the said City of San Diego. By FRED W. SICK

Deputy. I HEREBY APPROVE the foregoing ordinance this 25th day of May, 1927. HARRY C. CLARK (SEAL) Attest:

Mayor of the City of San Diego, California.

ALLEN H. WRIGHT City Clerk of the City of San Diego, California. By FRED W. SICK Deputy.

I HEREBY CERTIFY that the above and foregoing is a full, true and correct copy of Ordinance No. 11099 of the Ordinances of the City of San Diego, California, as adopted by the Common Council of said City on the 23rd day of May, 1927 and approved by the Mayor of said City on the 25th day of May, 1927.

ALLEN H. WRIGHT City Clerk of the City of San Diego, California. By <u>ugust M. Wadstrom</u> Deputy. By Mrs. H.

ORDINANCE NO. 11100 AN ORDINANCE APPROPRIATING THE SUM OF \$2000.00 FROM THE GENERAL FUND OF THE CITY OF SAN DIEGO, FOR THE PURPOSE OF PURCHASING AND INSTALLING TRAFFIC SIGNS, TRAFFIC BUTTONS, CROSS-WALK MARKERS, BOULEVARD STOP SIGNS AND TRAFFIC DIRECTION SUPPLIES.

BE IT ORDAINED By the Common Council of the City of San Diego, as follows: Section 1. That the sum of two-thousand dollars (\$2000.00), or so much thereof as may be necessary, be, and the same is hereby set aside and appropriated out of the General Jung-Fund of The City of San Diego, for the purpose only and exclusively of purchasing and installing traffic signs, traffic buttons, cross-walk markers, boulevard stop signs and traffic direction supplies, for The City of San Diego, California.

Section 2. This ordinance shall take effect and be in force on the thirty-first day from and after its passage and approval.

AUDITOR'S CERTIFICATE. I Hereby Certify that the appropriation made, or indebtedness incurred, by reason of the provisions of the annexed ordinance, can be made of incurred without the violation of any of the provisions of the Charter of the City of San Diego, California.

Dated 5-16-1927.

H. L. MOODY

Auditor of the City of San Diego, California. Passed and adopted by the Common Council of the City of San Diego, California, this 25th day of May, 1927, by the following vote, to-wit: AMES-Councilmen Bruschi, Dowell, Maire, McMullen and Seifert NOES-None

ABSENT-None

and signed in open session thereof by the President of said Common Council, this 25th day of May, 1927.

HARRY C. CLARK

President of the Common Council of the City of San Diego, California. I HEREBY CERTIFY that the foregoing ordinance was by a two-thirds vote of all the members of the said Common Council, present, put on its final passage at its first reading, this 25th day of May, 1927.

12.9

(SEAL)

ALLEN H. WRIGHT City Clerk of the City of San Diego, California, and Ex-Officio Clerk of the Common Council of the said City of San Diego. By FRED W. SICK

Deputy.

I HEREBY APPROVE the foregoing ordinance this 25th day of May, 1927. HARRY C. CLARK

(SEAL) Attest: ALLEN H. WRIGHT Mayor of the City of San Diego, California.

City Clerk of the City of San Diego, California. By FRED W. SICK

Deputy.

O R D I N A N C E NO. 11101

AN ORDINANCE APPROPRIATING THE SUM OF \$531.60 FROM THE GENERAL FUND OF THE CITY OF SAN DIEGO, IN PAYMENT OF FREIGHT ON ELGIN SWEEPER, PURCHASED FOR THE USE OF THE OPERATING DEPARTMENT OF SAID CITY.

BE IT ORDAINED By the Common Council of the City of San Diego, as follows: Section 1. That the sum of five hundred thirty-one and 60/100 dollars (\$531.60), or so much thereof as may be necessary, be, and the same is hereby set aside and appropriated out of the General Fund of The City of San Diego, for the purpose only and exclusively of paying the freight on an Elgin Sweeper heretofore purchased for the use of the Operating Department of said City.

Section 2. This ordinance shall take effect and be in force on the thirty-first day from and after its passage and approval.

AUDITOR'S CERTIFICATE. I HEREBY CERTIFY that the appropriation made, or indebtedness incurred, by reason of the provisions of the annexed ordinance, can be made or incurred without the violation of any of the provisions of the Charter of the City of San Diego, California.

Dated 5-16 1927

H. L. MOODY

Auditor of the City of San Diego, California. Passed and adopted by the Common Council of the City of San Diego, California, this 25th day of May 1927, by the following vote, to-wit: AYES --- Councilmen Bruschi, Dowell, Maire, McMullen and Seifert NOES---None

ABSENT-None

and signed in open session thereof by the President of said Common Council, this 25th day of May 1925.

HARRY C. CLARK

President of the Common Council of the City of San Diego, California.

I HEREBY CERTIFY that the foregoing ordinance was by a two-thirds vote of all the members of the said Common Council, present, put on its final passage at its first reading, this 25th day of May 1927.

ALLEN H. WRIGHT

City Clerk of the City of San Diego, California, and Ex-Officio Clerk of the Common Council of the said City of San Diego

(SEAL)

By FRED W. SICK, Deputy. I HEREBY APPROVE the foregoing ordinance this 25th day of May 1927.

HARRY C. CLARK Mayor of the City of San Diego, California.

(SEAL) ATTEST: ALLEN H. WRIGHT By FRED W. SICK, Deputy.

> ORDINANCE NO. 11102 AN ORDINANCE APPROPRIATING THE SUM OF \$43,000.00 FROM THE GENERAL FUND OF THE CITY OF SAN DIEGO, FOR THE PUR-CHASE AND INSTALLATION OF CERTAIN EQUIPMENT IN CONNEC-TION WITH THE WATER SYSTEM OF THE CITY OF SAN DIEGO ..

BE IT ORDAINED By the Common Council of The City of San Diego, as follows: Section 1. That the sum of fourteen thousand dollars (\$14,000.00), or so much thereof as may be necessary, be, and the same is hereby set aside and appropriated out of the General Fund of The City of San Diego, for the purpose only and exclusively of purchasing and installing a water tank north of the San Diego River, in connection with the water system of said City.

Section 2. That the sum of six thousand dollars (\$6000.00), or so much thereof as may be necessary, be, and the same is hereby set aside and appropriated out of the General Fund of The City of San Diego, for the purpose only and exclusively of paying for labor and material for the re-stratification of the filter units, for the purchase of filter sand, and for the purchase and installation of flow regulators for the Lower Otay Filter Plant.

Section 3. That the sum of five thousand, five hundred dollars (\$5,500.00), or so much thereof as may be necessary, be, and the same is hereby set aside and appropriated out of the General Fund of The City of San Diego, for the purpose only and exclusively of purechasing and installing chlorinators on the impounding and distributing systems of The City of San Diego, wherever the same are necessary.

Section 4. That the sum of three thousand dollars (\$3000.00), or so much thereof as may be necessary, be, and the same is hereby set aside and appropriated out of the General Fund of The City of San Diego, for the purpose only and exclusively of purchasing and installing a booster plant on Point Loma, in The City of San Diego, California.

Section 5. That the sum of three thousand dollars (\$3000.00), or so much thereof as may be necessary, be, and the same is hereby set aside and appropriated out of the General Fund of The City of San Diego, for the purpose only and exclusively of paying for labor and material for lowering the mater main in Churchward Street, in The City of San Diego, California.

Section 6. That the sum of one thousand, five hundred dollars (\$1,500.00), or so much thereof as may be necessary, be, and the same is hereby set aside and appropriated out of the General Fund of The City of San Diego, for the purpose only and exclusively of paying for labor and material for lowering the water main across 54th Street, in Chollas Valley.

Section 7. That the sum of ten thousand dollars (\$10,000.00), or so much thereof as may be necessary, be, and the same is hereby set aside and appropriated out of the General Fund of The City of San Diego, for the purpose only and exclusively of purchasing and installing a filter plant on the Murray Reservior pipe line in the northeastern portion of the City.

41 Section 8. This ordinance shall take effect and be in force on the thirtyfirst day from and after its passage and approval. AUDITOR'S CERTIFICATE. I Hereby Certify that the appropriation made, or indebtedness in curred, by reason of the provisions of the annexed ordinance, can be made or incurred without the violation of any of the provisions of the Charter of the City of San Diego, California. Dated 5-16-1927. H. L. MOODY Auditor of the City of San Diego, California. Passed and adopted by the Common Council of the City of San Diego, California, this 25th day of May, 1927, by the following vote, to-wit: AYES-Councilmen Bruschi, Dowell, Maire, McMullen and Seifert NOES-None ABSENT-None and signed in open session thereof by the President of said Common Council, this 25th day of May, 1927. HARRY C. CLARK President of the Common Council of the City of San Diego, California. I HEREBY CERTIFY that the foregoing ordinance was by a two-thirds vote of all the members of the said Common Council, present, put on its final passage at its first reading, this 25th day of May, 1927. ALLEN H. WRIGHT City Clerk of the City of San Diego, California, and Ex-Officio (SEAL) Clerk of the Common Council of the said City of San Diego. By FRED W. SICK Deputy. I HEREBY APPROVE the foregoing ordinance this 25th day of May, 1927. HARRY C. CLARK (SEAL) Attest: Mayor of the City of San Diego, California. ALLEN H. WRIGHT City Clerk of the City of San Diego, California. By FRED W. SICK Deputy. ORDINANCE NO. 11103 AN ORDINANCE APPROPRIATING THE SUM OF \$2,500.00 FROM THE OPERATING DEPARTMENT FUND OF THE CITY OF SAN DIEGO, FOR THE PURPOSE OF REPAIRING THE PAVED STREETS OF THE CITY OF SAN DIEGO. BE IT ORDAINED By the Common Council of the City of San Diego, as follows: Section 1. That the sum of two thousand, five hundred dollars (\$2,500.00), or so much thereof as may be necessary, be, and the same is hereby set aside and appropriated out of Item P-34, Operating Department Fund of The City of San Diego, for the purpose only and exclusively of repairing the paved streets of said City. Section 2. This ordinance shall take effect and be in force on the thirty-first day from and after its passage and approval. AUDITOR'S CERTIFICATE. I Hereby Certify that the appropriation made, or indebtedness incurred, by reason of the provisions of the annexed ordinance, can be made or incurred without the violation of any of the provisions of the Charter of the City of San Diego, California. Dated 5-16-1927. H. L. MOODY Auditor of the City of San Diego, California. Passed and adopted by the Common Council of the City of San Diego, California, this 25th day of May, 1927, by the following vote, to-wit: AYES-Councilmen Bruschi, Dowell, Maire, McMullen and Seifert NOES-None ABSENT-None and signed in open session thereof by the Fresident of said Common Council, this 25th day of May, 1927. HARRY CL CLARK President of the Common Council of the City of San Diego, California. I HEREBY CERTIFY that the foregoing ordinance was by a two-thirds vote of all the members of the said Common Council, present, put on its final passage at its first reading, this 25th day of May, 1927. ALLEN H. WRIGHT City Clerk of the City of San Diego, California, and Ex-Offi Clerk of the Common Council of the said City of San Diego.

(SEAL)

By FRED W. SICK

Deputy I HEREBY APPROVE the foregoing ordinance this 25th day of May, 1927. HARRY C. CLARK

Mayor of the City of San Diego, California

(SEAL) Attest:

ALLEN H. WRIGHT City Clerk of the City of San Diego, California. By FRED W. SICK

Deputy.

I HEREBY CERTIFY that the above and foregoing is a full, true and correct copy of Ordinance No. 11100, 11101, 11102, 11103, of the Ordinances of the City of San Diego, California, as adopted by the Common Council of said City on the 25th day of May, 1927 and approved by the Mayor of said City on the 25th day of May, 1927.

ALLEN H. WRIGHT City Clerk of the City_of San Diego, California.