CSOUTIONS OF CONTRACT MISCELLANEOUS 7682 Aldrich J. F. pool Lale Front St Lewis to Dickenson 7670 7683 Albert & fruit and vegetables Tenelow " Rosecrano to 92198. 7729 54 7694 ableson a. free license alley bet Grim +3/et server 7749 54 7695 Cuction 750-5th St, ext 30 days time Utah St 77*51.* 76 7696 Anderson & Maccipinesig V. Com Durlingame Rules 7788 7718 11 W.C. runner 92 5th St. a to I. pave 7822 92 777 Urmow Flo punit install tank S 1 26th 30 17823 grade 93 7782 Ament le Bauth " 29th, M to Woolman " 7829 126 7981 Chmow FW 6th " B " Parke 17874 pave 147 7982 anna Rebaka Lodge, aance lieense Clameda, Juy & Henry 7926 grado 169 7983 Ainsley D. L. fruit + veg. 1 /7उ 28th St Unio to Park pave 7993 180 18065 W. J & S J Ry auth build sewer Groadway 6 +6th, Light 7996 206 Annexation Election, declare result 182 4th St, " to 6 7998 185 1806 Anderson N. J. pass claim Park Blod Unio to El Cajon Pave. 18009 185 208 Asley la L pool hall 18012 Bermuda, bet & Barbara + De Foe, Grade 18069 armour FW. install 2 tanks auch First St Lawel, north Sewer 18018 8070 Udams D. T. appt Finance Com Montecito, + Jackdaw Sto 1.8027 1.91 283 7 - 835- 3rd, auth Dale St Palm to Nutmeg grade. 18033 192 18215 Clustin R. E. leave absence Hawthorn St. Fem to 3127 " 8041 284 18216 a.J. + S. F. Ry build driveway on Bawy 214 18076 Bancioft St Lincoln to Doundary " 2155 8217 Auditing Co regund Pevillis \$1000 233 Calif Henry & Tituo Sto grade 8253 Cluction at 726 H St. Dw. Mc Lain 4th St B to Broadway Light 8105 302 18254 USSSSSOV employ 3 men mak 1915 233 Kansas St Tincoln to Elbajon grade 8107 235 Kay St Dwight " Upas " 8.119 237 305 18256 Adler Rauto stand Glenwood Drive server 81222 2.69 18355 USKLUS Mrs M. free lunch stand Dewer in Fray Atolte-8170 270 362 Onderson lo. O. promoted in Fire Dep Alley bet Town & Illinous 18175 274 8357 Albert Joseph fruit and veg. Shis, Hawk, Horton walnut + 8201 837 Advance Const Co, auth contract Land 369 274 275 293 Administration Blag a/B const 8240 307 uction 639-6th Ston Lain grade 8261 307 745-7th St. W Snelling Lola 18262 319 Miscellaneous U auth Dept Finance 18291 APPROPRIATING MONEY luto blub place signs to Expo auth 372 \$437, 62, pay work 32nd Sp. armount. W. install storage tank 78/8 Underson &Mexp stand 8376 382 Alingren Lauth go to Pholinix Thery-Fuller Childrens anter Inc. 8414

ALLEYS AND STREETS ALLEYS AND STREETS 310 7678 Mly Bh. 68 Univ Ato R/I close USt 129th, engrage to Dito grade 8272 7680 Adams ave portion ⊌ ⁄ હ Orizona Stap plat of " " sewer 17694 Alley Blks 139- 149. 152 math eng Flans. alley bet Grim + 3/2+ a/6 8-281 ariyona St. albajon to Monioe R/2 " 4 bet 32nd + Bancroft app plat a/D 8289 32/ 1. Blk 18 La Jolla Park R/I close ally Blk 11 Brookold " grade *3* ≥ ≥ " I Loma Jande " " 11 11 33 11 11 11 11 8302 7740 WSt RIJChg grade مي ويدو Clabama St, ext time to a Nelson! alley Bly 68 Uno Hts, engl/D close 7757 brich St et al, ext time Floggins 833 Whoth St R / Slight O.B. Clameda Place et al QW. grade 8354 7787 (My but Herman + 30 thete A/6 sewer alsh Stext time m & goodbody 361 ". Loroa " Illinois 1 " ally B 4 Florence THE aa OW 8356 374 Chich, etc eng deag a/Dande " Bet grim 13/st, eng diag a/20 8391 11 " appe " " " " app 1- " 18392 392 alabama St. time hear appeal excavation in 1942 Urizona St a/6 Dewer 18421 396 ash St, pass claim goodbody for 795/ Compudia, auth P/O grade 8424 Clabama St. ext time O. Nelson alley bet Del Mar & Och and ext main Mabama St, sustain appeal a/D Clameaa et al a/6 grade atlantic St, a. T. V.S. Fe Ry build sewer about Stext time 8/6-2 mis Orizona " El Cajon to Monrol, sewer OW 18087 File disclaimer-U. Trust Co vs City 18088 Report re part of PL. 129 & 104 alley but Lowat Illinois " Herman & 32nd & Frary Hts. 11 18089 Prepare Lease from Cuy amaca Water Co 7931 179 18134 " Notice I/B supplies Bonita Pipe ine Unpudia + Chestmit R/I cha grade 7996 270 Wrista " "engeleo " " 8144 Appeal case re liquor License 7 green 18178 alley Blh 19 Ia Jolla Px eng A/D Close 18140 Suit quiet title Q.W. thru P. L. 104 + 129 8221 8141 Make agreement dismiss City 8209 as defindent in suit before Ry 11. B Wallace Ats. P. O. grade 8228 289 8229 289 289 8228 291 alley but Bancropt + 32 8234 " Kalmia + Laurel " 8235 299 ash-44 & Beech, accept work 8251 308 aliso Steng U/D. close 18268

AUDITOR AUDITOR Various licenses July 1-1767017670 Liquor License S. D. Wholesale lo Sept 30th 1914 8-1914/7729 Various 1829 17759 Liquor License Lacks & blander F. Lawton 372 July 15, 1914 17765 11 Clancy & Grovost Circus Barnum Bailing Various Licenses aug 3-1914 Revoke License & R Carter Pool Last 7954 161 Various " Clug 10-1914/17961 Liquor License CA Kinney. 17969 Various " Aug 17-1914 8102 Paul Leone Class B. A.M. Palyien Whole sale Various Licenses Syp 8th, 1914 " S.D. athletic Club. Sparring 8123 " Savoy athletic Club. 8125 238 Liquor. " K. Isogaya. 8126 238 Ocean Bay Beach Co, susp 18127 Various Licenses Sept 18/51 269 1914 18170 Looks + Waiters, Social, C Various Lieuses Sep 8201 287 1914 18218 18219

: Q/I to Close 311 13 acon St. eng diag a/D for drains Drookes are Richmond to Px Blod. *'8273* 362 7696 Bancroft St. Rea Q/6 grade Surlingame W/L to Rewer in 1835 368 Brooker ave auth 7/0 grade Bond St, La Jolla Blu + Hornblena St, auth 17697 Broadway, S. L. E. Py const spin track 837 Bush " It time &/6 to Jen & Jo Beech St. ext time MD Goodbody 1778 Sdiving y M Pup Club Lang banner Bermuda ave Ow 7800 Broadway et al, I/B light St, time Lear protects " 7870 126 Bermuda ext water main 7875 ESt. ext time 8/6 to Jorreo Ino Co 17.879 Bacon St. ext time & D. G. C. to put 17.885 Buch " " water main auch Bacon " app diag a/D drams 4 let water main 7927 156 B St pass claim balloach for fill 7950 Beech St " Goodbody "excavation 7951 Sirch " auth ext water mais 7953 163 Bermuda St. " " " " 7968 194 Broadway, eng descp Land to extend 8050 Bancroft St Old- to grade 205 Broadway, et al a/6 " light 18065 Blomuda avenue a/6 to grade 1806.8 Broadway, Santa Fe build driveway on 18076 Bush St. S/C bet Goldfind Y F. Place 18077 Brookes are, eng all tonarrow 8086 233 BS+ arain, a. I. + S. F. Ry connect to 8107 " " Conduit, ext time Trounce & Storcker Bush St, time hear report com 8113 235 BS+ Conduit pass clair 245 Durlingame, engdiag a/D sewer in 8153 269 Broadway + 6th, auch Freez sellwalnuts 8172 284 Bancroft St. Lincoln to Boundary a/6 Buch ash + 4th accept work 18251 306 Broadway, Gas bo trim trees 18257

29 & Katsworth Bls. Ing plans curb. capistrano St, eng y ag & al/ Dgrade 770 35 Catalina Blod, discp land open Ladifornia St. Henry to Titus grade Curlew St app plat a/D. Connecticut " lug displand to oper Cypresoave aw. ch q grade Columbia St " " " Cypies are " Close 7809 Lauby St QW " LeSt et al I/B light Canon It. R/I to light Loatalina " " " " Chatsworth Blod " " Eurtio St call on eng diag a/D 11 1 app 1 " 7948 bedar Stengding a/Dquile 7979 Miscellaneoux " " app plat " " 337 Carleton Stept time to grade 7992 Contract C. Huffman Tire Station 8315 184 bortes R. Pool Lale 339 Capistrano" eng estab " 8326 340 California Stetal, QlO " 305 Leon F. appt in Fire Dyt 8065 Cemetery, Finance buy pipe for 6 St et al " light 8338 Chestrut + ampudia Q19 chg grade 18134 Clerk accept check Par Tel Co Blast 8342 18/35 " readvertise bias grade Redwood 243 18/39 boronado Beach les auth Contract Copley ave, eng yag + a/D to grade 365 " " discp " " " 8360 372 Chestnut & arista engeles cha " 8/44 Comfort Sta accept & pass claim 18375 247 blayburg + Patterson auts stand 248 1 " Columbia St. Olive & Redwood Ydgrd/D" 372 18/6/ bosby J. K 8376 Gurlew St. Robinson ave Q 19 grade 18/66 Cook I 6 n Second Land goods 3<u>73</u> Contract Donaldson & Laul pipe Center St ext time S/ 8377 374 California Stetal a/6 grade JA Murray & Ed Fletcher 8386 378 Chestnut " " " eng plat a, 8397 379 8400 380 bollege " Ole chg grade ComfortStackept & pass Clar 8308 8405 382 8317 Chief Fire Dept go to Phoeni Carleton St. eng a/D 18320 18361 374 " ext main auth .8385 37⊄ Calhoun " " 8385 396 Chestnut auth 0/0 grade 397 le St +5th, La SD-Bay pave 18425

MISCELLANEOUS MISCELLANEOUS 156 7672 Clerk re-advertise lieds grade & St. Champlain of J. spec police 1949 7672 Callback J. L. pass claim fill in 7950 Coop. L. G. Clerk advivater bonas for sale 17703 Carter JR revoke pool hall license 77.08 Colerk record R/W's water pipe line 11 11 Harbor 11 11 11 17709 Contract, J. W. Imp. Co, clear P. L 1340 La awick W. auth blast 7959 160 " Riverside Portland Coment Co, re Clark F.J. auto stand 7960 162 772 9 Colerk record dud & 6 mt water les Carl + Williams can ay wheel 7962 163 7739 Carpenter a appt Deputy City Clin Champlain repoke spec police 7967 163 7739 Clerk Loity app " " Contract, auth with Sterne Biso for 7967 7744 Leressel Edw. refund 81.00 7972 16≪ 77 47 Gortract D. I. Bissell, conduit blerk aav Harbor bonds for sale auch 7974 164 1775/Conduit " Contract Lowles to J. auth auction 750-5th St 7.974 165 776 o Contract So W Foundries o pumps etc Campbell Clo free license 7975 182 7765 Chollas & Encanto Amexation election Gross & M Glothlin shooting gallery 7998 187 7768 Contract Standard I Was, Jumps etc. Conduit, Finance adv bido, Water 8014 188 7760 lohew. J. L. dismiss fr. Police Dep. Contract eta Riverside Portland Oment Co 8022 189 7770 Contract I hvin 30 T Barley Comfort Station, 30 days ext time. 8026 191 7780 Chapman S. a. junk collector 192 Civil cervice, council en dorse #5/39 7783 Congamaca Water Co. askert time buy Clerk readvertise bids pave 28" 8042 154 7784 Contract with Fay Water System on Cien book, mo a runnero License 8048 17795 " " M. Laws, re comfort station.
92 Comfort Station," contract care of "
92 214 Luyamaca Water Co furnsh prop sell system 8073 214 Collins E. auto stand 8073 230 Caly J. V. Co. transfer stand 7822 Citizens advisory Com appointed 8098 232 7.859 Colemento & B. detective agency Lelerk readvertise bias pave Park Blod 8103 235 17876 Complication election officers etc. 126 Pipe Bonita Pipe Line 17877 Contract Llewellyn Iron Coke auth 126 Calif Teague Mapo auth meade go 8115 235 " anth St supt & Buk" 8116 237 7877 Crescent Boat Co, runner 128 17889 Contract Chas Huffman Fire House 133 Spreckels Bros Com Co 17900 Cement, rescend acceptance bia of Clerk " " attend 81222 Clancy & Grovost liquor license 8/31 245 8148 Crane H.E. pool hall 7900 books + Waiters Social Club lieuxe 877 271 1790 Contract SDG le Plas settling reservoir 18181 274 Cimil M. fruit + veg 7900 brow & Jappet splice police and 8200 274 Contract haul mce material adv Const Co Circus, Close Sampson St for 18203 275 18204 brown Dental_Co, adv on sto 275 Carmell F L. promoted in Fire Dep. 18205 280 7922 blenk aar bias grade 28th St. Graberee J.D. 8212 281 18213 287 7.925 Council auth lease Thomas Shea Loloredo River, re control to protect 8220 306 7929 Coarse W. G. dismiss from Police Dy 1.8258 307 bonguss." " " 7929 Cheng Lum fruit and veg. 8264 316 7932 besoprols empty into severs Cayamaca Water Co atty pry are 8278 320 7937 Clauder Tacko liquor license Callas C. fruit & veg. 8299 337 7945 Lity Clerk, auth invite League bal Map Loily Pound, place under Humane Soc 18314

					_
h.	STREETS	,	STREETS		
	Dove St. overrule protest open	17665 2			
	Douglas " Eagle to Goldfinch-8/C.	17671		,	· · · · · · · · · · ·
	Dale Stap plat a/Don	17681			
***	" " Calm to Nutmey - Q1/I grade	17735			And the second s
	Douglas St, eng yag ta/w "	17758			
	Delivare" " eleo estar "	17791	· ·		
	Del Mar ave R/I to light	17855			
	Dove St Ow to open	17861			
	Davis " auth P I grade	17868 12C			
	Delta " " ext water main	17875	. 	· · · · · · · · · · · · · · · · · · ·	a dina a companiente de la cidad della companiente de la companiente del companiente de la companiente del companiente de la companiente del companiente
	Degger St. " "	157 17953 185			•
	Douglas St. " time S/L.	18007		and a source as as	and the second s
	Denver & t " water mainguado	191 18034 199			
	Dale " Talm to Nutmeg ow	18058			anda e ne guardelescendo e de nobre qui de de respondado e mento debito de pr
	Douglas " R/I close portion	236			
	Dale St P/O auth grade	278			Andrew and the state of the sta
	- 1	282 18214 289			The second secon
		18230	<i>2</i> · · · · · · · · · · · · · · · · · · ·		
	" " Jelat " "	18231			
١	Del monte ave Ow. Chy "	298 18250			
	Dove St, sepeal res Dopen	334 18311		- -	
		mbar		,	~
		ANGELERA IND			
		-			
		Comments as a series of the			
		a nacesaria a persona i a		Marine Care and Care Care	
				white or a complete section of	
				i tymu pompo ii i	and the first to the control of the
				de magni person i dente disease son	" All the second of the supplied of the second of the sec
					,
*· 10	or and a substitution for the committee of the committee	and the second s		-	
		a makan yang menanggan seb			
		eva essentito estre ista		Meridian agrees constructed	
		N x Messeeners			
			المرابع	· · · · · · · · · · · · · · · · · · ·	
		_ .			* ·* · · · · · · · · · · · · · · · · ·
		 · -		·	

	MISCELLANEOUS	,	MISCELLANEOUS	
· 	Dynes J. free soldiers lichnee.	 7670 2		
	Dietzel Chao. appt special Jolice.	17672		
	Doage R.V. " " "	17672		
	" " relieve" ? "	17.739		
	Dietzel & " "	52		
	Dloine J. Finstall tank	93		
	Derrick scow sell at auction	127		
	Diffenbaugh WR appt Fire Dept	17922		•
	Dance license Anna Rebaka Loage	147		
	Dowden Hoarry banner on Sto	17936		
	Durrett E. L. free licence	17937		
	10 011	1.7962	•	- :-
	Dulyura Conquit a do bias cement	17997	<u> </u>	
	Davis S. erect tent at Union + E.	180,75		
	DePaul J. Beng repair Blag	244		
	Dance Hall, Eagles Hall, free	269	and the second s	
	Dodson W. J. Free license.	18170		
	Dubinsky L. Junk Collector	18264		
	Dornberger Enna Lunch stand.	307 18264		,
	Detura nauth refuna to	308		
	Damien a auto stana	339 18326		
	Dunbar J. skating Rink	339 18326		
	Diekinson Q. E. exp stand	372		
· .	Donaldson J. contract have kipe	373 18377		
			<u></u>	
		. ,		
Market a company of the company of				
			`	·-
	· · · · · · · · · · · · · · · · · · ·			
Lacobiana amarica e, et e			The second secon	apovi popri i doreni

ENGINEER 6th St, check protect on paving 17667 Drookes ave, a/Dto narrows 8080 234 7669 3MSt, B to Howthom Sto, plano pave Robinson are " S/ Eon. 8114 242 Long Branch ave, plans to grade 7673 bopley ave, ydg & a/D grade 8/35 242 7674 Lincoln ave 11 11. Cacon St, diag a/D for drains 8/36 7675 Vista Place " " " Prospect " plans to pave 8/37 " " discp a/D to 1

Myrtle ", Oark Blo to Vermond y dg t 7677 Copley Ave " 7678 Alley Bly 19 La Jolla Of Glove aps ast \$29th grade-Long Branch are " 7679 1 11 33 " close - " 28 1 17704 Lineoln ave enga/D grade 244 15th St, plans pave, N to Broadway 7705 Kline St " W/D to close Chatsworth Blod plans to curb 7706 Wrista & Chestnut eles Chy grade Walnut ave. 7707 Repair Bldg at 4th Juniper Mendota St et al yag + a/D grade 7707 Zurlingame, dia q al/D server in Capistrano " " 8150 17707 Riehmond St " " grade 17707 Columbia " Zagt " Wawona Drive 18/60 Oliphant St. 7707 ". " plat " " 18161 272 Catalina Blod aispland open. 17720 Redwood "28th to Dall, diag a/D" 17728 Willow 1 " " 272 JSt, a/Dto open 8191 H. St. plans grade from 36th last 8193 272 alley B 68, Unio Hts a/D close Douglas St Zag + " grade Connecticut " land to open, aiscp 7760 Survey Mt View Park auth 18195 Kite St, eng discp land to ope 7847 Mc Kinly, Thom & Franklin a/D close 18196 289 State St, Reynard Way & Goldfinch, 7848 Vrista, ampudia etc plat " grade 18228 289 Voltaire St. england to open. " ydg " 8229 289 " plano + Spec, grade 1789/ Lraper St. plat " U/D open N St, 16th to 32nd plans Spee grade 29/ alley bet Grim + 3/ ot diag a/L 7917 Alley bet 3/st + Bancioft Front St. a./D. to grade grade " " Ydy", Lewis to Dickenson " " Laurel + Kalmia " 18236 17947 Lawrence St, " close Curtis St, call ong Eng B/D dia q 18242 18243 " grade 18244 293 18000 Kalmia Street " " 18245 Broadway desipland to open 1805 Ninsley St. Penn We diag W/D to grade 18265 308 El Cajon ave." ..." 18052 14th Stato 6 plans to pave. 18266 308 5th St. a to Lawrel a/D light 8081 " " eng plat M/D" 18267 216 18082 Aliso St. 11 308 Silverado St Yag + 18268 317 8084 1 St diag ab server 317 " ^ " plans 8085 Alley Blks 139-149-152 plans server 8281

MISCELLANEOUS 7773. Engelietsen & app money pay for 91 6 St, Ow. grade bet 26th +27th 78/8. 97 1 11 ext water main 7785 Clet Equipment Co refund 300 7850 123 7802 East Lynhurst auth 0/0 grade ste Essex Stauth P/O plant trees 7869 1792/ Cl Monte Pumping Plant, auth frelim E St, auth King Jeorge Hote familique 7944 157 7949 Engelretsen Jext time on Willow St " reject bids and re-advertise 7957 7953 Easements, accept for water pipe line Ebers St. ext water main 795-8 18015 Election, annex En Cants & Chollas El bajon ave ext time grade 1805/ Encants & Chollas " election " 1 " englaing a/d " 7998 2/3 18052 Edendale, adopt map of 11 11 11 арр. 11 11 11 E Sts. and Union outh tent at cor. 18075 Clection Ba Freeholders, complication 18115 " " auch cenk roado for bids " 18213 England H.W. Jool Lall 8151 18232 Clection Freeholders, declare result of 267 Eads I engydg + U/D grade 269 8233 Eagles Hall, free dance license n n u plat " " 294 8248 Elingo Miss Fal est time S/6 30th St Exchange Olaw Q/I chg " 18/82 18282 Elles HAV, express license 18th St. and discpland to open 18290 Elles A.W. free " 307 El Lajon ave time hear appeal 18264 18305 Evans F. appt in Fire Digt Edgmont It Ow grade El Cajon ave overrule appeal a/D. 18365 Elect Equip to auth rejuna 8330 EST U/6 grade 18423 Eller Louis free lieense 8376 378 El Paso Furniture lo 2nd hand business

	FINANCE		MISCELLANEOUS		
	Passi Claim Hollan a Const los \$2010, 25	17711	7 6	30 177/3	
	Pass Claim Hollana Const Co \$20,10,75	55	In all you are and him	૩6	
			Farrell W. G. runners license	17729	
	Uds bids conduit on water system wells	1 /0	Frank Jio B. relieve as spec police.	7739	
	1 " equipment lift water in M.V.	17799. 78	fletcher, fur prop sell water system	17795 92	·
	" " settling Reservoir " " "	17800	Frieze H fruit + vegetables	17822	
	Pass Clarm Trounce + Stoecker	<i> </i> -	Frey Le appt sple police	17839	
	" " Mayor 854.20	'	Franchise, accipt bid Bay shoe Ry Co	109 17857	
		7 %	Ferreira al, auto stand	133 17900	
	Udv Bids Water System on kier dreager Auth take up matter spare parts of	94		133	- I sept date the second of the second
-		6 /	Fosaike J. E. fruit and veg	146	errar maarin ir samar makamadasakinih samaari
	Sell fatial wagon + Horses at auction			11922	
	" Finish & scow at auction		Fish Det, receive reward	17924 147	
	Adv bids repare what	17895	Tosdike NE fruit and veg	17926	
	Rand Lase, remit payments.	17.898	Tire Station and bido to Ocean Beach	17938	
	Holland Const Co, pass claim		Ferrari a. R/W water pipe line	17958 163	
				17965 185	
	Holland Const " " \$410,46	149	Flanges railes, passclaim for cut-	185	
	adv bids Fire Station 600. Beach			18009 186 18013	•
			Fire Engine, loan to S. Monica	188	
	Callback JW pass claim fill in 13.84 Goodbody, m D. "excavation ash	156	Juner 11 wo c so framewy see	18024	·····
	0//			18027	
			tire Deptinstall tank 54 Palm Gier	18039	or to the consequence of the confidence of confidence of the confi
	Udv bids 2664-10"Water zipe	17986	Jaya & contract water system on	18099	er i den er en der men general er er en der er e
	" " pipe etc Bonita Pipe Line	17995	Federated Trades parade labor day	18074	n and the second case of the part of the contract second
	" " Cement Dulzura Conduit	0	Finance Com adopt report	18097	
			Freeholders Election efficiency compensation	18115	
	Pass claim Holland Const Co. 6th St.	18023	Farmers Fruitana Produce Co, fruit + veg	181222	
	leomnittee, appointed		Fire house Q Beach contract for auch		
	Adv. Bids Land supplies to dam site		R . A	18131 267 18169	
·			Treeholder Election result declared	269	
	•		Freez of A sell walnuts anth	270	
			Fire Depts, various promotions	18175 334	
	" " 5000 " Water Dep.	18035	Fletcher Ed aismiss suit Ry Com.	334 18310 337	La Careta magasan pagasan dina Careta A
	Committee, adopt report	18097	Tere Station OB auch - 6 Huffman	183/5	ate o velati talama ita ilik ilik baybi alipungan disentah pela
	I/B haul 30" water pipe	1.01.4.1.	" " off. various promotions.	18328	
	Lounce & Stoecker pass claim	18120	Fay L 6 accept Water system on Prin	341	
	N. A. Dredg, Co " 15621,04	18129	Fay L 6 accept water system on Pries Frang Ats, Q/S server	304 18355 367	na.
	U/B. pave Torrey Pines Road	18147	Filtration Plant Finance Dep app.	18368	n ganda i rindan e e e e e de a parece e
	" 5000 Bblo Cement t. etc	1 7 7 7	Ilume Water Dept buy 3000'	367 18369	in a series of the series of t
	_	1 0 1 1	Eletcher Ed & Munay & auth Cont.	374 18386	-
	" material Bonita Pipe Line near La mesa etc " 24" pipe connect Cuyamaca system			374	
		293	Float map Finance (C/B)	378	n nyamana sa sakan na an ada
	" Administration Blag Harbor.	293	Frisby JB auto stand	382	graditi in a tara anta an again a an a
	" Vault transformers Light "		Fire Chief auth go to Phoenix	18414	
	Trounce + Stolcker, pass claim.	18259			
	authhold auction sale	18291			.,
	a/B pave Torrey Pines, proceed SEE PAGE, -Z-	18299			
	UNA 1710L	ı			

STREETS 306 7682 Front St, auth Gas Cotrim trees. Front St a/LLewis to Dickenson 8257 308 7683 14th St a to b, eng plano to pave Lenelow " " Rosecians to PL 198 82.66 308 5th St a to A R / I to light 8267 7700 5th " a L " app flat" " " 308 4th B to Bdwy, adopt Eng rept 8270 309 1 1 11 " UW light 17700 7 " Close partion of 8271 3/7 7709 First" eng diag a/D sewer 15th " M " " eng plans to pave 7718 11 11 app 11 11 5th Sta/le to pave a to L. 77215th St RII light bet a and Laurel 36 ISt eng a/D to open 7726/5th St 1 chq grade also a St. 1st " overrule protest on server 7751 4th " app plat a/D 5th , 750, auction 30 days longeranth 8319 7754 Franklin Ave E. Lynhuist R (I close It Stockton Drive app plat a/D. 35% 1776/ Frary Ato a/b server in " repeal paving A/I. 8355 376 7815 4th St- P/ I pave B to loy. 4th St. Broadway to EN/Blight 183.96 386 7834 15th " " " n to Broadway I " ext time & Hyde Court C. 396 7846 It Stockton Drive auth 610 grade 15th Stapp plat a/D pave 8424 397 7867 & St I at S.D. B Ry pane " " OW Chy grade 8425 17.8695th "+ F+ 6. " 397 Franklin ave outh 0/0 grade 8425 399 7878" "Light at to A appe a/D 4th St. auth Williams remove trees 399° 5th St. Order wires underground I lot 8428 347 pt, Ow sever 79/1 Felton St. Q/I crose portion 8349 5th "lower 12" water main Front St Lewis & Dickenson lag 1/2 grade " " eng ydg + " " " " Opp Plat al D ItStochton Drive Q/I to pave 7994 Florida St, 6 L. Hyde Const Co Blast 4th bet Broadway + & a/6 Light 8066 210 1st St. a/le for sewer - S. Kulis-80.69 Front St. P/O grade at private contract 8071 229 Florida St ext time Hyde Const 18149 It Stockton St time he ar protest pave 18158 266 5th St time Lear protests light at 18168 " " a to L diag a/D pave callon engl 8194 273 Franklin St. lng " close. 8196 289 It Stockton Dr. ing plat a/D grade 18228 289 8229 overrule protest pave 18237 292 crepeal Q/J " 8238 4th, ash Buch, accept work 8251 301 " B to Bdwy. a 16 Light 18253 360 " St gas les trim trees 8257

Glenwood Drive, repeal R/I sewer " R/J. for 7685 Granada ave, Date to Elm S/6- 7/4 Juy St. ext. water main. 1 1 et al QW grade Jeorgia St, auth P/O plant trees olden Gate Drive Oil Toldfinch It ling Tfdg & W/D 7848 frana ave Ow chy grade 7863 122 Greenwood Stauth P/O grade 17.868 Juy Stauth ext water mains franada." Juy et al, a/6 grade 17982 Toldfinch St, appl plat a/D grade 18083 <u> 22 1</u> Glenwood Drive, Old. Dewer 8090 252 Goldfiner Stetal P/I grade Joethe St. eng dia g al/ Ling Glenwood Drive a/6 Server in 317 Joethe Steng a/D grade 11 11 Opp 11 17. 319 Chand are " pave-18288 florgia St Bridge, pass Claim Hale Henwood Drive engdiag a/Dsewn Jugory St R/D close portion

	·				
N.					· ·
*	STREETS	/7	MISCELLANEOUS	2	
	Hayeo ave R/I to open	17692	Heilbron le H. appt special police	17672 2	
	Hornblend auch stand pipe in	17712	Hogaboom W Briage Holland Const Co, pass claim 69 St	17672	
	Hunter St, Gandolph to Jackaaus R/I to close	17717	Holland Const Co, pass claim 64 St	17711	
	It engilans gade po36 the east	17728	Hilbron 6 revoke special police.	17739	
	Hawthorn St. 31st to TenR V grade	17730	Hogaboom W " "	17739	<u> </u>
	Henry Stet al, Oligrade.	17774	Henderson J. H. free license	17749	
- 1	Herbert " aut P/O plant trees	17802		5-8 17770	
	<i>1</i> /	1 / (/)	Hamill Bill," Council endonse.	70 17780	
			House " # 5/39 " "	70 17780	
	Fawthou " Ow. Fern to 31 ot "	196 18055		l —,—,	
148		1 /9 / 1	Helbron J. A install tank	17793 93 17830	
			Hyde CL est time on FST	1782	<u> </u>
	Horton ave " " "	227	Lill A.R alst Bt. 1	17834	
		233	Hill AR appt Patrolman	17837	
	N. St. DW m. Lain Rold auction #126	283	Hartwell Elect Co refuna \$1.50	17857	
	Hawthom St Fern to 3/2t a/6 grade	18215 286	Hart Kenny, refund \$100 to Home Tel Co, place wines on 5th bet No	17852	
	Henry Stetal a/L grade	18217	Home Sel Co, place wines on 5th bet No		
-	Hickory" eng plat a/D"	18228	Hose a. C. blast in Burlingame	17884 129	
	1 " " Jag " "	18229 307	Hazard Joula Co, refund auth	17897 133	·
,	Hensley St, eng " Close "10'	18264	Haimsohn I. fruit and veg	17900	
	Hensley St, eng " Close Hawk " a.b. aad to washington &t	18274	Holland Const Co, pass claim 6th Spridge	17903	
	Hunter" Of W close portion	18277	Hergfiela MI carry concealed armo	17907	
	Hayes ave " openvertend.	18313	Hayman I promoted Fire Dip	17922	,
	Henry St QD grade repealed	18361	Hayro Det receive reward	146 17924 147	an e a company and a company
	Hawk " a/6" et al	18373	Hoo Lin fruit and veg	17926 149	
	Storlon " "	18373	Juncock VV Junt reast	17930	
	Hickory " auth 9/0 grade	18424	Hansen a, revoke oper police Buage	149 17933 149	The state of the s
	· , ·		Holland Const Co fass Claim 6th St	17935	1
			Humane Sac, place Cound under Sups.	153 17945 161	. , , , , , , , , , , , , , , , , , , ,
			Hanafiels & A free lience	16/ 17961 163	
			Hayes Det, receive reward	17965	1
	,			164	
			Hackett I. G. auto stand Carleton St. Hyde bonst co. ext time giade El Cajon ave	173 17992	
		- 	El Cajon ave	18015	
				188	The second secon
			Heilbron F.a. install tank. Holland Const bo pass claim 6th &t.	188.	
			Harvard Hotel, runner.	188	The second secon
	· · · · · · · · · · · · · · · · · · ·	. 1	Holden B. L. free license	18024	
			Horoe Hoverrule appeal 3 and St	192	· · · · · · · · · · · · · · · · · · ·
				18038	min e din in en salandi de e di sakagarinisah dipuna dangangan pung
	. In the contract of the contr		Hyde Ch. Blast on Florida St.	230	The religion of the server of
	,	1	Heller M. F. appt City a do. Com	18098	a de manen e e e e e e e e e e e e e e e e e e
			Leilbron C. " " " "	18098	The second of th
-			Hancock FS. auto stand	18103	*
			Hayshi IV. Lunch		

MISCELLANEOUS HARBOR *30* Linkle 6.6 install talk-auth 8110 Clerk adv bonas for sale -200,000 7708 <u>53</u> Lose a 6 repund \$ 5000 7746 <u>८ ३</u> Huffman C. contract Fire House as Q 1 \$400,000 7747 Hyde & I Const Co ext time on Florisa 8149 but time on conduit to Bulkhead 7752 Haisch J. fruit and vegetables N. a. Dredg Co, pass Claim \$ 6682 69 18170 Establish rates for Map Pier etc Lunsberger M. Free license 7778 76 Haskino R.J. promtd in Fire Dep 8175 accept resignation of Commission 7788 18180 Ryseal Ris estat rates etc. Hyde bonst bo ext time Roseciano St. 7819 92 Howell Elect Co auth refund to 8189 Paso Claim Trounce & Stocker- Condu 7820 8200 ldv lids water system on Pier 783 Hudson & relieve as special police 1820, Totablish rates for use of Pier Hazard H. express stand 18201 Adv bidsrepare what their Hulme Mis, clairvoyant etc 287 Rand Le ace-remit Bayments 288 Holland Hotel, runners lieurse 8222 N. a. Drag Co Jaso Claim \$ 9.776. 84. Hyde & I Const O, madison ave 90da 7931 150 8227 Appt Chuf Wharfinger 307 Hyatt & S. J. accept resignation 7939 185 18207 Cass claim cutting off flanges Hird F. cents stand 8009 18293 Benson Lor Co build Buckhead Horton G.C. " " 8031 194 8315 Contract Water system on Pier Huffman 6. Eauth cont Fire Louse 8049 340 18328 BSt Conquit ext time on 234 Hayman F. appt Fire Dept 8111 239 341 8334 N. a. Dredg Co pass Claim \$15621.04 Hartwell Elect bo outh repund 293 18332 Administration Bldg Finance U/B 8240 340 18329 Vault for transformers Light" 293 8241 *33*7 18316 *3*37 8318 *338* 18402 N. A Dre ag 60 pass claim \$15,8060 Hall & J pass claim Georgia Briage 18323 34/ 8405 Accept Water system on Pier " Comfort Station 8336 auth Construct passengagangway 8390

	·				
	RESOLUTION OF INTENTION		RESOLUTION OF INTENTION		
		7	100 000 000	3/0	
-	Glenwood Drepeal sewer in	7684	alley Blk 68 Univ Ats close	18272	
	1 Drive " "	1 /		311 18273	
•			Brookes ave 10' each side portion	3/2	
	5th St, a to TV Light	17686	Hawk St " " " " "	18274	
				3/3	•
-	Park Blv. Park to Univ Que-namous.	17687	adams ave " "	18275 374	The second section of the second section (sec
	Lytton St. to close	17688	Kline St Cuvier to Draper "	18276	
		/ 3	711	321	
	S. Gorgonis " Res to P. L 117 "	17689	Ulley Blk 19 La Jolla Bark Rts "	18301	
		. / /	1 /	322	
	23rd St J to C+J Qd "	11640	<i>y y y y y y y y y y</i>	18302 323	
	Woolman ave Eof 40 th St. "	17691	5th St Light bet at Lauree	18303	
• •		17		325	
À	Hayes avenue to open	17692	15th, Chg grade	18304	
A	Sunten It Rom ould to lack day & close	177/7	Q_{i} u u u	325	
	Hunter It Randolph to Jackdaw close	37	71. 12	2//2	
	awthous St Fern to 3/st, grade	17730	Thom St Lincoln to Boundary Close	18345	
	HDDH-11	39	moti i Quita de Mila	343 18346	
1	palifornia "Titus to Kenry"	42	Mc Kinley" Redwood" Upas "	345	and the state of t
	Myrtle ave + Indiana St. "	17732	Lawrence " S Gorgonist Sternando " Pfregory St	18347	,
ļ		94	Pfregory St	346	
. (Vryon a St, Monros to El Cajon Sewer	17733	Legeola Goe Manley to Thom "	18348	
	Aryon a St, Monros to El Cajon sewer Grade Alley Blk 11 Brooks + Blk Long G.	17734	Franklin " in Ea st Lynhwest "	18349	
		48		3118	
ŀ	due st Valm to Milmea grade	1/33	worke ove Janeas & C/B grade	18350	
	national are 32rd to 39th cil	17772	Storner & This	18351	
	Ce dar	7/2		353	
	Sda St CR/ Squade - Grape to Sto	17781	Upas St. Ut to FR Blad "	18352	
	Pt To Plant	99	P to Contract PROVE	355	,
	Pave	105	Spruce & Ibis " Upas A. Vt. to PR Blad " Pescadero ave De Fort SBabara " Abbott St. Light Kansas At grade Repealed 11th It Is a state of the st	18353 357	
	madison are J. J. Drive + P. K. Blu	17856	abbott St Light	18354	
	B Grade	134	Ka 14 - 8	373	÷ . •
	Vledwood & T. 3/4/to/00' E- E/ I Herman	17908	Unsas of Grade Repealed	18382	name on succession of decidents of the second decident
	3/st Regues to Muntle grade	17909	4th St. save bet Band Sout	376 18396	
		139	Light	383	and the second s
	Wellborn + Jorrence "	17910	Laurel St. Front to Park place	18418	annia an
	Lewis St & Ft Stockton Dr. pave	17994	15th St. Broadway to n "	18419	,
			N'		
	Chestnut and ampudia Stochggiade	18134			an a surannia. In
	,	236			
	Douglas St close portion	18121			a a a a a a a a a a a a a a a a a a a
	Villa Drive water system in	18/63			
	1 7	252			
	Goldfinet, State & Reynard way rade	18164			
	Walnut ave Pane	18/65			
	l —	261			
`	Robinson Ave + Curlow grade	18166			a de la compania del compania de la compania de la compania del compania de la compania del la compania del la compania de la compania del la compania de la compania del la compania d
	Mystle & Indiana repeal "	269 18173	<u>#</u>		
	, , ,	274			· • • • • • • • • • • • • • • • • • • •
	Madison ave " pave	18202	<u> </u>		
	Lewis & Ft Stockton Drii "	18238			
		294		an annum na s des desser dem 19	
	Exchange Place Chy grade	18248			
Ī	7.8+ 01	309			
	FSt close portion of	18271			
		ļ			
		ļ <u>.</u>		* *** *	
					The second secon
Ī	and the second of the second o			crater to seek c	en en en la financia de la marcina.
•		I			1

.

.

4 .

· -----

1

MISCELLANEOUS 17732 Soll Const Co, ext time grade 27th St Indiana St. + myrtle ave R/I grade 98+ a/6grado-26th to 30th Ida St. Q/I " Grape to Cedar 7.75 93 Idaho , permit Q/O plant trees. le Myg. Co, install tanko 148 Shis " app plat A/D gende nperial Vally, congress take action Colorado River 189 8020 " " grade portion private/6. 234 Illinois St extension water mais 1802/ Ingle My Co, instal tank 8109 238 227 Isogaya K. liquor license 269 Ibis " et al, Ow. grade 8126 288 Indiana, repeal R/I to gra de #17732 18173 Isbell Const Co 30 da time on Jennes St 18225 3.73 Ibis & Spruce Q/D " 835 Ingle mg 60. tank at 581-5th " 18379 373 18373 Isbell bonst "ext time Jennes It " " a/6, grace 18383

•				-	
-	STREETS	154	STREETS		
	Jack dow St Over server	17946			
		157 17953			
	1 1 1 water main	163			
	Juniper Dt. ext time & Night	17966			
	Juniper St. ext time J. Knight Jackaous " a/l server	18070			
	Jenner St 30 da time Isbell bonst 60.	288 18225			
	(/	321 18300			· ·
	Jackdow " engdiag a/D sewer_	338			
	" " app plat " "	1832 <u>1</u> 373			
	Jenner Stept time Isbell Const Co.	18383	L		<u> </u>
	,		•		
	A CONTRACTOR OF THE STATE OF TH		,		
			•		
	•				,
-					
				·	
. ·					
	. "				
					,
)
		-			
	and the second s	,			
		-			
			,		
. !	The second secon				
		:			
			enchange of the company and engineer year one company is equivalently. And copies allowed the day of the copies is the copies and the copies		F
					
		:			J
,	in the second of the second of the second second second second of the second se	antena e e e de	The many of the property of the second of th		Con at the section of the control of
-					
	·				. , ,
			· · · · · · · · · · · · · · · · · · ·		
		i	·		
<u>.</u>					

STREETS Kite St Sl6 het Lewis + It & Sine 14 ૩ / 17716 36 " auth ext water man 7727 7762 57 7766 57 Reating St " " " 177 66 77 Theal " eng elevestat grade 17791 Kite " Oll 17807 96 " " eng disep land to open 7847 117 17864 222 " " OW chy grade"
Kansas St " to " 18091 Kline Sts, eng a/D close portion 18143 Kalmia " " grade 18245 302 Kansas "Lineoln to Elbejon " a/ 6 18254 18276 373 18382 ansas Stropeal & Ograde

	MISCELLANEOUS		MISCELLANEOUS	
	Timbill WH appt special police	17672		
	relieve ac " "	52 17739 77	5	
•	Knowles Chas " " "	17794		
	King Glorge Hotel paint sign on E St	1.7921. 158		
	Kirk L. H. auth Q/W for water main	17958 161 17961	1	
	Kindlmeaky Hotel, runners lic. Knight & Eo exttime Junjur St	163		
	Kinney C. S. Liquor License	17969	·	
a ji,	Knowland, auth adv for	172		
	Lingsburg H. L. auto stand	17993		
	Truger B. fruit and ve g.	18032 194		
	Keer R. F. refund \$64.90.	18048 244 18141	·	
	Ropplin a. A. ext time 8/6 30th St. Rarstens F.W. auto stand	269	1	
	Kaiser 70 "	269		
	Knowles le appt Fire Dept.	340 18328 372		
	Kettering A. E. auto stand	18376		
		इस्तकेस पर साथा		
				,
			· · · · · · · · · · · · · · · · · · ·	
				-
				<u></u>
	<u>and the state of </u>			
				- · ••
	•			
	manual to the last the companion of the letter of members of the letter the last term of the letter of the letter of	TO COMPANY OF STATE O	THE PERSON OF A TRANSPORT OF A TRANSPORT OF A CHARGE A SECURIOR OF A CHARGE ASSESSMENT OF A	
	-			

	MISCELLANEOUS	/	MISCELLANEOUS	269
	Mack D. F. fruit and veg	17670	Myrtle ave repeal R/I to grade	18173
Company of the State of the Sta	Marks J. a. pool Lall	17670	Myers & refund auth	18187
	Morganstern a.J. spec police	17672 36	Mountain View Park, eng make survey	18195
	Morehouse apt's runners	17729	Mackey K. fruit and veg	18201
	Morganotern af, revoke spec polici		Matthews Mrs. fruit stand	18293
	Myers Jos, Leave absence		Moulton m remove tree 831-9th	1829 <u>C</u> 334
	Miller Geo, free license		Murray & Fletcherdismiss suit Ry Com	18310 341
erinne e manere me me er er er en en	Manefield W.L. auch liquo License		# 0 a · · · · · · · · · · · · · · · · · ·	18335
e anno a anno general com a reneden proper del misso	mastor nick, fruit and veg	17765	Mt Hope bernetery buy pipe for	18338
	Murray & H. free license	77.7.65	Mount 6a. exp etana	18376
	Moving Picture license et La Jolla			18376 374
	Murray Id funish prop sell evater sys.	7795	Murray & Fletcher, auth contract	18386 314
NAME OF THE SECTION O	Mission Vally, Finana a do beds equipment	17799	Meadows mouth require	18387
The second secon	17 " " settling	17800	Map Float, Finance a/B.	18389
Transport is sure decidade a distallation, associationis decisionales control values where the distallation	Marvin A Sinstall tank	17828	Mekas J. auto Stand	378 18397 378
	Mayor, pas claim trip Caklana	17832	Mensinger J.M. auts Stand	18397
	Mayor, pas claim trip Rakland Mead D+ F, attend map League	17876	Mutters & appt Pound master	18426
A manager to a section to define against one section where the section is	Municipal League auth meade go	17876		
· · · · · · · · · · · · · · · · · · ·	" " Sup Sto & Clerk go	17877		1
	Macdonald, DR remove dist fr	17880		
	Meat & Dairy Snop Rest appt.	17887		
un ungar diseles submitables cas — se der de altreseres d' i bende des uderen sond	moore 6 & appt in Water Dep		,	
	moller I fruit toeg	17900		
· · · · · · · · · · · · · · · · · · ·	Moving Picture, Broadwy Theatre	17937		
is also and any and area of the second secon	Mugler W & appt Chief Wharfinger	17939		
	Molvson PE free license	17961		
no per la planta i la personale salabato ser constante carta con con i a chica	miller a g express stand	17961	· · · · · · · · · · · · · · · · · · ·	
	mason w.N. auto "	17961		
and the second s	Mayor, accept deed So Cal Mt W. Co	17962		,
	moore WE free License	17970		
	Miller 6 T fruit & veg "	17993		
	moore WB conceale a arms	18011		
	Moving Ticture 2171 Logan ave	18012		
	Manney Hn appt Finance Com	18027		
a considera alguno como como como panhos ser se se sen en considera alcunho de colore de co	moore JLD auctioneer	18032	The second section of the section of the section of the second section of the section of t	
	" Lola auction 835-3"	18033		<u>.</u>
	Meyers C. auth refund \$2.00	18047		• .
	Mechan C.F. auto stand	18103		
	moving picture #1247 Fifth St	18103		
2 W 10 1 10 1, 1 1 1 1 1 1 1 1 1 1 1 1 1 1	Meyers Jol Junk Collector	18122/2		
	marcovic A. fruit & regetables.	1.812 2 1/2		
·	moose Lodge pienic at Q. Beach	18130		
.°M .°M	moving Picture License Princess Theatre	18170		,
	Theave	,	1	I

	STREETS	123	MISCELLANEOUS	2	
	McKinly St, auth P/O grade	17869	Mc Tinnon, special police appl	17672 30	
	" " ling a/D close portion	18196	Mc Nellis J. re reward for arrest	17710	
	11 _ n_ n_ n_ R/J " "	18346	Mc Nellis J. re reward for arrest Mc Kinnon Drelive as spec police	1773.9 54	
	en e		Mc Kenzie 9B auto stand	17749	
		pagamental agranting and agrant		57 17765 164	
Ì			mc Mahon free livense	17970	1
			memillan J., auto "	164	,
			mcClure R.C. "	173 17993	
			$\rho_{\bullet} = \rho_{\bullet} = \rho_{\bullet}$	233 18105	
			marthur aL auto stana	269 18170	
-				269	
			McMahon P. fruit and veg.	18170	
			M. Kinley St -	288	and the second s
			mcCollum O. a. appt patrolman	18226 307	
			McLain Dev Loldauction 639-6th	18261 378	
			Mi Kenry F. Lauto stand	18397	, and the state of
			and a summary and an analysis of the summary of the		100 mm and
			· · · · · · · · · · · · · · · · · · ·		
					and the second s
				Godine de restaurant de	
					a di la caminari haddinan laga a la ca di di dagirir lan di accid
				- may a magazine	
				Makes and the Community of the Section of the Secti	a
		/* *	· · · · · · · · · · · · · · · · · · ·	· · · · · · · · · · · · · · · · · · ·	
					-
				N CONCION MADE AND AND	
		and the second s			
		,			
			•	914 gr. 1	
					The second secon
	e de la composição de la c	· n. du mande, n. m.	The second secon		
				• - • • • • • • • • • • • • • • • • • •	
					The second of th
		:			in same fil sam purk summanne. In i makeamannensamentein se saman saman s
		· · · · -		<u>.</u>	
				· . •	<u>ئىد بىد سىدىسى</u>
	<u> </u>	• · · ·		•	·



			·		
				:	
	STREETS		MISCELLANEOUS		
	National ave 33th to 39th R / I to	59 17772	Nelson Q extime on alabama St.	52	
	ch a grane	77	n an Dude la tras clair \$668250	55 17756	,
•	New York St, engeles estate "	77			
	Hampshire St. " " "	99	New Emerson School, est etaiway instally	17792 93	
••	New Port are R/I to light	17855 129	National Supply Stations Inetack	94	
	1 St. 16th to 32 meng plano grade	<u>17893</u> .129	n. am Died g Co take up malter spore	17835 94	
	<u>u u u u u u/2 u</u>	17894	Niagara (Ive 8/6 9/6/1/14	17840 126	
	Newport , 8/6- About to De For	17928	nath Supply sta, install tank	12871	
i	National ave, time Lear protest chaquade	18158	Narnum E, storage tank	17873	*
	Newport " 90da " S/6 M & Benson	18223	Nye Hotel, runners license	17926	
	Neale Street eng a 10 close	293 18243	na Dredg Co paso claim \$9,776,87	17931	ranna and design and design as a sign of
	9th St 831 auth remove tree		Nelson Olof, extension time alabama	156 17952	-
	New Jersey et al ext time grade	1 2 2 2 /	noble J.P. free license	161 17961	
	Newport ave, ext time 1/6 portion	342	Nelson Q.E. 1 "	173 17993	
		366	Madrade Ca barrolai- + #15621 011	239	
·	MSt. a/B storm auch Finance gade	366	matla m and P	269	
	Mational are overule protest chy	374 374	n. 0 -	18170 269	
	New Jersey et al eng diag a/D.	374	Newman & Fruit and veg	18170 337	
	" " " Opper " "	18392	Ning Po Junk tie to Blkheaa	183/C 338	
is a processing of	National Avelng plat a/D grade_	18408 381.	N. W. Dredg 60 pass claim \$15,806.34	18323 372	<u> </u>
N.	" " gdg + " "	18412 388	Magel W auto stand	18376 378	
	" " OW Chg "	18420	nagle H. J. lunch "	18397 378	
			naval Loan office Pawnbroker	18397	
A					
	a company to the second control of the secon				
				:	:
	•				
	·				
)		
,					
-					
		<u></u>			
			· · · · · · · · · · · · · · · · · · ·		6-7
		-			
		<u> </u>			-
,				a parteria	Vitalitički dravitiraniski posta uro, sa ulo pi strudenia na parakulara parakulara. Na parakulara parakulara p
		Material Co. To Problem, Michigan	menter of the contract of the	or continued of the second	P. NOTE I STREET, AND THE STREET, AND THE STREET, STRE
		• •			is In the second
		,			
				<u>.</u> .	



:		o/w			;
	RESOLUTIONS ORDERING WORK	78	RESOLUTIONS ORDERING WORK		
<i>></i> .	Jorence St Closing	17693	Ray Street " grade	225	
		50	m	226	
* - · · · ·		62	Mississippe St. Redwood- " Ibis, Hawk, Horton, Walnut and	18094	
	E 1 264 , 274 grade	17773 43	This, Hawk, Horton, Walnut and	18095 265	
	Mameda Place, Any + Henry Sts "		Redwood A 31st to Kerman grade	18167	-
	leggeres avenue cha "	65	Santa Cruz avenue of g "	296	
·		00		298	
	Columbia & Blow Sts " "	17776	Del Monte " "	18250 315	
	Dermuda ave	17805	Hunter St belowing	18277	
	Golden Gale Drive closing	17806	Edgmont" grade	327 18305	
	Kite St.	17807		328	
		83	φ	329	
	ally Bla4 Florence Itto "	17808 84	Lark" changing grade	18307	
1	Le jpress ave "	17809	bollege St "	18308	
✓	Rogers St.	17810	274 "	332 18309	, see
\checkmark	Rosecrans "	85	Hayle, Twe extend & oben	336	
		86		388	
	Jalbor 11	1781 <u>2</u> 81	National ave change grade	18420	
·	Stockton"	17813	5th St. a. to NSt OW Light	399 18438	· · · · · · · · · · · · · · · · · · ·
1	Cauby "	87 17814 88	V.		
	4th "Lighting # 1-void-	88 17815			
		1/2			
	28th St. B to K grade	17.860 11.3			
	Dove St- open	17861			
	30th It Unio to Howard Chy grade	17862			
##s.	Gana ave	116		,	
		117			
	Kite St + Monlecits W. "	17864 119			
	Tolk ave	17865	Andrew Company and the Company of th		
	State o maple Its " "	17866		**************************************	
, "	15th St	121			
	1st " Sewer	142			
		17911 154			
	Jackdaw & Montecito Way "	17946	\ \ \ \ \ \ \ \ \ \ \ \ \ \ \ \ \ \ \		
	Hawthom St, Fern to 31 0+ Owgrade	18055		ļ	
	California Henry + Titus "	18052			
		198 18057			
	Bancroft St "	199			
/	2	18058			
√.	Lytton St, close portion of	18059			
- (1		201 18060			,
		202 18061			
	•	203			
		18062			
·]	San Gorgonio St G. L. 173-to 31 on Close	18063			<u> </u>
	" " O. L. 1/17 to U.S. Reo. "	18069			
	Arizona St El Cajon to Monroe Rewer	217			
		218	departs of the control of the contro		
	/	180.88		Free No. 100 March	And the Control of th
	" " Terman & 32nd & Fray Ito "	18089			The second secon
		18090			
		222			
	_	223			
	Woda Flace _ "	18092			

1 . 1	STREETS		MISCELLANEOUS	·	
ade agrapada i spirite i den este este este este a committe productiva a committe est a committe est.	Olia lant Stemazida + Allanda	29	Over Gertrude, sustain appeal Ocean Beach a. J. transfer stands	70	
	Orchand us suffer man	306	Oria Bearl O.T. to a de ata	17779 92	,
	Sylvan y swar man	70260	On M Ol . 1. De de 200		
			Q'Mall, Chas, kass claim 8 5420.	133	
			Oswald & free license	17900 183	
			Overlook, adopt map	17999	
•	•		Oliver M. express stand	18032	
			Ottis a auto stana	18032	*
· · · · · · · · · · · · · · · · · · ·		· · · · · · · · · · · · · · · · · · ·	Owen R. S. auth erect tent	18075 232	
			O'Connor of fruit & vegetables Ocean Bay Black les suspens license	18103	
	,		Ocan Bay Black les suspens license	18127 239	
			Ocean Beach Moose Lodge prenie	18130	
	,		O'Hallaranest time SH- 30 x St	245 18150 379	, .home- *
		Address of the second s		18398	
· v					
	,				
		:			
		. ,			
The state of the s				,	
·	AND THE PROPERTY OF THE PROPER				
	, ,				h-war-4440
					A
,					
					
				200	
1					
					e made
				:	nate n
	· · · · · · · · · · · · · · · · · · ·	÷ "		·	
		,		Bir yakanin da da da da da bar da	-
			: :		
ADMEN COMMISSIONE TO THE PARTY AND THE PARTY AS A CONTRACT OF THE PARTY OF THE PART	,	14			
- maglage as and visigo spaces about Figure records as later also not made to make the contribution than					
a produce gallebra and recording sight of these date on a gap sight page that the continue of the first					
			· ·	i	

		:	STREETS		
	POLICE	2	rang come a managener superior of any come and announcements are not accommon to manage with an passage burst of the company	3	r rationally published and discount of the light designation of the lig
	Uppoints special officers	17672	Prospect St. Ing plans to pave	17675 3	
	Disbure reward outh Ath celebration men & Revoke special Police commission Myss los leave of absence	17710	P 01 P 1- 0 0	17676	
	Revoke special Police commission	17739 53	OK Blo OK to Unio & / narrow	17687 29	
	$\mathcal{L}_{\mathcal{L}}}}}}}}}}$	~ ~ '		17707	
	Pitkin J. Papp special police	17763 77	Pascol St, eng to grade & from plans. Palm ". Ow chggrade	17728 66	
	Cancel concealed arms/permito	7793	Galm ". QW chggrade	17726	
	" special police Commissions	17794 94	Park Row auth P/O grade P/6	17817 98	
	Jage W Concealed Unix	17836	VI Loma Light Dist No 1- Physical	17864	
	Hill a R appt patrolmen	17837 94	11 11 11 11 11 11 11 11 11 11 11 11 11	17855	-
	Sell fatishwagon Horses at auction	17838	" accept hia Franchise Ry.	7857	
	Spot special Officero	17839	Park Blod, Clerk readvertise bids have	17859	
	Hergfiela M.L. coneraled arms	17907	Golk ave U.V. Chy grade	17865 127	
	Carson & Wistfall, promotea	17923	Valm St, auth Minoval of dirt	17880	- 1, ·
	Disburse reward \$10000	17924	Poo St. engestab grade	18004	Market and the second s
	Revoke 3 spearls	17933 149	Genn, live , diag W/D grade	18051	****
	Bachman Roy appt please	17934 163	" " " copper. " " " "	18054	
	Disburge reward outh \$25.00 Catrol	17965	Park Blod, OW close portion	18061	
	Tringle G.A. take charge Mounted	18010	11 11 A/C pave El Cajon to Unio.	207 18067 275	
		18011	Tennsylvania Ave time hear protest		
]	Chew. F. L. diamis from Dep	·	Olum St, auth P/O grade	18207 300	
	Berghofer, Glo. accept resignation.	407	Gennoylvania ave, " "	18252	
1	Laws m. Appt special	18157	Palm It eng plans to pave	318	
		18200	Genn ave correct assessment	335 18312	
	Hudson Jelived TJ brow app special Stewart, Seifert Peterson y mc Collum	18226	Pleasure Lone en gestab grade	339 18324 341	
	Hyatt 6S Jacopt resignation	18227	Proctor Place ext time grade et al	18337 3 55	
	Carse W. Caroniso from dept	18258	Gescadero Avinue R/I to "	18353 37 5	
	Remove all political banners	18298	Proctor Place eng diag U/D	18391	
			" appr " "	18392	
		para y ao ao dia dia ao			
		p. 400 tipoth annili harvallina, a shijin			
	•	 	*		
		******	<u> </u>		
		introduction of order			
		والإستان والمتعادد المارة			t and the field and in the state of the stat
		- mel			

	MISCELLANEOUS	,	MISCELLANEOUS	
Contract to the Contract of th	P/120+1011 PH	27		245
	JL 129+104, atty report on	51	Plumbing Examiner, appt O. J. Benbough	269
	Pacific Beach 264, Correct taxes on	17737	Princese Theatre, mony license	18170
	Pitkin Jeo appt spec police	17763 58	Pivi J. peddle arygoods	18201 274
	L 1340, Leave to Reverside O Cement.	17769	Gatton'6 Fool Lall	18201
	Cier, establish rates etc for use of	17778	Pioneer Truck Co, contract Laul cement	18205
	Parsons S. J. runners license system	17822	Payne & B. auto stans	18219
	Fir auth adv bids install water	17833	Peterson & J. appt patrolman	288
	Page W concealed anno	94 17836	Pipe connect Cuyamaca + Water systems	18239
	Fir establish rates for use of	97	Pine & 6. auto stana	307
				319
	Ot Loma Light Dist not- P/Inepeal	99	Pike I suspend Liquor license	18292
	1 1 1 1 1 1 - 9/9	127	Pawson Q. S. transfer stand	18393 337
	Canama Cal Exposee build road thrum	128	Gier, a/B lighting system	18318.
	Cipe, remove in Univ doe & S.D.		Calmer 6 & auto stand	18326
	Provost & Clancey, Liquor License	17.889	Pipe, buy for Mt Kope Cemetery	18338
···	Gatterson WD auts stand lianse	17900	Cac Tel les accept Cheek Blasting	342
	Potter H fruit I we gliene	17900	" " auch . "	342 18344
	Tolice, auth Hergfield concealed aims	134	" " auch " Pawson R. S. express stana	372 1837C
	Peterson J. receive reward	17924	Par Ta. "	372 18376
				372
etakantitikkulu usta timbianana dangan satiskanakakan minim nalin atim se-aka	Gerry I J. auto stana		Patterson + Clayburg auto "	372
	Janama Hotel, runners lieuxe	17937 153	Papoon a ""	372
•	Tound bety place under Trum ane Soc.	17945	Pickney J ""	18376 373
	Tool hall, revoke license of Carter	17954 159	Powell QW tank at 264 TLogan	18380 375
, and the second	OL1340 contract remove stones	17959	Gassenger gangwayauth const	18390 380
	" " Cliverside C. Cement Core"	17960	Sacific Haw + Sloo pass claim	18404
	Prog Party Lang banner auth	17964	Public Comfort Sta " "+ accept	18405
	Plummer & M. runners liebroe.	17970	Phoenix, Fire Chief go to auth	382) 1841 398
	Pipe, Finance a av 2664'-10"		Tound Master & Asst appointed	1842 4
·	Grog party adv in streets			
		17991 179 17995		
	Clipe ado bido Bonita Peper Line	17995 185 18010		
	Pringle J. H. Mounted Patrol, transpr	187		
an an ann an Airm ann an A	Jumps auth contract Standard IV	100		i i i
	Cerry J. J. auto stand	18024		
	Colinisky P. fruit and weg	18032	-	
	Parade Labor day outh	18074	•	
	Pike I. M. Liguor License	18099	THE RESIDENCE AND A SECOND CONTRACT OF THE PROPERTY OF THE PRO	ton,
	ty per control of the	18102		
	Polyien & m " " "	232		
	Pearl M. Junk Collector	232 18103		
	Piquere a pradero free livers	2 2-		
the street of th	Peace day a dant - 11 - 1 - 1 -	233		**
	Geall day adopt resolution	235		
	Type Bouta Cipe Line, authort	235		
	" invite bids Caul 30' few Doc No 80740	745		
	Pickwich Jaxicas and auto Rentals	1.8151		

auto stand

	•	·			
	STREETS	184	MISCELLANEOUS		
	Quimby &t lug estat grade	1800 5			
				. ***	
		· · · · · ·		•	
			1		
				*	
				-	
		de and approximate and approximate a straight			
	8				
			en i gue a la california de la california de la colora de colora d		eller for mer-met than the telephone amendment of the design.
				The second second second	
				/ y mindro er is anther er jek jek i	_
No.		·			
		-		an rain saka realaks medi. Serim rain saka serimanan galapatan	
				nga si i nganingkini naki	
					<u> </u>
	en eus l'internation de la comme della comme della comme della comme della comme de la comme della com		entende en entre en montende en	187 in die Spanse in Legen	
	· · · · · · · · · · · · · · · · · · ·		· · · · · · · · · · · · · · · · · · ·		
		•			



	MISCELLANEOUS		MISCELLANEOUS		
	Repeal R-I to S/L 26th St.	17666	Paible I empty cess prote into servers_	18278	
	1	1 '		3 19 18293	
	Robinson J. fruit and veg	-	Cafferty Jim auto stand	320	
	Richardson le Aappt special police	7	Repeal Res # 18128-	334	
	Clepeal A/Sewer in Glenwood S.	52	" " 17117 Open Dove St.	18311 339	
	" Reo 17672 special police	17739	Rex Hotel, Runners luense	18326 366	
	Richardson & a relieve spec police	17739 53	Repeal Ap Calif Hurry & Titus	18361 372	-
	Repeal Res sell Horbor Bonas	17746	Restine J. auto stand	18376	
	Ringo R. J. free license	17749	Rob E Lee Hotel Runner	18376 373	
	Ringo R. J. free license Repeal paving alwis VII Stocaton	17761	Repeal R/I grade Kansas St	18382	-
·	Giverside Portland Cement, auth contract	17769	Russell D. D. auto stand	378 18397	- - -
	Rates for use of Pier	17778	Kumser J. a. Free license	<i>3</i> 78 18397	_
	Rose Jeo, fruit r veg	7 <u>6</u> 17784	Repeal Res accept Comft Sta + accept	380 18405	
. (Repeal Res 17819, Harbor ratio	92	" 18340 S/6 31a St	381 18407	
	Richelieu Hotel, Runner				
	Rates for use of Pier	17822 97 17853			
	7 7	98			
	Repeal R/Ilight at Loma	128		- 	
	Ronsel a.J. Appt in Bd Health	17887			
	Rand LW remit fayments	1789.8			
_	Ries a. I peanut and popeorn	17900		· ·	-
	Piley Nady on streets	17964			
	Remy S. A. summero Lices se	17937			
	Redwood The, " "	17937			
-	Revoke lieuse Ja Carter	17954			
	R/W water pipe line, accept.	17958			
	Riverside Plement Co, contract re stones	160 17960 164			_
	Roy al Cream Co, pesale ice cream		,		
	Republican Central Com, adv.	17970 172 17988			
	Repeal Resadop May Tecolote G. T.	151 17943			
'		185			
	Radin Johnson and hand license	188		1	
	Robinson H & shooting gallery	18024			7
	Camsey le W. relieve Water Dep.	192			
-1	Reckard FO accept resignation	215			
1	Repeal Res re Water advisory Com 15964	18080 235			
	Rental Polling Places	18115			-
	Ridale L. H. photos on sto	18151			
	Raymond R.B. fruit and veg	18170			
	Repeal P/I grade Myrtle & Indiana	18173			
	Rigdon et al Atty appeal case	1817.8			
· '	Repeal PLI pave maaison ave	18202	en de la companya del companya de la companya de la companya del companya de la companya del la companya del la companya de la		
	ℓ \sim ℓ \sim ℓ	292			
(307			
	77 70	308			
	Refund to n. Delura	0.467			
	<u> </u>				·i

MISCELLANEOUS MISCELLANEOUS 238 17668 School Louse auth place in S. Eligo St. Sparks A. L. auth blast 18128 245 77/20 Juckels Bios com Corescina accipt-Stand Pipes auth 2 at La Jolla 18148 17723 Lord I Junk Collecto Schiller Mis M. auth reguna 8151 269 17724 Staner J. auto stand 269 St Sup, auth go to Low Angelie Sandford F. Jeddy Bear Wheel 18170 Starkey relieve as spec police 269 17744 Slalo 7 express stand Sterne Bros contract pump vengine 18170 269 Slivick d. fruit & veg 7784 Social Club Cooks & Waiter 8171 270 7786 Shankland B. L. promité in Fire Dy 18175 Kaffer A Ce remove trees DGG P60, contract settling reservoir 18181 27/ Elect leo refund \$2.00 " Gas & Elect Costring wires & poles on master spare parts 8186 274 274 7.877 Scholl FS express stand St Suptanth attend Leag 8201 287 7883 Shea I auth leave of land to S. D. J. V. E. Co place wines on 5th 8220 288 17885 Stewart AB appt Detection SDG Cement Pipe Co ex time Bacon 8226 7899 Seifert 7 appt special Police So bal mt Water Co, accept bid \$1,500,00000 8226 306 7900 Das & Elect Co trim trees an Scholl FS and Rand lice 8257 7906 Snelling W. Eholdauction auch Stiles Poultry Co, paint sign on curb 8262 1915 D. Wholesale leo, liquor liense S.D. Elect Co regund 8/00 18263 307 17937 Shepley R. D. auto Stand Sang Jang Too, free license 8264 20.7 7937 Smith & Junk Collector Schwarty L. 2ra Lana deal 82.64 158 Sewers, auth empty cess pools into South Western Inv Co outh R/W for 8278 7961 Signo to Expo. auth auto blub place Silva ev exp stand 8297 338 7962 SD G / Elect be outh more are So. C. Mt Water Co. Mayor acceptalla 8322 339 7970 Amith J. A. auto stana Sonnenfeld J. auto stand 8326 339 797/ Security Loan bo Loan agency S.D. Elect Co. refund 8100 18326 339 7975 Soloway Otto free license S.W. Foundries Co, contract auth 8.326 339 8012 Standard Iron Webs pass Claim Sunshine apts Runners License 8327 340 18012 Steffgen 6. oppt. Fire Dept Sandford F. auto stand 340 80/3 Stankland Santa Monica, Loan Fire engine to Steam Fire engine " & Monis 367 18014 Septir Tank, eng plans for La Jolla 8367 Standard I. W.Ks. contract pumps 368 SLI. Sheet m " install tank 80,8 S.D. E. Ry const turnout ft Bidion 8371 372 Snowflake Bakery 8020 Strader & express 18376 372 18027 Sandford F.D. auts Schmiat, OM appt Finance 8.376 372 Shipman & B. auto Stand 18376 <u> 372</u> 8032 S.D. Brockerage & Ex Co Foan agt 18376 372 Stone a fruit and veg 8103 Stryker 6- 2nd Land goods Stewart a.W. auto stand 18376 372 8103 Stuart J. Free license Simpon & peanut & popcoun 18376 373 Sacred Peace Day adopt reso on Schulthers Bros install tank 8378 8104 Salyero T.D. auth storage tas M 238 S. D. athletic Club Sparring license. 8123 238 State amateur a. Assn 8124 238 Davoy athletic Club 8125

MISCELLANEOUS 373 18381 378 18391 378 18397 378 18397 379 18401 380 18403 380 18406 Salyers ID install tank outh Smith 5m auto stand Scenic Route Shoenson M fruit toeg Sweet J. "
So J. & J. Co treasures pay \$420 Southwestern Foundries les pass claim. SDG. 6060 ext time settling ress.


7667 Spruce St. + I bio St & / I to grade 1835, 6 St. eng check protest pave 7689 Stockton It ext main auth S. Gorgonio a. Pleser to P/2117- Pholose 18385 7698 Seaman Clace eng diag A/D 375 6 Stauth P/O grade at P/ " Bridge auth Claim \$2010.75 " appr " 8392 17724 Stockton St. ent main outh 36 67 St. 17725 So J. & J. Co, Treasures pay \$4.70 50 379 Supt Sto auth go to Los Angeles 3 79 6th St. overule protect on paving 8401 " B to Cark Que" State St sustain appeal a/D" 7th St, auth 0/0 plant trees Stockton St QW Close 6th St, et al, I/B to light State St. eng y dg ra/D grade Santa Barbara St R/Ilight State St. Old Chy grade Santa Barbara St, ext water main Sterne St, ext water main Sampson" close for circus 6th St Bridge, paso claim for. 1 1 auch sign on curb at # 414-30 Son antonio are, ing estato, grade 6th St Bridge pass claim on " " Proy Party Lang banner. Spruce St app plat a/LD 6th, B to Cark a/- 6 pave Sterne St. eng estab grade 6th St Bridge, accept & pass claim 8023 S. Gorgonio, P. L. 173 to 30's OW. close 11 " 117 " WS Res. " " 806 6th St, Broadway + 6. a/6 light Silverado St, eng Ydg + al, 216 8084 <u>2/6</u> 8085 238 San Elijo St. place school house in 8128 246 8156 252 State St et al R/I to grade 8164 269 6th & Bdwy; auth Freez self walnuts 8172 296 Santa bruz ave Ow cha grade 8249 307 6th St. #639- auth Mchain hold aution 8261 San Elizo Stauth school house in 8262 320 18295 16th St OW. pore 8306 341 Seaman Place et al ext time grade 18337

			1	1 /	
	SIDEWALKING AND CURBING	,	SIDEWALKING AND CURBING		
	26th bet L& Trepeal R/9	17666	5		
	Robinson ave eng check up	126.69	5		
	Douglas St. Eagle to Goldfineh 9-15-14	2/767/			
	Randolph St. Lewisto Ft & Dine "	30			
		177!# 31	 		,
:		31			
· · · · · · · · · · · · · · · · · · ·	,	17715			
		17738		 	
	, F	17753	1	 	-
	Bush St, ext time Go Junes	/777/	1		
	Bush St, ext time Go Junes Niagara ave 11-1-140/6	94	,	1	
	B8t ext time 8 6 5 md In	17879	· .	1	
	Newport are, about & De Foe-10-15/14	1/47			
"malikuming i dan dik his sak b. h. — in hundi naphilitat ankaburahidi biribba B	1 (2)	1/8-5		1	``
		183	<u>'</u>		
and an experience of contract of the state o	Probinson ave " 90da	18008	A		
		18016			
	3 rd " Hospital & Lewis - 10- 15,14	18043			
,	Bush St. Goldfinch to Floral Place 10-1-14	18077		1	
	30th ! let line Mis a & Kopplin	244			
namen (* 1958) symmetric (* 1960) Nordan	,	245		- ' *)	
	" " " JOKallaran	18150		!	
	The state of the control of the cont	18177			
	30 th St " " Mrs Ekings 14	18182			-
	Newport ave 90" " Mrs Benson	18223			
	\mathcal{L}	339			
	Newport are ext time It	342			
and the regarded of the desired the second of the second o	3rd St " " "	18339	``		
/		366			
		18363			
	" " ext time now pt	18407	<u> </u>		
		,		,	
		. ,			
		,			
was Ashinaga Asain asainasalaan ay iska ashina asainkaya ay iska ayan iranan ooyada ahiibi waxaa					
-arnyal hagh-agamundagahadam kami i dari sahar sahar sahar di 1866 di dara 1800 din					
man action reflectively the resident action to the company of the				J	
				1!	
or otherwise retrieves to the side to on the visits format.					
					-
					-
ota patudanana a sur capa a c - 2 : an ota a canadan a can - 2 : e				·	
				 	-
approximation on, as it designs whereas we provide distribution for the					
		!			

STREETS STREETS 288 1766627th St. ext60da m D. Goodbody 26th St. Cto X. repeal R/I to S/C 291 23th " au C+ Jaaa 17690 Titus " en g plat a/Drewer 18236 306 17693 3rd " auth Gas Cotrim trees Jonence St. Ow cl *3*≥/ 3rd St. B. to. C. S/6-7738 Jorrey Cines Road, Finance al/B 8299 332 774/27th St OW cha 27th " M " n ext time Isbell Const Co 8309 7742 3rd " ext time S/6) wahrenburger 8340 042 17753 Thom St Tincoln to Boundary Q/Iceo 18345 364 29th St R/A-6 to grade 7782 Torrey Pines Ra accept \$5000 miss Saips 8350 366 28th " Clerk readvertise bias pave 7783 Vitus St. R/I repeal 8361 365 3rd " auth remove trees 177843MSt I Wahrenberger appear Re 36th " ext stativay school into 7792 30th ung prepare plano clo 8370 37# 78/2 3rd " ext time M.D. Goodbody Talbot St all Close 8384 375 7818 Thom Itlingdiag A/D 32nd St pay for work on 8390 مى تى 31st " app plat a/D grade 7844 3rd St 8374 375 Sovence St + Wellow St 8375 381 Jallot R 12 to Light ext time nos (at & Wahrenberger 8407 28th St Bto K Ow grade 7860 Torrey Road lug diag A/D gra de 382 30th Noward to Unio Clocky " 7862 30th St eng a/D close 84/3 382 Thom St, auth P/O grade 7869 Tovrey Road " grade appr 8415 393 7869 28th St a/6 396 auth 9/0 grade 31 st. RIS grade bet Myrtle + Redwood 8424 Torrena & Wellforn 9/9 grade 28th Staff fave Uno 32nd " time hear appeal on 7985 3rd " ext " MD Goodbody 7899 184 Tennyson St. en gestab grude 8001 3rd St, 835 moor Lold auction 8033 32nd " overrule appeal It Howa WA 3rd " Order S/ 6 Lewis to Co Hospital 31 st, time hear peotests on gradin 193 Sorrence St. " 8045 Situs St. et al QW grade 8056 203. 18062 234 " B to Howthom, eng plans 30th " ext time S/6. Mis Kopplin 18146 245 4 J. O. Hallaran 8150 294 Torrey Pines Road, A/B to pave 8147 30th Stext time S/C mis Ekingo 8182 273 Thom Steng W/D close portion 273 Torrence & Welloom, time hear protest 8198 276 Trias St. 0/0 grade auth 8208 280 28th " Clerk reado bids grade 8212 286 Situo et al U/6 to 18217


		9'			
	· ·				
	MISCELLANEOUS		TANKS	92	
	Twambly Chas lunch stand	17670	1202 Unis ave- armon o Co	17.82	
,	Tracey I A appt special police	17672	943 10th St. D. Gadis 1819 I Ingle Myg Co	1782	
	Taggert J.S. detective a genry	17729	1819 I Ingle Myg Co	1782	<u>ا</u> ک
	Jaggert J.S. detective a genry Jaxes on 264 Pac Beach, corrected	17737	Elm + 4 th "	93 1782 0 93	
`. J	Tracey J. H. relieve special police	17739	940 Sieard & F Devine	1782	<u>d</u>
	Taxing to Stace ben ext time on con duit	17752	OTLoma CN Julia	93	_
	Trounce & Stocker ext time on conduct	57	1548 Broadway CB ament	93	
en agrico e altra como en aconomica estadorna a contra en entre en entre en entre en entre en entre en	Jabell & G. express stand	76	15118B CB am +	93	
	Trees, authornove at on Robinson Linker Musical Comedy Courth	77	1540 1 Straway - 10 somens	1782	
			1808 ata Min FA Hellbrow	1783	о.
	Shompson F. B. app 4th Dep Treasurer	17797 77	India t deh Natt Supply Some	17831	
	Teasurer, " " "	17797	11th & Broadway "	126	<u></u>
	frees, kernit O/O plant on Mahs St.	17801	59 V Beich,	1787	1
	4 is it to there Essex	17802	78/3 Delouado St. A. a. Was chu	1787	
	11. 11. 11. 11. Georgia St.	17803	5th & Beech & Narnum	1787	
	" " " " Th Sx	17804	1248 JSA JW annow	126 1287 187	—
	Trounce & Storcker, Laso claim	17820	9016."3	1.801	
,	Tourist sight Seeing Co. autostand	92	3/63 Courlew St a.W. Sweet	188	5
		92	240 Laurel " M. a. M. Rac	188	_
in a seminary community of money of	Jaso & fruit + vegetables.	7 2		188	
· • • • • • • • • • • • • • • • • • • •	Tent City Runnero Lieure	127	701-16th "Snowflake Bakery	1802	-
		17878	5th + Palm " Fire Dept motall	234	-
	Kompson Ha leave of absence	144	16th + M " J. L. Salyers	18108	
	Secolote Garden Tract, a dopt map	17913 147	Wetherby " Ingle myg 60	181.09	
	Tourist sight seeing Co, auto stand	17926	1450 4th . ECHinkle	18110	
side distribution politic, sur in videoprintendende de despetation si	Thacher L. D. revoke special folice	17933 150	26th + M " Hing & Wilson	1834	<u> </u>
	lang too Sang Tree license	17937	1601 India " FW Armon	373	2
	Tecolote Jarden J, adopt majorgeal 17918	17943	Brooklyn School-Schultheis Bros	18378	8
·	Townsens Pat, re remard.	17965	581-5th It Ingle myg 60	18379	9 .
	Tide Lands, Benson Lor Co buila	18031	26th Logan Q-W. Yowell	373 1838	0
***	Tent, auth at Union + E	18075	534 Market Ge J. D. Salyers	18381	_ı
		18103			
	Tomeroni a. free liemse Trounce & Stoecker ext time BSt	234			
	" " pass claim B " "	235			
an an an an ga araan ah an 	Trees, gas boauth trim	306			
edensk organisation om miljer til gjör til retille franklik serferet forsk er tr ett till till fra		306 18259			
	Frounce & Stocker paso Claim	320			
n indramation defined in surface indicated the final service and surface in the final service	,	040			
	Jamplin Elet be, authorefund Contract Jelephone Line, borona de Black Co	18331			
	'i	18360			
. The state of the	Jakenaka M express stand	1839.7 379			
allica in regularization del administration del partie e fra partie e en, d , es ,	Treasurer pay 8 7 7 9 60 \$ 4.70	18401	and countries to the process of the countries and the process of the countries and t		
and the second of the condition of the second of the condition of the cond			: 		
					\

	STREETS		MISCELLANEOUS		
i	Utal St all to grade	20	Union Trust Cov. City Atty file	25 17699	
	Upao " app plat a/w"	95	U. Brethein Church remove trees	76 17784	
	" " auth P/O grade)	17841 123 17869	UM Republican Celub have bannen	77	
-	Univ ave remove wooden pipe in	128	U. S. Congress, re colorado River & Imperial	148	
•	" app diag a/20	184			
	Union & ESts auch tent at	214 18075			
	Wooda Place OW. grade	223 18092			
	Upas St Q/I to grade	353 8352	l ·	· · · · · · · · · · · · · · · · · · ·	
	<i>, O</i>		·		
					1
-		· · · · · · · · · · · · · · · · · · ·			
		· · · · · · · · · · · · · · · · · · ·	· · · · · · · · · · · · · · · · · · ·	and was the same of the control	
	· · · · · · · · · · · · · · · · · · ·	·		and the second s	
-		· · · - · - · · · · · · · · · · · ·		 	
			· · · · · · · · · · · · · · · · · · ·		· · · · · · · · · · · · · · · · · · ·
-		Arrest to compare to supply			ang pelap tengah kapangan-rumana ngunar saka kaban kaban saka pelabahan saka
					
				»	
.	2			· pa · · · · · · · · · · · · · · · · · ·	
		- 			
		A			
-					
	en e	· · · · · · · · · · · · · · · · · · ·	and the second s		A CONTRACTOR CONTRACTOR OF THE STATE OF THE
• • •					
	. 19 mg ng			 \	
-		· · · · · · · · · · · · · · · · · · ·			·
	<i>i</i>			· 	
				an	
			•		
					i 30
					n man y franco i man manustatano neg tatando al consplicio estaba an manusana, a
				٠. ٠	
				e e distribuir e e e e e e e e e e e e e e e e e e e	
					um, se est maior albaja (hara apraiara) i e e
				ų	
				i	



					AS-
	CMDERMO		MISCELLANEOUS		
	STREETS 2/20+0. S+ Q / D+ D. D.	99	e de la secritario de la compansión de l	35	!
	Voltaire St R/I to light	17825	Vew De Eau Apts, refund outh	92	
	Villa Drive " " " Voltaire St. eng land to open	128	Victor Levin, fruit roeg.	17822	2
	June 2) ing suna no pen	128	Vault transformers light Cier a/B.	319	
	" " discip a/d"	128	Von Osten R.E. Junk Collector Voughn J.A. pool Lall	378 18397	
	Viota Place " Zag + a/D "	243			
	v 11 11 discip "	243 18138	·		
	Villa Prino R/J water system in	248 18/63			
	Volcan L& Water Co, re ext option to bity	271 18/83		·,	
	Volcan L+ Water Co, re ext option to bity of property " " " furnish data re transfer	271 18184			
	• · · · · · · · · · · · · · · · · ·				
		1	•		

•		· •			
		·			
	· · · · · · · · · · · · · · · · · · ·	. ∵∵ ng mande			e e e e e e e e e e e e e e e e e e e
		·		• • • • • • • • • • • • • • • • • • • •	
				<u> </u>	
				(
			· · · · · · · · · · · · · · · · · · ·		
			en e	<u> </u>	en e
					,
	• • • • • • • • • • • • • • • • • • • •	,			
					•
			! <u>.</u>		




٠.			<i>J</i>		
	STREETS	13-	MISCELLANEOUS		*
	Woolman ave Eof 404 R/Iclose	17691	West arking ton adopt map.	17719	
	Walnut " eng plans to pave.	1770.6.	William & Earl, candy wheel	17.7.19 36 17729 76	
<u>.</u> .	Wawona Drive "Ydg + A-D , grade	17707	" la accept resignation Harbon	17788	
	Walnut ave app plat all pare	17842	Wanganheim J. "	17788	
	Wellbom St " " " gade	(()	Whitney A. a. survey La River Water supply		
		7 7	Wilson J. M. plumit carry bannen	92	
	11) and to One and P/D made	123	Thitmand I Quite stand	92	
	Washington ave auth P/O grade	123	Whitmarsh I auto stand	17822 17849	i
	er men of Plat	139	West Coast Lbs Co, refund 500.	125	
			Waschan R. a. storage tank	127	
	Willow St. ext time & Engeliretsen	17952	Williams Geo remove trees 4th St	17878	
		17976	Wires, order un derground on 5th 8+ bet		
	Woolman « ext time Goodbody.	17990	Willis Fauto stand	17900	
	Cellborn time hear protests on grading	1 / / / /	Whipple F. free license	17900 134	
w + 4	Woolman Que Del close fortion	18060	Wirty auto Service, revoke lience	17905	
	Walnut Sts et al " grade	18095	Woodson CVR gromoted Fire Dept	17922	
	Whitman " water Dept ext main.	18/06	Westfall J.W. " Police "	17.923	
	Walnut ave R 19 to pave	18165	Wilson Frances lience	17926	
	Willow Sterry aing a/Ding	18192	Evharfinger Chief, appointed	17939	
,	Wellbom Torrence, time hear protest	18198	Evaller Ja, R/W water Lipeline	17958	-
	Woolman ave eng a/D grade	18244	Western Inv Co. " " " "	17958	
	" " app 1 "	18246	weist J. K. free license	161 17,961	
	Willow A eng " "	\cup \prime \circ	Watson Max leave of absence	215 18078	
	$m{\ell}$		Willis Pauth refund \$10.10	215	e de la compansa de l
	" + Macaulay, are light		Woolman C. appt City adv. com.	18098	•
	lvorks are R/I to grade	348 18350	White Star Motar Co. auto stand	18103	
	Walnut ave time Rear protest.	366 18366	Weersia FA Fruit and veg	232	
			Weersig F.a. fruit and veg	18103	
· <u>-</u> - ·		076	Williams O.A. free license	237 18/225	
	Witherby St auth P/O "	l	Woods BW. auto stand	269	
			White Star Motor les auto stand	269	
			Walnuts, auth Freysell	270	
			Wilson Jauth carry banner	18174	
		l.	Wells R & auto stand	18264 307	
	·	1	loalters w " "	18264 337	
			Wright allen Hinvite 6 M. to City		
	<u> </u>	1	Wood 6. appt in Fire Dipt	18328	
			Wahrenberger J. Jext time 1/6 3 Mst.	18340 342	
		1	Wilson H. storage tank	18341 366	
A	· · · · · · · · · · · · · · · · · · ·		Wahrenberger Jappear re 86.	18363 372	
	and the second s		Wheeler W. E. auto stand	18376	and the second s
		1	Wolfson A. Truit + veg	18316	
			Whitney A. refund & 8.00	18388	
			Walters B.J. auto Stand	18318	
			Supage X	•	

WATER WATER 191 28 7703 Denver St, ext main in Clerk adv sale \$6.500,000 Bonas 18033 77/2 S/B 5000 bblo cement for auth stand sipes 8034 192 7722 Burlingame, install 2 stand pipes in " refund to Eaw De Eaw apits" 8036 192 - I lat main in T St un gine ant 772 7 Reckard F. accept resignation 8037 192 7744 Cryamaca Water Co, extend time buy Sterne Bivo, contract for pump o 194 7740 System on Pier, auth contract Brown to promoted in Dep 18089 215 7766 Udvisory Com, repeal res appting Cluther mains 8080 2 3*o* Lewis I. J. appta Sec " appointed 7767 8098 233 768 Whitman St, ext main 76 Bonjtapike Line kike 7785 Contract Llewellyn Jon Wko auth Who for bids on conduit, Cottonwood 8106 235 Ext mains auth to sell system to City Lengamaca Water & furnish proposition 8116 2 35 7795 J/Bias Laul 30" pipe Doc No 80740 78 Delbellyn Iron Wha 8117 240 Whitney make survey of SD River 7796 Reject bids pipe Bonita Pipe Lis 8/33 17799 U/B 5000bble ciment reject Bit 248 ldo bids equip lift water in M Valley 18148 246 7500 Stockton St, ext water main " " settling reservoir in " " System on Ciex 7833 Alla Drive, water system 8163 270 Refund 0.50 le Coast Lbr Co. Cottonwood Stept " main 8176 271 17875 Contract Settling resprosis M. Valley
128
17888 Volcan It W. Co. ext option to city
129
17896 " " " " furnish data re transfer
129 Suthext mains 8/81 271 Water Pipe in East &D. remove 8183 271 moore & 6 appointed in 271 Hazzard Gould, refund 87.00 17897W/B, material Bonita Pipe line 8185 274 17899 bontrat adv. Const Co Laul mer material Bonds, accept Dia & Caly mt W. C. 8203 275 Auth ext mains & Fe &/ev Lower 12" main in 5th & arctic 8204 275 " Gronier Truck Co" 8205 292 Chief Clerk qualify as Notary Public 17916 W/B pipe connect lengamaca to our system 147 Ext mains various - auth 18239 Ber6 authest mains 8260 308 Couyanaco Water Co atty prepare lease Tetura M. auth refund to 8269 340 7944 System on Pien L 6 Fay accept buth Grelimmary work El Monte O Claux 8334 367 7953 Linance Dapt Ling 3000'steel flume " various ext man 8369 312 7955 Vonaldson & Contract Laul pipe Blacker Fappointed 8376 374 buth a greements for CR/w. 18386 374 Mayor accept deed So Cal Mt Water Go 8397 374 17968 8388 379 " Contract Cottonwood Conduit Ext mains 8399 380 Bits authon 2664-10" puper 7986 Soweth Flo pase Claim 18403 380 Bonita Pipe Line supplies 8404 17997 Settling restrooir ext time 380 8406 Standard Iron Wks, contract 18014 auth ext main in Kamsey & W relieved. 8025 189 I/B. deliver supplies to B. Res. site 8028 8029 189

18030

MISCELLANEOUS STREETS


ISCELLA NEOUS Continued W Miscellaneous -B- CONTLINUED. 378 1817.6 Welle & E auto stano Barfoot a express stand 83.97 378 18397 379 18/70 Williams & F. fruit + regetables Bergstressin mus sell mase. 18174 levestern Pipe & S. 60 auth Contract of Banner, auth & Wilson Carry on 18400 271 18185 Wohrenberger Lext time Nov 18t \$ 63418407 272 381 Bonita Pipe Line a/B material for Baybily Elect to auth refund to 18188 274 Baltas J. peanut + popcom stana 18201 287 Bauman Um Li quor License Begelman M fruit I ve g 18219 288 Benson M. E. ext time S/6 Newport 18223 Bailey JW auts Stand Banners, Police auth remove all 18264 320 18298 339 Brickley a.L. express stana Bard n Junk Collector 340 Bettinger F.J. Firedupt 8328 Bay Lity Elect bo repundanth 18333 372 Barfoot A.M. exp stana 1.8376 372 Bennett O. L. auto " 8376 Brown W.A. 8397 Grott ble " " Barbara Worth-Hotel; runner 398 Surrows, appt pound master



J					
	stree ts		MISCELLANEOUS		
· · · · · · · · · · · · · · · · · · ·				173	}
	*		Zemeh Mrs F. Junk Collector Zlabovsky L.	18032	
			" fruit Toegetables	18103	
	•				
		`			·
				<u> </u>	
_					
. • ·					* * * * * * * * * * * * * * * * * * *
				·	
. • •	· · · · · · · · · · · · · · · · · · ·				•
					4
		·			
	•	١			· •
		· · · ·			
		, <u></u>		,	•
 .	· · · · · · · · · · · · · · · · · · ·		•		
· - • · · · · · · · · · · · · · · · · ·					
e e ren v ers					
. #		1 ₀			a and a second of the second o
<u></u> .			angles and a second of the sec		
	in the second se	or and analysis of the		. <u>-</u>	e de la compania del la compania de la compania del la compania del la compania de la compania del la

- 現	•				· · · · · · · · · · · · · · · · · · ·

Tinance Department 337 Adv. B. light system on Dies M. A. Dredg bo pass claim \$ 15,806 34 1831.8 338 18323 Standard Iron loves " " 341 1833L Buy water sipe on condition for *341* 18338 366 UB Storm Drain in n St 367 " Filtration Plant Purchase 3000'stell Flume 372 372 Hale E. I Comfort Stay pass claim 1.8315 374 1.8389 U/B. Municipal Float Hale & I pass claim Georgia Bridge 18402
Sowth Fdrs Co " Mission Valley Plant 18403
380 Pac Hdw + S " " \$232.15 for values 18404 380 HaleET " comfort Station 8405



RESOLUTION NO. 17665.

OVERRULING PROTESTS- DOVE STREET.

BE IT RESOLVED by the Common Council of the City of San Diego, as follows:

That the protests and Objections of R. M. Hubbard, filed June 1, 1914, against the opening and extending of Dove Street, through block 85 of Middletown, from Nutmeg Street south to Arroya Drive, in the City of San Diego, California, as per Resolution of Intention No. 17117, adopted April 27, 1914, be, and the same are hereby overruled.

I HEREBY CERTIFY that the above and foregoing is a full, true and correct copy of Resolution No. 17665 of the resolutions of the City of San Diego, California, as adopted by the Common Council of said City on the 29th day of June, 1914.

Allen H. Wright,

City Clerk of the City of San Diego, California.

By Hagues Deputy.

RESOLUTION NO. 17666.

BE IT RESCLVED by the Common Council of the City of San Diego, as follows:

That Resolution of Intention No. 17112, adopted by this Common Council on the 27th day of April, 1914, for the sidewalking and curbing of 26th Street, between C and K Streets, be and it is hereby repealed.

RESOLUTION NO. 17667.

BE IT RESOLVED by the Common Council of the City of San Diego as follows:

That the City Engineer of the City of San Diego, California, becand he hereby is authorized and directed to examine the protest of property owners against the paving of Sixth Street, in said City, from the north line of B Street to the City Park, contained in 77795, filed in the office of the City Clerk on the 13th day of June, Document No. 1914, and to ascertain whether or not the signers of said petition are the true owners of the property set opposite their names, and whether or not said petition is properly signed by the owners of a majority of the property affected by said work and improvement upon said Sixth Street, between said points, and to report his findings in said matter to this Common Council no later than two-thirty o'clock, Wednesday, July the 8th, 1914.

RESOLUTION NO. 17668.

BE IT RESOLVED by the Common Council of the City of San Diego as follows:

That permission be and it is hereby granted H. C. Sparks of 3055 Kalmia Street, to do blasting at 30th and Ash Streets, in said City, said work being in front of the New Brooklyn School, and to be subject to regulation by this Council.

RESOLUTION NO. 17669.

BE IT RESOLVED by the Common Council of the City of San Diego as follows:

That the City Engineer be and he is hereby authorized and directed to check up the amount of sidewalking and curbing yet to be done on Robinson Avenue, west of Park Boulevard, and report same to this Council in writing.

RESOLUTION NO. 17670.

BE IT RESOLVED by the Common Council of the City of San Diego as follows:

That the Auditor be and he is hereby authorized and directed to issue the following licenses, subject to regulation by the Police Department, and subject to revocation at any time for cause.

Chas. Twambly, Lunch Stand at southeast cor. 5th and I Sts.

- J. Dynes, free soldiers license peddle flags, etc.
- D. F. Mack, peddle fruit and vegetables.
- J. F. Aldrich, pool hall 4 tables, transfer from 329 H to 311 H Street.

Jake Robinoriz, fruit and vegetables.

J. A. Marks, pool hall, 4 tables, 1815 Adams Avenue.

RESOLUTION NO. 17671.

BE IT RESOLVED, By the Common Council of the City of San Diego, as follows:

That it be and is hereby determined by this Common Council that Douglass Street from the east line of Goldfinch Street to the west line of Eagle Street be improved between said points by the construction of sidewalks and curbs thereon, in accordance with the specifications for such work, as contained in Ordinance No. 5250, approved Sept. 4th, 1913.

That the owners of property fronting upon said street between said points shall have until the 15th day of September, 1914 within which to construct sidewalks and curbs thereon at private contract.

That the City Engineer be and he is hereby authorized and directed to prepare a profile of the sidewalk of said street between said points, and furnish to any person applying therefor an estimate of the number of cubic yards of excavation or embankment necessary to bring any portion of the sidewalk of said street to its official grade.

That on said 15th day of September, 1914, said City Engineer shall furnish this Council a detailed report showing the amount of sidewalking and curbing yet to be done on said street between said points.

That the City Clerk advertise the fact that said improvement has been decided upon, and that property owners desiring to construct sidewalks and curbs by private contract must complete said work on or before the said 15th day of September, 1914.

RESOLUTION NO. 17672.

BE IT RESOLVED by the Common Council of the City of San Diego as follows:

That the following be and they hereby are appointed special police officers, in and for the City of San Diego, California, without compensation, said appointments to be for the 2nd, 3rd, 4th and 5th days of July, 1914.

C. L. Jeancon, A. J. Morganstern, G. J. Champlain, C. H. Heilbron, T. H. Tracey, L. G. Coop, Dr. W. H. Kimball, Duncan McKinnon, Charles Dietzel, R. V. Dodge, C. A. Richardson, W. Hogaboom, Fred Starkey & Geo. B. Frank.

RESOLUTION NO. 17673.

BE IT RESOLVED by the Common Council of the City of San Diego, as follows:

The City Engineer is hereby directed to furnish this Common Council with plans, drawings and typical cross-sections and specifications for the grading and paving with decomposed granite, and curbing of LONG BRANCH AVENUE, in said City, for the entire length of said street, as petitioned for in Document No. 55170, on file in the office of the City Clerk of said City.

RESOLUTION NO. 17674.

BE IT RESOLVED by the Common council of the City of San Diego, as follows:

That the City Engineer is hereby directed to furnish the Common Council with a diagram of the property affected and benefited by the work and improvement on BACON STREET, in said City, from the northeasterly curb line of Brighton Avenue to a point 10 feet northeasterly from the northeasterly line of West Point Loma Boulevard, as particularly described in Resolution of Intention No. 16341 and to be assessed to pay the expenses thereof.

RESOLUTION NO. 17675

BE IT RESOLVED by the Common Council of the City of San Diego, as follows:

The City Engineer is hereby directed to furnish this Common Council with plans,
drawings and typical cross-sections and specifications for the paving of PROSPECT STREET,
from the southwesterly line of La Jolla Boulevard to the northeasterly line of Exchange
Place, and of PROSPECT PLACE, from the northeasterly line of Exchange Place to the north-

easterly line of Torrey Road, in the City of San Diego, California.

RESOLUTION NO. 17676.

BE IT RESOLVED by the Common Council of the City of San Diego, as follows:

The City Engineer is hereby directed to furnish this Common Council with a description of the exterior boundaries of the district of lands in said City to be affected and benefited by, and to be assessed to pay the costs and expenses of the paving of PROSPECT STREET, from the southwesterly line of La Jolla Boulevard to the northeasterly line of Exchange Place, and of PROSPECT PLACE, from the northeasterly line of Exchange Place to the northeasterly line of Torrey Road, in the City of San Diego, California.

RESOLUTION NO. 17677.

BE IT RESOLVED by the Common Council of the City of San Diego, as follows:

That the City Engineer of the City of San Diego, California, be and he is hereby authorized and directed to furnish to this Common Council a careful estimate of the number of cubic yards of excavation and the number of cubic yards of embankment necessary to bring MYRTLE Street in the City of San Diego, California, for the entire width of said street, from property line to property line, from the West line of Park Boulevard to the east line of Vermont Street including the entire width and length of all intersections of said Myrtle Street with cross streets, between said points, to its official grade and cross-section, excepting such portion of the said Myrtle Street and the said intersections of streets between said points required by law to be kept in order or repair by any person or company having railroad tracks thereon;

That said estimate shall be made in Duplicate, one copy of which shall be kept on file in the office of the said City Engineer and shall, during office hours, be accessible for inspection by any person who may desire to inspect the same; that the said estimate shall include plans and specifications of the grading and of any and all culverts and bridges which it may be necessary to construct in doing said work.

And said City Engineer is further directed to furnish this Common Council with a description of the exterior boundaries of the district of lands to be affected and benefited by, and to be assessed to pay the costs and expenses of the afcresaid work or improvement.

RESOLUTION NO. 17678.

BE IT RESOLVED, by the Common Council of the City of San Diego, as follows:

That the City Engineer of the City of San Diego, California, be and he is hereby authorized and directed to furnish to this Common council a careful estimate of the number of cubic yards of excavation and the number of cubic yards of embankment necessary to bring A Street, from the east line of Granada Avenue to the west line of 30th Street in the City of San Diego, California, for the entire width of said street, from property line to property line, from the south line of A Street to the north line of B Street, including the entire width and length of all intersections of said A Street and 29th Street with cross streets, between said points, to their official grade and cross-section, excepting such portion of the said A Street and 29th Street and the said intersections of streets between said points required by law to be kept in order or repair by any person or company having railroad tracks

the re on;

That said estimate shall be made in duplicate, one copy of which shall be kept on file in the office of the said City Engineer and shall, during office hours, be accessible for inspection by any person who may desire to inspect the same; that the said estimate shall include plans and specifications of the grading and of any and all culverts and bridges which it may be necessary to construct in doing said work.

And said City Engineer is further directed to furnish this Common Council with a description of the exterior boundaries of the district of lands to be affected and benefited by, and to be assessed to pay the costs and expenses of the aforesaid work or improvement.

RESOLUTION NO. 17679.

BE IT RESCLVED, by the Common Council of the City of San Diego, as follows:

authorized and directed to furnish to this Common Council a careful estimate of the number of cubic yards of excavation and the number of cubic yards of embankment necessary to bring Long Branch Avenue, in the City of San Diego, California, for the entire width of said street, from property line to property line, for its entire length, including the entire width and length of all intersections of said Long Branch Avenue, with cross streets, between said points, to its official grade and cross-section, excepting such portion of the said Long Branch Avenue and the said intersections of streets between said points required by law to be kept in order or repair by any person or company having railroad tracks thereon;

That said estimate shall be made in duplicate, one copy of which shall be kept on file in the office of the said City Engineer and shall, during office hours, be accessible for inspection by any person who may desire to inspect the same; that the said estimate shall include plans and specifications of the grading and of any and all culverts and bridges which it may be necessary to construct in doing said work.

And said City Engineer is further directed to furnish this Common Council with a description of the exterior boundaries of the district of lands to be affected and benefited by, and to be assessed to pay the costs and expenses of the aforesaid work or improvement.

RESOLUTION NO. 17680.

BE IT RESOLVED by the Common Council of the City of San Diego, as follows:

That the Plat showing the boundaries of the district to be included in the assessment for the work and improvement on SEWER in Arizona Street, from the alley north of El Cajon Avenue to a point 25 feet south of Monroe Avenue, be, and the same hereby is approved; and the City Clerk of said City is hereby directed to file said plat in the office of the City Engineer of said City.

RESOLUTION NO. 17681.

BE IT RESCLVED by the Common Council of the City of San Diego, as follows:

That the Plat showing the boundaries of the district to be included in the assessment for the work and improvement on DALE STREET, in said City, from the north line of Nutmeg Street to the south line of Palm Street, be, and the same hereby is approved; and the City Clerk of said City is hereby directed to file said plat in the office of the City Engineer of said City.

I HEREBY CERTIFY that the above and foregoing is a full, true and correct copy of Resolutions Nos. 17666, 17667, 17668, 17669, 17670, 17671, 17672, 17673, 17674, 17675, 17676, 17677, 17678, 17679, 17680 and 17681 of the resolutions of the City of San Diego, California, as adopted by the Common Council of said City on the 1st day of July, 1914.

Allen H. Wright,

City Clerk of the City of San Diego, California.

By Jacques Deputy.

RESOLUTION OF AWARD NO. 17682.

Front Street.

RESOLVED, that the Common Council of the City of San Diego, California, having in open session on the 22nd day of June, 1914, opened, examined and publicly declared all sealed proposals or bids offered for doing the following work, to-wit:

All the street work described in Resolution of Intention No. 17055, adopted by this Common Council on April 21, 1914, and on file in the office of the City Clerk of said City, for the improvement of FRONT STREET, in said City, from the north line of Lewis Street to the north line of Dickenson Street produced west.

For a description of the work reference is hereby made to said Resolution of Intention No. 17055.

All of said street work to be done according to the specifications therefor contained in Ordinance No. 3510 of the ordinances of said City, and according to and as shown upon the plans, drawings and typical cross-sections and specifications contained in Document No. 75545, on file in the office of the City Clerk of said City, and copies of which are on file in the office of the City Engineer of said City; and by reference thereto all said specifications contained in said Ordinance No. 3510, and said plans, drawings and typical cross-sections and specifications contained in said Document No. 75545, are incorporated herein and made a part hereof.

The costs and expenses of said work and improvement are to be assessed upon the district which is more particularly described in said Resolution of Intention No. 17055.

The said Common Council determined that serial bonds to extend over a period of nine years from the second day of January next succeeding their issuance, bearing interest at the rate of seven per cent. per annum, shall be issued to represent assessments of twenty-five dollars or over for the costs of said work or improvement.

For further particulars, reference is hereby made to said Resolution of Intention No. 17055.

Said Common Council hereby rejects all of said proposals or bids, except the next herein mentioned, and hereby awards the contract for said work to the lowest, regular, responsible bidder, to-wit: To D. R. Macdonald, at the prices specified in his bid for said work, on file in the office of the Clerk of said City of San Diego, to-wit: Excavation, per cubic yard, eight cents; Embankment, per cubic yard, fifty-three cents; Culverts, complete, forty dollars.

The Clerk of said City of San Diego is hereby directed to post a notice of this award, conspicuously for five days on or near the chamber door of the said Common Council, and also to cause said notice to be published for two days in The Evening Tribune, adaily newspaper published and circulated and of general circulation, in said City of San Diego, and hereby designated for that purpose.

Passed and adopted by the said Common Council of the said City of San Diego, California, this 1st day of July, 1914, by the following vote, to-wit:

AYES- -COUNCILMEN Schmidt, Manney, Benbough, Adams and Fay.

NOES---NONE.

ABSENT-NONE.

Herbert R. Fay,

President of the Common Council of the City of

San Diego, California.

The foregoing Resolution of Award was thereupon approved by the said Common Council of the said City of San Diego, California, this 1st day of July, 1914, by the following vote, to-wit:

AYES --- COUNCILMEN Schmidt, Manney, Benbough, Adams and Fay.

NOES---NONE.

ABSENT-NONE.

being a three-fourths vote of said Common Council.

Herbert R. Fay,

President of the Common Council of the City of San Diego, California.

I HEREBY CERTIFY that the above and foregoing is a full, true and correct copy of Resolution No. 17682 of the resolutions of the City of San Diego, California, as adopted by the Common Council of said City on the 1st day of July, 1914.

Allen H. Wright,

City Clerk of the City of San Diego, California.

By Magacanes D

RESOLUTION OF AWARD NO. 17683.

Fenelon Street.

RESOLVED, that the Common Council of the City of San Diego, California, having in open session on the 22nd day of June, 1914, opened, examined and publicly declared all sealed proposals or bids offered for doing the following work, to-wit:

All the street work described in Resolution of Intention No. 17060, adopted by this Common Council on April 21, 1914, and on file in the office of the City Clerk of said City, for the improvement of FENELON STREET, in said City, from the northwesterly line of Rosecrans Street to the northwesterly line of Pueblo Lot 198.

For a description of the work reference is hereby made to said Resolution of Intention No. 17060.

All of said street work to be done according to and as shown upon the plans, drawings and typical cross-sections and specifications contained in Document No. 71041, on file in the office of the City Clerk of said City, and copies of which are on file in the office of the City Engineer of said City; and by reference thereto all said plans, drawings and typical cross-sections and specifications contained in said Document No. 71041, are incorporated herein and made a part hereof.

The costs and expenses of said work and improvement are to be assessed upon the district which is more particularly described in said Resolution of Intention No. 17060.

The said Common Council determined that serial bonds to extend over a period of nine years from the second day of January next succeeding their issuance, bearing interest at the rate of seven per cent. per annum, shall be issued to represent assessments of twenty-five dollars or over for the costs of said work or improvement.

For further particulars, reference is hereby made to said Resolution of Intention No. 17060.

Said Common Council hereby rejects all of said proposals or bids, except the next herein mentioned, and hereby awards the contract for said work to the lowest, regular, responsible bidder, to-wit: To Pioneer Truck Company, at the prices specified in its bid for said work, on file in the office of the Clerk of said City of San Diego, to-wit: Excavation, per cubic yard, 36 cents; Embankment, per cubic yard, 4 cents; Paving, per square foot, 4-1/2 cents; Cement curb, per lineal foot, 37 cents; Cement gutters, per square foot, 15 cents; Culverts, \$502.00.

The Clerk of said City of San Diego is hereby directed to post a notice of this

award conspicuously for five days on or near the chamber door of the said Common Council, and also to cause said notice to be published for two days in The Evening Tribune, a daily newspaper published and circulated and of general circulation, in said City of San Diego, and hereby designated for that purpose.

Passed and adopted by the said Common Council of the said City of San Diego, California, this 1st day of July, 1914, by the following vote, to-wit:

AYES --- COUNCILMEN Schmidt, Manney, Benbough, Adams and Fay.

NOES --- NONE.

ABSENT-NONE.

Herbert R. Fay,

President of the Common Council of the City of San Diego, California.

The foregoing Resolution of Award was thereupon approved by the said Common Council of the said City of San Diego, California, this 1st day of July, 1914, by the following vote, to-wit:

AYES --- COUNCILMEN Schmidt, Manney, Benbough, Adams and Fay.

NOES---NONE.

ABSENT-NONE.

being a three-fourths vote of said Common Council.

Herbert R. Fay,

President of the Common Council of the City of San Diego, California.

I HEREBY CERTIFY that the above and foregoing is a full, true and correct copy of Resolution No. 17683 of the resolutions of the City of San Diego, California, as adopted by the Common Council of said City on the 1st day of July, 1914.

Allen H. Wright,

City Clerk of the City of San Diego, California.

By Jacques Deputy

RESOLUTION NO. 17684.

BE IT RESCLVED by the Common Council of the City of San Diego, as follows:

That Resolution of Intention No. 17510, in the matter of the construction of a sewer in Glenwood Drive, in said City of San Diego, adopted by this Common Council on June 15, 1914, be, and the same hereby is repealed.

I HEREBY CERTIFY that the above and foregoing is a full, true and correct copy of Resolution No. 17684 of the resolutions of the City of San Diego, California, as adopted by the Common Council of said City on the 6th day of July, 1914.

Allen H. Wright,

City Clerk of the City of San Diego, California,

By Jacques Deputy

RES CLUTION OF INTENTION NO. 17685.

Sewer in Glenwood Drive.

BE IT RESOLVED, that it is the intention of the Common Council of the City of San Diego, California, to order the following improvements to be made in said City, to-wit:

The construction of a six-inch salt-glazed vitrified pipe sewer, 450 feet in length, together with one brick manhole and accessories therein, in Glenwood Drive, in said City, said sewer commencing at the termination of the present sewer line at the intersection of the northeasterly line of India Street with the center line of Glenwood Drive, and running, thence northeasterly and northerly in said Glenwood Drive to a point 40 feet southwesterly

from the southwesterly line of State Street; all as shown upon and according to the plans, drawings and typical cross-sections and specifications therefor contained in Document No. 76408, on file in the office of the City Clerk of said City, and copies of which are on file in the office of the City Engineer of said City.

All of said plans, drawings and typical cross-sections and specifications contained in said Document No. 76408 are hereby approved and adopted as the plans, drawings and typical cross-sections and specifications to be followed, in making said improvement; and by reference thereto, said plans, drawings and typical cross-sections and specifications are incorporated herein and made a part hereof.

All of said improvements to be made and said work to be done under and in conformity with that certain Act of the Legislature of the State of California, known as the "Vrocman Act."

That the contemplated work of improvement, hereinbefore mentioned, is in the opinion of said Common Council of more than local and ordinary public benefit, and the expense of said work and improvement is made chargeable upon the district hereinafter described, and said Common Council does hereby declare said district to be the district benefited by said work and improvement, and to be assessed to pay the costs and expenses thereof. Said district is described as follows, to-wit: All that real property in the said City of San Diego, included within the following boundary lines, to-wit:

Beginning at a point on the southeasterly line of Walnut Street distant 40 feet northeasterly from the northeasterly line of India Street; thence northeasterly along the southeasterly line of Walnut Street to an intersection with the southwesterly line of State Street; thence southeasterly along the southwesterly line of State Street to an intersection with the northwesterly line of Vine Street; thence southwesterly along the northwesterly line of Vine Street to a point distant 60 feet northeasterly from the northeasterly line of India Street; thence northwesterly on a line parallel to and distant 60 feet northeasterly from the northeasterly line of Glenwood Drive; thence northwesterly to a point on the northerly line of Glenwood Drive distant 40 feet northeasterly from the northeasterly line of India Street; thence northwesterly on a line parallel to and distant 40 feet northeasterly from the northeasterly line of India Street; thence northwesterly on a line parallel to and distant 40 feet northeasterly from the northeasterly line of India Street to the point or place of beginning; excepting therefrom all public streets, roads, alleys, avenues and highways.

A plat of which said district, indicating by a boundary line the extent of the territory included in said assessment district, approved by said Common Council, is on file in the office of the City Engineer of said City; reference to which is hereby made.

That the Evening Tribune, a daily newspaper published and circulated, and of general circulation, in the said City of San Diego, be, and it is hereby designated as the newspaper in which this Resolution of Intention shall be published by two insertions, and the notice of the passage thereof shall be published by two insertions, in the manner and by the persons required by law.

That the Clerk of the said City of San Diego be, and he is hereby directed to post this Resolution conspicuously for two days on or near the chamber door of the said Common Council, and to cause the same to be published by two insertions in said daily newspaper in the manner required by law.

That the Street Superintendent of the said City of San Diego shall, after the passage of this Resolution of Intention, cause to be conspicuously posted along all streets and parts of streets and other public places and rights of way where the work and improvement hereinbefore described is to be done and made, notices of the passage of this Resolution, in the manner and in the form required by law, and shall also cause a notice similar in substance to be published by two insertions in said daily newspaper, in the manner required by law,

and thereupon said Superintendent of Streets shall cause to be filed in the office of the City Clerk of said City, affidavits showing the posting and publication of the said notices of street work.

That the City Clerk of said City be, and he is hereby directed, immediately upon the passage of this Resolution of Intention, to mail, with postage thereon prepaid, to each property owner whose property is to be assessed to pay the costs and expenses of said improvement, a postal card containing notice of the passage of this Resolution, designating the location and limits of the improvement provided for herein, and referring to this resolution for particulars, and stating that property belonging to such owner is to be assessed for said improvement, all in the manner, substance and form as prescribed by law; and thereupon said Clerk shall cause to be filed affidavits in proof of such mailing.

Passed and adopted by the said Common Council of the said City of San Diego, California, this 6th day of July, 1914, by the following vote, to-wit:

AYES---COUNCILMEN Schmidt, Manney, Benbough, Adams and Fay.

NCES---NONE.

ABSENT-NONE.

Herbert R. Fay.

President of the Common Council of the City of San Diego, California.

Allen H. Wright,

I HEREBY CERTIFY that the above and foregoing Resolution of Intention was passed by the Common Council of the said City of San Diego, at the time and by the vote above stated.

Clerk of the Common Council of the City of San Diego.

(SEAL)

By W. E. Bartlett Deputy.

I HEREBY CERTIFY that the above and foregoing is a full, true and correct copy of Resolution No. 17685 of the resolutions of the City of San Diego, California, as adopted by the Common Council of said City on the 6th day of July, 1914,

Allen H. Wright,

City Clerk of the City of San Diego, California.

By Ma Jacques Deputy.

RESOLUTION OF INTENTION NO. 17686.

Fifth Street Lighting No. 5.

RESOLVED, that it is the intention of the Common Council of the City of San Diego, California, to order the following improvement to be made within said City, to-wit:

The furnishing of electric current for the lighting of Fifth Street, in the City of San Diego, California, between the south line of A Street and the north line of H Street, together with the maintenance of the posts, wires, conduits and lamps on said Fifth Street, between said points. Such furnishing of electric current, and such maintenance of appliances shall be for the period of eleven months and two days from and after August 28th, 1914, towit: to and including June 30th, 1915.

Said work of improvement shall be done in all respects according to and at the places shown by, and of the materials provided for in, the plans and specifications therefor to be hereafter prepared by the City Engineer of said City, and furnished to this Common Council, as hereinafter set forth.

That the exterior boundaries of the district of lands in said City of San Diego to be benefited by said improvement, and to be assessed to pay the costs and expenses thereof, and to be known as the assessment district, are hereby specified as follows, to-wit:

Beginning at a point on the south line of A Street, distant 100 feet west from the

west line of Fifth Street; thence south on a line parallel to and distant 100 feet west from the west line of Fifth Street to the north line of H Street; thence east along the north line of H Street to a point distant 100 feet east from the east line of Fifth Street; thence north on a line parallel to and distant 100 feet east from the east line of Fifth Street to the south line of Broadway; thence northwesterly to a point on the north line of Broadway, said point being distant 50 feet east from the east line of Fifth Street; thence north on a line parallel to and distant 50 feet east from the east line of Fifth Street a distance of 70 feet; thence east on a line parallel to and distant 70 feet north from the north line of Broadway to a point 100 feet east from the east line of Fifth Street; thence north on a line parallel to and distant 100 feet east from the east line of Fifth Street; thence north on a line parallel to and distant loo feet east from the east line of Fifth Street to the south line of A Street; thence west along the south line of A Street to the point or place of beginning; excepting therefrom all public streets, roads, alleys, avenues and highways.

Said Common Council does hereby order that one-fifth of the costs and expenses of said improvement shall be paid out of the Treasury of said City of San Diego, from the Street Light Fund of said City.

That the proposed improvement is hereby referred to the City Engineer of said city, and said City Engineer is hereby directed to make and file, with the Clerk of said Common Council, a report, in writing, presenting the following:

- 1. Plans and specifications for the work required in order to make said improvements:
- 2. An estimate of the cost of said improvement and of the incidental expenses in connection therewith;
- 3. A diagram showing the district above referred to, and also the boundaries and dimensions of the respective subdivisions of the land within said district, each of which subdivisions shall be given a separate number in red ink upon said diagram.
- 4. A proposed assessment of the total amount of the costs and expenses of the proposed improvement upon the several subdivisions of land in said district in proportion to the estimated benefits to be received by such subdivisions, respectively, from said improvement; provided, that whenever any portion or percentage of the cost and expenses of such improvement is ordered to be paid out of the treasury of the municipality, as hereinabove provided, the amount of such portion or percentage shall first be deducted from the total estimated cost and expenses of such improvement, and the assessment upon property, proposed in said report, shall include only the remainder of said estimated costs and expenses. Said assessment shall refer to such subdivisions upon said diagram by the respective red ink numbers thereof, and shall show the names of the owners, if known, otherwise designating them as unknown. No mistake in the name of the owner of any parcel of land shall affect the validity of the assessment thereon.

This proceeding shall be designated as "Fifth Street Lighting No. 5."

Passed and adopted by the said Common Council of the said City of San Diego, California, this 6th day of July, 1914, by the following vote, to-wit:

AYES --- COUNCILMEN Schmidt, Manney, Benbough, Adams and Fay.

NOES---NONE.

ABSENT-NONE.

Herbert R. Fay,

President of the Common Council of the City of San Diego, California.

I HEREBY CERTIFY that the above and foregoing Resolution was passed by the Common Council of the said City of San Diego, at the time and by the vote, above stated.

Allen H. Wright,

City Clerk of the City of San Diego, California, and Ex-Officio

Clerk of the Common Council of the City of San Diego.

(SEAL)

By W. E. Bartlett Deputy.

I HEREBY CERTIFY that the above and foregoing is a full, true and correct copy of Resolution No. 17686 of the resolutions of the City of San Diego, California, as adopted by the Common Council of said City on the 6th day of July, 1914.

Allen H. Wright,

City clerk of the City of San Diego, California.

By Jacque Deputy.

RESCLUTION OF INTENTION NO. 17687.

Park Boulevard.

BE IT RESOLVED By the Common Council, of the City of San Diego, that the public interest and convenience of said City require the closing up of a portion of the street hereinafter mentioned; and,

BE IT FURTHER RESOLVED, that it is the intention of said Common Council to order the closing up of twenty-five (25) feet on each side of PARK BCULEVARD, in said City, between the north line of Balboa Park and the south line of University Avenue.

That it is not deemed necessary that any land be taken therefor.

That the exterior boundaries of the district of lands in said City to be affected by said work and improvement, and to be assessed to pay the damages, costs and expenses thereof, are described as follows, to-wit:

Beginning at a point on the north line of Balboa Park distant 140 feet west from the west line of Park Boulevard produced south; thence north on a line parallel to and distant 140 feet west from the west line of Park Boulevard to an intersection with the south line of Cypress Avenue; thence north to an intersection of the north line of Cypress Avenue with the center line of the north and south alley in block 242, University Heights; thence north along the center line of said alley in said block 242 to an intersection with the south line of Pennsylvania Avenue; thence northeasterly to an intersection of the north line of Pennsylvania Avenue with the center line of the northeasterly and southwesterly alley in block 241, University Heights; thence northeasterly along the center line of said alley in said block 241 to an intersection with the south line of Robinson Avenue; thence northerly to a point on the north line of Robinson Avenue distant 100 feet west from the west line of Park Boulevard; thence north on a line parallel to and distant 100 feet west from the west line of Park Boulevard to an intersection with the south line of University Avenue; thence east along the south line of University Avenue to a point distant 150 feet east from the east line of Park Boulevard; thence south on a line parallel to and distant 150 feet east from the east line of Park Boulevard to an intersection with the north line of Robinson Avenue; thence west along the north line of Robinson Avenue to an intersection with the east line of Park Boulevard; thence southwesterly to an intersection of the west line of Indiana Street with the southeasterly line of Park Boulevard; thence south along the west line of Indiana Street to an intersection with the south line of lot 29, block 248, University Heights; thence west along the south line of said lot 29 to an intersection with the east line of the alley in said block 248; thence south along the east line of the alley in said block 248 and south along the east line of the alley in blocks 247 and 246, University Heights, and south along the east line of said alley produced south to an intersection with the north line of Balboa Park; thence west along the north line of said Balboa Park to the point or place of beginning; excepting therefrom all public streets, roads, alleys, avenues and highways.

That THE EVENING TRIBUNE, a daily newspaper published and circulated, and of general circulation, in the said City of San Diego, be and it is hereby designated as the newspaper in which the Street Superintendent of said City shall cause to be published, in the manner

and form required by law, notice of the passage of this Resolution of Intention, and the said Street Superintendent is hereby directed to cause notices of the passage of this resolution to be posted in the manner and form required by law, and to cause a notice similar in substance to be published in said newspaper for a period of ten days in the manner required by law.

Passed and adopted by the said Common Council of the said City of San Diego, California, this 6th day of July, 1914, by the following vote, to-mit:

AYES --- COUNCILMEN Schmidt, Manney, Benbough, Adams and Fay.

NOES---NONE.

ABSENT-NONE.

Herbert R. Fay,

President of the Common Council of the City of San Diego, California.

Allen H. Wright,

I HEREBY CERTIFY that the above and foregoing Resolution of Intention was passed by the Common Council of the said City of San Diego, at the time and by the vote above stated.

City Clerk of the City of San Diego, California, and Ex-Officio Clerk of the Common Council of the said City of San Diego.

(SEAL)

By W. E. Bartlett Deputy.

I HEREBY CERTIFY that the above and foregoing is a full, true and correct copy of Resolution No. 17687 of the resolutions of the City of San Diego, California, as adopted by the Common Council of said City on the 6th day of July, 1914.

Allen H. Wright,

City Clerk of the City of San Diego, California.

By Magues

RESOLUTION OF INTENTION NO. 17688.

Lytton Street.

BE IT RESCLVED By the Common Council of the City of San Diego, that the public interest and convenience of said City require the closing up of a portion of the street hereinafter mentioned; and

BE IT FURTHER RESCLVED, that it is the intention of said Common Council to order the closing up of that portion of Lytton Street, in the City of San Diego, California, particularly described as follows, to-wit:

Commencing at the northeasterly line of Lytton Street at a point south 54° 17' east 101.04 feet from the intersection of the northwesterly line of Pueblo Lot 209 with the northeasterly line of Lytton Street; thence westerly on a curve to the left from a tangent north 54° 17' west with a radius of 144.03 feet, through an angle of 44° 43' 50" a distance of 112.44 feet to an intersection with the northwesterly line of Pueblo Lot 209; thence north 36° 10' east along the northwesterly line of Pueblo Lot 209, 41.70 feet to an intersection with the northeasterly line of Lytton Street; thence south 54° 17' east along the northeasterly line of Lytton Street; thence south 54° 17' east along the northeasterly line of Lytton Street; to the place of beginning.

That it is not deemed necessary that any land be taken therefor.

That the exterior boundaries of the district of lands in said City to be affected by said work and improvement, and to be assessed to pay the damages, costs and expenses thereof, are described as follows, to-wit:

Beginning at a point on the northwesterly line of Pueblo Lot 209 distant 50 feet northeasterly from the northeasterly line of Lytton Street; thence southeasterly on a line parallel to and distant 50 feet northeasterly from the northeasterly line of Lytton Street to an intersection with the northwesterly line of Evergreen Street; thence southwesterly

along the northwesterly line of Evergreen Street to an intersection with the northeasterly line of Lytton Street; thence northwesterly along the northeasterly line of Lytton Street to an intersection with the northwesterly line of Pueblo Lot 209; thence northeasterly along the northwesterly line of Pueblo Lot 209 to the point or place of beginning; excepting therefrom all public streets, roads, alleys, avenues and highways.

That THE EVENING TRIBUNE, a daily newspaper published and circulated, and of general circulation, in the said City of San Diego, be and it is hereby designated as the newspaper in which the Street Superintendent of said City shall cause to be published, in the manner and form required by law, notice of the passage of this Resolution of Intention, and the said Street Superintendent is hereby directed to cause notices of the passage of this resolution to be posted in the manner and form required by law, and to cause a notice similar in substance to be published in said newspaper for a period of ten days in the manner required by law.

Passed and adopted by the said Common Council of the said City of San Diego, California, this 6th day of July, 1914, by the following vote, to-wit:

AYES --- C CUNCILMEN Schmidt, Manney, Benbough, Adams and Fay.

NOES---NONE.

ABSENT-NONE.

Herbert R. Fay,

President of the Common Council of the City of San Diego, California.

I HEREBY CERTIFY that the above and foregoing Resolution of Intention was passed by the Common Council of the said City of San Diego, at the time and by the vote above stated.

Allen H. Wright,

City Clerk of the City of San Diego, California, and Ex-Officio Clerk of the Common Council of the said City of San Diego.

(SEAL)

By W. E. Bartlett Deputy.

I HEREBY CERTIFY that the above and foregoing is a full, true and correct copy of Resolution No. 17688 of the resolutions of the City of San Diego, California, as adopted by the Common Council of said City on the 6th day of July, 1914.

Allen H. Wright,

City Clerk of the City of San Diego, California.

By Jacques Deput

RESCLUTION OF INTENTION NO. 17689.

San Gorgonio Street.

BE IT RESOLVED By the Common Council of the City of San Diego, that the public interest and convenience of said City require the closing up of a portion of the street hereinafter mentioned; and,

BE IT FURTHER RESOLVED, that it is the intention of said Common Council to order the closing up of SAN GORGONIO STREET, in said City of San Diego, between a point 100 feet south from the south line of Pueblo Lot 117 produced east and the north line of the United States Military Reservation.

That it is not deemed necessary that any land be taken therefor.

That the exterior boundaries of the district of lands in said City to be affected by said work and improvement, and to be assessed to pay the damages, costs and expenses thereof, are described as follows, to wit:

Beginning at a point on the west line of San Gorgonio Street distant 100 feet south from the south line of Pueblo Lot 117 produced east; thence west on a line parallel to and distant 100 feet south from the south line of said Pueblo Lot 117 to a point distant 150

feet west from the west line of San Gorgonio Street; thence south on a line parallel to and distant 150 feet west from the west line of San Gorgonio Street and said west line produced south, to an intersection with the north line of the United States Military Reservation; thence easterly along the north line of the United States Military Reservation to a point distant 150 feet east from the east line of San Gorgonio Street; thence north on a line parallel to and distant 150 feet east from the east line of San Gorgonio Street to a point distant 100 feet south from the south line of Pueblo Lot 117 produced east; thence west on a line parallel to and distant 100 feet south from the south line of Pueblo Lot 117 produced east and the south line of Pueblo Lot 117 to the point or place of beginning; excepting therefrom all public streets, roads, alleys, avenues and highways.

That THE EVENING TRIBUNE, a daily newspaper published and circulated, and of general circulation, in the said City of San Diego, be and it is hereby designated as the newspaper in which the Street Superintendent of said City shall cause to be published, in the manner and form required by law, notice of the passage of this Resolution of Intention, and the said Street Superintendent is hereby directed to cause notices of the passage of this resolution to be posted in the manner and form required by law, and to cause a notice similar in substance to be published in said newspaper for a period of ten days in the manner required by law.

Passed and adopted by the said Common Council of the said City of San Diego, California, this 6th day of July, 1914, by the following vote, to-wit:

AYES --- COUNCILMEN Schmidt, Manney, Benbough, Adams and Fay.

NOES---NONE.

ABSENT - NONE.

Herbert R. Fay,

President of the Common Council of the City of San Diego, California.

I HEREBY CERTIFY that the above and foregoing Resolution of Intention was passed by the Common Council of the said City of San Diego, at the time and by the vote above stated.

Allen H. Wright,

City Clerk of the City of San Diego, California, and Ex-Officio Clerk of the Common Council of the said City of San Diego.

(SEAL)

By W. E. Bartlett Deputy.

I HEREBY CERTIFY that the above and foregoing is a full, true and correct copy of Resolution No. 17689 of the resolutions of the City of San Diego, California, as adopted by the Common Council of said City on the 6th day of July, 1914.

Allen H. Wright,

City Clerk of the City of San Diego, California.

By Macquel 1

RESOLUTION OF INTENTION NO. 17690.

23rd Street.

BE IT RESOLVED By the Common Council of the City of San Diego, that the public interest and convenience of said City require the closing up of a portion of the street hereinafter mentioned; and,

BE IT FURTHER RESQLVED, that it is the intention of said Common Council to order the closing up of <u>23rd Street</u>, in said City, Between the south line of G Street and the south line of Culverwell & Taggart's Addition.

That it is not deemed necessary that any land be taken therefor.

That the exterior boundaries of the district of lands in said City to be affected by said work and improvement, and to be assessed to pay the damages, costs and expenses

thereof, are described as follows, to-wit:

Beginning at a point on the south line of G Street distant 100 feet west from the west line of 23rd Street; thence south on a line parallel to and distant 100 feet west from the west line of 23rd Street to an intersection with the south line of Culverwell & Taggart's Addition; thence east along the south line of said Culverwell & Taggart's Addition to a point distant 100 feet east from the east line of 23rd Street; thence north on a line parallel to and distant 100 feet east from the east line of 23rd Street to an intersection with the south line of G Street; thence west along the south line of G Street to the point or place of beginning; excepting therefrom all public streets, roads, alleys, avenues and highways.

That THE EVENING TRIBUNE, a daily newspaper published and circulated, and of general circulation, in the said City of San Diego, be and it is hereby designated as the newspaper in which the Street Superintendent of said City shall cause to be published, in the manner and form required by law, notice of the passage of this Resolution of Intention, and the said Street Superintendent is hereby directed to cause notices of the passage of this resolution to be posted in the manner and form required by law, and to cause a notice similar in substance to be published in said newspaper for a period of ten days in the manner required by law.

Passed and adopted by the said Common Council of the said City of San Diego, California, this 6th day of July, 1914, by the following vote, to-wit:

AYES --- COUNCILMEN Schmidt, Manney, Benbough, Adams and Fay.

NOES---NONE.

ABSENT-NONE.

Herbert R. Fay,

President of the Common Council of the City of San Diego, California.

I HEREBY CERTIFY that the above and foregoing Resolution of Intention was passed by the Common Council of the said City of San Diego, at the time and by the vote above stated.

Allen H. Wright,

City Clerk of the City of San Diego, California, and Ex-Officio Clerk of the Common Council of the said City of San Diego.

(SEAL)

By W. E. Bartlett Deputy.

I HEREBY CERTIFY that the above and foregoing is a full, true and correct copy of Resolution No. 17690 of the resolutions of the City of San Diego, California, as adopted by the Common Council of said City on the 6th day of July, 1914.

Allen H. Wright.

City Clerk of the City of San Diego, California.

By Magues Deputy

RESOLUTION OF INTENTION NO. 17691.

Woolman Avenue.

BE IT RESOLVED By the Common Council of the City of San Diego, that the public interest and convenience of said City require the closing up of a portion of the street hereinafter mentioned; and,

BE IT FURTHER RESOLVED, that it is the intention of said Common Council to order the closing up of that portion of WOOLMAN AVENUE, in said City of San Diego, lying east of 40th Street, and more particularly described as follows, to-wit:

Commencing at the intersection of the north line of Woolman Avenue with the east line of 40th Street; thence north 89° 25' east along the north line of Woolman Avenue, 266.08 feet to an intersection of the public road dedicated by Ordinance No. 122 of the ordinances of said City; thence south 16° 10' east, parallel to and distant 20 feet westerly from the

easterly/line of the said City of San Diego, 83.05 feet to an intersection with the south line of Woolman Avenue; thence south 89° 25' west along the south line of Woolman Avenue, 217.12 feet; thence north 53° 01' west, 65.60 feet; thence curving to the right with a radius of 51.23 feet through an angle of 52° 26' a distance of 46.88 feet to the point or place of beginning.

That it is not deemed necessary that any land be taken therefor.

That the exterior boundaries of the district of lands in said City to be affected by said work and improvement, and to be assessed to pay the damages, costs and expenses thereof, are described as follows, to-wit:

Beginning at a point on the east line of 40th Street distant 140 feet north from the north line of Woolman Avenue; thence east on a line parallel to and distant 140 feet north from the north line of Woolman Avenue to an intersection with the easterly boundary line of the City of San Diego; thence southeasterly along the easterly boundary line of the City of San Diego to a point distant 140 feet southerly from the south line of Woolman Avenue produced east; thence west on a line parallel to and distant 140 feet south from the south line of Woolman Avenue produced east and the south line of Woolman Avenue to an intersection with the east line of 40th Street produced south; thence north along the east line of 40th Street produced south and the east line of 40th Street to the point or place of beginning; excepting therefrom all public streets, roads, alleys, avenues and highways.

That THE EVENING TRIBUNE, a daily newspaper published and circulated, and of general circulation, in the said City of San Diego, be and it is hereby designated as the newspaper in which the Street Superintendent of said City shall cause to be published, in the manner and form required by law, notice of the passage of this Resolution of Intention, and the said Street Superintendent is hereby directed to cause notices of the passage of this resolution to be posted in the manner and form required by law, and to cause a notice similar in substance to be published in said newspaper for a period of ten days in the manner required by law.

Passed and adopted by the said Common Council of the said City of San Diego, California, this 6th day of July, 1914, by the following vote, to-wit:

AYES --- CUNCILMEN Schmidt, Manney, Benbough, Adams and Fay.

NOES---NONE.

ABSENT-NONE.

Herbert R. Fay,

President of the Common Council of the City of San Diego, California.

I HEREBY CERTIFY that the above and foregoing Resolution of Intention was passed by the Common Council of the said City of San Diego, at the time and by the vote above stated.

Allen H. Wright,

City Clerk of the City of San Diego, California, and Ex-Officio Clerk of the Common Council of the said City of San Diego.

(SEAL)

By W. E. Bartlett Deputy.

I HEREBY CERTIFY that the above and foregoing is a full, true and correct copy of Resolution No. 17691 of the resolutions of the City of San Diego, California, as adopted by the Common Councilof said City on the 6th day of July, 1914.

Allen H. Wright.

City Clerk of the City of San Diego, California.

By Macques Deputy.

RESOLUTION OF INTENTION NO. 17692.

Hayes Avenue.

RESOLVED, that it is the intention of the Common Council of the City of San Diego, California, to order the following street work to be done, to-wit:

To open and extend HAYES AVENUE, through block 1, Subdivision of lots 48, 49 and part of 50 of Fleischer's Addition, from the west line of University Heights to the east line of Tenth Street, in the City of San Diego, California.

That the land which by this Common Council is deemed necessary to be taken therefor, and which this Common Council intends to take therefor, is described as follows, to-wit:

A portion of lot 13, block 1, Subdivision of lots 48, 49 and part of 50 of Fleischer's Addition, according to the map thereof, No. 851, filed in the office of the County Recorder of San Diego County, California, particularly described as follows, to-wit: Commencing on the west line of said lot 13 at a point 15.14 feet north of the southwest corner of said lot 13; thence easterly 125.05 feet to a point on the east line of said lot 13, distant 14.10 feet north from the southeast corner of said lot 13; thence south along the east line of said lot 13, 14.10 feet to the southeast corner of said lot 13; thence west along the south line of said lot 13, 125.05 feet to the southwest corner of said lot 13; thence north along the west line of said lot 13, 15.14 feet to the place of beginning;

Also, all of lot 14, said block 1, of said Subdivision of lots 48, 49 and part of 50 of Fleischer's Addition; and

Also, a portion of lot 15, said block 1, of said Subdivision of lots 48, 49 and part of 50 of Fleischer's Addition, particularly described as follows, to-wit: Commencing on the west line of said lot 15, at a point 19.86 feet south of the northwest corner of said lot 15; thence easterly to a point on the east line of said lot 15 distant 20.90 feet south of the northeast corner of said lot 15; thence north along the east line of said lot 15, 20.90 feet to the northeast corner of said lot 15; thence west along the north line of said lot 15, 125.06 feet to the northwest corner of said lot 15; thence south along the west line of said lot 15, 19.86 feet to the place of beginning.

That the exterior boundaries of the district hereby established, and the exterior boundaries of the district of lands hereby declared to be affected and benefited by said work or improvement, and to be assessed to pay the damages, costs and expenses thereof, are situated in the City of San Diego, California, and are described as follows, to-wit:

Commencing on the west line of Tenth Street at a point 135 feet south of the south line of Hayes Avenue; thence west on a line parallel to and distant 135 feet south of the of Hayes Avenue to an intersection with the southeast corner of lot 57, block 4 of Subdivision of lots 48, 49 and part of 50 of Fleischer's Addition; thence west along the south line of said lot 57, block 4, to the southwesterly corner of said lot 57, block 4; thence northwesterly along the southwesterly line of lots 57 and 56, block 4, of said Subdivision, to the northwesterly corner of said lot 56; thence east along the north line of lot 56, block 4, to the northeast corner of lot 56, block 4, distant 200 feet north of the north line of Hayes Avenue; thence east on a line parallel to and distant 200 feet north of the north line of Hayes Avenue, to an intersection with the west line of Tenth Street; thence easterly to the northwest corner of lot7, block 1, of said Subdivision; thence east along the north line of said lot 7, block 1, to a point distant 125 feet east of the east line of Tenth Street; thence south on a line parallel to and distant 125 feet east of the east line of Tenth Street to the south line of the said Subdivision; thence west along the south line of the said Subdivision to the point or place of beginning; excepting therefrom all public streets, roads, alleys, avenues and highways.

That THE EVENING TRIBUNE, a daily newspaper published and circulated, and of general circulation, in the said City of San Diego, be and it is hereby designated as the newspaper

in which the Street Superintendent of said City shall cause to be published, in the manner and form required by law, notice of the passage of this Resolution of Intention, and the said Street Superintendent is hereby directed to cause notices of the passage of this resolution to be posted in the manner and form required by law, and to cause a notice similar in substance to be published in said newspaper; for a period of ten days in the manner required by law.

Passed and adopted by the said Common Council of the said City of San Diego, California, this 6th day of July, 1914, by the following vote, to-wit:

AYES --- COUNCILMEN Schmidt, Manney, Benbough, Adams and Fay.

NOES---NONE.

ABSENT-NONE.

Herbert R. Fay,

President of the Common Council of the City of San Diego, California.

I HEREBY CERTIFY that the above and foregoing Resolution of Intention was passed by the Common Council of the said City of San Diego, at the time and by the vote above stated.

Allen H. Wright,

City Clerk of the City of San Diego, California, and Ex-Officio Clerk of the Common Council of the said City of San Diego.

(SEAL)

By W. E. Bartlett Deputy.

I HEREBY CERTIFY that the above and foregoing is a full, true and correct copy of Resolution No. 17692 of the resolutions of the City of San Diego, California, as adopted by the Common Council of said City on the 6th day of July, 1914.

Allen H. Wright,

City Clerk of the City of San Diego, California.

By A Jacques Deputy

RESOLUTION ORDERING WORK NO. 17693.

Torrence Street.

RESOLVED, by the Common Council of the City of San Diego, California, that the public interest and convenience of said City require the work hereinafter described to be done, and the time prescribed during which objections to said work and improvement might be made having expired, and no objection thereto having been made, and said Common Council hereby finding that no assessment is necessary therefor;

NOW, THEREFORE, the said Common Council hereby orders the following work to be done in said city, to-wit:

The closing up of the northeasterly seven (7) feet of Torrence Street, in the City of San Diego, California, between the northwesterly line of Fremont Street and the southeasterly line of Andrews Street.

And said portion of said Torrence Street is hereby closed.

Passed and adopted by the said Common council of the said City of San Diego, California, this 6th day of July, 1914, by the following vote, to-wit:

AYES --- COUNCILMEN Schmidt, Manney, Benbough, Adams and Fay.

NOES---NONE.

ABSENT-NONE.

Herbert R. Fay,

President of the Common Council of the City of San Diego, California.

I HEREBY CERTIFY that the above and foregoing Resolution was passed by the Common Council of the said City of San Diego, at the time and by the vote, above stated.

Allen H. Wright,

City Clerk of the City of San Diego, California, and Ex-Officio Clerk of the Common Council of the City of San Diego.

(SEAL)

By W. E. Bartlett Deputy.

I HEREBY CERTIFY that the above and foregoing is a full, true and correct copy of Resolution No. 17693 of the resolutions of the City of San Diego, California, as adopted by the Common Council of said City on the 6th day of July, 1914.

Allen H. Wright,

City Clerk of the City of San Diego, California.

y Macquel Deputy.

RES CLUTION OF AWARD NO. 17694.

Sewer in Alley between Grim and 31st Streets, and in Alley south of University Avenue.

RESOLVED, that the Common Council of the City of San Diego, California, having in open session on the 29th day of June, 1914, opened, examined and publicly declared all sealed proposals or bids offered for doing the following work, to-wit:

The construction in the alley between Grim Street and 31st Street, of a six-inch salt-glazed vitrified pipe sewer, together with eight brick manholes and accessories, said sewer commencing at the present manhole at the intersection of the center line of the alley in block 30 of Park Villas with the north line of Upas Street, and running thence northerly through said block 30 of Park Villas, along the right of way over block 29 of said Park Villas, through block 28, of said Park Villas, and through blocks G and B of McFadden & Buxton's North Park, and blocks 7 and 2 of Hartley's North Park, and across the intervening streets, a distance of 2547 feet, to the center line of the alley running east and west through said block 2 of said Hartley's North Park.

Also, as a part of said work, the construction of a six-inch salt-glazed vitrified pipe sewer, 210 feet in length, together with two dead-ends and accesories, in the alley running east and west in said block 2 of said Hartley's North Park, connecting with the said sewer last above described.

All of said work to be done as shown upon and according to the plans, drawings and typical cross-sections and specifications therefor contained in Document No. 74693, on file in the office of the City Clerk of said City, and copies of which are on file in the office of the City Engineer of said City; and by reference thereto all of said plans, drawings and typical cross-sections and specifications contained in said Document No. 74693, are incorporated herein and made a part hereof.

The costs and expenses of said work and improvement are to be assessed upon the district which is more particularly described in Resolution of Intention No. 17058, on file in the office of the City Clerk of said City.

For further particulars, reference is hereby made to said Resolution of Intention No. 17058.

All of said improvements to be made and said work to be done under and in conformity with that certain Act of the Legislature of the State of California, known as the "Vrooman Act."

Said Common Council hereby rejects all of said proposals or bids, except the next herein mentioned, and hereby awards the contract for said work to the lowest, regular, responsible bidder, to-wit: To A. C. Hose, at the prices specified in his bid for said work, on file in the office of the Clerk of said City of San Diego, to-wit: Sewer, complete, for the sum of \$2325.00.

The Clerk of said City of San Diego is hereby directed to post a notice of this

award conspicuously for five days on or near the chamber door of the said Common Council, and also to cause said notice to be published for two days in The Evening Tribune, a daily newspaper published and circulated and of general circulation, in said City of San Diego, and hereby designated for that purpose.

Passed and adopted by the said Common Council of the said City of San Diego, California, this 6th day of July, 1914, by the following vote, to-wit:

AYES --- C CUNCILMEN Schmidt, Manney, Benbough, Adams and Fay.

NOES- -- NONE.

ABSENT-NONE.

Herbert R. Fay,

President of the Common Council of the City of San Diego, California.

The foregoing Resolution of Award was thereupon approved by the said Common Council of the said City of San Diego, California, this 6th day of July, 1914, by the following vote, to-wit:

AYES --- COUNCILMEN Schmidt, Manney, Benbough, Adams and Fay.

NOES---NONE.

ABSENT-NONE.

being a three-fourths vote of said Common Council.

Herbert R. Fay,

President of the Common Council of the City of San Diego, California.

I HEREBY CERTIFY that the above and foregoing is a full, true and correct copy of Resolution No. 17694 of the resolutions of the City of San Diego, California, as adopted by the Common Council of said City on the 6th day of July, 1914.

Allen H. Wright,

City Clerk of the City of San Diego, California.

By Macques Deputy

RESOLUTION OF AWARD NO. 17695.

Utah Street.

RESCLVED, that the Common Council of the City of San Diego, California, having in open session on the 29th day of June, 1914, opened, examined and publicly declared all sealed proposals or bids offered for doing the following work, to-wit:

All the street work described in Resolution of Intention No. 17057, adopted by this Common Council on April 21, 1914, and on file in the office of the City Clerk of said City, for the improvement of UTAH STREET, in said City, from the north line of University Avenue to the south line of Copley Avenue.

For a description of the work reference is hereby made to said Resolution of Intention No. 17057.

All of said street work to be done according to the specifications therefor contained in Ordinance No. 5250 of the ordinances of said City, and as shown upon and according to the plans, drawings and typical cross-sections and specifications contained in Document No. 75130, on file in the office of the City Clerk of said City, and copies of which are on file in the office of the City Engineer of said City; and by reference thereto all said specifications contained in said Ordinance No. 5250, and said plans, drawings and typical cross-sections and specifications contained in said Document No. 75130, are incorporated herein and made a part hereof.

The costs and expenses of said work and improvement are to be assessed upon the district which is more particularly described in said Resolution of Intention No. 17057.

The said Common Council determined that serial bonds to extend over a period of nine years from the second day of January next succeeding their issuance, bearing interest at the rate of seven per cent. per annum, shall be issued to represent assessments of twenty-five dollars or over for the costs of said work or improvement.

the state of the s

For further particulars, reference is hereby made to said Resolution of Intention No. 17057.

Said Common Council hereby rejects all of said proposals or bids, except the next herein mentioned, and hereby awards the contract for said work to the lowest, regular, responsible bidder, to-wit: to C. L. Hyde Construction Company, at the prices specified in its bid for said work, on file in the office of the Clerk of said City of San Diego, to-wit: Excavation per cubic yard, 1 cent; embankment, per cubic yard, 45 cents; paving, per square foot, 2-3/10 cents; cement sidewalks, per square foot, 12 cents; cement curb, per lineal foot, 38-1/2 cents.

The Clerk of said City of San Diego is hereby directed to post a notice of this award conspicuously for five days on or near the chamber door of the said Common Council, and also to cause said notice to be published for two days in The Evening Tribune, a daily newspaper published and circulated and of general circulation, in said City of San Diego, and hereby designated for that purpose.

Passed and adopted by the said Common Council of the said City of San Diego, California, this 6th day of July, 1914, by the following vote, to-wit:

AYES-GECOUNCILMEN Schmidt, Manney, Benbough, Adams and Fay.

NOES---NONE.

ABSENT-NONE.

Herbert R. Fay,

President of the Common Council of the City of San Diego, California.

The foregoing Resolution of Award was thereupon approved by the said Common Council of the said City of San Diego, California, this 6th day of July, 1914, by the following vote, to-wit:

AYES --- COUNCILMEN Schmidt, Manney, Benbough, Adams and Fay.

NOES---NONE.

ABSENT-NONE.

being a three-fourths vote of said Common Council.

Herbert R. Fay,

President of the Common Council of the City of San Diego, California.

I HEREBY CERTIFY that the above and foregoing is a full, true and correct copy of Resolution No. 17695 of the resolutions of the City of San Diego, California, as adopted by the Common Council of said City on the 6th day of July, 1914.

Allen H. Wright,

City Clerk of the City of San Diego, California.

By Jacques Deputy

RESOLUTION OF AWARD NO. 17696.

Sewer in Burlingame.

RESOLVED, that the Common Council of the City of San Diego, California, having in open session on the 29th day of June, 1914, Opened, examined and publicly declared all sealed proposals or bids offered for doing the following work, to-wit:

All the work and improvement described in Resolution of Intention No. 17056, adopted by the Common Council on April 21, 1914, and on file in the office of the City Clerk of said

City, for the construction of a six-inch vitrified salt-glazed sewer system in Burlingame, in the City of San Diego, California, between the limits in said Resolution of Intention particularly described.

For a particular description of the work reference is hereby made to said Resolution of Intention No. 17056.

All of said work to be done according to and as shown upon the plans, drawings and typical cross-sections and specifications therefor contained in Document No. 74495, on file in the office of the City Clerk of said City, and copies of which are on file in the office of the City Engineer of said City; and by reference thereto all said plans, drawings and typical cross-sections and specifications contained in said Document No. 74495, are incorporated herein and made a part hereof.

The costs and expenses of said work and improvement are to be assessed upon the district which is more particularly described in said Resolution of Intention No. 17056.

The said Common Council determined that serial bonds to extend over a period of nine years from the second day of January next succeeding their issuance, bearing interest at the rate of seven per cent. per annum, shall be issued to represent assessments of twenty-five dollars or over for the costs of said work or improvement.

For further particulars, reference is hereby made to said Resolution of Intention No. 17056.

Said Common Council hereby rejects all of said proposals or bids, except the next herein mentioned, and hereby awards the contract for said work to the lowest, regular, responsible bidder, to-wit: To A. C. Hose, at the prices specified in his bid for said work, on file in the office of the Clerk of said City of San Diego, to-wit: Sewer System, complete, for the sum of \$7050.00.

The Clerk of said City of San Diego is hereby directed to post a notice of this award conspicuously for five days on or near the chamber door of the said Common Council, and also to cause said notice to be published for two days in The Evening Tribune, a daily newspaper published and circulated and of general circulation, in said City of San Diego, and hereby designated for that purpose.

Passed and adopted by the said Common Council of the said City of San Diego, California, this 6th day of July, 1914, by the following vote, to-wit:

AYES --- COUNCILMEN Schmidt, Manney, Benbough, Adams and Fay.

NOES---NONE.

ABSENT-NONE.

Herbert R. Fay

President of the Common Council of the City of San Diego, California.

The foregoing Resolution of Award was thereupon approved by the said Common Council of the said City of San Diego, California, this 6th day of July, 1914, by the following vote, to-wit:

AYES --- COUNCILMEN Schmidt, Manney, Benbough, Adams and Fay.

NOES---NONE.

APSENT-NONE.

being a three-fourths vote of said Common Council.

Herbert R. Fay,

President of the Common Council of the City of San Diego, California.

I HEREBY CERTIFY that the above and foregoing is a full, true and correct copy of Resolution No. 17696 of the resolutions of the City of San Diego, California, as adopted by the Common Council of said City on the 6th day of July, 1914.

Allen H. Wright,

City Clerk of the City of San Diego, California.

By Deputy.

RESOLUTION NO. 17697.

GRANTING PERMISSION TO PROPERTY OWNERS TO GRADE BROOKES AVENUE.

BETWEEN PARK BOULEVARD AND ALBERT STREET BY PRIVATE CONTRACT.

BE IT RESOLVED By the Common Council of the City of San Diego, as follows:

That in pursuance of a petition therefor, as contained in Document No. 75584, on file in the office of the City Clerk of said City, Jesse H. Holmes, Johanna C. Moeller, J. A. Moeller, Gustav Matchinske, Homer B. Chandler, J.J. Hoffman, Stephen McMorrow, W. H. Sanders, R. M. Fuller, Cuyamaca Building and Investment Company, Nettie Greer, C. L. Reed, Nat Mansfield, T. J. Johnson, S. T. Butts, Mrs. E. B. Sadler, O. A. Gassow, R. E. Couch, F. P. Porter, Harriett A. Lewis, and B. J. O'Neill, Owners of lots fronting on Brookes Avenue, between the west line of Park Boulevard and the east line of Albert Street, be, and they are hereby granted permission to grade, to the official grade thereof, by private contract, the said Brookes Avenue, for the entire width of said street, from property line to property line, from the west line of Park Boulevard to the east line of Albert Street, according to the specifications therefor contained in Ordinance No. 3510 of the ordinances of said City of San Diego.

Provided, that as a part of said work, said property owners shall construct and install sufficient and proper fences, guards and barriers to safeguard said street, and shall also construct all necessary conduits, drains, pipes, catch-basins and gutters for the proper drainage of said street, between said points.

In case any electric poles or apparatus, or any public service pipes or conduits are encountered in the course of such private improvement, the person making such improvement shall serve notice upon the person, company or corporation owning or controlling such public utilities, to lower, remove or protect the same before such private improvement shall be made.

That all of said work shall be done under the direction and to the satisfaction of the Superintendent of Streets of said City, and all surplus dirt shall be deposited at the places designated by said Superintendent of Streets.

That said work shall be commenced on or before the 1st day of August, 1914, and shall be fully completed on or before the 1st day of December, 1914.

Passed and adopted by the said Common Council of the said City of San Diego, California, this 6th day of July, 1914, by the following vote, to-wit:

AYES --- COUNCILMEN Schmidt, Manney, Benbough, Adams and Fay.

NCES---NONE.

ABSENT-NONE.

Herbert R. Fay,

President of the Common Council of the City of San Diego, California.

I HEREBY CERTIFY that the above and foregoing Resolution was passed by the Common Council of the said City of San Diego, at the time and by the vote above stated.

Allen H. Wright,

City Clerk of the City of San Diego, California, and Ex-Officio Clerk of the Common Council of said City.

(SEAL)

By W. E. Bartlett Deputy.

I HEREBY CERTIFY that the above and foregoing is a full, true and correct copy of Resolution No. 17697 of the resolutions of the City of San Diego, California, as adopted by the Common Council of said City on the 6th day of July, 1914.

was a series of the series of

Allen H. Wright,

City Clerk of the City of San Diego, California.

By Macques Deputy

RESOLUTION NO. 17698.

GRANTING PERMISSION TO PROPERTY OWNERS TO GRADE PORTION OF SIXTH STREET
BY PRIVATE CONTRACT.

BE IT RESOLVED By the Common Council of the City of San Diego, as follows:

That in pursuance of a petition therefor, as contained in Document No. 77767, on file in the office of the City Clerk of said City, Chas. S. Tainter, Geo. M. Bidwell, Anne B. Restine, Elizabeth B. Cox, Margaret C. Day, Anna L. Taylor, M. German, A. C. Smith, Mrs. Mary E. Doyle, B. M. Godsal, per W. C. Harland, Agt., R. O. Porak, J. Russell Smith, Roy L. Freeman and R. A. Bolt, owners of lots fronting on Sixth Street, in said City of San Diego, between the south line of Pennsylvania Avenue and a point 500 feet south from the south line of Pennsylvania Avenue, be, and they hereby are granted permission to grade, to the official grade thereof, by private contract, the said Sixth Street, for the entire width of said street, from property line to property line, between the south line of Pennsylvania Avenue and a point 500 feet south from the south line of Pennsylvania Avenue, according to the specifications therefor contained in Ordinance No. 3510 of the ordinances of said City.

Provided, that as a part of said work, said property owners shall construct and install sufficient and proper fences, guards and barriers to safeguard said street, and shall also construct all necessary conduits, drains, pipes, catch-basins and gutters for the proper drainage of said street, between said points.

In case any electric poles or apparatus, or any public service pipes or conduits are encountered in the course of such private improvement, the person making such improvement shall serve notice upon the person, company or corporation owning or controlling such public utilities, to lower, remove or protect the same before such private improvement shall be made.

That all of said work shall be done under the direction and to the satisfaction of the Superintendent of Streets of said City, and all surplus dirt shall be deposited at the places designated by said Superintendent of Streets.

That said work shall be commenced on or before the 1st day of August, 1914, and shall be fully completed on or before the 1st day of October, 1914.

Passed and adopted by the said Common Council of the said City of San Diego, California, this 6th day of July, 1914, by the following vote, to-wit:

AYES --- COUNCILMEN Schmidt, Manney, Benbough, Adams and Fay.

NOES---NONE.

ABSENT - NONE-

Herbert R. Fay.

President of the Common Council of the City of San Diego, California.

I HEREBY CERTIFY that the above and foregoing Resolution was passed by the Common Council of the said City of San Diego, at the time and by the vote above stated.

Allen H. Wright,

City Clerk of the City of San Diego, California, and Ex-Officio Clerk of the Common Council of said City.

(SEAL)

By W. E. Bartlett Deputy.

I HEREBY CERTIFY that the above and foregoing is a full, true and correct copy of Resolution No. 17698 of the resolutions of the City of San Diego, California, as adopted by the Common Council of said City on the 6th day of July, 1914.

Allen H. Wright,

City Clerk of the City of San Diego, California.

By Deputy.

RESOLUTION NO. 1769.9.

FOR THAT WHEREAS, it appears to this Common Council that by reason of certain deeds from the City of San Diego to Riley R. Morrison, Anna E. Whaley and P. Sainsevain, recorded in Book 8, page 362, of Deeds, Book 11, page 426 of Deeds, and Book 13, page 197, of Deeds, respectively, on file in the office of the County Recorder of San Diego County, and by virtue of a certain decree of the Superior Court of the State of California, in and forthe County of San Diego, made and entered on the 3rd day of February, 1897, in the matter of C. F. Kamman, Administrator, against the City of San Diego, all interest of the City of San Diego in Pueblo Lot 1803 of the Pueblo Lands of the City of San Diego has been conveyed and disposed of; and,

WHEREAS, an action has been begun against the City of San Diego, quieting the title to said Pueblo Lot 1803, and it appearing to this Common Council that said City of San Diego has no interest or title therein, NOW THEREFORE,

BE IT RESOLVED By the Common Council of the City of San Diego, as follows:

That the City Attorney be, and he is hereby authorized and directed, on the part of the City of San Diego, to file a disclaimer in the case of Union Trust Company of San Diego, a corporation, vs. The City of San Diego, being No. 21637, Department 4, of the Superior Court of the State of California, in and for the County of San Diego.

Passed and ad opted by the said Common Council of the said City of San Diego, California, this 6th day of July, 1914, by the following vote, to-wit:

AYES---COUNCILMEN Schmidt, Manney, Benbough, Adams and Fay.

NOES -- NONE.

ABSENT-NONE.

Herbert R. Fay,

President of the Common Council of the City of San Diego, California.

I HEREBY CERTIFY that the above and foregoing Resolution was passed by the Common Council of the said City of San Diego, at the time and by the vote, above stated.

Allen H. Wright,

City clerk of the City of San Diego, California, and Ex-Officio Clerk of the Common Council of the City of San Diego.

(SEAL)

By W. E. Bartlett Deputy.

I HEREBY CERTIFY that the above and foregoing is a full, true and correct copy of Resolution No. 17699 of the resolutions of the City of San Diego, California, as adopted by the Common Council of said City on the 6th day of July, 1914.

Allen H. Wright,

City Clerk of the City of San Diego, California.

RESOLUTION NO. 17700.

BE IT RESCLVED, By the Common Council of the City of San Diego, as follows:

That the proposed assessment of the total amount of the costs and expenses of the work or improvement of installation upon the sidewalks on both sides of FOURTH STREET, in and along the curb line of said sidewalks, between the south line of B Street and the north line of Broadway, in said City of San Diego, (excepting the west side of said Fourth Street, between the south line of B Street and the north line of C Street), of ornamental iron posts, carrying clusters of incandescent lights, for the lighting of said Fourth Street, between

said points; and also, the installation on both sides of the said Fourth Street, between the south line of B Street and the north line of Broadway (excepting the west side of said Fourth Street, between the south line of B Streetand the north line of C Street), of underground conduits and electric wires, for the purpose of furnishing electric current for the lighting of said Fourth Street; and also, the furnishing of electric current for the lighting of said Fourth Street, between the south line of B Street and the north line of Broadway (excepting the west side of said Fourth Street, between the south line of B Street and the north line of C Street), together with the maintenance of the posts, wires, conduits and lamps on said Fourth Street, between said points; made and filed with the City Clerk of said City, and the Common Council thereof, by the City Engineer of said City, and which said proposed assessment is contained in Document No. 77429 on file in the office of the said City Clerk, be, and the same is hereby, confirmed.

AND BE IT FURTHER RESOLVED, that the report of said City Engineer, heretofore made and filed with the Clerk of said Common Council, being contained in said Document No. 77429, be, and the same is hereby adopted as a whole.

INHEREBY CERTIFY that the vabove and foregoing is a full, true and correct copy of Resolution No. 17700 of the resolutions of the City of San Diego, California, as adopted by the Common Council of said City on the 6th day of July, 1914.

Allen H. Wright,

City Clerk of the City of San Diego, California.

By Acques Deputy

RESOLUTION ORDERING IMPROVEMENT NO. 17701.

Fourth Street Lighting No. 3.

RESCLVED by the Common Council of the City of San Diego, California, that the public interest and convenience of said city require that the following improvement be made within said City, and therefore the said Common Council hereby orders the said following improvement to be made, to wit:

The installation upon the sidewalks on both sides of FOURTH STREET, in and along the curb line of said sidewalks, between the south line of B Street and the north line of Broadway, in said City of San Diego, (excepting the west side of said Fourth Street, between the south line of B Street and the north line of C Street), of ornamental iron posts, carrying clusters of incandescent lights, for the lighting of said Fourth Street, between said points.

Also, the installation on both sides of the said Fourth Street, between the south line of B Street and the north line of Broadway, (excepting the west side of said Fourth Street, between the south line of B Street and the north line of C Street), of underground conduits and electric wires, for the purpose of furnishing electric current for the lighting of said Fourth Street.

Also, the furnishing of electric current for the lighting of said Fourth Street, in said City, between the south line of B Street and the north line of Broadway (excepting the west side of said Fourth Street, between the south line of B Street and the north line of C Street), together with the maintenance of the posts, wires, conduits and lamps on said Fourth Street, between said points. Such furnishing of electric current and such maintenance of appliances shall be for the period of one year from and after the date of the contract for the same.

All of said work shall be done strictly in accordance with the plans and specifications contained in the report of the City Engineer of said City, being Document No. 77429, on file in the office of the City Clerk of the said City of San Diego.

AND BE IT FURTHER RESCLVED that said Common Council declares, and said Common Council does hereby declare, that on the 6th day of July, 1914, said Common Council did by

والأمانة في المنافق الأمانية في من معلم في المنافق المنافق المنافق المنافق المنافق المنافق المنافق المنافق المنافق

Resolution No. 17700 confirm the proposed assessment of the total amount of the costs and expenses of said proposed improvement, heretofore made and filed with the Clerk of said Common Council by the City Engineer of said City, and which said proposed assessment is contained in Document No. 77429, on file in the office of said City Clerk; and adopted as a whole the report of said City Engineer, as contained in said Document No. 77429.

AND BE IT FURTHER RESOLVED that the said assessment is hereby levied upon the respective subdivisions of land in the assessment district, more particularly described in said assessment and report, and the diagram attached thereto, and made a part thereof.

That the Clerk of said City of San Diego is hereby directed to transmit to the Tax Collector of the said City of San Diego, the diagram and assessment contained in said report of said City Engineer.

Passed and adopted by the said Common Council of the said City of San Diego, California, this 6th day of July, 1914, by the following vote, to-wit:

AYES --- COUNCILMEN Schmidt, Manney, Benbough, Adams and Fay.

NOES---NONE.

ABSENT-NONE.

Herbert R. Fay.

President of the Common Council of the City of San Diego, California.

I HEREBY CERTIFY that the above and foregoing Resolution was passed by the Common Council of the said City of San Diego, at the time and by the vote, above stated.

Allen H. Wright,

City clerk of the City of San Diego, California, and Ex-Officio Clerk of the Common Council of said City of San Diego.

(SEAL)

By W. E. Bartlett Deputy.

I HEREBY CERTIFY that the above and foregoing is a full, true and correct copy of Resolution No. 17701 of the resolutions of the City of San Diego, California, as adopted by the Common Council of said City on the 6th day of July, 1914.

Allen H. Wright.

City Clerk of the City of San Diego, California.

By Mann. Deput y.

RESOLUTION NO. 17702.

BE IT RESCLVED by the Common Council of the City of San Diego as follows:

That the City Attorney of the City of San Diego, California be and he hereby is authorized and directed to furnish this Common Council with an opinion of the right of the City of San Diego to a strip of land 30 feet in width along the westerly line of the south one-half of the north one-half of Pueblo Lot 129, also a strip of land 30 feet in width along the easterly line of the south 241 feet of the north one-half of Pueblo Lot 104.

That this Common Council is informed that said strips of land has been in use by said City for street purposes for about 20 years. The said land is now held or claimed by the Harriet P. Thurston Estate, and is in court litigation.

I HEREBY CERTIFY that the above and foregoing is a full, true and correct copy of Resolution No. 17702 of the resolutions of the City of San Diego, California, as adopted by the Common Council of said City on the 6th day of July, 1914.

Allen H. Wright,

City Clerk of the City of San Diego, California.

Magaenes Deput y.

RESOLUTION NO. 17703.

RESOLUTION PROVIDING FOR THE SALE OF THE ONE MILLION FIVE HUNDRED THOUSAND DOLLAR WATER BONDS.

BE IT RESOLVED BY THE COMMON COUNCIL OF THE CITY OF SAN DIEGO, as follows:

That water bonds of the City of San Diego, to the amount of one million five hundred thousand dollars authorized to be issued by and pursuant to Ordinance No. 5605 of the said city of San Diego, approved on the 1st day of June, 1914, and under and pursuant to the Special Election duly held in said City on the 5th day of May, 1914, be offered for sale and sold in the following manner, viz.: The City Clerk of the said City of San Diego shall give notice that he will receive bids for the purchase thereof, up to eleven o'clock A. M., on the 27th day of July, 1914, and the said City Clerk is hereby authorized, empowered and directed to publish, or cause to be published, for a period of fifteen days in the City Official Newspaper of the said City of San Diego, to-wit, "The Evening Tribune", a notice inviting sealed proposals or bids for the purchase of all of said bonds, to be delivered on the 15th day of August, 1914, or as soon thereafter as bonds are ready for delivery.

Said notice shall be signed by the said City Clerk and shall contain a provision that the said Common Council reserves the right to reject any and all bids received, and that this Common Council will, on the 27th day of July, 1914, award said bonds to the highest bidder therefor, or as soon after said bids have been received, as said Common Council can consider the matter, or at such time to which said Common Council shall adjourn.

Said Notice shall also state that the said bonds shall not be sold for less than their par value and accrued interest to the date of delivery.

Said bids shall be for the unconditional purchase of said bonds as soon as they are ready for delivery. Each bid shall be accompanied by the deposit of a certified check for one per cent of the amount of the bid, PROVIDED, HOWEVER, that no deposit need exceed the sum of Fifteen thousand dollars. Said check shall be certified by a responsible bank in the said City of San Diego, and shall be payable to the Treasurer of the said City. The amount of the said certified check shall be deemed to be liquidated damages in the case of the failure of the successful bidder or bidders to accept said bonds and pay therefor the price bid. Upon the delivery of, and upon the payment of said bonds, said certified check shall be returned to the bidder furnishing the same.

I HEREBY CERRIFY that the appropriation made, or indebtedness incurred, by reason of the provisions of the foregoing Resolution, providing for the sale of One Million, Five Hundred Thousand Dollars Water Bonds, can be made or incurred without the violation of any of the provisions of the Charter of the City of San Diego, California.

Dated this 6th day of July 1914.

H. L. Moody,

Auditor of the City of San Diego, California.

I HEREBY CERTIFY that the above and foregoing is a full, true and correct copy of Resolution No. 17703 of the resolutions of the City of San Diego, California, as adopted by the Common Commoil of said City on the 6th day of July, 1914.

Allen H. Wright,

City Clerk of the City of San Diego, California.

y Tha acques Deput

RESOLUTION NO. 17704.

BE IT RESCLVED by the Common Council of the City of San Diego, as follows:

The City Engineer is hereby directed to furnish this Common Council with plans, drawings and typical cross-sections and specifications for the paving of FIFTEENTH STREET, in said City, from the south line of Broadway to the north line of N Street.

Said City Engineer is further directed to furnish a description of the exterior boundaries of the district of lands in said City to be affected and benefited by, and to be assessed to pay the costs and expenses of the aforesaid work and improvement.

RESOLUTION NO. 17705.

The City Engineer is hereby directed to furnish this Common Council with plans, drawings and typical cross-sections and specifications for the curbing, guttering and side-

BE IT RESOLVED by the Common Council of the City of San Diego, as follows:

walking of Chatsworth Boulevard, in said City, between the southwesterly line of the Point Loma Railway Company's Right-of-Way, and the northeasterly line of Macaulay Street.

RESOLUTION NO. 1.7.7.0.6.

BE IT RESOLVED by the Common Council of the City of San Diego, as follows:

The City Engineer is hereby directed to furnish this Common Council with plans, drawings and typical cross-sections and specifications for the paving of WALNUT AVENUE, in said City, from the west line of Fifth Street to theeast line of block 15 of Cleveland Heights produced southerly.

Said City Engineer is further directed to furnish a description of the exterior boundaries of the district of lands im said City to be affected and benefited by and to be assessed to pay the costs and expenses of said paving.

RESOLUTION NO. 1.7707.

BE IT RESOLVED, By the Common Council of the City of San Diego, as follows:

The City Engineer is hereby directed to furnish to this Common Council careful estimates of the number of cubic yards of excavation and the number of cubic yards of embankment necessary to bring the following streets in the City of San Diego, to their official grades and cross-sections, to-wit:

MENDOTA STREET, between the southwesterly line of Oliphant Street and the northeasterly line of Macaulay Street;

CAPISTRANO STREET, between the southwesterly line of the Point Lona Railway Company's right-of-way and the northeasterly line of Macaulay Street;

POE STREET, between the southeasterly line of Chatsworth Boulevard and the south-westerly line of the Point Loma Railway Company's right-of-way;

WAWONA DRIVE, between the southeasterly line of Chatsworth Boulevard and the north-westerly line of Capistrano Street;

OLIPHANT STREET, between the southeasterly line of Chatsworth Boulevard and the northwesterly line of Capistrano Street;

(Excepting such portions of the said streets, and the intersections of streets, between the points hereinbefore mentioned, required by law to be kept in order or repair by any person or company having railroad tracks thereon.

That said estimate shall be made in duplicate, one copy of which shall be kept on file in the office of the City Engineer and shall, during office hours, be accessible for inspection by any person who may desire to inspect the same; that the said estimate shall include plans and specifications of the grading, curbing, guttering and sidewalking of said streets, and of any and all culverts and bridges which it may be necessary to construct in doing said work.

And said City Engineer is further directed to furnish a description of the exterior boundaries of the district of lands to be affected and benefited by, and to be assessed to pay the costs and expenses of the aforesaid work or improvement.

RESOLUTION NO. 17708.

BE IT RESOLVED, By the Common Council of the City of San Diego, as follows:

That the City Clerk of the City of San Diego be, and he hereby is authorized and directed to advertise for sale two hundred (200) Harbor Improvement Bonds of 1914, of the denomination of \$1000.00 each, issued by the City of San Diego by virtue of Ordinance No. 5604 of the ordinances of said City. Said advertisement shall be published in the official newspaper of said City of San Diego for a period of ten (10) consecutive days.

RESOLUTION NO. 17709.

BE IT RESOLVED by the Common Council of the City of San Diego as follows:

That permission be and it is hereby granted Warren T. Chadwick to do blasting at
5322 Sierra Vista said permit to be subject to revocation at any time for cause, and to be
subject to the usual regulations.

RESOLUTION NO. 17710.

BE IT RESOLVED by the Common Council of the City of San Diego as follows:

That the Chief of Police be and he is hereby authorized and directed to disburse the reward of \$25.00 paid for the arrest and conviction of John McNellis, charged with Grand Larceny, as follows:- one third of said \$25.00 to be deducted and credited to the Police Relief Association and the remaining two-thirds to be paid to G. T. Gilroy, arresting officer.

RESOLUTION NO. 17711.

BE IT RESOLVED by the Common Council of the City of San Diego as follows:

That the Department of Finance, Ways and Means be and it is hereby authorized and directed to pass the claim of Holland Construction Company for work on the Sixth Street Bridge, for \$2010.75, as recommended in the report of the City Engineer of said City, contained in Document No. 78643, on file in the office of the City Clerk of said City.

RESOLUTION NO. 17712.

BE IT RESCLVED by the Common Council of the City of San Diego as follows:

That the Department of Water be and it is hereby authorized and directed to install the following stand pipes in said City, to be used for Fire purposes, to-wit:-

- 2" stand pipe at intersection of La Jolla Boulevard with Bond Street.
- 2" stand pipe at intersection of Hornblend Avenue with Bond Street.

RESOLUTION NO. 17713.

BE IT RESOLVED by the Common Council of the City of San Diego as follows:

That Syd. Love be and he is hereby promoted from Fireman 2nd Class to Auto Driver, in the San Diego Fire Department.

RESOLUTION NO. 17714.

BE IT RESOLVED, By the Common Council of the City of San Diego, as follows:

That it be and is hereby determined by this Common Council that Randolph Street from the north line of Fort Stockton Drive to the south line of Lewis Street be improved between said points by the construction of sidewalks and curbs thereon, in accordance with the specifications for such work, as contained in Ordinance No. 5250, approved Sept. 4th, 1913.

That the owners of property fronting upon said street between said points shall have until the 15th day of September, 1914, within which to construct sidewalks and curbs thereon at private contract.

That the City Engineer be and he is hereby authorized and directed to prepare a

and the contract of the contra

and the second s

profile of the sidewalk of said street between said points, and furnish to any person applying therefor an estimate of the number of cubic yards of excavation or embankment necessary to bring any portion of the sidewalk of said street to its official grade.

That on said 15th day of September, 1914, said City Engineer shall furnish this Council a detailed report showing the amount of sidewalking and curbing yet to be done on said street between said points.

That the City Clerk advertise the fact that said improvement has been decided upon, and that property owners desiring to construct sidewalks and curbs by private contract must complete said work on or before the said 15th day of September, 1914.

RESOLUTION NO. 17715.

BE IT RESOLVED, By the Common Council of the City of San Diego, as follows:

That it be and is hereby determined by this Common Council that Granada Avenue from the north line of Date Street to the south line of Elm Street be improved between said points by the construction of sidewalks and curbs thereon, in accordance with the specifications for such work, as contained in Ordinance No. 5250, approved Sept. 4th, 1913.

That the owners of property fronting upon said avenue between said points shall have until the 15th day of September, 1914, within which to construct sidewalks and curbs thereon at private contract.

That the City Engineer be and he is hereby authorized and directed to prepare a profile of the sidewalk of said avenue between said points, and furnish to any person applying therefor an estimate of the number of cubic yards of excavation or embankment necessary to bring any portion of the sidewalk of said avenue to its official grade.

That on said 15th day of September, 1914, said City Engineer shall furnish this Council a detailed report showing the amount of sidewalking and curbing yet to be done on said avenue between said points.

That the City Clerk advertise the fact that said improvement has been decided upon, and that property owners desiring to construct sidewalks and curbs by private contract must complete said work on or before the said 15th day of September, 1914.

RESOLUTION NO. 17716.

BE IT RESOLVED, By the Common Council of the City of San Diego, as follows:

That it be and is hereby determined by this Common Council that Kite Street from the north line of Fort Stockton Drive, to the south line of Lewis Street be improved between said points by the construction of sidewalks and curbs thereon, in accordance with the specifications for such work, as contained in Ordinance No. 5250, approved Sept. 4th, 1913.

That the owners of property fronting upon said street between said points shall have until the 15th day of September, 1914, within which to construct sidewalks and curbs thereon at private contract.

That the City Engineer be and he is hereby authorized and directed to prepare a profile of the sidewalk of said street between said points, and furnish to any person applying therefor an estimate of the number of cubic yards of excavation or embankment necessary to bring any portion of the sidewalk of said street to its official grade.

That on said 15th day of September, 1914, said City Engineer shall furnish this Council a detailed report showing the amount of sidewalking and curbing yet to be done on said street between said points.

That the City Clerk advertise the fact that said improvement has been decided upon, and that property owners desiring to construct sidewalks and curbs by private contract must complete said work on or before the said 15th day of September, 1914.

I HEREBY CERTIFY that the above and foregoing are full, true and correct copies of Resolutions Nos. 17704, 17705, 17706, 17707, 17708, 17709, 17710, 17711, 17712, 17713, 17714, 17715 and 17716 of the resolutions of the City of San Diego, California as adopted by the Common Council of said City on the 6th day of July, 1914.

Allen H. Wright,

City Clerk of the City of San Diego, California.

By Malques Deput y

RESOLUTION OF INTENTION NO. 17717.

Hunter Street.

BE IT RESCLVED By the Common Council of the City of San Diego, that the public interest and convenience of said City require the closing up of a portion of the street hereinafter mentioned; and,

BE IT FURTHER RESOLVED, that it is the intention of said Common Council to order the closing up of Hunter Street, in said City, from the east line of Randolph Street to a point distant 160 feet west from the west line of Jackdaw Street.

That it is not deemed necessary that any land be taken therefor.

That the exterior boundaries of the district of lands in said City to be affected by said work and improvement, and to be assessed to pay the damages, costs and expenses thereof, are described as follows, to-wit:

Beginning at a point on the east line of Randolph Street distant 25 feet north from the north line of Hunter Street; thence east on a line parallel to and distant 25 feet north from the north line of Hunter Street to a point distant 160 feet west from the west line of Jackdaw Street; thence south on a line parallel to and distant 160 feet west from the west line of Jackdaw Street to a point distant 25 feet south from the south line of Hunter Street; thence west on a line parallel to and distant 25 feet south from the south line of Hunter Street to an intersection with the east line of Randolph Street; thence north along the east line of Randolph Street to the point or place of beginning; excepting therefrom all public streets, roads, alleys, avenues and highways.

That THE EVENING TRIBUNE, a daily newspaper published and circulated, and of general circulation, in the said City of San Diego, be and it is hereby designated as the newspaper in which the Street Superintendent of said City shall cause to be published, in the manner and form required by law, notice of the passage of this Resolution of Intention, and the said Street Superintendent is hereby directed to cause notices of the passage of this resolution to be posted in the manner and form required by law, and to cause a notice similar in substance to be published in said newspaper for a period of ten days in the manner required by law.

Passed and adopted by the said Common Council of the said City of San Diego, California, this 8th day of July, 1914, by the following vote, to-wit:

AYES --- COUNCILMEN Schmidt, Manney, Adams and Fay.

NOES---NONE.

ABSENT-COUNCILMAN Benbough.

Herbert R. Fay,

President of the Common Council of the City of San Diego, California.

I HEREBY CERTIFY that the above and foregoing Resolution of Intention was passed by the Common Council of the said City of San Diego, at the time and by the vote above stated.

Allen H. Wright,

City Clerk of the City of San Diego, California, and ex-officio Clerk of the Common Council of the said City of San Diego.

(SEAL)

By W. E. Bartlett Deputy.

I HEREBY CERTIFY that the above and foregoing is a full, true and correct copy of Resolution No. 17717 of the resolutions of the City of San Diego, California, as adopted by the Dommon Council of said City on the 8th day of July, 1914.

Allen H. Wright,

City Clerk of the City of San Diego, California.

By Jacques Deputy

RESOLUTION OF AWARD NO. 17718.

Fifth Street.

RESCLVED, that the Common Council of the City of San Diego, California, having in open session on the 6th day of July, 1914, opened, examined and publicly declared all sealed proposals or bids offered for doing the following work, to-wit:

All the street work described in Resolution of Intention No. 17213, adopted by this Common Council on May 11, 1914, and on file in the office of the City Clerk of said City, for the improvement of FIFTH STREET, in said City, from the south line of A Street to the north line of L Street.

For a description of the work reference is hereby made to said Resolution of Intention No. 17213.

All of said street work to be done according to the specifications therefor contained in Ordinances No. 5176, No. 5250 and No. 4108 of the ordinances of said City, and according to and as shown upon the plans, drawings and typical cross-sections and specifications contained in Document No. 76454, on file in the office of the City Clerk of said City, and copies of which are on file in the office of the City Engineer of said City; and by reference thereto all said specifications contained in said Ordinances No. 5176, No. 5250 and No. 4108 and said plans, drawings and typical cross-sections and specifications contained in said Document No. 76454, are incorporated herein and made a part hereof.

The costs and expenses of said work and improvement are to be assessed upon the district which is more particularly described in said Resolution of Intention No. 17213.

The said Common Council determined that serial bonds to extend over a period of nine years from the second day of January next succeeding their issuance, bearing interest at the rate of seven per cent. per annum, shall be issued to represent assessments of twenty-five dollars or over for the costs of said work or improvement.

For further particulars, reference is hereby made to said Resolution of Intention No. 17213.

Said Common Council hereby rejects all of said proposals or bids, except the next herein mentioned, and hereby awards the contract for said work to the lowest, regular, responsible bidder, to-wit: To FAIRCHILD-GILMORE-WILTON COMPANY, at the prices specified in its bid for said work, on file in the office of the Clerk of said City of San Diego, to-wit: Paving, per square foot, 18-4/10 cents; cement curb, per lineal foot, 37 cents; granite block gutters, per square foot, 38 cents; all double-strength cement pipe drains with catchbasins and appurtenances, complete, \$1475.00; catch-basin No. 5, at 5th and C Streets, complete, \$25.00.

The Clerk of said City of San Diego is hereby directed to post a notice of this award conspicuously for five days on or near the chamber door of the said Common Council, and also to cause said notice to be published for two days in The Evening Tribune, a daily newspaper published and circulated and of general circulation, in said City of San Diego, and hereby designated for that purpose.

Passed and adopted by the said Common Council of the said City of San Diego, California, this 8th day of July, 1914, by the following vote, to-wit:

AYES --- COUNCILMEN Schmidt, Manney, Adams and Fay.

NOES---NONE.

ABSENT-COUNCILMAN Benbough.

Herbert R. Fay,

President of the Common Council of the City of San Diego. California.

The foregoing Resolution of Award was thereupon approved by the said Common Council of the said City of San Diego, California, this 8th day of July, 1914, by the following vote, to-wit:

AYES -- COUNCILMEN Schmidt, Manney, Adams and Fay.

NOES---NONE.

ABSENT-COUNCILMAN Benbough.

being a three-fourths vote of said Common Council.

Herbert R. Fay,

President of the Common Council of the City of San Diego, California.

I HEREBY CERTIFY that the above and foregoing is a full, true and correct copy of Resolution No. 17718 of the resolutions of the City of San Diego, California, as adopted by the Common Council of said City on the 8th day of July, 1914.

Allen H. Wright,

City Clerk of the City of San Diego, California.

By Acques Deput

RESOLUTION NO. 17719.

ADOPTING MAP OF WEST ARLINGTON, AND ACCEPTING THE STREETS, ALLEYS

AND EASEMENTS THEREIN.

BE IT RESOLVED By the Common Council of the City of San Diego, as follows:

Said Common Council hereby finds that that certain map, entitled, "West Arlington, a subdivision of the S 1/2 of the NE 1/4 of P. L. 1167 according to the map made by James Pascoe in 1870, and 43 and fractional lots 44 to 47 inclusive in block 202 Silver Gate Park, according to map No. 967, filed in the office of the County Recorder, December 6, 1905, excepting therefrom that portion thereof occupied bythe San Diego and Southeastern Railway Company shown on map as 'Right of way of San Diego and Southeastern Railway Company,' " surveyed June 1914, by D. A. Loebenstein, Licensed Surveyor, is made in the manner and form prescribed by law, and conforms to the surrounding surveys; and that said map and the subdivision of land shown thereon is hereby allowed; and said Common Council hereby accepts on behalf of the public the following streets shown on said map, to-wit: Dalbergia Street, Main Street, Filbert Street, Grevilla Street, Thor Street and Sive Street, and the unnamed alleys. And said Dalbergia Street, Main Street, Filbert Street, Grevilla Street, Thor Street and dedicated to the public use.

The Clerk of said City is hereby authorized and directed to endorse upon said map, as and for the act of this Common Council, that said streets and alleys are accepted on behalf of the public as hereinbefore stated.

Passed and adopted by the said Common Council of the said City of San Diego, California, this 8th day of July, 1914, by the following vote, to-wit:

AYES --- COUNCILMEN Schmidt, Manney, Adams and Fay.

NOES---NONE.

ABSENT-COUNCILMAN Benbough.

President of the Common Council of the City of San Diego, California.

I HEREBY CERTIFY that the above and foregoing Resolution was passed by the Common Council of the said City of San Diego, at the time and by the vote, above stated.

Allen H. Wright,

City Clerk of the City of San Diego, California, and Ex-Officio Clerk of the Common Council of the City of San Diego.

(SEAL)

By W. E. Bartlett Deputy.

I HE REBY CERTIFY that the above and foregoing is a full, true and correct copy of Resolution No. 17719 of the resolutions of the City of San Diego, California, as adopted by the Dommon Council of said City on the 8th day of July, 1914.

Allen.H. Wright,

City Clerk of the City of San Diego, California.

By Jacob Deputy.

RESOLUTION NO. 17720.

BE IT RESOLVED by the Common Council of the City of San Diego as follows:

The City Engineer is hereby directed to furnish this Common Council with a description of the lands necessary to be deeded to the City of San Digo, for the widening of Catalina Boulevard in said City of San Diego, from the northerly line of the United States Military Reservation to the intersection of said Catalina Boulevard with ChatsworthBoulevard, from sixty to eighty feet, as petitioned for in Document No. 78498, on file in the office of the City Clerk of said City.

RESOLUTION NO. 17721.

BE IT RESOLVED by the Common Council of the City of San Diego, as follows:

The City Engineer is hereby directed to furnish this Common Council with a description of the exterior boundaries of the district of lands in said City to be affected and benefited by, and to be assessed to pay the damages, costs and expenses of closing of fifteen feet on each side of F Street, in said City of San Diego, from the east line of Thirty-third Street to the easterly end of said F Street, as recommended in Document No. 77698, on file in the office of the City Clerk of said City.

RESOLUTION NO. 177.22.

BE IT RESOLVED by the Common Council of the City of San Diego as follows:

That the Department of Water be and hereby is authorized to refund to the Vue De L'EauApartments, Columbia & Grape Streets, the sum of \$3.75 on account of amount expended to repair damage caused by break in the city water main in front of this property, all as per refund order R57.

RESOLUTION NO. 17723.

BE IT RESOLVED by the Common Council of the City of San Diego as follows:

That the sum of Three (\$3.00) Dollars be and it is hereby authorized to be returned to Mrs. M. Schiller who paid this amount to the Board of Health, June 22nd 1914, as per Receipt No. 661, for inspection of house at 1331-1333 Front St., listed by lessee as a four family flat. The owner, having refused to allow more than 2 families to occupy said house, it is not classed as a tenement house.

RESOLUTION NO. 17724.

BE IT RESOLVED by the Common Council of the City of San Diego, as follows:

That the Superintendent of Streets be and he is hereby authorized to incur an expense not to exceed \$10.00 on a trip to Los Angeles to investigate certain street improvements, rock screens, etc.

RESOLUTION NO. 17725.

OVERRULING OBJECTIONS - SIXTH STREET.

BE IT RESOLFED, By the Common Council of the City of San Diego, as follows:

That the objections and protests against the paving and otherwise improving of Sixth Street, in the City of San Diego, California, between the south line of Balboa Park and the north line of B Street, under Resolution of Intention No. 17419, adopted by the Common Council June 1, 1914, which objections were filed with the City Clerk of said City on the 13th day of June, 1914, by Louise Strahlmann, et al., be, and the same are hereby overruled, because in the judgment of this Common Council the said objections have not been legally signed by the owners of a majority of the frontage of the lots and land fronting on said proposed improvement.

RESOLUTION NO. 17726.

OVERRULING OBJECTIONS - FIRST STREET SEWER.

BE IT RESOLVED, By the Common Council of the City of San Diego, as follows:

That the protests and objections against the work of constructing a six-inch saltglazed vitrified pipe sewer, together with its accessories, from the present manhole located
at the intersection of the center line of Laurel Street with the west line of First Street,
in said City, running thence northeasterly to the north line of Laurel Street; thence north
along the center line of First Street to a point 210 feet north of the north line of Laurel
Street, as described in Resolution of Intention No. 17422, which protests were filed on June
19, 1914 by W. Mifflin Smith, et al., be, and the same are hereby overruled.

RESOLUTION NO. 17727.

BE IT RESOLVED by the Common Council of the City of San Diego as follows:

That the Department of Water be and it is hereby authorized and directed to extend the 2" main in K Street, from 134 feet E of E line of 32nd Street to Lot 40, Block 131-1/2 Annex #1 Central Pk Addition, approximately 80 feet.

RESOLUTION NO. 17728.

BE IT RESOLVED by the Common Council of the City of San Diego as follows:

That the City Engineer be and he is hereby authorized and directed to prepare plans and specifications for grading H Street, in said City, from Thirty-sixth Street to the Eastern Boundary of said City of San Diego.

RESOLUTION NO. 17729.

BE IT RESOLVED by the Common Council of the City of San Diegoas follows:

That the Auditor be and he is hereby authorized and directed to issue the following licenses, subject to regulation by the Police Department, and subject to revocation at any time for cause:

H. Ginsburg, peddle fruit and vegetables,

Joseph Albert, peddle fruit and vegetables,

- F. J. Clarke, auto for hire.
- J. S. Taggert, detective agency, one assistant.

. ويعال فال في محدد معادمة المستخفول العرب ويوم فالوقع لي الأفقة الما وقوف وما ويعالي الكام و والدي W. G. Farrell, runner Morehouse Apartments, 527 9th Street.

Balloon Route Excursisions, auto stand on south side of C between 4th and 5th, as change of location from 2nd and C Streets.

8. L. Brocks, free license to sell cement of own make.

Carl & Williams, candy wheel at Ocean Beach.

I HEREBY CERTIFY that the above and foregoing are full, true and correct copies of Resolutions Nos. 17720, 17721, 17722, 17723, 17724, 17725, 17726, 17727, 17728 and 17729 of the resolutions of the City of San Diego, California, as adopted by the Common Council of said City on the 8th day of July, 1914.

Allen H. Wright,

City Clerk of the City of San Diego, California.

by Talques Deputy.

RESOLUTION OF INTENTION NO. 17730.

Hawthorn Street.

RESOLVED, that it is the intention of the Common Council of the City of San Diego, California, to order the following street work to be done, to-wit:

The grading, to the official grade thereof, of HAWTHORN STREET, in said City, for the entire width of said street, from property line to property line, from the east line of Fern Street to the west line of 31st Street, according to the specifications therefor contained in Ordinance No. 3510 of the ordinances of said City, and as shown upon the plans, and drawings contained in Document No. 65807, on file in the office of the City Clerk of said City, and copies of which are on file in the office of the City Engineer of said City.

And also, as a part of said work, the construction of a twelve-inch addition on the top of the present catch-basin on the north side of the readway of said Hawthorn Street, at a point 191 feet east from the east line of Fern Street; and also, the construction of a twelve-inch addition on the top of the present catch-basin on the south side of the readway of said Hawthorn Street, at a point 235 feet east from the east line of Fern Street; as shown upon and according to the plans, drawings and typical cross-sections and specifications contained in said Document No. 65807.

All of said plans, drawings and typical cross-sections and specifications contained in said Document No. 65807 are hereby approved and adopted as the plans, drawings and typical cross-sections and specifications to be followed, in connection with the specifications contained in said Ordinance No. 3510, in said grading and other work upon said Hawthorn Street, between said points; and by reference thereto all said plans, drawings and typical Document No. 65807, and said specifications contained in said cross-sections and specifications contained in said Ordinance No. 3510 are incorporated herein and made a part hereof.

The said Common Council hereby determines that serial bonds bearing interest at the rate of seven per cent. per annum shall be issued to represent assessments of twenty-five dollars or over for the cost of said work or improvement. Said serial bonds shall extend over a period of nine years from the second day of January next succeeding their issuance, and an even annual proportion of the principal sum thereof shall be payable by coupon, on the second day of January, every year after their date, until the whole is paid, and the interest shall be payable semi-annually, by coupon, on the second days of January and July, respectively, of each year, at the rate of seven per cent. per annum on all sums unpaid, until the whole of said principal and interest are paid. Said bonds shall be issued in accordance with the provisions of an Act of the Legislature of the State of California, entitled, "An Act to Provide a System of Street Improvement Bonds to Represent Certain Assessments for the Cost of Street Work and Improvement Within Municipalities, and also for the Payment of such Bonds." approved February 27th, 1893, and of all acts supplementary thereto,

or amendatory thereof. And said Common Council hereby determines that said serial bonds shall be issued to represent the expenses of said work or improvement.

That the contemplated work of improvement, hereinbefore mentioned, is in the opinion of said Common Council of more than local and ordinary public benefit, and the expense of said work and improvement is made chargeable upon the district hereinafter described, and said Common Council does hereby declare said district to be the district benefited by said work and improvement, and to be assessed to pay the costs and expenses thereof. Said district is described asfollows, to-wit: All that real property in the said City of San Diego, included within the following exterior boundry lines, to-wit:

Beginning at a point on the east line of Fern Street distant 150 feet north from the north line of Hawthorn Street; thence east on a line parallel to and distant 150 feet north from the north line of Hawthorn Street to an intersection with the west line of 31st Street; thence south along the west line of 31st Street to a point distant 150 feet south from the south line of Hawthorn Street; thence west on a line parallel to and distant 150 feet south from the south line of Hawthorn Street to an intersection with the east line of Fern Street; thence north along the east line of Fern Street to the point or place of beginning; excepting therefrom all public streets, roads, alleys, avenues and highways.

A plat of which said district, indicating by a boundary line the extent of the territory included in said assessment district, approved by this Common Council, is on file in the office of the City Engineer of said City; reference to which is hereby made.

That the Evening Tribune, a daily newspaper published and circulated, and of general circulation, in the said City of San Diego, be, and it is hereby designated as the newspaper in which this Resolution of Intention shall be published by two insertions, and the notice of the passage thereof shall be published by two insertions, in the manner and by the persons required by law.

That the Clerk of the said City of San Diego be, and he is hereby directed to post this Resolution conspicuously for two days on or near the chamber door of the said Common Council, and to cause the same to be published by two insertions in said daily newspaper in the manner required by law.

That the Street Superintendent of the said City of San Diego shall, after the passage of this Resolution of Intention, cause to be conspicuously posted along all streets and parts of streets and other public places and rights of way where the work and improvement hereinbefore described is to be done and made, notices of the passage of this Resolution, in the manner and in the form required by law, and shall also cause a notice similar in substance to be published by two insertions in said daily newspaper, in the manner required by law, and thereupon said Superintendent of Streets shall cause to be filed in the office of the City Clerk of said City, affidavits showing the posting and publication of the said notices of street work.

That the City Clerk of said City be, and he is hereby directed, immediately upon the passage of this Resolution of Intention, to mail, with postage there on prepaid, to each property owner whose property is to be assessed to pay the costs and expenses of said improvement, a postal card containing notice of the passage of this Resolution, designating the location and limits of the improvement provided for herein, and referring to this resolution for particulars, and stating that property belonging to such owner is to be assessed for said improvement, all in the manner, substance and form as prescribed by law; and thereupon said Clerk shall cause to be filed affidavits in proof of such mailing.

Passed and adopted by the said Common Council of the said City of San Diego, California, this 13th day of July, 1914, by the following vote, to-wit:

AYES---COUNCILMEN Schmidt, Manney, Benbough, Adams and Fay.

NOES---NONE.

ABSENT-NONE.

Herbert R. Fay.

President of the Common Council of the City of San Diego, California.

I HEREBY CERTIFY that the above and foregoing Resolution of Intention was passed by the Common Council of the said City of San Diego, at the time and by the vote above stated.

Allen H. Wright,

City Clerk of the City of San Diego, California, and Ex-Officio Clerk of the Common Council of the City of San Diego.

(SEAL)

By W. E. Bartlett Deputy.

I HEREBY CERTIFY that the above and foregoing is a full, true and correct copy of Resolution No. 17730 of the Resolutions of the City of San Diego, California, as adopted by the Common Council of said City on the 13th day of July, 1914.

Allen H. Wright,

· City Clerk of the City of San Diego, California.

y Macquel Deputs

RESOLUTION OF INTENTION NO. 17731.

California Street, Henry Street and Titus Street.

RESOLVED, that it is the intention of the Common Council of the City of San Diego. California, to order the following street work to be done in said City, to-wit:

The grading, to the official grade thereof, of the following streets in said City of San Diego, to-wit:

CALIFORNIA STREET, for the entire width of said street, from property line to property line, from the northeasterly line of La Jolla Avenue produced southeasterly to the northwesterly line of Henry Street produced southwesterly, including the entire width and length of all terminations of streets in said California Street;

HENRY STREET, for the entire width of said street, from property line to property line, from the northeasterly line of California Street produced northwesterly to the southwesterly line of Linwood Street, including the entire width and length of the intersection of said Henry Street with Titus Street; and

TITUS STREET, for the entire width of said street, from property line to property line, from the northwesterly line of Clark Street to a point 260 feet northwesterly from the northwesterly line of Henry Street (excepting the intersection of said Titus Street with Henry Street);

Also, as a part of said work, the construction of cement concrete curbing and cement concrete gutters on both sides of the said California Street, from the northeasterly line of La Jolla Avenue produced southeasterly to the northwesterly line of Henry Street produced southwesterly; and.

Also, as a part of said work, the construction of cement concrete curbing and cement concrete gutters on both sides of the said Henry Street, from the northeasterly line of California Street produced northwesterly to the southwesterly line of Linwood Street, (excepting the intersection of said Henry Street with Titus Street);

All of the aforesaid work to be done as shown upon and according to the plans, drawings and typical cross-sections and specifications therefor contained in Document No. 75960, on file in the office of the City Clerk of said City, and copies of which are on file in the office of the City Engineer of said City.

All of said plans, drawings and typical cross-sections and specifications contained in said Document No. 75960 are hereby approved and adopted as the plans, drawings and typical cross-sections and specifications to be followed, in making said improvement; and by

reference thereto all said plans, drawings and typical cross-sections and specifications contained in said Document No. 75960 are incorporated herein and made a part hereof.

The said Common Council hereby determines that serial bonds bearing interest at the rate of seven per cent. per annum shall be issued to represent assessments of twenty-five dollars or over for the cost of said work or improvement. Said serial bonds shall extend over a period of nine years from the second day of January next succeeding their issuance, and an even annual proportion of the principal sum thereof shall be payable by coupon, on the second day of January, every year after their dates, until the whole is paid, and the interest shall be payable semi-annually, by coupon, on the second days of January and July, respectively, of each year, at the rate of seven per cent. per annum on all sums unpaid, until the whole of said principal and interest are paid. Said bonds shall be issued in accordance with the provisions of an Act of the Legislature of the State of California, entitled, "An Act to Provide a System of Street Improvement Bonds to Represent Certain Assessments for the Cost of Street Work and Improvement Within Municipalities, and also for the Payment of such Bonds," approved February 27th, 1893, and of all acts supplementary thereto, or amendatory thereof. And said Common Council hereby determines that said serial bonds shall be issued to represent the expenses of said work or improvement.

That the contemplated work of improvement, hereinbefore mentioned, is in the opinion of said Common Council of more than local and ordinary public benefit, and the expense of said work and improvement is made chargeable upon the district hereinafter described, and said Common Council does hereby declare said district to be the district benefited by said work and improvement, and to be assessed to pay the costs and expenses thereof. Said district is described as follows, to-wit: All that real property in the said City of San Diego, included within the following exterior boundry lines, to-wit:

Beginning at a point on the southwesterly line of Linwood Street distant 150 feet southeasterly from the southeasterly line of Henry Street; thence southwesterly on a line parallel to and distant 150 feet southeasterly from the southeasterly line of Henry Street to a point distant 100 feet southwesterly from the southwesterly line of Linwood Street; thence southeasterly on a line parallel to and distant 100 feet southwesterly from the southwesterly line of Linwood Street to an intersection with the northwesterly line of Clark Street; thence southwesterly along the northwesterly line of Clark Street to an intersection with the northeasterly line of Middletown; thence southeasterly along the northeasterly line of Middletown to an intersection with the northwesterly line of lot 11, R. Meredith Jones' Resubdivision of block 192, Middletown; thence southwesterly along the northwest erly line of said lot 11 to a point distant 100 feet northeasterly from the northeasterly line of California Street; thence southeasterly on a line parallel to and distant 100 feet northeasterly from the northeasterly line of California Street to a point distant 256.20 feet southeasterly from the southeasterly line of Stone Street; thence southwesterly on a line parallel to and distant 256.20 feet southeasterly from the southeasterly line of Stone Street to an intersection with the northeasterly line of California Street; thence northwesterly to an intersection of the southwesterly line of California Street with the northeasterly line of La Jolla Avenue; thence northwesterly along the northeasterly line of La Jolla Avenue to an intersection with the southeasterly line of Noell Street; thence northerly to a point on the northwesterly line of Noell Street distant 100 feet southwesterly from the southwesterly line of Jefferson Street produced southeasterly; thence nor thwesterly on a line parallel to and distant 100 feet southwesterly from the southwesterly line of Jefferson Street produced southeasterly and the southwesterly line of Jefferson Street to a point distant 150 feet northwesterly from the northwesterly line of Noell Street; thence northeasterly on a line parallel to and distant 150 feet northwesterly from the northwesterly line of Noell Street and the northwesterly line of Noell Street produced northeasterly

and the second of the control of the

to an intersection with the southwesterly line of Jefferson Street; thence northwesterly to the most westerly corner of block 103, Middletown; thence northerly to a point on the northeasterly line of Middletown distant 150 feet northwesterly from the northwesterly line of Henry Street produced southwesterly; thence northeasterly on a line parallel to and distant 150 feet northwesterly from the northwesterly line of Henry Street produced scuthwesterly and the northwesterly line of Henry Street to a point distant 100 feet southwesterly from the southwesterly line of Titus Street; thencenorthwesterly on a line parallel to and distant 100 feet southwesterly from the southwesterly line of Titus Street to a point distant 260 feet northwesterly from the northwesterly line of Henry Street; thence northeasterly on a line parallel to and distant 260 feet northwesterly from the northwesterly line of Henry Street to a point distant 100 feet northeasterly from the northeasterly line of Titus Street; thence southeasterly on a line parallel to and distant 100 feet northeasterly from the northeasterly line of Titus Street to a point distant 150 feet northwesterly from the northwesterly line of Henry Street; thence northeasterly on a line parallel to and distant 150 feet northwesterly from the northwesterly line of Henry Street to an intersection with the southwesterly line of Linwood Street; thence southeasterly along the southwesterly line of Linwood Street to the point or place of beginning; excepting therefrom all public streets, roads, alleys, avenues and highways.

A plat of which said district, indicating by a boundary line the extent of the territory included in said assessment district, approved by this Common Council, is on file in the office of the City Engineer of said City; reference to which is hereby made.

That the Evening Tribune, a daily newspaper published and circulated, and of general circulation, in the said City of San Diego, be, and it is hereby designated as the newspaper in which this Resolution of Intention shall be published by two insertions, and the notice of the passage thereof shall be published by two insertions, in the manner and by the persons required by law.

That the Clerk of the said City of San Diego be, and he is hereby directed to post this Resolution conspicuously for two days on or near the chamber door of the said Common Council, and to cause the same to be published by two insertions in said daily newspaper in the manner required by law.

That the Street Superintendent of the said City of San Diego shall, after the passage of this Resolution of Intention, cause to be conspicuously posted along all streets and parts of streets and other public places and rights of way where the work and improvement hereinbefore described is to be done and made, notices of the passage of this Resolution, in the nne and in the form required by law, and shall also cause a notice similar in substance to be published by two insertions in said daily newspaper, in the manner required by law, and thereupon said Superintendent of Streets shall cause to be filed in the office of the City Clerk of said City, affidavits showing the posting and publication of the said notices of street work.

That the City Clerk of said City be, and he is hereby directed, immediately upon the passage of this Resolution of Intention, to mail, with postage thereon prepaid, to each property owner whose property is to be assessed to pay the costs and expenses of said improvement, a postal card containing notice of the passage of this Resolution, designating the location and limits of the improvement provided for herein, and referring to this resolution for particulars, and stating that property belonging to such owner is to be assessed for said improvement, all in the manner, substance and form as prescribed by law; and thereupon said Clerk shall cause to be filed affidavits in proof of such mailing.

Passed and adopted by the said Common Council of the said City of San Diego, California, this 13th day of July, 1914, by the following vote, to-wit:

and the second of the second o

AYES --- COUNCILMEN Schmidt, Manney, Benbough, Adams and Fay.

NOES---NONE.

ABSENT-NONE.

Herbert R. Fay,

President of the Common Council of the City of San Diego, California.

I HEREBY CERTIFY that the above and foregoing Resolution of Intention was passed by the Common Council of the said City of San Diego, at the time and by the vote above stated.

Allen H. Wright,

City Clerk of the City of San Diego, California, and Ex-Officio Clerk of the Common Council of the City of San Diego.

(SEAL)

By W. E. Bartlett Deputy.

I HEREBY CERTIFY that the above and foregoing is a full, true and correct copy of Resolution No. 17731 of the resolutions of the City of San Diego, California, as adopted by the Common Council of said City on the 13th day of July, 1914.

Allen H. Wright,

City Clerk of the City of San Diego, California.

By Maguel

RESOLUTION OF INTENTION NO. 17732.

Myrtle Avenue and Indiana Street.

RESOL WED, that it is the intention of the Common Council of the City of San Diego, California, to order the following street work to be done, to-wit:

The grading, to the official grade thereof, of the following streets in said City of San Diego, to-wit:

MYRTLE AVENUE, for the entire width of said street, from property line to property line, from the east line of Park Boulevard to the east line of Indiana Street, produced north, including the entire width and length of all terminations of streets in said Myrtle Avenue, between said points; and

INDIANA STREET, for the entire width of said street, from property line to property line, from the south line of Myrtle Avenue to the north line of Upas Street;

Said grading to be done according to the specifications therefor contained in Ordinance No. 3510 of the ordinances of said City, and as shown upon the plans and drawings contained in Document No. 77222, on file in the office of the City Clerk of said City, and copies of which are on file in the office of the City Engineer of said City.

All of said plans and drawings contained in said Document No. 77222 are hereby approved and adopted as the plans and drawings to be followed, in connection with the specifications contained in said Ordinance No. 3510, in said grading of said Myrtle Avenue and Indiana Street, between said points; and by reference thereto all said plans and drawings contained in said Document No. 77222 and said specifications contained in said Ordinance No. 3510 are incorporated herein and made a part hereof.

The said Common Council hereby determines that serial bonds bearing interest at the rate of seven per cent. per annum shall be issued to represent assessments of twenty-five dollars or over for the cost of said work or improvement. Said serial bonds shall extend over a period of nine years from the second day of January next succeeding their issuance, and an even annual proportion of the principal sum thereof shall be payable by coupon, on the second day of January, every year after their date, until the whole is paid, and the interest shall be payable semi-annually, by coupon, on the second days of January and July, respectively, of each year, at the rate of seven per cent. per annum on all sums unpaid, until the whole of said principal and interest are paid. Said bondsshall be issued in accordance with the provisions of an Act of the Legislature of the State of California, en-

ments for the Cost of Street Work and Improvement Within Municipalities, and also for the Payment of such Bonds," approved February 27th, 1893, and of all acts supplementary thereto, or amendatory thereof. And said Common Council hereby determines that said serial bonds shall be issued to represent the expenses of said work or improvement.

That the contemplated work of improvement, hereinbefore mentioned, is in the opinion of said Common Council of more than local and ordinary public benefit, and the expense of said work and improvement is made chargeable upon the district hereinafter described, and said Common Council does hereby declare said district to be the district benefited by said work and improvement, and to be assessed to pay the costs and expenses thereof. Said district is described as follows, to-wit: All that real property in the said City of San Diego, included within the following exterior boundry lines, to-wit:

Beginning at a point on the east line of Park Boulevard distant 150 feet south from the south line of Myrtle Avenue; thence north along the east line of Park Boulevard to a point 327.5 feet north from the north line of Myrtle Avenue; thence east along a line parallel to and distant 327.50 feet north from the north line of Myrtle Avenue to a point distant 150 feet east from the east line of Indiana Street; thence south on a line parallel to and distant 150 feet east from the east line of Indiana Street to an intersection with the south line of Myrtle Avenue, distant 150 feet west from the west line of Georgia Street; thence south on a line parallel to and distant 150 feet west from the west line of Georgia Street to a point distant 200 feet south from the south line of Myrtle Avenue; thence east on a line parallel to and distant 200 feet south from the south line of Myrtle Avenue to an intersection with the west line of Georgia Street; thence south along the west line of Georgia Street to an intersection with the north line of Upas Street; thence west along the north line of Upas Street to a point distant 150 feet east from the east line of Park Boulevard; thence north along a line parallel to and distant 150 feet east from the east line of Park Boulevard to a point distant 150 feet south from the south line of Myrtle Avenue; thence west along a line parallel to and distant 150 feet south from the south line of Myrtle Avenue to an intersection with the east line of Park Boulevard, the place of beginning; excepting therefrom all public streets, roads, alleys, avenues and highways.

A plat of which said district, indicating by a boundary line the extent of the territory included in said assessment district, approved by this Common Council, is on file in the office of the City Engineer of said City; reference to which is hereby made.

That the Evening Tribune, a daily newspaper published and circulated, and of general circulation, in the said City of San Diego, be, and it is hereby designated as the newspaper in which this Resolution of Intention shall be published by two insertions, and the notice of the passage thereof shall be published by two insertions, in the manner and by the persons required by law.

That the Clerk of the said City of San Diego be, and he is hereby directed to post this Resolution conspicuously for two days on or near the chamber door of the said Common Council, and to cause the same to be published by two insertions in said daily newspaper in the manner required by law.

That the Street Superintendent of the said City of San Diego shall, after the passage of this Resolution of Intention, cause to be conspicuously posted along all streets and parts of streets and other public places and rights of way where the work and improvement hereinbefore described is to be done and made, notices of the passage of this Resolution, in the manner and in the form required by law, and shall also cause a notice similar in substance to be published by two insertions in said daily newspaper, in the manner required by law, and thereupon said Superintendent of Streets shall cause to be filed in the office of the City Clerk of said City, affidavits showing the posting and publication of the said notices

of street work.

That the City Clerk of said City be, and he is hereby directed, immediately upon the passage of this Resolution of Intention, to mail, with postage there on prepaid, to each property owner whose property is to be assessed to pay the costs and expenses of said improvement, a postal card containing notice of the passage of this Resolution, designating the location and limits of the improvement provided for herein, and referring to this resolution for particulars, and stating that property belonging to such owner is to be assessed for said improvement, all in the manner, substance and form as prescribed by law; and thereupon said Clerk shall cause to be filed affidavits in proof of such mailing.

Passed and adopted by the said Common Council of the said City of San Diego, California, this 13th day of July, 1914, by the following vote, to-wit:

AYES---CQUNCILMEN Schmidt, Manney, Benbough, Adams and Fay.

NOES---NONE.

ABSENT-NONE.

Herbert R. Fay.

President of the Common Council of the City of San Diego, California.

I HEREBY CERTIFY that the above and foregoing Resolution of Intention was passed by the Common Council of the said City of San Diego, at the time and by the vote above stated.

Allen H. Wright,

City Clerk of the City of San Diego, California, and Ex-Officio Clerk of the Common Council of the City of San Diego.

(SEAL)

By W. E. Bartlett Deputy.

I HEREBY CERTIFY that the above and foregoing is a full, true and correct copy of Resolution No. 17732 of the resolutions of the City of San Diego, California, as adopted by the Common Council of said City on the 13th day of July, 1914.

Allen H. Wright,

City Clerk of the City of San Diego, California.

y Macques Deput,

RESOLUTION OF INTENTION NO. 17733.

Sewer in Arizona Street, between El Cajon Avenue and Monroe Avenue.

RESOLVED, that it is the intention of the Common Council of the City of San Diego, California, to order the following improvement to be made in said City, to-wit:

The construction of a six-inch salt-glazed vitrified pipe sewer, 1110 feet in length, together with the construction of one brick flush-tank and three brick manholes and accessories therein, said sewer commencing at the present manhole located at the intersection of the alley line 145 feet north of the north line of El Cajon Avenue with the center line of Arizona Street, running thence north along the center line of Arizona Street a distance of 1110 feet to a point 25 feet south from the south line of Monroe Avenue; all as shown upon and according to the plans, drawings and typical cross-sections and specifications therefor contained in Document No. 78343, on file in the office of the City Clerk of said City, and copies of which are on file in the office of the City Engineer of said City.

All of said plans, drawings and typical cross-sections and specifications contained in said Document No. 78343 are hereby approved as the plans, drawings and typical cross-sections and specifications to be followed, in making said improvement; and by reference thereto, all said plans, drawings and typical cross-sections and specifications contained in said Document No. 78343 are incorporated herein and made a part hereof.

All of said improvements to be made and said work to be done under and in conformity with that certain Act of the Legislature of the State of California, known as the

"Vrooman Act."

The said Common Council hereby determines that serial bonds bearing interest at the rate of seven per cent. per annum shall be issued to represent assessments of twenty-five dollars or over for the cost of said work or improvement. Said serial bonds shall extend over a period of nine years from the second day of January next succeeding their issuance, and an even annual proportion of the principal sum thereof shall be payable by coupon, on the second day of January, every year after their date, until the whole is paid, and the interest shall be payable semi-annually, by coupon, on the second days of January and July, respectively, of each year, at the rate of seven per cent. per annum on all sums unpaid, until the whole of said principal and interest are paid. Said bonds shall be issued in accordance with the provisions of an Act of the Legislature of the State of California, entitled, "An Act to Provide a System of Street Improvement Bonds to Represent Certain Assessments for the Cost of Street Work and Improvement Within Municipalities, and also for the Payment of such Bonds," approved February 27th, 1893, and of all acts supplementary thereto, or amendatory thereof. And said Common Council hereby determines that said serial bonds shall be issued to represent the expenses of said work or improvement.

That the contemplated work of improvement, hereinbefore mentioned, is in the opinion of said Common Council of more than local and ordinary public benefit, and the expense of said work and improvement is made chargeable upon the district hereinafter described, and said Common Council does hereby declare said district to be the district benefited by said work and improvement, and to be assessed to pay the costs and expenses the reof. Said district is described as follows, to-wit: All that real property in the said City of San Diego, included within the following exterior boundry lines, to-wit:

Beginning at a point on the east line of Arizona Street distant 175 feet north from the north line of El Cajon Avenue; thence east on a line parallel to and distant 175 feet north from the north line of El Cajon Avenue to a point distant 140 feet east from the east line of Arizona Street; thence north on a line parallel to and distant 140 feet east from the east line of Arizona Street to an intersection with the south line of Monroe Avenue; thence west along the south line of Monroe Avenue to an intersection with the east line of Arizona Street; thence south along the east line of Arizona Street to the point or place of beginning; excepting therefrom all public streets, reads, alleys, avenues and highways.

A plat of which said district, indicating by a boundary line the extent of the territory included in said assessment district, approved by this Common Council, is on file in the office of the City Engineer of said City; reference to which is hereby made.

That the Evening Tribune, a daily newspaper published and circulated, and of general circulation, in the said City of San Diego, be, and it is hereby designated as the newspaper in which this Resolution of Intention shall be published by two insertions, and the notice of the passage thereof shall be published by two insertions, in the manner and by the persons required by law.

That the Clerk of the said City of San Diego be, and he is hereby directed to post this Resolution conspicuously for two days on or near the chamber door of the said Common Council, and to cause the same to be published by two insertions in said daily newspaper in the manner required by law.

That the Street Superintendent of the said City of San Diego shall, after the passage of this Resolution of Intention, cause to be conspicuously posted along all streets and parts of streets and other public places and rights of way where the work and improvement hereinbefore described is to be done and made, notices of the passage of this Resolution, in the manner and in the form required by law, and shall also cause a notice similar in substance to be published by two insertions in said daily newspaper, in the manner required by law, and thereupon said Superintendent of Streets shall cause to be filed in the office of the

46

City Clerk of said City, affidavits showing the posting and publication of the said notices of street work.

That the City Clerk of said City be, and he is hereby directed, immediately upon the passage of this Resolution of Intention, to mail, with postage thereon prepaid, to each property owner whose property is to be assessed to pay the costs and expenses of said improvement, a postal card containing notice of the passage of this Resolution, designating the location and limits of the improvement provided for herein, and referring to this resolution for particulars, and stating that property belonging to such owner is to be assessed for said improvement, all in the manner, substance and form as prescribed by law; and thereupon said Clerk shall cause to be filed affidavits in proof of such mailing.

Passed and adopted by the said Common Council of the said City of San Diego, California, this 13th day of July, 1914, by the following vote, towait:

AYES --- COUNCILMEN Schmidt, Manney, Benbough, Adams and Fay.

NOES --- NONE.

ABSENT -NONE.

Herbert R. Fay,

President of the Common Council of the City of San Diego, California.

I HEREBY CERTIFY that the above and foregoing Resolution of Intention was passed by the Common Council of the said City of San Diego, at the time and by the vote above stated.

Allen H. Wright,

City Clerk of the City of San Diego, California, and Ex-Officio Clerk of the Common Council of the City of San Diego.

(SEAL)

By W. E. Bartlett Deputy.

I HEREBY CERTIFY that the above and foregoing is a full, true and correct copy of Resolution No. 17733 of the resolutions of the City of San Diego, California, as adopted by the Common Council of said City on the 13th day of July, 1914.

Allen H. Wright,

City Clerk of the City of San Diego, California.

by Yalques Deputy

RESOLUTION OF INTENTION NO. 17734.

Alley in block 11, Brookes Addition and block 1, Loma Grande.

RESOLVED, that it is the intention of the Common Council of the City of San Diego, California, to order the following street work to be done, to-wit:

The paving, with asphalt pavement laid upon a concrete base, of the alley in block ll of Brookes Addition and block l of Loma Grande, in said City of San Diego, from the north line of Walnut Avenue to the south line of Brookes Avenue, as shown upon and according to the plans, drawings and typical cross-sections and specifications therefor contained in Document No. 78059, on file in the office of the City Clerk of said City, and copies of which are on file in the office of the City Engineer of said City.

All of said plans, drawings and typical cross-sections and specifications contained in said Document No. 78059 are hereby approved and adopted as the plans, drawings and typical cross-sections and specifications to be followed, in making said improvement; and by reference thereto all said plans, drawings and typical cross-sections and specifications contained in said Document No. 78059 are incorporated herein and made a part hereof.

That the contemplated work of improvement, hereinbefore mentioned, is in the opinion of said Common Council of more than local and ordinary public benefit, and the expense of said work and improvement is made chargeable upon the district hereinafter described, and said Common Council does hereby declare said district to be the district benefited by said

work and improvement, and to be assessed to pay the costs and expenses thereof. Said district is described as follows, to-wit: All that real property in the said City of San Diego, included within the following exterior boundary lines, to-wit:

Beginning at the intersection of the south line of Brookes Avenue with the east line of First Street; thence east along the south line of Brookes Avenue to an intersection with the west line of Third Street; thence south along the west line of Third Street to an intersection with the north line of Walnut Avenue; thence west along the north line of Walnut Avenue to an intersection with the east line of First Street; thence north along the east line of First Street to the point or place of beginning; excepting therefrom all public streets, roads, alleys, avenues and highways.

A plat of which said district, indicating by a boundary line the extent of the territory included in said assessment district, approved by this common Council, is on file in the office of the City Engineer of said City; referencento which is hereby made.

That the Evening Tribune, a daily newspaper published and circulated, and of general circulation, in the said City of San Diego, be, and it is hereby designated as the newspaper in which this Resolution of Intention shall be published by two insertions, and the notice of the passage thereof shall be published by two insertions, in the manner and by the persons required by law.

That the Clerk of the said City of San Diego be land he is hereby directed to post this Resolution conspicuously for two days on or near the chamber door of the said Common Council, and to cause the same to be published by two insertions in said daily newspaper in the manner required by law.

That the Street Superintendent of the said City of San Diego shall, after the passage of this Resolution of Intention, cause to be conspicuously posted along all streets and parts of streets and other public places and rights of way where the work and improvement hereinbefore described is to be done and made, notices of the passage of this Resolution, in the manner and in the form required by law, and shall also cause a notice similar in substance to be published by two insertions in said daily newspaper, in the manner required by law, and thereupon said Superintendent of Streets shall cause to be filed in the office of the City Clerk of said City, affidavits showing the posting and publication of the said notices of street work.

That the City Clerk of said City be, and he is hereby directed, immediately upon the passage of this Resolution of Intention, to mail, with postage thereon prepaid, to each property Owner whose property is to be assessed to pay the costs and expenses of said improvement, a postal card containing notice of the passage of this Resolution, designating to the location and limits of the improvement provided for herein, and referring/this resolution for particulars, and stating that property belonging to such owner is to be assessed for said improvement, all in the manner, substance and form as prescribed by law; and thereupon said Clerk shall cause to be filed affidavits in proof of such mailing.

Passed and adopted by the said Common Council of the said City of San Diego, California, this 13th day of July, 1914, by the following vote, to-wit:

AYES---COUNCILMEN Schmidt, Manney, Benbough, Adams and Fay.

NOES---NONE.

ABSENT-NONE.

Herbert R. Fay,

President of the Common Council of the City of San Diego, California.

I HEREBY CERTIFY that the above and foregoing Resolution of Intention was passed by the Common Council of the said City of San Diego, at the time and by the vote above stated.

Allen H. Wright,

City Clerk of the City of San Diego, California, and Ex-Officio Clerk of the Common Council of the City of San Diego.

(SEAL)

By W. E. Bartlett Deputy.

I HEREBY CERTIFY that the above and foregoing is a full, true and correct copy of Resolution No. 17734 of the resolutions of the City of San Diego, California, as adopted by the Common Council of said City on the 13th day of July, 1914.

Allen H. Wright,

City Clerk of the City of San Diego, California.

y Acquel Deput

RESOLUTION OF INTENTION NO. 17735.

. Dale Street.

RESOLVED, that it is the intention of the Common Council of the City of San Diego, California, to order the following street work to be done, to-wit:

The grading, to the official grade thereof, of DALE STREET, in said City, for the entire width of said street, from property line to property line, from the south line of Palm Street to the north line of Nutmeg Street, as shown upon and according to the plans, drawings and typical cross-sections and specifications therefor contained in Document No. 78730, on file in the office of the City Clerk of said City, and copies of which are on file in the office of the City Engineer of said City.

All of said plans, drawings and typical cross-sections and specifications contained in said Document No. 78730 are hereby approved and adopted as the plans, drawings and typical cross-sections and specifications to be followed, in making said improvement; and by reference thereto all said plans, drawings and typical cross-sections and specifications contained in said Document No. 78730 are incorporated herein and made a part hereof.

The said Common Council hereby determines that serial bonds bearing interest at the rate of seven per cent. per annum shall be issued to represent assessments of twenty-five dollars or over for the cost of said work or improvement. Said serial bonds shall extend over a period of nine years from the second day of January next succeeding their desuance, and an even annual proportion of the principal sum thereof shall be payable by coupon, on the second day of January, every year after their date, until the whole is paid, and the interest shall be payable semi-annually, by coupon, on the second days of January and July, respectively, of each year, at the rate of seven per cent. per annum on all sums unpaid, until the whole of said principal and interest are paid. Said bonds shall be issued in accordance with the provisions of an Act of the Legislature of the State of California, entitled, "An Act to Provide a System of Street Improvement Bonds to Represent Gertain Assessments for the Cost of Street Work and Improvement Within Municipalities, and also for the Payment of such Bonds," approved February 27th, 1893, and of all acts supplementary thereto, or amendatory thereof. And said Common Council hereby determines that said serial bonds shall be issued to represent the expenses of said work or improvement.

That the contemplated work of improvement, hereinbefore mentioned, is in the opinion of said Common Council of more than local and ordinary public benefit, and the expense of said work and improvement is made chargeable upon the district hereinafter described, and said Common Council does hereby declare said district to be the district benefited by said work and improvement, and to be assessed to pay the costs and expenses thereof. Said district is described as follows, to-wit: All that real property in the said City of San Diego, included within the following exterior boundry lines, to-wit:

Beginning at a point on the north line of Nutmeg Street distant 130 feet west from the west line of Dale Street; thence north on a line parallel to and distant 130 feet west from the west line of Dale Street to an intersection with the south line of Palm Street;

thence east along the south line of Palm Street to a point distant 100 feet east from the east line of Dale Street; thence south on a line parallel to and distant 100 feet east from the east line of Dale Street to an intersection with the south line of lot 24, Aurora Heights; thence west along the south line of said lot 24 to the northeast corner of lot 26, Aurora Heights; thence south along the east line of said lot 26 to an intersection with the north line of Nutmeg Street; thence west along the north line of Nutmeg Street to the point or place of beginning; excepting therefrom all public streets, roads, alleys, avenues and highways.

A plat of which said district, indicating by a boundary line the extent of the territory included in said assessment district, approved by this Common Council, is on file to the confice of the City Engineer of said City, reference to which is hereby made.

That the Evening Tribune, a daily newspaper published and circulated, and of general circulation, in the said City of San Diego, be, and it is hereby designated as the newspaper in which this Resolution of Intention shall be published by two insertions, and the notice of the passage thereof shall be published by two insertions, in the manner and by the persons required by law.

That the Clerk of the said City of San Diego be, and he is hereby directed to post this Resolution conspicuously for two days on or near the chamber door of the said Common Council, and to cause the same to be published by two insertions in said daily newspaper in the manner required by law.

That the Street Superintendent of the said City of San Diego shall, after the passage of this Resolution of Intention, cause to be conspicuously posted along all streets and parts of streets and other public places and rights of way where the work and improvement herein-before described is to be done and made, notices of the passage of this Resolution, in the manner and in the form required by law, and shall also cause a notice similar in substance to be published by two insertions in said daily newspaper, in the manner required by law, and thereupon said Superintendent of Streets shall cause to be filed in the office of the City Clerk of said City, affidavits showing the posting and publication of the said notices of street work.

That the City Clerk of said City be, and he is hereby directed, immediately upon the passage of this Resolution of Intention, to mail, with postage thereon prepaid, to each property owner whose property is to be assessed to pay the costs and expenses of said improvement, a postal card containing notice of the passage of this Resolution, designating the location and limits of the improvement provided for herein, and referring to this resolution for particulars, and stating that property belonging to such owner is to be assessed for said improvement, all in the manner, substance and form as prescribed by law; and thereupon said Clerk shall cause to be filed affidavits in proof of such mailing.

Passed and adopted by the said Common Council of the said City of San Diego, California, this 13th day of July, 1914, by the following vote, to-wit:

AYES---COUNCILMEN Schmidt, Manney, Benbough, Adams and Fay.

NOES---NONE.

ABSENT-NONE.

Herbert R. Fay,

President of the Common Council of the City of San Diego, California.

I HEREBY CERTIFY that the above and foregoing Resolution of Intention was passed by the Common Council of said City of San Diego, at the time and by the vote, above stated.

Allen H. Wright,

City Clerk of the City of San Diego, California, and Ex-Officio Clerk of the Common Council of the City of San Diego.

(SEAL)

Ву W. E. Bartlett Deputy.

I HEREBY CERTIFY that the above and foregoing is a full, true and correct copy of Resolution No. 17735 of the resolutions of the City of San Diego, California, as adopted by the Common Council of said City on the 13th day of July, 1914.

Allen H. Wright,

City Clerk of the City of San Diego, California. Deputy.

RESOLUTION ORDERING WORK NO. 17736.

Sixth Street.

RESCLVED By the Common Council of the City of San Diego, California, that the public interest and convenience require the work hereinafter described to be done, and therefore the said Common Council hereby orders the following street work to be done, to-wit:

All the street work described in Resolution of Intention No. 17419, adopted by this Common Council on June 1, 1914, and on file in the office of the City Clerk of said City, for the improvement of SIXTH STREET, in said City, from the north line of B.Street to the south line of Balboa Park.

For a description of the work reference is hereby made to said Resolution of Intention No. 17419.

All of said work to be done according to the specifications therefor contained in Ordinance No. 5176 of the ordinances of said City, and according to and as shown upon the plans, drawings and typical cross-sections and specifications contained in Document No. 75934, on file in the office of the City Clerk of said City, and copies of which are on file in the office of the City Engineer of said City; and by reference thereto all said specifications contained in said Ordinance No. 5176 and said plans, drawings and typical cross-sections and specifications contained in said Document No. 75934, are incorporated herein and made a part hereof.

The costs and expenses of said work and improvement are to be assessed upon the district which is more particularly described in said Resolution of Intention No. 17419.

The said Common Council determined that serial bonds to extend over a period of nine years from the second day of January next succeeding their issuance, bearing interest at the rate of seven per cent. per annum, shall be issued to represent assessments of twenty-five dollars or over for the costs of said work or improvement.

For further particulars, reference is hereby made to said Resolution of Intention No. 17419.

The EVENING TRIBUNE, a daily newspaper published and circulated and of general circulation in said City of San Diego, is hereby designated as the newspaper in which this Resolution Ordering Work, and the notice of said work inviting sealed proposals for doing the same, shall be published, in the manner and form, and by the persons required by law.

The Clerk of the said City of San Diego is hereby directed to post conspicuously for five days, on or near the chamber door of the said Common Council, in the manner and form required by law, a notice with specifications inviting sealed proposals or bids for doing said work; and said Clerk is hereby directed to publish, for two days in said newsinviting sealed proposals or bids for doing the said work paper in the manner and form required by law, a notice of said work, and referring to the specifications posted or on file. Said notice shall require either a certified check or hond, as prescribed by law, for an amount not less than ten per cent, of the aggregate of the proposal.

Said Clerk of the said city of San Diego is also directed to publish for two days in said newspaper, in the manner required by law, this resolution ordering work. The manner required by law, this resolution ordering work.

Passed and adopted by the Common Council of the said City of San Diego, California, ----

this 13th day of July, 1914, by the following vote, to-wit: AYES---COUNCILMEN Schmidt, Manney, Benbough, Adams and Fay.

NOES---NONE.

ABSENT-NONE.

Herbert R. Fay,

President of the Common Council of the City of San Diego, California.

I HEREBY CERTIFY that the above and foregoing Resolution Ordering Work was passed by the Common Council of the said City of San Diego, at the time and by the vote, above stated.

AllenH. Wright,

City Clerk of the City of San Diego, California, and Ex-Officio Clerk of the Common Council of the said City of San Diego.

(SEAL)

By W. E. Bartlett Deputy.

I HEREBY CERTIFY that the above and foregoing is a full, true and correct copy of Resolution No. 17736 of the resolutions of the City of San Diego, California, as adopted by the Common Council of said City on the 13th day of July, 1914.

Allen H. Wright,

City Clerk of the City of San Diego, California.

y Malques Deputy.

RESOLUTION NO. 1,7,7,3,7.

WHEREAS, during the year 1912, the sum of \$16.50 was assessed as taxes against certain, property in the City and County of San Diego, State of California, more particularly described as follows, to-wit:

The undivided three-fourths interest in Lots 1 to 20, Block 264, Pacific Beach, by the City Assessor of the City of San Diego; and

WHEREAS, by reason of an error of a Deputy Tax Collector of the City of San Diego in copying off the bill from the roll, the owner of said property was led to believe the entire tax on said property had been paid, and failed to pay said tax of \$16.50, and ever since said time has failed to pay said tax; and

WHEREAS, costs and penalties in the sum of $\frac{13.60}{1000}$ have been added to said original tax of \$16.50 by reason of said owner's failure to pay said tax; and

WHEREAS, it appearing to this Common Council in view of the premises, that said original tax of \$16.50 only should be collected from said owner of said property for the year 1912; NOW THEREFORE,

BE IT RESOLVED, By the Common Council of the City of San Diego, as follows:

That the City Tax Collector be and he hereby is authorized and directed to accept the sum of \$16.50 in full payment of all city taxes assessed against the following described property in the City of San Diego, County of San Diego, State of California, to-wit:

The undivided three-fourths interest of Lots 1 to 20, Block 264, Pacific Beach, for the year 1912.

Pas æd and adopted by the said Common Council of the said City of San Diego, California, this 13th day of July, 1914, by the following vote, towart:

AYES --- COUNCILMEN Schmidt, Manney, Benbough, Adams and Fay.

NOES---NONE.

ABSENT-NONE.

Herbert R. Fay,

President of the Common Council of the City of San Diego, California.

I HEREBY CERTIFY that the above and foregoing Resolution was passed by the Common

52

Council of the said City of San Diego, at the time and by the vote, above stated.

Allen H. Wright,

City Clerk of the City of San Diego, California, and Ex-Officio Clerk of the Common Council of the City of San Diego.

(SEAL)

By W. E. Bartlett Deput y.

I HEREBY CERTIFY that the above and foregoing is a full, true and correct copy of Resolution No. 17737 of the resolutions of the City of San Diego, California, as adopted by the Common Council of said City on the 13th day of July, 1914.

AllenH. Wright,

City Clerk of the City of San Diego, California.

By Macques Deput y.

RESOLUTION NO. 17738.

BE IT RESOLVED by the Common Council of the City of San Diego, as follows:

That it be and is hereby determined by this Common Council that Third Street from the south line of C Street to the north line of B Street be improved between said points by the construction of sidewalks and curbs thereon, in accordance with the specifications for such work, as contained in Ordinance No. 5250, approved Sept. 4th, 1913.

That the owners of property fronting upon said street between said points shall have until the 15th day of September, 1914, within which to construct sidewalks and curbs thereon at private contract.

That the City Engineer be and he is hereby authorized and directed to prepare a profile of the sidewalk of said street between said points, and furnish to any person applying therefor an estimate of the number of cubic yards of excavation or embankment necessary to bring any portion of the sidewalk of said street to its official grade.

That on said 15th day of September, 1914, said City Engineer shall furnish this Council a detailed report showing the amount of sidewalking and curbing yet to be done on said street between said points.

That the City Clerk advertise the fact that said improvement has been decided upon, and that property owners desiring to construct sidewalks and curbs by private contract must complete said work on or before the said 15th day of September, 1914.

RESOLUTION NO. 17739.

BE IT RESOLVED by the Common Council of the City of San Diego as follows:

That Resolution No. 17672 of the resolutions of said City, adopted by the Common Council of said City on the 1st day of July, 1914, appointing O. L. Jeancon, A. J. Morganstern, G. J. Champlain, C. H. Heilbron, C. H. Tracey, L. G. Coop, Dr. W. H. Kimball, Duncan McKinnon, Charles Dietzel, R. V. Dodge, C. A. Richardson, W. Hogaboom special police officers without compansation be and it is hereby repealed, and said commissions as special police officers is hereby revoked, and, be it further resolved,

That the commissions as special police officers, of Fred Starkey and Geo. B. Frank, be and they are hereby repealed and revoked.

RESOLUTION NO. 17740.

BE IT RESOLVED by the Common Council of the City of San Diego as follows:

That an extension of thirty (30) days time be and it is hereby granted Olof Nelson in which to complete his contract for the grading, sidewalking and curbing of Alabama Street, from the south line of University Avenue to the north line of Balboa Park, and the Superintendent of Streets of the City of San Diego, California, is hereby authorized and directed to endorse said extension of time upon the contract for the doing of said work.

RESOLUTION NO. 17741.

BE IT RESOLVED by the Common Council of the City of San Diego as follows:

That an extension of thirty (30) days time be and it is hereby granted the Isbell Construction Company, in which to complete its contract with said City, for the improvement of 27th Street, from M to N Streets, in said City;

And the Superintendent of said City of San Diego, California, is hereby authorized and directed to endorse said extension of time upon the contract for the doing of said work.

RESOLUTION NO. 17742.

BE IT RESOLVED by the Common Council of the City of San Diego as follows:

That an extension of Thirty (30) days time be and it is hereby granted the Isbell Construction Company, in which to complete its contract for the improvement of 32nd Street, in said City, from H to M Streets; and

Be It Further Resolved, that the Superintendent of Streets of the City of San Diego, California, be and he is hereby authorized, empowered and directed to endorse such extension upon the contract for the doing of said work.

RESOLUTION NO. 17743.

BE IT RESOLVED by the Common Council of the City of San Diego as follows:

That Joe Myers, Captain of Detectives, in the San Diego Police Department, be and
he is hereby granted leave of absence, dating from July 16th, to August 31st, 1914, inclusive
said leave to be on his own time.

RESOLUTION NO. 17744.

BE IT RESOLVED by the Common Council of the City of San Diego, as follows:

That a majority of the members of the Common Council be and they are hereby authorized to enter into a certain contract with Sterne Bros. Company, a corporation, for the furnishing to said City of one 50 H. P. West Coast Distillate Engine and one United Iron Works two-step centrifugal pump, belt driven, together with installation.

RESOLUTION NO. 17745.

BE IT RESCLVED by the Common Council of the City of San Diego as follows:

That the Department of Water be and hereby is authorized to promote Charles W. Brown from Shopman to Pipeman, same to take effect july 1, 1914.

RESOLUTION NO. 17746.

BE IT RESOLVED by the Common Council of the City of San Diego, as follows:

That Resolution No. 17708, authorizing the City Clerk to advertise for sale two hundred (200) Harbor Improvement Bonds of 1914, adopted by the Common Council on July 6, 1914, be, and the same hereby is repealed.

RESOLUTION NO. 17747.

BE IT RESOLVED, By the Common Council of the City of San Diego, as follows:

That the City Clerk of the City of San Diego be, and he is hereby authorized and directed to advertise for sale four hundred (400) Harbor Improvement Bonds of 1914, of the denomination of \$1000.00 each, issued by the City of San Diego by virtue of Ordinance No. 5604 of the ordinances of said City. Said advertisement shall be published in the official newspaper of said City of San Diego for a period of ten (10) consecutive days.

RESOLUTION NO. 17748.

BE IT RESOLVED by the Common Council of the City of San Diego as follows:

That the Auditor be and he is hereby authorized, empowered and directed to issue a Class "B" Restaurant Liquor License to Mario Lombardo at 620 I Street, between 6th and 7th Streets, in said City, said license to be a transfer of license from Illengo & Raimondo, to said Mario Lombardo, and to be subject to regulation by the Police Department of said City, and to be subject to revocation at any time for cause.

RESOLUTION NO. 17749.

BE IT RESOLVED by the Common Council of the City of San Diego as follows:

That the Auditor be and he is hereby authorized and directed to issue the following licenses, subject to regulation by the Police Department and subject to revocation at any time for cause:-

- A. Abelson, free license peddle fruit and vegetables.
 - R. B. McKenzie, auto stand at northwest corner 2nd and Broadway.
 - J. H. Henderson soldiers free license peddle toilet soap and perfume.
 - Geo. Miller, free soldiers license peddle
 - R. G. Ringe, free pedaler's license.

RESOLUTION NO. 17750.

BE IT RESOLVED by the Common Council of the City of San Diego as follows:

That permission be and it is hereby granted the Isbell Construction Company to do blasting on the High School Grounds, located in the said City of San Diego, provided, said permission be subject to revocation at any time for cause, and subject to the usual regulations.

RESOLUTION NO. 17751.

BE IT RESOLVED by the Common Council of the City of San Diego as follows:

That an extension of thirty days time be and it is hereby granted C. F. Cowles, in which to hold an auction sale at 750 5th Street, same to commence from July 6th; 1914, and to include August 5th, 1914, said extension of time being subject to revocation at any time for cause, and subject to regulation by the Police Department.

RESOLUTION NO. 17752.

BE IT RESOLVED by the Common Council of the City of San Diego as follows:

That Trounce & Stoecker be and they are hereby granted an extension of one weeks time, within which to complete their contract for the installation of conduit and drain from the foot of B Street and Broadway across the tide lands to the Municipal Bulkhead.

RESOLUTION NO. 17753.

BE IT RESOLVED, By the Common Council of the City of San Diego, as follows:

That it be and is hereby determined by this Common Council that 30th Street from the south line of University Avenue to the north line of M Street be improved between said points by the construction of sidewalks and curbs thereon, in accordance with the specifications for such work, as contained in Ordinance No. 5250, approved Sept. 4th, 1913.

That the owners of property fronting upon said street between said points shall have until the 15th day of September, 1914, within which to construct sidewalks and curbs there on at private contract.

That the City Engineer be and he is hereby authorized and directed to prepare a profile of the sidewalk of said street between said points, and furnish to any person applying therefor an estimate of the number of cubic yards of excavation or embankment necessary to bring any portion of the sidewalk of said street to its official grade.

That on said 15th day of September, 1914, said City Engineer shall furnish this Council a detailed report showing the amount of sidewalking and curbing yet to be done on said street between said points.

That the City Clerk advertise the fact that said improvement has been decided upon, and that property owners desiring to construct sidewalks and curbs by private contract must complete said work on or before the said 15th day of September, 1914.

RESOLUTION NO 17754.

BE IT RESCLVED by the Common Council of the City of San Diego, as follows:

That the Plat showing the boundaries of the district to be included in the assessment for the work and improvement on LEWIS STREET, from the east line of Hawk Street to the northeasterly line of Fort Stockton Drive, and FORT STOCKTON DRIVE, from the south line of Lewis Street produced west to the northwesterly line of Trias Street, be and the same hereby is approved; and the City Clerk of said City is hereby directed to file said plat in the office of the City Engineer of said City.

RESOLUTION NO. 17755.

BE IT RESOLVED by the Common Council of the City of San Diego, as follows:

That the plat showing the boundaries of the district to be included in the assessment for the work and improvement on ROBINSON AVENUE, from the west line of Albatross Street to the north end of Curlew Street, and on CURLEW STREET, from the south line of Robinson Avenue produced west to the south line of lot 23 of El Paso Tract produced west, be, and the same is hereby approved; and the City Clerk of said City is hereby directed to file said plat in the office of the City Engineer of said City.

RESOLUTION NO. 17756.

BE IT RESOLVED, By the Common Council of the City of San Diego, as follows:

That the Department of Finance, Ways and Means of the City of San Diego, Californa, be and it is hereby authorized and directed to pass the claim of the North American Dredging Company, a corporation, as follows:-

75000 cubic yards of earth dredged, at 9.9 cents per cubic yard.... \$7425.00

Less ten per cent.

Amount Due Contractor.

\$6682,50

All as recommended in Document No. 78927, on file in the office of the City Clerk of said City, being the reportand computations of T. M. Shaw, Field Engineer of the Harbor Department, and as approved by the Superintendent of said Department, said work being done under the terms and conditions of the contract for the doing of said work contained in Document No. 74830, on file in the office of the City Clerk of said City.

I HEREBY CERTIFY that the above and foregoing are full, true and correct copies of Resolutions Nos. 17738, 17739, 17740, 17741, 17742, 17743, 17744, 17745, 17746, 17747, 17748, 17749, 17750, 17751, 17752, 17753, 17754, 17755 and 17756 of the resolutions of the City of San Diego, California, as adopted by the Common Council of said City on the 13th day of July, 1914.

Allen H. Wright,

City Clerk of the City of San Diego, California.

By Jacquel Deputy.

RESOLUTION NO. 17757.

BE IT RESOLVED by the Common Council of the City of San Diego, as follows:

That the City Engineer of said City is hereby directed to furnish this Common Council with a description of the exterior boundaries of the district of lands to be affected and benefited by, and to be assessed to pay the costs, damages and expenses of, the closing of the alley in block 68, of University Heights, in said City of San Diego.

RESOLUTION NO. 17758.

BE IT RESOLVED, by the Common Council of the City of San Diego, as follows:

That the City Engineer of the City of San Diego, California, be and he is hereby authorized and directed to furnish to this Common Council a careful estimate of the number of cubic yards of excavation and the number of cubic yards of embankment necessary to bring Douglass Street, for the entire width of said street, from property line to property line, from the west line of Albatross Street to the east line of Dove Street, and Dove Street for the entire width of said street, from property line to property line, from the south line of Washington Street to the south line of Douglass Street including the entire width and length of all intersections of said Douglass Street & Dove Street with cross: streets, between said points, to its official grade and cross-section, excepting such portion of the said Douglass Street & Dove Street between said points required by law to be kept in order or repair by any person or company having milroad tracks thereon;

That said estimate shall be made in duplicate, one copy of which shall be kept on file in the office of the said City Engineer and shall, during office hours, be accessible for inspection by any person who may desire to inspect the same; that the said estimate shall include plans and specifications of the grading and of any and all culverts and bridges which it may be necessary to construct in doing said work.

And said City Engineer is further directed to furnish this Common Council with a description of the exterior boundaries of the district of lands to be affected and benefited by, and to be assessed to pay the costs and expenses of the aforesaid work or improvement.

(FOR RESOLUTION NO. 1.7759 - SEE PAGE 57)

RESOLUTION NO. 1.7760.

BE IT RESOLVED by the Common Council of the City of San Diego, as follows:

The City Engineer is hereby directed to furnish this Common Council with a description of the property known as the "Artesian Well Tract" at Herschel and Connecticut Streets, which is necessary to be taken for the opening of said Connecticut Street, at said point.

Said City Engineer is further directed to furnish a description of the exterior boundaries of the district of lands in said City to be affected and benefited by, and to be assessed to pay the costs, damages and expenses of such opening.

RESOLUTION NO. 17761.

BE IT RESCLVED by the Common Council of the City of San Diego, as follows:

That Resolution No. 17487, adopted by the Common Council on June 8, 1914, and Resolution of Intention No. 17582, adopted by the Common Council on June 22, 1914, and all subsequent proceedings in the matter of the improvement of LEWIS STREET, from the east line of Hawk Street to the northeasterly line of Fort Stockton Drive, and of Fort Stockton Drive, from the south line of Lewis Street produced west to the northwesterly line of Trias Street, be, and the same are hereby repealed.

RESOLUTION NO. 17762.

BE IT RESOLVED by the Common Council of the City of San Diego, as follows:

That the Plat showing the boundaries of the district to be included in the assessment for the work and improvement on K STREET, in said City, from the east line of 16th Street to the west line of 25th Street, be, and the same is hereby approved; and the City Clerk of said City is hereby directed to file said plat in the office of the City Engineer of said City.

RESOLUTION NO. 17763.

BE IT RESOLVED by the Common Council of the City of San Diego as follows:

That Geo. P. Pitkin be and he is hereby appointed special police officer in the San Diego Police Department, San Diego, California, without compensation.

RESOLUTION NO. 17759

BE IT RESOLVED by the Common Council of the City of San Diego as follows:

That the Audit or be and he is hereby authorized and directed to issue a Class "B"

Restaurant Liquor License to W. L. Mansfield, as a transfer of license from Max Brandt,

at the northwest corner of Abbott and Newport Sts, Ocean Beach, said license to be subject

to regulation by the Police Department, and to be subject to revocation at any time for cause.

RESOLUTION NO. 17764.

BE IT RESOLVED by the Common Council of the City of San Diego as follows:

That the Auditor be and he is hereby authorized and directed to issue a class "B"

Restaurant Liquor License to Frank Lawton, Roof of American National Bank Building, located at the northeast corner of Fifth Street and Broadway, said license to be a transfer from Lawton and Wallace, and to be subject to revocation at any time for cause, end-subject-to revocation-at-any-time-for-eause.

RESOLUTION NO. 17765.

BE IT RESOLVED by the Common Council of the City of San Diego as follows:

That the Auditor be and he is hereby authorized and directed to issue the following licenses, subject to regulation by the Department of Police, and subject to revocation at any time for cause:

Nik Mastor, fruit and vegetables.

Izidor Jamison, second hand license at 519 I Street,

J. H. Murray, free license peddle hair restorer. soldiers

Charley W. Campbell, free/license.

McGlothlin & Cross, shooting gallery, 822 4th St, license to date from July 7th, 1914.

- J. G. Tarbell, express stand at 135 W. Broadway.
- A. G. Bowman, peddle fruit and ice cream, to date from July 15th, 1914.

RESOLUTION NO. 17766.

BE IT RESCLVED by the Common Council of the City of San Diego as follows:

That the Department of Water be and it is hereby authorized and directed to make the following extensions of mains in said City, to-wit:-

2" main in Guy and Keating Streets, from 35 feet E of E line of Keating Street to the south 50 feet of Lots 21 to 24, Block 50, Middletown Addition, approximately 190 feet, \$19.80 paid on Cash No. 1975 for the installation of 90 feet of 2" main.

2" main in K Street, from 215 feet E of E line of 32nd Street to Lot 38, block 1312 Annex No. 1, Central Park, Approximately 50 feet.

RESOLUTION NO. 17767

BE IT RESOLVED by the Common Council of the City of San Diego as follows:

That Irvin G. Lewis be and hereby is appointed Secretary of the Department of Water, same to take effect July 13, 1914.

RESOLUTION NO. 17768.

BE IT RESOLVED by the Common Council of the City of San Diego, as follows:

That Hon. O. M. Schmidt, Superintendent of the Department of Finance, Ways and Means be and he is hereby authorized and directed to immediately advertise for bids for the installation of complete conduit from the intake of the present concrete conduit along Cottonwood Creek east for a distance of about 16,700 feet, to what is known as Salazar's Lower Damsite, all as shown upon certain plans and specifications marked Document No. 79004; and the City Attorney is hereby authorized and directed to prepare and to furnish the Superintendent of the Department of Finance, Ways and Means with a copy of the proposal for bids for this work. Said proposal to direct that the bids be filed with the City Clerk and opened by the Common Council.

RESOLUTION NO. 17769.

BE IT RESCLVED, By the Common Council of the City of San Diego, as follows:

A majority of the members of the Common Council of the City of San Diego, California, be and they are hereby authorized to enter into a Lease with the Riverside Portland Cement Company, for a period of five years, for the leasing to said Riverside Portland Cement Company of all that portion of Pueblo Lot 1340 of the Pueblo Lands of said City, occupied by that certain pile or dyke of rock along the shore line of the Pacific Ocean lying north of a line parallel with and distant 1453.3 feet north from the south line of said Pueblo Lot 1340, for the purpose only of allowing and enabling said Company to have the exclusive right and privilege during said period, to quarry, sort, take and remove from the said pile or dyke of rock any and all pebbles in sizes over two inches for use by said Company in the grinding process in its manufacturing of cement, in consideration whereof, said Company is to furnish and deliver to said City of San Diego three thousand (3000) barrels of standard test Portland Cement.

RESOLUTION NO. 17770.

BE IT RESOLVED by the Common Council of the City of San Diego as follows:

That an extension of thirty (30) days time be and it is hereby granted Edward T. Hale, in which to complete his contract for the construction of a public comfort station, in the south side of the Plaza, provided, however, that said extension of thirty days is granted upon the express condition that no further payments be made on the contract until the said comfort station is completed and accepted by the City of San Diego, as in full and faithful performance for the contract for said work.

RESOLUTION NO. 17771.

BE IT RESOLVED by the Common Council of the City of San Diego as follows:

That Geo. E. Jenks be and he is hereby granted an extension of 90 days time within which to lay sidewalks and curbs in front of Lot 14, Block 1, of South Florence Heights, situated on Bush Street, in said City.

I HEREBY CERTIFY that the above and foregoing are full, true and correct copies of Resolutions Nos. 17757, 17758, 17759, 17760, 17761, 17762, 17763, 17764, 17765, 17766, 17767, 17768, 17769, 17770 and 17771 of the resolutions of the City of San Diego, California, as adopted by the Common Council of said City on the 15th day of July, 1914.

Allen H. Wright,

City Clerk of the City of San Diego, California.

By Jalques Deputy.

RESOLUTION OF INTENTION NO. 17772.

National Avenue.

RESCLVED, that it is the intention of the Common Council of the City of San Diego, California, to change the grade of National Avenue between a point 90 feet west from the west line of 33rd St., and the west line of 39th Street, as follows, to-wit:

At a point on the south line of National Avenue distant 90 feet west from the west line of 33rd Street, grade elevation to remain at 17.35 feet; at a point on the south line of National Avenue distant 20 feet east from last named point, change grade elevation from 15.74 feet to 15.90 feet; at a point on the south line of National Avenue distant 20 feet east from last named point, change grade elevation from 14.08 feet to 14.52 feet; at a point on the south line of National Avenue distant 20 feet east from last named point, change grade elevation from 12.46 feet to 13.32 feet; at a point on the south line of National Avenue distant 20 feet east from last named point, change grade elevation from 10.82 feet to 12.24 feet.

At a point on the north line of National Avenue distant 90 feet west from the west line of 33rd Street, grade elevation to remain at 17.50 feet; at a point on the north line of National Avenue distant 20 feet east from last named point, change grade elevation from 15.81 feet to 15.97 feet; at a point on the north line of National Avenue distant 20 feet east from last named point, change grade elevation from 14.17 feet to 14.60 feet; at a point on the north line of National Avenue distant 20 feet east from last named point, change grade elevation from 12.49 feet to 13.37 feet; at a point on the north line of National Avenue distant 20 feet east from last named point, change grade elevation from 10.83 feet to 12.29 feet.

At the intersection of 33rd Street with National Avenue; at the northwest corner change grade elevation from 10.00 feet to 11.80 feet; at the southwest corner change grade elevation from 10.00 feet to 11.75 feet; at the southeast corner change grade elevation from 9.30 feet to 9.57 feet; at the northeast corner change grade elevation from 9.33 feet to 9.61 feet.

At a point on the south line of National Avenue distant 20 feet east from the east line of 33rd Street, change grade elevation from 9.05 feet to 9.12 feet; at a point on the south line of National Avenue distant 20 feet east from last named point, grade elevation to remain at 8.84 feet.

At a point on the north line of National Avenue distant 20 feet east from the east line of 33rd Street, change grade elevation from 9.10 feet to 9.37 feet; at a point on the north line of National Avenue distant 20 feet east from last named point, grade elevation to remain at 8.88 feet.

At a point on the south line of National Avenue distant 330 feet east from the east line of 33rd Street, grade elevation to remain at 5.54 feet; at a point on the north line of National Ave., distant-350-feet-east-from-the-east-line-of-33rd-Street,-grade-elevation to remain-at-5.54-feet;-at-a-peint-en-the-north-line-of-National-Ave-, distant 330 feet east from the east line of 33rd Street, grade elevation to remain at 5.66 feet.

At the intersection of 34th Street with National Avenue; at the southwest corner change grade elevation from 4.00 feet to 6.25 feet; at the northwest corner change grade elevation from 4.40 feet to 6.50 feet; at the northeast corner change grade elevation from 4.40 feet to 7.00 feet; at the southeast corner change grade elevation from 4.00 feet to 6.75 feet.

At a point on the south line of National Avenue distant 20 feet east from the east line of 34th Street, change grade elevation from 5.00 feet to 7.87 feet; at a point on the south line of National Avenue distant 20 feet east from last named point, change grade elevation from 8.00 feet to 8.99 feet; at a point on the south line of National Avenue distant l60 feet east from last named point, change grade elevation from 32.00 feet to 18.00 feet; at a point on the south line of National Avenue distant 20 feet east from last named point, change grade elevation from 34.00 feet to 19.12 feet; at a point on the south line of National Avenue distant 20 feet east from last named point, change grade elevation from 35.00 feet to 20.25 ft.

At a point on the north line of National Avenue distant 20 feet east from the east line of 34th Street, change grade elevation from 5.40 feet to 8.15 feet; at a point on the north line of National Avenue distant 20 feet east from last named point, change grade elevation from 8.00 feet to 9.30 feet; at a point on the north line of National Avenue distant l60 feet east from last named point, change grade elevation from 32.00 feet to 18.50 feet; at a point on the north line of National Avenue distant 20 feet east from last named point, change grade elevation from 34.00 feet to 19.65 feet; at a point on the north line of National Avenue distant 20 feet east from last named point, change grade elevation from 35.00 feet to 20.80 feet.

At the intersection of National Avenue with 35th Street; at the southwest corner change grade elevation from 42.00 feet to 40.50 feet; at the northwest corner change grade elevation from 44.00 feet to 41.50 feet; at the northeast corner change grade elevation from 45.00 feet to 43.00 feet; at the southeast corner change grade elevation from 43.00 feet to 42.00 feet.

At a point on the south line of National Avenue distant 320 feet east from the east line of 35th Street, change grade elevation from 51.00 feet to 49.20 feet; at a point on the south line of National Avenue distant 20 feet east from last named point, change grade elevation from 51.50 feet to 49.56 feet; at a point on the south line of National Avenue distant 20 feet east from last named point, change grade elevation from 52.00 feet to 49.72 feet; at a point on the south line of National Avenue distant 20 feet east from last named point, change grade elevation from 52.50 feet to 49.70 feet; at a point on the south line of National Avenue distant 20 feet east from last named point, change grade elevation from 53.00 feet to 49.35 feet; at a point on the south line of National Avenue distant 20 feet east from last named point, change grade elevation from 53.00 feet to 48.95 feet; at a point on the south line of National Avenue distant 20 feet east from last named point, change grade elevation from 52.50 feet to 48.22 feet; at a point on the south line of National Avenue distant 20 feet east from last named point, change grade elevation from 51.50 feet to 47.31 feet; at a point on the south line of National Avenue distant 20 feet east from last named point, change grade elevation from 51.50 feet to 47.31 feet; at a point on the south line of National Avenue distant 20 feet east from last named point, change grade elevation from 50.00 feet to 46.20 feet.

At a point on the north line of National Avenue distant 320 feet east from the east line of 35th Street, change grade elevation from 53.00 feet to 50.20 feet; at a point on the north line of National Avenue distant 20 feet east from last named point, change grade elevation from 53.50 feet to 50.56 feet; at a point on the north line of National Avenue distant 20 feet east from last named point, change grade elevation from 54.00 feet to 50.72 feet; at a point on the north line of National Avenue distant 20 feet east from last named point, change grade elevation from 54.50 feet to 50.70 feet; at a point on the north line of National Avenue distant 20 feet east from last named point, change grade elevation from 55.00 feet to 50.35 feet; at a point on the north line of National Avenue distant 20 feet east from last named point, change grade elevation from 55.00 feet to 49.95 feet; at a point on the north line of National Avenue distant 20 feet east from last named point, change grade elevation from 55.00 feet to 49.95 feet; at a point on the north line of National Avenue distant 20 feet east from last named point, change grade elevation from 54.50 feet to 49.22 feet; at a point on the north line of National Avenue

ومنتها والموافي والمنف والمهرو والمتحور والمعترف والمعترض والمعتملة والمناز والمتحاسب فيراز والمناز والمناز

distant 20 feet east from last named point, change grade elevation from 53.50 feet to 48.31 feet; at a point on the north line of National Avenue distant 20 feet east from last named point, change grade elevation from 52.00 feet to 47.20 feet.

At the intersection of 36th Street with National Avenue; at the northwest corner grade elevation to remain at 40.00 feet; at the southwest corner change grade elevation from 38.00 feet to 39.00 feet; at the southeast corner change grade elevation from 36.00 feet to 37.00 feet; at the northeast corner grade elevation to remain at 38.00 feet.

At a point on the south line of National Avenue distant 360 feet east from the west line of 36th Street, change grade elevation from 38.00 feet to 38.50 feet; at a point on the north line of National Avenue at right angles to last named point, change grade elevation from 40.00 feet to 39.50 feet.

At the intersection of 37th Street with National Avenue; at the northwest corner grade elevation to remain at 48.00 feet; at the southwest corner change grade elevation from 46.00 feet to 47.00 feet; at the southeast corner grade elevation to remain at 48.00 feet; at the northeast corner change grade elevation from 50.00 feet to 49.00 feet.

At a point on the south line of National Avenue distant 140 feet east from the east line of 37thStreet, change grade elevation from 51.00 feet to 52.67 feet; at a point on the south line of National Avenue distant 40 feet east from last named point, change grade elevation from 53.00 feet to 54.00 feet; at a point on the south line of National Avenue distant 220 feet east from last named point, change grade elevation from 71.00 feet to 68.00 feet.

At a point on the north line of National Avenue distant 140 feet east from the east line of 37th Street, change grade elevation from 53.00 feet to 53.67 feet; at a point on the north line of National Avenue distant 40 feet east from last named point, grade elevation to remain at 55.00 feet; at a point on the north line of National Avenue distant 220 feet east from last named point, change grade elevation from 71.00 feet to 69.00 feet.

At the intersection of 38th Street with National Avenue; at the northwest corner change grade elevation from 78.00 feet to 76.50 feet; at the southwest corner change grade elevation from 76.00 feet to 75.50 feet; at the southeast corner change grade elevation from 78.00 feet to 76.50 feet; at the northeast corner change grade elevation from 80.00 feet to 77.50 feet.

At the intersection of National Avenue with 39th Street; at the northwest corner grade elevation to remain at 84.00 feet; at the southwest corner grade elevation to remain at 83.00 feet.

And the grade of said National Avenue between the points hereinbefore mentioned shall have a uniform ascent and descent, and the center line of said street shall have an average elevation of the opposite curb grades.

All of said grade elevations to be above the datum line of levels as fixed by Ordinance No. 3950 of the ordinances of said city.

And said Common Council hereby elects to proceed in making said change of grade under the provisions of the "Change of Grade Act of 1909."

That THE EVENING TRIBUNE, a daily newspaper published and circulated, and of general circulation, in the said City of San Diego, be, and it is hereby designated as the newspaper in which this Resolution of Intention shall be published for two days, and the notice of the passage thereof shall be published for six days in the manner and by the persons required by law.

That the Clerk of the said City of San Diego be, and he is hereby directed to post this Resolution of Intention conspicuously for two days on or near the chamber door of the said Common Council, and to cause the same to be published by two insertions in said daily newspaper in the manner required by law.

That the Street Superintendent of the City of San Diego shall thereupon cause to be conspicuously posted along the street designated in this Resolution of Intention where said change or modification of grade is proposed to be made, at not more than one hundred feet in distance apart, but not less than three in all, notices of the passage of this Resolution of Intention, in the manner and in the form required by law, and shall also cause a notice similar in substance to be published for six days in said daily newspaper in the manner required by law.

Passed and adopted by the said Common Council of the said City of San Diego, California, this 15th day of July, 1914, by the following vote, to-wit:

AYES --- COUNCILMEN Schmidt, Manney, Adams and Fay.

NOES---NONE.

ABSENT-COUNCILMAN Benbough.

Herbert R. Fay,

President of the Common Council of the City of San Diego, California.

I HEREBY CERTIFY that the above and foregoing Resolution of Intention was passed by the Common Council of the said City of San Diego, at the time and by the vote above stated.

Allen H. Wright,

City Clerk of the City of San Diego, California, and Ex-Officio Clerk of the Common Council of the said City of San Diego.

(SEAL)

By W. E. Bartlett Deputy.

I HEREBY CERTIFY that the above and foregoing is a full, true and correct copy of Resolution No. 17772 of the resolutions of the City of San Diego, California, as adopted by the Common Council of said City on the 15th day of July, 1914.

Allen H. Wright,

City Clerk of the City of San Diego, California.

By Macques De

RESOLUTION ORDERING WORK NO. 17773.

E Street.

RESOLVED by the Common Council of the City of San Diego, California, that the public interest and convenience require the work hereinafter described to be done, and therefore the said Common Council hereby orders the following street work to be done, to-wit:

All the street work described in Resolution of Intention No. 17418, adopted by this Common Council on June 1, 1914, and on file in the office of the City Clerk of said City, for the improvement of E STREET, in said City, from the east line of 26th Street to the west line of 27th Street.

For a description of the work reference is hereby made to said Resolution of Intention No. 17418.

All of said street work to be done according to the specifications therefor contained in Ordinance No. 3510 of the ordinances of said City, and according to and as shown upon the plans, drawings and typical cross-sections and specifications contained in Document No. 76406, on file in the office of the City Clerk of said City, and copies of which are on file in the office of the City Engineer of said City; and by reference thereto all said specifications contained in said Ordinance No. 3510, and said plans, drawings and typical cross-sections and specifications contained in said Document No. 76406, are incorporated herein and made a part hereof.

The costs and expenses of said work and improvement are to be assessed upon the district which is more particularly described in said Resolution of Intention No. 17418.

The said Common Council determined that serial bonds to extend over a period of nine

years from the second day of January next succeeding their issuance, bearing interest at the rate of seven per cent. per annum, shall be issued to represent assessments of twenty-five dollars or over for the costs of said work or improvement.

For further particulars, reference is hereby made to said Resolution of Intention No. 17418.

The EVENING TRIBUNE, a daily newspaper published and circulated and of general circulation in said City of San Diego, is hereby designated as the newspaper in which this Resolution Ordering Work, and the notice of said work inviting sealed proposals for doing the same, shall be published, in the manner and form, and by the persons required by law.

The Clerk of the said City of San Diego is hereby directed to post conspicuously for five days, on or near the chamber door of the said Common Council, in the manner and form required by law, a notice with specifications inviting sealed proposals or bids for doing said work; and said Clerk is hereby directed to publish, for two days in said newspaper in the manner and form required by law, a notice of said work, inviting sealed proposals or bids for doing the said work, and referring to the specifications posted or on file. Said notice shall require either a certified check or bond, as prescribed by law, for an amount not less than ten per cent. of the aggregate of the proposal.

Said Clerk of the said city of San Diego is also directed to publish for two days in said newspaper, in the manner required by law, this resolution ordering work.

Passed and adopted by the Common Council of the said City of San Diego, California, this 15th day of July, 1914, by the following vote, to-wit:

AYES---COUNCILMEN Schmidt, Manney, Adams and Fay.

noes-- -none.

ABSENT-COUNCILMAN Benbough.

Herbert R. Fay,

President of the Common Council of the City of San Diego, California.

I HEREBY CERTIFY that the above and foregoing Resolution Ordering Work was passed by the Common Council of the said City of San Diego, at the time and by the vote, above stated.

Allen H. Wright,

City Clerk of the City of San Diego, California, and Ex-Officio Clerk of the Common Council of the said City of San Diego.

(SEAL)

By W. E. Bartlett Deputy.

I HEREBY CERTIFY that the above and foregoing is a full, true and correct copy of Resolution No. 17773 of the resolutions of the City of San Diego, California, as adopted by the Common Council of said City on the 15th day of July, 1914.

Allen H. Wright,

City Clerk of the City of San Diego, California.

By Hagues

RESOLUTION ORDERING WORK NO. 17774.

Alameda Place, Guy Street and Henry Street.

RESCLVED By the Common Council of the City of San Diego, California, that the public interest and convenience require the work hereinafter described to be done, and therefore the said Common Council hereby orders the following street work to be done, to-wit:

All the street work described in Resolution of Intention No. 17421, adopted by this Common Council on June 1, 1914, and on file in the office of the City Clerk of said City, for the improvement of ALAMEDA PLACE, from the southwesterly line of Puterbaugh Street to the southwesterly line of Guy Street; of GUY STREET, from the southeasterly line of Alameda Place to the northwesterly line of Henry Street; and of HENRY STREET, from the northeasterly

line of Puterbaugh Street to the southwesterly line of Linwood Street, in the City of San Diego, California.

For a description of the work reference is hereby made to said Resolution of Intention No. 17421.

All of said street work to be done according to the specifications therefor contained in Ordinance No. 3510 of the ordinances of said City, and according to and as shown upon the plans, drawings and typical cross-sections and specifications contained in Document No. 76004, on file in the office of the City Clerk of said City, and copies of which are on file in the office of the City Engineer of said City; and by reference thereto all said specifications contained in said Ordinance No. 3510 and said plans, drawings and typical cross-sections and specifications contained in said Document No. 76004, are incorporated herein and made a part hereof.

The costs and expenses of said work and improvement are to be assessed upon the district which is more particularly described in said Resolution of Intention No. 17421.

The said Common Council determined that serial bonds to extend over a period of nine years from the second day of January next succeeding their issuance, bearing interest at the rate of seven per cent. per annum, shall be issued to represent assessments of twenty-five dollars or over for the costs of said work or improvement.

For further particulars, reference is hereby made to said Resolution of Intention No. 17421.

The EVENING TRIBUNE, a daily newspaper published and circulated and of general circulation in said City of San Diego, is hereby designated as the newspaper in which this Resolution Ordering Work, and the notice of said work inviting sealed proposals for doing the same, shall be published, in the manner and form, and by the persons required by law.

The Clerk of the said City of San Diego is hereby directed to post conspicuously for five days, on or near the chamber door of the said Common Council, in the manner and form required by law, a notice with specifications inviting sealed proposals or bids for doing said work; and said Clerk is hereby directed to publish, for two days in said newspaper in the manner and form requiredby law, a notice of said work, inviting sealed proposals or bids for doing the said work, and referring to the specifications posted or on file. Said notice shall require either a certified check or bond, as prescribed by law, for an amount not less than ten per cent. of the aggregate of the proposal.

Said Clerk of the said city of San Diego is also directed to publish for two days in said newspaper, in the manner required by law, this resolution ordering work.

Passed and adopted by the Common Council of the said City of San Diego, California, this 15th day of July, 1914, by the following vote, to-wit:

AYES --- COUNCILMEN Schmidt, Manney, Adams and Fay.

NOES- -- NONE.

ABSENT-COUNCILMAN Benbough.

Herbert R. Fay,

President of the Common Council of the City of San Diego, California.

I HEREBY CERTIFY that the above and foregoing Resolution Ordering Work was passed by the Common Council of the said City of San Diego, at the time and by the vote, above stated.

Allen H. Wright,

City Clerk of the City of San Diego, California, and Ex-Officio Clerk of the Common Council of the said City of San Diego.

(SEAL) By W. E. Bartlett Deputy.

I HEREBY CERTIFY that the above and foregoing is a full, true and correct copy of Resolution No. 17774 of the resolutions of the City of San Diego, California, as adopted by

the Common Council of said City on the 15th day of July, 1914.

Allen H. Wright,

City Clerk of the City of San Diego, California.

By Magella

Deput y.

RESOLUTION CHANGING GRADE NO. 17775.

Cypress Street.

WHEREAS, all the acts and things required by law to confer jurisdiction upon the Common Council of the City of San Diego, California, to order the change of the grade of CYPRESS STREET, in said City, between the east line of Indiana Street and the west line of Georgia Street, as described in Resolution of Intention No. 17166, on file in the office of the City Clerk of said City, have been done, and no protests against such proposed change or modification of grade having been filed with the Clerk of said Council, within the time provided by law, NOW THEREFORE,

BE IT RESOLVED, that the Common Council of the City of San Diego, California, hereby orders the change and modification of the grade of said Cypress Street, between said points, to be made as proposed by and described in said Resolution of Intention, as follows, to-wit:

At the intersection of Cypress Street with Indiana Street; at the southeast corner the grade elevation to remain at 300.50 feet; at the northeast corner the grade elevation to remain at 301.00 feet.

At a point on the north line of Cypress Street distant 100 feet east from the east line of Indiana Street, change the grade elevation from 299.66 feet to 305.30 feet; at a point on the north line of Cypress Street distant 25 feet east from the last named point, change the grade elevation from 299.08 feet to 305.80 feet; at a point on the north line of Cypress Street distant 25 feet east from the last named point, change the grade elevation from 298.00 feet to 305.10 feet; at a point on the north line of Cypress Street distant 25 feet east from the last named point, change the grade elevation from 296.41 feet to 303.25 feet; at a point on the north line of Cypress Street distant 25 feet east from the last named point, change the grade elevation from 296.41 feet.

At a point on the south line of Cypress Street distant 100 feet east from the east line of Indiana Street, change the grade elevation from 299.50 feet to 304.80 feet; at a point on the south line of Cypress Street distant 25 feet east from the last named point, change the grade elevation from 298.99 feet to 305.30 feet; at a point on the south line of Cypress Street distant 25 feet east from the last named point, change the grade elevation from 298.00 feet to 204.70 feet; at a point on the south line of Cypress Street distant 25 feet east from the last named point, change the grade elevation from 296.48 feet to 302.90 feet; at a point on the south line of Cypress Street, distant 25 feet east from the last named point, change the grade elevation from 299.95 feet.

At the intersection of Cypress Street with Georgia Street; at the northwest corner the grade elevation to remain at 284.00 feet; at the southwest corner the grade elevation to remain at 284.50 feet.

And the grade of said Cypress Street, between the points hereinbefore mentioned, shall have a uniform ascent and descent, and the center line of said street shall have an average elevation of the opposite curb grades.

All of said grade elevations to be above the datum line of levels, as fixed by Ordinance No. 3950 of the ordinances of said City.

That The Evening Tribune, a daily newspaper published and circulated, and of general circulation, in the said City of San Diego, be, and it is hereby designated as the newspaper in which this resolution ordering change of grade shall be published for two days, in the manner and by the persons required by law.

66

That the Clerk of the said City of San Diego be, and he is hereby directed to cause this resolution ordering change of grade to be published by two insertions in said daily newspaper in the manner required by law.

Passed and adopted by the said Common Council of the said City of San Diego, California, this 15th day of July, 1914, by the following vote, to-wit:

AYES --- COUNCILMEN Schmidt, Manney, Adams and Fay.

NOES - - - NONE.

ABSENT-COUNCILMAN Benbough.

Herbert R. Fay,

President of the Common Council of the City of San Diego, California.

I HEREBY CERTIFY that the above and foregoing Resolution was passed by the Common Council of the said City of San Diego, at the time and by the vote, above stated.

Allen H. Wright,

City Clerk of the City of San Diego, California, and Ex-Officio Clerk of the Common Council of the City of San Diego.

(SEAL)

By W. E. Bartlett Deputy.

I HEREBY CERTIFY that the above and foregoing is a full, true and correct copy of Resolution No. 17775 of the resolutions of the City of San Diego, California, as adopted by the Common Council of said City on the 15th day of July, 1914.

Allen H. Wright,

City Clerk of the City of San Diego, California.

By Magaeques

__Deputy

RESCLUTION CHANGING GRADE NO. 17776.

Palm Street and Columbia Street.

WHEREAS, all the acts and things required by law to confer jurisdiction upon the Common Council of the City of San Diego, California, to order the change of the grades of PAIM STREET, from the northeast line of India Street to the southwest line of Union Street, and COLUMBIA STREET, from the northwest line of Olive Street to the southeast line of Quince Street, in said City of San Diego, as described in Resolution of Intention No. 17168, on file in the office of the City Clerk of said City, have been done, and no protests against such proposed change or modification of grade having been filed with the Clerk of said Council within the time provided by law, NOW THEREFORE,

BE IT RESOLVED, that the Common Council of the City of San Diego, California, hereby orders the change and modification of the grades of said Palm Street and said Columbia Street, between said points, to be made as proposed by and described in said Resolution of Intention, as follows, to-wit:

PALM STREET.

At the intersection of Palm Street with India Street; at the north corner the grade elevation to remain at 100.00 feet; at the east corner the grade elevation to remain at 100.00 feet.

At the intersection of Palm Street with Columbia Street; at the south corner change the grade elevation from 139.00 feet to 130.00 feet; at the west corner change the grade elevation from 138.00 feet to 129.00 feet; at the north corner change the grade elevation from 139.00 feet to 131.00 feet; at the east corner change the grade elevation from 140.00 feet to 132.00 feet.

At the intersection of Palm Street with State Street; at the south corner change the grade elevation from 169.00 feet to 163.00 feet; at the west corner change the grade elevation from 168.00 feet to 162.00 feet; at the north corner change the grade elevation from

169.00 feet to 164.00 feet; at the east corner change the grade elevation from 170.00 feet to 165.00 feet.

At the intersection of Union Street with Palm Street; at the south corner the grade elevation to remain at 195.00 feet; at the west corner the grade elevation to remain at 196.00 feet.

At the intersection of Columbia Street with Olive Street; at the west corner the grade elevation to remain at 135.50 feet; at the north corner the grade elevation to remain at 143.00 feet.

At the intersection of Columbia Street with Palm Street; at the south corner, change the grade elevation from 139.00 feet to 130.00 feet; at the east corner change the grade elevation from 140.00 feet to 132.00 feet; at the north corner change the grade elevation from 139.00 feet to 131.00 feet; at the west corner change the grade elevation from 138.00 feet to 129.00 feet.

At a point on the southwesterly line of Columbia Street distant 150 feet northwesterly from the northwesterly line of Palm Street, change the grade elevation from 144.00 feet to 136.00 feet; at a point on the northeasterly line of Columbia Street at right angles to the last named point, change the grade elevation from 145.50 feet to 137.00 feet.

At the intersection of Columbia Street with Quince Street; at the south corner the grade elevation to remain at 150.00 feet; at the east corner the grade elevation to remain at 152.00 feet.

And the grades of said Palm Street and Columbia Street, between the points hereinbefore mentioned, shall have a uniform ascent and descent, and the center line of said streets shall have an average elevation of the opposite curb grades.

All of said grade elevations to be above the datum line of levels, as fixed by Ordinance No. 3950 of the ordinances of said City.

That The Evening Tribune, a daily newspaper published and circulated, and of general circulation, in the said City of San Diego, be, and it is hereby designated as the newspaper in which this resolution ordering change of grade shall be published for two days, in the manner and by the persons required by law.

That the Clerk of the said City of San Diego be, and he is hereby directed to cause this resolution ordering change of grade to be published by two insertions in said daily newspaper in the manner required by law.

Passed and adopted by the said Common Council of the said City of San Diego, California, this 15th day of July, 1914, by the following vote, to-wit:

AYES --- COUNCILMEN Schmidt, Manney, Adams and Fay.

NOES---NONE.

ABSENT-COUNCILMAN Benbough.

Herbert R. Fay.

President of the Common Council of the City of San Diego, California.

I HEREBY CERTIFY that the above and foregoing Resolution was passed by the Common Council of the said City of San Diego, at the time and by the vote, above stated.

Allen H. Wright,

City Clerk of the City of San Diego, California, and Ex-Officio Clerk of the Common Council of the City of San Diego.

(SEAL)

By W. E. Bartlett Deputy.

I HEREBY CERTIFY that the above and foregoing is a full, true and correct copy of Resolution No. 17776 of the resolutions of the City of San Diego, California, as adopted by the Common Council of the City of San Diego, California, on the 15th dayhof July, 1914.

Allen H. Wright,

City Clerk of the City of San Diego, California.

By Jacques Deputy.

RESOLUTION OF AWARD NO. 17777.

I Street.

RESOLVED, that the Common Council of the City of San Diego, California, having in open session on the 6th day of July, 1914, opened, examined and publicly declared all sealed proposals or bids offered for doing the following work, to-wit:

All the street work described in Resolution of Intention No. 17158, adopted by this Common Council on May 4, 1914, and on file in the office of the City Clerk of said City, for the improvement of I STREET, in said City, from the east line of 26th Street to the west line of 30th Street.

For a description of the work reference is hereby made to said Resolution of Intention No. 17158.

All of said work to be done according to the specifications therefor contained in Ordinance No. 3510 of the ordinances of said City, and according to and as shown upon the plans, drawings and typical cross-sections and specifications contained in Document No. 75187, on file in the office of the City Clerk of said City, and copies of which are on file in the office of the City Engineer of said City; and by reference thereto all said specifications contained in said Ordinance No. 3510 and said plans, drawings and typical cross-sections and specifications contained in said Document No. 75187, are incorporated herein and made a part hereof.

The costs and expenses of said work and improvement are to be assessed upon the district which is more particularly described in said Resolution of Intention No. 17158.

The said Common Council determined that serial bonds to extend over a period of nine years from the second day of January next succeeding their issuance, bearing interest at the rate of seven per cent. per annum, shall be issued to represent assessments of twenty-five dollars or over for the costs of said work and improvement.

For further particulars, reference is hereby made to said Resolution of Intention No. 17158.

Said Common Council hereby rejects all of said proposals or bids, except the next herein mentioned, and hereby awards the contract for said work to the lowest, regular, responsible bidder, to-wit: To M. D. Goodbody, at the prices specified in his bid for said work, on file in the office of the Clerk of said City of San Diego, to-wit: Excavation, per cubic yard, 32-1/2 cents; embankment, per cubic yard, 2 cents; 1-24 inch culvert, \$342.00; 1-6 inch culvert, \$27.00; 1-30 inch culvert, \$535.00.

The Clerk of said City of San Diego is hereby directed to post a notice of this award conspicuously for five days on or near the chamber door of the said Common Council, and also to cause said notice to be published for two days in The Evening Tribune, a daily newspaper published and circulated and of general circulation, in said City of San Diego, and hereby designated for that purpose.

Passed and adopted by the said Common Council of the said City of San Diego, California, this 15th day of July, 1914, by the following vote, to-wit:

AYES --- COUNCILMEN Schmidt, Manney, Adams and Fay.

والإنجاب والمناف والمناف

NOES---NONE.

ABSENT-COUNCILMAN Benbough.

Herbert R. Fay,

President of the Common Council of the City of San Diego, California.

The foregoing Resolution of Award was thereupon approved by the said Common Council

of the said City of San Diego, California, this 15th day of July, 1914, by the following vote, to-wit:

AYES --- COUNCILMEN Schmidt, Manney, Adams and Fay.

NOES---NONE.

ABSENT-COUNCILMAN Benbough.

being a three-fourths vote of said Common Council.

Herbert R. Fay,

President of the Common Council of the City of San Diego, California.

I HEREBY CERTIFY that the above and foregoing is a full, true and correct copy of Resolution No. 17777 of the resolutions of the City of San Diego, California, as adopted by the Common Council of said City on the 15th day of July, 1914.

Allen H. Wright,

City Clerk of the City of San Diego, California.

By Jacques Deputy

RESOLUTION NO. 17778.

ESTABLISHING RATES OF DOCKAGE, PILOTAGE, TOLLS, WHARFAGE AND WATER AT THE MUNICIPAL PIER, FOOT OF BROADWAY, SAN DIEGO, CALIFORNIA.

BE IT RESOLVED by the Common Council of the City of San Diego, California, as follows:
That the following rates of Dockage, Pilotage, Tolls, Wharfage and Water at the municipal pier, foot of Broadway, San Diego, California, be and they are hereby established and fixed as follows:-

DOCKAGE

For the first two hundred (200) tons or less one (1) cent per ton--net tonnage. For each additional ton above two hundred (200) 3/8 of one (1) cent per ton (net tonnage) per day of twanty-four hours (24) or fraction thereof.

PILOTAGE

One Dollar (\$1.00) per foot draught, and one (1) cent per ton registered tonnage. Ships calling for water, fuel, supplies or orders pay pilotage only one way.

The use of a pilot is optional with "American Coastwise Shipping", but is compulsory with other shipping, provided a pilot offers himself.

TOLLS

Tolls on cargo discharged from or loaded on ships docked at the Municipal Pier, to or from lines or cars, to or from ships' tackles, 1/2 wharfage, rate per ton as allowed by the State Railroad Commission for the Port of San Diego.

WATER

Twenty-five (25) cents for the first thousand gallons or less, ten (10) cents for each additional thousand gallons, or fraction thereof.

CONDITIONS.

These rates are subject to change without notice, at the option of the Common Council, of the City of San Diego, California.

Passed and adopted by the said Common Council of the said City of San Diego, California, this 15th day of July, 1914, by the following vote, to-wit:

AYES --- COUNCILMEN Schmidt, Manney, Adams and Fay.

NOES---NONE.

ABSENT-COUNCILMAN Benbough.

Herbert R. Fay,

President of the Common Council of the City of San Diego, California.

I HEREBY CERTIFY that the above and foregoing Resolution was passed by the Common Council of the said City of San Diego, at the time and by the vote, above stated.

Allen H. Wright,

City Clerk of the City of San Diego, California, and Ex-Officio Clerk of the Common Council of the City of San Diego.

(SEAL)

By W. E. Bartlett Deputy.

I HEREBY CERTIFY that the above and foregoing is a full, true and correct copy of Resolution No. 17778 of the resolutions of the City of San Diego, California, as adopted by the Common Council of said City on the 15th day of July, 1914.

Allen H. Wright,

City Clerk of the City of San Diego, California.

By Jacques Deputy.

RESOLUTION NO. 17779.

The appeal of Gertrude L. Over from the acts and determinations of the Street Superintendent in issuing his assessment, warrant diagram for the improvement of State Street,
in the City of San Diego, California, from the north line of B Street to the south line of
Kalmia Street, under Resolution of Intention No. 15685, coming on regularly for hearing at
this time, and it appearing that due notice of said hearing has been published, the same
was taken up for consideration. After hearing the appeal it appearing that the assessments
levied under Assessment Numbers 89, 90, 91, 92 and 93 in said warrant, assessment and diagram are each erroneous and incorrect, NOW THEREFORE,

BE IT RESOLVED By the Common Council of the City of San Diego, as follows:

That said appeal be, and the same is hereby sustained, and that the said assessments made under said assessment numbers be, and the same are hereby altered, amended and corrected as follows: The assessment under Assessment No. 89 shall be \$108.15 instead of \$126.03; under Assessment No. 90, the assessment shall be \$180.65 instead of \$162.77; under Assessment No. 91, the assessment shall be \$86.32 instead of \$75.61; under assessment No. 92, the assessment shall be \$57.54 instead of \$50.40; and under Assessment No. 93, the assessment shall be \$71.43 instead of \$89.28, and as corrected the same shall be and stand as the assessment, warrant and diagram for the said improvement.

RESOLUTION NO. 17780.

WHEREAS, there is now pending in the Congress of the United States a bill, being House Bill No. 5139 and otherwise known as the "Hamill Bill", by which measure provision is made for retiring aged and infirm civil service employees of the government, and

WHEREAS, this city has been placed on record as favoring the sentiment involved in the aforementioned bill by the adoption of measures which provide for the establishment of pension funds for the employees of the Fire and Police Departments, and

WHEREAS, the tendency of the day is to provide for aged and infirm employees, after certain periods of employment, both among municipal and state governments, as well as in large business corporations, NOW BE IT

RESOLVED, that this Common Council of the City of San Diego, California, do and it does hereby endorse said Hamill Bill and request that favorable action be taken thereon in Congress, and be it further

RESOLVED, That the City Clerk be and he is hereby directed to forward copies of this Resolution to the Secretary of the United States Senate and the Clerk of the House of Representatives.

I HEREBY CERTIFY that the above and foregoing are full, true and correct copies of

Resolutions Nos. 17779 and 17780 of the resolutions of the City of San Diego, California, as adopted by the Common Council of said City on the 15th day of July, 1914.

Allen H. Wright,

City Clerk of the City of San Diego, California.

y Talacques Deputs

RESOLUTION ON INTENTION NOW 17781.

Ida Street.

RESOLVED, that it is the intention of the Common Council of the City of San Diego, California, to order the following street work to be done in said City, to-wit:

The grading, to the official grade there of, of IDA STREET, in said City, for the entire width of said street, from property line to property line, from the south line of Grape Street to a point 31 feet south from the north line of Cedar Street, including the entire width and length of the intersections of said Ida Street with all cross streets, between said points, (excepting those portions of the said Ida Street and the intersection of said Ida Street with Cedar Street, particularly described as follows, to-wit: Commencing at a point on the east line of Ida Street distant 179.4 feet north from the north line of Cedar Street; running thence southerly along the easterly line of Ida Street a distance of 179.4 feet to the north line of Cedar Street; thence southerly along the easterly line of said Ida Street produced southerly a distance of 31 feet; thence at right angles westerly a distance of 10 feet; thence at right angles northerly a distance of 4 feet; thence northeasterly to a point on the north line of Cedar Street produced west distant 4 feet west from the east line of Ida Street; thence northerly on a line parallel to and distant 4 feet west from the east line of Ida Street a distance of 179.4 feet; thence at right angles easterly a distance of 4 feet to the place of beginning; and also, commencing at a point on the west line of Ida Street distant 279.4 feet north from the north line of Cedar Street; running thence southwesterly and southerly along the west line of Ida Street to the north line of Cedar Street; thence southerly along the west line of Ida Street produced southerly, a distance of 31 feet; thence at right angles easterly to a point which is 31 feet south from the north line of Cedar Street and 30 feet west from the east line of Ida Street; thence at right angles north a distance of 6 feet; thence northwesterly to a point on the north line of Cedar Street produced easterly, distant 16 feet east from the west line of Ida Street; thence northerly a distance of 279.4 feet to the place of beginning); according to the specifications therefor contained in Ordinance No. 3510 of the ordinances of said City, and as shown upon and according to the plans, drawings and typical cross-sections contained in Document No. 75542, on file in the office of the City Clerk of said City, and copies of which are on file in the office of the City Engineer of said City.

Also, as a part of said work, the construction of a concrete retaining wall along the northerly side of the bridge al ready constructed in the intersection of said Ida Street with Cedar Street, said wall commencing at a point in said intersection which is 10 feet west from the east line of Ida Street and 31 feet south from the north line of Cedar Street; running thence westerly a distance of 20 feet; thence at right angles northerly a distance of 6 feet; thence northwesterly along the line of the said grading a distance of 6 feet; all as shown upon and according to the plans, drawings and typical cross-sections and specifications contained in said Document No. 75542.

Also, as a part of said work, the construction in the said Ida Street of the following culverts and catch-basins, to-wit:

The construction of one twelve-inch double-strength cement pipe culvert, 12 feet in length, together with its accessories, along the east gutter line of the said Ida Street, running from the north line of Cedar Street southerly a distance of 12 feet to connect with the culvert already constructed in the intersect ion of said Ida Street with Cedar Street;

Also, the construction of one cement concrete catch-basin, No. 1, in the intersection of said Ida Street with Cedar Street, at a point which is 39 feet west from the east line of Ida Street and 14 feet south from the north line of Cedar Street, connecting with the vertical pipe in the culvert already constructed in said intersection;

Also, the construction of one fourteen-inch cement pipe culvert, 128 feet in length, together with its accessories, across the said Ida Street, said culvert to be located 127 feet south from the south line of Elm Street on the east side of said Ida Street, and 175 feet south from the south line of said Elm Street on the west side of said Ida Street;

Also, the construction of one cement concrete catch-basin, No. 2, in the gutter on the west side of said Ida Street, at a point 150 feet south from the south line of Elm Street; and also the construction of one ten-inch cement pipe culvert leading from said catch-basin into said fourteen-inch culvert; and

Also, the construction of one cement concrete catch-basin, No. 3, in the gutter on the east side of said Ida Street, at a point 150 feet south from the south line of Elm Street, and also the construction of one ten-inch cement pipe culvert leading from said catch-basin into said fourteen-inch culvert;

All of said culverts and catch-basins to be constructed as shown upon and according to the plans, drawings and typical cross-sections and specifications therefor contained in said Document No. 75542.

All of said plans, drawings and typical cross-sections and specifications contained in said Document No. 75542 are hereby approved and adopted as the plans, drawings and typical cross-sections and specifications to be followed, in connection with the specifications contained in said Ordinance No. 3510, in said grading of, and said work upon, said Ida Street, between said points; and-by-reference-thereto-all-said-work-upon,-said-Ida-Street, between-said-peints;-and by reference thereto all said plans, drawings and typical cross-sections and specifications contained in said Document No. 75542, and said specifications contained in said Ordinance No. 3510, are incorporated herein and made a part hereof.

The said Common Council hereby determines that serial bonds bearing interest at the rate of seven per cent. per annum shall be issued to represent assessments of twenty-five dollars or over for the cost of said work or improvement. Said serial bonds shall extend over a period of nine years from the second day of January next succeeding their issuance, and an even annual proportion of the principal sum thereof shall be payable by coupon, on the second day of January, every year after their date, until the whole is paid, and the interest shall be payable semi-annually, by coupon, on the second days of January and July, respectively, of each year, at the rate of seven per cent. per annum on all sums unpaid, until the whole of said principal and interest are paid. Said bonds shall be issued in accordance with the provisions of an Act of the Legislature of the State of California, entitled, "An Act to Procide a System of Street Improvement Bonds to Represent Certain Assessments for the Cost of Street Work and Improvement Within Municipalities, and also for the Payment of such Bonds," approved February 27th, 1893, and of all acts supplementary thereto, or amendatory thereof. And said Common Council hereby determines that said serial bonds shall be issued to represent the expenses of said work or improvement.

That the contemplated work of improvement, hereinbefore mentioned, is in the opinion of said Common Council of more than local and ordinary public benefit, and the expense of said work and improvement is made chargeable upon the district hereinafter described, and said Common Council does hereby declare said district to be the district benefited by said work and improvement, and to be assessed to pay the costs and expenses thereof. Said district is described as follows, to-wit: All that real property in the said City of San Diego, included within the following exterior boundry lines, to-wit:

Beginning at a point on the south line of Grape Street distant 130 feet east from

the east line of Ida Street; thence south on a line parallel to and distant 130 feet east from the east line of Ida Street to an intersection with the north line of M. Santee's Subdivision; thence east along the north line of M. Santee's Subdivision to the northeast corner of lot 6, block 1, M. Santee's Subdivision; thence south along the east line of said lot 6 and south along the east line of lots 7, 8, 9, 10, 11 and 12, said block 1 to an intersection with the north line of Cedar Street; thence southwesterly to an intersection of the south line of Cedar Street with the east line of Ida Street; thence west along the south line of Cedar Street to a point distant 100 feet west from the west line of Ida Street; thence north on a line parallel to and distant 100 feet west from the west line of Ida Street to an intersection with the north line of M. Santee's Subdivision; thence east along the north line of said M. Santee's Subdivision to a point distant 120 feet west from the west line of Ida Street produced south; thence north on a line parallel to and distant 120 feet west from the west line of Ida Street produced south and the west line of Ida Street to an intersection with the south line of Grape Street; thence east along the south line of Grape Street to the point or place of beginning; excepting therefrom all public streets, roads, alleys, avenues and highways.

A plat of which said district, indicating by a boundary line the extent of the territory included in said assessment district, approved by this Common Council, is on file in the office of the City Engineer of said City; reference to which is hereby made.

That the Evening Tribune, a daily newspaper published and circulated, and of general circulation, in the said City of San Diego be, and it is hereby designated as the newspaper in which this Resolution of Intention shall be published by two insertions, and the notice of the passage thereof shall be published by two insertions, in the manner and by the persons required by law.

That the Clerk of the said City of San Diego be, and he is hereby directed to post this Resolution conspicuously for two days on or near the chamber door of the said Common Council, and to cause the same to be published by two insertions in said daily newspaper in the manner required by law.

That the Street Superintendent of the said City of San Diego shall, after the passage of this Resolution of Intention, cause to be conspicuously posted along all streets and parts of streets and other public places and rights of way where the work and improvement herein-before described is to be done and made, notices of the passage of this Resolution, in the manner and in the form required by law, and shall also cause a notice similar in substance to be published by two insertions in said daily newspaper, in the manner required by law, and thereupon said Superintendent of Streets shall cause to be filed in the office of the City Clerk of said City, affidavits showing the posting and publication of the said notices of street work.

That the City Clerk of said City be, and he is hereby directed, immediately upon the passage of this Resolution of Intention, to mail, with postage thereon prepaid, to each property owner whose property is to be assessed to pay the costs and expenses of said improvement, a postal card containing notice of the passage of this Resolution, designating the location and limits of the improvement provided for herein, and referring to this resolution for particulars, and stating that property belonging to such owner is to be assessed for said improvement, all in the manner, substance and form as prescribed by law; and thereupon said Clerk shall cause to be filed affidavits in proof of such mailing.

Passed and adopted by the said Common Council of the said City of San Diego, California, this 20th day of July, 1914, by the following vote, to-wit:

AYES---COUNCILMEN Schmidt, Manney, Adams and Fay.

NOES---NONE.

ABSENT-C(UNCILMAN Benbough.

Herbert R. Fay,

President of the Common Council of the City of San Diego, California.

I HEREBY CERTIFY that the above and foregoing Resolution of Intention was passed by the Common Council of the said City of San Diego, at the time and by the vote above stated.

Allen H. Wright,

City Clerk of the City of San Diego, California, and Ex-Officio Clerk of the Common Council of the City of San Diego.

(SEAL)

By W. E. Bartlett Deputy.

I HEREBY CERTIFY that the above and foregoing is a full, true and correct copy of Resolution No. 17781 of the resolutions of the City of San Diego, California, as adopted by the Common Council of said City on the 20th day of July, 1914.

Allen H. Wright,

City Clerk of the City of San Diego, California.

Deputy.

By Macques

29th Street.

RESOLUTION OF AWARD NO. 17782.

RESOLVED, that the Common Council of the City of San Diego, California, having in open session on the 6th day of July, 1914, opened, examined and publicly declared all sealed proposals or bids offered for doing the following work, to-wit:

All the street work described in Resolution of Intention No. 17159, adopted by the Common Council on May 4, 1914, and on file in the office of the City clerk of said City, for the improvement of 29TH STREET, in said City, from the south line of M Street to the north line of Woolman Avenue.

For a description of the work reference is hereby made to said Resolution of Intention No. 17159.

All of said street work to be done according to the specifications therefor contained in Ordinance No. 3510 of the ordinances of said City, and as shown upon the plans and drawings contained in Document No. 75665, on file in the office of the City Clerk of said City, and copies of which are on file in the office of the City Engineer of said City; and by reference thereto all said specifications contained in said Ordinance No. 3510 and said plans and drawings contained in said Document No. 75665, are incorporated herein and made a part hereof.

The costs and expenses of said work and improvement are to be assessed upon the district which is more particularly described in said Resolution of Intention No. 17159.

The said Common council determined that serial bonds to extend over a period of nine years from the second day of January next succeeding their issuance, bearing interest at the rate of seven per cent. per annum, shall be issued to represent assessments of twenty-five dollars or over for the costs of said work or improvement.

For further particulars, reference is hereby made to said Resolution of Intention No. 17159.

Said Common council hereby rejects all of said proposals or bids, except the next herein mentioned, and hereby awards the contract for said work to the lowest, regular, responsible bidder, to-wit: To M. D. Goodbody, at the prices specified in his bid for said work, on file in the office of the Clerk of said City of San Diego, to-wit: Excavation, per cubic yard, 38-1/2 cents; Embankment, per cubic yard, 1 cent. The Clerk of said City of San Diego is hereby directed to post a notice of this award conspicuously for five days on or near the chamber door of the said Common Council, and also to cause said notice to be published for two days in The Evening Tribune, a daily newspaper published and circulated and

of general circulation, in said City of San Diego, and hereby designated for that purpose.

Passed and adopted by the said Common Council of the said City of San Diego, California, this 20th day of July, 1914, by the following vote, to-wit:

AYES --- COUNCILMEN Schmidt, Manney, Adams and Fay.

NOES---NONE.

ABSENT-COUNCILMAN Benbough.

Herbert R. Fay,

President of the Common Council of the City of San Diego, California.

The foregoing Resolution of Award was thereupon approved by the said Common Council of the said City of San Diego, California, this 20th day of July, 1914, by the following vote, to-wit:

AYES --- COUNCILMEN Schmidt, Manney, Adams and Fay.

NOES---NONE.

ABSENT-COUNCILMAN Benbough.

being a three-fourths vote of said Common Council.

Herbert R. Fay,

President of the Common Council of the City of San Diego, California.

I HEREBY CERTIFY that the above and foregoing is a full, true and correct copy of Resolution No. 17782 of the resolutions of the City of San Diego, California, as adopted by the Common Council of said City on the 20th day of July, 1914.

Allen H. Wright,

City Clerk of the City of San Diego, California.

By Tagues Dept

RESOLUTION NO. 17783.

DIRECTING CITY CLERK TO RE-ADVERTISE FOR SEALED PROPOSALS OR BIDS ON TWENTY-EIGHTH STREET, IN THE CITY OF SAN DIEGO, CALIFORNIA.

WHEREAS, the Common Council of the City of San Diego, California, did, in open session on 1st day of June, 1914, open, examine and publicly declare all sealed proposals or bids offered for doing the work ordered in Resolution No. 17280, adopted by said Common Council on May 18, 1914, wherein and whereby said Common Council did order work and improvement to be done and made upon TWENTY-EIGHTH STREET, in said City, between the south line of University Avenue produced westerly, and the north line of Balboa Park, which resolution is by reference thereto incorporated herein; and,

WHEREAS, this Common Council deems it for the public good to reject all proposals or bids offered for doing said work, NOW, THEREFORE,

BE IT RESCLVED By the Common Council of the City of San Diego, as follows:

That the City Clerk of said City be, and he is hereby authorized and directed to readvertise notice calling for sealed proposals or bids for the doing of the work described in said Resolution No. 17280, ordering the said work, as in the first instance. That said re-advertising shall be done and made in strict conformity to the orders and directions contained in said Resolution No. 17280, and for the time and in the manner and in the newspaper in said Resolution No. 17280 particularly designated and ordered.

Passed and adopted by the said Common Council of the said City of San Diego, California, this 20th day of July, 1914, by the following vote, to-wit:

AYES---COUNCILMEN Schmidt, Manney, Adams and Fay.

NOES---NONE.

ABSENT-COUNCILMAN Benbough.

Herbert R. Fay,

President of the Common Council of the City of San Diego, California.

I HEREBY CERTIFY that the above and foregoing Resolution was passed by the Common Council of the said City of San Diego, at the time and by the vote, above stated.

Allen H. Wright,

City Clerk of the City of San Diego, California, and Ex-Officio Clerk of the Common Council of the City of San Diego.

(SEAL)

By W. E. Bartlett Deputy.

I HEREBY CERTIFY that the above and foregoing is a full, true and correct copy of Resplution No. 17783 of the resolutions of the City of San Diego, California, as adopted by the Common Council of said City on the 20th day of July, 1914.

Allen H. Wright,

City Clerk of the City of San Diego, California.

y Yacques Deputy

RESOLUTION NO. 17784.

BE IT RESOLVED by the Common Council of the City of San Diego, as follows:

That the Auditor, be, and he is hereby authorized and directed to issue the following licenses, subject to the regulations of the Police Department and subject to revocation at any time for cause, to-wit:

George Rose, Peddle Fruit & Vegetables.

L. Slivick, " "

La Jolla Theatre, Moving Picture, 200 seats, on Girard St., La Jolla.

Mrs. Anna Cook, Runner, 1435 K Street.

RESOLUTION NO. 17785.

BE IT RESOLVED by the Common council of the City of San Diego, as follows:

That the Department of Water, be, and it is hereby authorized and directed to make the following extensions of mains, to-wit:

2" main in E Street, from 318 feet E of E line of 27th Street, to Lot 15 Block 1 Karrle Addition. Approximately 100 feet.

RESOLUTION NO. 17786.

BE IT RESCLVED by the Common Council of the City of San Diego, as follows:

That H. C. Shaffer, Pastor of the United Brethmen Church, be and he is hereby granted permission to remove two pepper trees from in front of said church on the Corner of Third and Robinson Street, with the understanding that a palm tree will be planted in the place of the trees removed.

RESOLUTION NO. 17787.

BE IT RESOLVED by the Common Council of the City of San Diego, as follows:

That M. D. Goodbody, contractor for the removal of 222 Cubic Yards of Earth from Ash Street, east of Sixth Street and 111 Cubic Yards of Earth from Beech Street, east of Sixth Street, be, and he is hereby granted an extension of ten (10) days time in which to complete his contract with said City; and the Street Superintendent is hereby authorized and directed to make such extension upon the contract for the doing of said work.

RESOLUTION NO. 17788...

BE IT RESCLVED by the Common Council of the City of San Diego, as follows:

That the resignations of Julius Wangenheim, J. M. Anderson and C. L. Williams, as Harbor Advisory Commissioners, be, and they are hereby accepted.

RESOLUTION NO. 17789.

BE IT RESOLVED by the Common Council of the City of San Diego, as follows:

That the Tinker Musical Comedy Co. be, and it is hereby granted permission to hold a daily parade on the streets of San Diego beginning July 20th and ending July 25th, the parade to consist of six (6) musicians and to be subject to the regulations of the Police Department.

RESOLUTION NO. 17790.

BE IT RESQLVED by the Common Council of the City of San Diego, as follows:

That the Young Republican's Chub be and it is hereby granted permission to hang a canvas banner a distance of forty feet above the level of the street, across Broadway, near First Street in the said City of San Diego, to-wit: From the fourth floor of the Central Mortgage Building to the fourth floor of the Spreckels Building in said City, subject to revocation at any time by the Common Council.

RESOLUTION NO. 17791.

BE IT RESCLVED by the Common Council of the City of San Diego, as follows:

That the Engineer be, and he is hereby directed to furnish elevations to establish the grades of the following named streets, to-wit: Delaware, New York, Rhode Island, Kneal and New Hampshire Street; and Massachusetts Street from its Northern extremity to the south line of Kneale Street.

RESOLUTION NO. 17792.

BE IT RESOLVED by the Common Council of the City of San Diego, as follows:

That the Board of Education, be, and it is hereby granted permission to construct a stairway on the west side of the new Emerson School building on 36th Street to extend beyond the property line as shown on drawing attached to petition, being Document No. 78700, same to be removed by the Board of Education when said 36th Street is graded.

RESOLUTION NO. 17793.

BE IT RESOLVED by the Common Council of the City of San Diego, as follows:

That the permits which were issued to W. J. Hogan, Andrea Bossile and A. Jessup to carry concealed a deadly weapon, be and they are hereby revoked, same having expired and no application for renewal having been received, as recommended in Document No. 79138.

RESOLUTION NO. 17794.

BE IT RESOLVED by the Common Council of the City of San Diego, as follows:

That the Commissions now being held by Roby Jones and Chas. Knowles as Special

Patrolmen, be and they are hereby revoked as recommended in Document No. 79137.

RESOLUTION NO. 17795.

BE IT RESOLVED, By the Common Council of the City of San Diego, as follows:

That Ed Fletcher and J. A. Murray and the Cuyamaca Water Company be and they are hereby invited and requested to immediately furnish to this Common Council and file with the City Clerk the following propositions:

First: A proposition for the sale to the City of San Diego of the holdings of said parties of all properties owned by them and used in connection with and as a part of what

78

is commonly known as the Cuyamaca Water Company.

Second: A proposition covering the leasing to the City of San Diego of all the properties mentioned in Proposition First.

RESOLUTION NO. 17796.

BE IT RESCLVED, By the Common Council of the City of San Diego, as follows:

That H. A. Whitney, Hydraulic Engineer of the Department of Water of the City of
San Diego, be and he is hereby authorized and directed to immediately make an investigation
of the water supply of the San Diego River and its tributaries and to report to this Common
Council, at his earliest convenience, the result of his investigations.

RESOLUTION NO. 17797.

BE IT RESCLVED by the Common Council of the City of San Diego as follows:

That F. B. Thompson be and he is hereby appointed Fourth Deputy City Treasurer, in
the City Treasurer's Office, in and for the City of San Diego, State of California.

RESOLUTION NO. 17798.

BE IT RESCLVED by the Common Council of the City of San Diego, as follows:

That the San Diego Consolidated Gas & Electric Company be, and the same hereby is, authorized and permitted to set poles and string electric wires along the east side of Mission Valley road where said road runs north and south at the foot of Mission grade.

RESOLUTION NO. 17799.

BE IT RESOLVED by the Common Council of the City of San Diego, as follows:

That the Honorable O. M. Schmidt, Superintendent of the Department of Finance, Ways and Means, be and he is hereby authorized and directed to advertise for bids for furnishing the equipment and installation necessary for the lifting of water from the Mission Valley Wells to a reservoir located on Lot 7, Pueblo Lot 1110, City of San Diego, California, all as shown on specifications now filed in the office of the City, Clerk and marked Document No. 79120.

And that said proposal for bids shall contain the requirement that the bids be filed with the City Clerk and opened by the Common council.

RESOLUTION NO. 17800.

BE IT RESOLVED by the Common Council of the City of San Diego, as follows:

That Hon. O. M. Schmidt, Superintendent of the Department of Finance, Ways and Means be and he hereby is authorized and directed to advertise for bids for the construction and installation of a certain concrete settling reservoir, to be placed in Mission Valley, to be used in connection with the Department of Water of the City of San Diego, all as shown upon certain plans and specifications filed in the office of the City Clerk and marked Document No. 79147.

Said invitation for bids to contain the statement that the bids shall be filed with the City Clerk and opened by the Common Council.

RESOLUTION NO 17801.

BE IT RESOLVED, By the Common Council of the City of San Diego, as follows:

That permission be and hereby is granted Andrew Sampson, William J. Hambley, A. F. Thompson, C. A. G. Kench, S. F. Nelly, Frank D. Walsh and George H. Lambert to remove certain Eucalyptus trees from Idaho Street, between Polk Avenue and Lincoln Avenue in the City of San Diego, and to replace said trees with ornamental shade trees of the kind to be chosen

by said above named persons, said work to be done and selection to be made under the supervision and direction of the Superintendent of Streets and Tree Warden of the City of San Diego.

RESOLUTION NO. 17802.

BE IT RESCLVED, By the Common Council of the City of San Diego, as follows:

That permission be and hereby is granted J. B. Johns, Laura M. Johns, M. E. Kneebone,
L. W. Hayler, John McAuen, P. Walsh, F. E. Wisecup, R. A. Hagen, T. D. Vickery, Eliza Ayres,
E. J. Crabtree, I. L. Appleton, H. R. Lehmpuhl, G. H. Garner, C. S. Stephens and Robert

Eadie to plant Blackwood Acacia trees in the parking in blocks 1, 2 and 3 of University

Place, along Herbert Street, Essex Street and Robinson Avenue, in the City of San Diego.

Said trees are to be not less than four feet high, and planted twenty-five feet apart; said work to be done under the supervision and direction of the Superintendent of Streets and the Tree Warden of the City of San Diego.

RESOLUTION NO. 17803.

BE IT RESOLVED, By the Common Council of the City of San Diego, as follows:

That permiss ion be and hereby is granted Mrs. J. D. Macpherson, Mrs. Charles Herzer,

Mrs. W. A. MacRae, Mrs. Carrie W. Perkins, Emma Schieder, F. W. Van Horne, Mrs. Elma E.

Rhodimer and Alice M. Watson to plant Black Acacia trees in the parking on Georgia Street,

between Monroe Avenue and Adams Avenue, in the City of San Diego, said planting to be done

under the supervision and direction of the Superintendent of Streets and the Tree Warden of
the City of San Diego.

RESOLUTION NO. 17804.

BE IT RESOLVED, By the Common Council of the City of San Diego, as follows:

That permission be, and hereby is granted W. S. Wheeler, E. B. McIntire, G. W.

Richert, H. K. Pollock, B. E. Parker, L. E. Hill, H. Neale, W. W. Widdefield, Jr., and David Vincent to plant Black Acacia Trees in the parking on Seventh Street, between University Avenue and Pennsylvania Avenue, in the City of San Diego, said planting to be done under the supervision and direction of the Superintendent of Streets and the Tree Warden of the said City of San Diego.

I HEREBY CERTIFY that the above and foregoing are full, true and correct copies of Resolutions Nos. 17784, 17785, 17786, 17787, 17788, 17789, 17790, 17791, 17792, 17793, 17794 17795, 17796, 17797, 17798, 17799, 17800, 17801, 17802, 17803 and 17804 of the resolutions of the City of San Diego, California, as adopted by the Common Council of said City on the 20th day of July, 1914.

Allen H. Wright,

City Clerk of the City of San Diego, California.

By Macques Deputy.

RESCLUTION ORDERING WORK NO. 17805.

Bermuda Avenue.

RESCLVED By the Common Council of the City of San Diego, California, that the public interest and convenience require the work hereinafter described to be done, and therefore the said Common Council hereby orders the following street work to be done, to-wit:

All the street work described in Resolution of Intention No. 17275, adopted by this Common Council on May 18, 1914, and on file in the office of the City Clerk of said City, for the improvement of BERMUDA AVENUE, in said City, from the northwest line of Santa Barbara Street to the southeast line of De Foe Street.

For a description of the work reference is hereby made to said Resolution of Intention No. 17275.

All of said street work to be done as shown upon and according to the plans, drawings and typical cross-sections and specifications therefor contained in Document No. 75186, on file in the office of the City Clerk of said City, and copies of which are on file in the office of the City Engineer of said City; and by reference thereto all said plans, drawings and typical cross-sections and specifications contained in said Document No. 75186 are incorporated herein and made a part hereof.

The costs and expenses of said work and improvement are to be assessed upon the district which is more particularly described in said Resolution of Intention No. 17275.

The said Common Council determined that serial bonds to extend over a period of nine years from the second day of January next succeeding their issuance, bearing interest at the rate of seven per cent. per annum, shall be issued to represent assessments of twenty-five dollars or over for the costs of said work or improvement.

For further particulars, reference is hereby made to said Resolution of Intention No. 17275.

The EVENING TRIBUNE, a daily newspaper published and circulated and of general circulation in said City of San Diego; is hereby designated as the newspaper in which this Resolution Ordering Work, and the notice of said work inviting sealed proposals for doing the same, shall be published, in the manner and form, and by the persons required by law.

The Clerk of the said City of San Diego is hereby directed to post conspicuously for five days, on or near the chamber door of the said Common Council, in the manner and form required by law, a notice with specifications inviting sealed proposals or bids for doing said work; and said Clerk is hereby directed to publish, for two days in said newspaper in the manner and form required by law, a notice of said work, inviting sealed proposals or bids for doing the said work, and referring to the specifications posted or on file. Said notice shall require either a certified check or bond, as prescribed by law, for an amount not less than ten per cent. Of the aggregate of the proposal.

Said Clerk of the said city of San Diego is also directed to publish for two days in said newspaper, in the manner required by law, this resolution ordering work.

Passed and adopted by the Common Council of the said City of San Diego, California, this 22nd day of July, 1914, by the following vote, to-wit:

AYES -- COUNCILMEN Schmidt, Manney, Benbough and Fay.

NOES -- NONE.

ABSENT---COUNCILMAN Adams.

Herbert R. Fay,

President of the Common Council of the City of San Diego, California.

I HEREBY CERTIFY that the above and foregoing Resolution Ordering Work was passed by the Common Council of the said City of San Diego, at the time and by the vote, above stated.

Allen H. Wright,

City Clerk of the City of San Diego, California, and Ex-Officio Clerk of the Common Council of the said City of San Diego.

(SEAL)

By W. E. Bartlett Deputy

I HEREBY CERTIFY that the above and foregoing is a full, true and correct copy of Resolution No. 17805 of the resolutions of the City of San Diego, California, as adopted by the Common Council of said City on the 22nd day of July, 1914.

Allen H. Wright,

City Clerk of the City of San Diego, California.

By Jacques

Deput y.

RESOLUTION ORDERING WORK NO. 17806,

Golden Gate Drive.

RESOLVED, by the Common Council of the City of San Diego, California, that the public interest and convenience of said City require the work hereinafter described to be done, and the time prescribed during which objections to said work and improvement might be made having expired, and no objection thereto having been made, and said Common Council hereby finding that no assessment is necessary therefor:

NOW, THEREFORE, the said Common Council hereby Orders the following work to be done in said city, to-wit:

The closing up of those portions of GOLDEN GATE DRIVE, in the City of San Diego, California, formerly known and designated as Garfield Avenue on that certain map of University Heights numbered 558 and filed in the office of the County Recorder on the 6th day of August, 1888, particularly described as follows, to-wit:

lst. Beginning on the west line of Delaware Street at a point 173.19 feet north of the southeast corner of block 30, University Heights; thence running south 73° 36' west, 145.83 feet to a point, said point being 132.05 feet north of the southwest corner of lot 5, of said block 30; thence south 34 feet, more or less, to the intersection of the southerly line of Golden Gate Drive, formerly known as Garfield Avenue; thence northeasterly along the southerly line of Golden Gate Drive, formerly Garfield Avenue, to the intersection of the west line of Delaware Street; thence north along the west line of Delaware Street 15.19 feet to the place of beginning;

2nd. Beginning at the northwest corner of block 30, University Heights; thence running in an easterly direction along the southerly line of Golden Gate Drive, formerly known as Garfield Avenue, to the northeast corner of lot 1, block 30; thence north along the prolonged west line of the alley in block 30, prolonged northerly, to a point, said point being 126 feet north of the southeast corner of lot 4, of said block 30; thence south 73° 36' west, 134.62 feet to a point; thence curving to the right with a radius of 100 feet, through an angle of 6° 27', a distance of 11.25 feet, said point being 85.58 feet north of the southwest corner of said block 30; thence south 0.58 feet to the place of beginning;

3rd. Beginning at the northeast corner of block 31, University Heights; thence north 70° 52' west, 115 feet to a point; thence curving to the right with a radius of 100 feet, through an angle of 20° 49' for a distance of 36.31 feet to a point, said point being 155.43 feet north of the southwest corner of lot 9, said block 31; thence south 4.70 feet, more or less, to the northwest corner of lot 13; of said block 31; thence scutheasterly along the southerly line of said Golden Gate Drive, formerly known as Garfield Avenue, to the place of beginning;

4th. Beginning at the northwest corner of block 31, and running thence southeasterly along the southerly line of Golden Gate Drive, formerly known as Garfield Avenue, to the intersection of the west line of the alley in said block 31, University Heights; thence north along the prolonged west line of said alley prolonged north to a point which is 176.63 feet north of the southeast corner of lot 8, of said block 31; thence north 40° 54' west, 82.66 feet to a point; thence curving to the left with a radius of 100 feet, through an angle of 47° 30' and a distance of 82.90 feet to a point; thence north 88° 24' west tangent to the last described curve, 12.86 feet to the intersection with the prolonged east line of Rhode Island Street prolonged northerly; thence south 14.03 feet to the place of beginning.

5th. Beginning on the west line of Delaware Street prolonged north at a point 214.89 feet north of the southeast corner of block 30, University Heights; thence south 73° 36' west, 313.15 feet to a point; thence curving to the right with a radius of 60 feet, through an angle of 35° 32' and a distance of 37.21 feet to a point; thence north 70° 52' west tangent to the last described curve, 146.60 feet to a point; thence curving to the right with a

radius of 60 feet, through an angle of 29° 59' for a distance of 31.40 feet to a point; thence north 40° 54' west, tangent to the last described curve, 95.83 feet to a point; thence curving to the left with a radius of 140 feet, through an angle of 47° 30° and a distance of 116.06 feet to a point; thence north 88°24' west tangent to the last described curve, 229.56 feet to a point; thence curving to the right with a radius of 60 feet through an angle of 11° and a distance of 11.52 feet to a point; thence north 77° 24' west tangent to the last described curve, 47,36 feet to a point; thence curving to the left with a radius of 240 feet, through an angle of 21° and a distance of 87.96 feet to a point; thence south 819 36' west tangent to the last described curve, 19.73 feet to a point on the prolonged east line of Massachusetts Street prolonged north, said point being 331.43 feet north of the southwest corner of block 32, University Heights; thence north along the prolonged east line of Massachusetts Street prolonged northerly 61 feet, more or less, to the northerly line of Golden Gate Drive, formerly Garfield Avenue; thence in an easterly direction along the northerly line of Golden Gate Drive, formerly Garfield Avenue, to an intersection with the west line of Delaware Street; thence south along the west line of Delaware Street prolonged south 38 feet, more or less, to the place of beginning.

And said portions of said Golden Gate Drive are hereby closed.

Passed and adopted by the said Common Council of the said City of San Diego, California, this 22nd day of July, 1914, by the following vote, to-wit:

AYES --- COUNCILMEN Schmidt, Manney, Benbough and Fay.

NOES---NONE.

ABSENT-COUNCILMAN Adams.

Herbert R. Fay.

President of the Common Council of the City of San Diego, California.

I HEREBY CERTIFY that the above and foregoing Resolution was passed by the Common Council of the said City of San Diego, at the time and by the vote, above stated.

Allen H. Wright,

City Clerk of the City of San Diego, California, and Ex-Officio Clerk of the Common Council of the City of San Diego.

(SEAL)

By W. E. Bartlett Deputy.

I HEREBY CERTIFY that the above and foregoing is a full, true and correct copy of Resolution No. 17806 of the resolutions of the City of San Diego, California, as adopted by the Common Council of said City on the 22nd day of July, 1914.

Allen H. Wright,

City Clerk of the City of San Diego, California.

RESOLUTION ORDERING WORK NO. 17807.

Kite Street.

RESOLVED, by the Common Council of the City of San Diego, California, that the public interest and convenience of said City require the work hereinafter described to be done, and the time prescribed during which objections to said work and improvement might be made having expired, and no objection thereto having been made, and said Common Council hereby finding that no assessment is necessary therefor:

NOW, THEREFORE, the said Common Council hereby orders the following work to be done in said city, to-wit:

The closing up of KITE STREET, in the City of San Diego, California, from the north line of Stockton Street to the north line of Arnold & Cheates Addition.

And said portion of said Kite Street is hereby closed.

Passed and adopted by the said Common Council of the said City of San Diego, California, this 22nd day of July, 1914, by the following vote, to-wit:

AYES --- COUNCILMEN Schmidt, Manney, Benbough and Fay.

NOES---NONE.

ABSENT-COUNCILMAN Adams.

Herbert R. Fay,

President of the Common Council of the City of San Diego, California.

I HEREBY CERTIFY that the above and foregoing Resolution was passed by the Common Council of the said City of San Diego, at the time and by the vote, above stated.

Allen H. Wright,

City Clerk of the City of San Diego, California, and Ex-Officio Clerk of the Common Council of the City of San Diego.

(SEAL)

By W. E. Bartlett Deputy.

I HEREBY CERTIFY that the above and foregoing is a full, true and correct copy of Resolution No. 17807 of the resolutions of the City of San Diego, California, as adopted by the Common Council of said City on the 22nd day of July, 1914.

Allen H. Wright,

City Clerk of the City of San Diego, California.

By Jacques Deput

RESOLUTION ORDERING WORK NO. 17808.

Alley in block 4, Florence Heights No. 2 Addition.

RESOLVED, by the Common Council of the City of San Diego, California, that the public interest and convenience of said City require the work here inafter described to be done, and the time prescribed during which objections to said work and improvement might be made having expired, and no objection thereto having been made, and said Common Council hereby finding that no assessment is necessary therefor:

NOW, THEREFORE, the said Common Council hereby orders the following work to be done in said city, to-wit:

The closing up of that portion of the alley in block 4 of Florence Heights No. 2 Addition, being a subdivision of a portion of Pueblo Lot 1119, in the City of San Diego, lying between and adjoining lots 30 and 29 on the west, and lots 1 and 2 on the east, in said block 4, and more particularly described as follows:

Beginning at the northeast corner of lot 30, in said block 4; thence east along the north line of said block 4 to the northwest corner of lot 1 in said block 4; thence south along the east line of said alley to the southwest corner of lot 2 in said block 4; thence west to the southeast corner of lot 29, in said block 4; thence north along the west line of said alley to the point of beginning.

And said portion of said alley is hereby closed.

Passed and adopted by the said Common Council of the said City of San Diego, California, this 22nd day of July, 1914, by the following vote, to-wit:

AYES --- COUNCILMEN Schmidt, Manney, Benbough and Fay.

NOES---NONE.

APSENT-COUNCILMAN Adams.

Herbert R. Fay,

President of the Common council of the City of San Diego, California.

I HEREBY CERTIFY that the above and foregoing Resolution was passed by the Common Council of the said City of San Diego, at the time and by the vote, above stated.

8

Allen H. Wright,

City Clerk of the City of San Diego, California, and Ex-Officio Clerk of the Common Council of the City of San Diego.

(SEAL)

By W. E. Bartlett Deputy.

I HEREBY CERTIFY that the above and foregoing is a full, true and correct copy of Resolution No. 17808 of the resolutions of the City of San Diego, California, as adopted by the Common Council of said City on the 22nd day of July, 1914.

Allen H. Wright,

City Clerk of the City of San Diego, California.

By Deputy.

RESOLUTION ORDERING WORK NO. 17809.

Cypress Avenue.

RESOLVED, by the Common Council of the City of San Diego, California, that the public interest and convenience of said City require the work hereinafter described to be done, and the time prescribed during which objections to said work and improvement might be made having expired, and no objection thereto having been made, and said Common Council hereby finding that no assessment is necessary therefor:

NOW, THEREFORE, the said Common Council hereby orders the following work to be done in said city, to-wit:

The closing up of ten feet on each side of Cypress Avenue, in the City of San Diego, California, from the east line of Albert Street to the west line of Florida Street.

And said portions of said Cypress Avenue are hereby closed.

Passed and adopted by the said Common Council of the said City of San Diggo, California, this 22nd day of July, 1914, by the following vote, to-wit:

AYES --- COUNCILMEN Schmidt, Manney, Benbough and Fay.

NCES---NONE.

ABSENT-COUNCILMAN Adams.

Herbert R. Fay,

President of the Common Council of the City of San Diego, California.

I HEREBY CERTIFY that the above and foregoing Resolution was passed by the Common Council of the said City of San Diego, at the time and by the vote, above stated.

Allen H. Wright,

City Clerk of the City of San Diego, California, and Ex-Officio

Clerk of the Common Council of the City of San Diego.

(SEAL)

By W. E. Bartlett Deputy.

I HEREBY CERTIFY that the above and foregoing is a full, true and correct copy of Resolution No. 17809 of the resolutions of the City of San Diego, California, as adopted by the Common Council of said City on the 22nd day of July, 1914.

Allen H. Wright,

City Clerk of the City of San Diego, California.

By Yalacques

RESOLUTION ORDERING WORK NO. 17810.

Rogers Street.

RESOLVED, by the Common Council of the City of San Diego, California, that the public interest and convenience of said City require the work hereinafter described to be done, and the time prescribed during which objections to said work and improvement might be made having expired, and no objection thereto having been made, and said Common Council hereby finding

that no assessment is necessary therefor:

NOW, THEREFORE, the said Common Council hereby orders the following work to be done in said city, to-wit:

The closing up of ROGERS STREET, in said City, from the westerly line of San Fernando Street produced northerly, to the easterly line of San Gorgonio Street produced northerly.

And said portion of said Rogers Street is hereby closed.

Passed and adopted by the said Common Council of the said City of San Diego, California, this 22nd day of July, 1914, by the following vote, to-wit:

AYES --- COUNCILMEN Schmidt, Manney, Benbough and Fay.

NOES---NONE.

ABSENT-COUNCILMAN Adams.

Herbert R. Fay,

President of the Common Council of the City of San Diego, California.

I HEREBY CERTIFY that the above and foregoing Resolution was passed by the Common Council of the said City of San Diego, at the time and by the vote, above stated.

Allen H. Wright.

City Clerk of the City of San Diego, California, and Ex-Officio Clerk of the Common Council of the City of San Diego.

(SEAL)

By W. E. Bartlett Deputy.

I HEREBY CERTIFY that the above and foregoing is a full, true and correct copy of Resolution No. 17810 of the resolutions of the City of San Diego, California, as adopted by the Common Council of said City on the 22nd day of July, 1914.

Allen H. Wright,

City Elerk of the City of San Diego, California.

By Hagues Deputy.

RESOLUTION ORDERING WORK NO. 17811.

Resecrans Street.

RESOLVED, by the Common Council of the City of San Diego, California, that the public interest and convenience of said City require the work hereinafter described to be done, and the time prescribed during which objections to said work and improvement might be made having expired, and no objection thereto having been made, and said Common Council hereby finding that no assessment is necessary therefor:

NOW, THEREFORE, the said Common Council hereby orders the following work to be done in said city, to-wit:

The closing up of ROSECRANS STREET, in said City, from the northeasterly line of Lytton Street to the northeasterly line of Pueblo Lot 223.

And said portion of said Rosecrans Street is hereby closed.

Passed and adopted by the said Common Council of the said City of San Diego, California, this 22nd day of July, 1914, by the following vote, to-wit:

AYES --- COUNCILMEN Schmidt, Manney, Benbough and Fay.

NOES---NONE.

ABSENT-COUNCILMAN Adams.

Herbert R. Fay,

President of the Common Council of the City of San Diego, California.

I HEREBY CERTIFY that the above and foregoing Resolution was passed by the Common Council of the said City of San Diego, at the time and by the vote, above stated.

Allen H. Wright,

City Clerk of the City of San Diego, California, and Ex-Officio Clerk of the Common Council of the City of San Diego.

(SEAL)

By W. E. Bartlett Deputy.

I HEREBY CERTIFY that the above and foregoing is a full, true and correct copy of Resolution No. 17811 of the resolutions of the City of San Diego, California, as adopted by the Common Council of said City on the 22nd day of July, 1914.

Allen H. Wright,

City Clerk of the City of San Diego, California.

By Hague Deputy.

RESOLUTION ORDERING WORK NO. 17812.

Talbot Street.

RESOLVED, by the Common Council of the City of San Diego, California, that the public interest and convenience of said City require the work hereinafter described to be done, and the time prescribed during which objections to said work and improvement might be made having expired, and no objection thereto having been made, and said Common Council hereby finding that no assessment is necessary therefor:

NOW, THEREFORE, the said Common Council hereby orders the following work to be done in said city, to-wit:

The closing up of those portions of Talbot Street, in said City of San Diego, particularly described as follows, to-wit:

Commencing at the southwesterly corner of Block D, Cabrillo Terrace; thence south 13° 55' west along the westerly line of Pueblo Lot 188, 22.24 feet; thence south 77° 10' east 293.15 feet to a point on the southerly line of said block D; thence north 74° 43' 30" west along the southerly line of said block D, 195.65 feet; thence continuing along the southerly line of said block D north 69° 00', 97.01 feet to the point or place of beginning;

Also, commencing at the southeasterly corner of block 11, Roseville Heights; thence northwesterly along the northeasterly line of Talbot Street, to the southwesterly corner of said block 11; thence southwesterly along the southeasterly line of Bangor Street produced southwesterly a distance of 10.20 feet; thence south 77° 10' east, 550.00 feet to the northwesterly line of Akron Street produced southwesterly; thence northeasterly along said Akron Street produced, 10.50 feet to the point or place of beginning.

And said portions of said Talbot Street are hereby closed.

Passed and adopted by the said Common Council of the said City of San Diego, California, this 22nd day of July, 1914, by the following vote, to-wit:

AYES --- COUNCILMEN Schmidt, Manney, Benbough and Fay.

NOES---NONE.

ABSENT-COUNCILMAN Adams.

Herbert R. Fay,

President of the Common Council of the City of San Diego, California.

I HEREBY CERTIFY that the above and foregoing Resolution was passed by the Common Council of the said City of San Diego, at the time and by the vote, above stated.

Allen H. Wright,

City Clerk of the City of San Diego, California, and Ex-Officio

Clerk of the Common Council of the City of San Diego.

(SEAL)

By W. E. Bartlett Deputy.

I HEREBY CERTIFY that the above and foregoing is a full, true and correct copy of

Resolution No. 17812 of the resolutions of the City of San Diego, California, as adopted by the Common Council of said City on the 22nd day of July, 1914.

Allen H. Wright,

City Clerk of the City of San Diego, California.

By Deputy.

RESOLUTION ORDERING WORK NO. 17813.

Stockton Street.

RESCLVED, by the Common Council of the City of San Diego, California, that the public interest and convenience of said City require the work hereinafter described to be done, and the time prescribed during which objections to said work and improvement might be made having expired, and no Objection thereto having been made, and said Common Council hereby finding that no assessment is necessary therefor;

NOW, THEREFORE, the said Common Council hereby orders the following work to be done in said city, to-wit:

The closing up of STOCKTON STREET, in said City, from the center line of Kite Street to the west line of Lark Street.

And said portion of said Stockton Street is hereby closed.

Passed and adopted by the said Common Council of the said City of San Diego, California, this 22nd day of July, 1914, by the following vote, to-wit:

AYES---COUNCIDMEN Schmidt, Manney, Benbough and Fay.

NOES---NONE.

ABSENT-COUNCILMAN Adams.

Herbert R. Fay,

President of the Common Council of the City of San Diego, California.

I HEREBY CERTIFY that the above and foregoing Resolution was passed by the Common Council of the said City of San Diego, at the time and by the vote, above stated. —

Allen H. Wright,

City Clerk of the City of San Diego, California, and Ex-Officio Clerk of the Common Council of the City of San Diego.

(SEAL)

By W. E. Bartlett Deputy.

I HEREBY CERTIFY that the above and foregoing is a full, true and correct copy of Resolution No. 17813 of the resolutions of the City of San Diego, California, as adopted by the Common Council of said City on the 22nd day of July, 1914.

Allen H. Wright,

City Clerk of the City of San Diego, California.

By Macques Deput

unit to a resolution. Ordering work and 17814.

Cauby Street.

RESOLVED, by the Common Council of the City of San Diego, California, that the public interest and convenience of said City require the work here inafter described to be done, and the time prescribed during which objections to said work and improvement might be made having expired, and no objection thereto having been made, and said Common Council hereby finding that no assessment is necessary therefor:

NOW, THEREFORE, the said Common Council hereby orders the following work to be done in said city, to-wit:

The closing up of the southwesterly five feet and the northeasterly five feet of CAUBY STREET, in said City, from the southeasterly line of Bay View Tract to the southeast-

erly line of Rosecrans Street.

And said portions of said Cauby Street are hereby closed.

Passed and adopted by the said Common Council of the said City of San Diego, California, this 22nd day of July, 1914, by the following vote, to-wit:

AYES --- COUNCILMEN Schmidt, Manney, Benbough and Fay.

NOES---NONE.

ABSENT-COUNCILMAN Adams.

Herbert R. Fay,

President of the Common Council of the City of San Diego, California.

I HEREBY CERTIFY that the above and foregoing Resolution was passed by the Common Council of the said City of San Diego, at the time and by the vote, above stated.

Allen H. Wright,

City Clerk of the City of San Diego, California, and Ex-Officio Clerk of the Common Council of the City of San Diego.

(SEAL)

By W. E. Bartlett Deputy.

I HEREBY CERTIFY that the above and foregoing is a full, true and correct copy of Resolution No. 17814 of the resolutions of the City of San Diego, California, as adopted by the Common Council of said City on the 22nd day of July, 1914.

Allen H. Wright,

City Clerk of the City of San Diego, California.

By Macquel Deputy

RESOLUTION NO. 17815.

DIRECTING NOTICE INVITING SEALED PROPOSALS.

Fourth Street Lighting No. 1.

BE IT RESCLVED By the Common Council of the City of San Diego, California, as follows:

That the City Clerk of the City of San Diego, California, be, and he hereby is, directed to publish for two days, in the newspaper hereinafter designated, in the manner and form required by law, notice inviting sealed proposals or bids for doing all of the following work, to-wit:

The furnishing of electric current for the lighting of Fourth Street, in said City of San Diego, between the south line of Broadway and the north line of E Street, together with the maintenance of the posts, wires, conduits and lamps on said Fourth Street, between said points. Such furnishing of electric current, and such maintenance of appliances to be for the period of fourteen months from May 1, 1914, to-wit: to and including June 30, 1915.

• All of said work shall be done strictly in accordance with the plans and specifications contained in the report of the City Engineer of said City, being Document No. 75678, on file in the office of the City Clerk of said City of San Diego.

That the Evening Tribune, a daily newspaper, published and circulated and of general circulation in said City of San Diego, is hereby designated as the newspaper in which said notice inviting scaled proposals for doing the said work, shall be published, in the manner and form, and by the persons required by law.

Passed and adopted by the said Common Council of the said City of San Diego, California, this 22nd day of July, 1914, by the following vote, to-wit:

AYES --- COUNCILMEN Schmidt, Manney, Benbough and Fay.

NOES---NONE.

ABSENT-COUNCILMAN Adams.

Herbert R. Fay,

President of the Common Council of the City of

San Diego, California.

I HEREBY CERTIFY that the above and foregoing Resolution was passed by the Common Council of the said City of San Diego, at the time and by the vote, above stated.

Allen H. Wright,

City Clerk of the City of San Diego, California, and Ex-Officio
Clerk of the Common Council of said City of San Diego.

(SEAL)

By W. E. Bartlett Deputy.

I HEREBY CERTIFY that the above and foregoing is a full, true and correct copy of Resolution No. 17815 of the resolutions of the City of San Diego, California, as adopted by the Common Council of said City on the 22nd day of July, 1914.

Allen H. Wright,

City Clerk of the City of San Diego, California.

By Macques De

RESOLUTION NO. 17816.

DIRECTING NOTICE INVITING SEALED PROPOSALS.

BE IT RESOLVED By the Common Council of the Oity of San Diego, California, as follows:

That the City Clerk of the City of San Diego, California, be, and he hereby is, directed to publish for two days, in the newspaper hereinafter designated, in the manner and form required by law, notice inviting sealed proposals or bids for doing all of the following work, to-wit:

The furnishing of electric current for the lighting of

BROADWAY, in said City, from the east line of California Street to the west line of Eighth Street; of

C STREET, in said City, from the east line of Third Street to the west line of Sixth Street; and of

SIXTH STREET, in said City, from the south line of C Street to the north line of I Street;

Together with the maintenance of the posts, wires, conduits and lamps on said Broad-way, C Street and Sixth Street, between the points hereinbefore mentioned.

Such furnishing of electric current and such maintenance of appliances shall be for the period of twelve months and twenty-seven days from June 3rd, 1914, to-wit, to and including June 30, 1915.

All of said work shall be done strictly in accordance with the plans and specifications contained in the report of the City Engineer of said City, being Document No. 75029, on file in the office of the City Clerk of said City of San Diego.

That the Evening Tribune, a daily newspaper, published and circulated and of general circulation in said City of San Diego, is hereby designated as the newspaper in which said notice inviting sealed proposals for doing the said work, shall be published, in the manner and form, and by the persons required by law.

Passed and adopted by the said Common Council of the said City of San Diego, California, this 22nd day of July, 1914, by the following vote, to-wit:

AYES --- COUNCILMEN Schmidt, Manney, Benbough and Fay.

NOES---NONE.

ABSENT-COUNCILMAN Adams.

Herbert R. Fay,

President of the Common Council of the City of San Diego, California.

I HEREBY CERTIFY that the above and foregoing Resolution was passed by the Common Council of the said City of San Diego, at the time and by the vote above stated.

Allen H. Wright,

City Clerk of the City of San Diego, California, and Ex-Officio Clerk of the Common Council of the City of San Diego.

(SEAL)

By W. E. Bartlett Deputy.

I HEREBY CERTIFY that the above and foregoing is a full, true and correct copy of Resolution No. 17816 of the resolutions of the City of San Diego, California, as adopted by the Common Council of said City on the 22nd day of July, 1914.

Allen H. Wright,

et mais ed to is not a condity Cherkwof the City of San Diego, California.

By Malacques

RESOLUTION NO. 17817.

GRANTING PERMISSION TWO PROPERTY OWNERS TO GRADE PORTION OF PARK ROW,

IN LA JOLLA, IN THE CITY OF SAN DIEGO, CALIFORNIA, BY PRIVATE CONTRACT.

BE IT RESOLVED By the Common Council of the City of San Diego, as follows:

That in pursuance of a petition therefor, as contained in Documents No. 77538 and No. 79012, on file in the office of the City Clerk of said City, C. D. Rolfe, James A. Wilson, Foster S. Post, Fred L. Brown, Walter S. Lieber, Wm. M. Hunt, Emma M. Brant, and S. J. Devanny be, and they are hereby granted permission to grade, by private contract, to the official grade thereof, PARK ROW, in La Jolla, in said City, between Union Place and Prospect Place, according to the specifications therefor contained in Ordinance No. 3510 of the ordinances of said City.

Provided, that as a part of said work, said property owners shall construct and install sufficient and proper fences, guards, and barriers to safeguard said street, and shall also construct all necessary conduits, drains, pipes, catch-basins and gutters for the proper drainage of said street, between said points.

In case any electric poles or apparatus, or any public service pipes or conduits are encountered in the course of such private improvement, the person making such improvement shall serve notice upon the person, company or corporation owning or controlling such public utilities, to lower, remove or protect the same before such private improvement shall be made.

That all of said work shall be done under the direction and to the satisfaction of the Superintendent of Streets of said City, and all surplus dirt shall be deposited at the places designated by said Superintendent of Streets.

That said work shall becommenced on or before the 1st day of August, 1914, and shall be fully completed on or before the 1st day of November, 1914.

Passed and adopted by the said Common Council of the said City of San Diego, California, this 22nd day of July, 1914, by the following vote; to-wit:

AYES --- COUNCILMEN Schmidt, Manney, Benbough and Fay.

NOES---NONE.

ABSENT-COUNCILMAN Adams.

Herbert R. Fay,

San Diego; California.

I HEREBY C ERTIFY that the above and foregoing Resolution was passed by the Common Council of the said City of San Diego, at the time and by the vote above stated.

Allen H. Wright,

City Clerk of the City of San Diego, California, and Ex-Officio Clerk of the Common Council of said City.

(SEAL)

By W. E. Bartlett Deputy.

I HEREBY CERTIFY that the above and foregoing is a full, true and correct copy of

Resolution No. 17817 of the resolutions of the City of San Diego, California, as adopted by the Common Council of said City on the 22nd day of July, 1914.

Allen H. Wright,

City Clerk of the City of San Diego, California.

By Deputy.

RESOLUTION NO. 17818.

A RESOLUTION OF THE CITY OF SAN DIEGO, CALIFORNIA, APPROPRIATING
MONEY FOR THE PAYMENT OF ASSESSMENTS AGAINST CERTAIN CITY PROPERTY
FOR THE IMPROVEMENT OF THIRTY-SECOND STREET, IN SAID CITY.

BE IT RESOLVED By the Common Council of the City of San Diego, as follows:

That the sum of \$437.62 be, and the same is hereby appropriated out of the General Fund of the City of San Diego, for the payment to John Engebretsen for his claim for grading and otherwise improving Thirty-second Street, in said City, from the south line of Main Street to the northerly shore line of the Bay of San Diego, and his assessment therefor against lots 1 to 44, inclusive, in block 109, Partition of Pueblo Lot 1168 of the Pueblo Lands of said City, also for assessment against lots 23 and 24, in block 108 of the Partition of said Pueblo Lot 1168, according to Partition Map thereof, the said sum being inclusive of principal and interest.

That the City Auditor of said City be, and he is hereby authorized and directed to draw his warrant in favor of said John Engebretsen for the said sum, and the City Treasurer of said City is hereby authorized and directed to pay the same.

Passed and adopted by the said Common Council of the said City of San Diego, California, this 22nd day of July, 1914, by the following vote, to-wit:

NOES---NONE.

ABSENT-COUNCILMAN Adams.

AYES --- COUNCILMEN Schmidt, Manney, Benbough and Fay.

Herbert R. Fay,

President of the Common Council of the City of San Diego, California.

I HEREBY CERTIFY that the above and foregoing Resolution was passed by the Common Council of the said City of San Diego, at the time and by the vote, above stated.

Allen H. Wright,

City Clerk of the City of San Diego, California, and Ex-Officio Clerk of the common Council of the City of San Diego.

(SEAL)

By W. E. Bartlett Deputy.

I HEREBY CERTIFY, that the appropriation made, or indebtedness incurred, by reason of the provisisons of the annexed Resolution, can be made or incurred without the violation of any of the provisions of the Charter of the City of San Diego, California.

Dated July 22nd, 1914.

H. L. Moody,

Auditor of the City of San Diego, California.

I HEREBY CERTIFY that the above and foregoing is a full, true and correct copy of Resolution No. 17818 of the resolutions of the City of San Diego, California, as adopted by the Common Council of said City on the 22nd day of July, 1914.

Allen H. Wright,

City Clerk of the City of San Diego, California.

Deputy.

RESOLUTION NO. 17819.

BE IT RESOLVED by the Common Council of the City of San Diego, as follows:

That Resolution No. 17778 entitled, "ESTABLISHING RATES OF DOCKAGE, PILOTAGE, TOLLS, WHARFAGE AND WATER AT THE MUNICIPAL PIER, FOOT OF BROADWAY, SAN DIEGO, CALIFORNIA", passed on the 15th day of July, 1914, be, and it is hereby repealed.

RESOLUTION NO. 17820.

WHEREAS, it has been reported by the Chief Inspector of Harbor Improvement that the construction of the conduit at the foot of Broadway has been completed by Messrs. Trounce & Stocker, contractors for the doing of said work, and

WHEREAS, under the terms of their contract they are now entitled to the sum of Fifteen Hundred (\$1500.00) Dollars, NOW, THEREFORE,

BE IT RESOLVED By the Common Council of the City of San Diego, California, as follows:

That the Department of Finance, Ways and Means be, and it is hereby instructed and directed to pass the claim of said Messrs. Trounce & Stoecker for the sum of Fifteen Hundred (\$1500.00) Dollars, said amount being due them at this time as recommended in Communication from Eugene A. Schmidt, Chief Inspector for Harbor Improvement, being Document No. 79130.

RESOLUTION NO. 17821.

BE IT RESOLVED by the Common Council of the City of San Diego, as follows:

That permission be, and it is hereby granted to J. Mills Wilson, D. D. S., to carry a banner advertising his dental business on the streets, same to be for a period of six (6) days beginning Monday, July 20th, 1914, same to be subject to the regulations of the Police Department.

RESOLUTION NO. 17822.

BE IT RESOLVED by the Common Council of the City of San Diego, as follows:

That the Auditor be, and he is hereby authorized and directed to issue the following licenses, subject to the regulations of the Police Department and to revocation at any time for cause:

Forrest Whitmarsh, Auto-for-hire, S. W. cor. 6th & Broadway.

Tourist Sight Seeing Co. South Side of Plaza.

Edward Colling, Auto Stand, Plaza.

Harry H. Frieze, Peddle Fruit & Vegetables.

John Tarso,

Levin & Victor,

- W. T. Burke, Peddle Woolens Not of own Mfr. for July 20th and July 21st, only.
- S. J. Parsons, Runner Hotel Richelieu, 1055- 5th St.

Coronado Tent City, Runner.

W. A. Anderson, Runner, Hotel Langham, 104 B St.

Ocean Beach Auto Transfer/Stands at No. 136 W. Broadway and Ocean Beach, to be a transfer of license from Guy M. Porter and Porters Auto Truck.

California Truck & Transfer Co., Transfer Stand at 1118-3rd Street (2 wagons).

RESOLUTION NO. 17823.

BE IT RESOLVED by the common council of the City of San Diego, as follows:

That permission be, and it is hereby granted F. W. Armour to install a Gasoline Storage Tank, Capacity 200 gallons, at 1202 University Avenue, subject to the approval of the Fire Marshal.

RESOLUTION NO. 17824.

BE IT RESOLVED by the Common Council of the City of San Diego, as follows:

That permission be, and it is hereby granted D. Gadis to install a Crude Oil Storage Tank, capacity 200 Gallons, at 943 Tenth Street, subject to the approval of the Fire Marshal.

RESOLUTION NO. 17825.

BE IT RESOLVED by the Common Council of the City of San Diego, as follows:

That permission be, and it is hereby granted the Ingle Mfg. Co. to install the following Distillate Storage Tanks, subject to the approval of the Fire Marshal.

Capacity 500 Gallons, at Cor. Elm & 4th Street.
Capacity 250 Gallons, at 1819 I Street.

RESOLUTION NO. 17826.

BE IT RESOLVED by the Common Council of the City of San Diego, as follows:

That permission be, and it is hereby granted J. F. Devine to install a Gasoline

Storage Tank, capacity 200 gallons at 940 Sicard Street, subject to the approval of the

Fire Marshal.

RESOLUTION NO. 17827.

BE IT RESOLVED by the Common Council of the City of San Diego, as follows:

That permission be, and it is hereby granted C. H. Julian to install a Gasoline Storage Tank, capacity 200 gallons at Point Loma, Calif., subject to the approval of the Fire Marshal.

RESOLUTION NO. 17828.

BE IT RESOLVED by the Common Council of the City of San Diego, as follows:

That permission be, and it is hereby granted H. S. Marvin to install a Distillate Storage capacityk250 Gallons, at Cor. 4th and C Street T. 100 N N. O. 17829.

BE IT RESOLVED by the Common Council of the City of San Diego, as follows:

That permission be, and it is hereby granted C. B. Ament to install a Gasoline

Storage Tank, capacity 200 gallons, at 1548 Broadway, subject to the approval of the Fire Marshal.

RESOLUTION NO. 17830.

BE IT RES QLVED by the Common Council of the City of San Diego, as follows:

That permission be, and it is hereby granted Fred A. Heilbron to install one Crude
Oil Storage Tank, capacity 500 gallons at 1808 Alta Mira Street, subject to the approval of

RESOLUTION NO. 17831.

BE IT RESOLVED by the Common Council of the City of San Diego, as follows:

That permission be and it is hereby granted the National Supply Stations Inc. to
install the following Gasoline Storage Tanks, subject to the approval of the Fire Marshal.

Two (2) two hundred (200) Gallon Tanks at N. W. Corner of India and Ash Streets.

Two (2) two hundred (200) Gallon Tanks at S. W. Corner of 11th Street and Broadway.

RESOLUTION NO. 17832.

BE IT RESOLVED by the Common Council of the City of San Diego, as follows:

That the Department of Finance, Ways and Means, be, and it is hereby authorized and directed to pass the claim of Charles F. O'Neall, Mayor of the City of San Diego, California, for the sum of Fifty-four Dollars and Twenty Cents (\$54.20) to cover traveling expenses and hotel bills contracted on his trip to Oakland, California.

RESOLUTION NO. 17833.

BE IT RESOLVED by the Common Council of the City of San Diego, as follows:

That the Department of Finance, Ways and Means be, and it is hereby authorized and directed to call for sealed proposals or bids for the installation of a Water System on the Pier at the foot of Broadway, in accordance with the plans and specifications for doing said work on file in the office of the City Clerk of said City, being marked Document No. 79405.

RESOLUTION NO. 17834.

BE IT RESOLVED by the Common Council of the City of San Diego, as follows:

That the C. L. Hyde Construction Company, contractor for the grading of F Street between Twenty-eighth and Thirty-third Streets, be, and it is hereby granted an extension of sixty (60) days time in which to complete the contract with said City;

And the Superintendent of Streets be, and he is hereby authorized and directed to endorse such extension upon the contract for the doing of said work.

RESOLUTION NO. 17835.

BE IT RESOLVED by the Common Council of the City of San Diego, as follows:

That the Superintendent of Finance, Ways and Means, Hon. O. M. Schmidt, be, and he is hereby authorized and directed to take up the matter of Extra Parts for the Dredger "Silver Gate" with the North American Dredging company with the view of selling same to said Company in accordance with recommendations in Document No. 79253.

RESOLUTION NO. 17836.

BE IT RESOLVED by the Common Council of the City of San Diego, as follows:

That the Chief of Police be, and he is hereby authorized to issue Permit No. 35 to Walter Page, a Guide for San Diego Sight Seeing Company, to carry concealed a pistol or revolver, for his own protection only, said permit to expire July 10, 1915, and to be subject to the regulations of the Police Department.

RESOLUTION NO. 17837.

BE IT RESOLVED by the Common council of the City of San Diego, as follows:

That A. R. Hill, be, and he is hereby relieved from the mank of Probationary Patrol-man and appointed Regular Patrolman in Police Department as recommended in Document No. 79219.

RESOLUTION NO. 17838.

BE IT RESOLVED by the Common Council of the City of San Diego, as follows:

That the Department of Finance, Ways and Mean's be, and it is hereby authorized and directed to sell at public auction, the saddle horse known as "Prince" together with the Patrol team and wagon, harness, etc. formerly used in the Patrol Service of the Police Department, the proceeds of which shall be turned into the Police Fund.

RESOLUTION NO. 17839.

BE IT RESOLVED by the Common Council of the City of San Diego, as follows:

That Eugene J. Baehr and C. W. Frey, be, and they are hereby appointed as Special Police Officers in the Police Department without compensation.

RESOLUTION NO. 17840.

BE IT RESOLVED, By the Common Council of the City of San Diego, as follows:

That it be and is hereby determined by this Common Council that Niagara Avenue from the Ocean Front to the northwest line of De Foe Street be improved between said points by

the construction of sidewalks and curbs thereon, in accordance with the specifications for such work, as contained in Ordinance No. 5250, approved Sept. 4th, 1913.

That the owners of property fronting upon said Avenue between said points shall have until the 1st day of November, 1914, within which to construct sidewalks and curbs thereon at private contract.

That the City Engineer be and he is hereby authorized and directed to prepare a profile of the sidewalk of said Avenue between said points, and furnish to any person applying therefor an estimate of the number of cubic yards of excavation or embankment necessary to bring any portion of the sidewalk of said avenue to its official grade.

That on said 1st day of November, 1914, said City Engineer shall furnish this Council a detailed report showing the amount of sidewalking and curbing yet to be done on said avenue between said points.

That the City Clerk advertise the fact that said improvement has been decided upon, and that property owners desiring to construct sidewalks and curbs by private contract must complete said work on or before the said 1st day of November, 1914.

RESOLUTION NO. 17841.

BE IT RESOLVED by the Common Council of the City of San Diego, as follows:

That the plat showing the boundaries of the district to be included in the assessment for the work and improvement on UPAS STREET, in said City, from the west line of Park Boulevard to the east line of Vermont Street, be and the same is hereby approved; and the City Clerk of said City is hereby directed to file said plat in the office of the City Engineer of said City.

RESOLUTION NO. 17842.

BE IT RESOLVED by the Common Council of the City of San Diego, as follows:

That the Plat showing the boundaries of the district to be included in the assessment for the work and improvement on WALNUT AVENUE, in said City, from the east line of block 15, Cleveland Heights produced southerly, to the west line of Fifth Street, be, and the same is hereby approved; and the City Clerk of said City is hereby directed to file said plat in the office of the City Engineer of said City.

RESOLUTION NO. 17843.

BE IT RESOLVED by the Common Council of the City of San Diego, as follows:

That the Plat showing the boundaries of the district to be included in the assessment for the work and improvement on REDWOOD STREET, in said City, from the west line of 31st Street to a point 100 feet east of the east line of Herman Avenue produced south, be, and the same is hereby approved; and the City Clerk of said City is hereby directed to file said plat in the office of the City Engineer of said City.

RESOLUTION NO. 17844.

BE IT RESOLVED by the Common Council of the City of San Diego, as follows:

That the plat showing the boundaries of the district to be included in the assessment for the work and improvement on THIRTY-FIRST STREET, in said City, from the north line of Redwood Street to the south line of Myrtle Avenue, be, and the same is hereby approved; and the City Clerk of said City is hereby directed to file said plat in the office of the City Engineer of said City.

RESOLUTIONS NO. 17845.

BE IT RESOLVED by the Common Council of the City of San Diego, as follows:

That the plat showing the boundaries of the district to be included in the assessment for the work and improvement on TORRENCE STREET, from the easterly line of Middletown Addition to a line 250 feet northwesterly from the northwesterly line of Wellborn Street, and on WELLBORN STREET, from a line 70 feet southwesterly from the southwesterly line of Torrence Street to the easterly line of Middletown Addition, be, and the same is hereby approved; and the City Clerk of said City is hereby directed to file said plat in the office of the City Engineer of said City.

RESOLUTION NO. 17846.

BE IT RESOLVED by the Common Council of the City of San Diego, as follows:

That the plat showing the boundaries of the district to be included in the assessment for the work and improvement on FIFTEENTH STREET, in said City, from the north line of M Street to the south line of Broadway, be, and the same is hereby approved; and the City Clerk of said City is hereby directed to file said plat in the office of the City Engineer of said City.

RESOLUTION NO. 17847.

BE IT RESOLVED by the common Council of the City of San Diego, as follows:

The City Engineer is hereby directed to furnish this Common Council with a description of the land necessary to be taken for the opening and extending of KITE STREET north from the north line of Winder's Subdivision to the south line of Sutter Street, and for the opening and extending of said Kite Street at its southerly termination, so that the same will open into Horton Avenue through block 404 of Horton's Addition, as petitioned for in Document No. 78961, on file in the office of the City Clerk of said City.

Said City Engineer is further directed to furnish this Common Council, with a description of the exterior boundaries of the district of lands in said City to be affected and benefited by, and to be assessed to pay the costs, damages and expenses of such opening.

RESOLUTION NO. 17848.

BE IT RESOLVED, by the Common Council of the City of San Diego, as follows:

That the City Engineer of the City of San Diego, California, be and he is hereby authorized and directed to furnish to this Common Council a careful estimate of the number of cubic yards of excavation and the number of cubic yards of embankment necessary to bring State Street, for the entire width of said street, from property line to property line, from the north line of Laurel Street to the intersection of Raynard Way; RAYNARD WAY, for the entire width of said street, from property line to property line, from State Street to the south line of Pennsylvania Avenue; and GOLDFINCH STREET, for the entire width of said street, from property line to property line, from south line of Pennsylvania Avenue to the south line of Sutter Street, including the entire width and length of all intersections of said streets with cross streets, between said points, to its official grade and cross-section, excepting such portion of the said State Street, Raynard Way and Goldfinch Street and the said intersections of streets between said points required by law to be kept in order or repair by any person or company having railroad tracks thereon;

That said estimate shall be in duplicate, one copy of which shall be kept on file in the office of the said City Engineer and shall, during office hours, be accessible for inspection by any person who may desire to inspect the same; that the said estimate shall include plans and specifications of the grading and of any and all culverts and bridges which it may be necessary to construct in doing said work.

And said City Engineer is further directed to furnish this Common Council with a description of the exterior boundaries of the district of lands to be affected and benefited by, and to be assessed to pay the costs and expenses of the aforesaid work or improvement.

RESOLUTION NO. 17849.

BE IT RESOLVED by the Common Council of the City of San Diego as follows:

That the Department of Water be and hereby is authorized to refund to the West Coast Lumber Company, 962 Columbia Street, the sum of fifty cents on account of having paid twice for shut-off order, as per refund order R59.

RESOLUTION NO. 17850.

BE IT RESOLVED by the Common Council of the City of San Diego, as follows:

That the sum of three dollars (3.00) be and it is hereby authorized to be paid to the Electrical Equipment Co. on fixture permit #7851 on account of work not being done.

RESOLUTION NO. 17851.

BE IT RESOLVED by the Common Council of the City of San Diego, as follows:

That the sum of one dollar and fifty cents (1.50) be and it is hereby authorized to
be paid to the Hartwell Electrical Co. on wiring permit #11963 account of work not being done.

RESOLUTION NO 17852.

BE IT RESOLVED by the Common Council of the City of San Diego as follows:

That the sum of One (\$1.00) Dollar be and it is hereby authorized to be returned to Henry Hart by him paid to the Board of Health on June 20th 1914 with application for a meat license at 1247 Columbia St. Said license was not issued to him as on inspection the place proved to be unsatisfactory.

I HEREBY CERTIFY that the above and foregoing is a full, true and correct copy of Resolutions Nos. 17819, 17820, 17821, 17822, 17823, 17824, 17825, 17826, 17827, 17828, 17829, 17830, 17831, 17832, 17833, 17834, 17835, 17836, 17837, 17838, 17839, 17840, 17841, 17842, 17843, 17844, 17845, 17846, 17847, 17848, 17849, 17850, 17851, and 17852 of the resolutions of the City of San Diego, California, as adopted by the Common Council of said City on the 22nd day of July, 1914.

Allen H. Wright,

City Clerk of the City of San Diego, California.

By Deputy.

RESOLUTION NO. 17853.

ESTABLISHING RATES OF DOCKAGE, PILOTAGE, TOLLS, WHARFAGE, AND WATER AT THE MUNICIPAL PIER, FOOT OF BROADWAY, SAN DIEGO, CALIFORNIA.

BE IT RESOLVED by the Common Council of the City of San Diego, California, as follows:
That the following rates of Dockage, Pilotage, Tolls, Wharfage and Water at the

Municipal Pier, foot of Broadway, San Diego, California, be and they are hereby established

and fixed as follows:-

DOCKAGE

For the first two hundred (200) tons or less, one (1) cent per ton-net tonnage. For each additional ton above two hundred (200) 3/8 of one (1) cent per ton (net tonnage) per day of twenty-four hours (24) or fraction thereof; provided, however, that Sundays and State and National holidays shall not be considered in the per diem charge for such dockage.

PILOTAGE.

One Dollar (\$1.00) per foot draught, and one (1) cent per ton registered tonnage. Ships calling for water, fuel, supplies or orders pay pilotage only one way.

The use of a pilot is optional with "American Coastwise Shipping", but is compulsory

with other shipping, provided a pilot offers himself.

TOLLS

Tolls on cargo discharged from or loaded on ships docked at the Municipal Pier, to or from lines or cars, to or from ships' tackles, 1/2 wharfage, rate per ton as allowed by the State Railroad Commission for the Port of San Diego.

WATER

(10)

Twenty-five (25) cents for the first thousand gallons or less, ten/cents for each additional thousand gallons, or fraction thereof.

CONDITIONS

These rates are subject to change without notice, at the option of the common Council, of the City of San Diego, California.

Passed and adopted by the said Common Council of the said City of San Diego, California, this 22nd day of July, 1914, by the following vote, to-wit:

AYES --- COUNCILMEN Schmidt, Manney, Benbough and Fay.

NOES---NONE.

ABSENT-COUNCILMAN Adams.

Herbert R. Fay,

President of the Common Council of the City of San Diego, California.

I HEREBY CERTIFY that the above and foregoing Resolution was passed by the Common Council of the said City of San Diego, at the time and by the vote, above stated.

. Allen H. Wright,

City Clerk of the City of San Diego, California, and Ex-Officio Clerk of the Common Council of the City of San Diego.

(SEAL)

By W. E. Bartlett Deputy.

I HEREBY CERTIFY that the above and foregoing is a full, true and correct copy of Resolution No. 17853 of the resolutions of the City of San Diego, California, as adopted by the Common Council of said City on the 22nd day of July, 1914.

Allen H. Wright,

City Clerk of the City of San Diego, California.

Deputy.

By Jacques

RESOLUTION NO. 17854.

BE IT RESOLVED by the Common Council of the City of San Diego, as follows:

That Resolution of Intention No. 16992, in the matter of lighting Point Loma, in said City of San Diego, adopted by the Common Council on April 13, 1914, be, and the same is hereby repealed.

I HEREBY CERTIFY that the above and foregoing is a full, true and correct copy of Resolution No. 17854 of the resolutions of the City of San Diego, California, as adopted by the Common Council of said City on the 27th day of July, 1914.

Allen H. Wright,

City Clerk of the City of San Diego, California.

By Ya Jacques Deputy.

RESOLUTION OF INTENTION NO. 17855.

Point Loma Lighting District No. 1.

RESOLVED, that it is the intention of the Common Council of the City of San Diego, California, to order the following improvement to be made within said City, to-wit:

The furnishing of the electric current, and all lamps, wires, poles, equipment and appliances necessary for the lighting of

LYTTON STREET, from the northwesterly line of Tide Street to the northwesterly line of Evergreen Street;

ROSECRANS STREET, from the southwesterly line of Lytton Street to the north line of the United States Military Reservation;

CANON STREET, from the northwesterly line of Rosecrans Street to the northerly line of Talbot Street;

TALBOT STREET, from the easterly line of Canon Street produced southerly, to the easterly line of Catalina Boulevard;

CATALINA BOULEVARD, from the north line of Talbot Street produced west to the north line of the United States Military Reservation;

CHATSWORTH BOULEVARD, from the northwesterly line of Evergreen Street to the south-easterly line of Catalina Boulevard;

CATALINA BOULEVARD, from the northwesterly line of Chatsworth Boulevard to the north line of Talbot Street;

SANTA BARBARA STREET, from the westerly line of Catalina Boulevard to the north-easterly line of Newport Avenue;

NEWPORT AVENUE, from the northwesterly line of Santa Barbara Street to the southeasterly line of Abbott Street;

VOLTAIRE STREET, from the southeasterly line of Abbott Street to the northwesterly line of Villa Drive;

VILLA DRIVE, from Voltaire Street to the northerly line of Chatsworth Boulevard;

DEL MAR AVENUE, from the northwesterly line of Chatsworth Boulevard to the southeasterly line of Santa Barbara Street;

WEST POINT LOMA BOULEVARD, from the northwesterly line of Abbot Street to the south-westerly line of Seaside Street; all in the City of San Diego, California; together with the maintenance of the posts, wires, conduits and lamps on said streets, between the points here inbefore mentioned. Such furnishing of electric current, and such maintenance of appliances shall be for the period of two years from and after the date of the contract for the same.

Said work of improvement shall be done in all respects according to, and at the places shown by the plans and specifications therefor to be hereafter prepared by the City Engineer of said City, and furnished to this Common Council, as hereinafter set forth.

That the exterior boundaries of the district in said City of San Diego to be benefited by said improvement, and to be assessed to pay the costs and expenses thereof, and to be known as the assessment district, are hereby specified as follows, to-wit:

Beginning at the intersection of the southeasterly line of Tide Street with the southwesterly line of Pueblo Lot 223; thence southwesterly along the southeasterly line of Tide Street to an intersection with the easterly line of Mannasse & Schiller's Addition; thence southerly along the easterly line of said Mannasse & Schiller's Addition to a point distant 100 feet southeasterly from the southeasterly line of Tide Street; thence southwesterly on a line parallel to and distant 100 feet southwesterly from the southwesterly line of Tide Street to a point distant 100 feet southwesterly from the southwesterly line of James Street; thence southeasterly on a line parallel to and distant 100 feet southwesterly from the southwesterly line of James Street to a point distant 200 feet southeasterly from the southeasterly line of Tide Street; thence southwesterly on a line parallel to and distant

200 feet southeasterly from the southeasterly line of Tide Street to a point distant 100 feet southwesterly from the southwesterly line of Ibsen Street; thence southeasterly on a line parallel to and distant 100 feet southwesterly from the southwesterly line of Ibsen Street to a point dist ant 250 feet southeasterly from the southeasterly line of Tide Street; thence southwesterly on a line parallel to and distant 250 feet southeasterly from the south easterly line of Tide Street to a point distant 100 feet southwesterly from the southwesterly line of Homer Street; thence southeasterly on a line parallel to and distant 100 feet southwesterly from the southwesterly line of Homer Street to an intersection with the northwesterly line of Dalton Street; thence southwesterly along the northwesterly line of Dalton Street to a point distant 100 feet southwesterly from the scuthwesterly line of Dumas Street ; thence northwesterly on a line parallel to and distant 100 feet southwesterly from the southwesterly line of Dumas Street to a point distant 50 feet northwesterly from the northwesterly line of Dalton Street; thence southwesterly on a line parallel to and distant 50 feet northwesterly from the northwesterly line of Dalton Street to an intersection with the northeasterly line of Curtis Street; thence westerly to a point on the southwesterly line of Curtis Street distant 125 feet southeasterly from the southeasterly line of Tide Street; thence southwesterly on a line parallel to and distant 125 feet southeasterly from the southeasterly line of Tide Street to a point distant 100 feet southwesterly from the southwesterly line of Curtis Street; thence northwesterly on a line parallel to and distant 100 feet southwesterly from the southwesterly line of Curtis Street to a point distant 50 feet southeasterly from the southeasterly line of Tide Street; thence southwesterly on a line parallel to and distant 50 feet southeasterly from the southeasterly line of Tide Street to an intersection with the northeasterly line of Browning Street; thence westerly to an intersection of the southwesterly line of Browning Street with the northwesterly line of Tide Street; thence southwesterly along the northwesterly line of Tide Street to a point distant 100 feet southwesterly from the southwesterly line of Browning Street; thence northwesterly on a line parallel to and distant 100 feet southwesterly from the southwesterly line of Browning Street to a point distant 75 feet northwesterly from the northwesterly line of Tide Street; thence southwesterly on a line parallel to and distant 75 feet northwesterly from the northwesterly line of Tide Street to an intersection with the northeasterly line of Alcott Street; thence westerly to a point on the scuthwesterly line of Alcott Street distant 100 feet southeasterly from the southeasterly line of Shafter Street; thence southwesterly on a line parallel to and distant 100 feet southeasterly from the southeasterly line of Shafter Street to a point distant 100 feet southwesterly from the southwesterly line of Alcott Street; thence northwesterly on a line parallel to and distant 100 feet southwesterly from the southwesterly line of Alcott Street to an intersection with the southeasterly line of Shafter Street; thence westerly to an intersection of the northwesterly line of Shafter Street with the southwesterly line of Zouch Street; thence northwesterly along the southwest erly line of Zouch Street to a point distant 50 feet northwesterly from the northwesterly line of Shafter Street; thence southwesterly on a line parallel to and distant 50 feet northwesterly from the northwesterly line of Shafter Street to a point distant 100 feet southwesterly from the southwesterly line of Zouch Street; thence northwesterly on a line parallel to and distant 100 feet southwesterly from the southwesterly line of Zouch Street to a point distant 125 feet northwesterly from the northwesterly line of Shafter Street; thence southwesterly on a line parallel to and distant 125 feet northwesterly from the northwesterly line of Shafter Street to an intersection with the northeasterly line of Younge Street; thence westerly to a point on the southwesterly line of Younge Street distant 50 feet southeasterly from the southeasterly line of Scott Street; thence southwesterly on a line parallel to and distant 50 feet southeasterly from the southeasterly line of Scott Street to a point distant 100 feet southwesterly from the southwesterly line of Younge Street; thence northwesterly on a line parallel to and distant 100 feet southwesterly from

the southwesterly line of Younge Street to an intersection with the southeasterly line of $_{\odot}$ Scott Street; thence westerly to an intersection of the southwesterly line of Xenophon Street with the northwesterly line of Scott Street; thence southwesterly along the northwesterly line of Scott Street to a point distant 100 feet southwesterly from the southwesterly line of Xenophon Street; thence northwesterly on a line parallel to and distant 100 feet southwesterly from the southwesterly line of Xenophon Street to a point distant 50 feet northwesterly from the northwesterly line of Scott Street; thence southwesterly on a line parallel to and distant 50 feet northwesterly from the northwesterly line of Scott Street to an intersection with the northeasterly line of Whittier Street; thence westerly to a point on the southwesterly line of Whittier Street distant 150 feet southeasterly from the southeasterly line of Rosecrans Street; thence southwesterly on a line parallel to and distant 150 feet southeasterly from the southeasterly line of Rosecrans Street to a point distant 100 feet southwesterly from the southwesterly line of Whittier Street; thence northwesterly on a line parallel to and distant 100 feet southwesterly from the scuthwesterly line of Whittier Street to a point distant 125 feet southeasterly from the southeasterly line of Rosecrans Street; thence southwesterly on a line parallel to and distant 125 feet southeasterly from the southeasterly line of Rosecrans Street to an intersection with the northeasterly line of Voltaire Street; thence westerly to a point on the southwesterly line of Voltaire Street distant 50 feet southeasterly from the southeasterly line of Rosecrans Street; thence southwesterly on a line parallel to and distant 50 feet southeasterly from the southeasterly line of Rosecrans Street to an intersection with the northeasterly line of Udal Street; thence westerly to the intersection of the southwesterly line of Udal Street with the southeasterly line of Rosecrans Street; thence southwesterly along the southeasterly line of Rosecrans Street to an intersection with the northeasterly line of Sterne Street; thence southerly to a point on the southwesterly line of Sterne Street distant 50 feet southeasterly from the southeasterly line of Rosecrans Street; thence southwesterly on a l ine parallel to and distant 50 feet southeasterly from the southeasterly line of Rosecrans Street to a point distant 100 feet southwesterly from the southwesterly line of Sterne Street; thence southeasterly on a line parallel to and distant 100 feet southwesterly from the southwesterly line of Sterne Street to a point distant 100 feet southeasterly from the southeasterly line of Rosecrans Street; thence southwesterly on a line parallel to and distant 100 feet southeasterly from the southeasterly line of Rosecrans Street to an intersection with the northeasterly line of Russell Street; thence southerly to a point on the south! westerly line of Russell Street distant 50 feet northwesterly from the northwesterly line of Scott Street; thence southwesterly on a line parallel to and distant 50 feet northwesterly from the northwesterly line of Scott Street to a point distant 100 feet southwesterly from the southwesterly line of Russell Street; thence southeasterly on a line parallel to and distant 100 feet southwesterly from the southwesterly line of Russell Street to an intersection with the northwesterly line of Scott Street; thence southerly to an intersection of the southeasterly line of Scott Street with the southwesterly line of Quimby Street: thence southeasterly along the southwesterly line of Quimby Street a distance of 125 feet; thence southwesterly on a line parallel to and distant 125 feet southeasterly from the southeasterly line of Scott Street to a point distant 100 feet southwesterly from the southwesterly line of Quimby Street; thence southeasterly on a line parallel to and distant 100 feet southwesterly from the southwesterly line of Quimby Street to a point distant 225 feet southeasterly from the southeasterly line of Scott Street; thence southwesterly on a line parallel to and distant 225 feet southeasterly from the southeasterly line of Scott Street to an intersection with the northeasterly line of Poe Street; thence southerly to an intersection of the southwesterly line of Poe Street with the northwesterly line of Shafter Street; thence south westerly along the northwesterly line of Shafter Street to an intersection with the north-

easterly line of Olyphant Street; thence southerly to a point on the southwesterly line of Olyphant Street distant 50 feet southeasterly from the southeasterly line of Shafter Street; thence southwesterly on a line parallel to and distant 50 feet southeasterly from the southeasterly line of Shafter Street to an intersection with the northeasterly line of Newell Street; thence southerly to a point on the southwesterly line of Newell Street distant 100 feet southeasterly from the southeasterly line of Shafter Street; thence southwesterly on a line parallel to and distant 100 feet southeasterly from the southeasterly line of Shafter Street to an intersection with the northeasterly line of Macaulay Street; thence southerly to a point on the southwesterly line of Macaulay Street distant 150 feet southeasterly from the southeasterly line of Shafter Street; thence southwesterly on a line parallel to and distant 150 feet southeasterly from the southeasterly line of Shafter Street to an intersection with the northeasterly line of Keats Street; thence westerly to a point on the southwesterly line of Keats Street distant 50 feet southeasterly from the southeasterly line of Shafter Street; thence southwesterly on a line parallel to and distant 50 feet southeasterly from the southeasterly line of Shafter Street to a point distant 100 feet southwesterly from the southwesterly line of Keats Street; thence northwesterly on a line parallel to and distant 100 feet southwesterly from the southwesterly line of Keats Street to an intersection with the southeasterly line of Shafter Street; thence westerly to an intersection of the northwesterly line of Shafter Street with the northeasterly line of Jarvis Street; thence westerly to a point on the southwesterly line of Jarvis Street distant 150 feet southeasterly from the southeasterly line of Scott Street; thence southwesterly on a line parallel to and distant 150 feet southeasterly from the southeasterly line of Scott Street to a point distant 100 feet southwesterly from the southwesterly line of Jarvis Street; thence northwesterly on a line parallel to and distant 100 feet southwesterly from the southwesterly line of Jarvis Street to a point distant 75 feet southeasterly from the southeasterly line of Scott Street; thence southwesterly on a line parallel to and distant 75 feet southeasterly from the southeasterly line of Scott Street to an intersection with the northeasterly line of Ingelow Street; thence westerly to an intersection of the northwesterly line of Scott Street with the southwesterly line of Ingelow Street; thence southwesterly along the northwesterly line of Scott Street to an intersection with the northeasterly line of Emerson Street; thence southeasterly to a point on the southwesterly line of Emerson Street distant 150 feet southeasterly from the southeasterly line of Scott Street; thence southwesterly on a line parallel to and distant 150 feet southeasterly from the southeasterly line of Scott Street to a point distant 100 feet southwesterly from the southwesterly line of Emerson Street; thence southeasterly on a line parallel to and distant 100 feet southweste from the southwesterly line of Emerson Street to a point distant 200 feet southeasterly from the southeasterly line of Scott Street; thence southwesterly on a line parallel to and distant 200 feet southeasterly from the southeasterly line of Scott Street to an intersection with the northeasterly line of Dickens Street; thence southerly to a point on the southwesterly line of Dickens Street distant 250 feet southeasterly from the southeasterly line of Scott Street; thence southwesterly on a line parallel to and distant 250 feet southeasterly from the southeasterly line of Scott Street to a point 100 feet southwesterly from the south westerly line of Dickens Street; thence southeasterly on a line parallel to and distant 100 feet southwesterly from the southwesterly line of Dickens Street to an intersection with the northwesterly line of Shafter Street; thence southerly to an intersection of the southeasterly line of Shafter Street with the northeasterly line of Carleton Street; thence southerly to a point on the southwesterly line of Carleton Street distant 50 feet southeasterly from the southeasterly line of Shafter Street; thence southwesterly on a line parallel to and distant 50 feet southeasterly from the southeasterly line of Shafter Street to a point distant 100 feet southwesterly from the southwesterly line of Carleton Street; thence southeasterly on a line parallel to and distant 100 feet southwesterly from the southwesterly line of Carleton Street to a point distant 100 feet southeasterly from the southeasterly line of Shafter Street; thence southwesterly on a line parallel to and distant 100 feet southeasterly from the southeasterly line of Shafter Street to an intersection with the northeasterly line of Byron Street; thence southerly to a point on the southwesterly line of Byron Street distant 150 feet southeasterly from the southeasterly line of Shafter Street; thence southwesterly on a line parallel to and distant 150 feet southeasterly from the southeasterly line of Shafter Street to an intersection with the northeasterly line of Canon Street; thence southwesterly to a point on the southwesterly line of Canon Street distant 125 feet southeasterly from the southeasterly line of Shafter Street; thence southwesterly on a line parallel to and distant 125 feet southeasterly from the southeasterly line of Shafter Street to an intersection with the northeasterly line of block 3, Bay Shore Addition; thence southwesterly to a point on the southwesterly line of said block 3, distant 274.22 fest southeasterly from the southeasterly line of Scott Street; thence southwesterly to a point on the southwesterly line of Talbot Street distant 231.50 feet southeasterly from the southeasterly line of Scott Street; thence southwesterly to a point on the southwesterly line of lot 1, block 2, Bay Shore Addition, distant 170.55 feet southeasterly from the south easterly line of Scott Street; thence southwesterly to a point on the southwesterly line of lot 3, block 1, distant 182 feet southeasterly from the westerly corner of said lot 3; thence southwesterly to a point on the easterly line of Pueblo Lot 186 distant 810 feet southerly from the northeasterly corner of said Pueblo Lot 186; thence southwesterly to a point on the northerly line of Pueblo Lot 177 distant 495 feet easterly from the northwesterly corner of said Pueblo Lot 177; thence southwesterly to the northeasterly corner of Pueblo Lot 175; thence southerly to the southeasterly corner of said Pueblo Lot 175; thence southerly to the intersection of the southerly line of Rogers Street with the westerly line of San Antonio Avenue; thence southerly along the westerly line of San Antonio Avenue to an intersection with the northerly line of the United States Military Reservation; thence westerly along the northerly line of the United States Military Reservation to a point distant 270 feet westerly from the westerly line of Pueblo Lot 66; thence northwesterly to a point on the northerly line of Pueblo Lot 65 distant 1450 feet westerly from the northeasterly corner of said Pueblo Lot 65; thence northwesterly to a point on the northerly line of Pueblo Lot 145 distant 2760 feet westerly from the northeasterly corner of said Pueblo Lot 145; thence northerly to a point on the northerly line of Pueblo Lot 193 distant 2700 feet westerly from the northeasterly corner of said Pueblo Lot 193; thence northerly to the southwesterly corner of block 43, Ocean Beach; thence northerly along the westerly line of said block 43, to the northwesterly corner of said block 43; thence northerly to the southwesterly corner of block 44, Ocean Beach; thence northerly along the westerly line of said block 44 to the northwesterly corner of said block 44; thence northerly to the southwesterly corner of block 45, Ocean Beach; thence northerly to the southerly corner of block 67-1/2, Ocean Beach; thence northerly along the westerly line of said block 67-1/2 to the northwesterly corner of said block 67-1/2; thence northerly to the southwesterly corner of block 67, Ocean Beach; thence northerly along the westerly line of said block 67 to the most northerly corner of said block 67; thence northerly to the most southwesterly corner of block 66, Ocean Beach; thence northerly along the westerly line of said block 66 to the most northerly corner of said bolock 66; thence northerly to the most southerly corner of block 68, Ocean Beach; thence northerly along the westerly line of said block 68 to the most northerly corner of said block 68; thence northwesterly to the southwesterly corner of block 69, Ocean Beach; thence northerly along the westerly line of said block 69 to the most northerly corner of said block 69; thence northerly to the southwesterly corner of block 70, Ocean Beach; thence

northerly along the westerly line of said block 70 to the most northerly corner of said

block 70; thence northeasterly to the most westerly corner of block 71, Ocean Beach; thence northeasterly along the northwesterly line of said block 71 to the most northerly corner of said block 71; thence northerly to the most westerly corner of block 72, Ocean Beach; thence northeasterly along the northwesterly line of said block 72 to the most northerly corner of said block 72; thence northerly to the southerly corner of block 80, Ocean Beach; thence northerly along the westerly line of said block 80 to the northerly corner of said block 80; thence northerly to the southwesterly corner of block 79, Ocean Beach; thence northerly along the westerly line of said block 79 to the most northerly corner of said block 79; thence northerly to the southwesterly corner of block 78, Ocean Beach; thence northerly along the westerly line of said block 78 to the northerly corner of said block 78; thence northerly to the southerly corner of block 81, Ocean Beach; thence northerly along the westerly line of said block 81 to the northerly corner of said block 81; thence easterly to an intersection of the northwesterly line of Spray Street with the northeasterly line of Brighton Avenue; thence northeasterly along the northwesterly line of Spray Street to an intersection with the southwesterly line of Ocean Bay Beach; thence northwesterly along the southwesterly line of Ocean Bay Beach to a point distant 100 feet northwesterlyvfrom the northwesterly line of West Point Loma Boulevard produced southwesterly; thence northeasterly on a line parallel to and distant 100 feet northwesterly from the northwesterly line of West Point Loma Boulevard produced southwesterly and the northwesterly line of West Point Loma Boulevard, and easterly and southwasterly on a line parallel to and distant 100 feet northerly and northeasterly from the northerly and northeasterly line of West Point Loma Boulevard to an intersection with the southeasterly line of Ocean Bay Beach; thence southwesterly along the southeasterly line of Ocean Bay Beach to an intersection with the northeasterly line of West Point Loma Boulevard; thence southeasterly along the northeasterly line of West Point Loma Boulevard to an intersection with the northerly line of Ocean Beach Park Annex; thence easterly along the northerly line of Ocean Beach Park Annex to the easterly line of said Ocean Beach Pak Annex; thence southerly along the easterly line of said Ocean Beach Park Annex to an intersection with the northerly line of West Point Loma Boulevard; thence easterly along the northerly line of West Point Loma Boulevard to an intersection with the northwesterly line of Seaside Street; thence northeasterly along the northwesterly line of Seaside Street to an intersection with the southwesterly line of Pueblo Lot 212; thence northeasterly to the most westerly corner of block 32, Loma Alta No. 2; thence easterly along the northerly line of said block 32 to the northeasterly line of said block 32; thence southeasterly along the northeasterly line of said block 32, to an intersection with the northerly line of West Point Loma Boulevard; thence easterly along the northerly line of West Point Loma Boulevard to an intersection with the westerly line of block 20, Loma Alta No. 2; thence northerly along the westerly line of said block 20 to the northwesterly corner of said block 20; thence easterly along the northerly line of said block 20 and easterly along the northerly line of said block 20 produced easterly and easterly along the northerly line of block 19, Loma Alta No. 2, to the northeasterly corner of said block 19; thence southerly along the easterly line of said block 19 to an intersection with the northerly line of West Point Loma Boulevard; thence easterly along the northerly line of West Point Loma Boulevard to an intersection with the southwesterly line of Pueblo Lot 218; thence southeasterly along the southwesterly line of Pueblo Lots 218, 219, 220, 221, 222, and 223 to the point or place of beginning; excepting therefrom all public streets, roads, alleys,

That the proposed improvement is hereby referred to the City Engineer of said city, and said City Engineer is hereby directed to make and file, with the Clerk of said Common Council, a report, in writing, presenting the following:

avenues and highways.

1. Plans and specifications for the work required in order to make said improvements;

- 2. An estimate of the cost of said improvement and of the incidental expenses in connection therewith;
- 3. A diagram showing the district above referred to, and also the boundaries and dimensions of the respective subdivisions of the land within said district, each of which subdivisions shall be given a separate number in red ink upon said diagram.
- 4. A proposed assessment of the total amount of the costs and expenses of the proposed improvement upon the several subdivisions of land in said district in proportion to the estimated benefits to be received by such subdivisions, respectively, from said improvement; provided, that whenever any portion or percentage of the cost and expenses of such improvement is ordered to be paid out of the treasury of the municipality, as hereinabove provided, the amount of such portion or percentage shall first be deducted from the total estimated cost and expenses of such improvement, and the assessment upon property, proposed in said report, shall include only the remainder of said estimated costs and expenses. Said assessment shall refer to such subdivisions upon said diagram by the respective red ink numbers thereof, and shall show the names of the owners, if known, otherwise designating them as unknown. No mistake in the name of the owner of any parcel of land shall affect the validity of the assessment thereon.

This proceeding shall be designated as "Point Loma Lighting District No. 1."

Passed and adopted by the said Common Council of the said City of San Diego, California, this 27th day of July, 1914, by the following vote, to-wit:

AYES---COUNCILMEN Schmidt, Manney, Benbough, Adams and Fay.

NOES---NONE.

ABsent-NONE.

Herbert R. Fay,

President of the Common Council of the City of San Diego, California.

I HEREBY CERTIFY that the above and foregoing Resolution was passed by the Common Council of the said City of San Diego, at the time and by the vote, above stated.

Allen H. Wright,

City Clerk of the City of San Diego, California, and Ex-Officio Clerk of the Common Council of the City of San Diego.

(SEAL)

By W. E. Bartlett Deputy

I HEREBY CERTIFY that the above and foregoing is a full, true and correct copy of Resolution No. 17855 of the resolutions of the City of San Diego, California, as adopted by the Common Council of said City on the 27th day of July, 1914.

Allen H. Wright,

City Clerk of the City of San Diego, California.

By Deputy.

RESOLUTION OF INTENTION NO. 17856.

Madis on Avenue.

RESOLVED, that it is the intention of the Common Council of the City of San Diego, California, to order the following street work to be done, to-wit:

The paving, with asphalt pavement laid upon a concrete base, of the roadway of MADISON AVENUE, in said City, from curb line to curb line, from the west line of Park Boulevard to the east line of Golden Gate Drive, including the roadway of the intersections of said Madison Avenue with all cross streets, between said points, and also including the roadway of all terminations of streets in said Madison Avenue, between said points, and also including the roadway of said Madison Avenue leading into all alleys, between said points, according to the specifications therefor contained in Ordinance No. 5176 of the ordinances

of said City, and as shown upon and according to the plans, drawings and typical cross-sections contained in Document No. 79104, on file in the office of the City Clerk of said City, and copies of which are on file in the office of the City Engineer of said City.

Madison Avenue, on both sides thereof, from the west line of Park Boulevard to the east line of Golden Gate Drive, including the returns in all intersections of said Madison Avenue with all cross streets, between said points, and also including the returns in all terminations of streets in said Madison Avenue, between said points, (excepting such portions of the said Madison Avenue and said intersections and terminations of streets, between said points, already curbed with concrete at the time of the adoption of this resolution of intention), according to the specifications therefor contained in Ordinance No. 5250 of the ordinances of said City, and as shown upon said plans, drawings and typical cross-sections contained in said Document No. 79104.

Also, as a part of said work, the construction of one twenty-four inch reinforced concrete culvert and its accessories, across the roadway of the said Madison Avenue, at the west curb line of North Avenue, as shown upon and according to the plans, drawings and typical cross-sections and specifications contained in said Document No. 79104.

All of said plans, drawings and typical cross-sections and specifications contained in said Document No. 79104 are hereby approved and adopted as the plans, drawings and typical cross-sections and specifications to be followed, in connection with the specifications contained in said Ordinances No. 5176 and No. 5250, in said paving of, and said work upon, said Madison Avenue, between said points; and by reference thereto all said plans, drawings and typical cross-sections and specifications contained in said Document No. 79104 and said specifications contained in said Ordinances No. 5176 and No. 5250 are incorporated herein and made a part hereof.

The said Common council hereby determines that serial bonds bearing interest at the rate of seven per cent. per annum shall be issued to represent assessments of twenty-five dollars or over for the cost of said work or improvement. Said serial bonds shall extend over a period of nine years from the second day of January next succeeding their issuance, and an even annual proportion of the principal sum thereof shall be payable by coupon, on the second day of January, every year after their date, until the whole is paid, and the interest shall be payable semi-annually, by coupon, on the second days of January and July, respectively, of each year, at the rate of seven per cent. per annum on all sums unpaid, until the whole of said principal and interest are paid. Said bonds shall be issued in accordance with the provisions of an Act of the Legislature of the State of California, entitled, "An Act to Provide a System of Street Improvement Bonds to Represent Certain Assessments for the Cost of Street Work and Improvement Within Municipalities, and also for the Payment of such Bonds," approved February 27th, 1893, and of all acts supplementary thereto, or amendatory thereof. And said Common Council hereby determines that said serial bonds shall be issued to represent the expenses of said work or improvement.

That the contemplated work of improvement, hereinbefore mentioned, is in the opinion of said Common Council of more than local and ordinary public benefit, and the expense of said work and improvement is made chargeable upon the district hereinafter described, and said Common Council does hereby declare said district to be the district benefited by said work and improvement, and to be assessed to pay the costs and expenses thereof. Said district is described as follows, to-wit: All that real property in the said City of San Diego, included within the following exterior boundry lines, to-wit:

Beginning at a point on the west line of Park Boulevard distant 100 feet south from the south line of Madison Avenue; thence west on a line parallel to and distant 100 feet south from the south line of Madison Avenue to a point distant 150 feet west from the west

line of Park Boulevard; thence south on a line parallel to and distant 150 feet west from the west line of Park Boulevard to a point distant 300 feet south from the south line of Madison Avenue; thence west on a line parallel to and distant 300 feet south from the south line of Madison Avenue to an intersection with the east line of Maryland Street; thence northwesterly to a point on the west line of Maryland Street distant 200 feet south from the south line of Madison Avenue; thence west on a line parallel to and distant 200 feet south from the south line of Madison Avenue to a point distant 140 feet west from the west line of Delaware Street, said point also being the northeast corner of Villa Lot 182, University Heights; thence south along the east line of said Villa Lot 182 to the southeast corner of said Villa Lot 182; thence west along the south line of said Villa Lot 182 and west along said south line produced west to an intersection with the west line of Villa Lot 180. University Heights; thence south along the west line of said Villa Lot 180 to the south erly corner of Villa Lot 159, University Heights; thence southeasterly along the southwesterly line of said Villa Lot 180 to an intersection with the northwesterly line of Oklahoma Street; thence southwesterly along the northwesterly line of Oklahoma Street to the southeasterly corner of Villa Lot 149, University Heights; thence northwesterly along the southwesterly line of said Villa Lot 149 to the westerly corner of said Villa Lot 149; thence northwesterly to the most southerly corner of Villa Lot 147, University Heights; thence northwesterly along the southwesterly line of said Villa Lot 147, to an intersection with the easterly line of Massachusetts Street; thence southwesterly to the southerly corner of Villa Lot 98, University Heights; thence northwesterly along the southwesterly line of said Villa Lot 98 to a point distant 30 feet southeasterly from the southeasterly line of Villa Lot 91, University Heights; thence southwesterly on a line parallel to and distant 30 feet southeasterly from the southeasterly line of Villa Lot 91 to an intersection with the southwesterly line of said Villa Lot 91 produced southeasterly; thence northwesterly along the southwesterly line of said Villa Lot 91 produced southeasterly and the southwesterly line of said Villa Lot 91 to a point distant 30 feet northwesterly from the southeasterly line of said Villa Lot 91; thence northeasterly on a line parallel to and distant 30 feet northwesterly from the southeasterly line of said Villa Lot 91, to the southerly corner of Villa Lot 90, University Heights; thence northwesterly along the southwesterly line of said Villa Lot 90, to the westerly corner of said Villa Lot 90; thence northwesterly along the southwesterly line of Villa Lot 81, University Heights, to a point distant 100 feet southeasterly from the most westerly corner of said Villa Lot 81; thence west on a line parallel to the north line of Villa Lot 80, University Heights produced east, and the north line of said Villa Lct 80, to an intersection with the west line of Pueblo Lot D; thence north along the west line of said Pueblo Lot D towan intersection with the north line of Madison Avenue produced west; thence east along the north line of Madison Avenue produced west to an intersection with the southeasterly line of Golden Gate Drive; thence northeasterly along the southeasterly line of Golden Gate Drive to an intersection with the west line of Massachusetts Street; thence southeasterly to a point on the east line of Massachusetts Street distant 275 feet north from the north line of Madison Avenue; thence east on a line parallel to and distant 275 feet north from the north line of Madison Avenue to an intersection with the west line of Rhode Island Street; thence easterly to an intersection of the east line of Rhode Island Street with the southwesterly line of Golden Gate Drive; thence southeasterly, northeasterly and east along the southwesterly, southeasterly and south line of Golden Gate Drive to an intersection with the west line of Cleveland Avenue; thence east to a point on the east line of Cleveland Avenue distant 200 feet north from the north line of Madison Avenue; thence east on a line parallel to and distant 200 feet north from the north line of Madison Avenue to a point distant 150 feet west from the west line of Park Boulevard; thence south on a

line parallel to and distant 150 feet west from the west line of Park Boulevard to a point

distant 100 feet north from the north line of Madison Avenue; thence east on a line parallel to and distant 100 feet north from the north line of Madison Avenue to an intersection with the west line of Park Boulevard; thence south along the west line of Park Boulevard to the point or place of beginning; excepting therefrom all public streets, roads, alleys, avenues and highways.

A plat of which said district, indicating by a boundary line the extent of the territory included in said assessment district, approved by this Common Council, is on file in the office of the City Engineer of said City; reference to which is hereby made.

That the Evening Tribune, a daily newspaper published and circulated, and of general circulation, in the said City of San Diego, be, and it is hereby designated as the newspaper in which this Resolution of Intention shall be published by two insertions, and the notice of the passage thereof shall be published by two insertions, in the manner and by the persons required by law.

That the Clerk of the said City of San Diego be, and he is hereby directed to post this Resolution conspicuously for two days on or near the chamber door of the said Common Council, and to cause the same to be published by two insertions in said daily newspaper in the manner required by law.

That the Street Superintendent of the said City of San Diego shall, after the passage of this Resolution of Intention, cause to be conspicuously posted along all streets and parts of streets and other public places and rights of way where the work and improvement hereinbefore described is to be done and made, notices of the passage of this Resolution, in the manner and in the form required by law, and shall also cause a notice similar in substance to be published by two insertions in said daily newspaper, in the manner required by law, and thereupon said Superintendent of Streets shall cause to be filed in the office of the City Clerk of said City, affidavits showing the posting and publication of the said notices of street work.

That the City Clerk of said City be, and he is hereby directed, immediately upon the passage of this Resolution of Intention, to mail, with postage thereon prepaid, to each property owner whose property is to be assessed to pay the costs and expenses of said improvement, a postal card containing notice of the passage of this Resolution, designating the location and limits of the improvement provided for herein, and referring to this resolution for particulars, and stating that property belonging to such owner is to be assessed for said improvement, all in the manner, substance and form as prescribed by law; and the reupon said Clerk shall cause to be filed affidavits in proof of such mailing.

Passed and adopted by the said Common Council of the said City of San Diego, California, this 27th day of July, 1914, by the following vote, to-wit:

AYES---COUNCILMEN Schmidt, Manney, Benbough, Adams and Fay.

NOES---NONE.

ABSENT-NONE.

Herbert R. Fay,

President of the Common Council of the City of San Diego, California.

I HEREBY CERTIFY that the above and foregoing Resolution of Intention was passed by the Common Council of the said City of San Diego, at the time and by the vote above stated.

Allen H. Wright,

City Clerk of the City of San Diego, California, and Ex-Officio Clerk of the Common Council of the City of San Diego.

((SEAL)

By W. E. Bartlett Deputy.

I HEREBY CERTIFY that the above and foregoing is a full, true and correct copy of Resolution No. 17856 of the resolutions of the City of San Diego, California, as adoptedby

the Common Council of said City on the 27th day of July, 1914.

Allen H. Wright,

City Clerk of the City of San Diego, California.

By Macquel Deputy

RESOLUTION NO. 17857.

Resolution accepting the bid of Bay Shore Railroad Company, a corporation, and awarding to said Bay Shore Railroad Company, a corporation, the right, permit, franchise and authority to construct, maintain and operate a general commercial railroad for the carriage of passengers and freight, goods, wares, merchandise, express and mail matter along and upon certain streets and places in the City of San Diego, State of California, for a period commencing with the date of granting said franchise, and to continue, exist to and end upon the 31st day of December, 1952.

WHEREAS, pursuant to the constitution and the laws of the State of California, and the provisions of the charter of the City of San Diego, State of California, Bay Shore Rail-road Company, a corporation, did, on the 22nd day of June, 1914, file its application for the right, franchise, permit and authority to construct, maintain and operate a general commercial railroad for the carriage of passengers and freight, goods, wares and merchandise, express and mail matter along and upon certain streets and places in the said City of San Diego, for a period commencing on the date of granting the same, and ending on the 31st day of December, 1952, upon terms and conditions set forth in said application, and

WHEREAS, upon full consideration of said application, the said Common Council did, in open session on the 22nd day of June, 1914, by its Resolution No. 17,593, determine that it was for the best interests of the City of San Diego that such franchise and authority be granted as applied for in said application, which said Resolution was published once on the 24th day of June, 1914, in the City's official newspaper, to-wit: The Evening Tribune, as therein directed, and in all respects as required by law, and

WHEREAS, said Common Council in said Resolution directed the City Clerk of said City to advertise the fact of said application, together with a statement that it was proposed to grant said right, franchise, permit and authority as applied for, and that said bids would be received therefor and that it would be sold, struck off and awarded to the highest cash bidder therefor, in the official newspaper of said City, to-wit: The Evening Tribune, and

WHEREAS, notice of application for a right, permit, franchise and authority to construct, maintain and operate a general commercial railroad for the carriage of passengers and freight, goods, wares and merchandise, express and mail matter along and upon certain streets and places in the said City of San Diego, State of California, and of the determination of the Common Council to grant the same at public sale to the highest cash bidder, was published and advertised in full in said City's official newspaper once a day for ten (10) successive days, to-wit: Commencing upon and including the 25th day of June, 1914, and ending upon and including the 6th day of July, 1914, and in all respects as required by law; and

WHEREAS, on Monday, the 27th day of July, 1914, at the hour of 10:30 o'clock, A. M., being the day and date and time set by said notice for the opening of all sealed bids for said right, franchise, permit and authority, the sealed bid of Bay Shore Railroad Company, a corporation, was in open session openly and publicly declared, and therebeing no other sealed bids therefor, nor any oral or other bid made at the time of the opening of said sealed bid, or at all, in a sum not less than ten per centum (10%) above the highest sealed bid therefor, or in any sum whatever, and the said sealed bid of the said Bay Shore Railroad Company, a corporation, being the highest cash bid for said franchise and authority, the same

was at said time and place so declared, and said Bay Shore Railroad Company, a corporation, was then and there declared to be the highest bidder for said right, franchise, permit and authority by said Common Council, and the said right, franchise, permit and authority was then and there struck off, sold and awarded to said Bay Shore Railroad Company.

Section 1 - That the said sealed bid of said Bay Shore Railroad Company, a corporation, in the sum of One Hundred (\$100.00) Dollars, for said right, franchise, permit and authority, as applied for in said application on file in the office of the said City Clerk, be and the same is hereby declared to be the highest cash bid therefor, and that the same be and is hereby accepted, and that the said right, franchise, permit and authority be and the same is hereby struck off, sold and awarded to the said Bay Shore Railroad Company, a corporation, and to its successors or assigns, and that the said Common Council sell and grant to said Bay Shore Railroad Company, a corporation, its successors or assigns, the said right, franchise, permit and authority by proper ordinance of final grant of the same, pursuant to the provisions of said City's charter, and of the constitution and the laws of the State of California.

Section 2 - That this resolution shall be in force and effect from and after its passage.

Passed and adopted by the said Common Council of the said City of San Diego, California, this 27th day of July, 1914, by the following vote, to-wit:

AYES---COUNCILMEN Schmidt, Manney, Benbough, Adams and Fay.

NOES---NONE.
ABSENT-NONE.

Herbert R. Fay,

President of the Common Council of the City of San Diego, California.

I HEREBY CERTIFY that the above and foregoing Resolution was passed by the Common Council of the said City of San Diego, at the time and by the vote, above stated.

Allen H. Wright,

City Clerk of the City of San Diego, California, and Ex-Officio Clerk of the Common Council of the City of San Diego.

(SEAL)

By W. E. Bartlett Deputy.

I HEREBY CERTIFY that the above and foregoing is a full, true and correct copy of Resolution No. 17857 of the resolutions of the City of San Diego, California, as adopted by the Common council of said City on the 27th day of July, 1914.

Allen H. Wright,

City Clerk of the City of San Diego, California.

By Deputy.

RESOLUTION NO. 17858.

Resolution approving the bond of Bay Shore Railroad Company, a corporation, as Principal, and T. A. Rife and Percy H. Goodwin, as Sureties, being the bond required by law to be approved by the Common Council of the City of San Diego, and filed by Bay Shore Railroad Company, a corporation, as the successful bidder for a franchise for a general commercial railroad.

WHEREAS, Bay Shore Railroad Company, a corporation, has presented to the Common Council the bond, which under the provisions of the charter of the City of San Diego, is required to be approved by the Common Council and filed by Bay Shore Railroad Company, a corporation, as the successful bidder of a general commercial railroad franchise awarded said Bay Shore Railroad Company, a corporation, by Resolution No. 17857, passed and adopted

by the Common council of the City of San Diego, on the 27th day of July, 1914, and

WHEREAS, said bond is in due form and in its conditions according to law, and is in said all respects according to law, and satisfactory to the Common Council,

NOW THEREFORE, BE IT RESCLVED,

Section 1 - That said bond be and the same is hereby approved and accepted, and the City Clerk is hereby authorized and directed to file the same.

Section 2 - This resolution shall be in force and effect from and after its passage.

Passed and adopted by the said Common Council of the said City of San Diego, California, this 27th day of July, 1914, by the following vote, to-wit:

AYES --- COUNCILMEN Schmidt, Manney, Benbough, Adams and Fay.

NOES---NONE.

ABSENT-NONE.

Herbert R. Fay,

President of the Common Council of the City of

San Diego, California.

I HEREBY CERTIFY that the above and foregoing Resolution was passed by the Common Council of the said City of San Diego, at the time and by the vote, above stated.

Allen H. Wright,

City Clerk of the City of San Diego, California, and Ex-Officio Clerk of the Common Council of the City of San Diego.

(SEAL)

By W. E. Bartlett Deputy.

I HEREBY CERTIFY that the above and foregoing is a full, true and correct copy of Resolution No. 17858 of the resolutions of the City of San Diego, California, as adopted by the Common Council of said City on the 27th day of July, 1914.

Allen H. Wright,

City Clerk of the City of San Diego, California.

By Magues

RESOLUTION NO. 17859.

DIRECTING CITY CLERK TO RE-ADVERTISE FOR SEALED PROPOSALS OR BIDS ON PARK BOULEVARD, IN THE CITY OF SAN DIEGO, CALIFORNIA.

WHEREAS, the Common Council of the City of San Diego, California, did in open session on the 6th day of July, 1914, open, examine and publicly declare all sealed proposals or bids offered for doing the work ordered in Resolution Ordering Work No. 17588, adopted by the Common Council on June 22, 1914, wherein and whereby said Common Council did order work and improvement to be done and made upon Park Boulevard, in said City, from the north line of University Avenue to the north line of El Cajon Avenue, as described in said Resolution, which resolution is by reference thereto incorporated herein; and,

WHEREAS, this Common Council deems it for the public good to reject all proposals or bids offered for doing said work, NOW, THEREFORE,

BE IT RESOLVED By the Common Council of the City of San Diego, as follows: That all of said bids be and the same are hereby rejected.

That the City Clerk of said City be, and he is hereby authorized and directed to re-advertise notice calling for sealed proposals or bids for the doing of the work described in said Resolution No. 17588, ordering the said work, as in the first instance. That said re-advertising shall be done and made in strict conformity to the orders and directions contained in said Resolution No. 17588, and for the time, in the manner and in the newspaper in said Resolution No. 17588 particularly designated and ordered.

Passed and adopted by the said Common Council of the said City of San Diego, California, this 27th day of July, 1914, by the following vote, to-wit:

AYES -- - COUNCILMEN Schmidt, Manney, Benbough, Adams and Fay.

NOES---NONE.

ABSENT-NONE.

Herbert R. Fay,

President of the Common Council of the City of San Diego, California.

I HFREBY CERTIFY that the above and foregoing Resolution was passed by the Common Council of the said City of San Diego, at the time and by the vote, above stated.

Allen H. Wright,

City Clerk of the City of San Diego, California, and Ex-Officio Clerk of the Common Council of the City of San Diego.

(SEAL)

By W. E. Bartlett Deputy.

I HEREBY CERTIFY that the above and foregoing is a full, true and correct copy of Resolution No. 17859 of the resolutions of the City of San Diego, California, as adopted by the Common Council of said City on the 27th day of July, 1914.

Allen H. Wright,

City Clerk of the Cty of San Diego, California

By Magues

Deput

RES CLUTION ORDERING WORK NO. 17860.

28th Street.

RESOLVED By the Common Council of the City of San Diego, California, that the public interest and convenience require the work hereinafter described to be done, and therefore the said Common Council hereby orders the following street work to be done, to-wit:

All the street work described in Resolution of Intention No. 17511, adopted by this Common Council on June 15, 1914, and on file in the office of the City Clerk of said City, for the improvement of 28TH STREET, in said City, between the south line of B Street and the north line of K Street.

For a description of the work reference is hereby made to said Resolution of Intention No. 17511.

All of said street work to be done according to the specifications therefor contained in Ordinance No. 3510 of the ordinances of said City, and according to and as shown upon the plans, drawings and typical cross-sections and specifications therefor contained in Document No. 75666, on file in the office of the City Clerk of said City, and copies of which are on file in the office of the City Engineer of said City; and by reference thereto all said specifications contained in said Ordinance No. 3510, and said plans, drawings and typical cross-sections and specifications contained in said Document No. 75666 are incorporated herein and made a part hereof.

The costs and expenses of said work and improvement are to be assessed upon the district which is more particularly described in said Resolution of Intention No. 17511.

The said Common Council determined that serial bonds to extend over a period of nine years from the second day of January next succeeding their issuance, bearing interest at the rate of seven per cent. per annum, shall be issued to represent assessments of twenty-five dollars or over for the costs of said work or improvement.

For further particulars, reference is hereby made to said Resblution of Intention No. 17511.

The EVENING TRIBUNE, a daily newspaper published and circulated and of general circulation in said City of San Die go, is hereby designated—as the newspaper in which this Resodution Ordering Work, and the notice of said work inviting sealed proposals for doing the same, shall be published, in the manner and form, and by the persons required by law.

The Clerk of the said City of San Diego is hereby directed to post conspicuously for five days; on or near the chamber door of the said Common Council, in the manner and form required by law, a notice with specifications inviting sealed proposals or bids for doing said work; and said Clerk is hereby directed to publish, for two days in said newspaper in the manner and form required by law, a notice of said work, inviting sealed proposals or bids for doing the said work, and referring to the specifications posted or on file. Said notice shall require either a certified check or bond, as prescribed by law, for an amount not less than ten per cent. of the aggregate of the proposal.

Said Clerk of the said city of San Diego is also directed to publish for two days in said newspaper, in the manner required by law, this resolution ordering work.

Passed and adopted by the Common Council of the said City of San Diego, California, this 27th day of July, 1914, by the following vote, to-wit:

AYES --- COUNCILMEN Schmidt, Manney, Benbough, Adams and Fay.

MOES---NONE.

ABSENT-NONE.

Herbert R. Fay,

President of the Common Council of the City of San Diego, California.

I HEREBY CERTIFY that the above and foregoing Resolution Ordering Work was passed by the Common Council of the said Cityof San Diego, at the time and by the vote, above stated.

Allen H. Wright,

City Clerk of the City of San Diego, California, and Ex-Officio Clerk of the Common Council of the said City of San Diego.

(SEAL)

By W. E. Bartlett Deputy.

I HEREBY CERTIFY that the above and foregoing is a full, true and correct copy of Resolution No. 17860 of the resolutions of the City of San Diego, California, as adopted by the Common Council of said City on the 27th day of July, 1914, 200 5.3

Allen H. Wright,

City Clerk of the City of San Diego, California.

By Jacques Deput

RESOLUTION ORDERING WORK NO. 17861.

Dove Street.

RESOLVED By the Common Council of the City of San Diego, California, that the public interest and convenience require, and the said Common Council hereby orders to be done, the work of opening and extending DOVE STREET, through block eighty-five (85) of Middletown, from Nutmeg Street south to Arroyo Drive, in the City of San Diego, California, in accordance with Resolution of Intention No. 17117, declaring the intention of said Common Council to order said work done, adopted by said Common Council on the 27th day of April, 1914, and it is hereby ordered that said work be done in accordance with said Resolution of Intention.

BE IT FURTHER RESOLVED, that, subject to removal by said Common council at any time for cause, Gordon Decker, Percy H. Goodwin and Leighton McMurtrie be, and they are hereby appointed Commissioners to assess the benefits and damages, and to have general supervision of said work until the completion thereof, in compliance with an Act of the Legislature of the State of California, entitled, "An Act to provide for the laying out, opening, widening, straightening or closing up in whole or in part, any street, square, lane, alley, court or place within municipalities, and to condemn and acquire any and all land and property necessary or convenient for that purpose," approved March 6, 1889, and of all acts supplementary thereto, or amendatory thereof.

Before proceeding with the performance of their duties, each of said commissioners

shall file with the Clerk of this Common Council, an affidavit, and a bond to the State of California, in the sum of five thousand dollars (\$5000.00) to faithfully perform the duties of his office, in the manner and form required by law.

AND BE IT FURTHER RESOLVED, that the compensation of said Commissioners be, and the same is hereby fixed at the sum of Twenty-five dollars for each of said Commissioners, exclusive of the cost of the bond.

Passed and adopted by the said Common Council of the said City of San Diego, Cali-

fornia, this 27th day of July, 1914, by the following vote, to-wit:

AYES --- COUNCILMEN Schmidt, Manney, Benbough, Adams and Fay.

NOES---NONE.

ABSENT-NONE.

Herbert R. Fay,

President of the Common Gouncil of the City of San Diego, California.

I HEREBY CERTIFY that the above and foregoing Resolution was passed by the Common Council of the said City of San Diego, at the time and by the vote, above stated.

Allen H. Wright,

City Clerk of the City of San Diego, California, and Ex-Officio Clerk of the Common Council of the City of San Diego.

(SEAL)

By W. E. Bartlett Deput y.

I HEREBY CERTIFY that the above and foregoing is a full, true and correct copy of Resolution No. 17861 of the resolutions of the City of San Diego, California, as adopted by the Common Council of said City on the 27th day of July, 1914.

Allen H. Wright,

City Clerk of the City of San Diego, California.

By AA Deputy.

RESOLUTION CHANGING GRADE NO. 17862.

30th Street. .

WHEREAS, all the acts and things required by law to confer jurisdiction upon the Common Council of the City of San Diego, California, to order the change of the grade of 30TH STREET, in said City, between the north line of University Avenue and the south line of Howard Avenue, as described in Resolution of Intention No. 17451, on file in the office of the City Clerk of said City, have been done, and no protests against such proposed change or modification of grade having been filed with the Clerk of said Council within the time provided by law, NOW, THEREFORE,

BE IT RESCLVED, that the Common Council of the City of San Diego, California, hereby orders the change and modification of the grade of said 30th Street, between said points, to be made as proposed by and described in said Resolution of Intention, as follows, to-wit:

At the intersection of 30th Street with Howard Avenue; at the southwest corner the grade elevation to remain at 367.40 feet; at the southeast corner the grade elevation to remain at 367.00 feet.

At the intersection of 30th Street with Polk Avenue; at the northwest corner change the grade elevation from 363.00 feet to 364.00 feet; at the northeast corner change the grade elevation from 362.50 feet to 363.50 feet; at the southeast corner change the grade elevation from 362.00 feet to 363.00 feet; at the southwest corner change the grade elevation from 362.50 feet to 363.50 feet.

At a point on the west line of 30th Street distant 220 feet south from the south line of Polk Avenue, change the grade elevation from 361.58 feet to 362.77 feet; at a point on the west line of 30th Street, distant 20 feet south from the last named point, change the grade elevation from 361.50 feet to 362.70 feet; at a point on the west line of 30th Street

distant 20 feet south from the last named point, change the grade elevation from 361.41 feet to 362.63 feet; at a point on the west line of 30th Street distant 20 feet south from the last named point, change the grade elevation from 361.33 feet to 362.57 feet; at a point on the west line of 30th Street distant 20 feet south from the last named point, change the grade elevation from 361.25 feet to 362.50 feet; at a point on the west line of 30th Street distant 20 feet south from the last named point, change the grade elevation from 361.16 feet to 362.43 feet; at a point on the west line of 30th Street distant 20 feet south from the last named point, change the grade elevation from 361.08 feet to 362.37 feet; at a point on the west line of 30th Street distant 20 feet south from the last named point, change the grade elevation from 361.00 feet to 362.30 feet; at a point on the west line of 30th Street distant 20 feet south from the last named point, change the grade elevation from 360.91 feet to 362.23 feet; at a point on the west line of 30th Street distant 20 feet south from the last named point, change the grade elevation from 360.91 feet to 362.23 feet; at a point on the west line of 30th Street distant 20 feet south from the last named point, change the grade elevation from 560.75 feet to 362.10 feet.

At a point on the east line of 30th Street distant 220 feet south from the south line of Polk Avenue, change the grade elevation from 361.08 feet to 362.27 feet; at a point on the east line of 30th Street distant 20 feet south from the last named point, change the grade elevation from 361.00 feet to 362.20 feet; at a point on the east line of 30th Street distant 20 feet south from the last named point, change the grade elevation from 360.91 feet to 362.13 feet; at a point on the east line of 30th Street distant 20 feet south from the last named point, change the grade elevation from 360.83 feet to 362.07 feet; at a point on the east line of 30th Street distant 20 feet south from the last named point, change the grade elevation of rom 360.75 feet to 362.00 feet; at a point on the east line of 30th Street, distant 20 feet south from the last named point, change the grade elevation from 360.66 feet to 361.93 feet; at a point on the east line of 30th Street distant 20 feet south from the last named point, change the grade elevation from 360.58 feet to 361.87 feet; at a point on the east line of 30th Street distant 20 feet south from the last named point, change the grade elevation from 360.50 feet to 361.80 feet; at a point on the east line of 30th Street distant 20 feet south from the last named point, change the grade elevation from 360.42 feet to 361.73 feet; at a point on the east line of 30th Street distant 20 feet south from the last named point, change the grade elevation from 360.33 feet to 361.67 feet; at a point on the east line of 30th Street distant 20 feet south from the last named point, change the grade elevation from 360.25 feet to 361.60 feet.

At the intersection of 30th Street with Lincoln Avenue; at the northwest corner change the grade elevation from 360.00 feet to 361.50 feet; at the northeast corner change the grade elevation from 359.50 feet to 361.00 feet; at the southeast corner change the grade elevation from 359.00 feet to 360.50 feet; at the southwest corner change the grade elevation from 359.50 feet to 361.00 feet.

At the intersection of 30th Street with University Avenue; at the northeast corner the grade elevation to remain at 356.00 feet; at the northwest corner the grade elevation to remain at 356.00 feet.

And the grade of said 30th Street, between the points hereinbefore mentioned, shall have a uniform ascent and descent, and the center line of said street shall have an average elevation of the opposite curb grades.

All of said grade elevations to be above the datum line of levels, as fixed by Ordnance No. 3950 of the ordinances of said City.

That The Evening Tribune, a daily newspaper published and circulated, and of general circulation, in the said City of San Diego, be, and it is hereby designated as the newspaper in which this resolution ordering change of grade shall be published for two days, in the

manner and by the persons required by law.

That the Clerk of the said City of San Diego be, and he is hereby directed to cause this resolution ordering change of grade to be published by two insertions in said daily newspaper in the manner required by law.

Passed and adopted by the said Common Council of the said City of San Diego, California, this 27th day of July, 1914, by the following vote, to-wit:

AYES---COUNCILMEN Schmidt, Manney, Benbough, Adams and Fay.

NOES---NONE.

ABSENT-NONE.

Herbert R. Fay,

President of the Common Council of the City of San Diego, California.

I HEREBY CERTIFY that the above and foregoing Resolution was passed by the Common Council of the said City of San Diego, at the time and by the vote, above stated.

Allen H. Wright,

City clerk of the City of San Digo, California, and Ex-Officio Clerk of the Common Council of the City of San Diego.

(SEAL)

By__ W. E. Bartlett Deputy.

I HEREBY CERTIFY that the above and foregoing is a full, true and correct copy of Resolution No. 17862 of the resolutions of the City of San Diego, California, as adopted by the Common accouncil of said City on the 27th day of July, 1914.

Allen H. Wright,

City Clerk of the City of San Diego, California.

y. Talques Deput

RESOLUTION CHANGING GRADE NO. 17863.

Grand Avenue.

WHEREAS, all the acts and things required by law to confer jurisdiction upon the Common Council of the City of San Diego, California, to order the change of the grade of GRAND AVENUE, in said City, between a point 150 feet easterly from the easterly line of Allison Street and a point 425 feet easterly from the easterly line of Allison Street, as described in Resdution of Intention No. 17455, on file in the office of the City clerk of said City, have been done, and no protests against such proposed change or modification of grade having been filed with the Clerk of said Council within the time provided by law, NOW THEREFORE,

BE IT RESCLVED, that the Common Council of the City of San Diego, California, hereby orders the change and modification of the grade of said Grand Avenue, between said points, to be made as proposed by and described in said Resolution of Intention, as follows, to-wit:

At a point on the northerly line of Grand Avenue distant 150 feet easterly from the easterly line of Allison Street, the grade elevation to remain at 8.20 feet; at a point on the northerly line of Grand Avenue distant 125 feet easterly from the last named point, change the grade elevation from 9.20 feet to 11.70 feet; at a point on the northerly line of Grand Avenue distant 50 feet easterly from the last named point, change the grade elevation from 9.60 feet to 11.67 feet; at a point on the northerly line of Grand Avenue distant 100 feet easterly from the last named point, the grade elevation to remain at 10.40 feet.

And the grade of said Grand Avenue, between the points hereinbefore mentioned, shall have a uniform ascent and descent, and the center line of said street shall have an average elevation of the opposite curb grades.

All of said grade elevations to be above the datum line of levels, as fixed by

Ordinance No. 3950 of the ordinances of said City.

That the Evening Tribune, a daily newspaper published and circulated, and of general circulation, in the said City of San Diego, be, and it is hereby designated as the newspaper in which this resolution ordering change of grade shall be published for two days, in the manner and by the persons required by law.

That the Clerk of the said City of San Diego be, and he is hereby directed to cause this resolution ordering change of grade to be published by two insertions in said daily newspaper in the manner required by law.

Passed and adopted by the said Common Council of the said City of San Diego, California, this 27th day of July, 1914, by the following vote, to-wit:

AYES --- COUNCILMEN Schmidt, Manney, Benbough, Adams and Fay.

NOES---NONE.

ABSENT-NONE.

Herbert R. Fay,

President of the Common Council of the City of.
San Diego. California.

I HEREBY CERTIFY that the above and foregoing Resolution was passed by the Common Council of the said City of San Diego, at the time and by the vote, above stated.

Allen H. Wright,

City Glerk of the City of San Diego, California, and Ex-Officio Clerk of the Common Council of the City of San Diego.

(SEAL)

By W. E. Bartlett Deputy.

I HEREBY CERTIFY that the above and foregoing is a full, true and correct copy of Resolution No. 17863 of the resolutions of the City of San Diego, California, as adopted by the Common Council of said City on the 27th day of July, 1914.

Allen H. Wright,

City Clerk of the City of San Diego, California.

By Magues Deputy.

RESOLUTION CHANGING GRADE NO. 17864.

Kite Street and Montecito Way.

WHEREAS, all the acts and things required by law to confer jurisdiction upon the Common Council of the City of San Diego, California, to order the change of the grades of KITE STREET, between the north line of Lewis Street and the south line of Montecito Way, and of MONTECITO WAY, from the west line of Jackdaw Street to the east line of Lark Street, in said City, as described in Resolution of Intention No. 17457, on file in the office of the City Clerk of said City, have been done, and no protests against such proposed change or modification of grade having been filed with the Clerk of said Council within the time provided by law, NOW THEREFORE,

BE IT RESOLVED, that the Common Council of the City of San Diego, California, hereby orders the change and modification of the grades of said Kite Street and Montecite Way, between said points, to be made as proposed by and described in said Resolution of Intention, as follows, to-wit:

KITE STREET.

At the intersection of Kite Street with Lewis Street; at the northeast corner the grade elevation to remain at 275.50 feet; at the northwest corner the grade elevation to remain at 276.00 feet.

At a point on the west line of Kite Street distant 150 feet north from the north line of Lewis Street, change the grade elevation from 272.00 feet to 275.00 feet; at a point on the east line of Kite, Street at right angles to the last named point, change the grade

elevation from 272.25 feet to 274.50 feet.

At the intersection of Kite Street with Montecito Way; at the southwest corner change the grade elevation from 268.00 feet to 270.00 feet; at the southeast corner change the grade elevation from 269.00 feet to 271.00 feet.

MONTECITO WAY.

At the intersection of Montecito Way with Jackdaw Street; at the southwest corner the grade elevation to remain at 275.50 feet; at the northwest corner the grade elevation to remain at 275.50 feet.

At the intersection of Montecito Way with Kite Street; at the southeast corner change the grade elevation from 269.00 feet to 271.00 feet; at the northeast corner change the grade elevation from 268.00 feet to 270.00 feet; at the northwest corner change the grade elevation from 267.00 feet to 269.00 feet; at the southwest corner change the grade elevation from 268.00 feet to 270.00 feet.

At a point on the south line of Montecito Way distant 100 feet west from the west line of Kite Street, the grade elevation to remain at 266.00 feet; at a point on the north line of Montecito Way at right angles to the last named point, the grade elevation to remain at 265.00 feet.

At the intersection of Montecito Way with Lark Street; at the south corner the grade elevation to remain at 267.50 feet; at the northeast corner the grade elevation to remain at 267.00 feet.

And the grades of said streets, between the points hereinbefore mentioned, shall have a uniform ascent and descent, and the center line of said streets shall have an average elevation of the opposite curb grades.

All of said grade elevations to be above the datum line of levels, as fixed by Ordinance No. 3950 of the ordinances of said City.

That The Evening Tribune, a daily newspaper published and circulated, and of general circulation, in the said City of San Diego, be, and it is hereby designated as the newspaper in which this resolution ordering change of grade shall be published for two days, in the manner and by the persons required by law.

That the Clerk of the said City of San Diego be, and he is hereby directed to cause this resolution ordering change of grade to be published by two insertions in said daily newspaper in the manner required by law.

Passed and adopted by the said Common Council of the said City of San Diego, California, this 27th day of July, 1914, by the following vote; to-wit: -COUNCILMEN Schmidt, Manney, Benbough, Adams and Fay.

NOES---NONE.

ABSENT-NONE.

(SEAL)

Herbert R. Fay,

President of the Common Council of the City of San Diego, California.

I HEREBY CERTIFY that the above and foregoing Resolution was passed by the Common Council of the said City of San Diego, at the time and by the vote, above stated.

Allen H. Wright,

City Clerk of the City of San Diego, California, and Ex-Officio . Clerk of the Common Council of the City of San Diego.

> By W. E. Bartlett Deputy.

the Common Council of said City on the 27th day of July, 1914.

I HEREBY CERTIFY that the above and foregoing is a full, true and correct copy of Resolution No. 17864 of the resolutions of the City of San Diego, California, as adopted by

Allen H.Wright,

RESOLUTION CHANGING GRADE NO. 17865.

Polk Avenue.

WHEREAS, all the acts and things required by law to confer jurisdiction upon the Common Council of the City of San Diego, California, to order the change of the grade of POLK AVENUE, in said City, between the east line of Kansas Street and the west line of Ohio Street, as described in Resolution of Intention No. 17453, on file in the office of the City Clerk of said City, have been done, and no protests against such proposed change or modification of grade having been filed with the Clerk of said Council within the time provided by law, NOW, THEREFORE,

BE IT RESOLVED, that the Common Council of the City of San Diego, California, hereby orders the change and modification of the grade of said Polk Avenue, between said points, to be made as proposed by and described in said Resolution of Intention, as follows, to-wit:

At the intersection of kansas Street with Polk Avenue; at the southeast corner the grade elevation to remain at 369.00 feet; at the northeast corner the grade elevation to remain at 369.00 feet.

At the intersection of Polk Avenue with 30th Street; at the southwest corner change the grade elevation from 362.50 feet to 363.50 feet; at the southeast corner change the grade elevation from 362.00 feet to 363.00 feet; at the northeast corner change the grade elevation from 362.50 feet to 363.50 feet; at the northwest corner change the grade elevation from 363.00 feet to 364.00 feet.

At the intersection of Polk Avenue withOhio Street; at the southwest corner the grade elevation to remain at 365.50 feet; at the northwest corner the grade elevation to remain at 365.50 feet.

And the grade of said Polk Avenue, between the points hereinbefore mentioned, shall have a uniform ascent and descent, and the center line of said street shall have an average elevation of the opposite curb grades.

All of said grade elevations to be above the datum line of levels, as fixed by Ordinance No. 3950 of the ordinances of said City.

That The Evening Tribune, a daily newspaper published and circulated, and of general circulation, in the said City of San Diego, be, and it is hereby designated as the newspaper in which this resolution ordering change of grade shall be published for two days, in the manner and by the persons required by law.

That the Clerk of the said City of San Diego be, and he is hereby directed to cause this resolution ordering change of grade to be published by two insertions in said daily newspaper in the manner required by law.

Passed and adopted by the said Common Council of the said City of San Diego, California, this 27th day of July, 1914, by the following vote, to-wit:

AYES --- COUNCILMEN Schmidt, Manney, Benbough, Adams and Fay.

NOES---NONE.

ABSENT-NONE.

Herbert R. Fay,

President of the Common Council of the City of San Diego, California.

I HEREBY CERTIFY that the above and foregoing Resolution was passed by the Common Council of the said City of San Digo, at the time and by the vote, above stated.

Allen H. Wright,

City Clerk of the City of San Digo, California, and Ex-Officio Clerk of the Common Council of the City of San Diego.

(SEAL)

By W. E. Bartlett Deputy.

I HEREBY CERTIFY that the above and foregoing is a full, true and correct copy of Resolution No. 17865 of the resolutions of the City of SanyDiego, California, as adopted by the Common Council of said City on the 27th day of July, 1914.

Allen H. Wright,

City Clerk of the City of San Diego, California.

By ya Jacques

Deput y

RESOLUTION CHANGING GRADE NO. 1.7866.

State Street and Maple Street.

WHEREAS, all the acts and things required by law to confer jurisdiction upon the Common Council of the City of San Diego, California, to order the change of the grade of STATE STREET, at its intersection with Maple Street, in said City, as described in Redolution of Intention No. 17454, on file in the office of the City Clerk of said City, havebeen done, and no protests against such proposed change or modification of grade having been filed with the Clerk of said Council within the time provided by law, NOW THEREFORE,

BE IT RESOLVED, that the Common Council of the City of San Diego, California, hereby orders the change and modification of the grade of said State Street, at its intersection with Maple Street, to be made as proposed by and described in said Resolution of Intention, as follows, to wit:

At the southwest corner of the intersection of said State Street with Maple Street, the grade elevation to remain at 59.00 feet; at the southeast corner of the intersection, the grade elevation to remain at 58.00 feet; at the northeast corner of said intersection, change the grade elevation from 59.00 feet to 57.00 feet; at the northwest corner of said intersection, change the grade elevation from 60.00 feet to 58.00 feet.

And the grade of said State Street, between the points hereinbefore mentioned, shall have a uniform ascent and descent, and the center line of said street shall have an average elevation of the opposite curb grades.

All of said grade elevations to be above the datum line of levels, as fixed by Ordinance No. 3950 of the ordinances of said City.

That The Evening Tribune, a daily newspaper published and circulated, and of general circulation, in the said City of San Diego, be, and it is hereby designated as the newspaper in which this resolution ordering change of grade shall be published for two days, in the manner and by the persons required by law.

That the Clerk of the said City of San Diego be, and he is hereby directed to cause this resolution ordering change of grade to be published by two insertions in said daily newspaper in the manner required by law.

Passed and adopted by the said Common Council of the said City of San Diego, California, this 27th day of July, 1914, by the following vote, to-wit:

AYES --- COUNCILMEN Schmidt, Manney, Benbough, Adams and Fay.

NOES---NONE.

ABSENT-NONE.

Herbert R. Fay,

President of the Common Council of the City of San Diego, California.

I HEREBY CERTIFY that the above and foregoing Resolution was passed by the Common Council of the said City of San Diego, at the time and by the vote, above stated.

Allen H. Wright,

City Clerk of the City of San Diego, California, and Ex-Officio Clerk of the Common Council of the City of San Diego.

(SEAL)

By W. E. Bartlett Deputy.

I HEREBY CERTIFY that the above and foregoing is a full, true and correct copy of Resolution No. 17866 of the resolutions of the City of San Diego, California, as adopted by the Common Council of said City of San Diego, California, on the 27th day of July, 1914.

Allen H. Wright,

City Clerk of the City of San Diego, California.

By Deputy.

RES CLUTION CHANGING GRADE NO. 17867.

15th Street.

WHEREAS, all the acts and things required by law to confer jurisdiction upon the Common Council of the City of San Diego, California, to order the change of the grade of 15TH STREET, in said City, between the north line of B Street and the south line of Balboa Park, as described in Resolution of Intention No. 17456, on file in the office of the City Clerk of said City, have been done, and no protests against such proposed change or modification of grade having been filed with the Clerk of said Council within the time provided by law, NOW THEREFORE,

BE IT RESOLVED, that the Common Council of the said City of San Diego hereby orders the change and modification of the grade of said 15th Street, between said points, to be made as proposed by and described in said Resolution of Intention, as follows, to-wit:

At the intersection of 15th Street with B Street; at the northeast corner the grade elevation to remain at 93.00 feet; at the northwest corner the grade elevation to remain at 95.00 feet.

At the intersection of 15th Street with A Street; at the southeast corner change the grade elevation from 88.00 feet to 96.00 feet; at the southwest corner change the grade elevation from 90.00 feet to 96.00 feet; at the northwest corner change the grade elevation from 90.00 feet to 97.00 feet; at the northeast corner change the grade elevation from 88.00 feet to 97.00 feet.

At the intersection of the east line of 15th Street with the south line of Balboa Park, change the grade elevation from 95.00 feet to 102.00 feet; at the intersection of the west line of 15th Street with the south line of Balboa Park, change the grade elevation from 95.00 feet to 102.00 feet.

And the grade of said 15th Street, between the points hereinbefore mentioned shall have a uniform ascent and descent, and the center line of said street shall have an average elevation of the opposite curb grades.

All of said grade elevations to be above the datum line of levels, as fixed by Ordinance No. 3950 of the ordinances of said City.

That The Evening Tribune, a daily newspaper published and circulated, and of general circulation, in the said City of San Diego, be, and it is hereby designated as the newspaper in which this resolution ordering change of grade shall be published for two days, in the manner and by the persons required by law.

That the Clerk of the said City of San Diego be, and he is hereby directed to cause this resolution ordering change of grade to be published by two insertions in said daily newspaper in the manner required by law.

Passed and adopted by the said Common Council of the said City of San Diego, California, this 27th day of July, 1914, by the following vote, to-wit:

AYES --- COUNCILMEN Schmidt, Manney, Benbough, Adams and Fay.

NOES --- NONE.

ABSENT-NONE.

Herbert R. Fay,

President of the Common Council of the City of San Diego, California.

I HEREBY CERTIFY that the above and foregoing Resolution was passed by the Common Council of the said City of San Diego, at the time and by the vote, above stated.

AllenH. Wright,

City Clerk of the City of San Diego, California, and Ex-Officio Clerk of the Common Council of the City of San Diego.

(SEAL)

By W. E. Bartlett Deputy.

I HEREBY CERTIFY that the above and foregoing is a full, true and correct copy of Resolution No. 17867 of the resolutions of the City of San Diego, California, as adopted by the Dommon Council of said City on the 27th day of July, 1914.

Allen H. Wright,

City Clerk of the City of San Diego, California.

RESOLUTION NO. 17868.

GRANTING PERMISSION TO PROPERTY OWNER ON GREENWOOD STREET AND DAVIS STREET TO GRADE A PORTION OF SAID STREETS BY PRIVATE CONTRACT.

BE IT RESOLVED By the Common Council of the City of San Diego, California, as follows:

That in pursuance of a petition therefor, as contained in Document No. 78846, on

file in the office of the City Clerk of said City, the \$ Investment Company be, and it is

hereby granted permission to grade, by private contract, to a provisional grade, TREENWOOD

STREET, in said City, for the entire width of said street, from property line to property

line, between Davis Street and Anderson Street, according to the specifications therefor

contained in Ordinance No. 3510 of the ordinances of said city.

That in pursuance of a petition therefor, as contained in Document No. 78847, on file in the office of the City Clerk of said City, the \$ Investment Company be, and it is hereby granted permission to grade, by private contract, to a provisional grade, DAVIS STREET, in said City, for the entire width of said street, from property line to property line, between Greenwood Street and Rosecrans Street, according to the specifications therefor contained in said Ordinance No. 3510 of said City.

Provided, that as a part of said work, said property owner shall construct and install sufficient and proper fences, guards and barriers to safeguard said street, and shall also construct all necessary conduits, drains, pipes, catch-basins and gutters for the proper drainage of said street, between said points.

In case any electric poles or apparatus, or any public service pipes or conduits are encountered in the course of such private improvement, the person making such improvement shall serve notice upon the person, company or corporation owning or controlling such public utilities, to lower, remove or protect the same before such private improvement shall be made.

That all of said work shall be done under the direction and to the satisfaction of the Superintendent of Streets of said City, and all surplus dirt shall be deposited at the places designated by said Superintendent of Streets.

That said work shall be commenced on or before the 1st day of August, 1914, and shall be fully completed on or before the 1st day of November, 1914.

Passed and adopted by the said Common Council of the said City of San Diego, California, this 27th day of July, 1914, by the following vote, to-wit:

the contract of the contract o

AYES --- COUNCILMEN Schmidt, Manney, Benbough, Adams and Fay.

NOES- -- NONE.

ABSENT-NONE.

Herbert R. Fay,

President of the Common Council of the City of San Diego, California.

I HEREBY CERTIFY that the above and foregoing Resolution was passed by the Common Council of the said City of San Diego, at the time and by the vote above stated.

Allen H. Wright,

City Clerk of the City of San Diego, California, and Ex-Officio Clerk of the Common council of said City.

(SEAL)

By W. E. Bartlett Deputy.

I HEREBY CERTIFY that the above and foregoing is a full, true and correct copy of Resolution No. 17869 of the resolutions of the City of San Diego, California, as adopted by the Common Council of said City on the 27th day of July, 1914.

Allen H. Wright,

City Clerk of the City of San Diego, California.

By Algues Deputy

RESOLUTION NO. 17869.

GRANTING PERMISSION TO PACIFIC BUILDING COMPANY TO GRADE CERTAIN STREETS IN EAST LYNHURST ADDITION BY PRIVATE CONTRACT.

BE IT RESOLVED By the Common Council of the City of San Diego, as follows:

That in pursuance of a petition therefor, as contained in Document No. 78870, on file in the office of the City Clerk of said City, the Pacific Building Company be, and it is hereby granted permission to grade, by private contract, to provisional grade, the following streets in East Lynhurst Addition, in the City of San Diego, California, to-wit:

UPAS STREET, for the entire width of said street, from property line to property line, between 32nd Street and Boundary Street;

THORN STREET, for the entire width of said street, from property line to property line, between 32nd Street and Boundary Street;

REDWOOD STREET, for the entire width of said street, from property line to property line, between 32nd Street and Boundary Street;

32ND STREET, for the entire width of said street, from property line to property line, between Redwood Street and Upas Street;

WASHINGTON AVENUE, for the entire width of said street, from property line to property line, between Redwood Street and Upas Street;

WEBSTER AVENUE, for the entire width of said street, from property line to property line, from Redwood Street to Upas Street;

FRANKLIN AVENUE, for the entire width of said street, from property line to property line, between Redwood Street and Upas Street;

LINCOLN AVENUE, for the entire width of said street, from property line to property line, between Redwood Street and McKinley Street; and

MCKINLEY STREET, for the entire width of said street, from property line to property line, between Redwood Street and Upas Street.

That said grading shall be done according to the specifications therefor contained in Ordinance No. 3510 of the ordinances of said City of San Diego.

Provided, that as a part of said work, said property owner shall construct and install sufficient and proper fences, guards and barriers to safeguard said street, and shall also construct all necessary conduits, drains, pipes, catch-basins and gutters for the

proper drainage of said street, between said points.

In case any electric poles or apparatus, or any public service pipes or conduits are encountered in the course of such private improvement, the person making such improvement shall serve notice upon the person, company or corporation owning or controlling such public utilities, to lower, remove or protect the same before such private improvement shall be made.

That all of said work shall be done under the direction and to the satisfaction of the Superintendent of Streets of said City, and all surplus dirt shall be deposited at the places designated by said Superintendent of Streets.

That said work shall be commenced on or before the 1st day of August, 1914, and shall be fully completed on or before the 1st day of November, 1914.

Passed and adopted by the said Common Council of the said City of San Diego, California, this 27th day of July, 1914, by the following vote, to-wit:

AYES---COUNCILMEN Schmidt, Manney, Benbough, Adams and Fay.

NOES---NONE.

ABSENT-NONE.

Herbert R. Fay,

President of the Common Council of the City of San Diego, California.

I HEREBY CERTIFY that the above and foregoing Resolution was passed by the Common Council of the said City of San Diego, at the time and by the vote above stated.

Allen H. Wright,

City Clerk of the City of San Diego, California, and Ex-Officio Clerk of the Common Council of said City.

(SEAL)

By W. E. Bartlett Deputy.

I HEREBY CERTIFY that the above and foregoing is a full, true and correct copy of Resolution No. 17869 of the resolutions of the City of San Diego, California, as adopted by the Common Council of said City on the 27th day of July, 1914.

Allen H. Wright,

City Clerk of the City of San Diego, California.

By Macques

RESOLUTION NO. 17870.

APPOINTING TIME AND PLACE FOR HEARING PROTESTS, AND DIRECTING CLERK TO GIVE NOTICE OF SAID HEARING.

WHEREAS, the City Engineer of the City of San Diego, California, having made and filed on the 16th day of June, 1914, with the Clerk of the Common Council of said City of San Diego, a report, in writing, as required by Resolution of Intention No. 17513, adopted by said Common Council on the 15th day of June, 1914, and on file in the office of the City Clerk of said City, and said Clerk having presented the said report to said Common Council for consideration, and said report appearing in all particulars to be in the form and substance required by law, NOW THEREFORE,

BE IT RESOLVED, by the Common Council of the City of San Diego as follows:

That Monday, the 3rd day of September, 1914, at eleven o'clock in the forenoon of said day, and the Council Chamber on the fourth floor of the City Hall, situate on the south west corner of Fifth and G Street, in said City of San Diego, be, and the same hereby are, appointed as the time and place for hearing protests in relation to the following proposed improvement, to-wit:

The installation upon the sidewalks on both sides of BROADWAY, in and along the curb line of said sidewalks, between the east line of Eighth Street and the west line of Twenty-

fourth Street, in said City, of ornamental iron posts, carrying incandescent lights, for the lighting of said Broadway, between said points, which said posts between the east line of Eighth Street and the west line of TwelfthStreet shall carry clusters of incandescent lights, and between the east line of Twelfth Street and the west line of Twenty-fourth Street shall carry single incandescent lights.

Also, the installation on both sides of the said Broadway, between the east line of Eighth Street and the west line of Twenty-fourth Street, of underground conduits and electric wires, for the purpose of furnishing electric current for the lighting of said Broadway.

Also, the furnishing of electric current for the lighting of said Broadway, between the east line of Eighth Street and the west line of Twenty-fourth Street, together with the maintenance of the posts, wires, conduits and lamps on said Broadway, between said points. Such furnishing of electric current and such maintenance of appliances to be for the period of one year from and after the date of the contract for the same.

All of said work shall be done strictly in accordance with the plans and specifications contained in the report of the City Engineer of said City, being Document No. 77946, on file in the office of the City Clerk of said City of San Diego.

And said Clerk of said Common Council is hereby directed to cause to be conspicuously posted along all streets and parts of streets and other public places and rights of way owned or held by said City where any work or improvement described in said Resolution of Intention is to be done or made, notices of the passage of said Resolution of Intention, and of the filing of said report, in the manner and in the form required by law, and shall also cause a notice similar in substance to be published by two consecutive insertions in The Evening Tribune, a daily newspaper published and circulated in said City of San Diego; said newspaper being hereby designated by said Common Council for that purpose.

And said Clerk is hereby further directed to post and publish the said notice, as above provided, at least ten days before the date set for the hearing of said protests.

Passed and adopted by the said Common Council of the said City of San Diego, California, this 27th day of July, 1914, by the following vote, to-wit:

AYES --- COUNCILMEN Schmidt, Manney, Benbough, Adams and Fay.

NOES---NONE.

ABSENT-NONE.

Herbert R. Fay,

President of the Common Council of the City of San Diego, California.

I HEREBY CERTIFY that the above and foregoing Resolution was passed by the Common Council of the said City of San Diego, at the time and by the vote, above stated.

Allen H. Wright,

City Clerk of the City of San Diego, California, and Ex-Officio Clerk of the Common Council of the City of San Diego.

(SEAL)

By W. E. Bartlett Deputy.

I HEREBY CERTIFY that the above and foregoing is a full, true and correct copy of Resolution No. 17870 of the resolutions of the City of San Diego, California, as adopted by the Common Council of said City on the 27th day of July, 1914.

Allen H. Wright,

City Clerk of the City of San Diego, California.

Deput y

By Hacques

RESOLUTION NOT 1 28 2 1.

BE IT RESOLVED by the Common Council of the City of San Diego, as follows:

That the National Supply Stations Inc. be, and it is hereby granted permission to install two Gasoline Bowser Storage Tanks at S. E. Corner 5th & Beech Streets, capacity of each tank 200 gallons, subject to the approval of the Fire Marshal.

RESOLUTION NO. 17872.

BE IT RESOLVED by the Common Council of the City of San Diego, as follows:

That Mrs. R. A. Waschau, be and she is hereby granted permission to install two

Gasoline Storage Tanks at 7813 Silverado Street, capacity of each tank 50 gallons, subject to the approval of the Fire Marshal.

RESOLUTION NO. 17873.

BE IT RESOLVED by the Common Council of the City of San Diego, as follows:

That Edward Varnum be, and he is hereby granted permission to install a Crude Ofl

Storage Tank at N. E. Corner of Fifth and Beech Streets, capacity 1000 gallons, subject to the approval of the Fire Marshal.

RESOLUTION NO. 17874.

BE IT RESOLVED by the Common Council of the City of San Diego, as follows:

That F. W. Armour be, and he is hereby granted permission to install a Gasoline

Storage Tank, capacity 200 gallons, at 1248 H Street subject to the approval of the Fire

Marshal.

RESOLUTION NO. 17875.

BE IT RESOLVED by the Common Council of the City of San Diego, as follows:

That the Department of Water be, and it is hereby authorized and directed to make the following extensions of mains, to-wit:

2" main in Santa Barbara & Bermuda Streets, from 10 feet, S of C of Pescadero Street, to Lot 7 Block 79, Point Loma Hts. Addition. Approximately 700 feet. \$132.00 Paid on Cash #1992 for installing 600 ft. of 2" main.

2" main in Delta Street, from 60 feet, W of W line of 39th Street to Lot 23 Block G, Arlington Addition. Approximately 400 feet.

RESOLUTION NO. 17876.

BE IT RESOLVED by the Common Council of the City of San Diego, as follows:

That Dr. Francis M. Mead be, and he is hereby authorized to incur the necessary railroad fare and hotel bills incident to a trip to Monterey, California, to attend the Convention held by the League of California Municipalities during the week beginning October 12, 1914.

RESOLUTION NO. 17877.

BE IT RESOLVED by the Common Council of the City of San Diego, as follows:

That the Superintendent of Streets and the City Clerk of said City be, and they are hereby authorized and directed to represent the Common Council at the Convention held by the League of California Municipalities to be held at Monterey, California, during the week beginning October 12, 1914, and to incur the necessary railroad fare and hotel bills incident to such trip.

RESOLUTION NO. 17878.

BE IT RESOLVED by the Common Council of the City of San Diego, as follows:

That George Williams be, and he is hereby granted permission to remove three (3)

Eucalyptus Trees in front of 3740- 4th Street, provided said owner replace same with Palm trees, subject to the regulations of the Tree Warden.

RESOLUTION NO. 17879.

BE IT RESOLVED by the Common Council of the City of San Diego, as follows:

That the Jorres Investment Co. be, and it is hereby granted an extension of One (1) Year's time in which to lay sidewalk and curb in front of Lots and 12, Block 5, Middletown as petitioned for in Document No. 79108.

RESOLUTION NO. 17880.

BE IT RESOLVED by the Common Council of the City of San Diego, as follows:

That D. R. Macdonald be, and he is hereby granted permission to take dirt off of

Palm Street between Front and Albatross Streets for the purpose of making a fill in Front

Street north of Palm, provided said D. R. Macdonald leaves Palm Street in good condition.

RESOLUTION NO. 17881

BE IT RESOLVED by the Common Council of the City of San Diego, as follows:

That the Department of Finance, Ways and Means be, and it is hereby authorized and directed to sell one Derrick Scow at Ocean Beach at public auction as recommended in Document No. 79249.

RESOLUTION NO. 17882.

BEEIT RESOLVED by the Common Council of the City of San Diego, as follows:

That it is the recommendation of this Council that the Panama California Exposition Company build and construct that certain road through Balboa Park as petitioned for by various property owners residing in University Heights and vicinity, being Document No. 79396.

RESOLUTION NO. 17883.

BE IT RESOLVED by the Common Council of the City of San Diego, as follows:

That the San Diego Consolidated Gas & Electric Company and the Home Telephone Company be, and they are hereby instructed and directed to construct and install the necessary conduits and manholes in 5th Street between the south line of H Street and the north line of L Street for the purpose of accommodating all of the overhead wires of each of the above named companies when same are ordered underground.

Also, that the above described work shall be completed prior to the paving of said 5th Street between said points.

RESOLUTION NO. 17884.

BE IT RESCLVED by the Common Council of the City of San Diego, as follows:

That A. C. Hose, be, and he is hereby granted permission to do blasting in Burlingame while constructing sewer in said location, subject to the usual regulations.

RESOLUTION NO. 17885.

BE IT RESCLVED by the Common Council of the City of San Diego, as follows:

That the San Diego Glazed Cement Pipe Company, contractor for the construction of a culvert and catch-basins on Bacon Street from the northeasterly curb line of Brighton Avenue to a point 10 feet northeasterly from the northeasterly line of West Point Loma Boulevard,

المحاصر وخرش بالمراجع المحادي والمحادي

be, and it is hereby granted an extension of thirty (30) days time in which to complete the contract for the doing of said work;

And the Superintendent of Streets be, and he is hereby authorized and directed to endorse such extension upon the said contract.

RESOLUTION NO. 17886.

BE IT RESCLVED by the Common Council of the City of San Diego, as follows:

That Dr. H. A. Thompson, City Bactericlogist, be, and he is hereby granted leave of absence for an indefinite period, with permission to leave the state, as recommended in Communication from Board of Health, Document No. 79416.

RESOLUTION NO. 17887.

BE IT RESOLVED by the Common Council of the City of San Diego, as follows:

That Dr. A. J. Ronsse be, and he is hereby appointed Assistant Meat and Dairy Inspector in the Board of Health, vice Dr. O. A. Diller, resigned.

RESOLUTION NO. 17888.

BE IT RESOLVED by the Common Council of the City of San Diego, as follows:

That the City of San Diego agrees to remove the Wooden Stave Pipe line now laid in University Avenue over its right-of-way through the City of East San Diego, California, provided the said City of East San Diego plows the dirt over and along the sides of said pipe in such a manner that the pipe can be lifted out without additional expense to the said City of San Diego for plowing or loosening the dirt.

RESOLUTION NO. 17889.

EE IT RESOLVED by the Common Council of the City of San Diego, as follows:

That the Auditor be, and he is hereby authorized and directed to issue a Retail

Liquor License to Clancey & Provost as a transfer from McMullen & Clancey, same location.

RESOLUTION NO. 17890.

BE IT RESOLVED by the Common Council of the City of San Diego as follows:

That the City Engineer be and he is hereby directed to furnish description of the land to be taken for the opening of voltaire Street from Villa Drive to Chatsworth Boulevard; and

BE IT FURTHER RESOLVED, that the City Engineer be and he is hereby directed to submit legal, description of the assessment district for the opening of Voltaire Street, from Villa Drive to Chatsworth Boulevard.

RESOLUTION NO. 17891.

That the City Engineer be and he is hereby directed to submit plans, specifications and typical cross sections for the grading of Voltaire Street, from the east line of San Clemente Street to the west line of Villa Drive.

RESOLUTION NO. 17892.

BE IT RESOLVED by the Common Council of the City of San Diego as follows:

That the City Engineer be and he is hereby directed to submit legal description of the assessment district for the grading of Voltaire Street, from the east line of San Clemente Street to the west line of Villa Drive.

RESOLUTION NO. 17893.

BE IT RESOLVED by the Common Council of the City of San Diego as follows:

That the City Engineer be and he is hereby directed to submit plans, specifications and typical cross sections for the grading of N Street, from east line of 16th Street to the west line of 32nd Street.

RESOLUTION NO. 17894.

BE IT RESOLVED by the Common Council of the City of San Diego, as follows:

That the City Engineer be and he is hereby directed to submit legal description of the assessment district for the grading of N Street, from the east line of 16th Street to the west line of 32nd Street.

RESOLUTION NO. 17895.

BE IT RESOLVED by the Common Council of the City of San Diego, as follows:

That the Department of Finance, Ways and Means be and it is hereby authorized and directed to call for sealed proposals for the repaving of the Municipal warehouse floor, in accordance with the plans and specifications on file in the Office of the City Clerk, marked Document No. 79448.

RESOLUTION NO. 17896.

BE IT RESOLVED by the Common Council of the City of San Diego asfollows:

That C. E. Moore be appointed a Pipe Walker in the Department of Water vice C. A. Hodgens transferred, same to take effect Tuesday, July 21st. 1914.

RESOLUTION NO. 17897.

BE IT RESOLVED by the Common Council of the City of San Diego, as follows:

That the Department of Water be, and hereby is, authorized to refund to Hazard-Gould and Company, 1545 "G" Street, the sum of Seven Dollars, (\$7.00) on account of over reading of water meter, as per refund order No. 60.

RESOLUTION NO. 17898.

WHEREAS, This Common Council did, by Ordinance No. 5532, adopted on April 6th, 1914, authorize the execution of a lease to Charles W. Rand for certain tide lands near the foot of Broadway, and

WHEREAS, Owing to the conditions of harbor improvements near the point to be leased, said Charles W. Rand has not been permitted to enter upon and enjoy said lease, NOW BE IT

RESOLVED, By the Common Council of the City of San Diego, California, that the Department of Finance, Ways and Means, to which said lessee was bound by the terms of said lease to pay in advance from May 10th, 1914, the sum of Forty Dollars (\$40.00) per month, be and it is hereby authorized to remit the payment of such sum for the two months ending July 10th, 1914, and to accept as payment for the month ending August 10th, 1914, the sum of Forty Dollars (\$40.00) tendered by said lessee.

I HEREBY CERTIFY that the above and foregoing are full, true and correct copies of Resolutions Nos. 17871, 17872, 17873, 17874, 17875, 17876, 17877, 17878, 17879, 17880, 17881, 17882, 17883, 17884, 17885, 17886, 17887, 17888, 17889, 17890, 17891, 178927, 17893, 17894, 17895, 17896, 17897, 17898 of the resolutions of the City of San Diego, California, as adopted by the Common Council of the City of San Diego, California, on the 27th day of July, 1914.

City Clerk of the City of San Diego, California.

By Jacques Deputy.

RESOLUTION NO. 17899.

ACCEPTING BID OF THE SCUTHERN CALIFORNIA MOUNTAIN WATER COMPANY FOR THE ONE MILLION FIVE HUNDRED THOUSAND DOLLAR WATER BONDS OF THE CITY OF SAN DIEGO, CALIFORNIA.

WHEREAS, on the 1st day of July 1914, the Common Council of the City of San Diego, California, adopted a Resolution numbered 17703, which said Resolution is endorsed "Document Number 78684, "and was filed on the 6th day of July, 1914, in the office of the City Clerk of the City of San Diego, which Resolution provided for the sale of One Million Five Hundred Thousand Dollar Water Bonds of the said City of San Diego, dated on the first day of July 1914, to be issued by and pursuant to the Ordinance No. 5605 of the Ordinances of the said City of San Diego, and to the Special Election duly held in the said City of San Diego, on the 5th day of May, 1914, prescribing the manner of the issuance and the form of said Bonds; and,

WHEREAS, the said City Clerk by the said Resolution 17703 was authorized to give notice that he would receive Bids for the purchase of said bonds up to the hour of eleven o'clock A. M., on the 27th day of July 1914; and,

WHEREAS? the City Clerk of the said City of San Diego has published or caused to be published for fifteen days, said notice in the Official Newspaper of the said City of San Diego, in all respects as required by said Resolution No. 17703, which Notice is as follows:

"NOTICE CALLING FOR BIDS FOR THE PURCHASE OF ONE MILLION FIVE HUNDRED THOUSAND DOLLAR WATER BONDS OF THE CITY OF SAN DIEGO, CALIFORNIA.

Pursuant to Resolution No. 17703 adopted by the Common Council of the City of San Diego, California, on the 6th day of July 1914, directing this notice, said Common Council hereby invites sealed bids for the unconditional purchase of all of the water bonds of the City of San Diego, to the amount of One Million Five Hundred Thousand Dollars, authorized to be issued, by and pursuant to Ordinance No. 5605 of the Ordinances of the said City of San Diego, approved on the first day of June 1914, and under and pursuant to the Special Election duly held in the said City of San Diego on the 5th day of May, 1914.

Said bids shall be for the unconditional purchase of all of the said bonds as soon as they are ready for delivery.

Each bid shall be accompanied by the deposit of a certified check for one per cent. of the amount bid, PROVIDED, HOWEVER, that no deposit need exceed the sum of Fifteen Thousand Dollars. Said check shall be certified by a responsible bank in the said City of San Diego, California, and shall be payable to the Treasurer of said City. The amount of said certified check shall be deemed to be liquidated damages in case of the failure of the successful bidder or bidders to accept said bonds and pay therefor the price bid.

Upon the delivery cf, and upon the payment for said bonds, such certified check shall be returned to the bidder furnishing the same.

Said bids are to be delivered to, and received by the said City Clerk of the City of San Diego for the purchase of all of said bonds, up to eleven o'clock A. M., on the 27th day of July, 1914, at his office on the south side of the fourth floor of that certain building known as the City Hall, located on the southwest corner of G and Fifth Streets in the said City of San Diego.

Said Common Council of the said City of San Diego hereby reserves the right to reject any and all bids received, and said Common Council will, on the said 27th day of July, 1914, award said bonds to the highest bidder therefor, or as soon after said bids have been received as the said Common Council can consider the matter, or at such time to which the said

Common Council shall adjour.

Said bonds shall be sold for not less than their par value and accrued interest thereon to the date of delivery..

This Notice is given pursuant to the said Resolution No. 17703 on file in the office of the City Clerk of the said City of San Diego, to which reference is hereby made for further particulars.

Dated at San Diego, California, this 7th day of July 1914.

Allen H. Wright,

(SEAL)

City Clerk of the City of San Diego, California.

AND WHEREAS, full and fair notice of said sale has been given, as required by law, and the said Ordinance No. 5605, and the said Resolution No. 17703; and,

WHEREAS, in pursuance of said Notice, the said SOUTHERN CALIFORNIA MOUNTAIN WATER COMPANY, a corporation organized and existing under and by virtue of the laws of the State of California, with its principal place of business in the County of San Diego, State of California, and strictly in accordance with said Notice, has submitted its bid for the purchase of said bonds, which bid is as follows:

"BID OF THE SOUTHERN CALIFORNIA MOUNTAIN WATER COMPANY FOR THE PURCHASE OF ONE MILLION FIVE HUNDRED THOUSAND DOLLAR WATER BONDS OF THE CITY OF SAN DIEGO.

CALIFOR NIA.

To the Honorable,

The Common Council of the City of San Diego, California.

Gentlemen:- In compliance with the "Notice calling for bids for the purchase of One Million Five Hundred Thousand Dollar Water Bonds of the City of San Diego, California", a copy of which is hereto annexed marked "Exhibit A", and hereby made a part hereof, the Southern California Mountain Water Company, a corporation organized and existing under and by virtue of the laws of the State of California, with its principal place of business in the City of San Diego, California, hereby proposed and agrees to purchase the Water Bonds of the said City of San Diego to the amount of One Million Five Hundred Thousand Dollars, authorized to be issued by and pursuant to Ordinance No. 5605 of the Ordinances of said City of San Diego, approved the first day of June 1914, and under and pursuant to the Special Election duly held in said City of San Diego, on the 5th day of May, 1914, and as described in said Notice calling for said bids for the purchase thereof, and agrees to pay therefor the par value and accrued interest thereon to the date of delivery, said bonds to be taken and paid for as soon as ready for delivery.

This bid is for the unconditional purchase of all of said bonds, as soon as they are ready for delivery, and is accompanied by a check for the sum of Fifteen Thousand Dollars, certified by a responsible bank in the City of San Diego, California, and is made payable to the Treasurer of the said City of San Diego.

The amount of said certified check shall be deemed to be liquidated damages in case of the failure of the said Southern California Mountain Water Company to accept said bonds and pay therefor the price bid, in the event that the said Southern California, Mountain Water Company is the successful bidder therefor.

This bid is made subject to the provisions and conditions contained in said Notice calling for bids for the purchase of said bonds.

IN WITNESS WHEREOF, the said Southern California Mountain Water Company has authorized these presents to be executed in its name, for and on its behalf, and as its act and deed, by its President, and to be attested by its Secretary, this 27th day of July, 1914.

SOUTHERN CALIFORNIA MOUNTAIN WATER COMPANY

By John D. Spreckels

President of the SOUTHERN CALIFORNIA MOUNTAIN

WATER COMPANY.

ATTEST:

A. H. Kayser

Secretary of the SOUTHERN CALIFORNIA MOUNTAIN WATER COMPANY. "

(SEAL)

Then follows a printed copy of the said Notice calling for bids for the purchase of said bonds which is marked "Exhibit A" and attached to said bid.

AND WHEREAS, said bid was accompanied by a certified check for Fifteen Thousand Dollars as required by said Resolution No. 17703 providing for the sale of said Bonds, and by said Notice inviting bids for the purchase of said bonds; and,

WHEREAS, no other bid was made for the purchase of said bonds, or any part thereof; NOW, THEREFORE,

BE IT RESCLVED by the Common Council of the City of San Diego, that the said Bid of said SOUTHERN CALIFORNIA MOUNTAIN WATER COMPANY be, and the same is hereby accepted, and said bonds declared to be and are hereby sold to the said SOUTHERN CALIFORNIA MOUNTAIN WATER COMPANY, said bonds consisting of all of the said ONE MILLION FIVE HUNDRED THOUSAND DOLLAR WATER BONDS of the said City of San Diego, to be issued pursuant to the said Ordinance Number 5605 of the Ordinances of the said City of San Diego, and pursuant to the Special Election so held in the City of San Diego on the said 5th day of May, 1914, being 1520 in number, 1480 of said bonds being of the denomination of \$1000.00, and 40 of said bonds being of the denomination of \$500.00 each; said bonds being sold for their par value of ONE MILLION FIVE HUNDRED THOUSAND DOLLARS, and accrued interest thereon from the first day of July, 1914 to the date of delivery.

That the said City Treasurer of said City of San Diego, is hereby authorized and directed to deliver said Bonds, when properly executed, to the said SOUTHERN CALIFORNIA MOUNTAIN WATER COMPANY, upon the payment to him, the Treasurer of said City of San Diego, for and on account of said City of San Diego, of the said purchase price.

That the said City Clerk of the said City of San Diego be, and he is hereby authorized and empowered and directed to return to the said SOUTHERN CALIFORNIA MOUNTAIN WATER COMPANY, its certified check for Fifteen Thousand Dollars accompanying its bid for the purchase of said bonds, when the said SOUTHERN CALIFORNIA MOUNTAIN WATER COMPANY shall have paid said City Treasurer the said purchase price for said bonds.

I HEREBY CERTIFY that the appropriation made or indebtedness incurred by reason of the provisions of the annexed Resolution, accepting bid of the Southern California Mountain Water Company for One Million, Five Hundred Thousand Dollars water bonds of the City of San Diego, can be made or incurred without the violation of any of the provisions of the Charter of the City of San Diego, California.

Dated this 27 day of July, 1914.

H. L. Moody,

Auditor of the said City of San Diego.

I HEREBY CERTIFY that the above and foregoing is a full, true and correct copy of Resclution No. 17899 of the resolutions of the City of San Diego, California, as adopted by the Common Council of said City on the 27th day of July, 1914.

Allen H. Wright,

CityClerk of the City of San Diego, California.

By yalgues

RESOLUTION NO. 17900.

BE IT RESOLVED, By the Common Council of the City of San Diego, as follows:

That the Auditor be, and he is hereby authorized and directed to issue the following licenses, subject to the regulations of the Police Department, to-wit:

F. S. Scholl, 2nd Hand Dealer, 1526 India Street.

Buono Bros., Pool Hall, 415 Market Street, transfer from 429 Market Street.

- H. E. Crane, Pool & Billiard Hall (9 tables), 120 Broadway.
- A. F. Ries, Peanut & Popcorn Stand, at N. W. Cor. 4th & E during day, and at N. W. Cor. 5th & E during night, as a transfer from John Simpson same location.
- D. A. Garra, Shooting Gallery, S. E. Cor. Newport & Bacon St., Ocean Beach, as a transfer of location from 674-4th Street.

Wm. Brocket, Lunch Stand, N. E. Cor. 4th & G Streets.

Al Ferreira, Auto-for-hire, Cor. 5th & F Sts. and 5th & University Ave., (one car).

W. D. Patterson, Auto-for-hire, N. W. Cor. 3rd & D. Sts. Francis Wilson, Auto-for-hire, South Side of Plaza. Willis Conger, Express Stand, Cor. Herbert & Univ. Ave.

F. D. Becker, Express Stand.

Jacob P. Gatson, Free License Peddle Fruit & Vegetables, (own raising).

Fred Whipple, Ditto.

D. A. Johnson, Ditto.

George Colbert, Free License Peddle Perfume (own make).

- W. H. Briggs, Free License Peddle Notions.
- J. Oswald, Free License Peddle Fruit & Vegetables, (30 days).

Herman Haimsohn, Peddle Fruit & Vegetables.

H. E. Fosdike,

M. Cimil,

Harry Potter,

Fred Moller,

W. T. Burke, Peddle Woolens.

RESOLUTION NO. 17901.

BE IT RESOLVED by the Common Council of the City of San Diego, as follows:

That the Department of Water be, and it is hereby authorized and directed to make the following extensions of mains, to-wit:

2" main in Sterne Street, from 10 feet, E of C of Rosecrans Street, to Lot 4 Block 159, Roseville Addition. Approximately 170 feet: \$15.00 paid on Cash #1996 for installing 70 feet 2" main.

2" main in Birch Street, from 180 feet, E of E line of Woden Street to Lot B, Block 295, Arlington Addition. Approximately 130 feet. \$6.60 paid on Cash #1998 for installing 30 feet 2" main.

RESOLUTION NO. 17902.

BE IT RESOLVED by the Common Council of the City of San Diego, as follows:

That Sampson Street, between the south line of Main Street and the north line of Pierce Avenue, be, and it is hereby declared to be temporarily closed during the exhibition of the Barnum & Bailey's Circus which is to be held on September 17th, 1914.

RESOLUTION NO. 17903.

BE IT RESCLVED by the Common Council of the City of San Diego, as follows:

That the Department of Finance, Ways and Means, be, and it is hereby authorized and directed to pass the claim of Holland Construction Company for work performed in the con-

struction of the Sixth Street Bridge in the sum of \$451.35, being the amount due said Holland Construction Company at this time as recommended by the City Engineeer in Document No. 79494.

Total contract price,

\$4651.70

Less Asphalt Floor, 4560 sq.ft.,

@ 12 cts.

547.20

4104.50

Less 25%

1026.12

3078.38

Previously paid,

2627.03

Amount due to date,

451.35

RESOLUTION NO.

BE IT RESOLVED by the Common council of the City of San Diego, as follows:

That H. Riley, be, and he is hereby granted permission to carry a Banner on Streets for "Crown Dental Company" for a period of five (5) days, subject to the regulations of the Police Department.

RESOLUTION NO.

BE IT RESCLVED by the Common Council of the City of San Diego, as follows:

That the License now held by Wirtz Auto Service, per A. J. Wirtz, as Auto Solicitor, being numbered sixty-five (65), be, and it is hereby revoked for reasons as set forth in Document No. 79493.

RESOLUTION NO. 17906.

BE IT RESOLVED by the Common Council of the City of San Diego, as follows:

That the Stiles Poultry Supply Company, be, and it is hereby granted permission to paint a sign on the sidewalk in front of store 414-430 Sixth Street as petitioned for in Document No. 79403.

RESOLUTION NO. 17907.

BE IT RESOLVED by the Common Council of the City of San Diego, as follows:

That the Chief of Police, be, and he is hereby authorized to issue Permit No. 34 to M. L. Hergfield, Manager Paris Dye Wks; residing at 1966 Logan Ave. to carry concealed a pistol or revolver, for his own protection only, said permit to expire on the 8th day of July, 1915, and subject to revocation at any time for cause.

I HEREBY CERTIFY that the above and foregoing areafull, true and correct copies of Resolutions Nos. 17900, 17901, 17902, 17903, 17904, 17905, 17906 and 17907 of the resolutions of the City of San Diego, California, as adopted by the Common Council of said City on the 29th day of July, 1914.

Allen H. Wright,

City Clerk of the City of San Diego, California.

RESOLUTION OF INTENTION NO. 17908.

Redwood Street.

RESOLVED, that it is the intention of the Common Council of the City of San Diego, California, to order the following street work to be done, to-wit:

The grading, to the official grade thereof, of REDWOOD STREET, in said City, for the entire width of said street, from property line to property line, from the west line of

Thirty-first Street to a line 100 feet east from the east line of Herman Avenue, in said City, produced south, including the entire width and length of the intersection of said Redwood Street with Thirty-first Street, and also including the entire length and width of all terminations of streets in said Redwood Street, between said points, and also including the entire length and width of all terminations of alleys in said Redwood Street, between said points, according to the specifications therefor contained in Ordinance No. 3510 of the Ordinances of said City, and as shown upon the plans and drawings contained in Document No. 79290, on file in the office of the City Clerk of said City, and copies of which are on file in the office of the City Engineer of said City.

And also, as a part of said work, the construction across said Redwood Street, at its intersection with Thirty-first Street, of one sixteen-inch double-strength cement pipe culvert, 121 feet in length, together with its accessories, commencing at a point on the north line of the intersection of said Redwood Street with said Thirty-first Street distant 47.2 feet easterly from the west line of said Thirty-first Street; running thence southeast-erly across said intersection and along and across said Redwood Street a distance of 121 feet.

Also the construction at the curb line at the northeast corner of the intersection of said Redwood Street with Thirty-first Street of one concrete catch-basin.

Also the construction of two twelve-inch double-strength concrete pipes, together with their accessories, one of said concrete pipes to be 26 feet in length and the other to be 6 feet in length, leading from said catch basin into the sixteen-inch cement pipe culvert above described, all as shown upon and according to the plans and drawings and specifications therefor contained in said Document No. 79290.

All of said plans and drawings and specifications contained in said Document No. 79290 are hereby approved and adopted as the plans and drawings and specifications to be followed in connection with the specifications contained in said Ordinance No. 3510, in said grading of and said work upon said Redwood Street, between said points, and by reference thereto all said plans and drawings and specifications contained in said Document No. 79290, and said specifications contained in said ordinance No. 3510 are incorporated herein and made a part hereof.

The said Common Council hereby determines that serial bonds bearing interest at the rate of seven per cent. per annum shall be issued to represent assessments of twenty-five dollars or over for the cost of said work or improvement. Said serial bonds shall extend over a period of nine years from the second day of January next succeeding their issuance, and an even annual proportion of the principal sum thereof shall be payable by coupon, on the second day of January, every year after their date, until the whole is paid, and the interest shall be payable semi-annually, by coupon, on the second days of January and July, respectively, of each year, at the rate of seven per cent. per annum on all sums unpaid, until the whole of said principal and interest are paid. Said bonds shall be issued in accordance with the provisions of an Act of the Legislature of the State of California, entitled, "An Act to Provide a System of Street Improvement Bonds to Represent Certain Assessments for the Cost of Street Work and Improvement Within Municipalities, and also for the Payment of such Bonds," approved February 27th, 1893, and of all acts supplementary thereto, or amendatory thereof. And said Common Council hereby determines that said serial bonds shall be issued to represent the expenses of said work or improvement.

That the contemplated work of improvement, hereinbefore mentioned, is in the opinion of said Common Council of more than local and ordinary public benefit, and the expense of said work and improvement is made chargeable upon the district hereinafter described, and said Common Council does hereby declare said district to be the district benefited by said work and improvement, and to be assessed to pay the costs and expenses thereof. Said district is described as follows, to-wit: All that real property in the said City of San

Diego, included within the following exterior boundry lines, to-wit:

Beginning at a point on the north line of Redwood Street distant 125 feet east from the east line of Herman Avenue; thence north on a line parallel to and distant 125 feet east from the east line of Herman Avenue to a point distant 300 feet north from the north line of Redwood Street; thence west on a line parallel to and distant 300 feet north from the north line of Redwood Street to a point distant 130 feet west from the west line of Thirtyfirst Street; thence south on a line parallel to and distant 130 feet west from the west line of Thirty-first Street to an intersection with the north line of Redwood Street; thence southwesterly to a point on the south line of Redwood Street distant 300 feet west from the west line of Thirty-first Street; thence south on a line parallel to and distant 300 feet west from the west line of Thirty-first Street to a point distant 130 feet south from the south line of Redwood Street; thence east on a line parallel to and distant 130 feet south from the south line of Redwood Street to a point distant 425 feet east from the east line of Thirty-first Street; thence north on a line parallel to and distant 425feet east from the east line of Thirty-first Street to an intersection with the south line of Redwood Street; thence northeasterly to the point or place of beginning, excepting therefrom all public streets, roads, alleys, avenues and highways.

A plat of which said district, indicating by a boundary line the extent of the territory included in said assessment district, approved by this Common Council, is on file in the office of the City Engineer of said City; reference to which is hereby made.

That the Evening Tribune, a daily newspaper published and circulated, and of general circulation, in the said City of San Diego, be, and it is hereby designated as the newspaper in which this Resolution of Intention shall be published by two insertions, and the notice of the passage thereof shall be published by two insertions, in the manner and by the persons required by law.

That the Clerk of the said City of San Diego be, and he is hereby directed to post this Resolution conspicuously for two days on or near the chamber door of the said Common Council, and to cause the same to be published by two insertions in said daily newspaper in the manner required by law.

That the Street Superintendent of the said City of San Diego shall, after the passage of this Resolution of Intention, cause to be conspicuously posted along all streets and parts of streets and other public places and rights of way where the work and improvement hereinbefore described is to be done and made, notices of the passage of this Resolution, in the manner and in the form required by law, and shall also cause a notice similar in substance to be published by two insertions in said daily newspaper, in the manner required by law, and thereupon said Superintendent of Streets shall cause to be filed in the office of the City Clerk of said City, affidavits showing the posting and publication of the said notices of street work.

That the City Clerk of said City be, and he is hereby directed, immediately upon the passage of this Resolution of Intention, to mail, with postage thereon prepaid, to each property owner whose property is to be assessed to pay the costs and expenses of said improvement, a postal card containing notice of the passage of this Resolution, designating the location and limits of the improvement provided for herein, and referring to this resolution for particulars, and stating that property belonging to such owner is to be assessed for said improvement, all in the manner, substance and form as prescribed by law; and thereupon said Clerk shall cause to be filed affidavits in proof of such mailing.

Passed and adopted by the said Common Council of the said City of San Diego, California, this 3rd day of August, 1914, by the following vote, to-wit:

AYES---COUNCILMEN Schmidt, Manney, Benbough, Adams and Fay.

NOES---NONE.

ABSENT-NONE

Herbert R. Fay,

President of the Common Council of the City of San Diego, California.

I HEREBY CERTIFY that the above and foregoing Resolution of Intention was passed by the Common Council of the said City of San Diego, at the time and by the vote above stated.

Allen H. Wright,

City Clerk of the City of San Diego, California, and Ex-Officio Clerk of the Common Council of the City of San Diego.

(SEAL)

By W. E. Bartlett Deputy.

I HEREBY CERTIFY that the above and foregoing is a full, true and correct copy of Resolution No. 17908 of the resolutions of the City of San Diego, California, as adopted by the Common Council of said City on the 3rd day of August, 1914.

AllenH. Wright,

City Clerk of the City of San Diego, California.

RESOLUTION OF INTENTION NO. 17909.

Thirty-first Street.

RESOLVED, that it is the intention of the Common Council of the City of San Diego, California, to order the following street work to be done, to-wit:

The grading, to the official grade thereof, of Thirty-first Street, in said City, for the entire width of said street, from property line to property line, from the north line of Redwood Street to the south line of Myrtle Avenue, including the entire width and length of all intersections of streets with said Thirty-first Street between said points, according to the plans, drawings and typical cross-sections and specifications therefor contained in Document No. 79177, on file in the office of the City Clerk of said City, and copies of which are on file in the office of the City Engineer of said City.

And also, as a part of said work, the construction across said Thirty-first Street of one sixteen-inch double-strength cement pipe culvert 210 feet in length, commencing at a point on the north line of Redwood Street 17.8 feet west from the east line of said Thirty-first Street, running thence in a northwesterly direction along and across said Thirty-first Street a distance of 210 feet, together with its accessories, as shown upon and according to the plans and drawings and specifications therefor contained in said Document No. 79177.

All of said plans, drawings and typical cross-sections and specifications contained in said Document No. 79177 are hereby approved and adopted as the plans, drawings and typical cross-sections and specifications to be followed in said grading of and said work upon said Thirty-first Street between said points, and by reference thereto all of said plans, drawings and typical cross-sections and specifications contained in said Document No. 79177 are incorporated herein and made a part hereof.

The said Common Council hereby determines that serial bonds bearing interest at the rate of seven per cent. per annum shall be issued to represent assessments of twenty-five dollars or over for the cost of said work or improvement. Said serial bonds shall extend over a period of nine years from the second day of January next succeeding their issuance, and an even annual proportion of the principal sum thereof shall be payable by coupon, on the second day of January, every year after their date, until the whole is paid, and the interest shall be payable semi-annually, by coupon, on the second days of January and July, respectively, of each year, at the rate of seven per cent. per annum onall sums unpaid, until the whole of said principal and interest are paid. Said bonds shall be issued in accordance with the provisions of an Act of the Legislature of the State of California, en-

titled "An Act to Provide a System of Street Improvement Bonds to Represent Certain Assessments for the Cost of Street Work and Improvement Within Municipalities, and also for the Payment of such Bonds," approved February 27th, 1893, and of all acts supplementary thereto or amendatory thereof. And said Common Council hereby determines that said serial bonds shall be issued to represent the expenses of said work or improvement.

That the contemplated work of improvement, hereinbefore mentioned, is in the opinion of said Common Council of more than local and ordinary public benefit, and the expense of said work and improvement is made chargeable upon the district hereinafter described, and said Common Council does hereby declare said district to be the district benefited by said work and improvement, and to be assessed to pay the costs and expenses thereof. Said district is described as follows, to-wit: All that real property in the said City of San Diego, included within the following exterior boundry lines, to-wit:

Beginning at a point on the north line of Redwood Street distant 130 feet east from the east line of Thirty-first Street; thence north on a line parallel to and distant 130 feet east from the east line of Thirty-first Street to an intersection with the south line of Myrtle Avenue; thence west along the south line of Myrtle Avenue to a point distant 130 feet west from the west line of Thirty-first Street; thence south on a line parallel to and distant 130 feet west from the west line of Thirty-first Street to an intersection with the north line of Redwood Street; thence east along the north line of Redwood Street to the point or place of beginning, excepting therefrom all public streets, roads, alleys, avenues and highways.

A plat of which said district, indicating by a boundary line the extent of the territory included in said assessment district, approved by this Common Council, is on file in the office of the City Engineer of said City; reference to which is hereby made.

That the Evening Tribune, a daily newspaper published and circulated, and of general circulation, in the said City of San Diego, be, and it is hereby designated as the newspaper in which this Resolution of Intention shall be published by two insertions, and the notice of the passage thereof shall be published by two insertions, in the manner and by the persons required by law.

That the Clerk of the said City of San Diego be, and he is hereby directed to post this Resolution conspicuously for two days on or near the chamber door of the said Common Council, and to cause the same to be published by two insertions in saiddaily newspaper in the manner required by law.

That the Street Superintendent of the said City of San Diego shall, after the passage of this Resolution of Intention, cause to be conspicuously posted along all streets and parts of streets and other public places and rights of way where the work and improvement herein-before described is to be done and made, notices of the passage of this Resolution, in the manner and in the form required by law, and shall also cause a notice similar in substance to be published by two insertions in said daily newspaper, in the manner required by law, and thereupon said Superintendent of Streets shall cause to be filed in the office of the City Clerk of said City, affidavits showing the posting and publication of the said notices of street work.

That the City Clerk of said City be, and he is hereby directed, immediately upon the passage of this Resolution of Intention, to mail, with postage thereon prepaid, to each property owner whose property is to be assessed to pay the costs and expenses of said improvement, a postal card containing notice of the passage of this Resolution, designating the location and limits of the improvement provided for herein, and referring to this resolution for particulars, and stating that property belonging to such owner is to be assessed for said improvement, all in the manner, substance and form as prescribed by law; and thereupon said Clerk shall cause to be filed affidavits in proof of such mailing.

Passed and adopted by the said Common Council of the said City of San Diego, California, this 3rd day of August, 1914, by the following vote, to-wit:

AYES --- COUNCILMEN Schmidt, Manney, Benbough, Adams and Fay.

NOES---NONE.

ABSENT-NONE.

Herbert R. Fay,

President of the Common Council of the City of
San Diego, California.

I HEREBY CERTIFY that the above and foregoing Resolution of Intention was passed by the Common Council of the said City of San Diego, at the time and by the vote above stated.

Allen H. Wright,

City Clerk of the City of San Diego, California, and Ex-Officio

(SEAL)

By W. E. Bartlett Deputy.

I HEREBY CERTIFY that the above and foregoing is a full, true and correct copy of Resolution No. 17909 of the resolutions of the City of San Diego, California, as adopted by the Common Council of said City on the 3rd day of August, 1914.

Allen H. Wright,

City Clerk of the City of San Diego, California.

By Macques Depu

RESOLUTION OF INTENTION NO. 17910.

Wellborn Street and Torrence Street.

RESOLVED, that it is the intention of the Common Council of the City of San Diego, California, to order the following street work to be done, to-wit:

The grading, to the official grade thereof, of Wellborn Street, in said City, for the entire widthof said Street, from property line to property line, from a point 70 feet southwesterly from the southwesterly line of Torrence Street to the easterly line of Middle-town Addition to said City, including the entire width and length of all intersections of streets with said Wellborn Street, between said points, according to the specifications therefor contained in Ordinance No. 3510of the Ordinances of said City, and as shown on the plans, drawings and typical cross-sections contained in Document No. 79050 on file in the office of the City Clerk of said City, and copies of which are on file in the office of the City Engineer of said City.

And also, as a part of said work, the grading to the official grade thereof, of Torrence Street, in said City, for the entire width of said street, from property line to property line, from the easterly line of Middlet own Addition to said City, to a point 250 feet northwesterly of the northwesterly line of Wellborn Street, including the entire width and length of the intersection of Fremont Street with said Torrence Street, and excepting the entire width and length of the intersection of Wellborn Street with said Torrence Street, according to the specifications therefor contained in Ordinance No. 3510 of the Ordinances of said City, and as shown upon the plans, drawings and typical cross-sections contained in Document No. 79050 on file in the office of the City Clerk of said City, and copies of which are on file in the office of the City Engineer of said City.

And also, as a part of said work, the construction across said Torrence Street, at a point 167.5 feet northwesterly from the northwesterly line of Fremont Street, of one fourteeninch, double-strength cement pipe culvert 176 feet in length, together with its accessories; also, as a part of said work, the construction at a point at the curb line on the northwesterly side of Torrence Street distant 150 feet northwesterly from the northwesterly line of Fremont Street, of one concrete catch basin, and also the construction of one ten-inch.

single-strength cement pipe 6 feet in length, and one ten-inch single-strength cement pipe 18 feet in length, together with their accessories, leading from said catch basin to the fourteen-inch culvert above described.

And also, as a part of said work, the construction at a point at the southwesterly line of said Torrence Street, distant 150 feet northwesterly from the northwesterly line of Fremont Street, of one concrete catch basin, and also the construction of one ten-inch single-strength cement pipe 20 feet in length, and one ten-inch, single-strength cement pipe 28 feet in length, together withtheir accessories, leading from said last mentioned catch-basin into said fourteen-inch cement culvert first above described, all as shown upon the plans, drawings and typical cross-sections and specifications therefor contained in said Document No. 79050.

All of said plans, drawings and typical cross-sections and specifications contained in said Document No. 79050 are hereby approved and adopted as the plans, drawings and typical cross-sections and specifications to be followed in connection with the specifications contained in said Ordinance No. 3510 in said grading of, and said work upon, said Wellborn Street and said Torrence Street, between the said points, and by reference thereto all of said plans, drawings and typical cross-sections and specifications contained in said Document No. 79050 and said specifications contained in said Ordinance No. 3510 are incorporated herein and made a part hereof.

The said Common Council hereby determines that serial bonds bearing interest at the rate of seven per cent. per annum shall be issued to represent assessments of twenty-five dollars or over for the cost of said work or improvement. Said serial bonds shall extend over a period of nine years from the second day of January next succeeding their issuance, and an even annual proportion of the principal sum thereof shall be payable by coupon, on the second day of January, every year after their date, until the whole is paid, and the interest shall be payable semi-annually, by coupon, on the second days of January and July, respectively, of each year, at the rate of seven per cent. per annum on all sums unpaid, until the whole of said principal and interest are paid. Said bonds shall be issued in accordance with the provisions of an Act of the Legislature of the State of California, entitled, "An Act to Provide a System of Street Improvement Bonds to Represent Certain Assessments for the Cost of Street Work and Improvement Within Municipalities, and also for the Payment of such Bonds," approved February 27th, 1893, and of all acts supplementary thereto, or amendatory thereof. And said Common Council hereby determines that said serial bonds shall be issued to represent the expenses of said work or improvement.

That the contemplated work of improvement, hereinbefore mentioned, is in the opinion of said Common Council of more than local and ordinary public benefit, and the expense of said work and improvement is made chargeable upon the district hereinafter described, and said Common Council does hereby declare said district to be the district benefited by said work and improvement, and to be assessed to pay the costs and expenses thereof. Said district is described as follows, to-wit: All that real property in the said City of San Diego, included within the following exterior boundry lines, to-wit:

Beginning at a point on the southwesterly line of Tupper Street distant 150 feet northwesterly from the northwesterly line of Wellborn Street produced northeasterly; thence southwesterly on a line parallel to and distant 150 feet northwesterly from the northwesterly line of Wellborn Street produced northeasterly and the northwesterly line of Wellborn Street to a point distant 107 feet northeasterly from the northeasterly line of Torrence Street; thence northwesterly on a line parallel to and distant 107 feet northwesterly from the northwesterly line of Torrence Street to a point distant 250 feet northwesterly from the northwesterly line of Wellborn Street; thence southwesterly on a line parallel to and distant 250 feet northwesterly from the northwesterly line of Wellborn Street to a point distant 100

feet southwesterly from the southwesterly line of Torrence Street; thence southeasterly on a line parallel to and distant 100 feet southwesterly from the southwesterly line of Torrence Street and said southwesterly line produced southeasterly to an intersection with the easterly line of Middletown Addition; thence northerly along the easterly line of Middletown Addition to the northerly corner of Block 68, Middletown Addition; thence westerly to a point on the northwesterly line of Fremont Street distant 107 feet northeasterly from the northeasterly line of Torrence Street; thence northwesterly on a line parallel to and distant 107 feet northeasterly from the northeasterly line of Torrence Street to a point distant 150 feet southeasterly from the southeasterly line of Wellborn Street; thence northeasterly on a line parallel to and distant 150 feet southeasterly from the southeasterly line of Wellborn Street; thence northeasterly along the easterly line of Middletown Addition; thence northerly along the easterly line of Middletown Addition to an intersection with the southwesterly line of Tupper Street; thence northwesterly along the southwesterly line of Tupper Street to the point or place of beginning, excepting therefrom all public streets, roads, alleys, avenues and highways.

A plat of which said district, indicating by a boundary line the extent of the territory included in said assessment district, approved by this Common Council, is on file in the office of the City Engineer of said City; reference to which is hereby made.

That the Evening Tribune, a daily newspaper published and circulated, and of general circulation, in the said City of San Diego, be, and it is hereby designated as the newspaper in which this Resolution of Intention shall be published by two insertions, and the notice of the passage thereof shall be published by two insertions, in the manner and by the persons required by law.

That the Clerk of the said City of San Diego be, and he is hereby directed to post this Resolution conspicuously for two days on or near the chamber door of the said Common Council, and to cause the same to be published by two insertions in said daily newspaper in the manner required by law.

That the Street Superintendent of the said City of San Diego shall, after the passage of this Resolution of Intention, cause to be conspicuously posted along all streets and parts of streets and other public places and rights of way where the work and improvement here inbefore described is to be done and made, notices of the passage of this Resolution, in the manner and in the form required by law, and shall also cause a notice similar in substance to be published by two insertions in said daily newspaper, in the manner required by law, and thereupon said Superintendent of Streets shall cause to be filed in the office of the City Clerk of said City, affidavits showing the posting and publication of the said notices of street work.

That the City Clerk of said City be, and he is hereby directed, immediately upon the passage of this Resolution of Intention, to mail, with postage thereon prepaid, to each property owner whose property is to be assessed to pay the costs and expenses of said improvement, a postal card containing notice of the passage of this Resolution, designating the location and limits of the improvement provided for herein, and referring to this resolution for particulars, and stating that property belonging to such owner is to be assessed for said improvement, all in the manner, substance and form as prescribed by law; and thereupon said Clerk shall cause to be filed affidavits in proof of such mailing.

Passed and adopted by the said Common Council of the said City of San Diego, California, this 3rd day of August, 1914, by the following vote, to-wit:

AYES---COUNCIIMEN Schmidt, Manney, Benbough, Adams and Fay.

NOES --- N CNE.

ABSENT-NONE.

President of the Common Council of the City of San Diego, California.

I HEREBY CERTIFY that the above and foregoing Resolution of Intention was passed by the Common Council of the said City of San Diego, at the time and by the vote above stated.

Allen H. Wright,

City Clerk of the City of San Diego, California, and Ex-Officio

Clerk of the Common Council of the City of San Diego.

(SEAL)

By W. E. Bartlett Deputy.

I HEREBY CERTIFY that the above and foregoing is a full, true and correct copy of Resolution No. 17910 of the resolutions of the City of San Diego, California, as adopted by the Common Council of said City on the 3rd day of August, 1914.

Allen H. Wright,

City Clerk of the City of San Diego, California.

By Jacques Deput

RESOLUTION ORDERING WORK NO. 17911.

Sewer in First Street.

RESCLVED By the Common Council of the City of San Diego, California, that the public interest and convenience require the work hereinafter described to be done, and therefore the said Common Council hereby orders the following work and improvement to be done, to-wit:

The construction of a six-inch salt glazed vitrified pipe sewer, together with its accessories, said sewer commencing at the present man-hole located at the intersection of the center line of Laurel Street with the west line of First Street, running thence northeasterly to the north line of Laurel Street, thence north along the center line of First Street, to a point 210 feet north from the north line of Laurel Street, in the City of San Diego, California.

All of said work to be done as shown upon and according to the plans, drawings and typical cross-sections and specifications therefor contained in Document No. 69817, on file in the office of the City Clerk of said City, and copies of which are on file in the office of the City Engineer of said City, and by reference thereto said plans, drawings and typical cross-sections and specifications contained in said Document No. 69817 are incorporated herein and made a part hereof.

The costs and expenses of said work and improvement are to be assessed upon the district which is more particularly described in Resolution of Intention No. 17422.

For further particulars, reference is hereby made to said Resolution of Intention No. 17422.

The Evening Tribune, a daily newspaper published and circulated and of general circulation in said City of San Diego, is hereby designated as the newspaper in which this Resolution Ordering Work, and the notice of said work inviting sealed proposals for doing the same, shall be published, in the manner and form, and by the persons required by law.

The Clerk of the said City of San Diego is hereby directed to post conspicuously for five days, on or near the chamber door of the said Common Council, in the manner and form required by law, a notice with specifications inviting sealed proposals or bids for doing said work; and said Clerk is hereby directed to publish, for two days in said newspaper in the manner and form required by law, a notice of said work, inviting sealed proposals or bids for doing the said work, and referring to the specifications posted or on file. Said notice shall require either a certified check or bond, as prescribed by law, for an amount not less than ten per cent. of the aggregate of the proposal.

Said Clerk of the said city of San Diego is also directed to publish for two days in said newspaper, in the manner required by law, this resolution ordering work.

Passed and adopted by the Common Council of the said City of San Diego, California, this 3rd day of August, 1914, by the following vote, to-wit:

AYES --- COUNCILMEN Schmidt, Manney, Benbough, Adams and Fay.

NOES---NONE.

ABSENT-NONE:

Herbert R. Fay,

President of the common Council of the City of San Diego, California.

I HEREBY CERTIFY that the above and foregoing Resolution Ordering Work was passed by the Common Council of the said City of San Diego, at the time and by the vote, above stated.

Allen H. Wright,

City Clerk of the City of San Diego, California, and Ex-Officio Clerk of the Common Council of the City of San Diego.

(SEAL)

By W. E. Bartlett Deputy.

I HEREBY CERTIFY that the above and foregoing is a full, true and correct copy of Resolution No. 17911 of the resolutions of the City of San Diego, California, as adopted by the Common Council of said City on the 3rd day of August, 1914.

Allen H. Wright,

City Clerk of the City of San Diego, California.

By Ya Jacques Deput y

RESOLUTION NO. 17912.

ADOPTING MAP OF GLENMORE, BEING A SUBDIVISION OF A PORTION OF PUEBLO LOT 281
OF THE FUEBLO LANDS OF SAN DIEGO, SAN DIEGO COUNTY, CALIFORNIA, AND ACCEPTING
THE STREETS THEREIN.

BE IT RESOLVED, By the Common Council of the City of San Diego, as follows:

Said Common Council hereby find that that certain map entitled, "Glenmore, being a subdivision of a portion of Pueblo Lot 281 of the Pueblo Lands of San Diego, San Diego County, California, and more particularly described as follows:

Pueblo Lot 281.

Beginning at the most northerly corner of said Pueblo Lot 281, thence S 36° 19' W.
660.12 feet to the most westerly corner; thence S 53° 51' E. 484.0 feet to a point (from whence the most southerly corner of said Pueblo Lot 281 bears south 53° 51' E 179.0 feet); thence N 82° 41' E 246.93 feet to a point on the southeasterly boundary of said Pueblo Lot 281; thence N 36° 13' E 114.58 feet to the northwesterly right of way line of the L. A. & S. D. B. Ry.; thence along the said right of way line N 17° 32' W 634.5 feet to the northeasterly boundary of said Pueblo Lot 281; thence along said boundary N 53° 51' W. 150.53 feet to the place of beginning; surveyed by Will S. King C. E.", is made in the manner and form prescribed by law and conforms to the surrounding surveys; and that said map and the subdivision of land shown thereon is hereby allowed; and said Common Council hereby accepts on behalf of the public the following streets shown on said map, to-wit: Ithica Street, Maurice Street and Cecil Street, and the unnamed alleys as shown on said map within said subdivision. And said Ithica Street, Maurice Street and Cecil Street are hereby declared to be public streets and together with the said unnamed alleys dedicated to the public use.

The Clerk of said City is hereby authorized and directed to endorse upon said map as and for the act of this Common Council that said Streets and unnamed alleys are accepted on behalf of the public as hereinbefore stated.

Passed and adopted by the said Common Council of the said City of San Diego, California, this 3rd day of August, 1914, by the following vote, to-wit:

AYES---COUNCILMEN Schmidt, Manney, Benbough, Adams and Fay.

NOES---NONE.

ABSENT-NONE.

Herbert R. Fay,

President of the Common Council of the City of San Diego, California.

I HEREBY CERTIFY that the above and foregoing Resolution was passed by the Common Council of the said City of San Diego, at the time and by the vote, above stated.

Allen H. Wright,

City clerk of the City of San Diego, California, and Ex-Officio Clerk of the Common Council of the City of San Diego.

(SEAL)

By W. E. Bartlett Deputy.

I HEREBY CERTIFY that the above and foregoing is a full, true and correct copy of Resolution No. 17912 of the resolutions of the City of San Diego, California, as adopted by the Common Council of said City on the 3rd day of August, 1914.

Allen H. Wright,

City Clerk of the City of San Diego, California.

Tel Jacob Deput

RESOLUTION NO. 17913.

ADOPTING MAP OF TECCLOTE GARDEN TRACT, BEING A SUBDIVISION OF A PORTION OF PUEBLO LOT 265 OF THE PUEBLO LANDS OF THE CITY OF SAN DIEGO.

AND ACCEPTING THE STREETS THEREIN.

BE IT RESOLVED, By the Common Council of the City of San Diego, as follows:
Said Common Council hereby find that that certain map entitled, "Tecolote Garden
Tract, being a subdivision of a portion of Pueblo Lot 265 of the Pueblo Lands of San Diego,
and more particularly described, to-wit: Beginning at a point on the northwesterly boundary
of said Pueblo Lot 265 from whence the most westerly corner of said Pueblo Lot bears S 36°
05' W, 294.7 feet; thence N 36° 05' E, 692.38 feet; thence S 53° 55' E, 114.7 feet; thence
S 36° 05' W, 318.96 feet; thence N 53° 55' W, 324.7 feet to the place of beginning", surveyed
December 17, 1913, by Will S. King, Surveyor, is made in the manner and form prescribed by
law, and conforms to the surrounding surveys; and that said map and the subdivision of land
shown thereon is hereby allowed; and said Common Council hereby accepts on behalf of the
public the following Streets shown on said map, to-wit: Margin Street and Empire Street.

And said Margin Street and Empire Street are hereby declared to be public streets and dedicated to the public use.

The Clerk of said City is hereby authorized and directed to endorse upon said map as and for the act of this Common Council that said streets are accepted on behalf of the public as hereinbefore stated.

Passed and adopted by the said Common Council of the said City of San Diego, California, this 3rd day of August, 1914, by the following vote, to-wit:

AYES---COUNCILMEN Schmidt, Manney, Benbough, Adams and Fay.

NOES---NONE.

ABSENT-NONE.

Herbert R. Fay.

President of the Common Council of the City of San Diego, California.

I HEREBY CERTIFY that the above and foregoing Resolution was passed by the Common Council of the said City of San Diego, at the time and by the vote, above stated.

Allen H. Wright,

City Clerk of the City of San Diego, California, and Ex-Officio

Clerk of the Common Council of the City of San Diego.

(SEAL)

By W. E. Bartlett Deputy.

I HEREBY CERTIFY that the above and foregoing is a full, true and correct copy of Resolution No. 17913 of the resolutions of the City of San Diego, California, as adopted by the Common Council of said City on the 3rd day of August, 1914.

Allen H. Wright,

City Clerk of the City of San Diego, California.

By Jacques Dep

RESOLUTION NO. 17914.

BE IT RESOLVED by the Common Council of the City of San Diego as follows:

That the Department of Water be and hereby is authorized and directed to lower the 12-inch cast iron water main at the foot of Fifth Street where same crosses Arctic Street at the Santa Fe Right of Way, a distance of approximately 100 feet.

That the expenses incurred by reason of lowering said water main be borne by the General Fund of the City of San Diego.

RESOLUTION NO. 17915.

BE IT RESCLVED by the Common Council of the City of San Diego, as follows:

That the sum of one dollar (1.00) be and it is hereby authorized to be paid to the
San Diego Electrical Co. on wiring permit #12117 account of having overpaid that amount.

RESOLUTION NO. 17916.

BE IT RESOLVED by the Common Council of the City of San Diego as follows:

That the Chief Clerk of the Department of Water be and he is hereby authorized to make application and qualify as Notary Public for and in the Department of Water, the expense amounting to not over \$22.00 to be refunded to said Chief Clerk from the Water Fund.

RESOLUTION NO. 17917.

BE IT RESOLVED by the Common Council of the City of San Diego, as follows:

That the City Engineer is hereby directed to furnish the Common Council with a diagram of the property affected and benefited by the work and improvement on the sewer in the alley between Grimm Street and Thirty-first Street from Upas Street to the center line of the alley running east and west through Block 2 of Hartley's North Park and along 210 feet of said east and west alley, in said City of San Diego, as particularly described in Resolution of Intention No. 17058 and to be assessed to pay the expenses thereof.

RESOLUTION NO. 17918.

BE IT RESCLVED, By the Common Council of the City of San Diego as follows:

That the diagram of the property affected or benefited by the proposed work or improvement to be done on Bacon Street, from the northeasterly curb line of Brighton Avenue to a point 115 feet northeasterly from the northeasterly line of Locust Street; thence northeasterly across said Bacon Street and across West Point Loma Boulevard a distance of 190 feet, in said City of San Diego, as described in Resolution No. 16341 and to be assessed to pay the expenses thereof, which said diagram has been made by the City Engineer of the City of San Diego, California, pursuant to directions from this Common Council, and which said diagram is dated August 3, 1914, be, and the same hereby is approved.

And the Clerk of said city is directed at the same time of this approval, to certify the fact and date thereof, and to immediately deliver said diagram so certified to the Superintendent of Streets of said city.

RESOLUTION NO. 17919.

BE IT RESOLVED, By the Common Council of the City of San Diego as follows:

That the diagram of the property affected or benefited by the proposed work or improvement to be done on the sewer in the alley between Grimm Street and Thirty-first Street from Upas Street to the center line of the alley running east and west through Block 2 of Hartley's North Park and along 210 feet of said east and west alley, in said City of San Diego, as described in Resolution No. 17058 and to be assessed to pay the expenses thereof, which said diagram has been made by the City Engineer of the City of San Diego, California, pursuant to directions from this Common Council, and which said diagram is dated August 3, 1914, be, and the same hereby is approved.

And the Clerk of said city is directed at the same time of this approval, to certify the fact and date thereof, and to immediately deliver said diagram so certified to the Superintendent of Streets of said city.

RESOLUTION NO. 17920.

BE ITERES OLVED by the Common Council of the City of San Diego, as follows:

That the Engineer be and he is hereby authorized and directed to submit elevations to establish the grade of San Antonio Avemue, between Rogers Street and the U.S. Military Reservation Line.

RESOLUTION NO. 17921.

BE IT RESOLVED by the Common Council of the City of San Diego as follows:

That permission be and it is hereby granted to King George Hotel to paint the sign "NO PARKING HERE" on the curb on the north side of E Street, for a distance of Fifty feet east from the northeast corner of Seventh and E Streets, provided, this permission be subject to revocation at any time for cause.

RESOLUTION NO. 17922.

BE IT RESOLVED by the Common Council of the City of San Diego as follows:

That the following promotions be and they are hereby made in the San Diego Fire

Department, to-wit:-

- F. Hayman, from Fireman second class to Fireman of First Class
- F. L. Carmell, from Probation to Fireman of second class
- J. D. Crabtree, from Probation to Fireman of second class
- B. Diffenbaugh, from Probation to Fireman second class
- W. R. Woodson, from Probation to Fireman second class.

RESOLUTION NO. 17923.

BE IT RESOLVED by the Common Council of the City of San Diego as follows:

That A. J. Carson and J. W. Westfall be and they are hereby promoted from Probationary Patrolmen to regular Patrolmen, in the Police Department of the City of San Diego, California, such promotion to date from the 1st day of August, 1914.

RESOLUTION NO. 17924.

BE IT RESOLVED by the Common Council of the City of San Diego as follows:

That the Chief of Police be and he is hereby authorized and directed to disburse the reward of \$100.00 paid by the State of Arizona for the arrest of one Alfonzo Fulgenzi, charged with murder, who escaped from the State Prison at Florence, Arizona as follows:--

That one Third of said \$100.00 be deducted and placed to the credit of the Police Relief Association, and the remaining two thirds be divided between Sergeant Fish, P. J.

Hayes and J. T. Peterson, arresting officers.

RESOLUTION NO. 17925.

BE IT RESOLVED by the Common Council of the City of San Diego as follows:

That the Auditor be and he is hereby authorized and directed to issue a License to Barnum & Bailey, to conduct a Circus on the 17th day of September, 1914, said circus to have a seating capacity under 6000.

RESOLUTION NO. 17926.

BE IT RESOLVED by the Common Council of the City of San Diego as follows:

That the Auditor be and he is hereby authorized and directed to issue the following licenses, subject to revocation at any time for cause, and subject to regulation by the Police Department:-

R. R. Johnson, Second hand dealer at 118 West Broadway

Anna Rebekah Lodge #137 I. O. O. F. free social dance for one month

Hotel Nye, Runner, Francis Wilson

Tourist Sight Seeing Co. auto stand on Plaza

Thomas J. Perry, Auto stand S. W. corner 5th and H Streets.

W. Ganopulos, fruit and vegetables, to date from July 15th, 1914.

Hoo Lin, fruit and vegetables

H. E. Fosdike, fruit and vegetables

Buono Brothers, pool hall, 5 tables, 415 Market Street, (License to add one additional table to present license for 4 tables)

RESOLUTION NO. 17927.

BE IT RESOLVED by the Common Council of the City of San Diego as follows:

That the Department of Water be and it is hereby authorized and directed to make the following extensions of mains in said City, to-wit:-

2"main in Bacon Street from 100 feet N of N line of Long Branch Street to Lot 15, Block 87, 0. B. Ex. No. 2. Approximately 50 feet.

2" main in Guy Street from 10 feet E of C of Andrews Street to Lots 1 and 2, Block
48. Middletown Addition, approximately 80 feet.

RESOLUTION NO. 17928.

BE IT RESOLVED, By the Common Council of the City of San Diego, as follows:

That it be and is hereby determined by this Common Council that Newport Avenue from the east line of Abbott Street to the west line of De Foe Street be improved between said points by the construction of sidewalks and curbs thereon, in accordance with the specifications for such work, as contained in Ordinance No. 5250, approved September 4th, 1913.

That the owners of property fronting upon said Avenue between said points shall have until the 15th day of October, 1914, within which to construct sidewalks and curbs thereon at private contract.

That the City Engineer be and he is hereby authorized and directed to prepare a profile of the sidewalk of said avenue between said points, and furnish to any person applying therefor an estimate of the number of cubic yards of excavation or embankment necessary to bring any portion of the sidewalk of said avenue to its official grade.

That on said 15th day of October, 1914, said City Engineer shall furnish this Council a detailed report showing the amount of sidewalking and curbing yet to be done on said avenue between said points.

That the City Clerk advertise the fact that said improvement has been decided upon,

and that property owners desiring to construct sidewalks and curbs by private contract must complete said work on or before the said 15th day of October, 1914.

I HEREBY CERTIFY that the above and foregoing is a full, true and correct copy of Resolutions Nos. 17914, 17915, 17916, 17917, 17918, 17919, 17920, 17921, 17922, 17923, 17924, 17925, 17926, 17927 and 17928 of the resolutions of the City of San Diego, California, as adopted by the Common Council of said City on the 3rd day of August, 1914.

Allen H. Wright,

City Clerk of the City of San Diego, California.

By Deputy.

RESOLUTION NO 17929.

WHEREAS, The recurrence of flood conditions on the Colorado River south of the international boundary between the United States and Mexico is a constant menace to millions of dollars of property in Southern California; and

WHEREAS, These conditions can only be remedied through engineering work which will have to be accomplished along the said river below the Mexican line; and

WHEREAS, The continued development of Southern California and Arizona depends to a large extent upon the conditions along the Colorado River; and

WHEREAS. The permanency and stability of property and improvements depends upon the immediate protection from further damage from overflow from said river. Now Be It

RESCLVED, That this Common Council of the City of San Diego, California, do and it does hereby ask that the Congress of the United States take such steps as will secure control of the Colorado River through Mexican territory to the end that the necessary engineering work may be completed to protect the large agricultural interests in the great Imperial Valley and its adjacent territory.

Passed and adopted by the said Common Council of the said City of San Diego, California, this 5th day of August, 1914, by the following vote, to-wit:

AYES --- COUNCILMEN Schmidt, Manney, Benbough, Adams and Fay.

NOES---NONE.

ABSENT-NONE.

Herbert R. Fay,

President of the Common Council of the City of San Diego, California.

I HEREBY CERTIFY that the above and foregoing Resolution was passed by the Common Council of the said City of San Diego, at the time and by the vote, above stated.

Allen H. Wright,

City Clerk of the City of San Diego, California, and Ex-Officio Clerk of the Common Council of the City of San Diego.

By W. E. Bartlett Deputy.

(SEAL)

I HEREBY CERTIFY that the above and foregoing is a full, true and correct copy of Resolution No. 17929 of the resolutions of the City of San Diego, California, as adopted by the Common Council of said City on the 5th day of August, 1914.

Allen H. Wright,

City Clerk of the City of San Die 3 California.

By Macques Deput y

RESOLUTION NO. 17930.

BE IT RESOLVED by the Common Council of the City of San Diego as follows:

That permission be and it is hereby granted H. H. Hancock to do blasting in the vicinity of Third and Walnut, said work to be done subject to the usual regulations governing blasting in the City of San Diego. California.

RESOLUTION NO. 17931.

BE IT RESOLVED by the Common Council of the City of San Diego as follows:

That the Department of Finance, Ways and Means of the City of San Diego, California, be and it is hereby authorized and directed to pass the Claim of the North American Dredging Company for dredging in the Bay of San Diego, as follows, to-wit:-

ESTIMATE OF WORK FROM JULY 6th to AUGUST 4th, 1914.

Cu. Yds excavated and placed with area of fill

TOTAL amount of work done to date

Contract deduction of ten per cent

Amount of Previous payments (10% off June Report)

Amount due Contractor, 109.729.2 cu. yds. @ 09.9¢

Less deduction apportioned to purchase of Dredger

Silver Gate*

NET AMOUNT DUE CONTRACTOR

\$ 9.776.87

The above estimate being contained in Document No. 79688 on file in the office of the City Clerk of said City.

RESOLUTION NO. 17932.

BE IT RESCLVED by the Common Council of the City of San Diego as follows:

That the City Attorney of the City of San Diego, California, be, and he hereby is authorized, empowered and directed to prepare a lease of certain property from the Cuyamaca Water Company, as set forth in detail in Document No. 79712, filed in the office of the City Clerk of said City on the 5th day of August, 1914.

RESOLUTION NO. 17933.

BE IT RESOLVED by the Common Council of the City of San Diego as follows:

That the commissions as Special Patrolmen, now being held by A. Hansen and B. J. Buckler and L. D. Thacher, be and they are hereby revoked, as recommended in Document No. 79687 on file in the office of the City Clerk of the City of San Diego, California.

RESOLUTION NO. 1.7934.

BE IT RESCLVED by the Common Counc 1 of the City of San Diego, as follows:

That Roy Bachman be and he is hereby appointed special patrolman in the Police Department, without additional compensation.

RESOLUTION NO. 17935.

BE IT RESOLVED by the Common Council of the City of San Diego as follows:

That the Department of Finance, Ways and Means be and it is hereby authorized and directed to pass the claim of Holland Construction Company for \$410.40, for work on the Sixth Street Bridge, as recommended in Document No. 79684 on file in the office of the City Clerk of said City.

RESOLUTION NO. 17936.

BE IT RESOLVED by the Common Council of the City of San Diego as follows:

That permission be and it is hereby granted Henry Dowden, to carry a banner on the Streets, for two days, to-wit, July the 31st, and August the 1st, 1914, subject to regulation by the Police Department.

RESOLUTION NO. 17937.

BE IT RESOLVED by the Common Council of the City of San Diego as follows:

That the Auditor be and he is hereby authorized and directed to issue the following licenses, subject to regulation by the Police Department, and subject to revocation at any time for cause.

Jesse Barnes, free license peddle pencils for 10 days

E. L. Durrett, Soldiers free license peddle fruit and vegetables.

Tang Foo Sang, free license sell chinese medicines outside congested district.

Broadway Moving Picture Theatre, 972 seats, License at 815 Broadway, subject to approval of Fire Marshal and Building Inspector.

Peter Callas, fruit and vegetables.

L. Schwartz, 2nd hand dealer at 802 Fourth Street.

Mrs. D. A. Garra, pool hall 2 tables 5089 Newport Avenue, Ocean Beach, License to date from August 10th, 1914.

Mrs. S. A. Remy, runner's license for "The Redwood", 3105 Fifth Street.

Panama Hotel, Runner's License, 1st and F Streets.

RESOLUTION NO. 17938.

BE IT RESOLVED by the Common Council of the City of San Diego, as follows:

That the Finance Department be and they are hereby authorized to advertise for bids for the construction of a Fire Station to be erected on lot 18, Block 60, Ocean Beach Addition to the City of San Diego, according to the plans and specifications on file in the Building Department and the City Clerk's Office, being Document No. 79746.

RESOLUTION NO. 17939.

BE IT RESOLVED by the Common Council of the City of San Diego, as follows:

That W. A. Mugler of the City of San Diego, State of California, be and he is hereby appointed Chief Wharfinger of the City of San Diego. That the period of employment of said W. A. Mugler shall begin on August 15, 1914, and the salary shall be paid from and after that date.

RESOLUTION NO. 17940.

BE IT RESOLVED by the Common Council of the City of San Diego, as follows:

That the City Engineer of said City be and he is hereby authorized and directed to furnish to this Common Council a plat of the district of lots and lands to be benefited by and assessed for the grading and otherwise improving of Front Street in said City, between the south line of Lewis Street and the north line of Dickenson Street, indicating by a boundary line the extent of the territory included in said assessment district.

RESOLUTION NO. 17941.

BE IT RESOLVED, by the Common Council of the City of San Diego, as follows:

That the City Engineer of the City of San Diego, California, be and he is hereby authorized and directed to furnish to this Common Council a careful estimate of the number of cubic yards of excavation and the number of cubic yards of embankment necessary to bring

FRONT Street in the City of San Diego, California, for the entire width of said street, from property line to property line, from the south line of Lewis Street to the north line of Dickenson Street including the entire width and length of all intersections of said Front Street with cross streets, between said points, to its official grade and cross-section, excepting such portion of the said Front Street and the said intersections of streets between said points required by law to be kept in order or repair by any person or company having railroad tracks thereon;

That said estimate shall be made in duplicate, one copy of which shall be kept on file in the office of the said City Engineer and shall, during office hours, be accessible for inspection by any person who may desire to inspect the same; that the said estimate shall include plans and specifications of any and all culverts and bridges which it may be necessary to construct in doing said work.

And said City Engineer is further directed to furnish this Common Council with a description of the exterior boundaries of the district of lands to be affected and benefited by, and to be assessed to pay the costs and expenses of the aforesaid work or improvement.

RESOLUTION NO. 17942.

RESCLUTION FIXING TIME FOR HEARING APPEAL. Alabama Street.

RESCLVED That Wednesday, the 12th day of August, 1914, at 2:30 o'clock P. M., in the Council Chamber in the City Hall of the City of San Diego, California, be and the same are fixed as the time and place for hearing the appeal of Gordon Goodwin & Co., agents, from the Superintendent of Str eets' assessment in the matter of grading and otherwise improving Alabama Street in said City, between the south line of University Avenue and the north line of Balboa Park, as per Resolution of Intention No. 14435, adopted July 21, 1913.

The Clerk of said City is hereby authorized and directed to give notice of the time and place of hearing of said appeal, also the acts complained of; said notice to be published in The Evening Tribune for a period of five days.

I HEREBY CERTIFY that the above and foregoing is a full, true and correct copy of Resolutions Nos. 17930, 17931, 17932, 17933, 17934, 17935, 17936, 17937, 17938, 17939, 17940, 17941 and 17942 of the resolutions of the City of San Diego, California, as adopted by the Common Council of said City on the 5th day of August, 1914.

Allen H. Wright.

City Clerk of the City of San Diego, California.

By Jacques Deputy

RESOLUTION NO. 17943.

REPEALING RESOLUTION NO. 17913, PASSED BY THE COMMON COUNCIL OF THE CITY OF SAN DIEGO ON AUGUST 3, 1914, ADOPTING THAT CERTAIN MAP ENTITLED, "A MAP OF TECOLOTE GRRDEN TRACT, BEING A SUBDIVISION OF A PORTION OF PUEBLO LOT 265 OF THE PUEBLO LANDS OF THE CITY OF SAN DIEGO", AND ACCEPTING THE STREETS THEREIN.

WHEREAS, on the 3rd day of August, 1914, the Common Council of the City of San Diego passed a Resolution, Number 17913, adopting that certain map entitled, "Tecolote Garden Tract, being a subdivision of a portion of Pueblo Lot 265 of the Pueblo Lands of the City of San Diego", and accepting the streets therein; and

WHEREAS, it appearing to this Common Council that the owner of said subdivision described in said map has failed either to install water mains and fire hydrants in said subdivision, or to deposit with said Common Council a cash deposit or bond as a guaranty of such installation, and by reason of the premises said resolution was adopted in direct violation of the terms and provisions of Ordinance No. 5109 of the Ordinances of the City of San Diego,

being an ordinance entitled, "An Ordinance of the City of San Diego, California, providing for the installation of water mains and fire hydrants in new tracts and subdivisions of lands therein, and for undertaking to secure such installations", and

WHEREAS, it is deemed necessary by this Common Council that said water mains and fire hydrants be installed or a cash deposit or bond be deposited with said Common Council before said map can be accepted: NOW THEREFORE

BE IT RESOLVED, By the Common Council of the City of San Diego, as follows:

That Resolution No. 17913 of the Resolutions of the Common Council of the City of San Diego, being a resolution adopting that certain map entitled, "Tecolote Garden Tract, being a subdivision of a portion of Pueblo Lot 265 of the Pueblo Lands of the City of San Diego", and accepting the streets therein, be and the same is hereby repealed.

Passed and adopted by the said Common Council of the said City of San Diego, California, this 5th day of August, 1914, by the following vote, to-wit:

AYES---COUNCILMEN Schmidt, Manney, Benbough, Adams and Fay.

NOES---NONE.

ABSENT-NONE.

Herbert R. Fay.

President of the Common Council of the City of San Diego, California.

I HEREBY CERTIFY that the above and foregoing Resolution was passed by the Common at the time and Council of the said City of San Diego, by the vote, above stated.

Allen H. Wright,

City Clerk of the City of San Diego, California, and Ex-Officio Clerk of the Common Council of the City of San Diego.

(SEAL)

By W. E. Bartlett Deputy.

I HEREBY CERTIFY that the above and foregoing is a full, true and correct copy of Resolution No. 17943 of the resolutions of the City of San Diego, California, as adopted by the Common Council of said City on the 5th day of August, 1914.

Allen H. Wright,

City Clerk of the City of San Diego, California.

By Magues

RESOLUTION NO. 17944.

FOR THAT WHEREAS, the City of San Diego is about to enter into a certain lease with James A. Murray, providing for the pumping of waters from the sands of the San Diego River at a point commonly known as El Monte Pumping Plant; and

WHEREAS, the amount of water in the impounding and distributing systems of the City of San Diego as compared with the daily demands upon said system, is such as to require and demand that immediate steps be taken for the development of a further water supply; and

WHEREAS, this Common Council is of the opinion that the public interest and public necessity of the City of San Diego and of the inhabitants thereof is such as to demand that this matter be declared a matter of urgency, NOW THEREFORE,

BE IT RESOLVED, By the Common Council of the City of San Diego, as follows:

That the Superintendent of the Department of Water be and he is hereby authorized to proceed by day labor and upon forced account, to provide for the labor, transportation, excavation, concrete work and all other work and labor necessary or incidental to the installation of motors, pumps, and pipe lines and all appurtenances thereto, the digging of wells, the excavation of earth for sumps and the performance of labor in connection with concrete work necessary to the proper installation and operation of the pumping plant at a place on the San Diego River commonly known as El Monte Pumping Plant, located upon land concerning

which the City of San Diego is about to enter into a lease with one James A. Murray.

Passed and adopted by the said Common Council of the said City of San Diego, California, this 5th day of August, 1914, by the following vote, to-wit:

AYES --- COUNCILMEN Schmidt, Manney, Benbough, Adams and Fay.

NOES---NONE.

ABSENT-NONE.

Herbert R. Fay,

President of the Common Council of the City of San Diego, California.

I HEREBY CERTIFY that the above and foregoing Resolution was passed by the Common Council of the said City of San Diego, at the time and by the vote, above stated.

Allen H. Wright,

City Clerk of the City of San Diego, California, and Ex-Officio Clerk of the Common Council of the City of San Diego.

(SEAL)

By W. E. Bartlett Deputy.

I HEREBY CERTIFY that the above and foregoing is a full, true and correct copy of Resolution No. 17944 of the resolutions of the City of San Diego, California, as adopted by the Common Council of said City on the 5th day of August, 1914.

Allen H. Wright,

City Clerk of the City of San Diego, California.

By Ha Jacques Depu

RESOLUTION NO. 17945.

RESOLUTION GRANTING SAN DIEGO HUMANE SOCIETY SUPERVISION OF CITY POUNDS.

BE IT RESOLVED, By the Common Council of the City of San Diego, as follows:

WHEREAS, the San Diego Humane Society, incorporated, has petitioned this Common Council to be granted certain control and supervision of the City Pounds of the said City of San Diego, with a view toward bettering the conditions of the same, and affording humane treatment to all animals there impounded; and

WHEREAS, this Common Council believes that said Society would, if granted the authority as requested, improve the conditions of such pounds, and result in an advantage to said City;

NOW THEREFORE, the said Common Council does hereby appoint the said San Diego Humane Society as a directory body whose functions shall be to supervise and direct the policy of the management of said pounds insofar as the same may pertain to the care and treatment of animals, and the sanitary and physical conditions of said pounds; provided, however, that the functions hereby vested in said Society shall be at all times subject to the legislative, judicial and executive functions of said Common Council and to the supervision of the Department of Finance, Ways and Means.

Passed and adopted by the said Common Council of the said City of San Diego, California, this 5th day of August, 1914, by the following vote, to-wit:

AYES --- COUNCILMEN Schmidt, Manney, Benbough, Adams and Fay.

NOES---NONE.

ABSENT-NONE.

Herbert R. Fay,

President of the Common Council of the City of San Diego, California.

I HEREBY CERTIFY that the above and foregoing Resolution was passed by the Common Council of the said City of San Diego, at the time and by the vote, above stated.

Allen H. Wright,

City Clerk of the City of San Diego, California, and Ex-Officion Clerk of the Common Council of the City of San Diego.

(SEAL)

By W. E. Bartlett Deputy.

I HEREBY CERTIFY that the above and foregoing is a full, true and correct copy of Resolution No. 17945 of the resolutions of the City of San Diego, California, as adopted by the Common Council of said City on the 5th day of August, 1914.

Allen H. Wright,

City Clerk of the City of San Diego. California.

y 7/1 Jaques Deput

RESOLUTION ORDERING WORK NO. 17946

Sewer in Montecito Way and Jackdaw Street.

RESOLVED By the Common Council of the City of San Diego, California, that the public interest and convenience require the work hereinafter described to be done, and therefore the said Common Council hereby orders the following street work to be done, to-wit:

The construction of a six-inch vitrified salt-glazed pipe sewer, together with the construction of two brick manholes and one dead end therein, said sewer commencing at the present manhole located at the intersection of the center line of Montecito Way with the center line of the alley in Block 2 of Washington Heights produced northerly, running thence westerly along the center line of Montecito Way a distance of 132.5 feet to the center line of Jackdaw Street; thence northerly along the center line of Jackdaw Street a distance of 625 feet to a point 50 feet south from the south line of Hunter Street; all as shown upon and according to the plans, drawings and typical cross-sections and specifications therefor contained in Document No. 76575, on file in the office of the City Clerk of said City, and copies of which are on file in the office of the City Engineer of said City.

All of said plans, drawings and typical cross-sections and specifications contained in said Document No. 76575, are, by reference thereto, incorporated herein and made a part here of.

The costs and expenses of said work and improvement are to be assessed upon the district which is more particularly described in Resolution of Intention No. 17580, on file in the office of the City Clerk of said City.

For further particulars and a description of said assessment district, reference is hereby made to said Resolution of Intention No. 17580.

All of said improvement to be made and said work to be done under and in conformity with that certain Act of the Legislature of the State of California, known as the "Vrooman Act".

The EVENING TRIBUNE, a daily newspaper published and circulated and of general circulation in said City of San Diego, is hereby designated as the newspaper in which this Resolution Ordering Work, and the notice of said work inviting sealed proposals for doing the same, shall be published, in the manner and form, and by the persons required by law.

The Clerk of the said City of San Diego is hereby directed to post conspicuously for five days, on or near the chamber door of the said Common Council, in the manmer and form required by law, a notice with specifications inviting sealed proposals or bids for doing said work; and said Clerk is hereby directed to publish, for two days in said newspaper in the manner and form required by law, a notice of said work, inviting sealed proposals or bids for doing the said work, and referring to the specifications posted or on file. Said notice shall require either a certified check or bond, as prescribed by law, for an amount not less than ten per cent. of the aggregate of the proposal.

Said Clerk of the said city of San Diego is also directed to publish for two days.

in said newspaper, in the manner required by law, this resolution ordering work.

Passed and adopted by the Common Council of the said City of San Diego, California, this 5th day of August, 1914, by the following vote, towit:

AYES---COUNCILMEN Schmidt, Manney, Benbough, Adams and Fay.

ABSENT-NONE.

NOES---NONE.

Herbert R. Fay,

President of the Common Council of the City of San Diego, California.

I HEREBY CERTIFY that the above and foregoing Resolution Ordering Work was passed by the Common Council of the said City of San Diego, at the time and by the vote, above stated.

Allen H. Wright,

City Clerk of the City of San Diego, California, and Ex-Officio Clerk of the Common Council of the said City of San Diego.

(SEAL)

By W. E. Bartlett Deputy

I HEREBY CERTIFY that the above and foregoing is a full, true and correct copy of Resolution No. 17946 of the resolutions of the City of San Diego, California, as adopted by the Common Council of said City on the 5th day of August, 1914.

Allen H. Wright,

City Clerk of the City of San Diego, California.

By Magaels Deputy

RESOLUTION NO. 17947.

BE IT RESOLVED by the Common Council of the City of San Diego, as follows:

That the City Engineer is hereby directed to furnish the Common Council with a diagram of the property affected and benefited by the work and improvement on Curtis Street between the northwesterly line of Rosecrans street and the southeasterly line of Plum Street as particularly described in Resolution of Intention No. 15991 and to be assessed to pay the expenses thereof.

RESOLUTION NO. 17948.

BE IT RESOLVED, By the Common Council of the City of San Diego as follows:

That the diagram of the property affected or benefited by the proposed work or improvement to be done on Curtis street between the northwesterly line of Rosecrans street and the southeasterly line of plum street in said City of San Diego, as described in Resolution No. 15991 and to be assessed to pay the expenses thereof, which said diagram has been made by the City Engineer of the City of San Diego, California, pursuant to directions from this Common Council, and which said diagram is dated August 5, 1914, be, and the same hereby is approved.

And the Clerk of said city is directed at the same time of this approval, to certify the fact and date thereof, and to immediately deliver said diagram so certified to the Superintendent of Streets of said city.

I HFREBY CERTIFY that the above and foregoing are full, true and correct copies of Resolutions Nos. 17947 and 17948 of the resolutions of the City of San Diego, California, as adopted by the Common Council of said City on the 5th day of FEFF, 1914.

Allen H. Wright,

City Clerk of the City of San Diego, California.

by Ya Jacques Deput y.

RESOLUTION NO. 17949.

DIRECTING CITY CLERK TO RE-ADVERTISE FOR SEALED PROPOSALS OR BIDS
ON E STREET, IN THE CITY OF SAN DIEGO, CALIFORNIA, BETWEEN THE WEST
LINE OF 27TH STREET AND THE EAST LINE OF 26TH STREET.

WHEREAS, the Common Council of the City of San Diego, California, did in open session on the 3rd day of August, 1914, open, examine and publicly declare all sealed proposals or bids offered for doing the work ordered in Resolution Ordering Work No. 17773, adopted by the Common Council on July 15th, 1914, wherein and whereby said Common Council did order work and improvement to be done and made upon E Street, in said City, from the west line of 27th Street to the east line of 26th Street, as described in said Resolution, which resolution is by reference thereto incorporated herein; and,

WHEREAS, This Common Council deems it for the public good to reject all proposals or bids offered for doing said work, NOW THEREFORE,

BE IT RESOLVED by the Common Council of the City of San Diego, as follows: That all of said bids be and the same are hereby rejected.

That the City Clerk of said City be, and he is hereby authorized and directed to readvertise notice calling for sealed proposals or bids for the doing of the work described in said Resolution No. 17773 ordering the said work, as in the first instance. That said readvertising shall be done and made in strict conformity to the orders and directions contained in said Resolution No. 17773, and for the time, in the manner and in the newspaper in said Resolution No. 17773 particularly designated and ordered.

RESOLUTION NO 17950.

That the Superintendent of the Department of Finance, Ways and Means of the City of San Diego, California be and he is hereby authorized, empowered and directed to pass the claim of J. W. Callback for the removal from lots in block 62 and 63 of E. W. Morse's Addition, of 3,416.7 cubic yards of earth and for depositing said earth on B Street, between 27th and 28th Streets, in said City, according to the terms of the contract between J. W. Callback and said City for the doing of said Work, as contained in Document No. 77719 on file in the office of the City Clerk of said City.

RESOLUTION NO. 17951.

That the Department of Finance, Ways and Means be and it is hereby authorized, empowered and directed to pass the Claim of M. D. Goodbody, for the removal of 222 yards of excavation from Ash Street, and Ill yards of excavation from Beech Street, east of 6th Street, in said City, according to the terms of the Contract for said work contained in Document No.77774 on file in the office of the City Clerk of said City.

RESOLUTION NO. 17952.

BE IT RESOLVED by the Common Council of the City of San Diego, as follows:

That Olof Nelson be and he is hereby granted an extension of thirty days in which
to complete his contract for the grading, curbing and sidewalking of Alabama Street, from
the south line of University Avenue to the north line of the 1400 acre public Park, and

The Superintendent of the Department of Streets of the City of San Diego, California, is hereby authorized and directed to endorse such extension upon the contract for the doing of said work.

RESOLUTION NO. 17953.

BE IT RESOLVED by the Common Council of the City of San Diego, as follows:

That the Department of Water be and it is hereby authorized and directed to make

the following extensions of mains in said City, to-wit:-

2" main in Ebers St. From 10 ft. S of C of Bermuda St. for Lots 23 & 24, Blk. 42, Ocean Beach Add, Approx. 100 ft. Extend 2" main 100 ft. and set meter at curb, owner will run pipe from there to property.

2" main in Alley between Del Mar and Orchard Sts, from 10 ft. E of C of Cable St. to Lots 7 & 8, Blk 67, Ocean Beach Addition, approximately 100 feet..

2" main in J Street, from 225 feet E of E line of 35th St. to Lot 14, Blk 3, Crippens Add, Approx 100 ft. Meter to supply house #3568 I St, on Lots 17 and 18, Block 2 of Crippen's Addition.

2" main in Birch Street, from 80 feet E of E line of Woden St. to Lot A, Block 295 of Arlington Addition, approximately 50 feet.

2" main in Draper Street from 240 feet N of N line of Pearl Street to Lots 34, and 35, block 12, La Jolla Addition, approximately 100 feet.

RESOLUTION NO. 17954.

BE IT RESOLVED by the Common Council of the City of San Diego, as follows:

That the Pool Hall and Billiard license held by J. R. Carter in the City of San

Diego, California, be and it hereby is revoked for cause, and the City Auditor is hereby

directed to issue no further license to said J. R. Carter unless so directed by this Common

Council.

RESOLUTION NO. 17955.

BE IT RESOLVED by the Common Council of the City of San Diego as follows:

That Frank W. Blacker be and he hereby is appointed Teamster in the Department of
Water, vice James McClimans, resigned, same to take effect August 10, 1914.

RESOLUTION NO. 17956.

BE IT RESOLVED by the Common Council of the City of San Diego, as follows:

That the time for the completion of the grading and paving, etc., of Willow Street from the Southeasterly line of Macaulay Street to the Northeasterly line of Cannon Street, in the City of San Diego, as fixed by D. K. Adams, Superintendent of Streets, in the contract for the grading and paving, etc of said Willow Street, between John Engebretsen, Contractor and D. K. Adams, Superintendent of Streets, dated November the 4th, 1913, be and the same is hereby extended ninety days, and the Superintendent of Streets of said City is hereby instructed and authorized to grant said Contractor ninety days additional time to the time fixed in said contract, and also additional to the time heretofore extended within which to complete the grading of said street between the points named in said contract.

RESOLUTION NO. 17957.

BE IT RESOLVED by the Common Council of the City of San Diego, as follows:

That Albert Goeddel be and hereby is appointed Pipe Fitter's Helper in the Department of Water to fill existing vacancy, same to take effect August 10, 1914.

I HEREBY CERTIFY that the above and foregoing is a full, true and correct copy of Resolutions Nos. 17949, 17950, 17951, 17952, 17953, 17954, 17955, 17956, and 17957 of the resolutions of the City of San Diego, California, as adopted by the Common Council of said City on the 10th day of August, 1914.

Allen H. Wright,

City Clerk of the City of San Diego, California.

By Jacques Deputy.

RESOLUTION NO. 17958.

BE IT RESOLVED, By the Common Council of the City of San Diego, as follows:

That a majority of the members of the Common Council of the City of San Diego are

hereby authorized and directed to enter into the following described agreements for easements, with the hereinafter named persons, over that certain real estate situated and located in the County of San Diego, State of California, hereinafter more particularly described:-

An easement in favor of the said City, granted by Lura Hoilman Kirk for the construction and maintenance of a main water pipe line, the said right of way to pass over and through the westerly thirty (30) feet of Lot 41 of Normal Heights, of the County of San Diego, State of California, according to the map thereof on file in the office of the County Recorder of San Diego County, California.

An easement in favor of the said City, granted by the Southwestern Investment Company, a corporation organized and existing under and by virtue of the laws of the State of California, for the construction and maintenance of a main water pipe line, said right of way to pass over and through the easterly thirty (30) feet of Lot 17, Block S, of the resubdivision of Villa Lots 51 to 57 and 59 to 66 inclusive, Pueblo Lots 1110 and 1113, University Heights, according to the map there of numbered 1064, filed in the office of the County Recorder of San Diego County, California, particularly described as follows, to-wit:

Commencing at the southeasterly corner of said Lot 17, thence northwesterly along the easterly line of said Lot 17, 474.8 feet to the northerly corner of said Lot 17; thence southwesterly along the northerly line of said Lot 17, 31.24 feet; thence southeasterly parallel to and 30 feet from the easterly line of said Lot 17 to the southerly line of said Lot 17; thence on easterly along the southerly line of said Lot 17, 30 feet to the place of beginning.

An easement in favor of the said City, granted by Andrew Ferrari and Meri Ferrari, his wife, for the construction and maintenance of a main water pipe line, said right of way to pass over and through a portion of Lot 1, of the subdivision of Lot 32, Ex Mission Rancho, of the County of San Diego, State of California, according to the map thereof number 875, filed in the office of the County Recorder, San Diego County, California, 30 feet in width, particularly described as follows, to-wit:

Commencing at a point 670 feet south 45° east from the most northerly corner of said Lot 1; thence south 45° west 301.66 feet to the southwesterly line of said Lot 1; thence south 45° east along the southwesterly line of said Lot 1, 30 feet; thence north 45° east 301.66 feet to the northeasterly line of said Lot 1; thence north 45° west along the northeasterly line of said Lot 1; thence north 45° west along the northeasterly line of said Lot 1; thence north 45° west along the northeasterly line of said Lot 1, 30 feet to the place of beginning.

An easement in favor of the said City, granted by Southwestern Investment Company, a corporation organized and existing under and by virtue of the laws of the State of California, and G. A. Walker, for the construction and maintenance of a main water pipe line, the said right of way to pass over and through the easterly 30 feet of Villa Lot 78, University Heights, according to the map thereof number 951, filed in the office of the County Recorder of San Diego County, California, particularly described as follows, to-wit:

commencing at the southeasterly corner of said Lot78; thence northwesterly along the easterly line of said Lot 78, 300 feet to the northeasterly corner of said Lot 78; thence southwesterly along the northerly line of said Lot 78, 30 feet; thence southeasterly parallel to and 30 feet from the easterly line of said Lot 78 to the southerly line of said Lot 78; thence northeasterly along the southerly line of said Lot 78, 30 feet to the place of beginning.

An easement in favor of said City, granted by the Western Investment Company, a corporation organized and existing under and by virtue of the laws of the State of California, and Charles F. Karns for the construction and maintenance of a main water pipe line, the said right of way to pass over and through the easterly 30 feet of Villa Lot 71, University Heights, according to the map thereof No. 951, filed in the office of the County Recorder of San Diego County, California, particularly described as follows, to-wit:

Commencing at the southeasterly corner of said Lot 71; thence northwesterly along the easterly line of said Lot 71, 307 feet to the northeasterly corner of said Lot 71; thence southwesterly along the northerly line of said Lot 71, 30 feet; thence southeasterly, parallel to and 30 feet from the easterly line of said Lot 71 to the southerly line of Lot 71; thence northeasterly along the southerly line of said Lot 71, 30 feet to the place of beginning. Also the easterly 30 feet of Villa Lot70, University Heights, according to the map thereof No. 951, filed in the office of the County Recorder of San Diego County, California, particularly described as follows, to-wit:

Commencing at the southeasterly corner of said Lot 70; thence northwesterly along the easterly line of said Lot 70, 718.1 feet to the northeasterly corner of said Lot 70; thence southwesterly along the northerly line of said Lot 70, 30 feet; thence southeasterly parallel to and 30 feet from the easterly line of said Lot 70 to the southerly line of said Lot 70; thence northeasterly along the southerly line of said Lot 70, 30 feet to the place of beginning.

And be it further resolved that the said Common Council hereby accepts on behalf of the City of San Diego the above mentioned easements.

And the Clerk of said City is hereby authorized and directed to file said agreements for record in the office of the County Recorder of San Diego County.

Passed and adopted by the said Common Council of the said City of San Diego, California, this 10th day of August, 1914, by the following vote, to-wit:

AYES---COUNCILMEN Schmidt, Benbough and Adams.

NOES---NONE,

ABSENT-COUNCILMEN Fay and Manney.

O. M. Schmidt,

President Pro Tempore of the Common Council of the City of San Diego, California.

I HEREBY CERTIFY that the above and foregoing Resolution was passed by the Common Council of the said City of San Diego, at the time and by the vote, above stated.

Allen H. Wright,

City Clerk of the City of San Diego, California, and Ex-Officio Clerk of the Common Council of the City of San Diego.

(SEAL)

By W. E. Bartlett Deputy.

I HEREBY CERTIFY that the above and foregoing is a full, true and correct copy of Resolution No. 17958 of the resolutions of the City of San Diego, California, as adopted by the Common Council of said City on the 10th day of August, 1914.

Allen H. Wright,

City Clerk of the City of San Diego, California.

By Jacques Deputy

RESOLUTION NO. 17959.

WHEREAS, the City of San Diego, California, is about to improve Pueblo Lot 1340 of the Pueblo Lands of said City and certain other Pueblo Lots thereof; and

WHEREAS, it is necessary to remove from all that part of Pueblo Lot 1340 of the Pueblo Lands of said City, bounded and described as follows, to-wit:

All that part of said Pueblo Lot lying north of a line parallel with and distant 1453.3 feet north from the south line of said Lot, on which is situated a rock pile along or near the shore line of the Pacific Ocean, the rock, pebbles, and other material for such improvement; NOW THEREFORE,

BE IT RESOLVED, By the Common Council of the City of San Diego, as follows:

That a majority of the members of the Common Council of the City of San Diego be and they are hereby authorized to enter into a contract with the Great Western Improvement Company, a corporation, to the effect that said corporation shall furnish all of the labor, tools, appliances, apparatus and machinery necessary or required to gather, separate, screen and remove from said portion of said Pueblo Lot the gravel, pebbles, rock and other materials composing the soil of said part of said lot, and to deliver to the said Riverside Portland Cement Company, a corporation, f. o. b. cars on the tracks of the Atchison, Topeka & Santa Fe Railway at Reba Station in San Diego County, California as demanded by said cement company, all of the pebbles of such size and kind that may from time to time be demanded by said company, for and during the period of five (5) years from and after the 15th day of August, 1914. The said Great Western Improvement Company to accept as full consideration for their services in that behalf, the sum of fifty (50) cents for each and every ton of 2000 pounds of such pebbles so to be delivered, the same to be paid to them by said Riverside Portland Cement Company.

Passed and adopted by the said Common Council of the said City of San Diego, California, this 10th day of August. 1914, by the following vote, to-wit:

AYES---COUNCILMEN Schmidt, Benbough and Adams.

MOES---NONE.

ABSENT-COUNCILMEN Manney and Fay.

O. M. Schmidt,

President Pro Tempore of the Common Council of the City of San Diego, California.

I HEREBY CERTIFY that the above and foregoing Resolution was passed by the Common Council of the said City of San Diego, at the time and by the vote, above stated.

Allen H. Wright,

City Clerk of the City of San Diego, California, and Ex-Officio

(SEAL)

By W. E. Bartlett Deput yo

I HEREBY CERTIFY that the above and foregoing is a full, true and correct copy of Resolution No. 17959 of the resolutions of the City of San Diego, California, as adopted by the Common Council of said City on the 10th day of August, 1914.

Allen H. Wright,

By AA Deputy.

RESOLUTION NO. 17960.

BE IT RESOLVED, By the Common Council of the City of San Diego, as follows:

That a majority of the members of the Common Council of said City be and they are hereby authorized and directed to execute a contract on behalf of the City of San Diego, California, with the Riverside Portland Cement Company, a corporation organized and existing under the laws of the State of California, for the sale and delivery to said Riverside Portland Cement Company of all pebbles which said City may, within five (5) years next succeeding the 15th day of August, 1914, remove or cause to be removed from the rock piles situated along the shore of the Pacific Ocean on Pueblo Lot 1340 of the Pueblo Lands of the said City, located along said shore line north of a line drawn parallel to and 1453.3 feet dis-

tant north from the south line of said Pueblo Lot, which pebbles so sold and delivered shall be of such size only as will be retained on a rock screen having apertures therein of 2 inches in diameter and such as are fit to be used in grinding or pulverizing rock, earth or other materials. Said pebbles at all times to be supplied to said Company on their demand, and in quantities sufficient to supply their requirements, to the extent that the same may exist in said rock piles.

That the consideration of such delivery shall be the delivery to said City, upon its written demand, of three thousand (3000) barrels of standard test Portland cement, f. o. b. cars at the place of shipment, and also the payment to the person who shall actually separate and remove said pebbles on behalf of the City, of the cost price of such separation and delivery of pebbles f. o. b. at Reba station, San Diego County, California.

Passed and adopted by the said Common Council of the said City of San Diego, California, this 10th day of August, 1914, by the following vote, to-wit:

NOES---NONE.

ABSENT-COUNCILMEN Manney and Fay.

AYES --- COUNCILMEN Schmidt, Benbough and Adams.

O. M. Schmidt,

President Pro Tempore of the Common Council of the City of San Diego, California.

I HEREBY CERTIFY that the above and foregoing Resolution was passed by the Common Council of the said City of San Diego, at the time and by the vote, above stated.

Allen H. Wright,

City Clerk of the City of San piego, California, and Ex-Officio Clerk of the Common Council of the City of San Diego.

(SEAL)

By W. E. Bartlett Deputy.

I HEREBY CERTIFY that the above and foregoing is a full, true and correct copy of Resolution No. 17960 of the resolutions of the City of San Diego, California, as adopted by the Common Council of said City on the 10th day of August, 1914.

Allen H. Wright,

City Clerk of the City of San Diego, vCalifornia.

By Magaegues Deputy

RESOLUTION NO. 17961.

BE IT RESOLVED by the Common Council of the City of San Diego, as follows:

That the Auditor be and he is hereby authorized and directed to issue the following licenses, subject to revocation at any time for cause, and subject to regulation by the Department of Police: to-wit:-

- J. K. Weist, free license for express stand atc. S. E. Corner of 2nd and H Sts.
- J. P. Noble, free license to peddle pencils.
- P. E. Molvson, free license peddle fruit and vegetables of own raising.

Hotel Kinalmeaky Court, Runner's License.

A. G. Miller, expressstand at 6th and H Streets,

Wm. Silba, express stand on point loma, at Ocean Beach.

W. H. Mason, Auto stand at 222 East Broadway

O. A. Handfield, free license peddle pennants, etc.

I HEREBY CERTIFY that the above and foregoing is a full, true and correct copy of Resolution No. 17961 of the resolutions of the City of San Diego, California, as adopted by the Common Council of said City on the 10th day of August, 1914.

Allen H. Wright,

City clerk of the City of San Diego, California.

By Deputy.

RESOLUTION NO. 17962.

WHEREAS, the City of San Diego entered into an Agreement of Lease with the Southern California Mountain Water Company, dated on the 20th day of December, 1912, wherein and whereby it agreed to lease from the said Southern California Mountain Water Company the property therein described, with the right, option, and privilege of purchasing the same at any time within ten years from the date of said lease for the sum of One Million, Five Hundred Thousand Dollars, and

WHEREAS, the said City of San Diego has declared its intention to exercise said option and the transaction is about to be closed, and

WHEREAS, THE SAID Southern California Mountain Water Company has executed the Deed to the said City of San Diego, and is ready to deliver the same, and

WHEREAS it is the desire of the Common Council of the said City of San Diego to provide for the acceptance of said deed from the said Southern California Mountain Water Company, and for the recording of the same.

NOW THEREFORE, BE IT RESOLVED, By the Common Council of the said City of San Diego, asfollows; that the Mayor of the said City of San Diego be, and he is hereby empowered and directed for and on behalf and in the name of and as the act and deed of the said City of San Diego to receive and accept the said deed to said property when the same shall have been approved by the City Attorney of said City of San Diego, and for and on behalf and in the name of and as the act and deed of the said City of San Diego to execute and deliver to the Secretary of the Southern California Mountain Water Company a receipt for said deed, and that thereafter the City Clerk of the said City of San Diego be, and he is hereby empowered and directed to file said deed for record in the office of the County Recorder of the County of San Diego, State of California.

AUDITOR'S CERTIFICATE.

I hereby certify that the appropriation made, or indebtedness incurred, by reason of the provisions of the foregoing Resolution, can be made or incurred without the violation of any of the provisions of the Charter of the City of San Diego, California.

Dated this 10th day of August, 1914

H. I. Mcody,

Auditor of the City of San Diego, California.

Passed and adopted by the said Common Council of the said City of San Diego, California, this 11th day of August, 1914, by the following vote, to-wit:

AYES --- COUNCILMEN Schmidt, Manney, Benbough and Adams.

NOES---NONE.

ABSENT-COUNCILMAN Fay.

O. M. Schmidt,

President Pro Tempore of the Common Council of the City of San Diego, California.

I HEREBY CERTIFY that the above and foregoing Resolution was passed by the Common Council of the said City of San Diego, at the time and by the vote, above stated.

Allen H. Wright,

City Clerk of the City of San Diego, California, and Ex-Officio Clerk of the Common Council of the City of San Diego.

(SEAL)

By_W. E. Bartlett Deputy.

I HEREBY CERTIFY that the above and foregoing is a full, true and correct copy of Resolution No. 17962 of the resolutions of the City of San Diego, California, as adopted by

by the Common Council of said City on the 11th day of August, 1914.

Allen H. Wright,

City Clerk of the City of San Diego, California.

___Deputy

RESOLUTION NQ 17963.

BE IT RESOLVED by the Common Council of the City of San Diego, as follows:

That the Department of Finance, Ways and Means be and it is hereby authorized and directed to secure two automobiles to carry the Mayor, the Common Council, and representatives of the press in an inspection trip over the water system of said City, said automobiles to be at the City Hall by 8:30 A. M. August 13th, 1914, and to work in conjunction with an automobile belonging to the Water Department.

RESOLUTION NO. 17964.

BE IT RESOLVED by the Common Council of the City of San Diego, as follows:

That permission be and it is hereby granted the Progressive Party to hang a banner indicating their headquarters across Sixth Street between E and F Streets, subject to regulation by the Police Department, and subject to revocation at any time for cause.

RESOLUTION NO. 17965.

BE IT RESOLVED by the Common Council of the City of San Diego, as follows:

That the Chief of Police be and he is hereby authorized and directed to disburse the reward of Twenty-five (\$25.00) Dollars paid for the recovery of a motorcycle as follows.

One-third of said \$25.00 to be deducted and credited to the Police Relief Association, and the remaining two-thirds be divided between Sergeant Fish, Detective Hayes and Special Patrolman Townsend.

RESOLUTION NO. 17966.

BE IT RESOLVED by the Common Council of the City of San Diego, as follows:

That an extension of thirty (30) days time be and it is hereby granted Jess Knight Company in which to complete their contract for the grading of Juniper Street, between the west line of 4th Street and the east line of California Street, and

The Superintendent of the Department of Streets of the City of San Diego, California, be and he is hereby empowered, authorized and directed to endorse said extension of time upon the contract for the doing of said work.

RESOLUTION NO. 17967.

BE IT RESOLVED by the Common Council of the City of San Diego, as follows:

That Alex Carpenter be and he is hereby appointed Deputy City Clerk, of the City of San Diego, California, without additional compensation.

RESOLUTION NQ 17968.

BE IT RESOLVED by the Common Council of the City of San Diego, as follows:

That the Department of Water be and it is hereby authorized and directed to make the following extensions of mains in said City, to-wit:-

2" main in Granada Street, from 64 feet S of S line of Wightman Street to Lots 5 and 6, Block 4 of West End Addition, approximately 200 feet.

2" main in Bermuda Street from 270 feet W of W line of Santa Barbara Street to Lot 9, Block 98 Point Loma Heights Addition approximately 520 feet \$70.40 paid on Cash #2017 for installing 320 feet of 2" main.

RESOLUTION NO. 17969.

BE IT RESOLVED by the Common Council of the City of San Diego, as follows:

That the Auditor be and he is hereby authorized and directed to issue a retail liquor license to Chas H. Kinney at 118 Broadway between 1st and 2nd Street, in said City, said license to be a transfer of location from No. 148 West Broadway, and to be issued subject to regulation by the Police Department, and subject to revocation at any time for cause.

RESOLUTION NO. 17970.

BE IT RESOLVED by the Common Council of the City of San Diego, as follows:

That the Auditor be and he is hereby authorized and directed to issue the following licenses, subject to regulation by the Police Department, and subject to revocation by this Council at any time for cause:-

E. W. Moore, free license peddle honey, (Own raising)

Patric McMahon, free license 30 days peddle fruit and vegetables

- F. G. Hackett, auto-for hire at N. E. Corner 3rd and C, Machine No. 17791.
- J. Sonnenfeld
- Broadway, between 5th and 6th Streets
- Jas. McMillan
- 228 East Broadway
- H. Ginsburg, 2nd hand business 822 Fourth Street

Royal Cream Co. peddle ice cream

- J. M. Plummer, runner, 3rd and Broadway
- Hotel Lincoln, Runner's License
- M. George, fruit and vegetables

RESOLUTION NO. 17971.

BE IT RESOLVED by the Common Council of the City of San Diego, as follows:

That the sum of one dollar and fifty cents (1.50) be and it is hereby authorized to be paid to the San Diego Electrical Co on Fixture permit #7953 account of being duplicate of #7969.

RESOLUTION NO. 17972.

BE IT RESCLVED by the Common Council of the City of San Diego, as follows:

That the sum of one dollar (1.00) be and it is hereby authorized to be paid To Ed-ward Cressel on Gas Permit #6609 account of work not being done.

RESOLUTION NO. 17973.

BE IT RESOLVED by the Common Council of the City of San Diego, as follows:

That the City Engineer is hereby directed to furnish the Common Council with a diagram of the property affected and benefited by the work and improvement on Cedar Street, between the east line of Grove Street and the west line of Felton Street as particularly described in Resolution of Intention No. 16712 and to be assessed to pay the expenses there of.

RESOLUTION NO. 17974.

BE IT RESOLVED by the Common Council of the City of San Diego, as follows:

That a majority of the members of the Common Council be and they hereby are authorized and directed to enter into a contract with D. L. Bissell for the construction of a complete conduit along the Cottonwood Creek for a distance of about 16,700 feet, at a point east of Barrett Damsite and west of Morena Damsite.

RESOLUTION NO. 17975.

BE IT RESOLVED by the Common Council of the City of San Diego, as follows:

That a majority of the members of the Common Council be and they hereby are authorized and directed to enter into a contract with the Southwestern Foundries Company, a corporation, wherein said Company agrees to furnish to said City 2 foundations complete, approximately 48 cubic yards, 2 onyx switchboards complete, and 2 complete pumps and 250 H. P. motors, together with all necessary wiring, valves, fittings and piping.

RESOLUTION NO. 17976.

BE IT RESOLVED by the Common Council of the City of San Diego, as follows:

That the plat showing the boundaries of the district to be included in the assessment for the work and improvement on Works Avenue from the east line of Kansas Street to the easterly boundary line of the City of San Diego, be and the same is hereby approved and the City Clerk of said City is hereby authorized and directed to file said plat in the office of the City Engineer of said City.

RESOLUTION NO. 17977.

BE IT RESOLVED by the Common Council of the City of San Diego, as follows:

That the plat showing the boundaries of the district to be included in the assessment for the work and improvement on FRONT STREET, in said City, from the south line of Lewis Street to the north line of Dickenson Street, be, and the same hereby is, approved, and the City Clerk of said City is hereby directed to file said plat in the office of the City Engineer of said City.

RESOLUTION NO. 17978.

BE IT RESOLVED by the Common Council of the City of San Diego, as follows:

That the plat showing the boundaries of the district to be included in the assessment for the work and improvement upon the following named streets in said City, to-wit: On Spruce Street, from the northeasterly line of India Street to a point 47.33 feet northeast of the northeasterly line of State Street, and on Ibis Street from the northwesterly line of Spruce Street to the southeasterly line of Sassafrass Street, be and the same is hereby approved and the City Clerk of said City is hereby authorized and directed to file said plat in the office of the City Engineer of said City.

RESOLUTION NO. 17979.

BE IT RESOLVED by the Common Council of the City of San Diego as follows:

That the diagram of the property affected or benefited by the proposed work or improvement to be done on Cedar Street, between the east line of Grove Street and the west line of Felton Street, in said City of San Diego, as described in Resolution No. 16712 and to be assessed to pay the expenses thereof, which said diagram has been made by the City Engineer of the City of San Diego, California, pursuant to directions from this Common Council, and which said diagram is dated August 12, 1914, be, and the same hereby is approved.

And the Clerk of said city is directed at the same time of this approval, to certify the fact and date thereof, and to immediately deliver said diagram so certified to the Superintendent of Streets of said city.

RESOLUTION NO. 17980.

RESOLUTION SUSTAINING APPEAL.

BE IT RESOLVED, By the Common Council of the City of San Diego, as follows:
That the appeal of Gordon, Goodwin & Company, Agents, filed in the office of the

City Clerk of said City on July 29, 1914, from the Superintendent of Streets assessment in the matter of grading and otherwise improving Alabama Street, in said City, between the south line of University Avenue and the north line of Balboa Park, as per Resolution of Intention No. 14435, adopted July 21, 1913, be and the same is hereby sustained, insofar as it affects Block 258 of University Heights, and the strip of land lying east of said property, on the ground that such assessment is inequitably distributed and the Superintendent of Streets is hereby ordered and directed to correct said assessment insofar as it affects said Block 258, and said strip and parcels of land fronting on said Block, by transferring \$2.00 from each separate parcel of land fronting on said block to, and assessing it upon, the lot in said Block lying immediately west and abutting upon each such separate parcel of land.

I HEREBY CERTIFY that the above and foregoing are full, true and correct copies of Resolutions Nos. 17963, 17964, 17965, 17966, 17967, 17968, 17969, 17970, 17971, 17972, 17973, 17974, 17975, 17976, 17977, 17978, 17979 and 17980 of the resolutions of the City of San Diego, California, as adopted by Common Council of said City on the 12th day of August, 1914.

Allen H. Wright,

City Clerk of the City of San Diego, Califfornia.

By Manager Deputy

RESOLUTION OF AWARD NO. 17981.

SIXTH STREET.

RESOLVED, that the Common Council of the City of San Diego, California, having in open session on the 27th day of July, 1914, opened, examined and publicly declared all sealed proposals or bids offered for doing the following work, to-wit:

All the street work described in Resolution of Intention No. 17419 adopted by this Common Council on June 1, 1914, and on file in the office of the City Clerk of said City, for the improvement of SIXTH STREET, in said City, from the north line of B Street to the south line of Balboa Park.

For a description of the work reference is hereby made to said Resolution of Intention No. 17419.

All of said street work to be done according to the specifications therefor contained in Ordinance No. 5176 of the ordinances of said City, and according to and as shown upon the plans, drawings and typical cross-sections and specifications contained in Document No. 75934, on file in the office of the City Clerk of said City, and copies of which are on file in the office of the City Engineer of said City; and by reference thereto all said specifications contained in said Ordinance No. 5176 and said plans, drawings and typical cross-sections and specifications contained in said Document No. 75934, are incorporated herein and made a part hereof.

The costs and expenses of said work and improvement are to be assessed on the district which is more particularly described in said Resolution of Intention No. 17419.

The said Common Council determined that serial bonds to extend over a period of nine years from the second day of January next succeeding their issuance, bearing interest at the rate of seven per cent per annum, shall be issued to represent assessments of twenty-five dollars or over for the costs of said work or improvement.

For further particulars, reference is hereby made to said Resolution of Intention No. 17419.

Said Common Council hereby rejects all of said proposals or bids, except the next herein mentioned, and hereby awards the contract for said work to the lowest, regular, responsible bidder, to-wit: To THE CALIFORNIA-ARIZONA CONSTRUCTION COMPANY at the prices spec-

ified in its bid for said work, on file in the office of the Clerk of said City of San Diego, to-wit: Paving, per square foot, seventeen and one-tenth cents (17-1/10¢), Catch basins, each, forty Dollars (\$40.00).

The Clerk of said City of San Diego is hereby directed to post a notice of this award conspicuously for five days on or near the chamber door of the said Common Council, and also to cause said notice to be published for two days in The Evening Tribune, a daily newspaper published and circulated and of general circulation, in said City of San Diego, and hereby designated for that purpose.

Passed and adopted by the said Common Council of the said City of San Diego, California, this 12th day of August, 1914, by the following vote, to-wit:

AYES --- COUNCILMEN Schmidt, Manney, Benbough, Adams and Fay.

NOES---NONE.

EBSENT-NONE.

Herbert R. Fay,

President of the Common Council of the City of San Diego, California.

The foregoing Resolution of Award was thereupon approved by the said Common Council of the said City of San Diego, California, this 12th day of August, 1914, by the following vote, to-wit:

AYES --- COUNCILMEN Schmidt, Manney, Benbough, Adams and Fay.

NOES---NONE.

ABSENT-NONE.

being a three-fourths vote of said Common Council.

والإنجاز والمرابعة والمحافظ والمرابين والمستراج والمحافظ والمحال والمحافظ والمحافظ والمحافظ والمحافظ والمحافظ

Herbert R. Fay,

President of the Common Council of the City of San Diego, California.

I HEREBY CERTIFY that the above and foregoing is a full, true and correct copy of Resolution No. 17981 of the resolutions of the City of San Diego, California, as adopted by the Common Council of said City on the 12th day of August, 1914.

Allen H. Wright,

City Clerk of the City of San Diego, California.

By Jacques

RESOLUTION OF AWARD NO. 17982.

Alameda Place, Guy and Henry Streets.

RESOLVED, that the Common Council of the City of San Diego, California, having in open session on the 3rd day of August, 1914, opened, examined and publicly declared all sealed proposals or bids offered for doing the following work, to-wit:

All the street work described in Resolution of Intention No. 17421, adopted by this Common Council on June 1, 1914, and on file in the office of the City Clerk of said City, for the improvement of ALAMEDA PLACE, from the southwesterly line of Puterbaugh Street to the southwesterly line of Guy Street; of GUY STREET, from the southeasterly line of Alameda Place to the northwesterly line of Henry Street; and of HENRY STREET, from the northeasterly line of Puterbaugh Street to the southwesterly line of Linwood Street, in the City of San Diego, California.

For a description of the work reference is hereby made to said Resolution of Intention No. 17421.

All of said street work to be done according to the specifications therefor contained in Ordinance No. 3510 of the ordinances of said City, and according to and as shown upon the plans, drawings and typical cross-sections and specifications contained in Document No. 76004,

on file in the office of the City Clerk of said City, and copies of which are on file in the office of the City Engineer of said City; and by reference thereto all said specifications contained in said Ordinance No. 3510 and said plans, drawings and typical cross-sections and specifications contained in said Document No.76004, are incorporated herein and made a part hereof.

The costs and expenses of said work and improvement are to be assessed upon the district which is more particularly described in said Resolution of Intention No. 17421.

The said Common Council determined that serial bonds to extend over a period of nine years from the second day of January next succeeding their issuance, bearing interest at the rate of seven per cent per annum, shall be issued to represent assessments of twenty-five dollars or over for the costs of said work or improvement.

For further particulars, reference is hereby made to said Resolution of Intention No. 17421.

Said Common Council hereby rejects all of said proposals or bids, except the next herein mentioned, and hereby awards the contract for said work to the lowest, regular, responsible bidder, to-wit: To PIONEER TRUCK COMPANY at the prices specified in its bid for said work, on file in the office of the Clerk of said City of San Diego, to-wit: Excavation percubic yard, 12¢ - twelve cents; Embankment, per cubic yard, 36¢ - thirty-six cents; Culverts, complete, \$127.00 - One Hundred Twenty-seven Dollars.

The Clerk of said City of San Diego is hereby directed to post a notice of this award conspicuously for five days on or near the chamber door of the said Common Council, and also to cause said notice to be published for two days in The Evening Tribune, a daily newspaper published and circulated and of general circulation, in said City of San Diego, and hereby designated for that purpose.

Passed and adopted by the said Common Council of the said City of San Diego, California, this 12thyday of August, 1914, by the following vote, to-wit:

AYES---COUNCILMEN Schmidt, Manney, Benbough, Adams and Fay.

NOES---NONE.

ABSENT -N ONE.

Herbert R. Fay,

President of the Common Council of the City of San Diego, California.

The foregoing Resolution of Award was thereupon approved by the said Common Council of the said City of San Diego, California, this 15th day of August, 1914, by the following vote, to-wit:

AYES -- COUNCILMEN Schmidt, Manney, Benbough, Adams and Fay.

NOES---NONE.

ABSENT-NONE.

being a three-fourths vote of said Common Council.

Herbert R. Fay,

President of the Common Council of the City of San Diego, California.

I HEREBY CERTIFY that the above and foregoing is a full, true and correct copy of Resolution No. 17982 of the resolutions of the City of San Diego, California, as adopted by the Common Council of said City on the 12th day of August, 1914.

Allen H. Wright,

City Clerk of the City of San Digo, California.

By 7/a Jacques Deputy

RESOLUTION OF AWARD NO. 17983.

Twenty-eighth Street.

RESCLVED, that the Common Council of the City of San Diego, California, having in open session on the 3rd day of August, 1914, opened, examined and publicly declared all sealed proposals or bids offered for doing the following work, to-wit:

All the street work described in Resolution of Intention No. 16844, adopted by this Common Council on March 30, 1914, and on file in the office of the City Clerk of said City, for the improvement of Twenty-eighth Street, in said City, from the south line of University Avenue produced westerly, to the north line of Balboa Park.

For a description of the work, reference is hereby made to said Resolution of Intention No. 16844.

All of said street work to be done according to the specifications therefor contained in Ordinances No. 5176 and No. 5250 of the ordinances of said City, and according to and as shown upon the plans, drawings and typical cross-sections and specifications contained in Document No. 73411, on file in the office of the City Clerk of said City, and copies of which are on file in the office of the City Engineer of said City; and by reference thereto all said specifications contained in said Ordinances No. 5176 and No. 5250, and said plans, drawings and typical cross-sections and specifications contained in said Document No. 73411, are incorporated herein and made a part hereof.

The costs and expenses of said work and improvement are to be assessed upon the district which is more particularly described in said Resolution of Intention No. 16844.

The said Common Council determined that serial bonds to extend over a period of nine years from the second day of January next succeeding their issuance, bearing interest at the rate of seven per cent per annum, shall be issued to represent assessments of twenty-five dollars or over for the costs of said work or improvement.

For further particulars, reference is hereby made to said Resolution of Intention No. 16844.

Said Common Council hereby rejects all of said proposals or bids, except the next herein mentioned, and hereby awards the contract for said work to the lowest, regular, responsible bidder, to-wit: To THE CALIFORNIA-ARIZONA CONSTRUCTION COMPANY at the prices specified in its bid for said work, on file in the office of the Clerk of said City of San Diego, to-wit: Paving, per square foot, twenty-one cents (21¢); Cement curb, per lineal foot, thirty-five cents (35¢); Cement concrete gutter, per square foot, twenty cents (20¢).

The Clerk of said City of San Diego is hereby directed to post a notice of this award conspicuously for five days on or near the chamber door of the said Common Council, and also to cause said notice to be published for two says in The Evening Tribune, a daily newspaper published and circulated and of general circulation, in said City of San Diego, and hereby designated for that purpose.

Passed and adopted by the said Common Council of the said City of San Diego, California, this 12th day of August, 1914, by the following vote, to-wit:

AYES---COUNCILMEN Schmidt, Manney, Benbough, Adams and Fay.

NOES---NONE.

ABSENT-NONE.

Herbert R. Fay,

President of the Common Council of the City of San Diego, California.

The foregoing Resolution of Award was thereupon approved by the said Common Council of the said City of San Diego, California, this 12th day of August, 1914, by the following vote, to-wit:

AYES --- COUNCILMEN Schmidt, Manney, Benbough, Adams and Fay.

NOES---NONE.

ABSENT -NONE.

being a three-fourths vote of said Common Council.

Herbert R. Fay.

President of the Common Council of the City of San Diego, California.

I HEREBY CERTIFY that the above and foregoing is a full, true and correct copy of Resolution No. 17983 of the resolutions of the City of San Diego, California, as adopted by the Common Council of said City on the 12th day of August, 1914.

Allen H. Wright,

City Clerk of the City of San Diego, California.

By Magael Deputy

RESOLUTION NO. 17984.

GRANTING PERMISSION TO PROPERTY OWNERS TO GRADE A PORTION OF IBIS STREET. IN SAID CITY, BY PRIVATE CONTRACT.

BE IT RESOLVED By the Common Council of the City of San Diego, as follows:

That in pursuance of a petition therefor, as contained in Document No. 79161, on file in the office of the City Clerk of the City of San Diego, E. J. Waidmann, Nathan Rigdon, C. C. Leathers and Wm. Bryant, be and they are hereby granted permission to grade, by private contract, to the official grade thereof, IBIS STREET, in said City, between a point distant 95 feet north from the north line of Douglas Street and the south line of Arnold & Choate's Addition, according to the specifications therefor contained in Ordinance No. 3510 of the Ordinances of said City.

Provided, that as a part of said work, said property owners shall construct and install sufficient and proper fences, guards and barriers to safeguard said street, and shall also construct all necessary conduits, drains, pipes, catch-basins and gutters for the proper drainage of said street, between said points.

In case any electric poles or apparatus, or any public service pipes or conduits are encountered in the course of such private improvement, the person making such improvement shall serve notice upon the person, company or corporation owning or controlling such public utilities, to lower, remove or protect the same before such private improvement shall be made.

That all of said work shall be done under the direction and to the satisfaction of the Superintendent of Streets of said City, and all surplus dirt shall be deposited at the places designated by said Superintendent of Streets.

That said work shall be commenced on or before the 15th day of August, 1914, and shall be fully completed on or before the 15th day of October, 1914.

Passed and adopted by the said Common Council of the said City of San Diego, California, this 12th day of August, 1914, by the following vote, to-wit:

AYES --- COUNCILMEN Schmidt, Manney, Benbough, Adams and Fay.

NOES---NONE.

ABSENT-NONE.

Herbert R. Fay,

President of the Common Council of the City of San Diego, California.

I HEREBY CERTIFY that the above and foregoing Resolution was passed by the Common Council of the said City of San Diego, at the time and by the vote above stated.

Allen H. Wright,

City Clerk of the City of San Diego, California, and Ex-Officio

Clerk of the Common Council of said City.

(SEAL)

By W. E. Bartlett Deputy.

I HEREBY CERTIFY that the above and foregoing is a full, true and correct copy of Resolution No. 17984 of the resolutions of the City of San Diego, California, as adopted by the Common Council of said City on the 12th day of August, 1914.

Allen H. Wright,

City clerk of the City of San Diego, California.

By Magues Deputy

RESOLUTION NO. 17985.

RESOLUTION FIXING TIME FOR HEARING APPEAL.

BE IT RESOLVED. By the Common Council of the City of San Diego as follows:

That Wednesday, August 26th, 1914, at 2 o'clock P. M. of said day, in the Council Chamber in the City Hall of the City of San Diego, California, be and the same are hereby fixed as the time and place for the hearing of the appeal of Mrs. Hannah Howe from the Superintendent of Streets' assessment in the matter of grading and otherwise improving Thirty-second Street, in said City, from the south line of H Street to the north line of M Street, as per Resolution of Intention No. 15687.

The Clerk of said City is hereby directed to give notice of the time and place of hearing said appeal, also of the acts complained of. Said notice to be published in the Evening Tribune for a period of five days.

Passed and adopted by the said Common Council of the said City of San Diego, California, this 12th day of August, 1914, by the following vote, to-wit:

AYES --- COUNCILMEN Schmidt, Manney, Benbough, Adams and Fay.

NOES---NONE.

ABSENT-NONE.

Herbert R. Fay,

President of the Common Council of the City of San Diego, California.

I HEREBY CERTIFY that the above and foregoing Resolution was passed by the Common Council of the said City of San Diego, at the time and by the vote, above stated.

Allen H. Wright,

City Clerk of the City of San Diego, California, and Ex-Officio Clerk of the Common Council of the City of San Diego.

(SEAL)

By W. E. Bartlett Deputy.

I HEREBY CERTIFY that the above and foregoing is a full, true and correct copy of Resolution No. 17985 of the resolutions of the City of San Diego, California, as adopted by the Common Council of said City on the 12th day of August, 1914.

Allen H. Wright,

City Clerk of the City of San Diego, California.

By Maguels Der

RESOLUTION NO. 17986.

BE IT RESOLVED by the Common Council of the City of San Diego as follows:

That the Superintendent of the Department of Finance, Ways and Means, be and he is hereby authorized and directed to advertise for bids for the purchase of 2,664 feet of 10 inch Class "B" Cast Iron Water Pipe, to conform in every respect to the specifications of the Department of Water.

RESOLUTION NO. 17987.

BE IT RESOLVED, by the Common Council of the City of San Diego, as follows:

That the City Engineer of the City of San Diego, California, be and he is hereby authorized and directed to furnish to this Common Council a careful estimate of the number of cubic yards of excavation and the number of cubic yards of embankment necessary to bring L Street in the City of San Diego, California, for the entire width of said street, from property line to property line, from the east line of 32nd Street to a point 200 feet east from the east line of 32nd Street including the entire width and length of all intersections of said L Street with cross streets, between said points, to its official grade and cross-section, excepting such portion of the said I Street and the said intersections of streets between said points required by law to be kept in order or repair by any person or company having railroads tracks thereon;

That said estimate shall be made in duplicate, one copy of which shall be kept on file in the office of the said City Engineer and shall, during office hours, be accessible for inspection by any person who may desire to inspect the same; that the said estimate shall include plans and specifications of any and all culverts and bridges which it may be necessary to construct in doing said work.

And said City Engineer is further directed to furnish this Common Council with a description of the exterior boundaries of the district of lands to be affected and benefited by, and to be assessed to pay the costs and expenses of the aforesaid work or improvement.

RESOLUTION NO. 17988.

BE IT RESOLVED by the Common Council of the City of San Diego, as follows:

That permission be and it is hereby granted H. M. McAuliff, acting for the Republican Central Committee to display a sign on wagon or man in the public streets, reading "Knowland for United States Senator" for 3 days, beginning August 13th, 1914, said permission to be subject to regulation by the Police Department.

RESOLUTION NO. 17989.

BE IT RESOLVED by the Common Council of the City of San Diego, as follows:

That an extension of sixty (60) days time be and it is hereby granted M. D. Goodbody in which to complete his contract for the grading of Third Street, in the City of San Diego, California, from Hawthorn Street to Ivy Street, said extension of time to be an additional extension beyond any extensions of time heretofore granted by this Council, and

The Superintendent of Streets of the City of San Diego, California, is hereby, authorized, empowered and directed to endorse said extension of time upon the contract for the doing of said work.

RESOLUTION NO 17990.

BE IT RESOLVED by the Common Council of the City of San Diego, as follows:

That an extension of sixty (60) days time be and it is hereby granted M. D. Goodbody of in which to complete his contract for the grading/Woolman Avenue, in said City, from the west line of 29th Street to the west line of 40th Street, said extension of time to be an additional extension of time to any heretofore granted by this Council, and

The Superintendent of Streets of said is hereby authorized, empowered and directed to endorse said extension of time upon the contract for the doing of said work upon said Woolman Avenue, between said points.

RESOLUTION NO. 17991.

BE IT RESOLVED by the Common Council of the City of San Diego as follows:

That permission be and it is hereby granted the County Central Committee Progressive

Party to drive an automobile through the streets of San Diego bearing a banner announcing

the meeting of Nylan and Eshelman to be held at the Majestic Theatre Saturady Evening.

August 15th, 1914, said permission to be subject to regulation by the Department of Police.

RESOLUTION NO. 17992.

BE IT RESOLVED by the Common Council of the City of San Diego, as follows:

That an extension of sixty (60) days time be and it is hereby granted C. L. Hyde

Construction Company in which to complete their contract for the grading and other improvements on Carleton Street from the northwesterly line of Shafter Street to the northwesterly

line of Pueblo Lot 198.

RESOLUTION NO. 17993.

BE IT RESOLVED by the Common Council of the City of San Diego, as follows:

That the Auditor be and he is hereby authorized and directed to issue the following licenses, subject to regulation by the Police Department and subject to revocation at any time for cause.

Mrs. Fannie Zemel, junk collector

- R. C. McClure, auto stand on 2nd St. between C and Broadway
- H. L. Kingsburg, Ocean Beach
- L. Louis, " at 4th and E Streets.
- O. E. Nelson, free license as junk collector
- John Broad, free license meddle fruit and vegetables
- D. L. Ansley, fruit and vegetables
- C. T. Miller, fruit and vegetables.

I HEREBY CERTIFY that the above and foregoing are full, true and correct copies of Resolutions Nos. 17986 of the resolutions of the City of San Diego, California, as adopted by the Common Council of said City on the 17th day of August, 1914.

Allen H. Wright,

City Clerk of the City of San Diego, California.

By Jacques Deputy.

RESOLUTION OF INTENTION NO. 17994.

Lewis Street and Fort Stockton Drive.

RESCLVED, that it is the intention of the Common Council of the City of San Diego, California, to order the following street work to be done, upon the following streets in said City, to-wit:

The paving with asphalt pavement laid upon a concrete base, of the roadway of Lewis Street, in said City, from curb line to curb line, from the east line of Hawk Street to the northeasterly line of Fort Stockton Drive, including the roadway of all intersections of said Lewis Street with all cross streets between said points, and also the roadway of all terminations of streets in said Lewis Street, between said points, and also the roadway of said Lewis Street leading into all alleys between said points, (except such portions of said Lewis Street and said intersections and terminations of streets between said points required by law to be kept in order or repair by any person or company having railroad tracks thereon); and also (excepting a strip of land ten feet in width in said Lewis Street, lying along the south side and parallel to and contiguous with that portion of said Lewis Street last above excepted, as being required by law to be kept in order or repair by any person or company

having railroad tracks thereon, which 10 foot strip of land is more particularly described as follows, to-wit: Beginning at a point in said Lewis Street distant 47 feet southerly from the north line, of Lewis Street, and 158.80 feet easterly from the east line of Hermosa Way; thence westerly curving to the right from a tangent line parallel to Lewis Street, with a radius of 104.5 feet through an angle of 11° a distance of 20.06 feet to a point; thence north 79° 15' west tangent to the last described curve 35.56 feet to a point; thence curving to the left, with a radius of 70.5 feet through an angle of 11° a distance of 13.54 feet to a point; thence south 89° 45' west tangent to the last described curve 63.36 feet to a point; thence curving to the right, with a radius of 504.5 feet through an angle of 0° 51' 26" a distance of 7.55 feet to a point on the northeasterly line of Fort Stockton Drive; thence southeasterly curving to the right from a tangent line whose course is south 63° 0' 28" east, with a radius of 540 feet through an angle of 2° 35' 23" a distance of 24.41 feet to a point; thence north 89° 45' east 118.53 feet to the point of beginning); all according to the specifications therefor contained in Ordinance No. 5176 of the ordinances of said City, and according to and as shown upon the plans, drawings and typical cross-sections and specifications therefor contained in Document No. 79445, on file in the office of the City Clerk of said City, and copies of which are on file in the office of the City Engineer of said City.

Also, as a part of said work, the construction of concrete curbing upon the said Lewis Street on both sides thereof, from the east line of Hawk Street to the northeasterly line of Fort Stockton Drive, including the returns in all intersections of said Lewis Street with all cross streets, between said points (except such portions of the said Lewis Street and said intersections of streets between said points already curbed with concrete at the time of the adoption of this resolution of intention), according to the specifications therefor contained in Ordinance No. 5250 of the ordinances of said City, and according to and as shown upon the said plans, drawings and typical cross-sections and specifications contained in said Document No. 79445.

Also, as a part of said work, the construction of three twenty-four-inch reinforced concrete culverts and their accessories, in the intersection of said Lewis Street with Ibis Street.

Also, as a part of said work, the construction across the intersection of said Lewis Street with Calhoun Street of two twenty-four inch reinforced concrete culverts, with their accessories, said culverts to be located at the east and west sides of said intersection.

Also, as a part of said work, the construction in said Lewis Street, on the curb line at the northeast corner of the intersection of said Lewis Street with Hermosa Way, of one cement concrete catch basin, and its accessories.

Also, as a part of said work, the construction of one eighteen-inch reinforced concrete culvert, and its accessories, commencing at the catch basin last above described, and running thence southwesterly across said Lewis Street and across the intersection and termination of said Lewis Street and across the intersection and termination of said Lewis Street and across the intersection and termination of said Hermosa Way and Fort Stockton Drive, to a point at the southwesterly curb line of said Fort Stockton Drive, where said curb line is intersected by the south line of said Lewis Street produced westerly; (except the portions of each of said culverts extending across and under the railway tracks of the San Diego Electric Railway Company); all according to and as shown upon the plans, drawings and typical cross-sections and specifications therefor contained in said Document No. 79445.

Also, the paving with asphalt pavement laid upon a concrete base, of the roadway of Fort Stockton Drive, in said City, from curb line to curb line, from the south line of Lewis Street, produced west, to the northwesterly line of Trias Street, including the roadway of all intersections of said Fort Stockton Drive with all cross streets between said points

mandan sa sanatanan jayah ay ari kaman manah sa mahala ka manah sa mahala ka manah hari ka mahala ka manah har

and also the roadway of all terminations of streets in said Fort Stockton Drive, between said points, and also the roadway of said Fort Stockton Drive leading into all alleys between said points; (except such portions of the said Fort Stockton Drive and said intersections and terminations of streets between said points required by law to be kept in order or repair by any person or company having railroad tracks thereon); and also (excepting a strip of land ten feet in width in said Fort Stockton Drive lying along the south side of and parallel with and adjacent to that portion of said Fort Stockton Drive last above excepted as being required by law to be kept in order or repair by any person or company having railroad tracks there on, which said 10 foot strip of land is more particularly described as follows; to-wit: Beginning on the northeasterly line of Fort Stockton Drive, at a point distant 47 feet southerly from the north line of Lewis Street, and 40.27 feet easterly from the east line of Hermosa Way; thence curving to the left, from a tangent line whose course is north 60° 25' 5" west, with a radius of 540 feet through an angle of 2° 35' 23" a distance of 24.41 feet to a point; thence curving to the right from a tangent line whose course is north 89° 23' 34" west, with a radius of 504.5 feet through an angle of 22° 21' 34" a distance of 196.88 feet to a point; thence north 67° 2' west tangent to the last described, curve 660.45 feet to a point; thence curving to the right, with a radius of 504.5 feet through an angle of 32° 13' a distance of 283.67 feet to a point; thence north 34° 49' west tangent to the last described curve 222.76 feet to a point; thence curving to the left with a radius of 495.5 feet through an angle of 19° a distance of 164.31 feet to a point; thence north 53° 49' west tangent to the last described curve 995.63 feet to a point on the south east curb line of Trias Street produced southwesterly; thence south 36° 11' west 10 feet to a point; thence south 53° 49' east 995.63 feet to a point; thence curving to the right with a radius of 485.5 feet through an angle of 19° a distance of 161 feet to a point; thence south 34° 49' east tangent to the last described curve 222.76 feet to a point; thence curving to the left with a radius of 514.5 feet through an angle of 32° 13' a distance of 289.30 feet to a point; thence south 67° 2' east tangent to the last described curve 660.45 feet to a point; thence curving to the left, with a radius of 514.5 feet through an angle of 23° 13' a distance of 208.48 feet to a point; thence north 89° 45' east tangent to the last described curve, 13.13 feet to the point of beginning); according to the specifications therefor contained in said Ordinance No. 5176 of the ordinances of said City, and according to and as shown upon the said plans, drawings and typical cross-sections and specifications contained in said Document No. 79445.

Also, as a part of said work, the construction of concrete curbing upon the said Fort Stockton Drive on both sides thereof, from the south line of Lewis Street produced west to the northwesterly line of Trias Street, including the returns in all intersections of said Fort Stockton Drive with all cross streets between said points, and also including the returns at all terminations of streets with said Fort Stockton Drive, between said points, except such portions of the said Fort Stockton Drive and said intersections and terminations of streets between said points already curbed with concrete at the time of the adoption of this Resolution of Intention; according to the specifications therefor contained in said Ordinance No. 5250 of the ordinances of said City, and according to and as shown upon the said plans, drawings and typical cross-sections and specifications contained in said Document No. 79445.

Also as a part of said work, the construction in the said Fort Stockton Drive, at the curb line at the southeasterly corner of the intersection of Hickory Street with said Fort Stockton Drive, of one cement concrete catch basin, and its accessories, and also the construction in said Fort Stockton Drive, at the curb line at the northeasterly corner of the intersection of Canyon Road with said Fort Stockton Drive, of one cement concrete catch basin, and its accessories.

en la companya di salah di kacamatan kang di kacamatan kang di kacamatan kang di kacamatan kang di kacamatan k

Also, as a part of said work, the construction across said Fort Stockton Drive of one eighteen-inch double-strength cement pipe culvert, commencing at the catch basin first above described, running thence across said Fort Stockton Drive at a point where the easterly line of Canyon Road intersects the northeasterly line of Fort Stockton Drive, (except such portions of said pipe extending across and under the railway tracks of the San Diego Electric Railway Company).

Also, as a part of said work, the construction across the said Fort Stockton Drive, at the easterly gutter line of the termination of Hortensia Street in said Fort Stockton Drive, of one eighteen-inch reinforced concrete culvert, and its accessories, (except such portions of said culvert extending across and under the railway tracks of the San Diego Electric Railway Company); all according to and as shown upon the plans, drawings and typical cross-sections and specifications therefor contained in said Document No. 79445.

All of said plans, drawings and typical cross-sections and specifications contained in said Document No. 79445 are hereby approved and adopted as the plans, drawings and typical cross-sections and specifications to be followed in connection with the specifications contained in said Ordinances No. 5176 and No. 5250, in said paving of and said work upon said Lewis Street and said Fort Stockton Drive, between the points hereinbefore mentioned, and by reference thereto all said plans, drawings and typical cross-sections and specifications contained in said tions contained in said Ordinances No. 5176 and 5250 are incorporated herein and made a part hereof.

The said Common Council hereby determines that serial bonds bearing interest at the rate of seven per cent. per annum shall be issued to represent assessments of twenty-five dollars or over for the cost of said work or improvement. Said serial bonds shall extend over a period of nine years from the second day of January next succeeding their issuance, and an even annual proportion of the principal sum thereof shall be payable by coupon, on the second day of January, every year after their date, until the whole is paid, and the interest shall be payable semi-annually, by coupon, on the second days of January and July, respectively, of each year, at the rate of seven per cent. per annument all sums unpaid, until the whole of said principal and interest are paid. Said bonds shall be issued in accordance with the provisions of an Act of the Legislature of the State of California, entitled, "An Act to Provide a System of Street Improvement Bonds to Represent Certain Assessments for the Cost of Street Work and Improvement Within Municipalities, and also for the Payment of such Bonds," approved February 27th, 1893, and of all acts supplementary thereto, or amendatory thereof. And said Common Council hereby determines that said serial bonds shall be issued to represent the expenses of said work or improvement.

That the contemplated work of improvement, hereinbefore mentioned, is in the opinion of said Common Council of more than local and ordinary public benefit, and the expense of said work and improvement is made chargeable upon the district hereinafter described, and said Common Council does hereby declare said district to be the district benefited by said work and improvement, and to be assessed to pay the costs and expenses thereof. Said district is described as follows, to-wit: All that real property in the said City of San Diego included within the following exterior boundry lines, to-wit:

Beginning at a point on the east line of Hawk Street distant 150 feet south from the south line of Lewis Street; thence east on a line parallel to and distant 150 feet south from the south line of Lewis Street to a point distant 100 feet east from the east line of Hawk Street; thence north on a line parallel to and distant 100 feet east from the east line of Hawk Street to a point distant 150 feet north from the north line of Lewis Street; thence west on a line parallel to and distant 150 feet north from the north line of Lewis Street to a point distant 100 feet east from the east line of Ibis Street; thence north on a line parallel to and distant 100 feet east from the east line of Ibis Street to a point distant

200 fest north from the north line of Montecito Way; thence west on a line parallel to and distant 200 feet north from the north line of Montecito Way to a point distant 100 feet west from the west line of Ibis Street; thence north on a line parallel to and distant 100 feet west from the west line of Ibis Street to a point distant 150 feet south from the south line of Hunter Street; thence east on a line parallel to and distant 150 feet south from the south line of Hunter Street to an intersection with the west line of Goldfinch Street; thence north-along the west line of Goldfinch Street to an intersection with the south line of Barr Avenue; thence northerly to an intersection of the west line of Goldfinch Street with the north line of Barr Avenue; thence north along the west line of Goldfinch Street to an intersection with the south line of Franklin Court; thence east along the south line of Franklin Court to an intersection with the east line of Franklin Court; thence north along the east line of Franklin Court to an intersection with the south line of Court Way; thence west along the south line of Court Way and said south line produced west to an intersection with the westerly line of Hawk Street; thence northerly along the westerly line of Hawk Street to an intersection with the southwesterly line of Arcadia Drive; thence northwesterly, westerly and southeasterly along the southwesterly, southerly and northeasterly lines of Arcadia Drive to a point on said northeasterly line distant 158.08 feet southeasterly from the northwesterly corner of lot 11, Avalon Heights; thence southeasterly to the northwesterly corner of lot 4. Avalon Heights; thence south along the west line of said lot 4 to an intersection with the north line of Arnold & Choate's Addition; thence west along the north line of Arnold and Choate's Addition to a point distant 115 feet west from the west line of Jackdaw Street produced north; thence south on a line parallel to and distant 115 feet west from the west line of Jackdaw Street produced north and the west line of Jackdaw Street to a point distant 150 feet north from the north line of Montecito Way; thence west on a line parallel to and distant 150 feet north from the north line of Montecito Way to a point distant 100 feet east from the east line of Randolph Street; thence north on a line parallel to and distant 100 feet east from the east line of Randolph Street to an intersection with the south line of Hunter Street; thence west along the south line of Hunter Street and said south line produced west to an intersection with the west line of Calhoun Street; thence north along the west line of Calhoun Street to the northeast corner of block 2, North Florence Heights; thence west along the north line of said block 2 to an intersection with the easterly line of Mission Hills; thence northerly along the easterly line of Mission Hills to the northeasterly corner of Villa Lot 59, Mission Hills; thence westerly along the northerly line of said Villa Lot 59, to the southeasterly corner of Allen Terrace; thence northerly a long the easterly line of Allen Terrace to the northeasterly corner of Allen Terrace; thence westerly and northwesterly along the northerly and northeasterly lines of Allen Terrace to an intersection with the southerly line of Canyon Road; thence westerly and southwesterly along the southerly and southeasterly line of Canyon Road to an intersection with the north line of Mission Hills; thencewest along the north line of Mission Hills to the most westerly corner of Villa Lot 1, Mission Hills; thence northwesterly to an intersection of the northeasterly line of Pine Street with the northwesterly line of Hortensia Street; thence northeasterly, northwesterly and westerly along the northwesterly, southwesterly and southerly line of Hortensia Street to the westerly corner of lot 5, Mission Hills No. 2; thence northwesterly to the southerly corner of lot 3, block 529, Old San Diego; thence northwesterly along the southwesterly line of said lot 3 to the westerly corner of said lot 3; thence northeasterly along the northwesterly line of said lot 3 and said northwesterly line produced northeasterly and northeasterly along the northwesterly line of lot 4, block 528, Old San Diego, to a point distant 150 feet northeasterly from the northeasterly line of Cherry Street; thence northwesterly on a line parallel to and distant 150 feet northeasterly from the northeast-

erly line of Cherry Street to an intersection with the southeasterly line of Arista Street;

thence southwesterly along the southeasterly line of Arista Street to a point distant 325 feet southwesterly from the southwesterly line of Chestnut Street; thence southeasterly on a line parallel to and distant 325 feets southwesterly from the southwesterly line of Chestnut Street to an intersection with the northwesterly line of Ampudia Street; thence easterly to an intersection of the northeasterly line of Whitman Street with the southeasterly line of Ampudia Street; thence southeasterly along the northeasterly line of Whitman Street to an intersection with the northwesterly line of Witherby Street; thence northeasterly along the northwesterly line of Witherby Street to an intersection with the southwesterly line of Chestnut Street; thence southeasterly to northwesterly corner of lot 1, block 7, Mission Hills; thence southeasterly along the northeasterly line of said lot 1 to an intersection with the westerly line of Ingleside Avenue; thence southeasterly to the southwesterly corner of lot 8, block 8, Mission Hills; thence easterly along the southerly line of said lot 8 and easterly along the southerly line of said lot 8 produced easterly and easterly along the southerly line of lot 25, said block 8 to an intersection with the westerly line of Arguello Street; thence southeasterly to the southwesterly corner of lot 4, block 9, Mission Hills; thence easterly along the southerly line of said lot 4 to the southeasterly corner of said lot 4; thence southeasterly to the southwesterly corner of lot 19, block 9, Mission Hills; thence easterly along the southerly line of said lot 19 to an intersection with the westerly line of Arden Way; thence southeasterly to the southwesterly corner of loto, block 10, Mission Hills; thence easterly along the southerly line of said lot 6 to the southeasterly corner of said lot 6; thence southeasterly to the southwesterly corner of lot 18, block 10. Mission Hills; thence easterly along the southerly line of said lot 18 to the southeasterly corner of said lot 18; thence southeasterly to a point on the easterly line of St. James Place distant 115 feet northerly from the northerly line of Sunset Boulevard; thence easterly on a line parallel to and distant 115 feet northerly from the northerly line of Sunset Boulevard to a point distant 350 feet easterly from the easterly line of St. James Place; thence southerly on a line parallel to and distant 350 feet easterly from the easterly line of St. James Place to an intersection with the northerly line of Sunset Boulevard; thence easterly along the northerly line of Sunset Boulevard to an intersection with the southwesterly line of Fort Stockton Drive; thence southeasterly to the southerly corner of lot 2, block 14, Mission Hills; thence northeasterly along the southeasterly line of said lot 2 to the easterly corner of said lot 2; thence southeasterly and easterly along the southwesterly and southerly line of the alley in said block 14 to an intersection with the west line of Stephens Street; thence easterly to a point on the easterly line of Stephens Street distant 125 feet southerly from the southerly line of Lewis Street; thence easterly on a line parallel to and distant 125 feet southerly from the southerly line of Lewis Street to an intersection with the westerly line of Kite Street; thence easterly to a point on the easterly line of Kite Street distant 135 feet southerly from the southerly line of Lewis Street; thence easterly on a line parallel to and distant 135 feet southerly from the southerly line of Lewis Street to an intersection with the westerly line of Ibis Street; thence easterly to a point on the easterly line of Ibis Street distant 125 feet southerly from the southerly line of Lewis Street; thence easterly on a line parallel to and distant 125 feet southerly from the southerly line of Lewis Street to an intersection with the westerly line of Hawk Street; thence easterly to the point or place of beginning; excepting therefrom all public streets, roads, alleys, avenues and highways.

A plat of which said district, indicating by a boundary line the extent of the territory included in said assessment district, approved by this Common Council, is on file in the office of the City Engineer of said City, reference to which is hereby made.

That the Evening Tribune, a daily newspaper published and circulated, and of general circulation, in the said City of San Diego, be, and it is hereby designated as the newspaper

and the state of t

in which this Resolution of Intention shall be published by two insertions, and the notice of the passage thereof shall be published by two insertions, in the manner and by the persons required by law.

That the Clerk of the said City of San Diego be, and he is hereby directed to post this Resolution conspicuously for two days on or near the chamber door of the said Common. Council, and to cause the same to be published by two insertions in said daily newspaper in the manner required by law.

That the Street Superintendent of the said City of San Diego shall, after the passage of this Resolution of Intention, cause to be conspicuously posted along all streets and parts of streets and other public places and rights of way where the work and improvement hereinbefore described is to be done and made, notices of the passage of this Resolution, in the manner and in the form required by law, and shall also cause a notice similar in substance to be published by two insertions in said daily newspaper, in the manner required by law, and the reupon said Superintendent of Streets shall cause to be filed in the office of the City Clerk of said City, affidavits showing the posting and publication of the said notices of street work.

That the City Clerk of said City be, and he is hereby directed, immediately upon the passage of this Resolution of Intention, to mail, with postage thereon prepaid, to each property Owner whose property is to be assessed to pay the costs and expenses of said improvement, a postal card containing notice of the passage of this Resolution, designating the location and limits of the improvement provided for herein, and referring to this resolution for particulars, and stating that property belonging to such owner is to be assessed for said improvement, all in the manner, substance and form as prescribed by law; and thereupon said Clerk shall cause to be filed affidavits in proof of such mailing.

Passed and adopted by the said Common Council of the said City of San Diego, California, this 17th day of August, 1914, by the following vote, to-wit: AYES --- COUNCILMEN Schmidt, Manney, Benbough, Adams and Fay.

NOES---NONE.

ABSENT-NONE.

Herbert R. Fay.

President of the Common Council of the City of San Diego, California.

I HEREBY CERTIFY that the above and foregoing Resolution of Intention was passed by the Common Council of the said City of San Diego, at the time and by the vote above stated.

City Clerk of the City of San Diego, California, and Ex-Officio Clerk of the Common Council of the City of San Diego.

(SEAL)

By W. E. Bartlett Deputy.

I HEREBY CERTIFY that the above and foregoing is a full, true and correct copy of Resolution No. 17994 of the resolutions of the City of San Diego, California, as adopted by the Common Council of said City on the 17th day of August, 1914.

. Allen H. Wright,

City Clerk of the City of San Diego, California.

RESOLUTION NO. 17995.

BE IT RESOLVED, By the Common Council of the City of San Diego, as follows:

That Honorable O. M. Schmidt, Superintendent of the Department of Finance, Ways and Means of said City, be and he is hereby authorized and directed to advertise for bids for the purchase of certain steel pipe and valves, in quantities shown in that certain document now on file in the office of the City Clerk and being marked Document No. 80132, the same to be used in the construction of the Bonita pipe line, as provided for in the Water Conservation Bond Fund.

That said bids shall be filed with the City Clerk, and opened by the Common Council of said City.

The City Attorney is hereby authorized and directed to prepare and to submit to the Superintendent of the Department of Finance, Ways and Means, the proposal to bidders for the supplies herein mentioned.

Passed and adopted by the said Common Council of the said City of San Diego, California, this 17th day of August, 1914, by the following vote, to-wit:

AYES --- COUNCILMEN Schmidt, Manney, Benbough, Adams and Fay.

NCES---NONE.

ABSENT-NONE.

Herbert R. Fay,

President of the Common Council of the City of San Diego, California.

I HEREBY CERTIFY that the above and foregoing Resolution was passed by the Common Council of the said City of San Diego, at the time and by the vote, above stated.

Allen H. Wright,

City Clerk of the City of San Diego, California, and Ex-Officio Clerk of the Common Council of the City of San Diego.

(SEAL)

By W. E. Bartlett Deputy.

I HEREBY CERTIFY that the above and foregoing is a full, true and correct copy of Resolution No. 17995 of the resolutions of the City of San Diego, California, as adopted by the Common Council of said City on the 17th day of August, 1914.

Allen H. Wright,
City Clerk of the City of San Diego, California.
By Deputy.

RESOLUTION NO. 17996.

A RESCLUTION OF THE CITY OF SAN DIEGO PERMITTING THE ATCHISON,

TOPEKA & SANTA FE RAILWAY COMPANY TO CONSTRUCT BY PRIVATE CONTRACT

A CERTAIN SEWER.

BE IT RESCLVED, By the Common Council of the City of San Diego, as follows:

That the Atchison, Topeka & Santa Fe Railway Company, a corporation, beand the same is hereby permitted and authorized to construct at private contract, the following eight-inch vitrified tile pipe sewer in said City:

Commencing at the intersection of the center line of Atlantic Street with C Street projected; thence southwesterly and westerly a distance of approximately 430 feet to a connection at the new passenger station, together with two manholes and all accessories, according to the plans and plat contained in Document No. 79207 on file in the Office of the City Clerk of said City.

That said sewer shall be constructed in conformity with the ordinances of the City of San Diego, and under the supervision and direction of the Department of Fire and Sewers of said City.

Passed and adopted by the said Common Council of the said City of San Diego, California, this 17th day of August, 1914, by the following vote, to-wit:

AYES---CCUNCILMEN Schmidt, Manney, Benbough, Adams and Fay.

NOES---NONE.

ABSENT-NONE.

Herbert R. Fay,

And the second

President of the Common Council of the City of San Diego, California.

I HEREBY CERTIFY that the above and foregoing Resolution was passed by the Common Council of the said City of San Diego, at the time and by the vote, above stated.

Allen H. Wright,

City Clerk of the City of San Diego, California, and Ex-Officio Clerk of the Common Council of the City of San Diego.

(SFAL)

By W. E. Bartlett Deputy.

I HEREBY CERTIFY that the above and foregoing is a full, true and correct copy of Resolution No. 17996 of the resolutions of the City of San Diego, California, as adopted by the Common Council of said City on the 17th day of August, 1914.

Allen H. Wright,

City Clerk of the City of San Diego, California.

y Alques Deputy.

RESOLUTION NO. 17997.

BE IT RESOLVED, By the Common Council of the City of San Diego, as follows:

That Honorable O. M. Schmidt, Superintendent of the Department of Finance, Ways and Means, be and he is hereby authorized and directed to advertise for bids for the purchase of 5000 barrels of cement, to be used in the repair of the Dulzura Conduit, as provided for in the Water Conservation Bond Fund issue.

That said bids shall be filed with the City Clerk, and opened by the Common Council of said City.

That the proposal for said bids shall specify that cement shall be equal in all respects to that called for under specifications of the Department of Water of the City of San Diego, marked Document No. 80138, and shall pass inspection and meet with the approval of Hydraulic Engineer of the Department of Water.

Said cement to be delivered in car load lots as required by the Department of Water, at the Water Department pipe yards at the siding on Santa Fe tracks on California Street, near Fir, in the City of San Diego.

Passed and adopted by the said Common Council of the said City of San Diego, California, this 17th day of August, 1914, by the following vote, to-wit:

AYES --- COUNCILMEN Schmidt, Manney, Benbough, Adams and Fay.

NOES---NONE.

ABSENT-NONE.

Herbert R. Fay,

President of the Common Council of the City of San Diego, California.

I HEREBY CERTIFY that the above and foregoing Resolution was passed by the Common Council of the said City of San Diego, at the time and by the vote, above stated.

Allen H. Wright,

City Clerk of the City of San Diego, California, and Ex-Officio Clerk of the Common Council of the City of San Diego.

(SEAL)

By W. E. Bartlett Deputy.

I HEREBY CERTIFY that the above and foregoing is a full, true and correct copy of Resolution No. 17997 of the resolutions of the City of San Diego, California, as adopted by the Common Council of said City on the 17th day of August, 1914.

Allen H. Wright,

City Clerk of the City of San Diego, California

Magule Deputy.

RESOLUTION NO. 17998.

DECLARING THE RESULT OF THE SPECIAL ELECTION HELD IN CERTAIN TERRIT ORY DESIGNATED AS ENCANTO AND CHOLLAS, IN THE COUNTY OF SAN DIEGO, STATE OF CALIFORNIA, FOR THE PURPOSE OF THE SUBMISSION OF A PROPOSITION TO ANNEX CERTAIN ADDITIONAL TERRITORY DESIGNATED AS ENCANTO AND CHOLLAS TO THE CITY OF SAN DIEGO, ON THE FOURTH DAY OF AUGUST, A. D. 1914.

WHEREAS, a special election was held in certain territory designated as Encanto and Chollas, in the County of San Diego, State of California, on the fourth day of August, A. D. 1914, in pursuance of the provisions of Ordinance No. 5621 of the ordinances of the City of San Diego, entitled, "An Ordinance calling a special election for the submission of a proposition to annex certain additional territory designated as Encanto and Chollas to the City of San Diego, to the qualified electors residing therein", approved on the 8th day of June, 1914; and

WHEREAS, at said special election the proposition mentioned in said Ordinance and hereinafter particularly set out was actually submitted to the qualified electors of said territory; and

WHEREAS, all the various election boards appointed in said Ordinance have made returns of the said election to the City Clerk of said City of San Diego, and to the Common Council of said City, all as required by law; and

WHEREAS, all the said returns have been at a meeting of said Common Council heretofore held publicly opened and canvassed by the said Common Council, and the vote for and
against the said proposition voted upon at said election has been duly estimated by the
said Common Council and the result thereof estimated, NOW THEREFORE,

The result of said election is, and is hereby declared as follows:

The whole number of votes cast in said territory at said election is Four Hundred and Thirty.

That on the proposition, which reads as follows: "Shall the City of San Diego annex to, incorporate in and make a part of said City the district commonly known as Encanto and Chellas, said district assuming its legitimate portion of all obligations and taxation arising from bond issues in the City of San Diego, as set forth in Ordinance No. 4539, Ordinance No. 4786, Ordinance No. 4152 and Ordinance No. 5105, concerning Harbor, Water and Park Improvement Bonds, amounting in the aggregate to \$5,883,000.00"? the vote was:

	FOR		<u>AGAINS T</u>
First Precinct	30	t	134
Second Precinct	,149		113

That the total number of votes given in said territory in favor of said proposition is One Hundred and Seventy-nine, and the total number of votes given against said proposition is Two Hundred and Forty-seven, and said proposition has not received the vote of two-thirds of all the voters voting at said election.

Passed and adopted by the said Common Council of the said City of San Diego, California, this 17th day of August, 1914, by the following vote, to-wit:

AYES---COUNCILMEN Schmidt, Manney, Benbough, Adams and Fay.

NOES---NONE.

ABSENT-NONE.

Herbert R. Fay,

President of the Common Council of the City of San Diego, California.

I HEREBY CERTIFY that the above and foregoing Resolution was passed by the Common Council of the said City of San Diego, at the time and by the vote, above stated.

Allen H. Wright,

City Clerk of the City of San Diego, California, and Ex-Officio Clerk of the Common Council of the City of San Diego.

(SEAL)

By W. E. Bartlett Deputy.

I HEREBY CERTIFY that the above and foregoing is a full, true and correct copy of Resolution No. 17998 of the Resolutions of the City of San Digo, California, as adopted by the Common Council of said City on the 17th day of August, 1914.

基門的學科 化分子 ()产品的分配或型流型摄影

Allen H. Wright,

City Clerk of the City of San Diego, California.

By Jacquel Deputy

RESOLUTION NO. 17999.

ADOPTING MAP OF OVERLOOK, AND ACCEPTING THE STREETS AND HIGHWAYS THEREIN.
BE IT RESOLVED By the Common Council of the City of San Diego, as follows:

Said Common Council hereby finds that that certain map, entitled, "Overlook, being a subdivision of Pueblo Lot 268 and No. 269 of the Pueblo Lands of the City of San Diego, California, according to the Pascoe Map thereof. Surveyed May, 1914, A. P. McCarton, Civ. Engr.," is made in the manner and form prescribed by law, and conforms to the surrounding surveys; and that said map and the subdivision of land shown thereon is hereby allowed; and said Common Council hereby accepts on behalf of the public the following streets shown on said map, to-wit: Buenos Avenue, Elenor Street, Elevation Road, Ellsworth Street, Crown Street, Monitor Road, Everview Road, Solar Street, Brownell Street, Cushman Avenue, Know Street, Onstad Street, and two unnamed paths, and also a right of way six feet in width across the back of each lot shown on said map for the use of public utilities. And said streets, avenues, roads, paths and easement are hereby declared to be public streets, avenue, roads, paths and dedicated to the public use.

The Clerk of said City is hereby authorized and directed to endorse upon said map, as and for the act of this Common Council, that said streets, avenues, roads, paths and easement are accepted on behalf of the public as hereinbefore stated.

Passed and adopted by the said Common Council of the said City of San Diego, California, this 17th day of August, 1914, by the following vote, to-wit:

AYES---COUNCILMEN Schmidt, Manney, Benbough, Adams and Fay.

NOES---NONE.

ABSENT-NONE.

Herbert R. Fay,

President of the Common Council of the City of San Diego, California.

I HEREBY CERTIFY that the above and foregoing Resolution was passed by the Common Council of the said City of San Diego, at the time and by the vote, above stated.

'Allen H. Wright,

City Clerk of the City of San Diego, California, and Ex-Officio Clerk of the Common Council of the City of San Diego.

(SEAL)

By W. E. Bartlett Deputy.

I HEREBY CERTIFY that the above and foregoing is a full, true and correct copy of Resolution No. 17999 of the resolutions of the City of San Diego, California, as adopted by the Common Council of said City on the 17th day of August, 1914.

Allen H. Wright,

City Clerk of the City of San Diego, California.

By Macquel Deputy.

RESOLUTION NO. 18000.

BE IT RESOLVED, By the Common Council of the City of San Diegozas follows:

That the diagram of the property affected or benefited by the proposed work or improvement to be done on University avenue, between the east line of Park Boulevard and the easterly boundary of the City, in said City of San Diego, as described in Resolution No. 17201 and to be assessed to pay the expenses thereof, which said diagram has been made by the City Engineer of the City of San Diego, California, pursuant to directions from this Common Council, and which said diagram is dated August 17th, 1914, be, and the same hereby is approved.

And the Clerk of said city is directed at the same time of this approval, to certify the fact and date thereof, and to immediately deliver said diagram so certified to the Superintendent of Streets of said city.

I HEREBY CERTIFY that the above and foregoing is a full, true and correct copy of Resolution No. 18000 of the resolutions of the City of San Diego, California, as adopted by the Common Council of said City on the 17th day of August, 1914.

Allen H. Wright,

City Clerk of the City of San Diego, California.

y Haraus Deputs

RESOLUTION NO. 18001.

BE IT RESOLVED by the Common Council of the City of San Diego, as follows:

That the City Engineer be and he is hereby authorized and directed to submit elevations to establish the grade on Tennyson Street, in said City, between the northwesterly line of Capistrano Street and the southeasterly line of Pueblo Lot No. 200.

RESOLUTION NO. 18002.

BE IT RESCLVED by the Common Council of the City of San Diego, as follows:

That the City Engineer submit elevations to establish the grade of Capistrano

Street, between the northeasterly line of Pueblo Lot No. 200, and the northeasterly line of Poe Street.

RESOLUTION NO. 18003.

BE IT RESOLVED by the Common Council of the City of San Diego, as follows:

That the City Engineer be and he is hereby authorized and directed to submit elevations to establish the grade on Honeycutt Street, betweenPacific Avenue, and Sunset.

RESOLUTION NO. 18004.

BE IT RESOLVED by the Common Council of the City of San Diego, as follows:

That the City Engineer be and he is hereby authorized and directed to submit elevations to establish the grade of Poe Street, between the northwesterly line of Capistrano Street and the southeasterly line of Pueblo Lot No. 200.

RESOLUTION NO. 18005.

BE IT RESOLVED by the Common Council of the City of San Diego, as follows:

That the City Engineer be and he is hereby authorized and directed to submit elevations to establish the grade of Quimby Street in said City, between the northwesterly line of Capistrano Street and the southeasterly line of Pueblo Lot No. 200.

RESOLUTION N.O. 18006.

BE IT RESOLVED by the Common Council of the City of San Diego, as follows:

化精胶剂 经股份债券 医二甲酚 化邻二甲酚 经收益额额

That the City Engineer be and he is hereby authorized and directed to submit elevations to establish the grade on Sterne Street, in said City, between the southwesterly line of Tennyson Street, and the southeasterly line of Pueblo Lot No. 200.

RESOLUTION NO. 18007.

BE IT RESOLVED by the Common Council of the City of San Diego, as follows:

That an extension of four months time be and it hereby is granted property owners in which to lay sidewalks and curbs on Douglas Street, in said City, between Eagle Street and Goldfinch Street.

RESOLUTION NO. 18008.

BE IT RESOLVED by the Common Council of the City of San Diego, as follows:

That an additional extension of ninety (90) days time be and it hereby is granted Property Owners in which to lay sidewalks and curbs on Robinson Avenue, in front of Lots 22 to 24. Block 225, of University Heights.

RESOLUTION NO. 18009.

BE IT RESCLVED by the Common Council of the City of San Diego, as follows:

That the Department of Finance, Ways and Means be and it is hereby authorized to pass the claim of N. J. Anderson, for work of cutting off the flange rails on the municipal pier tracks at the foot of Broadway, according to the following report of the Chief Inspector for the Harbor Improvement, to-wit:-

"I beg to report that Mr. N. J. Anderson, Contractor, has completed the work of cutting off of the flange rails on the Municipal Pier tracks at the foot of Broadway on August 14th, 1914, and I recommend the acceptance of same.

Also, that on the 15th day after the completion of said work there will be due him 75% of \$1248.00 i. e. \$936.00 Aug 29 and 35 days thereafter an 25% or the balance, \$312.00 Sept 18 Making a total of the contract price... \$1,248.00.

Respectfully submitted, Eugene A. Schmidt,
Chief Inspector for the Harbor Improvement"

All as contained in Document No. 80180 on file in the office of the City Clerk of said City.

RESOLUTION NO. 18010.

BE IT RESOLVED by the Common Council of the City of San Diego, as follows:

That Sergeant G. H. Pringle be and he hereby is releived from Jailer and placed in charge of the Mounted Patrol, said change to take effect at once.

RESOLUTION NO. 18011.

BE IT RESOLVED by the Common Council of the City of San Diego, as follows:

That the Chief of Police be and he is hereby authorized to issue permit No. 36 to W. B. Moore, collector for the Standard Oil Company, to carry concealed a pistol or revolver for his own protection only, said permit to be revoked if the privilege is abused, and to expire on the 17th day of August, 1915.

RESOLUTION NO. 18012.

BE IT RESOLVED by the Common Council of the City of San Diego, as follows:

That the Auditor be and he is hereby authorized and directed to issue the following

licenses, subject to regulation by the Police Department, and subject to revocation at any time for cause.

Radin & Johnson, second hand store, 413 H Street, License

H. E. Gressler, Moving Picture Theatre, 2171 Logan Avenue, capacity 450 seats, subject to approval of Fire, Building and Electrical Departments.

Sunshine Apartments, Runner's License.

Fred Sandford, Auto stand at Ocean Beach, 1 car.

C. L. Ashley, Pool hall, 3 tables, Ocean Beach.

I HEREBY CERTIFY that the above and foregoing are full, true and correct copies of Resolutions Nos. 18001, 18002, 18003, 18004, 18005, 18006, 18007, 18008, 18009, 18010, 18011, 18012, of the Resolutions of the City of San Diego, California, as adopted by the Common Council of said City on the 19th day of August, 1914.

Allen H. Wright,

City Clerk of the City of San Diego, California.

By Jacques Deputy.

RESOLUTION NO. 18013.

FOR THAT WHEREAS, the City of Santa Monica, a municipality in the County of Los Angeles, State of California, by its municipal officers, has appealed to this Common Council requesting that the City of San Diego allow said City of Santa Monica to use a certain steam fire engine belonging to said City of San Diego, and at this time not in use by said City of San Diego, and not immediately required by the Fire Department of said City of San Diego; and

WHEREAS, it appears to this Common Council that said City of Santa Monica is in grave danger of serious damage by fire by reason of inadequate fire protection; and

WHEREAS, it further appears to this Common Council that said City of Santa Monica has ordered and has contracted for certain fire fighting equipment, manufacture and delivery of which will necessitate an additional period of two to three months; and

WHEREAS, it appears to this Common Council that said City of San Diego has heretofore loaned other municipalities of this State the use of certain of its fire apparatus, and
it further appearing that the City of San Diego has borrowed from and had the use of fire
fighting equipment from other municipalities of this State, particularly the City of Los
Angeles, NOW THEREFORE,

BE IT RESOLVED; By the Common Council of the City of San Diego, as follows:

That the Honorable Percy J. Benbough, Superintendent of the Department of Fire and Sewers of the City of San Diego, be and he is authorized and empowered to deliver to the proper officials of the municipality of Santa Monica, of the County of Los Angeles, State of California, one steam fire engine. That all expense incident to the transportation and care of said engine shall be borne by said City of Santa Monica, and that said engine shall be in the custody of an engineer belonging to the Fire Department of the City of San Diego, whose salary shall be paid by said City of Santa Monica, and that in accepting said steam fire engine, said City of Santa Monica, by its proper officials, shall execute in writing a receipt and acceptance for the use and shall assume responsibility for the return of said steam fire engine to the said City of San Diego, in first class condition, when said City of San Diego shall make demand for the return of the same.

Passed and adopted by the said Common Council of the said City of San Diego, California, this 19th day of August, 1914, by the following vote, to-wit:

AYES --- COUNCILMEN Schmidt, Manney, Benbough and Adams.

NOES---NONE.

ABSENT-COUNCILMAN Fay.

O. M. Schmidt,

President Pro Tempore of the Common Council of the City of San Diego, California.

I HEREBY CERTIFY that the above and foregoing Resolution was passed by the Common Council of the said City of San Diego, at the time and by the vote, above stated.

建的工作特别的第三人称形式

Allen H. Wright,

City Clerk of the City of San Diego, California, and Ex-Officio
Clerk of the Common Council of the City of San Diego.

(SEAL)

By W. E. Bartlett Deputy.

I HEREBY CERTIFY that the above and foregoing is a full, true and correct copy of Resolution No. 18013 of the resolutions of the City of San Diego, California, as adopted by the Common Council of said City on the 19th day of August, 1914.

Allen H. Wright,

City Clerk of the City of San Diego, California.

y - The Deput y.

RESOLUTION NO. 18014.

BE IT RESOLVEDaby the Common Council of the City of San Diego, as follows:

That a Majority of the members of the Common Council be and it is hereby authorized, empowered and directed to sign a contract with the Standard Iron Works, a corporation for the furnishing of all labor, tools, appliances, equipment, plant and transportation and any and all other expenses necessary or incidental to the performance of the work of building, erecting, and construction of a pumping plant or equipment for the lifting of water from the Mission Valley Wells, to a reservoir located on Lot 7, Pueblo Lot 1110 of the Pueblo Lands of said City.

RESOLUTION NO. 18015.

BE IT RESOLVED by the Common Council of the City of San Diego, as follows:

That an extension of sixty days time be and it is hereby granted the C. L. Hyde Construction Company, in which to complete its contract for the grading and other improvements on El Cajon Avenue, between Park Boulevard and Boundary Street, and

The Superintendent of the Department of Streets, be and he hereby is authorized, empowered, and directed to endorse such extension of time upon the contract for the doing of said work upon said El Cajon Avenue, between said points.

RESOLUTION NO. 18016.

BE IT RESOLVED by the Common Council of the City of San Diego, as follows:

That an extension of two months time be and it is hereby granted property owners in which to lay sidewalks and curbs on Abbott Street, in Ocean Beach, between Newport Avenue and and Voltaire Street.

RESOLUTION NO. 18017.

BE IT RESOLVED by the Common Council of the City of San Diego, as follows:

That permission be and it is hereby granted Fred W. Armour to install two gasoline storage tanks at 901 C Street, capacity 200 gallons, each, subject to the approval of the Fire Marshal.

RESOLUTION NO. 18018.

BE IT RESOLVED by the Common Council of the City of San Diego, as follows:

That permission be and it is hereby granted the San DiegoSheet Metal Works to install a distillate storage tank for A. W. Sweet, at 3163 Curlew Street, capacity 250 gallons, subject to the approval of the Fire Marshal.

RESOLUTION NO. 18019.

BE IT RESOLVED by the Common Council of the City of San Diego, as follows:

That permission be and it is hereby granted Fred A. Heilbron to install a gaoline storage tank for M. A. McRae at 240 Laurel Street, capacity sixty gallons, subject to the approval of the Fire Marshal.

RESOLUTION NO. 18020.

BE IT RESOLVED by the Common Council of the City of San Diego, as follows:

That permission be and it is hereby granted the Snowflake Baking Company to install a gasoline storage tank at 701 Sixteenth Street, capacity 60 gallons, subject to the approval of the Fire Marshal.

RESOLUTION NO. 18021.

BE IT RESOLVED by the Common Council of the City of San Diego, as follows:

That the Department of Water be and it is hereby authorized and directed to extend the 2" main in Illinois Street from 325 feet S of S line of Monroe Street to Lots 35 and 36, Block 63 of University Heights Addition, approximately 50 feet.

RESOLUTION NO. 18022.

BE IT RESOLVED by the Common Council of the City of San Diego, as follows:

That Mounted Patrolman F. L. Chew be and he hereby is dismissed from the Police
Department for insubordination, and as recommended by the Chief of Police and the Superintendent of the Department of Police In Document No. 80304, on file in the office of the City
Clerk of said City.

RESOLUTION NO. 18023.

BE IT RESCLVED by the Common Council of the City of San Diego, as follows:

That the report of the City Engineer contained in Document No. 80235, stating that the Sixth Street bridge has been completed in accordance with the plans and specifications and terms of the contract for the completion of the same, be and it is hereby adopted and said Bridge is hereby accepted, such acceptance to date from the 5th day of August, 1914. And

The Superintendent of the Department of Finance. Ways and Means is hereby authorized and directed to pass the claim of the Holland Construction Company for the amount now due them under the terms of the contract for the construction of said Bridge over Sixth Street, as contained in Document No. 76814 on file in the office of the City Clerk of said City.

RESOLUTION NO. 18024.

BE IT RESOLVED by the Common Council of the City of San Diego, as follows:

That the Auditor be and he is hereby authorized and directed to issue the following licenses, subject to regulation by the Department of Police, and subject to revocation at any time for cause.

R. S. Robinson, Shooting Gallery, Ocean Beach, Newport and Abbott Sts.

Hotel Harvard, Runner's License.

James Brandt of free license balance of year peddle fruit and vegetables

Emery M. Gibson, free license peanut & popcorn, Fifth and G Streets

J.H. Brewer, transfer stand at foot of 7th Street.

T. J. Perry, auto stand 5th & F Sts, transfer from 5th and H Streets.

I go they got to the stop adjusted

B. L. Holden, free license peddle metal polish

Edwin F. Brockmeyer, express stand at 30th and University Avenue

Mrs. C. B. Fisher, Palmistry License, 221 F Street.

RESOLUTION NO. 18025.

BE IT RESCLVED by the Common Council of the City of San Diego as follows:

That C. W. Ramsey, laborer in the Department of Water, be and hereby is relieved from duty as a regular monthly employe of said department.

RESOLUTION NO. 18026.

BE IT RESOLVED by the Common Council of the City of San Diego, as follows:

That a majority of the members of the Common Council of said City be and they are hereby authorized and directed to enter into a contract with I. Isaac Irwin, doing business as Irwin & Co., for the purchase of thirty (30) tons, more or less, of first class rolled barley, at a price of \$22.00 per ton.

RESOLUTION NO. 18027.

BE IT RESOLVED by the Common Council of the City of San Diego, as follows:

That Councilmen D.K. Adams, Percy J. Benbough and Henry N. Manney be and they are hereby appointed as members of a Committee, which shall be known as the "Finance Committee", pursuant to the provisions of Section 22, of Chapter I of Article II of the Charter of the City of San Diego, California.

RESOLUTION NO. 18028.

BE IT RESOLVED by the Common Council of the City of San Diego, as follows:

That the Superintendent of the Department of Finance, Ways and Means of the City of San Diego be and he is hereby authorized and directed to advertise for bids for the delivery of materials and supplies from San Diego, to a point to be designated by the Hydraulic Engineer in the Barrett Reservoir Site, according to specifications on file with the City Clerk.

RESOLUTION NO. 18029.

BE IT RESOLVED by the Common Council of the City of San Diego, as follows:

That the Superintendent of the Department of Finance, Ways and Means of the City of San Diego be and he is hereby authorized and directed to advertise for bids for hawling 1000 tons, more or less, of cement and other material, from a point to be designated by the Site Hydraulic Engineer in the Barrett Reservoir, to points to be designated by the Hydraulic Engineer along the line of Section 2 of the Cottonwood Conduit, and at a point to be designated by the Hydraulic Engineer in Pine Valley Creek according to specifications on file in the office of the City Clerk.

RESOLUTION NO. 18030.

BE IT RESCLVED by the Common Council of the City of San Diego, as follows:

That the Superintendent of the Department of Finance, Ways and Means of the City of San Diego be and he is hereby authorized and directed to advertise, for bids for the delivery of 1000 tons of cement at a point to be designated by the Hydraulic Engineer in the Barrett Reservoir Site, according to specifications on file with the City Clerk.

I HEREBY CERT IFY that the above and foregoing are full, true and correct copies of Resolutions Nos. 18014,18015, 18016, 18017, 18018, 18019, 18020, 18021, 18022, 18023, 18024, 18025, 18026, 18027, 18028, 18029 and 18030 of the resolutions of the City of San Diego, California, as adopted by the Common Council of said City on the 24th day of August, 1914.

Allen H. Wright,

City Clerk of the City of San Diego, California.

By MA QUALL Deputy.

RESOLUTION NO. 18031.

BE IT RESOLVED, By the Common Council of the City of San Diego, as follows:

That permission be and hereby is granted the Benson Lumber Company, a corporation, to erect and construct a bulkhead on those certain tide lands of the Bay of San Diego now controlled by the said Benson Lumber Company under a franchise granted said Company by the Board of State Harbor Commissioners for the Bay of San Diego, February 28, 1908, said bulkhead to extend from the intersection of the center line of Sixteenth Street with the mean high tide line of the Bay of San Diego, said point being south 38° 36' west, 30.3 feet along the center line of said Sixteenth Street from the center line of the S.F. & A. T. Ry. tracks thence south 38° 36' west along the center line of said Sixteenth Street produced southwesterly 612.1 feet to a point, said point being north 38° 36° east, 25 feet from the U.S. bulkhead line established in 1911; thence south 50° 50' east on a line parallel to and distant 25 feet from the said U. S. bulkhead line 1247.1 feet to a point, thence north 38° 35' east on a line parallel to and distant 45 feet southwesterly of the southwesterly line of Beardsley Street produced 205.6 feet to an intersection with said mean high tide line, thence along said mean high tide line north 49° 50' west 295.57 feet; thence north 41° 28' west 93.05 feet; thence north 31° 10' west 648.02 feet; thence north 17° 5' west, 305.10 feet to the place of beginning;

Provided, however, that said bulkhead shall not be constructed so as to be nearer than 25 feet to the line of a bulkhead to be erected by the City of San Diego.

Permission is further granted said Benson Lumber Company to fill the said tide lands within the bulkhead line above described, said fill to be made so as not to decrease the tidal waters of the Bay of San Diego. Said work above described to be done under the supervision of the Harbor Engineer of the City of San Diego.

Passed and adopted by the said Common Council of the said City of San Diego, California, this 24th day of August, 1914, by the following vote, to-wit:

AYES---COUNCILMEN Schmidt, Benbough, Adams and Fay.

NOES---NONE.

ABSENT-COUNCILMAN Manney.

Herbert R. Fay.

President of the Common Council of the City of San Diego, California.

I HEREBY CERTIFY that the above and foregoing Resolution was passed by the Common Council of the said City of San Diego, at the time and by the vote, above stated.

Allen H. Wright,

City Clerk of the City of San Diego, California, and Ex-Officio Clerk of the Common Council of the City of San Diego.

(SEAL)

By W. E. Bartlett Deputy

I HEREBY CERTIFY that the above and foregoing is a full, true and correct copy of Resolution No. of the resolutions of the City of San Diego, California, as adopted by the Common Council of said City on the 24th day of August, 1914.

Allen H. Wright,

City Clerk of the City of San Diego, California.

y Macques Deputy.

RESOLUTION NO. 18032.

BE IT RESOLVED by the Common Council of the City of San Diego, as follows:

That the Auditor be and he is hereby authorized and directed to issue the following licenses, subject to regulation by the Police Department, and subject to revocation at any time for cause:-

Ted Bowden, Auto stand at 533 Sixth Street.

J. L. D. Moore, Auctioneer at 825 Third Street.

Morris Cliver, Express stand at 118 West Broadway.

- C. B. Shipman, auto stand at 4th and Broadway.
- S. A. Chapman, Junk Collector.
- B. Kruger, Fruit and Vegetables.
- P. Polinsky, fruit and vegetables.

Louis Zlabovsky, junk Collector.

- H. Stone, fruit and vegetables.
- A.Ottis, auto stand 32nd and M to 5th and E Streets.

RESOLUTION NO. 18033.

BE IT RESOLVED by the Common Council of the City of San Diego, as follows:

That permission be and it is hereby granted J. L. D. Moore to conduct an auction sale at 835 Third Street for the week ending August 29th, 1914, subject to regulation by the Police Department, and Subject to revocation at any time for cause.

RESOLUTION NO. 18034.

BE IT RESOLVED by the Common Council of the City of San Diego, as follows:

That the Department of Water be and it is hereby authorized and directed to make the following extension of main in said City, to-wit:

2" main in Denver Street from 10 feet S of C of Jellett Street to Lots 21 and 22, block 36 of Morena Addition, approximately 200 feet, \$22.00 paid on cash #2035, for installing 100 feet of 2" main.

RESOLUTION NO. 18035.

BE IT RESOLVED by the Common Council of the City of San Diego, as follows:

That the Superintendent of the Department of Finance, Ways and Means be and he is hereby authorized and directed to advertise for bids for the purchase of 5000 batrels of cement, to be used in the repair of the Dulzura Conduit, as provided for in the Water Conservation Bond Fund issue.

That said bids shall be filed with the City Clerk, and opened by the Common Council of said City.

That the proposals for said bids shall specify that cement shall be equal in all respects to that called for under specifications of the Department of Water of the City of San Diego, marked Document No. 80424 and shall pass inspection and meet with the approval of Hydraulic Engineer of the Department of Water of said City of San Diego.

Said cement to be delivered in car load lots as required by the Department of Water, at the Water Department pipe yards, at the siding on Santa Fe Tracks, on California Street, near Fir, in the City of San Diego.

RESOLUTION NO. 18036.

BE IT RESOLVED by the Common Council of the City of San Diego as follows:

That the Water Department be and is hereby authorized to install two (2) stand pipes

in Burlingame for the purpose of puddling trenches and sprinkling Streets.

RESOLUTION NO. 18037.

BE IT RESOLVED by the Common Council of the City of San Diego as follows:

That the Department of Water be and he reby is authorized to accept the resignation of F. O. Reckard as Investigator in said department, same to take effect August 31, 1914.

RESOLUTION NO. 18038.

BE IT RESOLVED, By the Common Council of the City of San Diego, as follows:

That the appeal of Mrs. Hannah Howe, filed in the office of the City Clerk of the City of San Diego, California, on the 6th day of August, 1914, from the Superintendent of Street's Assessment, in the matter of grading and otherwise improving Thirty-Second Street, in said City, from the south line of H Street to the north line of M Street, more particularly described in Resolution of Intention No. 15687, adopted November 17, 1913, by said Common Council, be and the same is hereby overruled; and the Superintendent of Street's Assessment, warrant and diagram for said work is hereby confirmed and approved.

I HEREBY CERTIFY that the above and foregoing are full, true and correct copies of Resolutions Nos. 18032, 18033, 18034, 18035, 18036, 18037 and 18038 of the resolutions of the City of San Diego, California, as adopted by the Common Council of said City on the 26th day of August, 1914.

Allen H. Wright,

City Clerk of the City of San Diego, California.

y Maguela Deput:

RESOLUTION NO. 18039.

BE IT RESOLVED by the Common Council of the City of San Diego, as follows:

That permission be and it is hereby granted the City Fire Department to install a 200 gallon gasoline storage tank at 5th and Palm, subject to the approval of the Fire Marshall.

RESOLUTION NO. 18040.

BE IT RESOLVED by the Common Council of the City of San Diego, as follows:

That permission be and it is hereby granted the C. L. Hyde Construction Company to do blasting on Florida Street, between Balboa Park and Adams Avenue, subject to the usual regulations.

RESOLUTION NO. 18041.

BE IT RESOLVED by the Common Council of the City of San Diego, as follows:

That Dr. R. E. Austin, President of the Board of Health be and he hereby is granted a leave of absence for one month, with permission to leave the state.

RESCLUTION NO. 18042.

WHEREAS, the Mayor of the City of San Diego, California, has in Document No. 80518, on file in the office of the City Clerk of said City, recommended the appointment of a special advisory water Commission, to investigate and report to this Council on matters pertaining to the development and acquisition of a water supply for the City of San Diego; and

WHEREAS, the Cuyamaca Water Company, has made a proposition to sell certain water works and water rights to the City of San Diego, limiting the acceptance of said proposition

to the 1st day of September, 1914; said proposition being contained in Document No. 79956 on file in said City Clerk's office; and

WHEREAS, it is the desire of this Council that said proposition of the Cuyamaca Water Company be investigated and reported upon by the special advisory water Commission to be appointed in pursuance of the recommendation of the Mayor of said City; Now Therefore,

BE IT RESOLVED, By the Common Council of the City of San Diego, California, as follows: That the Cuyamaca Water Company, be and it hereby is requested to extend time fixed in said proposition contained in said Document No. 79956 to such a time as will enable said Special Commission to make a report to this Council.

RESOLUTION NO. 18043.

BE IT RESOLVED, By the Common Council of the City of San Diego, as follows:

That it be and is hereby determined by this Common Council that Third Street from the north line of Lewis Street to the south line of County Hospital Property be improved between said points by the construction of sidewalks and curbs thereon, in accordance with the specifications for such work, as contained in Ordinance No. 5250, approved Sept. 4th, 1913.

That the owners of property fronting upon said street between said points shall have until the 15th day of October, 1914, within which to construct sidewalks and curbs thereon at private contract.

That the City Engineer be and he is hereby authorized and directed to prepare a profile of the sidewalk of said street between said points, and furnish to any person applying therefor an estimate of the number of cubic yards of excavation or embankment necessary to bring any portion of the sidewalk of said street to its official grade.

That on said 15th day of October, 1914, said City Engineer shall furnish this Council a detailed report showing the amount of sidewalking and curbing yet to be done on said street between said points.

That the City Clerk advertise the fact that said improvement has been decided upon, and that property owners desiring to construct sidewalks and curbs by private contractmust complete said work on or before the said 15th day of October, 1914.

RESOLUTION NO. 18044.

ORDER FIXING TIME FOR HEARING OF PROTEST, THIRTY-FIRST STREET.

BE IT RESOLVED, By the Common Council of the City of San Diego, as follows:

That Monday, the 14th day of September, 1914, at 11:00 o'clock A. M. of said day, in the Council Chamber in the City Hall of the City of San Diego, California, be and the same are hereby fixed as the time and place for the hearing protest of A. L. Richardson, et al, filed with the City Clerk of said City, August 17, 1914, and the protest of Oscar Creekmure, filed with the City Clerk of said City August 20, 1914, and the protest of Altha L. Pelton, filed with the City Clerk of said City August 26, 1914, each against the grading and otherwise improving Thirty-first Street, in the City of San Diego, California, between Redwood Street and Myrtle Avenue, as per Resolution of Intention No. 17909, and the City Clerk of said City is hereby authorized and directed to notify the said protestants of the time and place of said hearing in the manner required by law.

RESOLUTION NO. 18045.

ORDER FIXING TIME FOR HEARING PROTESTS, WELLBORN-TORRANCE STREETS.

BE IT RESOLVED, By the Common Council of the City of San Diego, as follows:

That Wednesday, the 16th day of September, 1914, at 2:00 o'clock P. M. of said day, in the Council Chamber in the City Hall of the City of San Diego, California, be and the same are hereby fixed as the time and place for the hearing of the protest of Robert J. W.

McNair, filed with the City Clerk of said City August 17, 1914 and the protest of A. L. Denlinger, et al, filed with the City Clerk of said City, August 24, 1914, all against the grading and otherwise improving of Wellborn Street, in said City, from a point 70 feet Southwesterly from the southwesterly line of Torrance Street to the easterly line of Middletown Addition to said City; Torrance Street from the easterly line of Middletown Addition to said City to a point 250 feet northwesterly of the line to the northwesterly line of Wellborn Street, as per resolution of Intention No. 17910, and the City Clerk of said City is hereby authorized and directed to notify the protestants of the time and place of said hearing in the manner required by law.

RESOLUTTION NO. 18046.

ORDER FIXING TIME FOR HEARING OF PROTEST, MADISON AVENUE.

BE IT RESCLVED, By the Common Council of the City of San Diego, as follows:

That Monday, September 14, 1914, at 10:00 A. M. of said day, in the Council Chamber in the City Hall of the City of San Diego, California, be and the same are hereby fixed as the time and place for hearing of the protests of W. G. Morgan, et al, filed with the City Clerk of said City August 10, 1914, and the protest of J. A. McDaniels, filed with the City Clerk of said City August 17, 1914, all against the paving and otherwise improving of MADISON AVENUE, in said City, between the west line of Park Boulevard and the east line of Golden Gate Drive, as per Resolution of Intention No. 17856, and the City Clerk of said City is

RESOLUTION NO. 18047.

BE IT RESOLVED by the Common Council of the City of San Diego, as follows:

That the sum of two dollars be and it is hereby authorized to be paid to Clark Myers on wiring permit #12130 account of work not being done.

hereby authorized and directed to notify the protestants of the time and place of hearing

in the manner required by law.

San Diego, California.

RESOLUTION NO. 18048.

BE IT RESOLVED by the Common Council of the City of San Diego as follows:

That the Department of Water be and hereby is authorized to refund to R. F. Kerr the sum of \$64.90 on account of excess charges on water bills, all in accordance with Refund Order R62 on file with the Department of Water.

RESOLUTION NO. 18049.

BE IT RESOLVED by the Common Council of the City of San Diego, as follows:

That a majority of the members of the Common Council of said City be and they hereby are authorized to enter into a certain contract with L. C. Fay, for the installation of a complete water system on the municipal pier of said City, in San Diego Bay.

RESOLUTION NO. 18050.

That the City Engineer of said City be and he is hereby authorized and directed to furnish this Common Council with a written description of the tide lands necessary to be taken in order to extend Broadway, in said City, from its present western terminus west across the said tide lands to the Bulkhead line in the Bay of San Diego, in the City of

BE IT RESOLVED by the Common Council of the City of San Diego, as follows:

RESOLUTION NO. 18051.

BE IT RESOLVED by the Common Council of the City of San Diego, as follows:

That the City Engineer is hereby directed to furnish the Common Council with a diagram of the property affected and benefited by the work and improvement on PENNSYLVANIA AVENUE between the east line of Vermont Street and the west line of Richmond Street as particularly described in Resolution of Intention No. 16344 and to be assessed to pay the expenses thereof.

RESOLUTION. NO. 18052.

BE IT RESOLVED by the Common Council of the City of San Diego, as follows:

That the City Engineer is hereby directed to furnish the Common Council with a diagram of the property affected and benefited by the work and improvement on EL CAJON AVENUE between the east line of Park Boulevard and the eastern boundary line of the City of San Diego as particularly described in Resolution of Intention No. 15191 and to be assessed to pay the expenses thereof.

RESOLUTION NO. 18053.

BE IT RESOLVED, By the Common Council of the City of San Diego as follows:

That the diagram of the property affected or benefited by the proposed work or improvement to be done on EL CAJON AVENUE between the east line of Park Boulevard and the eastern boundary line of the City of San Diego in said City of San Diego, as described in Resolution No. 15191 and to be assessed to pay the expenses therof, which said diagram has been made by the City Engineer of the City of San Diego, California, pursuant to directions from this Common Council, and which said diagram is dated August 31, 1914, be, and the same hereby is approved.

And the Clerk of said city is directed at the same time of this approval, to certify the fact and date thereof, and to immediately deliver said diagram so certified to the Superintendent of Streets of said city.

RESOLUTION NO. 18054.

BE IT RESOLVED, By the Common Council of the City of San Diego as follows:

That the diagram of the property affected or benefited by the proposed work or improvement to be done on PENNSYLVANIA AVENUE between the east line of Vermont Street and the west line of Richmond Street in said City of San Diego, as described in Resolution No. 16344 and to be assessed to pay the expenses thereof, which said diagram has been made by the City Engineer of the City of San Diego, California, pursuant to directions from this Common Council, and which said diagram is dated August 31, 1914, be, and the same hereby is approved.

And the Clerk of said city is directed at the same time of this approval, to certify the fact and date thereof, and to immediately deliver said diagram so certified to the Superintendent of Streets of said city.

I HFREBY CERTIFY that the above and foregoing are full, true and correct copies of Resolutions Nos. 18039, 18040, 18041, 18042, 18043, 18044, 18045, 18046, 18047, 18048, 18049, 18050, 18051, 18052, 18053 and 18054 of the resolutions of the City of San Di go, California as adopted by the Common Council of said City on the 31st day of August, 1914.

Allen H. Wright,

City Clerk of the City of San Diego, California.

By Macques Deputy.

RESOLUTION ORDERING WORK NO. 18055.

Hawthorn Street.

RESOLVED By the Common Council of the City of San Diego, California, that the public interest and convenience require the work here inafter described to be done, and therefore the said Common Council hereby orders the following street work to be done.

All the street work described in Resolution of Intention No. 17730, adopted by this Common Council on July 13, 1914, and on file in the office of the City Clerk of said City, for the improvement of HAWTHORN STREET, in said City, from the east line of Fern Street to the west line of 31st Street.

For a description of the work reference is hereby made to said Resolution of Intention No. 17730.

All of said street work to be done according to the specifications therefor contained in ordinance No. 3510 of the ordinances of said City, and according to and as shown upon the plans, drawings and typical cross-sections and specifications contained in Document No. 65807, on file in the office of the City Clerk of said City, and copies of which are on file in the office of the City Engineer of said City; and by reference thereto all said specifications contained in Ordinance No. 3510, and said plans, drawings and typical cross-sections and specifications contained in Document No. 65807 are incorporated herein and made a part hereof.

The costs and expenses of said work and improvement are to be assessed upon the district which is more particularly described in said Resolution of Intention No. 17730.

The said Common Council determined that serial bonds, to extend over a period of nine years from the second day of January next succeeding their issuance, shall be issued to represent assessments of twenty-five dollars or over for the costs of said work or improvement.

For further particulars reference is hereby made to said Resolution of Intention No. 17730.

The EVENING TRIBUNE, a daily newspaper published and circulated and of general circulation in said City of San Diego, is hereby designated as the newspaper in which this Resolution Ordering Work, and the notice of said work inviting sealed proposals for doing the same, shall be published, in the manner and form, and by the persons required by law.

The Clerk of the said City of San Diego is hereby directed to post conspicuously for five days, on or near the chamber door of the said Common Council, in the manner and form required by law, a notice with specifications inviting sealed proposals or bids for doing said work; and said Clerk is hereby directed to publish, for two days in said newspaper in the manner and form required by law, a notice of said work, inviting sealed proposals or bids for doing the said work, and referring to the specifications posted or on file. Said notice shall require either a certified check or bond, as prescribed by law, for an amount not less than ten per cent. of the aggregate of the proposal.

Said Clerk of the said city of San Diego is also directed to publish for two days in said newspaper, in the manner required by law, this resolution ordering work.

Passed and adopted by the Common Council of the said City of San Diego, California, this 31st day of August, 1914, by the following vote, to-wit:

AYES --- COUNCILMEN Schmidt, Benbough, Adams and Fay.

NO ES---NONE.

ABSENT-COUNCILMAN Manney.

Herbert R. Fay,

President of the Common Council of the City of San Diego, California.

I HEREBY CERTIFY that the above and foregoing Resolution Ordering Work was passed by the Common Council of the said City of San Digo, at the time and by the vote, above stated.

Allen H. Wright,

City Clerk of the City of San Diego, California, and Ex-Officio Clerk of the Common Council of the said City of San Diego.

(SEAL)

By W. E. Bartlett Deputy.

I HEREBY CERTIFY that the above and foregoing is a full, true and correct copy of Resolution No. 18055 of the resolutions of the City of San Diego, California, as adopted by the Common Council of said City on the 31st day of August, 1914.

Allen H. Wright,

City Clerk of the City of San Diego, California.

By Magies Deputy

RESOLUTION ORDERING WORK IN O. 18056.

California Street, Henry Street and Titus Street.

RESOLVED By the Common Council of the City of San Diego, California, that the public interest and convenience require the work hereinafter described to be done, and therefore the said Common Council hereby orders the following street work to be done; to-wit:

All the street work described in Resolution of Intention No. 17731, adopted by the Common Council on July 13, 1914, and on file in the office of the City Clerk of said City, for the improvement of

CALIFORNIA STREET, in said City, from the northeasterly line of La Jolla Avenue produced southeasterly to the northwesterly line of Henry Street produced southwesterly; including the entire width and length of all terminations of Streets in said California Street:

HENRY STREET, from the northeasterly line of California Street produced northwesterly to the southwesterly line of Linwood Street, including the entire width and length of the intersection of said Henry Street with Titus Street; and

TITUS STREET, from the northwesterly line of Clark Street to a point 260 feet north-westerly from the northwesterly line of Henry Street.

For a description of the work reference is hereby made to said Resolution, of Intention No. 17731.

All of said street work to be done according to and as shown upon the plans, drawings and typical cross-sections and specifications contained in Document No. 75960, on file in the office of the City Clerk of said City and copies of which are on file in the office of the City Engineer of said City; and by reference thereto all the said plans, drawings and typical cross-sections and specifications contained in said Document No. 75960 are incorporated herein and made a part hereof.

The costs and expenses of said work and improvement is to be assessed upon the district which is more particularly described in said Resolution of Intention No. 17731.

The said Common Council determined that serial bonds to extend over a period of nine years from the second day of January next succeeding their issuance, bearing interest at the rate of seven per cent. per annum, shall be issued to represent assessments of twenty-five Collars or over for the costs of said work or improvement.

For further particulars reference is hereby made to said Resolution of Intention No. 17731.

The EVENING TRIBUNE, a daily newspaper published and circulated and of general circulation in said City of San Diego, is hereby designated as the newspaper in which this Resolution Ordering Work, and the notice of said work inviting sealed proposald for doing the same, shall be published, in the manner and form, and by the persons required by law.

The Clerk of the said City of San Diego is hereby directed to post conspicuously for five days, on or near the chamber door of the said Common Council, in the manner and form required by law, a notice with specifications inviting sealed proposals or bids for doing

said work; and said Clerk is hereby directed to publish, for two days in said newspaper in the manner and form required by law, a notice of said work, inviting sealed proposals or bids for doing the said work, and referring to the specifications posted or on file. Said notice shall require either a certified check or bond, as prescribed by law, for an amount not less than ten per cent. of the aggregate of the proposal.

Said Clerk of the said city of San Diego is also directed to publish for two days in said newspaper, in the manner required by law, this resolution ordering work.

Passed and adopted by the Common Council of the said City of San Diego, California, this 31st day of August, 1914, by the following vote, to-wit:

AYES --- COUNCILMEN Schmidt, Benbough, Adams and Fay.

NOES---NONE.

ABSENT-COUNCILMAN Manney.

Herbert R. Fay.

President of the Common Council of the City of San Diego, California.

I HEREBY CERTIFY that the above and foregoing Resolution Ordering Work was passed by the Common Council of the said City of San Diego, at the time and by the vote, above stated.

Allen H. Wright,

City Clerk of the City of San Diego, California, and Ex-Officio Clerk of the Common Council of the said City of San Diego.

(SEAL)

By W. E. Bartlett Deputy.

I HEREBY CERTIFY that the above and foregoing is a full, true and correct copy of Resolution No. 18056 of the resolutions of the City of San Diego, California, as adopted by the Common Council of said City on the 31st day of August, 1914.

Allen H. Wright,

City Clerk of the City of San Diego, California.

By Yacquel Deputy

RESOLUTION ORDERING WORK NO. 18057.

Bancroft Street.

RESOLVED By the Common Council of the City of San Diego, California, that the public interest and convenience require the work hereinafter described to be done, and therefore the said Common Council hereby orders the following street work to be done, to-wit:

All the street work described in Resolution of Intention No. 17581, adopted by the Common Council on June 22nd, 1914, and on file in the office of the City Clerk of said City, for the Improvement of BANCROFT STREET, in said City, from the north line of Upas Street to the south line of Lincoln Avenue and the southwesterly line of Boundary Street.

For a description of the work reference is hereby made to said Resolution of Intention No. 17581.

All of said street work to be done according to and as shown upon the plans, drawings and typical cross-sections and specifications contained in Document No. 78047, on file in the office of the City Clerk of said City and copies of which are on file in the office of the City Engineer of said City; and by reference thereto all the said plans, drawings and typical cross-sections and specifications contained in said Document No. 78047 are incorporated herein and made a part hereof.

The costs and expenses of said work and improvement are to be assessed upon the district which is more particularly described in said Resolution of Intention No. 17581.

The said Common Council determined that serial bonds to extend over a period of nine years from the second day of January next succeeding their issuance, bearing interest at the rate of seven per cent. per annum, shall be issued to represent assessments of twenty

five dollars or over for the costs of said work or improvement.

For further particulars reference is hereby made to said Resolution of Intention No. 17581.

The EVENING TRIBUNE, a daily newspaper published and circulated and of general circulation in said City of San Diego, is hereby designated as the newspaper in which this Resolution Ordering Work, and the notice of said work inviting sealed proposals for doing the same, shall be published in the manner and form, and by the persons required by law.

The Clerk of the said City of San Diego is hereby directed to post conspicuously for five days, on or near the chamber door of the said Common Council, in the manner and form required by law, a notice with specifications inviting sealed proposals or bids for doing said work; and said Clerk is hereby directed to publish, for two days in said newspaper in the manner and form required by law, a notice of said work, inviting sealed proposals or bids for doing the said work, and referring to the specifications posted or on file. Said notice shall require either a certified check or bond, as prescribed by law, for an amount not less than ten per cent. of the aggregate of the proposal.

Said Clerk of the said city of San Diego is also directed to publish for two days in said newspaper, in the manner required by law, this resolution ordering work.

Passed and adopted by the Common Council of the said City of San Diego, California, this 31st day of August, 1914, by the following vote, to-wit:

AYES --- COUNCILMEN Schmidt, Benbough, Adams and Fay.

NOES---NONE.

ABSENT-COUNCILMAN Manney.

Herbert R. Fay,

President of the Common Council of the City of San Diego, California.

Allen H. Wright,

I HEREBY CERTIFY that the above and foregoing Resolution Ordering Work was passed by the Common Council of the said City of San Diego, at the time and by the vote, above stated.

City Clerk of the City of San Diego, California, and Ex-Officio Clerk of the Common Council of the said City of San Diego.

(SEAL)

By W. E. Bartlett Deputy.

I HEREBY CERTIFY that the above and foregoing is a full, true and correct copy of Resolution No. 18057 of the resolutions of the City of San Diego, California, as adopted by the Common Council of said City on the 31st day of August, 1914.

Allen H. Wright.

City Clerk of the City of San Diego, California.

By Macques Deputy.

RESOLUTION ORDERING WORK NO. 18058.

Dale Street.

RESCLVED By the Common Council of the City of San Diego, California, that the public interest and convenience require the work hereinafter described to be done, and therefore the said Common Council hereby orders the following street work to be done, to-wit:

All the street work described in Resolution of Intention No. 17735, adopted by the Common Council on July 13, 1914, and on file in the office of the City Clerk of said City, for the improvement of DALE STREET, in said City, from the south line of Palm Street to the north line of Nutmeg Street.

For a description of the work reference is hereby made to said Resolution of Intention No. 17735.

All of said street work to be done according to and as shown upon the plans, draw-

الأناف فعراطته والمعجور والراف المنازعين ويتراث والهمييس فياء المتجارية المسارية يجهدن والمتدين فيارا فالخارا

ings and typical cross-sections and specifications contained in Document No. 78730, on file City Clerk of said City and copies of which are on file in the office of the in the office of the/City Engineer of said City; and by reference thereto all the said plans, drawings and typical cross-sections and specifications contained in s aid Document No. 78730 are incorporated herein and made a part hereof.

The costs and expenses of said work and improvement are to be assessed upon the district which is more particularly described in said Resolution of Intention No. 17735.

The said Common Council determined that serial bonds to extend over a period of nine years from the second day of January next succeeding their issuance, bearing interest at the rate of seven per cent. per annum, shall be issued to represent assessments of twenty-five dollars or over for the costs of said work or improvement.

For further particulars reference is hereby made to said Resolution of Intention No. 17735.

The EVENING TRIBUNE, a daily newspaper published and circulated and of general circulation in said City of San Diego, is hereby designated as the newspaper in which this Resolution Ordering Work, and the notice of said work inviting sealed proposals for doing the same, shall be published, in the manner and form, and by the persons required by law.

The Clerk of the said City of San Digo is hereby directed to post conspicuously for five days, on or near the chamber door of the said Common Council, in the manner and form required by law, a notice with specifications inviting sealed proposals or bids for doing said work; and said Clerk is hereby directed to publish, for two days in said newspaper in the manner and form required by law, a notice of said work, inviting sealed proposals or bids for doing the said work, and referring to the specifications posted or on file. Said notice shall require either a certified check or bond, as prescribed by law, for an amount not less than ten per cent. of the aggregate of the proposal.

Said Clerk of the said city of San Digo is also directed to publish for two days in said newspaper, in the manner required by law, this resolution ordering work.

Passed and adopted by the Common Council of the said City of San Diego, California, this 31st day of August, 1914, by the following vote, to-wit:

AYES --- COUNCILMEN Schmidt, Benbough, Adams and Fay.

NOES---NONE.

ABSENT-COUNCILMAN Manney.

Herbert R. Fay,

President of the Common Council of the City of San Di & California.

I HEREBY CERTIFY that the above and foregoing Resolution Ordering Work was passed by the Common Council of the said City of San Diego, at the time and by the vote, above stated.

Allen H. Wright,

City Clerk of the City of San Diego, California, and Ex-Officio Clerk of the Common Council of the said City of San Diego.

(SEAL)

By W. E. Bartlett Deputy.

I HEREBY CERTIFY that the above and foregoing is a full, true and correct copy of Resolution No. 18058 of the resolutions of the City of San Diego, California, as adopted by the Common Council of said City on the 31st day of August, 1914.

Allen H. Wright,

City Clerk of the City of San Diego, California.

By Jacques Deputy

RESCLUTION ORDERING WORK NO. 18059.

RESOLVED, by the Common Council of the City of San Diego, California, that the public interest and convenience of said City require the work hereinafter described to be done, and the time prescribed during which objections to said work and improvement might be made having expired, and no objection thereto having been made, and said Common Council hereby finding that no assessment is necessary therefor:

NOW, THEREFORE, the said Common Council hereby orders the following work to be done in said city, to-wit:

The closing up of that portion of Lytton Street, in the City of San Diego, California, particularly described as fallows, to-wit:

Commencing at the northeasterly line of Lytton Street at a point south 54° 17' east 101.04 feet from the intersection of the northwesterly line of Pueblo Lot 209 with the northeasterly line of Lytton Street; thence westerly on a curve to the left from a tangent north 50" 54° 17' west with a radius of 144.03 feet, through an angle of 44° 43', a distance of 112.44 feet to an intersection with the northwesterly line of Pueblo Lot 209; thence north 36° 10' east along the northwesterly line of Pueblo Lot 209, 41.70 feet to an intersection with the northeasterly line of Lytton Street; thence south 54° 17' east along the northeasterly line of Lytton Street; thence south 54° 17' east along the northeasterly line of Lytton Street, 101.04 feet to the place of beginning.

And the said portion of the said Lytton Street is hereby closed.

Passed and adopted by the said Common Council of the said City of San Diego, California, this 31st day of August, 1914, by the following vote, to-wit:

AYES --- COUNCILMEN Schmidt, Benbough, Adams and Fay.

NOES---NONE.

ABSENT @ COUNCILMAN Manney.

Herbert R. Fay,

President of the Common Council of the City of San Diego, California.

I HEREBY CERTIFY that the above and foregoing Resolution was passed by the Common Council of the said City of San Diego, at the time and by the vote, above stated.

Allen H. Wright.

City Clerk of the City of San Diego, California, and Ex-Officio Clerk of the Common Council of the City of San Diego.

(SEAL)

By W. E. Bartlett Deputy.

I HEREBY CERTIFY that the above and foregoing is a full, true and correct copy of Resolution No. 18059 of the resolutions of the City of San Diego, California, as adopted by the Common Council of the City of San Diego, California, as-adopted-by-the-Gemmen-Geuneil on the 31st day of August, 1914.

Allen H. Wright,

City Clerk of the City of San Diego, California.

By JOLIAN Deputy.

RESCLUTION ORDERING WORK NO. 18060.

RESOLVED, by the Common Council of the City of San Diego, California, that the public interest and convenience of said City require the work hereinafter described to be done, and the time prescribed during which objections to said work and improvement might be made having expired, and no objection thereto having been made, and said Common Council hereby finding that no assessment is necessary therefor:

NOW, THEREFORE, the said Common Council hereby orders the following work to be done in said city, to-wit:

The closing up of that portion of WOOLMAN AVENUE, in said City of San Diego, lying

east of 40th Street, and more particularly described as follows, to-wit:

Commencing at the intersection of the north line of Woolman Avenue with the east line of 40th Street, thence north 89° 25' east along the north line of Woolman Avenue, 266.08 feet to an intersection of the public road dedicated by ordinance No. 122 of the ordinances of said City; thence south 16° 10' east, parallel to and distant 20 feet westerly from the easterly boundary line of the said City of San Diego, 83.05 feet to an intersection with the south line of Woolman Avenue; thence south 89° 25' west along the south line of Woolman Avenue, 217.12 feet; thence north 53° 01' west, 65.60 feet; thence curving to the right with a radius of 51.23 feet through an angle of 52° 26' a distance of 46.88 feet to the point or placed of beginning.

And the said portion of said Woolman Avenue is hereby closed.

Passed and adopted by the said Common Council of the said City of San Diego, California, this 31st day of August, 1914, by the following vote, to-wit:

AYES --- COUNCILMEN Schmidt, Benbough, Adams and Fay.

NOES---NONE.

ABSENT-COUNCILMAN Manney.

Herbert R. Fay,

Bresident of the Common Council of the City of San Diego, California.

I HEREBY CERTIFY that the above and foregoing Resolution was passed by the Common Council of the said City of San Diego, at the time and by the vote, above stated.

Allen H. Wright,

City Clerk of the City of San Diego, California, and Ex-Officio Clerk of the Common Council of the City of San Diego.

(SEAL)

By W. E. Bartlett Deputy.

I HEREBY CERTIFY that the above and foregoing is a full, true and correct copy of Resolution No. 18060 of the resolutions of the City of San Diego, California, as adopted by the Common Council of said City on the 31st day of August, 1914.

Allen H. Wright,

City Clerk of the City of San Diego, California.

By Deputy.

RESOLUTION ORDERING WORK NO. 18061.

RESCLVED, by the Common Council of the City of San Diego, California, that the public interest and convenience of said City require the work hereinafter described to be done, and the time prescribed during which objections to said work and improvement might be made having expired, and no objection thereto having been made, and said Common Council hereby finding that no assessment is necessary therefor:

NOW, THEREFORE, the said Common Council hereby orders the following work to be done in said city, to wit

The closing up of twenty-five (25) feet on each side of Park Boulevard, in said City, between the north line of Balboa Park and the south line of University Avenue.

And the said portion of the said Park Boulevard is hereby closed.

Passed and adopted by the said Common Council of the said City of San Diego, California, this 31st day of August, 1914, by the following vote, to-wit:

AYES --- COUNCILMEN Schmidt, Benbough, Adams and Fay.

NOES---NONE.

ABSENT-COUNCILMAN Manney.

Herbert R. Fay,

President of the Common Council of the City of

San Diego, California.

I HFREBY CERTIFY that the above and foregoing Resolution was passed by the Common Council of the said City of San Diego, at the time and by the vote, above stated.

Allen H. Wright,

City Clerk of the City of San Diego, California, and Ex-Officio Clerk of the Common Council of the City of San Diego.

(SEAL)

By W. E. Bartlett Deputy.

I HEREBY CERTIFY that the above and foregoing is a full, true and correct copy of Resolution No. 18061 of the resolutions of the City of San Diego, California, as adopted by the Common Council of said City on the 31st day of August, 1914.

Allen H. Wright,

City Clerk of the City of San Diego, California.

By Hanguls Depu

RESCLUTION ORDERING WORK NO. 18062.

RESOLVED, by the Common Council of the City of San Diego, California, that the public interest and convenience of said City require the work hereinafter described to be done, and the time prescribed during which objections to said work and improvement might be made having expired, and no Objection thereto having been made, and said Common Council hereby finding that no assessment is necessary therefor:

NOW, THEREFORE, the said Common Council hereby orders the following work to be done in said city, to-wit:

The closing up of 23rd Street, in said City, between the south line of G Street and the south line of Culverwell & Taggart's Addition to said City.

And the said portion of the said 23rd Street is hereby closed.

Passed and adopted by the said Common Council of the said City of San Diego, California, this 31st day of August, 1914, by the following vote, to-wit:

AYES --- COUNCILMEN Schmidt, Benbough, Adams and Fay.

NOES---NONE.

ABSENT-COUNCILMAN Manney.

Herbert R. Fay.

President of the Common Council of the City of San Diego, California.

I HEREBY CERTIFY that the above and foregoing Resolution was passed by the Common Council of the said City of San Diego, at the time and by the vote, above stated.

Allen H. Wright,

City Clerk of the City of San Diego, California, and Ex-Officio Clerk of the Common Council of the City of San Diego.

(SEAL)

By W. E. Bartlett Deputy.

I HEREBY CERTIFY that the above and foregoing is a full, true and correct copy of Resolution No. 18062 of the resolutions of the City of San Diego, California, as adopted by the Common Council of said City on the 31st day of August, 1914.

Allen H. Wright,

City Clerk of the City of San Diego, California.

By Malacon Deputy

RESOLUTION ORDERING WORK NO. 18063.

RESCLVED, by the Common Council of the City of San Diego, California, that the public interest and convenience of said City require the work hereinafter described to be done, and the time prescribed during which objections to said work and improvement might be made having expired, and no objection thereto having been made, and said Common Council hereby finding that no assessment is necessary therefor:

NOW, THEREFORE, the said Common Council hereby orders the following work to be done in said city, to-wit:

The closing up of San Gorgonio Street, in said City, from the south line of Pueblo Lot 173, to a point distant 310 feet south from the south line of Pueblo Lot 173.

And the said portion of the said San Gorgonio Street is hereby closed.

Passed and adopted by the said Common Council of the said City of San Diego, California, this 31st day of August, 1914, by the following vote, to-wit:

AYES --- COUNCILMEN Schmidt, Benbough, Adams and Fay.

NOES---NONE.

ABSENT-COUNCILMAN Manney.

Herbert R. Fay.

President of the Common Council of the City of San Diego, California.

I HEREBY CERTIFY that the above and foregoing Resolution was passed by the Common Council of the said City of San Diego, at the time and by the vote, above stated.

Allen H. Wright,

City Clerk of the City of San Diego, California, and Ex-Officio Clerk of the Common Council of the City of San Diego.

(SEAL)

By W. E. Bartlett Deput y.

I HEREBY CERTIFY that the above and foregoing is a full, true and correct copy of Resolution No. 18063 of the resolutions of the City of San Diego, California, as adopted by the Common Council of said City on the 31st day of August, 1914.

Allen H. Wright,

City Clerk of the City of San Diego, California.

By Magues Deputy

RESOLUTION ORDERING WORK NO. 18064.

RESOLVED, by the Common Council of the City of San Diego, California, that the public interest and convenience of said City require the work hereinafter described to be done, and the time prescribed during which objections to said work and improvement might be made having expired, and no objection thereto having been made, and said Common Council hereby finding that no assessment is necessary therefor:

NOW, THEREFORE, the said Common Council hereby orders the following work to be done in said city, to-wit:

The closing up of San Gorgonic Street, in said City of San Diego, between a point 100 feet south from the south line of Pueblo Lot 117 produced east and the north line of the United States Military Reservation.

And the said portion of the said San Gorgonic Street is hereby closed.

Passed and adopted by the said Common Council of the said City of San Diego, California, this 31st day of August, 1914, by the following vote, to-wit:

AYES --- COUNCILMEN Schmidt, Benbough, Adams and Fay.

NOES---NONE.

ABSENT-COUNCILMAN Manney.

Herbert R. Fay,

President of the Common Council of the City of San Diego, California.

I HEREBY CERTIFY that the above and foregoing Resclution was passed by the Common Council of the said City of San Diego, at the time and by the vote, above stated.

Allen H. Wright,

City Clerk of the City of San Diego, California, and Ex-Officio Clerk of the Common Council of the City of San Diego.

(SEAL)

By W. E. Bartlett Deputy.

I HEREBY CERTIFY that the above and foregoing is a full, true and correct copy of Resolution No. 18064 of the resolutions of the City of San Diego, California, as adopted by the Common Council of said City on the 31st day of August, 1914.

Allen H. Wright,

City Clerk of the City of San Diego, California.

By Jacques Deputy

RESCLUTION OF AWARD NO. 18065.

San Diego Lighting District No. 1.

RESCLVED, that the Common Council of the City of San Diego, California, having in open session on the Tenth (10th) day of August, 1914, opened, examined and publicly declared all sealed proposals or bids offered for doing the following work, to-wit:

The furnishing of electric current for the lighting of

BROADWAY, in said City, from the east line of California Street to the west line of Eighth Street; of

C STREET, in said City, from the east line of Third Street to the west line of Sixth Street; and of

SIXTH STREET, in said City, from the south line of C Street to the north line of I Street;

Together with the maintainance of the posts, wires, conduits and lamps on said Broadway, C Street and Sixth Street, between the points hereinbefore mentioned.

Such furnishing of electric current and such maintainance of appliances shall be for the period of twelve months and twenty-seven days from June 3rd, 1914, to-wit: to and including June 30, 1915.

All of said work shall be done strictly in accordance with the plans and specifications contained in the report of the City Engineer of said City, being Document No. 75029, on file in the office of the City Clerk of said City of San Diego.

Said Common Council hereby rejects all of said proposals or bids, except the next herein mentioned, and hereby awards the contract for said work to the lowest, responsible bidder, to-wit: To San Diego Consolidated Gas & Election Company at the prices specified in its bid for said work, on file in the office of the Clerk of said City of San Diego, to-wit: Nine Thousand, Two Hundred Twenty-three & 50/100 Dollars.

And said Common Council does hereby require and fix the sum of Two Thousand Three Hundred and Six (\$2,306.00) Dollars as the penal sum of the undertaking to be given for the faithful performance of the contract for the doing of said work.

The Clerk of said City of San Diego is hereby directed to serve written notice upon the said SAN DIEGO CONSOLIDATED GAS & ELECTRIC COMPANY, the bidder depositing the said lowest responsible bid, that the contract has been awarded to said bidder, for the doing of said work.

AND BE IT FURTHER RESOLVED, that a majority of the members of the Common Council of said City of San Diego be, and they hereby are, authorized and directed to enter into said contract with said SAN DIEGO CONSOLIDATED GAS & ELECTRIC COMPANY on behalf of said City of

San Diego.

Passed and adopted by the said Common Council of the said City of San Diego, California, this 31st day of August, 1914, by the following vote, to-wit:

AYES --- COUNCILMEN Schmidt, Benbough, Adams and Fay.

NOES---NONE.

ABSENT-COUNCILMAN Manney.

Herbert R. Fay,

President of the Common Council of the City of San Diego, California.

I HEREBY CERTIFY that the above and foregoing Resolution was passed by the Common Council of the said City of San Diego, at the time and by the vote, above stated.

Allen H. Wright,

City Clerk of the City of San Diego, California, and Ex-Officio Clerk of the Common Council of said City of San Diego.

(SEAL)

By W. E. Bartlett Deputy.

I HEREBY CERTIFY that the above and foregoing is a full, true and correct copy of Resolution No. 18065 of the resolutions of the City of San Diego, California, as adopted by the Common Council of said City on the 31st day of August, 1914.

Allen H. Wright,

City Clerk of the City of San Diego, California.

By Deputy.

RESOLUTION OF AWARD NO. 18066.

Fourth Street Lighting No. 1.

RESCLVED, that the Common Council of the City of San Digo, California, having in open session on the Tenth (10th) day of August, 1914, opened, examined and publicly declared all sealed proposals or bids offered for doing the following work, to-wit:

The furnishing of electric current for the lighting of FOURTH STREET, in said City of San Diego, between the south line of Broadway and the north line of E Street, together with the maintainance of the posts, wires, conduits and lamps on said Fourth Street, between said points. Such furnishing of electric current, and such maintainance of appliances to be for the period of fourteen months from May 1, 1914, to-wit: to and including June 30, 1915.

All of said work shall be done strictly in accordance with the plans and specifications contained in the report of the City Engineer of said City, being Document No. 75678, on file in the office of the City Clerk of said City of San Diego.

Said Common Council hereby rejects all of said proposals or bids, except the next herein mentioned, and hereby awards the contract for said work to the lowest, responsible bidder, to-wit: To SAN DIEGO CONSOLIDATED GAS & ELECTRIC COMPANY at the prices specified in its bid for said work, on file in the office of the Clerk of said City of San Diego, to-wit: Five Hundred and Sixty Dollars (\$560.00).

And said Common Council does hereby require and fix the sum of One Hundred and Forty Dollars (\$140.00) dollars as the penal sum of the undertaking to beggiven for the faithful performance of the contract for the doing of said work.

The Clerk of said City of San Diego is hereby directed to serve written notice upon the said SAN DIEGO CONSCLIDATED GAS & ELECTRIC COMPANY the bidder depositing the said lowest responsible bid, that the contract has been awarded to said bidder, for the doing of said work.

AND BE IT FURTHER RESCLVED, that a majority of the members of the Common Council of said City of San Diego be, and they hereby are, authorized and directed to enter into said contract with said SAN DIEGO CONSOLIDATED GAS & ELECTRIC COMPANY on behalf of said City of

San Diego.

Passed and adopted by the said Common Council of the said City of San Diego, California, this 31st day of August, 1914, by the following vote, towit:

AYES --- COUNCILMEN Schmidt, Benbough, Adams and Fay.

NOES---NONE.

ABSENT-COUNCILMAN Manney.

Herbert R. Fay,

President of the Common Council of the City of San Diego, California.

I HEREBY CERTIFY that the above and foregoing Resolution was passed by the Common Council of the said City of San Diego, at the time and by the vote, above stated.

Allen H. Wright,

City Clerk of the City of San Diego, California, and Ex-Officio Clerk of the Common Council of said City of San Diego.

(SEAL)

By W. E. Bartlett Deputy.

I HEREBY CERTIFY that the above and foregoing is a full, true and correct copy of Resolution No. 18066 of the resolutions of the City of San Diego, California, as adopted by the Common Council of said City on the 31st day of August, 1914.

Allen H. Wright,

City Clerk of the City of San Diego, California.

By Yalques Depu

RESOLUTION OF AWARD NO. 18067.

Park Boulevard.

RESOLVED, that the Common Council of the City of San Diego, California, having in open session on the 10th day of August, 1914, opened, examined and publicly declared all sealed proposals or bids offered for doing the following work, to-wit:

All the street work described in Resolution of Intention No. 17160, adopted by this Common Council on May 4, 1914, and on file in the office of the City Clerk of said City, for the improvement of Park Boulevard, in said City, from the north line of University Avenue to the north line of El Cajon Avenue.

For a description of the work reference is hereby made to said Resolution of lntention No. 17160.

All of said work to be done according to the specifications therefor contained in Ordinances No. 5176, No. 3510 and No. 5250 of the ordinances of said City, and according to and as shown upon the plans, drawings and typical cross-sections and specifications contained in Document No. 72222, on file in the office of the City Clerk of said City, and copies of which are no file in the office of the City Engineer of said City; and by reference the reto all said specifications contained in said Ordinances No. 5176, No. 3510 and No. 5250, and said plans, drawings and typical cross-sections and specifications contained in said Document No. 72222, are incorporated herein and made a part hereof.

The costs and expenses of said work and improvement are to be assessed upon the district which is more particularly described in said Resolution of Intention No. 17160.

The said Common Council determined that serial bonds to extend over a period of nine years from the second day of January next succeeding their issuance, bearing interest at the rate of seven per cent. per annum, shall be issued to represent assessments of twenty-five dollars or over for the costs of said work and improvement.

For further particulars reference is hereby made to said Resolution of Intention No. 17160.

Said Common Council hereby rejects all of said proposals or bids, except the next

herein mentioned, and hereby awards the contract for said work to the lowest, regular, responsible bidder, to-wit: to Fairchild-Gilmore-Wilton Company, at the prices specified in its bid for said work, on file in the office of the Clerk of said City of San Diego, to-wit: Excavation, per cubicyard, on 25 foot strip, 40 cents; Paving per square foot, 20-9/10 cents; Cement curb, per lineal foot, 36 cents.

The Clerk of said City of San Diego is hereby directed to post a notice of this award conspicuously for five days on or near the chamber door of the said Common Council, and also to cause said notice to be published for two days in The Evening Tribune, a daily newspaper published and circulated and of general circulation, in said City of San Diego, and hereby designated for that purpose.

Passed and adopted by the said Common Council of the said City of San Diego, California, this 31st day of August, 1914, by the following vote, to-wit:

AYES --- COUNCILMEN Schmidt, Benbough, Adams and Fay.

NOES---NONE.

ABSENT-COUNCILMAN Manney.

Herbert R. Fay,

President of the Common Council of the City of
San Diego, California.

The foregoing Resolution of Award was thereupon approved by the said Common Council of the said City of San Diego, California, this 31st day of August, 1914, by the following vote, to-wit:

AYES---COUNCILMEN Schmidt, Manney, Benbough, Adams and Fay.

NOES---NONE.

ABSENT-COUNCILMAN Manney.

being a three-fourths vote of said Common Council.

Herbert R. Fay,

President of the Common Council of the City of San Diego, California.

I HEREBY CERTIFY that the above and foregoing is a full, true and correct copy of Resolution No. 18067 of the resolutions of the City of San Diego, California, as adopted by the Common Council of said City on the 31st day of August, 1914.

Allen H. Wright,

City Clerk of the City of San Diego, California.

By ya Jacques

RESOLUTION OF AWARD NO. 18068.

Bermuda Avenue.

RESOLVED, that the Common Council of the City of San Diego, California, having in open session on the 10th day of August, 1914, opened, examined and publicly declared all sealed proposals or bids offered for doing the following work, to-wit:

All the street work described in Resolution of Intention No. 17275, adopted by this Common Council on May 18, 1914, and on file in the office of the City Clerk of said City, for the improvement of Bermuda Avenue, in said City, from the northwest line of Santa Barbara Street to the southeast line of De Foe Street.

For a description of the work reference is hereby made to said Resolution of Intention No. 17275.

All of said work to be done as shown upon and according to the plans, drawings and typical cross-sections and specifications therefor contained in Document No. 75186, on file in the office of the City Clerk of said City, and copies of which are on file in the office of the City Engineer of said City; and by reference thereto all said plans, drawings and

typical cross-sections and specifications contained in said Document No. 75186, are incorporated herein and made a part hereof.

The costs and expenses of said work and improvement are to be assessed upon the district which is more particularly described in said Resolution of Intention No. 17158.

The said Common Council determined that serial bonds to extend over a period of nine years from the second day of January next succeeding their issuance, bearing interest at the rate of seven per cent. per annum, shall be issued to represent assessments of twenty-five dollars or over for the costs of said work and improvement.

For further particulars reference is hereby made to said Resolution of Intention No. 17158.

Said Common Council hereby rejects all of said proposals or bids, except the next herein mentioned, and hereby awards the contract for said work to the lowest, regular, responsible bidder, to-wit: To Isbel Construction Company at the prices specified in its bid for said work, on file in the office of the Clerk of said City of San Diego, to-wit: Excavation, per cubic yard, 34 cents; Embankment, per cubic yard, 1 cent; Culverts, per lineal foot, 60 cents; Paving, per square foot, 34 cents; Cement curb, per lineal foot, 36 cents; Cement gutter, per square foot, 14 cents.

The Clerk of said City of San Diego is hereby directed to post a notice of this award conspicuously for five days on or near the chamber door of the said Common Council, and also to cause said notice to be published for two days in The Evening Tribune, a daily newspaper published and circulated and of general circulation, in said City of San Diego, and hereby designated for that purpose.

Passed and adopted by the said Common Council of the said City of San Diego, California, this 31st day of August, 1914, by the following vote, to-wit:

AYES---COUNCILMEN Schmidt, Benbough, Adams and Fay.

NOES---NONE.

ABSENT-COUNCILMAN Manney.

Herbert R. Fay,

President of the Common Council of the City of San Diego, California.

The foregoing Resolution of Award was thereupon approved by the said Common Council of the said City of San Diego, California, this 31st day of August, 1914, by the following vote, to-wit:

AYES --- COUNCILMEN Schmidt, Benbough, Adams and Fay.

NOES---NONE.

ABSENT-COUNCILMAN Manney.

being a three-fourths vote of said Common Council.

Herbert R. Fay,

President of the Common Council of the City of San Diego, California.

I HEREBY CERTIFY that the above and foregoing is a full, true and correct copy of Resolution No. 18068 of the resolutions of the City of San Diego, California, as adopted by the Common Council of said City on the 31st day of August, 1914.

Allen H. Wright,

City Clerk of the City of San Diego, California.

By Magues

RESOLUTION OF AWARD NO. 18069.

First Street ..

RESOLVED, that the Common Council of the City of San Diego, California, having in open session on the 17th day of August, 1914, opened, examined and publicly declared all sealed proposals or bids offered for doing the following work, to-wit:

The construction of six-inch salt glazed vitrified pipe sewer, together with its accessories, said sewer commencing at the present man-hole located at the intersection of the center line of Laurel Street with the west line of First Street, running thence northeasterly to the north line of Laurel Street, thence north along the center line of First Street, to a point 210 feet north from the north line of Laurel Street, in the City of San Diego, California.

All of said work to be done as shown upon and according to the plans, drawings and typical cross-sections and specifications therefor contained in Document No. 69817, on file in the office of the City Clerk of said City, and copies of which are on file in the office of the City Engineer of said City.

All of said plans, drawings and typical cross-sections and specifications contained in said Document No. 69817, are hereby approved and adopted as the plans, drawings and typical cross-sections and specifications to be followed, in making said improvement; and by reference thereto, said plans, drawings and typical cross-sections and specifications contained in said Document No. 69817, are incorporated herein and made a part hereof.

The costs and expenses of said work and improvement are to be assessed upon the district which is more particularly described in Resolution of Intention No. 17422, on file in the office of the City Clerk of said City.

For further particulars, reference is hereby made to said Resolution of Intention No. 17422.

All of said improvements to be made and said work to be done under and in conformity with that certain Act of the Legislature of the State of California, known as the "Vrooman Act."

Said Common Council hereby rejects all of said proposals or bids, except the next herein mentioned, and hereby awards the contract for said work to the lowest, regular, responsible bidder, to-wit: To A. C. Hose at the prices specified in his bid for said work, on file in the office of the Clerk of said City of San Diego, to-wit:

Sewer, complete, for the sum of \$225.00.

The Clerk of said City of San Diego is hereby directed to post a notice of this award conspicuously for five days on or near the chamber door of the said Common Council, and also to cause said notice to be published for two days in The Evening Tribune, a daily newspaper published and circulated and of general circulation, in said City of San Diego, and hereby designated for that purpose.

Passed and adopted by the said Common Council of the said City of San Diego, California, this 31st day of August, 1914, by the following vote, to-wit:

AYES --- COUNCILMEN Schmidt, Benbough, Adams and Fay.

NOES---NONE.

ABSENT-COUNCILMAN Manney.

Herbert R. Fay,

President of the Common Council of the City of San Diego, California.

The foregoing Resolution of Award was thereupon approved by the said Common Council of the said City of San Diego, California, this 31st day of August, 1914, by the following vote, to-wit:

AYES---COUNCILMEN Schmidt, Benbough, Adams and Fay.

NOES---NONE.

ABSENT-COUNCILMAN Manney.

being a three-fourths vote of said Common Council.

Herbert R. Fay,

President of the Common Council of the City of San Diego, California.

I HEREBY CERTIFY that the above and foregoing is a full, true and correct copy of Resolution No. 18069 of the resolutions of the City of San Diego, California, as adopted by the Common Council of said City on the 31st day of August, 1914,

Allen H. Wright,

City Clerk of the City of San Diego, California.

By Yaganes Deputy.

RESOLUTION OF AWARD NO. 18070.

Montecito Way and Jackdaw Street.

RESCLVED, that the Common Council of the City of San Diego, California, having in open session on the 24th day of August, 1914, opened, examined and publicly declared all sealed proposals or bids offered for doing the following work, to-wit:

The construction of a six-inch vitrified salt-glazed pipe sewer, together with the construction of two brick manholes and one dead end therein, said sewer commencing at the present manhole located at the intersection of the center line of Montecito Way with the center line of the alley in block 2 of Washington Heights produced northerly, running thence westerly along the center line of Montecito Way a distance of 132.5 feet to the center line of Jackdaw street; thence northerly along the center line of Jackdaw Street a distance of 625 feet to a point 50 feet south from the south line of Hunter Street; all as shown upon and according to the plans, drawings and typical cross-sections and specifications therefor contained in Document No. 76575, on file in the office of the City Clerk of said City, and copies of which are on file in the office of the City Engineer of said City.

All of said plans, drawings and typical cross-sections and specifications contained in said Document No. 76575 are hereby approved and adopted as the plans, drawings and typical cross-sections and specifications to be followed, in making said improvement; and by reference thereto, said plans, drawings and typical cross-sections and specifications contained in said Document No. 76575 are incorporated herein and made a part hereof.

The costs and expenses of said work and improvement are to be assessed upon the district which is more particularly described in Resolution of Intention No. 17580, on file in the office of the City Clerk of said City.

For further particulars, reference is hereby made to said Resolution of Intention No. 17580.

All of said improvements to be made and said work to be done under and in conformity with that certain Act of the Legislature of the State of California, known as the "Vrooman Act."

Said Common Council hereby rejects all of said proposals or bids, except the next herein mentioned, and hereby awards the contract for said work to the lowest, regular, responsible bidder, to-wit: To C. H. Julian at the prices specified in his bid for said work, on file in the office of the Clerk of said City of San Diego, to-wit: Sewer, complete, for the sum of \$797.10.

The Clerk of said City of San Diego is hereby directed to post a notice of this award conspicuously for five days on or near the chamber door of the said Common Council, and also to cause said notice to be published for two days in The Evening Tribune, a daily newspaper published and circulated and of general circulation, in said City of San Diego,

and hereby designated for that purpose.

Passed and adopted by the said Common Council of the said City of San Diego, California, this 31st day of August, 1914, by the following vote, to-wit:

AYES --- COUNCILMEN Schmidt, Benbough, Adams and Fay.

NOES---NONE.

ABSENT-COUNCILMAN Manney.

Herbert R. Fay,

President of the Common Council of the City of San Digo, California.

The foregoing Resolution of Award was thereupon approved by the said Common Council of the said City of San Diego, California, this 31st day of August, 1914, by the following vote, to:

AYES --- COUNCILMEN Schmidt, Benbough, Adams and Fay.

NOES---NONE.

ABSENT-COUNCILMAN Fay.

being a three-fourths vote of said CommonCouncil.

Herbert R. Fay,

President of the Common Council of the City of San Diego, California.

I HEREBY CERTIFY that the above and foregoing is a full, true and correct copy of Resolution No. 18070 of the resolutions of the City of San Diego, California, as adopted by the Common Council of said City on the 31st day of August, 1914.

Allen H. Wright,

City Clerk of the City of San Diego, Calafornia.

Вy

_Deputy

RESOLUTION NO. 18071.

GRANTING PERMISSION TO PROPERTY OWNERS TO GRADE PORTION OF FRONT

STREET BY PRIVATE CONTRACT.

BE IT RESOLVED By the Common Council of the City of San Diego, California, as follows:
That in pursuance of the petition therefor, as contained in Document No. 79860, on
file in the office of the City Clerk of said City, W. A. Citerley, Mrs. M. E. Massingill,
J. E. Bernard, J. C. Harlan, E. A. Berlet, O. E. Winders, A. D. Lowe, Robert Fay, David J.
Bums, H. H. Gilbert and T.J. Johnson, be and they are hereby granted permission to grade,
to the official grade thereof, Front Street, for the entire width of said Street, from
property line to property line, from the south line of Lewis Street to the north line of
Dickinson Street, according to the specifications therefor contained in ordinance No. 3510
of the ordinances of said City of San Diego.

The said work to be done to the satisfaction of the Superintendent of Streets of said City.

Provided, that as a part of said work, said property owners shall construct and install sufficient and proper fences, guards and barriers to safeguard said street, and shall also construct all necessary conduits, drains, pipes, catch-basins and gutters for the proper drainage of said street, between said points.

In case any electric poles or apparatus, or any public service pipes or conduits are encountered in the course of such private improvement, the person making such improvement shall serve notice upon the person, company or corporation owning or controlling such public utilities, to lower, remove or protect the same before such private improvement shall be made.

That all of said work shall be done under the direction and to the satisfaction of the Superintendent of Streets of said City, and all surplus dirt shall be deposited at the

places designated by said Superintendent of Streets.

That said work shall be commenced on or before the 1st day of September, 1914, and shall be fully completed on or before the 1st day of January, 1915.

Passed and adopted by the said Common Council of the said City of San Diego, California, this 31st day of August, 1914, by the following vote, to-wit:

AYES --- COUNCILMEN Schmidt, Benbough, Adams and Fay.

NOES---NONE.

ABSENT-COUNCILMAN Manney.

Herbert R. Fay,

President of the Common Council of the City of San Diego, California.

I HEREBY CERTIFY that the above and foregoing Resolution was passed by the Common Council of the said City of San Diego, at the time and by the vote above stated.

Allen H. Wright,

City Clerk of the City of San Diego, California, and Ex-Officio Clerk of the Common Council of said City.

(SEAL)

By W. E. Bartlett Deputy.

I HEREBY CERTIFY that the above and foregoing is a full, true and correct copy of Resolution No. 18071 of the resolutions of the City of San Diego, California, as adopted by the Common Council of said City on the 31st day of August, 1914.

Allen H. Wright,

City Clerk of the City of San Diego, California.

By Jacques Depu

RESOLUTION NO. 18072.

ADOPTING MAP OF EDENDALE, A SUBDIVISION OF LOTS 11, 12, 13, 14, 15 and 16 OF SKINNER'S ADDITION, ACCORDING TO MAP THEREOF NO. 140, FILED IN THE OFFICE OF THE COUNTY RECORDER OF SAN DIEGO COUNTY, STATE OF CALIFORNIA, JUNE 29th, 1887, AND ACCEPTING THE STREETS THEREIN.

BE IT RESOLVED, By the Common Council of the City of San Diego, as follows:

Said Common Council hereby find that that certain map entitled, "Edendale, a Subdivision of Lots 11, 12, 13, 14, 15 and 16 of Skinner's Addition, according to map thereof No. 140, filed in the office of the County Recorder of San Diego County, State of California, June 29th, 1887. Surveyed August 1914 by D. A. Loebenstein, Licensed Surveyor", is made in the manner and form prescribed by law, and conforms to the surrounding surveys; and that said map and the subdivision of land shown thereon is hereby allowed; and said Common Council hereby accepts on behalf of the public the following streets shown on said map, to-wit:

Alpha, Beta and Thirty-seventh Streets, and the unnamed alleys. And said Alpha, Beta and Thirty-seventh Streets are hereby declared to be public streets, and together with said alleys are hereby dedicated to the public use.

The Clerk of said City is hereby authorized and directed to endorse upon said map, as and for the act of this Common Council, that said streets and alleys are accepted on behalf of the public as hereinbefore stated.

Passed and adopted by the said Common Council of the said City of San Diego, California, this 31st day of August, 1914, by the following vote, to-wit:

AYES --- COUNCILMEN Schmidt, Benbough, Adams and Fay.

NOES---NONE.

ABSENT-COUNCILMAN Manney.

Herbert R. Fay,

President of the Common Council of the City of

San Diego, California.

I HEREBY CERTIFY that the above and foregoing Resolution was passed by the Common Council of the said City of San Diego, at the time and by the vote, above stated.

Allen H. Wright,

City Clerk of the City of San Diego, California, and Ex-Officio

Clerk of the Common Council of the City of San Diego.

(SEAL)

By W. E. Bartlett Deputy.

I HEREBY CERTIFY that the above and foregoing is a full, true and correct copy of Resolution No. 18072 of the resolutions of the City of San Diego, California, as adopted by the Common Council of said City on the 31st day of August, 1914.

Allen H. Wright,

City Clerk of the City of San Diego, California.

y Macques Depi

RESOLUTION NO 18073.

BE IT RESOLVED by the Common Council of the City of San Diego, as follows:

That a majority of the members of the Common Council be and they are hereby authorized and directed to enter into a contract with Matt Laws for the maintenance and care of the Public Comfort Station in the City of San Diego, for the term of two years.

RESOLUTION NO 18074.

BE IT RESOLVED by the Common Council of the City of San Diego, as follows:

That permission be and it is hereby granted the Parade Committee Building Trades Council and Federated Trades, to conduct a parade on the morning of Labor Day, forming at the Labor Temple on 4th Street, between F and G Streets, thence on 4th to B, to 6th, to G, to 4th and disband, near Plaza. Said parade to be conducted subject to regulation by the Police Department.

I HEREBY CERTIFY that the above and foregoing are full, true and correct copies of Resolutions Nos. 18073 and 18074 of the resolutions of the City of San Diego, California, as adopted by the Common Council of said City on the 31st day of August, 1914.

Allen H. Wright,

City Clerk of the City of San Diego, California.

Deputy.

By ya Jacques

RESOLUTION NO. 18075.

BE IT RESOLVED by the Common Council of the City of San Diego, as follows:

That permission be and it is hereby granted R. S. Owen, and Silas Davis to erect a tent on the vacant lot at the northeast corner of Union and E Streets, said tent to be used for religious purposes, and to remain at said location for a period not to exceed 2 months, provided said permission be subject to revocation at any time for cause.

RESOLUTION NO. 18076.

BE IT RESOLVED by the Common Council of the City of San Diego, as follows:

That permission be and it is hereby granted the Atchison Topeka and Santa Fe Railway Company to extend a paved driveway across the sidewalk to the gutter line on the north side of Broadway, adjacent to Atlantic Street, said pavement to be a continuance of a paved driveway serving the new freight house, and to be constructed with a five inch concrete base, under six inch granite blocks.

RESOLUTION NO. 18077.

BETIT RESOLVED, By the Common Council of the City of San Diego, as follows:

That it be and is hereby determined by this Common Council that Bush Street from the west line of Floral Place to the west line of Goldfinch Street be improved between said points by the construction of sidewalks and curbs thereon, in accordance with the specifications for such work, as contained in Ordinance No. 5250, approved Sept. 4th, 1914.

That the owners of property fronting upon said street between said points shall have until the 1st day of October, 1914, within which to construct sidewalks and curbs thereon at private contract.

That the City Engineer be and he is hereby authorized and directed to prepare a profile of the sidewalk of said street between said points, and furnish to any person applying therefor an estimate of the number of cubic yards of excavation or embankment necessary to bring any portion of the sidewalk of said street to its official grade.

That on said 1st day of October, 1914, said City Engineer shall furnish this Council a detailed report showing the amount of sidewalking and curbing yet to be done on said street between said points.

That the City Clerk advertise the fact that said improvement has been decided upon, and that property owners desiring to construct sidewalks and curbs by private contract must complete said work on or before the said 1st day of October, 1914.

RESOLUTION NO. 18078.

BE IT RESOLVED by the Common Council of the City of San Diego as follows:

That Max Watson, Pueblo Forester, be and he is hereby granted a leave of absence, without pay, from October 1st until November 15th, 1914, with permission to leave the State.

RESOLUTION NO. 18079.

BE IT RESOLVED by the Common Council of the City of San Diego as follows:

That the Auditing Committee be authorized and directed to reimburse Mr. P. Willis,
Assistant Superintendent of the Department of Finance, Ways and Means, to the amount of Ten
Dollars and Ten Cents (\$10.10) account of a trip of himself and an employee of the Department
of Water to Los Angeles, for the purpose of hiring certain mules and equipment for use of
the Department of Water in the construction of the Cottonwood Conduit, as follows:

2	Round trip tickets to Los Angeles	\$6.00
2	Upper Berths	\$2.00
4	Meals	\$1.20
Si	creet Car Fare	\$.90

Total.....\$10.10

RESOLUTION NO. 18080.

BE IT RESOLVED by the Common Council of the City of San Diego as follows:

That, in view of the Mayor's communication, advising the Common Council that a larger membership is advisable on the Water Advisory Committee, Resolution No. 15964, appointing a Water Advisory Committee, be and the same is hereby repealed.

RESOLUTION NO. 18081.

BE IT RESOLVED by the Common Council of the City of San Diego, as follows:

That the City Engineer of said City be and he is hereby authorized and directed to furnish to this Council a written description of the exterior boundaries of lands in said City to be affected and benefited by and to be assessed to pay the costs and expenses for

the lighting with ornamental lights, Fifth Street, in said City, from the north line of A Street to the south line of Laurel Street.

RESOLUTION NO. 18082.

BE IT RESOLVED, by the Common Council of the City of San Diego, as follows:

That the City Engineer of the City of San Diego, California, be and he is hereby authorized and directed to furnish to this Common Council a careful estimate of the number of cubic yards of excavation and the number of cubic yards of embankment necessary to bring Silverado Street in the City of San Diego, California, for the entire width of said street, from property line to property line, from the easterly line of Prospect Street to the westerly line of Excahange Place including the entire width and length of all intersections of Street said Silverado with cross streets, between said points, to its official grade and cross-section, excepting such portion of the said Silverado Street and the said intersections of streets between said points required by law to be kept in order or repair by any person or company having railroad tracks the reon;

That said estimate shall be made in duplicate, one copy of which shall be kept on file in the office of the said City Engineer and shall, during office hours, be accessible for inspection by any person who may desire to inspect the same; that the said estimate shall include plans and specifications of any and all culverts and bridges which it may be necessary to construct in doing said work.

And said City Engineer is further directed to furnish this Common Council with a description of the exterior boundaries of the district of lands to be affected and benefited by, and to be assessed to pay the costs and expenses of the aforesaid work or improvement.

RESOLUTION NO. 18083.

BE IT RESOLVED by the Common Council of the City of San Diego, as follows:

That the plat showing the boundaries of the district to be included in the assessment for the work and improvement on Goldfinch Street, from the south line of Sutter Street to the north line of Pennsylvania Avenue; Raynard Way from the north line of Pennsylvania Avenue to the northeasterly line of State Street, and State Street from the northwesterly line of Raynard Way produced Southwesterly to the northwesterly line of Laurel Street, is hereby approved; and the City Clerk of said City is hereby directed to file said plat in the office of the City Engineer of said City.

RESOLUTION NO. 18084.

BE IT RESOLVED by the Common Council of the City of San Diego, as follows:

That the City Engineer of said City be, and he is, hereby authorized and directed to furnish this Common Council with a plat of the district of lots and lands to be affected and benefited, and to be assessed for the grading and otherwise improving of Silverado Street, in La Jolla Park, in said City, from the easterly line of Prospect Street to the westerly line of Exchange Place.

And said Engineer is further directed to furnish this Common Council with a written description of the said District; in conformity with Document No. 79658.

RESOLUTION NO. 18085.

BE IT RESOLVED by the Common Council of the City of San Diego, as follows:

That the City Engineer of said City be, and he is, hereby authorized and directed to furnish this Common Council with plans, drawings, typical cross-sections and specifications for the grading and otherwise improving of Silverado Street, in La Jolla Park, in said City, from the easterly line of Prospect Street to the Westerly line of Exchange Place.

RESOLUTFON NO. 18086.

BE IT RESOLVED by the Common Council of the City of San Diego, as follows:

That the City Engineer of said City is hereby directed to furnish this Common Council with a description of the exterior boundaries of the district of lands to be affected and benefited by, and to be assessed to pay the costs, damages and expenses of, the closing of Ten feet on the north and south side of Brooks Avenue in said City of San Diego, from the east line of Richmond Street to the west line of Park Boulevard.

I HEREBY CERTIFY that the above and foregoing are full, true and correct copies of Resolutions Nos. 18075, 18076, 18077, 18078, 18079, 18080, 18081, 18082, 18083, 18084, 18085 and 18086 of the resolutions of the City of San Diego, California, as adopted by the Common Council of said City on the 2nd day of September, 1914.

Allen H. Wright,

City Clerk of the City of San Diego, California.

By Thacques Deputy.

RESOLUTION ORDERING WORK NO. 18087.

Sewer in Arizona Street,

Between El Cajon Avenue and Monroe Avenue.

RESCLVED By the Common Council of the City of San Diego, California, that the public interest and convenience require the work hereinafter described to be done, and therefor the said Common Council hereby orders the following street work to be done; to-wit:

The construction of a six-inch salt-glazed vitrified pipe sewer, 1110 feet in length, together with the construction of one brick flush tank and three brick man holes and accessories therein, said sewer commencing at the present man hole located at the intersection of the alley line 145 feet north of the north line of El Cajon Avenue with the center line of Arizona Street, running thence north along the center line of Arizona Street a distance of 1110 feet to a point 25 feet south from the south line of Monroe Avenue; all as shown upon and according to the plans, drawings and typical cross-sections and specifications therefor contained in Document No. 78343, on file in the office of the City Clerk of said City, and copies of which are on file in the office of the City Engineer of said City.

All of said plans, drawings and typical cross-sections and specifications contained in said Document No. 78343 are, by reference thereto, incorporated herein and made a part hereof.

The costs and expenses of said work and improvement are to be assessed upon the district which is more particularly described in Resolution of Intention No. 17733, on file in the office of the City Clerk of said City.

For further particulars and a description of said assessment district, reference is hereby made to said Resolution of Intention No. 17733.

All of said improvement to be made and said work to be done under and in conformity with that certain Act of the Legislature of the State of California, known as the "Vrooman Act."

The said Common Council determined that serial bonds to extend over a period of nine years from the second day of January next succeeding their issuance, bearing interest at the rate of seven per cent. per annum, shall be issued to represent assessments of twenty-five dollars or over for the costs of said work or improvement.

The EVENING TRIBUNE, a daily newspaper published and circulated and of general circulation in said City of San Diego, is hereby designated as the newspaper in which this Resolution Ordering Work, and the notice of said work inviting sealed proposals for doing the same shall be published, in the manner and form, and by the persons required by law.

The flerk of the said City of San Diego is hereby directed to post conspicuously for five days, on or near the chamber door of the said Common Council, in the manner and form required by law, a notice with specifications inviting sealed proposals or bids for doing said work; and said Clerk is hereby directed to publish, for two days in said newspaper in the manner and form required by law, a notice of said work, inviting sealed proposals or bids for doing the said work, and referring to the specifications posted or on file. Said notice shall require either a certified check or bond, as prescribed by law, for an amount not less than ten per cent. of the aggregate of the proposal.

Said Clerk of the said city of San Diego is also directed to publish for two days in said newspaper, in the manner required by law, this resolution ordering work.

Passed and adopted by the Common Council of the said City of San Diego, California, this 2nd day of September 1914, by the following vote, to-wit:

AYES --- COUNCILMEN Benbough, Adams and Fay.

NOES---NONE.

ABSENT-COUNCILMEN Schmidt and Manney.

Herbert R. Fay,

President of the Common Council of the City of San Diego, California.

I HEREBY CERTIFY that the above and foregoing Resolution Ordering Work was passed by the Common Council of the said City of San Diego, at the time and by the vote, above stated.

Allen H. Wright,

City Clerk of the City of San Diego, California, and Ex-Officio Clerk of the Common Council of the said City of San Diego.

(SEAL)

By W. E. Bartlett Deputy.

I HEREBY CERTIFY that the above and foregoing is a full, true and correct copy of Resolution No. 18087 of the resolutions of the City of San Diego, California, as adopted by the Common Council of said City on the 2nd day of September, 1914.

Allen H. Wright,

City Clerk of the City of San Diego, California.

Deputy.

By Ya Jacques

RESOLUTION ORDERING WORK NO. 18088.

Sewer in Alley between Iowa Street and Illinois Street.

RESOLVED By the Common Council of the City of San Diego, California, that the public interest and convenience require the work hereinafter described to be done, and therefor the said Common Council hereby orders the following street work to be done, to-wit:

The construction of a six-inch salt-glazed vitrified pipe sewer, together with one brick flush tank and five brick manholes and accessories, commencing at the termination of the present sewer line in the alley running easterly and westerly in block 2 of Hartley's North Park; running thence east 46 feet; thence northeasterly 200 feet to the intersection of the center line of the alley in block 209 of University Heights with the north line of University Avenue; thence northerly along the center line of the alley through blocks 209 and 162 of University Heights, and across the intervening streets, to a point 25 feet south from the south line of Palk Avenue; all as snown upon and according to the plans, drawings and typical cross-sections and specifications therefor contained in Document 76013, on file in the office of the City Clerk and copies of which are on file in the office of the CityyEngineer of said City; and said manholes, flush tank and accessories shall be constructed at the points shown upon said plans, drawings and typical cross-sections contained in said Document No. 76013.

All of said plans, drawings and typical cross sections and specifications contained

in said Document No. 76013, are, by reference thereto, incorporated herein and made a part hereof.

The costs and expenses of said work and improvement are to be assessed upon the district which is more particularly described in Resolution of Intention No. 17654, on file in the office of the City Clerk of said City.

For further particulars and a description of said assessment district, reference is hereby made to said Resolution of Intention No. 17654.

All of said improvement to be made and said work to be done under and in conformity with that certain act of the Legislature of the State of California, known as the "Vrooman Act."

Bonds:- The said Common Council determined that serial bonds to extend over a period of nine years from the second day of January next succeeding their issuance, bearing interest at the ratte of seven per cent. per annum, shall be issued to represent assessments of twenty-five dollars or over for the costs of said work or improvement.

The EVENING TRIBUNE, a daily newspaper published and circulated and of general circulation in said City of San Diego, is hereby designated as the newspaper in which this Resolution Ordering Work, and the notice of said work inviting sealed proposals for doing the same, shall be published, in the manner and form, and by the persons required by law.

The Clerk of the said City of San Diego is hereby directed to post conspicuously for five days, on or near the chamber door of the said Common Council, in the manner and form required by law, a notice with specifications inviting sealed proposals or bids for doing said work; and said Clerk is hereby directed to publish, for two days in said newspaper in the manner and form required by law, a notice of said work, inviting sealed proposals or bids for doing the said work, and referring to the specifications posted or on file. Said notice shall require either a certified check or bond, as prescribed by law, for an amount not less than ten per cent. of the aggregate of the proposal.

Said Clerk of the said city of San Diego is also directed to publish for two days in said newspaper, in the manner required by law, this resolution ordering work.

Passed and adopted by the Common Council of the said City of San Diego, California, this 2nd day of September, 1914, by the following vote, to-wit:

AYES --- COUNCILMEN Benbough, Adams and Fay.

NOES---NONE.

ABSENT-COUNCILMEN Schmidt and Manney.

Herbert R. Fay,

President of the Common Council of the City of San Diego, California.

I HEREBY CERTIFY that the above and foregoing Resolution Ordering Work was passed by the Common Council of the said City of San Diego, at the time and by the vote, above stated.

Allen H. Wright,

City Clerk of the City of San Diego, California, and Ex-Officio Clerk of the Common Council of the said City of San Diego.

(SEAL)

By W. E. Bartlett Deputy.

I HEREBY CERTIFY that the above and foregoing is a full, true and correct copy of Resolution No. 18088 of the resolutions of the City of San Diego, California, as adopted by the Common Council of said City on the 2nd day of September, 1914.

Allen H. Wright,

City Clerk of the City of San Diego, California.

By Jacques Deputy.

RESOLUTION ORDERING WORK NO. 18089.

Sewer in Frary Heights and in alley between Herman Street and 32nd Street.

RESOLVED By the Common Council of the City of San Diego, California, that the public

interest and convenience require the work hereinafter described to be done, and therefor the said Common Council hereby orders the following street work to be done; to-wit:

The construction of a six-inch salt-glazed vitrified pipe sewer, together with fifteen brick manholes and accessories, said sewer commencing at the present manhole located in the alley in block 11 of Frary Heights; thence northerly on an angle of 44° 46' east, a distance of 317.5 feet; thence northerly on an angle of 22° 59' east, 126.0 feet to the center line of the alley in block 10 of Frary Heights; thence northerly on an angle of 20° 46' west a distance of 186.7 feet to the center line of the alley in block 5 of Frary Heights produced southerly; thence north along the center line of the alley through blocks 5 and 4 of Frary Heights, blocks 40 and 39 and 38 of Park Villas, along the alley between block E of McFadden & Buxton's North Park and block 38 of Park Villas; along the center line of the alley through Block D of McFadden & Buxton's North Park, and blocks 5 and 4 of Hartley's North Park, and across the intervening streets, to the center line of the alley running easterly and westerly through said block 4; also a six-inch salt-glazed vitrified pipe sewer line, 210 feet in length, together with one brick flush tank, in the alley running east erly and westerly through said block 4, to connect with the sewer last above described; all as shown upon and according to the plans, drawings and typical cross-sections and specifications therefor contained in Document No. 75968, on file in the office of the City Clerk of said city, and copies of which are on file in the office of the City Enginer of said City; and said manholes and said flush tank and accessories shall be constructed at the points shown upon and according to, the said plans, drawings and typical cross-sections and specifications contained in said Document No. 75968.

All of said plans, drawings and typical cross-sections and specifications contained in said Document No. 75968 are, by reference thereto, incorporated herein and made a part hereof.

The costs and expenses of said work and improvement are to be assessed upon the district which is more particularly described in Resolution of Intention No. 17655, on file in the office of the City Clerk of said city.

For further particulars and a description of said assessment district, reference is hereby made to said Resolution of Intention No. 17655.

All of said improvement to be made and said work to be done under and in conformity with that certain Act of the Legislature of the State of California, known as the "Vrooman Act."

The said Common Council determined that serial bonds to extend over a period of nine years from the second day of January next succeeding their issuance, bearing interest at the rate of seven per cent. per annum, shall be issued to represent assessments of twenty-five dollars or over for the costs of said work or improvement.

The EVENING TRIBUNE, a daily newspaper published and circulated and of general circulation in said City of San Diego, is hereby designated as the newspaper in which this Resolution Ordering Work, and the notice of said work inviting sealed proposals for doing the same, shall be published, in the manner and form, and by the persons required by law.

ThemClerk of the said City of San Diego is hereby directed to post conspicuously for five days, on or near the chamber door of the said Common Council, in the manner and form required by law, a notice with specifications inviting sealed proposals or bids for doing said work; and said Clerk is hereby directed to publish, for two days in said newspaper in the manner and form required by law, a notice of said work, inviting sealed proposals or bids for doing the said work, and referring to the specifications posted or on file. Said

notice shall require either a certified check or bond, as prescribed by law, for an amount not less than ten per cent. of the aggregate of the proposal.

Said Clerk of the said city of San Diego is also directed to publish for two days in said newspaper, in the manner required by law, this resolution ordering work.

Passed and adopted by the Common Council of the said City of San Diego, California, this 2nd day of September, 1914, by the following vote, to-wit:

AYES --- COUNCILMEN Benbough, Adams and Fay.

NOES---NONE.

ABSENT-COUNCILMEN Schmidt and Manney.

Herbert R. Fay,

President of the Common Council of the City of San Diego, California.

I HEREBY CERTIFY that the above and foregoing Resolution Ordering Work was passed by the Common Council of the said City of San Diego; at the time and by the vote, above stated.

Allen H. Wright,

City Clerk of the City of San Diego, California, and Ex-Officio Clerk of the Common Council of the said City of San Diego.

(SEAL)

By W. E. Bartlett Deputy

I HEREBY CERTIFY that the above and foregoing is a full, true and correct copy of Resolution No. 18089 of the resolutions of the City of San Di go, California, as adopted by the Common Council of said City on the 2nd day of September, 1914.

Allen H. Wright,

City Clerk of the City of San Diego, California.

By Ya Jacques Deputy

RESOLUTION ORDERING WORK NO. 18090.

Sewer in Glenwood Drive.

RESOLVED By the Common Council of the City of San Diego, California, that the public interest and convenience require the work hereinafter described to be done, and therefor the said Common Council hereby orders the following street work to be done, to-wit:

The construction of a six-inch salt-glazed vitrified pipe sewer, 450 feet in length, together with one brick manhole and accessories therein, in Glenwood Brive, in said City, said sewer commencing at the termination of the present sewer line at the intersection of the northeasterly line of India Street with the center line of Glenwood Drive, and running thence northeasterly and northerly in said Glenwood Drive to a point 40 feet southwesterly from the southwesterly line of State Street; all as shown upon and according to the plans, drawings and typical cross-sections and specifications therefor contained in Document No. 76408, on file in the office of the City Clerk of said City, and copies of which are on file in the office of the City Engineer of said City.

All of said plans, drawings and typical cross-sections and specifications contained in said Document No. 76408 are, by reference thereto, incorporated herein and made a part hereof.

The costs and expenses of said work and improvement are to be assessed upon the district which is more particularly described in Resolution of Intention No. 17685, on file in the office of the City Clerk of said City.

For further particulars and a description of said assessment district, reference is hereby made to said Resolution of Intention No. 17685.

All of said improvement to be made and said work to be done under and in conformity with that certain act of the Legislature of the State of California, known as the "Vrooman Act."

The EVENING TRIBUNE, a daily newspaper published and circulated and of general circulation in said City of San Diego, is hereby designated as the newspaper in which this Resolution Ordering Work, and the notice of said work inviting sealed proposals for doing the same, shall be published, in the manner and form, and by the persons required by law.

The Clerk of the said City of San Diego is hereby directed to post conspicuously for five days, on or near the chamber door of the said Common Council, in the manner and form required by law, a notice with specifications inviting sealed proposals or bids for doing said work; and said Clerk is hereby directed to publish, for two days in said newspaper in the manner and form required by law, a notice of said work, inviting sealed proposals or bids for doing the said work, and referring to the specifications posted or on file. Said notice shall require either a certified check or bond, as prescribed by law, for an amount not less than ten per cent. of the aggregate of the proposal.

Said Clerk of the said city of San Diego is also directed to publish for two days in said newspaper, in the manner required by law, this resolution ordering work.

Passed and adopted by the Common Council of the said City of San Diego, California, this 2nd day of September, 1914, by the following vote, to-wit:

AYES --- COUNCILMEN Benbough, Adams and Fay.

NOES---NONE.

ABSENT-COUNCILMEN Schmidt and Manney.

Herbert R. Fay,

President of the Common Council of the City of San Diego, California.

I HEREBY CERTIFY that the above and foregoing Resolution Ordering Work was passed by the Common Council of the said City of San Diego, at the time and by the vote, above stated.

Allen H. Wright,

City Clerk of the City of San Diego, California, and Ex-Officio Clerk of the Common Council of the said City of San Diego.

(SEAL)

By W. E. Bartlett Deputy.

I HEREBY CERTIFY that the above and foregoing is a full, true and correct copy of Resolution No. 18090 of the resolutions of the City of San Diego, California, as adopted by the Common Council of said City on the 2nd day of September, 1914.

Allen H. Wright,

City Clerk of the City of San Diego, California.

By Jacques Deputy.

RESOLUTION ORDERING WORK NO. 18091

Kansas Street.

RESCLVED By the Common Council of the City of San Diego, California, that the public interest and convenience require the work hereinafter described to be done, and therefor the Common Council hereby orders the following street work to be done, to-wit:

All the street work described in Resolution of Intention No. 17420, adopted by the Common Council on June 1, 1914, and on file in the office of the City Clerk of said City, for the improvement of

KANSAS STREET, from the south line of Lincoln Avenue to the south line of El Cajon Avenue;

For a description of the work reference is hereby made to Resolution of Intention No. 17420.

All of said street work to be done according to and as shown upon the plans, drawing's and typical cross-sections and specifications contained in Document No. 75284, on file in the office of the City Clerk of said City, and copies of which are on file in the office of

the City Engineer of said City, and by reference thereto all the said plans, drawings, typical cross-sections and specifications contained in said Document No. 75284 are incorporated herein and made a part hereof.

The costs and expenses of said work and improvement are to be assessed upon the district which is more particularly described in said Resolution of Intention No. 17420.

The said Common Council determined that serial bonds to extend over a period of nine years from the second day of January next succeeding their issuance, bearing interest at the rate of seven per cent. per annum, shall be issued to represent assessments of twenty-five dollars or over for the costs of said work or improvement.

For further particulars, reference is hereby made to said Resolution of Intention No. 17420.

The EVENING TRIBUNE, a daily newspaper published and circulated and of general circulation in said City of San Diego, is hereby designated as the newspaper in which this Resolution Ordering Work, and the notice of said work inviting sealed proposals for doing the same, shall be published, in the manner and form, and by the persons required by law.

The Clerk of the said City of San Diego is hereby directed to post conspicuously for five days, on or near the chamber door of the said Common Council, in the manner and form required by law, a notice with specifications inviting sealed proposals or bids for doing said work; and said Clerk is hereby directed to publish, for two days in said newspaper in the manner and form required by law, a notice of said work, inviting sealed proposals or bids for doing the said work, and refereing to the specifications posted or on file. Said notice shall require either a certified check or bond, as prescribed by law, for an amount not less than ten per cent. of the aggregate of the proposal.

Said Clerk of the said city of San Diego is also directed to publish for two days in said newspaper, in the manner required by law, this resolution ordering work.

Passed and adopted by the Common Council of the said City of San Diego, California, this 2nd day of September, 1914, by the following vote, to-wit:

AYES --- COUNCILMEN Benbough, Adams and Fay.

NOES---NONE.

ABSENT-COUNCILMEN Schmidt and Manney.

Herbert R. Fay,

President of the Common Council of the City of San Diego, California.

I HEREBY CERTIFY that the above and foregoing Resolution Ordering Work was passed by the Common Council of the said City of San Diego, at the time and by the vote, above stated.

Allen H. Wright,

City Clerk of the City of San Diego, California, and Ex-Officio Clerk of the Common Council of the said City of San Diego.

(SEAL)

By W. E. Bartlett Deputy.

I HEREBY CERTIFY that the above and foregoing is a full, true and correct copy of Resolution No. 18091 of the resolutions of the City of San Diego, California, as adopted by the Common Council of said City on the 2nd day of September; 1914.

Allen H. Wright,

City Clerk of the City of San Diego, California.

Deputy.

RESOLUTION ORDERING WORK NO. 18092.

UVADA PLACE.

RESOLVED By the Common Council of the City of San Diego, California, that the public interest and convenience require the work hereinafter described to be done, and therefor the

Common Council hereby orders the following street work to be done, to-wit:

All the street work described in the Resolution of Intention No. 17651, adopted by the Common Council on June 29, 1914, and on file in the office of the City Clerk of said City, for the improvement of

UVADA PLACE, from the north line of Copley Avenue to a point 200 feet north from the north line of Copley Avenue.

For a description of the work reference is hereby made to said Resolution of Intention No. 17651.

All of said street work to be done according to the specifications therefor contained in Ordinance No. 3510 of the Ordinances of said City, and according to and as shown upon the plans, drawings and typical cross-sections and specifications contained in Document No. 77232, on file in the office of the City Clerk of said City, and copies of which are on file in the office of the City Engineer of said City; and by reference thereto all of said specifications contained in Ordinance No. 3510, and said plans, drawings and typical cross-sections and specifications contained in Document No. 77232, are incorporated and made a part hereof.

The costs and expenses of said work and improvement are to be assessed upon the district which is more particularly described in said Resolution of Intention No. 17651.

The said Common Council determined that serial bonds to extend over a period of nine years from the second day of January next succeeding their issuance, bearing interest at the rate of seven per cent. per annum, shall be issued to represent assessments of twenty-five dollars or over for the costs of said work or improvement.

For further particulars, reference is hereby made to said Resolution of Intention No. 17651.

The EVENING TRIBUNE, a daily newspaper published and circulated and of general circulation in said City of San Diego, is hereby designated as the newspaper in which this Resolution Ordering Work, and the notice of said work inviting sealed proposals for doing the same, shall be published, in the manner and form, and by the persons required by law.

The Clerk of the said City of San Diego is herdby directed to post conspicuously for five days, on or near the chamber door of the said Common Council, in the manner and form required by law, a notice with specifications inviting sealed proposals or bids for doing said work; and said Clerk is hereby directed to publish, for two days in said newspaper in the manner and form required by law, a notice of said work, inviting sealed proposals or bids for doing the said work, and referring to the specifications posted or on file. Said notice shall require either a certified check or bond, as prescribed by law, for an amount not less than ten per cent. of the aggregate of the proposal.

Said Clerk of the said city of San Diego is also directed to publish for two days in said newspaper, in the manner required by law, this resolution ordering work.

Passed and adopted by the Common Council of the said City of San Diego, California, this 2nd day of September, 1914, by the following vote, to-wit:

AYES --- COUNCILMEN Benbough, Adams and Fay.

NOES---NONE.

ABSENT-COUNCILMEN Schmidt and Manney.

Herbert R. Fay.

President of the Common Council of the City of San Diego, California.

I HEREBY CERTIFY that the above and foregoing Resolution Ordering Work was passed by the Common Council of the said City of San Diego, at the time and by the vote, above stated.

Allen H. Wright,

City Clerk of the City of San Diego, California, and Ex-Officio

Clerk of the Common Council of the said City of San Diego.

(SEAL)

By W. E. Bartlett Deputy.

I HEREBY CERTIFY that the above and foregoing is a full, true and correct copy of Resolution No. 18092 of the resolutions of the City of San Diego, California, as adopted by the Common Council of said City on the 2nd day of September, 1914.

Allen H. Wright,

City Clerk of the City of San Diego, California.

By Macques Deputy.

RESOLUTION ORDERING WORK NO. 18093.

RAY STREET.

RESOLVED By the Common Council of the City of San Diego, California, that the public interest and convenience require the work hereinafter described to be done, and therefor the Common Council hereby orders the following street work to be done, to-wit:

All the street work described in Resolution of Intention No. 17650, adopted by the Common Council on June 29, 1914, and on file in the office of the City Clerk of said City, for the improvement of

RAY STREET, in said City, from the north line of Dwight Street produced westerly to the north line of Upas Street produced easterly.

For a description of the work reference is hereby made to said Resolution of Intention No. 17650.

All of said street work to be done according to the specifications therefor contained in ordinance No. 3510 of the ordinances of said City, and according to and as shown upon the plans, drawings and typical cross-sections and specifications contained in Document 77637, on file in the office of the City Clerk of said City, and copies of which are on file in the office of the City Engineer of said City; and by reference thereto all said specifications contained in ordinance No. 3510, and said plans, drawings and typical cross-sections and specifications contained in Document No. 77637, are incorporated and made a part hereof.

The costs and expenses of said work and improvement are to be assessed upon the district which is more particularly described in said Resolution of Intention No. 17650.

The said Common Council determined that serial bonds to extend over a period of nine years from the second day of January next succeeding their issuance, bearing interest at the rate of seven per cent. per annum, shall be issued to represent assessments of twenty-five dollars or over for the costs of said work or improvement.

For further particulars, reference is hereby made to said Resolution of Intention No. 17650.

The EVENING TRIBUNE, a daily newspaper published and circulated and of general circulation in s aid City of San Diego, is hereby designated as the newspaper in which this Resolution Ordering Work, and the notice of said work inviting sealed proposals for doing the same, shall be published, in the manner and form, and by the persons required by law.

The Clerk of the said City of San Diego is hereby directed to post conspicuously for five days, on or near the chamber door of the said Common Council, in the manner and form required by law, a notice with specifications inviting sealed proposals or bids for doing said work; and said Clerk is hereby directed to publish, for two days in said newspaper in the manner and form required by law, a notice of said work, inviting sealed proposals or bids for doing the said work, and referring to the specifications posted or on file. Said notice shall require either a certified check or bond, as prescribed by law, for an amount not less than ten per cent. of the aggregate of the proposal.

Said Clerk of the said city of San Diego is also directed to publish for two days in said newspaper, in the manner required by law, this resolution ordering work.

Passed and adopted by the Common Council of the said City of San Diego, California, this 2ndday of September, 1914, by the following vote, to-wit:

AYES --- COUNCILMEN Benbough, Adams and Fay.

NOES---NONE.

ABSENT-COUNCILMEN Schmidt and Manney.

Herbert R. Fay,

President of the Common Council of the City of San Diego, California.

I HEREBY CERTIFY that the above and foregoing Resolution Ordering Work was passed by the Common Council of the said City of San Diego, at the time and by the vote, above stated.

Allen H. Wright,

City Clerk of the City of San Diego, California, and Ex-Officio Clerk of the Common Council of the said City of San Diego.

(SEAL)

By W. E. Bartlett Deputy.

I HEREBY CERTIFY that the above and foregoing is a full, true and correct copy of Resolution No. 18093 of the resolutions of the City of San Diego, California, as adopted by the Common Council of said City on the 2nd day of September, 1914.

Allen H. Wright,

City Clerk of the City of San Diego, California.

By Jacques I

RESOLUTION ORDER DNG WORK NO. 18094.

Missis sippi Street

RESOLVED By the Common Council of the City of San Diego, California, that the public interest and convenience require the work hereinafter described to be done, and therefor the Common Council hereby orders the following street work to be done, to-wit:

All the street work described in Resolution of Intention No. 17649, adopted by the Common Council on June 29, 1914, and on file in the office of the City Clerk of said City, for the improvement of

MISSISSIPPI STREET, from the north line of El Cajon Avenue to the south line of Adams Avenue.

For a description of the work, reference is hereby made to said Resolution of Intention No. 17649.

All of said street work to be done according to and as shown upon the plans, drawings and typical cross-sections and specifications contained in Document No. 77777, on file in the office of the City Clerk of said City and copies of which are on file in the office of the City Engineer of said City, and by reference thereto all the said plans, drawings and typical cross-sections and specifications contained in said Document No. 77777 are incorporated herein and made a part hereof.

The costs and expenses of said work and improvement are to be assessed upon the district which is more particularly described in said Resolution of Intention No. 17649.

The said Common Council determined that serial bonds to extend over a period of nine years from the second day of January next succeeding their issuance, bearing interest at the rate of seven per cent. per annum, shall be issued to represent assessments of twenty-five dollars or over for the costs of said work or improvement.

For further particulars, reference is hereby made to said Resolution of Intention No. 17649.

The EVENING TRIBUNE, a daily newspaper published and circulated and of general circulation in said City of San Diego, is hereby designated as the newspaper in which this Resolution Ordering Work, and the notice of said work inviting sealed proposals for doing

the same, shall be published, in the manner and form, and by the persons required by law.

The Clerk of the said City of San Diego is hereby directed to post conspicuously for five days, on or near the chamber door of the said Common Council, in the manner and form required by law, a notice with specifications inviting sealed proposals or bids for doing said work; and said Clerk is hereby directed to publish, for two days in said newspaper in the manner and form required by law, a notice of said work, inviting sealed proposals or bids for doing the said work, and referring to the specifications posted or on file. Said notice shall require either a certified check or bond, as prescribed by law, for an amount not less than ten per cent. of the aggregate of the proposal.

Said Clerk of the said city of San Diego is also directed to publish for two days in said newspaper, in the manner required by law, this resolution ordering work.

Passed and adopted by the Common Council of the said City of San Diego, California, this 2nd day of September, 1914, by the following vote, to-wit:

AYES --- COUNCILMEN Benbough, Adams and Fay.

NOES---NONE.

ABSENT-COUNCILMEN Schmidt and Manney.

Herbert R. Fay,

President of the Common Council of the City of San Diego, California.

I HEREBY CERTIFY that the above and foregoing Resolution Ordering Work was passed by the Common Council of the said City of San Diego, at the time and by the vote, above stated.

Allen H. Wright,

City Clerk of the City of San Diego, California, and Ex-Officio Clerk of the Common Council of the said City of San Diego.

(SEAL)

By W. E. Bartlett Deputy.

I HEREBY CERTIFY that the above and foregoing is a full, true and correct copy of Resolution No. 18094 of the resolutions of the City of San Diego, California, as adopted by the Common Council of said City on the 2nd day of September, 1914.

Allen H. Wright,

City Clerk of the City of San Diego, California.

By Ya Jacques Deputy

RESOLUTION ORDERING WORK NO. 18095.

Ibis Street, Hawk Street, Horton Avenue, Walnut Street and Redwood Street.

RESCLVED By the Common Council of the City of San Diego, California, that the public interest and convenience require the work hereinafter described to be done, and therefor the Common Council hereby orders the following street work to be done, to-wit:

All the street work described in Resolution of Intention No. 17509, adopted by the Common Council on June 15, 1914, and on file in the office of the City Clerk, for the improvement of

IBIS STREET, from the south line of Brookes Avenue to the south line of Walnut street;

WALNUT STREET, from the east line of Ibis Street to the east line of Hawk street;

HAWK STREET, from the south line of Walnut Street to the northeasterly line of

Horton Avenue;

HORTON AVENUE, from the westerly line of Hawk Street produced southerly to the south easterly line of Redwood Street produced northeasterly;

REDWOOD STREET, from the southwesterly line of Horton Avenue to the northeasterly line of Union Street;

For a description of the work reference is hereby made to said Resolution of Intention No. 17509.

All of said street work to be done according to the specifications therefor contained in ordinance No. 3510 of the ordinances of said City, and according to and as shown upon the plans, drawings and typical cross-sections and specifications contained in Document No. 74494, on file in the office of the City Clerk of said City, and copies of which are on file in the office of the City Engineer of said City; and by reference thereto all said specifications contained in ordinance No. 3510, and said plans, drawings and typical cross-sections and specifications contained in said Document No. 74494, are incorporated herein and made a part hereof.

The costs and expenses of said work and improvement are to be assessed upon the district which is more particularly described in said Resolution of Intention No. 17509.

The said Common Council determined that serial bonds to extend over a period of nine years from the second day of January next succeeding their issuance, bearing interest at the rate of seven per cent. per annum, shall be issued to represent assessments of twenty-five dollars or over for the costs of said work or improvement.

For further particulars reference is hereby made to said Resolution of Intention No. 17509.

The EVENING TRIBUNE, a daily newspaper published and circulated and of general circulation in said City of San Diego, is hereby designated as the newspaper in which this Resolution Ordering Work, and the notice of said work inviting sealed proposals for doing the same, shall be published, in the manner and form, and by the persons required by law.

The Clerk of the said City of San Diego is hereby directed to post conspicuously for five days, on or near the chamber door of the said Common Council, in the manner and form required by law, a notice with specifications inviting sealed proposals or bids for doing said work; and said Clerk is hereby directed to publish, for two days in said newspaper in the manner and form required by law, a notice of said work, inviting sealed proposals or bids for doing the said work, and referring to the specifications posted or on file. Said notice shall require either a certified check or bond, as prescribed by law, for an amount not less than ten per cent. of the aggregate of the proposal.

Said Clerk of the said city of San Diego is also directed to publish for two days in said newspaper, in the manner required by law, this resolution ordering work.

Passed and adopted by the Common Council of the said City of San Diego, California, this 2nd day of September, 1914, by the following vote, to-wit:

AYES---COUNCIIMEN Benbough, Adams and Fay.

NOES---NONE.

ABSENT-COUNCILMEN Schmidt and Manmey.

Herbert R. Fay,

President of the Common Council of the City of San Diego, California.

I HEREBY CERTIFY that the above and foregoing Resolution Ordering Work was passed by the Common Council of the said City of San Diego, at the time and by the vote, above stated.

Allen H. Wright,

City Clerk of the City of San Diego, California, and Ex-Officio Clerk of the Common Council of the said City of San Diego.

(SEAL)

By W. E. Bartlett Deputy

I HEREBY CERTIFY that the above and foregoing is a full, true and correct copy of Resolution No. 18095 of the resolutions of the City of San Diego, California, as adopted by the Common Council of said City on the 2nd day of September, 1914.

Allen H. Wright,

City Clerk of the City of San Diego, California.

By Macques Deput y.

RESOLUTION NO. 18096.

DIRECTING NOTICE INVITING SEALED PROPOSALS.

Fourth Street Lighting No. 3.

BE IT RESCLVED By the Common Council of the City of San Diego, California, as follows:

That the City Clerk of the City of San Diego, California, be and he hereby is, directed to publish for two days, in the newspaper hereinafter designated, in the manner and form required by law, notice inviting sealed proposals or bids for doing all of the following work, to wit:

The installation upon the sidewalks on both sides of FOURTH STREET, in and along the curb line of said sidewalks, between the south line of B Street and the north line of Broadway, in said City of San Diego, (excepting the west side of said Fourth Street, between the south line of B Street and the north line of C Street), of ornamental iron posts, carrying clusters of incandescent lights, for the lighting of said Fourth Street, between said points.

Also, the installation on both sides of the said Fourth Street, between the south line of B Street and the north line of Broadway, (excepting the west side of said Fourth Street, between the south line of B Street and the north line of C Street,) of underground conduits and electric wires, for the purpose of furnishing electric current for the lighting of said Fourth Street.

Bidders may file with the City Clerk of said City, separate bids as follows:

lst. For the installation of the said work, complete in accordance with the plans and specifications contained in Document No. 77429, on file in the office of the City Clerk of said City:

2nd. For the construction and delivery at the points of installation of the said ornamental iron posts, complete for installation, according to said plans and specifications:

3rd. For the installation of the said underground conduits and electric wires for the purpose of furnishing electric current for the lighting of said Street, together with the installation of the said ornamental posts and for the installation upon said ornamental posts, all the lamps, globes, wires and appliances necessary to complete said cluster lights, in accordance with said plans and specifications.

All of said workshall be done strictly in accordance with the plans and specifications contained in the report of the City Engineer of said City; being Document No. 77429 on file in the office of the City Clerk of said City of San Diego.

That the Evening Tribune, a daily newspaper, published and circulated and of general irculation In said City of San Diego, is hereby designated as the newspaper in which said notice inviting sealed proposals for doing the said work, shall be published, in the manner and form, and by the persons required by law.

Passed and adopted by the said Common Council of the said City of San Diego, California, this 2nd day of September, 1914, by the following vote, to-wit:

AYES---COUNCILMEN Benbough, Adams and Fay.

NOES---NONE.

ABSENT-COUNCILMEN Schmidt and Manney.

Herbert R. Fay,

President of the Common Council of the City of San Diego, California.

I HEREBY CERTIFY that the above and foregoing Resolution was passed by the Common Council of the said City of San Diego, at the time and by the vote, above stated.

Allen H. Wright,

City Clerk of the City of San Diego, California, and Ex-Officio Clerk of the Common Council of said City of San Diego.

I HEREBY CERTIFY that the above and foregoing is a full, true and correct copy of Resolution No. 18096 of the resolutions of the City of San Diego, California, as adopted by the Common Council of said City on the 2nd day of September, 1914,

Allen H. Wright,

City Clerk of the City of San Diego, California.

By Jacque Deputy.

RESOLUTION NO. 18097.

WHEREAS, This Common Council, did by resolution No. 18027, adopted on the 24th day of August, 1914, appoint a committee to be known as the FINANCE COMMITTEE", under authority of Section 22, Chapter I, of Article II of the Charter of the City of San Diego, and

WHEREAS, after a thorough investigation of the funds of the various Departments of the City Government, said Finance Committee has made a report, with their recommendations to this Council, said report and recommendations being contained in Document No. 80673, on file in the office of the City Clerk of said City, NOW THEREFORE,

BE IT RESOLVED, By the Common Council of the City of San Diego, California, as follows:-

That the report of the Finance Committee contained in Document No. 80673, on file in the office of the City Clerk of said City, be and it is hereby approved and adopted by this Common Council, and the Heads of Departments of the Municipal Government are hereby referred to said report for further particulars.

I HEREBY CERTIFY that the above and foregoing is a full, true and correct copy of Resolution No. 18097 of the resolutions of the City of San Diego, California, as adopted by the Common Council of said City on the 3rd day of September, 1914.

Allen H. Wright,

City Clerk of the City of San Diego, California.

By Ma Jacques

RESOLUTION NO. 18098.

A RESOLUTION CREATING AN ADVISORY BOARD TO BE KNOWN AS THE CITIZENS ADVISORY
COMMITTEE, DEFINING THEIR POWERS AND DUTIES AND NAMING THE OFFICERS AND
MEMBERS THERE OF.

BE IT RESOLVED. By the Common Council of the City of San Diego, as follows:

Section 1. That there be and is hereby created an advisory board consisting of citizens of the City of San Diego, to be known and constituted the Citizens Advisory Committee.

Section 2. The purpose and object of the Citizens Advisory Committee shall be to advise the present municipal administration on the water questions confronting the City, and in particular to investigate the proposals and offers of the Volcan Land and Water Company and the Cuyamaca Water Company, and such others as may be now or hereafter pending, and to report and recommend to the Common Council the views and conclusions of the Citizens Advisory Committee respecting the same, and to include in such report and recommendation the ideas of said Citizens Advisory Committee with respect to plans, ways and means whereby the City may acquire an additional water supply, or additional water for the use of the City and its inhabitants.

Section 3. This Citizens Advisory Committee is hereby authorized and empowered to obtain necessary headquarters wherein its meetings may be held, to employ a stenographer to perform the clerical and office work of said Committee, and to obtain and arrange for such other accommodations or equipment as shall be necessary to carry on the work of said Committee, and to incur the expense necessary or incidental thereto.

Section 4. The offices of the City Attorney and the Hydraulic Engineer shall at all times be open to and available for this Committee, and the files, reports, opinions and engineering data of the respective offices shall at all times be subject to the examination and use of this Committee, and this Committee is hereby authorized, in their discretion, to call upon the City Attorney and the Hydraulic Engineer for such legal advise and engineering data and opinion as in the opinion of said Committee may be desirable; and in the event that this Committee is unable to secure the desired information or opinions from either of the above mentioned city officials, or if said Committee desire to call upon other attorneys or engineers than those engaged by the City, and now in the employ of the City, then said Committee is hereby empowered and authorized to employ such attorneys and engineers as in their judgment may be necessary or advisable to carry on the work of said Committee, and to incur the expense necessary or incidental thereto.

Section 5. Notice of all meetings of the Citizens Advisory Committee shall be given to and served upon the Mayor of the City of San Diego, the members of the Common Council of said City, the City Attorney and the Hydraulic Engineer of said City, all of whom shall be entitled to attend the meetings of said Citizens Advisory Committee, and participate in the discussions and all other matters coming before said Committee; provided always, however, that no one other than a member of said Citizens Advisory Committee shall be entitled to vote on any question requiring a vote of said Committee, or upon which said Committee is desirous of taking a vote.

Section 6. The Citizens Advisory Committee shall be composed of the following officers and members.

Simon Levi, Chairman

F. J. Belcher, Jr., Secretary

F. R. Burnham

M. F. Heller

Claude Woolman

George Burnham

Carl H. Heilbron

George A. Garrett

John A. Gillons.

and in case of a vacancy in said Committee by resignation or otherwise, the vacancy shall be filled by resolution of the Common Council of the City of San Diego.

Passed and adopted by the said Common Council of the said City of San Diego, California, this 3rd day of September, 1914, by the following vote, to-wit:

AYES --- COUNCILMEN Benbough, Adams and Fay.

NOES---NONE.

ABSENT-COUNCILMEN Schmidt and Manney.

Herbert R. Fay,

President of the Common Council of the City of San Diego, California.

I HEREBY CERTIFY that the above and foregoing Resolution was passed by the Common Council of the said City of San Diego, at the time and by the vote, above stated.

Allen H. Wright.

City Clerk of the City of San Digo, California, and Ex-Officio Clerk of the Common Council of the City of San Diego.

(SEAL)

By W. E. Bartlett Deputy.

I HEREBY CERTIFY that the above and foregoing is a full, true and correct copy of Resolution No. 18098 of the resolutions of the City of San Diego, California, as adopted by the Common Council of said City on the 3rd day of September, 1914.

revocation at any time for cause.

Allen H. Wright,

City Clerk of the City of San Diego, California.

By Macques Dep

RESOLUTION NO. 18099.

BE IT RESOLVED by the Common Council of the City of San Diego, as follows:

That the Auditor be and he is hereby authorized and directed to issue a Wholesale

Liquor License to Irvin M. Pike at the southeast corner of Newport and Abbott Streets, Ocean

Beach, said license to be subject to regulation by the Police Department, and subject to

RESOLUTION NO. 18100.

BE IT RESOLVED by the Common Council of the City of San Diego, as follows:

That the Auditor be and he is hereby authorized and directed to issue a Class "B" Restaurant Liquor License to Paul Leone, at 315-319 H Street, between 3rd and 4th Streets, said license to be issued subject to regulation by the Police Department, and subject to revocation at any time for cause.

RESOLUTION NO. 18101.

BE IT RESOLVED by the Common Council of the City of San Diego, as follows:

That the Auditor be and he is hereby authorized and directed to issue a Wholssale
Liquor License to H. M. Polzien at 1164 Fourth Street, said license to be subject to regulation by the Police Department, and subject to revocation at any time for cause.

RESOLUTION NO. 18102.

BE IT RESOLVED by the Common Council of the City of San Diego, as follows:

That the Auditor be and he is hereby authorized and directed to issue a Class B Restaurant Liquor License to Irvin M. Pike at the southeast corner of Newport and Abbott Streets, Ocean Beach, said license to be subject to regulation by the Police Department, and subject to revocation at any time for cause.

RESOLUTION NO. 18103.

BE IT RESOLVED, By the Common Council of the City of San Diego, as follows:

That the Auditor be and he is hereby authorized and directed to issue the following licenses, subject to regulation by the Police Department, and subject to revocation at any time for cause:-

- C. F. Mecham, auto stand at 214 Broadway, Sight Seeing Car.
- Caroline Belmont, auto stand on 3rd bet. Broadway and E Streets.
- F. S. Hancock auto stand at 220 Broadway or 5th and C Streets.

White Star Motor Co. Sight seeing auto stand on the south side of Broadway between Fourth and Fifth Streets.

- A. W. Stewart, auto stand at 3rd and E Streets
- Lester Laughlin, runner at 5th between Broadway and E Streets.

Dupree's Sight Seeing Co, runner for auto at 3rd and E Streets

Orrin Little, Lunch stand at circus grounds for September 17th, 1914.

- H. Hayshi, Lunch Stand on 5th Street, between H and I Streets.
- S. J. Bazyouros, Lunch Stand at the corner of 3rd and E Streets.
- A Goodfellow, Lunch Stand at southwest cor of 8th & Broadway.
- O. J. Ellsworth, pool hall, Newport and Bacon Streets, two tables changed from three tables.

A. W. Leonard, Moving Picture Theatre, 1247 Fifth Street, to be a transfer of license from Holland & Leonard, capacity under 600 seats.

S. Ginsburg, Junk Dealer, 1101 H Street.

M. Pearl, Junk Collector's License.

Golden West Employment Agency, Employment Agency License at the Golden West Hotel, 4th and G Streets.

C. H. Giddings, express stand at 334 Broadway

George O'Connor, fruit and vegetables.

Louis Zlabovsky, " " "

F. A. Wuersig, " "

Mrs. A. Piquere, free license peddle mexican beans

O. A. Williams, " " water filters

Angelo Tomeroni, " " plaster casts of own make

John Simpson, peanut and popcorn stand at 3rd & E and 5th and E Streets, successor to A. F. Reis.

C. B. Clements, Detective Agency.

RESOLUTION NO. 18104.

WHEREAS, various countries of Europe are engaged in open warfare, destructive alike of wealth and civilication and those virtues that tend to bind countries, as well as individuals into closer relationship, resulting in their mutual good, and

WHEREAS, at a meeting of Citizens of San Diego, held on the 7th day of September, 1914, a resolution was adopted, calling upon the President of the United States of America, as the highest representative of this peace-loving nation, to call upon all other countries, meutral to the present war, to meet with the United States on the 28th day of September, 1914, as a SACRED PEACE DAY FOR THE NATIONS, from which meeting it is believed order will be brought out of the present confusion, resulting in peace for all the world, NCW THEREFORE,

BE IT RESOLVED, By the Common Council of the City of San Diego, that the City of San Diego, California, through this, its Common Council, do, and hereby does approve of the sentiments expressed in the foregoing resolution.

RESOLUTION NO. 18105.

BE IT RESCLVED by the Common Council of the City of San Diego, as follows:

That permission be and it is hereby granted D. W. McLain to hold auction sales at

26 H Street at irregular intervals, subject to regulation by the Police Department.

RESOLUTION NO. 18106.

BE IT RESCLVEDEBY the Common Council of the City of San Diego, as follows:

That the Department of Water be and it is hereby authorized and directed to make the following extensions of mains in said City, to-wit:-

2" main in Whitman Street, from 85 feet E of E line of Trias St. to Lot 29, Freemont Heights Addition, approximately 50 feet.

RESOLUTION NO. 18107.

BE IT RESOLVED by the Common Council of the City of San Diego, as follows:

That permission be and it is hereby granted the Atchison, Topeka and Santa Fe Rail-way Company to connect a eight inch storm drain carrying roof drainage from their new passenger station, to the City's concrete storm drain in B Street, said connection to be made at a point approximately 125 feet west of the west property line of Arctic Street, and to be subject to regulation by this Council.

RESOLUTION NO 18108.

BE IT RESQLVED by the Common Council of the City of San Diego, as follows:

That permission be and it is hereby granted T. D. Salvers to install a gasoline
storage tank at the northwest corner of 16th and M Streets of the City of San Diego, capacity
2 gallons, subject to the approval of the Fire Marshall.

RESOLUTION NO. 18109.

BE IT RESOLVED by the Common Council of the City of San Diego, as follows:

That permission be and it is hereby granted Ingle Manwfacturing Company to install a distillate storage tank for M. George at 311 Wetherby Street, capacity 200 gallons, subject to the approval of the Fire Marshal.

RESOLUTION NO 18110.

BE IT RESOLVED by the Common Council of the City of San Diego, as follows:

That permission be and it is hereby granted E. C. Hinkle to install a crude oil storage tank at 1450 4th Street, capacity 1000 gallons, subject to the approval of the Fire Marshal.

RESOLUTION NO. 18111.

BE IT RESOLVED by the Common Council of the City of San Diego, as follows:

That an extension of one month be and it is hereby granted Trounce & Stoecker in which to complete their contract for the construction of the B Street Storm Conduit across the tide lands to the Municipal Bulkhead.

RESOLUTION NO. 18112.

BE IT RESOLVED by the Common Council of the City of San Diego, as follows:

That the Resignation of George Berghofer as Patrolman in the Pdlice Department of the City of San Diego, California, be and it is hereby accepted, said resignation to date from the 5th day of September, 1914.

RESOLUTION NO. 18113.

DIRECTING NOTICE OF FILING OF REPORT IN THE MATTER OF OPENING AND WIDENING BUSH STREET.

BE IT RESCLVED, By the Common Council of the City of San Diego, as follows:

That the City Clerk of said City shall, and he is, hereby authorized and directed to give notice of the filing of the report of the Commissioners in the matter of opening and widening BUSH STREET, in said City, between the west line of Floral Place and the East line of South Florence Heights, as per Resolution of Intention No. 16768, adopted March 23, 1914, and Resolution No. 17325, adopted May 20, 1914, by publication of notice in the manner and form required by law, for at least ten days, in the Evening Tribune, a daily newspaper printed, published and circulated, and in general circulation in said City, and there designated for that purpose, requiring all persons interested to show cause, if any, on or before a date to be fixed by said Clerk, why said report should not be confirmed before said Common Council, which day so fixed shall not be less than thirty days from the first publication of such notice.

RESOLUTION NO. 18114.

BE IT RESCLVED, By the Common Council of the City of San Diego, as follows:

That the City Engineer be, and he is hereby authorized and instructed to furnish to this Common Council, a plat showing the boundaries of the district to be included in the

assessment for the work and improvements of paving THIRD STREET, City of San Diego, California, between the north line of B Street and the South line of Hawthorne Street, in said City.

BE IT FURTHER RESOLVED, that the said City Engineer be, and he is hereby directed, to furnish to this Common Council, a written description of the district of lands to be benefitted or affected and to be assessed for the costs and expenses of paving and otherwise improving of THIRD STREET, in said City, between the north line of B Street and the south line of Hawthorne Street; and

BE IT FURTHER RESOLVED, that the said City Engineer be, and he is, hereby directed to furnish to this Common Council plans, drawings and typical cross-sections and specifications for the paving and otherwise improving of said Third Street, between the north line of B Street and the south line of Hawthorne Street.

RESOLUTION NO. 18115.

BE IT RESOLVED by the Common Council of the City of San Diego, as follows:

That the compensation to be paid the Election Officers for the Freeholders Election to be held in the City of San Di & on the 15th day of September, 1914, be and it hereby is fixed and established at Four (\$4.00) Dollars per day each.

That the rental to be paid for such polling places as have to be rented be and it hereby is fixed and established at Five (\$5.00) Dollars each.

RESOLUTION NO. 18116.

BE IT RESOLVED by the Common Council of the City of San Diego, as follows:

That the Common Council be and they hereby are authorized to enter into a contract with the Llewellyn Iron Works, a corporation, for the purchase of pipe for the Bonita pipe line.

RESOLUTION NO. 18117.

BE IT RESOLVED by the Common Council of the City of San Diego as follows:

That the Superintendent of the Department of Finance, Ways and Means be and he is hereby authorized to advertise for bids for hauling 30 inch pipe in the City of San Diego and the City of East San Diego, according to specifications on file with the City Clerk, marked Document No. 80740.

RESOLUTION NO. 18118.

BE IT RESOLVED by the Common Council of the City of San Diego as follows:

That the Department of Water be and hereby is authorized to refund to A. C. Hose the sum of \$50.00, said \$50.00 having been paid twice, once by the Sewer Department and once by Mr. Hose, all as per refund order R63.

RESOLUTION NO. 18119.

BE IT RESOLVED by the Common Council of the City of San Diego, as follows:

That the City Assessor be and he is hereby authorized to employ not to exceed three men for the purpose of appraising real estate in the City of San Diego, their compensation to be Five Dollars (\$5.00) per day.

RESOLUTION NO. 18120.

BE IT RESOLVED by the Common Council of the City of San Diego, as follows:

That the Department of Finance, Ways and Means be and it is hereby authorized and directed to pass the claim of Trounce & Stoecker as recommended in Document No. 80751, on

file in the City Clerk's Office, to-wit:

 Original Contract price.
 \$5290.00

 Work 75% complete
 3967.50

 25 per cent deducted
 991.88

 2975.62

 Less previous estimate
 1500.00

HERFBY CERTIFY that the above and foregoing are full, true and correct copies of Resolutions Nos. 18099, 18100, 18101, 18102, 18103, 18104, 18105, 18106, 18107, 18108, 18109, 18110, 18111, 18112, 18113, 18114, 18115, 18116, 18117, 18118, 18119 and 18120 of the resolutions of the City of San Diego, California, as adopted by the Common Council of said City on the 8th day of September, 1914.

Amount due

Allen H. Wright,

City Clerk of the City of San Diego, California.

By Magaels Deputy.

1475.62.

RESOLUTION OF INTENTION NO. 18121.

Douglas: Street

BE IT RESOLVED By the Common Council of the City of San Diego, California, that the public interest and convenience of said City require the closing up of a portion of the street hereinafter mentioned; and

BE IT FURTHER RESOLVED, that it is the intention of said Common Council to order the closing of DOUGLAS STREET, in the City of San Diego, California, from the west line of Ibis Street to the east line of Jackdaw Street.

That it is not deemed necessary that any land be taken therefor.

That the exterior boundaries of the district of lands in said City to be affected by said work and improvement, and to be assessed to pay the damages, costs and expenses thereof, are described as follows, to-wit:

Beginning at a point on the west line of Ibis Street distant 25 feet south from the south line of Douglas Street; thence west on a line paralell to and distant 25 feet south from the south line of Douglas Street to an intersection with the east line of Jackdaw Street; thence north along the east line of Jackdaw Street to a point distant 25 feet north from the north line of Douglas Street; thence east on a line paralell to and distant 25 feet north from the north line of Douglas Street to an intersection with the west line of Ibis Street; thence south along the west line of Ibis Street to the place of beginning.

Excepting therefrom all public streets, roads, alleys, avenues and highways.

That THE EVENING TRIBUNE, a daily newspaper published and circulated, and of general circulation, in the said City of San Diego, be and it is hereby designated as the newspaper in which the Street Superintendent of said City shall cause to be published, in the manner and form required by law, notice of the passage of this Resolution of Intention, and the said Street Superintendent is hereby directed to cause notices of the passage of this resolution to be posted in the manner and form required by law, and to cause a notice similar in substance to be published in said newspaper for a period of ten days in the manner required by law.

Passed and adopted by the said Common Council of the said City of San Diego, California, this 8th day of September, 1914, by the following vote, to=wit?

AYES---C CUNCILMEN Schmidt, Manney, Benbough, Adams and Fay.

NOES---NONE.

ABSENT-NONE.

Herbert R. Fay,

President of the Common Council of the City of San Diego, California.

I HEREBY CERTIFY that the above and foregoing Resolution of Intention was passed by the Common Council of the said City of San Diego, at the time and by the vote above stated.

Allen H. Wright,

City Clerk of the City of San Diego, California, and Ex-Officio Clerk of the Common Council of the said City of San Diego.

(SEAL)

By W. E. Bartlett Deputy.

I HEREBY CERTIFY that the above and foregoing is a full, true and correct copy of Resolution No. 18121 of the resolutions of the City of San Diego, California, as adopted by the Common Council of said City on the 8th day of September, 1914.

Allen H. Wright,

City Clerk of the City of San Diego, California.

By Deputy.

RESOLUTION NO. 18122.

WHEREAS, There has been organized in the City of San Diego, an Association, to be known as the Boys' Busy Life Association, who state their object and purpose to be: "To make the man of tomorrow out of the neglected boy of today

BY

- (a) Providing opportunities for boys who never had a chance. .
- (b) Making dependent boys independent and self supporting
- (c) Finding boys before they become delinquent and fall in criminal ways, and providing a means and opportunity for a life of usefulness.
- (d) Working against the conditions which make a boy a social economic menace and provide him with the essentials with which to become a valuable asset to the community" and

WHEREAS, It appears to this Common Council that an association organized to aid in making clean, manly and capable citizens from neglected homeless and helpless boys is worthy of the commendation and approval of all who are interested in the welfare of the City and its inhabitants, Now Therefore,

BE IT RESCLVED By the Common Council of the City of San Diego, as follows:-

That the City of San Diego, California, through this, its Common Council, do hereby approve and endorse the Boys' Busy Life Association.

I HEREBY CERTIFY that the above and foregoing is a full, true and correct copy of Resolution No. 18122 of the resolutions of the City of San Diego, California, as adopted by the Common Council of said City on the 8th day of September, 1914.

Allen H. Wright,

City Clerk of the City of San Diego, California.

By The City of San Diego, California

By Deputy

RESOLUTION NO. 18122 2.

BE IT RESOLVED by the Common Council of the City of San Diego, as follows:

That the Auditor be and he is hereby authorized and directed to issue the following licenses, subject to regulation by the Police Department, and subject to revocation at any time for cause.

Jee Myers, Junk Collector

Crescent Boat Co., Runner, Atlantic and Broadway.

Farmers Fruit and Produce Company, peddle fruit and vegetables.

- J. R. Adler, auto stand on 6th Street between C Street and Broadway
- B. W. Woods, auto stand on Plaza

and subject to revocation at any time for cause.

to revocation by this Council at any time for cause.

Harry Marcovic, fruit and væetables.

Brown & Brown, Steam Laundry near southeast corner of 29th & N Streets.

RESOLUTION NO. 18123.

BE IT RESOLVED by the Common Council of the City of San Diego, as follows:

That the Auditor be and he is hereby authorized and directed to issue a license to the San Diego Athletic Club to hold sparring exhibitions in the City of San Diego, California, under the provisions of Ordinance No. 5781, subject to regulation by the Police Department,

(Said license to be issued at the rate of \$50.00 a year, as authorized in said Ordinance No. 5781).

RESOLUTION NO. 18124.

BE IT RESOLVED by the Common Council of the City of San Diego, as follows:

That the Auditor be and he is hereby authorized and directed to issue a license to the State Amateur Athletic Association, to hold sparring exhibitions in the City of San Diego, California, under the provisions of Ordinance No. 5781 of the ordinances of said City, (Said license to be at the rate of \$50.00 a year as authorized in said Ordinance)

Said License to be subject to regulation by the Police Department of said City, and subject

RESOLUTION NO. 18125.

BE IT RESOLVED by the Common Council of the City of San Diego, as follows:

That the Auditor be and he is hereby authorized and directed to issue a license to the Savoy Athletic Club, to hold sparring exhibitions in the City of San Diego, California, under the provisions of Ordinance No. 5781, of the ordinances of said City, and subject to regulation by the Police Department of said City, and subject to revocation by this Council at any time for cause.

(Said License to be at the rate of \$50.00 a year, as authorized in said Ordinance No. 5781.)

RESOLUTION NO. 18126.

BE IT RESOLVED by the Common Council of the City of San Diego, as follows:

That the Auditor be and he is hereby authorized and directed to issue a Class B

Restaurant Liquor License to K. Isogaya at 402 I Street said license to be subject to regulation by the Police Department, and subject to revocation at any time for cause.

RESOLUTION NO. 18127.

BE IT RESOLVED by the Common Council of the City of San Diego, as follows:

That the City Auditor of said City be and he is hereby authorized and directed to temporarily suspend the Liquor Licenses and Blanket License now held by the Ocean Bay Beach Company at Wonderland, for a period of four months, to-wit: from the 10th day of September, 1914 to the 10th day of January, 1915.

RESOLUTION NO. 18128.

BE IT RESOLVED by the Common Council of the City of San Diego, as follows:

That permission be and it is hereby granted Mary E. Hume, D. H. Hume, Madeline Zeluff, Margaret R. Cotterell, Mrs. Mary Cook, Grade Grenfell, Annie E. Leonard, J. M. Leonard,

Charles S. Hamilton, Joe M. Medeiros Jr., H. C. Thomsen and Mrs. C. H. Thomsen to place a portable school house in the Roadway of San Elijo Street, between Kellog Street and the United States Military Reservation, said permission to be for a period of one year, subject to revocation by this Council at any time for cause, and subject to regulation by the Street Department.

RESOLUTION NO 18129.

BE IT RESOLVED by the Common Council of the City of San Diego, as follows:

That the Department of Finance, Ways and Means of the City of San Diego, California, be and it is hereby authorized and directed to pass the claim of the North American Dredging Company, as recommended in Document No. 80820, on file in the office of the City Clerk, as follows, to-wit:

ESTIMATE NO. 3.

Location of work done from Sta. 23 Pile Sta. to Sta. 1, Pier Sta.

Estimate of work done from August 4th, 1914 to September 8th, 1914.

Cubic yards of material excavated and placed within area of fill 360,049.5

Total amount of work done to date

\$35644.90

Contract deduction of ten per cent

3564.49

Amount of previous payments

16459.37

Amount Due Contractor, 175,320.3 cu. yds. @ \$0.099

17356.71

Less deduction apportioned to Purchase Dredger Silver Gate

1735.67

Net Amount Due Contractor

15621.04

RESOLUTION: NO. 18130.

BE IT RESOLVED by the Common Council of the City of San Diego, as follows:

That permission be and it is hereby granted the Loyal Order of Moose, San Diego Lodge No. 508, to hold a picnic on the Beach at Ocean Beach of said City; to conduct a dance for members of the Moose Order only in Loring's Pavilian; to sell ice-cream and non-intoxicating liquid refreshments; to conduct and maintain a raffle wheel for the sale of pennants and candy. All of the above to be held on Sunday, September 13th, 1914, at Ocean Beach in this City, subject to regulation by the Police Department.

RESOLUTION NO. 18131.

BE IT RESCLVED by the Common Council of the City of San Diego as follows:

That a majority of the members of the said Common Council be and they are hereby authorized to enter into a contract with Charles E. Huffman, for the construction of a fire station on lot eighteen (18) block sixty (60) Ocean Beach Addition to the City of San Diego, for the sum of Three Thousand Nine Hundred and no/100 Dollars (\$3,900.00).

RESOLUTION NO. 18132.

BE IT RESOLVED by the Common Council of the City of San Diego as follows:

That the sum of three dollars (\$3.00) be and it is hereby authorized to be paid to the Bay City Electrical Co. on wiring permit #11958 on account of work not being done.

I HEREBY CERTIFY that the above and foregoing are full, true and correct copies of Resolutions Nos. 18122, 18123, 18124, 18125, 18126, 18127, 18129, 18129, 18130, 18131 and 18132 of the resolutions of the City of San Diego, California, as adopted by the Common Council of said City on the 10th day of September, 1914.

Allen H. Wright,

City Clerk of the City of San Diego, California.

By Jacques Deputy.

RESOLUTION NO. 18133.

FOR THAT WHEREAS a certain invitation for bids having been published for supplying the City of San Diego with certain pipe fittings for the installation of the Bonita Pipe Line; and

WHEREAS, said bids having been opened and examined by the Common Council of said City; and

WHEREAS, said Common Council having accepted the bid of the Llewellyn Iron Works, a corporation, as the lowest responsible bidder; and

WHEREAS, this Common Council desires to rescind its action in accepting said bid of the Llewellyn Iron Works; and

WHEREAS, it is the opinion of this Common Council that it is for the best interests of the City of San Diego that all bids be rejected; NOW THEREFORE,

BE IT RESCLVED, By the Common Council of the City of San Diego, as follows:

That the action of the Common Council in accepting the bid of the Llewellyn Iron Works, a corporation, for the furnishing to said City of San Diego of certain pipe and fittings, all as contained in that certain proposal of said Llewellyn Iron Works being now on file in the office of the City Clerk, and marked Document No. 80521, be and the same is hereby rescinded, set aside and held for naught, and that all bids and proposals submitted for supplying said City with pipe and fittings be and the same are hereby rejected, and the City Clerk is hereby directed and authorized to return to all bidders certified checks submitted with their bids.

Passed and adopted by the said Common Council of the said City of San Diego, California, this 10th day of September, 1914, by the following vote, to-wit:

AYES---COUNCILMEN Schmidt, Manney, Benbough, Adams and Fay.

NOES---NONE.

ABSENT-NONE.

Herbert R. Fay,

President of the Common Council of the City of San Diego, California.

I HEREBY CERTIFY that the above and foregoing Resolution was passed by the Common Council of the said City of San Diego, at the time and by the vote, above stated.

Allen H. Wright,

City Clerk of the City of San Diego, California, and Ex-Officio Clerk of the Common Council of the City of San Diego.

(STAL)

By W. E. Bartlett Deputy.

I HEREBY CERTIFY that the above and foregoing is a full, true and correct copy of Resolution No. 18133 of the resolutions of the City of San Diego, California, as adopted by the Common Council of said City on the 10th day of September, 1914.

Allen H. Wright,

City Clerk of the City of San Diego, California.

y Aagule Deputs

RESOLUTION OF INTENTION NO. 18134.

CHESTNUT ST. AND AMPUDIA ST.

RESCLVED, that it is the intention of the Common Council of the City of San Diego, Gity-ef-San-Diege, California, to change the grade of the following streets in the city of San Diego, California:

Chestnut Street, in said City, between the southeasterly line of Conde Street and the northwesterly line of Trias Street; and the southeasterly line of Ampudia Street between the southwesterly line of Chestnut Street and a point distant 150 feet southwesterly from the

southwesterly line of Chestnut Street, as follows, to-wit:

Chestnut Street!

At the intersection of Conde Street with Chestnut Street; at the south corner grade elevation to remain at 213.00 feet; at the east corner grade elevation to remain at 213.00 feet.

At the intersection of Arista Street with Chestnut Street; at the west corner change grade elevation from 227.00 feet to 231.00 feet; at the north corner change grade elevation from 227.50 feet to 232.00 feet; at the east corner change grade elevation from 228.50 feet to 233.00 feet; at the south corner change grade elevation from 228.00 feet to 232.00 feet.

At the intersection of Ampudia Street with Chestnut Street; at the west corner change grade elevation from 245.00 feet to 246.00 feet; at the north corner change grade elevation from 246.00 feet to 247.00 feet; at the east corner change grade elevation from 247.00 feet to 248.00 feet; at the south corner change grade elevation from 246.00 feet to 247.00 feet.

At the intersection of Trias Street with Chestnut Street; at the west corner grade elevation to remain at 253.00 feet; at the north corner grade elevation to remain at 254.00 feet.

Ampudia Street.

At the intersection of Ampudia Street with Chestnut Street; at the south corner / change grade elevation from 246.50 feet to 247.00 feet; at a point on the southeasterly line of Ampudia Street distant 150 feet southwesterly from the southwesterly line of Chestnut Street, grade elevation to remain at 235.25 feet.

And the grades of said Chestnut Street and Ampudia Street between the points herein-before mentioned shall have a uniform ascent and descent, and the center line of said street shall have an average elevation of the opposite curb grades.

All of said grade elevations to be above the datum line of levels as fixed by Ordinance No. 3950 of the ordinances of said City.

And said Common Council hereby elects to proceed in making said change of grade under the provisions of the "Change of Grade Act of 1909."

That THE EVENING TRIBUNE, a daily newspaper published and circulated, and of general circulation, in the said City of San Diego, be, and it is hereby designated as the newspaper in which this Resolution of Intention, shall be published for two days, and the notice of the passage thereof shall be published for six days in the manner and by the persons required by law.

That the Clerk of the said City of San Diego be, and he is hereby directed to post this Resolution of Intention conspicuously for two days on or near the chamber door of the said Common Council, and to cause the same to be published by two insertions in said daily newspaper in the manner required by law.

That the Street Superintendent of the City of San Diego shall thereupon cause to be conspicuously posted along the street designated in this Resolution of Intention where said change or modification of grade is proposed to be made, at not more than one hundred feet in distance apart, but not less than three in all, notices of the passage of this Resolution of Intention, in the manner and in the form required by law, and shall also cause a notice similar in substance to be published for six days in said daily newspaper in the manner required by law.

Passed and adopted by the said Common Council of the said City of San Diego, California, this 14th day of September, 1914, by the following vote, to-wit:

AYES --- COUNCILMEN Schmidt, Manney, Benbough, Adams and Fay.

NOES---NONE.

ABSENT-NONE.

President of the Common Council of the City of San Diego, California.

I HEREBY CERTIFY that the above and foregoing Resolution of Intention was passed by the Common Council of the said City of San Diego, at the time and by the vote above stated.

Allen H. Wright,

City Clerk of the City of San Diego, California, and Ex-Officio Clerk of the Common Council of the said City of San Diego.

(SEAL)

43.55

By W. E. Bartlett Deputy.

I HEREBY CERTIFY that the above and foregoing is a full, true and correct copy of Resolution No. 18134 of the resolutions of the City of San Diego, California, as adopted by the Common Council of said City on the 14th day of September, 1914.

Allen H. Wright,

City Clerk of the City of San Diego, California.

By Acques Deputy

RESOLUTION NO. 18135.

BE IT RESOLVED, by the Common Council of the City of San Diego, as follows:

That the City Engineer of the City of San Diego, California, be and he is hereby authorized and directed to furnish to this Common Council a careful estimate of the number of cubic yards of excavation and the number of cubic yards of embankment necessary to bring COPLEY AVENUE in the City of San Diego, California, for the entire width of said street, from property line to property line, from the west line of Oregon Street to the easterly end of COPLEY AVENUE including the entire width and length of all intersections of said COPLEY AVENUE with cross streets, between said points, to its official grade and cross-section, excepting such portion of the said COPLEY AVENUE and the said intersections of streets between said points required by law to be kept in order or repair by any person or company having railroad tracks thereon;

That said estimate shall be made in duplicate, one copy of which shall be kept on file in the office of the said City Engineer and shall, during office hourse, be accessible for inspection by any person who may desire to inspect the same; that the said estimate shall include plans and specifications of any and all culverts and bridges which it may be necessary to construct in doing said work.

And said City Engineer is further directed to furnish this Common Council with a description of the exterior boundaries of the district of lands to be affected and benefited by, and to be assessed to pay the costs and expenses of the aforesaid work or improvement.

RESOLUTION NO. 18136.

BE IT RESCLVED, by the Common Council of the City of San Diego, as follows:

That the City Engineer of the City of San Diego, California, be and he is hereby authorized and directed to furnish to this Common Council a careful estimate of the number of cubic yards of excavation and the number of cubic yards of embankment necessary to bring LINCOLN AVENUE in the City of San Diego, California, for the entire width of said street, from property line to property line, from the east line of Oregon Street to the easterly line of said City including the entire width and length of all intersections of said LINCOLN AVENUE with cross streets, between said points, to its official grade and cross-section, excepting such portion of the said Lincoln Avenue and the said intersections of streets between said points required by law to be kept in order or repair by any person or company having railroad tracks thereon;

That said estimate shall be made in duplicate, one copy of which shall be kept on

file in the office of the said City Engineer and shall, during office hours, be accessible for inspection by any person who may desire to inspect the same; that the said estimate shall include plans and specifications of any and all culverts and bridges which it may be necessary to construct in doing said work.

And said City Engineer is further directed to furnish this Common Council with a description of the exterior boundaries of the district of lands to be affected and benefited by, and to be assessed to pay the costs and expenses of the aforesaid work or improvement.

RESOLUTION NO. 18137.

That the City Engineer of the City of San Diego, California, be and he is hereby authorized and directed to furnish to this Common Council a careful estimate of the number of cubic yards of excavation and the number of cubic yards of embankment necessary to bring VISTA PLACE in the City of San Diego, California, for the entire width of said street, from property line to property line, from the north line of Copley Avenue to the northerly end of Vista Place, including the entire width and length of all intersections of said VISTA PLACE with cross streets, between said points, to its official grade and cross-section, ex-

cepting such portion of the said VISTA PLACE and the said intersections of streets between

said points required by law to be kept in order or repair by any person or company having

railroad tracks thereon;

necessary to construct in doing said work.

BE IT RESOLVED, by the Common Council of the City of San Diego, as follows:

That said estimate shall be made in duplicate, one copy of which shall be kept on file in the office of the said City Engineer and shall, during office hours, be accessible for inspection by any person who may desire to inspect the same; that the said estimate shall include plans and specifications of any and all culverts and bridges which it may be

And said City Engineer is further directed to furnish this Common Council with a description of the exterior boundaries of the district of lands to be affected and benefited by, and to be assessed to pay the costs and expenses of the aforesaid work or improvement.

RESOLUTION NO. 18138.

BE IT RESOLVED by the Common Council of the City of San Diego, as follows:

That the City Engineer of said City be, and he is, hereby authorized and directed to furnish this Common Council with a plat showing the exterior boundaries of the district of lands to be affected and benefitted and to be assessed for the grading and otherwise improving of VISTA PLACE, in said City, from the north line of Copley Avenue to the northerly end of said Vista Place.

RESOLUTION NO. 18139.

BE IT RESOLVED by the Common Council of the City of San Diego, as follows:

That the City Engineer of said City be, and he is, hereby authorized and directed to furnish this Common Council with a plat showing the exterior boundaries of the district to be affected and benefitted, and to be assessed, for the grading and otherwise improving of COPLEY AVENUE, in said City, from the west line of Oregon Street to the easterly end of said Copley Avenue, in said City.

RESOLUTION NO. 18140.

BE IT RESOLVED by the Common Council of the City of San Diego, as follows:

That the City Engineer of said City be, and he is, hereby authorized and directed to furnish this Common Council with a written description of the lands to be affected and benefitted by, and to be assessed for, the costs and expenses of closing of the alley in

Block 19, in La Jolla Park, in said City.

Jolla Park, in said City.

RESOLUTION NO. 18141.

BE IT RESOLVED by the Common Council of the City of San Diego, as follows:

That the City Engineer of said City be, and he is, hereby authorized and directed to furnish this Common Council with a written description of lands to be affected and benefitted by, and to be assessed for, the costs and expenses of closing the alley in block 33, of La

RESOLUTION NO. 18142.

BE IT RESCLVED by the Common Council of the City of San Diego, as follows:

That the City Engineer of said City be, and he is, hereby authorized and directed to furnish to this Common Council a plat showing the exterior boundaries of the district of lands affected and benefitted and to be assessed for the grading and otherwise improving of LINCOLN/AVENUE, in said City, from theeast line of Oregon Street to the easterly boundary line of said City.

RESOLUTION NO. 18143.

BE IT RESOLVED by the Common Council of the City of San Diego, as follows:

That the City Engineer of said City be, and he is, hereby authorized and directed to furnish this Common Council with a written description of the district of lands to be affected and benefitted by, amd to be assessed for, the closing up of KLINE STREET, in said City, between the easterly line of Cuvier Street and the westerly line of Draper Street.

RESOLUTION. NO. 18144.

BE IT RESOLVED by the Common Council of the City of San Diego, as follows:

That the City Engineer be and he is hereby authorized and directed to submit elevations to change the grade at the intersection of Arista and Chestnut Streets, as petitioned for in Document No. 80588, on file in the office of the City Clerk of said City.

RESOLUTION NO. 18145.

BE IT RESOLVED by the Common Council of the City of San Diego, as follows:

That the City Engineer of the City of San Diego, California, be and he is hereby empowered, authorized and directed to incur the necessary expense to put the three story building at the southwest corner of Fourth and Juniper Streets, and owned by John B. DePaul, in a satisfactory condition, as recommended in Document No. 80952, on file in the office of the City Clerk of said City.

RESOLUTION NO. 181 46.

BE IT RESCLVED by the Common Council of the City of San Diego, as follows:

That an extension of two months time be and it is hereby granted Mrs. A. H. Kopplin in which to lay sidewalks and curbs on 30th Street, in front of Lot L. Block 89 of Morse's Addition.

RESOULUTION NO. 18147.

That the Department of Finance, Ways and Means be and it is hereby authorized and directed to advertise for bids for the construction of a concrete pavement on the Torrey Pine Road in Pueblo Lots 1337, 1338 and 1340, in the City of San Diego, California, according to the plans and specifications therefor, as contained in Document No. 80854, filed in the

office of the City Clerk of said City on the 11th day of September, 1914.

RESOLUTION NO. 18148.

BE IT RESOLVED by the Common Council of the City of San Diego, as follows:

That the action of this Council on the 10th day of September, 1914 in accepting the bid of Spreckels Brothers Commercial Company for furnishing 5000 barrels of cement be and it is hereby rescinded, revoked and made void, and that all bids received by this Council on said 10th day of September, 1914 or at all, be and they are hereby each of them rejected, and the Superintendent of the Department of Finance, Ways and Means, be and he is hereby authorized and directed to purchase said 5000 barrels of cement in the open market, and without advertising for bids. Said cement to be according to Specification on file in the City Clerk's Office and contained in Document No. 80424.

RESOLUTION NO. 18149.

BE IT RESOLVED by the Common Council of the City of San Diego, as follows:

That an extension of 90 days time be and it is hereby granted C. L. Hyde Construction Company in which to complete their contract for the grading of Florida Street, between the City Park and Adams Avenue, and the Superintendent of Streets of said City is hereby authorized, empowered and directed to endorse such extension upon the contract for the doing of said work.

RESOLUTION NO. 18150.

BE IT RESOLVED by the Common Council of the City of San Diego, as follows:

That Thomas O'Hallaran be and he is hereby granted an extension of time until the 1st day of November, 1914, in which to lay sidewalks and curbs in front of his property on 30th Street, in said City.

RESOLUTION NO. 18151.

BE IT RESOLVED by the Common Council of the City of San Diego, as follows:

That the Auditor be and he is hereby authorized and directed to issue the following licenses, subject to regulation by the Police Department, and subject to revocation at any time for cause.

- H. W. England, pool hall, three tables, 1534 H Street.
- C. H. Ridale, Take photographs on streets at rate of \$5.00 per month.

Pickwick Taxicab & Auto Rentals, Auto stand 1027 4th Streets.

- J. L. Haisch, fruit and vegetables.
- I. Short, Junk Collector.

RESOLUTION NO. 18152.

BE IT RESOLVED by the Common Council of the City of San Diego, as follows:

That Hon. P. J. Benbough, be, and he is hereby appointed Council Representative on the Board of Examiners as required by Section 1, of Ordinance No. 4731, "An Ordinance Relating to, and Regulating, Plumbing and Prescribing the conditions under which plumbing may be carried on in the City of San Diego".

RESOLUTION NO. 18153.

BE IT RESOLVED by the Common Council of the City of San Diego, as follows:

That the City Engineer is hereby directed to furnish the Common Council with a diagram of the property affected and benefited by the work and improvement on the sewer in Burlingame, in said City of San Diego, asparticularly described in Resolution of Intention

No. 17056 and to be assessed to pay the expenses thereof.

RESOLUTION NO 18154.

BE IT RESOLVED by the Common Council of the City of San Diego, as follows:

That the City Engineer is hereby directed to furnish the Common Council with a diagram of the property affected and benefited by the work and improvement on RICHMOND STREET, in said City of San Diego, between the north line of Cypress Street and the southwest line of Lincoln Avenue, as particularly described in Resolution of Intention No. 15797 and to be assessed to pay the expenses thereof.

RESOLUTION NO. 18155.

BE IT RESOLVED, By the Common Council of the City of San Diego as follows:

That the diagram of the property affected or benefited by the proposed work or improvement to be done on RICHMOND STREET, between the north line of Cypress Street and the southwest line of Lincoln Avenue, in said City of San Diego, as described in Resolution No. 15797, and to be assessed to pay the expenses thereof, which said diagram has been made by the City Engineer of the City of San Diego, California, pursuant to directions from this Common Council, and which said diagram is dated September 14, 1914, be, and the same hereby is approved.

And the Clerk of said city is directed at the same time of this approval, to certify the fact and date thereof, and to immediately deliver said diagram so certified to the Superintendent of Streets of said city.

I HEREBY CERTIFY that the above and foregoing are full, true and correct copies of Resolutions Nos. 18135, 18136, 18137, 18138, 18139, 18140, 18141, 18142, 18143, 18144, 18145, 18146, 18147, 18148, 18149, 18150, 18151, 18152, 18153, 18154 and 18155 of the resolutions of the City of San Diego, California, as adopted by the Common Council of said City on the 14th day of September, 1914.

Allen H. Wright,

City Clerk of the City of San Diego, California.

Deputy.

By Jacques

RESOLUTION NO. 18156.

BE IT RESCLVED by the Common Council of the City of San Diego, as follows:

That the Department of Water be and it is hereby authorized and directed to extend the 2" main in Stockton Street, from 10 feet E of C of Jackdaw Street to the west 55 feet of Lots 23 and 24, of Block 23, Arnold and Choate's Addition, approximately 100 feet.

RESOLUTION NO. 18157.

BE IT RESOLVED by the Common Council of the City of San Diego, as follows:

That Mat Laws, Caretaker of the Comfort Station, be and he is hereby appointed a

Special Police Officer, without compensation.

I HEREBY CERTIFY that the above and foregoing are full, true and correct copies of Resolutions Nos. 18156 and 18157 of the resolutions of the City of San Diego, California, as adopted by the Common Council of said City on the 17th day of September, 1914.

AllenH. Wright,

City Clerk of the City of San Diego, California.

By Ya Jacques Deputy.

RESOLUTION NO. 18158.

ORDER FIXING TIME FOR HEARING PROTESTS

Lewis Street and Stockton Drive.

RESOLVED that Monday, the 28th day of September, 1914, at 10:00 o'clock A. M., in the Council Chamber in the City Hall of the City of San Diego, California, be, and the same is, hereby fixed as the time and place for hearing of the protests of T. A. Flemming, et al, filed with the City Clerk of the said City on the 8th day of September, 1914, and the protests of Mary J. Enneking, et al, filed in the office of the City Clerk of the said City on the 10th day of September, 1914, and the protests of Mrs. L. L. Downing, et al, filed with the City Clerk of the said City on the 12th day of September, 1914, and the protests of Albert W. Esty, et al, filed with the City Clerk of the said City on the 14th day of September 1914, and the protests of George T. Rogers, et al, filed with the City Clerk of the said City on the 14th day of September, 1914, all against the extent of the district and the work in the matter of paving and otherwise improving of Lewis Street, in said City, from the east line of Hawk Street to the northeasterly line of Fort Stockton Drive and of Fort Stockton Drive, from the south line of Lewis Street produced west to the northwesterly line of Trias Street, in said City, as per Resolution of Intention No. 17994, and the City Clerk of said City is directed to notify the protestants of the time and place ofhearing in the manner prescribed by law.

RESOLUTION NO. 18159. ORDER FIXING TIME FOR HEARING PROTESTS.

National Avenue.

RESCLVED That Wednesday the 30th day of September, 1914, at 2:00 o'clock P. M., in the Council Chamber in the City Hall of the City of San Diego, California, be, and the same are, hereby fixed as the time and place for hearing the protests against the change of grade on National Avenue, in said City, between a point ninety feet west from the west line of thirty-third street and the west line of thirty-ninth street, in said City, as per Resolution of Intention No. 17772. The said protests were filed with the City Clerk of said City August 8, 1914, by Thomas B. Squire, et al, and the City Clerk of said City and Clerk of the Common Council is hereby directed to notify the protestants of the time and place of such hearing by causing a notice thereof to be published for two days in the Evening Tribune, a daily newspaper published and in general circulation in said City and hereby designated for the purpose, such publication shall be completed at least five days before such hearing.

RESOLUTION NO. 18160.

That the City Engineer of the City of San Digo, California, be and he is hereby authorized and directed to furnish to this Common Council acareful estimate of the number of cubic yards of excavation and the number of cubic yards of embankment necessary to bring CCLUMBIA STREET in the City of San Diego, California, in conformity with Documents Nos. 79483 and 73244 from the northwesterly line of Olive Street to the Southeasterly line of Redwood Street, including the entire width and length of all intersections of said Columbia Street with cross streets, between said points, to its official grade and cross-section, excepting such portion of the said Columbia Street and the said intersections of streets between said points required by law to be kept in order or repair by any person or company having railroad tracks thereon;

That said estimate shall be made in duplicate, one copy of which shall be kept on file in the office of the said City Engineer and shall, during office hours, be accessible for inspection by any person who may desire to inspect the same; that the said estimate

المعاربة وبالأخار والمنتقل ووماسين وستعارض ومستان ويتواني والمناز والمراكبة والمنازي والمراكز والمناز والمحاورا

shall include plans and specifications of any and all culverts and bridges which it may be necessary to construct in doing said work.

And said City Engineer is further directed to furnish this Common Council with a description of the exterior boundaries of the district of lands to be affected and benefited by, and to be assessed to pay the costs and expenses of the aforesaid work or improvement.

RESOLUTION NO. 18161.

BE IT RES CLVED, By the Common Council of the City of San Diego, as follows:

That the City Engineer be, and he is, hereby authorized and directed to furnish this Common Council with a plat showing the exterior boundaries of the district of lands and lots to be affected and benefitted by, and to be assessed to pay the costs and expenses of, grading COLUMBIA STREET, in said City, from the northwesterly line of Olive Street to the southeasterly line of Redwood Street, as prayed for in Document No. 79489 and Document No. 73244.

That the City Engineer be, and he is, hereby authorized and directed to furnish this Common Council with a written description of the district of lands to be affected and benefitted, and to be assessed to pay, the costs and expenses for the grading and otherwise improving of COLUMBIA STREET, in said City, from the northwesterly line of Olive Street to the southeasterly line of Redwood Street.

That the City Engineer be, and he is, hereby authorized and directed to furnish this Common Council with plans, drawings and typical cross-sections and specifications for the grading and otherwise improving of Columbia Street, between the northwesterly line of Olive Street and the Southeasterly line of Redwood Street, in said City.

RESOLUTION NO. 18162.

BE IT RESOLVED, By the Common Council of the City of San Diego as follows:

That the diagram of the property affected or benefited by the proposed work or improvement to be done on SEWER in Burlingame, in said City of SanDiego, as described in Resolution No. 17056, and to be assessed to pay the expenses thereof, which said diagram has been made by the City Engineer of the City of San Diego, California, pursuant to directions from this Common Council, and which said diagram is dated September 17, 1914, be, and the same hereby is approved.

And the Clerk of said City is directed at the same time of this approval, to certify the fact and date thereof, and to immediately deliver said diagram so certified to the Superintendent of Streets of said city.

I HEREBY CERTIFY that the above and foregoing are full, true and correct copies of Resclutions Nos. 18158, 18159, 18160, 18161 and 18162 of the resolutions of the City of San Diego, California, as adopted by the Common Council of said City on the 17th day of September, 1914.

Allen H. Wright,

City Clerk of the City of San Diego, California.

By Ha Jacques

Deput

RESCLUTION OF INTENTION NO. 18163.

San Diego Water District No. 1.

RESOLVED, that it is the intention of the Common Council of the City of San Diego, California, to order the following improvements to be made within said City, to-wit:

The installation of a ten-inch Class "C" cast iron pipe water main, and its accessories, including eight ten-inch iron valves in the following streets in said City: In VILLA DRIVE, commencing at the water main already installed in Chatsworth Boulevard, in said City, at the

termination of Villa Drive; running thence northwesterly along said Villa Drive to the termination of Voltaire Street, in said Villa Drive; thence westerly along said Voltaire Street to the Center line of West Point Loma Boulevard, in said City; also as a part of said work and improvement, the installation in Voltaire Street, between said points, in connection with said water main, of eight six-inch 2-Way iron hydrants and their accessories, including eight six-inch hydrant Ells and eight six-inch iron valves.

Also, as ampart of said work and improvement, the installation in said Voltaire Street, between said points, of six-inch class "C" cast iron pipe connections, leading from said water main to said hydrants.

Said work of improvement shall be done in all respects according to, and at the points shown by, and with the materials provided for, in the plans and specifications therefor to be hereafter prepared by H. A. Whitney, the Hydraulic Engineer of said City, and furnished to this Common Council, as hereinafter set forth.

That the exterior boundaries of the district of lands in said City of San Diego to be benefitted by said improvement and to be assessed to pay the costs and expenses thereof, and to be known as the assessment district, are hereby specified as follows, to-wit: - Commencing at the intersection of the southwesterly line of Point Loma Villas, in said City, with the westerly line of Chatsworth Boulevard; thence northwesterly along the southwesterly line of said Point Loma Villas to the southwesterly corner of lot 3 of said Point Loma Villas; thence northeasterly along the northwesterly line of said lot 3 to an intersection with the couthwesterly line of Udal Street; thence northwesterly along the southwesterly line of Udal Street to an intersection with the northwesterly line of said Point Loma Villas; thence northeasterly along the northwesterly line of Point Loma Villas to a point, distant 100 feet southwesterly from the southwesterly line of Voltaire Street; thence northwesterly on a line parallel to and distant 100 feet southwesterly from the southwesterly line of Voltaire Street to an intersection with the southeasterly line of Loma Alta No. 1; whence northeasterly along the southeasterly line of Loma Alta No. 1 to a point distant 40 feet southwesterly from the southwesterly line of Voltaire Street; thence northwesterly on a line parallel to and distant 40 feet, southwesterly from the southwesterly line of Voltaire Street to an intersection with the southeasterly line of San Clemente Street; thence westerly to a point on the northwesterly line of San Clemente Street, distant 135 feet southwesterly from the southwesterly line of Voltaire Street; thence northwesterly on a line parallel to and distant 135 feet southwesterly from the southwesterly line of Voltaire Street to an intersection with the southeasterly line of Catalina Boulevard; thence northeasterly to the southeasterly corner of lot 28, block 13, Loma Alta No. 1; thence northwesterly along the southwesterly line of said lot 28 to the southwesterly corner of lot 28; thence northeasterly to the southeasterly corner of lot 1, block 12, Loma Alta No. 1; thence northwesterly along the southwesterly line of said lot 1, to an intersection with the southeasterly line of Mendocino Boulevard; thence northwesterly to the most easterly corner of Block 15, Lona Alta No. 1; thence northwesterly along the southwesterly line of said Block 15, and northwesterly along the southwesterly line of Block 21, Loma Alta No. 1, to an intersection with the southeasterly line of Ocean Beach Park; thence northeasterly along the southeasterly line of Ocean Beach Park to the southeasterly corner of lot 1, block 15, Ocean Beach Park; thence northwesterly along the southwesterly line of said lot 1, to an intersection with the southeasterly line of Froude Street; thence westerly to a point on the northwesterly line of Froude Street; distant 110 feet northeasterly from the northeasterly line of Muir Avenue; thence northwesterly on a line parallel to and distant 110 feet northeasterly from the northeasterly line of Muir Avenue to an intersection with the northwesterly line of Ocean Beach Park; thence northeasterly along said northwesterly line of Ocean Beach Park to a point, dis-

tant 25 feet southwesterly from the southwesterly line of Voltaire Street; thence northwest-

erly along a line parallel to the southwesterly line of Voltaire Street and distant therefrom 25 feet southwesterly to an intersection with the southeasterly line of Bacon Street; thence westerly to a point on the northwesterly line of Bacon Street, distant 107 feet northeasterly from the northeasterly line of Muir Street; thence along a line parallel to the northeasterly line of Muir Street and distant 107 feet therefrom, to a point, distant 250 feet northwesterly from the northwesterly line of Abbott Street; thence northeasterly on a line parallel to and distant 250 feet northwesterly from the northwesterly line of Abbott Street, to a point distant 25 feet southwesterly from the southwesterly line of Voltaire Street; thence northwesterly on a line parallel to and distant 25 feet southwesterly from the southwesterly line of Voltaire Street, to an intersection with the southeasterly line of West Point Loma Boulevard; thence northeasterly along the southeasterly line of West Point Loma Boulevard, and said southeasterly line of West Point Loma Boulevard, and said southeasterly line produced northeasterly to the most northerly corner of lot 4, block 97, of Ocean Bay Beach; thence southeasterly on a line parallel to and distant 100 feet northeasterly from the northeasterly line of Voltaire Street, to an intersection with the northwesterly line of Froude Street; thence southeasterly to the most northerly corner of lot 18, Block 16, Ocean Beach Park, thence along the northeasterly line of said lot 18 to an intersection with the scutheasterly line of Ocean Beach Park; thence southwesterly along the southeasterly line of Ocean Beach Park to an intersection with the northeasterly line of lot 12, block 20, Loma Alta No. 1; thence southeasterly on a line parallel to and distant 40 feet northeasterly from the northeasterly line of Voltaire Street, to an intersection with the northeasterly line of Bolinas Street; thence easterly to a point on the southeasterly line of Bolinas Street, distant 107.5 feet northeasterly from the northeasterly line of Voltaire Street; thence southeasterly along a line parallel to and distant 107.5 feet northeasterly from the northeasterly line of Voltaire Street to an intersection with the westerly line of Mendicino Boulevard; thence in a southeasterlydirection to the northwesterly corner of lot 33, block 12, of Loma Alta No. 1; thence along the northerly line of said lot 33, to the northeasterly corner of said lot 33; thence in a southerly direction to the southwesterly corner of lot 21, block 12, Loma Alta No. 1; thence northeasterly along the southeasterly line of said lot 21 to an intersection with the southwesterly line of Whittier Street; thence southeasterly along the southwesterly line of Whittier Street, to an intersection with the southeasterly line of Catalina Boulevard; thence southwesterly along the southeasterly line of Catalina Boulevard to a point on said line, distant 100 feet northeasterly from the northeasterly line of Voltaire Street; thence southeasterly on a line from the northeasterly line of Voltaire Stre parallel to and distant 100 feet northeasterly to an intersection with the northwesterly line of San Clemente Street; thence in a southeasterly direction to the northwesterly corner of lot 5, block 2, of Loma Alta No. 1; thence along the northeasterly line of said lot 5, to an intersection with the southeasterly line ofoLoma Alta No. 1; thence northeasterly along the southeasterly line of Loma Alta No. 1, to a point distant 100 feet northeasterly from the northeasterly line of Voltaire Street; thence southeasterly on a line parallel to and distant 100 feet northeasterly from the northeasterly line of Voltaire Street, to an intersection with the northwesterly line of Villa Drive; thence easterly across Villa Drive to the most northerly corner of lot 34, Point Loma Villas; thence along the northeasterly line of said lot 34 to its intersection with the southeasterly line of lot 34; thence along the southeasterly line of lots 34, 35, 36, to the most northerly corner of lot 5, Point Loma Villas; thence southeasterly along the northeasterly line of said lot 5, Point Loma Villas, to an intersection with the northwesterly line of Chatsworth Boulevard to the point or place of beginning.

Said Common Council does hereby determine that fifty-eight per cent. cf the entire costs and expenses of said improvements shall be paid out of the Treasury of said City, from

the "Water Development Fund" of said City, and forty-two per cent. of the entire costs and expenses of said improvements shall be assessed upon the said district.

That the proposed improvement is hereby referred to H. A. Whitney, the Hydraulic Engineer of said/city, and said Hydraulic Engineer is hereby directed to make and file, with the Cherk of said Common Council, a report, in writing, presenting the following:

- 1. Plans and specifications for the work required in order to make said improvements:
- 2. An estimate of the cost of said improvement and of the incidental expenses in connection therewith:
- 3. A diagram showing the district above referred to, and also the boundaries and dimensions of the respective subdivisions of the land within said district, each of which subdivisions shall be given a separate number in red ink upon said diagram.
- 4. A proposed assessment of the total amount of the costs and expenses of the proposed improvement upon the several subdivisions of land in said district in proportion to the estimated benefits to be received by such subdivisions, respectively, from said improvement; provided, that whenever any portion or percentage of the cost and expenses of such improvement is ordered to be paid out of the treasury of the municipality, as hereinabove provided, the amount of such portion or percentage shall first be deducted from the total estimated cost and expenses of such improvement, and the assessment upon property, proposed in said report, shall include only the remainder of said estimated costs and expenses. Said assessment shall refer to such subdivisions upon said diagram by the respective red ink numbers thereof, and shall show the names of the owners, if know, otherwise designating them as unknown. No mistake in the name of the owner of any parcel of land shall affect the validity of the assessment thereon.

This proceeding shall be designated as "SAN DIEGO WATER DISTRICT NO. 1"

Passed and adopted by the said Common Council of the said City of San Diego, California, this 21st day of September, 1914, by the following vote, to-wit:

AYES --- COUNCILMEN Schmidt, Manney, Benbough, Adams and Fay

NOES - - NONE.

ABSENT-NONE.

Herbert R. Fay,

President of the Common Council of the City of San Diego, California.

I HEREBY CERTIFY that the above and foregoing Resolution was passed by the Common Council of the said City of San Diego, at the time and by the vote, above stated.

Allen H. Wright,

City Clerk of the City of San Diego, California, and Ex-Officio Clerk of the Common Council of the City of San Diego.

(SEAL)

By W. E. Bartlett Deputy.

I HEREBY CERTIFY that the above and foregoing is a full, true and correct copy of Resolution No. 18163 of the resolutions of the City of San Diego, California, as adopted by the Common Council of said City on the 21st day of September, 1914.

AllenH. Wright,

City Clerk of the City of San Diego, California.

Deputy.

By Total Jacques

RESOLUTION OF INTENTION NO. 18164.

Goldfinch Street, Reynard Way and State Street.

RESOLVED, That it is the Intention of the Common Council of the City of San Diego, California, to order the following street work to be done upon the following streets, in said City, to-wit:

The grading, to the official grade thereof, of GOLDFINCH STREET, in said City, for the entire widthof said street, from property line to property line, from the south line of Sutter Street to the north line of Pennsylvania Avenue, including the roadway of said Goldfinch Street leading into all alleys between said points, according to and as shown upon the plans, drawings and typical cross-sections and specifications therefor, contained in Document No. 80918, on file in the office of the City Clerk, and copies of which are on file in the office of the City Engineer of said City.

And also, as a part of said work, the construction of cement concrete curbing and cement concrete gutters upon said Goldfinch Street on both sides thereof, from the south line of Sutter Street to the north line of Pennsylvan ia Avenue, (excepting such cement concrete curbing and cement concrete gutters on the west side of said Goldfinch Street, from the south line of Sutter Street to a point 68.3 feet south from the said south line of Sutter Street).

Also, as a part of said work, the construction of a twelve-inch concrete pipe, twenty feet in length, along the west gutter line of said Goldfinch Street, commencing at the south end of the pipe already in, running thence southwesterly a distance of twenty feet to the cement concrete gutter on the west side of said Goldfinch Street, hereinbefore described, all according to and as shown upon the plans, drawings and typical cross-sections and specifications therefor contained in said Document No. 80918.

And also, as a part of said work, the grading, to the official grade thereof, of REYNARD WAY, in said City, for the entire width of said Reynard Way, from property line to property line, from the north line of Pennsylvania Avenue to the northeasterly line of State Street, including the entire width and length of all intersections of streets with said Reynard Way, between said points, and also including the roadways of all terminations of streets in said Reynard Way, between said points, and also including the roadway of said Reynard Way leading into all alleys between said points; (excepting all those portions of said Reynard Way particularly described as follows, to-wit: Beginning at a point on the westerly line of said Reynard Way 26,18 feet northwesterly from the southerly line of Torrence, running thence on a curve to the right with a radius of 340 feet, a distance of 205.22 feet to a point; thence southwesterly along the northwesterly line of said Reynard Way a distance of 105.84 feet; thence southeasterly along said westerly line of Reynard Way a distante of 105.84 feet to the point or place of beginning; also, commencing at a point on the southeasterly line of Reynard Way distant 4.38 feet southwesterly from the south line of Thorn Street, running thence northerly on a curve to the left a distance of 68.42 feet to a point on the southeasterly line of said Reynard Way; thence southwesterly along the southeasterly line of Reynard Way and the southeasterly line of Reynard Way produced southwesterly a distance of 34.59 feet; thence southwesterly to the place of beginning; also, commencing at a point on the west line of said Reynard Way distant 18.12 feet north from the south line of Spruce Street, running thence on a curve to the right a distance of 64.05 feet to a point on the northwesterly line of Reynard Way, thence southwesterly along the northwesterly line of said Reynard Way a distance of 32.81 feet, thence south along the westerly line of said Reynard Way and said westerly line produced southerly, a distance of 32.81 feet to the place of beginning; also, commencing at a point on the west line of said Reynard Way distant 14.56 feet north from the south line of Quince Street, running thence southerly on a curve to the left, having a radius of 120 feet, a distance of 42.27 feet to a point on the southwesterly

line of Reynard Way, thence morthwesterly along the southwesterly line of Reynard Way a distance of 21.36 feet, thence north along the north line of said Reynard Way a distance of 21.36 feet to the point of beginning), according to and as shown upon the plans, drawings and typical cross-sections and specifications therefor contained in said Document No. 80918.

And also, as a part of said work, the construction upon both sides of said Reynard Way, from the north line of Pennsylvania Avenue to a point 117.18 feet southwesterly from said north line of Pennsylvania Avenue, of cement concrete curbing and cement concrete gutters, according to and as shown upon the plans, drawings and typical cross-sections and specifications therefor contained in said Document No. 80918.

And also, as a part of said work, the construction of concrete curbing on both sides of said Reynard Way, from a line drawn at right angles across said Reynard Way through a point on the southwesterly line of said Reynard Way distant 528.27 feet northwesterly from the northwesterly corner of the intersection of said Reynard Way with Upas Street, to a line drawn across said Reynard Way at right angles thereto through a point where the north line of Nutmeg Street intersects the northwesterly line of Reynard Way, including the returns in the easterly side of the intersections of said Reynard Way with Upas Street and Eagle Street according to and as shown upon the plans, drawings and typical dross-sections and specifications therefor contained in said Document No. 80918.

And also, as a part of said work, the construction of cement concrete gutters on both sides of said Reynard Way, from a line drawn at right angles across said Reynard Way through a point on the southwesterly line of said Reynard Way distant 528.27 feet north-westerly from the northwesterly corner of the intersection of said Reynard Way with Upas Street, to a line drawn across said Reynard Way at right angles thereto through a point where the north line of Nutmeg Street intersects the northwesterly line of said Reynard Way, (excepting the easterly side of the intersections of said Reynard Way with Upas Street and Eagle Street), according to and as shown upon the plans, drawings and typical cross-sections and specifications therefor contained in said Document No. 80918.

Also, as a part of said work, the construction in the easterly side of the intersection and termination of said Reynard Way with Eagle Street, of one sixty-inch re-inforced cement concrete culvert, together with its accessories and accessory culverts; also the construction at the easterly side of the intersection of said Reynard Way with Upas Street, of one thirty-six inch reinforced cement concrete culvert, together with its accessories; also, the construction at the southeasterly corner of the intersection of said Reynard Way with Upas Street, of one forty-eight inch reinforced cement concrete culvert, leading from said gut ter to the easterly line of Reynard Way produced northerly, together with its accessories and accessory ditch, the said concrete culverts to be constructed according to and as shown upon the plans, drawings and typical cross-sections and specifications therefor contained in said Document No. 80918.

Also, as a part of said work, the construction across said Reynard Way, at a point 117.18 feet southwesterly from the northerly line of Pennsylvania Avenue, of one sixteen-inch single strength cement pipe culvert, 240 feet in length, together with its accessories, the same being designated as Culvert "A" on said plans; also the construction at the easterly curb line of said Reynard Way, directly over said Culvert "A", of one cement concrete catchbasin; and also, the construction of one twelve-inch single-strength cement pipe fourteen feet in length, leading from said catch basin into said culvert "A"; also the construction at the west curb line of said Reynard Way, directly over said Culvert "A", of one cement concrete catch basin; also the construction of one twelve-inch concrete pipe twenty feet in length, leading from the catch basin last above described, into said culvert "A".

Also, as a part of said work, the construction across said Reynard Way of one twelveinch single strength cement pipe culvert ninety-four feet in length, commencing at a point on the easterly curb line of said Reynard Way, seventy feet northeasterly from the southerly corner of the intersection of said Reynard Way with Torrence Street, running thence southwesterly across said Reynard Way, said culvert being designated on said plans as Culvert "B"; also as a part of said work, the construction at a point in the easterly curb line of said Reynard Way seventy feet northerly from the southeasterly corner of the intersection of said Reynard Way with Upas Street, of one cement concrete catch basin, together with its accessories connected with said Culvert "B"; also the construction at a point ten feet northeasterly from the southwesterly line of said Reynard Way, directly over said Culvert "B" of one cement concrete catch basin, together with its accessories connected with said Culvert "B".

Also, as a part of said work the construction of one twelve-inch single strength cement pipe culvert 142 feet in length, crossing said Reynard Way on the northeasterly line thereof at a point 163 feet southwesterly from the southwesterly corner of the intersection of Reynard Way with Torrence Street and on the southwesterly line of said Reynard Way at a point 178 feet northwesterly from the southwesterly corner of the intersection of said Reynard Way with Brooks Avenue, together with its accessories, designated on said plans as Culvert "C"; also, the construction at the northeasterly curb line above said Culvert "C", of one cement concrete catch basin and its accessories; also the construction of one ten-inch single strength cement concrete pipe ten feet in length, leading from the last described catch basin into said culvert "C"; also, the construction at the southwesterly curb line of said Reynard Way, directly over said Culvert "C", of one cement concrete catch basin and its accessories; and also, the construction of one ten-inch single strength cement concrete pipe fourteen feet in length, leading from the last described catch basin to said Culvert "C":

Also, as a part of said work, the construction across said Reynard Way, of one twelveinch single strength cement pipe culvert eighty-four feet in length, commencing at the northeasterly gutter line of said Reynard Way at the southeasterly corner of the intersection
of said Reynard Way with Brooks Avenue, thence crossing said Reynard Way at right angles,
together with its accessories and its access ory ditch thirty-five feet in length, the said
culvert being designated on said plans as Culvert "D"; and, as a part of said work, the construction at the northeasterly curb line of said Reynard Way, immediately over said Culvert
"D", of one cement concrete catch basin, and its accessories; also, the construction, directly over the said Culvert "D", at the southwesterly curb line of said Reynard Way, of one
cement concrete catch basin and its accessories; and also the construction of one ten-inch
single strength cement concrete pipe four feet in length, leading from said last described
catch basin into said Culvert "D".

And also, as a part of said work, the construction across said Reynard Way, of one twelve-inch single strength cement concrete pipe culvert eighty-four feet in length, said culvert commencing on the northeasterly line of the intersection of said Reynard Way with Falcon Street at a point thirty feet northwesterly from said point where the east line of Falcon Street intersects with the northeasterly line of Reynard Way, running thence south-westerly across said Reynard Way, together with its accessories, said culvert being designated on said plans, as Culvert "E"; also the construction directly over said culvert at the northeasterly gutter line of said Reynard Way, of one cement concrete catch basin and its accessories; and also, the construction, directly above said Culvert "E", at the southwesterly curb line of said Reynard Way, of one cement concrete catch basin and its accessories; also the construction of one ten-inch single strength cement pipe two feet in length, leading from the catch basin last above described, into said Culvert "E".

And also, as a part of said work, the construction of one eighteen-inch singlestrength cement concrete pipe culvert 218 feet in length, commencing at the curb line at the southerly corner of the intersection of said Reynard Way with Walnut Street, running thence northwesterly along and across said Reynard Way and Public rights of way, a distance of 218 feet, together with its access cries, said cement concrete pipe culvert being designated upon said plans as Culvert "F".

And also, as a part of said work, the construction across said Reynard Way, of one thirty-inch double-strength cement pipe culvert sixty feet in length, commencing at the curb line at the northwest corner of the intersection and termination of Nutmeg Street with said Reynard Way, running thence across said Reynard Way and at right angles thereto, a distance of sixty feet to the southwesterly curb line of said Reynard Way, together with its accessories; and also, as a part of said work, the construction of one cement concrete catch basin and sand trap at the northwesterly end of said last named cement concrete pipe; also, as a part of said work, the construction of one cement concrete catch basin and s and trap at the southeasterly end of said last named cement concrete pipe.

All of the said cement concrete culverts, cement concrete pipes and all of said catch basins and sand traps to be constructed according to and as shown upon the plans, drawings and typical cross-sections and specifications therefor contained in said Document No. 80918, on file in the office of the City Clerk of said City, and copies of which are on file in the office of the City Engineer of said City.

And also, as a part of said work, the construction of brick additions to twelve brick manholes in said Reynard Way, between the said points to bring said manholes, to the official grade thereof, at the present location of said manholes, and according to and as shown upon said plans, drawings and typical cross-sections and specifications therefor contained in said Document No. 80918.

And also, as a part of said work, the grading, to the official grade thereof, of STATE STREET, in said City, for the entire width of said street, from property line to property line, from the northwesterly line of Reynard Way produced southwesterly, to the northwesterly line of Laurel Street, according to and as shown upon the plans, drawings and typical cross-sections and specifications therefor contained in said Document No. 80918.

And also, as a part of said work, the construction in said State Street, between said points, of additions to two manholes, at their present location, and according to and as shown upon the plans, drawings and typical cross-sections and specifications therefor contained in said Document No. 80918.

And as a part of said work the construction in connection therewith, upon, along and across said Reynard Way and State Street, of one thirty-six-inch cement concrete pipe drain 766 feet in length, commencing at the catch basin last above described, running thence south westerly and southerly along said Reynard Way and along the natural drain and southwesterly across State Street to a connection with the existing pipe drain under Laurel Street, according to and as shown upon the plans, drawings and typical cross-sections and specifications therefor contained in said Document No. 80918.

All of said plans, drawings and typical cross-sections and specifications contained in said Document No. 80918 are hereby approved and adopted as the plans, drawings and typical cross-sections and specifications to be followed in said grading of, and said work upon said Goldfinch Street, Reynard Way and State Street, between said points, and by reference thereto, all of said plans, drawings and typical cross-sections and specifications contained in said Document No. 80918 are incorporated herein and made a part hereof.

The said Common Council hereby determines that serial bonds bearing interest at the rate of seven per cent. per annum shall be issued to represent assessments of twenty-five dollars or over for the cost of said work or improvement. Said serial bonds shall extend over a period of nine years from the second day of January next succeeding their issuance, and an even annual proportion of the principal sum thereof shall be payable by coupon, on

the second day of January, every year after their date, until the whole is paid, and the interest shall be payable semi-annually, by coupon, on the second days of January and July, respectively, of each year, at the rate of seven per cent. per annum on all sums unpaid, until the whole of said principal and interest are paid. Said bonds shall be issued in accordance with the provisions of an Act of the Legislature of the State of California, entitled, "An Act to Provide a System of Street Improvement Bonds to Represent Certain Assessments for the Cost of Street Work and Improvement Within Municipalities, and also for the Payment of such Bonds," approved February 27th, 1893, and of all acts supplementary thereto, or amendatory thereof. And said Common Council hereby determines that said serial bonds shall be issued to represent the expenses of said work or improvement.

That the contemplated work of improvement, hereinbefore mentioned, is in the opinion of said Common Council of more than local and ordinary public benefit, and the expense of said work and improvement is made chargeable upon the district hereinafter described, and said Common Council does hereby declare said district to be the district benefited by said work and improvement, and to be assessed to pay the costs and expenses thereof. Said district is described as follows, to-wit: All that real property in the said City of San Diego, included within the following exterior boundry lines, to-wit:

Beginning at a point in the northwesterly line of Laurel Street distant 100 feet northeasterly from the northeasterly line of State Street; thence northwesterly on a line parallel to and distant 100 feet northeasterly from the northeasterly line of State Street to an intersection with the southeasterly line of Maple Street; thence northeasterly to the southeasterly corner of lot 7, block 86, Middletown; thence northwesterly along the northeasterly line of said lot 7, and the northeasterly line of lots 8 and 9, said block 86 to the northeasterly comer of said lot 9; thence northeasterly along the southeasterly line of lot 3, block 85, Middletown, to the southeasterly corner of said lot 3; thence northwesterly along the northeasterly line of said lot 3 and along the northeasterly line of lots 2 and 1, said block 85, and the northeasterly line of said lot 1, block 85, produced northwesterly a distance of 40 feet; thence at right angles northeasterly to the southeasterly line of Horton Avenue; thence northeasterly to the southerly corner of block 97, Middletown; thence north along the west line of Dove Street to an intersection with the south line of Olive Street; thence northeasterly to an intersection of the east line of Dove Street with the north line of Olive Street; thence east along the north line of Olive Street to a point distant 115 feet east from the east line of Dove Street; thence north on a line parallel to and distant 115 feet east from the east line of Dove Street to an intersection with the south line of Palm Street; thence northeasterly to an intersection of the north line of Palm Street with the west line of Curlew Street; thence north along the west line of Curlew Street to an intersection with the south line of Redwood Street; thence northerly to an intersection of the north line of Redwood Street with the west line of Curlew Street; thence north along The west line of Curlew Street to a point distant 100 feet south from the south line of Spruce Street; thence west on a line parallel to and distant 100 feet south from the south line of Spruce Street to a point distant 115 feet east from the east line of Dove Street; thence north on a line parallel to and distant 115 feet east from the east line of Dove Street to an intersection with the north line of Horton's Addition; thence westerly along the north line of Horton's Addition to the southeast corner of Pueblo lot 1122, thence north along the east line of Pueblo Lot 1122 to an intersection with the south line of Walnut Street; thence west along the south line of Walnut Street to a point distant 100 feet east from the east line of Eagle Street; thence north on a line parallel to and distant 100 feet east from the east line of Eagle Street to an intersection with the south line of Brooks Avenue; thence northwesterly to an intersection of the north line of Brooks Avenue with the west line of Eagle Street; thence north along the west line of Eagle Street to a point dis-The second control of the second control of

tant 150 feet south from the south line of Pennsylvania Avenue; thence west on a line parallel to and distant 150 feet south from the south line of Pennsylvania Avenue to a point distant 252.50 feet east from the east line of Goldfinch Street; thence north on a line parallel to and distant 252.50 feet east from the east line of Goldfinch Street to an intersection with the south line of Bush Street; thence west along the south line of Bush Street to an intersection with the west line of Floral Place; thence south along the west line of Floral Place to an intersection with the north line of Marine View; thence west along the north line of Marine View to the northwest corner of lot 13, block 1, Marine View; thence south along the west line of Marine View to the northwest corner of block 461, Winder's Subdivision; thence west along the north line of said block 461 to an intersection with the east line of Kite Street; thence south along the east line of Kite Street to a point distant 200 feet south from the south line of Walnut Street; thence east on a line parallel to and distant 200 feet south from the south line of Walnut Street to an intersection with the east line of Hawk Street; thence south along the east line of Hawk Street to an intersection with the northeasterly line of Horton Avenue; thence southeasterly to an intersection of the scuthwesterly line of Horton Avenue with the southeasterly line of Redwood Street; thence southwesterly along the southeasterly line of Redwood Street to a point distant 100 feet southwesterly from the southwesterly line of Horton Avenue; thence southeasterly on a line parallel to and distant 100 feet southwesterly from the southwesterly line of Horton Avenue to an intersection with the northwesterly line of Quince Street; thence scuthwesterly to an intersection of the northeasterly line of Union Street with the southeasterly line of Quince Street; thence southeasterly along the northeasterly line of Union Street to an intersection with the northwesterly line of Palm Street; thence southwesterly to a point on the southeasterly line of Palm Street distant 100 feet southwesterly from the southwesterly line of Union Street; thence southeasterly on a line parallel to and distant 100 feet southwesterly from the southwesterly line of Union Street to an intersection with the northwesterly line of Olive Street; thence southwesterly to an intersection of the south easterly line of Olive Street with the northeasterly line of State Street; thence southeasterly along the northeasterly line of State Street to an intersection with the northwesterly line of Nutmeg Street; thence southwesterly to an intersection of the southwesterly line of State Street with the southeasterly line of Nutmeg Street; thence southwesterly along the southeasterly line of Nutmeg Street to a point distant 100 feet southwesterly from the south westerly line of State Street; thence southeasterly on a line parallel to and distant 100 feet southwesterly from the southwesterly line of State Street to an intersection with the thwesterly line of Laurel Street; thence northeasterly along the northwesterly line of Laurel Street to the place of beginning.

A plat of which district, indicating by a boundary line, the extent of the territory included in said assessment district, approved by this Common Council, is on file in the office of the City Engineer of said City; reference to which is hereby made.

Excepting from said district all public streets, roads, alleys, avenues and highways. That the Evening Tribune, a daily newspaper published and circulated, and of general circulation, in the said City of San Diego, be, and it is hereby designated as the newspaper in which this Resolution of Intention shall bepublished by two insertions, and the notice of the passage thereof shall be published by two insertions, in the manner and by the persons required by law.

That the Clerk of the said City of San Diego be, and he is hereby directed to post this Resolution conspicuously for two days on or near the chamber door of the said Common Council, and to cause the same to be published by two insertions in said daily newspaper in the manner required by law.

That the Street Superintendent of the said City of San Diego, shall after the passage

of this Resolution of Intention, cause to be conspicuously posted along all streets and parts of streets and other public places and rights of way where the work and improvement herein-before described is to be done and made, notices of the passage of this Resolution, in the manner and in the form required by law, and shall also cause a notice similar in substance to be published by two insertions in said daily newspaper, in the manner required by law, and thereupon said Superintendent of Streets shall cause to be filed in the office of the City Clerk of said City, affidavits showing the posting and publication of the said notices of street work.

That the City Clerk of said City be, and he is hereby directed, immediately upon the passage of this Resolution of Intention, to mail, with postage the reon prepaid, to each property owner whose property is to be assessed to pay the costs and expenses of said improvement, a postal card containing notice of the passage of this Resolution, designating the location and limits of the improvement provided for herein, and referring to this resolution for particulars, and stating that property belonging to such owner is to be assessed for said improvement, all in the manner, substance and form as presecribed by law; and thereupon said Clerk shall cause to be filed affidavits in proof of such mailing.

Passed and adopted by the said Common Council of the said City of San Diego, California, this 21st day of September, 1914, by the following vote, to-wit:

AYES---COUNCILMEN Schmidt, Manney, Benbough, Adams and Fay.

NOES---NONE.

ABSENT-NONE.

Herbert R. Fay.

President of the Common Council of the City of San Diego, California.

I HEREBY CERTIFY that the above and foregoing Resolution of Intention was passed by the Common Council of the said City of San Diego, at the time and by the vote above stated.

Allen H. Wright,

City Clerk of the City of San Diego, California, and Ex-Officio Clerk of the Common Council of the City of San Diego.

(SEAL)

By W. E. Bartlett Deputy.

I HEREBY CERTIFY that the above and foregoing is a full, true and correct copy of Resolution No. 18164 of the resolutions of the City of San Diego, California, as adopted by the Common Council of said City on the 21st day of September, 1914.

Allen H. Wright,

City Clerk of the City of San Diego, California,

By Macques

Denut

RESOLUTION OF INTENTION NO. 18165.

WALNUT AVENUE.

RESCLVED, that it is the intention of the Common Council of the City of San Diego, California, to order the following street work to be done, to-wit:

The paving, with asphalt pavement laid upon a concrete base, of the roadway of WALNUT AVENUE, in said City, from curb line to curb line, from the east line of Block fifteen, in Cleveland Heights, in said City, produced southerly, to the west line of Fifth Street, including the roadway of the intersections of said Walnut Avenue with all cross streets between said points, and also including the roadway of all terminations of streets in said Walnut Avenue between said points, and also including the roadway of said Walnut Avenue leading into all alleys between said points, (excepting such portion of said Walnut Avenue and said intersections and terminations of streets between said points, required by law to be kept in order and repair by any person or company having railroad tracks thereon; also ex

cepting such portions of the said Walnut Avenue and said intersections and terminations of streets between said points already paved with asphalt pavement laid upon a concrete base at the time of the adoption of this Resolution of Intention), according to the specifications therefor contained in Ordinance No. 5176, of the ordinances of said City, and according to and as shown upon the plans, drawings and typical cross-sections and specifications contained in Document No. 79545, on file in the office of the City Clerk of said City, and copies of which are on file in the office of the City Engineer of said City.

And, also, as a part of said work, the construction of the following concrete burbing on said Walnut Avenue, between said points, to-wit:

23.7 feet of concrete curbing in the return at the northwest corner of the intersection and termination of Albatross Street with the said Walnut Avenue; 16.2 feet of concrete curbing on the north side of Walnut Avenue, between Albatross Street and Front Street; also 23.7 feet of concrete curbing in the return at the southeasterly corner of the intersection of Walnut Avenue with Front Street; Also 24.2 feet of concrete curbing on the south side of said Walnut Avenue between Second Street and Third Street, according to the specifications therefor contained in Ordinance No. 5250 of the Ordinances of said City, and as shown upon the plans, drawings and typical cross-sections contained in said Document No. 79545.

And, also, as a part of said work, the construction of one twenty-four-inch reinforced concrete culvert, at both the north and the south side of the intersection of said Walnut Avenue with First Street, (excepting such parts of said culverts as are required by law to be kept in order or repair by any person or company having railroad tracks thereon), according to and as shown upon the plans, drawings and typical cross-sections and specifications therefor contained in said Document No. 79545.

All of said plans, drawings and typical cross-sections and specifications contained in said Document No. 79545 are hereby approved and adopted as the plans, drawings and typical cross-sections and specifications to be followed in connection with the specifications contained in said Ordinances No. 5176 and No. 5250 in said paving of and said work upon said Walnut Avenue, between the points hereinbefore mentioned, and by reference thereto all of said plans, drawings and typical cross-sections and specifications contained in said Document No. 79545, and said specifications contained in said Ordinances No. 5176 and No. 5250 are incorporated herein and made a part hereof.

The said Common Council hereby determines that serial bonds bearing interest at the rate of seven per cent. per annum shall be issued to represent assessments of twenty-five dollars or over for the cost of said work or improvement. Said serial bonds shall extend over a period of nine years from the second day of January next succeeding their issuance, and an even annual proportion of the principal sum thereof shall be payable by coupon, on the second day of January, every year after their date, until the whole is paid, and the interest shall be payable semi-annually, by coupon, on the second days of January and July, respectively, of each year, at the rate of seven per cent. per annum on all sums unpaid, until the whole of said principal and interest are paid. Said bonds shall be issued in accordance with the provisions of an Act of the Legislature of the State of California, entitled, "An Act to Provide a System of Street Improvement Bonds to Represent Certain Assessments for the Cost of Street Work and Improvement Within Municipalities, and also for the Payment of such Bonds," approved February 27th, 1893, and of all acts supplementary thereto, or amendatory thereof. And said Common Council hereby determines that said serial bonds shall be issued to represent the expenses of said work or improvement.

That the contemplated work of improvement, hereinbefore mentioned, is in the opinion of said Common Council of more than local and ordinary public benefit, and the expense of said work and improvement is made chargeable upon the district hereinafter described, and said Common Council does hereby declare said district to be the district benefited by said

المراجعة والمعاصلة والمراجع المراجعة المراجعة والمعارية والمراجعة والمراجعة والمراجعة والمراجعة والمراجعة والمراجعة

work and improvement, and to be assessed to pay the costs and expenses thereof. Said district is described as follows, to-wit: All that real property in the said City of San Diego, included within the following exterior boundry lines, to-wit:

Beginning at a point on the west line of Fifth Street distant 250 feet north from the north line of Walnut Avenue; thence west on a line parallel to and distant 250 feet north from the north line of Walnut Avenue to an intersection with the west line of block 15, Cleveland Heights; thence south along the west line of said block 15 and said west line produced south and south along thewest line of block 19, Cleveland Heights, to an intersection with the north line of Horton's Addition; thence west along the north line of Horton's Addition to a point distant and 100 feet west from the west line of Brant Street; thence south on a line parallel to and distant 100 ||feet west from the west line of Brant Street to a point distant 150 feet south from the south line of Upas Street; thence west on a line parallel to and distant 150 feet south from the south line of Upas Street to an intersection with the east line of Curlew Street; thence south along the east line of Curlew Street to an intersection with the north line of Thorn Street; thence southwesterly to a point on the west line of Curlew Street distant 340 feet north from the north line of Spruce Street; thence west on a line parallel to and distant 340 feet north from the north line of Spruce Street to a point distant 100 feet west from the west line of Curlew Street; thence south on a line parallel to and distant 100 feet west from the west line of Curlew Street to a point distant 100 feet south from the south line of Spruce Street; thence east on a line parallel to and distant 100 feet south from the south line of Spruce Street to an intersection with the west line of Curlew Street; thence southeasterly to a point on the east line of Curlew Street distant 150 feet south from the south line of Spruce Street; thence east on a line parallel to and distant 150 feet south from the south line of Curlew Street to an intersection with the west line of Brant Street; thence north along the west line of Brant Street to an intersection with the south line of Spruce Street; thence northeasterly to a point on the east line of Brant Street distant 50 feet north from the north line of Spruce Street; thence east on a line parallel to and distant 50 feet north from the north line of Spruce Street to a point distant 110 feet east from the east line of Brant Street; thence north on a line parallel to and distant 110 feet east from the east line of Brant Street to an intersection with the south line of Thorn Street; thence northeasterly to the southeast corner of block 349. Horton's Addition; thence northeasterly to an intersection of the east line of Albatross Street with the westerly line of Arroyo Drive; thence northerly along the westerly line of Arroyo Drive to an intersection with the north line of Horton's Addition; thence east along the north line of Horton's Addition to the southeast corner of lot 2 block 20, Cleveland Heights; thence north along the east line of said lot 2 to a point distant 85 feet south from the south line of Walnut Avenue; thence east on a line parallel to and distant 85 feet south from the south line of Walnut Avenue to an intersection with the west line of First Street; thence easterly to a point on the east line of First Street distant 100 feet north from the north line of Upas Street; thence east on a line parallel to and distant 100 feet north from the north line of Upas Street to an intersection with the west line of Fifth Street; thence north along the west line of Fifth Street to the point or place of beginning.

A plat of which said district, indicating by a boundary line the extent of the territory included in said assessment district, approved by this Common Council, is on file in the office of the City Engineer of said City, reference to which plat is hereby made.

That the Evening Tribune, a daily newspaper published and circulated, and of general circulation in the said City of San Diego, be, and it is hereby designated as the newspaper in which this Resolution of Intention shall be published by two insertions, and the notice of the passage thereof shall be published by two insertions, in the manner and by the persons

والما ويقوب بموسوسة ما كالمام ما تداكم بالمامية بود ود والوالية المامية

required by law.

That the Clerk of the said City of San Diego be, and he is hereby directed to post this Resolution conspicuously for two days on or near the chamber door of the said Common Council, and to cause the same to be published by two insertions in said daily newspaper in the manner required by law.

That the Street Superintendent of the said City of San Diego shall, after the passage of this Resolution of Intention, cause to be conspicuously posted along all streets and parts of streets and other public places and rights of way where the work and improvement herein-before described is to be done and made, notices of the passage of this Resolution, in the manner and in the form required by law, and shall also cause a notice similar in substance to be published by two insertions in said daily newspaper, in the manner required by law, and thereupon said Superintendent of Streets shall cause to be filed in the office of the City Clerk of said City, affidavits showing the posting and publication of the said notices of street work.

That the City Clerk of said City be, and he is hereby directed, immediately upon the passage of this Resolution of Intention, to mail, with postage thereon prepaid, to each property owner whose property is to be assessed to pay the costs and expenses of said improvement, a postal card containing notice of the passage of this Resolution, designating the location and limits of the improvement provided for herein, and referring to this resolution for particulars, and stating that property belonging to such owner is to be assessed for said improvement, all in the manner, substance and form as prescribed by law; and thereupon said Clerk shall cause to be filed affidavits in proof of such mailing.

Passed and adopted by the said Common Council of the said City of San Diego, California, this 21st day of September, 1914, by the following vote, to-wit:

AYES --- COUNCILMEN Schmidt, Manney, Benbough, Adams and Fay.

NOES---NCNE.

ABSENT-NONE.

Herbert R. Fay.

President of the Common Council of the City of San Diego, California.

I HEREBY CERTIFY that the above and foregoing Resolution of Intention was passed by the Common Council of the said City of San Diego, at the time and by the vote above stated.

Allen H. Wright,

City Clerk of the City of San Diego, California, and Ex-Officio Clerk of the Common Council of the City of San Diego.

(SEAL)

By W. E. Bartlett Deputy.

I HEREBY CERTIFY that the above and foregoing is a full, true and correct copy of Resolution No. 18165 of the resolutions of the City of San Diego, California, as adopted by the Common Council of said City on the 21st day of September, 1914.

Allen H. Wright,

City Clerk of the City of San Diego, California.

By Jacques Deputy

RESOLUTION OF INTENTION NO. 18166.

Robinson Avenue and Curlew Street.

RESCLVED, that it is the intention of the Common Council of the City of San Diego, California, to order the following street work to be done upon the following streets, in said City, to-wit:

The grading, to the official grade thereof, of Robinson Avenue, in said City, for the entire width of said street, from property line to property line, from the west line of

Albatross Street to the north line of Curlew Street, in said City, including theentire width and length of all intersections and terminations of streets with said Robinson Avenue, between said points, and also including the roadways of the terminations of all alleys in said Robinson Avenue, between said points, (excepting a strip of land on the south side of said Robinson Avenue, between the west line of Albatross Street and a point distant 245 feet west from the west line of said Albatross Street, and particularly described as follows; to-wit: Commencing at a point where the west line of Albatross Street intersects the south line of said Robinson Avenue, running thence west along the south line of said Robinson Avenue a distance of 245 feet; thence north a distance of 16.5 feet to a point; thence east on a line paralell with and distant 16.5 feet north from the said south line of Robinson Avenue a distance of 245 feet to a point; thence south 16.5 feet to the place of beginning; and also excepting a strip of land on the north side of said Robinson Avenue, between the west line of Albatross Street and a point distant 245 feet west from the said west line of Albatross Street, particularly described as follows; to-wit: Commencing at the point where the west line of Albatross Street is intersected by the north line of said Robinson Avenue, running thence west along the north line of Robinson Avenue a distance of 245 feet to a point; thence south 16.5 feet to a point; thence east on a line paralell with and distant 16.5 feet south from the north line of Robinson Avenue a distance of 245 feet to a point: thence north a distance of 16.5 feet to the place of beginning), all according to and as shown upon the plans, drawings and typical cross-sections and specifications therefor, contained in Document No. 78863, on file in the office of the City Clerk of said City, and copies of which are on file in the office of the City Engineer of said City.

Also, as a part of said work, the grading, to the official grade thereof, of Curlew Street, in said City, for the entire width of said street, from property line to property line, from the southerly line of Robinson Avenue produced west, to the south line of Lot 23 in El Paso Tract produced west, including the entire width and length of the intersections of said Curlew Street with all cross streets between said points, also including the terminations of all streets in said Curlew Street, between said points, and also including the roadways of all alleys terminating in said Curlew Street, between said points, according to and as shown upon the plans, drawings and typical cross-sections and specifications therefor contained in Document No. 78863, on file in the office of the City Clerk of said City, and copies of which are on file in the office of the City Engineer of said City.

And also, as a part of said work, the construction across said Curlew Street, of one eighteen-inch double-strength cement pipe culvert 110 feet in length, together with its accessories; said culvert to commence on the westerly side of said Curlew Street at a point distant 65 feet south from a point on the westerly line of said Curlew Street, where said westerly line is intersected by the south line of Brooks Avenue produced westerly, running thence northeasterly to a point in the termination of Brooks Avenue in said Curlew Street.

And also, as a part of said work, the construction across said Curlew Street at a point 80 feet southerly from the southerly line of Pennsylvania Avenue, of one sixteen-inch double strength cement pipe culvert 118 feet in length, together with its accessories; also, as a part of said work, the construction at a point in the east curb line of said Curlew Street at a point distant 80 feet southerly from the south line of Pennsylvania Avenue, of one concrete catch basin; and also, the construction of one twelve-inch single strength cement pipe, leading from said catch basin into said sixteen-inch pipe culvert last above described, together with its accessories; also, as a part of said work, the construction at a point in the westerly curb line of said Curlew Street distant 80 feet south from the southerly line of Pennsylvania Avenue, of one concrete catch basin, and also the construction of one twelve-inch single strength cement pipe sixteen feet in length, together with its accessories, leading from the catch basin last above described into the said sixteen-inch

12.4

WY Ti

double strength cement pipe culvert above described, all according to and as shown upon the plans, drawings and typical cross-sections and specifications therefor, contained in said Document No. 78863, on file in the office of the City Clerk of said City, and copies of which are on file in the office of the City Engineer of said City.

All of said plans, drawings and typical cross-sections and specifications contained in said Document No. 78863 are hereby approved and adopted as the plans, drawings and typical cross-sections and specifications to be followed in the grading of, and said work upon, said Robinson Avenue and said Curlew Street, between the said points, and by reference thereto all of said plans, drawings and typical cross-sections and specifications contained in said Document No. 78863 are included herein and made a part hereof.

The said Common Council hereby determines that serial bonds bearing interest at the rate of seven per cent. per annum shall be issued to represent assessments of twenty-five dollars or over for the cost of said work or improvement. Said serial bonds shall extend over a period of nine years from the second day of January next succeeding their issuance, and an even annual proportion of the principal sum thereof shall be payable by coupon, on the second day of January, every year after their date, until the whole is paid, and the interest shall be payable semi-annually, by coupon, on the second days of January and July, respectively, of each year, at the rate of seven per cent. per annum on all sums unpaid, until the whole of said principal and interest are paid. Said bonds shall be issued in accordance with the provisions of an Act of the Legislature of the State of California, entitled, "An Act to Provide a System of Street Improvement Bonds to Represent Certain Assessments for the Cost of Street Work and Improvement Within Munic ipalities, and also for the Payment of such Bonds," approved February 27th, 1893, and of all acts supplementary thereto, or amendatory thereof. And said Common Council hereby determines that said serial bonds shall be issued to represent the expenses of said work or improvement.

That the contemplated work of improvement, hereinbefore mentioned, is in the opinion of said Common Council of more than local and ordinary public benefit, and the expense of said work and improvement is made chargeable upon the district hereinafter described, and said Common Council does hereby declare said district to be the district benefited by said work and improvement, and to be assessed to pay the costs and expenses thereof. Said district is described as follows, to-wit: All that real property in the said City of San Diego, included within the following exterior boundry lines, to-wit:

Beginning at the southeast corner of Lot 23, El Paso Tract; thence north along the west line of Idyllwild Street to an intersection with the north line of Lot 41, El Paso Tract; thence west along the north line of said lot 41 to a point distant 121 feet west from the west line of Idyllwild Street; thence north on a line parallel to and distant 121 feet west from the west line of Idyllwild Street and said west line produced north to an intersection with the northwesterly line of Sheldon Avenue; thence northeasterly along the northwesterly line of Sheldon Avenue to an intersection with the south line of Pennsylvania Avenue; thence northeasterly to the southeast corner of block 3, Idyllwild; thence northeasterly to the southwest corner of lot 19, block 7, Cleveland Heights; thence east along the south line of said lot 19 to an intersection with the west line of Albatress Street; thence north along the west line of Albatross Street to a point distant 200 feet north from the north line of Robinson Avenue; thence west on a line paralell to and distant 200 feet north from the north line of Robinson Avenue to an intersection with the west line of block 2, Cleveland Heights; thence southwesterly to the northeast corner of Idyllwild; thence west along the north line of Idyllwild to the northwest corner of Idyllwild; thence south along the west line of Idyllwild and the west line of El Paso Tract to the southwest corner of lot 22, El Paso Tract; thence east along the south line of said lot 22, and said south line produced east and east along the south line of lot 23, El Paso Tract to the point or place

the same of the sa

of beginning, excepting therefrom all public streets, roads, alleys, avenues and highways.

A plat of which said district, indicating by a boundary line, the extent of the territory included in said assessment district, approved by this Common Council, is on file in the office of the City Engineer of said City; reference to which is hereby made.

That the Evening Tribune, a daily newspaper published and circulated, and of general circulation, in the said City of San Diego, be, and it is hereby designated as the newspaper in which this Resolution of Intention shall be published by two insertions, and the notice of the passage thereof shall be published by two insertions, in the manner and by the persons required by law.

That the Clerk of the said City of San Diego be, and he is hereby directed to post this Resolution conspicuously for two days on or near the chamber door of the said Common Council, and to cause the same to be published by two insertions in said daily newspaper in the manner required by law.

That the Street Superintendent of the said City of San Diego shall, after the passage of this Resolution of Intention, cause to be conspicuously posted along all streets and parts of streets and other public places and rights of way where the work and improvement hereinbefore described is to be done and made, notices of the passage of this Resolution, in the manner and in the form required by law, and shall also cause a notice similar in substance to be published by two insertions in said daily newspaper, in the manner required by law, and thereupon said Superintendent of Streets shall cause to be filed in the office of the City Clerk of said City, affidavits showing the posting and publication of the said notices of street work.

That the City Clerk of said City be, and he is hereby directed, immediately upon the passage of this Resolution of Intention, to mail, with postage thereon prepaid, to each property owner whose property is to be assessed to pay the costs and expenses of said improvement, a postal card containing notice of the passage of this Resolution, designating the location and limits of the improvement provided for herein, and referring to this resolution for particulars, and stating that property belonging to such owner is to be assessed for said improvement, all in the manner, substance and form as prescribed by law; and thereupon said Clerk shall cause to be filed affidavits in proof of such mailing.

Passed and adopted by the said Common Council of the said City of San Diego, California, this 21st day of September, 1914, by the following vote, to-wit:

AYES---COUNCILMEN Schmidt, Manney, Benbough, Adams and Fay.

NOES---NONE.

ABSENT-NONE.

Herbert R. Fay,

President of the Common Council of the City of San piego, California.

I HEREBY CERTIFY that the above and foregoing Resolution of Intention was passed by the Common Council of the said City of San Diego, at the time and by the vote above stated.

Allen H. Wright,

City clerk of the City of San Diego, California, and Ex-Officio

Clerk of the Common Council of the City of San Diego.

(SEAL)

By W. E. Bartlett Deputy.

I HEREBY CERTIFY that the above and foregoing is a full, true and correct copy of Resolution No. 18166 of the resolutions of the City of San Diego, California, as adopted by the Common Council of said City on the 21st day of September, 1914,

Allen H. Wright,

City Clerk of the City of San Diego, California.

By Il Jacques

RESOLUTION ORDERING WORK NO. 18167.

Redwood Street.

RESOLVED by the Common Council of the City of San Diego, California, that the public interest and convenience require the work hereinafter described to be done, and therefore the said Common Council hereby orders the following street work to be done, to-wit:

All the street work described in Resolution of Intention No. 17908, adopted by this Common Council on August 3, 1914, and on file in the office of the City Clerk of said City, for the improvement of REDWOOD STREET, in said City, from the west line of Thirty-first Street to a line 100 feet east from the east line of Herman Avenue.

For a description of the work reference is hereby made to said Resolution of Intention No. 17908.

All of said street work to be done according to the specifications therefor contained in Ordinance No. 3510 of the Ordinances of said City, and according to and as shown upon the plans, drawings and typical cross-sections and specifications contained in Document No. 79290, on file in the office of the City Clerk of said City, and copies of which are on file in the office of the City Engineer of said City; and by reference thereto all said specifications contained in said Ordinance No. 3510, and said plans, drawings and typical cross-sections and specifications contained in said Document No. 79290, are incorporated herein and made a part hereof.

The costs and expenses of said work and improvement are to be assessed upon the district which is more particularly described in said Resolution of Intention No. 17908.

The said Common Council determined that serial bonds to extend over a period of nine years from the second day of January next succeeding their issuance, bearing interest at the rate of seven per cent. per annum, shall be issued to represent assessments of twenty-five dollars or over for the costs of said work or improvement.

For further particulars, reference is hereby made to said Resolution of Intention No. 17908.

The EVENING TRIBUNE, a daily newspaper published and circulated and of general circulation in said City of San Diego, is hereby designated as the newspaper in which this Resolution Ordering Work, and the notice of said work inviting sealed proposals for doing the same, shall be published, in the manner and form, and by the persons required by law.

The Clerk of the said City of San Diego is hereby directed to post conspicuously for five days, on or near the chamber door of the said Common Council, in the manner and form required by law, a notice with specifications inviting sealed proposals or bids for doing said work; and said Clerk is hereby directed to publish, for two days in said newspaper in the manner and form required by law, a notice of said work, inviting sealed proposals or bids for doing the said work, and referring to the specifications posted or on file. Said notice shall require either a certified check or bond, as prescribed by law, for an amount not less than ten per cent. of the aggregate of the proposal.

Said Clerk of the said city of San Diego is also directed to publish for two days in said newspaper, in the manner required by law, this resolution ordering work.

Passed and adopted by the Common Council of the said City of San Diego, California, this 21st day of September, 1914, by the following vote, to-wit:

AYES --- C CUNCILMEN Schmidt, Manney, Benbough, Adams and Fay.

NOES---NONE.

ABSENT-NONE.

Herbert R. Fay,

President of the Common Council of the City of San Diego, California.

I HEREBY CERTIFY that the above and foregoing Resolution Ordering Work was passed by

the Common Council of the said City of San Diego, at the time and by the vote, above stated.

Allen H. Wright,

City Clerk of the City of San Diego, California, and Ex-Officio Clerk of the Common Council of the said City of San Diego.

(SEAL)

By W. E. Bartlett Deputy.

I HEREBY CERTIFY that the above and foregoing is a full, true and correct copy of Resolution No. 18167 of the resolutions of the City of San Diego, California, as adopted by the Common Council of said City on the 21st day of September, 1914.

Allen H. Wright,

City Clerk of the City of San Diego, California.

By yagues Depu

RESOLUTION NO. 18168.

APPOINTING TIME AND PLACE FOR HEARING PROTESTS. AND DIRECTING CLERK TO

WHEREAS, the City Engineer of the City of San Diego, California, having made and filed on the 15th day of July, 1914, with the Clerk of the Common Council of said City of San Diego, a report, in writing, as required by Resolution of Intention No. 17686 adopted by said Common Council on the Sixth day of July, 1914, and on file in the office of the City Clerk of said City, and said Clerk having presented the said report to said Common Council for consideration, and said report appearing in all particulars to be in the form and substance required by law, NOW THEREFORE,

BE IT RESOLFED, by the Common Council of the City of San Diego as follows:

That Monday, the 12th day of October, 1914, at eleven o'clock in the forenoon of said day, and the Council Chamber on the fourth floor of the City Hall, situate on the southwest corner of Fifth and G Streets, in said City of San Diego, be, and the same hereby are, appointed as the time and place for hearing protests in relation to the following proposed improvement, to-wit:

The furnishing of electric current for the lighting of Fifth Street, in said City of San Diego, between the south line of A Street and the north line of H Street, together with the maintenance of the posts, wires, conduits and lamps on said Fifth Street, between said points. Such furnishing of electric current, and such maintenance of appliances shall be for the period of ten months and two days from and after August 28th, 1914.

All of said work shall be done strictly in accordance with the plans and specifications contained in the report of the City Engineer of said City, being Document No. 78973, on file in the office of the City Clerk of said City of San Diego.

And said Clerk of said Common Council is hereby directed to cause to be conspicuously posted along all streets and parts of streets and other public places and rights of way owned by said City where any work or improvement described in said Resolution of Intention is to be done or made, notices of the passage of said Resolution of Intention, and of the filing of said report, in the manner and form required by law, and shall also cause a notice similar in substance to be published by two consecutive insertions in The Evening Tribune, a daily newspaper published and circulated in said City of San Diego; said newspaper being hereby designated by said Common Council for that purpose.

And said Clerk is hereby further directed to post and publish the said notice, as above provided, at least ten days before the date set for the hearing of said protests.

Passed and adopted by the said Common Council of the said City of San Diego, California, this 21st day of September, 1914, by the following vote, to-wit:

AYES --- COUNCILMEN Schmidt, Manney, Benbough, Adams and Fay.

NOES---NONE.

ABSENT-NONE.

Herbert R. Fay,

President of the Common Council of the City of San Diego, California.

I hereby certify that the above and foregoing Resolution was passed by the Common Council of the said City of San Diego, at the time and by the vote, above stated.

Allen H. Wright,

City clerk of the City of San Diego, California, and Ex-Officio Clerk of the Common Council of said City of San Diego.

(SEAL)

By W. E. Bartlett Deputy.

I HEREBY CERTIFY that the above and foregoing is a full, true and correct copy of Resolution No. 18168 of the resolutions of the City of San Diego, California, as adopted by the Common Council of said City on the 21st day of September, 1984.

Allen H. Wright,

City Clerk of the City of San Diego, California.

By Ya Jacques Deputy.

RESOLUTION NO. 18169.

DECLARING THE RESULT OF THE SPECIAL ELECTION HELD IN THE CITY OF SAN DIEGO, COUNTY OF SAN DIEGO, STATE OF CALIFORNIA, FOR THE PURPOSE OF ELECTING A BOARD OF FIFTEEN FREEHOLDERS TO PREPARE AND PROPOSE A NEW CHARTER FOR SAID CITY OF SAN DIEGO.

WHEREAS, on the 27th day of July, 1914, this Common Council of the City of San Diego, did adopt and pass, by a unanimous vote of all the members, an ordinance, numbered 5713, entitled, "An Ordinance declaring that the public interest of the City of San Diego, and of the inhabitants thereof, requires the election of a board of fifteen freeholders, who shall have been for at least five years qualified electors of the City of San Diego, State of California, for the purpose of preparing and proposing a new charter for said City of San Diego, State of California; and

WHEREAS, said Common Council, by said ordinance, did declare and determine that the public interest of the City of San Diego, and of the inhabitants thereof, required the election of a board of fifteen freeholders for the purpose of preparing and proposing a new charter for said City of San Diego; and

WHEREAS, in pursuance of said Ordinance and of section 8, of article XI, of the Constitution of the State of California, this said Common Council did, on the third day of August, 1914, adopt and pass, by a unanimous vote of all its members, an ordinance numbered 5726, entitled "An ordinance calling a special election in the City of San Diego, State of California, of the qualified electors of said City of San Diego, for the purpose of electing a board of fifteen freeholders to prepare and propose a new charter for said City of San Diego; fixing the date on which special election shall be held; providing the manner of holding said election; appropriating \$4,000.00 for the expense of holding said election; and providing that this ordinance, when published according to law, shall constitute the notice of such election," and

WHEREAS, said Common Council by said ordinance called and proclaimed a special election of the qualified electors of said City of San Diego, for the purpose of electing a board of fifteen freeholders of the City of San Diego, to prepare and propose a new charter for said City of San Diego, and set Tuesday, September 15th, 1914, as the date of holding said election; and

WHEREAS, inpursuance of said ordinance and of section 8, of Article XI, of the Conof the qualified electors of the City of San Diego, for the purpose of electing stitution of the State of California, a special election a board of fifteen freeholders of the City of San Diego to prepare and propose a new charter for said City of San Diego, was held in said City of San Diego, on Tuesday, the 15th day of September, 1914; and

WHEREAS, the Clerk of said City of San Diego has presented to this Common Council for canvassing, the returns from the several election precincts of the said City, beginning with the first election Precinct and finishing with the ninety-first Election Precinct, from the said Special Election held on the said 15th day of September, 1914; and

WHEREAS, this Common Council has found that said returns were in proper form, signed and sealed, and has made a canvass thereof, according to law,

NOW BE IT RESOLVED, By the Common Council of the City of San Diego, as follows:

That at the Special Election held on the 15th day of September, 1914, in the City of San Diego, the following named persons were elected as a board of freeholders to prepare and propose a new charter for the City of San Diego, to-wit:

FOR MEMBERS OF BOARD OF FREEHOLDERS:

Lucien A. Blochman,

James E. Connell,

Eugene Daney,

Jno. F. Forward,

William L. Frevert,

David F. Garrettson.

Willard B. Hage,

William J. Kirkwood.

Simon Levi,

Joseph W. Sefton, Jr.

Patterson Sprigg.

Don M. Stewart

L. J. Wilde,

Chas. L. Williams,

Claude Woolman.

Passed and adopted by the said Common Council of the said City of San Diego, California, this 21st day of September, 1914, by the following vote, to-wit:

AYES---COUNCILMEN Schmidt, Manney, Benbough and Fay.

ABSENT-COUNCILMAN Adams.

NOES --- NONE.

Herbert R. Fay,

President of the Common Council of the City of San Diego, California.

I HEREBY CERTIFY that the above and foregoing Resolution was passed by the Common Council of the said City of San Diego, at the time and by the vote, above stated.

Allen H. Wright,

City Clerk of the City of San Diego, California, and Ex-Officio Clerk of the Common Council of the City of San Diego.

(SEAL)

By W. E. Bartlett Deputy.

I HEREBY CERTIFY that the above and foregoing is a full, true and correct copy of Resolution No. 18169 of the resolutions of the City of San Diego, California, as adopted by the Common Council of said City on the 21st day of September, 1914.

Allen H. Wright,

City Clerk of the City of San Diego, California.

By Macques Dep

RESOLUTION NO. 18170.

BE IT RESOLVED, By the Common Council of the City of San Diego, as follows:

ruma grafia filipa (j. 1905.). State protein dan

That the Auditor be and he is hereby authorized and directed to issue the following licenses, subject to regulation by the Police Department, and subject to revocation at any time for cause:-

White Star Motor Co. Auto Stand, 4th Between C and D Streets,

F. W. Karstens,

and E Streets,

F. O. Kaiser,

" " 3rd and F Streets,

F. Staner,

6th Street between Broadway and E Street,

A. L. McArthur,

" 3rd and E Streets,

J. L. Blankinship,

6th and F Streets,

Patrick McMahon, Fruit and vegetable license,

R. B. Raymond.

A. Barfoot, Express stand, 524 Broadway,

Frank Seals, " 4th and G Streets,

S. Lewin, Junk Coblector,

Fred Sandford, Teddy Bear Wheel at Ocean Beach one day,

Princess Theatre, Moving Picture License, 724 seats,

M. Nathan, License to conduct a second hand business,

Eagles Hall Association, Free License for Dance Hall,

Mrs. W. H. Bergstresser, "

sell merchandise,

D. York

" auto stand at 242 E Broadway,

Mrs. Nellie Askew,

" Lunch Stand at Circus Grounds 9/17/14.

N. Hunsberger,

" Sum Klass Ball Game 136 E Broadway,

W. J. Dodson,

" Peddle canned goods,

J. Newman, Fruit and vegetables, to be a transfer from D. L. Ansley.

RESOLUTION NO. 18171.

BE IT RESOLVED by the Common Council of the City of San Diego, as follows:

That the Auditor be and he is hereby authorized and directed to issue a Social Club License to the Cooks and Waiters Social Club, at Rooms 13, 14 and 15, 961 Fourth Street, as a change of location from 424 F Street, said license to be subject to regulation by the Police Department, and subject to revocation at any time for cause.

RESOLUTION NG 18172.

BE IT RESOLVED by the Common Council of the City of San Diego, as follows:

That permission be and it is hereby granted Garry H. Freez after 4 o'clock P. M. to place a wagon stand at the southeast corner of Sixth and Broadway for the purpose of selling Walnuts, provided said permission be subject to regulation by the Police Department, and subject to revocation at any time for cause.

RESOLUTION NO. 18173.

BE IT RESOLVED by the Common Council of the City of San Diego, as follows:

That Resolution of Intention No. 17732, of the Resolutions of the City of San Diego, California, for the grading of Myrtle Avenue, from the east line of Park Boulevard to the east line of Indiana Street produced north, and the grading of Indiana Street, from the south line of Myrtle Avenue to the north line of Upas Street, adopted by the Common Council of said City on the 13th day of July, 1914, be and it is hereby repealed.

RESOLUTION NO 18174.

BE IT RESOLVED by the Common Council of the City of San Diego, as follows:

That permission be and it is hereby granted J. M. Wilson to carry a banner advertising dentistry from the 12th day of September to the 26th day of September, 1914, upon H Street, from Fifth Street to the Bay of San Diego, said permission to be subject to regulation by the Police Department and subject to revocation at any time for cause.

RESOLUTION NO. 18175.

BE IT RESOLVED by the Common Council of the City of San Diego, as follows:

That the following promotions be and they are hereby made in the San Diego Fire Department, to-wit:

- B. L. Shankland, Fireman 2nd Class to Fireman 1st Class.
- C. O. Anderson, Probation to Fireman 2nd Class.
- R. T. Haskins, Probation to Fireman 2nd Class.

RESOLUTION NO 18176.

BE IT RESCLVED by the Common Council of the City of San Diego, as follows:

That the Department of Water be and it is hereby authorized and directed to extend the 2" main in Cottonwood Street from 168 feet W of W line of Una Street to Lot 27, Block B. Arlington Addition, approximately 300 feet.

RESOLUTION NO 18177.

BE IT RESOLVED by the Common Council of the City of San Diego, as follows:

That an extension of time until the 1st day of January, 1915 be and it is hereby granted property owners in which to lay sidewalks and curbs on Center Street, in front of the south 100 feet of Block 178 of UniversityHeights, in said City.

RESOLUTION NO. 18178.

BE IT RESCLVED by the Common Council of the City of San Diego, as follows:

That the City Attorney of the City of San Diego, California, be and he hereby is authorized and directed to take the proper steps to appeal the action of Rigdon and others against the Common Council of the City of San Diego, being a petition for certicrari, to review the proceedings of the Common Council in granting a liquor license to one Frank D. Green.

RESOLUTION NO. 18179.

BE IT RESOLVED by the Common Council of the City of San Diego, as follows:

That permission be and it is hereby granted the Grant-Holmes Hotel Operating Company to build an addition on the east wing of the U. S. Grant Hotel, according to plans and specifications now on file in the office of the Building Inspector of the Bureau of Building Inspections, said permission to expire on the 1st day of January, 1916.

RESOLUTION NO. 18180.

BE IT RESOLVED by the Common Council of the City of San Diego, as follows:

That an extension of sixty days time be and it is hereby granted the C. L. Hyde Construction Company in which to complete their contract for the grading and otherwise improving Rosecrans Street, between the south line of Magnetic Avenue and the north line of the United States Military Reservation, said extension of 60 days to date from the 30th day of September, 1914, and

The Street Superintendent of said City is hereby authorized, empowered, and directed

to endorse such extension of time upon the contract for the doing of said work.

RESOLUTION NO. 18181

BE IT RESOLVED by the Common Council of the City of San Diego, as follows:

That a majority of the Common Council be and it is hereby authorized and directed to enter into a contract with the San Diego Glazed Cement Pipe Company to install a concrete

settling reservoir in Mission Valley.

RESOLUTION NO. 18182.

BE IT RESOLVED by the Common Council of the City of San Diego, as follows:

That Miss Frances A. Ekings be and she is hereby granted an extension of time to
the 1st day of November, 1914, in which to lay sidewalks and curbs in front of her property
on 30th Street, in said City, to-wit: Lot 11, Block 14, Hoitts Addition.

RESOLUTION NO 18183.

BE IT RESOLVED, By the Common Council of the City of San Diego, as follows:

That the Volcan Land & Water Company be, and they are hereby requested to extend the option granted the City of San Diego for the purchase of the Volcan Land & Water Company's properties for a period of thirty (30) days, to and including the 22nd day of October, 1914. This extension of time being an additional period of thirty days, and subject to the terms set forth in the communication of May 28, 1914, addressed by the President of the Volcan Land & Water Company to the Mayor and Common Council of the City of San Diego.

RESOLUTION NO. ... 18184.

BE IT RESCLVED, By the Common Council of the City of San Diego, as follows:

That the Volcan Land & Water Company be, and they hereby are requested to submit to the Mayor and City Council of the City of San Diego the contract, agreement and other legal documents all worked out in detail, providing the ways and means by which the Volcan Land & Water Company proposes to transfer its properties to the City of San Diego.

RESOLUTION NO. 18185.

BE IT RESOLVED by the Common Council of the City of San Diego, as follows:

That the Superintendent, Department of Finance, Ways and Means, be and hereby is authorized to advertise for sealed bids to be filed with the Clerk of the City of San Diego and to be opened by the Common Council of said city for the material for a 28 inch diameter steel pipe line from a point on the Otay-San Diego Pipe Line at Bonita to a point within the city limits of the City of San Diego in accordance with specifications therefor on file with the City Clerk under Document No. 81256.

RESOLUTION NO. 18186.

BE IT RESOLVED by the Common Council of the City of San Diego, as follows:

That the sum of two dollars (\$2.00) be and it is hereby authorized to be paid to the San Diego Electrical Co. on wiring permit #12376 on account of location being outside the City Limits.

RESOLUTION NO. 18187.

BE IT RESOLVED by the Common Council of the City of San Diego, as follows:

That the sum of two dollars (\$2.00) be and it is hereby authorized to be paid to Clark Myers on wiring permit #12095 being a duplicate of #12040.

RESOLUTION NO 18188.

EE IT RESOLVED by the Common Council of the City of San Diego as follows:

That the sum of three dollars (\$3.00) be and it is hereby authorized to be paid to
the Bay City Electrical Co. on Wiring Permit #11958 account of work not being done.

RESOLUTION NO 18189.

BE IT RESOLVED by the Common Council of the City of San Diego, as follows:

That the sum of two dollars (2.00) be and it is hereby authorized to be paid to the Howell Electrical Co. on account of wiring permit #12356 being a duplicate of #12318.

I HEREBY CERTIFY that the above and foregoing are full, true and correct copies of Resolutions Nos. 18170, 18171, 18172, 18173, 18174, 18175, 18176, 18177, 18178, 18179, 18180, 18181, 18182, 18183, 18184, 18185, 18186, 18187, 18188 and 18189 of the resolutions of the City of San Diego, California, as adopted by the Common Council of said City on the 21st day of September, 1914.

Allen H. Wright,

City CFerk of the City of San Diego, California.

By Calques Deputy.

RESOLUTION NO. 18190.

BE IT RESOLVED by the Common Council of the City of San Diego, as follows:

That the City Engineer is hereby directed to furnish the Common Council with a diagram of the property affected and benefited by the work and improvement on REDWOOD STREET, from the east line of 28th Street to the east line of Dale Street, as particularly described in Resolution of Intention No. 16840 and to be assessed to pay the expenses thereof.

RESOLUTION NO. 18191.

BE IT RESOLVED by the Common Council of the City of San Diego, as follows:

That the City Engineer is hereby directed to furnish the Common Council with a diagram of the property affected and benefited by the work and improvement on REDWOOD STREET, in said City, between the east line of 30th Street and the west line of 31st Street, as particularly described in Resolution of Intention No. 16847 and to be assessed to pay the expenses thereof.

RESOLUTION NO. 18192.

BE IT RESCLVED by the Common Council of the City of San Diego, as follows:

That the City Engineer is hereby directed to furnish the Common Council with a diagram of the property affected and benefited by the work and improvement on WILLOW STREET, in Roseville, in said City, from the southeasterly line of Macauley Street to the northeasterly line of Canon Street, as particularly described in Resolution of Intention No. 14498 and to be assessed to pay the expenses thereof.

RESOLUTION NO. 18193.

BE IT RESCLVED by the Common Council of the City of San Diego, as follows:

That the City Engineer is hereby directed to furnish the Common Council with a diagram of the property affected and benefited by the work and improvement on GOETHEISTREET, from the northwesterly line of Rosecrans Street to the northwesterly line of Pueblo Lot 198, in said City, as particularly described in Resolution of Intention No. 15791 and to be assessed to pay the expenses thereof.

RESOLUTION NO. 1819v4.

BE IT RESOLVED by the Common Council of the City of San Diego, as follows:

That the City Engineer is hereby directed to furnish the Common Council with a diagram of the property affected and benefited by the work and improvement on FIFTH STREET, from the south line of A Street to the north line of L Street as particularly described in Resolution of Intention No. 17213 and to be assessed to pay the expenses thereof.

RESOLUTION NO. 18195.

BE IT RESOLVED by the Common Council of the City of San Diego, as follows:

That the Engineer of said City be, and he is, hereby authorized and directed to make a survey of the lands of MOUNTAIN VIEW PARK, in said City, and locate and designate the respective lines and corners by appropriate stakes and monuments, and that said Engineer be, and he is, hereby authorized and directed to survey and locate, and designate by proper monuments, the portion of said Mountain View Park set aside and permitted to be used as a public playground.

REECS OLUTION NO. 18196.

BE IT RESOLVED, By the Common Council of the City of San Diego, as follows:

That the City Engineer of said City be, and he is, hereby authorized and directed to furnish this Common Council with a written description of the exterior boundaries of the district of lands to be affected and benefitted, and to be assessed to pay the costs and expenses of, closing the following streets in East Lynhurst, in the City of San Diego, California, to-wit:

MCKINLEY STREET, from the north line of Redwood Street to the south line of Upas Street.

THORN STREET, from the east line of Lincoln Avenue to the west line of Boundary Street.

FRANKLIN AVENUE, from a point 398.32 feet north of the southwest corner of Block D, of said East Lynhurst Addition, to the south line of Upas Street, as set forth in Document No. 80213, on file in the office of the City Clerk of said City.

RESOLUTION NO. 18197.

BE IT RESCLVED. By the Common Council of the City of San Diego as follows:

That the diagram of the property affected or benefited by the proposed work or improvement to be done on REDWOOD STREET, between the east line of 30th Street and the west line of 31st Street in said City of San Diego, as described in Resolution No. 16847 and to be assessed to pay the expenses thereof, which said diagram has been made by the City Engineer of the City of San Diego, California, pursuant to directions from this Common Council, and which said diagram is dated September 23rd, 1914, be, and the same hereby is approved.

And the Clerk of said city is directed at the same time of this approval, to certify the fact and date thereof, and to immediately deliver said diagram so certified to the Superintendent of Streets of said city.

RESOLUTION NO. 18198.

ORDER FIXING TIME FOR HEARING PROTESTS, WELLBORN-TORRENCE STREETS.

BE IT RESCLVED, By the Common Council of the City of San Diego, as follows:

That Wednesday, the 30th day of September, 1914, at 3:00 o'clock P. M. of said day, in the Council Chamber in the City Hall of the City of San Diego, California, be, and the same are, hereby fixed as the time and place for the hearing of the protest of Robert J.

Monair, filed with the City Clerk of said City, August 17, 1914, and the protest of A. I.

Denlinger, et al, filed with the City Clerk of said City, August 24, 1914, all against the grading and otherwise improving of Wellborn Street, in said City, from a point 70 feet southwesterly from the southwesterly line of Torrence Street to the easterly line of Middletown Addition to said City; Torrance Street from the easterly line of Middletown Addition to said City, to a point 250 feet northwesterly of the line to the northwesterly line of Wellborn Street, as per Resolution of Intention No. 17910, and the City Clerk of said City is hereby authorized and directed to notify the protestants of the time and place of said hearing in the manner required by law.

RESOLUTION NO 18199.

BE IT RESOLVED by the Common Council of the City of San Diego, as follows:

The San Diego Consolidated Gas & Electric Company be, and is hereby authorized and directed to move that certain electric arc light now located at Atlantic and C Streets, and place the same at the south end of bridge on 6th Street at the intersection of Brookes Ave.

RESOLUTION NO. 18200.

BE IT RESOLVED by the Common Council of the City of San Diego, as follows:

That the commission as special Patrolman held by John Hudson, be and it is hereby revoked, and

That J. G. Crow, be and he hereby is appointed Special Patrolman for the City of San Diego, without compensation.

RESOLUTION NO 18201.

BE IT RESOLVED by the Common Council of the City of San Diego, as follows:

That the Auditor be and he is hereby authorized and directed to issue the following licenses, subject to regulation by the Police Department and subject to revocation at any time for cause:

G. Pirri, peddle dry goods,

Kay J. Mackey, peddle fruit and vegetables,

Joseph Albert, " "

F. S. Scholl, express stand at 1526 India Street,

Harry Hazard, " " C Street between 3rd and 4th Streets,

Mrs. F. M. Hulme, Clairvoyant and medium license, Express Block,

- C. C. Patton, pool hall 1813 Adams Avenue, 4 tables,
- J. D. Baltas, peanut and popcorn stand S/W cor 5th and H Streets.

Hotel Green, Runner's License,

C. E. Whitmore, free license soliciting for boats, etc.

RESOLUTION NO. 18202.

BE IT RESOLVED by the Common Council of the City of San Diego, as follows:

That Resolution of Intention No. 17856 of the resolutions of the City of San Diego, California, for the paving of Madison Avenue, between Park Boulevard and Golden Gate Drive, be and it is hereby repealed.

RESOLUTION NO 18203.

BE IT RESOLVED by the Common Council of the City of San Diego, as follows: >

That a majority of the members of the Common Council be and it is hereby authorized and empowered to enter into a contract with the Advance Construction Company for the hauling of miscellaneous material.

RESOLUTION NO. 18204.

BE IT RESOLVED by the Common Council of the City of San Diego, as follows:

That a majority of the members of the Common Council of said City be and it is hereby authorized and empowered to enter into a contract with the Advance Construction Company for the hauling of cement.

RESOLUTION NO. 18205.

BE IT RESCLVED by the Common Council of the City of San Diego, as follows:

That a majority of the members of the Common Council be and it is hereby authorized and directed to enter into a contract with the Pioneer Truck Company for the hauling of 2000 tens of cement.

I HEREBY CERTIFY that the above and foregoing are full, trueand correct copies of Resolutions Nos. 18190, 18191,18192, 18193, 18194, 18195, 18196, 18197, 18198, 18199, 18200, 18201, 18202, 18203, 18204 and 18205 of the resolutions of the City of San Diego, California as adopted by the Common Council of said City on the 23rd day of September, 1914.

Allen H. Wright,

City Clerk of the City of San Diego, California.

By Jacques Deputy.

RESOLUTION NO. 18206.

FIXING TIME FOR HEARING APPEAL.

RESOLVED, That Monday, October 5, 1914, at 11:00 A. M., in the Council Chamber in the City Hall of the City of San Diego, California, be, and the same is, hereby fixed as the time and place for hearing the appeal of Jane Findley from the Superintendent of Streets assessment in the matter of grading and otherwise improving PENNSYLVANIA AVENUE, in said City, between Richmond Street and Vermont Street, under Resolution of Intention No. 16344, The Clerk of the said City of San Diego is hereby directed to give notice of the time and place of hearing of said appeal, also the acts complained of; said notice to be published in the Evening Tribune for a period of five (5) days.

Passed and adopted by the said Common Council of the said City of San Diego, California, this 23rd day of September, 1914, by the following vote, to-wit:

AYES---COUNCILMEN Schmidt, Benbough, Adams and Fay.

NOES---NONE.

ABSENT-COUNCILMAN Manney.

Herbert R. Fay,

President of the Common Council of the City of San Diego, California.

I HEREBY CERTIFY that the above and foregoing Resolution was passed by the Common Council of the said City of San Diego, at the time and by the vote, above stated.

Allen H. Wright,

City Clerk of the City of San Diego, California, and Ex-Officio Clerk of the Common Council of the City of San Diego.

(SEAL)

By W. E. Bartlett Deputy.

I HEREBY CERTIFY that the above and foregoing is a full, true and correct copy of Resolution No. 18206 of the resolutions of the City of San Diego, California, as adopted by the Common Council of said City on the 23rd day of September, 1914.

Allen H. Wright,

City Clerk of the City of San Diego, California.

y Jacques Deputy.

RESOLUTION NO. 18207.

GRANTING PERMISSION TO PROPERTY OWNERS TO GRADE PLUM STREET FROM THE NORTH LINE OF FENELON STREET TO THE SOUTH LINE OF GOETHE STREET, AT PRIVATE CONTRACT.

BE IT RESOLVED, By the Common Council of the City of San Diego, as follows:

That in pursuance of a petition therefor, as contained in Document No. 80002, on file in the office of the City Clerk of said City, GEO. F. MAHLER and WM. S. ROSIE be, and they are, hereby granted permission to grade, to the official grade thereof, PLUM STREET, for the entire width of said street, from property line to property line, from the north line of Fenelon Street to the south line of Goethe Street, at private contract, according to the specifications therefor contained in Ordinance No. 3510 of the Ordinances of said City.

Provided, that as a part of said work, said property owners shall construct and install sufficient and proper fences, guards and barriers to safeguard said street, and shall also construct all necessary conduits, drains, pipes, catch-basins and gutters for the proper drainage of said street, between said points.

In case any electric poles or apparatus, or any public service pipes or conduits are encountered in the course of such private improvement, the person making such improvement shall serve notice upon the person, company or corporation owning or controlling such public utilities, to lower, remove or protect the same before such private improvement shall be made.

That all of said work shall be done under the direction and to the satisfaction of the Superintendent of Streets of said City, and all surplus dirt shall be deposited at the places designated by said Superintendent of Streets.

That said work shall be commenced on or before the 1st day of October, 1914, and shall be fully completed on or before the 1st day of December, 1914.

Passed and adopted by the said Common Council of the said City of San Diego, California, this 23rd day of September, 1914, by the following vote, to-wit:

AYES---COUNCILMEN Schmidt, Benbough, Adams and Fay.

NOES---NONE.

ABSENT-COUNCIRMAN Manney.

Herbert R. Fay,

President of the Common Council of the City of San Diego, California.

I HEREBY CERTIFY that the above and foregoing Resolution was passed by the Common Council of the said City of San Diego, at the time and by the vote above stated.

Allen H. Wright,

City Clerk of the City of San Diego, California, and Ex-Officio Clerk of the Common Council of said City.

(SEAL)

By W. E. Bartlett Deputy.

I HEREBY CERTIFY that the above and foregoing is a full, true and correct copy of Resolution No. 18207 of the resolutions of the City of San Diego, California, asadopted by the Common Council of said City on the 23rd day of September, 1914.

Allen H. Wright,

City Clerk of the City of San Diego, California.

By Thaques Deputy.

RESOLUTION NO. 18208.

GRANTING PERMISSION TO PROPERTY OWNERS TO GRADE WEST ONE-HALF OF TRIAS

STREET, FROM THE SOUTH LINE OF CHESTNUT STREET TO A POINT 150 FEET

SOUTH FROM THE SOUTH LINE OF CHESTNUT STREET, AT PRIVATE CONTRACT.

BE IT RESOLVED, By the Common Council of the City of San Diego, as follows:

That in pursuance of a petition therefor, as contained in Document No. 80582, on file in the office of the City Clerk of said City, The HILLCREST COMPANY, Agent for ANNA C. SUTKAMP, be and they are, hereby granted permission to grade, to the official grade thereof, the west one-half of TRIAS STREET, in said City, from the south line of Chestnut Street to a point 150 feet south from the south line of Chestnut Street, at private contract, according to the specifications therefor contained in Ordinance No. 3510 of the Ordinances of said City of San Diego.

Provided, that as a part of said work, said property owner shall construct and install sufficient and proper fences, guards and barriers to safeguard said street, and shall also construct all necessary conduits, drains, pipes, catch-basins and gutters for the proper drainage of said street, between said points.

In case any electric poles or apparatus, or any public service pipes or conduits are encountered in the course of such private improvement, the person making such improvement shall serve notice upon the person, company or corporation owning or controlling such public utilities, to lower, remove or protect the same before such private improvement shall be made.

That all of said work shall be done under the direction and to the satisfaction of the Superintendent of Streets of said City, and all surplus dirt shall be deposited at the places designated by said Superintendent of Streets.

That said work shall be commenced on or before the 1st day of October, 1914, and shall be fully completed on or before the 1st day of November, 1914,

Passed and adopted by the said Common Council of the said City of San Diego, California, this 23rd day of September, 1914, by the following vote, to-wit:

AYES---COUNCILMEN Schmidt, Benbough, Adams and Fay.

NOES---NONE,

ABSENT-COUNCILMAN Manney.

Herbert R. Fay,

President of the Common Council of the City of San Diego, California.

I HEREBY CERTIFY that the above and foregoing Resolution was passed by the Common Council of the said City of San Diego, at the time and by the vote above stated.

Allen H. Wright,

City Clerk of the City of San Diego, California, and Ex-Officio Clerk of the Common Council of said City.

(SEAL)

By W. E. Bartlett Deputy

I HEREBY CERTIFY that the above and foregoing is a full, true and correct copy of Resolution No. 18208 of the resolutions of the City of San Diego, California, as adopted by the Common Council of said City on the 23rd day of September, 1914.

Allen H. Wright,

City Clark of the City of San Diego, California.

By Maguel Deputy

RESOLUTION N. C. 18209.

GRANTING PERMISSION TO PROPERTY OWNERS TO GRADE ALLEY IN BLOCK B.

WALLACE HEIGHTS ADDITION, TO PROVISIONAL GRADE, AT PRIVATE CONTRACT.

BE IT RESOLVED, By the Common Council of the City of San Diego, as follows:

That in pursuance of a petition therefor, as contained in Document No. 80472, on file in the office of the City Clerk of said City, J. A. HEILMAN be, and he is, hereby granted permission to grade, to a provisional grade, the alley in Block B, Wallace Heights Addition, at private contract.

Provided, that as a part of said work, said property owner shall construct and install sufficient and proper fences, guards and barriers to safeguard said street, and shall also construct all necessary conduits, drains, pipes, catch-basins and gutters for the proper drainage of said street, between said points.

In case any electric poles or apparatus, or any public service pipes or conduits are encountered in the course of such private improvement, the person making such improvement shall serve notice upon the person, company or corporation owning or controlling such public utilities, to lower, remove or protect the same before such private improvement shall be made.

That all of said work shall be done under the direction and to the satisfaction of the Superintendent of Streets of said City, and all surplus dirt shall be deposited at the places designated by said Superintendent of Streets.

That said work shall be commenced on or before the 1st day of October, 1914, and shall be fully completed on or before the 1st day of November, 1914.

Passed and adopted by the said Common Council of the said City of San Diego, California, this 23rd day of September, 1914, by the following vote, to-wit:

AYES-9-COUNCILMEN Schmidt, Benbough, Adams and Fay.

NOES---NONE.

ABSENT-COUNCILMAN Manney.

Herbert R. Fay,

President of the Common Council of the City of San Diego, California.

I HEREBY CERTIFY that the above and foregoing Resolution was passed by the Common Council of the said City of San Diego, at the time and by the vote above stated.

Allen H. Wright,

City Clerk of the City of San Diego, California, and Ex-Officio
Clerk of the Common Council of said City.

(SEAL)

By W. E. Bartlett Deputy.

I HEREBY CERTIFY that the above and foregoing is a full, true and correct copy of Resolution No. 18209 of the resolutions of the City of San Diego, California, as adopted by the Common Council of said City on the 23rd day of September, 1914.

Allen H. Wright,

City Clerk of the City of San Diego, California.

By Macques Deputy.

RESOLUTION NQ 18210.

GRANTING PERMISSION TO PROPERTY OWNERS TO GRADE EAST HALF OF DALE STREET FROM THE NORTH LINE OF REDWOOD STREET TO THE SOUTH LINE OF THORN STREET.

AT PRIVATE CONTRACT.

BE IT RESOLVED, By the Common council of the City of San Diego, as follows:

That in pursuance of a petition therefor, as contained in Document No. 80057, on file in the office of the City Clerk of said City, M. GURWELL be, and he is, hereby granted permission to grade, to the official grade thereof, the east one-half of DALE STREET, in said City, from the north line of Redwood Street to the south line of Thorn Street, at private contract, according to the specifications therefor contained in Ordinance No. 3510 of the Ordinances of said City of San Diego.

Provided, that as a part of said work, said property owner shall construct and install sufficient and proper fences, guards and barriers to safeguard said street, and shall also construct all necessary conduits, drains, pipes, catch-basins and gutters for the proper drainage of said street, between said points.

In case any electric poles or apparatus, or any public service pipes or conduits are encountered in the course of such private improvement, the person making such improvement shall serve notice upon the person, company or corporation owning or controlling such public utilities, to lower, remove or protect the same before such private improvement shall be made.

That all of said work shall be done under the direction and to the satisfaction of the Superintendent of Streets of said City, and all surplus dirt shall be deposited at the places designated by said Superintendent of Streets.

That said work shall be commenced on or before the 1st day of October, 1914, and shall be fully completed on or before the 1st day of November, 1914.

Passed and adopted by the said Common Council of the said City of San Diego, California, this 23rd day of September, 1914, by the following vote, to-wit:

AYES---COUNCILMEN Schmidt, Benbough, Adams and Fay.

NOES---NONE.

ABSENT-COUNCILMAN Manney.

Herbert R. Fay,

President of the Common Council of the City of San Diego, California.

I HEREBY CERTIFY that the above and foregoing Resolution was passed by the Common Council of the said City of San Diego, at the time and by the vote above stated.

Allen H. Wright,

City Clerk of the City of San Diego, California, and Ex-Officio Clerk of the Common Council of said City.

(SEAL)

By W. E. Bartlett Deputy.

I HEREBY CERTIFY that the above and foregoing is a full, true and correct copy of Resolution No. 18210 of the resolutions of the City of San Diego, California, as adopted by the Common Council of said City on the 23rd day of September, 1914.

Allen H. Wright,

City Clerk of the City of San Diego, California.

By Halques Deputy.

RESOLUTION NO. 18211.

GRANTING PERMISSION TO PROPERTY OWNERS TO GRADE AMPUDIA STREET FROM WHITMAN STREET TO A POINT 50 FEET SOUTH, AT PRIVATE CONTRACT.

BE IT RESOLVED, By the Common Council of the City of San Diego, as follows:

That in pursuance of a petition therefor, as contained in Document No. 80837, on file in the office of the City Clerk of said City, J. J. SAITZ and ALBERT MILLER be and they are, hereby granted permission to grade, to the official grade thereof, AMPUDIA STREET, for the entire width of said street, from property line to property line, from Whitman Street to a point fifty (50) feet south, at private contract, according to the specifications therefor contained in Ordinance No. 3510 of the Ordinances of said City of San Diego.

Provided, that as a part of said work, said property owners shall construct and install sufficient and proper fences, guards and barriers to safeguard said street, and shall also construct all necessary conduits, drains, pipes, catch-basins and gutters for the proper drainage of said street, between said points.

In case any electric poles or apparatus, or any public service pipes on conduits are encountered in the course of such private improvement, the person making such improvement shall serve notice upon the person, company or corporation owning or controlling such public utilities, to lower, remove, or protect the same before such private improvement shall be made.

That all of said work shall be done under the direction and to the satisfaction of the Superintendent of Streets of said City, and all surplus dirt shall be deposited at the

والمنافر والمعرف وأولهم وموسي ومحاج مترسهم ووشي المحاجب المتناسان المحمودة والأنتائج والأراز والأراز والأراز والأرازات

places designated by said Superintendent of Streets.

That said work shall be commenced on or before the 1st day of October, 1914, and shall be fully completed on or before the 1st day of November, 1914.

Passed and adopted by the said Common Council of the said City of San Diego, California, this 23rd day of September, 1914, by the following vote, to-wit:

AYES---COUNCILMEN Schmidt, Benbough, Adams and Fay.

NOES---NONE.

ABSENT-COUNCILMAN MANNEY.

Herbert R. Fay,

President of the Common Council of the City of San Diego, California.

I HEREBY CERTIFY that the above and foregoing Resolution was passed by the Common Council of the said City of San Diego, at the time and by the vote above stated.

Allen H. Wright,

City Clerk of the City of San Diego, Califfornia, and Ex-Officio Clerk of the Common Council of said City.

(SEAL)

By W. E. Bartlett Deputty.

I HEREBY CERTIFY that the above and foregoing is a full, true and correct copy of Resolution No. 18211 of the resolutions of the City of San Diego, California, as adopted by the Common Council of said City on the 23rd day of September, 1914.

Allen H. Wright,

City Clerk of the City of San Diego, California.

By Magues

RESOLUTION NO. 18212.

WHEREAS, the Common Council of the City of San Diego, California, did, in open session on the 10th day of August, 1914, open, examine and publicly declare all sealed proposals or bids offered for doing the work ordered in Resolution No. 17860, adopted by said Common Council on the 27th day of July, 1914, wherein and whereby said Common Council did order work and improvement to be done upon Twenty eighth Street, in said City, as described in said Resolution, and between the points on said Street in said Resolution set forth, which resolution is by reference thereto incorporated herein; and.

WHEREAS, this Common Council deems it for the public good to reject all proposals or bids offered for doing said work, now, therefore,

IT IS HEREBY RESOLVED, that said Common Council hereby rejects all of the proposals and bids offered for doing said work; and the City Clerk of said City is hereby authorized and directed to readvertise for sealed proposals or bids for doing said work, as directed in said Resolution Ordering Work. The Evening Tribune, a daily newspaper published and circulated, and of general circulation in said City, is hereby designated as the newspaper in which the notice of said work inviting sealed proposals for doing the same shall be published in the manner and form, and by the persons required by law.

The Clerk of said City of San Diego is hereby directed to post conspicuously for five days, on or near the Chamber door of the said Common Council, in the manner and form required by law, a notice with specifications, inviting sealed proposals or bids for doing said work; and said Clerk is hereby directed to publish, for two days, in the manner and form required by law, a notice of said work, inviting sealed proposals or bids for doing said work, and referring to the specifications posted or on file, in said newspaper, designated as aforesaid for that purpose. Said notice shall require either a certified check or bond, as prescribed by law, for an amount not less than ten per cent. of the aggregate of the proposal.

Passed and adopted by the said Common Council of the said City of San Diego, California, this 23rd day of September, 1914, by the following vote, to-wit:

AYES --- COUNCILMEN Schmidt, Benbough, Adams and Fay.

NOES---NONE.

ABSENT - COUNCILMAN Manney.

Herbert R. Fay,

President of the Common Council of the City of San Diego, California.

I HEREBY CERTIFY that the above and foregoing Resolution was passed by the Common Council of the said City of San Diego, at the time and by the vote, above stated.

Allen H. Wright, 2

City Clerk of the City of San Diego, California, and Ex-Officio Clerk of the Common Council of the City of San Diego.

(SEAL)

By W. E. Bartlett Deputy.

I HEREBY CERTIFY that the above and foregoing is a full, true and correct copy of Resolution No. 18212 of the resolutions of the City of San Diego, California, as adopted by the Common Council of said City on the 23rd day of September, 1914.

AllenH. Wright,

City Clerk of the City of San Diego, California.

By Tagues Deput

RESOLUTION NO. 18213.

WHEREAS, the Common Council of the City of San Diego, California, did, in open session on the 3rd day of August, 1914, open, examine and publicly declare all sealed proposals or bids offered for doing the work ordered in Resolution No. 17773, adopted by said Council on the 15th day of July, 1914, wherein and whereby said Common Council did order work and improvement to be done on E Street, in said City, as described in said Resolution, and between the points on said street in said Resolution set forth, which resolution is by reference thereto incorporated herein; and

WHEREAS, this Common Council deems it for the public good to reject all proposals or bids offered for doing said work, NOW THEREFORE,

IT IS HEREBY RESCLVED, that said Common Council hereby rejects all of the proposals and bids offered for doing said work; and the City Clerk of said City is hereby authorized and directed to re-advertise for sealed proposals or bids for doing said work as directed in said Resolution Ordering Work. The Evening Tribune, a daily newspaper published and circulated, and of general circulation in said City, is hereby designated as the newspaper in which the notice of said work inviting sealed proposals for doing the same shall be published in the manner and form, and by the persons required by law.

The Clerk of said City of San Diego is hereby directed to post conspicuously for five days, on or near the Chamber door of the said Common Council, in the manner and form required by law, a notice with specifications, inviting sealed proposals or bids for doing said work; and said Clerk is hereby directed to publish for two days, in the manner and form required by law, a notice of said work, inviting sealed proposals or bids for doing said work, and referring to the specifications posted or on file, in the said newspaper, designated as aforesaid for that purpose. Said notice shall require either a certified check or bond, as prescribed by law, for an amount not less than ten per cent. of the aggregate of the proposal.

Passed and adopted by the said Common Council of the said City of San Diego, California, this 23rd day of September, 1914, by the following vote, to-wit:

AYES --- COUNCILMEN Schmidt, Benbough, Adams and Fay.

NOES---NONE.

ABSENT-CONNCILMAN Manney.

Herbert R. Fay.

President of the Common Council of the City of San Diego, California.

I HEREBY CERTIFY that the above and foregoing Resolution was passed by the Common Council of the said City of San Diego, at the time and by the vote, above stated.

Allen H. Wright,

City Clerk of the City of San Diego, California, and Ex-Officio Clerk of the Common Council of the City of San Diego.

(SEAL)

By W. E. Bartlett Deputy.

I HEREBY CERTIFY that the above and foregoing is a full, true and correct copy of Resolution No. 18213 of the resolutions of the City of San Diego, California, as adopted by the Common Council of said City on the 23rd day of September, 1914.

Allen H. Wright,

City Clerk of the City of San Diego, California.

Deputy.

By 'ya Jacques

RESOLUTION OF AWARD NO. 18214.

DALE STREET.

RESOLVED, that the Common Council of the City of San Diggo, California, having in open session on the 14th day of September, 1914, opened, examined and publicly declared all sealed proposals or bids offered for doing the following work, to-wit:

All the Street work described in Resolution of Intention No. 17735, adopted by the Common Council on July 13, 1914, and on file in the office of the City Clerk of said City, for the improvement of DALE STREET, in said City, from the south line of Palm Street to the north line of Nutmeg Street.

For a description of the work reference is hereby made to said Resolution of Intention No. 17735.

All of said work to be done according to and as shown upon the plans, drawings and typical cross-sections and specifications contained in Document No. 78730, on file in the City Clerk of said City and copies of which are on file in the office of the office of the City Engineer of said City; and by reference thereto all the said plans, drawings and typical cross-sections and specifications contained in said Document No. 78730 are incorporated herein and made a part hereof.

The costs and expenses of said work and improvement are to be assessed upon the district which is more particularly described in said Resolution of Intention No. 17735.

The said Common Council determined that serial bonds to extend over a period of nine years from the second day of January next succeeding their issuance, bearing interest at the rate of seven per cent. per annum, shall be issued to represent assessments of twenty-five dollars or over for the costs of said work or improvement.

For further particulars reference is hereby made to said Resolution of Intention No. 17735.

Said Common Council hereby rejects all of said proposals or bids, except the next herein mentioned, and hereby awards the contract for said work to the lowest, regular, responsible bidder, to-wit: To D. R. MACDONALD at the prices specified in his bid for said work, on file in the office of the Clerk of said City of San Diego, to-wit: Excavation, per cubic yard, seventy-five cents (75%), Embankment, per cubic yard, Two cents (2¢).

The Clerk of said City of San Diego is hereby directed to post a notice of this award conspicuously for five days on or near the chamber door of the said Common Council, and also to cause said notice to be published for two days in The Evening Tribune, a daily

newspaper published and circulated and of general circulation, in said City of San Diego, and hereby designated for that purpose.

Passed and adopted by the said Common Council of the said City of San Diego, California, this 23rd day of September, 1914, by the following vote, to-wit:

AYES --- COUNCIIMEN Schmidt, Benbough, Adams and Fay.

NOES---NONE.

ABSENT-COUNCILMAN Manney.

Herbert R. Fay.

President of the Common Council of the City of San Diego, California.

The foregoing Resolution of Award was thereupon approved by the said Common Council of the said City of San Diego, California, this 23rd day of September, 1914, by the following vote, to-wit:

AYES-COUNCILMEN Schmidt, Benbough, Adams and Fay.

NOFS---NONE.

ABSENT-COUNCILMAN Manney.

being a three-fourths vote of said Common Council.

Herbert R. Fay.

President of the Common Council of the City of San Diego, California.

I HEREBY CERTIFY that the above and foregoing is a full, true and correct copy of Resolution No. 18214 of the resolutions of the City of San Diego, California, as adopted by the Common Council of said City on the 23rd day of September, 1914.

Allen H. Wright,

City Clerk of the City of San Diego, California.

By Jacques Deputy

RESOLUTION OF AWARD NO. 18215.

HAWTHORN STREET.

RESOLVED, that the Common Council of the City of San Diego, California, having in open session on the 14th day of September, 1914, opened, examined and publicly declared all sealed proposals or bids offered for doing the following work, to-wit:

All the Street work described in Resolution of Intention No. 17730, adopted by this Common Council on July 13, 1914, and on file in the office of the City Clerk of said City, for the improvement of HAWTHORN STREET, in said City, from the east line of Fern Street to the west line of 31st Street.

For a description of the work reference is hereby made to said Resolution of Intention No. 17730.

All of said street work to be done according to the specifications therefor contained in ordinance No. 3510 of the ordinances of said City, and according to and as shown upon the plans, drawings and typical cross-sections and specifications contained in Document No. 65807, on file in the office of the City Clerk of said City, and copies of which are on file in the office of the City Engineer of said City; and by reference thereto all said specifications contained in Ordinance No. 3510, and said plans, drawings and typical cross-sections and specifications contained in Document No. 65807 are incorporated herein and made a part hereof.

The costs and expenses of said work and improvement are to be assessed upon a district which is more particularly described in said Resolution of Intention No. 17730.

The said Common Council determined that serial bonds, to extend over a period of nine years from the second day of January next succeeding their issuance, shall be issued to

ment; said bonds to bear interest at the rate of seven per cent. per annum.

For further particulars reference is hereby made to said Resolution of Intention No. 17730.

Said Common Council hereby rejects all of said proposals or bids, except the next herein mentioned, and hereby awards the contract for said work to the lowest, regular, responsible bidder, to-wit: To D. R. MACDONALD at the prices specified in his bid for said work, on file in the office of the Clerk of said City of San Diego, to-wit: Excavations, per cubic yard, five cents (5¢); Embankment, per cubic yard, sixty cents (60¢); Catch Basins, complete, Ten dollars (\$10.00).

The Clerk of said City of San Diego is hereby directed to post a notice of this award conspicuously for five days on or near the chamber door of the said Common Council, and also to cause said notice to be published for two days in The Evening Tribune, a daily newspaper published and circulated and of general circulation, in said City of San Diego, and hereby designated for that purpose.

Passed and adopted by the said Common Council of the said City of San Diego, California, this 23rd day of September, 1914, by the following vote, to-wit:

AYES --- COUNCILMEN Schmidt, Benbough, Adams and Fay.

NOES---NONE.

ABSENT-COUNCILMAN Manney.

Herbert R. Fay,

President of the Common Council of the City of San Diego, California.

The foregoing Resolution of Award was thereupon approved by the said Common Council of the said City of San Diego, California, this 23rd day of September, 1914, by the following vote, to-wit:

AYES---COUNCILMEN Schmidt, Benbough, Adams and Fay.

NOES---NONE.

ABSENT-COUNCILMAN Manney.

being a three-fourths vote of said Common Council.

Herbert R. Fay,

President of the Common Council of the City of San Diego, California.

I HEREBY CERTIFY that the above and foregoing is a full, true and correct copy of Resolution No. 18215 of the resolutions of the City of San Diego, California, as adopted by the Common Council of said City on the 23rd day of September, 1914.

Allen H. Wright,

City Clerk of the City of San Diego, California,

By Macques

Deputy

RESOLUTION OF AWARD NO. 1.8216.

PESCLVED, that the Common Council of the City of San Diego, California, having in open session on the 14th day of September, 1914, opened, examined and publicly declared all sealed proposals or bids offered for doing the following work, to-wit:

All the street work described in Resolution of Intention No. 17581, adopted by the Common Council on June 22nd, 1914, and on file in the office of the City Clerk of said City, for the improvement of BANCROFT STREET, in said City, from the north line of Upas Street to the south line of Lincoln Avenue and the southwesterly line of Boundary Street.

For a description of the work reference is hereby made to said Resolution of Intention No. 17581.

All of said street work to be done according to and as shown upon the plans, drawings and typical cross-sections and specifications contained in Document No. 78047, on file in the office of the City Clerk, and copies of which are on file in the office of the City Engineer of said City; and by reference thereto all the said plans, drawings and typical cross-sections and specifications contained in said Document No. 78047 are incorporated herein and made a part hereof.

The costs and expenses of said work and improvement are to be assessed upon the district which is more particularly described in said Resolution of Intention No. 17581.

The said Common Council determined that serial bonds to extend over a period of nine years from the second day of January next succeeding their issuance, bearing interest at the rate of seven per cent per annum, shall be issued to represent assessments of Twenty-five dollars or over for the costs of said worker improvement.

For further particulars reference is hereby made to said Resolution of Intention No. 17581.

Said Common Council hereby rejects all of said proposals or bids, except the next herein mentioned, and hereby awards the contract for said work to the lowest, regular, responsible bidder, to-wit: To H. R. DALEY at the prices specified in His bid for said work, on file in the office of the Clerk of said City of San Diego, to-wit: Excavation, per cubic yard, Forty cents (40g); Embankment, per cubic yard, Five cents (5g); Culverts and accessories, Three hundred thirty-eight dollars (\$338.); Paving per square foot, four-49/100 cents (4.49g); Cement sidewalks, per square foot, twelve & one-half cents (12-1/2g); Cement curb, per lineal foot, forty cents (40g).

The Clerk of said City of San Diego is hereby directed to post a notice of this award conspicuously for five days on or near the chamber door of the said Common Council, and also to cause said notice to be published for two days in The Evening Tribune, a daily newspaper published and circulated and of general circulation, in said City of San Diego, and hereby designated for that purpose.

Passed and adopted by the said Common Council of the said City of San Diego, California, this 23rd day of September, 1914, by the following vote, to-wit:

AYES --- COUNCILMEN Schmidt, Benbough, Adams and Fay.

NOES---NONE,

ABSENT-COUNCILMAN Manney.

Herbert R. Fay,

President of the Common Council of the City of San Diego, California.

The foregoing Resolution of Award was thereupon approved by the said Common Council of the said City of San Diego, California, this 23rd day of September, 1914, by the following vote, to-wit:

AYES --- COUNCILMEN Schmidt, Benbough, Adams and Fay.

NOES---NONE.

ABSENT-COUNCILMAN Manney.

being a three-fourths vote of said Common Council.

Herbert R. Fay,

President of the Common Council of the City of San Diego, California.

I HEREBY CERTIFY that the above and foregoing is a full, true and correct copy of Resolution No. 18216 of the resolutions of the City of San Diego, California, as adopted by the Common Council of said City on the 23rd day of September, 1914.

Allen H. Wright,

City Clerk of the City of San Diego, California.

By Clerk Deputy.

RESOLUTION OF AWARD NO. 18217.

RESOLVED, that the Common Council of the City of San Diego, California, having in open session on the 14th day of September, 1914, opened, examined and publicly declared all sealed proposals or bids offered for doing the following work, to-wit:

All the street work described in Resolution of Intention No. 17731, adopted by the Common Council on July 13, 1914, and on file in the office of the City Clerk of said City, for the improvement of CALIFORNIA STREET, in said City, from the northwesterly line of La Jolla Avenue produced southeasterly to the northwesterly line of Henry Street produced southwesterly; including the entire width and length of all terminations of streets in said California Street;

HENRY STREET, from the northeasterly line of California Street produced northwesterly to the southwesterly line of California Street produced northwesterly to the southwesterly line of Linwood Street, including the entire width and length of the intersection of said Henry Street with Titus Street; and

TITUS STREET, from the northwesterly line of Clark Street to a point 260 feet northwesterly from the northwesterly line of Henry Street.

For a description of the work reference is hereby made to said Resolution of Intention No. 17731.

All of said street work to be done according to and as shown upon the plans, drawings and typical cross-sections and specifications contained in Document No. 75960, on file in the office of the City Clerk and copies of which are on file in the office of the City Engineer of said City; and by reference thereto all the said plans, drawings and typical cross-sections and specifications contained in Document No. 75960 are incorporated herein and made a part hereof.

The costs and expenses of said work and improvement is to be assessed upon the district which is more particularly described in said Resolution of Intention No. 17731.

The said Common Council determined that serial bonds to extend over a period of nine years from the second day of January next succeeding their issuance, bearing interest at the rate of seven per cent. per annum, shall be issued to represent assessments of twenty-five dollars or over, for the costs of said work or improvement.

For further particulars reference is hereby made to said Resolution of Intention No. 17731.

Said Common Council hereby rejects all of said proposals or bids, except the next herein mentioned, and hereby awards the contract for said work to the lowest, regular, responsible bidder, to-wit: To ISBELL CONSTRUCTION CO, at the prices specified in Its bid for said work, on file in the office of the Clerk of said City of San Diego, to-wit: Excavation, per cubic yard, Thirty-nine cents (39g); Embankment, per cubic yard, One cent (1g); Cement gutters, per square foot, sixteen cents (16g); Cement curb, per lineal foot, forty-three cents (43g).

The Clerk of said City of San Diego is hereby directed to post a notice of this award conspicuously for five days on or near the chamber door of the said Common Council, and also to cause said notice to be published for two days in The Evening Tribune, a daily newspaper published and circulated and of general circulation, in said City of San Diego, and hereby designated for that purpose.

Passed and adopted by the said Common Council of the said City of San Diego, California, this 23rd day of September, 1914, by the following vote, to-wit:

AYES --- COUNCILMEN Schmidt, Benbough, Adams and Fay.

NOTS --- NONE

ABSent COUNCILMAN Manney.

Herbert R. Fay,

President of the Common Council of the City of San Diego, California.

The foregoing Resolution of Award was thereupon approved by the said Common Council of the said City of San Diego, California, this 23rd day of September, 1914, by the following vote, to-wit:

AYES --- COUNCILMEN Schmidt, Benbough, Adams and Fay.

MOES---NONE.

ABSENT-COUNCILMAN Manney.

being a three-fourths vote of said Common Council.

Herbert R. Fay,

President of the Common Council of the City of San Diego, California.

I HEREBY CERTIFY that the above and foregoing is a full, true and correct copy of Resolution No. 18217 of the resolutions of the City of San Diego, California, as adopted by the Common Council of said City on the 23rd day of September, 1914.

Allen H. Wright,

City Clerk of the City of San Diego, California.

By Macquelo Deputy.

RESOLUTION NO. 18218.

BE IT RESOLVED by the Common Council of the City of San Diego, as follows:

That the Auditor be and he is hereby authorized and directed to issue a Retail Liquor License to Wm. pauman at 958 Sixth Street, between Broadway and E Streets, said license to be a transfer from 870 Sixth Street. Said License to be subject to regulation by the Police Department, and subject to revocation by this Council, at any time for cause.

RESOLUTION NO. 18219.

BE IT RESOLVED by the Common Council of the City of San Diego, as follows:

That the Auditor be and he is hereby authorized and directed to issue the following licenses, subject to regulation by the Police Department, and subject to revocation at any time for cause:-

Holland Hotel, Runner's License,

William Lehnart, pool hall 1433 K Street, 2 tables.

- J. B. Payne, auto for hire stand at 544 F Street.
- M. Begelman, fruit and vegetables.

RESOLUTION NO. 18220.

BE IT RESOLVED by the Common Council of the City of San Diego, as follows:

That a majority of the members of the Common Council be and it is hereby authorized empowered and directed to enter into a lease to Thomas Shea of certain city lands, as contained in Document No. 81580 on file in the office of the City Clerk of said City.

RESOLUTION NO. 18221.

BE IT RESOLVED by the Common Council of the City of San Diego, as follows:

That the City Attorney of the City of San Diego, California, be and he hereby is empowered, authorized and directed to institute a suit to quiet title to a road through Pueblo Lots 104 and 129, as recommended in Document No. 80875, on file in the office of the

City Clerk of said City.

RESOLUTION NO. 18222.

BE IT RESOLVED by the Common Council of the City of San Diego, as follows:

That an extension of ninety (90) days time be and hereby is granted to the CaL.

Hyde Construction Company in which to complete their contract with the Street Superintendent of said City, for the work of grading and otherwise improving Madison Avenue, from the east line of Louisiana Street to the northeasterly line of Boundary Street, said extension to date from the 30th day of September, 1914, and

The Superintendent of Streets of said City is hereby authorized, empowered, and directed to endorse such extension upon the contract for the doing of said work.

RESOLUTION NO. 18223.

BE IT RESOLVED by the Common Council of the City of San Diego, as follows:

That Mollie E. Benson be and she is hereby granted an extension of ninety (90) days time in which to lay sidewalks and curbs in front of Lots 45 to 48, inclusive, of Block 52 of Ocean Beach, said lots being on Newport Avenue, in said City.

RESOLUTION NO. 18224.

BE IT RESOLVED by the Common Council of the City of San Diego, as follows:

That an extension of sixty (60) days time be and it is hereby granted to M. D. Goodbody, in which to complete his contract with the Street Superintendent of said City for the work of grading Twenty-seventh Street, in said City, between B and H Streets, and

The Superintendent of said City is hereby empowered, authorized and directed to endorse said extension of time upon the contract for the doing of said work upon said 27th Street, between said points.

RESOLUTION NO 18225.

BE IT RESOLVED by the Common Council of the City of San Diego, as follows:

That an extension of thirty (30) days time be and it is hereby granted the Isbell Construction Company in which to complete their contract for the improvement of Jenner Street, in said City, between Prospect Street and Coast Boulevard, and

The Superintendent of the Department of Streets of said City is hereby authorized and directed to endorse such extension of time upon the contract for the doing of said work upon said Jenner Street.

RESOLUTI ON NO. 18226.

BE IT RESOLVED by the Common Council of the City of San Diego, as follows:

That the following changes, promotions and appointments be and they are hereby made in the San Diego Police Department, to-wit:- H. B. Stewart, appointed detective, vice O. A. McCollum relieved, Frank Seifert, Special Patrolman, without extra compensation, O. A. McCollum and J. T. Peterson, relieved from rank of Detectives and appointed to rank of Patrolmen, said last two appointments to take effect October 1st, 1914.

RESOLUTION NO 18227.

BE IT RESOLVED by the Common Council of the City of San Diego, as follows:

That the resignation of C. S. G. Hyatt as patrolman in the San Diego Police Department, be and it is hereby accepted.

RESOLUTION NO. 18228.

BE IT RESOLVED, By the Common Council of the City of San Diego, as follows:

That the City Engineer of said City be, and he is, hereby authorized and directed to furnish this Common Council with a plat showing the exterior boundaries of lands to be affected and benefitted and to be assessed for the grading and otherwise improving of the following streets in the City of San Diego, California:

ARISTA STREET, from a point 135 feet south of the south line of Whitman Street to the south line of Pine Street;

AMPUDIA STREET, from a point 50 feet south of Whitman Street to the south line of Pine Street:

FORT STOCKTON DRIVE, from the east line of Trias Street to the east line of Arista Street;

HICKORY STREET, from the west line of Trias Street to the east line of Arista Street, and

CHESTNUT STREET, from the west line of Trias Street to the east line of Arista Street, according to the ppetition contained in Document No. 80077.

RESOLUTION NO. 18229.

BE IT RESOLVED, By the Common Council of the City of San Diego, as follows:

That the City Engineer of said City be and he is hereby authorized and directed to furnish this Common Council a careful estimate of the number of cubic yards of excavation and the number of cubic yards of embankment necessary to bring ARISTA STREET, between a point 135 feet south of the south line of Whitman Street and the south line of Pine Street; AMPUDIA STREET, between a point 50 feet south of Whitman Street to the south line of Pine Street; FORT STOCKTON DRIVE, between the east line of Trias Street and the east line of Arista Street; HICKORY STREET, between the west line of Trias Street and the east line of Arista Street; and CHESTNUT STREET, between the west line of Trias Street and the east line of Arista Street, to their official grade and cross-sections, excepting such portions of the said streets, and the intersections of streets, between the points hereinbefore mentioned, required by law to be kept in order or repair by any person or company having railroad tracks thereon;

That said estimate shall be made in duplicate, one copy of which shall be kept on file in the office of the City Engineer, and shall, during office hours, be accessible for inspection by any person who may desire to inspect the same; that the said estimate shall include plans and specifications of the grading and of any and all culverts and bridges which it may be necessary to construct in doing said work.

And said City Engineer is further directed to furnish this Common Council with a description of the exterior boundaries of the district of lands to be affected and benefited by, and to be assessed to pay the costs and expenses of the aforesaid work and improvement.

RESOLUTION NO...18230.

DRAPER STREET.

BE IT RESOLVED, by the Common Council of the City of San Diego, as follows:

That the City Engineer of the City of San Diego, California, be and he is hereby authorized and directed to furnish to this Common Council a careful estimate of the number of cubic yards of excavation and the number of cubic yards of embankment necessary to bring DRAPER Street in the City of San Diego, California, for the entire width of said street, from property line to property line, from the Southerly line of Prospect Street to the South line of La Jolla Park including the entire width and length of all intersections of said DRAPER STREET with cross streets, between said points, to its official grade and cross-sec-

tion, excepting such portion of the said DRAPER Street and the said intersections of streets between said points required by law to be kept in order or repair by any person or company having railroad tracks thereon;

That said estimate shall be made in duplicate, one copy of which shall be kept on file in the office of the said City Engineer and shall, during office hours, be accessible for inspection by any person who may desire to inspect the same; that the said estimate shall include plans and specifications of any and all culverts and bridges which it may be necessary to construct in doing said work.

And said City Engineer is further directed to furnish this Common Council with a description of the exterior boundaries of the district of lands to be affected and benefited by, and to be assessed to pay the costs and expenses of the aforesaid work or improvement.

RESOLUTION NO. 18231.

BE IT RESOLVED, By the Common Council of the City of San Diego, as follows:

That the City Engineer of said City be, and he is, hereby authorized and directed to furnish this Common Council with a plat showing the exterior boundaries of the lands to be affected and benefitted and to be assessed for the grading of DRAPER STREET, in La Jolla Park, in said City, from the Southerly line of Prospect Street to the South line of said La Jolla Park;

And, also, that the City Engineer be, and he is, hereby authorized and directed to furnish this Common Council with a written description of the exterior boundaries of said District;

Also, that said City Engineer be, and he is, hereby authorized and directed to furnish this Common Council with plans, drawings and typical cross-sections and specifications for the grading of said Draper Street, between said points, according to the petition contained in Document No. 81186.

RESOLUTION NO. 18232.

EADS AVENUE

BE IT RESOLVED, by the Common Council of the City of San Diego, as follows:

That the City Engineer of the City of San Diego, California, be and he is hereby authorized and directed to furnish to this Common Council a careful estimate of the number of cubic yards of excavation and the number of cubic yards of embankment necessary to bring EADS AVENUE in the City of San Diego, California, for the entire width of said street, from property line to property line, from the SOUTH line of Prospect Street to the north line of Rushville Avenue, including the entire width and length of all intersections of said EADS AVENUE with cross streets, between said points, to its official grade and cross-section, excepting such portion of the said EADS AVENUE and the said intersections of streets between said points required by law to be kept in order or repair by any person or company having railroad tracks thereon;

That said estimate shall be made in duplicate, one copy of which shall be kept on file in the office of the said City Engineer and shall, during office hours, be accessible for inspection by any person who may desire to inspect the same; that the said estimate shall include plans and specifications of any and all culverts and bridges which it may be necessary to construct in doing said work.

And said City Engineer is further directed to furnish this Common Council with a description of the exterior boundaries of the district of lands to be affected and benefited by, and to be assessed to pay the costs and expenses of the aforesaid work or improvement.

RESOLUTION NO. 18233.

BE IT RESOLVED, By the Common Council of the City of San Diego, as follows:

That the City Engineer of said City be, and he is, hereby authorized and directed to furnish this Common Council with the necessary elevations establishing the grade of EADS AVENUE, in said City, from the south line of Prospect Street, to the north line of Rushville Avenue, in La Jolla, in said City.

That said Engineer be, and he is, hereby authorized and directed to furnish this Common Council with a plat of the district of lands to be affected and benefitted and to be assessed to pay, the costs and expenses of grading of said Eads Avenue, from the south line of Prospect Street to the north line of Rushville Avenue, in said City, according to the petition contained in Document No. 80078.

That said City Engineer be, and he is, hereby authorized and directed to furnish this Common Council with a written description of the exterior boundaries of said district and that said City Engineer be, and he is, hereby authorized and directed to furnish this Common Council with the plans, drawings and typical cross-sections and specifications necessary for the grading of said Eads Avenue, between said points.

RESOLUTION NO. 18234.

BE IT RESCLVED, By the Common Council of the City of San Diego, as follows:

That the City Engineer of said City be, and he is, hereby authorized and directed to furnish this Common Council with a plat of the district of lands to be affected and benefitted, and to be assessed to pay the costs and expenses of, the construction of a SEWER in the alley between 32nd Street and Bancroft Street, from University Avenue south to a connection with the present sewer system of said City, in conformity with Document No. 79426, and

Also, that said Engineer be, and he is, hereby authorized and directed to furnish this Common Council with a description of the exterior boundaries of the said district of lands above described.

Also, That the said City Engineer furnish this Common Council with the plans, drawings and typical cross-sections and specifications for the construction of said sewer.

RESOLUTION NO. 18235.

BE IT RESOLVED, By the Common Council of the City of San Diego, as follows:

That the City Engineer of said City be, and he is, hereby authorized and instructed to furnish this Common Council with a plat showing the exterior boundaries of the district of lands to be affected and beneffited, and to be assessed to pay the costs and expenses of the construction of a SEWER in the alley between Kalmia Street and Laurel Street, from 28th Street to 30th Street, in said City of San Diego;

Also, That the said City Engineer furnish this Common Council with a written description of the exterior boundaries of the said district of lands to be affected and benefitted, and to be assessed to pay the costs and expenses of, the installation and construction of said Sewer;

Also, that the said City Engineer be, and he is, hereby authorized and instructed to furnish this Common Council with the plans, drawings and typical cross-sections and specifications for the construction of said sewer.

RESOLUTION NO. 18236.

BE IT RESOLVED, By the Common Council of the City of San Diego, as follows:

That the City Engineer of said City be, and he is, hereby authorized and instructed to furnish this Common Council with a plat of the district of lands to be affected and benefitted, and to be assessed to pay, the costs and expenses of the construction of a SEWER in

Titus Street, in said City, commencing at the present manhole 47 feet north of Mission Hills Boulevard; thence south along said Titus Street to a point 25 feet northwesterly of Pringle Street, in said City, as per petition contained in Document No. 80853;

Also, That the said City Engineer be, and he is, hereby authorized and directed to furnish this Common Council with a written description of the exterior boundaries of said district;

Also, that the said City Engineer be, and he is, hereby authorized and directed to furnish this Common Council with the plans, drawings and typical cross-sections and specifications for the construction of said Sewer.

RESOLUTION NO 18237.

OVERRULING PROTESTS, LEWIS STREET AND FORT STOCKTON DRIVE,

BE IT RESOLVED, By the Common Council of the City of San Diego, as follows:

That the protests and objections of T. A. Fleming, et al, filed with the clerk of said Common Council on September 8, 1914, and the protests and objections of Mary J. Enneking, et al, filed with the Clerk of said Common Council on September 10th, 1914, and the protests and objections of Mrs. L. L. Downing, et al, filed with the clerk of said Common Council on September 12, 1914, and the protests and objections of Albert W. Estey, et al, filed with the clerk of said Common Council on September 14, 1914, and the protests and objections of George T. Rogers, et al, filed with the clerk of said Common Council on September 14, 1914, all against the extent of the district for the paving and otherwise improving LEWIS STREET, in said City, between the east line of Hawk Street and the northeasterly line of Fort Stockton Drive, and

FORT STOCKTON DRIVE, from the south line of Lewis Street produced west, to the west line of Trias Street, in said City, be, and the same are, and each of them is, hereby over-ruled.

BE IT FURTHER RESOLVED, that insofar as said protests and objections, or either or any of them may be, or purport to be, protests and objections of the majority of the frontage of the property fronting on said work or improvement, the same are, and each of them is, hereby over-ruled, because in the judgment of this Common Council, said objections have not been legally signed by the owners of a majority of the frontage of the property fronting on said work or improvement.

RESOLUTION NO. 18238.

BE IT RESOLVED by the Common Council of the City of San Diego, as follows:

That Resolution of Intention No. 17994, of the resolutions of said City, adopted by the Common Council of said City on the 17th day of August, 1914, for the paving of LEWIS STREET, in said City, between the east line of Hawk Street and the northeasterly line of Fort Stockton Drive, and FORT STOCKTON DRIVE, from the south line of Lewis Street, produced west, to the west line of Trias Street, in said City, be and it is hereby repealed.

RESOLUTION NO. 18239.

BE IT RESOLVED by the Common Council of the City of San Diego as follows:

That the Superintendent, Department of Finance, Ways and Means be and hereby is authorized to advertise for sealed bids to be filed with the Clerk of the City of San Diego and to be opened by the Common Council of said city for the material for a 24 inch diameter steel pipe line connecting the Cuyamaca Water Company's main at a point near the La Mesa Reservoir with the 24 inch wood stave pipe of the City of San Diego at a point adjacent to Highland and University Avenues in East San Diego in accordance with specifications therefor on file with the City Clerk under Document No. 81456.

RESOLUTION NO. 18240.

BE IT RESOLVED by the Common Council of the City of San Diego, as follows:

That the Department of Finance Ways, and Means be and it is hereby authorized and directed to advertise for bids for the construction of an Administration Building, according to the plans and specifications on file in the Office of the City Clerk, of said City, marked Document No.

RESOLUTION NO. 18241.

BE IT RESOLVED by the Common Council of the City of San Diego, as follows:

That H. N. Manney, Superintendent of Phlice and Harbor Affairs, be and he is hereby authorized and directed to have installed a vault for transformers upon the Municipal Pier by day labor. Said work to be a portion of the proposed lighting system for the Pier, and not to exceed \$75.00, to come from the Harbor Improvement Bond Fund of 1914.

RESOLUTION NO. 18242.

BE IT RESOLVED by the Common Council of the City of San Diego, as follows:

That the City Engineer of said City is hereby directed to furnish this Common Council with a description of the exterior boundaries of the district of lands to be affected and benefited by, and to be assessed to pay the costs, damages and expenses of, the closing of LAWRENCE STREET in said City of San Diego, from the Easterly line of San Gorgonio Street to the Westerly line of San Fernando Street, in La Playa, in said City, as per pettition contained in Document No. 79386.

RESOLUTION NO. 18243.

BE IT RESOLVED by the Common Council of the City of San Diego, as follows:

That the City Engineer of said City is hereby directed to furnish this Common Council with a description of the exterior boundaries of the district of lands to be affected and benefited by, and to be assessed to pay the costs, damages and expenses of, the closing of the Northeasterly seven (7) feet of NEALE STREET in said City of San Diego, from the Northwesterly line of Fremont Street to the Northeasterly line of Andrews Street, as per petition contained in Document No. 77823.

RESOLUTION NO. 18244.

BE IT RESOLVED by the Common Council of the City of San Diego, as follows:

That the City Engineer is hereby directed to furnish the Common Council with a diagram of the property affected and benefited by the work and improvement on WOOLMAN AVENUE, from the west line of 28th Street to the west line of Fortieth Street, in said City of San Diego, as particularly described in Resolution of Intention No. 14778 and to be assessed to pay the expenses thereof.

RESOLUTION NO. 18245.

BE IT RESOLVED by the Common Council of the City of San Diego, as follows:

That the City Engineer be, and he is, hereby authorized and directed to furnish this Common Council with a plat of the district of lands to be affected and benefitted, and assessed for the grading of KALMIA STREET, in said City, of San Diego, from the center of the intersection of said Kalmia Street with 32nd Street to the east line of 33rd Street, according to the petition contained in Document No. 76688.

RESOLUTION NO. 18246.

BE IT RESCLVED, By the Common Council of the City of San Diego as follows:

That the diagram of the property affected or benefited by the proposed work or improvement to be done on WOCLMAN AVENUE, from the west line of 28th Street to the west line of 40th Street, in said City of San Diego, as described in Resolution No. 14778, and to be assessed to pay the expenses thereof, which said diagram has been made by the City Engineer of the City of San Diego, California, pursuant to directions from this Common Council, and which said diagram is dated September 28, 1914, be, and the same hereby is approved.

And the Clerk of said city is directed at the same time of this approval, to certify the fact and date thereof, and to immediately deliver said diagram so certified to the Superintendent of Streets of said city.

RESOLUTION NO. 18247.

BE IT RESOLVED. By the Common Council of the City of San Diego as follows:

That the diagram of the property affected or benefited by the proposed work or improvement to be done on REDWOOD STREET, from the east line of 28th Street to the east line of Dale Street, in said City of San Diego, as described in Resolution No. 16840 and to be assessed to pay the expenses thereof, which said diagram has been made by the City Engineer of the City of San Diego, California, pursuant to directions from this Common Council, and which said diagram is dated September 28, 1914, be, and the same hereby is approved.

And the Clerk of said city is directed at the same time of this approval, to certify the fact and date thereof, and to immediately deliver said diagram so certified to the Superintendent of Streets of said city.

I HEREBY CERTIFY that the above and foregoing are full, true and correct copies of Resolutions Nos. 18218, 18219, 18220, 18221, 18222, 18223, 18224, 18225, 18226, 18227,18228, 18229, 18230, 18231, 18232, 18233, 18234, 18235, 18236, 18237, 18238, 18239, 18240, 18241, of the resolutions of the City of San Diego, California, 18242, 18243, 18244, 18245, 18246 and 18247/as adopted by the Common Council of said City on the 28th day of September, 1914.

Allen H. Wright,

City Clerk of the City of San Diego, California.

By Jacques Deputy.

RESOLUTION OF INTENTION NO. 18248.

Exchange Place.

RESOLVED, that it is the intention of the Common Council of the City of San Diego, California, to change the grade of Exchange Place, in said City, between a point on the westerly line of Exchange Place distant 170 feet northerly from the northerly line of Park Row, and a point on the easterly line of Exchange Place distant 190 feet northerly from the northerly line of Park Row; and the northwesterly line of College Street, as follows, to-wit:

At a point on the westerly line of Exchange Place distant 170 feet northerly from the northerly line of Park Row, grade elevation to remain at 130.00 feet; at a point on the easterly line of Exchange Place distant 190 feet northerly from the northerly line of Park Row, grade elevation to remain at 130.00 feet;

At the intersection of the westerly line of Exchange Place with the northerly line of Park Row, change grade elevation from 145.00 feet to 144.00 feet; at the intersection of the easterly line of Exchange Place with the northerly line of Park Row, change grade elevation from 145.00 feet to 144.00 feet; at the intersection of the easterly line of Exchange Place with the southerly line of Park Row, change grade elevation from 148.00 feet to 146.00 feet; at the intersection of the westerly line of Exchange Place with the southerly line of Park Row, change grade elevation from 148.00 feet.

At a point on the westerly line of Exchange Place distant 45 feet northerly from the northwesterly line of Torrey Road, change grade elevation from 160.63 feet to 161.00 feet.

At the intersection of the westerly line of Exchange Place with the northwesterly line of Torrey Road, change grade elevation from 163.00 feet to 162.00 feet; at the intersection of the easterly line of Exchange Place with the northwesterly line of Torrey Road, change grade elevation from 164.00 feet to 163.00 feet; at the intersection of the northeasterly line of Exchange Place with the southeasterly line of Torrey Road, change grade elevation from 167.00 feet to 166.00 feet; at the intersection of the southwesterly line of Exchange Place with the southeasterly line of Torrey Road, change grade elevation from 166.00 feet to 165.00 feet.

At a point on the northeasterly line of Exchange Place distant 150 feet southeasterly from the southeasterly line of Torrey Road, change grade elevation from 176.00 feet to 174.00 feet; at a point on the southwesterly line of Exchange Place at right angles to last named point, change grade elevation from 173.50 feet to 173.00 feet.

At the intersection of the southwesterly line of Exchange Place with the northwesterly line of College Street, change grade elevation from 184.00 feet to 183.00 feet; at the intersection of the northeasterly line of Exchange Place with the northwesterly line of College Street, change grade elevation from 185.00 feet to 184.00 feet.

And the grade of said Exchange Place between the points hereinbefore mentioned shall have a uniform ascent and descent, and the center line of said street shall have an average elevation of the opposite curb grades.

All of said grade elevations to be above the datum line of levels as fixed by Ordinance No. 3950 of the ordinances of said city.

And said Common Council hereby elects to proceed, in making said change of grade, under the provisions of the "Change of Grade Act of 1909."

That THE E VENING TRIBUNE, a daily newspaper published and circulated, and of general circulation, in the said City of San Diego, be, and it is hereby designated as the newspaper in which this Resolution of Intention shall be published for two days, and the notice of the passage thereof shall be published for six days in the manner and by the persons required by law.

That the Clerk of the said City of San Diego be, and he is hereby directed to post this Resolution of Intention conspicuously for two days on or near the chamber door of the said Common Council, and to cause the same to be published by two insertions in said daily newspaper in the manner required by law.

That the Street Superintendent of the City of San Diego shall thereupon cause to be conspicuously posted along the street designated in this Resolution of Intention where said change or modification of grade is proposed to be made, at not more than one hundred feet in distance apart, but not less than three in all, notices of the passage of this Resolution of Intention, in the manner and in the form required by law, and shall also cause a notice similar in substance to be published for six days in said daily newspaper in the manner required by law.

Passed and adopted by the said Common Council of the said City of San Diego, California, this 28th day of September, 1914, by the following vote, to-wit:

AYES---CCUNCILMEN Schmidt, Manney, Benbough, Adams and Fay.

NOES---NONE.

ABSENT-NONE.

Herbert R. Fay,

President of the Common Council of the City of San Diego, California.

I HEREBY CERTIFY that the above and foregoing Resolution of Intention was passed by

the Common Council of the said City of San Diego, at the time and by the vote above stated.

Allen H. Wright,

City Clerk of the City of San Diego, California, and Ex-Officio Clerk of the Common Council of the said City of San Diego.

(SEAL)

By: W. E. Bartlett Deputy.

I HEREBY CERTIFY that the above and foregoing is a full, true and correct copy of Resolution No. 18248 of the resolutions of the City of San Diego, California, as adopted by the Common Council of said City on the 28th day of September, 1914.

AllenH. Wright,

City Clerk of the City of San Diego, California.

By Deputy.

RESOLUTION NO. 18249.

CHANGING GRADE OF SANTA CRUZ AVENUE.

WHEREAS, all the acts and things required by law to confer jurisdiction upon the Common Council of the City of San Diego, California, to order the change of the grades of SANTA CRUZ AVENUE, in said City, between Guizot Street and Venice Street, as described in Resolution of Intention No. 17458, on file in the office of the City Clerk of said City, have been done and no protests against such proposed changes or modifications of grades having been filed with the Clerk of said Council within the time provided by law, NOW, THEREFOR:

BE IT RESOLVED, That the Common Council of the City of San Diego, California, hereby orders the change and modification of the grades of said Santa Eruz Avenue, between said points, to be made as proposed by and described in said Resolution of Intention, as follows, to-wit:

At the intersection of Guizot Street with Santa Cruz Avenue; at the south corner the grade elevation to remain at 219.00 feet; at the east corner change the grade elevation from 222.00 feet to 225.00 feet; at the north corner change the grade elevation from 221.00 feet to 221.20 feet.

At a point on the northeasterly line of Santa Cruz Avenue, where said northeasterly line would be intersected by the southeasterly line of Guizot Street produced northeasterly, change the grade elevation from 218.00 feet to 218.50 feet; at a point on the northeasterly line of Santa Cruz Avenue where said northeasterly line would be intersected by the northeasterly line of Guizot Street produced northeasterly, the grade elevation to remain at 217.00 feet.

At a point on the southwesterly line of Santa Cruz Avenue distant 70 feet southeasterly from the southeasterly line of Guizot Street, change the grade elevation from 221.10 feet to 223.10 feet; at a point on the southwesterly line of Santa Cruz Avenue distant 30 feet southeasterly from the last named point, change the grade elevation from 222.00 feet to 225.56 feet; at a point on the southwesterly line of Santa Cruz Avenue distant 280 feet southeasterly from the last named point, change the grade elevation from 240.40 feet to 248.50 feet; at a point on the southwesterly line of Santa Cruz Avenue distant 20 feet south easterly from the last named point, change the grade elevation from 241.80 feet to 249.80 feet; at a point on the southwesterly line of Santa Cruz Avenue distant 20 feet southeasterly from the last named point, change the grade elevation from 243.10 feet to 251.10 feet; at a point on the southwesterly line of Santa Cruz Avenue distant 20 feet southeasterly from the last named point, change the grade elevation from 244.40 feet to 252.10 feet; at a point on the southwesterly line of Santa Cruz Avenue distant 20 feet southeasterly from the last named point, change the grade elevation from 245.80 feet to 253.00 feet; at a point on the southwesterly line of Santa Cruz Avenue distant 20 feet southeasterly from the last named point, change the grade elevation from 247.10 feet to 253.70 feet; at a point on the south-

and the same and the same of t

westerly line of Santa Cruz Avenue distant 20 feet southeasterly from the last named point, change the grade elevation from 248.40 feet to 254.20 feet; at a point on the southwesterly line of Santa Cruz Avenue distant 40 feet southeasterly from the last named point, change the grade elevation from 251.00 feet to 255.00 feet; at a point on the southwesterly line of Santa Cruz Avenue distant 30 feet southeasterly from the last named point, change the grade elevation from 253.00 feet to 255.10 feet.

At a point on the northeasterly line of Santa Cruz Avenue, distant 340 feet southeasterly from the southeasterly line of Guizot Street, change the grade elevation from 245.10 feet to 252.20 feet; at a point on the northeasterly line of Santa Cruz Avenue distant 20 feet southeasterly from the last named point, change the grade elevation from 246.50 feet to 253.20 feet; at a point on the northeasterly line of Santa Cruz Avenue distant 20 feet southeasterly from the last named point, change the grade elevation from 247.80 feet to 254.10 feet; at a point on the northeasterly line of Santa Cruz Avenue distant 20 feet southeasterly from the last named point, change the grade elevation from 249.20 feet to 254.80 feet; at a point on the northeasterly line of Santa Cruz Avenue distant 20 feet southeasterly from the last named point, change the grade elevation from 250.60 feet to 255.30 feet; at a point on the northeasterly line of Santa Cruz Avenue distant 20 feet southeasterly from the last named point, change the grade elevation from 251.90 feet to 255.60 feet; at a point on the northeasterly line of Santa Cruz Avenue distant 20 feet southeasterly from the last named point, change the grade elevation from 253.30 feet to 255.80 feet; at a point on the northeasterly line of Santa Cruz Avenue distant 20 feet southeasterly from the last named point, change the grade elevation from 254.60 feet to 255.90 feet.

At the intersection of Santa Barbara Street with Santa Cruz Avenue; at the west corner the grade elevation to remain at 255.00 feet; at the north corner the grade elevation to remain at 256.00 feet; at the east corner the grade elevation to remain at 255.00 feet; at the south corner the grade elevation to remain at 254.00 feet.

At a point on the southwesterly line of Santa Cruz Avenue distant 350 feet southeasterly from the southeasterly line of Santa Barbara Street, change the grade elevation from 232.42 feet to 229.50 feet; at a point on the southwesterly line of Santa Cruz Avenue distant 50 feet southeasterly from the last named point, change the grade elevation from 229.34 feet to 226.09 feet; at a point on the southwesterly line of Santa Cruz Avenue distant 50 feet southeasterly from the last named point, change the grade elevation from 226.26 feet to 224.25 feet.

At a point on the northeasterly line of Santa Cruz Avenue distant 350 feet southeasterly from the southeasterly line of Santa Barbara Street, change the grade elevation from 232.25 feet to 228.75 feet; at a point on the northeasterly line of Santa Cruz Avenue distant 50 feet southeasterly from the last named point, change the grade elevation from 229.00 feet to 225.09 feet; at a point on the northeasterly line of Santa Cruz Avenue distant 50 feet southeasterly from the last named point, change the grade elevation from 225.75 feet to 223.00 feet.

At the intersection of Venice Street with Santa Cruz Avenue; at the west corner change the grade elevation from 217.00 feet to 219.00 feet; at the north corner change the grade elevation from 216.00 feet to 217.00 feet.

And the grades of said Santa Cruz Avenue, between the points hereinbefore mentioned, shall have a uniform ascent and descent and the center line of said streets shall have an average elevation of the opposite curb grades.

All of said grade elevations to be above the datum line of levels, as fixed by Ordinance No. 3950 of the Ordinances of said city.

That The Evening Tribune, a daily newspaper published and circulated, and of general circulation, in the said City of San Diego, be, and it is hereby designated as the newspaper

in which this resolution ordering change of grade shall be published for two days, in the manner and by the persons required by law.

That the Clerk of the said City of San Diego be, and he is hereby directed to cause this resolution ordering change of grade to be published by two insertions in said daily newspaper in the manner required by law.

Passed and adopted by the said Common Council of the said City of San Diego, California, this 28th day of September, 1914, by the following vote, to-wit:

AYES---COUNCILMEN Schmidt, Manney, Benbough, Adams and Fay.

NOES---NONE.

ABSENT-NONE.

Herbert R. Fay,

President of the Common Council of the City of San Diego, California.

I HEREBY CERTIFY that the above and foregoing Resolution was passed by the Common Council of the said City of San Diego, at the time and by the vote, above stated.

Allen H. Wright,

City Clerk of the City of San Diego, California, and Ex-Officio Clerk of the Common Council of the City of San Diego.

(SEAL)

By W. E. Bartlett Deputy.

I HEREBY CERTIFY that the above and foregoing is a full, true and correct copy of Resolution No. 18249 of the resolutions of the City of San Diego, California, as adopted by the Common Council of said City on the 28th day of September, 1914.

Allen H. Wright,

City Clerk of the City of San Diego, California.

By Macques Deput

RESOLUTION NO 18250.

DEL MONTE AVENUE.

WHEREAS, all the acts and things required by law to confer jurisdiction upon the Common Council of the City of San Diego, California, to order the change of grades of DEL MONTE AVENUE, in said City between Santa Barbara Street and Guizot Street, as described in Resolution of Intention No. 17452, on file in the office of the City Clerk of said City, have been done and no protests against such proposed changes or modifications of grades having been filed with the Clerk of said Council within the time provided by law, NOW, THEREFOR:

BE IT RESOLVED, that the Common Council of the City of San Diego, California, hereby orders the change and modification of the grades of said Del Monte Avenue, between said points, to be made as proposed by and described in said Resolution of Intention, as follows,

to-wit:

at the intersection of the northwesterly line of Guizot Street with the southwesterly line of Del Monte Avenue, the grade elevation to remain at 216.00 feet; at a point on the northeasterly line of Del Monte Avenue where said northeasterly line would be intersected by the northwesterly line of Guizot Street produced northeasterly, the grade elevation to remain at 216.00 feet; at a point on the northeasterly line of Del Monte Avenue distant 60 feet southeasterly from the last named point, change the grade elevation from 217.00 feet to 218.00 feet; at the intersection of the southeasterly line of Guizot Street with the southwesterly line of Del Monte Avenue, change the grade elevation from 217.00 feet to 219.00 feet.

At a point on the southwesterly line of Del Monte Avenue distant 60 feet southeasterly from the last named point, change the grade elevation from 219.60 feet to 221.10 feet;

at a point on the northeasterly line of Del Monte Avenue at right angles to the last named point, change the grade elevation from 219.40 feet to 219.80 feet.

At the intersection of Del Monte Avenue with Santa Barbara Street; at the west corner the grade elevation to remain at 239.00 feet; at the north corner the grade elevation to remain at 237.00 feet.

And the grade of said Del Monte Avenue, between the points hereinbefore mentioned, shall have a uniform ascent and descent, and the center line of said Street shall have an average elevation of the opposite curb grades.

All of said grade elevations to be above thedatum line of levels, as fixed by Ordinance No. 3950 of the ordinances of said City.

That The Evening Tribune, a daily newspaper published and circulated, and of general circulation, in the said City of San Diego, be, and it is hereby designated as the newspaper in which this resolution ordering change of grade shall be published for two days, in the manner and by the persons required by law.

That the Clerk of the said City of San Diego be, and he is hereby directed to cause this resolution ordering change of grade to be published by two insertions in said daily newspaper in the manner required by law.

Passed and adopted by the said Common Council of the said City of San Diego, California, this 28th day of September, 1914, by the following vote, to-wit:

AYES --- COUNCILMEN Schmidt, Manney, Benbough, Adams and Fay.

NOES---NONE

ABSENT-NONE.

Herbert R. Fay,

President of the Common Council of the City of San Diego, California.

I HEREBY CERTIFY that the above and foregoing Resolution was passed by the Common Council of the said City of San Diego, at the time and by the vote, above stated.

Allen H. Wright,

City Clerk of the City of San Diego, California, and Ex-Officio Clerk of the Common Council of the City of San Diego.

(SEAL)

By W. E. Bartlett Deputy.

I HEREBY CERTIFY that the above and foregoing is a full, true and correct copy of Resolution No. 18250 of the resolutions of the City of San Diego, California, as adopted by the Common Council of said City on the 28th day of September, 1914.

Allen H. Wright,

City Clerk of the City of San Diego, California.

By Magaes Deputy.

RESOLUTION ACCEPTING WORK NO. 18251.

FOURTH STREET, ASH STREET AND BEECH STREET.

WHEREAS, the application of John Engebretsen for the acceptance of the work of the grading and otherwise improving of Fourth Street, in the City of San Diego, California, between the north line of A Street and the south line of Cedar Street, and of Ash Street, in said City, from the east line of Third Street to the west line of Fifth Street, and Beech Street, in said City, from the east line of Third Street to the west line of Fifth Street, has come on this day regularly to be heard; and

WHEREAS, it appears to the satisfaction of the Common Council that due notice of the time and place of hearing said application has been given by publication in the manner and for the time required by law; and

WHEREAS, no objections to the acceptance of said work have been filed; and

WHEREAS, it appears to the satisfaction of the Common Council that said work has been completed in all respects as required by the contract heretofore entered into between said John Engebretsen and the City of San Diego on the 11th day of February 1914, NOW THEREFORE,

BE IT RESOLVED, By the Common Council of the City of San Diego, as follows:

That said work be and the same is hereby accepted, and the City Treasurer of said City is hereby authorized and directed to pay the said contractor the contract price therefor.

Passed and adopted by the said Common Council of the said City of San Diego, California, this 28th day of September, 1914, by the following vote, to-wit:

AYES --- COUNCILMEN Schmidt, Manney, Benbough, Adams and Fay.

NOES---NONE.

ABSENT-NONE.

Herbert R. Fay,

President of the Common Council of the City of San Diego, California.

I HEREBY CERTIFY that the above and foregoing Resolution was passed by the Common Council of the said City of San Diego, at the time and by the vote, above stated.

Allen H. Wright,

City Clerk of the City of San Diego, California, and Ex-Officio Clerk of the Common Council of the City of San Diego.

(SEAL)

By W. E. Bartlett Deputy.

I HEREBY CERTIFY that the above and foregoing is a full, true and correct copy of Resolution No. 18251 of the resolutions of the City of San Diego, California, as adopted by the Common Council of said City on the 28th day of September, 1914.

Allen H. Wright,

City Clerk of the City of San Diego, California.

By Macques Der

RESOLUTION NO. 18252.

GRANTING PERMISSION TO PROPERTY OWNERS TO GRADE PORTION OF PENNSYLVANIA AVENUE IN THE CITY OF SAN DIEGO, AT PRIVATE CONTRACT.

BE IT RESOLVED, By the Common Council of the City of San Diego, as follows:

That in pursuance of a petition therefor, as contained in Document No. 80857, on file in the office of the City Clerk of said City, FRANCES PFISTER, I. B. FITZSIMMONS, KEYSEY HUNTER, ALFRED HUDSON and JOHN B. HOWELL be, and they are, hereby granted permission to grade, to the official grade thereof, PENNSYLVANIA AVENUE, in said City, from the east line of Richmond Street to the west line of Albert Street, for the entire width thereof, at private contract, according to the specifications therefor contained in Ordinance No. 3510 of the Ordinances of the said City of San Diego.

Provided, that as a part of said work, said property owners shall construct and install sufficient and proper fences, guards and barriers to safeguard said street, and shall also construct all necessary conduits, drains, pipes, catch-basins and gutters for the proper drainage of said street, between said points.

In case any electric poles or apparatus, or any public service pipes or conduits are encountered in the course of such private improvement, the person making such improvement shall serve notice upon the person, company or corporation owning or controlling such public utilities, to lower, remove or protect the same before such private improvement shall be made.

That all of said work shall be done under the direction and to the satisfaction of the Superintendent of Streets of said City, and all surplus dirt shall be deposited at the

places designated by said Superintendent of Streets.

That said work shall be commenced on or before the 1st day of October, 1914, and shall be fully completed on or before the 1st day of November, 1914.

Passed and adopted by the said Common Council of the said City of San Diego, California, this 28th day of September, 1914, by the following vote, to-wit:

AYES --- COUNCILMEN Schmidt, Manney, Benbough, Adams and Fay.

NOES---NONE.

ABSENT-NONE.

Herbert R. Fay,

President of the Common Council of the City of San Diego, California.

I HEREBY CERTIFY that the above and foregoing Resolution was passed by the Common Council of the said City of San Diego, at the time and by the vote above stated.

Allen H. Wright,

City Clerk of the City of San Diego, California, and Ex-Officio Clerk of the Common Council of said City

(SEAL)

By W. E. Bartlett Deputy.

I HEREBY CERTIFY that the above and foregoing is a full, true and correct copy of Resolution No. 18252 of the resolutions of the City of San Diego, California, as adopted by the Common Council of said City on the 28th day of September, 1914.

Allen H. Wright,

City Clerk of the City of San Diego, California.

By Yalaques Depu

RESOLUTION OF AWARD NO. 18253.

FOURTH STREET LIGHTING.

RESOLVED, that the Common Council of the City of San Diego, California, having in open session on the 23rd day of September, 1914, opened, examined and publicly declared all sealed proposals or bids offered for doing the following work, to-wit:

The installation upon the sidewalks on both sides of FOURTH STREET, in and along the curb line of said sidewalks, between the south line of B Street and the north line of Broadway, in said City of San Diego (excepting the west side of Fourth Street, between the south line of B Street and the north line of C Street), of ornamental iron posts, carrying clusters of incandescent lights, for the lighting of said Fourth Street, between said points.

Also, the installation on both sides of the said Fourth Street, between the south line of B Street and the north line of Broadway, (excepting the west side of Fourth Street, between the south line of B Street and the north line of C Street), of underground conduits and electric wires, for the purpose of furnishing electric current for the lighting of said Fourth Street.

Also, the furnishing of electric current for the lighting of said Fourth Street, between the south line of B Street and the north line of Broadway, (excepting the west side of said Fourth Street, between the south line of B Street and the north line of C Street), together with the maintenance of the posts, wires, conduits and lamps on said Fourth Street, between said points. Such furnishing of electric current and such maintenance of appliances shall be for a period of one year from and after the date of the contract for the same.

All of said work shall be done strictly in accordance with the plans and specifications contained in the report of the City Engineer of said City, being Document No. 77429, on file in the office of the City Clerk of the said City of San Diego.

Said Common Council hereby rejects all of said proposals or bids, except the next herein mentioned, and hereby awards the contract for said work to the lowest, responsible

bidder, to-wit: To HOWELL ELECTRIC COMPANY at the prices specified in its bid for said work, on file in the office of the Clerk of said City of San Diego, to-wit: One Thousand, One Hundred Ninety-nine Dollars (\$1,199.00).

And said Common Council does hereby require and fix the sum of Three Hundred Dollars (\$300.00) as the penal sum of the undertaking to be given for the faithful performance of the contract for the doing of said work.

The Clerk of said City of San Diego is hereby directed to serve written notice upon the said HOWELL ELECTRIC COMPANY the bidder depositing the said lowest responsible bid, that the contract has been awarded to said bidder, for the doing of said work.

AND BE IT FURTHER RESOLVED, that a majority of the members of the Common Council of said City of San Diego, be, and they hereby are, authorized and directed to enter into said contract with said HOWELL ELECTRIC COMPANY on behalf of said City of San Diego.

Passed and and adopted by the said Common Council of the said City of San Diego, California, this 28th day of September, 1914, by the following vote, to-wit:

AYES---COUNCILMEN Schmidt, Manney, Benbough, Adams and Fay.

NOES---NONE.

ABSENT-NONE.

Herbert R. Fay,

President of the Common Council of the City of San Diego, California.

I HEREBY CERTIFY that the above and foregoing Resolution was passed by the Common Council of the said City of San Diego, at the time and by the vote, above stated.

Allen H. Wright,

City Clerk of the City of San Diego, California, and Ex-Officio Clerk of the Common Council of said City of San Diego.

(SEAL)

By W. E. Bartlett Deputy.

I HEREBY CERTIFY that the above and foregoing is a full, true and correct copy of Resolution No. 18253 of the resolutions of the City of San Diego, California, as adopted by the Common Council of said City on the 28th day of September, 1914.

Allen H. Wright,

City Clerk of the City of San Diego, California.

By Magues De

RESOLUTION OF AWARD NO. 18254.

KANSAS STREET.

RESOLVED, that the Common Council of the City of San Diego, California, having in open session on the 23rd day of September, 1914, opened, examined and publicly declared all sealed proposals or bids offered for doing the following work, to-wit:

All the Street work described in Resolution of Intention No. 17420, adopted by the Common Council on June 1, 1914, and on file in the office of the City Clerk of said City, for the improvement of

KANSAS STREET, from the South line of Lincoln Avenue to the South line of El Cajon Avenue.

For a description of the work reference is hereby made to Resolution of Intention No. 17420.

All of said Street work to be done according to and as shown upon the plans, drawings and typical cross-sections and specifications contained in Document No. 75284, on file in the office of the City Clerk of said City, and copies of which are on file in the office of the City Engineer of said City; and by reference thereto all the said plans, drawings and typical cross-sections and specifications contained in said Document No. 75284 are incor-

porated herein and made a part hereof.

The costs and expenses of said work and improvement are to be assessed upon the district which is more particularly described in said Resolution of Intention No. 17420.

The said Common Council determined that serial bonds to extend over a period of nine years from the second day of January next succeeding their issuance, bearing interest at the rate of seven per cent. per annum shall be issued to represent assessments of twenty-five dollars or over for the costs of said work or improvement.

For further particulars, reference is hereby made to said Resolution No. 17420.

Said Common Council hereby rejects all of said proposals or bids, except the next herein mentioned, and hereby awards the contract for said work to the lowest, regular, responsible bidder, to-wit: To C. L. HYDE CONSTRUCTION COMPANY at the prices specified in its bid for said work, on file in the office of the Clerk of said City of San Diego, to-wit: Excavation, per cubic yard, Fifty Cents (50 g); Embankment, per cubic yard, One Cent (1 g); Paving, per square foot, Three and Four-tenths cents (3-4/10 g); Cement sidewalk, per square foot, Twelve cents (12 g); Cement curb, per lineal foot, Thirty-eight cents (38 g).

The Clerk of said City of San Diego is hereby directed to post a notice of this award conspicuously for five days on or near the chamber door of the said Common Council, and also to cause said notice to be published for two days in The Evening Tribune, a daily newspaper published and circulated and of general circulation, in said City of San Diego, and hereby designated for that purpose.

Passed and adopted by the said Common Council of the said City of San Diego, California, this 28th day of September, 1914, by the following vote, to-wit:

AYES -- COUNCILMEN Schmidt, Manney, Benbough, Adams and Fay.

NOES---NONE.

ABSENT-NONE.

Herbert R. Fay,

President of the Common Council of the City of San Diego, California.

The foregoing Resolution of Award was thereupon approved by the said Common Council of the said City of San Diego, California, this 28th day of September, 1914, by the following vote, to-wit:

AYES --- COUNCILMEN Schmidt, Manney, Benbough, Adams and Fay.

NOES --- NONE.

ABSENT-NONE.

being a three-fourths vote of said Common Council.

Herbert R. Fay,

President of the Common Council of the City of San Diego, California.

I HEREBY CERTIFY that the above and foregoing is a full, true and correct copy of Resolution No. 18254 of the resolutions of the City of San Diego, California, as adopted by the Common Council of said City on the 28th day of September, 1914, and as appreved by the Mayor-ef-said-City-on-the-28th-day-of-September, 1914.

Allen H. Wright,

City Clerk of the City of San Diego, California.

By Jacques Deputy.

RESOLUTION OF AWARD NO. 18255.

RAY STREET.

RESCLVED, that the Common Council of the City of San Diego, California, having in open session on the 23rd day of September, 1914, opened, examined and publicly declared all

sealed proposals or bids offered for doing the following work, to-wit:

All the street work described in Resolution of Intention No. 17650, adopted by the Common Council on June 29, 1914, and on file in the office of the City Clerk of said City, for the improvement of RAY STREET, in said City, from the north line of Dwight Street produced westerly to the north line of Upas Street produced easterly.

For a description of the work reference is hereby made to said Resolution of Intention No. 17650.

All of said street work to be done according to the specifications therefor contained in Ordinance No. 3510 of the ordinances of said City, and according to and as shown upon the plans, drawings, and typical cross-sections and specifications contained in Document No. 77637 on file in the office of the City Clerk of said City, and copies of which are on file in the office of the City Engineer of said City; and by reference thereto all said specifications contained in Ordinance No. 3510, and said plans, drawings and typical cross-sections and specifications contained in Document No. 77637, are incorporated herein and made a part hereof.

The costs and expenses of said work and improvement are to be assessed upon the district which is more particularly described in said Resolution of Intention No. 17650.

The said Common Council determined that serial bonds to extend over a period of nine years from the second day of January next succeeding their issuance, bearing interest at the rate of seven per cent. per annum, shall be issued to represent assessments of twenty-five Collars or over for the costs of said work or improvement.

For further particulars reference is hereby made to said Resolution of Intention No. 17650.

Said Common Council hereby rejects all of said proposals or bids, except the next herein mentioned, and hereby awards the contract for said work to the lowest, regular, responsible bidder, to-wit: To D. R. MCDONALD at the prices specified in HIS bid for said work, on file in the office of the Clerk of said City of San Diego, to-wit: Excavation, per cubic yard, forty-four Cents (44¢); Embankment, per cubic yard, One Cent (1¢).

The Clerk of said City of San Diego is hereby directed to post a notice of this award conspicuously for five days on or near the chamber door of the said Common Council, and also to cause said notice to be published for two days in The Evening Tribune, a daily newspaper published and directled and of general circulation, in said City of San Diego, and hereby designated for that purpose.

Passed and adopted by the said Common Council of the said City of San Diego, California, this 28th day of September, 1914, by the following vote, to-wit:

AYES --- COUNCILMEN Schmidt, Manney, Benbough, Adams and Fay.

NOES---NONE.

ABSENT-NONE.

Herbert R. Fay,

President of the Common Council of the City of San Diego, California.

The foregoing Resolution of Award was thereupon approved by the said Common Council of the said City of San Diego, California, this 28th day of September, 1914, by the following vote, to-wit:

AYES --- COUNCILMEN Schmidt, Manney, Benbough, Adams and Fay.

NOES---N ONE.

ABSENT-NONE.

being a three-fourths vote of said Common Council.

Herbert R. Fay,

President of the Common Council of the City of

San Diego, California.

I HEREBY CERTIFY that the above and foregoing is a full, true and correct copy of Resolution No. 18255 of the resolutions of the City of San Diego, California, as adopted by the Common Council of said City on the 28th day of September, 1914.

Allen H. Wright,

City Clerk of the City of San Diego, California.

By Magnes Depu

RESOLUTION OF AWARD NO. 18256.

SEWER IN GLENWOOD DRIVE.

RESOLVED, that the Common Council of the City of San Diego, California, having in open session on the 23rd day of September, 1914, opened, examined and publicly declared all sealed proposals or bids offered for doing the following work, to-wit:

The construction of a six-inch salt glazed vitrified pipe sewer, 450 feet in length, together with one brick manhole and accessories therein, in Glenwood Drive, in said City, said sewer commencing at the termination of the present sewer line at the intersection of the Northeasterly line of India Street with the center line of Glenwood Drive, and running thence Northeasterly and Northerly in said Glenwood Drive to a point 40 feet Southwesterly from the Southwesterly line of State Street; all as shown upon and according to the plans, drawings and typical cross-sections and specifications therefor contained in Document No. 76408, on file in the office of the City Clerk, of said City, and copies of which are on file in the office of the City Engineer of said City.

All of said plans, drawings and typical cross-sections and specifications contained in said Document No. 76408 are, by reference thereto incorporated herein and made a part hereof.

The costs and expenses of said work and improvement are to be assessed upon the district which is more particularly described in Resolution of Intention No. 17685, on file in the office of the City Clerk of said City.

For further particulars and a description of said assessment district, reference is hereby made to said Resolution of Intention No. 17685.

All of said improvement to be made and said work to be done under and in conformity with that certain Act of the Legislature of the State of California known as the "Vrocman Act."

Said Common Council hereby rejects all of said proposals or bids, except the next herein mentioned, and hereby awards the contract for said work to the lowest, regular, responsible bidder, to-wit: To A. C. HOSE at the prices specified in his bid for said work, on file in the office of the Clerk of said City of San Diego, to-wit: Sewer, complete, Three Hundred Twenty-five Dollars (\$325.00).

The Clerk of said City of San Diego is hereby directed to post a notice of this award conspicuously for five days on or near the chamber door of the said Common Council, and also to cause said notice to be published for two days in The Evening Tribune, a daily newspaper published and circulated and of general circulation, in said City of San Diego, and hereby designated for that purpose.

Passed and adopted by the said Common Council of the said City of San Diego, California, this 28th day of September, 1914, by the following vote, to-wit:

AYES -- COUNCILMEN Schmidt, Manney, Benbough, Adams and Fay.

NOES --- NONE.

ABSENT-NONE.

Herbert R. Fay,

President of the Common Council of the City of

San Diego, California.

The foregoing Resolution of Award was thereupon approved by the said Common Council of the said City of San Diego, California, this 28th day of September, 1914, by the following vote, to-wit:

AYES --- COUNCILMEN Schmidt, Manney, Benbough, Adams and Fay.

NOES---NONE.

ABSENT-NONE.

being a three-fourths vote of said Common Council.

Herbert R. Fay.

President of the Common Council of the City of San Diego, California.

I HEREBY CERTIFY that the above and foregoing is a full, true and correct copy of Resolution No. 18256 of the resolutions of the City of San Diego, California, as adopted by the Common Council of said City on the 28th day of September, 1914.

Allen H. Wright,

City Clerk of the City of San Diego, California.

y Telacques De

RESOLUTION NO. 18257.

BE IT RESOLVED by the Common Council of the City of San Diego, as follows:

That the San Diego Consolidated Gas & Electric Company be and it is hereby granted permission to trim trees which are interferring with the transmission of electricity to consumers on the following streets:

On the south side of Broadway between 14th and 15th Streets;

On the west side of 3rd Street between Beech and Cedar Streets;

On the west side of Front Street between Juniper and Kalmia Streets;

On the west side of Fourth Street between Olive and Palm Streets.

RESOLUTION NO. 18258.

BE IT RESOLVED by the Common Council of the City of San Diego, as follows:

That W. C. Carse be and he is hereby dismissed from the Police Department of said City, for the good of the service, according to recommendation of the Chief of Police and the Superintendent of Police, contained in Document No. 81656, on file in the office of the City Clerk of said City.

RESOLUTION NO. 18259.

BE IT RESOLVED by the Common Council of the City of San Diego, as follows:

That the Department of Finance, Ways and Means be and it is hereby authorized and directed to pass the claim of Trounce & Stoecker for \$991.88, as recommended in Document No. 81672, on file in the office of the City Clerk, said sum being due on their contract for the construction of a storm drain across the tide lands.

RESOLUTION NO. 18260.

BE IT RESOLVED by the Common Council of the City of San Diego, as follows:

That the Department of Water be and it is hereby authorized and directed to make the following extensions of mains in said City, to-wit:-

2" main in Richmond Street from the north line of University Avenue to the north 40 feet of lots 10 and 11, block 189 of University Heights Addition, approximately 100 feet.

2" main in Orchard Street, from 150 feet E of E line of Ebers Street to Lots 8 and 9, Block 18, Ocean Beach Addition, approximately 50 feet.

RESOLUTION NO. 18261.

BE IT RESOLVED by the Common Council of the City of San Diego, as follows:

That permission be and it is hereby granted D. W. McLain to conduct an auction of second hand goods and furniture at 639 6th Street, Monday, September the 28th, 1914, subject to the approval of the Police Department.

RESOLUTION NO. 18262.

BE IT RESOLVED by the Common Council of the City of San Diego, as follows:

That permission be and it is hereby granted W. E. Snelling to hold an auction sale of household goods and furniture at 745 7th Street, and automobile at 917 3rd Street, same to be held September the 28th and 29th, 1914, subject to regulation by the Department of Police.

RESOLUTION NO. 18264.

BE IT RESOLVED, By the Common Council of the City of San Diego, as follows:

That the Auditor be and he is hereby authorized and directed to issue the following licenses, subject to regulation by the Police Department, and subject to revocation at any time for cause:-

R, E. Wells, Auto Stand at northeast corner 2nd and Broadway.

W. C. Greenleaf, " & 4th Street between C and Broadway.

F. N. Hird, "" 7th and Broadway.

J. C.Pine, "4th between Plaza and E

R. D. Shepley, 5th and B Streets

Jim Rafferty, northwest corner 6th and Broadway

Byron J. Walters "5th and H Streets

J. W. Bailey " 114 West Broadway

J. Smith, Junk Collector

L. Dubinsky

Lum Cheng, Fruit and vegetables

Emma Dornberger, Lunch Stand Southwest corner 5th and I Streets

H. W. Ellis, Express stand 3rd and E Streets

A. W. Ellis, Free License Sell automobile cleaner and polish.

RESOLUTION NO. 18263.

BE IT RESCLVED by the Common Council of the City of San Diego, as follows:

That the Auditor be and he is hereby authorized and directed to issue a Wholesale Liquor License to the San Diego Wholesale Company at 268 Fifth Street, between K and L Street, as a change of location from 355 Sixth Street, subject to regulation by the Police Department, and subject to revocation at any time for cause.

RESOLUTION NO. 18265.

BE IT RESOLVED by the Common Council of the City of San Diego, as follows:

That the City Engineer of said City is hereby directed to furnish this Common Council with a description of the exterior boundaries of the district of lands to be affected and benefited by, and to be assessed to pay the costs, damages and expenses of, the closing of ten feet on each side of Hensley Street in said City of San Diego, from the south line of M Street to a point 100 feet, more or less, south from the south line of N Street, said point being the northerly line of Pueblo Lot 1158.

RESOLUTION NO. 18266.

BE IT RESOLVED by the Common Council of the City of San Diego, as follows:

The City Engineer is hereby directed to furnish this Common Council with plans, drawings and typical cross-sections and specifications for the paving and otherwise improving of 14th Street, in said City, from the south line of A Street to the north line of C Street.

RESOLUTION NO. 18267.

BE IT RESOLVED by the Common Council of the City of San Diego, as follows:

The City Engineer is hereby directed to furnish this Common Council with a description of the exterior boundaries of the district of lands in said city to be affected and benefited by, and to be assessed to pay the costs and expenses of the paving of 14th Street, between the south line of A Street and the north line of C Street, in said City of San Diego.

RESOLUTION NO. 18268.

BE IT RESOLVED by the Common Council of the City of San Diego, as follows:

That the City Engineer of said City is hereby directed to furnish this Common Council with a description of the exterior boundaries of the district of lands to be affected and benefited by, and to be assessed to pay the costs, damages and expenses of, the closing of a portion of Aliso Street, in said City of San Diego, as described in Document No. 79333, on file in the office of the City Clerk of said City.

RESOLUTION NO. 18269.

BE IT RESOLVED by the Common Council of the City of San Diego, as follows:

That the Department of Water be and hereby is authorized to refund the sum of \$.50 to Nicola Detura on account of duplicate collection on shut off order applying to premises 3835 at/Woolman Avenue, as per Refund Order No. R64.

RESOLUTION NO 18270.

BE IT RESOLVED by the Common Council of the City of San Diego, as follows:

That the diagram of the property affected or benefited by the proposed work or improvement to be done on FIFTH STREET, from the south line of A Street to the north line of L Street, in said City of San Diego, as described in Resolution No. 17213, and to be assessed to pay the expenses thereof, which said diagram has been made by the City Engineer of the City of San Diego, California, pursuant to directions from this Common Council, and which said diagram is dated September 30, 1914, be, and the same hereby is approved.

And the Clerk of said city is directed at the same time of this approval, to certify the fact and date thereof, and to immediately deliver said diagram so certified to the Superintendent of Streets of said city.

I HEREBY CERTIFY that the above and foregoing are full, true and correct copies of Resolutions Nos. 18257, 18258, 18259, 18260, 18261, 18262, 18263, 18264, 18265, 18266, 18267, 18268, 18269 and 18270 of the resolutions of the City of San Diego, California, as adopted by the Common Council of said City on the 30th day of September, 1914.

Allen H. Wright,

City Clerk of the City of San Diego, California.

By Magaels Deputy

RESOLUTION OF INTENTION NO. 18271.

F Street.

BE IT RESOLVED By the Common Council of the City of San Diego, that the public interest and convenience of said city require the closing up of a portion of the street hereinafter mentioned; and,

BE IT FURTHER RESOLVED, that it is the intention of said Common Council to order the closing up of F STREET, in said City, from the east line of Thirty-third Street to the east-erly end of said F Street.

That it is not deemed necessary that any land be taken therefor.

That the exterior boundaries of the district of lands in said City to be affected by said work and improvement, and to be assessed to pay the damages, costs and expenses thereof, are described as follows, to-wit:

Beginning at a point on the east line of 33rd Street distant 140 feet north from the north line of F Street; thence east on a line parallel to and distant 140 feet north from the north line of F Street to an intersection with the east line of Sunnydale; thence south along the east line of Sunnydale to a point distant 140 feet south from the south line of F Street; thence west on a line parallel to and distant 140 feet south from the south line of F Street to an intersection with the east line of 33rd Street; thence north along the east line of 33rd Street to the point or place of beginning; excepting therefrom all public streets, roads, alleys, avenues and highways.

That THE EVENING TRIBUNE, a daily newspaper published and circulated, and of general circulation, in the said City of San Diego, be and it is hereby designated as the newspaper in which the Street Superintendent of said City shall cause to be published, in the manner and form required by law, notice of the passage of this Resolution of Intention, and the said Street Superintendent is hereby directed to cause notices of the passage of this resolution to be posted in the manner and form required by law, and to cause a notice similar in substance to be published in said newspaper for a period of ten days in the manner required by law.

Passed and adopted by the said Common Council of the said City of San Diego, California, this 30th day of September, 1914, by the following vote, to-wit:

AYES---COUNCILMEN Schmidt, Manney, Benbough, Adams and Fay.

NOES---NONE.
ABSENT-NONE.

Herbert R. Fay,

President of the Common Council of the City of San Diego, California.

I HEREBY CERTIFY that the above and foregoing Resolution of Intention was passed by the Common Council of the said City of San Diego, at the time and by the vote above stated.

Allen H. Wright,

City Clerk of the City of San Diego, California, and Ex-Officio Clerk of the Common Council of the said City of San Diego.

(SEAL)

.By W. E. Bartlett Deputy.

I HEREBY CERTIFY that the above and foregoing is a full, true and correct copy of Resolution No. 18271 of the resolutions of the City of San Diego, California, as adopted by the Common Council of said City on the 30th day of September, 1914.

Allen H. Wright,

City Clerk of the City of San Diego, California.

By Macques Deputy

RESOLUTION OF INTENTION NO. 18272.

Alley in block 68, University Heights.

BE IT RESOLVED By the Common Council of the City of San Diego, that the public interest and convenience of said city require the closing up of the alley hereinafter mentioned; and,

BE IT FURTHER RESOLVED, that it is the intention of said Common Council to order the closing up of the alley in block 68, of University Heights, in the City of San Diego, California.

That it is not deemed necessary that any land be taken therefor.

That the exterior boundaries of the district of lands in said City to be affected and benefited by said work and improvement, and to be assessed to pay the damages, costs and expenses thereof, are described as follows, to-wit:

Beginning at the intersection of the south line of Monroe Avenue with the west line of Idaho Street; thence south along the west line of Idaho Street to an intersection with the north line of Meade Street; thence west along the north line of Meade Street to an intersection with the east line of Oregon Street; thence north along the east line of Oregon Street to an intersection with the south line of Monroe Avenue; thence east along the south line of Monroe Avenue to the point or place of beginning; excepting therefrom all public streets, roads, alleys, avenues and highways.

That THE EVENING TRIBUNE, a daily newspaper published and circulated, and of general circulation, in the said City of San Diego, be and it is hereby designated as the newspaper in which the Street Superintendent of said City shall cause to be published, in the manner and form required by law, notice of the passage of this Resolution of Intention, and the said Street Superintendent is hereby directed to cause notices of the passage of this resolution to be posted in the manner and form required by law, and to cause a notice similar in substance to be published in said newspaper for a period of ten days in the manner required by law.

Passed and adopted by the said Common Council of the said City of San Diego, California, this 30th day of September, 1914, by the following vote, to-wit:

AYES---COUNCILMEN Schmidt, Manney, Benbough, Adams and Fay.

NOES---NONE.

ABSENT-NONE.

Herbert R. Fay,

President of the Common Council of the City of San Diego, California.

I HEREBY CERTIFY that the above and foregoing Resolution of Intention was passed by the Common Council of the said City of San Diego, at the time and by the vote above stated.

Allen H. Wright,

City Clerk of the City of San Diego, California, and Ex-Officio
Clerk of the Common Council of the said City of San Diego

(SEAL)

By W. E. Bartlett Deputy.

I HEREBY CERTIFY that the above and foregoing is a full, true and correct copy of Resolution No. 18272 of the resolutions of the City of San Diego, California, as adopted by the Common Council of said City on the 30th day of September, 1914.

Allen H. Wright,

City Clerk of the City of San Diego, California.

By Macques Depu

RESOLUTION OF INTENTION NO. 18273.

Brookes Avenue.

BE IT RESOLVED By the Common council of the City of San Diego, that the public interest and convenience of said city require the closing up of a portion of the street hereinafter mentioned; and,

BE IT FURTHER RESOLVED, that it is the intention of said Common Council to order the closing up of ten feet on each side of BROOKES AVENUE, in said City, from the east line of Richmond Street to the west line of Park Boulevard.

That it is not deemed necessary that any land be taken therefor.

That the exterior boundaries of the district of lands in said City to be affected by said work and improvement, and to be assessed to pay the damages, costs and expenses thereof, are described as follows, to-wit:

Beginning at a point on the east line of Richmond Street distant 150 feet north from the north line of Brookes Avenue; thence east on a line parallel to and distant 150 feet north from the north line of Brookes Avenue to an intersection with the west line of Park Boulevard; thence south along the west line of Park Boulevard to a point on the west line of Park Boulevard distant 150 feet south from the south line of Brookes Avenue; thence west on a line parallel to and distant 150 feet south from the south line of Brookes Avenue to an intersection with the east line of Richmond Street; thence north along the east line of Richmond Street to the point or place of beginning; excepting therefrom all public streets, roads, alleys, avenues and highways.

That THE EVENING TRIBUNE, a daily newspaper published and circulated, and of general circulation, in the said City of San Diego, be and it is hereby designated as the newspaper in which the Street Superintendent of said City shall cause to be published, in the manner and form required by law, notice of the passage of this Resolution of Intention, and the said Street Superintendent is hereby directed to cause notices of the passage of this resolution to be posted in the manner and form required by law, and to cause a notice similar in substance to be published in said newspaper for a period of ten days in the manner required by law.

Passed and adoptedby the said Common Council of the said City of San Diego, California, this 30th day of September, 1914, by the following vote, to-wit:

AYES---COUNCILMEN Schmidt, Manney, Benbough, Adams and Fay.

NOES---NONE.

ABSENT-NONE.

Herbert R. Fay,

President of the Common Council of the City of San Diego, California.

I HEREBY CERTIFY that the above and foregoing Resolution of Intention was passed by the Common Council of the said City of San Diego, at the time and by the vote above stated.

Allen H. Wright,

City Clerk of the City of San Diego, California, and Ex-Officio Clerk of the Common Council of the said City of San Diego.

(SEAL)

By W. E. Bartlett Deputy.

I HEREBY CERTIFY that the above and foregoing is a full, true and correct copy of Resolution No. 18273 of the resolutions of the City of San Diego, California, as adopted by the Common Council of said City on the 30th day of September, 1914.

Allen H. Wright.

City Clerk of the City of San Diego, California.

r Talquels Deputy

RESOLUTION OF INTENTION NO. 18274.

Hawk Street.

BE IT RESOLVED By the Common Council of the City of San Diego, that the public interest and convenience of said city require the closing up of a portion of the street hereinafter mentioned; and,

BE IT FURTHER RESOLVED, that it is the intention of said Common Council to order the closing up of ten feet on each side of HAWK STREET, in said City, from the southerly line of Washington Street to the south line of Arnold & Choate's Addition.

That it is not deemed necessary that any land be taken therefor.

That the exterior boundaries of the district of lands in said City to be affected by said work and improvement, and to be assessed to pay the damages, costs and expenses thereof, are described as follows, to-wit:

Beginning at a point on the south line of Washington Street distant 100 feet east from the east line of Hawk Street; thence south on a line parallel to and distant 100 feet east from the east line of Hawk Street to an intersection with the south line of Arnold & Choate's Addition to a point distant 100 feet west from the west line of Hawk Street; thence north on a line parallel to and distant 100 feet west from the west line of Hawk Street to an intersection with the south line of Washington Street; thence east along the south line of Washington Street to an intersection with the west line of Hawk Street; thence easterly to an intersection of the south line of Washington Street with the east line of Hawk Street; thence east along the south line of Washington Street to the point or place of beginning; excepting therefrom all public streets, roads, alleys, avenues and highways.

That THE EVENING TRIBUNE, a daily newspaper published and circulated, and of general circulation, in the said City of San Diego, be and it is hereby designated as the newspaper in which the Street Superintendent of said City shall cause to be published, in the manner and form required by law, notice of the passage of this Resolution of Intention, and the said Street Superintendent is hereby directed to cause notices of the passage of this resolution to be posted in the manner and form required by law, and to cause a notice similar in substance to be published in said newspaper for a period of ten days in the manner required by law.

Passed and adopted by the said Common Council of the said City of San Diego, California, this 30th day of September, 1914, by the following vote, to-wit:

AYES---COUNCILMEN Schmidt, Manney, Benbough, Adams and Fay.

NOES---NONE.

ABSENT-NONE.

Herbert R. Fay,

President of the Common Council of the City of San Diego, California.

I HEREBY CERTIFY that the above and foregoing Resolution of Intention was passed by the Common Council of the said City of San Diego, at the time and by the vote above stated.

Allen H. Wright,

City Clerk of the City of San Diego, California, and Ex-Officio

Clerk of the Common Council of the said City of San Diego

(SEAL)

By W. E. Bartlett Deputy.

I HEREBY CERTIFY that the above and foregoing is a full, true and correct copy of Resolution No. 18274 of the resolutions of the City of San Diego, California, as adopted by the Common Council of said City on the 30th day of September, 1914.

Allen H. Wright,
City Clerk of the City of San Diego, California.

By Malques

_Deput y.

RESOLUTION OF INTENTION NO. 18275.

Adams Avenue.

BE IT RESOLVED By the Common Council of the City of San Diego, that the public interest and convenience of said city require the closing up of a portion of the street hereinafter mentioned; and,

BE IT FURTHER RESOLVED, that it is the intention of said Common Council to order the closing up of those portions of Adams Avenue, in said City of San Diego, formerly known and designated as Golden Gate Avenue, on that certain map of University Heights numbered 558 and filed in the office of the County Recorder on the 6th day of August, 1888, described as follows, to-wit:

lst. Beginning at the intersection of the southerly line of the said Adams Avenue, formerly Golden Gate Avenue, with the east line of the alley running north and south through block 27 of the said University Heights; thence running 11.52 feet to a point; thence curving to the right from a tangent north 66° 10' east with a radius of 100 feet through an angle of 11° 02' for a distance of 19.25 feet to a point on the southerly line of the said Adams Avenue, formerly known as Golden Gate Avenue; thence running southwesterly along the southerly line of the said Adams Avenue, formerly known as Golden Gate Avenue for a distance of 25.3 feet to the point of beginning.

2nd. Beginning at the intersection of the southerly line of the said Adams Avenue, formerly known as Golden Gate Avenue, with the west line of Campus Avenue; thence running southwesterly along the southerly line of said Adams Avenue, formerly Golden Gate Avenue, 74.9 feet to a point; thence running west 33.39 feet to a point; thence curving to the left with a radius of 140 feet through an angle of 29° 38' for a distance of 72.41 feet to a point; thence curving to the left with a radius of 395 feet through an angle of 21° 10' for a distance of 145.92 feet to a point; thence running south 81° 32' west tangent to the last described curve 0.76 feet to a point; thence curving to the left with a radius of 80 feet through an angle of 36° 50' for a distance of 51.43 feet to a point; thence curving to the right with a radius of 40 feet through an angle of 45° 10' for a distance of 31.53 feet to the intersection of the southerly line of the said Adams Avenue, formerly Golden Gate Avenue, with the west line of Cleveland Avenue; thence running north along the prolonged west line of Cleveland Avenue prolonged northerly to the northerly line of the said Adams Avenue, formerly Golden Gate Avenue; thence running northeasterly along the northerly line of the said Adams Avenue, formerly Golden Gate Avenue, to the intersection with the west line of Campus Avenue; thence running south along the west line of Campus Avenue prolonged southerly to the place of beginning.

That it is not deemed necessary that any land be taken therefor.

That the exterior boundaries of the district of lands in said City to be affected by said work and improvement, and to be assessed to pay the damages, costs and expenses thereof, are described as follows, to-wit:

Beginning at a point on the west line of Campus Avenue distant 200 feet north from the north line of Madison Avenue; thence west on a line parallel to and distant 200 feet north from the north line of Madison Avenue to an intersection with the west line of Cleveland Avenue; thence north along the west line of Cleveland Avenue produced north to an intersection with the north line of Pueblo Lot E; thence east along the north line of said Pueblo Lot E to an intersection with the west line of Campus Avenue; thence south along the west line of Campus Avenue to the point or place of beginning; excepting therefrom all public streets, roads, alleys, avenues and highways.

That THE EVENING TRIBUNE, a daily newspaper published and circulated, and of general circulation, in the said City of San Diego, be and it is hereby designated as the newspaper in which the Street Superintendent of said City shall cause to be published, in the manner

and form required by law, notice of the passage of this Resolution of Intention, and the said Street Superintendent is hereby directed to cause notices of the passage of this resolution to be posted in the manner and form required by law, and to cause a notice similar in substance to be published in said newspaper for a period of ten days in the manner required by law.

Passed and adopted by the said Common Council of the said City of San Diego, California, this 30th day of September, 1914, by the following vote, to-wit:

AYES --- COUNCILMEN Schmidt, Manney, Benbough, Adams and Fay.

NOES---NONE.

ABSENT-NONE.

Herbert R. Fay.

President of the Common Council of the City of San Diego, California.

I HEREBY CERTIFY that the above and foregoing Resolution of Intention was passed by the Common Council of the said City of San Diego, at the time and by the vote above stated.

Allen H. Wright,

City Clerk of the City of San Diego, California, and Ex-Officio Clerk of the Common Council of the said City of San Diego.

(SEAL)

By W. E. Bartlett Deputy.

I HEREBY CERTIFY that the above and foregoing is a full, true and correct copy of Resolution No. 18275 of the resolutions of the City of San Diego, California, as adopted by the Common Council of said City on the 30th day of September, 1914.

Allen H. Wright,

City Clerk of the City of San Diego, California.

By Deputy.

RESOLUTION OF INTENTION NO. 18276.

Kline Street.

BE IT RESOLVED By the Common Council of the City of San Diego, that the public interest and convenience of said city require the closing up of a portion of the street hereinafter mentioned; and,

BE IT FURTHER RESOLVED, that it is the intention of said Common Council to order the closing up of KLINE STREET, in said City of San Diego, between the easterly line of Cuvier Street and the westerly line of Draper Street.

That it is not deemed necessary that any land be taken therefor.

That the exterior boundaries of the district of lands in said City to be affected by said work and improvement, and to be assessed to pay the damages, costs and expenses thereof, are described as follows, to-wit:

Beginning at a point on the easterly line of Cuvier Street distant 25 feet northerly from the northerly line of Kline Street; thence easterly on a line parallel to and distant 25 feet northerly from the northerly line of Kline Street to an intersection with the westerly line of Draper Street; thence southerly along the westerly line of Draper Street to a point distant 25 feet southerly from the southerly line of Kline Street; thence westerly on a line parallel to and distant 25 feet southerly from the southerly line of Kline Street to an intersection with the easterly line of Cuvier Street; thence northerly along the easterly line of Cuvier Street to the point or place of beginning; excepting therefrom all public streets, roads, alleys, avenues and highways.

That THE EVENING TRIBUNE, a daily newspaper published and circulted, and of general circulation, in the said City of San Diego, be and it is hereby designated as the newspaper in which the Street Superintendent of said City shall cause to be published, in the manner

and form required by law, notice of the passage of this Resolution of Intention, and the said Street Superintendent is hereby directed to cause notices of the passage of this resolution to be posted in the manner and form required by law, and to cause a notice similar in substance to be published in said newspaper for a period of ten days in the manner required by law.

Passed and adopted by the said Common Council of the said City of San Diego, California, this 30th day of September, 1914, by the following vote, to-wit:

AYES---COUNCILMEN Schmidt, Manney, Benbough, Adams and Fay.

NOES---NONE.

ABSENT -NONE.

Herbert R. Fay,

President of the Common Council of the City of San Diego, California.

I HEREBY CERTIFY that the above and foregoing Resolution of Intention was passed by the Common Council of the said City of San Diego, at the time and by the vote above stated.

· Allen H. Wright,

City Clerk of the City of San Diego, California, and Ex-Officio Clerk of the Common Council of the said City of San Diego.

(SEAL)

By W. E. Bartlett Deput y.

I HEREBY CERTIFY that the above and foregoing is a full, true and correct copy of Resolution No. 18276 of the resolutions of the City of San Diego, California, as adopted by the Common Council of said City on the 30th day of September, 1914.

Allen H. Wright,

City Clerk of the City of San Diego, California.

By Ha Jacques Deputy.

RESOLUTION ORDERING WORK NO. 18277.

Hunter Street.

RESOLVED, by the Common Council of the City of San Diego, California, that the public interest and convenience of said City require the work hereinafter described to be done, and the time prescribed during which objections to said work and improvement might be made having expired, and no objection thereto having been made, and said Common Council hereby finding that no assessment is necessary therefor:

NOW, THEREFORE, the said Common Council hereby orders the following work to be done in said city, to-wit:

The closing up of Hunter Street, in said City, from the east line of Randolph Street to a point distant 160 feet west from the west line of Jackdaw Street.

And said portion of said Hunter Street is hereby closed.

Passed and adopted by the said Common Council of the said City of San Diego, California, this 30th day of September, 1914, by the following vote, to-wit:

AYES --- COUNCILMEN Schmidt, Manney, Benbough, Adams and Fay.

NOES---NONE.

ABSENT-NONE.

Herbert R. Fay,

President of the Common Council of the City of San Diego, California.

I HEREBY CERTIFY that the above and foregoing Resolution was passed by the Common Council of the said City of San Diego, at the time and by the vote, above stated.

Allen H. Wright,

City Clerk of the City of San Digo, California, and Ex-Officio

Clerk of the Common Council of the City of San Diego.

(SEAL)

By W. E. Bartlett Deputy

I HEREBY CERTIFY that the above and foregoing is a full, true and correct copy of Resolution No. 1827% of the resolutions of the City of San Diego, California, as adopted by the Common Council of said City on the 30th day of September, 1914.

Allen H. Wright,

City Clerk of the City of San Diego, California.

By Magnes Deputy.

RESOLUTION NO. 18278.

A RESOLUTION GRANTING FRANK J. RAIBLE PERMISSION TO EMPTY THE CONTENTS OF CESSPOOLS AND SEPTIC TANKS IN THE CITY OF SAN DIEGO INTO THE SEWER SYSTEM OF SAID CITY.

WHEREAS, Frank J. Raible is about to enter into the business of cleaning and emptying cess pools and septic tanks in the City of San Diego; and

WHEREAS, the said Frank J. Raible is desirous of emptying the contents of said septic tanks and cess pools into the public sewers of the City of San Diego, and it appearing to the Common Council that the disposal of said contents in the manner aforesaid would be of benefit to the said City of San Diego, NOW THEREFORE,

BE IT RESOLVED, By the Common Council of the City of San Diego, as follows:

That permission be and is hereby granted Frank J. Raible to empty the contents of cess pools and septic tanks into the public sewers of the City of San Diego, under the direction and supervision of the Assistant Superintendent of the Department of Sewers of said City; oprovided, however,

- 1. That the contents of said tanks or pools shall not be dumped near the head of any sewer line nor in any sewer where there is not sufficient flow to prevent stop-ups.
- 2. That in case a stop-up is caused by discharging contents of said tanks or pools into a city sewer, said Frank J. Raible shall pay the actual cost of removing the obstruction.
- 3. Man holes used by said Frank J. Raible shall be left in a clean and sanitary condition.

Passed and adopted by the said Common Council of the said City of San Diego, California, this 30th day of September, 1914, by the following vote, to-wit:

AYES --- COUNCILMEN Schmidt, Manney, Benbough, Adams and Fay.

NOES---NONE.

ABSENT-NONE.

Herbert R. Fay,

President of the Common Council of the City of San Diego, California.

I HEREBY CERTIFY that the above and foregoing Resolution was passed by the Common Council of the said City of San Diego, at the time and by the vote, above stated.

Allen H. Wright,

City Clerk of the City of San Diego, California, and Ex-Officio Clerk of the Common Council of the City of San Diego.

(SEAL)

By W. E. Bartlett Deputy.

I HEREBY CERTIFY that the above and foregoing is a full, true and correct copy of Resolution No. 18278 of the resolutions of the City of San Diego, California, as adopted by the Common Council of said City on the 30th day of September, 1914.

Allen H. Wright,

City Clerk of the City of San Diego, California.

y Yalaaguls Deput

RESOLUTION NO. 18279.

"接""克朗斯"等""二元精"的"二

BE IT RESOLVED by the Common Council of the City of San Diego, as follows:

That the City Engineer is hereby directed to furnish the Common Council with a diagram of the property affected and benefited by the work and improvement on FIRST STREET, between Laurel Street and a point 210 feet north of the north line of Laurel Street, as particularly described in Resolution of Intention No. 17422 and to be assessed to pay the expenses thereof.

RESOLUTION NO. 18280.

BE IT RESOLVED, By the Common Council of the City of San Diego as follows:

That the diagram of the property affected or benefited by the proposed work or improvement to be done on FIRST STREET, from Laurel Street to a point 210 feet north from the north line of Laurel Street, in said City of San Diego, as described in Resolution No. 17422 and to be assessed to pay the expenses thereof, which said diagram has been made by the City Engineer of the City of San Diego, California, pursuant to directions from this Common Council, and which said diagram is dated September 30, 1914, be, and the same hereby is approved.

And the Clerk of said city is directed at the same time of this approval, to certify the fact and date thereof, and to immediately deliver said diagram so certified to the Superintendent of Streets of said city.

I HEREBY CERTIFY that the above and foregoing are full, true and correct copies of Resolutions Nos. 18279 and 18280 of the resolutions of the City of San Diego, California, as adopted by the Common Council of said City on the 30th day of September, 1914.

Allen H. Wright,

City Clerk of the City of San Diego, California.

By Ya Jarques Deputy.

RESOLUTION NO 18281.

BE IT RESOLVED by the Common Council of the City of San Diego, as follows:

The City Engineer is hereby directed to furnish this Common Council with plans, drawings and typical cross-sections and specifications for the construction of a sewer to serve blocks 139, 149 and 152, of Middletown, to connect with sewer in Glenwood Drive.

Said City Engineer is further directed to furnish a description of the exterior boundaries of the district of lands in said city to be affected and benefited by, and to be assessed to pay the costs and expenses of the construction of said sewer.

RESOLUTION NO. 18282.

BE IT RESOLVED by the Common Council of the City of San Diego, as follows:

The City Engineer is hereby directed to furnish this Common Council with a description of the lands necessary to be taken for the opening and extending of Eighteenth Street, in said City, from Broadway to C Street; and said City Engineer is further directed to furnish a description of the exterior boundaries of the district of lands in said city to be affected and benefited by, and to be assessed to pay the damages, costs and expenses of such opening.

RESOLUTION NO. 18283.

BE IT RESOLVED by the Common Council of the City of San Diego, as follows:

That the City Engineer is hereby directed to furnish the Common Council with a diagram of the property affected and benefited by the work and improvement on GOETHE STREET, between the northwest line of Rosecrans Street and the northwesterly line of Pueblo Lot 198, as particularly described in Resolution of Intention No. 15791, and to be assessed to pay

the expenses thereof.

RESOLUTION NO. 18284.

BE IT RESOLVED by the Common Council of the City of San Diego, as follows:

The City Engineer is hereby directed to furnish this Common Council with plans, drawings and typical cross-sections and specifications for the paving with a concrete pavement, without the asphalt wearing surface, of the southeasterly 25 feet of PALM STREET, in said City, between the northeasterly line of India Street and the southwesterly line of State Street; and from the southwesterly line of State Street to the southwesterly line of Union Street to the full width of said Palm Street.

Said City Engineer is further directed to furnish a description of the exterior boundaries of the district of lands to be affected and benefited by, and to be assessed to pay the costs and expenses of such paying.

RESOLUTION NO. 18285.

BE IT RESOLVED, By the Common Council of the City of San Diego as follows:

That the diagram of the property affected or benefited by the proposed work or improvement to be done on GOETHE STREET, from the northwest line of Rosecrans Street to the northwesterly line of Pueblo Lot 198, in said City of San Diego, as described in Resolution No. 15791, and to be assessed to pay the expenses thereof, which said diagram has been made by the City Engineer of the City of San Diego, California, pursuant to directions from this Common Council, and which said diagram is dated October 5, 1914, be, and the same hereby is approved.

And the Clerk of said city is directed at the same time of this approval, to certify the fact and date thereof, and to immediately deliver said diagram so certified to the Superintendent of Streets of said city.

RESOLUTION NO. 18286.

BE IT RESOLVED by the Common Council of the City of San Diego, as follows:

That the City Engineer is hereby directed to furnish the Common Council with a diagram of the property affected and benefited by the work and improvement on WILLOW STREET, between the southwesterly line of Macaulay Street and the northeasterly line of Canon Street, as particularly described in Resolution of Intention No. 14498 and to be assessed to pay the expenses thereof.

RESOLUTION NO. 18287.

BF IT RESOLVED by the Common Council of the City of San Diego as follows:

That the diagram of the property affected or benefited by the proposed work or improvement to be done on WILLOW STREET, between the southwesterly line of Macaulay Street and the northeasterly line of Canon Street, in said City of San Diego, as described in Resolution No. 14498, and to be assessed to pay the expenses thereof, which said diagram has been made by the City Engineer of the City of San Diego, California, pursuant to directions from this Common Council, and which said diagram is dated October 1, 1914, be, and the same hereby is approved.

And the Clerk of said city is directed at the same time of this approval, to certify the fact and date thereof, and to immediately deliver said diagram so certified to the Superintendent of Streets of said city.

RESOLUTION NO. 18288.

BE IT RESOLVED by the Common Council of the City of San Diego, as follows:

Apply the Common of America, Stephic

That the plat showing the boundaries of the district to be included in the assessment for the work and improvement on GRAND AVENUE, from the westerly line of Pendleton Street to a point 150 feet westerly from the westerly line of Allison Street, in said City, be, and the same is hereby approved; and the City Clerk of said City is hereby directed to file said plat in the office of the City Engineer of said City.

RESOLUTION NO. 18289.

BE IT RESOLVED by the Common Council of the City of San Diego, asfollows:

That the plat showing the boundaries of the district to be included in the assessment for the work and improvement on SEWER in alley between Bancroft Street and 32nd Street, be, and the same is hereby approved; and the city clerk of said city is hereby directed to file said plat in the office of the City Engineer of said city.

RESOLUTION NO. 18290.

FIXING TIME FOR HEARING APPEAL.

BE IT RESOLVED, By the Common Council of the City of San Diego, as follows:

That Wednesday, the 14th day of October, 1914, at two o'clock P. M., in the Council Chamber in the City Hall of the City of San Diego, California, be, and the same hereby are fixed as the time and place for hearing the appeal of Patterson Sprigg, Losen L. Brannon, by G. I. Miller, Agt., Marie A. Morrison, Paul Schulz, Catherine Schulz, Otto L. Osborn, Minnie J. Kane, and Chas. J. Leopold, from the Superintendent of Street's assessment in the matter of the grading and otherwise improving of El Cajon Avenue, in the City of San Diego, California, from the east line of Park Boulevard to the easterly boundary line of said City, as per Resolution of Intantion No. 15191, adopted September 29, 1913, by said Common Council.

And the City Clerk of said City is hereby directed toggive notice of the time and place of hearing said appeal, also of the acts complained of, said notice to be published in The Evening Tribune for a period of five days.

RESOLUTION NO. 18291.

BE IT RESOLVED by the Common Council of the City of San Diego, as follows:

That the Department of Finance, Ways & Means, be and it is hereby authorized to advertise the following personal property for sale at public auction: A lot of 3/4", 1", 2" and 4" condemned pipe, scrap iron, valves, and such other property as may be furnished by the various Departments of the City for sale at said auction.

RESOLUTION NO. 18292.

BE IT RESOLVED by the Common Council of the City of San Diego, as follows:

That the Auditor be and he is hereby authorized and directed to temporarily suspend the Class "B" Restaurant Liquor License now held by Irving M. Pike at Newport and Abbott Streets, Ocean Beach from the 10th day of October, 1914 to January 10th, 1915, on account of delay in the installation of fixtures, etc.

RESOLUTION NO 18293.

BE IT RESOLVED by the Common Council of the City of San Diego, as follows:

That the Auditor be and he is hereby authorized and directed to issue the following licenses, subject to regulation by the Police Department, and subject to revocation at any time for cause:-

George Colbert, free license peanut and popcorn stand at 4th and F Streets.

Jim Rafferty, autovstand, west side 4th Street, between C and B Streets.

Mrs. T. M. Matthews, fruit stand & flowers on Plaza, transfer from J. Curby.

- L. Jacobs, auto stand at 3rd and C Streets.
- G. R. Horton, " " 7th and E Streets,
- Jim Rafferty, " " west side 4th Street, near n. w. cor. of B Street.
- N. R. Greach, dance hall, at Germania Hall.
- R. E. VonOsten, Junk Collector.
- R. S. Pawson, Transfer stand atm928 Columbia Street.

RESOLUTION NO. 18294.

BE IT RESOLVED by the Common Council of the City of San Diego, as follows:

That the Auditor be and he is hereby authorized and directed to issue a Class B

Liquor License to George Lacko and George Clauder at 850 Fourth Street, between E and F

Streets, subject to revocation at any time for cause, and subject to regulation by the

Police Department.

RESOLUTION NO. 18295.

BE IT RESOLVED by the Common Council of the City of San Diego, as follows:

That Resolution No. 18128 of the Resolutions of the City of San Diego, adopted by
the Common Council of said City on the 10th day of September, 1914, be and it is hereby
repealed, and,

That Permission be and it is hereby granted Mary E. Hume, D. E. Hume, Madeline Zeluff, Margaret P. Cotterell, Mrs. Mary Cook, Grace Grenfell, Annie E. Leonard, M. J. Leonard, Charles S. Hamilton, Joe Medeiros, Mr. H. C. Thompson, and Mrs. C. H. Thompson to place a portable school house in the roadway of San Elijo Street, between Kellog Street and the United States Military Reservation, said permission to be for a period of one year, from and after the 5th day of October, 1914.

RESOLUTION NG 18296.

BE IT RESOLVED by the Common Council of the City of San Diego, as follows:

That permission be and it is hereby granted Montgomery M. Moulton to remove a tree

from in front of Lot D. Block 57 of Horton's Addition, known as 831 Ninth Street.

RESOLUTION NO. 18297.

That permission be and it is hereby granted the Automobile Club of Southern California, to place suitable signs in the City of San Diego, directing motorists to the grounds of the San Diego Exposition, said signs to be placed at points subject to the approval of the Superintendent of Streets of said City.

RESOLUTION NO. 18298.

BE IT RESOLVED by the Common Council of the City of San Diego, as follows:

That the Police Department of the City of San Diego, California, be and it is hereby authorized and directed to immediately causeall political banners hung across the streets of said City to be removed.

That all permissions heretofore granted to hang said banners across the streets of said City be and they are hereby each of them repealed.

RESOLUTION NO. 18299

BE IT RESOLVED by the Common Council of the City of San Diego, as follows:

adapting and the second of the

That the Department of Finance, Ways and Means be and it is hereby authorized and directed to proceed with the advertisement by said Department for bids for the paving of Torrey Pines Road, according to the plans and specifications for said work, contained in Document No. 80854 on file in the office of the City Clerk of said City.

I HEREBY CERTIFY that the above and foregoing are full, true and correct copies of 18281, 18282, 18283, 18284, 18285, 18286, 18287, 18288, 18289, 18290, 18291, 18292, 18293, Resolutions Nos./18294, 18295, 18296, 18297, 18298, 18299, of the resolutions of the City of San Diego, California, as adopted by the Common Council of said City on the 5th day of October, 1914.

Allen H. Wright,

City Clerk of the City of San Diego, California.

By Jaquel Depu

RESOLUTION NQ 18300.

BE IT RESCLVED by the Common Council of the City of San Diego, as follows:

That the City Engineer is hereby directed to furnish the Common Council with a diagram of the property affected and benefited by the work and improvement on SEWER in Jackdaw Street and Montecito Way, as particularly described in Resolution of Intention No. 17580, and to be assessed to pay the expenses thereof.

I HEREBY CERTIFY that the above and foregoing is a full, true and correct copy of Resolution No. 18300 of the resolutions of the City of San Diego, California, as adopted by the Common Council of said City on the 5th day of October, 1914.

Allen H. Wright,

City Clerk of the City of San Diego, California.

By Magaels Deputy.

RESOLUTION OF INTENTION NO. 18301.

Alley in block 19, La Jolla Park.

BE IT RESOLVED By the Common Council of the City of San Diego, that the public interest and convenience of said city require the closing up of the alley hereinafter mentioned; and,

BE IT FURTHER RESOLVED, that it is the intention of said Common Council to order the closing up of the alley in block 19, of La Jolla Park, in the City of San Diego, California.

That it is not deemed necessary that any land be taken therefor.

That the exterior boundaries of the district of lands in said city to be affected by said work and improvement, and to be assessed to pay the damages, costs and expenses thereof, are described as follows, to-wit:

Beginning at the northeasterly corner of block 19, La Jolla Park; thence westerly along the northerly line of said block 19 to the northwesterly corner of said block 19; thence southerly along the westerly line of said block 19 to the southwesterly corner of said block 19; thence northeasterly along the northwesterly line of said block 19 to the southeasterly corner of said block 19; thence northerly along the easterly line of said block 19 to the point or place of beginning; excepting therefrom all public streets, roads, alleys, avenues and highways.

That THE EVENING TRIBUNE, a daily newspaper published and circulated, and of general circulation, in the said City of San Diego, be and it is hereby designated as the newspaper

in which the Street Superintendent of said City shall cause to be published, in the manner and form required by law, notice of the passage of this Resolution of Intention, and the said Street Superintendent is hereby directed to cause notices of the passage of this resolution to be posted in the manner and form required by law, and to cause a notice similar in substance to be published in said newspaper for a period of ten days in the manner required by law.

Passed and adopted by the said Common Council of the said City of San Diego, California, this 5th day of October, 1914, by the following vote, to-wit:

AYES---COUNCILMEN Schmidt, Manney, Benbough and Adams.

NOES---NONE.

ABSENT-COUNCILMAN Fay.

. O. M. Schmidt,

President Pro Tempore of the Common Council of the City of San Diego, California.

I HEREBY CERTIFY that the above and foregoing Resolution of Intention was passed by the Common Council of the said City of San Diego, at the time and by the vote above stated.

Allen H. Wright,

City Clerk of the City of San Diego, California, and Ex-Officio Clerk of the Common Council of the said City of San Diego.

(SEAL)

By W. E. Bartlett Deputy.

I HEREBY CERTIFY that the above and foregoing is a full, true and correct copy of Resolution No. 18301 of the resolutions of the City of San Diego, California, as adopted by the Common Council of said City on the 5th day of October, 1914.

Allen H. Wright,

City Clerk of the City of San Diego, California.

By Jacques Der

RESOLUTION OF INTENTION NO. 18302.

Alley in block 33, La Jolla Park.

BE IT RESOLVED By the Common Council of the City of San Diego, that the public interest and convenience of said city require the closing up of the alley hereinafter mentioned; and,

Be it further resolved, that it is the intention of said Common Council to order the closing up of the alley in block 33, of La Jolla Park, in the City of San Diego, California.

That it is not deemed necessary that any land be taken therefor.

That the exterior boundaries of the district of lands in said City to be affected by said work and improvement, and to be assessed to pay the damages, costs and expenses thereof, are described as follows, to-wit:

Beginning at the southeasterly corner of block 33, La Jolla Park; thence northerly along the easterly line of said block 33 to the northeasterly corner of said block 33; thence southwesterly along the northwesterly line of said block 33 to the northwesterly corner of said block 33; thence southerly along the westerly line of said block 33 to the southwesterly corner of said block 33; thence easterly along the southerly line of said block 33 to the point or place of beginning; excepting therefrom all public streets, roads, alleys, avenues and highways.

That THE EVENING TRIBUNE, a daily newspaper published and circulated, and of general circulation, in the said City of San Diego, be and it is hereby designated as the newspaper in which the Street Superintendent of said City shall cause to be published, in the manner and form required by law, notice of the passage of this Resolution of Intention, and the said Street Superintendent is hereby directed to cause notices of the passage of this reso-

lution to be posted in the manner and form required by law, and to cause a notice similar in substance to be published in said newspaper for a period of ten days in the manner required by law.

Passed and adopted by the said Common Council of the said City of San Diego, California, this 5th day of October, 1914, by the following vote, to-wit:

AYES---COUNCILMEN Schmidt, Manney, Benbough and Adams.

NOES---NONE.

ABSENT-COUNCILMAN Fay.

O. M. Schmidt,

President Pro Tempore of the Common Opuncil of the City of San Diego, California.

I HEREBY CERTIFY that the above and foregoing Resolution of Intention was passed by the Common Council of the said City of San Diego, at the time and by the vote above stated.

Allen H. Wright,

City Clerk of the City of San Diego, California, and Ex-Officio Clerk of the Common Council of the said City of San Diego.

(SEAL)

By W. E. Bartlett Deputy.

I HEREBY CERTIFY that the above and foregoing is a full, true and correct copy of Resolution No. 18302 of the resolutions of the City of San Diego, California, as adopted by the Common Council of said City on the 5th day of October, 1914.

Allen H. Wright,

City Clerk of the City of San Diego, California.

By Hagues Depu

RESOLUTION OF INTENTION NO. 18303.

Fifth Street Lighting No.

RESOLVED, that it is the intention of the Common Council of the City of San Diego, California, to order the following improvement to be made within said city, to-wit:

The installation upon the sidewalks on both sides of Fifth Street, in and along the curb line of said sidewalks, between the north line of A Street and the south line of Laurel Street, in said City of San Diego, of ornamental iron posts, carrying clusters of incandescent lights, for the lighting of said Fifth Street, between said points.

Also, the installation on both sides of said Fifth Street, between said points, of underground conduits and electric wires, for the purpose of furnishing electric current for the lighting of said Fifth Street.

Also, the furnishing of electric current for the lighting of said Fifth Street, between said points, together with the maintenance of the said posts, wires, conduits and lamps thereon. Such furnishing of electric current, and such maintenance of appliances to be for the period of one year from and after the date of the contract for the same.

Said work of improvement shall be done in all respects according to and at the places shown by, and of the materials provided for in, the plans and specifications therefor to be hereafter prepared by the City Engineer of said City, and furnished to this Common Council as hereinafter set forth.

That the exterior boundaries of the district in said City of San Diego to be benefited by said improvement, and to be assessed to pay the costs and expenses thereof, and to be known as the assessment district, are hereby specified as follows, to-wit:

Beginning at a point on the north line of A Street distant 100 feet west from the west line of Fifth Street; thence north along a line parallel to and distant 100 feet west from the west line of Fifth Street to an intersection with the south line of Laurel Street; thence east along the south line of Laurel Street to a point distant 100 feet east from the

east line of Fifth Street; thence south along a line parallel to and distant 100 feet east from the east line of Fifth Street to an intersection with the north line of A Street; thence west along the north line of A Street to the point or place of beginning; excepting therefrom all public streets, roads, alleys, avenues and highways.

Said Common Council does hereby order that one-fifth of the costs and expenses of said improvement of furnishing electric current and maintenance of appliances shall be paid out of the Treasury of said City, from the Street Light Fund of said City, and the entire costs and expenses of the installation of said ornamental iron posts, and four-fifths of the costs and expenses of furnishing said electric current and maintenance of appliances shall be assessed upon the said district.

That the proposed improvement is hereby referred to the City Engineer of said city, and said City Engineer is hereby directed to make and file, with the Clerk of said Common Council, a report, in writing, presenting the following:

- 1. Plans and specifications for the work required in order to make said improvements;
- 2. An estimate of the costs of said improvement and of the incidental expenses in connection therewith;
- 3. A diagram showing the district above referred to, and also the boundaries and dimensions of the respective subdivisions of the land within said district, each of which subdivisions shall be given a separate number in red ink upon said diagram.
- 4. A proposed assessment of the total amount of the costs and expenses of the proposed improvement upon the several subdivisions of land in said district in proportion to the estimated benefits to be received by such subdivisions, respectively, from said improvement; provided, that whenever any portion or percentage of the cost and expenses of such improvement is ordered to be paid out of the treasury of the municipality, as hereinabove provided, the amount of such portion or percentage shall first be deducted from the total estimated cost and expenses of such improvement, and the assessment upon property, proposed in said report, shall include only the remainder of said estimated costs and expenses. Said assessment shall refer to such subdivisions upon said diagram by the respective red ink numbers thereof, and shall show the names of the owners, if known, otherwise designating them as unknown. No mistake in the name of the owner of any parcel of land shall affect the validity of the assessment thereon.

This proceeding shall be designated as "Fifth Street Lighting No._____."

Passed andadopted by the said Common Council of the said City of San Diego, California, this 5th day of October, 1914, by the following vote, to-wit:

AYES---CCUNCILMEN Schmidt, Manney, Benbough and Adams.

NOES---NONE.

ABSENT-COUNCILMAN Fay.

Q. M. Schmidt,

President Pro Tempore of the Common Council of the City of San Diego, California.

I HEREBY CERTIFY that the above and foregoing Resolution was passed by the Common Council of the said City of San Diego, at the time and by the vote, above stated.

Allen H. Wright,

City Clerk of the City of San Diego, California, and Ex-Officio Clerk of the Common Council of the City of San Diego.

(SEAL)

By W. E. Bartlett Deputy.

I HEREBY CERTIFY that the above and foregoing is a full, true and correct copy of Resolution No. 18303 of the resolutions of the City of San Diego, California, as adopted by the Common Council of said City on the 5th day of October, 1914.

Allen H. Wright,

City Clerk of the City of San Diego, California.

By Deputy.

RESOLUTION OF INTENTION NO. 18304.

15th Street and A Street.

RESCLVED, that it is the intention of the Common Council of the City of San Diego, California, to change the grades of 15TH STREET, in said City, from the north line of B Street to the south line of Balboa Park, and of A STREET, in said City, between the east line of 14th Street and the west line of 16th Street, asfollows, to-wit:

15TH STREET.

At the intersection of 15th Street with B Street; at the northwest corner, the grade elevation to remain at 95.00 feet; at the northeast corner, the grade elevation to remain at 93.00 feet.

At the intersection of 15th Street with A Street; at the southwest corner, change the grade elevation from 96.00 feet to 98.00 feet; at the northwest corner, change the grade elevation from 97.00 feet to 99.00 feet; at the southeast corner, change the grade elevation from 96.00 feet to 98.00 feet; at the northeast corner, change the grade elevation from 97.00 feet to 99.00 feet.

At the intersection of the west line of said 15th Street with the south line of Balboa Park, the grade elevation to remain at 102.00 feet; at the intersection of the east line of said 15th Street with the south line of Balboa Park, the grade elevation to remain at 102.00 feet.

A STREET.

At the intersection of A Street with 14th Street; at the northeast corner, the grade elevation to remain at 139.5 feet; at the southeast corner the grade elevation to remain at 137.5 feet.

At a point on the north line of A Street, distant 172 feet west from the west line of 15th Street, the grade elevation to remain at 115.28 feet.

At a point on the north line of A Street distant 80 feet west from the west line of 15th Street, the grade elevation to remain at 105.50 feet.

At a point on the north line of A Street distant 60 feet west from the west line of 15th Street, establish the grade elevation at 103.54 feet.

At a point on the north line of A Street, distant 40 feet west from the west line of 15th Street, establish grade elevation at 101.92 feet.

At the intersection of A Street with 15th Street; at the northwest corner, change the grade elevation from 97.00 feet to 99.00 feet; at the northeast corner, change the grade elevation from 97.00 feet to 99.00 feet; at the southeast corner, change the grade elevation from 96.00 feet to 98.00 feet; at the southwest corner, change the grade elevation from 96.00 feet to 98.00 feet.

At a point on the north line of A Street, distant-80-feet-east-from-the-east-line-of A-Street, distant 80 feet east from the east line of 15th Street, change the grade elevation from 99.4 feet to 99.8 feet.

At a point on the north line of A Street, distant 100 feet east from the east line of 15th Street, change the grade elevation from 100.45 feet to 100.65 feet.

At a point on the north line of A Street, distant 120 feet east from the east line of 15th Street, the grade elevation to remain at 102.4 feet.

At the intersection of A Street with 16th Street; at the northwest corner, the grade elevation to remain at 112.00 feet; at the southwest corner, the grade elevation to remain at 109.00 feet.

At a point on the south line of A Street, distant 120 feeteast from the east line of 15th Street, the grade elevation to remain at 100.6 feet.

At a point on the south line of A Street, distant 100 feet east from the east line of 15th Street, change the grade elevation from 98.9 feet to 99.0 feet.

At a point on the south line of A Street, distant 80 feet east from the east line of 15th Street, change the grade elevation from 98.0 feet to 98.4 feet.

At a point on the south line of A Street, distant 40 feet west from the west line of 15th Street, establish the grade elevation at 100.82 feet.

At a point on the south line of A Street, distant 60 feet west from the west line of 15th Street, establish the grade elevation at 102.39 feet.

At a point on the south line of A Street, distant 80 feet west from the west line of 15th Street, the grade elevation to remain at 104.31 feet.

At a point on the south line of A Street, distant 172 feet west from the west line of 15th Street, the grade elevation to remain at 113.85 feet.

And the grades of said 15th Street and said A Street, between the points hereinbefore mentioned, shall have a uniform ascent and descent, and the center lines of said streets shall have an average elevation of the opposite curb grades.

All of said grade elevations to be above the datum line of levels, as fixed by Ordinance No. 3950 of the ordinances of said City.

And said Common Council hereby elects to proceed, in making said change of grades, under the provisions of the "Change of Grade Act of 1909."

That THE EVENING TRIBUNE, a daily news paper published and circulated, and of general circulation, in the said City of San Diego, be, and it is hereby designated as the newspaper in which this Resolution of Intention shall be published for two days, and the notice of the passage thereof shall be published for six days in the manner and by the persons required by law.

That the Clerk of the said City of San Diego, be, and he is hereby directed to post this Resolution of Intention conspicuously for two days on or near the chamber door of the said Common Council, and to cause the same to be published by two insertions in said daily newspaper in the manner required by law.

That the Street Superintendent of the City of San Diego shall thereupon cause to be conspicuously posted along the street designated in this Resolution of Intention where said change or modification of grade is proposed to be made, at not more than one hundred feet in distance apart, but not less than three in all, notices of the passage of this Resolution of Intention, in the manner and in the form required by law, and shall also cause a notice similar in substance to be published for six days in said daily newspaper in the manner required by law.

Passed and adopted by the said Common Council of the said City of San Diego, California, this 5th day of October, 1914, by the following vote, to-wit:

AYES --- COUNCILMEN Schmidt, Manney, Benbough, and Adams.

MCES---NONE.

ABSENT-COUNCILMAN Fay.

O. M. Schmidt,

President Pro Tempore of the Common Council of the City of San Diego, California.

I HEREBY CERTIFY that the above and foregoing Resolution of Intention was passed by the Common Council of the said City of San Diego, at the time and by the vote above stated.

Allen H. Wright,

City Clerk of the City of San Diego, California, and Ex-Officio Clerk of the Common Council of the said City of San Diego.

(SEAL)

By W. E. Bartlett Deputy.

I HEREBY CERTIFY that the above and foregoing is a full, true and correct copy of Resolution No. 18304 of the resolutions of the City of San Diego, California, as adopted by the Common Council of said City on the 5th day of October, 1914.

Allen H. Wright,

City Clerk of the City of San Diego, California.

By Magace Deputy.

RESOLUTION ORDERING WORK NO. 18305.

Edgemont Street.

RESOLVED by the Common Council of the City of San Diego, California, that the public interest and convenience require the work hereinafter described to be done, and therefore the said Common Council hereby orders the following street work to be done, to-wit:

All the street work described in Resolution of Intention No. 17781, adopted by this Common Council on July 20, 1914, and on file in the office of the City Clerk of said City, for the improvement of EDGFMONT STREET, formerly known as Ida Street, in said City, from the south line of Grape Street to a point 31 feet south from the north line of Cedar Street.

For a description of the work reference is hereby made to said Resolution of Intention No. 17781.

All of said street work to be done according to the specifications therefor contained in Ordinance No. 3510 of the ordinances of said City, and as shown upon and according to the plans, drawings and typical cross-sections and specifications contained in Document No. 75542, on file in the office of the City Clerk of said City, and copies of which are on file in the office of the City Engineer of said City; and by reference thereto all said specifications contained in said Ordinance No. 3510, and said plans, drawings and typical cross-sections and specifications contained in said Document No. 75542, are incorporated herein and made a part hereof.

The costs and expenses of said work and improvement are to be assessed upon the district which is more particularly described in said Resolution of Intention No. 17781.

The said Common Council determined that serial bonds to extend over a period of nine years from the second day of January next succeeding their issuance, bearing interest at the rate of seven per cent. per annum, shall be issued to represent assessments of twenty-five doblars or over for the costs of said work or improvement.

For further particulars, reference is hereby made to said Resolution of Intention No. 17781.

The EVENING TRIBUNE, a daily newspaper published and circulated and of general circulation in said City of San Diego, is hereby designated as the newspaper in which this Resolution Ordering Work, and the notice of said work inviting sealed proposals for doing the same, shall be published, in the manner and form, and by the persons required by law.

The Clerk of the said City of San Diego is hereby directed to post conspicuously for five days, on or near the chamber door of the said Common Council, in the manner and form required by law, a notice with specifications inviting sealed proposals or bids for doing said work; and said Clerk is hereby directed to publish, for two days in said newspaper in the manner and form required by law, a notice of said work, inviting sealed proposals or bids for doing the said work, and referring to the specifications posted or on file. Said notice shall require either a certified check or bonds, as prescribed by law, for an amount not less than ten per cent. of the aggregate of the proposal.

Said Clerk of the said city of San Diego is also directed to publish for two days in said newspaper, in the manner required by law, this resolution ordering work.

Passed and adopted by the Common Council of the said City of San Diego, California,

this 5th day of October, 1914, by the following vote, to-wit:

AYES---COUNCILMEN Schmidt, Manney, Benbough and Adams.

NOES---NONE.

ABSENT-COUNCILMAN Fay.

O. M. Schmidt,

President Pro Tempore of the Common Council of the City of San Diego, California.

I HEREBY CERTIFY that the above and foregoing Resolution Ordering Work was passed by the Common Council of the said City of San Diego, at the time and by the vote, above stated.

Allen H. Wright,

City Clerk of the City of San Diego, California, and Ex-Officio Clerk of the Common Council of the said City of San Diego.

(SEAL)

By W. E. Bartlett Deputy

I HEREBY CERTIFY that the above and foregoing is a full, true and correct copy of Resolution No. 18305 of the resolutions of the City of San Diego, California, as adopted by the Common Council of said City on the 5th day of October, 1914.

Allen H. Wright,

City Clerk of the City of San Diego, California.

By yagues Deput

RESOLUTION ORDERING WORK NO. 18306.

Sixteenth Street.

RESOLVED By the Common Council of the City of San Diego, California, that the public interest and convenience require the work hereinafter described to be done, and therefore the said Common Council hereby orders the following street work to be done, to-wit:

All the street work described in Resolution of Intention No. 17652, adopted by this Common Council on June 29, 1914, and on file in the office of the City Clerk of said City, for the improvement of SIXTEENTH STREET, in said City, from the north line of H Street to the south line of Balboa Park.

For a description of the work reference is hereby made to said Resolution of Intention No. 17652.

All of said street work to be done according to the specifications therefor contained in Ordinances No. 5176 and No. 5250 of the ordinances of said City, and as shown upon and according to the plans, drawings and typical cross-sections contained in Document No. 77782, on file in the office of the City Clerk of said City, and copies of which are on file in the office of the City Engineer of said City; and by reference thereto all said specifications contained in said Ordinances No. 5176 and No. 5250, and said plans, drawings and typical cross-sections contained in said Document No. 77782, are incorporated herein and made a part hereof.

The costs and expenses of said work and improvement are to be assessed upon the district which is more particularly described in said Resolution of Intention No. 176522

The said Common Council determined that serial bonds to extend over a period of nine years from the second day of January next succeeding their issuance, bearing interest at the rate of seven per cent. per annum, shall be issued to represent assessments of twenty-five dollars or over for the costs of said work or improvement.

For further particulars, reference is hereby made to said Resolution of Intention No. 17652.

The EVENING TRIBUNE, a daily newspaper published and circulated and of general circulation in said City of San Diego, is hereby designated as the newspaper in which this Resolution Ordering Work, and the notice of said work inviting sealed proposals for doing the same, shall be published, in the manner and form, and by the persons required by law.

The Clerk of the said City of San Diego is hereby directed to post conspicuously for five days, on or near the chamber door of the said Common Council, in the manner and form required by law, a notice with specifications inviting sealed proposals or bids for doing said work; and said Clerk is hereby directed to publish, for two days in said newspaper in the manner and form required by law, a notice of said work, inviting sealed proposals or bids for doing the said work, and referring to the specifications posted or on file. Said notice shall require either a certified check or bond, as prescribed by law, for an amount not less than ten per cent. of the aggregate of the proposal.

Said Clerk of the said city of San Diego is also directed to publish for two days in said newspaper, in the manner required by law, this resolution ordering work.

Passed and adopted by the Common Council of the said City of San Diego, California, this 5th day of October, 1914, by the following vote, to-wit:

AYES --- COUNCILMEN Schmidt, Manney, Benbough and Adams.

NOES---NONE.

ABSENT-COUNCILMAN Fay.

O. M. Schmidt,

President Pro Tempore of the Common Council of the City of San Diego, California.

I HEREBY CERTIFY that the above and foregoing Resolution Ordering Work was passed by the Common Council of the said City of San Diego, at the time and by the vote, above stated.

Allen H. Wright,

City Clerk of the City of San Diego, California, and Ex-Officio Clerk of the Common Council of the said City of San Diego.

(SEAL)

By W. E. Bartlett Deputy

I HEREBY CERTIFY that the above and foregoing is a full, true and correct copy of Resolution No. 18306 of the resolutions of the City of San Diego, California, as adopted by the Common Council of said City on the 5th day of October, 1914.

Allen H. Wright,

City Clerk of the City of San Diego, California.

By ya Jacques De

RESOLUTION CHANGING GRADE NO. 18307.

Lark Street.

WHEREAS, all the acts and things required by law to confer jurisdiction aupon the Common Council of the City of San Diego, California, to order the change of the grade of LARK STREET, in said City, between the south line of Fort Stockton Drive and the north line of Washington Street, as described in Resolution of Intention No. 17594, on file in the office of the City Clerk of said City, have been done, and no protests against such proposed change or modification of grade having been filed with the Clerk of said Council within the time provided by law, NOW THEREFORE.

BE IT RESCLVED, that the Common Council of the City of San Diego, California, hereby orders the change and modification of the grade of said Lark Street, between said points, to be made as proposed by and described in said Resolution of Intention, as follows, to-wit:

At the intersection of Washington Street with Lark Street; at the northeast corner grade elevation to remain at 270.00 feet; at the northwest corner grade elevation to remain at 270.50 feet.

At a point on the east line of Lark Street distant 40 feet north from the north line of Washington Street, change grade elevation from 270.40 feet to 271.42 feet; at a point on the east line of Lark Street distant 25 feet north from the last named point, change grade elevation from 270.65 feet to 272.24 feet; at a point on the east line of Lark Street distant 25 feet north from last named point, change the grade elevation from 270.90 feet to 272.90 feet; at a point on the east line of Lark Street distant 25 feet north from last named point, change grade elevation from 271.15 feet to 273.39 feet; at a point on the east

line of Lark Street distant 25 feet north from last named point, change grade elevation from 271.40 feet to 273.79 feet; at a point on the east line of Lark Street distant 25 feet north from last named point, change the grade elevation from 271.65 feet to 274.00 feet; at a point on the east line of Lark Street distant 25 feet north from last named point, change grade elevation from 271.90 feet to 274.07 feet; at a point on the east line of Lark Street distant 25 feet north from last named point, change grade elevation from 272.15 feet to 274.00 feet; at a point on the east line of Lark Street distant 25 feet north from last named point, change grade elevation from 272.15 feet to 274.00 feet; at a point on the east line of Lark Street distant 25 feet north from last named point, change grade elevation from 272.40 feet to 273.75 feet.

At a point on the west line of Lark Street distant 40 feet north from the north line of Washington Street, change grade elevation from 270.70 feet to 271.50 feet; at a point on the west line of Lark Street distant 25 feet north from last named point, change grade elevation from 270.82 feet to 272.07 feet; at a point on the west line of Lark Street distant 25 feet north from last named point, change grade elevation from 270.95 feet to 272.53 feet; at a point on the west line of Lark Street distant 25 feet north from last named point, change grade elevation from 271.07 feet to 272.88 feet; at a point on the west line of Lark Street distant 25 feet north from last named point, change grade elevation from 271.20 feet to 273.01 feet; at a point on the west line of Lark Street distant 25 feet north from last named point, change grade elevation from 271.32 feet to 273.20 feet; at a point on the west line of Lark Street distant 25 feet north from last named point, change grade elevation from 271.35 feet; at a point on the west line of Lark Street distant 25 feet north from last named point, change grade elevation from 271.57 feet to 273.00 feet; at a point on the west line of Lark Street distant 25 feet north from last named point, change grade elevation from 271.57 feet to 273.00 feet; at a point on the west line of Lark Street distant 25 feet north from last named point, change grade elevation from 271.57 feet to 273.00 feet; at a point on the west line of Lark Street distant 25 feet north from last named point, change grade elevation from 271.70 feet to 272.75 feet.

At the intersection of Lark Street with Fort Stockton Drive; at the southwest corner grade elevation to remain at 272.00 feet; at the southeast corner grade elevation to remain at 273.00 feet.

And the grade of said Lark Street between the points hereinbefore mentioned shall have a uniform ascent and descent, and the center line of said street shall have an average elevation of the opposite curb grades.

All of said grade elevations to be above the datum line of levels, as fixed by Ordinance No. 3950 of the ordinances of said City.

That The Evening Tribune, a daily newspaper published and circulated, and of general circulation, in the said City of San Diego, be, and it is hereby designated as the newspaper in which this resolution ordering change of grade shall be published for two days, in the manner and by the persons required by law.

That the Clerk of the said City of San Diego be, and he is hereby directed to cause this Resolution ordering change of grade to be published by two insertions in said daily newspaper in the manner requiredby law.

Passed and adopted by the said Common Council of the said City of San Diego, California, this 5th day of October, 1914, by the following vote, to-wit:

AYES---COUNCILMEN Schmidt, Manney, Benbough and Adams.

NOES---NONE.

ABSENT-COUNCILMAN Fay.

O. M. Schmidt,

President Pro Tempore of the Common Council of the City of San Diego, California.

I HEREBY CERTIFY that the above and foregoing Resolution was passed by the Common Council of the said City of San Diego, at the time and by the vote, above stated.

Allen H. Wright,

City Clerk of the City of San Diego, California, and Ex-Officio

Clerk of the Common Council of the City of San Diego.

(SEAL)

By W. E. Bartlett Deputy.

I HEREBY CERTIFY that the above and foregoing is a full, true and correct copy of Resolution No. 18307 of the resolutions of the City of San Diego, California, as adopted by the Common Council of said City on the 5th day of October, 1914.

Allen H. Wright,

City Clerk of the City of San Diego, California.

By Macques De

RESOLUTION CHANGING GRADE NO. 18308.

College Street.

WHEREAS, all the acts and things required by law to confer jurisdiction upon the Common Council of the City of San Diego, California, to order the change of the grade of COLLEGE STREET, in said city, between a point distant 240 feet northeasterly from the northeasterly line of Ivanhoe Avenue East and the southwesterly line of Prospect Place on the northwesterly line of College Street, and between a point distant 240 feet northeasterly from the northeasterly line of Ivanhoe Avenue East and the northeasterly line of Prospect Place on the southeasterly line of Coblege Street, as described in Resolution of Intention No. 17512, on file in the office of the City Clerk of said City, have been done, and no protests against such proposed change or modification of grade having been filed with the Clerk of said Council within the time provided by law, NOW THEREFORE,

BE IT RESOLVED, that the Common Council of the City of San Diego, California, hereby orders the change and modification of the grade of said College Street, between said points, to be made as proposed by and described in said Resolution of Intention as follows, to-wit:

At a point on the northwesterly line of College Street distant 240 feet northeasterly from the northeasterly line of Ivanhoe Avenue East, grade elevation to remain at 178.00 feet; at a point on the southeasterly line of College Street distant 240 feet northeasterly from the northeasterly line of Ivanhoe Avenue East, grade elevation to remain at 178.50 feet

At the intersection of the northwesterly line of College Street with the westerly line of Exchange Place, change grade elevation from 184.50 feet to 183.00 feet; at the intersection of the southeasterly line of College Street with the westerly line of Exchange Place, change grade elevation from 186.00 feet to 185.00 feet; at the intersection of the southeasterly line of College Street with the easterly line of Exchange Place, change grade elevation from 187.00 feet to 186.00 feet; at the intersection of the northwesterly line of College Street with the easterly line of Exchange Place, change the grade elevation from 185.50 feet to 184.00 feet.

At a point on the northwesterly line of College Street distant 120 feet northeasterly from the northeasterly line of Exchange Place, change grade elevation from 191.50 feet to 190.00 feet; at a point on the southeasterly line of College Street at right angles to last named point, change grade elevation from 193.00 feet to 192.00 feet; at a point on the southeasterly line of College Street distant 200 feet northeasterly from last named point, change grade elevation from 194.00 feet to 193.00 feet; at a point on the northwesterly line of College Street at right angles to last named point, change the grade elevation from 192.50 feet to 191.00 feet.

At the intersection of the northwesterly line of College Street with the southwesterly line of Prospect Place, grade elevation to remain at 190.00 feet; at the intersection of the southeasterly line of College Street with the southwesterly line of Prospect Place, change the grade elevation from 193.00 feet to 192.00 feet; at the intersection of the southeasterly line of College Street with the northeasterly line of Prospect Place, grade elevation to remain at 191.00 feet. And the grade of said Coblege Street, between the points hereinbefore mentioned, shall have a uniform ascent and descent, and the center line of said street shall have an average elevation of the opposite curb grades.

All of said grade elevations to be above the datum line of levels, as fixed by Ordinance No. 3950 of the ordinances of said city.

That The Evening Tribune, a daily newspaper published and circulated, and of general circulation, in the said City of San Diego, be, and it is hereby designated as the newspaper in which this resolution ordering change of grade shall be published for two days, in the manner and by the persons required by law.

That the Clerk of the said City of San Diego be, and he is hereby directed to cause this resolution ordering change of grade to be published by two insertions in said daily newspaper in the manner required by law.

Passed and adopted by the said Common Council of the said City of San Diego, California, this 5th day of October, 1914, by the following vote, to-wit:

AYES --- COUNCIIMEN Schmidt, Manney, Benbough and Adams.

NOES---NONE.

ABSENT-COUNCILMAN Fay.

O. M. Schmidt,

President Pro Tempore of the Common Council of the City of San Diego, California.

I HEREBY CERTIFY that the above and foregoing Resolution was passed by the Common Council of the said City of San Diego, at the time and by the vote, above stated.

Allen H. Wright,

City Clerk of the City of San Diego, California, and Ex-Officio Clerk of the Common Council of the City of San Diego.

(SEAL)

By W. E. Bartlett Deputy.

I HEREBY CERTIFY that the above and foregoing is a full, true and correct copyrof Resolution No. 18308 of the resolutions of the City of San Diego, California, as adopted by the Common Council of said City on the 5th day of October, 1914.

Allen H. Wright,

City Clerk of the City of San Diego, California.

By ya Jacques Depu

RESOLUTION CHANGING GRADE NO. 18309.

Twenty-seventh Street.

WHEREAS, all the acts and things required by law to confer jurisdiction upon the Common Council of the City of San Diego, California, to order the change of the grade of TWENTY-SEVENTH STREET, in said City, between a point distant 100 feet south from the south line of H Street and a point distant 200 feet south from the south line of H Street, as described in Resolution of Intention No. 17583, on file in the office of the City Clerk of said City, have been done, and no protests against such proposed change or modification of grade having been filed with the Clerk of said Council within the time provided by law, NOW THEREFORE,

BE IT RESOLVED, that the Common Council of the City of San Diego, California, hereby orders the change and modification of the grade of said Twenty-seventh Street, between said points, to be made as proposed by and described in said Resolution of Intention, as follows, to-wit:

At a point on the west line of Twenty-seventh Street distant 100 feet south from the south line of H Street, grade elevation to remain at 125.00 feet; at a point on the west line of Twenty-seventh Street distant 25 feet south from last named point, change grade elevation from 124.00 feet to 124.48 feet; at a point on the west line of Twenty-seventh

Street distant 25 feet south from the last named point, change the grade elevation from 123.00 feet to 125.00 feet; at a point on the west line of Twenty-seventh Street distant 25 feet south from last named point, change grade elevation from 126.00 feet to 126.50 feet; at a point on the west line of Twenty-seventh Street distant 25 feet south from last named point, grade elevation to remain at 129.00 feet.

At a point on the east line of Twenty-seventh Street distant 100 feet south from the south line of H Street, grade elevation to remain at 125.00 feet; at a point on the east line of Twenty-seventh Street distant 25 feet south from last named point, change grade elevation from 124.00 feet to 124.48 feet; at a point on the east line of Twenty-seventh Street distant 25 feet south from last named point, change the grade elevation from 123.00 feet to 124.92 feet; at a point on the east line of Twenty-seventh Street distant 25 feet south from last named point, change grade elevation from 125.83 feet to 126.31 feet; at a point on the east line of Twenty-seventh Street distant 25 feet south from last named point, grade elevation to remain at 128.67 feet.

And the grade of said Twenty-seventh Street between the points hereinbefore mentioned shall have a uniform ascent and descent, and the center line of said street shall have an average elevation of the opposite curb grades.

All of said grade elevations to be above the datum line of levels, as fixed by Ordinance No. 3950 of the ordinances of said city.

That The Evening Tribune, a daily newspaper published and circulated, and of general circulation in the said City of San Diego, be, and it is hereby designated as the newspaper in which this resolution ordering change of grade shall be published for two days, in the manner and by the persons required by law.

That the Clerk of the said City of San Diego be, and he is hereby directed to cause this resolution ordering change of grade to be published by two insertions in said daily newspaper in the manner required by law.

Passed and adopted by the said Common Council of the said City of San Diego, California, this 5th day of October, 1914, by the following vote, to-wit:

AYES --- COUNCILMEN Schmidt, Manney, Benbough and Adams.

NOES---NONE.

ABSENT-COUNCILMAN Fay.

O. M. Schmidt,

President Pro Tempore of the Common Council of the City of San Diego, California.

I HEREBY CERTIFY that the above and foregoing Resolution was passed by the Common Council of the said City of San Diego, at the time and by the vote, above stated.

Allen H. Wright,

City Clerk of the City of San Diego, California, and Ex-Officio Clerk of the Common Council of the City of San Diego.

(SEAL)

By W. E. Bartlett Deputy.

I HEREBY CERTIFY that the above and foregoing is a full, true and correct copy of Resolution No. 18309 of the resolutions of the City of San Diego, California, as adopted by the Common Council of said City on the 5th day of October, 1914.

Allen H. Wright,

City Clerk of the City of San Diego, California.

By Macques Deputy

RESOLUTION NO. 18310.

BE IT RESOLVED, By the Common Council of the City of San Diego, as follows:

That the City Attorney be and he is hereby authorized and directed to execute, on behalf of the City of San Diego, a stipulation of agreement whereby the City of San Diego is dismissed as a party defendant in a certain proceeding now pending before the Railroad Commission of the State of California, entitled, "In the matter of the Application of James A. Murray and Ed Fletcher for an order fixing rates to be charged and collected for water furnished and to be furnished by them and service rendered by them in furnishing water and in furnishing, carrying and conveying water in the County of San Diego, State of California", and numbered Application No. 1231.

Passed and adopted by the said Common Council of the said City of San Diego, California, this 5th day of October, 1914, by the following vote, to-wit:

AYES---COUNCILMEN Schmidt, Manney, Benbough and Adams.

NOES---NONE.

ABSENT + COUNCILMAN Fay.

O. M. Schmidt,

President Pro Tempore of the Common Council of the City of San Diego, California.

I HEREBY CERTIFY that the above and foregoing Resolution was passed by the Common Council of the said City of San Diego, at the time and by the vote, above stated.

Allen H. Wright,

City Clerk of the City of San Diego, California, and Ex-Officio Clerk of the Common Council of the City of San Diego.

(SEAL)

By W. E. Bartlett Deputy.

I HEREBY CERTIFY that the above and foregoing is a full, true and correct copy of Resolution No. 18310 of the resolutions of the City of San Diego, California, as adopted by the Common Council of said City on the 5th day of October, 1914.

AllenH. Wright,

City Clerk of the City of San Diego, California.

By Magaes Deput

RESOLUTI ON NO 18311.

WHEREAS, the lots and lands sought to be condemned by proceedings instituted by Resolution of Intention No. 17117, adopted by the Common Council of the City of San Diego April 27, 1914, for opening and extending Dove Street through block 85, Middletown, from Nutmeg Street to Arroyo Drive, in said City, have been by deed granted and transferred to the City of San Diego as and for the extension of said Dove Street through said block 85; and,

WHEREAS, said deed has been accepted, and the lands dedicated to the public use as and for an extension of said Dove Street through said block 85, as above described, NOW THEREFORE,

BE IT RESOLVED By the Common Council of the City of San Diego, as follows:

That Resolution of Intention No. 17117, adopted by this Common Council on April 27, 1914, and all steps and orders taken and made thereunder, be, and the same are hereby repealed, and the said proceedings hereby abandoned.

Passed and adopted by the said Common Council of the said City of San Diego, California, this 5th day of October, 1914, by the following vote, to-wit:

AYES --- COUNCILMEN Schmidt, Manney, Benbough and Adams.

NOES---NONE.

ABSENT-COUNCILMAN Fay.

President Pro Tempore of the Common Council of the City of San Diego, California.

I HEREBY CERTIFY that the above and foregoing Resolution was passed by the Common Council of the said City of San Diego, at the time and by the vote, above stated.

Allen H. Wright,

City Clerk of the City of San Diego, California, and Ex-Officio Clerk of the Common Council of the City of San Diego.

(SEAL)

By W. E. Bartlett Deputy.

I HEREBY CERTIFY that the above and foregoing a full, true and correct copy of Resolution No. 18311 of the resolutions of the City of San Diego, California, as adopted by the Common Council of said City on the 5th day of October, 1914.

Allen H. Wright,

City Clerk of the City of San Diego, California.

By Jacques Der

RESOLUTION NO. 18312.

CORRECTING ERROR IN ASSESSMENT.

Pennsylvania Avenue.

WHEREAS, it appears upon the hearing of the appeal from the Superintendent of Street's assessment in the matter of grading and otherwise improving Pennsylvania Avenue, in the City of San Diego, California, between Richmond Street and Vermont Street, under Resolution of Intention No. 16344, that lot 20; of block 224, of University Heights, in said City, has been assessed as a whole, whereas the said lot was owned in severalty by two separate owners at the time of the filing of the resolution of intention for said improvement, NOW THEREFORE,

BE IT RESOLVED By the Common Council of the City of San Diego, as follows:

That said Superintendent of Streets be, and he is hereby authorized and directed to correct the said assessment upon said lot, by apportioning such assessment according to the separate ownerships existing in said lot, and assess the same in two separate assessments under separate assessment numbers.

Passed and adopted by the said Common Council of the said City of San Diego, California, this 5th day of October, 1914, by the following vote, to-wit:

AYES --- COUNCILMEN Schmidt, Manney, Benbough and Adams.

NOES---NONE.

ABSENT-COUNCILMAN Fay.

O. M. Schmidt,

President Pro Tempore of the Common Council of the City of San Diego, California.

I HEREBY CERTIFY that the above and foregoing Resolution was passed by the Common Council of the said City of San Diego at the time and by the vote, above stated.

Allen H. Wright,

City Clerk of the City of San Diego, California, and Ex-Officio Clerk of the Common Council of the City of San Diego.

(SEAL)

By W. E. Bartlett Deputy.

I HEREBY CERTIFY that the above and foregoing is a full, true and correct copy of Resolution No. 18312 of the resolutions of the City of San Diego, California, as adopted by the Common Council of said City on the 5th day of October, 1914.

Allen H. Wright,

City Clerk of the City of San Diego, California.

By Jacques Deput

RESOLUTION ORDERING WORK NO. 18313.

Hayes Avenue.

RESOLVED By the Common Council of the City of San Diego, California, that the public interest and convenience require, and the said Common Council hereby orders to be done, the work of opening and extending HAYES AVENUE, through block 1, Subdivision of lots 48, 49 and 50 of Fleischer's Addition, from the west line of University Heights to the east line of Tenth Street, in the City of San Diego, California, in accordance with Resolution of Intention No. 17692, declaring the intention of said Common Council to order said work done, adopted by said Common Council on the 6th day of July, 1914, and it is hereby ordered that said work be done in accordance with said Resolution of Intention.

BE IT FURTHER RESQLVED, that, subject to removal by said Common Council at any time for cause, Percy H. Goodwin, Gordon Decker and Leighton McMurtrie be, and they are hereby appointed Commissioners to assess the benefits and damages, and to have general supervision of said work until the completion thereof, in compliance with an Act of the Legislature of the State of California, entitled, "An Act to provide for the laying out, opening, widening, straightening or closing up in whole or in part, any street, square, lane, alley, courtor place within municipalities, and to condemn and acquire any and all land and property necessary or convenient for that purpose," approved March 6, 1889, and of all acts supplementary thereto or amendatory thereof.

Before proceeding with the performance of their duties, each of said commissioners shall file with the clerk of this Common Council an affidavit and a bond to the State of California, in the sum of five thousand dollars (\$5000.00), to faithfully perform the duties of his office, in the manner and form required by law.

AND BE IT FURTHER RESOLVED, that the compensation of said commissioners be, and the same is hereby fixed at the sum of Twenty-five Dollars and cost of surety bond, for each of said commissioners.

Passed and adopted by the said Common Council of the said City of San Diego, California, this 5th day of October, 1914, by the following vote, to-wit:

AYES --- COUNCILMEN Schmidt, Manney, Benbough and Adams.

NOES---NONE.

ABSENT-COUNCILMAN Eay.

O. M. Schmidt,

President Pro Tempore of the Common Council of the City of San Diego, California.

I HEREBY CERTIFY that the above and foregoing Resolution was passed by the Common Council of the said City of San Diego, at the time and by the vote, above stated.

Allen H. Wright,

City Clerk of the City of San Diego, California, and Ex-Officio Clerk of the Common Council of the City of San Diego.

(SEAL)

By W. E. Bartlett Deputy.

I HEREBY CERTIFY that the above and foregoing is a full, true and correct copy of Resolution No. 18313 of the resolutions of the City of San Diego, California, as adopted by the Common Council of said City on the 5th day of October, 1914.

Allen H. Wright,

City Clerk of the City of San Diego, California.

By Magnes De

RESOLUTION NO. 18314.

BE IT RESOLVED, By the Common Council of the City of San Diego, as follows:

WHEREAS, the League of California Municipalities will hold its annual convention at Monterey, California, the week of October the 12th, 1914; and

WHEREAS, Allen H. Wright, City Clerk of the City of San Diego, California, has been duly appointed delegate to represent the City of San Diego at said Convention; and

WHEREAS, it is the desire of the City of San Diego, that an invitation be presented to said League to hold its 1916 Annual Convention in this City, NOW THEREFORE

BE IT RESOLVED, By the Common Council of the City of San Diego, California, as follows:

That the City of San Diego, California, through this, its Common Council does hereby authorize and empower Allen H. Wright, Clerk of said City, to extend an earnest invitation to the League of California Municipalities to hold its 1916 Convention in the City of San Diego.

RESOLUTION NO. 18315.

BE IT RESOLVED by the Common Council of the City of San Diego, as follows:

That a majority of the members of the Common Council of said City be and they are a hereby authorized and empowered to enter into a contract with Charles E. Hut fman for the construction of a fire station on Lot 18, Block 60, Ocean Beach Addition to the City of San Diego, California.

RESOLUTION NO. 18316.

That permission be and is hereby granted the Meteor Boat Company to moor the junk "Ning Po" at the Municipal Bulkhead, in the Bay of San Diego, for a period of one year from the date hereof, provided, however, that this permission may be revoked at any time by said Common Council; and provided further, that said Meteor Boat Company pay into the City Treasury to the crediit of the Harbor Rental Fund, for the above named privilege the sum of Sixty Dollars (\$60.00) for each and every month the said boat is so moored. It is further provided that said "Ning Po" be moored by said Company only at such position at said Bulkhead as shall be designated and allotted by the Superintendent of Police and Harbor Affairs.

RESOLUTION NO. 18317.

BE IT RESCLVED by the Common Council of the City of San Diego, as follows:

That the City Engineer is hereby directed to furnish the Common Council with a diagram of the property affected and benefited by the work and improvement on CARLETON STREET, between the northwest line of Shafter Street and the northwest line of Pueblo Lot 198, in said City of San Diego, as particularly described in Resolution of Intention No. 15985, and to be assessed to pay the expenses thereof.

RESOLUTION NO. 18318.

BE IT RESOLVED, by the Common Council of the City of San Diego, as follows:

That the Department of Finance, Ways, and Means be and they are hereby authorized and directed to call for sealed proposals for the installation of an ELECTRIC LIGHTING SYSTEM on the Municipal Pier, at the foot of Broadway, in accordance with plans and specifications on file in the office of the City Clerk, marked Document No. 80296.

RESOLUTION NO. 18319.

BE IT RESOLVED by the Common Council of the City of San Diego, as follows:

That the plat showing the boundaries of the district to be included in the assessment for the work and improvement on FOURTH STREET, in said City, from the north line of B

Street to the south line of Ivy Street, be, and the same is hereby approved; and the City Clerk of said city is hereby directed to file said plat in the office of the City Engineer of said city.

RESOLUTION NO. 18320.

BE IT RESOLVED, By the Common Council of the City of San Diego as follows:

That the diagram of the property affected or benefited by the proposed work or improvement to be done on CARLETON STREET, in the City of San Diego, California, from the northwesterly line of Shafter Street to the northwesterly line of Pueblo Lot 198, in said City of San Diego, as described in Resolution No. 15985, and to be assessed to pay the expenses thereof, which said diagram has been made by the City Engineer of the City of San Diego, California, pursuant to directions from this Common Council, and which said diagram is dated October 7th, 1914, be, and the same hereby is approved.

And the Clerk of said city is directed at the same time of this approval, to certify the fact and date thereof, and to immediately deliver said diagram so certified to the Superintendent of Streets of said city.

RESOLUTION NO. 18321.

BE IT RESOLVED. By the Common Council of the City of San Diego as follows:

That the diagram of the property affected or benefited by the proposed work or improvement to be done on SEWER in Jackdaw Street and Montecito Way, in the City of San Diego, California, in said City of San Diego, as described in Resolution No. 17580, and to be assessed to pay the expenses thereof, which said diagram has been made by the City Engineer of the City of San Diego, California, pursuant to directions from this Common Council, and which said diagram is dated October 7th, 1914, be, and the same hereby is approved.

And the Clerk of said City is directed at the same time of this approval, to certify the fact and date thereof, and to immediately deliver said diagram so certified to the Superintendent of Streets of said city.

RESOLUTION NO 18322.

BE IT RESOLVED by the Common Council of the City of San Diego, as follows:

That the San Diego Consolidated Gas and Electric Company be and it is hereby authorized and directed to move the arc street light located at Lowell and Willow Street, north one block to the intersection of Willow Street with Macaulay Street.

RESOLUTION NO. 18323.

BE IT RESQLVED by the Common Council of the City of San Diego, as follows:

That the Department of Finance, Ways and Means be and it is hereby authorized and directed to pass the Claim of the North American Dredging Company for work done in the Bay of San Diego, according to the recommendation of the Harbor Engineer contained in Document No. 81857, on file in the office of the City Clerk, to-wit:-

Estimate of work done from September 8th, to October 5th, 1914.

Total Amount of work done to date \$53,207.50

Contract deduction of 10% 5,320.75

Amount of previous payments 32,080.41

Amount due contractor 177400 cu yds \$0.099 17,562.60

Less deduction purchase Dredger "Silver Gate" 1,756.26

Net amount due Contractor

15,806.34

RESOLUTION NO. 18324.

BE IT RESOLVED by the Common Council of the City of San Diego, as follows:

That the City Engineer be and he is hereby authorized and directed to submit elevations to establish the grade of Pleasure Lane, between the southwest side of Chestnut Street and the northeast side of Whitman Street, a distance of 300 feet.

RESOLUTION NO. 18325.

BE IT RESOLVED by the Common Council of the City of San Diego, as follows:

That it be and is hereby determined by this Common Council that Lewis Street, in said City, between the west line of Hawk Street and the junction of Fort Stockton Drive and Hermosa Way, be improved between said points by the construction of sidewalks and curbs thereon, in accordance with the specifications for such work as contained in Ordinance No. 5250 of the ordinances of said City.

That owners of property fronting upon said street between said points shall have until the 1st day of November within which to construct sidewalks and curbs thereon at private contract.

That the City Engineer be and he is hereby authorized and directed to give notice that said improvement has been decided upon, and that property owners desiring to construct sidewalks and curbs by private contract must complete said work on or before the said 1st day of November, 1914.

RESOLUTION NO. 18326.

BE IT RESCLVED by the Common Council of the City of San Diego, as follows:

That the Auditor be and he is hereby authorized and directed to issue the following licenses, subject to regulation by the Police Department, and subject to revocation at any time for cause:-

C. E. Palmer, Auto stand, 6th Bet. B and C Streets.

Arthur Damren, " E St, Bet 4th and 5th Sts.

J. H. Smith "Bet 6th and C and various streets.

N. N. Gatlin, Detective Agency, 309-10 Central Mortgage Building

A. L. Brickley, Express Stand University Ave bet. 4th and 5th Sts.

Security Loan Co. Loan Agent, 511 Spreckels Building.

R. Cortes, Pool hall, 3 tables, 468 5th Street.

M. Goodman, second hand goods, 539 Fifth Street.

Nathan Bard, Junk Collector.

Hotel Rex, Runner's License.

James E. Dunbar, skating rink 1128 Broadway.

Otto Soloway, free licnese peddle fruit and vegetables and Junk.

RESOLUTION NG 18327.

BE IT RESOLVED by the Common Council of the City of San Diego, as follows:

That the Department of Finance, Ways and Means be and it is hereby authorized and directed to pass the claim of the Standard Iron Works, as recommended in the estimate of the Hydraulic Engineer of the Department of Water in Document No. 81859, as follows, to-wit:

"I herewith submit Estimate #1 on work done on the installation of the Deep Well Turbine Type of pumps and the conduit line in Mission Valley, the same being let to the Standard Iron Works, they being the lowest builders on the specifications, marked Document No. 79120, and I recommend that a payment of \$11,861.00 be made accordingly, less 20% as per contract."

I HEREBY CERTIFY that the above and foregoing are full, true and correct copies of Resolutions Nos. 18314, 18315, 18316, 18317, 18318, 18319, 18320, 18321, 18322, 18323, 18324, 18325, 18326 and 18327 of the resolutions of the City of San Diego, California, as adopted by the Common Council of said City on the 7th day of October, 1914.

Allen H. Wright,

City Clerk of the City of San Diego, California.

By Macques Deputy.

RESOLUTION NO. 18328.

BE IT RESOLVED by the Common Council of the City of San Diego as follows:

THAT THE FOLLOWING PROMOTIONS BE AND THEY ARE HEREBY MADE IN THE FIRE DEPARTMENT

OF THE CITY OF SAN DIEGO.

Albert L. Jackson from auto driver to engineer.

Charles Steffgen reinstated to auto driver.

Frank Hayman from fireman 1st class to auto driver.

Bertram Shankland "

Charles Wood

F. J. Bettinger, " fireman 2nd class to fireman 1st class.

Charles Knowles, Jr. "

Frank Coon " probation to fireman 2nd class.

Floyd Evans

Gilbert E. Love

RESOLUTION NO. 18329.

BE IT RESOLVED by the Common Council of the City of San Diego, as follows:

That the sum of fifty cents be and it is hereby authorized to be paid to Hartwell

Electrical Co. account of wiring permit #8225 being a duplicate of #8138.

RESOLUTION NO. 18330.

BE IT RESOLVED by the Common Council of the City of San Diego, asfollows:

That the sum of two dollars (2.00) be and it is hereby authorized to be paid to the Electrical Equipment Co. on account of fixture permit #8136 being a duplicate of #8143.

RESOLUTION NO. 18331.

BE IT RESOLVED by the Common Council of the City of San Diego, as follows:

That the sum of one dollar (1.00) be and it is hereby authorized to be paid to the Tamplin Electrical Co on account of wiring permits #12469 and 12470 having each been overpaid the sum of fifty cents.

RESOLUTION NO. 18332.

BE IT RESOLVED by the Common Council of the City of San Diego, as follows:

That the sum of one dollar and fifty cents (1.50) be and it is hereby authorized to be paid to the Hartwell Electrical Co. on wiring permit #12233 account of work not being done.

RESOLUTION NO. 18333.

BE IT RESOLVED by the Common Council of the City of San Diego, as follows:

That the sum of one dollar and fifty cents (1.50) be and it is hereby authorized to be paid to the Bay City Electrical Co. account of wiring permit #12474 being a duplicate of #12463.

RESOLUTION NO. 18334.

BE IT RESOLVED by the Common Council of the City of San Diego, as follows:

That the sum of one dollar and fifty cents (1.50) be and it is hereby authorized to be paid to the Hartwell Electrical Co. on account of having overpaid that amount on wiring permit #8557.

RESOLUTION NO. 18335.

BE IT RESOLVED by the Common Council of the City of San Diego, as follows:

That the sum of fifty cents be and it is hereby authorized to be paid to A. F. Martin, Ocean Beach on wiring permit #12392 account of work not being done.

RESOLUTION NO. 18336.

BE IT RESOLVED by the Common Council of the City of San Diego, as follows:

That the Department of Finance, Ways and Means be and it is hereby authorized and directed to pass the Claim of L. C. Fay according to the following recommendation, contained in Document No. 81933, on file in the office of the City Clerk, to-wit:-

"I beg to report that Mr. Lawrence C. Fay has completed the installation of the water system on the Municipal Pier. As there is no water main to connect with it is impossible to test the system out for leaks, and I think that Mr. Fay should be required to guarantee his work against all imperfections or to repair all leaks if there should be any, and other imperfections of this system when said system will have its final test. Respectfully submitted, Eugene A. Schmidt, Chief Inspector for the Harbor Improvement. APPROVED: I have to recommend that this work be accepted, subject to a guarantee on the part of the contractor that he makes good all faults in work, also that 75 per cent of the contract price be paid the contractor amounting to One thousand and eight 75/100 Dollars (\$1008.75) H. N. Manney, Superintendent of Police and Harbor Affairs." and Be It Further

RESOLVED, that the water system installed on the Municipal Pier by L. C. Fay, in accordance with contract contained in Document No. 80524 be and it is hereby accepted, subject to the guarantee against any imperfection mentioned in the foregoing recommendation.

RESOLUTION NO. 18337.

BE IT RESOLVED by the Common Council of the City of San Diego, as follows:

That an extension of forty-five (45) days time be and it is hereby granted F. J. Goggins in which to complete his contract for the grading of Arch, Monroe, Meade, New Jersey, Seaman Place and Proctor Place, between the points designated in Resolution of Award of Contract for said work, Numbered 16765, and adopted by the Common Council of said City on the 23rd day of March, 1914, and

The Superintendent of Streets of said City is hereby authorized, empowered, and directed to endorse such extension of time for the grading of Arch, Monroe, Meade and New Jersey Streets, Seaman Place and Proctor Place, between said points, upon the contract for the doing of said work.

RESOLUTION NO. 18338.

BE IT RESOLVED by the Common Council of the City of San Diego, as follows:

That the Department of Finance, Ways and Means be and it is hereby authorized and directed to purchase water pipe and pipe fittings etc for the installation of, and repair to the Water System in the Mount Hope Cemetery, according to the recommendation of the Cemetery Commission contained in Document No. 81937 wherein is set forth a list of the material desired, provided, however, that there are available funds now on hand in the Cemetery Fund to pay for said material.

RESOLUTION NO. 18339.

BE IT RESOLVED by the Common Council of the City of San Diego, as follows:

That an extension of time until the 1st day of January, 1915, in which to lay side-walks and curbs be and it is hereby granted property owners fronting on Newport Avenue, in Ccean Beach.

RESOLUTION NO. 18340.

BE IT RESOLVED by the Common Council of the City of San Diego as follows:

That an extension of time until the 1st day of December, 1914 be and it is hereby granted John J. Wahrenberger in which to lay sidewalks and curbs on Third Street, in front of Lots 13, 14, 15, and 16, Block 10, Fifth Street Addition.

RESOLUTION NO 18341.

BE IT RESOLVED by the Common Council of the City of San Diego, as follows:

That permission be and it is hereby granted Henry & Wilson to install a storage tank at 26th & M Street, capacity 200 gallons, subject to the approval of the Fire Marshal.

RESOLUTION NO. 18342.

BE IT RESCLVED by the Common Council of the City of San Diego, as follows:

That permission be and it is hereby granted F. W. Armour to install two gasoline storage tanks at 1601 India Street, capacity of tanks two hundred gallons each, subject to the approval of the Fire Marshal.

RESOLUTION NO 18343.

BE IT RESOLVED by the Common Council of the City of San Diego, as follows:

That the City Clerk be and he is hereby authorized to accept from the Pacific Telephone & Telegraph Company, their certified check in the sum of Five Hundred Dollars (\$500.00)
in lieu of a Bond to cover any damage resulting from blasting to be done by said Pacific
Telephone & Telegraph Company in said City.

RESOLUTION NO. 18344.

BE IT RESOLVED by the Common Council of the City of San Diego, as follows:

That permission be and it is hereby granted the Pacific Telephone and Telegraph

Company to do blasting in Loma Portal, subject to the usual regulations.

I HEREBY CERTIFY that the above and foregoing are full, true and correct copies of Resolutions Nos. 18328, 18329, 18330, 18331, 18332, 18333, 18334, 18335, 18336, 18337, 18338, 18339, 18340, 18341, 18342, 18343, and 18344 of the resolutions of the City of San Diego, California, as adopted by the Common Council of said City on the 13th day of October, 1914.

Allen H. Wright,

City Clerk of the City of San Diego, California.

RESOLUTION OF INTENTION NO. 1.8345.

Thorn Street.

BE IT RESOLVED By the Common Council of the City of San Diego, California, that the public interest and convenience of said City require the closing up of a portion of the street hereinafter mentioned; and,

BE IT FURTHER RESOLVED, that it is the intention of said Common Council to order the

closing up of THORN STREET, in the City of San Diego, California, from the east line of Gregory Street to the westerly line of Boundary Street.

That it is not deemed necessary that any land be taken therefor.

That the exterior boundaries of the district of lands in said city to be affected by said work and improvement, and to be assessed to pay the damages, costs and expenses thereof, are described as follows, to-wit:

Beginning at a point on the east line of Gregory Street distant 50 feet north from the north line of Thorn Street; thence east on a line parallel to and distant 50 feet north from the north line of Thorn Street to an intersection with the westerly line of Boundary Street; thence southerly along the westerly line of Boundary Street to a point distant 50 feet south from the south line of Thorn Street produced east; thence west on a line parallel to and distant 50 feet south from the south line of Thorn Street produced east and the south line of Thorn Street to an intersection with the east line of Gregory Street; thence north along the east line of Gregory Street to the point or place of beginning.

That THE EVENING TRIBUNE, a daily newspaper published and circulated, and of general circulation, in the said City of San Diego, be and it is hereby designated as the newspaper in which the Street Superintendent of said City shall cause to be published, in the manner and form required by law, notice of the passage of this Resolution of Intention, and the said Street Superintendent is hereby directed to cause notices of the passage of this resclution to be posted in the manner and form required by law, and to cause a notice similar in substance to be published in said newspaper for a period of ten days in the manner required by law.

Passed and adopted by the said Common Council of the said City of San Diego, California, this 13th day of October, 1914, by the following vote, to-wit: AYES --- COUNCILMEN Schmidt, Manney, Benbough and Adams.

NOES --- NONE.

ABSENT-COUNCILMAN Fay.

P. J. Benbough,

President Pro Tempore of the Common Council of the City of San Diego, California.

I HEREBY CERTIFY that the above and foregoing Resolution of Intention was passed by the Common Council of the said City of San Diego, at the time and by the vote above stated.

Allen H. Wright,

City Clerk of the City of San Diego, California, and Ex-Officio Clerk of the Common : Council of the said City of San Diego.

(SEAL)

W. E. Bartlett Вy Deputy.

I HEREBY CERTIFY that the above and foregoing is a full, true and correct copy of Resolution No. 18345 of the resolutions of the City of San Diego, California, as adopted by Common Council of said City on the 13th day of October, 1914.

Allen H. Wright,

City Clerk of the City of San Diego, California.

RESOLUTION OF INTENTION NO. 18346.

McKinley Street.

BE IT RESOLVED, By the Common Council of the City of San Diego, that the public interest and convenience of said city require the closing up of a portion of the street hereinafter mentioned; and,

BE IT FURTHER RESOLVED, that it is the intention of said Common Council to order the closing up of McKINLEY STREET, in said City, between the north line of Redwood Street and

the south line of Upas Street.

That it is not deemed necessary that any land be taken therefor.

That the exterior boundaries of the district of lands in said city to be affected by said work and improvement, and to be assessed to pay the damages, costs and expenses thereof, are described as follows, to-wit:

Beginning at the intersection of the north line of Redwood Street with the southwesterly line of Boundary Street; thence northwesterly along the southwesterly line of Boundary Street to the most southerly corner of lot 15, block F, East Lynhurst; thence northwesterly along the southwesterly line of lots 15, 16, 17, 18 and 21, said block F, to an intersection with the south line of Upas Street; thence west along the south line of Upas Street produced west to an intersection with the west line of lot 19, block D. East Lynhurst produced north; thence south along the west line of said lot 19 produced north and the west line of said lot 19 to the southwest corner of said lot 19; thence east along the south line of said lot 19 to the northwest corner of lot 18, said block D; thence south along the west line of said lot 18 and lots 17, 16, said block D, to the southwest corner of said lot 16; thence east along the south line of said lot 16 to the southeast corner of said lot 16; thence south along the west line of Gregory Street to an intersection with the south line of Thorn Street; thence east along the south line of Thorn Street to a point distant 125 feet east from the east line of Thorn Street; thence south on a line parallel to and distant 125 feet east from the east line of Thorn Street to an intersection with the north line of Redwood Street; thence east along the north line of Redwood Street to the point or place of beginning; excepting therefrom all public streets, roads, alleys, avenues and highways.

That THE EVENING TRIBUNE, a daily newspaper published and circulated, and of general circulation, in the said City of San Diego, be and it is hereby designated as the newspaper in which the Street Superintendent of said City shall cause to be published, in the manner by and form required/law, notice of the passage of this Resolution of Intention, and the said Street Superintendent is hereby directed to cause notices of the passage of this resolution to be posted in the manner and form required by law, and to cause a notice similar in substance to be published in said newspaper for a period of ten days in the manner required by law.

Passed and adopted by the said Common Council of the said City of San Diego, California, this 13th day of October, 1914, by the following vote, to-wit:

NOES---NONE.

ABSENT-COUNCILMAN Fay.

AYES --- COUNCILMEN Schmidt, Manney, Benbough and Adams.

P. J. Bembough,

President Pro Tempore of the Common Council of the City of San Diego, California.

I HEREBY CERTIFY that the above and foregoing Resolution of Intention was passed by the Common Council of the said City of San Diego, at the time and by the vote above stated Allen H. Wright,

City Clerk of the City of San Diego, California, and Ex-Officion Clerk of the Common Council of the said City of San Diego

(SEAL)

By W. E. Bartlett Deputy.

I HEREBY CERTIFY that the above and foregoing is a full, true and correct copy of Resolution No. 18346 of the resolutions of the City of San Diego, California, as adopted by the Common Council of said City on the 13th day of October, 1914.

Allen H. Wright,

City Clerk of the City of San Diego, California

y Jacques

eput y

RESOLUTION OF INTENTION NO. 18347.

Lawrence Street.

BE IT RESCLVED By the Common Council of the City of San Diego, California, that the public interest and convenience of said City require the closing up of a portion of the street hereinafter mentioned; and,

BE IT FURTHER RESOLVED, that it is the intention of said Common Council to order the closing up of LAWRENCE STREET, in said City, from the easterly line of San Gorgonio Street to the westerly line of San Fernando Street.

That it is not deemed necessary that any land be taken therefor.

That the exterior boundaries of the district of lands in said city to be affected by said work and improvement, and to be assessed to pay the damages, costs and expenses thereof, are described as follows, to-wit:

Beginning at a point on the easterly line of San Gorgonio Street distant 150 feet northerly from the northerly line of Lawrence Street; thence easterly on a line parallel to and distant 150 feet northerly from the northerly line of Lawrence Street to an intersection with the westerly line of San Fernando Street; thence southerly along the westerly line of San Fernando Street to a point distant 150 feet southerly from the southerly line of Lawrence Street; thence westerly on a line parallel to and distant 150 feet southerly from the southerly line of Lawrence Street to an intersection with the easterly line of San Gorgonio Street; thence northerly along the easterly line of San Gorgonio Street to the point or place of beginning; excepting therefrom all public streets, roads, alleys, avenues and highways.

That THE EVENING TRIBUNE, a daily newspaper published and circulated, and of general circulation, in the said City of San Diego, be and it is hereby designated as the newspaper in which the Street Superintendent of said City shall cause to be published, in the manner and form required by law, notice of the passage of this Resolution of Intention, and the said Street Superintendent is hereby directed to cause notices of the passage of this resolution to be posted in the manner and form required by law, and to cause a notice similar in substance to be published in said newspaper for a period of ten days in the manner required by law.

Passed and adopted by the said Common Council of the said City of San Diego, California, this 13th day of October, 1914, by the following vote, to-wit:

AYES---COUNCILMEN Schmidt, Manney, Benbough and Adams.

NOES---NONE.

ABSENT-COUNCILMAN Fay.

P. J. Benbough,

President Pro Tempore of the Common Council of the City of San Diego, California.

I HEREBY CERTIFY that the above and foregoing Resolution of Intention was passed by the Common Council of the said City of San Diego, at the time andby the vote above stated.

Allen H. Wright,

City Clerk of the City of San Diego, California, and Ex-Officio Clerk of the Common Council of the said City of San Diego.

(SEAL)

By W. E. Bartlett Deputy.

I HEREBY CERTIFY that the above and foregoing is a full, true and correct copy of Resolution No. 18347 of the resolutions of the City of San Diego, California, as adopted by the Common Council of said City on the 13th day of October, 1914.

Allen H. Wright,

City Clerk of the City of San Diego, California.

RESOLUTION OF INTENTION NO. 18348.

Gregory Street.

BE IT RESOLVED By the Common Council of the city of San Diego, California, that the public interest and convenience of said city require the closing up of a portion of the street hereinafter mentioned; and,

BE IT FURTHER RESOLVED, that it is the intention of said Common Council to order the closing up of GREGORY STREET, in said City of San Diego, between the north line of Thorn Street and the westerly line of McKinley Street.

That it is not deemed necessary that any land be taken therefor.

That the exterior boundaries of the district of lands in said city to be affected by said work and improvement, and to be assessed to pay the damages, costs and expenses thereof, are described as follows, to-wit:

Beginning at the intersection of the east line of Gregory Street with the north line of Thorn Street; thence east along the north line of Thorn Street to an intersection with the westerly line of McKinley Street; thence northerly along the westerly line of McKinley Street to an intersection with the north line of lot 16, Block D, East Lynhurst; thence west along the north line of said lot 16 to the northwest corner of said lot 16; thence south along the west line of said lot 16 and lots 15, 14, 13, 12, and 11, of said block D, to an intersection with the north line of Thorn Street; thence east along the north line of Thorn Street to the point or place of beginning; excepting therefrom all public streets, roads, alleys, avenues and highways.

That THE EVENING TRIBUNE, a daily newspaper published and circulated, and of general circulation, in the said City of San Diego, be and it is hereby designated as the newspaper in which the Street Superintendent of said City shall cause to be published, in the manner and form required by law, notice of the passage of this Resolution of Intention, and the said Street Superintendent is hereby directed to cause notices of the passage of this resolution to be posted in the manner and form required by law, and to cause a notice similar in substance to be published in said newspaper for a period of ten days in the manner required by law.

Passed and adopted by the said Common Council of the said City of San Diego, California, this 13th day of October, 1914, by the following vote, to wit:

AYES --- COUNCILMEN Schmidt, Manney, Benbough and Adams.

NOES---N ONE.

ABSENT-COUNCILMAN Fay

P. J. Benbough.

President Pro Tempore of the Common Council of the City of San Diego, California.

I HEREBY CERTIFY that the above and foregoing Resolution of Intention was passed by the Common Council of the said City of San Diego, at the time and by the vote above stated.

Allen H. Wright,

City Clerk of the City of San Diego, California, and Ex-Officio Clerk of the Common Council of the said City of San Diego.

(SEAL)

y W. E. Bartlett Deputy.

I HEREBY CERTIFY that the above and foregoing is a full, true and correct copy of Resolution No. 18348 of the resolutions of the City of San Diego, California, as adopted by the Common Council of said City on the 13th day of October, 1914.

Allen H. Wright,

City clerk of the City of San Diego, California.

By Jacque Deputy.

RESOLUTION OF INTENTION NO. 18349.

Felton Street.

BE IT RESOLVED By the Common Council of the city of San Diego, California, that the public interest and convenience of said city require the closing up of a portion of the street hereinafter mentioned; and,

BE IT FURTHER RESOLVED, that it is the intention of said Common Council to order the closing up of FELTON STREET, in said city, from a point 398.32 feet north of the southwest corner of block D, East Lynhurst to the south line of Upas Street.

That it is not deemed necessary that any land be taken therefor.

That the exterior boundaries of the district of lands in said city to be affected by said work and improvement, and to be assessed to pay the damages, costs and expenses thereof, are described as follows, to-wit:

Beginning at a point on the east line of Felton Street distant 398.32 feet north from the scuthwest corner of block D, East Lymhurst; thence east on a line parallel to and distant 398.32 feet north from the north line of Thorn Street to an intersection with the east line of lot 1, said block D, produced south; thence north along the east line of said lot 1 produced south and the east line of said lot 1 to the northeast corner of said lot 1; thence north along the east line of said lot 1 produced north to an intersection with the south line of Upas Street; thence west along the south line of Upas Street to the northwest corner of lot 24, block C, East Lymhurst; thence south along the west line of said lot 24 and the west line of lots 23, 22, 21 and 20 of said block C to the southwest corner of said lot 20; thence east along the south line of said lot 20 and said south line produced east to an intersection with the east line of Felton Street; thence north along the east line of Felton Street; thence north along the east line of Felton Street; thence north along the east line of Felton Street; therefrom all public streets, roads, alleys, avenues and highways.

That THE EVENING TRIBUNE, a daily newspaper published and circulated, and of general circulation, in the said City of San Diego, be and it is hereby designated as the newspaper in which the Street Superintendent of said City shall cause to be published, in the manner and form required by law, notice of the passage of this Resolution of Intention, and the said Street Superintendent is hereby directed to cause notices of the passage of this resolution to be posted in the manner and form required by law, and to eause a notice similar in substance to be published in said newspaper for a period of ten days in the manner required by law.

Passed and adoptedby the said Common Council of the said City of San Diego, California, this 13th day of October, 1914, by the following vote, to-wit:

AYES---COUNCILMEN Schmidt, Manney, Benbough and Adams.

ABSENT-COUNCILMAN Fay.

NOES---NONE.

P. J. Benbough,

President Pro Tempore of the Common Council of the City of San Diego, California.

I HEREBY CERTIFY that the above and foregoing Resolution of Intention was passed by the Common Council of the said City of San Diego, at the time and by the vote above stated.

Allen H. Wright,

Deput y.

City Clerk of the City of San Diego, California, and Ex-Officio Clerk of the Common Council of the said City of San Diego.

(SEAL) By W. E. Bartlett

I HEREBY CERTIFY that the above and foregoing is a full, true and correct copy of Resolution No. 18349 of the resolutions of the City of San Diego, California, as adopted by the Common Council of said City on the 13th day of October, 1914.

Allen H. Wright,

City Clerk of the City of San Diego, California.

By Aagula Deputy.

RESOLUTION OF INTENTION NO. 18350.

Works Avenue.

RESCLVED, that it is the intention of the Common Council of the City of San Diego. California, to order the following street work to be done, to-wit:

The grading, and paving with decomposed granite, to the official grade thereof, of the roadway of WORKS AVENUE, in said City, from curb line to curb line, from the east line of Kansas Street to the easterly boundary line of the City of San Diego, and also that portion of the roadway of said Works Avenue leading into all alleys, between said points, including the roadway of all terminations of streets in said Works Avenue, between said points.

Also, as a part of said work, the grading to the official grade thereof, of said Works Avenue, on both sides thereof, between the curb line of said street and the property line, from the east line of Kansas Street to the easterly boundary line of the City of San Diego, including the returns in all terminations of streets in said Works Avenue, between said points;

And also, as a part of said work, the construction of cement concrete sidewalks and cement concrete curbing on both sides of the said Works Avenue, from the east line of Kansas Street to the easterly boundary line of said City of San Diego, including the returns in all terminations of streets in said Works Avenue, between said points;

All of said work to be done as shown upon and according to the plans, drawings and typical cross-sections and specifications therefor contained in Document No. 80211, on file in the office of the City Clerk of said City, and copies of which are on file in the office of the City Engineer of said City.

All of said plans, drawings and typical cross-sections and specifications contained in said Document No. 80211 are hereby approved and adopted as the plans, drawings and typical cross-sections and specifications to be followed, in making said improvement on Works Avenue, between said points; and by reference thereto all said plans, drawings and typical cross-sections and specifications contained in said Document No. 80211, are incorporated herein and made a part hereof.

The said Common Council hereby determines that serial bonds bearing interest at the rate of seven per cent. per annum shall be issued to represent assessments of twemty-five dollars or over for the cost of said work or improvement. Said serial bonds shall extend over a period of nine years from the second day of January next succeeding their issuance, and an even annual proportion of the principal sum thereof shall be payable by coupon, on the second day of January, every year after their date, until the whole is paid, and the interest shall be payable semi-annually, by coupon, on the second days of January and July, respectively, of each year, at the rate of seven per cent. per annum on all sums unpaid, until the whole of said principal and interest are paid. Said bonds shall be issued in accordance with the provisions of an Act of the Legislature of the State of California, entitled, "An Act to Provide a System of Street Improvement Bonds to Represent Certain Assessments for the Cost of Street Work and Improvement Within Municipalities, and also for the Payment of such Bonds," approved February 27th, 1893, and of all acts supplementary thereto, or amendatory thereof. And said Common Council hereby determines that said serial bonds shall be issued to represent the expenses of said work or improvement.

That the contemplated work of improvement, hereinbefore mentioned, is in the opinion of said Common Council of more than local and ordinary public benefit, and the expense of said work and improvement is made chargeable upon the district hereinafter described, and said Common Council does hereby declare said district to be the district benefited by said

work and improvement, and to be assessed to pay the costs and expenses thereof. Said district is described as follows, to-wit: All that real property in the said City of San Diego, included within the following exterior boundry lines, to-wit:

Beginning at a point on the east line of Kansas Street distant 125 feet south from the south line of Works Avenue; thence east on a line parallel to and distant 125 feet south from the south line of Works Avenue to an intersection with the west line of 30th Street; thence easterly to an intersection of the east line of 30th Street with the north line of. the alley in block J. Subdivision of Pueblo Lot 1113, University Heights; thence easterly along the north line of the alley in said block J and easterly along the said north line of block J produced east to an intersection with the easterly boundary line of the City of San Diego; thence northerly along the east erly boundary line of the City of San Diego to the northeasterly corner of Villa Lot 78, said Subdivision of Pueblo Lot 1113, University Heights; thence westerly along the northerly line of said Villa Lot 78 and Villa Lots 77, 76, 75, 74 and 73, said Subdivision of Pueblo Lot 1113, University Heights, to a point distant 275 feet north from the north line of Works Avenue; thence west on a line parallel to and distant 275 feet north from the north line of Works Avenue to an intersection with the east line of Kansas Street; thence south along the east line of Kansas Street to the point or place of beginning; excepting therefrom all public streets, roads, alleys, avenues and highways.

A plat of which said district, indicating by a boundary line the extent of the territory included in said assessment district, approved by this Common Council, is on file in the office of the City Engineer of said City; reference to which is hereby made.

That the Evening Tribune, a daily newspaper published and circulated, and of general circulation, in the said City of San Diego, be, and it is hereby designated as the newspaper in which this Resolution of Intention shall be published by two insertions, and the notice of the passage thereof shall be published by two insertions, in the manner and by the persons required by law.

That the Clerk of the said City of San Diego be, and he is hereby directed to post this Resolution conspicuously for two days on or near the chamber door of the said Common Council, and to cause the same to be published by two insertions in said daily newspaper in the manner required by law.

That the Street Superintendent of the said City of San Diego shall, after the passage of this Resolution of Intention, cause to be conspicuously posted along all streets and parts of streets and other public places and rights of way where the work and improvement hereinbefore described is to be done and made, notices of the passage of this Resolution, in the manner and in the form required by law, and shall also cause a notice similar in substance to be published by two insertions in said daily newspaper, in the manner required by law, and thereupon said Superintendent of Streets shall cause to be filed in the office of the City Clerk of said City, affidavits showing the posting and publication of the said notices of street work.

That the City Clerk of said City be, and he is hereby directed, immediately upon the passage of this Resolution of Intention, to mail, with postage thereon prepaid, to each property owner whose property is to be assessed to pay the costs and expenses of said improvement, a postal card containing notice of the passage of this Resolution, designating the location and limits of the improvement provided for herein, and referring to this resolution for particulars, and stating that property belonging to such owner is to be assessed for said improvement, all in the manner, substance and form as prescribed by law; and thereupon said Clerk shall cause to be filed affidavits in proof of such mailing.

Passed and adopted by the said Common Council of the said City of San Diego, California, this 13th day of October, 1914, by the following vote, to-wit:

AYES---COUNCILMEN Schmidt, Manney, Benbough and Adams
NOES---NONE.

ABSENT-COUNCILMAN Fay.

P. J. Benbough,

President Pro Tempore of the Common Council of the City of San Diego, California.

I HEREBY CERTIFY that the above and foregoing Resolution of Intention was passed by the Common Council of the said City of San Diego, at the time and by the vote above stated.

Allen H. Wright,

City Clerk of the City of San Diego, California, and Ex-Officio Clerk of the Common Council of the City of San Diego.

(SEAL)

By W. E. Bartlett Deputy.

I HEREBY CERTIFY that the above and foregoing is a full, true and correct copy of Resolution No. 18350 of the resolutions of the City of San Diego, California, as adopted by the Common Council of said City on the 13th day of October, 1914.

Allen H. Wright,

City Clerk of the City of San Diego, California.

By Magaes

Deputy

RESOLUTION OF INTENTION NO. 18351.

Spruce Street and Ibis Street.

RESCLVED, that it is the intention of the Common Council of the City of San Diego, California, to order the following street work to be done upon the following streets in said city, to-wit:

The grading, to the official grade thereof, of the following streets, in said City of San Diego, to-wit:

SPRUCE STREET, for the entire width of said street, from property line to property line, from the northeasterly line of India Street to a line drawn from the intersection of the southeasterly line of Ibis Street with the northwesterly line of Spruce Street to the intersection of the northeasterly line of State Street with the southeasterly line of Spruce Street, including the entire width and length of the intersection of said Spruce Street with all cross streets, between said points, and also including the entire width and length of all terminations of streets in said Spruce Street, between said points, (excepting a strip of land 10 feet in width and 200 feet in length, on each side of the said Spruce Street, between the northeasterly line of India Street and the southwesterly line of Columbia Street) and

IBIS STREET, for the entire width of said street, from property line to property line, from the northwesterly line of Spruce Street to the southeasterly line of Sassafras Street.

Said grading to be done according to the specifications therefor contained in Ordinance No. 3510 of the ordinances of said city, and as shown upon and according to the plans, drawings and typical cross-sections contained in Document No. 81421, on file in the office of the City Clerk of said City, and copies of which are on file in the office of the City Engineer of said City.

And as a part of said work, the construction of one cement concrete catch-basin in the curb line at the intersection of the northwesterly line of Spruce Street with the northwesterly line of Ibis Street; also the construction of one cement concrete catch-basin in the curb line at the intersection of the southeasterly line of Spruce Street with the southwesterly line of State Street; also the construction of one fourteen-inch double-strength cement pipe culvert, 48 feet in length, running from said first described catch-basin to said

and the contract of the contra

last described catch-basin; also the construction of two fourteen-inch double-strength cement pipes, one being 10 feet in length, and one being 6 feet in length, leading from said catch-basins into said fourteen-inch culvert; and also the construction of one sixteen-inch double-strength cement pipe, commencing at the catch-basin last above described, and running southeasterly a distance of 30 feet; all as shown upon and according to the plans, drawings and typical cross-sections and specifications therefor contained in said Document No. 81421.

All of said plans, drawings and typical cross-sections and specifications contained in said Document No. 81421, are hereby approved and adopted as the plans, drawings and typical cross-sections and specifications to be followed, in connection with the specifications contained in said Ordinance No. 3510, in said grading and other work upon said Spruce Street and Ibis Street, between said points; and by reference thereto all said plans, drawings and typical cross-sections and specifications contained in said Document No. 81421, and said specifications contained in said Ordinance No. 3510, are incorporated herein and made a part hereof.

The said Common Council hereby determines that serial bonds bearing interest at the rate of seven per cent. per annum shall be issued to represent assessments of twenty-five dollars or over for the cost of said work or improvement. Said serial bonds shall extend over a period of nine years from the second day of January next succeeding their issuance, and an even annual proportion of the principal sum thereof shall be payable by coupon, on the second day of January, every year after their date, until the whole is paid, and the interest shall be payable semi-annually, by coupon, on the second days of January and July, respectively, of each year, at the rate of seven per cent. per annum on all sums unpaid, until the whole of said principal and interest are paid. Said bonds shall be issued in accordance with the provisions of an Act of the Legislature of the State of California, entitled, "An Act to Provide a System of Street Improvement Bonds to Represent Certain Assessments for the Cost of Street Work and Improvement Within Municipalities, and also for the Payment of such Bonds," approved February 27th, 1893, and of all acts supplementary thereto, or amendatory thereof. And said Common Council hereby determines that said serial bonds shall be issued to represent the expenses of said work or improvement.

That the contemplated work of improvement, hereinbefore mentioned, is in the opinion of said Common Council of more than local and ordinary public benefit, and the expense of said work and improvement is made chargeable upon the district hereinafter described, and said Common Council does hereby declare said district to be the district benefited by said work and improvement, and to be assessed to pay the costs and expenses thereof. Said district, is described as follows, to-wit: All that real property in the said City of San Diego, included within the following exterior boundary lines, to-wit:

Beginning at a point on the northeasterly line of India Street distant 150 feet southeasterly from the southeasterly line of Spruce Street; thence northeasterly on a line parallel to and distant 150 feet southeasterly from the southeasterly line of Spruce Street to an intersection with the southwesterly line of Columbia Street; thence northeasterly from the southeasterly line of Spruce Street; thence northeasterly from the southeasterly line of Spruce Street; thence northeasterly on a line parallel to and distant 160 feet southeasterly from the southeasterly line of Spruce Street to a point distant 100 feet northeasterly from the northeasterly line of State Street; thence northwesterly on a line parallel to and distant 100 feet northeasterly from the northeasterly line of Spruce Street; thence northeasterly line of State Street to an intersection with the southeasterly line of Spruce Street; thence northeasterly to a point on the northwesterly line of Spruce Street distant 236.86 feet southwesterly from the southwesterly line of Horton Avenue; thence northwesterly along the northeasterly line of Richard's Re-subdivision a distance of 110.42 feet to a point; thence north 53° 50' 40" along the southeasterly line of said Richard's Re-subdivision a

distance of 137.16 feet to a point; thence north 36° 12' west along the southwesterly line of said Richard's Re-subdivision a distance of 100.44 feet to a point; thence north 53° 50' 20" east along the southeasterly line of said Richard's Re-subdivision a distance of 99.64 feet toan intersection with the southwesterly line of Horton Avenue; thence northwesterly along the southwesterly line of Horton Avenue to an intersection with the southeasterly line of Sassafras Street; thence southwesterly along the southeasterly line of Sassafras Street to an intersection with the northwesterly line of lot 6, Richard's Re-subdivision; thence southwesterly along the northwesterly lines of lots 6, 7, 8, 9, 10, 11, 12, 13, Richard's Re-subdivision to an intersection with the southwester y line of Richard's Re-subdivision; thence northwesterly along the southwesterly line of Richard's Re-subdivision to a point distant 160 feet northwesterly from the northwesterly line of Spruce Street; thence southwesterly on a line parallel to and distant 160 feet horthwesterly from the northwesterly line of Spruce Street to an intersection with the northeasterly line of Columbia Street; thence southwesterly to a point on the southwesterly line of Columbia Street distant 150 feet northwesterly from the northwesterly line of Spruce Street; thence southwesterly on a line parallel to and distant 150 feet northwesterly from the northwesterly line of Spruce Street to an intersection with the northeasterly line of India Street; thence southeasterly along the northeasterly line of India Street to the point or place of beginning; excepting therefrom all public streets, roads, alleys, avenues and highways.

A plat of which said district, indicating by a boundary line the extent of the territory included in said assessment district, approved by this Common Council, is on file in the office of the City Engineer of said city; reference to which is hereby made.

That the Evening Tribune, a daily newspaper published and circulated, and of general circulation, in the said City of San Diego, be, and it is hereby designated as the newspaper in which this Resolution of Intention shall be published by two insertions, and the notice of the passage thereof shall be published by two insertions, in the manner and by the persons required by law.

That the Clerk of the said City of San Diego be, and he is hereby directed to post this Resolution conspicuously for two days on or near the chamber door of the said Common Council, and to cause the same to be published by two insertions in said daily newspaper in the manner required by law.

That the Street Superintendent of the said City of San Diego shall, after the passage of this Resolution of Intention, cause to be conspicuously posted along all streets and parts of streets and other public places and rights of way where the work and improvement hereinbefore described is to be done and made, notices of the passage of this Resolution, in the manner and in the form required by law, and shall also cause a notice similar in substance to be published by two insertions in said daily newspaper, in the manner required by law, and thereupon said Superintendent of Streets shall cause to be filed in the office of the City Clerk of said City, affidavits showing the posting and publication of the said notices of street work.

That the City Clerk of said City be, and he is hereby directed, immediately upon the passage of this Resolution of Intention, to mail, with postage thereon prepaid, to each property owner whose property is to be assessed to pay the costs and expenses of said improvement, a postal card containing notice of the passage of this Resolution, designating the location and limits of the improvement provided for herein, and referring to this resolution for particulars, and stating that property belonging to such owner is to be assessed for said improvement, all in the manner, substance and form as prescribed by law, and thereupon said Clerk shall cause to be filed affidavits in proof of such mailing.

Passed and adopted by the said Common Council of the said City of San Diego, California, this 13th day of October, 1914, by the following vote, to-wit:

and

AYES --- COUNCILMEN Schmidt, Manney, Benbough, Adams. and Fay

NOES---NONE.

ABSENT-COUNCILMAN Fay.

P. J. Benbough,

President Pro Tempore of the Common Council of the City of San Diego, California.

I HEREBY CERTIFY that the above and foregoing Resolution of Intention was passed by the Common Council of the said City of San Diego, at the time and by the vote above stated.

Allen H. Wright,
City Clerk of the City of San Diego, California, and Ex-Officio

Clerk of the Common Council of the City of San Diego.

(SEAL)

By W. E. Bartlett Deputy.

I HEREBY CERTIFY that the above and foregoing is a full, true and correct copy of Resolution No. 18351 of the resolutions of the City of San Diego, California, as adopted by the Common Council of said City on the 13th day of October, 1914.

Allen H. Wright,

City Clerk of the City of San Diego, California.

By Talques Deputy

RESOLUTION OF INTENTION NO. 18352.

Upas Street.

RESOLVED, that it is the intention of the Common Council of the City of San Diego, California, to order the following street work to be done, to-wit:

The grading, to the official grade thereof, of UPAS STREET, in said city, for the entire width of said street, from property line to property line, from the east line of Vermont Street to the west line of Park Boulevard, including the entire width and length of all terminations of streets in said Upas Street, between said points, according to the specifications therefor contained in Ordinance No. 3510 of the ordinances of said city, and as shown upon the plans, drawings and typical cross-sections contained in Document No. 79163, on file in the office of the City Clerk of said city, and copies of which are on file in the office of the City Engineer of said City.

All of said plans, drawings and typical cross-sections contained in said Document No. 79163 are hereby approved and adopted as the plans, drawings and typical cross-sections to be followed, in connection with the specifications contained in said Ordinance No. 3510, in said grading of said Upas Street, between said points; and by reference thereto all said plans, drawings and typical cross-sections contained in said Document No. 79163 and said specifications contained in said Ordinance No. 3510, are incorporated herein and made a part hereof.

The said Common Council hereby determines that serial bonds bearing interest at the rate of seven per cent. per annum shall be issued to represent assessments of twenty-five dollars or over for the cost of said work or improvement. Said serial bonds shall extend over a period of nine years from the second day of January next succeeding their issuance, and an even annual proportion of the principal sum thereof shall be payable by coupon, on the second day of January, every year after their date, until the whole is paid, and the interest shall be payable semi-annually, by coupon, on the second days of January and July, respectively, of each year, at the rate of seven per cent. per annum on all sums unpaid, until the whole of said principal and interest are paid. Said bonds shall be issued in accordance with the provisions of an Act of the Legislature of the State of California, entitled, "An Act to Provide a System of Street Improvement Bonds to Represent Certain Assessments for the Cost of Street Work and Improvement Within Municipalities, and also for the

Payment of such Bonds," approved February 27th, 1893, and of all acts supplementary thereto, or amendatory thereof. And said Common Council hereby determines that said serial bonds shall be issued to represent the expenses of said work or improvement.

That the contemplated work of improvement, hereinbefore mentioned, is in the opinion of said Common Council of more than local and ordinary public benefit, and the expense of said work and improvement is made chargeable upon the district hereinafter described, and said Common Council does hereby declare said district to be the district benefited by said work and improvement, and to be assessed to pay the costs and expenses thereof. Said district is described as follows, to-wit: All that real property in the said City of San Diego, included within the following exterior boundry lines, to-wit:

Beginning at a point on the west line of Park Boulevard distant 150 feet north from the north line of Upas Street; thence west on a line parallel to and distant 150 feet north from the north line of Upas Street to an intersection with the east line of Vermont Street; thence south along the east line of Vermont Street and the east line of Vermont Street produced south to an intersection with the north line of Balboa Park; thence east along the north line of Balboa Park to an intersection with the west line of Park Boulevard produced south; thence north along the west line of Park Boulevard produced south and the west line of Park Boulevard to the point of place of beginning; excepting therefrom all public streets. roads, alleys, avenues and highways.

A plat of which said district, indicating by a boundary line the extent of the territory included in said assessment district, approved by this Common Council, is on file in the office of the City Engineer of said city; reference to which is hereby made.

That the Evening Tribune, a daily newspaper published and circulated, and of general circulation, in the said City of San Diego, be, and it is hereby designated as the newspaper in which this Resolution of Intention shall be published by two insertions, and the notice of the passage thereof shall be published by two insertions, in the manner and by the persons required by law.

That the Clerk of the said City of San Diego be, and he is hereby directed to post this Resolution conspicuously for two days on or near the chamber door of the said Common Council, and to cause the same to be published by two insertions in said daily newspaper in the manner required by law.

That the Street Superintendent of the said City of San Diego shall, after the passage of this Resolution of Intention, cause to be conspicuously posted along all streets and parts of streets and other public places and rights of way where the work and improvement herein-before described is to be done and made, notices of the passage of this Resolution, in the manner and in the form required by law, and shall also cause a notice similar in substance to be published by two insertions in said daily newspaper, in the manner required by law, and thereupon said Superintendent of Streets shall cause to be filed in the office of the City Clerk of said City, affidavits showing the posting and publication of the said notices of street work.

That the City Clerk of said City be, and he is hereby directed, immediately upon the passage of this Resolution of Intention, to mail, with postage thereon prepaid, to each property owner whose property is to be assessed to pay the costs and expenses of said improvement, a postal card containing notice of the passage of this Resolution, designating the location and limits of the improvement provided for herein, and referring to this resolution for particulars, and stating that property belonging to such owner is to be assessed for said improvement, all in the manner, substance and form as prescribed by law; and thereupon said Clerk shall cause to be filed affidavits in proof of such mailing.

Passed and adopted by the said Common Council of the said City of San Diego, California, this 13th day of October, 1914, by the following vote, to-wit:

AYES --- COUNCILMEN Schmidt, Manney, Benbough and Adams.

NOES --- NONE.

ABSENT-COUNCILMAN Fay.

P. J. Benbough,

President Pro Tempore of the Common Council of the City of San Diego, California.

I HEREBY CERTIFY that the above and foregoing Resolution of Intention was passed by the Common Council of the said City of San Diego, at the time and by the vote above stated.

Allen H. Wright,

City Clerk of the City of San Diego, California, and Ex-Officio Clerk of the Common Council of the City of San Diego.

(SEAL)

, By W. E. Bartlett Deputy.

I HEREBY CERTIFY that the above and foregoing is a full, true and correct copy of Resolution No. 18352 of the resolutions of the City of San Diego, California, as adopted by the Common Council of said City on the 13th day of October, 1914.

Allen H. Wright,

City Clerk of the City of San Diego, California.

By Magaels Deput

RESOLUTION OF INTENTION NO. 18353.

Pescadero Avenue.

RESOLVED, that it is the intention of the Common Council of the City of San Diego, California, to order the following street work to be done, to-wit:

The grading, and paving with decomposed granite, to the official grade thereof, of the roadway of PESCADERO AVENUE, in said City, from curb line to curb line, from the southeasterly line of De Foe Street to the northwesterly line of Santa Barbara Street, including the roadway of all intersections of said Pescadero Avenue with all cross streets, between said points;

Also, as a part of said work, the grading to the official grade thereof, of said Pescadero Avenue, on both sides thereof, between the curb line of said street and the property line, from the southeasterly line of De Foe Street to the northwesterly line of Santa Barbara Street, including the returns in all intersections of said Pescadero Avenue with all cross streets, between said points;

And also, as a part of said work, the construction of cement concrete curbing and cement concrete gutters on both sides of the said Pescadero Avenue, from the southeasterly line of De Foe Street to the northwesterly line of Santa Barbara Street, including the curbing in the returns at the intersections of said Pescadero Avenue with all cross streets, between said points, (excepting the gutters in the returns at the intersections of said Pescadero Avenue with all cross streets, between said points);

And also, as a part of said work, the construction of two ten-inch double-strength cement pipe culverts, 60 feet in length, together with their accessories and accessory culverts, at each of the intersections of said Pescadero Avenue with Ebers Street, Froude Street, and Guizot Street; and also the construction of one ten-inch single-strength cement pipe culvert, 92 feet in length, together with its accessories, across the said Pescadero Avenue, at a point 135 feet southeasterly from the southeasterly line of De Foe Street;

All of said work to be done as shown upon and according to the plans, drawings and typical cross-sections and specifications therefor contained in Document No. 79836, on file in the office of the City Clerk of said City, and copies of which are on file in the office of the City Engineer of said City.

All of said plans, drawings and typical cross-sections and specifications contained

in said Document No. 79836 are hereby approved and adopted as the plans, drawings and typical cross-sections and specifications to be followed in said grading and paving and other work upon said Pescadero Avenue, between said points; and by reference thereto all said plans, drawings and typical cross-sections and specifications contained in said Document No. 79836, are incorporated herein and made a part hereof.

The said Common Council hereby determines that serial bonds bearing interest at the rate of seven per cent. per annum shall be issued to represent assessments of twenty-five dollars or over for the cost of said work or improvement. Said serial bonds shall extend over a period of nine years from the second day of January next succeeding their issuance, and an even annual proportion of the principal sum thereof shall be payable by coupon, on the second day of January, every year after their date, until the whole is paid, and the interest shall be payable semi-annually, by coupon, on the second days of January and July, respectively, of each year, at the rate of seven per cent. per annum on all sums unpaid, until the whole of said principal and interest are paid. Said bonds shall be issued in accordance with the provisions of an Act of the Legislature of the State of California, entitled, "An Act to Provide a System of Street Improvement Bonds to Represent Certain Assessments for the Cost of Street Work and Improvement Within Municipalities, and also for the Payment of such Bonds," approved February 27th, 1893, and of all acts supplementary the reto, or amendatory thereof. And said Common Council hereby determines that said serial bonds shall be issued to represent the expenses of said work or improvement.

That the contemplated work of improvement, hereinbefore mentioned, is in the opinion of said Common Council of more than local and ordinary public benefit, and the expense of said work and improvement is made chargeable upon the district hereinafter described, and said Common Council does hereby declare said district to be the district benefited by said work and improvement, and to be assessed to pay the costs and expenses thereof. Said district is described as follows, to-wit: All that real property in the said City of San Diego included within the following exterior boundry lines, to-wit:

Beginning at a point on the northwesterly line of Santa Barbara Street distant 150 feet southwesterly from the southwesterly line of Pescadero Avenue; thence northwesterly on a line parallel to and distant 150 feet southwesterly from the southwesterly line of Pescadero Avenue to an intersection with the southeasterly line of De Foe Street; thence northeasterly along the southeasterly line of De Foe Street to a point distant 150 feet northeasterly from the northeasterly on a line parallel to and distant 150 feet northeasterly from the northeasterly line of Pescadero Avenue to an intersection with the northwesterly line of Santa Barbara Street; thence southwesterly along the northwesterly line of Santa Barbara Street; thence southwesterly along the northwesterly line of Santa Barbara Street to the point or place of beginning; excepting therefrom all public streets, reads, alleys, avenues and highways.

A plat of which said district, indicating by a boundary line the extent of the territory included in said assessment district, approved by this Common Council, is on file in the office of the City Engineer of said City; reference to which is hereby made.

That the Evening Tribune, a daily newspaper published and circulated, and of general circulation, in the said City of San Diego, be, and it is hereby designated as the newspaper in which this Resolution of Intention shall be published by two insertions, and the notice of the passage thereof shall be published by two insertions, in the manner and by the persons required by law.

That the Clerk of the said City of San Diego be, and he is hereby directed to post this Resolution conspicuously for two days on or near the chamber door of the said Common Council, and to cause the same to be published by two insertions in said daily newspaper in the manner required by law.

That the Street Superintendent of the said City of San Diego shall, after the passage

of this Resolution of Intention, cause to be conspicuously posted along all streets and parts of streets and other public places and rights of way where the work and improvement herein-before described is to be done and made, notices of the passage of this Resolution, in the manner and in the form required by law, and shall also cause a notice similar in substance to be published by two insertions in said daily newspaper, in the manner required by law, and thereupon said Superintendent of Streets shall cause to be filed in the office of the City Clerk of said City, affidavits showing the posting and publication of the said notices of street work.

That the City Clerk of said City be, and he is hereby directed, immediately upon the passage of this Resolution of Intention, to mail, with postage thereon prepaid, to each property owner whose property is to be assessed to pay the costs and expenses of said improvement, a postal card containing notice of the passage of this Resolution, designating the location and limits of the improvement provided for herein, and referring to this resolution for particulars, and stating that property belonging to such owner is to be assessed for said improvement, all in the manner, substance and form as prescribed by law; and thereupon said Clerk shall cause to be filed affidavits in proof of such mailing.

Passed and adopted by the said Common Council of the said City of San Diego, California, this 13th day of October, 1914, by the following vote, to-wit:

NOES---NONE.

ABSENT-COUNCILMAN Fay.

AYES --- COUNCILMEN Schmidt, Manney, Benbough and Adams.

P. J. Benbough,

President Pro Tempore of the Common Council of the City of San Diego, California.

I HEREBY CERTIFY that the above and foregoing Resolution of Intention was passed by the Common Council of the said City of San Diego, at the time and by the vote above stated.

Allen H. Wright,

City Clerk of the City of San Diego, California, and Ex-Officio Clerk of the Common Council of the City of San Diego.

(SEAL)

By W. E. Bartlett Deputy.

I HEREBY CERTIFY that the above and foregoing is a full, true and correct copy of Resolution No. 18353 of the resolutions of the City of San Diego, California, as adopted by the Common Council of said City on the 13th day of October, 1914.

Allen H. Wright,

City Clerk of the City of San Diego, California

By ya Jacques Deputy

RESOLUTION OF INTENTION NO. 18354.

Abbott Street Lighting No. 1.

RESOLVED, that it is the intention of the Common Council of the City of San Diego, California, to order the following improvement to be made within said city, to-wit:

The installation upon the sidewalks on both sides of ABBOTT STREET, in and along the curb line of said sidewalks, between the south line of Voltaire Street and the north line of Newport Avenue, in Ocean Beach and Ocean Bay Beach, in said City of San Diego, of ornamental iron posts, carrying clusters of incandescent lights, for the lighting of said Abbott Street, between said points.

Also, the installation on both sides of said Abbott Street, between said points, of underground conduits and electric wires, for the purpose of furnishing electric current for the lighting of said Abbott Street.

Also, the furnishing of electric current for the lighting of said Abbott Street,

between said points, together with the maintenance of the said posts, wires, conduits and lamps thereon; such furnishing of electric current and such maintenance of appliances to be for the period of one year from and after the date of the contract for the same.

Said work of improvement shall be done in all respects according to, and at the places shown by, and of the materials provided for in, the plans and specifications therefor to be hereafter prepared by the City Engineer of said city, and furnished to this Common Council, as hereinafter set forth.

That the exterior boundaries of the district in said City of San Diego to be benefited by said improvement, and to be assessed to pay the costs and expenses thereof, and to be known as the assessment district, are hereby specified as follows, to-wit:

Beginning at a point on the northeasterly line of Newport Avenue distant 100 feet southeasterly from the southeasterly line of Abbott Street; thence northeasterly on a line parallel to and distant 100 feet southeasterly from the southeasterly line of Abbott Street to an intersection with the southwesterly line of Brighton Avenue; thence northeasterly to a point on the northeasterly line of Brighton Avenue distant 120 feet southeasterly from the southeasterly line of Abbott Street; thence northeasterly on a line parallel to and distant 120 feet southeasterly from the southeasterly line of Abbott Street to an intersection with the southeasterly line of Ocean Bay Beach; thence nonthwesterly along the southeasterly line of Ocean Bay Beach to a point distant 100 feet scutheasterly from the southeasterly line of Abbott Street; thence northeasterly on a line parallel to and distant 100 feet southeasterly from the southeasterly line of Abbott Street to the southeasterly corner of lot 5, block 102, Ocean Bay Beach; thence northerly along the easterly line of said lot 5, to the northeasterly corner of said lot 5; thence northwesterly along the northeasterly line of said lot 5 to the northerly corner of said lot 5; thence northwesterly to the northeasterly corner of block A, Ocean Bay Beach; thence southwesterly along the northwesterly line of said block A to the westerly corner of said block A; thence southeasterly along the southwesterly line of said block A to a point distant 100 feet northwesterly from the northwesterly line of Abbott Street; thence southwesterly on a line parallel to and distant 100 feet northwesterly from the northwesterly line of Abbott Street to an intersection with the south westerly line of Ocean Bay Beach; thence northwesterly along the southwesterly line of said Ocean Bay Beach to a point distant 120 feet northwesterly from the northwesterly line of Abbott Street; thence southwesterly on a line parallel to and distant 120 feet northwesterly from the northwesterly line of Abbott Street to an intersection with the northeasterly line of Brighton Avenue; thence southerly to a point on the southwesterly line of Brighton Avenue distant 100 feet northwesterly from the northwesterly line of Abbott Street; thence southwesterly on a line parallel to and distant 100 feet northwesterly from the northwesterly line of Abbott Street to an intersection with the northeasterly line of Santa Monica Avenue; thence southwesterly to a point on the southwesterly line of Santa Monica Avenue distant 128 feet northwesterly from the northwesterly line of Abbott Street; thence southerly along the westerly line of block 80, Ocean Beach, to the southwesterly corner of said block 80; thence southeasterly along the northeasterly line of Newport Avenue to the point or place of beginning; excepting therefrom all public streets, roads, alleys, avenues and highways.

Said Common Council does hereby order that one-fifth of the costs and expenses of said improvement of furnishing electric current and maintenance of appliances shall be paid out of the Treasury of said City, from the Street Light Fund of said city, and the entire costs and expenses of the installation of said ornamental iron posts, and four-fifths of the costs and expenses of furnishing said electric current and maintenance of appliances shall be assessed upon the said district.

That the proposed improvement is hereby referred to the City Engineer of said city, and said City Engineer is hereby directed to make and file, with the Clerk of said Common

Council, a report, in writing, presenting the following:

- 1. Plans and specifications for the work required in order to make said improvements;
- 2. An estimate of the cost of said improvement and of the incidental expenses in connection the rewith;
- 3. A diagram showing the district above referred to, and also the boundaries and dimensions of the respective subdivisions of the land within said district, each of which subdivisions ef-the-land-within-said-district, each of which subdivisions ef-the-land-within-said-district; each of which subdivisions ef-the-land-within-said-district
- 4. A proposed assessment of the total amount of the costs and expenses of the proposed improvement upon the several subdivisions of land in said district in proportion to the estimated benefits to be received by such subdivisions, respectively, from said improvement; provided, that whenever any portion or percentage of the cost and expenses of such improvement is ordered to be paid out of the treasury of the municipality, as hereinabove provided, the amount of such portion or percentage shall first be deducted from the total estimated cost and expenses of such improvement, and the assessment upon property, proposed in said report, shall include only the remainder of said estimated costs and expenses. Said assessment shall refer to such subdivisions upon said diagram by the respective red ink numbers thereof, and shall show the names of the owners, if known, otherwise designating them as unknown. No mistake in the name of the owner of any parcel of land shall affect the validity of the assessment thereon.

This proceeding shall be designated as "Abbott Street Lighting No. 1."

Passed and adopted by the said Common Council of the said City of San Diego, California, this 13th day of October, 1914, by the following vote, to-wit:

AYES---COUNCILMEN Schmidt, Manney, Benbough and Adams.

NOES---NONE.

ABSENT-COUNCILMAN Fay.

P. J. Benbough,

President Pro Tempore of the Common Council of the City of San Diego, California.

I HEREBY CERTIFY that the above and foregoing Resolution was passed by the Common Council of the said City of San Diego, at the time and by the vote, above stated.

Allen H. Wright,

City Clerk of the City of San Diego, California, and Ex-Officio Clerk of the Common Council of the City of San Diego.

(SEAL)

. . . .

By W. E. Bartlett Deputy

I HEREBY CERTIFY that the above and foregoing is a full, true and correct copy of Resolution No. 18354 of the resolutions of the City of San Diego, California, as adopted by the Common Council of said City on the 13th day of October, 1914.

Allen H. Wright,

City Clerk of the City of San Diego, California.

By Magael Deputy

RESOLUTION OF AWARD NO. 18355.

Sewer in Frary Heights and in Alley between

Herman Street and 32nd Street.

RESOLVED, that the Common Council of the City of San Diego, California, having in open session on the 28th day of September, 1914, opened, examined and publicly declared all sealed proposals or bids offered for doing the following work, to-wit:

The construction of a six-inch salt-glazed vitrified pipe sewer, together with fifteen brick manholes and accessories, said sewer commencing at the present manhole located in the

the structure of the second water per contract of the period and period of the second of the second

alley in block 11 of Frary Heights; thence northerly on an angle of 44° 46° east, a distance of 317.5 feet; thence northerly on an angle of 22° 59' east, 126.0 feet to the center line of the alley in block 10 of Frary Heights; thence northerly on an angle of 20° 46' west a distance of 186.7 feet to the center line of the alley in block 5 of Frary Heights produced southerly; thence north along the center line of the alley through blocks 5 and 4 of Frary Heights, blocks 40 and 39 and 38 of Park Villas, along the alley between block E of Mc-Fadden & Buxton's North Park and block 38 of Park Villas; along the center line of the alley through block D of McFadden & Buxton's north Park, and blocks 5 and 4 of Hartley's North Park, and across the intervening streets, to the center line of the alley running easterly and westerly through said block 4; also a six-inch salt-glazed vitrified pipe sewer line. 210 feet in length, together with one brick flush tank, in the alley running easterly and westerly through said block, 4, to connect with the sewer last above described; all as shown upon and according to the plans, drawings and typical cross-sections and specifications therefor contained in Document No. 75968, on file in the office of the City Clerk of said City, and copies of which are on file in the office of the City Engineer of said City; and said manholes and said flush tank and access ories shall be constructed at the points shown upon and according to, the said plans, drawings and typical cross-sections and specifications contained in said Document No. 75968.

All of said plans, drawings and typical cross-sections and specifications contained in said Document No. 75968 are, by reference thereto incorporated herein and made a part hereof.

The costs and expenses of said work and improvement are to be assessed upon the district which is more particularly described in Resolution of Intention No. 17655, on file in the office of the City Clerk of said City.

The said Common Council determined that serial bonds to extend over a period of nine years from the second day of January next succeeding their issuance, bearing interest at the rate of seven per cent per annum, shall be issued to represent assessments of twenty-five dollars or over for the costs of said work or improvement.

For further particulars reference is hereby made to said Resolution of Intention No. 17655.

All of said improvements to be made and said work to be done under and in conformity with that certain Act of the Legislature of the State of California, known as the "Vrooman Act."

Said Common Council hereby rejects all of said proposals or bids, except the next herein mentioned, and hereby awards the contract for said work to the lowest, regular, responsible bidder, to-wit: To A. C. Hose, at the prices specified in his bid for said work, on file in the office of the Clerk of said City of San Diego, to-wit: Sewer, complete, for the sum of \$4975.00.

The Clerk of said City of San Diego is hereby directed to post a notice of this award conspicuously for five days on or near the chamber door of the said Common Council, and also to cause said notice to be published for two days in The Evening Tribune, a daily newspaper published and circulated and of general circulation, in said City of San Diego, and hereby designated for that purpose.

Passed and adopted by the said Common Council of the said City of San Diego, California, this 13th day of October, 1914, by the following vote, to-wit:

AYES --- COUNCILMEN Schmidt, Manney, Benbough and Adams.

NCES---NONE.

ABSENT-COUNCILMAN Fay.

City of San Diego, California.

The foregoing Resolution of Award was thereupon approved by the said Common Council of the said City of San Diego, California, this 13th day of October, 1914, by the following vote, to-wit:

AYES --- COUNCILMEN Schmidt, Manney, Benbough and Adams.

NOES---NONE.

ABSENT-COUNCILMAN Fay.

being a three-fourths vote of said Common Council.

P. J. Benbough,

President Pro Tempore of the Common Council of the City of San Diego, California.

I HTREBY CERTIFY that the above and foregoing is a full, true and correct copy of Resolution No. 18355 of the resolutions of the City of San Diego, California, as adopted by the Common Council of said City on the 13th day of October, 1914.

Allen H. Wright,

City Clerk of the City of San Diego, California.

By Macques

RESOLUTION OF AWARD NO. 18356.

Sewer in Alley between Iowa Street and Illinois Street.

RESOLVED, that the Common Council of the City of San Diego, California, having in open session on the 28th day of September, 1914, opened, examined and publicly declared all sealed proposals or bids offered for doing the following work, to-wit:

The construction of a six-inch salt-glazed vitrified pipe sewer, together with one brick flush tank and five brick manholes and accessories, commencing at the termination of the present sewer line in the alley running easterly and westerly in block 2 of Hartley's North Park; running thence east 46 feet; thence northeasterly 200 feet to the intersection of the center line of the alley in block 209 of University Heights with the north line of University Avenue; thence northerly along the center line of the alley through blocks 209 and 162 of University Heights, and across the intervening streets, to a point 25 feet south from the south line of Polk Avenue; all as shown upon and according to the plans, drawings and typical cross-sections and specifications therefor contained in Document No. 76013, on file in the office of the City Clerk of said City, and copies of which are on file in the Engineer office of the City Clerk of said City; and said manholes, flush tank and accessories shall be constructed at the points shown upon said plans, drawings and typical cross-sections contained in said Document No. 76013.

All of said plans, drawings and typical cross-sections and specifications contained in said Document No. 76013, are by reference thereto incorporated herein and made a part hereof.

The costs and expenses of said work and improvement are to be assessed upon the district which is more particularly described in Resolution of Intention No. 17654, on file in the office of the City Clerk of said City.

The said Common Council determined that serial bonds to extend over a period of nine years from the second day of January next succeeding their issuance, bearing interest at the rate of seven per cent. per annum, shall be issued to represent assessments of twenty-five dollars or over for the costs of said work or improvement.

For further particulars, reference is hereby made to said Resolution of Intention No. 17654:

All of said improvements to be made and said work to be done under and in conformity with that certain Act of the Legislature of the State of California, known as the "Vrooman

Act."

Said Common Council hereby rejects all of said proposals or bids, except the next herein mentioned, and hereby awards the contract for said work to the lowest, regular, responsible bidder, to-wit: To C. H. Julian, at the prices specified in his bid for said work, on file in the office of the Clerk of said City of San Diego, to-wit: Sewer, complete, for the sum of \$1213,70.

The Clerk of said City of San Diego is hereby directed to post a notice of this award conspicuously for five days on or near the chamber door of the said Common Council, and also to cause said notice to be published for two days in The Evening Tribune, a daily newspaper published and circulated and of general circulation, in said City of San Diego, and hereby designated for that purpose.

Passed and adopted by the said Common Council of the said City of San Diego, California, this 13th day of October, 1914, by the following vote, to-wit:

AYES --- COUNCILMEN Schmidt, Manney, Benbough and Adams.

NOES---NONE.

ABSENT-COUNCILMAN Fay.

P. J. Benbough.

President Pro Tempore of the Common Council of the City of San Diego, California.

The foregoing Resolution of Award was thereupon approved by the said Common Council of the said City of San Diego, California, this 13th day of October, 1914, by the following vote, to-wit:

AYES --- COUNCILMEN Schmidt, Manney, Benbough and Adams.

ABSENT-COUNCILMAN Fay.

NOES---NONE.

being a three-fourths vote of said Common Council.

P. J. Benbough,

President Pro Tempore of the Common Council of the City of San Diego, California.

I HEREBY CERTIFY that the above and foregoing is a full, true and correct copy of Resolution No. 18356 of the resolutions of the City of San Diego, California, as adopted by the Common Council of said City on the 13th day of October, 1914.

Allen H. Wright,

City Clerk of the City of San Diego, California.

By All Peruty.

RESOLUTION OF AWARD NO. 18357.

Bancroft Street.

RESOLVED, that the Common Council of the City of San Diego, California, having in open session on the 14th day of September, 1914, opened, examined and publicly declared all sealed proposals or bids offered for doing the following work, to-wit:

All the street work described in Resolution of Intention No. 17581, adopted by the Common Council on June 22nd, 1914, and on file in the office of the City Clerk of said City, for the improvement of BANCROFT STREET, in said city, from the north line of Upas Street to the south line of Lincoln Avenue and the southwesterly line of Boundary Street.

For a description of the work reference is hereby made to said Resolution of Intention No. 17581.

All of said street work to be done according to and as shown upon the plans, drawings and typical cross-sections and specifications contained in Document No. 78047, on file in the office of the City Clerk of said City, and copies of which are on file in the office of

the City Engineer of said City; and by reference thereto all the said plans, drawings and typical cross-sections and specifications contained in said Document No. 78047, are incorporated herein and made a part hereof.

The costs and expenses of said work and improvement are to be assessed upon the district which is more particularly described in said Resolution of Intention No. 17581.

The said Common Council determined that serial bonds to extend over a period of nine years from the second day of January next succeeding their issuance, bearing interest at the rate of seven per cent. per annum, shall be issued to represent assessments of twenty-five dollars or over for the costs of said work or improvement.

For further particulars reference is hereby made to said Resolution of Intention No. 17581.

Said Common Council hereby rejects all of said proposals or bids, except the next herein mentioned, and hereby awards the contract for said work to the lowest, regular, responsible bidder, to-wit: To G. R. DALEY, at the prices specified in his bid for said work, on file in the office of the Clerk of said City of San Diego, to-wit: Excavation, per cubic yard, 40 cents; Embankment, per cubic yard, 5 cents; Paving, per square foot, 4-49/100 cents; Cement sidewalks, per square foot, 12-1/2 cents; Cement Curb, per lineal foot, 40 cents; Culverts and accessories, \$338.00.

The Clerk of said City of San Diego is hereby directed to post a notice of this award conspicuously for five days on or near the chamber door of the said Common Council, and also to cause said notice to be published for two days in The Evening Tribune, a daily newspaper published and circulated and of general circulation, in said City of San Diego, and hereby designated for that purpose.

Passed and adopted by the said Common Council of the said City of San Diego, California, this 13th day of October, 1914, by the following vote, to-wit:

AYES --- COUNCILMEN Schmidt, Manney, Benbough and Adams.

NOES---NONE.

ABSENT-COUNCILMAN Fay.

P. J. Benbough,

President Pro Tempore of the Common Council of the City of San Diego, California.

The foregoing Resolution of Award was thereupon approved by the said Common Council of the said City of San Diego, California, this 13th day of October, 1914, by the following vote, to-wit:

AYES --- COUNCILMEN Schmidt, Manney, Benbough and Adams.

NOES---NONE.

ABSENT-COUNCILMAN Fay.

being a three-fourths vote of said Common Council.

P. J. Benbough,

President Pro Tempore of the Common Council of the City of San Diego, California.

I HEREBY CERTIFY that the above and foregoing is a full, true and correct copy of Resolution No. 18357 of the resolutions of the City of San Diego, California, as adopted by the Common Council of said City on the 13th day of October, 1914.

Allen H. Wright,

City Clerk of the City of San Diego, California.

By Yagacques Dept

RESOLUTION NO. 18358.

WHEREAS, Miss E. B. Scripps, of the City of San Diego, California, offers to pay the said City the sum of five thousand dollars towards the paving and otherwise improving of the city highway across the Torrey Pines Hill in Pueblo Lot 1338 of the Pueblo Lands of said City, on condition that she be not further assessed for any property north of the south line of said Pueblo Lot for the immediate improvement of the said highway; NOW, THEREFORE,

BE IT RESOLVED By the Common Council of the City of San Diego, as follows:

That the said sum of five thousand dollars be, and the same is hereby accepted, the said sum to be paid into the Pueblo Lands Fund of said City, and to be held in trust to be applied to the improvement of the said highway along and over the said Torrey Pines Hill, in consideration whereof the City of San Diego hereby agrees that no further sum or sums shall be assessed against the property of the said E. B. Scripps north of the south line of said Pueblo Lot 1338.

Passed and adopted by the said Common Council of the said City of San Diego, California, this 13th day of October, 1914, by the following vote, to-wit:

AYES --- COUNCILMEN Schmidt, Manney, Benbough and Adams.

NOES---NONE.

ABSENT-COUNCILMAN Fay.

P. J. Benbough,

President Pro Tempore of the Common Council of the City of San Diego, California.

I HEREBY CERTIFY that the above and foregoing Resolution was passed by the Common Council of the said City of San Diego, at the time and by the vote, above stated.

Allen H. Wright,

City Clerk of the City of San Diego, California, and Ex-Officio Clerk of the Common Council of the City of San Diego.

(SEAL)

By W. E. Bartlett Deputy.

I HEREBY CERTIFY that the above and foregoing is a full, true and correct copy of Resolution No. 18358 of the resolutions of the City of San Diego, California, as adopted by the Common Council of said City on the 13th day of October, 1914.

Allen H. Wright,

City Clerk of the City of San Diego, California.

Deputy.

By ya Jacques

RESOLUTION NO. 18359.

REJECTING BIDS AND DIRECTING CITY CLERK TO RE-ADVERTISE FOR SEALED PROPOSALS OR BIDS ON REDWOOD STREET, BETWEEN THIRTY-FIRST STREET AND A LINE 100 FEET EAST FROM THE EAST LINE OF HERMAN AVENUE.

WHEREAS, the Common Council of the City of San Diego, California, did, in open session on the 5th day of October, 1914, open, examine and publicly declare all sealed proposals or bids offered for doing the work ordered in Resolution No. 18167, adopted by said Common Council on September 21st, 1914, wherein and whereby said Common Council did order work and improvement to be done on REDWOOD STREET, in said City, from the west line of Thirty-first Street to a line 100 feet east from the east line of Herman Avenue, as described in said resolution, which resolution is by reference thereto incorporated herein and made a part hereof; and,

WHEREAS, this Common Council deems it for the public good to reject all proposals or bids offered for doing said work, NOW THEREFORE.

IT IS HEREBY RESOLVED, that said Common Council hereby rejects all of the proposals and bids offered for doing said work, described in said Resolution No. 18167; and that the

City Clerk of said City be, and he is hereby authorized and directed to re-advertise notice calling for sealed proposals or bids for the doing of the work described in said Resolution No. 18167, ordering the said work, as in the first instance. That said re-advertising shall be done and made in strict conformity to the orders and directions contained in said Resolution No. 18167, and for the time, in the manner and in the newspaper in said Resolution No. 18167, particularly designated and ordered.

Passed and adopted by the said Common Council of the said City of San Diego, California, this 13th day of October, 1914, by the following vote, to-wit:

AYES --- COUNCILMEN Schmidt, Manney, Benbough and Adams.

NOES---NONE.

ABSENT-COUNCILMAN Fay.

P. J. Benbough,

President Pro Tempore of the Common Council of the City of San Diego, California.

I HEREBY CERTIFY that the above and foregoing Resolution was passed by the Common Council of the said City of San Diego, at the time and by the vote, above stated.

Allen H. Wright,

City Clerk of the City of San Diego, California, and Ex-Officio Clerk of the Common Council of the City of San Diego.

(SEAL)

By W. E. Bartlett Deputy.

I HEREBY CERTIFY that the above and foregoing is a full, true and correct copy of Resolution No. 18359 of the resolutions of the City of San Diego, California, as adopted by the Common Council of said City on the 13th day of October, 1914.

Allen H. Wright,

City Clerk of the City of San Diego, California.

By Jacques Deputy

RESOLUTION NO. 18360.

BE IT RESOLVED by the Common Council of the City of San Diego, as follows:

That a majority of the members of the Common Council be and it is hereby authorized and empowered to enter into a contract with the Coronado Beach Company for the use of certain telephone poles between Otay and the Harvey Ranch House.

RESOLUTION NO. 18365.

OVERRULING APPEAL - El Cajon Avenue.

BE IT RESOLVED, By the Common Council of the City of San Diego, as follows:

That the appeal of Patterson Sprigg, Losen L. Brannon, by G. I. Miller, Agt., Marie A. Morrison, Paul Schulz, Catherine Schulz, Otto L. Osborn, Minnie J. Kane and Chas. J. Leopold, filed in the office of the City Clerk of the City of San Diego, California, on the 25th day of September, 1914, from the Superintendent of Street's assessment in the matter of grading and otherwise improving El Cajon Avenue, in said city, from the east line of Park Boulevard to the easterly boundary line of said city, as per Resolution of Intention No. 15191, adopted by said Common Council September 29, 1913, be, and the same is hereby overruled; and the Superintendent of Street's assessment, warrant and diagram for said work is hereby confirmed and approved.

RESOLUTION NO. 18363.

BE IT RESOLVED by the Common Council of the City of San Diego, as follows:

That John J. Wahrenberger be and he is hereby directed to appear before this Common Council on Wednesday, October the 21st, 1914, at the hour of two o'clock p. m. of said day

at the Council Chamber in the City Hall, located at the scuthwest corner of Fifth and G Streets, and show cause, if any there be, why resolution No. 18340, extending the time in which to lay sidewalks and curbs on a portion of Third Street, until the 1st day of December, adopted by this Council on the 13th day of October, 1914, should not be repealed and set aside, and said sidewalk and curb ordered installed.

RESOLUTION NO 18362.

BE IT RESOLVED by the Common Council of the City of San Diego, as follows:

That the Department of Finance, Ways and Means be and it is hereby authorized and directed to advertise for bids for the construction of a storm drain on N Street, between 11th and 13th Streets, in said City, according to the specifications therefor contained in Document Nc. 82007, on file in the office of the City Clerk of said City.

RESOLUTION NO 18364.

OVERRULING PROTEST NATIONAL AVENUE.

BE IT RESCLVED, By the Common Council of the City of San Diego, as follows:

That the protest of Thomas B. Squire, Jennie R. Rothgeb, Emil Larson, Fred Larsen, and Minnie Larsen, filed with the City Clerk of the City of San Diego, California, on the 8th day of August, 1914, against the change of grade of National Avenue, between a point ninety feet west from the west line of Thirty-third Street and the west line of Thirty-ninth Street in said City, as per Resolution of Intention No. 17772, adopted by the Common Council of said City July 15, 1914, be and the same is hereby overruled on the following grounds, to-wit:

First: That the said protestants have withdrawn and abandoned their protest against the said change of grade, and consented that the said change be made.

Seconds. That the said protest was not signed by the owners of a majority of the property fronting on said National Avenue between the said points where such change of grade is proposed to be made.

RESOLUTION NO 18361.

BE IT RESOLVED by the Common Council of the City of San Diego, as follows:

That Resolution of Intention Number 17731, passed and adopted by the Common Council of said City on July 13th, 1914, for the improvement of California Street, from the northeasterly line of La Jolla Avenue produced southeasterly to the northwesterly line of Henry Street produced southwesterly; and Henry Street, from the northeasterly line of California Street produced northwesterly, to the southwesterly line of Linwood Street and Titus Street, from the northwesterly line of Clark Street to a point two hundred sixty (260) feet northwesterly from the northwesterly line of Henry Street, and all other proceedings taken and had in said matter be and they are hereby each and all of them repealed and set aside.

RESOLUTION NO. 18366.

FIXING TIME AND PLACE FOR HEARING PROTESTS.

Walnut Avenue.

BE IT RESOLVED, By the Common Council of the City of San Diego, as follows:

That Wednesday, the 21st day of October, 1914, at two o'clock P. M. in the Council Chamber in the City Hall of the City of San Diego, California, be, and the same are hereby fixed as the time and place for hearing the protests of Prue Robertson, filed October 6, 1914, and of Mrs. F. W. Clark, filed October 6, 1914, against the work and the extent of the district in the matter of paving and otherwise improving Walnut Avenue, in said city, between the west line of Fifth Street and the east line of block 15 of Cleveland Heights, produced

southerly, as per Resolution of Intention No. 18165.

And the City Clerk of said city is hereby authorized and directed to give notice to the protestants of such time and place of hearing, in the manner required by law.

RESOLUTION NO. 18367.

BE IT RESOLVED by the Common Council of the City of San Diego, as follows:

The City Engineer is hereby directed to furnish this Common Council with plans and specifications for the construction of a reinforced concrete septic tank, to be located at the outfall of the La Jolla Sewer System, in the City of San Diego, California, on the northwesterly side of block 16 of La Jolla Park, in said city.

Said City Engineer is further directed to furnish a description of the exterior boundaries of the district of lands in said city to be affected and benefited by, and to be assessed to pay the costs and expenses of constructing said septic tank.

RESOLUTION NO. 18368.

BE IT RESOLVED by the Common Council of the City of San Diego as follows:

That the Superintendent of the Department of Finance, Ways and Means be and he hereby is directed to advertise for bids for furnishing the material and for the installation of the same for a filtration plant to be built under the revised specifications filed with the City Clerk, Document No. 81855 and Document No. 81856; said bids to be filed with the City Clerk and opened by the Common Council.

·RESOLUTION NO. 18.369.

BE IT RESOLVED by the Common Council of the City of San Diego, as follows:

That the Superintendent of the Department of Finance, Ways & Means be and he hereby is directed to buy in the open market without advertising for bids three thousand (3,000) feet of steel flume according to specifications on file in the office of the City Clerk, being document No. 81888.

RESOLUTION NO. 18370.

BE IT RESOLVED by the Common Council of the City of San Diego, as follows:

The City Attorney of the City of San Diego is hereby authorized and directed to prepare the necessary papers to close the westerly twenty feet of Thirtieth Street, in said City, between the south line of Woolman Avenue and the north line of M Street.

RESOLUTION NO. 18371.

Approving Street Railway Turnout of San Diego Electric Railway Company at Atchison, Topeka & Santa Fe Railway Company Broadway Depot.

WHEREAS, the extending of Broadway from Atlantic Street to the new municipal docks and pier across the Tide Lands, and the resulting traffic thereon, together with the use of the new Santa Fe Depot and tracks on said Broadway and intersecting streets will result in an increased congested condition of passenger and vehicle travel in the neighborhood of said depot, and to improve and properly serve the traffic to and from said depot with the greatest safety and expedition and the least danger to person and property, it is proposed by the San Diego Electric Railway Company to construct from its main lines on Broadway a depot turnout onto the grounds of said depot and back to said main lines as shown on the accompanying map thereof marked "E"; and,

WHEREAS, it is believed that such scheme of street railway service at that locality will greatly facilitate the traffic and be a benefit to the public:

THEREFORE,

BE IT RESOLVED By the Common Council of the City of San Diego, That the construction and operation of said turnout as shown on said map marked "E" attached to this resolution be and the same is hereby adopted and approved.

I HEREBY CERTIFY that the above and foregoing are full, true and correct copies of Resolutions Nos. 18360, 18361, 18362, 18363, 18364, 18365, 18366, 18367, 18368, 18369, 18370 and 18371 of the resolutions of the City of San Diego, California, as adopted by the Common Council of said City on the 14th day of October, 1914.

Allen H. Wright,

City Clerk of the City of San Diego, California.

RESOLUTION OF AWARD NO. 18372.

Uvada Place.

RESOLVED, that the Common Council of the City of San Diego, California, having in open session on the 5th day of October, 1914, opened, examined and publicly declared all sealed proposals or bids offered for doing the following work, to-wit:

All the street work described in Resolution of Intention No. 17651, adopted by the Common Council on June 29, 1914, and on file in the office of the City Clerk of said city, for the improvement of UVADA PLACE, in said city, from the north line of Copley Avenue to a point 200 feet north from the north line of Copley Avenue.

For a description of the work reference is hereby made to said Resolution of Intention No. 17651.

All of said street work to be done according to the specifications therefor contained in Ordinance No. 3510 of the ordinances of said city, and according to and as shown upon the plans, drawings and typical cross-sections and specifications contained in Document No. 77232, on file in the office of the City Clerk of said city, and eepies-ef-which-are-on file-in-the-office-ef-the-Gity-Glerk-ef-said-efty; and copies of which are on file in the office of the City Engineer of said city; and by reference thereto all of said specifications contained in said Ordinance No. 3510, and said plans, drawings and typical cross-sections and specifications contained in said Document No. 77232, are incorporated herein and made a part hereof.

The costs and expenses of said work and improvement are to be assessed upon the district which is more particularly described in said Resolution of Intention No. 17651.

The said Common Council determined that serial bonds to extend over a period of nine years from the second day of January next succeeding their issuance, bearing interest at the rate of seven per cent. per annum, shall be issued to represent assessments of twenty-five dollars or over for the costs of said work or improvement.

For further particulars, reference is he reby made to said Resolution of Intention No. 17651.

Said Common Council hereby rejects all of said proposals or bids, except the next herein mentioned, and hereby awards the contract for said work to the lowest, regular, responsible bidder, to-wit: To D. R. Macdonald, at the prices specified in his bid for said work, on file in the office of the Clerk of said City of San Diego, to-wit: Excavation per cubic yard, 39 cents; embankment, per cubic yard, \$1.00; paving, per square foot, 5 cents; cement sidewalks, per square foot, 13 cents; cement curb, per lineal foot, 40 cents.

The Clerk of said City of San Diego is hereby directed to post a notice of this award conspicuously for five days on or near the chamber door of the said Common Council, and also to cause said notice to be published for two days in The Evening Tribune, a daily newspaper published and circulated and of general circulation, in said City of San Diego,

and hereby designated for that purpose.

Passed and adopted by the said Common Council of the said City of San Diego, California, this 14th day of October, 1914, by the following vote, to-wit:

AYES --- COUNCILMEN Schmidt, Manney, Benbough, Adams and Fay.

NOES---NONE.

ABSENT-NONE.

Herbert R. Fay,

President of the Common Council of the City of San Diego, California.

The foregoing Resolution of Award was thereupon approved by the said Common Council of the said City of San Diego, California, this 14th day of October, 1914, by the following vote, to-wit:

AYES --- COUNCILMEN Schmidt, Manney, Benbough, Adams and Fay.

NOES---NONE.

ABSENT-NONE.

being a three-fourths vote of said Common Council.

Herbert R. Fay,

President of the Common Council of the City of San Diego, California.

I HEREBY CERTIFY that the above and foregoing is a full, true and correct copy of Resolution No. 18372 of the resolutions of the City of San Diego, California, as adopted by the Common Council of said City on the 14th day of October, 1914.

Allen H. Wright,

City Clerk of the City of San Diego, California.

RESOLUTION OF AWARD NO. 18373.

Ibis Street, Hawk Street, Horton Avenue, Walnut Street and Redwood Street.

RESOLVED, that the Common Council of the City of San Diego, California, having in open session on the 5th day of October, 1914, opened, examined and publicly declared all sealed proposals or bids offered for doing the following work, to-wit:

All the street work described in Resolution of Intention No. 17509, adopted by the Common Council on June 15, 1914, and on file in the office of the City Clerk of said city, for the improvement of IBIS STREET, from the south line of Brookes Avenue to the south line of Walnut Street; WALNUT STREET, from the east line of Ibis Street to the east line of Hawk Street; HAWK STREET, from the south line of Walnut Street to the northeasterly line of Horton Avenue; HORTON AVENUE, from the westerly line of Hawk Street produced southerly to the southeasterly line of Redwood Street produced northeasterly; and REDWOOD STREET, from the southwesterly line of Horton Avenue to the northeasterly line of Union Street, in the City of San Diego, California.

For a description of the work reference is hereby made to said Resolution of Intention No. 17509.

All of said street work to be done according to the specifications therefor contained in Ordinance No. 3510 of the ordinances of said city and according to and as shown upon the plans, drawings and typical cross-sections and specifications contained in Document No. 74494, on file in the office of the City Clerk of said city, and copies of which are on file in the office of the City Engineer of said city; and by reference thereto all said specifications contained in said Ordinance No. 3510, and said plans, drawings and typical cross-sections and specifications contained in said Document No. 74494, are incorporated herein and made a part hereof.

The costs and expenses of said work and improvement are to be assessed upon the district which is more particularly described in said Resolution of Intention No. 17509.

The said Common Council determined that serial bonds to extend over a period of nine years from the second day of January next succeeding their issuance, bearing interest at the rate of seven per cent. per annum, shall be issued to represent assessments of twenty-five dollars or over for the costs of said work or improvement.

For further particulars, reference is hereby made to said Resolution of Intention No. 17509.

Said Common Council hereby rejects all of said proposals or bids, except the next herein mentioned, and hereby awards the contract for said work to the lowest, regular, responsible bidder, to-wit: To M. D. Goodbody, at the prices specified in his bid for said work, on file in the office of the Clerk of said City of San Diego, to-wit: Excavation, per cubic yard, 5 cents; Embankment, per cubic yard, 40 cents; Culvert at Walnut and Hawk Streets, \$156.00.

The Clerk of said City of San Diego is hereby directed to post a notice of this award conspicuously for five days on or near the chamber door of the said Common Council, and also to cause said notice to be published for two days in The Evening Tribune, a daily newspaper published and circulated and of general circulation, in said City of San Diego, and hereby designated for that purpose.

Passed and adopted by the said Common Council of the said City of San Diego, California, this 14th day of October, 1914, by the following vote, to-wit:

AYES --- COUNCILMEN Schmidt, Manney, Benbough, Adams and Fay.

NOES---NONE.

ABSENT-NONE.

Herbert R. Fay,

President of the Common Council of the City of San Diego, California.

The foregoing Resolution of Award was thereupon approved by the said Common Council, of the said City of San Diego, California, this 14th day of October, 1914, by the following vote, to-wit:

AYES---COUNCILMEN Schmidt, Manney, Benbough, Adams and Fay.

ABSENT-NONE.

NOES --- NONE.

being a three-fourths vote of said Common Council.

Herbert R. Fay,

President of the Common Council of the City of San Diego, California.

I HEREBY CERTIFY that the above and foregoing is a full, true and correct copy of Resolution No. 18373 of the resolutions of the City of San Diego, California, as adopted by the Common Council of said City on the 14th day of October, 1914.

Allen H. Wright,

City Clerk of the City of San Diego, California.

By Jacques

RESOLUTION OF AWARD NO. 18374.

Mississippi Street

RESOLVED, that the Common Council of the City of San Diego, California, having in open session on the 5th day of October, 1914, opened, examined and publicly declared all sealed proposals or bids offered for doing the following work, to-wit:

All the street work described in Resolution of Intention No. 17649, adopted by the

Common Council on June 29, 1914, and on file in the office of the City Clerk of said city, for the improvement of MISSISSIPPI STREET, in said City, from the north line of El Cajon Avenue to the south line of Adams Avenue.

For a description of the work reference is hereby made to s aid Resolution of Intention No. 17649.

All of said street work to be done as shown upon and according to the plans, drawings and typical cross-sections and specifications therefor contained in Document No. 77777, on file in the office of the City Clerk of said city, and copies of which are on file in the office of the City Engineer of said city; and by reference thereto all said plans, drawings and typical cross-sections and specifications contained in said Document No. 77777, are incorporated herein and made a part hereof.

The costs and expenses of said work and improvement are to be assessed upon the district which is more particularly described in said Resolution of Intention No. 17649.

The said Common Council determined that serial bonds to extend over a period of nine years from the second day of January next succeeding their issuance, bearing interest at the rate of seven per cent. per annum, shall be issued to represent assessments of twenty-five dollars or over for the costs of said work or improvement.

For further particulars, reference is hereby made to said Resolution of Intention No. 17649.

Said Common Council hereby rejects all of said proposals or bids, except the next herein mentioned, and hereby awards the contract for said work to the lowest, regular, responsible bidder, to-wit: To G. R. DALEY, at the prices specified in his bid for said work, on file in the office of the Clerk of said City of San Diego, to-wit: Excavation, per cubic yard, 55 cents; embankment, per cubic yard, 5 cents; paving, per square foot, 4 cents; cement sidewalks, per square foot, 13 cents; cement curb, per lineal foot, 38 cents.

The Clerk of said City of San Diego is hereby directed to post a notice of this award conspicuously for five days on or near the chamber door of the said Common Council, and also to cause said notice to be published for two days in The Evening Tribune, a daily newspaper published and circulated and of general circulation, in said City of San Diego, and hereby designated for that purpose.

Passed and adopted by the said Common Council of the said City of San Diego, California, this 14th day of October, 1914, by the following vote, to-wit:

AYES --- COUNCILMEN Schmidt, Manney, Benbough, Adams and Fay.

NOFS---NONE.

ABSENT-NONE.

Herbert R. Fay,

President of the Common Council of the City of San Diego, California.

The foregoing Resolution of Award was thereupon approved by the said Common Council of the said City of San Diego, California, this 14th day of October, 1914, by the following vote, to-wit:

AYES --- COUNCILMEN Schmidt, Manney, Benbough, Adams and Fay.

NOES---NONE.

ABSENT-NONE.

being a three-fourths vote of said Common Council.

Herbert R. Fay,

President of the Common Council of the City of San Diego, California.

I HEREBY CERTIFY that the above and foregoing is a full, true and correct copy of Resolution No. 18374 of the resolutions of the City of San Diego, California, as adopted by

the Common Council of said City on the 14th day of October, 1914.

Allen H. Wright,

City Clerk of the City of San Diego, California.

By Pf Jacques

RESOLUTION NO. 18375.

BE IT RESOLVED by the Common Council of the City of San Diego, as follows:

That the Public Comfort Station on the Plaza be hereby accepted as completed and that the Finance Department be authorized to pay all amounts due on contract for this station.

I HEREBY CERTIFY that the above and foregoing is a full, true and correct copy of Resolution No. 18375 of the resolutions of the City of San Diego, California, as adopted by the Common Council of said City on the 15th day of October, 1914.

Allen H. Wright,

City Clerk of the City of San Diego, California.

By Macques

_Deputy.

Deputy.

RESOLUTION NO. 183176.

BE IT RESOLVED, By the Common Council of the City of San Diego, as follows:

That the Auditor be and he is hereby authorized and directed to issue the following licenses, subject to regulation by the Police Department, and subject to revocation at any time for cause:-

R. S. Pawson, Express Stand Broadway, bet Columbia & State Streets.

T. A. Barr,

at 8th and E Streets.

Frank Strader,

at 2920 M Street.

Roy E. Dickinson,

at 7th and Broadway, 7th St. Side.

H. M. Barfoot,

944 W Broadway, transfer from Bobs Express.

H. M. Anderson

San Diego to Coronado.

Geo. A. Land,

8th and F Streets

Chas. O. Mount

6th and F Streets.

F. D. Stanford, Auto-for-hire 922 E Street

O. L. Bennett,

1st and Broadway

Patterson & Clayburg

3 automobiles at 1027 4th Street.

J. Restine,

George Molter,

7th and E Streets

W. E. Wheeler.

H. E. Kettering,

" 1028 4th Street

Jess Hester,

Northwest corner of 5th and F Streets.

Sandford & Sherman "

6th and Broadway

T. A. Cosby,

8th and E Streets

W. Nagel,

" 8th and F Streets

Andrew Papo on Fruit & Vegetables

Harry Wolfson,

S. D. Brokerage & Exchange Co. Loan Agent, 232 Granger Building.

Hotel Robert E. Lee, Runner's License, to date from October 14th, 1914.

C. T. Stryker, second hand business license at 737 6th Street

L. C. Cook,

639 6th Street, transfer from 737 6th St.

L. Lichter, free license Junk Collector 90 days.

John Pinkney

Louis Eller,

Ex-soldier, sell pop corn, etc.

Edward Coblins

auto stand at Plaza

peddle bead work

I. Stuart, free license peddle pencils.

RESOLUTION NO. 18377.

BE IT RESOLVED by the Common Council of the City of San Diego, as follows:

That a majority of the Common Council be and it is hereby authorized empowered and directed to enter into a contract with John Donaldson for the hauling of certain water pipe for said City, as contained in Document No. 82122 on file in the office of the City Clerk of said City.

RESOLUTION NO. 18378.

BE IT RESOLVED by the Common Council of the City of San Diego, as follows:

That permission be and it is hereby granted Schultheiss Brothers Company to install
a crude bil storage tank for the Brooklyn School at 30th between A and B Streets, capacity
of tank 1200 gallons, subject to the approval of the Fire Marshal.

RESOLUTION NO. 18379.

BE IT RESOLVED by the Common Council of the City of San Diego, as follows:

That permission be and it is hereby granted the Ingle Manufacturing Company to install a distillate storage tank at 581 Fifth Street, next to Jessops Store, for Harvey Bricketon, capacity 200 gallons, subject to the approval of the Fire Marshal.

RESOLUTION NO. 18380.

BE IT RESOLVED by the Common Council of the City of San Diego, as follows:

That permission be and it is hereby granted Robert W. Powell to install a gasoline storage tank for the Silvergate Oil Company, at 26th and Logan, subject to the approval of the Fire Marshal, said tank to have a capacity of 220 gallons.

RESOLUTION NO. 18381.

BE IT RESOLVED by the Common Council of the City of San Diego, as follows:

That permission be and it is hereby granted T. D. Salyers to install a gasoline storage tank at 534 Market Street, capacity 3 gallons, subject to the approval of the Fire Marshal.

RESOLUTION NO. 18382.

BE IT RESOLVED by the Common Council of the City of San Diego, as follows:

That Resolution of Intention No. 17420, of the resolutions of the Common Council of the City of San Diego, California, adopted by the said Common Council, on the 1st day of June, 1914, for the grading, paving with decomposed granite, and other work, on Kansas Street, from the south line of Lincoln Avenue, to the south line of El Cajon Avenue, in said City, be and it is hereby repealed, and all other proceedings taken in said matter are also hereby each of them repealed and set aside.

RESOLUTION NO. 18383.

BE IT RESOLVED By the Common Council of the City of San Diego, as follows:

That the Isbell Construction Company be and it is hereby granted an extension of thirty (30) days time in which to complete its contract for the improvement of Jenner Street, between Prospect Street and Coast Boulevard, and

The Superintendent of Streets of said City is hereby, authorized, empowered, and directed to endorse such extension of time upon the contract for the doing of said work.

RESOLUTION NO. 18384.

BE IT RESOLVED by the Common Council of the City of San Diego, as follows:

That M. D. Goodbody be and he is hereby granted an extension of 60 days time in which to complete his contract with the Superintendent of Streets of said City, for the grading and improving of Third Street, in said City, from Hawthorn Street to Ivy Street, and

The Superintendent of Streets of said City is hereby authorized, empowered, and directedd to endorse such extension of time upon the contract for said work upon said Third Street.

RESOLUTION NO. 18385.

BE IT RESOLVED by the Common Council of the City of San Diego, as follows:

That the Department of Water be and it is hereby authorized and directed to make the following extensions of mains in said City, to-wit:-

2" main in California Street, from 121 Feet N of N line of McKee Street to Lot 5, Block 188, Middletown Addition, approximately 100 feet.

2" main in Stockton & Calhoun Streets, from 110 feet E of E line of Stephens Street, to Lots 4 & 5, Block 2, North Florence Heights, Approximately 240 feet \$8.80 paid on Cash #2101 for installing 40' of 2" main.

2" main in Linda Street from 380 feet W of W line of Garden Place Boulevard Gardens, approximately 100 feet.

2" main in Stockton and Calhoun Streets, from 110 feet E of E line of Stephens
Street to Lots 4 and 5, Block 2 of North Florence Heights Addition, approximately a distance
of 240 feet \$8.80 paid on Cash No. 2101 for the installation of forty feet of two inch main.

RESOLUTION NO 18386.

BE IT RESOLVED by the Common Council of the City of San Diego, as follows:

That a majority of the members of the Common Council be and they are hereby authorized and empowered to execute a certain contract with James A. Murray and Ed Fletcher providing for the carrying of waters by and the use of the flume belonging to the said James A. Murray and Ed Fletcher.

RESOLUTION NO. 18387.

BE IT RESOLVED by the Common Council of the City of San Diego, as follows:

That the Department of Water be and hereby is authorized to refund to M. Meadows the sum of Fifty Cents (50¢) on account of the cancellation of Shut Off Order No. 2197, in accordance with Refund Order No. R65.

RESOLUTION NO 18388.

BE IT RESOLVED by the Common Council of the City of San Diego as follows:

That the Department of Water be and hereby is authorized to refund to H. A. Whitney the sum of \$8.00 for cash advanced for railroad fare on trip to Los Angeles to get relief map of San Diego County for the Department of Water.

RESOLUTION NO. 18389.

BE IT RESOLVED by the Common Council of the City of San Diego, as follows:

That the Department of Finance, Ways, and Means be and it is hereby authorized and directed to call for sealed proposals for the construction of a Municipal Float, in accordance with plans and specifications on file in the office of the City Clerk, marked Document No. 82125.

RESOLUTION NO. 18390.

BE IT RESOLVED by the Common Council of the City of San Diego, as follows:

That H. N. Manney, Superintendent of Police and Harbor Affairs, be and he is hereby authorized and directed to construct one passenger gangway by day labor.

Said work to be a portion of the equipment of the Municipal Pier, and not to exceed \$50.00 in cost, to be paid out of the Harbor Improvement Fund of 1914.

RESOLUTION NO. 18391.

BE IT RESOLVED by the Common Council of the City of San Diego, as follows:

That the City Engineer is hereby directed to furnish the Common Council with a diagram of the property affected and benefited by the work and improvement on Meade Avenue, Monroe Avenue, Arch Street, New Jersey Street, Seaman Place and Proctor Place, as particularly described in Resolution of Intention No. 16090 and to be assessed to pay the expenses thereof.

RESOLUTION NO. 18392.

BE IT RESOLVED, By the Common Council of the City of San Diego as follows:

That the diagram of the property affected or benefited by the proposed work or improvement to be done on Meade Avenue, Monroe Avenue, Arch Street, New Jersey Street, Seaman Place and Proctor Place, in said City of San Diego, as described in Resolution No. 16090 and to be assessed to pay the expenses thereof, which said diagram has been made by the City Engineer of the City of San Diego, California, pursuant to directions from this Common Council, and which said diagram is dated October 19, 1914, be, and the same hereby is approved.

And the Clerk of said city is directed at the same time of this approval, to certify the fact and date thereof, and to immediately deliver said diagram so certified to the Superintendent of Streets of said city.

RESOLUTION NO. 18393.

BE IT RESOLVED by the Common Council of the City of San Diego, as follows:

The City Engineer is hereby directed to furnish this Common Council with a description of the exterior boundaries of the district of lands in said city to be affected and benefited by, and to be assessed to pay the damages, costs and expenses of the closing of ten feet on each side of Thorn Street, in said city, between the east line of Albatross Street and the west line of Brant Street, in said city.

RESOLUTION NO. 18394.

BE IT RESCLVED by the Common Council of the City of San Diego, as follows:

That the City Engineer is hereby directed to furnish the Common Council with a diagram of the property affected and benefited by the work and improvement on Third Street, between the north line of Hawthorn Street to the South line of Ivy Street, as particularly described in Resolution of Intention No. 14349 and to be assessed to pay the expenses thereof.

RESOLUTION NO. 18395.

BE IT RESOLVED, By the Common Council of the City of San Diego as follows:

That the diagram of the property affected or benefited by the proposed work or improvement to be done on Third Street, between the north line of Hawthorn Street to the south line of Ivy Street, in said City of San Diego, as described in Resolution No. 14349 and to be assessed to pay the expenses thereof, which said diagram has been made by the City Engineer of the City of San Diego, California, pursuant to directions from this Common Council, and which said diagram is dated October 19, 1914, be, and the same hereby is approved.

And the Clerk of said city is directed at the same time of this approval, to certify the fact and date thereof, and to immediately deliver said diagram so certified to the Superintendent of Streets of said city.

I HEREBY CERTIFY that the above and foregoing is a full, true and correct copy of Resolutions Nos. 18376, 18377, 18378, 18379, 18380, 18381, 18382, 18383, 18384, 18385, 18386, 18387, 18388, 18389, 18390, 18391, 18392, 18393, 18394 and 18395 of the resolutions of the City of San Diego, California, as adopted by the Common Council of said City on the 19th day of October, 1914.

Allen H. Wright,

City Clerk of the City of San Diego, California.

By Jacques Deputy.

RESOLUTION OF INTENTION NO. 18396.

Fourth Street.

RESOLVED, that it is the intention of the Common Council of the City of San Diego, California, to order the following street work to be done upon Fourth Street, in said City, between B Street and Ivy Street, to-wit:

The paving, with asphalt pavement laid upon a concrete base, of the roadway of FOURTH STREET, in said city, from curb line to curb line, from the north line of A Street to the south line of Ivy Street, including the roadway of the intersections of said Fourth Street with all cross streets, between said points, (excepting such portions of the said Fourth Street and said intersections of streets, between said points, required by law to be kept in order or repair by any person or company having railroad tracks thereon), according to the specifications therefor contained in Ordinance No. 5176 of the ordinances of said city, and as shown upon and according to the plans, drawings and typical cross-sections contained in Document, No. 81777, on file in the office of the City Clerk of said city, and copies of which are on file in the office of the City Engineer of said city.

Also, as a part of said work, the construction on both sides of the said Fourth Street, between the south line of Cedar Street and the south line of Ivy Street, of cement concrete curbing, including the returns in all intersections of said Fourth Street with all cross streets, between said points, (excepting such portions of the said Fourth Street and said intersections of streets, between said points, already curbed with concrete at the time of the adoption of this resolution of intention), according to the specifications therefor contained in Ordinance No. 5250 of the ordinances of said city, and as shown upon and according to the plans, drawings and typical cross-sections contained in said Document No. 81777.

Also, as a part of said work, the installation upon the sidewalks on both sides of said Fourth Street, in and along the curb line of said sidewalks, between the north line of B Street and the south line of Ivy Street, of fifty-two single light ornamental lighting cast iron posts, together with the wires, lamps, globes and appliances, for the lighting of said Fourth Street, between said points, said posts to be constructed at the points shown upon the plans, drawings and typical cross-sections contained in said Document No. 81777; and also the installation on both sides of the said Fourth Street, between the north line of B Street and the south line of Ivy Street, of underground conduits and electric wires for the purpose of furnishing electric current for the lighting of said Fourth Street, between said points; all as shown upon and according to the plans, drawings and typical cross-sections and specifications therefor contained in said Document No. 81777.

Also, as a part of said work, the construction on the west side of the roadway of said Fourth Street, at the intersection of said Fourth Street with Fir Street, of one twenty

four inch reinforced concrete culvert, together with its accessories, (excepting such portion of said culvert required by law to be kept in order or repair by any person or company having railroad tracks thereon); as shown upon and according to the plans, drawings and typical cross-sections and specifications therefor contained in said Document No. 81777.

All of said plans, drawings and typical cross-sections and specifications contained in said Document No. 81777 are hereby approved and adopted as the plans, drawings and typical cross-sections and specifications to be followed, in connection with the specifications contained in said Ordinances No. 5176 and No. 5250, in said paving of, and said work upon, said Fourth Street, between said points; and by reference thereto all said plans, drawings and typical cross-sections and specifications contained in said Document No. 81777, and said specifications contained in said Ordinances No. 5176 and No. 5250, are incorporated herein and made a part hereof.

The said Common Council hereby determines that serial bonds bearing interest at the rate of seven per cent. per annum shall be issued to represent assessments of twenty-five dollars or over for the cost of said work or improvement. Said serial bonds shall extend over a period of nine years from the second day of January next succeeding their issuance, and an even annual proportion of the principal sum thereof shall be payable by coupon, on the second day of January, every year after their date, until the whole is paid, and the interest shall be payable semi-annually, by coupon, on the second days of January and July, respectively, of each year, at the rate of seven per cent. per annum on all sums unpaid, until the whole of said principal and interest are paid. Said bonds shall be issued in accordance with the provisions of an Act of the Legislature of the State of California, entitled, "An Act to Provide a System of Street Improvement Bonds to Represent Certain Assessments for the Cost of Street Work and Improvement Within Municipalities, and also for the Payment of such Bonds," approved February 27th, 1893, and of all acts supplementary thereto, or amendatory thereof. And said Common Council hereby determines that said serial bonds shall be issued to represent the expenses of said work or improvement.

That the contemplated work of improvement, hereinbefore mentioned, is in the opinion of said Common Council of more than local and ordinary public bene fit, and the expense of said work and improvement is made chargeable upon the district hereinafter described, and said Common Council does hereby declare said district to be the district benefited by said work and improvement, and to be assessed to pay the costs and expenses thereof. Said district is described as follows, to-wit: All that real property in the said City of San Diego, included within the following exterior boundry lines, to-wit:

Beginning at a point on the north line of B Street distant 100 feet east from the east line of Fourth Street; thence north on a line parallel to and distant 100 feet east from the east line of Fourth Street to an intersection with the south line of Ivy Street; thence west along the south line of Ivy Street to a point distant 100 feet west from the west line of Fourth Street; thence south on a line parallel to and distant 100 feet west from the west line of Fourth Street to an intersection with the north line of B Street; thence east along the north line of B Street to the point or place of beginning; excepting the refrom all public streets, roads, alleys, avenues and highways.

A plat of which said district, indicating by a boundary line the extent of the territory included in said assessment district, approved by this Common Council, is on file in the office of the City Engineer of said city; reference to which is hereby made.

That the Evening Tribune, a daily newspaper published and circulated, and of general circulation, in the said City of San Diego, be, and it is hereby designated as the newspaper in which this Resolution of Intention shall be published by two insertions, and the notice of the passage thereof shall be published by two insertions, in the manner and by the persons required by law.

That the Clerk of the said City of San Diego be, and he is hereby directed to post this Resolution conspicuously for two days on or near the chamber door of the said Common Council, and to cause the same to be published by two insertions in said daily newspaper in the manner required by law.

That the Street Superintendent of the said City of San Diego shall, after the passage of this Resolution of Intention, cause to be conspicuously posted along all streets and parts of streets and other public places and rights of way where the work and improvement hereinbefore described is to be done and made, notices of the passage of this Resolution, in the manner and in the form required by law, and shall also cause a notice similar in substance to be published by two insertions in said daily newspaper, in the manner required by law, and thereupon said Superintendent of Streets shall cause to be filed in the office of the City Clerk of said City, affidavits showing the posting and publication of the said notices of street work.

That the City Clerk of said City be, and he is hereby directed, immediately upon the passage of this Resolution of Intention, to mail, with postage thereon prepaid, to each property owner whose property is to be assessed to pay the costs and expenses of said improvement, a postal card containing notice of the passage of this Resolution, designating the location and limits of the improvement provided for herein, and referring to this resolution for particulars, and stating that property belonging to such owner is to be assessed for said improvement, all in the manner, substance and form as prescribed by law; and thereupon said Clerk shall cause to be filed affidavits in proof of such mailing.

Passed and adopted by the said Common Council of the said City of San Diego, California, this 19th day of October, 1914, by the following vote, to-wit:

AYES --- COUNCILMEN Schmidt, Manney, Benbough, Adams and Fay.

NOES---NONE.

ABSENT-NONE.

Herbert R. Fay,

President of the Common Council of the City of San Diego, California.

I HEREBY CERTIFY that the above and foregoing Resolution of Intention was passed by the Common Council of the said City of San Diego, at the time and by the vote above stated.

Allen H. Wright,

City Clerk of the City of San Diego, California, and Ex-Officio Clerk of the Common Council of the City of San Diego.

(SEAL)

By W. E. Bartlett Deputy.

I HEREBY CERTIFY that the above and foregoing is a full, true and correct copy of Resdution No. 18396 of the resolutions of the City of San Diego, California, as adopted by the Common Council of said City on the 19th day of October, 1914,

Allen H. Wright,

City Clerk of the City of San Diego, California.

By Magaes Deputy

RESOLUTION NO. 18397.

BE IT RESOLVED, By the Common Council of the City of San Diego, as follows:

That the Auditor be and he is hereby authorized and directed to issue the following licenses, subject to regulation by the Police Department, and subject to revocation at any time for cause:

George Gans, Auto-for-hire Plaza Street

F. L. McHenry

1028 4th Street

John Mekas, " 5th and H Streets

- B. J. Walters, Auto-for-hire 5th and H Street
- G. B. Frisby
- " 2 machines, #110595 and #45490
- D. D. Russell "S. E. Corner of Broadway and 3rd Street license to date from October 15th, 1914.
 - E. E. Wells,
- 967 Fifth Street
- W. H. Brown,
 - 11. 210wii,
- " 1027 4th Street
- F. M. Mensinger,

Thomas M. Smith

- 2 machines, 522 Broadway, date from October 15, 1914
- The Scenic Route
- 6 machines, s. w. corner of 5th & Broadway
- C. W. Brott,

C. W. Grise

- - " 415 Broadway

Barbara Worth Hotel, Runner's License

Crescent Boat Company, Runner's License, 5th and Broadway

- El Paso Furniture Company, 2nd hand business 218 West F Street
- M. Takenaka, transfer stand 362 3rd St, transfer from S. Inauman

Meyer Shoenson, fruit and vegetables

- H. F. Williams, fruit and vegetables
- Jacob Sweet, fruit and vegetables
- H. S. Nagle, Lunch Stand, Northeast corner of 11th and Broadway

Naval Loan Office, Pawnbroker, 825 4th Street.

- J.H. Vaughn, pool hall, 4 tables, v534 H Street, change of location from 628 Sixth Street and addition of one table.
 - J. T. Johnston, free license trader 30 days
 - P. A. Rumser, free soldiers license.

RESOLUTION N.O. 18398.

BE IT RESOLVED by the Common Council of the City of San Diego, as follows:

That permission be granted to D. L. Olsen to do blasting at the intersection of Horton and Laurel Streets, subject to the usual regulations.

RESOLUTION NO. 18399.

BE IT RESOLVED by the Common Council of the City of San Diego, as follows:

That the Department of Water be and it is hereby authorized and directed to make the following extensions of mains in said City, to-wit:

2" main in Laurel Street from 10 feet E of C of Horton Street to West 50 feet of Let 7, Block 82, Middletown Add. Approximately 100'.

2" main in Stockton Street from 86 feet W of W line of Jackdaw Street to Lots 1 and 2, Block 23, Arnold & Choate's Addition, approximately 100 feet.

RESOLUTION NO. 18400.

BE IT RESOLVED by the Common Council of the City of San Diego, as follows:

That a majority of the Common Council be and it is hereby authorized and directed to enter into a contract with the Western Pipe & Steel Company to furnish said City of San Diego certain steel pipe and valves.

RESOLUTION NO. 18401.

BE IT RESOLVED by the Common Council of the City of San Diego, as follows:

That the City Treasurer becand he hereby is authorized and directed to pay the Southern Title Guaranty Company the sum of \$4.70 out of the Fund Collected for the regrading of Sixth Street. Said amount being due said Company for making a list of property owners on

said Sixth Street as recommended by the City Engineer in Document No. 82276 on file in the office of the City Clerk of said City.

RESOLUTION NO. 18402.,...

BE IT RESOLVED by the Common Council of the City of San Diego, as follows:

That the Department of Finance, Ways and Means be and it is hereby authorized and directed to pass the claim of Edward T. Hale for \$663.75 now due him on his contract for the construction of the Georgia Street Bridge, as recommended in Document No. 82268 on file in the office of the City Clerk of said City.

RESOLUTION NO. 18403.

BE IT RESOLVED by the Common Council of the City of San Diego, as follows:

That the Department of Finance, Ways and Means be and it is hereby authorized and directed to pass the claim of the Southwestern Foundries Company, according to the following recommendation contained in Document No. 82250 on file in the office of the City Clerk of said City, to-wit:

"The machinery ordered from the Southwestern Foundries Company under bids called for and Document No. 78388, being Specifications for 2-4 stage centrifugal pumps and motors for boosting water from Mission Valley to the University Heights Reservoir, has arrived and is in first class condition and according to the specifications, as shown by the Inspector's Letter hereto attached. I recommend the payment of 30% of the contract price of \$7911.00 or \$2,373.30, all according to contract and specifications."

RESOLUTION NO. 18404.

BE IT RESOLVED by the Common Council of the City of San Diego, as follows:

That the Department of Finance, Ways and Means be and it is hereby authorized and directed to pass the claim of the Pacific Hardware & Steel Company for \$232.15 as recommended in Document No. 82249 on file in the office of the City Clerk of said City.

RESOLUTION NO. 18405.

BE IT RESOLVED by the Common Council of the City of San Diego, as follows:

That Resolution No. 18375, adopted by this Council on the 15th day of October, 1914, directing the Department of Finance, Ways and Means to pass the claim for final payment on the Comfort Station installed near the Plaza, be and it is hereby repealed, and

The Superintendent of the Department of Finance. Ways and Means is hereby authorized and directed to pass the claim of Edward T. Hale for all amounts now due on his contract for the construction of a Public Comfort Station, and

BE IT FURTHER RESOLVED, that said Public Comfort Station be and it is hereby accepted as in compliance with the contract for said work, said acceptance to date from September 10th, 1914.

RESOLUTION NO. 18406.

BE IT RESOLVED by the Common Council of the moity of San Diego, as follows:

That the San Diego Glazed Cement Pipe Company be and it is hereby granted an extension of twenty days time from the 24th day of October; in which to complete their contract for the construction of the concrete settling reservoir in Mission Valley.

RESOLUTION NO. 18407.

BE IT RESOLVED by the Common Council of the City of San Diego, as follows:

That Resolution No. 18340 adopted by this Council on the 13th day of October, granting J. J. Wahrenbergen an extension of time until December 1st, 1914, in which to lay sidewalks and curbs on a portion of Third Street, be and it is hereby repeated, and

BE IT FURTHER RESCLVED, that said John J. Wahrenberger be and he is hereby granted an extension of time until the 1st day of November, 1914, in which to lay sidewalks and curbs by private Contract on Third Street in said City, in front of Lots 13, 14, 15 and 16, Block 10 Fifth Street Addition, and the City Engineer is hereby directed to set grade stakes for said sidewalking and curbing at said points.

RESOLUTION NO. 18408.

BE IT RESOLVED by the Common Council of the City of San Diego, as follows:

That the City Engineer of said City be and he is hereby authorized and directed to furnish this Common Council with a plat or map indicating by a boundary line the extent of the lands to be included in the assessment district and to be benefit ted or affected and to be assessed for the grading and otherwise improving of National Avenue in said City, from a point 90 feet west of the west line of 33rd Street to the west line of 40th Street.

RESOLUTION NO. 18409.

BE IT RESOLVED by the Common Council of the City of San Diego, as follows:

That the City Engineer is hereby directed to furnish the Common Council with a diagram of the property affected and benefited by the work and improvement on Glenwood Drive, between India Street and State Street, as particularly described in Resolution of Intention No. 17685 and to be assessed to pay the expenses thereof.

RESOLUTION NO. 18410.

BE IT RESOLVED by the Common Council of the City of San Diego, as follows:

That the City Engineer is hereby directed to furnish the Common Council with a diagram of the property affected and benefited by the work and improvement on Torrey Road, between the southwest line of Prospect Place and the north line of Ravina Street, as particularly described in Resolution of Intention No. 16934 and to be assessed to pay the expenses thereof.

RESOLUTION NO. 18411.

BE IT RESOLVED by the Common Council of the City of San Diego, as follows:

That the City Engineer is hereby directed to furnish the Common Council with a diagram of the property affected and benefited by the work and improvement on La Jolla Boulevard, between the southeast line of Prospect Street and the south line of La Jolla Park, as particularly described in Resolution of Intention No. 16345 and to be assessed to pay the expenses thereof.

RESOLUTION NO. 18412.

National Avenue.

BE IT RESOLVED, by the Common Council of the City of San Diego, as follows:

That the City Engineer of the City of San Diego, California, be and he is hereby authorized and directed to furnish to this Common Council a careful estimate of the number of cubic yards of excavation and the number of cubic yards of embankment necessary to bring National Avenue in the City of San Diego, California, for the entire width of said street, from property line to property line, from a point 90 feet west of the west line of 33rd

the thirty of the property of the contract of

Street to the west line of 40th Street including the entire width and length of all intersections of said National Avenue with cross streets, between said points, to its official grade and cross-sections, excepting such portion of the said National Avenue and the said intersections of streets between said points required by law to be kept in order or repair by any person or company having railroad tracks thereon;

That said estimate shall be made in duplicate, one copy of which shall be kept on file in the office of the said City Engineer and shall, during office hours, be accessible for inspection by any person who may desire to inspect the same; that the said estimate shall include plans and specifications of any and all culverts and bridges which it may be necessary to construct in doing said work.

And said City Engineer is further directed to furnish this Common Council with a description of the exterior boundaries of the district of lands to be affected and benefited by, and to be assessed to pay the costs and expenses of the aforessid work or improvement.

RESOLUTION NO. 18413.

BE IT RESOLVED by the Common Council of the City of San Diego, as follows:

The City Engineer is hereby directed to furnish this Common Council with a description of the exterior boundaries of the district of lands in said City to be affected and benefited by, and to be assessed to pay the damages, costs and expenses of the closing of the westerly twenty feet of Thirtieth Street, in said City, between the south line of Woolman Avenue and the north line of M Street.

RESOLUTION NO. 18414.

BE IT RESCLVED by the Common Council of the City of San Diego, as follows:

That the Chief of the Fire Department of the City of San Diego be granted leave of absence, for a period of time not to exceed 30 days, to go to Phoenix, Ariz., to re-organize Fire Dept. of said City, with the understanding that the City of Phoenix, Ariz.pay all the expenses in connection with said trip.

RESOLUTION NO 18415.

BE IT RESOLVED, By the Common Council of the City of San Diego as follows:

That the diagram of the property affected or benefited by the proposed work or improvement to be done on Torrey Road, between the southwest line of Prospect Place and the north line of Ravina Street, in said City of San Diego, as described in Resolution No. 16934 and to be assessed to pay the expenses thereof, which said diagram has been made by the City Engineer of the City of San Diego, California, pursuant to directions from this Common Council, and which said diagram is dated October 21, 1914, be, and the same hereby is approved.

And the Clerk of said city is directed at the same time of this approval, to certify the fact and date thereof, and to immediately deliver said diagram so certified to the Superintendent of Streets of said city.

RESOLUTION NO. 184166.

BE IT RESOLVED, By the Common Council of the City of San Diego as follows:

That the diagram of the property affected or benefited by the proposed work or improvement to be done on Glenwood Drive, between India Street and State Street in said City of San Diego, as described in Resolution No. 17685 and to be assessed to pay the expenses thereof, which said diagram has been made by the City Engineer of the City of San Diego, California, pursuant to directions from this Common Council, and which said diagram is dated October 21, 1914, be, and the same hereby is approved.

And the Clerk of said city is directed at the same time of this approval, to certify

the fact and date thereof, and to immediately deliver said diagram so certified to the Superintendent of Streets of said city.

RESOLUTION NO. 18417.

BE IT RESOLVED, By the Common Council of the City of San Diego as follows:

That the diagram of the property affected or benefited by the proposed work or improvement to be done on La Jolla Boulevard, between the southeast line of Prospect Street and the south line of La Jolla Park, in said City of San Diego, as described in Resolution No. 16345 and to be assessed to pay the expenses thereof, which said diagram has been made by the City Engineer of the City of San Diego, California, pursuant to directions from this Common Council, and which said diagram is dated October 21, 1914, be, and the same hereby is approved.

And the Clerk of said city is directed at the same time of this approval, to certify the fact and date thereof, and to immediately deliver said diagram so certified to the Superintendent of Streets of said City.

I HEREBY CERTIFY that the above and foregoing are full, true and correct copies of Resolutions Nos. 18397, 18398, 18399, 18400, 18401, 18402, 18403, 18404, 18405, 18406, 18407, 18408, 18409, 18410, 18411, 18412, 18413, 18414, 18415, 18416 and 18417 of the resolutions of the City of San Diego, California, as adopted by the Common Council of said City on the 21st day of October, 1914.

Allen H. Wright,

City Clerk of the City of San Diego, California.

By Macques Deputy.

RESOLUTION OF INTENTION NO. 18418.

Laurel Street.

RESOLVED, that it is the intention of the Common Council of the City of San Diego, California, to order the following street work to be done, to-wit:

The paving, with asphalt pavement laid upon a concrete base, of the roadway of LAUREL STREET, in said city, from curb line to curb line, from the east line of Front Street to the west line of Balboa Park, including the readway of the intersections of said Laurel Street with all cross streets, between said points, (excepting the intersections of said Laurel Street with Fourth/and Fifth Street, which are already paved, and also excepting those portions of said Laurel Street, particularly described as follows, to-wit: Beginning on the west line of Fifth Street, at a point 35.13 feet north from the south line of Laurel Street; thence northwesterly curving to the left from a tangent line whose direction is west 67° 29' west, with a radius of 70.50 feet, through an angle of 22° 31' a distance of 27.71 feet to a point; thence west, tangent to the last described curve, 146.00 feet to a point; thence curving to the left with a radius of 70.50 feet through an angle of 22° 31' a distance of 27.71 feet to a point on the east line of Fourth Street distant 35.13 feet north from the south line of Laurel Street; thence north, along the east line of Fourth Street, 14.37 feet to a point; thence east 173.00 feet to a point; thence curving to the right with a radius of 79.50 feet through an angle of 19° 51' 08" a distance of 27.55 feet to a point on the west line of Fifth Street; thence south, along the west line of Fifth Street, 9.65 feet to the point of beginning; also, beginning on the west line of Fourth Street at a point distant 40.50 feet north from the south line of Laurel Street; thence west 720.00 feet to a point; thence curving to the left with a radius of 70.50 feet through an angle of 64° 48 56 a distance of 79.75 feet to a point on the south line of Laurel Street distant 23.80 feet west from the east line of First Street; thence west, along the south line of Laurel

Street, 9.82 feet to a point; thence northeasterly, curving to the right from a tangent line

whose direction is north 22° 10' 13" East, with a radius of 79.50 feet through an angle of 67° 49' 47" a distance of 94.12 feet to a point; thence east, tangent to the last described curve, 720.00 feet to a point on the west line of Fourth Street; thence south along the west line of Fourth Street, 9.00 feet to the point of beginning;) according to the specifications therefor contained in Ordinance No. 5176 of the ordinances of said city, and as shown upon and according to the plans, drawings and typical cross-sections contained in Document No. 75929, on file in the office of the City Clerk of said city, and copies of which are on file in the office of the City Engineer of said city.

Also, as a parth of said work, the construction of cement concrete curbing upon the said Laurel Street, on both sides thereof, from the east line of First Street to the west line of Balboa Park, including the returns in all intersections of said Laurel Street with all cross streets, between said points, (excepting such portions of the said Laurel Street and said intersections of streets, between said points, already curbed with concrete at the time of the adoption of this resolution of intention), according to the specifications therefor contained in Ordinance No. 5250 of the ordinances of said city, and as shown upon and according to the plans, drawings and typical cross-sections contained in said Document No. 75929.

All of said plans, drawings and typical cross-sections contained in said Document No. 75929 are hereby approved and adopted as the plans, drawings and typical cross-sections to be followed, in connection with the specifications contained in said Ordinances No. 5176 and No. 5250, in said paving and other work upon said Laurel Street, between said points; and by reference the reto all said plans, drawings and typical cross-sections contained in said Document No. 75929, and said specifications contained in said Ordinances No. 5176 and No. 5250 are incorporated herein and made a part hereof.

The said Common Council hereby determines that serial bonds bearing interest at the rate of seven per cent. per annum shall be issued to represent assessments of twenty-five dollars or over for the cost of said work or improvement. Said serial bonds shall extend over a period of nine years from the second day of January next succeeding their issuance, and an even annual proportion of the principal sum thereof shall be payable by coupon, on the second day of January, every year after their date, until the whole is paid, and the interest shall be payable semi-annually, by coupon, on the second days of January and July, respectively, of each year, at the rate of seven per cent. per annum on all sums unpaid, until the whole of said principal and interest are paid. Said bonds shall be issued in accordance with the provisions of an Act of the Legislature of the State of California, entitled, "An Act to Provide a System of Street Improvement Bonds to Represent Certain Assessments for the Cost of Street Work and Improvement Within Municipalities, and also for the Payment of such Bonds," approved February 27th, 1893, and of all acts supplementary thereto, or amendatory thereof. And said Common Council hereby determines that said serial bonds shall be issued to represent the expenses of said work or improvement.

That the contemplated work of improvement, hereinbefore mentioned, is in the opinion of said Common Council of more than local and ordinary public benefit, and the expense of said work and improvement is made chargeable upon the district hereinafter described, and said Common Council does hereby declare said district to be the district benefited by said work and improvement, and to be assessed to pay the costs and expenses thereof. Said district is described as follows, to-wit: All that real property in the said City of San Diego, included within the following exterior boundry lines, to-wit:

Beginning at a point on the east line of Front Street distant 150 feet north from the north line of Laurel Street; thence east on a line parallel to and distant 150 feet north from the north line of Laurel Street to an intersection with the west line of Balboa Park; thence south along the west line of Balboa Park to a point distant 150 feet south from

the south line of Laurel Street; thence west on a line parallel to and distant 150 feet south from the south line of Laurel Street to an intersection with the east line of Front Street; thence north along the east line of Front Street to the point or place of beginning; excepting therefrom all public streets, roads, alleys, avenues and highways.

A plat of which said district, indicating by a boundary line the extent of the territory included in said assessment district, approved by this Common Council, is on file in the office of the City Engineer of said city; reference to which is hereby made.

That the Evening Tribune, a daily newspaper published and circulated, and of general circulation, in the said City of San Diego, be, and it is hereby designated as the newspaper in which this Resolution of Intention shall be published by two insertions, and the notice of the passage thereof shall be published by two insertions, in the manner and by the persons required by law.

That the Clerk of the said City of San Diego be, and he is hereby directed to post this Resolution conspicuously for two days on or near the chamber door of the said Common Council, and to cause the same to be published by two insertions in said daily newspaper in the manner required by law.

That the Street Superintendent of the said City of San Diego shall, after the passage of this Resolution of Intention, cause to be conspicuously posted along all streets and parts of streets and other public places and rights of way where the work and improvement hereinbefore described is to be done and made, notices of the passage of this Resolution, in the manner and in the form required by law, and shall also cause a notice similar in substance to be published by two insertions in said daily newspaper, in the manner required by law, and thereupon said Superintendent of Streets shall cause to be filed in the office of the City Clerk of said City, affidavits showing the posting and publication of the said notices of street work.

That the City Clerk of said City be, and he is hereby directed, immediately upon the passage of this Resolution of Intention, to mail, with postage thereon prepaid, to each property owner whose property is to be assessed to pay the costs and expenses of said improvement, a postal card containing notice of the passage of this Resolution, designating the location and limits of the improvement provided for herein, and referring to this resolution for particulars, and stating that property belonging to such owner is to be assessed for said improvement, all in the manner, substance and form as prescribed by law; and thereupon said Clerk shall cause to be filed affidavits in proof of such mailing.

Passed and adopted by the said Common Council of the said City of San Diego, California, this 21st/day of October, 1914, by the following vote, to-wit:

AYES---COUNCILMEN Schmidt, Manney, Benbough and Fay.

NOES---NONE.

ABSENT-COUNCILMAN Adams.

Herbert R. Fay,

President of the Common Council of the City of San Diego, California.

I HEREBY CERTIFY that the above and foregoing Resolution of Intention was passed by the Common Council of the said City of San Diego, at the time and by the vote above stated.

Allen H. Wright,

City Clerk of the City of San Diego, California, and Ex-Officio Clerk of the Common Council of the City of San Diego.

(SEAL) By W. E. Bartlett Deputy.

I HEREBY CERTIFY that the above and foregoing is a full, true and correct copy of Resolution No. 18418 of the resolutions of the City of San Diego, California, as adopted by the Common Council of said City on the 21st day of October, 1914.

'Allen H. Wright,

City Clerk of the City of San Diego, California.

By Jacque Deputy.

RESOLUTION OF INTENTION NO. 18419.

15th Street.

RESOLVED, that it is the intention of the Common Council of the City of San Diego, California, to order the following street work to be done, to-wit:

The paving, with asphalt pavement laid upon a concrete base, of the roadway of FIFTEENTH STREET, in said City, from curb line to curb line, from the south line of Broadway to the north line of N Street, including the roadway of the intersections of said Fifteenth Street with all cross streets, between said points, and also including the roadway of said Fifteenth Street leading into all alleys, between said points, (excepting the intersections of said Fifteenth Street with F Street, G Street, H Street, J Street, K Street and M Street, and also excepting such portions of the said Fifteenth Street and said intersections of streets, between said points, required by law to be kept in order or repair by any person or company having railroad tracks thereon), according to the specifications therefor contained in Ordinance No. 5176 of the ordinances of said city, and as shown upon and according to the plans, drawings and typical cross-sections contained in Document No. 79178, on file in the office of the City Clerk of said City, and copies of which are on file in the office of the City Engineer of said City.

Also, as a part of said work, the construction of cement concrete curbing upon the said Fifteenth Street, on both sides thereof, from the south line of Broadway to the north line of N Street, including the returns in all intersections of said Fifteenth Street with all cross streets, between said points, (excepting such portions of the said Fifteenth Street and the said intersections of streets, between said points, already curbed with concrete at the time of the adoption of this resolution of intention, and also excepting the intersections of said Fifteenth Street with F Street, G Street, H Street, J Street, K Street and M Street), according to the specifications therefor contained in Ordinance No. 5250 of the ordinances of said city, and as shown upon and according to the plans, drawings and typical cross-sections contained in said Document No. 79178.

Also, as a part of said work, the construction in the intersection of said Fifteenth Street with E Street of the following cement pipe culverts and concrete catch-basins, to-wit:

The construction of one cement concrete catch-basin in the gutter on the east side of said Fifteenth Street, at the north line of E Street; and also the construction of one twelve-inch cement pipe culvert, numbered One, together with its accessories, in the gutter on the east side of said Fifteenth Street, running from said catch-basin southerly to connect with the culvert, numbered six, already in said E Street;

The construction of one fourteen-inch cement pipe culvert, numbered three, together with its accessories, including one connection, across the said Fifteenth Street, at the north curb line of E Street, from the catch-basin already in at the west line of Fifteenth Street to a point 5.5 feet west from the west wall of the Switzer Creek Conduit, said connection connecting the said culvert with the culvert, numbered five, already in;

The construction of one cement concrete catch-basin in the gutter on the west side of said Fifteenth Street, at the north line of E Street, and also the construction of one twelve-inch cement pipe culvert, numbered two, together with its accessories, in the gutter on the west side of said Fifteenth Street, running from said catch-basin southerly to connect with the said culvert, numbered three, hereinbefore described;

The construction of one cement concrete catch-basin in the gutter on the south side of E Street, at the west line of Fifteenth Street;

Also, as a part of said work, the construction of one twenty-four inch reinforced concrete culvert and its accessories, across the said Fifteenth Street, at the north curb line of L Street (excepting such portion of said culvert required by law to be kept in order or repair by any person or company having railroad tracks on said FifteenthStreet);

All of said culverts and catch-basins to be constructed as shown upon and according to the plans, drawings and typical cross-sections and specifications therefor contained in said Document No. 79178.

All of said plans, drawings and typical cross-sections and specifications contained in said Document No. 79178 are hereby approved and adopted as the plans, drawings and typical cross-sections and specifications to be followed, in connection with the specifications contained in said Ordinances No. 5176 and No. 5250, in said paving of, and said work upon, said Fifteenth Street, between said points; and by reference thereto all said plans, drawings and typical cross-sections and specifications contained in said Document No. 79178, and said specifications contained in said Ordinances No. 5176 and No. 5250 are incorporated herein and made a part hereof.

The said Common Council hereby determines that serial bonds bearing interest at the rate of seven per cent. per annum shall be issued to represent assessments of twenty-five dollars or over for the cost of said work or improvement. Said serial bonds shall extend over a period of nine years from the second day of January next succeeding their issuance, and an even annual proportion of the principal sum thereof shall be payable by coupon, on the second day of January, every year after their date, until the whole is paid, and the interest shall be payable semi-annually, by coupon, on the second days of January and July, respectively, of each year, at the rate of seven per cent. per annum on all sums unpaid, until the whole of said principal and interest are paid. Said bonds shall be issued in accordance with the provisions of an Act of the Legislature of the State of California, entitled, "An Act to Provide a System of Street Improvement Bonds to Represent Certain Assessments for the Cost of Street Work and Improvement Within Municipalities, and also for the Payment of such Bonds," approved February 27th, 1893, and of all acts supplementary thereto, or amendatory thereof. And said Common Council hereby determines that said serial bonds shall be issued to represent the expenses of said work or improvement.

That the contemplated work of improvement, hereinbefore mentioned, is in the opinion of said Common Council of more than local and ordinary public benefit, and the expense of said work and improvement is made chargeable upon the district hereinafter described, and said Common Council does hereby declare said district to be the district benefited by said work and improvement, and to be assessed to pay the costs and expenses thereof. Said district is described as follows, to-wit: All that real property in the said City of San Diego, included within the following exterior boundry lines, to-wit:

Beginning at a point on the north line of N Street distant 100 feet east from the east line of Fifteenth Street; thence north on a line parallel to and distant 100 feet east from the east line of Fifteenth Street to an intersection with the south line of Broadway; thence west along the south line of Broadway to an intersection with the west line of Culverwell's Addition; thence south along the west line of Culverwell's Addition and south along the west line of Sherman's Addition to an intersection with the north line of N Street; thence east along the north line of N Street to the point or place of beginning; excepting therefrom all public streets, roads, alleys, avenues and highways.

A plat of which said district, indicating by a boundary line the extent of the territory included in said assessment district, approved by this Common Council, is on file in the office of the City Engineer of said City; reference to which is hereby made.

15

That the Evening Tribune, a daily newspaper published and circulated, and of general circulation, in the said City of San Diego, be, and it is hereby designated as the newspaper

in which this Resolution of Intention shall be published by two insertions, and the notice of the passage thereof shall be published by two insertions, in the manner and by the persons required by law.

That the Clerk of the said City of San Diego be, and he is hereby directed to post this Resolution conspicuously for two days on or near the chamber door of the said Common Council, and to cause the same to be published by two insertions in said daily newspaper in the manner required by law.

That the Street Superintendent of the said City of San Diego shall, after the passage of this Resolution of Intention, cause to be conspicuously posted along all streets and parts of streets and other public places and rights of way where the work and improvement hereinbefore described is to be done and made, notices of the passage of this Resolution, in the manner and in the form required by law, and shall also cause a notice similar in substance to be published by two insertions in said daily newspaper, in the manner required by law, and thereupon said Superintendent of Streets shall cause to be filed in the office of the City Clerk of said City, affidavits showing the posting and publication of the said notices of street work.

That the City Clerk of said City be, and he is hereby directed, immediately upon the passage of this Resolution of Intention, to mail, with postage thereon prepaid, to each property owner whose property is to be assessed to pay the costs and expenses of said improvement, a postal card containing notice of the passage of this Resolution, designating the location and limits of the improvement provided for herein, and referring to this resolution for particulars, and stating that property belonging to such owner is to be assessed for said improvement, all in the manner, substance and form as prescribed by law; and thereupon said Clerk shall cause to be filed affidavits in proof of such mailing.

Passed and adopted by the said Common Council of the said City of San Diego, California, this 21st day of October, 1914, bythe following vote, to-wit:

AYES---COUNCILMEN Schmidt, Manney, Benbough and Fay.

NOES---NONE.

ABSENT-COUNCILMAN Adams.

Herbert R. Fay,

President of the Common Council of the City of San Diego, California.

I HEREBY CERTIFY that the above and foregoing Resolution of Intention was passed by the Common Council of the said City of San Diego, at the time and by the vote above stated.

FG

AllenH. Wright,

City Clerk of the City of San Diego, California, and Ex-Officio

Clerk of the Common Council of the City of San Diego.

(SEAL)

By W. E. Bartlett Deputy.

I HEREBY CERTIFY that the above and foregoing is a full, true and correct copy of Resolution No. 18419 of the resolutions of the City of San Diego, California, as adopted by the Common Council of said City on the 21st day of October, 1914.

Allen H. Wright,

City Clerk of the City of San Diego, California.

By Macques Deput

RESOLUTION NO 18420.

CHANGING GRADE OF NATIONAL AVENUE.
WHEREAS, all the acts and things required by law to confer jurisdiction upon the

Common Council of the City of San Diego, California, to order the change of the grade of NATIONAL AVENUE, in said City, between a point 90 feet west from the west line of 33rd St. and the west line of 39th Street, as described in Resolution of Intention No. 17772, on file

in the office of the City Clerk of said City, have been done and no protests against such proposed changes or modifications of grades having been filed with the Clerk of said Council within the time provided by law, NOW, THEREFORE,

BE IT RESOLVED that the Common Council of the City of San Diego, California, hereby orders the changes and modification of the grades of said National Avenue, between said points, to be made as proposed by and described in said Resolution of Intention, as follows, to-wit:

At a point on the south line of National Avenue distant 90 feet west from the west line of 33rd Street, grade elevation to remain at 17.35 feet; at a point on the south line of National Avenue distant 20 feet east from last named point, change grade elevation from 15.74 feet to 15.90 feet; at a point on the south line of National Avenue distant 20 feet east from last named point, change grade elevation from 14.08 feet to 14.52 feet; at a point on the south line of National Avenue distant 20 feet east from last named point, change grade elevation from 12.46 feet to 13.32 feet; at a point on the south line of National Avenue distant 20 feet east from last named point, change grade elevation from 10.82 feet to 12.24 feet.

At a point on the north line of National Avenue distant 90 feet west from the west line of 33rd Street, grade elevation to remain at 17.50 feet; at a point on the north line of National Avenue distant 20 feet east from last named point, change grade elevation from 15.81 feet to 15.97 feet; at a point on the north line of National Avenue distant 20 feet east from last named point, change grade elevation from 14.17 feet to 14.60 feet; at a point on the north line of National Avenue distant 20 feet east from last named point, change grade elevation from 12.49 feet to 13.37 feet; at a point on the north line of National Avenue distant 20 feet east from last named point, change grade elevation from 10.83 feet to 12.29 feet.

At the intersection of 33rd Street with National Avenue; at the northwest corner change grade elevation from 10.00 feet to 11.80 feet; at the southwest corner change grade elevation from 10.00 feet to 11.75 feet; at the southeast corner change grade elevation from 9.30 feet to 9.57 feet; at the northeast corner change grade elevation from 9.33 feet to 9.61 feet.

At a point on the south line of National Avenue distant 20 feet east from the east line of 33rd Street, change grade elevation from 9.05 feet to 9.12 feet; at a point on the south line of National Avenue distant 20 feet east from last named point, grade elevation to remain at 8.84 feet.

At a point on the north line of National Avenue distant 20 feet east from the east line of 33rd Street, change grade elevation from 9.10 feet to 9.37 feet; at a point on the north line of National Avenue distant 20 feet east from the last named point, grade elevation to remain at 8.88 feet.

At a point on the south line of National Avenue distant 330 feet east from the east line of 33rd Street, grade elevation to remain at 5.54 feet; at a point on the north line of National Ave., distant 330 feet east from the east line of 33rd Street, grade elevation to remain at 5.66 feet.

At the intersection of 34th Street with National Avenue; at the southwest corner change grade elevation from 4.00 feet to 6.25 feet; at the northwest corner change grade elevation from 4.40 feet to 6.50 feet; at the northeast corner change grade elevation from 4.40 feet to 7.00 feet; at the southeast corner change grade elevation from 4.00 feet to 6.75 feet.

At a point on the south line of National Avenue distant 20 feet east from the east line of 34th Street, change grade elevation from 5.00 feet to 7.87 feet; at a point on the south line of National Avenue distant 20 feet east from last named point, change grade ele-

vation from 8.00 feet to 8.99 feet; at a point on the south line of National Avenue distant 160 feet east from last named point, change grade elevation from 32.00 feet to 18.00 feet; at a point on the south line of National Avenue distant 20 feet east from last named point, change grade elevation from 34.00 feet to 19.12 feet; at a point on the south line of National Avenue distant 20 feet east from last named point, change grade elevation from 35.00 feet to 20.25 ft.

At a point on the north line of National Avenue distant 20 feet east from the east line of 34th Street, change grade elevation from 5.40 feet to 8.15 feet; at a point on the north line of National Avenue distant 20 feet east from last named point, change grade elevation from 8.00 feet to 9.30 feet; at a point on the north line of National Avenue distant 160 feet east from last named point, change grade elevation from 32.00 feet to 18.50 feet; at a point on the north line of National Avenue distant 20 feet east from last named point, change grade elevation from 34.00 feet to 19.65 feet; at a point on the north line of National Avenue distant 20 feet east from last named point, change grade elevation from 35.00 feet to 20.80 feet;

At the intersection of National Avenue with 35th Street; at the southwest corner change grade elevation from 42.00 feet to 40.50 feet; at the northwest corner change grade elevation from 44.00 feet to 41.50 feet; at the northeast corner change grade elevation from 45.00 feet to 43.00 feet; at the southeast corner change grade elevation from 43.00 feet to 42.00 feet.

feet to 42.00 feet; At a point on the south line of National Avenue distant 320 feet east from the east line of 35th Street, change grade elevation from 51.00 feet to 49.20 feet; at a point on the south line of National Avenue distant 20 feet east from last named point, change grade elevation from 51.50 feet to 49.56 feet; at a point on the south line of National Avenue distant 20 feet east from last named point, change grade elevation from 52.00 feet to 49.72 feet; at a point on the south line of National Avenue distant 20 feet east from last named point, change grade elevation from 52.50 feet to 49.70 feet; at a point on the south line of National Avenue distant 20 feet east from last named point, change grade elevation from 53.00 feet to 49.35 feet; at a point on the south line of National Avenue distant 20 feet east from last named point, change grade elevation from 53.00 feet to 48.95 feet; at a point on the south line of National Avenue distant 20 feet east from last named point, change grade elevation from 52.50 feet to 48.22 feet; at a point on the south line of National Avenue distant 20 feet east from last named point, change grade elevation from 51.50 feet to 47.31 feet; at a point on the south line of National Avenue distant 20 feet east from last named point, change grade elevation from 50.00 feet to 46.20 feet.

At a point on the north line of National Avenue distant 320 feet east from the east line of 35th Street, change grade elevation from 53.00 feet to 50.20 feet; at a point on the north line of National Avenue distant 20 feet east from last named point, change grade elevation from 53.50 feet to 50.56 feet; at a point on the north line of National Avenue distant 20 feet east from last named point, change grade elevation from 54.00 feet to 50.72 feet; at a point on the north line of National Avenue distant 20 feet east from last named point, change grade elevation from 54.50 feet to 50.70 feet; at a point on the north line of National Avenue distant 20 feet east from last named point, change grade elevation from 55.00 feet to 50.35 feet; at a point on the north line of National Avenue distant 20 feet east from last named point, change grade elevation from 55.00 feet to 49.95 feet; at a point on the north line of National Avenue distant 20 feet east from last named point, change grade elevation from 55.00 feet to 49.95 feet; at a point on the north line of National Avenue distant 20 feet east from last named point, change grade elevation from 53.50 feet to 49.22 feet; at a point on the north line of National Avenue distant 20 feet east from last named point, change grade elevation from 53.50 feet to 48.31 feet; at a point on the north line of National Avenue distant 20 feet east from last named point, change grade elevation from 52.00 feet to 47.20 feet.

At the intersection of 36th Street with National Avenue; at the northwest corner

grade elevation to remain at 40.00 feet; at the southwest corner change grade elevation from 38.00 feet to 39.00 feet; at the southeast corner change grade elevation from 36.00 feet to 37.00 feet; at the northeast corner grade elevation to remain at 38.00 feet.

At a point on the south line of National Avenue distant 360 feet east from the west line of 36th Street, change grade elevation from 38.00 feet to 38.50 feet; at a point on the north line of National Avenue at right angles to last named point, change grade elevation from 40.00 feet to 39.50 feet.

At the intersection of 37th Street with National Avenue; at the northwest corner grade elevation to remain at 48.00 feet; at the southwest corner change grade elevation from 46.00 feet to 47.00 feet; at the southeast corner grade elevation to remain at 48.00 feet; at the northeast corner change grade elevation from 50.00 feet to 49.00 feet.

At a point on the south line of National Avenue distant 140 feet east from the east line of 37th Street, change grade elevation from 51.00 feet to 52.67 feet; at a point on the south line of National Avenue distant 40 feet east from last named point, change grade elevation from 53.00 feet to 54.00 feet; at a point on the south line of National Avenue distant 220 feet east from last named point, change grade elevation from 71.00 feet to 68.00 feet.

At a point on the north line of National Avenue distant 140 feet east from the east line of 37th Street, change grade elevation from 53.00 feet to 53.67 feet; at a point on the north line of National Avenue distant 40 feet east from last named point, grade elevation to remain at 55.00 feet; at a point on the north line of National Avenue distant 220 feet east from last named point, change grade elevation from 71.00 feet to 69.00 feet.

At the intersection of 38th Street with National Avenue; at the northwest corner change grade elevation from 78.00 feet to 76.50 feet; at the southwest corner change grade elevation from 76.00 feet to 75.50 feet; at the southeast corner change grade elevation from 78.00 feet to 76.50 feet; at the northeast corner change grade elevation from 80.00 feet to 77.50 feet.

At the intersection of National Avenue with 39th Street; at the northwest corner grade elevation to remain at 84.00 feet; at the southwest corner grade elevation to remain at 83.00 feet.

And the grade of said National Avenue between the points hereinbefore mentioned shall have a uniform ascent and descent, and the center line of said street shall have an average elevation of the opposite curb grade.

All of said grade elevations to be above the datum line of levels as fixed by Ordinance No. 3950 of the Ordinances of said City.

That The Evening Tribune, a daily newspaper published and circulated, and of general circulation, in the said City of San Diego, be, and it is hereby designated as the newspaper in which this resolution ordering change of grade shall be published for two days, in the manner and by the persons required by law.

That the Clerk of the said City of San Diego be, and he is hereby directed to cause this resolution ordering change of grade to be published by two insertions in said daily newspaper in the manner required by law.

Passed and adopted by the said Common Council of the said City of San Diego, California, this 21st day of October, 1914, by the following vote, to-wit:

AYES --- COUNCILMEN Schmidt, Manney, Benbough and Fay.

NCES---NONE.

ABSENT-COUNCILMAN Adams.

Herbert R. Fay,

President of the Common Council of the City of

San Di ego, California.

I HEREBY CERTIFY that the above and foregoing Resolution was passed by the Common Council of the said City of San Diego, at the time and by the vote, above stated.

Allen H. Wright,

City Clerk of the City of San Diego, Cabifornia, and Ex-Officio Clerk of the Common Council of the City of San Diego.

(SEAL)

By W. E. Bartlett Deputy.

I HEREBY CERTIFY that the above and foregoing is a full, true and correct copy of Resolution No. 18420 of the resolutions of the City of San Diego, California, as adopted by the Common Council of said City on the 21st day of October, 1914.

Allen H. Wright,

City Clerk of the City of San Diego, California.

By Jacques Depu

RESOLUTION OF AWARD NO. 18421.

Sewer in Arizona Street, between El Cajon Avenue and Monroe Avenue.

RESCLVED, that the Common Council of the City of San Diego, California, having in open session on the 28th day of September, 1914, opened, examined and publicly declared all sealed proposals or bids offered for doing the following work, to-wit:

The construction of a six-inch salt-glazed vitrified pipe sewer, 1110 feet in length, together with the construction of one brick flush-tank and three brick manholes and accessories therein, said sewer commencing at the present manhole located at the intersection of the alley line 145 feet north of the north line of El Cajon Avenue with the center line of Arizona Street, running thence north along the center line of Arizona Street a distance of ll10 feet to a point 25 feet south from the south line of Monroe Avenue; all as shown upon and according to the plans, drawings and typical cross-sections and specifications therefor contained in Document No. 78343, on file in the office of the City Clerk of said city, and copies of which are on file in the office of the City Engineer of said city.

All of said plans, drawings and typical cross-sections and specifications contained in said Document No. 78343 are, by reference thereto, incorporated herein and made a part hereof.

The costs and expenses of said work and improvement are to be assessed upon the district which is more particularly described in Resolution of Intention No. 17733, on file in the office of the City Clerk of said city.

The said Common Council determined that serial bonds to extend over a period of nine years from the second day of January next succeeding their issuance, bearing interest at the rate of seven per cent. per annum, shall be issued to represent assessments of twenty-five dollars or over for the costs of said work or improvement.

For further particulars, reference is hereby made to said Resolution of Intention No. 17733.

All of said improvements to be made and said work to be done under and in conformity with that certain Act of the Legislature of the State of California, known as the "Vrooman Act".

Said Common Council hereby rejects all of said proposals or bids, except the next herein mentioned, and hereby awards the contract for said work to the lowest, regular, responsible bidder, to-wit: To A. C. Hose, at the prices specified in his bid for said work, on file in the office of the Clerk of said City of San Diego, to-wit: Sewer, complete, for the sum of \$1000.00.

The Clerk of said City of San Diego is hereby directed to post a notice of this award conspicuously for five days on or near the chamber door of the said Common Council, for two days in The Evening Tribune, a daily newspaper published and also to cause said notice to be published and circulated and of general circulation, in

said City of San Diego, and hereby designated for that purpose.

Passed and adopted by the said Common Council of the said City of San Diego, California, this 21st day of October, 1914, by the following vote, to-wit:

AYES --- COUNCILMEN Schmidt. Manney. Benbough and Fay.

NOES---NONE.

ABSENT-COUNCILMAN Adams.

Herbert R. Fay.

President of the Common Council of the City of San Diego, California.

The foregoing Resolution of Award was thereupon approved by the said Common Council of the said City of San Diego, California, this 21st day of October, 1914, by the following vote, to-wit:

AYES --- COUNCILMEN Schmidt, Manney, Benbough and Fay.

NOES---NONE.

ABSENT-COUNCILMAN Adams.

being a three-fourths vote of said Common Council.

Herbert R. Fay,

President of the Common Council of the City of San Diego, California.

I HEREBY CERTIFY that the above and foregoing is a full, true and correct copy of Resolution No. 18421 of the resolutions of the City of San Diego, California, as adopted by the Common Council of the City of San Diego, California, on the 21st day of October, 1914.

Allen H. Wright,

City Clerk of the City of San Diego, California.

By ya Jacques Deputy.

RESOLUTION OF AWARD NO. 18422.

28th Street.

RESCLVED, that the Common Council of the City of San Diego, California, having in open session on the 13th day of October, 1914, opened, examined and publicly declared all sealed proposals or bids offered for doing the following work, to-wit:

All the street work described in Resolution of Intention No. 17511, adopted by the Common Council on June 15, 1914, and on file in the office of the City Clerk of said City, for the improvement of 28TH STREET, in said city, between the south line of B Street and the north line of K Street.

For a description of the work reference is hereby made to said Resolution of Intention No. 17511.

All of said street work to be done according to the specifications therefor contained in Ordinance No. 3510 of the ordinances of said City, and according to and as shown upon the plans, drawings and typical cross-sections and specifications therefor contained in Document No. 75666, on file in the office of the City Clerk of said City, and copies of which are on file in the office of the City Engineer of said city; and by reference thereto all said specifications contained in said Ordinance No. 3510, and said plans, drawings and typical cross-sections and specifications contained in said Document No. 75666 are incorporated herein and made a part hereof.

The costs and expenses of said work and improvement are to be assessed upon the district which is more particularly described in said Resolution of Intention No. 17511.

The said Common Council determined that serial bonds to extend over a period of nine years from the second day of January next succeeding their issuance, bearing interest at the rate of seven per cent. per annum, shall be issued to represent assessments of twenty-five

dollars or over for the costs of said work or improvement.

For further particulars, reference is hereby made to said Resolution of Intention No. 17511.

Said Common Council hereby rejects all of said proposals or bids, except the next herein mentioned, and hereby awards the contract for said work to the lowest, regular, responsible bidder, to-wit: To John Engebretsen, at the prices specified in his bid for said work, on file in the office of the Clerk of said City of San Diego, to-wit: Excavation, per cubic yard, 2 cents; Embankment, per cubic yard, 54 cents; Culverts, complete, \$2175.00; Corrugated iron culvert, \$750.00.

The Clerk of said City of San Diego is hereby directed to post a notice of this award conspicuously for five days on or near the chamber door of the said Common Council, and also to cause said notice to be published for two days in The Evening Tribune, a daily newspaper published and circulated and of general circulation, in said City of San Diego, and hereby designated for that purpose.

Passed and adopted by the said Common Council of the said City of San Diego, California, this 21st day of October, 1914, by the following vote, to-wit:

AYES --- COUNCILMEN Schmidt, Manney, Benbough and Fay.

NOES---NONE.

ABSENT-COUNCILMAN Adams.

Herbert R. Fay,

President of the Common Council of the City of San Diego. California.

The foregoing Resolution of Award was thereupon approved by the said Common Council of the said City of San Diego, California, this 21st day of October, 1914, by the following vote, to-wit:

AYES --- COUNCILMEN Schmidt, Manney, Benbough and Fay.

NOES---NONE.

ABSENT-COUNCILMAN Adams.

being a three-fourths vote of said Common Council.

Herbert R. Fay,

President of the Common Council of the City of San Diego, California.

I HEREBY CERTIFY that the above and foregoing is a full, true and correct copy of Resolution No. 18422 of the resolutions of the City of San Diego, California, as adopted by the Common Council of said City on the 21st day of October, 1914.

Allen H. Wright,

City Clerk of the City of San Diego, California.

By Deputy.

RESOLUTION OF AWARD NO. 18423.

E Street.

RESOLVED, that the Common Council of the City of San Diego, California, having in open session on the 13th day of October, 1914, opened, examined and publicly declared all sealed proposals or bids offered for doing the following work, to-wit:

All the street work described in Resolution of Intention No. 17418, adopted by the Common Council on June 1, 1914, and on file in the office of the City Clerk of said City, for the improvement of E STREET, in said City, from the east line of 26th Street to the west line of 27th Street.

For a description of the work reference is hereby made to said Resolution of Intention No. 17418.

All of said street work to be done according to the specifications therefor contained in Ordinance No. 3510 of the ordinances of said city, and according to and as shown upon the plans, drawings and typical cross-sections and specifications contained in Document No. 76406, on file in the office of the City Clerk of said city, and copies of which are on file in the office of the City Engineer of said city; and by reference thereto all said specifications contained in said Ordinance No. 3510, and said plans, drawings and typical cross-sections and specifications contained in said Document No. 76406, are incorporated herein and made a part hereof.

The costs and expenses of said work and improvement are to be assessed upon the district which is more particularly described in said Resolution of Intention No. 17418.

The said Common Council determines that serial bonds to extend over a period of nine years from the second day of January next succeeding their issuance, bearing interest at the rate of seven per cent. per annum, shall be issued to represent assessments of twenty-five dollars or over for the costs of said work or improvement.

For further particulars, reference is hereby made to said Resolution of Intention No. 17418.

Said Common Council hereby rejects all of said proposals or bids, except the next herein mentioned, and hereby awards the contract for said work to the lowest, regular, responsible bidder, to-wit: To John Engebretsen, at the prices specified in his bid for said work, on file in the office of the Clerk of said City of San Diego, to-wit: Excavation, per cubic yard, 25 cents; Embankment, per cubic yard, 25 cents; Culverts, complete, \$300.00.

The Clerk of said City of San Diego is hereby directed to post a notice of this award conspicuously for five days on or near the chamber door of the said Common Council, and also to cause said notice to be published for two days in The Evening Tribune, a daily newspaper published and circulated and of general circulation, in said City of San Diego, and hereby designated for that purpose.

Passed and adopted by the said Common Council of the said City of San Diego, California, this 21st day of October, 1914, by the following vote, to-wit:

AYES --- COUNCILMEN Schmidt, Manney, Benbough and Adams.

NOES---NONE.

ABSENT-COUNCILMAN Adams.

Herbert R. Fav.

President of the Common Council of the City of San Diego, California.

The foregoing Resolution of Award was thereupon approved by the said Common Council of the said City of San Diego, California, this 21st day of October, 1914, by the following vote, to-wit:

AYES --- COUNCILMEN Schmidt, Manney, Benbough and Fay.

NOES---NONE.

ABSENT-COUNCILMAN Adams.

being a three-fourths vote of said Common Council.

Herbert R. Fay,

President of the Common Council of the City of San Diego, California.

I HFREBY CERTIFY that the above and foregoing is a full, true and correct copy of Resolution No. 18423 of the resolutions of the City of San Diego, California, as adopted by the Common Council of said City on the 21st day of October, 1914.

Allen H. Wright,

City Clerk of the City of San Diego, California.

Jacques Deputy.

RESOLUTION NO. 18424.

GRANTING PERMISSION TO PROPERTY OWNERS TO GRADE AND OTHERWISE IMPROVE CERTAIN STREETS IN THE CITY OF SAN DIEGO, CALIFORNIA.

BE IT RESCLVED By the Common Council of the City of San Diego, as follows:

That in pursuance of a petition therefor, as contained in Document No. 80800, on file in the office of the City Clerk of said city, the Avery-Fuller Children's Center, Inc, be, and it is hereby granted permission to grade, to the official grade thereof, at private contract, the following streets in the City of San Diego, to-wit:

The east half of Ampudia Street, from Chestnut Street south for a distance of 150 feet;

The south half of Chestnut Street, from Ampudia Street to Trias Street;
The north half of Hickory Street, from Ampudia Street to Trias Street;
The east half of Ampudia Street, from Hickory Street to Fort Stockton Drive;
The south half of Fort Stockton Drive, from Ampudia Street to Trias Street;
The west half of Witherby Street, from Chestnut Street to Whitman Street;

AND BE IT FURTHER RESOLVED, that concrete sidewalks and concrete curbing be constructed upon the following streets, by private contract, to-wit:

Upon the east side of Ampudia Street, from Chestnut Street south for a distance of 150 feet;

Upon the south side of Chestnut Street, from Ampudia Street to Trias Street.

Upon the west side of Trias Street, from Chestnut Street south for a distance of 150 feet;

Upon the north side of Hickory Street, from Ampudia Street to Trias Street;
Upon the east side of Ampudia Street, from Hickory Street to Fort Stockton Drive;
Upon the south side of Fort Stockton Drive, from Ampudia Street to Trias Street;
Upon the west side of Witherby Street, from Chestnut Street to Whitman Street;
Upon the west side of Trias Street, from Fort Stockton Drive to Hickory Street.

That the grading of said streets shall be done according to the specifications therefor contained in Ordinance No. 3510 of the ordinances of said city; and the sidewalking and curbing shall be constructed according to the specifications therefor contained in Ordinance No. 5250 of the ordinances of said City.

Provided, that as a part of said work, said property owner shall construct and install sufficient and proper fences, guards and barriers to safeguard said street, and shall also construct all necessary conduits, drains, pipes, catch-basins and gutters for the proper drainage of said street, between said points.

In case any electric poles or apparatus, or any public service pipes or conduits are encountered in the course of such private improvement, the person making such improvement shall serve notice upon the person, company or corporation owning or controlling such public utilities, to lower, remove or protect the same before such private improvement shall be made.

That all of said work shall be done under the direction and to the satisfaction of the Superintendent of Streets of said City, and all surplus dirt shall be deposited at the places designated by said Superintendent of Streets.

That said work shall be commenced on or before the 1st day of November, 1914, and shall be fully completed on or before the 1st day of January, 1915.

Passed and adopted by the said Common Council of the said City of San Diego, California, this 21st day of October, 1914, by the following vote, to-wit:

AYES---COUNCILMEN Schmidt, Manney, Benbough and Fay.

NOES---NONE.

ABSENT-COUNCILMAN Adams.

President of the Common Councilof the City of San Diego, California.

I HEREBY CERTIFY that the above and foregoing Resolution was passed by the Common Council of the said City of San Diego, at the time and by the vote above stated.

Allen H. Wright,

City Clerk of the City of San Diego, California, and Ex-Officio Clerk of the Common Council of said City.

(SEAL)

By W. E. Bartlett Deputy.

I HEREBY CERTIFY that the above and foregoing is a full, true and correct copy of Resolution No. 18424 of the resolutions of the City of San Diego, California, as adopted by the Common Council of said City on the 21st day of October, 1914.

Allen H. Wright,

City Clerk of the City of San Diego, California.

By ya Jacques Deputy.

RESOLUTION NO. 18425.

DIRECTING THE LOS ANGELES AND SAN DIEGO BEACH RAILWAY COMPANY TO PAVE
ALONG ITS TRACKS AT THE INTERSECTION OF FIFTH STREET WITH F STREET, AND
AT THE INTERSECTION OF FIFTH STREET WITH C STREET, IN THE CITY OF SAN
DIEGO, CALIFORNIA.

WHEREAS, a certain street improvement act, known as the "Vrocman Act," provides as follows: "Whenever any railroad track or tracks of any description exist upon the street or streets upon which the city council of any city has ordered any improvement to be made, and has excepted therefrom all portions used by the track, between the rails and for two feet on each side thereof, and between the tracks if there be more than one, the said order, unless said city council shall by resolution theretofore passed have declared the contrary, shall be deemed to be and constitute a requirement that the person or company having said railroad tracks thereon shall improve the said portion with improvements similar in all respects to, with the same materials, under the same specifications and superintendence, and to the like satisfaction as those ordered to be performed by said order ordering the work, and the resolution of intention and notice of proposed improvement shall be construed and are hereby declared to be notice to said person or company of the intention to order the same;" and

WHEREAS, said Act further provides that on default of the person or company owning such railroad tracks to perform the work within the time required by said Act, and in the manner provided by the proceedings under which the improvement is done, that the Superintendent of Streets shall be the agent of the said person or company owning such tracks, for the purpose of entering into a contract for the doing of said work, without further notice to the said company; and,

WHEREAS, the Los Angeles & San Diego Beach Railway Company owns railroad tracks across the intersection of Fifth Street with C Street and across the intersection of Fifth Street with F Street, in the City of San Diego, California, where such work is required to be done; and,

WHEREAS, the said railway company has not performed the work at said intersections in the manner required by law, or at all, NOW, THEREFORE,

BE IT RESOLVED By the Common Council of the City of San Diego, as follows:

That the said Los Angeles & San Diego Beach Railway Company be, and it is hereby notified, and this resolution shall be notice, that unless said company proceeds at once with the improvement of the portion of said intersections occupied by its railroad tracks, as provided by law, the Street Superintendent of said city will immediately be required to

enter into a contract on behalf of said company for the construction of said work.

Passed and adopted by the said Common Council of the said City of San Diego, California, this 21st day of October, 1914, by the following vote, to-wit:

AYES --- COUNCILMEN Schmidt, Manney, Benbough and Fay.

NOES---NONE.

ABSENT - COUNCILMAN Adams.

Herbert R. Fay,

President of the Common Council of the City of San Diego, California.

I HEREBY CERTIFY that the above and foregoing Resolution was passed by the Common Council of the said City of San Diego, at the time and by the vote, above stated.

Allen H. Wright,

City Clerk of the City of San Diego, California, and Ex-Officio

Clerk of the Common Council of the City of San Diego.

(SEAL)

By W. E. Bartlett Deputy.

I HEREBY CERTIFY that the above and foregoing is a full, true and correct copy of Resolution No. 18425 of the resolutions of the City of San Diego, California, as adopted by the Common Council of said City on the 21st day of October, 1914.

Allen H. Wright,

City Clerk of the City of San Diego, California.

y ya Jo

__Deputy.

RESOLUTION NO. 18426.

BE IT RESOLVED By the Common Council of the City of San Diego, as follows:

That Joseph Mutters be and he is hereby appointed Poundmaster of the City of San Diego, with powers and duties as outlined in Ordinance No. 5844 of the Ordinances of the City of San Diego, at a salary of Sixty Dollars (\$60.00) per month, and that Sidney A. Burrows be and he is hereby appointed Deputy Poundmaster of the City of San Diego, with powers and duties as outlined in said Ordinance No. 5844, at a salary of Fifty Dollars (\$50.00) per month. Provided always, however, that the compensation and salary above mentioned shall be payable only out of fines collected and paid into the City Pound Fund for the redemption of impounded animals, all as is provided in said Ordinance No. 5844, and in the event that the amount of fines so collected be insufficient to pay said salaries, then and in that event said Joseph Mutters and Signey A. Burrows shall have no claim against said City of San Diego or against any fund of said City of San Diego for the balance of said salaries.

That the acceptance of the positions by said Joseph Mutters and Sidney A. Burrows herein mentioned, and the undertaking of their duties under said Ordinance No. 5844, shall constitute an acceptance of this appointment subject to the conditions herein mentioned and subject to all of the conditions mentioned in said Ordinance No. 5844.

Passed and adopted by the saidCommon Council of the said City of San Diego, California, this 21st day of October, 1914, by the following vote, to-wit:

AYES---COUNCILMEN Schmidt, Manney, Benbough and Fay.

NOES --- NONE.

ABSENT-COUNCILMAN Adams.

7.2.0.

Herbert R. Fay,

President of the Common Council of the City of San Diego, California.

I HEREBY CERTIFY that the above and foregoing Resolution was passed by the Common Council of the said City of San Diego, at the time and by the vote, above stated.

Allen H. Wright,

City Clerk of the City of San Diego, California, and Ex-Officio

Clerk of the Common Council of the City of San Diego.

(SEAL)

By W. E. Bartlett Deputy.

I HEREBY CERTIFY that the above and foregoing is a full, true and correct copy of Resolution No. 18426 of the resolutions of the City of San Diego, California, as adopted by the Common Council of said City on the 21st day of October, 1914.

Allen H. Wright,

City Clerk of the City of San Diego, California.

By Deputy.

RESOLUTION NO. 18427.

BE IT RESOLVED, By the Common Council of the City of San Diego, as follows:

That the proposed assessment of the total amount of the costs and expenses of the work or improvement of furnishing electric current for the lighting of Fifth Street, in said City, between the south line of A Street and the north line of H Street, together with the maintenance of the posts, wires, conduits and lamps on said Fifth Street, between said points, made and filed with the Clerk of said Common Council by the City Engineer of said City, and which said proposed assessment is contained in Document No. 78973, on file in the office of said City Clerk, be, and the same is hereby confirmed.

AND BE IT FURTHER RESOLVED, that the report of said City Enginder, heretofore made and filed with the Clerk of said Common Council, being contained in said Document No. 78973, be, and the same hereby is, adopted as a whole.

I HEREBY CERTIFY that the above and foregoing is a full, true and correct copy of Resolution No. 18427 of the resolutions of the City of San Diego, California, as adopted by the Common Council of said City on the 21st day of October, 1914.

Allen H. Wright.

City Clerk of the City of San Diego, California.

By Ya Jacques Deputy.

RESOLUTION ORDERING IMPROVEMENT NO. 18428.

Fifth Street Lighting No. 5.

RESCLVED by the Common Council of the City of San Diego, California, that the public interest and convenience of said city require that the following improvement be made within said City, and therefore the said Common Council hereby orders the said following improvement to be made, to-wit:

The furnishing of electric current for the lighting of Fifth Street, in the City of San Diego, California, between the south line of A Street and the north line of H Street, together with the maintenance of the posts, wires, conduits and lamps on said Fifth Street, between said points.

Such furnishing of electric current and such maintenance of appliances shall be for the period of eleven months and two days from and after August 28th, 1914, to-wit: to and including June 30th, 1915.

All of said work shall be done strictly in accordance with the plans and specifications contained in the report of the City Engineer of said City, being Document No. 78973, on file in the office of the City Clerk of said City of San Diego.

AND BE IT FURTHER RESOLVED that said Common Council declares, and said Common Council does hereby declare, that on the 21st day of October, 1914, said Common Council did by Resolution No.18427 confirm the proposed assessment of the total amount of the costs and expenses of said proposed improvement, heretofore made and filed with the Clerk of said Common Council

bythe City Engineer of said City, and which said proposed assessment is contained in Document No. 78973, on file in the office of said City Clerk; and adopted as a whole the report of said City Engineer, as contained in said Document No. 78973.

AND BE IT FURTHER RESOLVED that the said assessment is hereby levied upon the respective subdivisions of land in the assessment district, more particularly described in said assessment and report, and the diagram attached thereto, and made a part thereof.

That the Clerk of said City of San Diego is hereby directed to transmit to the Tax Collector of the said City of San Diego, the diagram and assessment contained in said report of said City Engineer.

Passed and adopted by the said Common Council of the said City of San Diego, California, this 21st day of October, 1914, by the following vote, to-wit:

AYES --- COUNCILMEN Schmidt, Manney, Benbough and Fay.

NOES---NONE.

ABSENT-COUNCILMAN Adams.

Herbert R. Fay.

President of the Common Council of the City of San Diego, California.

I HEREBY CERTIFY that the above and foregoing Resolution was passed by the Common Council of the said City of San Diego, at the time andby the vote, above stated.

Allen H. Wright,

City Clerk of the City of San Diego, California, and Ex-Officio Clerk of the Common Council of said City of San Diego.

(SEAL)

By W. E. Bartlett Deputy.

I HEREBY CERTIFY that the above and foregoing is a full, true and correct copy of Resolution No. 18428 of the resolutions of the City of San Diego, California, as adopted by the Common Council of said City on the 21st day of October, 1914.

Allen H. Wright;

City Clerk of the City of San Diego, California.

By Ma Jacques

End Dook = 2/