CONFIRMING "THE" SUPERINTENDENT" OF "STREETS" ASSESSMENT NO. 1048, FOR WORK UPON JACKDAW STREET AND BROOKES AVENUE IN THE CITY OF SAN DIEGO, CALIFORNIA, UNDER RESOLUTION OF INTENTION NO. 40920.

Notice of the time and place fixed for the hearing of appeals in the matter of Assessment No. 1048, made by the Superintendent of Streets of said City to cover the cost and expenses of the work done upon Jackdaw Street and Brookes Avenue in said City, under kesolution of Intention No. 40920, adopted by the Common Council on the 14th day of March, 1927, having been duly given and made in the manner required by law, and the legal time for filing such appeals and the time fixed for hearing thereon having passed and elapsed, and no appeals in the matter of said assessment having been filed, and the Common Council being satisfied with the correctness of said assessment; NOW, THEREFORE,

BE IT RESOLVED by the Common Council of the City of San Diego, that the said Assessment No. 1048 of the said Superintendent of Streets made to cover the cost and expenses of the work done upon Jackdaw Street and Brookes Avenue within the limits as described in said Resolution of Intention No. 40920, be, and the same is hereby approved and confirmed, and the Superintendent of Streets is hereby authorized to attach his warrant thereto and record the same in the manner and form required by law. Said warrant shall bear date of this order.

#### RESOLUTION NO. 43253

CONFIRMING THE SUPERINTENDENT OF STREETS' ASSESSMENT NO. 1049 FOR WORK UPON ALLEY IN BLOCK 223, UNIVERSITY HEIGHTS IN THE CITY OF SAN DIEGO, CALIFORNIA, UNDER RESOLUTION OF INTENTION NO. 41054.

Notice of the time and place fixed for the hearing of appeals in the matter of Assessment No. 1049, made by the Superintendent of Streets of said City to cover the cost and expenses of the work done upon Alley in Block 223, University Heights in said City, under Resolution of Intention No. 41054, adopted by the Common Council on the 28th day of March, 1927, having been duly given and made in the manner required by law, and the legal time for filing such appeals and the time fixed for hearing thereon having passed and elapsed, and no appeals in the matter of said assessment having been filed, and the Common Council being satisfied with the correctness of said assessment; NOW THEREFORE,

BE IT RESOLVED by the Common Council of the City of San Diego, that the said Assessment No. 1049 of the said Superintendent of Streets made to cover the cost and expenses of the work done upon Alley in Block 223, University Heights, within the limits as described in said Resolution of Intention No; 41054, be, and the same is hereby approved and confirmed, and the Superintendent of Streets is hereby authorized to attach his warrant thereto and record the same in the manner and form required by law. Said warrant shall bear date of this order.

# RESOLUTION NO. 43254

BE IT RESOLVED, by the Common Council of the City of San Diego, as follows: That the plans, drawings, typical cross-sections and specifications for the grading, sidewalking and curbing of MENLO AVENUE, between the north line of El Cajon Avenue and the north line of Granada Tract, in the City of San Diego, California, as prepared by the City Engineer of said City, and filed in the Office of the City Clerk of said City October 10,1927, under Document No. 213403, be, and the same are hereby approved and adopted as the Official plans, drawings, typical cross-sections and specifications for doing the said work and making said improvement.

AND BE IT FURTHER RESOLVED, that that certain plat No. 1116, showing the exterior boundaries of the district of lands in said City to be included in the assessment for the improvement of said Menlo Avenue, within the limits above mentioned, be, and the same is hereby approved; and the City Clerk of said City is hereby directed to file said plat in the Office of the City Engineer of said City.

# RESOLUTION NO. 43255

BE IT RESOLVED, by the Common Council of the City of San Diego, as follows: That the plans, drawings, typical cross-sections and specifications for the paving and sidewalking of POLK AVENUE, between the east line of Iowa Street and the west line of 32nd Street, in the City of San Diego, California, as prepared by the City Engineer of said City, and filed in the Office of the City Clerk of said City September 12, 1927, under Document No. 212193, be, and the same are hereby approved and adopted as the Official plans, drawings, typical cross-sections and specifications for doing the said work and making said improvement.

AND BE IT FURTHER RESOLVED, that that certain plat No. 1113, showing the exterior boundaries of the district of lands in said City to be included in the Assessment for the improvement of said Polk Avenue, within the limits above mentioned, be, and the same is hereby approved; and the City Clerk of said City is hereby directed to file said plat in the Office of the City Engineer of said City.

# RESOLUTION NO. 43256

BE IT RESOLVED, by the Common Council of the City of San Diego, as follows: That the plans, drawings, typical cross-sections and specifications for the grading, paving and otherwise improving of 40TH STREET, between the south line of Monroe Avenue and the south line of Meade Avenue, in the City of San Diego, California, as prepared by the City Engineer of said City, and filed in the Office of the City Clerk of said City September 12, 1927, under Document No. 212191, be, and the same are hereby approved and adopted as the Official plans, drawings, typical cross-sections and specifications for doing the said work and making said improvement.

AND BE IT FURTHER RESOLVED, that that certain plat No. 1133, showing the exterior boundaries of the district of lands in said City to be included in the assessment for the improvement of said 40th Street, within the limits above mentioned, be, and the same is hereby approved; and the City Clerk of said City is hereby directed to file said plat in the Office of the City Engineer of said City.

#### RESOLUTION NO. 43257

BE IT RESOLVED, by the Common Council of the City of San Diego, as follows: That the plans, drawings, typical cross-sections and specifications for the grading, paving and otherwise improving of WINONA AVENUE, between the south line of Collier Avenue and the north line of El Cajon Avenue; of 50TH STREET, between the south line of Collier Avenue and the north line of El Cajon Avenue; of ALTADENA AVENUE, between the south line of Adams

. . . . .

Avenue and the north line of El Cajon Avenue; and of MONROE AVENUE, between the west line of Altadema Avenue and a line drawn parallel to and distant 139.1 feet west from the west line of Winoma Avenue, in the City of San Diego, California, as prepared by the City Engineer of said City, and filed in the Office of the City Clerk of said City September 12, 1927, under Document No. 212190, be, and the same are hereby approved and adopted as the Official plans, drawings, typical cross-sections and specifications for doing the said work and making said improvement.

AND BE IT FURTHER RESOLVED, that that certain plat No. 1117, showing the exterior boundaries of the district of lands in said City to be included in the assessment for the improvement of said Winona Avenue, 50th Street, Altadena Avenue and Monroe Avenue, within the limits above mentioned, be, and the same is hereby approved; and the City Clerk of said City is hereby directed to file said plat in the Office of the City Engineer of said City.

#### RESOLUTION NO. 43258

BE IT RESOLVED, by the Common Council of the City of San Diego, as follows: That the plans, drawings, typical cross-sections and specifications for the grading, paving and otherwise improving of the following named public streets, avenues, alley and public rights-of-way, in said City, to-wit: 48TH STREET, TROJAN AVENUE, EUCLID AVENUE, ALLEY IN BLOCK 31, FAIRMOUNT ADDITION TO CITY HEIGHTS, and PUBLIC RIGHTS-OF-WAY OVER LOT 12, BLOCK 22; LOT 15, BLOCK 31, LOT 46, BLOCK 33, AND LOT 6, BLOCK 34 OF FAIRMOUNT ADDITION TO CITY HEIGHTS, each within the limits and as particularly described and designated upon the said plans, drawings, typical cross-sections and specifications, as prepared by the City Engineer of said City and filed in the Office of the City Clerk of said City, September 12, 1927, under Donument No. 212192, be, and the same are hereby approved and adopted as the Official plans, drawings, typical cross-sections and specifications for doing the said work and making said improvement.

AND BE IT FURTHER RESOLVED, that that certain plat No. 1126, showing the exterior boundaries of the district of lands in said City to be included in the Assessment For the improvement of said streets, avenues, alley and public right-of-way, within the limits above mentioned, be, and the same is hereby approved; and the City Clerk of said City is hereby directed to file said plat in the Office of the City Engineer of said City.

RESOLUTION NO. 43259

Before the Common Council of the City of San Diego.

IN THE MATTER OF ACQUISITION AND IMPROVEMENT DISTRICT NO. 2, OF THE CITY OF SAN DIEGO, CALIFORNIA.

RESOLUTION OF ABANDONMENT

WHEREAS, it is deemed for the best interests of the City of San Diego and the property involved in the above entitled Acquisition and Improvement District No. 2 that certain changes be made in the work,

NOW, THEREFORE, BE IT RESOLVED by the Common Council of the City of San Diego as follows:

1. That the Resolution of Intention and the Resolution Approving Plans and Specifications be and they hereby are vacated and abandoned.

2. That all other proceedings in the above entitled Acquisition and Improvement District remain in full force and effect.

Passed and adopted by the said Common Council of the said City of San Diego, California, this 17th day of October, 1927, by the following vote, to-wit: AYES-Councilmen Bruschi, Dowell, Maire, McMullen and Seifert NOES-None

ABSENT-None

HARRY C. CLARK

President of the Common Council of the City of San Diego, California. I HEREBY CERTIFY that the above and foregoing Resolution was passed by the Common Council of the said City of San Diego at the time and by the vote above stated. ALLEN H. WRIGHT City Clerk of the City of San Diego; California, and Ex-Officio (SEAL) Clerk of the Common Council of the City of San Diego. By CLARK M. FOOTE, JR., Deputy.

> RESOLUTION NO. 43260 BEFORE THE COMMON COUNCIL OF THE CITY OF SAN DIEGO.

AND IMPROVEMENT DISTRICT NO. 2, OF THE CITY OF SAN DIEGO, CALIFORNIA.

IN THE MATTER OF ACQUISITION

AND ORDERING SAME FILED.

WHEREAS, R. A. Floyd, a competent person, was heretofore on September 6, 1927, appointed by this Common Council and designated as the person to and directed to prepare and furnish specifications for certain proposed work and improvements to be constructed in the above numbered Acquisition and Improvement District; and

WHEREAS, the said R. A. Floyd on this day and date has presented said specifications to this Common Council of the City of San Diego, California and said Common Council has examined the same and finds that such specifications include all plans, profiles, cross-sections, detail drawings and specifications necessary for such improvements, a statement of the estimated cost of the improvement (inclusive of incidental expenses and cost of the proceedings), a description of the district to be benefited by the proposed improvement, and a Map or Plat showing such district, containing the lands to be benefited by such improvements, and such specifications show the grades to which the contemplated improvements ate to be constructed, and said specifications are signed by the said R. A. Floyd; and this Common Council has examined the said specifications and finds that said specifications are in full compliance with the law and satisfactory to this Common Council.

the law and satisfactory to this Common Council, NOW, THEREFORE, IT IS HEREBY RESOLVED by this Common Council of the City of San Diego that said specifications be and they are hereby approved; and it is hereby ordered that said specifications be filed with the Clerk of this Common Council.

AND IT IS FURTHER RESOLVED by this Common Council that the public interest, convenience and necessity require the construction of such improvements in the manner set forth in said specifications.

Passed and adopted by the said Common Council of the said City of San Diego, California, this 17th day of October, 1927, by the following vote, to-wit: AYES-Councilmen Bruschi, Dowell, Maire, McMullen and Seifert NOES-None ABSENT-None

President of the Common Council of the City of San Diego, California.

HARRY C. CLARK

I HEREBY CERTIFY that the above and foregoing Resolution was passed by the Common Council of the said City of San Diego, at the time and by the vote above stated. ALLEN H. WRIGHT

(SEAL)

ALLEN H. WRIGHT City Clerk of the City of San Diego, California, and Ex-Officio Clerk of the Common Council of the City of San Diego. By CLARK M. FOOTE, JR.,

Deputy.

#### RESOLUTION OF AWARD NO. 43261 ALLEY IN BLOCK 74, UNIVERSITY HEIGHTS.

RESOLVED, that the Common Council of the City of San Diego, California, having in open session on the 10th day of October, 1927, opened, examined and publicly declared all sealed proposals or bids for the following work to be done and improvement to be made in said City, to-wit:

Ail the Street work and improvement described in Resolution of Intention No. 42613, adopted by the Common Council on August 15, 1927, and on file in the Office of the City Clerk of said City, for the grading, paving and otherwise improving of the ALLEY IN BLOCK 74, UNIVERSITY HEIGHTS, in the City of San Diego, California,, within the limits and as particularly described in said Resolution of Intention.

For a particular description of the work reference is hereby made to said Resolution of Intention.

The costs and expenses of said work and improvement are to be assessed upon the district which is more particularly described in said Resolution of Intention.

The said Common Council determined that serial bonds extending over a period of nine years from the second day of January next succeeding the fifteenth day of the next November following their date, bearing interest at the rate of seven per cent. per annum, shall be issued to represent assessments of twenty-five dollars or more for the expenses of said work and improvement, as provided by the Improvement Act of 1911, and amendments thereto. For further perticulars, reference is hereby made to said Resolution of Intention.

For further perticulars, reference is hereby made to said Resolution of Intention. Said Common Council hereby rejects all of said proposals or bids, except the next herein mentioned, and hereby awards the contract for said work or improvement to the lowest, regular, responsible bidder, to-wit: to LAKESIDE CONSTRUCTION CO. at the prices named in its bid, for said work, on file in the Office of the Clerk of said City of San Diego, to-wit:

The City Clerk of said City is hereby directed to cause a notice of this award to be published twice in the Evening Tribune, a daily newspaper published and circulated in said City, and hereby designated for that purpose by said Common Council.

Passed and adopted by the said Common Council of the said City of San Diego, California, this 17th day of October, 1927, by the following vote, to-wit: AYES-Councilmen Bruschi, Dowell, Maire, McMullen and Seifert NOES-None ABSENT-None

HARRY C. CLARK President of the Common Council of the City of San Diego, California. I HEREBY CERTIFY that the above and foregoing Resolution of Award was passed by the Common Council of the said City of San Diego, at the time and by the vote above stated. ALLEN H. WRIGHT

(SEAL) City Clerk of the City of San Diego, California, and Ex-Officio Clerk of the Common Council of the City of San Diego. By CLARK M. FOOTE, JR., Deputy.

> RESOLUTION ORDERING WORK NO. 43262 WILSON AVENUE.

RESOLVED, by the Common Council of the City of San Diego, California, that the public interest and convenience require the work hereinafter described to be done, and therefore the said Common Council hereby orders the following work to be done and improvement to be made in said City. to-wit:

All the Street work and improvement described in Resolution of Intention No. 42891 adopted by the Common Council September 12, 1927, and on file in the Office of the City Ulerk of said City, for the paving and otherwise improving of WILSON AVENUE, in said City, within the limits and as particularly described in said Resolution of Intention.

For a particular description of the work reference is hereby made to said Resolution

of Intention.

The costs and expenses of said work and improvement are to be assessed upon the district which is more particularly described in said Resolution of Intention.

The said Common Council determined that serial bonds extending over a period of nine years from the second day of January next succeeding the fifteenth day of the next November following their date, bearing interest at the rate of seven per cent. per annum, shall be issued to represent assessments of twenty-five dollars or more for the expenses of said work and improvement, as provided by the Improvement Act, of 1911, and amendments thereto.

For further particulars, reference is hereby made to said Resolution of Intention.

The City Clerk of said City is hereby directed to post conspicuously for five (5) days, on or near the Council Chamber door of the said Common Council, in the manner and form required by law, a notice with specifications inviting sealed proposals or bids for doing the work ordered; and said Clerk is hereby directed to publish twice in The Evening Tribune, a daily newspaper published and circulated in said City, and hereby designated for that purpose by said Common Council a notice inviting such proposals for doing the said work, and referring to the specifications posted or on file.

Passed and adopted by the Common Council of the said City of San Diego, California, this 17th day of October, 1927, by the following vote, to-wit: AYES\_Councilmen Bruschi, Dowell, Maire, McMullen and Seifert NOES-None ABSENT-None

HARRY C. CLARK

President of the Common Council of the City of San Diego, California. I HEREBY CERTIFY that the above and foregoing Resolution Ordering Work was passed by the Common Council of the said City of San Diego, at the time and by the vote above stated. ALLEN H. WRIGHT City Clerk of the City of San Diego, California, and Ex-Officio (SEAL) Clerk of the Common Council of the City of San Diego. By CLARK M. FOOTE, JR.

Deputy.

RESOLUTION NO. 43263 REJECTING BIDS, AND DIRECTING THE CITY CLERK TO RE-ADVERTISE FOR SEALED PROPOSALS OR BIDS ON THE ALLEY IN BLOCK 17, FAIRMOUNT ADDITION TO CITY HEIGHTS, IN THE CITY OF SAN DIEGO, CALIFORNIA.

WHEREAS, the Common Council of the City of San Diego, California, did, in open session on Monday, the 10th day of October, 1927, open, examine and publicly declare all sealed proposals or bids offered for doing the work ordered in Resolution Ordering Work No. 42952, adopted by said Common Council on September 19, 1927, wherein and whereby said Common Council did order certain work and improvement to be done and made upon the ALLEY IN BLOCK 17, FAIRMOUNT ADDITION TO CITY HEIGHTS, in said City, within the limits described in Resolu-tion of Intention No. 42614, adopted by the Common Council August 15, 1927, which Resolution is by reference thereto incorporated herein and made a part hereof; and

WHEREAS, this Common Council deems it for the public good to reject all proposals or bids offered for doing said work. NOW. THEREFORE,

BE IT RESOLVED by the Common Council of the City of San Diego, as follows:

That the Common Council hereby rejects all of the proposals and bids offered for doing the said work described in said Resolution Ordering Work No. 42952, and more particularly described in Resolution of Intention No. 42614.

AND BE IT FURTHER RESOLVED, that the City Clerk of said City be, and he is hereby authorized and directed to readvertise notice calling for sealed proposals or bids for doing the work described in said Resolution No. 42952 ordering the improvement work on said ALLEY IN BLOCK 17, FAIRMOUNT ADDITION TO CITY HEIGHTS, as in the first instance. That said readvertising shall be done and made in strict conformity to the orders and directions contained in said Resolution No. 42952 ordering work, and for the time-and in the manner and in the newspaper in said Resolution No. 42952 particularly designated and ordered.

Passed and adopted by the said Common Council of the said City of San Diego. California, this 17th day of October, 1927, by the following vote, to-wit: AYES-Councilmen Bruschi, Dowell, Maire, McMullen and Seifert NOES-None

HARRY C. CLARK

President of the Common Council of the City of San Diego, California, I HEREBY CERTIFY that the above and foregoing Resolution was passed by the Common Council of the said City of San Diego, at the time and by the vote, above stated. ALLEN H. WRIGHT

ĺ	SEAL)	
---	-------	--

ABSENT-None

City Clerk of the City of San Diego, California, and Ex-Officio Clerk of the Common Council of the City of San Diego. By CLARK M. FOOTE, JR.,

Deputy.

RESOLUTION NO. 43264 REJECTING BIDS, AND DIRECTING THE CITY CLERK TO RE-ADVERTISE FOR SEATED PROPOSALS OR BIDS ON THE ALLEY IN BLOCK 1, EASTGATE, IN THE CITY OF SAN DIEGO, CALIFORNIA.

WHEREAS. the Common Council of the City of San Diego, California, did, in open session on Monday, the 10th day of October, 1927, open, examine and publicly declare all sealed proposals or bids offered for doing the work ordered in Resolution Ordering Work No. 42953, adopted by said Common Council on September 19, 1927, wherein and whereby said Common Council did order certain work and improvement to be done and made upon the ALLEY IN BLOCK 1, EASTGATE, in said City, within the limits described in Resolution of Intention No. 42447, adopted by the Common Council July 25, 1927, which Resolution is by reference thereto incorporated herein and made a part hereof; and

WHEREAS, this Common Council deems it for the public good to reject all proposals or bids offered for doing said work, NOW, THEREFORE,

BE IT RESOLVED by the Common Council of the City of San Diego, as follows:

That the Common Council hereby rejects all of the proposals and bids offered for doing the said work described in said Resolution Ordering Work No. 42953, and more particularly described in Resolution of Intention No. 42447.

AND BE IT FURTHER RESOLVED, that the City Clerk of said City be, and he is hereby authorized and directed to readvertise notice calling for sealed proposals or bids for doing the work described in said Resolution No. 42953 ordering the improvement work on said ALLEY IN BLOCK 1, EASTGATE, as in the first instance. That said readvertising shall be done and made in strict conformity to the orders and directions contained in said Resolution No.42953. ordering work, and for the time and in the manner and in the newspaper in said Resolution No. 42953 particularly designated and ordered.

Passed and adopted by the said Common Council of the said City of San Diego.
California, this 17th day of October, 1927, by the following vote, to-wit:
AYES-Councilmen Bruschi, Dowell, Maire, McMullen and Seifert
NOES-None
ABSENT-None
HARRY C. CLARK
President of the Common Council of the City of San Diego, California.
I HEREBY CERTIFY that the above and foregoing Resolution was passed by the Common
Council of the said City of San Diego, at the time and by the vote, above stated.
ALLEN H. WRIGHT
City Clerk of the City of San Diego, California, and Ex-Officio
(SEAL) Clerk of the Common Council of the City of San Diego.
By CLARK M. FOOTE, JR.,
Deputy.
RESOLUTION NO. 43265
DIRECTING NOTICE INVITING SEALED PROPOSALS, INDIA
STREET LIGHTING DISTRICT NO. 1.
BE IT RESOLVED by the Common Council of the City of San Diego, California.
as follows:
That the City Clerk of the City of San Diego, California, be, and he hereby is,
directed to publish for two days, in the newspaper hereinafter designated, in the manner and
form required by law, notice inviting sealed proposals or bids for doing all of the following
work, to-wit:
The furnishing of electric current for the lighting of the following Street in the
The furnishing of electric current for the lighting of the following Street in the

INDIA STREET, between the southerly curb line of Ivy Street and the northerly curb line of B Street.

Together with the maintenance of the posts, wires, conduits and lamps on the aforesaid Street. Between the points hereinbefore mentioned. Such furnishing of electric current and such maintenance of appliances shall be for the period of nine months and twenty days from and after the 11th day of September, 1927, towit, to and including the 30th day of June, 1928.

All of said work shall be done strictly in accordance with the plans and specifications contained in the report of the City Engineer of said City, being Document entitled: "Engineer's Report on India Street Lighting District No. 1" on file in the Office of the City Clerk of said City of San Diego.

That the Evening Tribune, a daily newspaper, published and circulated and of general circulation in said City of San Diego, is hereby designated as the newspaper in which said notice inviting sealed proposals for doing the said work, shall be published, in the manner and form, and by the persons required by law.

Passed and adopted by the said Common Council of the said City of San Diego. California, this 17th day of October, 1927, by the following vote, to-wit: AYES-Councilmen Bruschi, Dowell, Maire, McMullen and Seifert NOES-None ABSENT-None

HARRY C. CLARK President of the Common Council of the City of San Diego, California. I HEREBY CERTIFY that the above and foregoing Resolution was passed by the common Council of the said City of San Diego, at the time and by the vote, above stated.

ALLEN H. WRIGHT

(SEAL)

City Clerk of the City of San Diego, California, and Ex-Officio Clerk of the Common Council of said City of San Diego. By CLARK M. FOOTE, JR.

Deputy.

#### RESOLUTION NO. 43266 DIRECTING NOTICE INVITING SEALED PROPOSALS. SANTA MONICA LIGHTING DISTRICT NO. 1.

BE IT RESOLVED by the Common Council of the City of San Diego. California. as follows:

That the City Clerk of the City of San Diego, California, be, and he hereby is, directed to publish for two days, in the newspaper hereinafter designated, in the manner and form required by law, notice inviting sealed proposals or bids for doing all of the following work. to-wit:

The furnishing of electric current for the lighting of the ornamental Street lights located on SANTA MONICA AVENUE, between the southeasterly curb line of Abbott Street and the northwesterly curb line of Bacon Street, in the City of San Diego, California; together with the maintenance of the posts, wires, conduits and lamps on said Street, within said limits. Such furnishing of electric current and such maintenance of appliances shall be for the period of one year and twenty-three days from and after the 22nd day of July, 1927, to-wit, to and including the 13th day of August, 1928.

All of said work shall be done strictly in accordance with the plans and specifications contained in the report of the City Engineer of said City, being Document entitled: "Engineer's Report on Santa Monica Lighting District No. 1", on file in the Office of the City Clerk of said City of San Diego.

That the Evening Tribune, a daily newspaper, published and circulated and of general circulation in said City of San Diego, is hereby designated as the newspaper in which said notice inviting sealed proposals for doing the said work, shall be published, in the manner and form, and by the persons required by law.

Passed and adopted by the said Common Council of the said City of San Diego. California, this 17th day of October, 1927, by the following vote, to-wit: AYES-Councilmen Bruschi, Dowell, Maire, McMullen and Seifert NOES-None ABSENT-None

HARRY C. CLARK President of the Common Council of the City of San Diego, California. I HEREBY CERTIFY that the above and foregoing Resolution was passed by the Common Council of the said City of San Diego, at the time and by the vote, above stated. ALLEN H. WRIGHT City Clerk of the City of San Diego, California, and Ex-Officio Clerk of the Common Council of said City of San Diego.

(SEAL)

By CLARK M. FOOTE, JR.,

Deputy.

#### RESOLUTION NO. 43267

DIRECTING NOTICE INVITING SEALED PROPOSALS. FIVE

POINTS LIGHTING DISTRICT NO. 1.

BE IT RESOLVED by the Common Council of the City of San Diego. California. as follows:

That the City Clerk of the City of San Diego, California, be, and he hereby is, directed to publish for two days, in the newspaper hereinafter designated, in the manner and form required by law, notice inviting sealed proposals or bids for doing all of the following work, to-wit:

The furnishing of electric current for the lighting of the ornamental Street lights located on the following Streets and boulevard in the City of San Diego, California, to-wit:

INDIA STREET, between the southeasterly curb line of Andrews Street and the northwesterly curb line of Chalmers Street;

The southwesterly side of KETTNER BOULEVARD, between the southeasterly curb line of Winder Street and the northwesterly line of Chalmers Street:

CALIFORNIA STREET, between the southwesterly prolongation of the southeasterly curb line of Pringle Street and the northwesterly line of Winder Street produced southwesterly;

MOORE STREET, between the southeasterly curb line of Noell Street and the southwesterly line of California Street;

ANDREWS STREET, between the southwesterly curb line of India Street and the northeasterly curb line of California Street;

WINDER STREET, between the southwesterly curb line of Kettner Boulevard and the northerly line of Hancock Street; and

HANCOCK STREET, between the northeasterly line of California Street and its termination in Chalmers Street and Kettner Boulevard;

Together with the maintenance of the posts, wires, conduits and lamps on said Streets and Boulevard, within said limits. Such furnishing of electric current and such maintenance of appliances shall be for the period of one year from and after the 5th day of August, 1927, to-wit, to and including the 4th day of August, 1928. All of said work shall be done strictly in accordance with the plans and specifica-

All of said work shall be done strictly in accordance with the plans and specifications contained in the report of the City Engineer of said City, being Document entitled: "Engineer's Report on Five points Lighting District No. 1" on file in the Office of the City Clerk of said City of San Diego.

Clerk of said City of San Diego. That the Evening Tribune, a daily newspaper, published and circulated and of general circulation in said City of San Diego, is hereby designated as the newspaper in which said notice inviting sealed proposals for doing the said work, shall be published, in the manner and form, and by the persons required by Law. Passed and adopted by the said Common Council of the said City of San Diego,

Passed and adopted by the said Common Council of the said City of San Diego, california, this 17th day of October, 1927, by the following vote, to-wit: AYES-Councilmen Bruschi, Dowell, Maire, McMullen and Seifert NOES-None ABSENT-None

HARRY C. CLARK

President of the Common Council of the City of San Diego, California. I HEREBY CERTIFY that the above and foregoing Resolution was passed by the Common Council of the said City of San Diego, at the time and by the vote, above stated. ALLEN H. WRIGHT

(SEAL)

City Clerk of the City of San Diego, California, and Ex-Officio Clerk of the Common Council of the said City of San Diego. By CLARK M. FOOTE, JR., Deputy.

R E S O L UTTI O Nº NO. 43268 DIRECTING NOTICE INVITING SEALED PROPOSALS. ADAMS AVENUE LIGHTING DISTRICT NO. 1.

BE IT RESOLVED by the Common Council of the City of San Diego, California, as follows:

That the City Clerk of the City of San Diego, California, be, and he hereby is, directed to publish for two days, in the newspaper hereinafter designated, in the manner and form required by law, notice inviting sealed proposals or bids for doing all of the following work, to wit:

The furnishing of electric current for the lighting of the ornamental Street lights on ADAMS AVENUE, between the easterly curb line of Boundary Street and the westerly curb line of 36th Street, in the City of San Diego, California; together with the maintenance of the posts, wires, conduits and lamps on the said Adams Avenue, within the said limits. Such furnishing of electric current and such maintenance of appliances shall be for the period of one year from and after the 28th day of August, 1927, to-wit, to and including the 27th day of August, 1928.

All of said work shall be done strictly in accordance with the plans and specifications contained in the report of the City Engineer of said City, being Document entitled: "Engineer's Report on Adams Avenue Lighting District No. 1", on file in the Office of the City Clerk of said City of San Diego.

That the Evening Tribune, a daily newspaper, published and circulated and of general circulation in said City of San Diego, is hereby designated as the newspaper in which said notic e inviting sealed proposals for doing the said work, shall be published, in the manner and form, and by the persons required by law.

and form, and by the persons required by law. Passed and adopted by the said Common Council of the said City of San Diego, california, this 17th day of October, 1927, by the following vote, to-wit: AYES-Councilmen Bruschi, Dowell, Maire, McMullen and Seifert NOES-None

ABSENT-None

HARRY C. CLARK

President of the Common Council of the City of San Diego, California. I HEREBY CERTIFY that the above and foregoing Resolution was passed by the Common Council of the said City of San Diego, at the time and by the vote, above stated. ALLEN H. WRIGHT City Clerk of the City of San Diego, California, and Ex-Officio (SEAL) Clerk of the Common Council of said City of San Diego. By CLARK M. FOOTE, JR.,

Deputy.

#### RESOLUTION ORDERING WORK NO. 43269

ARISTA STREET AND SAN DIEGO AVENUE.

RESOLVED, by the Common Council of the City of San Diego, California, that the public interest and convenience of said City require the work hereinafter described to be done, and the time presecribed during which objections to said work and improvement might be made having expired, and no objection thereto having been made, and said Common Council hereby finding that no assessment is necessary therefor:

NOW, THEREFORE, the said Common Council hereby orders the following work to be done in said City, to-wit:

The closing of those portions of ARISTA STREET, and SAN DIEGO AVENUE, and the intersection of said Arista Street with said San Diego Avenue, in the City of San Diego, California, particularly described as follows:

Beginning at the intersection of the southwesterly line of San Diego Avenue with the northwesterly line of Arista Street; thence South  $35^{\circ}$  45' W. along the northwesterly line of Arista Street a distance of 73 feet to an intersection with the northeasterly line of La Jolla Avenue; thence S. 25° 04' 20" E. a distance of 57.27 feet to the point of intersection of the northeasterly line of La Jolla Avenue with the southeasterly line of Arista Street; thence North 35° 45' E. along the southeasterly line of Arista Street a distance of 100.92 feet to an intersection with the southwesterly line of San Diego Avenue; thence S. 54° 15' E. along the southwesterly line of San Diego Avenue; thence S. 54° 15' E. along the southwesterly line of San Diego Avenue; thence N. 56° 01' 10" E. a distance of 39.18 feet to a point; thence N. 35° 55' 30" W. a distance of 94.27 feet to a point; thence N. 62° 20' W. a distance of 158.86 feet to a point; thence along a tangent curve to the left with a radius of 10 feet and an angle of 143° 58', a distance of 25.13 feet to a point on the northwesterly prolongation of the northeasterly line of San Diego Avenue; thence South 26° 18' E. a distance of 53.87 feet to an intersection with the southwesterly line of San Diego Avenue; thence South 26° 18' E. a distance of 55.87 feet to an intersection with the southwesterly prolongation of the northeasterly line of La Jolla Avenue; thence South 26° 18' E. a distance of 53.87 feet to an intersection with the southwesterly line of San Diego Avenue; thence South 26° 18' E. a distance of 55' 15' E. along the southwesterly line of San Diego Avenue; thence South 54° 15' E. along the southwesterly line of San Diego Avenue; thence South 54° 15' E. along the southwesterly line of San Diego Avenue; thence South 54° 15' E. along the southwesterly line of San Diego Avenue; and stance of 55.87 feet to an intersection with the southwesterly line of San Diego Avenue; thence South 54° 15' E. along the southwesterly line of San Diego Avenue; thence South 54° 15

And the said portions of said Streets are hereby closed.

Passed and adopted by the said Common Council of the said City of San Diego, California, this 17th day of October, 1927, by the following vote, to-wit: AYES-Councilmen Bruschi, Dowell, Maire, McMullen and Seifert NOES-None ABSENT-None HARRY C. CLARK President of the Common Council of the City of San Diego, California. I HEREBY CERTIFY that the above and foregoing Resolution was passed by the Common Council of the said City of San Diego, at the time and by the vote, above stated. ALLEN H. WRIGHT City Clerk of the City of San Diego, California, and Ex-Officio (SEAL) Clerk of the Common Council of the City of San Diego. By CLARK M. FOOTE, JR., Deputy. RESOLUTION ORDERING WORK NO. 43270 GRESHAM STREET AND AGATE STREET. RESOLVED, by the Common Council of the City of San Diego, California, that the public interest and convenience of said City require the work hereinafter described to be done, and the time prescribed during which objections to said work and improvement might be made having expired, and no objection thereto having been made, and said Common Council hereby finding that no assessment is necessary the refor: NOW, THEREFORE, the said Common Council hereby orders the following work to be done in said City, to-wit: The closing of GRESHAM STREET, between the south line of Agate Street and a point 205 feet north of the north line of Tourmaline Street; and of AGATE STREET, between the east line of Fanuel Street produced north and the west line of Pueblo Lot 1785, in the City of SanDiego, California; And the said portions of said Streets are hereby closed. Passed and adopted by the said Common Council of the said City of San Diego. California, this 17th day of October, 1927, by the following vote, to-wit: AYES-Councilmen Bruschi, Dowell, Maire, McMullen and Seifert NOES-None ABSENT-None HARRY C. CLARK President of the Common Council of the City of San Diego. California. I HEREBY CERTIFY that the above and foregoing Resolution was passed by the Common Council of the said City of San Diego, at the time and by the vote, above stated. ALLEN H. WRIGHT City Clerk of the City of San Diego, California, and Ex-Officio Clerk of the Common Council of the City of San Diego. (SEAL) By CLARK M. FOOTE, JR. Deputy. RESOLUTION OF INTENTION NO. 43271 MENLO AVENUE. RESOLVED, that it is the intention of the Common Council of the City of San Diego, California. to order the following work to be done and improvement to be made in said City, to-wit: That portions of MENLO AVENUE, in said City, between the north line of El Cajon Avenue and the north line of Granada Tract, be graded, and that cement concrete curbs and cement concrete sidewalks be constructed therein. All of the said work hereinbefore generally described shall be constructed in the manner, at the locations, within the limits, of the materials, and of the dimensions as shown upon and in accordance with the plans, profiles, drawings, typical cross-sections and specifications therefor contained in Document No. 213403, on file in the office of the City Clerk of said City, and copies of which are on file in the Office of the City Engineer of said City. and by this reference thereto all said plans, profiles, drawings, typical cross-sections and specifications are made a part hereof.

The said Common Council hereby determines and declares that serial bonds shall be issued to represent each assessment of twenty-five dollars or more remaining unpaid after the full expiration of thirty days from the date of the warrant, to represent the expenses of said work and improvement. Said serial bonds shall extend over a period of nine years from the second day of January next succeeding the fifteenth day of the next November following their date, and an even annual proportion of the principal sum thereof shall be payable by coupon on the second day of January every year after the fifteenth day of the next November following their date until the whole is paid. Said bonds shall bear interest at the rate of seven per cent. per annum, interest payable semi-annually by coupon, on all sums unpaid until the whole of said principal and interest are paid. Said bonds shall be issued and the principal and interest thereof shall be paid under and in pursuance of the Improvement Act of 1911, and amendments thereto. That the contemplated work and improvement hereinbefore mentioned is in the opinion of said Common Council of more than local and ordinary public benefit, and the expenses of such work and improvement are made chargeable upon the district hereinafter described, and said Common Council does hereby declare said district to be the district benefited by said work and improvement, and to be assessed to pay the costs and expenses thereof. Said district is described as follows, to-wit: All that real property in the said City of San Diego included within the exterior boundary lines of said district, as shown upon that certain plat No. 1116, indicating the exterior boundary lines of such district, which plat, approved by the Common Council, is on file in the Office of the City Engineer of said City; excepting therefrom all public streets, roads, alleys, avenues and highways. Reference is hereby made to said plat for a particular description of such district.

NOTICE IS HEREBY GIVEN, that on Monday, the 14th day of November, 1927, at 10:00 o'clock A.M., in the Council Chamber of the City Hall of said The City of San Diego, any and all persons having any objections to the proposed work or improvement may appear before said Common Council and show cause why said proposed improvement should not be carried out in accordance with this Resolution.

That the Clerk of said City be, and he is hereby directed to cause this Resolution of Intention to be published twice in the Evening Tribune, a daily newspaper published and circulated in said City, and hereby designated for that purpose by the Common Council. That the Street Superintendent of said City shall, after the adoption of this Resolution of Intention, cause to be conspicuously posted along the line of said contemplated work or improvement, at not more than three hundred feet in distance apart, but not less than three in all, notices of the passage of this Resolution of Intention, and when the work to be done is only upon an entire crossing or intersection, or any part thereof, he shall cause notices to be conspicuously posted in front of each quarter block or irregular block liable to be assessed, and when the work is chafgeable upon a district, he shall cause such notices to be conspicuously posted upon all open Streets within such district at not more then three hundred feet in distance apart on each Street so posted; all in the time, form and manner required by law; and thereupon said Superintendent of Streets shall cause to be filed in the Office of the City Clerk of said City, an affidavit snowing the positing of said notices of improvement.

The Common Council does not deem it advisable that the Clerk mail copies of the Notice of Improvement to owners or reputed owners, and he is not required to mail the same. All of the herein proposed work shall be done in pursuance of an Act of the Legisla

ture of the State of California, designated as the "Improvement Act of 1911," approved April 7, 1911, and amendments thereto.

Passed and adopted by the said Common Council of the said City of San Diego, California, this 17th day of October, 1927, by the following vote, to-wit: AYES-Councilmen Bruschi, Dowell, Maire, McMullen and Seifert NOES-None

ABSENT-None

HARRY C. CLARK

President of the Common Council of the City of San Diego, California. I HEREBY CERTIFY that the above and foregoing Resolution of Intention was passed by the Common Council of the said City of San Diego, at the time and by the vote above stated. ALLEN H. WRIGHT

(SEAL)

City Clerk of the City of San Diego, California, and Ex-Officio Clerk of the Common Council of the City of San Diego. By CLARK M. FOOTE, JR.,

Deputy.

#### RESOLUTION OF INTENTION NO. 43272 POLK AVENUE.

RESOLVED, that it is the intention of the Common Council of the City of San Diego, California, to order the following work to be done and improvement to be made in said City, to-wit:

That portions of POLK AVENUE, in said City, between the east line of Iowa Street and the west line of 32nd Street, be paved with a Portland cement concrete pavement with coloring coat of oil, and that cement concrete sidewalks be constructed therein.

All of the said work hereinbefore generally described shall be constructed in the manner, at the locations, within the limits, of the materials, and of the dimensions as shown upon and in accordance with the plans, profiles, drawings, typical cross-sections and specifications therefor contained in Document No. 212193, on file in the Office of the City Clerk of said City, and copies of which are on file in the Office of the City Engineer of said City, and by this reference thereto all said plans, profiles, drawings, typical crosssections and specifications are made a part hereof.

The said Common Council hereby determines and declares that serial bonds shall be issued to represent each assessment of twenty-five dollars or more remaining unpaid after the full expiration of thirty days from the date of the warrant, to represent the expenses of said work and improvement. Said serial bonds shall extend over a period of nine years from the second day of January next succeeding the fifteenth day of the next November following their date, and an even annual proportion of the principal sum thereof shall be payable by coupon on the second day of January every year after the fifteenth day of the next November following their date until the whole is paid. Said bonds shall bear interest at the rate of seven per cent. per annum, interest payable semi-annually by coupon, on all sums unpaid until the whole of said principal and interest are paid. Said bonds shall be issued and the principal and interest thereof shall be paid under and in pursuante of the Improvement Act of 1911, and amendments thereto.

That the contemplated work and improvement hereinbefore mentionedis in the opinion of said Common Council of more than local and ordinary public benefit, and the expenses of such work and improvement are made chargeable upon the district hereinafter described, and said Common Council does hereby declare said district to be the district benefited by said work and improvement, and to be assessed to pay the costs and expenses thereof. Said district is described as follows, to-wit: All that real property in the said City of San Diego included within the exterior boundary lines of said district, as shown upon that certain plat No. 1113, indicating the exterior boundary lines of such district, which plat, approved by

the Common Council, is on file in the Office of the City Engineer of said City; excepting therefrom all public streets, roads, alleys, avenues and highways. Reference is hereby made to said plat for a particular description of such district.

NOTICE IS HEREBY GIVEN, that on Monday, the 14th day of November, 1927, at 10:00 o'clock A.M. in the Council Chamber of the City Hall of said The City of San Diego, any and all persons having any objections to the proposed work or improvement may appear before said Common Council and show cause why said proposed improvement should not be carried out in accordance with this Resolution.

That the Clerk of said City be, and he is hereby directed to cause this Resolution of Intention to be published twice in the Evening Tribune, a daily newspaper published and circulated in said City, and hereby designated for that purpose by the Common Council.

That the Street Superintendent of said City shall, after the adoption of this Resolution of Intention, cause to be conspicuously posted along the line of said contemplated work or improvement, at not more than three hundred feet in distance apart, but not less than three in all, notices of the passage of this Resolution of Intention, and when the work to be done is only upon an entire crossing or intersection, or any part thereof, he shall cause such notices to be conspicuously posted in front of each quarter block or irregular block liable to be assessed, and when the work is chargeable upon a district, he shall cause notices to be conspicuously posted upon all open Streets within such district at not more than three hundred feet in distance apart on each Street so posted; all in the time, form and manner required by law; and thereupon said Superintendent of Streets shall cause to be filed in the Office of the City Clerk of said City, an affidavit showing the posting of said notices of improvement.

The Common Council does not deem it advisable that the Clerk mail copies of the Notice of Improvement to owners or reputed owners, and he is not required to mail the same.

All of the herein proposed work shall be done in pursuance of an Act of the Legislature of the State of California, designated as the "Improvement Act of 1911," approved April 7, 1911, and amendments the reto.

Passed and adopted by the said Common Council of the said City of San Diego, California, this 17th day of October, 1927, by the following vote, to-wit: AYES-Councilmen Bruschi, Dowell, Maire, McMullen and Seifert NOES-None ABSENT-None

HARRY C. CLARK President of the Common Council of the City of San Diego, California. I HEREBY CERTIFY that the above and foregoing Resolution of Intention was passed by the Common Council of the said City of San Diego, at the time and by the vote above stated. ALLEN H. WRIGHT

City Clerk of the City of San Diego, California, and Ex-Officio Clerk of the Common Council of the City of San Diego. By CLARK M. FOOTE, JR.,

Deputy.

9

RESOLUTION OF INTENTION NO. 43273 40TH STREET.

RESOLVED, that it is the intention of the Common Council of the City of San Diego, California, to order the following work to be done and improvement to be made in said City, to-wit:

That portions of 40TH STREET, in said City, between the south dine of Monroe Avenue and the south line of Meade Avenue, be graded, and paved with a two-inch asphalt concrete wearing surface laid upon a four-inch asphalt concrete base, and that cement concrete curbs and cement concrete sidewalks be constructed therein.

All of the said work hereinbefore generally described shall be constructed in the manner, at the locations, within the limits, of the materials, and of the dimensions as shown upon and in accordance with the plans, profiles, drawings, typical cross-sections and specifications therefor contained in Document No. 212191, on file in the Office of the City Ulerk of said City, and copies of which are on file in the Office of the City Engineer of said City, and by this reference thereto all said plans, profiles, drawings, typical cross-sections and specifications are made a part hereof.

The said Common Council hereby determines and declares that serial bonds shall be issued to represent each assessment of twenty-five dollars or more remaining unpaid after the full expiration of thirty days from the date of the warrant, to represent the expenses of said work and improvement. Said serial bonds shall extend over a period of nine years from the second day of January next succeeding the fifteenth day of the next November following their date, and an even annual proportion of the principal sum thereof shall be payable by coupon on the second day of January every year after the fifteenth day of the next November following their date until the whole is paid. Said bonds shall bear interest at the rate of seven per cent. per annum, interest payable semi-annually by coupon, on all sums unpaid until the whole of said principal and interest are paid. Said bonds shall be issued and the principal and interest are paid. Said bonds shall be issued and the principal and interest thereof shall be paid under and in pursuance of the Improvement Act of 1911, and mendments thereto.

That the contemplated work and improvement hereinbefore mentioned is in the opinion of said Common Council of more than local and ordinary public benefit, and the expenses of such work and improvement are made chargeable upon the district hereinafter described, and said Common Council does hereby declare said district to be the district benefited by said work and improvement, and to be assessed to pay the costs and expenses thereof. Said district is described as follows, to-wit: All that real property in the said City of San Jiego included within the exterior boundary lines of said district, as shown upon that certain plat No. 1135, indicating the exterior boundary lines of such district, which plat, approved by the Common Council, is on file in the Office of the City Engineer of said City; excepting therefrom all public streets, roads, alleys, avenues and highways. Reference is hereby made to said plat for a particulardescription of such district.

NOTICE IS HEREBY GIVEN, that on Monday, the 14th day of November, 1927, at 10:00 o'clock A.M. in the Council Chamber of the City Hall of said The City of San Diego, any and all persons having any objections to the proposed work or improvement may appear before said Common Council and show cause why said proposed improvement should not be carried out in accordance with this Resolution.

That the Clerk of said City be, and he is hereby directed to cause this Resolution of Intention to be published twice in the Evening Tribune, a daily newspaper published and circulated in said City, and hereby designated for that purpose by the Common Council.

That the Street Superintendent of said City shall, after the adoption of this resolution of Intention, cause to be conspicuously posted along the line of said contemplated work or improvement, at not more than three hundred feet in distance apart, but not less than three in all, notices of the passage of this Resolution of Intention, and when the work to be done is only upon an entire crossing or intersection, or any part thereof, he shall cause such notices to be conspicuously posted in front of each quarter block or irregular block hiable to be assessed, and when the work is chargeable upon a district, he shall cause such notices to be conspicuously posted upon all open Streets within such district at not more than three hundred feet in distance apart on each Street so posted; all in the time, form and manner required by law; and thereupon said Superintendent of Streets shall cause to be filed in the Office of the City Clerk of said City, an affidavit showing the posting of said notices of improvement.

(SEAL)

The Common Council does not deem it advisable that the Clerk mail copies of the Notice of Improvement to owners or reputed owners, and he is not required to mail the same.

All of the herein proposed work shall be done in pursuance of an Act of the Legislature of the State of California, designated as the "Improvement Act of 1911," approved April 7, 1911, and amendments thereto.

Passed and adopted by the said Common Council of the said City of San Diego, California, this 17th day of October, 1927, by the following vote, to-wit: AYES-Councilmen Bruschi, Dowell, Maire, McMullen and Seifert NOES-None ABSENT-None

HARRY C. CLARK

President of the Common Council of the City of San Diego, California. I HEREBY CERTIFY that the above and foregoing Resolution of Intention was passed by the Common Council of the said City of San Diego, at the time and by the vote above stated. ALLEN H. WRIGHT City Clerk of the City of San Diego, California, and Ex-Officio (SEAL) Clerk of the Common Council of the City of San Diego.

By CLARK M. FOOTE, JR.,

Deputy.

RESOLUTIONUOF INTENTION NO. 43274

48TH STREET, TROJAN AVENUE, EUCLID AVENUE, ALLEY IN BLOCK 31, FAIRMOUNT ADDITION TO CITY HEIGHTS, AND PUBLIC RIGHTS-OF-WAY.

RESOLVED, that it is the intention of The Common Council of the City of San Diego, California, to order the following work to be done and improvement to be made in said City, to-wit:

That portions of 48th Street, in-said-City, between the north line of University Avenue and the north line of Belmont, be graded, and paved with a Portland cement concrete pavement, and that cement concrete curbs, cement concrete sidewalks, cement concrete curb inlets and appurtenances, cement concrete storm drain, connections, fittings and appurtenances, cement concrete culverts, connections, fittings and appurtenances, cement concrete storm drain cleanout, and appurtenances, cast iron water main, connections, fittings and appurtenances, cast iron gate valves, valve boxes and covers, cast iron fire hydrants, connections, fittings and appurtenances, and copper water service connections and appurtenances be constructed therein;

That portions of TROJAN AVENUE, in said City, between the west line of 48th Street and the east line of Euclid Avenue, be graded, and paved with a Portland cement concrete pavement, and that cement concrete curbs, cement concrete sidewalks, cement concrete storm drain, connections, fittings and appurtenances, and cement concrete storm drain cleanout and appurtenances be constructed therein;

That a cement concrete storm drain, connections, fittings and appurtenances, cement concrete storm drain cleanout and appurtenances, cement concrete culvert, connections, fittings and appurtenances, and cement concrete curb inlets and appurtenances be constructed in portions of EUCLID AVENUE, in said City, between a line drawn parallel to and distant 20 feet northerly from the westerly production of the northerly line of Trojan Avenue, and a line drawn parallel to and distant 20 feet southerly from the westerly production of the southerly line of Trojan Avenue;

That a cement concrete culvert, connections, fittings and appurtenances, and cement concrete catch-basin, connections, fittings and appurtenances be constructed in portions of the ALLEY IN BLOCK 31, FAIRMOUNT ADDITION TO CITY HEIGHTS, in said City, between the south line of Orange Avenue and the north line of Polk Avenue;

That a cement concrete culvert, connections, fittings and appurtenances be constructed in, over and across a public right-of-way over portions of Lot 12, Block 22, Fairmount Addition to City Heights, in said City;

That a cement concrete culvert, connections, fittings and appurtenances be constructed in, over and across a PUBLIC RIGHT-OF-WAY over portions of Lot 15, Block 31, Fairmount Addition to City Heights, in said City;

That cement concrete culvert, connections, fittings and appurtenances be constructed in, over and across a PUBLIC RIGHT-OF-WAY over portions of Lot 46, Block 33, Fairmount Addition to City Heights, in said City;

That a cement concrete culvert, connections, fittings and appurtenances be constructed in, over and across a PUBLIC RIGHT-OF-WAY over portions of Lot 6, Block 34, Fairmount Addition to City Heights, in said City.

All of the said work hereinbefore generally described shall be constructed in the manner, at the locations, within the limits, of the materials, and of the dimensions as shown upon and in accordance with the plans, profiles, drawings, typical cross-sections and specifications therefor contained in Document No. 212192, on file in the Office of the City Clerk of said City, and copies of which are on file in the Office of the City Engineer of said City; and by this reference thereto all said plans, profiles, drawings, typical cross-sections and specifications are made a part hereof.

The said Common Council hereby determines and declares that serial bonds shall be issued to represent each assessment of twanty-five dollars or more remaining unpaid after the full expiration of thirty days from the date of the warrant, to represent the expenses of said work and improvement. Said serial bonds shall extend over a period of nine years from the second day of January next succeeding the fifteenth day of the next November following their date, and an even annual proportion of the principal sum thereof shall be payable by coupon on the second day of January every year after the fifteenth day of the next November following their date until the whole is paid. Said bonds shall bear interest at the rate of seven per cent. per annum, interest payable semi-annually by coupon, on all sumsunpaid until the whole of said principal and interest are paid. Said bonds shall be issued and the principal and interest thereof shall be paid under and in pursuance of the Improvement Act of 1911, and amendments thereto.

That the contemplated work and improvement hereinbefore mentioned is in the opinion of said Common Councilof more than local and ordinary public benefit, and the expenses of such work and improvement are made chargeable upon the district hereinafter described, and said Common Council does hereby declare said district to be the district benefited by said work and improvement, and to be assessed to pay the costs and expenses thereof. Said district is described as follows, to-wit: All that real property in the said City of San Diego included within the exterior boundary lines of said district, as shown upon that certain plat No. 1126, indicating the exterior boundary lines of such district, which plat, approved by the Common Council, is on file in the Office of the City Engineer of said City; excepting therefrom all public streets, roads, alleys, avenues and highways. Reference is hereby made to said plat for a particular description of such district.

NOTICE IS HEREBY GIVEN, that on Monday, the 14th day of November, 1927, at 10:00 o'clock A.M., in the Council Chamber of the City Hall of said the City of San Diego, any and all persons having any objections to the proposed work or improvement may appear before said Common Council and show cause why said proposed improvement should not be carried out in accordance with this Resolution.

That the Clerk of said City be, and he is hereby directed to cause this Resolution of Intention to be published twice in the Evening Tribune, a daily newspaper published and circulated in said City, and hereby designated for that purpose by the Common Council. That the Street Superintendent of said City shall, after the adoption of this

That the Street Superintendent of said City shall, after the adoption of this Resolution of Intention, cause to be conspicuously posted along the line of said contemplated work or improvement, at not more than three hundred feet in distance apart, but not less than three in all, notices of the passage of this Resolution of Intention, and when the work to be done is only upon an entire crossing or intersection, or any part thereof, he shall cause such notices to be conspicuously posted in front of each quarter block or irregular block liable to be assessed, and when the work is chargeable upon a district, he shall cause such notices to be conspicuously posted upon all open streets within such district at not more than three hundred feet in distanct apart on each Street so posted; all in the time, form and manner required by law; and the reupon said Superintendent of Streets shall cause to be filed in the Office of the City Clerk of said City, an affidavit showing the posting of said notices of improvement.

The Common Council does not deem it advisable that the Clerk mail copies of the Notice of Improvement to owners or reputed owners, and he is not required to mail the same. All of the herein proposed work shall be done in pursuance of an Act of the Legislature of the State of California, designated as the "Improvement Act of 1911," approved April 7, 1911, and amendments thereto. Passed and adopted by the said Common Council of the said City of San Diego, California, this 17th dayof October, 1927, by the following vote, to-wit: AYES-Councilmen Bruschi, Dowell, Maire, McMullen and Seifert NOES-None

ABSENT-None

HARRY C. CLARK

Deputy.

٤.

President of the Common Council of the City of San Diego, California. I HEREBY CERTIFY that the above and foregoing Resolution of Intention was passed by the Common Council of the said City of San Diego, at the time and by the vote above stated. ALLEN H. WRIGHT

(SEAL)

City Clerk of the City of San Diego, California, and Ex-Officio Clerk of the Common Council of the City of San Diego. By CLARK M. FOOTE, JR.,

RESOLUTION OF INTENTION NO. 43275 WINONA AVENUE, 50TH STREET ALTADENA AVENUE, AND MONROE AVENUE.

RESOLVED, that it is the intention of the Common Council of the City of San Diego, California, to order the following work tonbe done and improvement to be made in said wity, to-wit:

That portions of WINONA AVENUE, in said City, between the south line of Collier Avenue and the north line of El Cajon Avenue, be graded, and paved with a two-inch asphalt concrete wearing surface laid upon a four-inch asphalt concrete base, and that cement concrete curbs, cement concrete sidewalks, cast iron water main, connections, fittings and appurtenances, cast iron gate valves, valve boxes and covers, cast iron fire hydrants, connections, fittings and appurtenances, and copper water service connections and appurtenances be constructed therein;

That portions of 50TH STREET, in said City, between the south line of Collier Avenue and the north line of El Cajon Avenue, be graded, and paved with a two-inch asphalt concrete wearing surface laid upon a four-inch asphalt concrete base, and that cement concrete curbs, cement concrete sidewalks, cast iron water main, connections, fittings and appurtenances, cast iron gate valves, valve boxes and covers, cast iron fire hydrants, connections, fittings and appurtenances, and copper water service connections and appurtenances be constructed therein;

That portions of ALTADENA AVENUE, in said City, between the south line of Adams Avenue and the north line of El Cajon Avenue, be graded, and paved with a two-inch asphalt concrete wearing surface laid upon a four-inch asphalt concrete base, and that cement concrete curbs, cement concrete sidewalks, cast iron water main, connections, fittings and appurtenances, cast iron gate valves, walve boxes and covers, cast iron fire hydrants, connections, fittings and appurtenances, and copper water service connections and appurtenances be constructed therein;

That portions of MONROE AVENUE, in said City, between the west line of Altadena Avenue and a line drawn parallel to and distant 139.1 feet west from the west line of Winona Avenue, be graded, and paved with a two-inch asphalt concrete wearing surface laid upon a four-inch asphalt concrete base, and that cement concrete curbs, cement concrete sidewalks and cast iron water main, connections, fittings and appurtenances be constructed therein.

All of the said work hereinbefore generally described shall be constructed in the manner, at the locations, within the limits, of the materials, and of the dimensions as shown upon and in accordance with the plans, profiles, drawings, typical cross-sections and specifications therefor contained in Document No. 212190, on file in the Office of the City Clerk of said City, and copies of which are on file in the Office of the City Engineer of said City, and by this reference thereto all said plans, profiles, drawings, typical cross-sections and specifications are made a part hereof.

The said Common Council hereby determines and declares that serial bonds shall be issued to represent each assessment of twenty-five dollars or more remaining unpaid after the full expiration of thirty days from the date of the warrant, to represent the expenses of said work and improvement. Said serial bonds shall extend over a period of nine years from the second day of January next succeeding the fifteenth day of the next November following their date, and an even annual proportion of the principal sum thereof shall be payable by coupon on the second day of January every year after the fifteenth day of the next November following their date until the whole is paid. Said bonds shall bear interest at the rate of seven per cent. per annum, interest payable semi-annually by coupon, on all sums unpaid until the whole of said principal and interest are paid. Said bonds shall be issued and the princi-

pal and interest thereof shall be paid under and in pursuance of the Improvement act of 1911, and amendments thereto.

That the contemplated work and improvement hereinbefore mentioned is in the opinion of said Common Council of more than local and ordinary public benefit, and the expenses of such work and improvement are made chargeable upon the district hereinafter described, and said Common Council does hereby declare said district to be the district benefited by said work and improvement, and to be assessed to pay the costs and expenses thereof. Said district is described as follows, to-wit: All that real property in the said City of San Diego included within the exterior boundary lines of said district, as shown upon that certain plat No. 1117, indicating the exterior boundary lines of such district, which plat, approved by the Common Council, is on file in the Office of the City Engineer of said City; excepting therefrom all public streets, roads, alleys, avenues and highways. Reference is hereby made to said plat for a particular description of such district.

NOTICE IS HEREBY GIVEN, that on Monday, the 14th day of November, 1927, at 10:00 o'clock A.M., in the Council Chamber of the City Hall of said the City of San Diego, any and all persons having any objections to the proposed work or improvement may appear before said Common Council and show cause why said proposed improvement should not be carried out in accordance with this Resolution.

That the Clerk of said City be, and he is hereby directed to cause this Resolution of Intention to be published twice in the Evening Tribune, a daily newspaper published and circulated in said City, and hereby designated for that purpose by the Common Council.

That the Street Superintendent of said City shall, after the adoption of this Resolution of Intention, cause to be conspicuously posted along the line of said contemplated work or improvement, at not more than three hundred feet in distance apart, but not less than three in all, notices of the passage of this Resolution of Intention, and when the work to be done is only upon an entire crossing or intersection, or any part thereof, he shall cause such notices to be conspicuously posted in front of each quarter block or irregular block liable to be assessed, and when the work is chargeable upon a district, he shall cause such notices to be conspicuously posted upon all open Streets within such district at not more than three hundred feet in distance apart on each Street so posted; all in the time, form and manner  $re_{\pi}^{\parallel}$ quired by law; and thereupon said Superintendent of Streets shall cause to be filed in the Office of the City Clerk of said City, an affidavit showing the posting of said notices of i improvement. The Common Council does not deem it advisable that the Clerk mail copies of the Notice of improvement to owners or reputed owners, and he is not required to mail the same. All of the herein proposed work shall be done in pursuance of an Act of the Legislature of the State of California, designated as the "Improvement Act of 1911," approved April 7, 1911, and amendments thereto. Passed and adopted by the said Common Council of the said City of San Diego, California, this 17th day of October, 1927, by the following vote, to-wit: AYES-Councilmen Bruschi, Dowell, Maire, McMullen and Seifert NOES-None ABSENT-None HARRY C. CLARK President of the Common Council of the City of San Diego, California. I HEREBY CERTIFY that the above and foregoing Resolution of Intention was passed by the common Council of the said City of San Diego, at the time and by the vote above stated. ALLEN H. WRIGHT City Clerk of the City of San Diego, California, and Ex-Officio Clerk of the Common Council of the City of San Diego. (SEAL) By CLARK M. FOOTE, JR., Deputy. RESOLUTION OF INTENTION. NO. 43276 IN THE MATTER OF THE ACQUISITION AND IMPROVEMENT DISTRICT No. 2, OF THE CITY OF SAN DIEGO, COUNTY OF SAN DIEGO CALIFORNIA. BEFORE THE COMMON COUNCIL OF THE CITY OF SAN DIEGO. THE Common Council of the City of San Diego, County of San Diego, California, hereby resolves as follows: 1. That the public interest, convenience and necessity require, and it is the intertion of this Common Council, proceeding under the provisions of the "Acquisition and Improvement Act of 1925," as amended, to order the following work to be done and improvement to be made in the following named Streets and on the public easements adjacent thereto, in the vity of san Diego, to-wit: Evergreen Street, Locust Street, Rosecrans Street, Shadowlawn Street, Yeola Court, Ranleigh Court and Lytton Street. Also, the following work to be done and improvement to be made in the public easements over, under, along and across Lots One (1) and Nine (9) in Block One (1); Lot Fourteen (14) in Block Four (4); and Lot Two (2) in Block Six (6), as shown on the Official Map of Bayside Country Club Estates Unit No. 1, according to the Official Map thereof No. 2009, filed for record in the Office of the County Recorder of San Diego County, California, March 31, 1927; and a certain public easement along the South-easterly six feet of Lot Six (6) in Block Six (6) of Bayside Country Club Estates Unit No. D, according to the Official Map thereof No. 2009, filed for record in the Office of the County Recorder, March 31, 1927, which easement has been duly deeded to the City of San Diego and by them accepted. DESCRIPTION OF WORK That EVERGREEN STREET, between the Northerly line of Lytton Street, running thence Northeasterly along said Evergreen Street a distance of 839.14 feet, measured along the center line of said street. (which point is also 80 feet Southwesterly from the intersection of the center lines of Rosecrans Street and Evergreen Street), be improved by the construction there in and thereon of certain grading; certain paving, consisting of an asphaltic concrete base, with Warrenite-Bitulithic wearing surface; certain 6-inch cast-iron water pipe with gate valves, valve boxes and covers, tees and plugs, and one 6-inch lateral with valve to fire plug, with

two-way fire plug, ells, fittings and appurtenances and appurtenant work; certain 4-inch cast iron water pipe, with gate valves, valve boxes and covers, with 1-inch copper water service lateral with valves and connections; certain posts, wires, pipes, conduits, lamps and appurtenances for lighting publix ways; the construction of certain Portland cement concrete curbs and gutters; the construction of certain Portland cement concrete sidewalks.

That LOCUST STREET, between the Northerly line of Lytton Street and the Southerly line of Rosecrans Street, be improved by the construction therein and thereon of certain grading; certain paving, consisting of an asphaltic concrete base with Warrenite-Bitulithic wearing surface; certain 4 inch cast-iron water pipe with gate valves, valve boxes and covers, and 1 inch copper water service connections, and appurtenances and appurtenant work; certain posts, wires, pipes, conduits, lamps and appurtenances for lighting public ways; the constructtion of certain Portland cement concrete curbs and gutters; the construction of certain Portland cement concrete sidewalks; the construction of certain 6 inch Portland cement concrete sewer mains, together with the necessary manholes, with certain 6 inch Portland cement concrete sewer service connections, with appurtenances and appurtenant work. That ROSECRANS STREET, between the Northerly line of Lytton Street and a point 80 feet Southwesterly of the intersection of the center line of Rosecrans Street and Evergreen Street and that portion of Rosecrans Street lying between the Southerly line of Block 3 and the Northeasterly line of Block 2, as shown on the Official Map of Bayside Country Club Estates Unit No. 1, according to the Official Map thereof No. 2009, filed for record in the Office of the County Recorder of San Diego County, California, March 31, 1927, be improved by the construction therein and thereon of certain grading; certain paving, consisting of an asphaltic concrete base with Warrenite-Bitulithic wearing surface; certain 6 inch cast-iron water pipe with gate valves, valve boxes and covers, tees and plug, and two 6 inch laterals with valves to fire plugs, with fire plugs, ells fittings, and appurtenances and appurtenant work; certain 4 inch cast-iron water pipe with gate valves, valve boxes and covers, tees, and 1 inch copper water service laterals with valves and connections; certain posts, wires, pipes conduits, lamps and appurtenances for lighting public ways; the construction of certain Port-land cement concrete curbs and gutters; the construction of certain Portland cement concrete sidewalks; the construction of certain 6 inch Portland cement concrete sewer mains, together with the necessary manholes and dead-ends, with certain 6 inch and 4 inch Portland cement con crete sewer service connections, with appurtenances and appurtenant work. That SHADOWLAWN STREET, between the Easterly line of Evergreen Street and the Wester ly line of Locust Street, be improved by the construction therein and thereon of certain grad ing; certain paving, consisting of an asphaltic concrete base, with Warrenite-Bitulithic wear ing surface; certain 4 inch cast-iron water pipe with gate valves, valve boxes and covers, with 1 inch copper water service lateral with valves and connections; and certain posts, wires, pipes, conduits, lamps and appurtenances for lighting public ways; the construction of certain Portland cement concrete curbs and gutters; the construction of certain Portland cement con-

crete sidewalks; the construction of certain 6 inch Portland cement concrete sewer mains, together with the necessary manholes and dead-ends, with certain-6 inch Portland cement concrete sewer service connections, with appurtenances and appurtenant work.

That YEOLA COURT, from the Easterly line of Rosecrans Street to its termination, being a distance of approximately 142 feet, measured along its center line, be improved by the construction therein and thereon of certain grading; certain paving, consisting of an asphaltic concrete base, with Warrenite-Bitulithic wearing surface; certain 4 inch cast-iron water pipe with gate valves, valve boxes ad covers and plug, with 1 inch copper water service lateral with valves and connections; certain posts, wires, pipes, conduits, lamps and appurtenances for lighting public ways; the construction of certain Portland cement concrete curbs and gutters; the construction of certain 6 inch Portland cement concrete sewer mains, together with the necessary manholes, with certain 6 inch Portland cement concrete sewer service connections, with appurtenances and appurtenant work; certain catch-basin with appurtenances and appurtenant work, and curb inlet with appurtenances and appurtenant work, in connection work.

That RANLEIGH COURT, from the Easterly line of Rosecrans Street to its termination, being a distance of approximately 310 feet, measured along its center line, be improved by the construction therein and thereon of certain grading; certain paving, consisting of an asphaltic concrete base, with Warrenite-Bitulithic wearing surface; certain 4 inch cast-iron water pipe with gate valves, valve boxes and covers, bends, and plugs, with 1 inch copper water service lateral with valves and connections; certain posts, wires, pipes, conduits, lamps and appurtenances for lighting public ways; the construction of certain Portland cement concrete curbs and gutters; the construction of certain 6 inch Portland cement concrete sewer mains, together with the necessary manholes and dead-ends, with certain 4 inch and 6 inch Portland cement concrete sewer service connections, with appurtenances and appurtenant work.

That portions of LYTTON STREET, between the center line of Evergreen Street and the Easterly line of Lot 6 in Block 6 of Bayside Country Club Estates Unit No. 1, as said line is produced Southerly, be improved by the construction therein and thereon of certain grading; certain paving, consisting of an asphaltic concrete base, with Warrenite-Bitulithic wearing surface; certain 6 inch cast-iron water pipe with gate valves, valve boxes and covers, tees, with 1 inch copper water service lateral, with valves and connections; the construction and reconstruction of certain Portland cement concrete sidewalks; the construction and reconstruction of certain paving, consisting of an asphaltic concrete base, with Warrenite-Bitulithic wearing surface; certain 6 inch Portland cement concrete sidewalks; the construction and reconstruction of certain paving, consisting of an asphaltic concrete base, with Warrenite-Bitulithic wearing surface; certain 6 inch Portland cement concrete sewer mains, together with the necessary manholes, with certain 4 inch Portland cement concrete sewer service connections, with appurtenances and appurtenant work.

That LYTTON STREET, between the center line of Evergreen Street of the Easterly line of Lot 6 in Block 6 of Bayside Country Club Estates Unit No. 1, as said line is produced Southerly, be improved by the construction therein and thereon of certain posts, wires, pipes, conduits, lamps and appurtenances for lighting public ways.

That the public easement for sanitary sewer purposes over, under, along and across Lots 1 and 9, in Block 1, Bayside Country Club Estates Unit No. 1, according to Map thereof No. 2009, filed for record in the Office of the County Recorder of San Diego County, California, March 31, 1927, be improved by the construction therein and thereon of a certain 6 inch Portland cement concrete main sewer pipe, together with dead-end, and appurtenances and appurtenant work;

That the public easement for samitary sewer purposes, over, under, along and across Lot 2, in Block 6, Bayside Country Club Estates Unit No. 1, according to map thereof No. 2009, filed for record in the Office of the County Recorder of San Diego County, California, March 31, 1927, be improved by the construction therein and thereon of a certain 6 inch Portland cement concrete main sewer pipe, with manholes and appurtenances and appurtenant work;

That the public easement for sanitary sewer purposes over, under, along and across Lot 6, in Block 6, Bayside Country Club Estates Unit No. 1, as deeded to the City of San Diego, be improved by the construction therein and thereon of a certain 6 inch Portland cement concrete main sewer pipe, with manholes, appurtenances and appurtenant work;

That the public easement over, under, along and across Lot 14, in Block 4, Bayside Country Club Estates Unit No. 1, according to Map thereof No. 2009, filed for record in the Office of the County Recorder of San Diego County, California, March 31, 1927, be improved by the construction of a 12 inch corrugated iron pipe drain, for drainage purposes.

All of said work shall be done to the extend and in the manner set forth in the plans, profiles, detail drawings and specifications therefor prepared by R. A. Floyd, a competent person, and approved by the Common Council of the City of San Diego, California, October 17th, 1927, and now on file in the Office of the Clerk of said City of San Diego, and Ex-Officio Clerk of this Common Council, entitled: "Specifications for Acquisition and Improvement District No. 2 of the City of San Diego, California."

#### SPECIFICATIONS.

All of said work is to be done of the widths, lengths, thicknesses, at the locations, at the elevations, and of the quantities, sizes and materials shown on and according to the plans, profiles, detail drawings and specifications therefor filed with the Clerk of this Common Council on October 17th, 1927, entitled: "Specifications for Construction of Improvements in Acquisition and Improvement District No. 2 of the City of San Diego, California," except as the boundaries of the district and grades therein specified may be changed at the hearing of the matter hereinafter mentioned, which said specifications are by this reference thereto made a part hereof, and to which all persons are referred for the estimated cost of the improvement (including all incidental expenses and cost of the proceedings) and a full and detailed description and location of said proposed improvements and of the grades to which said improvements are to be constructed, and the notice of all persons affected is directed to the grades for the proposed improvements and to the provisions of said Acquisition and Improvement Act of 1925", as amended, relating to grades. Particular notice is directed to the fact that substantial changes in the relation of the elevation of abutting property to that of said public ways, as they will exist after being improved, will result from the construction of the above mentioned improvements to the proposed grades.

Reference is hereby made to the Warrenite License Agreement of the Warran Brothers Company of Boston, Massachusetts, dated July 10th, 1923, and on file in the Office of the City Clerk of the City of San Diego under Document No. 152433.

BONDS

 $\pm 1$ 

That to defray the expenses of the things herein proposed to be done, bonds will be issued in accordance with the provisions of the said "Acquisition and Improvement Act of 1925", as amended, to the total amount of the same, said bonds to bear interest at the rate of seven per cent per annum, payable semi-annually, the first interest payment to be made on the second day of January or the second day of July (whichever month first succeeds the date of the bonds) next succeeding one year after the date of such bonds; the aggregate principal of all bonds issued under the proceedings to be paid and discharged within fifteen years after the date of issuance, approximately one-eleventh (1/11) of said aggregate principal to be paid annually, all in gold coin, and the first payment on the aggregate principal of all bonds issued shall be made five years after the issuance thereof. There shall be eleven installments of payment on said principal. ASSESSMENT DISTRICT 5 3

A special fund for the payment of said bonds will be constituted by the levy of special assessment taxes upon the lands within the Assessment District, in accordance with the provisions of said Act, according to the assessed value of said lands, exclusive of the improvements thereon, except as otherwise provided in the Act hereinbefore mentioned. Said District shall be known as "Acquisition and Improvement District No. 2 of the City of San Diego, California," and shall (unless changed at the hearing hereinafter mentioned) be composed of the lands to be benefitted by said proposed improvement, said lands being all the lands in the City of San Diego, County of San Diego, State of California, lying within the exterior boundaries as follows, to-wit:

Beginning at the Northeast corner of Lot 1, in Block 4 of Bayside Country Club Estates, Unit No. 1, according to Map thereof No. 2009, filed for record in the Office of the county Recorder of San Diego County, California, March 31, 1927; thence in a general southerly direction along the Easterly boundary of said Block 4, to the most Easterly corner of Lot 1, in Block 6 of said Bayside Country Club Estates Unit No. 1; thence Southwesterly along the Southwesterly lines of Lots 1, 2 and 6, in said Block 6, and the Southwesterly prolongation of the Southeasterly line of said Lot 6, to the Southwesterly line of Lytton Street; thence Northwesterly along the said Southwesterly line of Lytton Street to intersection with the southwesterly extension of the center line of Evergreen Street as shown on Map of Country Club Terrace, being Map No. 1677, filed in the Office of the County Recorder of said San Diego County; thence North 35° 43' East along said Southwesterly extension of said Evergreen Street 86.68 feet; thence North 46° 53' East 228.91 feet; thence North 17° 33' 04" East 72.649 feet to the point of intersection of the Southeasterly line of Shadowlawn Street, formerly Evergreen Street, as shown on said Map of Country Club Terrace with the Northwesterly line of Evergreen Street as shown on said Map of Bayside Country Ulub Estates Unit No. 1; thence Northerly along the said Southeasterly line of Shadowlawn Street to a point in the Southwesterly line of Pueblo Lot 222, of the Pueblo Lands of San Diego, according to Map made by James Pascoe in May, 1870, distant the reon South 53° 54' East 92.65 feet from the most Westerly corner of said Pueblo Lot 222 as said most Westerly corner is shown on said Map No. 2009; thence North 36° Ol' 30" East parallel with the Northwesterly line of said Evergreen Street as shown on said Map No. 2009, a distance of 351.26 feet; thence South 53° 58' 30" East 179.26 feet to a point in the Southeasterly line of Rosecrans Street as shown on said Map No. 2009; thence South 63° 07' 18" East 90 feet; thence South 14° 32' 59" West 159.92 feet to the point of beginning. Excepting the refrom all public streets, alleys and highways, and excepting also any lands belonging to the United States Government or to the State of California.

Reference is hereby made to the Assessment District Map approved by this Common Council and included in the said specifications on file in the Office of the Clerk of this Common Council, which Map indicates by a boundary line the extent of the territory to be included in the proposed Assessment District, and said Map shall govern for all details as to the extent of said Assessment District.

That verying benefits will not be derived by the different parcels of land lying within the hereinbefore mentioned and described Assessment District, and said Assessment District should not be divided into zones; that the levy of special assessment taxes upon the lands within the Assessment District shall be made, in accordance with the provisions. of said Act, according to the assessed value of said lands, exclusive of improvements thereon except as otherwise provided in the Act hereinbefore mentioned. ASSESSMENT DISTRICT MAP

The Map of said Assessment District approved by this Common Council, indicating by a boundary line the territory to be included therein, is on file with the Clerk of this common Council, and all persons by an examination the reof may with accuracy ascertain the boundaries of said Assessment District, and all persons interested are referred to said Map for the boundaries and all details concerning the said Assessment District. TIME FOR HEARING OBJECTIONS

Monday the 7th day of November, 1927, at the hour of ten o'clock A.M. of said day, at the Council Chambers of said Common Council of the City of San Diego, on the second floor, City Hall, in the City of San Diego, California, is hereby fixed as the day, hour and place for hearing objections to what is hereinbefore mentioned as intended to be ordered done, and NOTICE IS HEREBY GIVEN, that at said time and place any and all persons having objections to the proposed improvements or any part or portion thereof, or to the proposed grades to which the improvements are to be constructed, or to the extent of the Assessment District, or to any or all of the foregoing, may appear before this Common Council and be heard.

APPOINTMENT OF SUPERINTENDENT OF WORK R. A. Floyd, a competent person, is hereby appointed Superintendent of Work, without compensation, and he is hereby ordered to cause to be conspicuously posted in the form and manner provided in said Act, notice of the adoption of this Resolution, which said notice shall consist of printed copies of this Resolution entitled "Notice of Public Improvement." PUBLICATION OF NOTICE That the Clerk of this Common Council shall certify to the adoption of this Resolution and shall cause the same to be published by two insertions in the "Evening Tribune." a daily newspaper printed and published in the Wity of San Diego, California, and published and circulated generally in the County of San Diego, and here by designated as the newspaper for making the publication of this Resolution of Intention and for making all other publications in or incident to the proceedings. Passed and adopted by the said Common Council of the said City of San Diego. California, this 17th day of October, 1927, by the following vote, to-wit: AYES-Councilmen Bruschi, Dowell, Maire, McMullen and Seifert NOES-None ABSENT-None HARRY C. CLARK President of the Common Council of the City of San Diego, California. I,ALLEN H. WRIGHT, do hereby certify that 1 am City Clerk of the City of San Diego, California, and Ex-Officio Clerk of the Common Council of the City of San Diego; that the foregoing Resolution was adopted and passed by the Common Council of the said City of San Diego at a regular meeting the reof, at the time and by the vote above stated. ALLEN H. WRIGHT City Clerk of the City of San Diego, California, and Ex-Officio Clerk of the Common Council of the City of San Diego. (SEAL) By CLARK M. FOOTE, JR., Deputy.

ل،

We are the second

RESOLUTION NO. 43277 APPOINTING TIME AND PLACE FOR HEARING PROTESTS, AND DIRECTING CLERK TO GIVE NOTICE OF SAID HEARING. STATE STREET LIGHTING DISTRICT NO. 1.

WHEREAS, the City Engineer of the City of San Diego, California, having made and filed on the 14th day of October, 1927, with the Clerk of the Common Council of said City of San Diego, a report, in writing, as required by Resolution of Intention No. 43187, adopted by said Common Council on the 10th day of October, 1927, and on file in the Office of the City Clerk of said City, and said Clerk having presented the said report to said Common Council for consideration, and said report appearing in all particulars to be in the form and substance required by law, NOW, THEREFORE, BE IT RESOLVED by the Common Council of the City of San Diego as follows:

That Monday, the 14th day of November, 1927, at 10:00 o'clock in the fore noon of said day, and the Council Chamber on the second floor of the City Hall, situate on the southwest corner of Fifth and G Streets, in said City of San Diego, be, and the same hereby are, appointed as the time and place for hearing protests in relation to the following proposed improvement, to-wit:

The furnishing of electric current for the lighting of STATE STREET, between the northerly curb line of B Street and the southeasterly curb line of Elm Street, in the vity of San Diego, California; together with the maintenance of the posts, wires, conduits and lamps on said State Street, within said limits. Such furnishing of electric current and such maintenance of appliances shall be for the period of six months and one day from and after the 31st day of December, 1927, to-wit: to and including the 30th day of June, 1928.

All of said work shall be done strictly in accordance with the plans and specifications contained in the report on the City Engineer of said City, being Document entitled: "Engineer's Report for State Street Lighting District No. 1" on file in the Office of the City Clerk of said City.

And said Clerk of said Common Council is hereby directed to cause to be conspicuously posted along all Streets and parts of Streets and other public places and rights of way owned or held by said City where any work or improvement described in said Resolution of Intention is to be dome or made, notices of the passage of said Resolution of Intention and of the filing of said report, in the manner and in the form required by law, and shall also cause a notice similar in substance to be published by two consecutive insertions in the Evening Tribune, a daily newspaper published and circulated in the City of San Diego, said newspaper being hereby designated by said Common Council for that purpose.

And said Clerk is hereby further directed to post and publish the said notice, as above provided, at least tem days before the date set for the hearing of said protests.

Passed and adopted by the said Common Council of the said City of San Diego, California, this 17th day of October, 1927, by the following vote, to-wit: AYES-Councilmen Bruschi, Dowell, Maire, McMullen and Seifert NOES-None ABSENT-None

# HARRY C. CLARK

President of the Common Council of the City of San Diego. California. I HEREBY CERTIFY that the above and foregoing Resolution was passed by the vommon Council of the said Wity of San Diego, at the time and by the vote, above stated.

ALLEN H. WRIGHT

City Clerk of the City of San Diego, California, and Ex-Officio Clerk of the Common Council of the City of San Diego.

(SEAL)

. By CLARK M. FOOTE, JR.,

Deputy.

#### RESOLUTION NO. 43278 APPOINTING TIME AND PLACE FOR HEARING PROTESTS, AND DIRECTING CLERK TO GIVE NOTICE OF SAID HEARING. SIXTH STREET LIGHTING DISTRICT NO. L.

WHEREAS, the City Engineer of the City of San Diego, California, having made and filed on the 14th day of October, 1927, with the Clerk of the Common Council of said wity of San Diego, a report, in writing, as required by Resolution of Intention No. 43189, adopted by said Common Council on the 10th day of October, 1927, and on file in the Office of the City Clerk of said City, and said Clerk having presented the said report to said Common Council for consideration, and said report appearing in all particulars to be in the form and substance required by law, NOW, THEREFORE,

BE IT RESOLVED, by the Common Council of the City of San Diego. as follows: That Monday, the 14th day of November, 1927, at 10:00 o'clock in the forenoon of said day, and the Council Chamber on the second floor of the City Hall, situate on the southwest corner of Fifth and G Streets, in said City of San Diego, be, and the same hereby are, appointed as the time and place for hearing protests in relation to the following proposed improvement, to-wit: The furnishing of electric current for the lighting of ten (10) Novalux bracket lamps located on the west side of SIXTH STREET, in said City, between the southerly line of Upas Street produced easterly and the southerly line of Lot J, Block 260, Horton's Addition, produced easterly; and the lighting of four (4) Union Metal Mfg. Co. standards No. 1775 located on the south side of SPRUCE STREET, in said City, between the easterly line of Fifth street and the westerly line of Sixth Street, and on the east side of FIFTH STREET, between the southerly curb line of Spruce Street and a point 100 feet southerly from the southerly line of Spruce Street; together with the maintenance of the posts, bracket arms, wires, conduits and lamps on said Streets, within said limits. Such furnishing of electric current and such maintenance of appliances shall be for the period of two years from and after the 23rd day of December, 1927, to-wit, to and including the 22nd day of December, 1929. All of said work shall be done strictly in accordance with the plans, and specifications contained in the report of the City Engineer of said City, being Document entitled: "Engineer's Report for Sixth Street Lighting District No. 1", on file in the Office of the City Clerk of said City. And said Clerk of said Common Council is hereby directed to cause to be conspicuously posted along all Streets and parts of Streets and other public places and rights of way owned or held by said City where any work or improvement described in said Resolution of Intention is to be done or made, notices of the passage of said Resolution of Intention and of the filing of said report, in the manner and in the form required by law, and shall also cause a notice similar in substance to be published by two consecutive insertions in the Evening Tribune, a daily newspaper published and circulated in the City of San Diego, said newspaper being hereby designated by said Common Council for that purpose.

And said Clerk is hereby further directed to post and publish the said notice, as above provided, at least ten days before the date set for the hearing of said protests.

Passed and adopted by the said Common Council of the said City of San Diego, California, this 17th day of October, 1927, by the following vote, to-wit: AYES-Councilmen Bruschi, Dowell, Maire, McMullen and Seifert NOES-None

HARRY C. CLARK President of the Common Council of the City of San Diego, California. I HEREBY CERTIFY that the above and foregoing Resolution was passed by the Common council of the said City of San Diego, at the time and by the vote, above stated.

(SEAL)

ABSENT-None

City Clerk of the City of San Diego, California, and Ex-Officio Clerk of the Common Council of the City of San Diego. By CLARK M. FOOTE, JR.

Deputy.

RESOLUTION NO. 43279

APPOINTING TIME AND PLACE FOR HEARING PROTESTS. AND DIRECTING CLERK TO GIVE NOTICE OF SAID HERRING. SAN

DIEGO LIGHTING DISTRICT NO. 3.

WHEREAS, the City Engineer of the City of San Diego, California, having made and filed on the 14th day of October, 1927, with the Clerk of the Common Council of taid City of San Diego, a report, in writing, as required by Resolution of Intention No. 43188, adopted by said Common Council on the 10th day of October, 1927, and on file in the Office of the Vity Clerk of said City, and said Clerk having presented the said report to said Common council for consideration, and said report appearing in all particulars to be in the form and substance required by law, NOW THEREFORE,

BE IT RESOLVED, by the Common Council of the City of San Diego, as follows: That Monday, the 14th day of November, 1927, at 10:00 o'clock in the forenoon of said day, and the Council Chamber on the second floor of the City Hall, situate on the south west corner of Fifth and G Streets, in said City of San Diego, be, and the same hereby are, appointed as the time and place for hearing protests in relation to the following proposed improvement, to-wit:

The furnishing of electric current for the lighting of the following Streets in the city of San Diego, California, to-wit:

TWELFTH STREET, between the southerly line of Market Street and the northerly line of imperial Avenue;

NATIONAL AVENUE, between the easterly line of Twelfth Street and the northwesterly curb line of Sixteenth Street; and

The northerly side of IMPERIAL AVENUE, between the northeasterly line of National Avenue and the westerly curb line of Thirteenth Street;

Together with the maintenance of the posts, wires, conduits and lamps on said Twelfth Street, National Avenue and Imperial Avenue, within the limits above mentioned. Such furnishing of electric current and such maintenance of appliances shall be for the period of six months and mineteen days from and after the 13th day of December, 1927, towit, to and including the 30th day of June, 1928.

Allof said work shall be done strictly in accordance with the plans and specifications contained inathe report of the City Engineer of said City, being Document entitled: "Engineer's Report for San Diego Lighting District No. 3", on file in the Office of the City Clerk of said City.

And said Clerk of said Common Council is hereby directed to cause to be conspicuous ly posted along all streets and parts of streets and other public places and rights of way owned or held by said City where any work or improvement described in said Resolution of Intention is to be done or made, notices of the passage of said Resolution of Intention and of the filing of said report, in the manner and in the form required by law, and shall also cause a notice similar in substance to be published by two consecutive insertions in the Evening Tribune, a daily newspaper published and circulated in the City of San Diego, said newspaper being hereby designated by said Common Council for that purpose.

And said Clerk is hereby further directed to post and publish the said notice, as above provided, at least ten days before the date set for the hearing of said protests.

Passed and adopted by the said Common Council of the said City of San Diego. California, this 17th dayof October, 1927, by the following vote, to-wit: AYES-Councilmen pruschi, Dowell, Maire, McMullen and Seifert NOES-None ABSENT-None

#### HARRY C. CLARK

1.

President of the Common Council of the City of San Diego, California. I HEREBY CERTIFY that the above and foregoing Resolution was passed by the Common Council of the said City of San Diego, at the time and by the vote, above stated. ALLEN H. WRIGHT City Clerk of the City of San Diego, California, and Ex-Officio Clerk of the Common Council of the City of San Diego. (SEAL) f the City of Long By CLARK M. FOOTE, JR., Deputy.

# RESOLUTION NO. 43280

GRANTING HAROLD J. MUIR PERMISSION TO PAVE THE STREETS

IN MUIRLANDS BY PRIVATE CONTRACT.

BE IT RESOLVED by the Common Council of the City of San Diego, as follows: That in accordance with the petition filed under Document No. 209522, in the Office of the City Clerk of said City on July 15, 1927, permission is hereby granted to Harold J. Muir to pave the public Streets and Roads in Muirlands, in the City of San Diego, California, by private contract; said pavement to be six (6) inches thick, and said work to be done in accordance with specifications to be furnished by the City Engineer of said City;

Provided, that as part of said work, said property owners shall construct and install sufficient and proper fences, guards and barriers to safeguard said Street, and shall also construct all necessary conduits, drains, pipes, catch-basins and gutters for the proper drainage of said Street, between said points.

In case any electric poles or apparatus, or any public service pipes or conduits are encountered in the course of such private improvement, the person making such improvement shall serve notice upon the person, company or corporation owning or controlling such public utilities, to lower, remove or protect the same before such private improvement shall be made. That all of said work shall be done under the direction and to the satisfaction of

the Superintendent of Streets of said City, and all surplus dirt shall be deposited at the places designated by said Superintendent of Streets.

That said work shall be ommmenced on or before the 1st day of November, 1927, and shall be fully completed on or before the 1st day of May, 1928, Passed and adopted by the said Common Council of the said City of San Diego,

California, this 17th day of October, 1927, by the following vote, to-wit: AYES-Councilmen Bruschi. Dowell, Maire, McMullen and Seifert NOES-None ABSENT-None

HARRY C. CLARK President of the Common Council of the City of San Diego, California. I HEREBY CERTIFY that the above and foregoing Resolution was passed by the Common Council of the said City of San Diego, at the time and by the vote above stated. ALLEN H. WRIGHT City Clerk of the City of San Diego, California, and Ex-Officio (SEAL) Clerk of the Common Council of the said City. By CLARK M. FOOTE, JR.,

Deputy.

R E S O L U T I O N NO. 43281BE IT RESOLVED by the Common Council of the City of San Diego, as follows: That the Diagram of the property affected or benefited by the work of improvement to be done on Alley Block 9, Subdivision of Lots 20 to 50, Block N, Teralta, in said City of San Diego, as described in Resolution of Intention No. 41157, and to be assessed to pay the expenses thereof, which said diagram has been made by the City Engineer of the City of San Diego, California, pursuant to directions from this Common Council, and which said diagram is dated Oct. 14, 1927, be, and the same is hereby approved.

And the Clerk of said City is directed at the same time of this approval, to certify the fact and date thereof, and to immediately deliver said diagram so certified to the Superintendent of Streets of said City.

#### RESOLUTION NO. 43282

BE IT RESOLVED by the Common Council of the City of San Diego. as follows: That the Diagram of the property affected or benefited by the work of improvement to be done on Emerald Street, Felspar Street, Garnet Street, Allison Street, Hornblend Street, Grand Avenue, Thomas Avenue, Cass Street, Bayard Street, et al., Pacific Beach in said City, of San Diego, as described in Resolution of Intention No. 40455, and to be assessed to pay the expenses thereof, which said diagram has been made by the City Engineer of the City of San Diego, California, pursuant to directions from this Common Council, and which said diagram is dated Oct. 14, 1927, be, and the same is hereby approved.

And the Clerk of said City is directed at the same time of this approval, to certify the fact and date thereof, and to immediately deliver said diagram so certified to the Superintendent of Streets of said City.

# RESOLUTION NO. 43283

BE IT RESOLVED by the Common Council of the City of San Diego, as follows: That the Diagram of the property affected or benefited by the work of improvement to be done on Alley Block 187, University Heights, paving, in said City of San Diego, as described in Resolution of Intention No. 41748, and to be assessed to pay the expenses thereof, which said diagram has been made by the City Engineer of the City of San Diego, California, pursuant to directions from this Common Council, and which said diagram is dated Oct. 14, 1927, be, and the same is hereby approved.

And the Clerk of said City is directed at the same time of this approval, to certify the fact and date thereof, and to immediately deliver said diagram so certified to the Superintendent of Streets of said City.

# RESOLUTION NO. 43284

BE IT RESOLVED by the Common Council of the City of San Diego, as follows: That the Diagram of the property affected or benefited by the work of improvement to be done on Broadway Lighting System in said City of San Diego, as described in Resolution of intention No. 41593, and to be assessed to pay the expenses thereof, which said diagram has been made by the City Engineer of the City of San Diego, California, pursuant to directions from this Common Council, and which said diagram is dated Oct. 14, 1927, be, and the same is hereby approved.

And the Clerk of said City is directed at the same time of this approval, to certify the fact and date thereof, and to immediately deliver said diagram so certified to the Superintendent of Streets of said City.

# RESOLUTION NO. 43285

BE IT RESOLVED by the Common Council of the City of San Diego, as follows:

That the Diagram of the property affected or benefited by the work of improvement to be done on Ingalls Street and Montecito Way, paving, in said City of San Diego, as described in Resolution of Intention No. 41056, and to be assessed to pay the expenses thereof, which said diagram has been made by the City Engineer of the City of San Diego, California, pursuant to directions from this Common Council, and which said diagram is dated Oct 14, 1927, be, and the same is hereby approved.

And the Clerk of said City is directed at the same time of this approval, to certify the fact and date the reof, and to immediately deliver said diagram so certified to the Superintendent of Streets of said City.

# RESOLUTION NO. 43286

DIRECTING NOTICE OF FILING OF ASSESSMENT AND OF THE

TIME AND PLACE OF HEARING "THEREOF.

RESOLVED, by the Common Councilof the City of San Diego, California:

That the City Clerk of said City be, and he is hereby, authorized and directed to give notice of the filing by the Superintemient of Streets of said Wity of his assessment No. 1058, made to cover the costs and expenses of the work done upon Bancroft Street and Kalmia Street in said City, under Resolution of Intention No. 40976, adopted March 21, 1927, by said Council and also of the time and the place, to be therein fixed by said Clerk, when all persons interested in said work or assessment will be heard by said Common Council, by posting, mailing and publishing such notice in manner and form required by law, requiring all persons interested therein and feeling aggrieved thereby, to file in writing their appeals therefrom. prior to the day fixed for said hearing. Such notice shall be published twice in the EVENING TRIBUNE, a newspaper published and circulated daily in said City (except Sunday) and hereby designated for that purpose. The first publication of such notice shall be not less than fifteen (15) days before the time fixed for such hearing.

# RESOLUTION NO. 43287

BE IT RESOLVED by the Common Council of the City of San Diego, as follows: That the Diagram of the property affected or benefited by the work of improvement to be done on Long Branch Avenue in said City of San Diego, as described in Resolution of Intention No. 40764, and to be assessed to pay the expenses thereof, which said diagram has been made by the City Engineer of the City of San Diego, California, pursuant to directions from this Common Council, and which said diagram is dated October 14th, 1927, be, and the same is hereby approved.

And the Clerk of said City is directed at the same time of this approval, to certify the fact and date thereof, and to immediately deliver said diagram so certified to the Superintendent of Streets of said City.

#### RESOLUTION NO. 43288

BE IT RESOLVED by the Common Council of the City of San Diego, as follows: That the Diagram of the property affected or benefited by the work of improvement to be done on 36th Street, Pardee Street, 35th Street, Francis Street, Tompkins Street, L Street, and Imperial Avenue in said City of San Diego, as described in Resolution of Intention No. 40396, and to be assessed to pay the expenses thereof, which said diagram has been made by the City Engineer of the City of San Diego, California, pursuant to directions from this Common Council, and which said diagram is dated October 14th, 1927, be, and the same is hereby approved.

And the Clerk of said City is directed at the same time of this approval, to certify the fact and date the reof, and to immediately deliver said diagram so certified to the Superintendent of Streets of said City.

# RESOLUTION NO. 43289

BE IT RESOLVED by the Common Council of the City of San Diego, as follows: That the Diagram of the property affected or benefited by the work of improvement to be done on Bulkhead on Ocean Front Walk and Public Rights of Way in said City of San Diego, as described in Resolution of Intention No. 39795, and to be assessed to pay the expenses thereof, which said diagram has been made by the City Engineer of the City of San Diego, California, pursuant to directions from this Common Council, and which said diagram is dated October 15th, 1927, be, and the same is hereby approved.

And the Clerk of said City is directed at the same time of this approval, to certify the fact and date thereof, and to immediately deliver said diagram so certified to the Superintendent of Streets of said City.

# RESOLUTION NO. 43290

BE IT RESOLVED by the Common Council of the City of San Diego, as follows:

That the Diagram of the property affected or benefited by the work of improvement to be done on Voltaire St., lighting in said City of San Diego, as described in Resolution of Intention No. 41409, and to be assessed to pay the expenses thereof, which said diagram has been made by the City Engineer of the City of San Diego, California, pursuant to directions from this Common Council, and which said diagram is dated October 15th, 1927, be, and the same is hereby approved.

And the Clerk of said City is directed at the same time of this approval, to certify the fact and date thereof, and to immediately deliver said diagram so certified to the Superintendent of Streets of said City.

# R E S O L U T I O N NO. 43291 DIRECTING NOTICE OF FILING OF ASSESSMENT AND OF THE TIME AND PLACE OF HEARING THEREOF.

RESOLVED by the Common Council of the City of San Diego, California: That the City Clerk of said City be, and he is hereby, authorized and directed to give notice of the filing by the Superintendent of Streets of said City of his assessment No. 1057, made to cover the costs and expenses of the work done upon Alley in Block 50, University Heights, in said City, under Resolution of Intention No. 41053, adopted March 28, 1927, by said Council and also of the time and the place, to be therein fixed by said Clerk, when all persons interested in said work or assessment will be heard by said Common Council, by posting mailing and publishing such notice in manner and form required by law, requiring all persons interested therein and feeling aggrieved thereby, to file in writing their appeals therefrom, prior to the day fixed for said hearing. Such notice shall be published twice in the EVENING TRIBUNE, a newspaper published and circulated daily in said City (except Sunday) and hereby designated for that purpose. The first publication of such notice shall be not less than fifteen (15) days before the time fixed for such hearing.

#### R E S O L U T I O N NO. 43292 DIRECTING NOTICE OF FILING OF ASSESSMENT AND OF THE TIME AND PLACE OF HEARING THEREOF.

RESOLVED, by the Common Council of the City of San Diego, California:

That the City Clerk of said City be, and he is hereby, authorized and directed to give notice of the filing by the Superintendent of Streets of said City of his assessment No. 1059, made to cover the costs and expenses of the work done upon Moore Street and Trias street in said City, under Resolution of Intention No. 41888, adopted June 6, 1927, by said Council and also of the time and the place, to be therein fixed by said Clerk, when all persons interested in said work or assessment will be heard by said Common Council, by posting, mailing and publishing such notice in manner and form required by law, requiring all persons interested therein and feeling aggrieved thereby, to file in writing their appeals therefrom, prior to the day fixed for said hearing. Such notice shall be published in the EVENING TRIBUNE a newspaper published and circulated daily in said City (except Sunday) and hereby designated for that purpose. The first publication of such notice shall be not less than fifteen (15) days before the time fixed for such hearing.

BE IT RESOLVED by the Common Council of the City of San Diego, as follows:

That the City Engineer is hereby directed to furnish this Common Council with plans, drawings, typical cross-sections and specifications for the paving of the ALLEY IN BLOCK 19, TERALTA, in said City.

That said City Engineer is further directed to prepare a plat showing the exterior boundaries of the district of lands in said City to be affected and benefited by, and to be assessed to pay the costs and expenses of said improvement.

#### RESOLUTION NO. 43294

BE IT RESOLVED by the Common Council of the City of San Diego, as follows:

That the City Engineer is hereby directed to furnish this Common Council with plans, drawings, typical cross-sections and specifications for the paving of HAWTHORN STREET, between Fifth Street and Sixth Street, in said City.

That said City Engineer is further directed to prepare a plat showing the exterior boundaries of the district of lands in said City to be affected and benefited by, and to be assessed to pay the costs and expenses of said improvement.

#### RESOLUTION No. 43295

BE IT RESOLVED by the Common Council of the City of San Diego, as follows: That the offer of the Westinghouse Electric & Mfg. Company, filed in the Office of the City Clerk October 13th, 1927, under Document No. 213487, agreeing to furnish style #343165 dis-connecting potheads to any and all contractors desiring to bid on the installation of an ornamental lighting system in LOMA PORTAL, at the price named in said offer and license agreement, be, and the said offer is hereby accepted.

#### RESOLUTION NO. 43296

BE IT RESOLVED by the Common Council of the City of San Diego, as follows: That the offer of the Union Metal Company, selling agents for Union Metal Manufacturing Company, filed in the Office of the City Clerk October 4, 1927, under Document No.212978, agreeing to furnish Standard Design No. 2780, manufactured by the Union Metal Manufacturing Company, complete, equipped with one Union Metal Lantern, Design No. 2780-A, to any and all contractors desiring to bid on the installation of an ornamental lighting system in LOMA PORTAL, at the price named in said offer and license agreement, be, and the said offer is hereby accepted.

### RESOLUTION NO. 43297

BE IT RESOLVED by the Common Council of the City of San Diego, as follows: That a loading and unloading zone of forty feet be and it is hereby established on the south side of E Street, west of Third Street, to begin at a westerly end of the present zone established for the accomodation of the public using the bus service of the San Diego Electric Railway at that potnt.

# RESOLUTION NO. 43298

BE IT RESOLVED by the Common Council of the City of San Diego, as follows: That a 2-hour parking restriction be and it is hereby made effective upon Goldfinch Street, between Douglas Street and Fort Stockton Drive, and on Washington Street, between Falcon and Hawk Streets, and that the Manager of Operation be, and he is hereby instructed to have the said portions of said Streets properly posted.

#### RESOLUTION NO. 43299

BE IT RESOLVED by the Common Council of the City of San Diego, as follows: That the City Auditor be, and he is hereby authorized and directed to issue to Chapter E. R. P. E. Q. a free license to conduct a Rummage Sale at 3036 Imperial Avenue on October 15th, 1927.

# RESOLUTION NO. 43300

BE IT RESOLVED by the Common Council of the City of San Diego, as follows: That the City Auditor be, and he is hereby authorized and directed to issue to the Mexican Presbyterian Church, c/o Izeyl J. Phelphs, 345 - 13th Street, a free license to conduct a Rummage Sale on October 21st and 22nd, 1927, at 1861 National Avenue.

#### RESOLUTION NO. 43301

BE IT RESOLVED by the Common Council of the City of San Diego, as follows: That the City Engineer is hereby directed to furnish the Common Council with a diagram of the property affected and benefited by the work and improvement on Loring Street, Wilbur Avenue, et al. paving, as particularly described in Resolution of Intention No. 40922 and to be assessed to pay the expenses thereof.

#### RESOLUTION NO. 43302

BE IT RESOLVED by the Common Council of the City of San Diego, as follows: That the Diagram of the property affected or benefited by the work of improvement to be done on Loring Street, Wilbur Avenue, et al., paving, in said City of San Diego, as described in Resolution of Intention No. 40922, and to be assessed to pay the expenses thereof, which said diagram has been made by the City Engineer of the City of San Diego, California, pursuant to directions from this Common Council, and which said diagram is dated October 14th, 1927, be, and the same is hereby approved.

And the Clerk of said City is directed at the same time of this approval, to certify the fact and date thereof, and to immediately deliver said diagram so certified to the Superintendent of Streets of said City. R E S O L U T I O N NO. 43303 BEFORE THE COMMON COUNCIL OF THE CITY OF SAN DIEGO, CALIFORNIA.

IN THE MATTER OF ACQUISITION AND IMPROVEMENT DISTRICT NO. 13, OF THE COUNTY OF SAN DIEGO, STATE OF CALIFORNIA.

÷.

RESOLUTION GRANTING CONSENT OF THE COMMON COUNCIL OF THE CITY OF SAN DIEGO, CALIFORNIA.

WHEREAS, the Board of Supervisors of the County of San Diego, on the 17th day of October, 1927, approved specifications for certain work to be done and improvements to be made, as hereinafter more particularly described, on certain portions of hereinafter described and designated Streets, Alleys and Easements, (certain of which Streets, and all of which Alleys and Easements lie in the City of San Diego, State of California; certain of which streets lie in the unincorporated territory of the County of San Diego, State of California; and one (1) Street which lies partly in the City of San Diego and partly in the unincorporated territory of the County of San Diego, State of California), as more particularly described in the Specifications hereinafter referred to, and on said date ordered said approved specifications filed, and certain portions of which Streets, and all of which alleys and easements (to be hereinafter described and designated) to be improved lie within the boundaries of the City of San Diego, and

WHEREAS, the said Board of Supervisors of San Diego County did on the 17 day of October, 1927, by Resolution request the consent of this Common Council of the City of San Diego to the improvement of those portions of the certain Streets, Alleys and Easements (to be hereinafter described and designated) to be improved which lie within said City and to the inclusion in the proposed assessment district of that portion of said district lying within the City of San Diego, as shown in said specifications, and

WHEREAS, the said Common Council of the City of San Diego has examined said specifications and is familiar with the things proposed to be done thereunder, and

WHEREAS, there has been filed with the City Clerk of the City of San Diego a certified copy of said Resolution requesting consent, and of said specifications as approved by and filed with the Board of Supervisors of the County of San Diego,

NOW, THEREFORE, BE IT RESOLVED, by the Common Council of the City of San Diego: 1. That the public interest, convenience and necessity require the following work to be done and improvements to be made in the following designated Streets, Alleys and Easements, (certain of which Streets, and all of which Alleys and Easements lie in the City of San Diego, State of California; certain of which Streets lie in the unincorporated territory of the County of San Diego, State of California; and one (1) Street which lies partly in the City of San Diego and partly in the unincorporated territory of the County of San Diego,) to-wit:

That MARKET STREET, in the City of San Diego, between the Easterly line of Twentyfifth (25th) Street, in said City, and the Northerly line of Uvas Street, in said City, be improved by the construction the rein and thereon of certain grading; certain Portland Cement concrete pavement; certain Portland Cement Concrete Sidewalk; certain Portland Cement Concrete curb; certain 6" cast iron water pipe, certain 8" cast iron water pipe, gate valves, valve boxes and covers, crosses, tees, curves, fittings and appliances and appurtenant work; certain 3/4" water service connections with appurtenances and appurtenant work; certain "Type A", "Type B", "Type G" curb inlets and appurtenances and appurtenant work; certain 6" two-way fire hydrants with cast iron pipe, gate valves, valve boxes and covers, ells, nipples, tees, fittings and appliances and appurtement work; certain 6" sewer pipe, certain 8" sewer pipe, with concrete manholes with cover and frame, vertical deadends with cover, sewer lateral connections, and appurtenances and appurtenant work; certain Reinforced Portland Cement Concrete pipe culverts, with appurtenances and appurtenant work; certain Portland Cement Concrete culvert headwalls, with appurtenances and appurtenant work; and certain portions of reinforced Portland Cement Concrete pipe culverts with appurtenances and appurtenant work, (other portions of said culverts hereinafter mentioned under improvements to be made on Bancroft Street, in the City of San Diego, between the Northerly line of said Market Street and a line across said Bancroft Street 50 feet Northerly (measured along the center line of said Bancroft Street) from the intersection of the center line of said Bancroft Street and the Northerly line of said Market Street, and improvements to be made on Eugenia Street, in the City of San Diego, between the Southerly line of Morrison's Marscene Park, according to Map thereof No. 1844, filed in the Office of the County Recorder/of the County of San Diego, California, and the Northerly line of said Morrison's Marsacene Park); certain reinforced Portland Cement Concrete retaining walls with appurtenances and appurtenant work; and certain drainage ditch with appurtenant work.

That UVAS STREET, in the City of San Diego, between a line across said Uvas Street at the intersection of the Southerly line of above-mentioned Market Street, and the Northerly line of Uvas Street and the Easterly end of said Uvas Street, (said end being also the Easterly boundary line of Sunshine Gardens, according to Map thereof No. 1804, filed in the Office of the County Recorder of said County), be improved by the construction therein and thereon

of certain grading; certain Portland Cement Concrete pavement; certain 6" cast iron water pipe, certain 8" cast iron water pipe, with gate valves, valve boxes and covers, Y-Branch, fittings and appliances and appurtenant work; certain reinforced Portland Cement Concrete pipe culverts, with appurtenances and appurtenant work; and a certain Portland Cement Concrete culvert headwall, with appurtenances and appurtenant work.

That MARKET STREET, in the City of San Diego, between the Easterly boundary line of above-mentioned Sunshine Gardens and the Westerly boundary line of West Hollywood, according to Map thereof No. 1551, filed in the Office of the County Recorder of said County, be improved by the construction therein and thereon of certain grading; certain Portland Cement Concrete pavement; certain 6" cast iron water pipe, certain 8" cast iron water pipe, with gate valves, valve boxes and covers, cross, fittings and appliances and appurtenant work; certain reinforced Portland Cement Concrete pipe culverts with appurtenances and appurtenant work; and certain Portland Cement Concrete culvert headwalls, with appurtenances and appurtenant work; certain 7/4" water service connections, with appliances and appurtenant work; and certain 6" two-way fire hydrants with cast iron pipe, gate valves, valve boxes and covers, ells, nipples, tees, fittings and appliances and appurtenant work.

That MARKET STREET, in the City of San Diego, between the Westerly boundary line of above-mentioned West Hollywood and the Westerly line of Tyrant Street, in said City, be improved by the construction therein and the reon of certain grading; certain Portland Cement Concrete pavement; certain Portland Cement Concrete sidewalk; certain Portland Cement Concrete curb; certain 6" cast iron water pipe, certain 8" cast iron water pipe, with gate valves, valve boxes and covers, cross, fittings and appliances and appurtement work; a certain 6" two-way fire hydrant, with cast iron pipe, gate valve, valve box and cover, ell, tee, nipple and fittings and appliances and appurtement work. That HOLLYWOOD DRIVE, in the City of San Diego, between the Westerly line of above mentioned Tyrant Street and the Westerly line of Iona Drive, in said City, be improved by the construction therein and thereon of certain grading; certain Portland Cement Concrete pavement; certain Portland Cement Concrete sidewalk; certain Portland Cement Concrete curb; certain 6" cast iron water pipe, certain 8" cast iron water pipe, with gate valves, valve boxes and covers, crosses, tee, fittings and appliances and appurtenances and appurtenant work; certain 6" two-way fire hydrants, with cast iron pipe, gate valves, valve boxes and covers, ells, nipples, tees, and fittings and appliances and appurtenant work; certain 6" sewer pipe, with concrete manholes with cover and frame, and appurtenances and appurtenant work; a /certain reinforced Portland Cement Concrete pipe culvert, with appurtenant work; certain 974" water service connections with appurtenances and appurtenant work.

That MERLIN DRIVE, in the City of San Diego, between the northerly line of Imperial Avenue, in said City, and the Southerly line of the right-of-way of the San Diego & Arizona Railroad (Cuyamaca Branch), be improved by the construction therein and thereon of certain grading; certain Portland Cement Concrete pavement; certain Portland Cement Concrete sidewalk; certain Portland Cement Concrete curb; certain 6" cast iron water pipe, with gate valve, valve box and cover, fittings and appliances and appurtenant work; certain 8" sewer pipe, with sewer lateral connections and appurtenances and appurtenant work; a certain Keinforced Portland Cement Concrete pipe culvert, with appurtenances and appurtenant work; certain 3/4" water service connections with appurtenances and appurtenant work; certain "Type A" curb inlets with appurtenances and appurtenant work; certain "Type A" curb in-

That MERLIN DRIVE, in the City of San Diego, between the Northerly line of the rightof-way of the San Diego & Arizona Railroad (Cuyamaca Branch) and the Northerly line of Kenwood Street in said City, be improved by the construction therein and thereon of certain grading; certain Portland Cement Concrete pavement; certain Portland Cement Concrete sidewalk; certain Portland Cement Concrete curb; certain 6" cast iron water pipe, with gate valves, valve boxes and covers, tross, fittings and appliances and appurtement work; certain 6" sewer pipe, certain 8" sewer pipe, with concrete manhole with cover and frame, sewer lateral connections, and appurtemences and appurtement work; certain 3/4" water service connections with appurtemences and appurtement work; certain "Type B" curb inlets with appurtemences and appurtemences and appurtement work.

That IONA DRIVE, in the City of San Diego, between the Northerly line of the rightof-way of the San Diego & Arizona Railroad (Cuyamaca Branch) and the Northerly line of above mentioned Kenwood Street, be improved by the construction therein and thereon of certain grading; certain Portland Cement Concrete pavement; certain Portland Cement Concrete sidewalk; certain Portland Cement Concrete curb; certain 6" cast iron water pipe, certain 8" cast iron water pipe, with gate valves, valve boxes and covers, tees, fittings and appliances and appurtenant work; certain 6" sewer pipe, with concrete manholes with cover and frame, concrete dropmanhole with cover and frame, sewer lateral connections, and appurtenances and appurtenant work; a certain 6" two-way fire hydrant, with cast iron pipe, gate valve, valve box and cover, tee, ell, nipple, fittings and appliances and appurtenant work; and certain 3/4" water service connections with appurtenances and appurtenant work.

That KENWOOD STREET, in the City of San Diego, between the Northerly production of the Easterly line of above mentioned Iona Drive and the Westerly line of Sixtieth (60th) Street, in said City, be improved by the construction therein and thereon of certain grading; certain Portland cement concrete pavement; certain Portland Cement Concrete sidewalk; certain Portland Cement Concrete curb; certain 6" cast iron water pipe, certain 8" cast iron water pipe, with gate valves, valve boxes and covers, tees, fittings and appliances and appurtenant work; certain 6" sewer pipe, with vertical deadend, sewer lateral connections, appurtenances and appurtenant work; certain 3/4" water service connections with appurtenances and appurtenant work; a certain/reinforced Portland Cement Concrete pipe culvert with a Portland Cement Concrete headwall appurtenant work.

That SIXTIETH (60th) STREET, in the City of San Diego, between the Southerly line of Akins Avenue, in said City, and the Northerly line of Bach Avenue, also in said City, be improved by the construction therein and thereon of certain grading; certain Portland cement Concrete pavement; certain 6" sewer pipe, certain 8" sewer pipe, with concrete manholes with covers and frames, concrete drop manhole with cover and frame, sewer lateral connections, appurtenances and appurtenant work; certain 8" cast iron water pipe, certain 6" cast iron water pipe, with gate valves, valve boxes and covers, crosses, tees, curves, fittings and appliances and appurtenant work; certain 3/4" water service connections with appurtenances and appurtenant work; certain 6" two-way fire hydrant with cast iron pipe, gate valve, valve box and cover, ell, tee, nipple, fittings and appliances and appurtenant work.

That BACH AVENUE, in the City of San Diego, between the Easterly line of Sixtieth (60th) Street, in said City, and the Easterly line of Madera Street, said Madera Street lying partly in the City of San Diego and partly in the unincorporated territory of the County of San Diego, be improved by the construction therein and thereon of certain grading; certain Portland Cement Concrete pavement; certain 6" cast iron water pipe, certain 8" cast iron water pipe, with gate valves, valve boxes and covers, crosses, tee, curves, fittings and appliances and appurtemant work; certain 6" two-way fire hydrant with cast iron pipe, gate valve, valve box and cover, ell, nipple, tee, fittings and appliances and appurtement work; certain 6" sewer pipe, with concrete manholes with cover and frame, sewer lateral connections, vertical deadend, and appurtenances and appurtenant work; certain reinforced Portland Cement Concrete pipe culverts, with appurtemances and appurtemant work; certain Portland Cement Concrete culvert headwalls, with appurtenances and appurtenant work; certain 3/4" water service connections, with appurtenances and appurtenant work. That MADERA STREET, between the Northerly line of above mentioned Bach Avenue, in the City of San Diego, and the Southerly extension of the Easterly line of Market Street, in the County of San Diego, said portion of Madera Street lying partly in the City of San Diego and partly in the unincorporated territory of the County of San Diego, State of California, be improved by the construction therein and thereon of certain grading; certain Portland Cement Concrete pavement; certain 6" cast iron water pipe, certain 8" cast iron water pipe, certain 10" cast iron water pipe, with gate valves, valve boxes and covers, tees, Y-Branch, curves, fittings and appliances and appurtenant work; certain 4" two-way fire hydrants, with cast iron pipe, gate valves, valve boxes and covers, ells, tees, nipples, fittings and appliances and appurtement work; a certain Portland Cement Concrete pipe culvert, certain Galvanized Corrugated Iron Pipe culverts, with appurtemences and appurtement work; certain reinforced Portland Cement Concrete retaining walls, with appurtenances and appurtenant work; certain 2" water service connections, certain 1" water service connections, certain 3/4" water service connections, with appurtenances and appurtenant work; certain Portland Cement Concrete culvert headwalls, with appurtenances and appurtenant work; and certain drainage channel with appurtenant work. That MARKET STREET, in the County of San Diego, between the Northerly line of Madera Street, in the County of San Diego, and the Southerly line of Mallard Street, in said County, be improved by the construction the rain and the reon of certain grading; certain Portland Cament Concrete pavement; certain 10" cast iron water pipe, with gate valve, valve box and cover,

blow-off valve, air and vacuum valve, fittings and appliances and appurtenant work; certain 4" two-way fire hydrant with cast iron pipe, gate valve, valve box and cover, ell, tee, nipple, fittings and appliances and appurtenant work; certain Galvanized Corrugated Iron pipe culverts, with appurtenances and appurtenant work; certain 2" water service connections, with appurtenances and appurtenant work; and certain Portland Cement Concrete culvert headwalls, with appurtenances and appurtenant work.

That MASSACHUSETTS AVENUE, in the County of San Diego, between the Southerly line of above mentioned Mallard Street and the Northerly line of San Miguel Avenue, in said County, be improved by the construction therein and thereon of certain grading; certain Portland Cement concrete pavement; certain 6" cast iron water pipe, certain 10" cast iron water pipe, certain 12" cast iron water pipe, with gate valves, valve boxes and covers, crosses, fittings and appliances and appurtenant work; a certain 4" two-way fire hydrant, with cast iron pipe, gate valve, valve box and cover, ell, nipple, tee, fittings and appliances and appurtenant work; certain 2" water service connections, with appurtenances and appurtenant work; a certain Galvanized Corrugated Iron pipe culvert with a Portland Cement Concrete headwall and appurtenant work;

That MASSACHUSETTS AVENUE, in the County of San Diego, between the Northerly line of above-mentioned San Miguel Avenue and the Northerly line of Broadway, in said County, be improved by the construction therein and thereon of certain grading; certain Portland Cement Concrete pavement; certain 6" cast iron water pipe, certain 10" cast iron water pipe, certain 12" cast iron-water pipe, with gate valves, valve boxes and covers, tee, air and vacuum valve, fittings and appliances and appurtement work; certain 4"/two-way fire hydrants with cast iron pipe, gate valves, valve boxes and covers, tees, ellss, nipples and fittings and appliances and appurtement work; a certain Galvanized Corrugated Iron pipe culvert, with appurtement work; certain 3/4" water service connections, certain 1" water service connections, certain 2" water service connections, with appurtemences and appurtement work; a certain Portland Cement Concrete culvert headwall, with appurtemences and appurtement work.

That FIFTY-NINTH (59th) STREET, in the City of San Diego, between the Northerly line of Hollywood Drive, in said City, and the Northerly line of Kenwood Street, also in said City, be improved by the construction therein and thereon of certain grading; certain Portland Cement Concrete pavement; certain Portland Cement Concrete sidewalk; certain Portland Cement Concrete curb; certain 6" cast iron water pipe, with gate valve, valve box and cover, fittings and appliances and appurtenant work; certain 6" sewer pipe, with concrete manholes with cover and frame, sewer lateral connections, and appurtenances and appurtenant work; certain 3/4" water service connections with appurtenances and appurtenant work.

That EDENA DRIVE, in the City of San Diego, between the Westerly line of Linnett street, in said City, and the Southerly boundary line of the hereinbefore mentioned West Hollywood, be improved by the construction therein and thereon of certain grading; certain Portland Cement Concrete pavement; certain Portland Cement Concrete sidewalk; certain Portland Cement Concrete curb; certain 6" cast iron water pipe, with gate valves, valve boxes and covers, tee, curve, fittings and appliances and appurtenant work; a certain 6" two-way fire hydrant, with cast iron pipe, gate valve, valve box and cover, ell, tee, nipple, fittings and appliances and appurtenant work; certain 6" sewer pipe, with concrete manholes with cover and frame, sewer lateral connections, vertical deadend, and appurtenances and appurtenant work; certain 3/4" water service connections with appurtenances and appurtenant work.

That LINNETT STREET, in the City of San Diego, between the Southerly line of Imperial Avenue, in said City, and the Easterly boundary line of the above-mentioned West Hollywood, be improved by the construction therein and thereon of certain grading; certain Portland Cement Concrete pavement; certain Portland Cement Concrete sidewalk; certain Portland Cement concrete curb; certain 6" cast iron water pipe, with gate valves, valve boxes and covers, tee, Y-Branch, fittings and appliances and appurtenant work; certain 6" two-way fire hydrants with cast iron pipe, gate valves, valve boxes and covers, ells, tees, nipples, fittings and appliances and appurtenant work; certain 6" sewer pipe, certain 8" sewer pipe, with concrete manholes with cover and frame, sewer lateral connections, vertical deadend, and appurtenances and appurtenant work; certain 3/4" water service connections, with appurtenances and appurtenant work.

That BALMORAL DRIVE, in the City of San Diego, between the Easterly line of Edena Drive, in said City, and the Southerly line of Linnett Street, also in said City, be improved by the construction therein and thereon of certain grading; certain Portland Cement Concrete pavement; certain Portland Cement Concrete sidewalk; certain Portland Cement Concrete curb; certain 6" cast iron water pipe, with gate valves, valve boxes and covers, tee, curve, fittings and appliances and appurtenant work; a certain 6" two-way fire hydrant, with cast iron pipe, gate valve, valve box and cover, ell, tee, nipple, fittings and appliances and appurtenant work; certain 6" sewer pipe, with concrete manholes with cover and frame, sewer lateral connections, vertical deadend, apputtenances and appurtenant work; a certain reinforced Portland Cement Concrete pipe culvert, with appurtenant work; certain 3/4" water service connections with appurtenances and appurtenant work;

That FIFTY-NINTH (59th) STREET, in the City of San Diego, between the Southerly line

of Balmoral Prive, in said city, and the Southerly line of the hereinbefore mentioned West Hollywood, be improved by the construction therein and thereon of certain grading; certain Portland Cement Concrete pavement; certain Portland Cement Concrete sidewalk; certain Portland Cement Concrete curb; certain 6" cast iron water pipe, with gate valve, valve box and cover, fittings and appliances and appurtenant work; certain 6" sewer pipe, with vertical deadend, sewer lateral connections, appurtenances and appurtenant work; certain 3/4" water service connections, with appurtenances and appurtenant work.

connections, with appurtenances and appurtenant work. That IMPERIAL AVENUE, in the City of San Diego, between the Southerly extension of the Westerly line of Merlin Drive, in said City, and the Northerly extension of the Easterly line of Linnett Street, also in said City, be improved by the construction therein and there of certain grading; certain Portland Cement Concrete Pavement; certain 6" cast iron water pipe, with tees, fittings and appliances and appurtenant work; certain 8" sewer pipe, with concrete manholes with cover and frame, appurtenances and appurtenant work.

That MADERA STREET, in the County of San Diego, between the Southerly extension of the Easterly line of Market Street, in said County, and the Easterly line of San Pasqual street, also in said County, be improved by the construction therein and thereon of certain grading, a certain Galvanized Corrugated Iron pipe culvert, with a Portland Cement Concrete headwall, and appurtenances and appurtenant work.

headwall, and appurtenances and appurtenant work. That McKNIGHT DRIVE, in the County of San Diego, between the Easterly line of San Pasqual Street, in said County, and the Southerly line of Mallard Street, also in said County, be improved by the construction therein and thereon of certain grading.

That FIFTY-FOURTH (54th) STREET, in the City of San Diego, between the Southerly line of Santa Margarita Street, in said City, and the Southerly line of the right-of-way of the San Diego & Arizona Hailroad (Cuyamaca Branch) be improved by the construction therein and thereon of certain grading; certain Portland Cement Concrete pavement; certain 6" cast iron water pipe, with gate valves, valve boxes and covers, tees, curves, fittings and appliances and and appurtement work; certain 6" sewer pipe, with concrete manholes with cover and frame, sewer lateral connections, and appurtenances and appurtenant work; certain reinforced Portland Cement Concrete pipe culverts, with appurtenant work; certain Portland Cement Concrete culvert headwalls, with appurtenant work; certain 3/4" water service connections, with appurtenances and appurtenant work.

Star Strate Cart Star

 $(\mathbf{1})$ 

المراجع المراجع والمراجع المراجع

That FIFTY-FOURTH (54th) STREET, in the City of San Diego, between the Northerly line of the right-of-way of the San Diego & Arizona Railroad (Cuyamaca Branch) and the Southerly line of Market Street, in said City, be improved by the construction therein and thereon of certain grading; certain Portland Cement concrete pavement; certain 6" cast iron water pipe, with gate valve, valve box and cover, fittings and appliances and appurtement work.

pipe, with gate valve, valve box and cover, fittings and appliances and appurtement work. That BANCROFT STREET, in the City of San Diego, between the Northerly line of Market Street, in said City, and acline across said Bancroft Street 50 feet Northerly (measured along the center line of said Bancroft Street) from the intersection of the center line of said Bancroft Street and the Northerly line of said Market Street, be improved by the construction the min and the month of a portion of a certain reinforced Portland Cement Concrete pipe culvert, with appurtement work, (other portion of said culvert hereinbefore mentioned under improvements to be made in Market Street, in the City of San Diego, between the Easterly line of Twenty-Fifth (25th) Street, in said City, and the Northerly line of Uvas Street, also in said City).

That EUGENIA STREET, in the City of San Diego, between the Southerly line of Morrison's Marscene Park, according to Map thereof No. 1844, filed in the Office of the County Recorder of the County of San\_Diego, State of California, and the Northerly line of said Merrison's Marscene Park, be improved by the construction therein and thereon of certain 8" sewer pipe, certain 6" sewer pipe, with concrete manholes with cover and frame, concrete drop manhole, with cover and frame, vertical deadends, appurtenances and appurtenant work; and a portion of a certain reinforced Portland Cement Concrete pipe culvert, with appurtenant work, (other portion of said pipe culvert hereinbefore mentioned under improvements to be made in Market Stteet, in the City of San Diego, between the Easterly line of Twenty-fifth (25th) Street and the Northerly line of Uvas Street, said Twenty-fifth (25th) Street and said Uvas Street being also in the City of San Diego).

That the ALLEY in Block 2, Sun Harbor Tract No. 1, in the City of San Diego, according to Map thereof No. 1619, filed in the Office of the County Recorder of the County of San Diego, State of California, be improved by the construction therein and thereon of certain 6" sewer pipe, with concrete manhole, with cover and frame, vertical deadend, and appliances and appurtemant work.

That the ALLEY in Block 3 of said Sun Harbor Tract No. 1, in the City of San Diego, be improved by the construction therein and thereon of certain 6" sewer pipe, with concrete manhole with cover and frame, vertical deadend, and appliances and appurtement work.

That the ALLEM in Block 4 of said Sun Harbor Tract No. 1, in the City of San Diego, be improved by the construction therein and thereon of certain 6" sewer pipe, with concrete manhole with cover and frame, vertical deadend, and appliances and appurtemant work.

That the ALLEY in Block 5 of said Sun Harbor Tract No. 1, in the City of San Diego, be improved by the construction therein and thereon of certain 6" sewer pipe, with concrete manholes with cover and frame, vertical deadend, and appurtenances and appurtenant work.

That the EASEMENT in Block 5 of said Sun Harbor Tract No. 1, in the City of San Diego, be improved by the construction therein and thereon of certain 6" sewer pipe, and appurtenant work.

That the EASEMENT in Block 1, Morrison's Marscene Park, in the City of San Diego, according to Map thereof No. 1844, filed in the Office of the County Recorder of the County of San Diego, State of California, be improved by the construction therein and thereon of certain 6" sewer pipe, with concrete manhole with cover and frame, vertical deadend, appurtenances and appurtenant work.

That the EASEMENTS in Block 2 of said Morrison's Marscene Park, in the City of san Diego, be improved by the construction therein and thereon of certain 6" sewer pipe, with concrete manholes with cover and frame, and appurtenances and appurtenant work.

That the EASEMENTS in block 4 of said Morrison's Marscene Park, in the City of San Diego, be improved by the construction therein and thereon of certain 6" sewer pipe, with concrete manhole with cover and frame, vertical deadends, and appurtenances and appurtenant work.

That the EASEMENTS in Block 5 of said Morrison's Marscene Park, in the City of San -Diego, be improved by the construction therein and thereon of certain 6" sewer pipe, with concrete manholes with cover and frame, and appurtenances and appurtenant work.

That the EASEMENT in Block 6 of said Morrison's Marscene Park, in the City of San Diego, be improved by the construction therein and thereon of certain 6" sewer pipe, with concrete manhole with cover and frame, vertical deadend, and appurtenances and appurtenant work.

That the EASEMENTS in Block 8 of said Morrison's Marscene Park, in the City of San Diego, be improved by the construction therein and thereon of certain 6" sewer pipe, with concrete manholes with cover and frame, vertical deadend, and appurtenances and appurtenant

work.

That the EASEMENTS IN Block 9 of said Morrison's Marscene Park, in the City of San Diego, be improved by the construction therein and thereon of certain 6" sewer pipe, with concrete manholes with cover and frame, vertical deadends, and appurtenances and appurtenant workl

That the EASEMENTS in Block 10 of said Morrison's Marscene Park, in the City of San Diego, be improved by the construction therein and thereon of certain 6" sewer pipe, with vertical deadends, and appurtenances and appurtenant work.

That the EASEMENTS in Block-11-of said-Morrison's Marscene Park, in the City of San Diego, be improved by the construction therein and thereon of certain 6" sewer pipe, with concrete manholes with cover and frame, vertical deadends, and appurtenances and appurtenant work.

That the EASEMENT in Block 12 of said Morrison's Marscene Park, in the City of San Diego, be improved by-the construction therein and thereon of certain 8" sewer pipe and appurtemant work.

That the EASEMENT in Block 13 of said Morrison's Marscene Park, in the City of San Diego, be improved by the construction therein and thereon of certain 6" sewer pipe and appurtement work.

That the ALLEY in Block 1, Walker's Addition, in the City of San Diego, according to Map thereof No. 955, filed in the Office of the County Recorder of the County of San Diego, State of California, be improved by the construction therein and thereon of certain 6" sewer pipe, with concrete manholes with cover and frame, and appurtenances and appurtenant work.

pipe, with concrete manholes with cover and frame, and appurtenances and appurtenant work. That the ALLEY in Block 2 of said Walker's Addition, in the City of San Diego, be improved by the construction therein and there on of certain 6" sewer pipe, with concrete manholes with cover and frame, and appurtenances and appurtenant work.

That the ALLEY in Block 3 of said Walker's Addition, in the City of San Diego, be improved by the construction therein and thereon of certain 6" sewer pipe, with concrete manholes with cover and frame, and appurtenances and appurtenant work. That the ALLEY in Block 4 of said Walker's Addition, in the City of San Diego, be improved by the construction therein and thereon of certain 6" sewer pipe, with concrete manhole with cover and frame, deadends, and appurtenances and appurtenant work. That "F" STREET, in the City of San Diego, between the Easterly line of Thirty-ninth

That "F" STREET, in the City of San Diego, between the Easterly line of Thirty-ninth (39th) Street, in said City, and the Westerly line of Forty-second (42nd) Street, also in said City, be improved by the construction therein and thereon of certain 6" sewer pipe, with concrete manholes with cover and frame, and appurtenances and appurtenant work.

That FORTY-FIRST (41st) STREET in the City of San Diego, between the Southerly line of the hereinbefore mentioned Morrison's Marscene Park and a line across said Forty-first (41st) Street, 200 feet Northerly (measured along the center line of said Forty-first (41st) Street) from the intersection of the center line of said Forty-first (41st) Street with the Northerly line of "F" Street, above referred to, be improved by the construction therein and thereon of certain 6" sewer pipe, with concrete manholes with cover and frame, vertical deadend, and appurtenances and appurtenant work.

That MORRISON STREET, in the City of San Diego, between the Southerly line of the hereinbefore mentioned Morrison's Marscene Park and a line advoss said Morrison Street 150 feet Northerly (measured along the center line of said Morrison Street) from the intersection of the center line of said Morrison Street and the Northerly line of Market Street, in the City of San Diego, be improved by the construction therein and thereon of certain 8" sewer pipe, with concrete manholes with cover and frame, concrete drop manhole with cover and frame, and appurtenances and appurtenant work,

That FORTY-SECOND (42nd) STREET, in the City of San Diego, between the Northerly line of above mentioned Market Street and a line across said Forty-second (42nd) Street, 150 feet Northerly (measured along the center line of said Forty-second (42nd) Street) from the intersection of the center line of said Forty-second (42nd) Street and the Northerly line of said Market Street, be improved by the construction therein and thereon of certain 6" sewer pipe, and appurtement work.

That TOYNE STREET, in the City of San Diego, between the Northerly line of Market Street, in said City, and a line across said Toyne Street 150 feet Northerly (measured along the center line of said Toyne Street) from the intersection of the center line of said Toyne Street and the Northerly line of said Market Street, be improved by the construction therein and the reon of certain 6" sewer pipe, and appurtenant work. That FORTY-Third (43rd) STREET, in the City of San Diego, between a line across said Forty-third (43rd) Street 150 feet Northerly (measured along the center line of said

That FORTY-Third (43rd) STREET, in the City of San Diego, between a line across said Forty-third (43rd) Street 150 feet Northerly (measured along the center line of said Forty-third (43rd) Street) from the Northerly line of Market Street, and a line across said Forty-third (43rd) Street 150 feet Southerly (measured along the center line of said Fortythird (43rd) Street) from the Southerly line of said Market Street, be improved by the construction therein and thereon of certain 6" sewer pipe, certain 8" sewer pipe, with concrete manholes with cover and frame, and appurtenances and appurtenant work.

That MARKET STREET, in the City of San Diego, between a line across said Market Street 60 feet Westerly (measured along the center line of said Market Street) from the intersection of the center line of said Market Street and the Westerly line of Twenty-eighth (28th) Street, in said City, and a line across said Market Street 60 feet Easterly (measured along the center line of said Market Street) from the intersection of the center line of said Market Street and the Easterly line of said Twenty-eighth (28th) Street, be improved by the construction therein and thereon of a reinforced Portland Cement Concrete bridge (Bridge No. 1) with appurtemances and appurtemant work, (including certain ornamental lighting equipment).

That MARKET STREET, in the City of San Diego, between a line across said Market Street 565 feet Westerly (measured-along the center line of said Market Street) from the intersection of the center line of said Market Street and the center line of Thirty-fifth (35th) Street, in said City, and a line across said Market Street 725 feet Westerly (measured along the center line of said Market Street) from the intersection of the center line of said Market Street and the center line of said Thirty-fifth (35th) Street, be improved by the construction therein and thereon of a reinforced Portland Cement Concrete bridge (Bridge No. 2) with appurtenances and appurtenant work.

That MARKET STREET, in the City of San Diego, between a line across said Market Street 460 feet Westerly (measured along the center line of said Market Street) from the intersection of the center line of said Market Street and the center line of Euclid Avenue, in said City, and a line across said Market Street 580 feet Westerly (measured along the center line of said Market Street) from the intersection of the center line of said Market Street and the center line of said Euclid Avenue, be improved by the construction therein and thereon of a reinforced Portland Cement Concrete bridge (Bridge No. 3) with appurtenances and appurtenant work.

That MERLIN DRIVE, in the City of San Diego, between a line across said Merlin Drive 140 feet Southerly (measured along the center line of said Merlin Drive) from the intersection of the center line of said Merlin Drive with the center line of Hollywood Drive, in said City, and the Northerly line of the right-of-way of the San Diego & Arizona Railroad (Cuyamaca Branch), be improved by the construction therein and thereon of a reinforced Portland Cement Concrete Bridge (Bridge No. 4) with appurtenances and appurtenant work. That BACH AVENUE, in the City of San Diego, between a line across said Bach Avenue 200 feet Westerly (measured along the center line of said Bach Avenue) from the intersection of the center line of said Bach Avenue and the Northerly production of the center line of Sixty-fifth (65th) Street, in said City of San Diego; and a line across said Bach Avenue 500 feet Westerly (measured along the center line of said Bach Avenue) from the intersection of the center line of said Bach Avenue and the Northerly production of the center line of said Sixty-fifth (65th) Street, be improved by the construction therein and thereon of a Timber Trestie bridge (Bridge No. 5) with appurtenances and appurtenant work. That FIFTY-FOURTH (54th) STREET, in the City of San Diego, between a line across said Fifty-fourth (54th) Street 240 feet Northerly (measured along the center line of said Fifty-fourth (54th) Street) from the intersection of the center line of said Fifty-fourth (54th) Street and the Easterly production of the center line of Naranja Street, of said City and the Southerly line of the right-of-way of the San Diego & Arizona Railroad (Cuyamaca Branch), be improved by the construction therein and thereon of a reinforced Portland Cement Concrete bridge (Bridge No.6) with appurtenances and appurtenant work. That TWENTY-EIGHTH (28th) STREET, in the City of San Diego, between the Northerly line of Market Street and the Southerly line of Market Street, in said City, be improved by the construction therein and thereon of certain Portland Cement Concrete pavement; certain Portland Coment Concrete curb; certain Portland Coment Concrete sidewalk. All of said work shall be done to the extent and in the manner set forth in the plans, profiles, detail drawings and specifications therefor prepared by E. L. FREELAND, a competent person, and approved by the Board of Supervisors of San Diego County on October 17, 1927, and now on file in the Office of the Clerk of said Board of Supervisors, entitled: "Specifications for Acquisition and Improvement District No. 13 of the County of San Diego, California," a certified copy of which is also on file in the Office of the Clerk of the Common Council of the City of San Diego, California.

2. That the consent of this Common Council of the City of San Diego is hereby given to the improvement of those portions of the hereinbefore mentioned Streets, Alleys and Easements lying within the boundaries of the City of San Diego in the manner set forth in these specifications.

3. That this Common Council of the City of San Diego hereby finds and determines that the lands in the City of San Diego included within the exterior boundaries of the assessment district as shown by the Map thereof attached to the specifications, a certified copy of which is on file herein in the Office of the City Clerk of the City of San Diego, will be benefited by the proposed improvements, and hereby consents to the inclusion of said lands within the proposed assessment district, and to the assessment therefor of the property therein on the basis and percentage set forth in said specifications, or as the same may be changed by the Board of Supervisors of San Diego County in the manner set forth in the "Acquisition and Improvement Act of 1925", as amended.

4. That the said improvement set forth in said specifications is necessary and proper to complete, connect with, and render of greater use to the public, certain existing public ways in the City of San Diego, and in the County of San Diego, and that the property in said assessment district hereinbefore referred to will be specially benefited by said improvement.

5. That the consent of this common Council of the City of San Diego is hereby given to the commencement of a proceeding for said proposed improvement by the Legislative body of the County of San Diego, to-wit: the Board of Supervisors of the County of San Diego, and to the exercise of exclusive jurisdiction by the said Board of Supervisors of the County of San Diego of all proceedings necessary thereto for the purpose of consummating the same; all in accordance with the provisions of "Acquisition and Improvement Act of 1925", as amended, including amongst other things the doing of said work, the assessment of said property, the collection of said assessments and the issuance and sale of bonds to pay for said work; also the change or modification of the zones into which said district is divided, to change the percentage of the amount to be raised in each zone, to change the boundaries of the assessment district, to change or modify the grades as set forth in the plans and specifications, and to do any and all other acts permitted under the "Acquisition and Improvement Act of 1925", as amended, is as amended, in conducting said proceedings and this enumeration is not exclusive, and all other provisions of the said "Acquisition and Improvement Act of 1925", as amended, shall be carried out solely by the Board of Supervisors of San Diego County in doing said improvement.

6. That the Clerk of this Common Council, and of the City of San Diego, is hereby directed to certify and deliver a copy of this Resolution to the Clerk of San Diego County, and Ex-Officio Clerk of the Board of Supervisors of San Diego County, California.

Passed and adopted by the said Common Council of the City of San Diego, California, this 17th day of October, 1927, by the following vote, to-wit: AYES-Councilmen Dowell, McMullen and Seifert NOES-Councilmen Bruschi and Maire

ABSENT-None

L. C. MAIRE

President pro tempore of the Common Council of The City of San Diego, California. I HEREBY CERTIFY that the above and foregoing Resolution was passed by the Common Council of the said City of San Diego, at the time and by the Vote above stated.

ALLEN H. WRIGHT

(SEAL)

City Clerk of the City of San Diego, California, and Ex-Officio Clerk of the Common Council of the City of San Diego, California. By CLARK M. FOOTE, JR.,

Deputy

# RESOLUTION NO. 43304

BE IT RESOLVED by the Common Council of the City of San Diego, as follows: That the City Auditor be, and he is hereby authorized and directed to issue to Mr.J. T. Eckley, 3020 India Street, a free license to sell a patent mender called "Mendetts" for leaking kettles, aluminum ware and hot water bags.

# RESOLUTION NO. 43305

BE IT RESOLVED by the Common Council of the City of San Diego, as follows: That permission be, and it is hereby\_granted to Joe Passofumme, c/o-Troy-Hotel, to sell fruit and vegetables from a wagon at the southeast corner of Fifth and G Streets for a period of three months commencing October 27th, 1927.

# RESOLUTION NO. 43306

BE IT RESOLVED by the Common Council of the City of San Diego, as follows: That the City Auditor be, and he is hereby authorized and directed to issue to Ed. W. Moore, Box 12, Ramona, California, a free license to sell fruit, vegetables and honey raised by himself.

RESOLUTION NO. 43307

BE IT RESOLVED by the Common Council of the City of San Diego, as follows: That the City Auditor be, and he is hereby authorized and directed to issue to W. V. Doty, 3718 Cottonwood Street, a free license to sell fruit and vegetables, part of which are grown by petitioner.

#### RESOLUTION NO. 43308

BE IT RESOLVED by the Common Council of the City of San Diego, as follows: That the Women's Alliance of the First Unitarian Church, c/o Howard B. Bard, 3372 Front Street, be, and it is hereby granted permission to conduct a Rummage Sale at 921 - 26th Street, on October 14th and 15th, 1927, without the necessity of taking out the customary second-hand dealers' license.

#### RESOLUTION NO. 43309

BE IT RESOLVED by the Common Council of the City of San Diego, as follows:

That the City Auditor be, and he is hereby authorized and directed to issue to J. C. Carter, 700 Avenue C, Coronado, California, a free license to sell paper toy airplanes, printed mottos and slogans.

BE IT RESOLVED by the Common Council of the City of San Diego, as follows: That permission be, and it is hereby granted to St. Patrick's Bazaar Committee, c/o Mrs. J. W. Breen, to sell tickets at Holzwasser's for the purpose of raffling off a Hope Chest on display in Holzwasser's show window at 5th and Broadway. It is understood that all money derived from this sale is to go towards a fund for the building of a new church at Ray and DwightsStreets.

# RESOLUTION NO. 43311

BE IT RESOLVED by the Common Council of the City of San Diego, as follows: That permission be, and it is hereby granted to the Community Chest, c/o L. F. Weggenman, 7th and A Streets, to place a banner across Fifth Street, and two temporary signs across the sidewalks on Fifth Streets and A Streets, respectively, calling attention to the location of the Campaign Headquarters at 1303 Fifth Street. That the Operating Department be, and it is hereby authorized to make the mecessary inspection free of charge.

# RESOLUTION NO. 43312

BE IT RESOLVED by the Common Council of the City of San Diego, as follows: That permission be, and it is hereby granted to R. E. Hazard to install flood lights, at the curbs, in front of Block 77 and the south one half of Block 90, Middletown, to light signs on fence adjoining above property.

# R'E'SOLUTION'NO, 43313

BE IT RESOLVED by the Common Council of the City of San Diego, as follows: That permission be, and it is hereby granted to Edw. Rohde to install tributary floor drains on the first floors of the buildings located at the following addresses and under stated permits:

680 Ūnion Street, Permit #10992,

3104 National Avenue. Permit #9434.

#### RESOLUTION NO. 43314

BE IT RESOLVED by the Common Council of the City of San Diego, as follows: That the City Auditor be, and he is hereby authorized to issue regular airplane licenses to the following persons:

B. F. Mahoney Aircraft Corp. Fred Haywood, Roe M. Hamilton, James H. Parker, William E. Word,

Wm M. Freeforn.

# 3200 Barnett Ave.Airplane2482. L Street,Student Instruction4610 32nd StreetStudent Instruction1751 University AvenueStudent InstructionU.S.Marine BaseStudent Instruction4858 West Point Loma Blvd.Student Instruction.

#### RESOLUTION NO. 43315

BE IT RESOLVED by the Common Council of the City of San Diego, as follows: That the Purchasing Agent be, and he is hereby authorized and directed to advertise for bids for the construction of an Outfall and Overflow Sewer across the property of the U.S.Marine Corps Base, according to plans on file in the City Clerk's Office, under Document No. 213606.

# RESOLUTION NO. 43316

BE IT RESOLVED by the Common Council of the City of San Diego, as follows: That an extension of Sixty (60) days time from November 1, 1927, be, and it is hereby granted to M. D. Goodbody, within which to complete the contract for paving and otherwise improving Orange Avenue, 52nd Street, et al., under Resolution of Intention No. 40454, adopted January 31st, 1927, The Superintendent of Streets is hereby authorized and directed to endorse said extension of time upon the contract for the doing of the said work.

# RESOLUTION NO. 43317

BE IT RESOLVED by the Common Council of the City of San Diego, Salfordows: That Resolution No. 43095, authorizing dance hall license to Maxwell Holcombe for the last quarter of 1927 to operate the Ocean Beach Ballroom, be, and the same is hereby repealed.

That the license granted to Mr. Holcombe under the above Resolution be, and the

same is hereby revoked.

I HEREBY CERTIFY that the above and foregoing is a full, true and correct copy of Resolutions Nos. 43252, 43253, 43254, 43255, 43256, 43257, 43258, 43259, 43260, 43261, 43262, 43263, 43264, 43265, 43266, 43267, 43268, 43269, 43270, 43271, 43272, 43273, 43274, 43275, 43276, 43277, 43278, 43279, 43280, 43281, 43282, 43283, 43284, 43285, 43286, 43287, 43288, 43289, 43290, 43291, 43292, 43293, 43294, 43295, 43296, 43297, 43298, 43299, 43300, 43301, 43302, 43303, 43304, 43305, 43306, 43307, 43308, 43309, 43310, 43311, 43312, 43313, 43314, 43315, 43316, 43317, of the Resolutions of the City of San Diego, California, as adopted by the Common Council of said City on the 17th day of October, 1927.

> ALLEN H. WRIGHT City Clerk of the City of San Diego, California.

By Quques detrom Deputy. By Mrs. H.

RESOLUTION NO. 43318

BE IT RESOLVED by the Common Council of the City of San Diego, as follows: That the appeal of Leo Gaspar, filed in the Office of the City Clerk September 26th, 1927, under Document No. 212679, from the Superintendent of Streets' Assessment No. 1044, made to cover the costs and expenses—of the work done upon the Alley in Block 247, University Heights, in said City, under Resolution of Intention No. 41272, adopted by the Common Council April 11th, 1927, be, and the said appeal is hereby overruled; And the Superintendent of Streets' said Assessment No. 1044 is hereby confirmed and

and the Superintendent of Streets' said Assessment No. 1044 is hereby confirmed and approved, and the Superintendent of Streets of said City is hereby authorized and directed to attach his warrant thereto and record and issue the same in the manner and form provided by law.

BE IT RESOLVED by the Common Council of the City of San Diego, as follows: That the deed of C. K. Hudson and Blanche M. Hudson, executed in favor of the City of SanDiego, bearing date October 17, 1927, conveying to said City an easement and right of way for drain pipe purposes through, along and across the East one foot of the West 1/2 of Fourth Street closed to public use by the Common Council of The City of San Diego, adjoining and contiguous to Lots 38, 39, 40 and 41, Block 7, Fifth Street Addition, according to Map thereof No. 577, filed in the Office of the County Recorder of San Diego County, California, be, and the said deed is hereby accepted on the conditions therein expressed;

And the City Clerk of said City is hereby authorized and directed to file the said deed of record in the Office of the County Recorder of San Diego County, California, together with a certified copy of this Resolution.

#### RESOLUTION NO. 43320

BE IT RESOLVED by the Common Council of the City of San Diego, as follows: That the deed of Isaiah L. Lockhart, executed in favor of the City of San Diego, bearing date October 14, 1927, conveying to said City an easement right of way for drain pipe purposes through, along and across the West 3 feet of the East 1/2 of Fourth Street closed to public use by action of the Common Council of the City of San Diego, adjoining and contiguous to Lots 12, 13, 14 and 15, Block 6, Fifth Street Addition, according to Map thereof No. 577, filed in the Office of the County Recorder of San Diego County, California, be, and the said deed is hereby accepted on the conditions therein expressed;

And the City Clerk of said City is hereby authorized and directed to file the said deed of record in the Office of the County Recorder of San Diego County, California, together with a certified copy of this Resolution.

# RESOLUTION NO. 43321

BE IT RESOLVED by the Common Council of the City of San Diego, as follows:

That the plans, drawings, typical cross-sections and specifications for the grading, paving and otherwise improving of CAPPS STREET, between the west curb line of Ray Street and the east line of 28th Street, in the City of San Diego, California, as prepared by the City Engineer of said City, and filed in the Office of the City Clerk of said City October 15,1927, under Document No. 213607, be, and the same are hereby approved and adopted as the Official plans, drawings, typical cross-sections and specifications for doing the said work and making said improvement.

AND BE IT FURTHER RESOLVED, that that certain plat no. 1112, showing the exterior boundaries of the district of lands in said City to be included in the Assessment for the improvement of said Capps Street, within the limits above mentioned, be, and the same is hereby approved; and the City Clerk of said City is hereby directed to file said plat in the Office of the City Engineer of said City.

# RESOLUTION NO. 43322

BE IT RESOLVED by the Common Council of the City of San Diego, as follows: That the plans, drawings, typical cross-sections and specifications for the construction and installation of an ORNAMENTAL LIGHTING SYSTEM upon portions of the following named Streets and boulevard in said City, to-wit: CURTIS STREET, DUMAS STREET, ELLIOTT STREET,

FREEMAN STREET, GOLDSMITH STREET, HOMER STREET, IBSEN STREET, JAMES STREET, KINGSLEY STREET, LYTTON STREET, CLOVE STREET, PLUM STREET, WILLOW STREET, EVERGREEN STREET, LOCUST STREET, ROSECRANS STREET, and CHATSWORTH BOULEVARD, each within the limits and as particularly described and designated upon the said plans, drawings, typical cross-sections and specifications, as prepared by the City Engineer of said City and filed in the Office of the City Clerk of said City October 15, 1927, under Document No. 213603, be, and the same are hereby approved and adopted as the Official Plans, drawings, typical cross-sections and specifications for doing the said work and making said improvement.

AND BE IT FURTHER RESOLVED, that that certain plat No. 1072, showing the exterior boundaries of the district of lands in said City to be included in the assessment for the said improvement, within the limits above designated, be, and the same is hereby approved; and the City Clerk of said City is hereby directed to file said plat in the Office of the City Engineer of said City.

# RESOLUT-ION NO. 43323

BE IT RESOLVED by the Common Council of the City of San Diego, as follows: That the plans, drawings, typical cross-sections and specifications for the paving and otherwise improving of FOURTH STREET, between the north line of Lewis Street and a line drawn parallel to and distant 275 feet north from the north line of Arbor Drive; and the construction of a culvert over a PUBLIC RIGHT-OF-WAY over a portion of Fourth Street closed, between a line drawn parallel to and distant 275 feet north from the north line of Arbor Drive and the westerly production of the northerly line of Lot 12, Block 6, Fifth Street Addition, in the City of San Diego, California, as prepared by the City Engineer of said City, and filed in the Office of the City Clerk of said City October 15, 1927, under document No. 213605, be, and the same are hereby approved and adopted as the Official plans, drawings, typical cross-sections and specifications for doing the said work and making said improvement. AND BE IT FURTHER RESOLVED, that that certain plat No. 1139, showing the exterior boundaries of the district of lands in said City to be included in the assessment for the improvement of said Fourth Street and Public Right-of-Way, within the limits above mentioned, be, and the same is hereby approved; and the City Clerk of said City is hereby directed to file said plat in the Office of the City Engineer of said City.

#### RESOLUTION NO. 43324

BE IT RESOLVED by the Common Council of the City of San Diego, as follows:

That the plans, drawings, typical cross-sections and specifications for the paving and otherwise improving of 49TH STREET, between the northerly line of El Cajon Avenue and the northerly line of Belmont, in the City of San Diego, California, as prepared by the City Engineer of said City, and filed in the Office of the City Clerk of said City October 15, 1927, under Document No. 213604, be, and the same are hereby approved and adopted as the Official plans, drawings, typical cross-sections and specifications for doing the said work and making said improvement.

AND BE IT FURTHER RESOLVED, that that certain plat No. 1099, showing the exterior boundaries of the district of lands in said City to be included in the assessment for the improvement of said 49th Street, within the limits above mentioned, be, and the same is hereby approved; and the City Clerk of said City is hereby directed to file said plat in the Office of the City Engineer of said City.

BE IT RESOLVED, by the Common Council of the City of San Diego, as follows: That the plans, drawings, typical cross-sections and specifications for the paving of IBSEN STREET, between the southeasterly line of Chatsworth Boulevard and the northwesterly line of Evergreen Street, in the City of San Diego, California, as prepared by the City Engineer of said City, and filed in the Office of the City Clerk of said City October 15,1927, under Document No. 213592, be, and the same are hereby approved and adopted as the official plans, drawings, typical cross-sections and specifications for doing the said work and making said improvement.

AND BE IT FURTHER RESOLVED, that that certain plat No. 1124, showing the exterior boundaries of the district of lands in said City to be included in the assessment for the improvement of said ibsen Street, within the limits above mentioned, be, and the same is hereby approved; and the City Clerk of said City is hereby directed to file said plat in the Office of the City Engineer of said City.

RESOLUTION OF AWARD NO. 43326

47TH STREET, MENLO AVENUE, 46TH STREET, POLK AVENUE, ORANGE AVENUE, EL CAJON AVENUE, ALLEY IN BLOCK 20 FAIRMOUNT ADDITION TO CITY HEIGHTS, AND PUBLIC RIGHT-OF-WAY:

RESOLVED, that the Common Council of the City of San Diego, California, having in open session on the 17th day of October, 1927, opened, examined and publicly declared all sealed proposals or bids for the following work to be done and improvement to be made in said City, to-wit:

All the Street work and improvement described in Resolution of Intention No. 42734, adopted by the Common Council on August 29, 1927, and on file in the Office of the City Clerk of said City, for the paving and otherwise improving of 47TH STREET, MENLO AVENUE, 46TH STREET, POLK AVENUE, ORANGE AVENUE, EL CAJON AVENUE, ALLEY IN BLOCK 20 FAIRMOUNT ADDITION TO CITY HEIGHTS, and PUBLIC RIGHT-OF-WAY, in the City of San Diego, California, within the limits and as particularly described in said Resolution of Intention.

For a particular description of the work reference is hereby made to said Resolution of Intention.

The costs and expenses of said work and improvement are to be assessed upon the district which is more particularly described in said Resolution of Intention.

The said Common Council determined that serial bonds extending over a period of nine years from the second day of January next succeeding the fifteenth day of the next November following their date, bearing interest at the nate of seven per cent. per annum, shall be issued to represent assessments of twenty-five dollars or more for the expenses of said work and improvement, as provided by the Improvement Act of 1911, and amendments thereto.

For further particulars, reference is hereby made to said Resolution of Intention. Said Common Council hereby rejects all of said proposals or bids, except the next herein mentioned, and hereby awards the contract for said work or improvement to the lowest, regular, responsible bidder, to-wit: To DAVID H. RYAN at the prices named in his bid, for

said work, on file in the Office of the Clerk of said City of San Diego, to-wit:
Excavation, per cubic yard,
Embankment, per cubic yard,
Pavement, per square foot,
Sidewalk, per square_foot,
Curb, per lineal foot,
Four-inch sewer laterals, EACH,
Six-inch sewer laterals, EACH,
Water services, EACH,
Fire hydrants, together with connection to main, EACH,
Dead ends, EACH,
Six-inch concrete sewer main, laid, per lin. foot,
Six-inch water main with all appurtenances, laid, per lineal foot,\$ 1.60
Manholes, EACH,
24-inch D.S.concrete pipe culvert, laid, per lin. ft.,
36-inch S.S.concrete pipe culvert, laid, per lin. ft.,
Standard type "C" curb inlets, EACH,
The City Clerk of said City is hereby directed to cause a notice of this award to be
published twice in the Evening Tribune, a daily newspaper published and circulated in said
City, and hereby designated for that purpose by said Common Council.
Passed and adopted by the said Common Council of the said City of San Diego.
California, this 24th day of October, 1927, by the following vote, to-wit:
AYES-Councilmen Bruschi, Dowell, Maire, McMullen and Seifert

NOES-None

Q/

ABSENT-None HARRY C. CLARK President of the Common Council of the City of San Diego, California. I HEREBY CERTIFY that the above and foregoing Resolution of Award was passed by the Common Council of the said City of San Diego, at the time and by the vote above stated. ALLEN H. WRIGHT City Clerk of the City of San Diego, California, and Ex-Officio (SEAL) Clerk of the Common Council of the City of San Diego. By CLARK M. FOOTE, JR., Deputy.

#### RESOLUTION OF AWARD NO. 43327

ALLEY IN BLOCK 251, UNIVERSITY HEIGHTS AND PUBLIC

RIGHTS-OF-WAY:

RESOLVED, that the Common Council of the City of San Diego, California, having in open session on the 17th day of October, 1927, opened, examined and publicly declared all sealed proposals or bids for the following work to be done and improvement to be made in said City, to-wit:

All the Street work and improvement described in Resolution of Intention No. 42731, adopted by the Common Council on August 29, 1927, and on file in the Office of the City Clerk of said City, for the grading, paving and otherwise improving of the ALLEY IN BLOCK 251, UNIVERSITY HEIGHTS and PUBLIC RIGHT-OF-WAY, in the City of San Diego, California, within the limits and as particularly described in said Resolution of Intention.

For a particular description of the work reference is hereby made to said Resolution of Intention.

The costs and expenses of said work and improvement are to be assessed upon the district which is more particularly described in said Resolution of Intention.

The said Common Council determined that serial bonds extending over a period of nine years from the second day of January next succeeding the fifteenth day of the next November following their date, bearing interest at the rate of seven per cent. per annum, shall be issued to represent assessments of twenty-five dollars of more for the expenses of said work and improvement, as provided by the Improvement Act of 1911, and amendments thereto.

For further particulars, reference is hereby made to said Resolution of Intention. Said Common Council hereby rejects all of said proposals or bids, except the next herein mentioned, and hereby awards the contract for said work or improvement to the lowest. regular, responsible bidder, to-wit: To Lakeside Construction Co. at the prices named in its bid, for said work, on file in the Office of the Clerk of said City of San Diego, to-wit:

1.80 0.10 0.21 0.73 2.70 

The City Clerk of said City is hereby directed to cause a notice of this award to be published twice in the Evening Tribune, a daily newspaper published and circulated in said City, and hereby designated for that purpose by said Common Council.

Passed and adopted by the said Common Council of the said City of San Diego. California, this 24th day of October, 1927, by the following vote, to-wit: AYES-Councilmen Bruschi, Dowell, Maire, McMullen and Seifert NOES-None ABSENT-None

HARRY C. CLARK President of the Common Council of the City of San Diego, California. I HEREBY CERTIFY that the above and foregoing Resolution of Award was passed by the common Council of the said City of San Diego, at the time and by the vote above stated. ALLEN H. WRIGHT

City Clerk of the City of San Diego, California, and Ex-Officio Clerk of the Common Council of the City of San Diego.

By CLARK M. FOOTE, JR.

Deputy.

# RESOLUTION OF AWARD NO. 43328 ALABAMA STREET, UNIVERSITY AVENUE, MISSISSIPPI STREET, ROBINSON AVENUE AND CYPRESS AVENUE.

RESOLVED, that the common Council of the City of San Diego, California, having in open session on the 17th day of October, 1927, opened, examined and publicly declared all sealed proposals or bids for the following work to be done and improvement to be made in said city. to-wit:

All the Street work and improvement described in Resolution of Intention No. 42732. adopted by the Common council on August 29, 1927, and on file in the Office of the City Clerk of said City, for the paving and otherwise improving of ALABAMA STREET, UNIVERSITY AVENUE, MISSISSIPPI STREET, ROBINSON AVENUE AND CYPRESS AVENUE, in the City of San Diego, California, within the limits and as particularly described in said Resolution of Intention.

For a particular description of the work reference is hereby made to said Resolution of Intention.

The costs and expenses of said work and improvement are to be assessed upon the district which is more particularly described in said Resolution of Intention.

The said Common Council determined that serial bonds extending over a period of nine years from the second day of January next succeeding the fifteenth day of the next November following their date, bearing interest at the rate of seven per cent. per annum, shall be issued to represent assessments of twenty-five dollars or more for the expenses of said work and improvement, as provided by the Improvement Act of 1911, and amendments thereto.

For further particulars, reference is hereby made to said Resolution of Intention. Said Common Council hereby rejects all of said proposals or bids, except the next herein mentioned, and hereby awards the contract for said work or improvement to the lowest. regular, responsible bidder, to-wit: To GRIFFITH COMPANY at the prices named in its bid, for said work, on file in the Office of the Clerk of said City of San Diego, to wit:

said work, on file in the Office of the Cherk of said City of San Diego, to-wit:
Pavement, per square foot
Sidewalk, per square foot
Curb, per lineal foot,
Water Services, EACH,
Six-inch sewer laterals, EACH,
Six-inch sewer laterals, EACH, Four-inch water main with all appurtenances, laid, per lineal foot, \$ 1.60 Six-inch water main, with all appurtenances, laid, per lineal foot, \$ 1.90 Six-inch concrete sewer pipe, laid, per lineal foot, \$ 2.25 Dead ends, EACH, \$ 12.25
Six-inch water main, with all appurtenances, laid, per lineal foot. \$ 1.90
Six-inch concrete sewer pipe, laid, per lineal foot
Dead ends, EACH, \$ 12.25
I I I I I I I I I I I I I I I I I I I
Guard fence installed complete, per lineal foot
48-inch R.C.pipe culvert, laid, per lineal foot,
36-inch R.C.pipe culvert, laid, per lineal foot
24-inch R.C.pipe culvert, laid, per lineal foot,
18-inch R.C.pipe culvert, laid, per lineal foot
Type B2 20' curb inlets. EACH
Type "A" storm drain cleanouts. EACH
Type A2 20' curb inlets. EACH
Type "G" curb inlets, EACH,
Type G3 curb inlets. EACH
Type A2 10' curb inlets. EACH
The City Clerk of said City is hereby directed to cause a notice of this award to be
published twice in the Evening Tribune, a daily newspaper published and circulated in said
City, and hereby designated for that purpose by said Common Council.
Passed and adopted by the said Common Council of the said City of San Diego,
California, this 24th day of October, 1927, by the following vote, to-wit:
AYES-Councilmen Bruschi, Dowell, Maire, McMullen and Seifert
NOES-None
ABSENT-None
HARRY C. CLARK
President of the Common Council of the City of San Diego, California.

(SEAL)

I HEREBY CERTIFY that the above and foregoing Resolution of Award was passed by the Common Council of the said City of San Diego, at the time and by the vote above stated. ALLEN H. WRIGHT City Clerk of the City of San Diego, California, and Ex-Officio Clerk of the Common Council of the City of San Diego. (SEAL) By CLARK M. FOOTE, JR. Deputy. RESOLUTION ORDERING WORK NO. 43329 ORNAMENTAL LIGHTING SYSTEM ON THIRD STREET. RESOLVED, by the Common Council of the City of San Diego, California, that the public interest and convenience require the work hereinafter described to be done, and therefore the said Common Council hereby orders the following work to be done and improvement to be made in said City, to-wit: All the improvement described in Resolution of Intention No. 42961 adopted by the Common Council September 19, 1927, and on file in the Office of the City Clerk of said City, for the construction and installation of an ORNAMENTAL LIGHTING SYSTEM ON THIRD STREET, in said City, within the limits and as particularly described in said Resolution of Intention. For a particular description of the work reference is hereby made to said Resolution of Intention. The costs and expenses of said work and improvement are to be assessed upon the district which is more particularly described in said Resolution of Intention. The said Common Council determined that serial bonds extending over a period of nine years from the second day of January next succeeding the fifteenth day of the next November following their date, bearing interest at the rate of seven per cent. per annum, shall be issued to pepresent assessments of twenty-five dollars or more for the expenses of said work and improvement, as provided by the Improvement Act of 1911, and amendments thereto. For further particulars, reference is hereby made to said Resolution of Intention. The City Clerk of said City is hereby directed to post conspicuously for five (5) days, on or near the Council Chamber door of the said Common Council, in the manner and form required by law, a notice with specifications inviting sealed proposals or bids for doing the work ordered; and said Clerk is hereby directed to publish twice in the Evening Tribune, a daily newspaper published and circulated in said City, and hereby designated for that purpose by said Common Council a notice inviting such proposals for doing the said work, and referring to the specifications posted or on file. Passed and adopted by the Common Council of the said City of San Diego, California, this 24th day of October, 1927, by the following vote, to-wit: AYES-Councilmen Bruschi, Dowell, Maire, McMullen and Seifert NOES-None ABSENT-None HARRY C. CLARK President of the Common Council of the City of San Diego, California. I HEREBY CERTIFY that the above and foregoing Resolution Ordering Work was passed by the Common Council of the said City of San Diego, at the time and by the vote above stated. ALLEN H. WRIGHT City Clerk of the City of San Diego, California, and Ex-Officio (SEAL) Clerk of the Common Council of the City of San Diego. By CLARK M. FOOTE, JR., Deputy. RESOLUTION ORDERING WORK NO. 43330 ALLEY IN BLOCK 1. MOUNTAIN VIEW AND BLOCK 16, FAIRMOUNT ADDITION TO CITY HEIGHTS, WIGHTMAN STREET AND UNIVERSITY AVENUE. RESOLVED by the Common Council of the City of San Diego, California, that the public interest and convenience require the work hereinafter described to be done, and therefore the said Common Council hereby orders the following work to be done and improvement to be made in said City, to-wit: All the Street work and improvement described in Resolution of Intention No. 42958. adopted by the Common Council September 19, 1927, and on file in the Office of the City Clerk of said City, for the grading, paving and otherwise improving of the ALLEY IN BLOCK 1, MOUNTAIN VIEW AND BLOCK 16, FAIRMOUNT ADDITION TO CITY HEIGHTS, WIGHTMAN STREET AND UNIVERSITY AVENUE, in said City, within the limits and as particularly described in said Resolution of Intention For a particular description of the work reference is hereby made to said Resolution of Intention. The costs and expenses of said work and improvement are to be assessed upon the dis-

trict which is more particularly described in said Resolution of Intention.

The said Common Council determined that serial bonds extending over a period of nine years from the second day of January next succeeding the fifteenth day of the next November following their date, bearing interest at the rate of seven per cent. per annum, shall be issued to represent assessments of twenty-five dollars or more for the expenses of said work and improvement, as provided by the ImprovementAct of 1911, and amendments thereto.

For further particulars, reference is hereby made to said Resolution of Intention.

The City Clerk of said City is hereby directed to post conspicuously for five (5) days, on or near the Council Shamber door of the said Common Council, in the manner and form required by law, a notice with specifications inviting sealed proposals or bids for doing the work ordered; and said Clerk is hereby directed to publish twice in the Evening Tribune, a daily newspaper published and circulated in said City, and hereby designated for that purpose by said Common Council a notice inviting such proposals for doing the said work, and referring to the specifications posted or on file.

Passed and adopted by the Common Council of the said City of San Diego, California, this 24th day of October, 1927, by the following vote, to-wit: AYES-Councilmen Bruschi, Dowell, Maire, McMullen and Seifert NOES-None

ABSENT-None

) i Sta

#### HARRY C. CLARK

President of the Common Council of the City of San Diego, California. I HEREBY CERTIFY that the above and foregoing Resolution Ordering Work was passed by the Common Council of the said City of San Diego, at the time and by the vote above stated. ALLEN H. WRIGHT City Clerk of the City of San Diego, California, and Ex-Officio Clerk of the Common Council of the City of San Diego. By CLARK M. FOOTE, JR Deputy.

# RESOLUTION ORDERING WORK NO. 43331

the set of the set of the set of the

ELLISON PLACE AND PUBLIC RIGHT-OF-WAY. RESOLVED, by the Common Council of the City of San Diego, California, that the public interest and convenience require the work hereinafter described to be done, and therefore the said common council hereby orders the following work to be done and improvement to be made in said City, to-wit:

All the Street work and improvement described in Resolution of Intention No. 42959, adopted by the Common Council September 19, 1927, and on file in the Office of the City Clerk of said City, for the grading and otherwise improving of ELLISON PLACE and PUBLIC RIGHT-OF-WAY, in said city, within the limits and as particularly described in said Resolution of in tention.

For a particular description of the work reference is hereby made to said mesolution of intention.

The costs and expenses of said work and improvement are to be assessed upon the district which is more particularly described in said Resolution of Intention.

The said Common Council determined that serial bonds extending over a period of nine years from the second day of January next succeeding the fifteenth day of the next November following their date, bearing interest at the rate of seven per cent. per annum, shall be issued to represent assessments of twenty-five dollars or more for the expenses of said work and improvement, as provided by the improvement Act of 1911, and amendments thereto.

For further particulars, reference is hereby made to said Resolution of Intention.

The City Clerk of said City is hereby directed to post conspicuously for five (5) days, on or near the Council Chamber door of the said Common Council, in the manner and form required by law, a notice with specifications inviting sealed proposals or bids for doing the work ordered; and said Clerk is hereby directed to publish twice in the Evening Tribune, a daily newspaper published and circulated in said City, and hereby designated for that purpose by said Common Council a notice inviting such proposals for doing the said work, and referring to the specifications posted or on file.

Passed and adopted by the Common Council of the said City of San Diego, California, this 24th day of October, 1927, by the following vote, to-wit: AYES-Councilmen Bruschi, Dowell, Maire, McMullen and Seifert NOES- None ABSENT-None

HARRY C. CLARK President of the Common Council of the City of San Diego, California. I HEREBY CERTIFY that the above and foregoing Resolution Ordering Work was passed by the Common Council of the said City of San Diego, at the time and by the vote above stated.

ALLEN H. WRIGHT

Deputy.

(SEAL)

City Clerk of the City of San Diego, California, and Ex-Officio Clerk of the Common Council of the City of San Diego. By CLARK M. FOOTE, JR.,

RESOLUTION ORDERING WORK NO. 43332 ALABAMA STREET AND MONROE AVENUE.

RESOLVED, by the Common Council of the City of San Diego, California, that the public interest and convenience require the work hereinafter described to be done, and therefore the said Common Council hereby orders the following work to be done and improvement to be made in said City. to-wit:

All the Street work and improvement described in Resolution of Intention No. 42957, adopted by the Common Council September 19, 1927, and on file in the Office of the City Clerk of said City, for the paving and otherwise improving of ALABAMA STREET and MONROE AVENUE, in said City, within the limits and as particularly described in said Resolution of Intention.

For a particular description of the work reference is hereby made to said kesolution of Intention.

The costs and expenses of said work and improvement are to be assessed upon the district which is more particularly described in said Resolution of Intention.

The said Common Council determined that serial bonds extending over a period of nine years from the second day of January next succeeding the fifteenth day of the next November following their date, bearing interest at the rate of seven per cent. per annum, shall be issued to represent assessments of twenty-five dollars or more for the expenses of said work and improvement, as provided by the Improvement Act of 1911, and amendments thereto.

For further particulars, reference is hereby made to said Resolution of Intention. The City Clerk of said City is hereby directed to post conspicuously for five (5) days, on or near the Council Chamber door of the said Common Council, in the mamner and form required by law, a notice with specifications inviting sealed proposals or bids for doing the work ordered; and said Clerk is hereby directed to publish twice in the Evening Tribune, a daily newspaper published and circulated in said City, and hereby designated for that purpose by said Common Council a notice inviting such proposals for doing the said work, and referring to the specifications posted or on file. Passed and adopted by the Common Council of the said City of San Diego, California, this 24th day of October, 1927, by the following vote, to-wit: AYES-Councilmen Bruschi, Dowell, Maire, McMullen and Seifert NOES-None ABSENT-None HARRY C. CLARK President of the Common Council of the City of San Diego, California. I HEREBY CERTIFY that the above and foregoing Resolution Ordering Work was passed by the Common Council of the said City of San Diego, at the time and by the vote above stated. ALLEN H. WRIGHT City Clerk of the City of San Diego, California, and Ex-Officio (SEAL) Clerk of the Common Council of the City of San Diego. By CLARK M. FOOTE, JR., Deputy. RESOLUTION NO. 43333 REJECTING BIDS, AND DIRECTING CITY CLERK TO READVERTISE FOR SEALED PROPOSALS OR BIDS ON ACHILLES DRIVE, 38TH STREET AND 39TH STREET, IN THE CITY OF SAN DIEGO, CAL-IFORNIA. WHEREAS, the Common Council of the City of San Diego, California, did in open session on Monday, the 17th day of October, 1927, open, examine and publicly declare all sealed proposals or bids offered for doing the work ordered in Resolution Ordering Work No. 43015. adopted by said Common Council on September 26, 1927, where in and whereby said Common Council

did order certain work and improvement to be done and made upon ACHILLES DRIVE, 38TH STREET and 39TH STREET, in said City, within the limits described in Resolution of Intention No. 42733, adopted by the Common Council August 29, 1927, which Resolution is by reference there to incorporated herein and made a part hereof; and WHEREAS, this Common Council deems it for the public good to reject all proposals or bids offered for doing said work, NOW, THEREFORE, BE IT RESOLVED by the Common Council of the City of San Diego, as follows: That the Common Council hereby rejects all of the proposals and bids offered for doing the said work described in said Resolution Ordering Work No. 43015, and more particularly described in Resolution of Intention No. 42733. AND BE IT FURTHER RESOLVED, that the City Clerk of said City be, and he is hereby authorized and directed to readvertise notice calling for sealed proposals or bids for doing the work described in said Resolution No. 43015 ordering the improvement work on said ACHILLES DRIVE, 38TH STREET and 39TH STREET, as in the first instance. That said readvertising shall be done and made in strict conformity to the orders and directions contained in said Resolution No. 43015 ordering work, and for the time and in the manner and in the newspaper in said Resolution No. 43015 particularly designated and ordered. Passed and adopted by the said Common Council of the said City of San Diego, California, this 24th day of October, 1927, by the following vote, to-wit: AYES-Councilmen Bruschi, Dowell, Maire, McMullen and Seifert NOES-None ABSENT-None HARRY C. CLARK President of the Common Council of the City of San Diego, California. I HEREBY CERTIFY that the above and foregoing Resolution was passed by the Common Council of the said City of San Diego, at the time and by the vote, above stated. ALLEN H. WRIGHT City Clerk of the City of San Diego, California, and Ex-Officio Clerk of the Common Council of the City of San Diego. (SEAL) By CLARK M. FOOTE, JR. Deputy. RESOLUTION OF INTENTION NO. 43334 IBSEN STREET. RESOLVED, that it is the intention of the Common Council of the City of San Diego, California, to order the following work to be done and improvement to be made in said City, to-wit: That portions of IBSEN STREET, in said City, between the southeasterly line of chatsworth Boulevard and the northwesterly line of Evergreen Street, be paved with a twoinch asphalt concrete wearing surface laid upon a four-inch asphalt concrete base. All of the said work hereinbefore generally described shall be constructed in the manner, at the locations, within the limits, of the materials, and of the dimensions as shown upon and in accordance with the plans, profiles, drawings, typical cross-sections and specifications therefor contained in Document No. 213592, on file in the Office of the City Clerk of said City, and copies of which are on file in the Office of the City Engineer of said City, and by this reference thereto all said plans, profiles, drawings, typical cross-sections and specifications are made a part hereof. The said Common Council hereby determines and declares that serial bonds shall be issued to represent each assessment of twenty-five dollars or more remaining unpaid after

issued to represent each assessment of twenty-five dollars or more remaining unpaid after the full expiration of thirty days from the date of the warrant, to represent the expenses of said work and improvement. Said serial bonds shall extend over a period of nine years from the second day of January next succeeding the fifteenth day of the next November following their date, and an even annual proportion of the principal sum thereof shall be payable by coupon on the second day of January every year after the fifteenth day of the next November following their date until the whole is paid. Said bonds shall bear interest at the rate of seven per cent. per annum, interest payable semi-annually by coupon, on all sums unpaid until the whole of said principal and interest are paid. Said bonds shall be issued and the principal and interest thereof shall be paid under and in pursuance of the Improvement Act of 1911, and amendments thereto.

That the contemplated work and improvement hereinbefore mentioned is in the opinion of said Common Council of more than local and ordinary public benefit, and the expenses of such work and improvement are made chargeable upon the district hereinafter described, and said Common Council does hereby declare said district to be the district benefited by said work and improvement. and to be assessed to pay the costs and expenses thereof. Said district is described as follows, to-wit: All that real property in the said City of San Diego included within the exterior boundary lines of said district, as shown upon that certain plat No. 1124, indicating the exterior boundary lines of such district, which plat, approved by the Common Council, is on file in the Office of the City Engineer of said City; excepting therefrom all public streets, roads, alleys, avenues and highways. Reference is hereby made to said plat for a particular description of such district. NOTICE IS HEREBY GIVEN, that on Monday, the 21st day of November, 1927, at 10:00 o'clock A.M. in the Council Chamber of the City Hall of said The City of San Diego, any and all persons having any objections to the proposed work or improvement may appear before said Common Council and show cause why said proposed improvement should not be carried out in accordance with this Resolution.

That the Clerk of said City be, and he is hereby directed to cause this Resolution of Intention to be published twice in the Evening Tribune, a daily newspaper published and circulated in said City, and hereby designated for that purpose by the Common Council.

2/

and the second

That the Street Superintendent of said City shall, after the adoption of this Resolution of Intention, cause to be conspicuously posted along the line of said contemplated work or improvement, at not more than three hundred feet in distance apart, but not less than three in all, notices of the passage of this Resolution of Intention, and when the work to be done is only upon an entire crossing or intersection, or any part thereof, he shall cause such notices to be conspicuously posted in front of each quarter block or irregular block liable to be assessed, and when the work is chargeable upon a district, he shall cause such notices to be conspicuously posted upon all open Streets within such district at not more than three hundred feet in distance apart on each Street so posted; all in the time, form and manner required by law; and the reupon said Superintendent of Streets shall cause to be filed in the Office of the City Clerk of said City, an affidavit showing the posting of said notices of improvement.

The Common Council does not deem it advisable that the Clerk mail copies of the Notice of Improvement to owners or reputed owners, and he is not required to mail the same.

All of the herein proposed work shall be done in pursuance of an Act of the Legislature of the State of California, designated as the "Improvement Act of 1911," approved April 7, 1911, and amendments thereto. Passed and adopted by the said Common Council of the said City of San Diego, California, this 24th day of October, 1927, by the following vote, towit; AYES-Councilmen Bruschi, Dowell, Maire, McMullen and Seifert NOES-None ABSENT-None

President of the Common Council of the City of San Diego, California. I HEREBY CERTIFY that the above and foregoing Resolution of Intention was passed by the Common Council of the said City of San Diego, at the time and by the vote above stated. ALLEN H. WRIGHT

City Clerk of the City of San Diego, California, and Ex-Officio Clerk of the Common Council of the City of San Diego. By CLARK M. FOOTE, JR.,

HARRY C. CLARK

Deputy.

(SEAL)

(SEAL)

#### RESOLUTION OF INTENTION NO. 43335 CAPPS STREET

RESOLVED, that it is the intention of the Common Council of the City of San Diego, California, to order the following work to be done and improvement to be made in said Uity, to-wit:

That portions of Capps Street, in said City, between the west curb line of Ray Street and the east line of 28th Street, be graded, and paved with a two-inch asphalt concrete wearing surface laid upon a four-inch asphalt concrete base, and that cement concrete curbs, and cement concrete sidewalks be constructed therein.

All of the said work hereinbefore generally described shall be constructed in the manner, at the locations, within the limits, of the materials, and of the dimensions as shown upon and in accordance with the plans, profiles, drawings, typical cross-sections and specifications therefor contained in Document No. 213607, on file in the office of the City Clerk of said City, and copies of which are on file in the Office of the fity Engineer of said City, and by this reference thereto all said plans, profiles, drawings, typical crosssections and specifications are made a part hereof.

The said Common Council here by determines and declares that serial bonds shall be issued to represent each assessment of twenty-five dollars or more remaining unpaid after the full expiration of thirty days from the date of the warrant, to represent the expenses of said work and improvement. Said serial bonds shall extend over a period of nine years from the second day of January next succeeding the fifteenth day of the next November following their date, and an even annual proportion of the principal sum thereof shall be payable by coupon on the second day of January every year after the fifteenth day of the next November following their date until the whole is paid. Said bonds shall bear interest at the rate of seven per cent. per annum, interest payable semi-annually by coupon, on all sums unpaid until the whole of said principal and interest are paid. Said bonds shall be issued and the principal and interest thereof shall be paid under and in pursuance of the Improvement Act of 1911, and amendments thereto.

That the contemplated work and improvement hereinbefore mentioned is in the opinion of said Common Council of more than local and ordinary public benefit, and the expenses of such work and improvement are made chargeable upon the district hereinafter described, and said Common Council does hereby declare said district to be the district benefited by said work and improvement, and to be assessed to pay the costs and expenses thereof. Said district is described as follows, to-wit: All that real property in the said City of San Diego included within the exterior boundary lines of said district, as shown upon that certain plat No. 1112, indicating the exterior boundary lines of such district, which plat, approved by the Common Council, is on file in the Office of the City Engineer of said City; excepting therefrom all public streets, roads, alleys, avenues and highways. Reference is hereby made to said plat for a particular description of such district.

NOTICE IS HEREBY GIVEN, that on Monday, the 21st day of November, 1927, at 10:00 o'clock A.M. in the Council Chamber of the City Hall of said The City of San Diego, any and all persons having any objections to the proposed work or improvement may appear before said Common Council and show cause why said proposed improvement should not be carried out in accordance with this Resolution.

That the Clerk of said City be, and he is hereby directed to cause this Resolution of Intention to be published twice in the Evening Tribune, a daily newspaper published and circulated in said City, and hereby designated for that purpose by the Common Council.

That the Street Superintendent of said City shall, after the adoption of this Resolution of Intention, cause to be conspicuously posted along the line of said contemplated work or improvement, at not more than three hundred feet in distance apart, but not less than three in all, notices of the passage of this Resolution of Intention, and when the work to be done is only upon an entire crossing or intersection, or any part thereof, he shall cause such notices to be conspicuously posted in front of each quarter block or irregular block liable to be assessed, and when the work is chargeable upon a district, he shall cause such notices to be concpicuously posted upon all open Streets within such district at not more than three hundred feet in distance apart on each Street so posted; all in the time, form and manner required by law; and thereupon said Superintendent of Streets shall cause to be filed in the Office of the City Clerk of said City, an affidavit showing the posting of said notices of improvement.

The Common Council does not deem it advisable that the Clerk mail copies of the Notice of Improvement to owners or reputed owners, and he is not required to mail the same.

All of the herein proposed work shall be done in pursuance of an Act of the Legislature of the State of California, designated as the "Improvement Act of 1911," approved April 7, 1911, and amendments thereto.

Passed and adopted by the said Common Council of the said City of San Diego, California, this 24th day of October, 1927, by the following vote, to-wit: AYES-Councilmen Bruschi, Dowell, Maire, McMullen and Seifert NOES-None ABSENT-None

HARRY C. CLARK

President of the Common Council of the City of San Diego, California. I HEREBY CERTIFY that the above and foregoing Resolution of Intention was passed by the Common Council of the said City of San Diego, at the time and by the vote above stated. ALLEN H. WRIGHT City Clerk of the City of San Diego, California, and Ex-Officio

Clerk of the Common Council of the City of San Diego.

By CLARK M. FOUTE, JR.,

Deputy.

#### RESOLUTION OF INTENTION NO. 43336 49TH STREET.

RESOLVED, that it is the intention of the Common Council of the City of San Diego,

California, to order the following work to be done and improvement to be made in said City, to-wit:

That portions of 49TH STREET, in said City, between the northerly line of El Cajon Avenue and the northerly line of Belmont, be paved with a two-inch asphalt concrete wearing surface laid upon a four-inch asphalt concrete base, and that cement concrete sidewalks, cast iron water main, connections, fittings and appurtenances, and copper water service connections and appurtenances be constructed therein.

All of the said work hereinbefore generally described shall be constructed in the manner, at the locations, within the limits, of the materials, and of the dimensions as shown upon and in accordance with the plans, profiles, drawings, typical cross-sections and specifications therefor contained in Document No. 213604, on file in the office of the City Clerk of said City, and copies of which are on file in the Office of the City Engineer of said City, and by this reference thereto all said plans, profiles, drawings, typical cross-sections and specifications are made a part hereof.

The said Common Council hereby determines and declares that serial bonds shall be issued to represent each assessment of twenty-five dollars or more remaining unpaid after the full expiration of thirty days from the date of the warrant, to represent the expenses of said work and improvement. Said serial bonds shall extend over a period of nine years from the second day of January next succeeding the fifteenth day of the next November following their date, and an even annual proportion of the principal sum thereof shall be payable by coupon on the second day of January every year after the fifteenth day of the next November following their date until the whole is paid. Said bonds shall bear interest at the rate of seven per cent. per annum, interest payable semi-annually by coupon, on all sums unpaid until the whole of said principal and interest are paid. Said bonds shall be issued and the principal and interest thereof shall be paid under and in pursuance of the Improvement Act of 1911, and amendments thereto.

That the contemplated work and improvement hereinbefore mentioned is in the opinion of said Common Council of more than local and ordinary public benefit, and the expenses of such work and improvement are made chargeable upon the district hereinafter described, and said Common Council does hereby declare said district to be the district benefited by said work and improvement, and to be assessed to pay the costs and expenses thereof. Said district is described as follows, to-wit: All that real property in the said City of San Diego included within the exterior boundary lines of said district, as shown upon that certain plat No. 1099, indicating the exterior boundary lines of such district, which plat, approved by the Common Council, is on file in the Office of the City Engineer of said City; excepting therefrom all public streets, roads, alleys, avenues and highways. Reference is hereby made to said plat for a particular description of such district.

NOTICE IS HEREBY GIVEN, that on Monday, the 21st day of November, 1927, at 10:00 o'clock A.M. in the Council Chamber of the City Hall of said The City of San Diego, any and all persons having any objections to the proposed work or improvement may appear before said Common Council and show cause why said proposed improvement should not be carrieddout in accordance with this resolution.

That the Clerk of said City be, and he is hereby directed to cause this Resolution of Intention to be published twice in the Evening Tribune, a daily newspaper published and circulated in said City, and hereby designated for that purpose by the Common Council.

That the Street Superintendent of said City shall, after the adoption of this Resolution of Intention, cause to be conspicuously posted along the line of said contemplated work or improvement, at not more than three hundred feet in distance apart, but not less than three in all, notices of the passage of this Resolution of Intention, and when the work to be done is only upon an entire crossing or intersection, or any part thereof, he shall cause such notices to be conspicuously posted in front of each quarter block or irregular block liable to be assessed, and when the work is chargeable upon a district, he shall cause such notices to be conspicuously posted upon all open Streets within such district at not more than three hundred feet in distance apart on each Street so posted; all in the time, form and manner required by law; and thereupon said Superintendent of Streets shall cause to be filed in the Office of the City Clerk of said City, an affidavit showing the posting of said notices of improvement.

Notice of Improvement to owners or reputed owners, and he is not required to mail the same. All of the herein proposed work shall be done in pursuance of an Act of the Legislature of the State of California, designated as the "Improvement Act of 1911," approved April 7, 1911, and amendments thereto.

Passed and adopted by the said Common Council of the said City of San Diego, California, this 24th day of October, 1927, by the following vote, to-wit: AYES-Councilmen Bruschi, Dowell, Maire, McMullen and Seifert NOES+None ABSENT-None HARRY C. CLARK President of the Common Council of the City of San Diego, California I HEREBY CERTIFY that the above and foregoing Resolution of Intention was passed by the Common Council of the said City of San Diego, at the time and by the vote above stated. ALLEN H. WRIGHT City Clerk of the City of San Diego, California, and Ex-Officio Clerk of the Common Council of the City of San Diego. (SEAL) By CLARK M. FOOTE, JR., Deputy. RESOLUTION OF INTENTION NO. 43337 FOURTH STREET AND PUBLIC RIGHT-OF-WAY. RESOLVED, that it is the intention of the Common Council of the City of San Diego, California, to order the following work to be done and improvement to be made in said City, to-wit: That portions of FOURTH STREET, in said City, between the north line of Lewis Street and a line drawn parallel to and distant 275 feet north from the north line of Arbor Drive, be paved with a two-inch Warrenite Bitulithic wearing surface laid upon a four-inch asphalt concrete base, and that cement concrete curbs, cement concrete sidewalks, cement concrete curb inlet and appurtenances, corrugated iron pipe culvert, connections, fittings and appurtenances, cement concrete sewer laterals and appurtenances, cast iron sewer laterals and appurtenances, cast iron water main, connections, fittings and appurtenances, cast iron gate valve, valve box and cover, and copper water service connections and appurtenances be constructed therein;

That a commutat into pie

That a corrugated iron pipe culvert, connections, fittings and appurtenances be constructed in, over and across a PUBLIC RIGHT-OF-WAY, in said City, over a portion of Fourth Street closed, between a line drawn parallel to and distant 275 feet north from the north line of Arbor Drive, and the westerly production of the northerly line of Lot 12, Block 6, Fifth Street Addition.

Reference is hereby made to the Warrenite License Agreement of the Warren Brothers Company of Boston, Massachusetts, dated July 10, 1923, and on file in the Office of the City Clerk of the City of San Diego, under Document No. 152433.

All of the said work hereinbefore generally described shall be constructed in the manner, at the locations, within the limits, of the materials, and of the dimensions as shown upon and in accordance with the plans, profiles, drawings, typical cross-sections and specifications therefor contained in Document No. 213605, on file in the Office of the City Clerk of said City, and copies of which are on file in the Office of the City Engineer of said City, and by this reference thereto all said plans, profiles, drawings, typical cross-sections and specifications are made a part hereof.

The said Common Council hereby determines and declares that serial bonds shall be issued to represent each assessment of twenty-five dollars or more remaining unpaid after the full expiration of thirty days from the date of the warrant, to represent the expenses of said work and improvement. Said serial bonds shall extend over a period of nine years from the second day of January next succeeding the fifteenth day of the next November following their date, and an even annual proportion of the principal sum thereof shall be payable by coupon on the second day of January every year after the fifteenth day of the next November following their date until the whole is paid. Said bonds shall bear interest at the rate of seven per cent. per annum, interst payable semi-annually by coupon, on all sums unpaid until the whole of said principal and interest are paid. Said bonds shall be issued a and the principal and interest thereof shall be paid under and in pursuance of the Improvement Act of 1911, and amendments thereto.

That the contemplated work and improvement hereinbefore mentioned is in the opinion of said Common Council of more than local and ordinary public benefit, and the expenses of such work and improvement are made chargeable upon the district hereinafter described, and said Common Council does hereby declare said district to be the district benefited by said work and improvement, and to be assessed to pay the costs and expenses thereof. Said district is described as follows, to-wit: All that real property in the said City off San Diego included within the exterior boundary lines of said district, as shown upon that certain plat No. 1139, indicating the exterior boundary lines of such district, which plat, approved by the Common Council, is on file in the Office of the City Engineer of said City; excepting therefrom all public streets, roads, alleys, avenues and highways. Reference is hereby made to said plat for a particular description of such district.

NOTICE IS HEREBY GIVEN, that on Monday, the 21st day of November, 1927, at 10:00 o'clock A.M. in the Council Chamber of the City Hall of said The City of San Diego, any and all persons having any objections to the proposed work or improvement may appear before said Common Council and show cause why said proposed improvement should not be carried out in accordance with this Resolution.

That the Clerk of said City be, and he is hereby directed to cause this Resolution of Intention to be published twice in the Evening Tribune, a daily newspaper published and <u>&irculated</u> in said City, and hereby designated for that purpose by the Common Council.

That the Street Superintendent of said City shall, after the adoption of this Resolution tion of Intention, cause to be conspicuously posted along the line of said contemplated work or improvement, at not more than three hundred feet in distance apart, but not less than three in all, notices of the passage of this Resolution of Intention, and when the work to be done is only upon an entire crossing or intersection, or any part thereof, he shall cause such notices to be conspicuously posted in front of each quarter block or irregular block liable to be assessed, and when **the wo**rk is chargeable upon a district, he shall cause such notices to be conspicuously posted upon all open Streets within such district at not more than three hundred feet in distance apart on each Street so posted; all in the Time, form and manner required by law; and thereupon said Superintendent of Streets ahall cause to be filed in the Office of the City Clerk of said City, an affidavit showing the posting of said notices of improvement.

The Common Council does not deem it advisable that the Clerk mail copies of the Notice of Improvement to owners or reputed owners, and he is not required to mail the same.

All of the herein proposed work shall be done in pursuance of an Act of the Legislature of the State of California, designated as the "Improvement Act of 1911," approved April 7, 1911, and amendments thereto.

Passed and adopted by the said Common Council of the said City of San Diego, California, this 24th day of October, 1927, by the following vote, to-wit: AYES-Councilmen Bruschi, Dowell, Maire, McMullen and Seifert NOES-None ABSENT-None

HARRY C. CLARK President of the Common Council of the City of San Diego, California. I HEREBY CERTIFY that the above and foregoing Resolution of Intention was passed by the Common Council of the said City of San Diego, at the time and by the vote above stated. ALLEN H. WRIGHT City Clerk of the City of San Diego, California, and Ex-Officio Clerk of the Common Council of the City of San Diego. (SEAL) By CLARK M. FOOTE, JR., Deputy. **RESOLUTION OF INTENTION NO. 43338** ORNAMENTAL LIGHTING SYSTEM ON CURTIS STREET, DUMAS STREET, ELLIOTT STREET, FREEMAN STREET, GOLDSMITH STREET, HOMER STREET, IBSEN STREET, JAMES STREET, KINGSLEY STREET, LYTTON STREET, ROSECRANS STREET, CHATSWORTH BOULEVARD, CLOVE STREET, PLUM STREET, WILLOW STREET, EVERGREEN STREET AND LOCUST STREET. RESOLVED, that it is the intention of the Common Council of the City of San Diego, California, to order the following work to be done and improvement to be made in said City, to-wit:

That an ORNAMENTAL LIGHTING SYSTEM, consisting of reinforced cement concrete lighting standards, pressed steel lighting standards, cement concrete foundations, cement concrete island, globes, refractors, lamps, canopies, safety coils, cables, metal conduits, wires, pot-heads, fittings and appurtenances, be constructed in, over and across the following Streets and boulevard in said City, to-wit:

CURTIS STREET, between Rosecrans Street and Chatsworth Boulevard; DUMAS STREET, between Rosecrans Street and Chatsworth Boulevard;

ť,

( 7-13 ELLIOTT STREET, between Rosecrans Street and Chatsworth Boulevard; FREEMAN STREET, between Rosecrans Street and Chatsworth Boulevard; GOLDSMITH STREET, between Rosecrans Street and Chatsworth Boulevard; HOMER STREET, between Rosecrans Street and Chatsworth Boulevard; IBSEN STREET, between Rosecrans Street and Chatsworth Boulevard; JAMES STREET, between Rosecrans Street and Chatsworth Boulevard; KINGSLEY STREET, between Rosecrans Street and Chatsworth Boulevard; LYTTON STREET, between Rosecrans Street and Chatsworth Boulevard; CLOVE STREET, between Rosecrans Street and Chatsworth Boulevard; PLUM STREET, between Curtis Street and Chatsworth Boulevard; WILLOW STREET, between Curtis Street and Chatsworth Boulevard; EVERGREEN STREET, between Curtis Street and Coldsmith Street; EVERGREEN STREET, between Curtis Street and Lytton Street; DOCUST STREET, between Curtis Street and Lytton Street;

ROSECRANS STREET, between the southeasterly production of the southwesterly line of Curtis Street, and Lytton Street; and

CHATSWORTH BOULEVARD, between the southwesterly line of Curtis Street produced northwesterly, and Lytton Street;

Also, as a part of said work, the removal of the existing standards between the above described limits.

All of the said work hereinbefore generally described shall be constructed in the manner, at the locations, within the limits, of the materials, and of the dimensions and shown upon and in accordance with the plans, profiles, drawings, typical cross-sections and specifications therefor contained in Document No. 213603, on file in the Office of the City Clerk of said City, and copies of which are on file in the Office of the City Engineer of said City, and by this reference thereto all said plans, profiles, drawings, typical cross-sections are made a part hereof.

The said Common Council hereby determines and declares that serial bonds shall be issued to represent each assessment of twenty-five dollars or more remaining unpaid after the full expiration of thirty days from the date of the warrant, to represent the expenses of said work and improvement. Said serial bonds shall extend over a period of nine years from the second day of January next succeeding the fifteenth day of the next November following their date, and an even annual proportion of the principal sum thereof shall be payable by coupon on the second day of January every year after the fifteenth day of the next November following their date until the whole is paid. Said bonds shall bear interest at the rate of seven per cent. per annum, interest payable semi-annually by coupon, on all sums unpaid until the whole of said principal and interest are paid. Said bonds shall be issued and the principal and interest thereof shall be paid under and in pursuance of the Improvement Act of 1911, and amendments thereto.

That the contemplated work and improvement hereinbefore mentioned is in the opinion of said Common Council of more than local and ordinary public benefit, and the expenses of such work and improvement are made chargeable upon the district hereinafter described, and said Common Council does hereby declare said district to be the district benefited by said work and improvement, and to be assessed to pay the costs and expenses thereof. Said district is described as follows, to-wit: All that real property in the said City of San Diego included within the exterior boundary lines of said district, as shown upon that certain plat No. 1072, indicating the exterior boundary lines of such district, which plat, approved by the Common Council, is on file in the Office of the City Engineer of said City; excepting therefrom all public Streets, roads, alleys, avenues and highways. Reference is hereby made to said plat for a particular description of such district.

NOTICE IS HEREBY GIVEN, that on Monday, the 21st day of November, 1927, at 10:00 o'clock A.M. in the Council Chamber of the City Hall of said The City of San Diego, any and all persons having any objections to the proposed work or improvement may appear before said Common Council and show cause why said proposed improvement should not be carried out in accordance with this Resolution.

That the Clerk of said City be, and he is hereby directed to cause this Resolution of Intention to be published twice in the Evening Tribune, a daily newspaper published and circulated in said City, and hereby designated for that purpose by the Common Council.

That the Street Superintendent of said City shall, after the adoption of this Resolution of Intention, cause to be conspicuously posted along the line of said contemplated work or improvement, at not more than three hundred feet in distance apart, but not less than three in all, notices of the passage of this Resolution of Intention, and when the work to be done is only upon an entime crossing or intersection, or any part thereof, he shall cause such notices to be conspicuously posted in front of each quarter block or irregular block liable to be assessed, and when the work is chargeable upon a district, he shall cause such notices to be conspicuously posted upon all open streets within such district at not more than three hundred feet in distance apart on each Street so posted; all in the time, form and manner required by law; and the reupon said Superintendent of Streets shall cause to be filed in the Office of the City Clerk of said City, an affidavit showing the posting of said notices of improvement. The Common Council does not deem it advisable that the Clerk mail copies of the Notige of Improvement to owners or reputed owners, and he is not required to mail the same. All of the herein proposed work shall be done in pursuance of an Act of the Legisla-ture of the State of California, designated as the "Improvement Act of 1911," approved April 7, 1911, and amendments there to. Passed and adopted by the said Common Council of the said City of San Diego, California, this 24th day of October, 1927, by the following vote, to-wit: AYES- Councilmen Bruschi, Dowell, Maire, McMullen and Seifert NOES-None ABSENT-None HARRY C. CLARK President of the Gommon Council of the City of San Diego, California. I HEREBY CERTIFY that the above and foregoing Resolution of Intention was passed by the Common Council of the said City of San Diego, at the time and by the vote above stated. ALLEN H. WRIGHT City Clerk of the City of San Diego, California, and Ex-Officio Clerk of the Common Council of the City of San Diego. (SEAL) By CLARK M. FOOTE, JR. Deputy. RESOLUTION NO. 43339 GRANTING ALFRED HI, BARLOW PERMISSION TO PAVE A PORTION OF COUNTRY CLUB DRIVE BY PRIVATE CONTRACT. BE IT RESOLVED by the Common Council of the City of San Diego, as follows:

That in accordance with the petition filed under Document No. 213022 in the Office of the City Clerk of said City on October 4, 1927, permission is hereby granted to Alfred H. Barlow to pave COUNTRY CLUB DRIVE, between the southerly end of Exchange Place and Country Club Heights; also the continuation of said COUNTRY CLUB DRIVE south and east in Country Club Heights a distance of 194.01 feet, and ROMERO DRIVE, for a distance of 233.69 feet, in the City of San Diego, California, by private contract; said pavement to be not less than six (6) inchesthick; and said work to be done in accordance with specifications to be furnished by the City Engineer of said City;

Provided, that as part of said work, said property owners shall construct and install sufficient and proper fences, guards and barriers to safeguard said Street, and shall also construct all necessary conduits, drains, pipes, catch-basins and gutters for the proper drainage of said Street. between said points.

In case any electric poles or apparatus, or any public service pipes or conduits are encountered in the course of said private improvement, the person making such improvement shall serve notice upon the person, company or corporation owning or controlling such public utilities, to lower, remove or protect the same before such private improvement shall be made.

That all of said work shall be done under the direction and to the satisfaction of the Superintendent of Streets of said City, and all surplus dirt shall be deposited at the places designated by said Superintendent of Streets.

That said work shall be commenced on or before the 1st day of November, 1927, and shall be fully completed on or before the 1st day of May, 1928. Passed and adopted by the said Common Council of the said City of San Diego,

Passed and adopted by the said Common Council of the said City of San Diego, California, this 24th day of October, 1927, by the following vote, to-wit: AYES-Councilmen Bruschi, Dowell, Maire, McMullen and Seifert NOES-None ABSENT-None

HARRY C. CLARK President of the Common Council of the City of San Diego, California. I HEREBY CERTIFY that the above and foregoing Resolution was passed by the Common Council of the said City of San Diego, at the time and by the vote above stated. ALLEN H. WRIGHT

(SEAL)

City Clerk of the City of San Diego, California, and Ex-Officio Clerk of the Common Council of said City. By CLARK M. FOOTE, JR.,

Deputy.

### RESOLUTION NO. 43340

BE IT RESOLVED by the Common Council of the City of San Diego, as follows:

That the Diagram of the property affected or benefited by the work of improvement to be done on Alley in Block 39, La Jolla Park, paving, in said City of San Diego, as described in Resolution of Intention No. 41889, and to be assessed to pay the expenses thereof, which said diagram has been made by the City Engineer of the City of San Diego, California, pursuant to directions from this Common Council, and which said diagram is dated October 21st, 1927, be, and the same is hereby approved.

And the Clerk of said City is directed at the same time of this approval, to certify the fact and date thereof, and to immediately deliver said diagram so certified to the Superintendent of Streets of said City.

### RESOLUTION NO. 43341

BE IT RESOLVED by the Common Council of the City of San Diego, as follows:

That the Diagram of the property affected or benefited by the work of improvement to be done on Elliott Street and Rosecrans Street, paving, in said City of San Diego, as described in Resolution of Intention No. 41750, and to be assessed to pay the expenses the reof, which said diagram has been made by the City Engineer of the City of San Diego, California, pursuant to directions from this Common Council, and which said diagram is dated Oftober 21st, 1927, be and the same is hereby approved.

And the Clerk of said City is directed at the same time of this approval, to certify the fact and date thereof, and to immediately deliver said diagram so certified to the Superintendent of Streets of said City.

### RESOLUTION NO. 43342

BE IT RESOLVED by the Common Council of the City of San Diego, as follows: That Resolution No. 42881, adopted by the Common Council on September 12, 1927, approving the plans submitted under Document No. 209147 for the improvement of the ALLEY IN BLOCK 4, WATKINS & BIDDLE'S ADDITION, in said City, and Resolution of Intention No. 42892, adopted by the Common Council on September 12, 1927, for the improvement of said Alley in Block 4, Watkins & Biddle's Addition, be, and the said Resolutions are hereby repealed, and the proceedings taken subsequent thereto are hereby abandoned.

### RESOLUTION NO. 43343

BE IT RESOLVED by the Common Council of the City of San Diego, as follows: That the City Engineer is hereby directed to furnish the Common Council with a diagram of the property affected and benefited by the work and improvement on Hickory Street, Chestnut Street, Whitman St., et al., paving, as particularly described in Resolution of Intention No. 42332 and to be assessed to pay the expenses thereof.

#### RESOLUTION NO. 43344

BE IT RESOLVED by the Common Council of the City of San Diego, as follows: That the City Engineer is hereby directed to furnish the Common Council with a diagram of the property affected and benefited by the work and improvement on Paving Hill Street Cornish Drive, Cordova St., et al., as particularly described in Resolution of Intention No. 42334 and to be assessed to pay the expenses thereof.

### RESOLUTION NO. 43345

BE IT RESOLVED by the Common Council of the City of San Diego, as follows: That the City Engineer is hereby directed to furnish this Common Council with plans, drawings, typical cross-sections and specifications for the paving, with Warrenite pavement, of POLK AVENUE, between 35th Street and Chamoune Avenue, in said City.

That said City Engineer is further directed to prepare a plat showing the exterior boundaries of the district of lands in said City to be affected and benefited by, and to be assessed to pay the costs and expenses of said improvement. R E S O L U T I O N NO. 43346 BE IT RESOLVED by the Common Council of the City of San Diego, as follows: That Kettner Boulevard, from the north line of A Street to the south line of B Street, be, and it is hereby declared to be a boulevard, thus making said Kettner Boulevard a boulevard from the south line of B to the southeasterly line of Andrews Street. The Manager of Operation is hereby instructed to have the proper signs placed at the intersections of A and B with said Kettner Boulevard.

#### RESOLUTION NO. 43347

BE IT RESOLVED by the Common Council of the City of San Diego, as follows: That the San Diego Consolidated Gas and Electric Company be, and it is hereby authorized and directed to install 600 c.p. arc lights at the following locations: 42nd & Orange SW corner Texas and Wightman Sts.

42nd & Orange, SW corner Upas St., and Kettner Blvd. 46th St., and Franklin Ave. 30th & K Sts. north intersection.

Texas and Wightman Sts. 33rd and Ash Sts. Sheridan Ave., and Fern Pass Change Allison and Reed to Allison and Thomas

N

## RESOLUTION NO. 43348

BE IT RESOLVED by the Common Council of the City of San Diego, as follows: That the City Auditor be, and he is hereby authorized and directed to issue to E. S. Nunnally, 2510 Market Street, a free license to sell novelties on the Streets outside the congested district.

### RESOLUTION NO. 43349

BE IT RESOLVED by the Common Council of the City of San Diego, as follows: That the City Auditor be, and he is hereby authorized and directed to issue to MAW. E. Benbough a regular paid license to operate the Ocean Beach Ballroom, at Newport and Abbott Street, for the last quarter of 1927; providing, that Mr. Maxwell Holcombe does not manage or operate said dance hall during the period mentioned.

#### RESOLUTION NO. 43350

BE IT RESOLVED by the Common Council of the City of San Diego, as follows: That permission be, and it is hereby granted to the Thursday Club to hold a parade on Friday, October 28, 1927, subject to regulation by the Police Department.

### RESOLUTION NO. 43351

BE IT RESOLVED by the Common Council of the City of San Diego, as follows: That permission be, and it is hereby granted to the Palace Theatre to carry advertising signs on automobiles advertising their shows, providing that the size and subject matter of these signs meets with the approval of the Chief of Police.

### RESOLUTION NO. 43352

BE IT RESOLVED by the Common Council of the City of San Diego, as follows: That permission be, and it is hereby granted to the County Board of Supervisors to install an alarm system between the Office of the County Tax Collector, Front and C Streets, and the Sheriff's Office on the southwest corner of the same intersection, using overhead wires in accordance with General Ofder No. 64 of the California Railroad Commission, and subject to inspection by the City Electrician.

### RESOLUTION NO. 43353

BE IT RESOLVED by the Common Council of the City of San Diego, as follows: That the City Auditor be, and he is hereby authorized and directed to issue to the Church of God a free license to conduct a Rummage Sale and Bazar at 3034 Imperial Avenue on the 2nd, 3rd, 4th and 5th of November, 1927.

### RESOLUTION NO. 43354

BE IT RESOLVED by the Common Council of the City of San Diego, as follows: That the City Auditor be, and he is hereby authorized and directed to issue to the St. Patrick's Bazaar of carnival on October 25th, 26th and 27th, 1927 in the Tent at University Avenue and Grim Street. This license is granted with the understanding that all wheels of fortune and raffles, etc., will comply with State and City Regulations; and all proceeds will go towards a building fund for the erection of a new Church at 30th and Dwight Streets.

### RESOLUTION NO. 43355

BE IT RESOLVED by the Common Council of the City of San Diego, as follows: That the City Auditor be, and he is hereby authorized to issue to the Craft's Greater shows, a blanket license for a fee of \$100.00 to show at 8th and Island Avenue for seven days beginning November 21st, 1927. This fee is to cover all concessions for the period mentioned.

Permission is also given for these Shows to use their own electrical installation, and equipment, with free inspection by the Electrical Department.

### RESOLUTION NO. 43356

BE IT RESOLVED by the Common Council of the City of San Diego, as follows: That permission be, and it is hereby granted to the DeWitt C. Mitchell Post No. 201, to conduct a carnival on November 10th, 11th, 12th, 1927, on Fairmount Avenue between University and Orange Avenues, for the purpose of creating a building fund for the American Legion Post No. 201. Permission is given to operate merchandise and candy wheels, etc., providing that all amusement devices meet the requirements of State and City Regulations; also, to conduct dancing on a specially constructed platform; also, to close Fairmount Avenue between University and Orange Avenues between the hours of 7 and 12 P.M. on the dates mentioned; also, to receive free inspection from all Departments interested.

BE IT RESOLVED by the Common Council of the City of San Diego, as follows: That permission be, and it is hereby granted to Mrs. Susie Denham, 275 Elizabeth Street, and Mrs. Nora G. Baisly, 279 Elizabeth Street, to install a joint system of sewage disposal through a Septic Tank and drain tiles, subject to the approval of the City Health Department.

### RESOLUTION NO. 43358

BE IT RESOLVED by the Common Council of the City of San Diego, as follows. That permission be, and it is here by granted to Charles P. Brenner, 1806 Linwood Street, to build a two story duplex on the east portion of Lots 11 and 12, Block 38, Middletown Addition.

That Ordinance No. 10492 of the Ordinances of the City of San Diego, entitled, "An Ordinance incorporating certain territory in the City of San Diego, California, into "A" Zone, as defined by Ordinance No. 8924 of the Ordinances of said City and amendments thereto." approved April 21st, 1926, insofar as the terms and provisions of said Ordinance relate to the property above mentioned, be, and the same is hereby suspended.

### RESOLUTION NO. 43359 DIRECTING NOTICE OF FILING OF ASSESSMENT AND OF THE TIME AND PLACE OF HEARING THEREOF.

RESOLVED, by the Common Council of the City of San Diego, California:

That the City Clerk of said City be, and he is hereby, authorized and directed to give notice of the filing by the Superintendent of Streets of said City of his assessment No. 1065, made to cover the costs and expenses of the work done upon Grove Street in said City, under Resolution of Intention No. 40921, adopted March 14, 1927, by said Council and also of the time and the place, to be therein fixed by said Clerk, when all persons interested in said work or assessment will be heard by said Common Council, by posting, mailing and publishing such notice in manner and form required by law, requiring all persons interested therein and feeling aggrieved thereby, to file in writing their appeals therefrom, prior to the day fixed for said hearing. Such notice shall be published twice in the EVENING TRIBUNE, a newspaper published and circulated daily in said City (except Sunday) and hereby designated for that purpose. The first publication of such notice shall be not less than fifteen (15) days before the time fixed for such hearing.

### RESOLUTION NO. 43360 DIRECTING NOTICE OF FILING OF ASSESSMENT AND OF

THE TIME AND PLACE OF HEARING THEREOF.

That the City Clerk of said City be, and he is hereby, authorized and directed to give notice of the filing by the Superintement of Streets of said City of his assessment No. 1061, made to cover the costs and expenses of the work done upon Island Avenue in said City, under Resolution of Intention No. 41891, adopted June 6, 1927, by said Council and also of the time and the place, to be therein fixed by said Clerk, when all persons interested in said work or assessment will be heard by said Common Council, by posting, mailing and publishing such notice in manner and form required by law, requiring all persons interested therein and feeling aggrieved thereby, to file in writing their appeals therefrom, prior to the day fixed for said hearing. Such notice shall be published twice in the EVENING TRIBUNE, a newspaper published and circulated daily in said City (except Sunday) and hereby designated for that purpose. The first publication of such notice shall be not less than fifteen (15) days before the time fixed for such hearing.

> RESOLUTION NO. 43361 DIRECTING NOTICE OF FILING OF ASSESSMENT AND OF THE TIME AND PLACE OF HEARING THEREOF.

RESOLVED, by the Common Council of the City of San Diego, California: That the City Clerk of said City be, and he is hereby, authorized and directed to give notice of the filing by the Superintendent of Streets of said City of his assessment No. 1062, made to cover the costs and expenses of the work done upon Alley, Block 201, University Heights and University Avenue in said City, under Resolution of Intention No. 40701, adopted February 21, 1927, by said Council and also of the time and the place, to be therein fixed by said Clerk, when all persons interested in said work or assessment will be heard by said Common Council, by posting, mailing and publishing such notice in manner and form required by law, requiring all persons interested therein and feeling aggrieved thereby, to file in writing their appeals therefrom, prior to the day fixed for said hearing. such notice shall be published twice in the EVENING TRIBUNE, a newspaper published and circulated daily in said City (except Sunday) and hereby designated for that purpose. The first publication of such notice shall be not less than fifteen (15) days before the time fixed for such hearing.

### RESOLUTION NO. 43362

DIRECTING NOTICE OF FILING OF ASSESSMENT AND OF THE TIME AND PLACE OF HEARING THEREOF.

RESOLVED, by the Common Council of the City of San Diego, California: That the City Clerk of said City be, and he is hereby, authorized and directed to give notice of the filing by the Superintendent of Streets of said City of his assessment No. 1960, made to cover the costs and expenses of the work done upon Dwight Street in said City, under Resolution of Intention No. 41271, adopted April 11, 1927, by said Council and also of the time and the place, to be therein fixed by said Clerk, when all persons interested in said work or assessment will be heard by said Common Council, by posting, mailing and publishing such notice in manner and form required by law, requiring all persons interested therein and feeling aggrieved thereby, to file in writing their appeals therefrom, prior to the day fixed for said hearing. Such notice shall be published twice in the EVENING TRIBUNE, A newspaper published and circulated daily in said City (except Sunday) and hereby designated for that purpose. The first publication of such notice shall be not less than fifteen (15) days before the time fixed for such hearing.

> R E S O L U T I O N NO. 43363 DIRECTING NOTICE OF FILING OF ASSESSMENT AND OF THE TIME AND PLACE OF HEARING THEREOF.

RESOLVED, by the Common Council of the City of San Diego, California: That the City Clerk of said City be, and he is hereby, authorized and directed to give notice of the filing by the Superintendent of Streets of said City of his assessment No. 1065, made to cover the costs and expenses of the work done upon Emerald Street, Felspar street, Garnet Street, Allison Street, Hornblend Street, Grand Avenue, Thomas Avenue, Cass Street, Bayard Street, Ocean Boulevard, and the Alleys in Blocks 156, 157, 190, 191, 192, 193, 194, 195, 224, 225, 226, 227, 228, 229, 260 and 261, Pacific Beach in said City, under Kesolution of Intention No. 40455, adopted January 31, 1927, by said Council and also of the time and the place, to be therein fixed by said Clerk, when all persons interested in said work or assessment will be heard by said Council, by posting, mailing and publishing such notice in manner and form required by law, requiring all persons interested therein and feeling aggrieved thereby, to file in writing their appeals therefrom, prior to the day fixed for said hearing. Such notice shall be published twice in the EVENING TRIBUNE, a newspaper published and circulated daily in said City (except Sunday) and hereby designated for that purpose. The first publication of such notice shall be not less than fifteen (15) days before the time fixed for such hearing.

### R E S O L U T I O N NO. 43364 DIRECTING NOTICE OF FILING OF ASSESSMENT AND OF THE TIME AND PLACE OF HEARING THEREOF.

RESOLVED, by the Common Council of the City of San Diego, California:

That the City Clerk of said City be, and he is hereby, authorized and directed to give notice of the filing by the Superintendent of Streets of said City of his assessment No. 1063, made to cover the costs and expenses of the work done upon Alley, Block 213, University Heights in said City, under Resolution of Intention No. 40595, adopted February 14, 1927, by said council and also of the time and the place, to be therein fixed by said Clerk, when all persons interested in said work or assessment will be heard by said Common Council, by posting mailing and publishing such notice in manner and form required by law, requiring all persons interested therein and feeling aggrieved thereby, to file in writing their appeals therefrom, prior to the day fixed for said hearing. Such notice shall be published twice in the EVENING TRIBUNE, a newspaper published and circulated daily in said City (except Sunday) and hereby designated for that purpose. The first publication of such notice shall be not less than fifteen (15) days before the time fixed for such hearing.

### RESOLUTION NOL 43365

BE IT RESOLVED by the Common Council of the City of San Diego, as follows: That Resolution No. 42606, adopted August 15th, 1927, adopting the plans and specifications and approving the plat of assessment district for paving 17TH STREET, and Resolution of Intention No. 42612, adopted August 15th, 1927, for paving and otherwise improving said street, be, and the same are hereby repealed and all subsequent proceedings taken thereunder are hereby abandoned.

### RESOLUTION NO. 43366

BE IT RESOLVED by the Common Council of the City of San Diego, as follows: That a majority of the members of the Common Council of the City of San Diego be, and they are hereby authorized and empowered to enter into an agreement with the San Diego and Arizona Railway Company, a corporation, wherein and whereby the San Diego and Arizona hailway Company grants to the City of San Diego permission to construct, reconstruct, maintain and operate two (2) eighteen-inch pipe lines for conveying water, over and across the right of way of the San Diego and Arizona Railway Company, opposite Engr. Survey Sta. 1093+04.65, near Lakeside, in the County of San Diego, State of California.

#### RESOLUTION NO. 43367

BE IT RESOLVED by the Common Council of the City of San Diego, as follows: That a leave of absence of thirty (30) days, starting October 19th, 1927, be, and it is hereby granted to Mr. Geo. W. Marston, Park Commissioner, with permission to leave the State

### RESOLUTION NO. 43368

BE IT RESOLVED by the Common Council of the City of San Diego, as follows: That the Building Inspector be, and he is hereby authorized and directed to refuse building permits for an oil station on the corner of 2nd and Laurel Streets, unless same are specially authorized by this Common Council.

#### RESOLUTION NO. 43369

BE IT RESOLVED by the Common Council of the City of San Diego, as follows: That the City Auditor be, and he is hereby authorized and directed to issue to H. A. Wilson, 953 - 39th Street, a free license to demonstrate and sell a pocket radio on the Street, subject to regulation by the Police Department.

#### RESOLUTION NO. 43370

BE IT RESOLVED by the Common Council of the City of San Diego, as follows: That Resolution No. 41182, adopted April 4th, 1927, be, and the same is hereby repealed.

That Ordinance No. 10716 of the Ordinances of the City of San Diego, entitled "An Ordinance incorporating certain territory in Burlingame and other additions, in the City of San Diego, California into "A" Zone, as defined by Ordinance No. 8924 of the Ordinances of said City and amendments thereto", approved September 29th, 1926, insofar as the terms and provisions of said Ordinance relate to the south seventy-four (74) feet of Lots 1 and 2, Block A, Burlingame, owned by Banman Bros. 722 - 5th Street, be, and the same is hereby suspended.

### RESOLUTION NO. 43371

BE IT RESOLVED by the Common Council of the City of San Diego, as follows:

That the work heretofore performed by the Mission Beach Company, consisting of concrete sidewalk in Bayside Walk and San Fernando Place, be, and the same is hereby accepted, as recommended by the Manager of Operation under Document No. 213705.

BE IT RESOLVED by the Common Council of the City of San Diego, as follows: That the work done by private contract, consisting of the constructing of pavement and the placing of water and sewer mains and ornamental lights on Udal, Voltaire, Whittier, Xenophon and Younge Streets, be, and the same is hereby accepted, as recommended by the Street Superintendent under Document No. 213834.

#### $\mathbf{R} \in \mathbf{S} \cap \mathbf{L} \cup \mathbf{T} \cap \mathbf{N} \cap \mathbf{N} \cap \mathbf{A}$

BE IT RESOLVED by the Common Council of the City of San Diego, as follows: That P. Willis, Presidio Drive and Arista Street, be, and he is hereby granted a temporary permit, to expire April 30th, 1928, to maintain a temporary office on Lot 1, Block A, Presidio Hills Subdivision. This building is to be used as a tract office for the period of time mentioned.

#### RESOLUTION NO. 43374

SUSTAINING APPEALS AND MODIFYING DIAGRAM AND ASSESS-MENT - SASSAFRAS STREET, COLUMBIA STREET, THORN STREET AND STATE STREET.

BE IT RESOLVED by the Common Council of the City of San Diego, as follows: That the appeal of Ed C. Hall, filed in the Office of the City Clerk October 5,1927, under Document No. 213074; and the appeal of Guy L. Clark, filed in the Office of the vity Clerk October 4, 1927, under Document No. 213009, each from the Superintendent of Streets. Assessment No. 1047, made to cover the costs and expenses of the work done upon SASSAFRAS STREET, COLUMBIA STREET, THORN STREET and STATE STREET, in said City, under Resolution of Intention No. 40854, adopted by the Common Council March 7, 1927, be, and the said appeals are and each of them is hereby sustained.

BE IT FURTHER RESOLVED, that the Superintendent of Streets be, and he is hereby ordered and directed to modify and correct the diagram of the property affected and benefited by the work and improvement, as described in Resolution of Intention No. 40854, adopted by the Common Council March 7, 1927, in the following particulars, to-wit: Change the lot and parcel of land represented on said diagram by Assessment No. 13

to conform to the following description, to-wit:

The easterly 50 feet of Lot 7, Block 134, Middletown Addition;

Change the lot and parcel of land represented on said diagram by Assessment No. 14 to conform to the following description, to-wit:

The easterly 50 feet of Lot 8, Block 134, Middletown Addition;

Change the lot and parcel of land represented on said diagram by Assessment No. 29 to conform to the following description, to-wit:

The northwesterly 35 feet of the northeasterly 50 feet of Lot 11, Block 135, Middletown Addition;

That Assessment No. 62 shall represent the westerly 50 feet of Lot 8. Block 134. Middletown Addition;

That Assessment No. 63 shall represent the southeasterly 15 feet of Lot 11, Block 135, Middletown Addition;

That Assessment No. 64 shall represent the westerly 50 feet of Lot 7, Block 134, Middletown Addition.

AND BE IT FURTHER RESOLVED, that the Superintendent of Streets' said Assessment No.

1047, be, and the same is hereby modified in the following particulars, to-wit: The amount represented by Assessment No. 13 is changed from \$ 472.97 to \$ 274.89; The amount represented by Assessment No. 14 is changed from \$ 123.96 to \$ 100.34; The amount represented by Assessment No. 29 is changed from \$ 32.87 to \$ 18.07; Assess the lands represented by Assessment No. 62 for the sum of \$ 198.08; Assess the lands represented by Assessment No. 63 for the sum of \$ 14.80;

Assess the lands represented by Assessment No. 64 for the sum of \$ 23.62;

AND BE IT FURTHER RESOLVED, that the said Duperintendent of Streets of said city be, and he is hereby authorized and directed to amend and modify the diagram and original assessment No. 1047 to conform to the modifications thereof as hereinabove determined.

Passed and adopted by the said Common Council of the said wity of San Diego, California, this 24th day of October, 1927, by the following vote, to-wit: AYES-Councilmen Bruschi, Dowell, Maire, McMullen and Seifert NOES-None

ABSENT-None

### HARRY C. CLARK

President of the Common Council of the City of San Diego, California. I HEREBY CERTIFY that the above and foregoing Resolution was passed by the Common Council of the said City of San Diego, at the time and by the vote, above stated.

(SEAL)

# ALLEN H. WRIGHT City Clerk of the City of San Diego, California, and Ex-Officio Clerk of the Common Council of the City of San Diego. By CLARK M. FOOTE, JR

Deputy.

### RESOLUT:ION NO. 43375

CONFIRMING DIAGRAM AND ASSESSMENT NO. 1047 - SASSAFRAS

AND OTHER STREETS.

BE IT RESOLVED by the Common Council of the City of San Diego, as follows:

That the Superintendent of Streets' diagram and Assessment No. 1047, made to cover the costs and expenses of the work done upon SASSAFRAS STREET, COLUMBIA STREET, THORN STREET and STATE STREET, in said City, under Resolution of Intention No. 40854, adopted by the Common Council March 7, 1927, as corrected and modified by Resolution No. 43374. be, and the said diagram and assessment are hereby confirmed and approved as so corrected and modified;

And the Superintendent of Streets is hereby authorized and directed to attach his warrant to the said assessment and record and issue the same in the manner and form required by law.

I HEREBY CERTIFY that the above and foregoing is a full, true and correct copy of Resolutions Nos. 43318, 43319, 43320, 43321, 43322, 43323, 43324, 43325, 43326, 43327, 43328 43329, 43330, 43331, 43332, 43333, 43334, 43335, 43336, 43337, 43338, 43339, 43340, 43341, 43342, 43343, 43344, 43345, 43346, 43347, 43348, 43349, 43350, 43351, 43352, 43353, 43354, 43355, 43356, 43357, 43358, 43359, 433601, 43361, 43362, 43363, 43364, 43365, 43366, 43367, 43368, 43369, 43370, 43371, 43372, 43373, 43374, 43375, of the Resolutions of the City of San Diego, California, as adopted by the Common Council of said City on the 24th day of October, 1927,

ALLEN H. WRIGHT

City Clerk of the City of San Diego, California. just M Wadstrom Deputy. By mrs. H.

R E S O L U T I O N (NO. 43376 BE IT RESOLVED by the Common Council of the City of San Diego, as follows: That the Legal Department of the City of San Diego be, and it is hereby authorized to aid and co-operate in all particulars in the bringing of an appropriate action or proceeding in the proper civil court to determine at the earliest date the validity and legal effect of Ordinance No. 11066, passed by the Common Council on May 21st, 1927, providing for consolidation of the Offices of City and County Assessors and City and County Tax Collectors.

#### RESOLUTION NO. 43377

~ <u>5</u>

->

BE IT RESOLVED by the Common Council of the City of San Diego, as follows: That the Mayor be and he is hereby authorized to appoint a committee not to exceed fifteen in number to take up and consider the entire matter of the proposed consolidation of the Offices of City Assessor and City Tax Collector with the offices of the County Assessor and County Tax Collector, and to recommend as to the proper plans and methods of procedure to carry such consolidation into effect, and to act further with the Common Council in an advisory capacity.

I HEREBY CERTIFY that the above and foregoing is a full, true and correct copy of Resolutions Nos. 43376, 43377, of the Resolutions of the City of San Diego, California, as adopted by the Common Council of said City on the 27th day of October, 1927. ALLEN H. WRIGHT

City Clerk of the City of San Diego, California.

Lugust M. Wadstrom Deputy.

R E S O L U T I O N NO. 43378 CONFIRMING THE SUPERINTENDENT OF STREET'S ASSESSMENT NO. 1051 FOR WORK UPON E STREET IN THE CITY OF SAN DIEGO, CALIFORNIA, UNDER RESOLUTION OF INTENTION NO. 41949.

Notice of the time and place fixed for the hearing of appeals in the matter of Assessment No. 1051, made by the Superintendent of Streets of said City to cover the cost and expenses of the work done upon E Street in said City, under Resolution of Intention No. 41949, adopted by the Common Council on the 13th day of June, 1927, having been duly given and made in the manner required by law, and the legal time for filing such appeals and the time fixed for hearing thereon having passed and elapsed, and no appeals in the matter of said assessment having been filed, and the Common Council being satisfied with the correctness of said assessment; NOW THEREFORE,

BE IT RESOLVED by the Common Council of the City of San Diego, that the said Assessment No. 1051 of the said Superintendent of Streets made to cover the cost and expenses of the work done upon E Street within the limits as described in said Resolution of Intention No. 41949, be, and the same is hereby approved and confirmed, and the Superintendent of streets is hereby authorized to attach his warrant thereto and record the same in the manner and form required by law. Said warrant shall bear date of this order.

> R E S O L U T I O N NO. 43379 CONFIRMING THE SUPERINTENDENT OF STREETS' ASSESSMENT NO. 1053 FOR WORK UPON ALLEY IN BLOCK 64, OLIVE HILL AND PORTION OF LOT 35, BLOCK M, TERALTA, AND MONROE AVENUE IN THE CITY OF SAN DIEGO, CALIFORNIA, UNDER RESOLUTION OF INTENTION NO. 40702.

Notice of the time and place fixed for the hearing of appeals in the matter of Assessment No. 1053, made by the Superintendent of Streets of said City to cover the cost and expenses of the work done upon Alley in Block 64, Olive Hill and Portion of Lot 35, Block M, Teralta, and Monroe Avenue in said City, under Resolution of Intention No. 40702, adopted by the Common Council on the 21st day of February, 1927, having been duly given and made in the manner required by law, and the legal time for filing such appeals and the time fixed for hearing thereon having passed and elapsed, and no appeals in the matter of said assessment having been filed, and the Common Council being satisfied with the correctness of said ass-

essment; NOW THEREFORE.

BE IT RESOLVED by the Common Council of the City of San Diego, that the said Assessment No. 1053 of the said Superintendent of Streets made to cover the cost and expenses of the work done upon Alley in Block 64, Olive Hill and portion of Lot 35, Block M, Teralta, and Monroe Avenue within the limits as described in said Resolution of Intention No. 40702, be, and the same is hereby approved and confirmed, and the Superintendent of Streets is hereby authorized to attach his warrant thereto and record the same in the manner and form required by law. Said warrant shall bear date of this order.

#### RESOLUTION NO. 43380

CONFIRMING THE SUPERINTENDENT OF STREETS! ASSESSMENT NO. 1056 FOR WORK UPON SAN ANTONIO AVENUE IN THE CITY OF SAN DIEGO, CALIFORNIA, UNDER RESOLUTION OF INTEN-TION NO. 40596.

Notice of the time and place fixed for the hearing of appeals in the matter of Assessment No. 1056, made by the Superintendent of Streets of said City to cover the cost and expenses of the work done upon San Antonio Avenue in said City, under Resolution of Intention No. 40596, adopted by the Common Council on the 14th day of February, 1927, having been duly given and made in the manner required by law, and the legal time for filing such appeals and the time fixed for hearing thereon having passed and elapsed, and no appeals in the matter of said assessment having been filed, and the Common Council being satisfied with the correctness of said assessment; NOW THEREFORE.

BE IT RESOLVED by the Common Council of the City of San Diego, that the said Assessment No. 1056 of the said Superintendent of Streets made to cover the cost and expenses of the work done upon San Antonio Avenue within the limits as described in said Resolution of Intention No. 40596, be, and the same is hereby approved and confirmed, and the Superintendent of Streets is hereby authorized to attach his warrant thereto and record the same in the manner and form required by law. Said warrant shall bear date of this order.

BE IT RESOLVED by the Common Council of the City of San Diego, as follows: That the proposed assessment of the total amount of the costs and expenses of the work or improvement of furnishing electric current for the lighting of MISSION BOULEVARD, between the southerly extremity of said Mission Boulevard and the southerly line of San Fernando Place, in Mission Beach, in the City of San Diego, California, together with the maintenance of the brackets, wires, conduits and lamps on said Mission Boulevard between the points above mentioned, made and filed with the Clerk of said Common Council by the City Engineer of said City of San Diego, and which said proposed assessment is contained in the document entitled: "Engineer's Report on Mission Beach Lighting District No. 2", filed October 1, 1927, in the office of said City Clerk, be, and the same is hereby confirmed.

AND BE IT FURTHER RESOLVED, that the report of said City Engineer, heretofore made and filed with the Clerk of said Common Council, being contained in said document hereinabove referred to, be, and the same hereby is **a**dopted as a whole.

#### RESOLUTION NO. 43382

BE IT RESOLVED by the Common Council of the City of San Diego, as follows: That the appeal of Barney Johnson et al, filed in the Office of the City Clerk October 27th, 1927, under Document No. 214063; and the appeal of Hilda A. Stark, filed in the Office of the City Clerk October 26th, 1927, under Document No. 213975, from the Superintendent of Streets' assessment No. 1052, made to cover the costs and expenses of the work done upon the Alley in Block 3, Blair's Highland Addition, in said City, under Resolution of Intention No. 41338, adopted by the Common Council April 18th, 1927, be, and the said appeals are hereby overruled;

And the Superintendent of Streets' said Assessment No. 1052 is hereby confirmed and approved, and the Superintendent of Streets of said City is hereby authorized and directed to attach his warrant thereto and record and issue the same in the manner and form provided by law.

### RESULUTION NO. 43383

BE IT RESOLVED by the Common council of the City of San Diego, as follows:

That the plans, drawings, typical cross-sections and specifications for the grading, paving and curbing of the ALLEY IN BLOCK 195, UNIVERSITY HEIGHTS, between the north line of University Avenue and the south line of Lincoln Avenue, in the City of San Diego, California, as prepared by the City Engineer of said City, and filed in the Office of the City Clerk of said City October 22, 1927, under Document No. 213855; be, and the same are hereby approved and adopted as the official plans, drawings, typical cross-sections and specifications for doing the said work and making said improvement.

AND BE IT FURTHER RESOLVED, that that certain plat No. 1118, showing the exterior boundaries of the district of lands in said City to be included in the assessment for the improvement of said Alley, within the limits above mentioned, be, and the same is hereby approved; and the City Clerk of said City is hereby directed to file said plat in the Office of the City Engineer of said City.

### RESOLUTION NO. 43384

BE IT RESOLVED by the Common Council of the City of San Diego, as follows: That the plans, drawing, s typical cross-sections and specifications for the grading, paving and otherwise improving of the ALLEY IN BLOCK 75, UNIVERSITY HEIGHTS, between the southeasterly line of Mission Avenue and the northerlyline of Meade Avenue, in the City of San Diego, California, as prepared by the City Engineer of said City, and filed in the Office of the City Clerk of said City October 22, 1927, under Document No. 213862, be, and the same are hereby approved and adopted as the official plans, drawings, typical cross-sections and specifications for doing the said work and making said improvement.

AND BE IT FURTHER RESOLVED, that that certain plat No. 1108, showing the exterior boundaries of the district of lands in said City to be included in the assessment for the improvement of said Alley, within the limits above mentioned, be, and the same is hereby approved; and the City Clerk of said City is hereby directed to file said plat in the Office of the City Engineer of said City.

### RESOLUTION NO. 43385

BE IT RESOLVED by the Common Council of the City of San Diego, as follows: That the plans, drawings, typical cross-sections and specifications for the grading, paving and otherwise improving of the ALLEY IN BLOCK 11 UNIVERSITY HEIGHTS AND BLOCK 11 UNIVERSITY HEIGHTS SUBDIVISION OF PUEBLO LOT 1113, between the north line of Madison Avenue and the south line of Adams Avenue, in the City of San Diego, California, as prepared by the City Engineer of said City, and filed in the Office of the City Clerk of said City October 22, 1927, under Document No. 213858, be, and the same are hereby approved and adopted as the official plans, drawings, typical cross-sections and specifications for doing the said work and making said improvement. AND BE IT FURTHER RESOLVED, that that certain plat No. 816, showing the exterior boundaries of the district of lands in said City to be included in the assessment for the improvement of said Alley, within the limits above mentioned, be, and the same is hereby approved; and the City Clerk of said City.

### RESOLUTION NO. 43386

BE IT RESOLVED by the Common Council of the City of San Diego, as follows: That the plans, drawings, typical cross-sections and specifications for the grading, paving and otherwise improving of the ALLEY IN BLOCK 63 SHERMAN'S SUBDIVISION OF BLOCK 63 SHERMAN'S ADDITION, AND THE UNNUMBERED BLOCK IN LINCOLN PARK, lying East of and adjacent to Block 63 Sherman's Subdivision of Block 63 Sherman's Addition, in the City of San Diego, California, as prepared by the City Engineer of said City, and filed in the Office of the City Clerk of said City October 22, 1927, under Document No. 213859, be, and the same are hereby approved and adopted as the Official plans, drawings, typical cross-sections and specifications for doing the said work and making said improvement.

. . .

AND BE IT FURTHER RESOLVED, that that certain plat No. 1140, showing the exterior boundaries of the district of lands in said City to be included in the assessment for the improvement of said Alley, be, and the same is hereby approved; and the City Clerk of said City is hereby directed to file said plat in the Office of the City Engineer of said City.

. . . . . .

. . . . . . . .

. . . . .

BE IT RESOLVED by the Common Council of the City of San Diego, as follows: That the plans, drawings, typical cross-sections and specifications for the grading, paving and otherwise improving of the ALLEY IN GRANDVIEW ADDITION AND BLOCK 53 C.L. CARR'S SUBDIVISION, between the east line of 27th Street and the west line of 28th Street; and of 28TH STREET, between the easterly production of the north and south lines of the Alley in Grandview Addition and Block 53 C. L. Carr's Subdivision, in the City of San Diego, California, as prepared by the City Engineer of said City, and filed in the Office of the City Clerk of said City October 22, 1927, under Document No. 213860, be, and the same are hereby approved and adopted as the official plans, drawings, typical cross-sections and specifications for doing the said work and making said improvement.

AND BE IT FURTHER RESOLVED that that certain plat No. 1135, showing the exterior boundaries of the district of lands in said City to be included in the assessment for the improvement of said Alley and 28th Street, within the limits above mentioned, be, and the same is hereby approved; and the City Clerk of said City is hereby directed to file said plat in the Office of the City Engineer of said City.

#### RESOLUTION NO. 43388

A.S.

BE IT RESOLVED by the Common Council of the City of San Diego, as follows: That the plans, drawings, typical cross-sections and specifications for the paving and otherwise improving of SUNSET CLIFFS BOULEVARD, between the southwesterly line of Newport Avenue and the southeasterly production of the southwesterly line of Point Loma Avenue, in the City of San Diego, California, as prepared by the City Engineer of said City, and filed in the Office of the City Clerk of said City October 22, 1927, under Document No. 213857, be and the same are hereby approved and adopted as the Official plans, drawings, typical crosssections and specifications for doing the said work and making said improvement.

AND BE IT FURTHER RESOLVED, that that certain plat No. 1129, showing the exterior boundaries of the district of lands in said City to be included in the assessment for the improvement of said Sunset Cliffs Boulevard, within the limits above mentioned, be, and the same is hereby approved; and the City Clerk of said City is hereby directed to file said plat in the Uffice of the City Engineer of said City.

# RESOLUTION NO. 43389

BE IT RESOLVED by the Common Council of the City of San Diego, as follows: That the plans, drawings, typical cross-sections and specifications for the grading, paving and otherwise improving of WHITTIER STREET, EDITH LANE, WILLOW STREET, WESTCLIFFE PLACE, ROSECRANS STREET and PUBLIC RIGHTS-OF-WAY over portions of Lots in WESTCLIFFE, in said City, each within the limits and as particularly described and designated upon the said plans, drawings, typical cross-sections and specifications, as prepared by the City Engineer of said City, and filed in the Office of the City Clerk of said City October 22, 1927, ander Document No. 213861, be, and the same are hereby approved and adopted as the official plans, drawings, typical cross-sections and specifications for doing the said work and making said improvement.

AND BE IT FURTHER RESOLVED, that that certain plat No. 1068, showing the exterior boundaries of the district of lands in said City to be included in the assessment for the said improvement, be, and the same is hereby approved; and the City Clerk of said City is hereby directed to file said plat in the office of the City Engineer of said City.

### RESOLUTION OF AWARD NO. 43390

EL CAJON AVENUE, WINONA AVENUE, 51ST STREET, ESTRELLA AVENUE AND PUBLIC RIGHTS-OF-WAY.

RESOLVED, that the Common Council of the City of San Diego, California, having in open session on the 24th day of October, 1927, opened, examined and publicly declared all sealed proposals or bids for the following work to be done and improvement to be made in said City, to-wit:

All the Street work and improvement described in Resolution of Intention No. 42830, adopted by the Common Council September 6, 1927, and on file in the Office of the City Clerk of said City, for the grading, paving and otherwise improving of EL CAJON AVENUE, WINONA AVENUE, 51ST STREET, ESTRELLA AVENUE, and PUBLIC RIGHTS-OF-WAY, in said City, within the limits and as particularly described in said Resolution of Intention.

For a particular description of the work reference is hereby made to said Resolution of Intention.

The costs and expenses of said work and improvement are to be assessed upon the district which is more particularly described in said Resolution of Intention.

The said common Council determined that serial bonds extending over a period of nine years from the second day of January next succeeding the fifteenth day of the next November following their data has ning into mut at the next of seven new cont and the next November

following their date, bearing interest at the rate of seven per cen	
issued to represent assessments of twenty-five dollars or more for	the expenses of said work
and improvement, as provided by the improvement Act of 1911, and am	
For further particulars, reference is hereby made to said	Resolution of Intention.
Said Common Council hereby rejects all of said proposals o	
herein mentioned, and hereby awards the contract for said work or in	
regular, responsible bidder, to-wit: To BERT NOBLE at the prices name	
work, on file in the office of the Clerk of said City of San Diego.	
Excavation, per cubic yard,	
Encavation, per dubic yard,	
Embankment, per cubic yard,	· · · · · · · · · · · · · · · · · · ·
Pavement, per square foot,	0.22
Surfacing, per square foot,	\$ 0.08
Sidewalk, per square foot,	
Curb, per lineal foot,	0.60
Water services, EACH,	\$ 25.00
Sixteen-inch Class CC water pipe, with all appurtenances,	· • •
laid per lineal foot,	\$ 4.45
Six-inch Class CC water pipe, with all appurtenances,	
laid, per lineal foot,	••••••••••••••••••••••••••••••••••••••
24-inch concrete pipe culvert, laid, per lin. ft	•••••\$ 3.75
Thirty-inch concrete pipe culvert, laid, per lineal foot,	
Eighteen-inch concrete pipe culvert, laid, per lineal foot	
Concrete box culvert, laid, per lineal foot,	•••••\$ 8.00
Type "G" curb inlets, EACH,	\$ 120.00
Type "D" catch-basins, EACH,	•••••••••••••••••••••••••••••••••••••••
Type "C" curb inlets, EACH,	\$ 120.00
Type "A" curb inlets, EACH,	\$ 120.00
Eighteen-inch med. steel reinf. concrete pipe culvert,	
laid per lineal foot, , ,	\$ 3.75
	т. т

The City Clerk of said City is hereby directed to cause a notice of this award to be published twice in the Evening Tribune, a daily newspaper published and circulated in said City, and hereby designated for that purpose by said Common Council.

Passed and adopted by the said Common Council of the said City of San Diego, California, this 31st day of October, 1927, by the following vote, to-wit: AYES-Councilmen Bruschi, Dowell, Maire, McMullen and Seifert NOES-None ABSENT-None

HARRY C. CLARK President of the Common Council of the City of San Diego, California. I HEREBY CERTIFY that the above and foregoing Resolution of Award was passed by the Common Council of the said City of San Diego, at the time and by the vote above stated. ALLEN H. WRIGHT

City Clerk of the City of San Diego, California, and Ex-Officio Clerk of the Common Council of the City of San Diego. By CLARK M. FOOTE, JR.,

Deputy.

RESOLUTION OF AWARD NO. 43391 PALOMAR AVENUE, RETAHEIM WAY, VINCENTE WAY, ELECTRIC AVENUE, DOWLING DRIVE AND PUBLIC RIGHTS-OF-WAY.

RESOLVED, that the Common Council of the City of San Diego, California, having in open session on the 24th day of <sup>U</sup>ctober, 1927, opened, examined and publicly declared all sealed proposals or bids for the following work to be done and improvement to be made in said City, to-wit:

All the Street work and improvement described in Resolution of Intention No. 42834 adopted by the Common Council September 6, 1927, and on file in the Office of the City Clerk of said City, for the grading and otherwise improving of PALOMAR AVENUE, RETAHEIM WAY, VIN-CENTE WAY, ELECTRIC AVENUE, DOWLING DRIVE and PUBLIC RIGHTS-OF-WAY, in said City, within the limits and as particularly described in said Resolution of Intention.

For a particular description of the work reference is hereby made to said Resolution of Intention.

The costs and expenses of said work and improvement are to be assessed upon the district which is more particularly described in said Resolution of Intention.

The said Common Council determined that serial bonds extending over a period of nine years from the second day of January next succeeding the fifteenth day of the next November following their date, bearing interest at the rate of seven per cent. per annum, shall be issued to represent assessments of twenty-five dollars or more for the expenses of said work and improvement, as provided by the Improvement Act of 1911, and amendments thereto.

For further particulars, reference is hereby made to said Resolution of Intention. Said Common Council hereby rejects all of said proposals or bids, except the next

herein mentioned, and hereby awards the contract for said work or improvement to the lowest, regular, responsible bidder, to-wit: to BUTTERFIELD CONSTRUCTION CO. at the prices named in its bid, for said work,on file in the office of the Clerk of said City of San Diego, to-wit:

Excavation, per cubic yard, $\ldots$	0.45	
Embankment, per cubic yard,	0.05	
Sidewalk, per square foot,	0.16	
Curb, per lineal foot,		
Six-inch sewer main, laid, per lineal foot,	1.05	
Manholes, EACH,		
Dead ends, EACH,		
Four-inch water main with all appurtenances, laid, per lineal foot, . \$	1.15	
Six-inch water main with all appurtenances, daid, per lineal foot, , .\$	1.30	•
Fire hydrants, together with connection to main, EACH,	140.00	
The other on the other that he have be dealed the service a method of the		4

The City Clerk of said City is hereby directed to cause a notice of this award to be published twice in the Evening Tribune, a daily newspaper published and circulated in said City, and hereby designated for that purpose by said Common Council.

Passed and adopted by the said Common Council of the said City of San Diego, California, this 31st day of October, 1927, by the following vote, to-wit: AYES-Councilmen Bruschi, Dowell, Maire, McMullen and Seifert NOES-None

ABSENT-None

#### HARRY C. CLARK

President of the Common Council of the City of San Diego, California. I HEREBY CERTIFY that the above and foregoing Resolution of Award was passed by the Common Council of the said City of San Diego, at the time and by the vote above stated. ALLEN H. WRIGHT

(SEAL)

(SEAL)

City Clerk of the City of San Diego, California, and Ex-Officio Clerk of the Common Council of the City of San Diego. By CLARK M. FOOTE, JR., Deputy.

### RESOLUTION OF AWARD NO. 43392

CHATSWORTH BOULEVARD, TENNYSON STREET, CENTRALOMA DRIVE, ARLINGTON DRIVE, WARRINGTON STREET, RIDGE ROAD WILDWOOD ROAD, LA CRESTA DRIVE, BERNICE DRIVE, REDONDO STREET, WELLS STREET AND POE STREET.

RESOLVED, that the Common Council of the City of San Diego, California, having in open session on the 24th day of October, 1927, opened, examined and publicly declared all sealed proposals or bids for the following work to be done and improvement to be made in said City, to-wit:

All the street work and improvement described in Resolution of Intention No. 42833 adopted by the Common Council September 6, 1927, and on file in the Office of the City Clerk of said City, for the paving and otherwise improving of CHATSWORTH BOULEVARD, TENNYSON STREET CENTRALOMA DRIVE, ARLINGTON DRIVE, WARRINGTON STREET, RIDGE ROAD, WILDWOOD ROAD, LA CRESTA DRIVE, BERNICE DRIVE, REDONDO STREET, WELLS STREET and POE STREET, in said City, within the limits and as particularly described in said Resolution of Intention.

For a particular description of the work reference is hereby made to said Resolution of Intention.

The costs and expenses of said work and improvement are to be assessed upon the district which is more particularly described in said Resolution of Intention.

46

	KKICKXWKICKXISXHCCAXXKKXICHIAXIXXACCCXXXXCACCXXXXCACCXXXXXXXXXX
	The said Common Council determined that serial bonds extending over a period of
	nine years from the second day of January next succeeding the fifteenth day of the next
	November following their date, bearing interest at the rate of seven per cent. per annum.
	shall be issued to represent assessments of twenty-five dollars or more for the expenses of
	said work and improvement, as provided by the improvement Act of 1911, and amendments thereto.
	For further particulars, reference is hereby made to said Resolution of Intention.
	Said Common Council hereby rejects all of said proposals or bids, except the next
	here in mentioned, and hereby awards the contract for said work or improvement to the lowest,
	regular responsible bidder to-wit: To BERT NOBLE at the prices named in his bid, for said
	work, on file in the office of the Clerk of said City of San Diego, to-wit:
	Excavation, per cubic yard,
	Embankment, per cubic yard, $\ldots$
	Pavement, per square foot,
	Surfacing, per square foot,
	Sidewalk, per square foot,
	Curb, per lineal foot,
	Water services, EACH, $\ldots$
-	Four-inch sewer laterals, EACH, $\ldots$ 26.00
	Six-inch sewer laterals, EACH,
	$S_{1X}$ -Inch sewer laterals, EACH,
	Fire hydrants, together with connection to main, EACH,
	Six-inch sewer main, laid, per lineal foot,
	Manholes, EACH,
	Eight-inch sewer main, laid, per lineal foot,
	Dropmanholes, BACH,
	Dead ends, EACH,
	Twelve-inch sewer main, laid, per lineal foot,
	Removal of curb, as shown on the plans, complete for the sum of, [10.00
	Six-inch Class CC water main with all appurtenances,
	laid, per lineal foot,
	lineal foot,
	Eighteen-inch reinforced concrete pipe culvert, laid per lineal foot, \$ 3.00
	Cleanouts, EACH,
	Lugs, EACH, $\ldots$ $\ldots$ $\ldots$ $\ldots$ $\ldots$ $\ldots$ $\ldots$ $\ldots$ $\ldots$ $\vdots$ 25.00
	The City Clerk of said City is hereby directed to cause a notice of this award to
	be published twice in the Evening Tribune, a daily newspaper published and circulated in said
	City, and hereby designated for said purpose by said Common Council.
	Passed and adopted by the said Common Council of the said City of San Diego,
	California, this 31st day of October, 1927, by the following vote, to-wit:
	AYES-Councilmen Bruschi, Dowell, Maire, McMullen and Seifert
	NOES-None
	ABSENT-None
	HARRY C. CLARK
	President of the Common Council of the Uity of San Diego, California.
	I HEREBY CERTIFY that the above and foregoing Resolution of Award was passed by the
	Common Council of the said City of San Diego, at the time and by the vote above stated.
	ALLEN H. WRIGHT
	City Clerk of the City of San Diego, California, and Ex-Officio
	(SEAL) Clerk of the Common Council of the City of San Diego.
	By CLARK M. FOOTE, JR.,
	Deputy.
	RESOLUTION ORDERING WORK NO. 43393
	WORKS A VENUE, BOUNDARY STREET, ILLINOIS STREET, ADAMS
	AVENUE, ALLEY IN BLOCK 60, NORMAL HEIGHTS AND PUBLIC
	RIGHT-OF-WAY.
	RESOLVED, by the Common Council of the City of San Diego, California, that the pub-
	lic interest and convenience require the work hereinafter described to be done, and there-
	fore the said Common Council hereby orders the following work to be done and improvement to
	be made in said City, tp-wit:
	All the Street work and improvement described in Resolution of Intention No. 43017,
	adopted by the Common Council September 26, 1927, and on file in the Office of the City
	Clerk of said City, for the grading, paving and otherwise improving of WORKS AVENUE, BOUNDARY
	STREET, ILLINOIS STREET, ADAMS AVENUE, ALLEY IN BLOCK 60, NORMAL HEIGHTS, and PUBLIC RIGHT-
	OF-WAY, IN said City, within the limits and as particularly described in said Resolution of
	Intention.

Intention.

For a particular description of the work reference is hereby made to said Resolution of Intention.

The costs and expenses of said work and improvement are to be assessed upon the district which is more particularly described in said Resolution of Intention.

The said Common Council determined that serial bonds extending over a period of nine years from the second day of January next succeeding the fifteenth day of the next November following their date, bearing interest at the rate of seven per cent. per annum, shall be issued to represent assessments of twenty-five dollars or more for the expenses of said work and improvement, as provided by the Improvement Act of 1911, and amendments thereto.

For further particulars, reference is hereby made to said Resolution of Intention.

The City Clerk of said City is hereby directed to post conspicuously for five (5) days, on or near the Council chamber door of the said Common Council, in the manner and form required by law, a notice with specifications inviting sealed proposals or bids for doing the work ordered; and said Clerk is hereby directed to publish twice in the Evening Tribune, a daily newspaper published and circulated in said City, and hereby designated for that purpose by said Common Council a notice inviting such proposals for doing the said work, and referring to the specifications posted or on file.

Passed and adopted by the Common Council of the said City of San Diego, California, this 31st day of October, 1927, by the following vote, to-wit: AYES-Councilmen Bruschi, Dowell, Maire, McMullen and Seifert NOES=None ABSENT-None

L

HARRY C. CLARK President of the Common Council of the City of San Diego, California.

I HEREBY CERTIFY that the above and foregoing Resolution Ordering Work was passed by the Common Council of the said City of San Diego, at the time and by the vote above stated. ALLEN H. WRIGHT

(SEAL)

Deputy.

### RESOLUTION ORDERING WORK NO. 43394 BOUNDARY STREET AND MEADE AVENUE.

RESOLVED, by the Common Council of the City of San Diego. California. that the public interest ant convenience require the work hereinafter described to be done, and therefore the said Common Council hereby orders the following work to be done and improvement to be made in said City, to-wit:

All the street work and improvement described in Resolution of Intention No. 43018 adopted by the Common Council September 26, 1927, and on file in the Office of the city Clerk of said City, for the grading, paving and otherwise improving of BOUNDARY STREET, and MEADE AVENUE, in said City, within the limits and as particularly described in said Resolution of Intention.

For a particular description of the work reference is hereby made to said Resolution of Intention.

The costs and expenses of said work and improvement are to be assessed upon the district which is more particularly described in said Resolution of Intention.

The said Common Council determined that serial bonds extending over a period of nine years from the second day of January next succeeding the fifteenth day of the next November following their date, bearing interest at the rate of seven per cent. per annum, shall be issued to represent assessments of twenty-five dollars or more for the expenses of said work and improvement, as provided by the Improvement Act of 1911, and amendments thereto.

For further particulars, reference is hereby made to said Resolution of Intention. The City Clerk of said City is hereby directed to post conspicuously for five (5) days, on or near the Council chamber door of the said Common Council, in the manner and form required by law, a notice with specifications inviting sealed pdoposals or bids for doing the work ordered; and said Clerk is hereby directed to publish twice in the Evening Tribune, a daily newspaper\_published and circulated in said City, and hereby designated for that purpose by said Common Council a notice inviting such proposals for doing the said work, and referring to the specifications posted or on file.

Passed and adopted by the Common Council of the said City of San Diego, California, this 31st day of October, 1927, by the following vote, to-wit: AYES-Councilmen Bruschi, Dowell, Maire, McMullen and Seifert NOES-None ABSENT-None

HARRY C. CLARK

President of the Common Council of the City of San Diego, California. I HEREBY CERTIFY that the above and foregoing Resolution Ordering Work was passed by the Common Council of the said City of San Diego, at the time and by the vote above stated. ALLEN H. WRIGHT

City Clerk of the City of San Diego, California, and Ex-Officio Clerk of the Common Council of the City of San Diego.

(SEAL)

By CLARK M. FOOTE, JR.

Deputy.

### RESOLUTION ORDERING WORK NO. 43395 MADISON AVENUE, CHEROKEE AVENUE, MISSION AVENUE, AND MOUNTAIN VIEW DRIVE.

RESOLVED, by the Common Council of the City of San Diego, California, that the public interest and convenience require the work hereinafter described to be done, and therefore the said Common Council hereby orders the following work to be done and improvement to be made in said City, to-wit:

All the Street work and improvement described in Resolution of Intention No. 43019, adopted by the Common Council September 26, 1927, and on file in the Office of the City Clerk of said City, for the paving and otherwise improving of MADISON AVENUE, CHEROKEE AVENUE, MISSION AVENUE and MOUNTAIN VIEW DRIVE, in said City, within the limits and as particularly described in said Resolution of Intention.

For a particular description of the work reference is hereby made to said Resolution of Intention.

The costs and expenses of said work and improvement are to be assessed upon the dis-

hich is more particularly described in said Resolution of Intention.

The said Common Council determined that serial bonds extending over a period of nine years from the second day of January next succeeding the fifteenth day of the next November following their date, bearing interest at the rate of seven per cent. per annum, shall be issued to represent assessments of twenty-five dollars or more for the expenses of said work and improvement, as provided by the Improvement Act of 1911, and amendments thereto.

For further particulars, reference is hereby made to said Resolution of Intention.

The City Clerk of said City is hereby directed to post conspicuously for five (5) days, on or near the Council chamber door of the said Common Council, in the manner and form required by law, a notice with specifications inviting sealed proposals or bids for doing the work ordered; and said Clerk is hereby directed to publish twice in the Evening Tribune, a daily newspaper published and circulated in said City, and hereby designated for that purpose by said Common Council a notice inviting such proposals for doing the said work, and referring to the specifications posted or on file.

Passed and adopted by the Common Council of the said City of San Diego, California, this 31st day of October, 1927, by the following vote, to-wit: AYES-Councilmen Bruschi, Dowell, Maire, McMullen and Seifert NOES-None

ABSENT-None

HARRY C. CLARK

President of the Common Council of the City of San Diego. California. I HEREBY CERTIFY that the above and foregoing Resolution Ordering work was passed by the Common Council of the said City of San Diego, at the time and by the vote above stated. ALLEN H. WRIGHT City Clerk of the City of San Diego, California, and Ex-Officio Clerk of the Common Council of the City of San Diego. (SEAL) ۰. By CLARK M. FOOTE, JR., Deputy.

# RESOLUTION ORDERING WORK NO. 43396

LANDIS STREET. RESOLVED, by the Common Council of the City of San Diego, California, that the public interest and convenience require the work hereinafter described to be done, and therefore the said Common Council hereby orders the following work to be done and improvement to be made in said City, to-wit: All the Street work and improvement described in Resolution of Intention No. 43020, adopted by the Common Council September 26, 1927, and on file in the Office of the City Clerk of said City, for the paving and otherwise improving of LANDIS STREET, in said, City, within the limits and as particularly described in said Resolution of Intention. For a particular description of the work reference is hereby made to said Resolution of Intention. The costs and expenses of said work and improvement are to be assessed upon the dis trict which is more particularly described in said Resolution of Intention. The said Common Council determined that serial bonds extending over a period of nine years from the second day of January next succeeding the fifteenth day of the next November following their date, bearing interest at the radt of seven per cent. per annum, shall be issued to represent assessments of twenty-five dollars or more for the expenses of said work and improvement, as provided by the Improvement Act of 1911, and amendments thereto. For further particulars, reference is hereby made to said Resolution of Intention. The City Clerk of said City is hereby directed to post conspicuously for five (5) days, on or near the Council chamber door of the said Common Council, in the manner and form required by law, a notice with specifications inviting sealed proposals or bids for doing the work ordered; and said Clerk is hereby directed to publish twice in The Evening Tribune. a daily newspaper published and circulated in said City, and hereby designated for that purpose by said Common Council a notice inviting such proposals for doing the said work, and referring to the specifications posted or on file. Passed and adopted by the Common Council of the said City of San Diego, California, this 31st day of October, 1927, by the following vote, to-wit: AYES-Councilmen Bruschi, Dowell, Maire, McMullen and Seifert NOES-None ABSENT-None HARRY C. CLARK President of the Common Council of the City of San Diego, California. I HEREBY CERTIFY that the above and foregoing Resolution Ordering Work was passed by the Common Council of the said City of San Diego, at the time and by the vote above stated. ALLEN H. WRIGHT City Clerk of the City of San Diego, California, and Ex-Officio Clerk of the Common Council of the City of San Diego. (SEAL) By CLARK M. FOOTE, JR. Deputy. RESOLUTION ORDERING WORK NO. 43397 ALLEY IN BLOCK 164, UNIVERSITY HEIGHTS. RESOLVED, by the Common Council of the City of San Diego, California, that the public interest and convenience require the work hereinafter described to be done, and therefore the said Common Council hereby orders the following work to be done and improvement to be made in said City, to-wit: All the Street work and improvement described in Resolution of Intention No. 43021. adopted by the Common Council September 26, 1927, and on file in the Office of the City Clerk of said City; for the grading, paving and otherwise improving of the ALLEY IN BLOCK 164, UNIVERSITY HEIGHTS, in said City, within the limits and as particularly described in said Resolution of Intention. For a particular description of the work reference is hereby made to said Resolution of Intention. The costs and expenses of said work and improvement are to be assessed upon the district which is more particularly described in said Resolution of Intention. The said Common Council determined that serial bonds extending over a period of nine years from the second day of January next succeeding the fifteenth day of the next November following their date, bearing interest at the rate of seven per cent. per annum, shall be issued to represent assessments of twenty-five dollars or more for the expenses of said work and improvement, as provided by the Improvement Act of 1911, and amendments thereto. For further particulars, reference is hereby made to said Resolution of Intention.

The City Clerk of said City is hereby directed to post conspicuously for five (5) days, on or near the Council chamber door of the said Common Council, in the manner and form required by law, a notice with specifications inviting sealed proposals or bids for doing the work ordered; and said Clerk is hereby directed to publish twide in The Evening Tribune, a

8

daily newspaper published and circulated in said City, and hereby designated for that purpose by said Common Council a notice inviting such proposals for doing the said work, and referring to the specifications posted or on file. Passed and adopted by the Common Council of the said City of San Diego, California, this 31st day of October, 1927, by the following vote, to-wit: AYES-Councilmen Bruschi, Dowell, Maire, McMullen and Seifert NOES-None ABSENT-None HARRY C. CLARK President of the Common Council of the City of San Diego, California. I HEREBY CERTIFY that the above and foregoing Resolution Ordering Work was passed by the Common Council of the said City of San Diego, at the time and by the vote above stated. ALLEN H. WRIGHT £ . City Clerk of the City of San Diego, California, and Ex-Officio Clerk of the Common Council of the City of San Diego. (SEAL) ~ By CLARK M. FOOTE, JR., Deputy. RESOLUTION OF INTENTION NO. 43398 WHITTIER STREET, EDITH LANE, WILLOW STREET, WESTCLIFFE PLACE, ROSECRANS STREET AND PUBLIC RIGHTS-OF-WAY. RESOLVED, that it is the intention of the Common Council of the City of San Diego, California, to order the following work to be done and improvement to be made in said City. to-wit:

That portions of WHITTIER STREET, in said City, between the northwesterly line of Rosecrans Street and the southeasterly line of Willow Street, be graded, and paved with a Portland cement concrete pavement, and that cement concrete curbs, cement concrete sidewalks, cement concrete sewer mains, connections, fittings and appurtenances, cement concrete manholes, connections, fittings and appurtenances, cement concrete sewer laterals and appurtenances, cement concrete stairs and appurtenances, galvanized iron pipe handrails, connections, fittings and appurtenances, cast iron water main, connections, fittings and appurtenances, cast iron gate valves, valve boxes and covers, cast iron fire hydrants, connections, fittings and appurtenances, and copper water service connections and appurtenances be constructed therein;

That the said work hereinabove described on WHITTIER STREET, between a line drawn parallel to and distant 40 feet southeasterly from the southeasterly line of Locust Street and a line drawn parallel to and distant 70 feet northwesterly from the northwesterly line of Locust Street, shall be done to the grade shown and indicated upon the plans and profiles on file in the Office of the City Clerk of said City, and hereinafter referred to; and reference is hereby made to said plans and profiles for the description of the grade at which the work is to be done.

That portions of EDITH LANE, in said City, for its entire length in Westcliffe, be graded, and paved with a Portland cement concrete pavement, and that cement concrete curbs, cement concrete sidewalks, cement concrete sewer main, connections, fittings and appurtenances, cement concrete manholes, connections, fittings and appurtenances, cement concrete dead end, connections, fittings and appurtenances, cement concrete sewer laterals and appurtenances, cast iron water main, connections, fittings and appurtenances, cast iron gate valves, valve boxes and covers, and copper water service connections and appurtenances be constructed therein;

That cement concrete curbs, cement concrete sidewalks, cement concrete sewer main, connections, fittings and appurtenances, cast iron water main, connections, fittings and appurtenances, cast iron gate valves, valve boxes and covers be constructed in portions of WILLOW STREET, in said City, between the northeasterly line of Udal Street and the northeasterly line of Whittier Street;

That portions of WESTCLIFFE PLACE, in said City, for its entire length in Westcliffe, be graded, and paved with a Portland cement concrete pavement, cement concrete curbs, cement concrete sidewalks, cement concrete curb inlet and appurtenances, cement concrete sewer main, connections, fittings and appurtenances, cement concrete manhole, connections, fittings and appurtenances, cement concrete dead end, connections, fittings and appurtenances, cement concrete sewer laterals and appurtenances, cast iron water main, connections, fittings and appurtenances, cast iron fire hydrants, connections, fittings and appurtenances, cast iron gate valves, valve boxes and covers, and copper water service connections and appurtenances be constructed therein;

That portions of ROSECRANS STREET, in said City, between a line drawn parallel to and distant 25 feet northeasterly from the northeasterly line of Whittier Street produced southeasterly and aline drawn parallel to and distant 25 feet southwesterly from the southwesterly Tine of Whittier Street produced southeasterly, be paved with a Portland cement concrete pavement, and that cement concrete curbs, cement concrete sidewalks, cement concrete sewer main, connections, fittings and appurtenances, cement concrete manhole, connections, fittings and appurtenances, cast iron water main, connections, fittings and appurtenances, and cast iron gate valve, valve box and cover be constructed therein;

That an ORNAMENTAL EIGHTING SYSTEM, consisting of cement concrete lighting standards, wrought iron pipe lighting standards, cement concrete foundations, globes, refractors, lamps, canopies, safety coils, metal conduits, cables, wires, fittings and appurtenances be constructed in, over and across the following Streets and public rights-of-way in said City, to-wit:

WHITTIER STREET, between the northwesterly line of Rosecrans Street and the southeasterly line of Willow Street;

EDITH LANE, for its entire length in Westcliffe;

WILLOW STRÉET, between the northeasterly line of Whittier Street and the northeasterly line of Udal Street;

WESTCLIFFE PLACE, for its entire length in Westcliffe; and

PUBLIC RIGHTS-OF-WAY over LOTS 2, 3, 4, 8, 13, 14, 15, 16, 17, 18, 19 and 23, WESTCLIFFE.

All of the said work hereinbefore generally described shall be constructed in the manner, at the locations, within the limits, of the materials, and of the dimensions as shown upon and in accordance with the plans, profiles, drawings, typical cross-sections and specifications therefor contained in Document No. 213861, on file in the office of the City Clerk of said City, and copies of which are on file in the Office of the City Engineer of said city, and by this reference thereto all said plans, profiles, drawings, typical cross-sections and specifications are made a part hereof.

The said Common Council hereby determines and declares that serial bonds shall be issued to represent each assessment of twenty-five dollars or more remaining unpaid after the full expiration of thirty days from the date of the warrant, to represent the expenses of said work and improvement. Said serial bonds shall extend over a period of nine years from the second day of January next succeeding the fifteenth day of the next November following their date, and an even annual proportion of the principal sum thereof shall be payable by coupon on the second day of January every year after the fifteenth day of the next November following their date until the whole is paid. Said bonds shall bear interest at the rate of seven per cent. per annum, interest payable semi-annually by coupon, on all sums unpaid until the whole of said principal and interest are paid. Said bonds shall be issued and the princi pal and interest thereof shall be paid under tha in pursuance of the Improvement Act of 1911, and amendments thereto. That the contemplated work and improvement hereinbefore mentioned is in the opinion of said Common Council of more than local and ordinary public benefit, and the expenses of such work and improvement are made chargeable upon the district hereinafter described, and said Common Council does hereby declare said district to be the district benefited by said work and improvement, and to be assessed to pay the costs and expenses thereof. Said district is described as follows, to-wit: All that real property in the said City of San Diego included within the exterior boundary lines of said district, as shown upon that certain plat No. 1068, indicating the exterior boundary lines of such district, which plat, approved by the Common Council, is on file in the Office of the City Engineer of said City; excepting therefrom all public streets, roads, alleys, avenues and highways. Reference is hereby made to said plat for a particular description of such district.

NOTICE IS HEREBY GIVEN, that on Monday, the 28th day of November, 1927, at 10:00 o'clock A.M., in the Council Chamber of the City Hall of said the City of San Diego, any and all persons having any objections to the proposed work or improvement, or to the grade to which said work is to be done, may appear before said Common Council and show cause why said proposed improvement should not be carried out in accordance with this Resolution. That the Clerk of said City be, and he is hereby directed to cause this Resolution of Intention to be published twice in the Evening Tribune, a daily newspaper published and circulated in said City, and hereby designated for that purpose by the Common Council.

5

(SEAL)

That the Street Superintendent of said City shall, after the adoption of this Resolution of Intention, cause to be conspicuously posted along the line of said contemplated work or improvement, at not more than three hundred feet in distance apart, but not less than three in all, notices of the passage of this resolution of intention, and when the work to be done is only upon an entire crossing or intersection, or any part thereof, he shall cause such notices to be conspicuously posted in front of each quarter block or irregular block liable to be assessed, and when the work is chargeable upon a district, he shall cause such notices to be conspicuously posted upon all open Streets within such district at not more then three hundred feet in distance apart on each Street so posted; all in the time, from and manner required by law; and the reupon said Superintendent of Streets shall cause to be filed in the Office of the City Clerk of said City, an affidavit showing the posting of said notices of improvement.

The Common Council does not deem it advisable that the Clerk mail copies of the notice of improvement to owners or reputed owners, and he is not required to mail the same. All of the herein proposed work shall be done in pursuance of an Act of the

All of the herein proposed work shall be done in pursuance of an Act of the Legislature of the State of California, designated as the "Improvement Act of 1911", approved April 7, 1911, and amendments thereto.

Passed and adopted by the said Common Council of the said City of San Diego, California, this 31st day of October, 1927, by the following vote, to-wit: AYES-Councilmen Bruschi, Dowell, Maire, McMullen and Seifert NOES-None ABSENT-None

HARRY C. CLARK President of the Common Council of the City of San Diego, California. I HEREBY CERTIFY that the above and foregoing Resolution of Intention was passed by the common Council of the said City of San Diego, at the time and by the vote above stated. ALLEN H. WRIGHT

City Clerk of the City of San Diego, California, and Ex-Officio Clerk of the Common Council of the City of San Diego. By CLARK M. FOOTE, JR.,

Deputy.

### RESOLUTION OF INTENTION NO. 43399 SUNSET CLIFFS BOULEVARD.

RESOLVED, that it is the intention of the Common Council of the City of San Diego, California, to order the following work to be done and improvement to be made in said City, to-wit:

That portions of SUNSET CLIFFS BOULEVARD, in said City, between the southwesterly line of Newport Avenue and the southeasterly production of the southwesterly line of Point Loma Avenue, be paved with a two-inch asphalt concrete wearing surface laid upon a four-inch asphalt concrete base, and that cement concrete curbs, cement concrete sidealks, cast iron water main, connections, fittings and appurtenances, and cast iron gate valves, valve boxes and covers be constructed therein; also, as a part of said work, the surfacing of portions of the existing pavement with a two-inch asphalt concrete wearing surface, within the above described limits; also, as a part of said work, the removal of the existing pavement at the locations shown on the plans hereinafter referred to, within the above described limits.

All of the said work hereinbefore generally described shall be constructed in the manner, at the locations, within the limits, of the materials, and of the dimensions as shown upon and in accordance with the plans, profiles, drawings, typical cross-sections and specifications therefor contained in Document No. 213857, on file in the Office of the City Clerk of said City, and copies of which are on file in the Office of the City Engineer of said City, and by this reference thereto all said plans, profiles, drawings, typical crosssections and specifications are made a part hereof.

The said Common Council hereby determines and declares that serial bonds shall be issued to represent each assessment of twenty-five dollars or more remaining unpaid after the full expiration of thirty days from the date of the warrant, to represent the expenses of said work and improvement. Said serial bonds shall extend over a period of nine years from the second day of January next succeeding the fifteenth day of the next November following their date, and an even annual proportion of the principal sum thereof shall be payable by coupon on the second day of January every year after the fifteenth day of the next November following their date until the whole is paid. Said bonds shall bear interest at the rate of seven per cent. per annum, interest payable semi-annually by coupon, on all sums unpaid until the whole of said principal and interest are paid. Said bonds shall be issued and the principal and interest thereof shall be paid under and in pursuance-of the -Improvement Act

of 1911, and amendments thereto.

That the contemplated work and improvement hereinbefore mentioned is in the opinion of said Common Council of more than local and ordinary public benefit, and the expenses of such work and improvement are made chargeable upon the district hereinafter described, and said Common Council does hereby declare said district to be the district benefited by said work and improvement, and to be assessed to pay the costs and expenses thereof. Said district is described as follows, to-wit: All that real property in the said City of San Diego included within the exterior boundary lines of said district, as shown upon that certain plat No. 1129, indicating the exterior boundary lines of such district, which plat, approved by the Common Council, is on file in the Office off the City Engineer of said City; excepting therefrom all public streets, roads, alleys, avenues and highways. Reference is hereby made to said plat for a particular description of such district.

NOTICE IS HEREBY GIVEN, that on Monday, the 28th day of November, 1927, at 10:00 o'clock A.M. in the Council Chamber of the City Hall of said The City of San Diego, any and all persons having any objections to the proposed work or improvement may appear before said Common Council and show cause why said proposed improvement should not be carried out in accordance with this resolution.

That the Clerk of said <sup>C</sup>ity be, and he is hereby directed to cause this Resolution of Intention to be published twice in the Evening Tribune, a daily newspaper published and circulated in said City, and hereby designated for that purpose by the Common Council.

That the Street Superintendent of said City shall, after the adoption of this Resolution of Intention, cause to be conspicuously posted along the line of said contemplated work or improvement, at not more than three hundred feet in distance apart, but not less than three in all, notices of the passage of this Resolution of Intention, and when the work to be done is only upon an entire crossing or intersection, or any part thereof, he shall cause such notices to be conspicuously posted in front of each quarter block or irregular block liable to be assessed, and when the work is chargeable upon a district, he shall cause such notices to be conspicuously posted upon all open Streets within such district at not more than three hundred feet in distance apart on each Street so posted; all in the time, form and manner required by law; and thereupon said Superintendent of Streets shall cause to be filed in the Office of the City Clerk of said City, an affidavit showing the posting of said notices of improvement.

The Common Council does not deem it advisable that the Clerk mail copies of the Notice of Improvement to owners or reputed owners, and he is not required to mail the same. All of the herein proposed work shall be done in pursuance of an Act of the Legislature of the State of California, designated as the "Improvement Act of 1911," approved April 7, 1911, and amendments thereto.

Passed and adopted by the said Common Council of the said City of San Diego, California, this 31st day of October, 1927, by the following vote, to-wit: AYES-Councilmen Bruschi, Dowell, Maire, McMullen and Seifert NOES-None ABSENT-None

(SEAL)

HARRY C. CLARK

President of the Common Council of the City of San Diego, California. I HEREBY CERTIFY that the above and foregoing Resolution of Intention was passed by the Common Council of the said City of San Diego, at the time and by the vote above stated. ALLEN H. WRIGHT

City Clerk of the City of San Diego, California, and Ex-Officio Clerk of the Common Council of the City of San Diego. By CLARK M. FOOTE, JR.,

Deputy.

### RESOLUTION OF INTENTION NO. 43400 ALLEY IN GRANDVIEW ADDITION AND BLOCK 53, C.L. CARR'S SUBDIVISION, AND 28TH STREET.

RESOLVED, that it is the intention of the Common Council of the City of San Diego, California, to order the following work to be done and improvement to be made in said City, to-wit:

That the ALLEY IN GRANDVIEW ADDITION AND BLOCK 53, C. L. CARR'S SUBDIVISION, in said City, between the east line of 27th Street and the west line of 28th Street, be graded, and paved with a Portland cement concrete pavement, and that cement concrete curbs, cement concrete sidewalks, and cement concrete sewer laterals and appurtenances be constructed therein;

That portions of 28TH STREET, in said City, between the easterly production of the north and south lines of the Alley in Grandview Addition and Block 53 C. L. Carr's Subdivision be graded, and paved\_with a Portland cement concrete pavement, and that cement concrete curbs and cement concrete sidewalks be constructed therein.

All of the said work hereinbefore generally described shall be constructed in the manner, at the locations, within the limits, of the materials, and of the dimensions as shown upon and in accordance with the plans, profiles, drawings, typical cross-sections and specifications therefor contained in Document No. 213860, on file in the Office of the City Clerk of said City, and copies of which are on file in the Office of the City Engineer of said City, and by this reference thereto all said plans, profiles, drawings, typical crosssections and specifications are made a part hereof.

The said Common Council hereby determines and declares that serial bonds shall be issued to represent each assessment of twenty-five dollars or more remaining unpaid after the full expiration of thirty days from the date of the warrant, to represent the expenses of said work and improvement. Said serial bonds shall extend over a period of nine years from the second day of January next succeeding the fifteenth day of the next November following their date, and an even annual proportion of the principal sum thereof shall be payable by coupon on the second day of January every year after the fifteenth day of the next November following their date until the whole is paid. Said bonds shall bear interest at the rate of seven per cent. per annum, interest payable semi-annually by coupon, on all sums unpaid until the whole of said principal and interest are paid. Said bonds shall be issued and the principal and interest thereof shall be paid under and in pursuance of the Improvement Act of 1911, and amendments thereto.

That the contemplated work and improvement hereinbefore mentioned is in the opinion of said Common Council of more than local and ordinary public benefit, and the expenses of such work and improvement are made chargeable upon the district hereinafter described, and said Common Council does hereby declare said district to be the district benefited by said work and improvement, and to be assessed to pay the costs and expenses thereof. Said district is described as follows, to-wit: All that real property in the said City of San Diego included within the exterior boundary lines of said district, as shown upon that certain plat No. 1135, indicating the exterior boundary lines of such district, which plat, approved by the Common Council, is on file in the Office of the City Engineer of said City; excepting therefrom all public streets, roads, alleys, avenues and highways. Reference is hereby made to said plat for a particular description of such district.

NOTICE IS HEREBY GIVEN, that on Monday, the 28th day of November, 1927, at 10:00 o'clock A.M. in the Council Chamber of the City Hall of said The -City-of San Diego, any and all persons having any objections to the proposed work or improvement may appear before said Common Council and show cause why said proposed improvement should not be carried out in accordance with this resolution.

That the Clerk of said City be, and he is hereby directed to cause this Resolution of Intention to be published twice in the Evening Tribune, a daily newspaper published and circulated in said City, and hereby designated for that purpose by the Common Council.

That the Street Superintendent of said City shall, after the adoption of this Resolution of Intention, cause to be conspicuously posted along the line of said contemplated work or improvement, at not more than three hundred feet in distance apart, but not less than three in all, notices of the passage of this Resolution of Intention, and when the work to be done is only upon an entire crossing or intersection, or any part thereof, he shall cause such notices to be conspicuously posted in front of each quarter block or irregular block liable to be assessed, and when the work is chargeable upon a district, he shall cause such notices to be conspicuously posted upon all open Streets within such district at not more than three hundred feet in distance apart on each Street so posted; all in the time, form and manner required by law; and thereupon said Superintendent of Streets shall cause to be filed in the Office of the City Clerk of said City, an affidavit showing the posting of said notices of improvement.

The Common Council does not deem it advisable that the Clerk mail copies of the Notice of Improvement to owners or reputed owners, and he is not required to mail the same.

All off the here in proposed work shall be done in pursuance of an Act of the Legislature of the State of California, designated as the "Improvement Act of 1911," approved April 7, 1911, and amendments thereto. Passed and adopted by the said Common Council of the said City of San Diego, California, this 31st day of October, 1927, by the following vote, to-wit: AYES-Councilmen Bruschi, Dowell, Maire, McMullen and Seifert NOES-None

HARRY C. CLARK President of the Common Council of the City of San Diego, Galifornia. I HEREBY CERTIFY that the above and foregoing Resolution of Intention was passed by the Common Council of the said City of San Diego, at the time and by the vote above stated. ALLEN H. WRIGHT

(SEAL)

ABSENT-None

### City Clerk of the City of San Diego, California, and Ex-Officio Clerk of the Common Council of the City of San Diego. By CLARK M. FOOTE, JR

Deputy.

### RESOLUTION OF INTENTION NO. 43401

ALLEY IN BLOCK 63 SHERMAN'S SUBDIVISION OF BLOCK 63 SHERMAN'S ADDITION AND THE UNNUMBERED BLOCK IN LIN-

COLN PARK, LYING EAST OF AND ADJACENT TO BLOCK 63, SHERMAN'S SUBDIVISION OF BLOCK 63 SHERMAN'S ADDITION.

RESOLVED, that it is the intention of the Common Council of the City of San Diego, California, to order the following work to be done and improvement to be made in said City, to-wit:

That the ALLEY IN BLOCK 63 SHERMAN'S SUBDIVISION OF BLOCK 63 SHERMAN'S ADDITION AND THE UNNUMBERED BLOCK IN LINCOLN PARK lying east of and adjacent to Block 63, Sherman's Subdivision of Block 63, Sherman's Addition, in said City, be graded, and paved with a Portland cement concrete pavement, and that a cast iron water main, connections, fittings and appurtenances, and copper water service connections and appurtenances be constructed therein.

All of the said work hereinbefore generally described shall be constructed in the manner, at the locations, within the limits, of the materials, and of the dimensions as shown upon and in accordance with the plans, profiles, drawings, typical cross-sections and specifications therefor contained in Document No. 213859, on file in the Office of the City Clerk of said City, and copies of which are on file in the Office of the City Engineer of said City, and by this reference thereto all said plans, profiles, drawings, typical crosssections and specifications are made a part hereof.

The said Common Council hereby determines and declares that serial bonds shall be issued to represent each assessment of twenty-five dollars or more remaining unpaid after the full expiration of thirty days from the date of the warrant, to represent the expenses of said work and improvement. Said serial bonds shall extend over a period of nine years from the second day of January next succeeding the fifteenth day of the next November following their date, and an even annual proportion of the principal sum thereof shall be payable by coupon on the second day of January every year after the fifteenth day of the next November following their date until the whole is paid. Said bonds shall bear interest at the rate of seven per cent. per annum, interest payable semi-annually by coupon, on all sums unpaid until the whole of said principal and interest are paid. Said bonds shall be issued and the principal and interest thereof shall be paid under and in pursuance of the Improvement Act of 1911, and amendments thereto.

That the contemplated work and improvement hereinbefore mentioned is in the opinion of said Common Council of more than local and ordinary public benefit, and the expenses of such work and improvement are made chargeable upon the district hereinafter described, and said common Council does hereby declare said district to be the district benefited by said work and improvement, and to be assessed to pay the costs and expenses thereof. Said district is described as follows, to-wit: All that real property in the said City of San Diego included within the exterior boundary lines of said district, as shown upon that certain plat No. 1140, indicating the exterior boundary lines of such district, which plat, approved by the Common Council, is on file in the Office of the City Engineer of said City; excepting therefrom all public Streets, roads, alleys, avenues and highways. Reference is hereby made to said plat for a particular description of such district.

NOTICE IS HEREBY GIVEN, that on Monday, the 28th day of November, 1927, at 10:00 o'clock A.M. in the Council Chamber of the City Hall of said The City of San Diego, any and all persons having any objections to the proposed work or improvement may appear before said Common Council and show cause why said proposed improvement should not be carried out in accordance with this Resolution.

That the Clerk of said City be, and he is hereby directed to cause this Resolution of Intention to be published twice in the Evening Tribune, a daily newspaper published and circulated in said City, and hereby designated for that purpose by the Common Council.

That the Street Superintendent of said City shall, after the adoption of this

Resolution of Intention, cause to be conspicuously posted along the line of said contemplated work or improvement, at not more than three hundred feet in distance apart, but not less than three in all, notices of the passage of this Resolution of Intention, and when the work to be done is only upon an entire crossing or intersection, or any part thereof, he shall cause such notices to be conspicuously posted in front of each quarter block or irregular block liable to be assessed, and when the work is chargeable upon a district, he shall cause such notices to be conspicuously posted upon all open Streets within such district at not more than three hundred feet in distance apart on each Street so posted; all in the time, form and manner required by law; and thereupon said Superintendent of Streets shall cause to be filed in the Office of the City Clerk of said City, an affidavit showing the posting of said notices of improvement.

The Common Council does not deem it advisable that the Clerk mail copies of the Notice of Improvement to owners or reputed owners, and he is not required to mail the same.

All of the herein proposed work shall be done in pursuance of an Act of the Legislature of the State of California, designated as the "Improvement Act of 1911," approved April 7, 1911, and amendments thereto.

Passed and adopted by the said Common Council of the said City of San Diego, California, this 31st day of October, 1927, by the following vote, to-wit: AYES-Councilmen Bruschi, Dowell, Maire, McMullen and Seifert NOES-None ABSENT-None

HARRY C. CLARK

President of the Common Council of the City of San Diego, California. I HEREBY CERTIFY that the above and foregoing Resolution of Intention was passed by the Common Council of the said City of San Diego, at the time and by the vote above stated. ALLEN H. WRIGHT City Clerk of the City of San Diego, California, and Ex-Officio (SEAL) (SEAL) City Clerk of the Common Council of the City of San Diego. By CLARK M. FOOTE, JR., Deputy RESOLUTION OF INTENTION NO. 43402 ALLEY IN BLOCK 11 UNIVERSITY HEIGHTS AND BLOCK 11, UNIVERSITY HEIGHTS SUBDIVISION OF PUEBLO LOT 1113.

RESOLVED, that it is the intention of the Common Council of the City of San Diego, California, to order the following work to be done and improvement to be made in said City, to-wit:

That the ALLEY IN BLOCK 11 UNIVERSITY HEIGHTS AND BLOCK 11, UNIVERSITY HEIGHTS SUB-DIVISION OF PUEBLO LOT 1113, in said City, between the north line of Madison Avenue and the south line of Adams Avenue, be graded, and paved with a Portland cement concrete pavement, and that cement concrete sewer laterals and appurtenances be constructed therein.

All of the said work hereinbefore generally described shall be constructed in the manner, at the locations, within the limits, of the materials, and of the dimensions as shown upon and in accordance with the plans, profiles, drawings, typical cross-sections and specifications therefor contained in Document No. 213858, on file in the Office of the City Clerk of said City, and copies of which are on file in the Office of the City Engineer of said City, and by this reference thereto all said plans, profiles, drawings, typical cross-sections and specifications are made a part hereof.

The said Common Council hereby determines and declares that serial bonds shall be issued to represent each assessment of twenty-five dollars or more remaining unpaid after the full expiration of thirty days from the date of the warrant, to represent the expenses of said work and improvement. Said serial bonds shall extend over a period of nine years from the second day of January next succeeding the fifteenth day of the next November following their date, and an even annual proportion of the principal sum thereof shall be payable by coupon on the second day of January every year after the fifteenth day of the next November following their date until the whole is paid. Said bonds shall-bear interest at the rate of seven per cent. per annum, interest payable semi-annually by coupon, on all sums unpaid until the whole of said principal and interest are paid. Said bonds shall be issued and the principal and interest thereof shall be paid under and in pursuance of the Improvement Act of 1911, and amendments thereto.

That the contemplated work and improvement hereinbefore mentioned is in the opinion of said Common Council of more than local and ordinary public benefit, and the expenses of such work and improvement are made chargeable upon the district hereinafter described, and said Common Council does hereby declare said district to be the district benefited by said work and improvement, and to be assessed to pay the costs and expenses thereof. Said district is described as follows, to-wit: All that real property in the said City of San Diego included within the exterior boundary lines of said district, as shown upon that certain plat No. 816, indicating the exterior boundary lines of such district, which plat, approved by the Common Council, is on file in the Office of the City Engineer of said City; excepting therefrom all public streets, roads, alleys, avenues and highways. Reference is hereby made to said plat for a particular description of such district.

NOTICE IS HEREBY GIVEN, that on Monday, the 28th day of November, 1927, at 10:00 o'clock A.M. in the Council Chamber of the City Hall of said The City of San Diego, any and all persons having any objections to the proposed work or improvement may appear before said Common Council and show cause why said proposed improvement should not be carried out in accordance with this Resolution.

That the Clerk of said City be, and he is hereby directed to cause this Resolution of Intention to be published twice in the Evening Tribune, a daily newspaper published and circulated in said City, and hereby designated for that purpose by the Common Council. That the Street Superintendent of said City shall, after the adoption of this Reso-

That the Street Superintendent of said City shall, after the adoption of this Resolution of Intention, cause to be conspicuously posted along the line of said contemplated work or improvement, at not more than three hundred feet in distance apart, but not less than three in all, notices of the passage of this Resolution of Intention, and when the work to be done is only upon an entire crossing or intersection, or any part thereof, he shall cause such notices to be conspicuously posted in front of each quarter block or irregular block liable to be assessed, and when the work is chargeable upon a district, he shall cause such notices to be conspicuously posted upon all open Streets within such district at not more than three hundred feet in distance apart on each Street so posted; all in the time, form and manner required by law; and thereupon said Superintendent of Streets shall cause to be filed in the Office of the City Clerk of said City, an affidavit showing the posting of said notices of improvement.

The Common Council does not deem it advisable that the Clerk mail copies of the Notice of Improvement to owners or reputed owners, and he is not required to mail the same.

All of the herein proposed work shall be done in pursuance of an Act of the Legislature of the State of California, designated as the "Improvement Act of 1911," approved April 7, 1911, and amendments thereto.

Passed and adopted by the said Common Council of the said City of San Diego, California, this 31st day of October, 1927, by the following wote, to-wit: AYES-Councilmen Bruschi, Dowell, Maire, McMullen and Seifert NOES-None

ABSENT-None

#### HARRY C. CLARK

President of the Common Council of the City of San Diego, California. I HEREBY CERTIFY that the above and foregoing Resolution of Intention was passed by the Common Council of the said City of San Diego, at the time and by the vote above stated. ALLEN H. WRIGHT City Clerk of the City of San Diego, California, and Ex-Officio (SEAL) Clerk of the Common Council of the City of San Diego.

· · · ·

By CEARK M. FOOTE, JR.,

Deputy.

DЭ

### RESOLUTION OF INTENTION NO.43403 ALLEY IN BLOCK 75. UNIVERSITY HEIGHTS.

.

RESOLVED, that it is the intention of the Common Council of the City of San Diego, California, to order the following work to be done and improvement to be made in said City, to-wit:

That the ALTEY IN BLOXK 75, UNIVERSITY HEIGHTS, in said City, between the southeasterly line of Mission Avenue and the northerly line of Meade Avenue, be graded, and paved with a Portland cement concrete pavement, and that cement concrete sewer laterals and appurtenances be constructed therein.

All of the said work hereinbefore generally described shall be constructed in the manner, at the locations, within the limits, of the materials, and of the dimensions as shown upon and in accordance with the plans, profiles, drawings, typical cross-sections and specifications therefor contained in Document No. 213862, on file in the Office of the City Clerk of said City, and copies of which are on file in the Office of the City Engineer of said City, and by this reference thereto all said plans, profiles, drawings, typical cross-sections and specifications are made a part hereof. The said Common Council here by determines and declares that serial bonds shall be issued to represent each assessment of twenty-five dollars or more remaining unpaid after the full expiration of thirty days from the date of the warrant, to represent the expenses of said work and improvement. Said serial bonds shall extend over a period of nine years from the second day of January next succeeding the fifteenth day of the next November follow ing their date, and an even annual proportion of the principal sum thereof shall be payable by coupon on the second day of January every year after the fifteenth day of the next November following their date until the whole is paid. Said bonds shall bear interest at the rate of seven per cent. per annum, interest payable semi-annually by coupon, on all sums unpaid until the whole of said principal and interest are paid. Said bonds shall be issued and the principal and interest thereof shall be paid under and in pursuance of the Improvement Act of 1911, and amendments thereto.

That the contemplated work and improvement hereinbefore mentioned is in the opinion of said Common 'ouncil of more than local and ordinary public benefit, and the expenses of such work and improvement are made chargealbe upon the district hereinafter described, and said Common Council does hereby declare said district to be the district benefited by said work and improvement, and to be assessed to pay the costs and expenses thereof. Said district is described as follows, to-wit: All that real property in the said City of San Diego included within the exterior boundary lines of said district, as shown upon that certain plat No. 1108, indicating the exterior boundary lines of such district, which plat, approved by the Common Council, is on file in the office of the City Engineer of said City; excepting therefrom all public streets, roads, alleys, avenues and highways. Reference is hereby made to said plat for a particular description of such district.

NOTICE IS HEREBY GIVEN, that on Monday, the 28th day of November, 1927, at 10:00 o'clock A.M. in the Council Chamber of the City Hall of said The City of San Diego, any and all persons having any objections to the proposed work or improvement may appear beforesaid Common Council and show cause why said proposed improvement should not be carried out in accordance with this Resolution.

That the Clerk of said City be, and he is hereby directed to cause this Resolution of Intention to be published twice in the Evening Tribune, a daily newspaper published and circulated in said City, and hereby designated for that purpose by the Common Council.

That the Street Superintendent of said City shall, after the adoption of this Resolution of Intention, cause to be conspicuously posted along the line of said contemplated work or improvemtne, at not more than three hundred feet in distance apart, but not less than three in all, notices of the passage of this Resolution of Intention, and when the work to be done is only upon an entire crossing or intersection, or any part thereof, he shall cause such notices to be conspicuously posted in front of each quarter block or irregular block liable to be assessed, and when the work is chargeable upon a district, he shall cause such notices to be conspicuously posted upon all open Streets within such district at not more than three hundred feet in distance apart on each Street so posted; all in the time, form and manner required by law; and thereupon said Superintendent of Streets shall cause to be filed in the Office of the City Clerk of said City, an affidavit showing the posting of said notices of improvement.

The Common Council does not deem it advisable that the Clerk mail copies of the Notice of Improvement to owners or reputed owners, and he is not required to mail the same.

All of the herein proposed work shall be done in pursuance of an Act of the Legislature of the State of California, designated as the "Improvement Act of 1911," approved April 7, 1911, and amendments thereto.

Passed and adopted by the said Common Council of the said City of San Diego, California, this 31st day of October, 1927, by the following vote, to-wit: AYES-Councilmen Bruschi, Dowell, Maire, McMullen and Seifert NOES-None

HARRY C. CLARK

· . ·

President of the Common Council of the City of San Diego, California. I HEREBY CERTIFY that the above and foregoing Resolution of Intention was passed by the Common Council of the said City of San Diego, at the time and by the vote above stated. ALLEN H. WRIGHT

City Clerk of the City of San Diego, California, and Ex-Officio Clerk of the Common Council of the City of San Diego.

By CLARK M. FOOTE, JR.,

Deputy.

### RESOLUTION OF INTENTION NO. 43404

ALLEY IN BLOCK 195, UNIVERSITY HEIGHTS. RESOLVED, that it is the intention of the Common Council of the City of San Diego, California, to order the following work to be done and improvement to be made in said City,

ABSENT-None

(SEAL)

ı

to-wit:

That the ALLEY IN BLOCK 195, UNIVERSITY HEIGHTS, in said City, between the north line of University Avenue and the south line of Lincoln Avenue, be graded, and paved with a Portland cement concrete pavement, and that cement concrete curbs be constructed therein.

All of the said work hereinbefore generally described shall be constructed in the manner, at the locations, within the limits, of the materials, and of the dimensions as shown upon and in accordance with the plans, profiles, drawings, typical cross-sections and specifications therefor contained in Document No. 213855, on file in the Office of the City Clerk of said City, and copies of which are on file in the Office of the City Engineer of said City, and by this reference thereto all said plans, profiles, drawings, typical cross-sections and specifications are made a part hereof.

The said Common Council hereby determines and declares that serial bonds shall be issued to represent each assessment of twenty-five dollars or more remaining unpaid after the full expiration of thirty days from the date of the warrant, to represent the expenses of said work and improvement. Said serial bonds shall extend over a period of nine years from the second day of January next succeeding the fifteenth day of the next November following their date, and an even annual proportion of the principal sum thereof shall be payable by coupon on the second day of January every year after the fifteenth day of the next November following their date until the whole is paid. Said bonds shall bear interest at the rate of seven per cent. persannum, interest payalbe semi-annually by coupon, on all sums unpaid until the whole of said principal and interest are paid. Said bonds shall be issued and the principal and interest thereof shall be paid under and in pursuance of the Improvement Act of 1911, and amendments thereto.

That the contemplated work and improvement hereinbefore mentioned is in the opinion of said Common Council of more than local and ordinary public benefit, and the expenses of such work and improvement are made chargeable upon the district hereinafter described, and said Common Council does hereby declare said district to be the district benefited by said work and improvement, and to be assessed to pay the costs and expenses thereof. Said district is described as follows, to-wit: All that real property in the said City of San Diego included within the exterior boundary lines of said district, as shown upon that certain plat No. 1118, indicating the exterior boundary lines of such district, which plat, approved by the Common Council, is on file in the Office of the City Engineer of said City; excepting therefrom all public streets, roads, alleys, avenues and highways. Reference is hereby made to said plat for a particular description of such district.

NOTICE IS HEREBY GIVEN, that on Monday, the 28th day of November, 1927, at 10:00 o'clock A.M. in the Council Chamber of the City Hall of said The City of San Diego, any and all persons having any objections to the proposed work or improvement may appear before said Common Council and show cause why said proposed improvement should not be carried out in accordance with this Resolution.

That the Clerk of said City be, and he is hereby directed to cause this Resolution of Intention to be published twice in the Evening Tribune, a daily newspaper published and circulated in said City, and hereby designated for that purpose by the Common Council. That the Street Superintendent of said City shall, after the adoption of this Keso-

That the Street Superintendent of said City shall, after the adoption of this Kesolution of Intention, cause to be conspicuously posted along the line of said contemplated work or improvement, at not more than three hundred feet in distance apart, but not less than three in all, notices of the passage of this Resolution of Intention, and when the work to be done is only upon an entire crossing or intersection, or any part thereof, he shall cause such notices to be conspicuously posted in front of each quarter block or irregular block liable to be assessed, and when the work is chargeable upon a district, he shall cause such notices to be conspicuously posted upon all open Streets within such district at not more than three hundred feet in distance apart on each Street so posted; all in the time, form and manner required by law; and thereupon said Superintendent of Streets shall cause to be filed in the Office of the City Clerk of said City, an affidavit showing the posting of said notices of improvement.

The Common Council does not deem it advisable that the Clerk mail copies of the Notice of Improvement to owners or reputed owners, and he is not required to mail the same.

All of the herein proposed work shall be done in pursuance of an Act of the Legislature of the State of California, designated as the "Improvement Act of 1911," approved April 7, 1911, and amendments thereto.

Passed and adopted by the said Common Council of the said City of San Diego, California, this 31st day of October, 1927, by the following vote, to-wit: AYES-Councilmen Bruschi, Dowell, Maire, McMullen and Seifert NOES-None ABSENT-None

HARRY C. CLARK

President of the Common Council of the City of San Diego, California. I HEREBY CERTIFY that the above and foregoing Resolution of Intention was passed by the Common Council of the said City of San Diego, at the time and by the vote above stated. ALLEN H. WRIGHT

(SEAL)

City Clerk of the City of San Diego, California, and Ex=Officio Clerk of the Common Council of the City of San Diego. By CLARK M. FOOTE, JR.,

The Me POOLE, Daws

# Deputy.

ÐÐ

### RESOLUTION NO. 43405

BE IT RESOLVED by the Common Council of the City of San Diego, as follows:

That all bids received for paving and otherwise improving COPELAND AVENUE, under Resolution of Intention No. 42832, adopted September 6th, 1927, be, and the same are hereby rejected, and

BE IT FURTHER RESOLVED that Resolution of Intention No. 42832, adopted September 6th, 1927, and all other proceedings taken thereunder, be and the same is hereby repealed and abandoned, and

BE IT FURTHER RESOLVED that the City Engineer be and he is hereby directed to prepare new plans and specifications for said work and improvement, and that the words "QUARRIED ROCK" be eliminated from said specifications.

### RESOLUTION NO. 43406

BE IT RESOLVED by the Common Council of the City of San Diego, as follows: That the City Engineer, be, and he is hereby authorized and directed to eliminate from all future Public Improvement Sepcifications the words "QUARRIED ROCK".

> RESOLUTION NO. 43407 DIRECTING NOTICE OF FILING OF ASSESSMENT AND OF THE

TIME AND PLACE OF HEARING THEREOF.

RESOLVED by the Common Council of the City of San Diego, California:

That the City Clerk of said City be, and he is hereby, authorized and directed to give notice of the filing by the Superintendent of Streets of said City of his assessment No. 1064, made to cover the costs and expenses of the work done upon Georgia Street in said City, under Resolution of Intention No. 41337, adopted April 18, 1927, by said Council and also of the time and the place, to be therein fixed by said Clerk, when all persons interested in said work or assessment will be heard by said Common Council, by posting, mailing and publishing such notice in manner and form required by law, requiring all persons interested therein and feeling aggrieved thereby, to file in writing their appeals therefrom, prior to the day fixed for said hearing. Such notice shall be published twice in the EVENING TRIBUNE, a newspaper published and circulated daily in said City (except Sunday) and hereby designated for that purpose. The first publication of such notice shall be not less than fifteen (15) days before the time fixed for such hearing.

### RESOLUTION NO. 43408

BE IT RESOLVED by the Common Council of the City of San Diego, as follows:

That the City Engineer is hereby directed to furnish this Common Council with plans, drawings, typical cross-sections and specifications for the paving of the east-and-west ALLEY IN BLOCK 63, NOFMAL HEIGHTS, in said City. That said City Engineer is further directed to prepare a plat showing the exterior

That said City Engineer is further directed to prepare a plat showing the exterior boundaries of the district of lands in said City to be affected and benefited by, and to be assessed to pay the costs and expensess of said improvement.

BE IT RESOLVED by the Common Council of the City of San Diego, as follows: That the City Engineer is hereby directed to furnish this Common Council with plans, drawings, typical cross-sections and specifications for the construction and installation of a SEWER to serve BLOCKS 43, 44 AND 46, MIDDLETOWN ADDITION, in said City.

That said City Engineer is further directed to prepare a plat showing the exterior boundaries of the district of lands in said City to be affected and benefited by, and to be assessed to pay the costs and expenses of said improvement.

### RESOLUTION NO. 43410

BE IT RESOLVED by the Common Council of the City of San Diego, as follows: That the work of Robt. W. Snyder, architect, on a Library Building on Lots 25 and 26, Block 2, Reed & Hubbell's Addition, in the City of San Diego, heretofore performed and now completed, be, and the same is hereby accepted on behalf of the City of San Diego. And the City Auditor of said City is hereby authorized and directed to honor requisitions for the payment of the contract price for said work.

### RESOLUTION NO. 43411

BE IT RESOLVED by the Common Council of the City of San Diego, as follows: That the City Engineer is hereby directed to furnish this Common Council with plans, drawings, typical cross-sections and specifications for the paving of BENSON STREET, LINWOOD STREET and CHALMERS STREET, as petitioned for under Document No. 213877 filed in the Office of the City Clerk October 21, 1927, upon completion of proceedings for the opening of said streets.

That said City Engineer is further directed to prepare a plat showing the exterior boundaries of the district of lands in said City to be affected and benefited by, and to be assessed to pay the costs and expenses of said improvement.

### RESOLUTION NO. 43412

BE IT RESOLVED by the Common Council of the City of San Diego, as follows: That the City Engineer is hereby directed to furnish this Common Council with elevations for the establishment of the grade of the ALLEY IN BLOCK 73, VILLA TRACT LA JOLLA PARK, in the City of San Diego, California.

### RESOLUTION NO. 43413

BE IT RESOLVED by the Common Council of the City of San Diego, as follows: That the City Engineer of said City be, and he is hereby authorized and directed to furnish this Common Council with a particular description of the lands necessary to be taken for the Widening, Opening and Extending of BENSON STREET, LINWOOD STREET and CHALMERS STREET, in said City, as petitioned for under Document No. 213877 filed in the Office of the City Clerk October 21, 1927.

And the said City Engineer is further directed to furnish this Common Council with a description of the exterior boundaries of the district of lands in said City to be affected and benefited by, and to be assessed to pay the costs, damages and expenses of the said improvement.

### RESOLUTION NO. 43414

BE IT RESOLVED by the Common Council of the City of San Diego, as follows: That the City Engineer is hereby directed to furnish this Common Council with plans, drawings, typical cross-sections and specifications for the paving of COLUMBIA STREET, between Pringle Street and Clark Street, in said City. That said City Engineer is further directed to prepare a plat showing the exterior

That said City Engineer is further directed to prepare a plat showing the exterior boundaries of the district of lands in said City to be affected and benefited by, and to be assessed to pay the costs and expenses of said improvement.

### RESOLUTION NO. 43415

BE IT RESOLVED by the Common Council of the City of San Diego, as follows: That the City Engineer is hereby directed to furnish this Common Council with plans, drawings, typical cross-sections and specifications for the grading, sidewalking and curbing of PENNSYLVANIA AVENUE, between Kite Street and the east line of Marine View, in said City. That said City Engineer is further directed to prepare a plat showing the exterior boundaries of the district of lands in said City to be affected and benefited by, and to be

16

assessed to pay the costs and expenses of said improvement.

### RESOLUTION NO. 43416

BE IT RESOLVED by the Common Council of the City of San Diego, as follows: That the City Engineer is hereby directed to furnish the Common Council with a diagram of the property affected and benefited by the work and improvement on Ohio Street, paving, as particularly described in Resolution of Intention No. 42448 and to be assessed to pay the expenses thereof.

### RESOLUTION NO. 43417

BE IT RESOLVED by the Common Council of the City of San Diego, as follows: That the offer of the Marbelite Corporation of America, filed in the Office of the City Clerk May 18, 1927, under Document No. 206836, agreeing to furnish Marbelite Type No. 1110 single-light concrete lighting posts, equipped with cast brass globe holder, to any and all contractors desiring to bid on the installation of an ornamental lighting system in -WEST CLIFFE PLACE, entire length, WILLOW STREET, from Voltaire to Whittier Street, WHITTIER STREET, from Willow to Rosecrans Street, and EDITH LANE, entire length, in said City, at the price named in said offer and license agreement, be, and the said offer is hereby apcepted.

### RESOLUTION NO. 43418

BE IT RESOLVED by the Common Council of the City of San Diego, as follows:

That the offer of the General Electric Company, filed in the Office of the City Clerk July 1, 1927, under Document No. 208797, agreeing to furnish Form 12 Novalux Units less casing but with guard ring, similar to catalog number 258986 complete with number 118 globe, number 1118 canopy, light alabaster glassware and catalog number 1340228 dome refractor and equipped and supplied with form 25 Novalux Small basket units without bracket similar to catalog number 256724, to any and all contractors desiring to bid on the installation of an ornamental lighting system in WEST CLIFFE PLACE, entire length, WILLOW STREET, from Voltaire to Whittier Street, WHITTIER STREET, from Willow to Rosecrans Street, and EDITH LANE, entire length, at the price named in said offer and license agreement, be, and the said offer is hereby accepted.

### RESOLUTION NO. 43419

BE IT RESOLVED by the Common Council of the City of San Diego, as follows: That the offer of the Westinghouse Electric & Manufacturing Company, filed in the Office of the City Clerk July 1, 1927, under Document No. 208796, agreeing to furnish Style #352688 Safety Coils to any and all contractors desiring to bid on the installation of an ornamental lighting system in WEST CLIFFE PLACE, entire length, WILLOW STREET, from Voltaire to Whittier Street, WHITTIER STREET, from Willow to Rosecrans Street, and EDITH LANE, entire length, in said City, at the price named in said offer and license agreement, be, and the said offer is hereby accepted.

### RESOLUTION NO. 43420

BE IT RESOLVED by the Common Council of the City of San Diego, as follows:

That a loading and unloading zone be and it is hereby established on the east side of Fifth Street, beginning at a point 15 feet north of the fire plug at the northeast corner of the intersection of Broadway and Fifth, and extending thence north for a distance of 45 feet.

The manager of operation is hereby instructed to have the curb properly painted to carry this zoning into effect.

#### RESOLUTION NO. 43421

BE IT RESOLVED by the Common Council of the City of San Diego, as follows:

That the loading and unloading zone on the east side of Third Street, adjacent to the U.S.Grant Hotel, be, and it is hereby established as follows:

Starting at the north line of Broadway and extending thence northerly to the north line of the Third Street entrance to the hotel.

The Manager of Operation is hereby instructed to have the curb properly painted to carry this zoning into effect.

### RESOLUTION NO. 43422

BE IT RESOLVED by the Common Council of the City of San Diego, as follows: That a majority of the members of the Common Council be, and they are hereby authorized and directed to-enter into contract with J. A. Hunt for the construction of a central fire alarm station in Balboa Park, in accordance with the plans and specifications referred to in said contract, and for the contract price therein set forth.

#### RESOLUTION NO. 43423

BE IT RESOLVED by the Common Council of the City of San Diego, as follows:

That a majority of the members of the Common Council be, and they hereby are authorized and empowered to enter into an option agreement with Henry T. Pearce, wherein and whereby the said Henry T. Pearce grants to the City of San Diego an option to purchase for the sum of three thousand dollars (\$3000.00) at any time prior to February 1, 1928, the following described real estate, to-wit:

All that real property situated in the County of San Diego, State of California, bounded and described as follows: Commencing at the southeast corner of Section 19, Township 14 South, Range 1 East S.B.M., and running West on Section line 750 feet; thence North 300 feet; thence mast, parallel to said section line, 412 feet; thence Southeast to the point of beginning; also, any and all water rights of whatsoever nature of kind belonging to and appurtement to said lands, but excepting the improvements thereon.

Ten per cent. (10%) of the price to be paid upon delivery of sufficient deed and certificate of title to the Union Title Insurance Company of San Diego, the balance if and when the option to purchase is exercised.

### RESOLUTION NO. 43424

BE IT RESOLVED by the Common Council of the City of San Diego, as follows: That the deed of Luellah E. Barlow, executed in favor of the City of San Diego, bearing date October 4, 1927, conveying to said City an easement and right of way for drain pipe purposes through, along and across a portion of Lot 21, Block 196, University Heights, according to Amended Map thereof made by G. A. d'Hemecourt, filed in the Office of the County Recorder of San Diego County, California, be, and the said deed is hereby accepted on the conditions therein expressed;

And the City Clerk of said City is hereby authorized and directed to file the said deed of record in the Office of the County Recorder of San Diego County, California, together with a certified copy of this Resolution.

### RESOLUTION NO. 43425

BE IT RESOLVED by the Common Council of the City of San Diego, as follows: That the deed of George W. Crouch, Charles C. Crouch and Iva M. Crouch, executed in favor of the City of San Diego, bearing date September 27, 1927, conveying to said City an easement and right of way for Street purposes through, along the across a portion of Lot 6, Block 3, Larchmont, according to Map thereof No. 1319, filed in the Office of the County Recorder of San Diego County, California, be, and the said deed is hereby accepted, and the lands therein conveyed are hereby set aside and dedicated to the public use as and for a public Street and the same is hereby named 60TH STREET:

And the City Clerk of said City is hereby authorized and directed to file the said deed of record in the Office of the County Recorder of San Diego County, California, together with a certified copy of this Resolution.

### RESOLUTION NO. 43426

BE IT RESOLVED by the Common Council of the City of San Diego, as follows: That the deed of William J. Crower and Elizabeth N. Crower, executed in favor of the City of San Diego, bearing date September 12, 1927, conveying to said City an easement and right of way for sewer purposes through, along and across Lots 1 and 2, in Block 201 of Middletown Addition, according to Map thereof on file in the Office of the County Recorder of San Diego County, California, be, and the said deed is hereby accepted on the conditions therein expressed;

And the City Clerk of said City is hereby authorized and directed to file the said deed of record in the Office of the County Recorder of San Diego County, California, together with a certified copy of this Resolution.

### RESOLUTION NO. 43427

BE IT RESOLVED by the Common Council of the City of San Diego, as follows: That the deed of Frank Gabrielson and Tekla Gabrielson, executed in favor of the City of San Diego, bearing date September 23, 1927, conveying to said City an easement and right of way for sewer purposes through, along and across Lot 1. in Block 48. Middletown Addition, according to Partition Map thereof made by J. E. Jackson and on file in the Office of the County Recorder of San Diego County, California, be, and the said deed is hereby accepted on the conditions therein expressed;

And the City Clerk of said City is hereby authorized and directed to file the said deed of record in the Office of the County Recorder of San Diego County, California, together with a certified copy of this Resolution.

### RESOLUTION NO. 43428

BE IT RESOLVED by the Common Council of the City of San Diego, as follows: That the City Clerk of said City, be, and he is hereby authorized and directed to file of record in the Office of the County Recorder of San Diego County, California, that certain partial release of mortgage, dated September 28, 1927, whereby a portion of Lot 6, Block 3, Larchmont, according to Map thereof No. 1319, filed in the Office of the County Recorder of San Diego County, California, is released from the lien of that certain mortgage made by F. T. Moore to Jeannette T. Gay, dated March 16, 1926.

### RESOLUTION NO. 43429

BE IT RESOLVED by the Common Council of the City of San Diego, as follows: That the deed of C. T. Lang, executed in favor of the City of San Diego. bearing date October 4, 1927, conveying to said City an easement and right of way for drain pipe purposes through, along and across a portion of Lots 35 and 36, Block 34, Fairmount Addition to City Heights, according to Map thereof No. 1035, filed in the Office of the County Record er of San Diego County, California, be, and the said deed is hereby accepted on the conditions therein expressed;

And the City Clerk of said City is hereby authorized and directed to file the said deed of record in the Office of the County Recorder of San Diego County, California, together eith a certified copy of this Resolution.

### RESOLUTION NO. 43430

BE IT RESOLVED by the Common Council of the City of San Diego, as follows: That the deed of Earl A. Lombard and Hettie Lombard, executed in favor of the City of San Diego, bearing date October 10, 1927, conveying to said City for sewer purposes an easement and right of way through, along and across Lot 8, Block 90, City Heights, according to Map thereof on file in the Office of the County Recorder of San Diego County, California, be, and the said deed is hereby accepted on the conditions therein expressed;

And the City Clerk of said City is hereby authorized and directed to file the said deed of record in the Office of the County Recorder of San Diego County, California, together with a certified copy of this Resolution.

### RESOLUTION NO. 43431

BE IT RESOLVED by the Common Council of the City of San Diego, as follows: That the quitclaim deed of Mead Haskell Company, executed in favor of the City of San Diego, bearing date August 5, 1927, releasing and quitclaiming to said City an easement and right of way for sewer purposes through, along and across Lot 8, Block 90, City Heights, according to Map thereof on file in the Office of the County Recorder of San Diego County. California, be, and the said deed is hereby accepted on the conditions therein expressed; And the City Clerk of said City is hereby authorized and directed to file the said quitclaim deed of record in the Office of the County Recorder of San Diego County, California, together with a certified copy of this Resolution.

RESOLUTION NO. 43432

BE IT RESOLVED by the Common Council of the City of San Diego, as follows: That the deed of Hattie W. Moore, executed in favor of the City of San Diego, bearing date October 20, 1927, conveying to said City an easement and right of way for sewer purposes through, along and across a portion of Lot 52, Block C of Villa Lots 165 to 184 inclusive, Normal Heights, according to Map thereof No. 1157 on file in the Office of the County Recorder of San Diego County, California, be, and the said deed is hereby accepted on the conditions therein expressed;

And the City Clerk of said City is hereby authorized and directed to file the said deed of record in the Office of the County Recorder of San Diego County, California, together with a certified copy of this Resolution.

# RESOLUTION NO. 43433

R E S O L U T I O N NO. 43433 BE IT RESOLVED by the Common Council of the City of San Diego, as follows: That the deed of the Southern California, Home Building Company and Henry Nolte, executed in favor of the City of San Diego, bearing date October 3, 1927, conveying to said City an easement and right of way for drain pipe purposes through, along and across a portion of Lot 34, Block 34, Fairmount Addition to City Heights, according to Map thereof No. 1035, filed in the Office of the County Recorder of San Diego County, California, be, and the said deed is hereby accepted on the conditions therein expressed; And the City Clerk of said City is hereby authorized and directed to file the said deed of record in the Office of the County Recorder of San Diego County, California, together with a certified conv of this Resolution.

with a certified copy of this Resolution.

BE IT RESOLVED by the Common Council of the City of San Diego, as follows: That the deed of the Street Lien Corporation, executed in favor of the City of San Diego, bearing date September 29, 1927, conveying to said City an easement and right of way for drain pipe purposes through, along and across a portion of Lots 14, 15, 16, 17 and 18, Block 196, University Heights, according to Amended Map thereof made by G. A. d'Hemecourt, filed in the Office of the County Recorder of San Diego County, together with a portion of the east 10 feet of Florida Street closed to public use adjoining said Lots 14 and 15, be, and the said deed is hereby accepted on the conditions therein expressed;

And the City Clerk of said City is hereby authorized and directed to file the said deed of record in the Office of the County Recorder of San Diego County, California, together with a certified copy of this Resolution.

### RESOLUTION NO. 43435

BE IT RESOLVED by the Common Council of the City of San Diego, as follows: That the deed of Elizabeth M. Tunnell and Jane C. Tunnell, executed in favor of the City of San Diego, bearing date April 28, 1927, conveying to said City for Street purposes a portion of Lot 27, Soledad Terrace, according to Map thereof No. 1618, filed in the Office of the County Recorder of San Diego County, California, be, and the said deed is hereby accepted, and the lands therein conveyed are hereby set aside and dedicated to the public use as and for a public Street and the same is hereby named TUNA LANE;

And the City Clerk of said City is hereby authorized and directed to file the said deed of record in the Office of the County Recorder of San Diego County, California, together with a certified copy of this Resolution.

### RESOLUTION NO. 43436

BE IT RESOLVED by the Common-Council of the City of San Diego, as follows:

That the deed of the Union Trust Company of San Diego, executed in favor of the City of San Diego, bearing date September 28, 1927, conveying to said City an easement and right of way for Street purposes through, along and across a portion of Acre Lot 11, Pueblo Lot 1784, according to Map thereof on file in the Office of the County Recorder of San Diego, County, California, be, and the said deed is hereby accepted, and the lands therein conveyed are hereby set aside and dedicated to the public use as and for a public Street and the same is hereby named TUNA LANE;

And the City Clerk of said City is hereby authorized and directed to file the said deed of record in the Office of the County REcorder of San Diego County, California, together with a certified copy of this Resolution.

### RESOLUTION. NO. 43437

BE IT RESOLVED by the Common Council of the City of San Diego, as follows: That the deed of the Union Trust Company of San Diego, executed in favor of the City of San Diego, bearing date September 28, 1927, conveying to said City an easement and right of way for street purposes through, along and across a portion of Lot 8, Block D, West Hollywood, according to Map thereof No. 1551, filed in the Office of the County Recorder of San Diego County, California, be, and the said deed is hereby accepted, and the easement therein conveyed is hereby set aside and dedicated to the public use as and for a public Street and the same is hereby named MARKET STREET;

And the City Clerk of said City is hereby authorized and directed to file the said deed of record in the Office of the County Recorder of San Diego County, California, together with a certified copy of this Resolution...

### RESOLUTION NO. 43438

BE IT RESOLVED by the Common Council of the City of San Diego, as follows:

That the deed of the Union Trust Company of San Diego, executed in favor of the City of San Diego, bearing date September 28, 1927, conveying to said City an easement and right of way for Street purposes through, along and across a portion of Lot 1, Block E, West Hollywood, according to Map thereof No. 1551, filed in the Office of the County Recorder of San Diego County, California, be, and the said deed is hereby accepted, and the easement therein conveyed is hereby set aside and dedicated to the public use-as and for a public Street and the same is hereby named MARKET STREET:

And the City Clerk of said City is hereby authorized and directed to file the said deed of record in the Office of the County Recorder of San Diego County, California, together with a certified copy of this Resolution.

#### RESOLUTION NO. 43439

# BE IT RESOADOBTING MAP OF WEST ATLANTIC STREET ADDITION. AND

ACCEPTING THE PUBLIC STREET AND EASEMENTS THEREON.

BE IT RESOLVED by the Common Council of the City of San Diego, as follows:

Said Common Council hereby finds that that certain map, entitled: "WEST ATLANTIC STREET ADDITION, being a Subdivision of those portions of Pueblo Lots 326 and 327 of Pueblo Lands of San Diego, in the City of San Diego, County of San Diego, State of California, according to Map thereof by James Pascoe, described as follows:

Beginning at the most Southerly corner of said Pueblo Lot 326; thence along the Southwesterly lines of Pueblo Lots 326 and 327, N. 53° 56' 40" W. 767.84 feet to a concrete monument at the intersection of the Southerly line of Barnett Avenue with the Southwesterly line of West Atlantic Street; thence along the Southerly line of West Atlantic Street, S. 60° 44' 10" E., 773.38 feet to the southeasterly line of Pueblo Lot 326; thence along the Southeasterly line of said Pueblo Lot 326, S. 36° 09' 20" W. 91.46 feet to the point of beginning; also, beginning at the most Easterly corner of Pueblo Lot 326; thence N. 57° 02 W. along the Northeasterly line of said Pueblo Lot, 8.55 feet to the Southerly line of San Diego Electric Company's right-of-way; thence along said Southerly right-of-way line, N. 85° 00' W. 725.32 feet to the Northeasterly line of West Atlantic Street; thence S. 60° 44' 10" E. along said line of Atlantic Street, 314.84 feet to the beginning of a tangent curve concave to the North having a radius of 362.5 feet; thence along the arc of said curve (being the Northerly line of Subway Street) thru a central angle of 76° 24' 30" an arc distance of 483.42% to the Westerly line of Witherby Street; thence along said Westerly line, N. 36° 09' 20" E: 20.37 feet to the point of beginning", as surveyed by D. A. Loebenstein, C.E., is made in the manner and form prescribed by law, and conforms to the surrounding surveys; and that said Map and the subdivision of land shown thereon is hereby allowed; and said Common Council hereby accepts on behalf of the public the following Street whown on said Map, to-wit: Portion of West Atlantic Street, and easements shown thereon for public utilities purposes. And said Street and easements are hereby declared to be public Street and easements, and dedicated to the public use. The Clerk of said City is hereby authorized and directed to endorse upon said Map, as and for the act of this Common Council, that said Street and easements are accepted on be half of the public as hereinbefore stated. Passed and adopted by the said Common Council of the said City of San Diego, California, this 31st day of October, 1927, by the following vote, to-wit: AYES-Councilmen Bruschi, Dowell, Maire, McMullen and Seifert NOES-None ABSENT-None HARRY C. CLARK President of the Common Council of the City of San Diego, California I HEREBY CERTIFY that the above and foregoing Resolution was passed by the Common Council of the said City of San Diego, at the time and by the vote, above stated. ALLEN H. WRIGHT City Clerk of the City of San Diego, California, and Ex-Officio Clerk of the Common Council of the City of San Diego. (SEAL) By CLARK M. FOOTE, JR. Deputy. RESOLUTION NO. 43440 BEFORE THE COMMON COUNCIL OF THE CITY OF SAN DIEGO, CALIFORNIA. IN THE MATTER OF A RESOLUTION DIRECTING THE CITY CLERK OF THE CITY OF SAN DIEGO, IN BEHALF OF ACQUISITION AND THE CITY OF SAN DIEGO, TO MAKE APPLICA-IMPROVEMENT DIS-TION TO THE SECRETARY OF WAR FOR APPRO-4 TRICT NO. 1 OF THE CITY OF SAN VAL OF PLANS FOR THE CONSTRUCTION OF TWO BRIDGES AND A CAUSE-WAY ACROSS DIEGO. MISSION BAY. WHEREAS, on the 7th day of May, 1927, a petition was filed with this Common Council signed by a large number of residents and property owners in La Jolla and Pacific Beach, praying that a public highway be opened and paved from a point on West Point Loma Boulevard in a Northwesterly direction across Mission Bay to connect with the Southeasterly end of Crown Point; and WHEREAS, thereafter and on the 23rd day of May, 1927, this Council, proceeding under the provisions of the "Acquisition and Improvement Act of 1925." appointed Paul R. Watson, Engineer of said work, and directed him to prepare and furnish this Council with specifications for the work proposed to be done; and WHEREAS, the said Engineer, proceeding in the discharge of his said duties. has caused surveys to be made of the said route, and soundings to be made of the said Bay, along the line of the said road, and has filed with this Council plans for the construction of two bridges and a cause-way across the said Mission Bay, for the purpose of accompanying an application to the Secretary of War for approval by the Chief of Engineer and the Secretary of War; NOW. THEREFORE. THE COMMON COUNCIL OF THE CITY OF SAN DIEGO HEREBY RESOLVE AS FOLLOWS: Section 1. That the City Clerk of said City of San Diego, for and on behalf of the City of San Diego, be, and he is hereby instructed to make application to the Secretary of War for permission to construct two bridges and a cause-way across Mission Bay in the City of San Diego, in accordance with the said plans, a copy whereof is attached hereto, and marked "Exhibit A", and to forward the said application and plans to the District Engineer, United States Army, Central Building, Los Angeles, California, for transmission to the Secretary of War. Section 2. That the said application be in the form set out in the copy thereof, marked "Exhibit B", and attached hereto. Section 3. That the said application shall be presented in quadruplicate. and that accompanying each copy of the same shall be a certified copy of this Resolution. Section 4. Provided, however, that nothing in this Resolution contained shall be construed to be a waiver on the part of the said City of San Diego, or the Common Council of said City, to reject, modify, or amend any plans or specifications relating to the work hereinbefore mentioned; and reserving to the property owners within the district to be assessed to pay the cost of the said work, all right of protest in all particulars as provided by the said Act under which this work is to be constructed; it being understood, however, that should any changes or modifications be made which would conflict with or vary from the drawing attached hereto, marked "Exhibit A", that an amended or new application shall in such event be made to the Secretary of War.

bL

(SEAL)

Passed and adopted by the said Common Council of the said City of San Diego,

California, this 31st day of October, 1927, by the following vote, to-wit: AYES-Councilmen Dowell, McMullen and Seifert NOES-Nouncilmen Bruschi and Maire ABSENT-None HARRY C. CLARK

President of the Common Council of the City of San Diego, California. I HEREBY CERTIFY that the above and foregoing Resolution was passed by the Common Council of the said City of San Diego, at the time and by the vote, above stated. ALLEN H. WRIGHT

City Clerk of the City of San Diego, California, and Ex-Officio Clerk of the Common Council of the City of San Diego.

By CLARK M. FOOTE, JR.,

Deputy.

### RESOLUTION NO. 43441

BE IT RESOLVED, by the Common Council of the City of San Diego, as follows: Pursuant to the provisions incorporated in and made a part of that certain contract between the City of San Diego and C. E. Green, executed on the 10th day of May, 1926, and on file in the Office of the City Clerk of said City under Document No. 189101, C.E.Green be, and he is hereby authorized and directed to do certain extra work in connection with the replacement of culverts in the County Highway right-of-way, in addition to that authorized by Resolution No. 42649, adopted by the Common Council on August 15th, 1927, the cost of which will not exceed the sum of six hundred fifty dollars (\$650.00).

BE\_IT FURTHER RESOLVED that the Assistant Manager of Operation in charge of Water Development be, and he is hereby authorized to issue the necessary work order providing for said extra work and the furnishing of materials therefor, as is authorized by the terms and provisions of said specifications incorporated in said contract hereinabove described; provided, however, that said extra work shall not exceed the sum of six hundred fifty dollars (\$650.00).

### RESOLUTION. 43442 ADOPTING MAP OF MARKET STREET ADDITION, AND ACCEPTING THE PUBLIC STREETS THEREIN.

BE IT RESOLVED by the Common Council of the City of San Diego, as follows:

Said Common Council hereby finds that that certain map, entitled: "MARKET STREET ADDITION, being a Subdivision of all that portion of Lot 38 of the Ex-Mission Lands of San Diego, commonly known as Horton's Purchase, in the City of San Diego, County of San Diego, State of California, according to Map thereof No. 283, filed in the Office of the County Necorder of San Diego County, March 9, 1878, described as follows: Commencing at the Southwest corner of said Lot 38; thence S. 89° 47' 30" E. along the South line of said Lot, 890.56 feet to a point which is N. 89° 47' 30" W., 436.17 feet from the Southeast corner of said Lot 38; thence N. 0° 11' 30" E. parallel with the East line of said Lot, 690.0 feet; thence S. 89° 47' 30" E: parallel with the South line of said Lot 101.98 feet; thence N. 0° 11' 30" E. 1.53 feet; thence S. 89° 47' 30" E. 100 feet; thence S. 0° 11' 30" W. 1.53 feet; thence S. 89° 47' 30" E. 254.19 feet to a point in the East line of said Lot 38 which is N. 0° 11' 30" E. 690.0 feet from the Southeast corner of said Lot 38; thence N. 0° 11' 30" E. along the East line of Said Lot 635.10 feet to the Northeast corner of said Lot, said point being in the center line of Market Street; thence N. 89° 44' 30" W. along the center line of Market Street, being along the North line of said Lot 38, 1326.16 feet to the Northwest corner of said Lot 38; thence S. 0° 13' W. along the West line of said Lot 38, 1327.26 feet to the point of commencement; excepting therefrom that portion thereof included within the 50-foot Hight-of-Way of the San Diego and Arizona Railway Company, formerly the San Diego and Cuyamaca Hailway Company, lying in K Street", as surveyed by D. A. Loebenstein, C.E., is made in the manner and form prescribed by law, and conforms to the surrounding surveys; and that said map and the subdivision of Land shown thereon is hereby allowed; and said Common Council hereby accepts on behalf of the public the following Streets shown on said Map, to-wit: Portion of Market Streets, and dedicated to the

The Clerk of said City is hereby authorized and directed to endorse upon said Map, as and for the act off this Common Council, that said Streets are accepted on behalf of the public as hereinbefore stated.

Passed and adopted by the said Common Council of the said City of San Diego, California, this 31st day of October, 1927, by the following vote, to-wit: AYES-Councilmen Bruschi, Dowell, Maire, McMullen and Seifert NOES-None ABSENT-None

President of the Common Council of the City of San Diego, California. I HEREBY CERTIFY that the above and foregoing Resolution was passed by the Common Council of the said City of San Diego, at the time and by the vote, above stated. ALLEN H. WRIGHT

(SEAL)

City Clerk of the City of San Diego, California, and Ex-Officio Clerk of the Common Council of the City of San Diego. By CLARK M. FOOTE, JR.,

HARRY C. CLARK

# Deputy.

### RESOLUTION NO. 43443

BE IT RESOLVED by the Common Council of the City of San Diego, as follows: That the Common Council of said City be, and it hereby is authorized to enter into an agreement of lease with Ed. Streicher whereby The City of San Diego leases and hires for a period expiring November 30, 1930, the following described premises, for use of the Public Library of said City, to-wit:

The second floor of that certain two-story building situate on lot L, Block 121, Horton's Addition to the City of San Diego, California, being the Southwest corner of Eighth and E Streets, in said City.

#### RESOLUTION NO. 43444

BE IT RESOLVED by the Common Council of the City of San Diego, as follows: That the City Auditor be, and he is hereby authorized and directed to issue to the West Coast Theatres a regular paid license to operate the Cabrillo Theatre, on Plaza Street near 4th Street, with a seating capacity of 740.

# RESOLUTION NO. 43445

BE IT RESOLVED by the Common Council of the City of San Diego, as follows:

That the City Auditor be, and he is hereby authorized to issue to Maxwell Holcombe, Box 68, La Mesa, California, a regular paid license to operate a dance hall for the last quarter of 1927 at 1440 E Street, in the building of the California National Guard.

#### RESOLUTION NO. 43446

BE IT RESOLVED by the Common Council of the City of San Diego, as follows: That the City Auditor be, and he is hereby authorized and directed to issue to John M. Kelly, c/o Army and Navy Y.M.C.A., a free license to sell combs and needles from house to house.

### RESOLUTION NO. 43447

BE IT RESOLVED by the Common Council of the City of San Diego, as follows: That the City Auditor be, and he is hereby authorized and directed to issue to A. M. Wendel, P.O.Box 221, Lemon Grove, California, a free license to sell fruit and vegetables raised by himself.

### RESOLUTION NO. 43448

BE IT RESOLVED by the Common Council of the City of San Diego, as follows:

That the City Auditor be, and he is hereby authorized to issue to Claude N. Ballard, 822 B Street, a license to play the violin on the Streets outside the congested district, and subject to police regulation, for a period ending November 3rd, 1927, upon the payment of a fee of \$1.00.

OL

BE IT RESOLVED by the Common Council of the City of San Diego, as follows: That an extension of thirty (30) days time from November 1st, 1927, be, and it is hereby granted to V. A. Olson, within which to complete the contract for paving and otherwise improving the Alley in Block 9, Subdivision of Lots 20 to 50, Block N, Teralta, et al., as more particularly described in Resolution of Intention No.41157, adopted April 4th, 1927. The Superintendent of Streets is hereby authorized and directed to endorse said extension of time upon the contract for the doing of said work.

# RESOLUTION NO. 43450

BE IT RESOLVED by the Common Council of the City of San Diego, as follows: That permission be, and it is hereby granted to the Elks Charity Committee, 168 Broadway, to place decorations and flags on India Street, between Broadway and B Streets; and on Broadway for one block east and West of India Street, during the Elks Circus, November 12th to 19th, 1927.

### RESOLUTION NO. 43451

BE IT RESOLVED by the Common Council of the City of San Diego, as follows: That the following permits, be, and they are hereby granted to the San Diego Post No. 6, American Legion, subject to regulation by the Police Department.

Permission to conduct a parade on Armistice Day, November 11th, 1927, starting at 1:00 P.M.

Permission to close Russ Boulevard from 12:00 noon until after the parade has entered the Stadium.

Permission to sell tickets to the Armistice Day Football game on the Streets from November 1st to 11th, 1927.

Permission to erect small booths on several downtown corners from which to sell tickets.

### RESOLUTION NO. 43452

BE IT RESOLVED by the Common Council of the City of San Diego, as follows: That permission be, and it is hereby granted to J. W. Handworth, 1141 Broadway, to build and operate a modern Auto Court at Whitman & Taylor Streets, Old San Diego, on Lots 2, 3 and 4, Block 394.

### RESOLUTION NO. 43453

BE IT RESOLVED by the Common Council of the City of San Diego, as follows: That Ordinance No. 9625 of the Ordinances of the City of San Diego, entitled, "An Ordinance incorporating certain Territory in La Jolla, in the City of San Diego, California, into A, B, C and D Zones, as defined by Ordinance No. 8924 of the Ordinances of said City," approved September 3rd, 1924, be, and the same is hereby suspended insofar as the terms and provisions of said Ordinance relate to Lots 13, 14, 15 and 16, Block 32, La Jolla Park, owned by the First Presbyterian Church of La Jolla. Permission is specifically given to build a new church on the property mentioned.

### RESOLUTION NO. 43454

BE IT RESOLVED by the Common Council of the City of San Diego, as follows: That Ordinance No. 9625 of the Ordinances of the City of San Diego, entitled, "An Ordinance incorporating certain territory in La Jolla, in the City of San Diego, California, into A, B, C and D Zones, as defined by Ordinance No. 8924 of the Ordinances of said City," approved September 3rd, 1924, insofar as the terms and provisions of said Ordianance relate to Lots 2 and 3, Block 51, La Jolla Park, owned by Mrs. S. Coulthurst, be, and the same is hereby suspended.

Permission is specifically given to erect an apartment over a garage on the rear of the lots mentioned.

### RESOLUTION NO. 43455

BE IT RESOLVED by the Common Council of the City of San Diego, as follows: That permission be, and it is hereby granted to E. H. Depew, 837 E Street, to build one house on the east 45 feet of west 95 feet of Lots 1, 2, 3 and 4, Block 30 University Heights. It is understood that only one house will be built on this property, whether it face on Golden Gate Drive or on Madison Avenue.

#### RESOLUTION NO. 43456

BE IT RESOLVED by the Common Council of the City of San Diego, as follows: That Frank W. Seifert be, and he is hereby elected as Vice-President of the Common Council, to succeed Louis C. Maire.

### RESOLUTION NO. 43457

BE IT RESOLVED by the Common Council of the City of San Diego, as follows: That, subject to Police Regulation, cars bearing the Official Sign of the Community Chest Appeal, will be allowed to park in one place longer than the time limitallowed for that place. This special permit will be effective only from November 14th to November 22pd, 1927.

### RESOLUTION NO. 43458

BE IT RESOLVED by the Common Council of the City of San Diego, as follows: That the City Auditor be, and he is hereby authorized to issue regular licenses to the following persons:

Frank H. Page, 4355 Maryland Street, Private Pilot B. F.Mahoney Aircraft Corporation, Commercial Plane #1415.

#### $\mathbf{R} \mathbf{E} \mathbf{S} \mathbf{O} \mathbf{L} \mathbf{U} \mathbf{T} : \mathbf{I} \mathbf{O} \mathbf{N} \mathbf{NO}_{\bullet} \mathbf{43459}$

BE IT RESOLVED by the Common Council of the City of San Diego, as follows: That Councilman Virgilio Bruschi be, and he is hereby appointed as committeeman to assist the Native Sons of the Golden West in erecting on Point Loma a monument to the memory of Juan Rodriguez Cabrillo.

BE IT RESOLVED by the Common Council of the City of San Diego, as follows: That the Purchasing Agent be, and he is hereby authorized to loan the San Diego County Council Boy Scouts of America one hundred cots on condition that delivery be accepted as follows:

60 cots at Barrett Dam

/40 cots at California and Grape Streets,

and on condition that these cots are again required in City service they will be returned on demand.

### RESOLUTION NO. 43461

BE IT RESOLVED By the Common Council of the City of San Diego, as follows: That L. G. Chauvaud and Jos. W. Dillon be, and they are hereby appointed Partolmen in the Police Department; and that Roy Wilsford and M. C. Radlbeck be, and they are hereby promoted from patrolmen to Motorcycle Officers to fill existing vacancies, as recommended by the Chief of Police in Document No. 214145.

### RESOLUTION NO. 43462

BE IT RESOLVED by the Common Council of the City of San Diego, as follows: That Arthur V. Lazcano and Albert Henry be, and they are hereby appointed as Patrolmen in the Police Department, to fill existing vacancies, as recommended by the Chief of Police in Document No. 213906, effective November 1st, 1927.

### RESOLUTION NO. 43463

BE IT RESOLVED by the Common Council of the City of San Diego, asfollows: That the following promotions be, and they are hereby made in the San Diego Fire Department, as recommended in Document No. 214171:

W. Brooke	From Fireman 2nd Class to 1st Class,
	Effective October 1st, 1927.
E. W. Purkey	From Fireman 3rd Class to 2nd Class,
•	Effective October 20th, 1927.
L. H. Plaisted	Be appointed on Probation.
G. C. Tweed	Be appointed on Probation.

### RESOLUTION OF INTENTION NO. 43464 TUNA LANE.

BE IT RESOLVED by the Common Council of the City of San Diego, that the public interest and convenience of said City require the closing up of a portion of the Street hereinafter mentioned; and

BE IT FURTHER RESOLVED, that it is the intention of said Common Council to order the closing of that portion of TUNA LANE, in Pacific Beach, in the City of San Diego, California, particularly described as follows:

Beginning at the Southwest corner of Lot 27, Soledad Terrace, Pacific Beach; thence North 43° 36' East and along the Southerly line of said Lot 27, a distance of 142.56 feet; thence North 60° Ol' East a distance of 70.76 feet to a point on the Northerly line of Lot 28 of Soledad Terrace; thence South 43° 36' West and along the Northerly line of said Lot 28 a distance of 178 feet to the most Westerly corner of said Lot 28; thence South 75° 15' West a distance of 38.08 feet to the point of beginning.

That it is not deemed mecessary that any land be taken therefor.

That the exterior boundaries of the district of lands in said City to be affected by said work and improvement, and to be assessed to pay the damages, costs and expenses thereof, are described as follows:

Beginning at the southwest corner of rueblo Lot 1785; thence N. 14° 50' W. along the westerly line of Pueblo Lot 1785 a distance of 40.70 feet to a point; thence N. 60° Ol' E. to an intersection with the northwesterly line of Lot 28, Soledad Terrace; thence northeasterly and southeasterly along the line of said Lot 28 to the westerly line of Collingwood Drive; thence southerly along the westerly line of Collingwood Drive to the southerly line of Pueblo Lot 1785; thence westerly along the southerly line of Pueblo Lot 1785 to the place of beginning; excepting therefrom all public streets, roads, alleys, avenues and highways.

That THE EVENING TRIBUNE, a daily newspaper published and circulated, and of general circulation, in the said City of San Diego, be, and it is hereby designated as the newspaper in which the Street Superintendent of said City shall cause to be published, in the manner and form required by law, notice of the passage of this Resolution of Intention, and the said Street Superintendent is hereby directed to cause notices of the passage of this Resolution to beposted in the manner and form required by law, and to cause a notice similar in substance to be published in said newspaper for a period of ten days in the manner required by law. Passed and adopted by the said Common Council of the said City of San Diego, California, this 31st day of October, 1927, by the following vote, to-wit: AYES-Councilmen Bruschi, Dowell, Maire, McMullen and Seifert NOES-None ABSENT-None HARRY C. CLARK President of the Common Council of the City of San Diego, California. I HEREBY CERTIFY that the above and foregoing Resolution of Intention was passed by the Common Council of the said City of San Diego, at the time and by the vote above stated. ALLEN H. WRIGHT City Clerk of the City of San Diego, California, and Ex-Officio Clerk of the Common Council of the said City of San Diego. (SEAL) By CLARK M. FOOTE, JR., Deputy. RESOLUTION NO. 43465. OVERRULING AND SUSTAINING APPEALS AND MODIFYING ASS-ESSMENT - SWIFT AVENUE AND MONROE AVENUE. BE IT RESOLVED by the Common Council of the City of San Diego, as follows: That the appeal of Mrs, Lucretia Johnson, filed in the Office of the City Clerk October 29, 1927, under Document No. 214186, from the Superintendent of Streets' Assessment No. 1050, made to cover the costs and expenses of the work done upon SWIFT AVENUE AND MONROE AVENUE, in said City, as described in Resolution of Intention No. 41666, adopted by the Common Council May 16, 1927, be, and the said appeal is hereby overruled.

BE IT FURTHER RESOLVED, that the appeal of C. W. Buerkin, filed in the Office of the City Clerk October 28, 1927, under Document No. 214133, from the Superintendent of Streets' Assessment No. 1050, made to cover the costs and expenses of the work done upon Swift Avenue and Monroe Avenue, in said City, as described in Resolution of Intention No. 41666, adopted by the Common Council May 16, 1927, be, and the said appeal is hereby sustained. AND BE IT FURTHER RESOLVED, that the Superintendent of Streets' said Assessment No. 1050, be, and the same is hereby modified in the following particulars, to-wit: The amount represented by Assessment No. 1 is changed from \$ The amount represented by Assessment No. 2 is changed from \$ The amount represented by Assessment No. 3 is changed from \$ 18.44 to \$ 519.63; 18.44 to \$ 19.63; 13.83 to \$ 14.73; The amount represented by Assessment No. 4 is changed from § The amount represented by Assessment No. 5 is changed from § 41.50 to \$ 44.18; 57.64 to \$ 61.36; The amount represented by Assessment No. 5 is changed from 5 The amount represented by Assessment No. 6 is changed from 5 The amount represented by Assessment No. 7 is changed from 5 The amount represented by Assessment No. 8 is changed from 5 The amount represented by Assessment No. 9 is changed from 5 The amount represented by Assessment No. 10 is changed from 5 The amount represented by Assessment No. 10 is changed from 5 The amount represented by Assessment No. 11 is changed from 5 57.64 to 61.36; 57.64 to 5 61.36; 61.36;61.36; 61.36; 61.36; The amount represented by Assessment No. 12 is changed from \$ The amount represented by Assessment No. 13 is changed from \$ 57.64 to \$ 57.64 to \$ 61.36; 61.36; The amount represented by Assessment No. 14 is changed from \$ 69.16 to \$ 44.79; The amount represented by Assessment No. 15 is changed from F 69.16 to 🔿 44.79; The amount represented by Assessment No. 16 is changed from The amount represented by Assessment No. 17 is changed from The amount represented by Assessment No. 18 is changed from The amount represented by Assessment No. 19 is changed from The amount represented by Assessment No. 19 is changed from 57.64 to \$ 61.36;57.64 to p 61.36; 57.64 to \$ 57.64 to \$ 61.36; 61.36; The amount represented by Assessment No. 20 is changed from \$ 57.64 to § 61.36; The amount represented by Assessment No. 21 is changed from \$ The amount represented by Assessment No. 22 is changed from \$ The amount represented by Assessment No. 23 is changed from \$ The amount represented by Assessment No. 24 is changed from \$ 57.64 to \$ 61.36;57.64 to 🛱 61.36; 57.64 to \$ 61.36; 57.64 to \$ 57.64 to \$ 51.87 to \$ 46.11 to \$ 61.36; The amount represented by Assessment No. 25 is changed from § 61.36; The amount represented by Assessment No. 26 is changed from \$ The amount represented by Assessment No. 27 is changed from \$ The amount represented by Assessment No. 28 is changed from \$ 29:87; 29.86; The amount represented by Assessment No. 28 is changed from 46.11 to 29.86; The amount represented by Assessment No. 29 is changed from 28.82 to 30.68; The amount represented by Assessment No. 30 is changed from 28.82 to 30.68; The amount represented by Assessment No. 31 is changed from 28.82 to 30.68; The amount represented by Assessment No. 32 is changed from 28.82 to 30.68; The amount represented by Assessment No. 32 is changed from 28.82 to 30.68; The amount represented by Assessment No. 33 is changed from 28.82 to 30.68; The amount represented by Assessment No. 34 is changed from 28.82 to 30.68; The amount represented by Assessment No. 35 is changed from 28.82 to 30.68; The amount represented by Assessment No. 35 is changed from 28.82 to 30.68; The amount represented by Assessment No. 36 is changed from 28.82 to 30.68; The amount represented by Assessment No. 37 is changed from 18.44 to 19.63; The amount represented by Assessment No. 39 is changed from 28.82 to 30.68; The amount represented by Assessment No. 39 is changed from 28.82 to 30.68; The amount represented by Assessment No. 40 is changed from 28.82 to 30.68; The amount represented by Assessment No. 40 is changed from 28.82 to 30.68; The amount represented by Assessment No. 41 is changed from 528.82 to 30.68; The amount represented by Assessment No. 41 is changed from 57.56 to 61.32; AND BE IT FUETHER RESOLVED that the said Superintendent of Streets of said City be 46.11 to \$ 29.86; AND BE IT FURTHER RESOLVED that the said Superintendent of Streets of said City be, and he is hereby authorized and directed to amend and modify the diagram and original Assessment No. 1050 to conform to the modifications thereof as hereinabove determined. Passed and adopted by the said Common Council of the said City of San Diego, California, this 31st day of Ctober, 1927, by the following vote, to-wit: AYES-Councilmen Bruschi, Dowell, Maire, McMullen and Seifert NOES-None ABSENT-None HARRY C. CLARK President of the Common Council of the City of San Diego, California. I HEREBY CERTIFY that the above and foregoing Resolution was passed by the Common Council of the said City of San Diego, at the time and by the vote, above stated. ALIEN H. WRIGHT City Clerk of the City of San Diego, California, and Ex-Officio (SEAL) Clerk of the Common Council of the City of San Diego. the City of Lan --By CLARK M. FOOTE, JR., Deputy.

RESOLUTION NO. 43466

CONFIRMING AMENDED ASSESSMENT NO. 1050 - SWIFT AVE.

AND MONROE AVE.

BE IT RESOLVED by the Common Council of the City of San Diego, as follows: That the Superintendent of Streets' Assessment No. 1050, made to cover the costs and expenses of the work done upon SWIFT AVENUE AND MONROE AVENUE, in said City, under Resolution of Intention No. 41666, adopted by the Common Council May 16, 1927, as corrected and modified by Resolution No. 43465, be, and the said assessment is hereby confirmed and approved as so corrected and modified;

And the Superintendent of Streets is hereby authorized and directed to attach his warrant to the said Assessment and record and issue the same in the manner and form required by law.

I HEREBY CERTIFY that the above and foregoing is a full, true and correct copy of Resolutions Nos. 43378, 43379, 43380, 43381, 43382, 43383, 43384, 43385, 43386, 43387, 43388, 43389, 43390, 43391, 43392, 43393, 43394, 43395, 43396, 43397, 43398, 43399, 43400, 43401, 43402, 43403, 43404, 43405, 43406, 43407, 43408, 43409, 43410, 43411, 43412, 43413, 43414, 43415, 43416, 43417, 43418, 43419, 43420, 43421, 43422, 43423, 43424, 43425, 43426, 43427, 43428, 43429, 43430, 43431, 43432, 43433, 43434, 43435, 43436, 43437, 43438, 43439, 43440, 43441, 43442, 43443, 43444, 43445, 43446, 43447, 43448, 43449, 43450, 43451, 43452, 43453, 43454, 43455, 43456, 43457, 43458, 43459, 43460, 43461, 43462, 43463, 43464, 43465, 43466, of the Resolutionsof the City of San Diego, California, as adopted by the Common Council of said City on the 31st, day of October, 1927.

ALLEN H. WRIGHT City Clerk of the City of San Diego, California. adstrom Deputy. By Mrs. H

R E S O L U T I O N NO. 43467 CONFIRMING THE SUPERINTENDENT OF STREETS' ASSESSMENT NO. 1058 FOR WORK UPON BANCROFT STREET AND KALMIA STREET IN THE CITY OF SAN DIEGO, CALIFORNIA, UNDER RESOLUTION OF INTENTION NO. 40976.

A Charles and the

Notice of the time and place fixed for the hearing of appeals in the matter of Assessment No. 1058, made by the Superintendant of Streets of said City to cover the cost and expenses of the work done upon Bancroft Street and Kalmia Street in said City, under Resolution of Intention No. 40976, adopted by the Common Council on the 21st day of March, 1927, having been duly given and made in the manner required by law, and the legal time for filing such appeals and the time fixed for hearing thereon having passed and elapsed, and no appeals in the matter of said assessment having been filed, and the Common Council being satisfied with the correctness of said Assessment; NOW THEREFORE,

BE IT RESOLVED by the Common Council of the City of San Diego, that the said Assessment No. 1058 of the said Superintendent of Streets made to cover the cost and expenses of the work done upon Bancroft Street and Kalmia Street within the limits as described in said hesolution of Intention No. 40976, be, and the same is hereby approved and confirmed, and the Superintendent of Streets is hereby authorized to attach his warrant thereto and record the same in the manner and form required by law. Said warrant shall bear date of this order.

# RESOLUTION NO. 43468

CONFIRMING THE SUPERINTENDENT OF STREETS' ASSESSMENT NO. 1059 FOR WORK UPON MOORE STREET AND TRIAS STREET IN IN THE CITY OF SAN DIEGO, CALIFORNIA, UNDER RESOLUTION OF INTENTION NO. 41888.

Notice of the time and place fixed for the hearing of appeals in the matter of assessment No. 1059, made by the Superintendent of Streets of said City to cover the cost and expenses of the work done upon Moore Street and Trias Street in said City, under Resolution of Intention No. 41888, adopted by the Common Council on the 6th day of June, 1927, having been duly given and made in the manner required by law, and the legal time for filing such appeals and the time fixed for hearing thereon having passed and elapsed, and no appeals in the matter of said Assessment Having been filed, and the Common Council being satisfied with the correctness of said assessment; NOW THEREFORE,

BE IT RESOLVED by the Common Council of the City of San Diego, that the said Assessment No. 1059 of the said Superintendent of Streets made to cover the cost and expenses of the work done upon Moore Street and Trias Street within the limits as described in said Resolution of Intention No. 41888, be, and the same is hereby approved and confirmed, and the Superintendent of Streets is hereby authorized to attach his warrant thereto and record the same in the manner and form required by law. Said warrant shall bear date of this order.

### RESOLUTION NO. 43469

BE IT RESOLVED by the Common Council of the City of San Diego, as follows: That the proposed assessment of the total amount of the costs and expenses of the work or improvement of furnishing electric current for the lighting of the southwesterly side of POINT LOMA AVENUE, between the southeasterly line of Sunset Cliffs Boulevard and the northwesterly line of Santa Barbara Street; of ADAIR STREET, between the southeasterly line of Sunset Cliffs Boulevard and the northwesterly line of Santa Barbara Street; of TIVOLI STREET, between the southeasterly line of Devonshire Drive and the northwesterly line of Santa Barbara Street; of GRANGER STREET, between the southeasterly line of Devonshire Drive and the northwesterly line of Novara Street; of OSPREY STREET, between the southeasterly line of Sunset Cliffs Boulevard and the northwesterly line of Novara Street; of ALHAMBRA STREET, between the easterly line of Devonshire Drive and the northwesterly line of Novara Street; of TERRACE STREET, between the easterly line of Devonshire Drive and the northwesterly line of Novara Street; of the southeasterly side of SUNSET CLIFFS BOULEVARD, between the northerly line of Hill Street and the southwesterly curb line of Point Loma Ave-nue; of CORDOVA STREET, between the northerly curb line of Hill Street and the southeasterly line of Sunset Cliffs Boulevard; of DEVONSHIRE DRIVE, between the northwesterly line of Novara Street and the southwesterly line of Adair Street; of EBERS STREET, between the northeasterly line of Adair Street and the southwesterly line of Point Loma Avenue; of FROUDE STREET, between the southwesterly line of Point Loma Avenue and the easterly line of Sunset Cliffs Boulevard; of GUIZOT STREET, between the easterly line of Sunset Cliffs Boulevard and the southwesterly line of Point Loma Avenue; of the northwesterly side of NOVARA STREET, between the southeasterly line of Devonshire Drive and the westerly line of Santa Barbara Street; of the northwesterly side of SANTA BARBARA STREET, between the southwesterly line of Point Loma Avenue and the southeasterly prolongation of the southwesterly line of the Alley in Block 8 Sunset Cliffs; and of the northerly side of HILL STREET, between the easterly line of Sunset Cliffs Boulevard and the southerly prolongation of the westerly line of Devonshire Drive; all in the City of San Diego, California, together with the maintenance of the posts, wires, conduits and lamps on said Streets, between the points above mentioned, made and filed with the Clerk of said Common Council by the City Engineer of said City of San Diego, and which said proposed assessment is contained in the document entitled: "Engineer's Report for Sunset Cliffs Lighting District No. 1," filed in the Office of said City Clerk'on October 7, 1927, be, and the same is hereby confirmed.

AND BE IT FURTHER RESOLVED, that the report of said City Engineer, heretofore made and filed with the Clerk of said Common Council, being contained in said document hereinabove referred to, be, and the same hereby is adopted as a whole.

### RESOLUTION NO. 43470

BE IT RESOLVED by the Common Council of the City of San Diego, as follows: That the proposed assessment of the total amount of the costs and expenses of the work or improvement of furnishing electric current for the lighting of SIXTEENTH STREET, between the southerly curb line of C Street and the southerly line of Sherman's Addition, in the City of San Diego, California, together with the maintenance of the posts, wires, conduits and lamps on said Sixteenth Street, between said points, made and filed with the Clerk of said Common Council by the City Engineer of said City of San Diego, and which said proposed assessment is contained in the document entitled: "Engineer's Report for Sixteenth Street Lighting District No. 1", filed October 7, 1927, in the Office of said City Clerk, be, and the same is hereby confirmed.

AND BE IT FURTHER RESOLVED, that the report of said City Engineer, heretofore made and filed with the Clerk of said Common Council, being contained in said Document hereinabove referred to, be, and the same hereby is adopted as a whole.

BE IT RESOLVED by the Common Council of the City of San Diego, as follows: That the proposed assessment of the total amount of the costs and expenses of the work or improvement of furnishing electric current for the lighting of LOGAN AVENUE, between the northwesterly line of Evans Street and the easterly line of 26th Street; and of 26TH STREET, between the southerly line of Marcey Street produced westerly and the northerly line of National Avenue, in the City of San Diego, California, together with the maintenance of the posts, wires, conduits and lamps on said Logan Avenue and 26th Street, between the points above mentioned, made and filed with the Clerk of said Common Council by the City Engineer of said City of San Diego, and which said proposed assessment is contained in the document entitled: "Engineer's Report for Logan Avenue Lighting District No. 1", filed October 7, 1927, in the Office of said City Clerk, be, and the same is hereby confirmed.

in the Office of said City Clerk, be, and the same is hereby confirmed. AND BE IT FURTHER RESOLVED, that the report of said City Engineer, heretofore made and filed with the Clerk of said Common Council, being contained in said Document hereinabove referred to, be, and the same hereby is adopted as a whole.

#### RESOLUTION NO. 43472

BE IT RESOLVED by the Common Council of the City of San Diego, as follows: That the protest of H. H. Warriner, filed in the Office of the City Clerk November 7th, 1927, under Document No. 214510, against the paving and otherwise improving of Robinson Avenue, Robinson Place, Richmond Street and others under Resolution of Intention No. 43182, adopted by the Common Council of the City of San Diego, October 10th, 1927, be, and the said protest is hereby overruled.

# RESOLUTION NO. 43473

BE IT RESOLVED by the Common Council of the City of San Diego, as follows: That the protest of A. L. Jacobs, filed in the Office of the City Clerk October 29th, 1927, under Document No. 214157, protesting against the paving and otherwise improving of Swift Avenue, in said City, under Resolution of Intention No. 43118, adopted by the Common Council October 3rd, 1927, be, and the same is hereby overruled.

#### RESOLUTION NO. 43474

BEFORE THE COMMON COUNCIL OF THE CITY OF SAN DIEGO, SAN DIEGO COUNTY, CALIFORNIA.

IN THE MATTER OF ACQUISITION AND IMPROVEMENT DISTRICT NO. 2, OF THE CITY OF SAN DIEGO, CALIFORNIA. A RESOLUTION FINDING THAT THE OWNERS OF MORE THAN ONE-HALF OF THE AREA OF THE PROPERTY INCLUDED IN THE ASSESS-MEMT DISTRICT HAVE NOT MADE WRITTEN OBJECTION GOING TO THE ENTIRETY OF THE THINGS GOING TO BE DONE; OVER-RULING ALL OBJECTIONS; DETERMINING THE EXTENT AND-BOUNDARIES OF THE ASSESSMENT DISTRICT, AND DETERMIN-ING THE GRADES FOR THE IMPROVEMENT.

RESOLVED, by the Common Council of the City of San Diego, California, as follows, to-wit:

Section 1. That the owners of more than one-half of the area of the property included ed within the entire assessment district as described in the Resolution of Intention heretofore adopted in this matter and in the specifications therefor referred to in said Resolution, have not, in writing, made objection going to the ordering of the things proposed to be done as an entirety, or at all.

Section 2. That all of the protests and objections, both written and oral, against the doing of the thing or things proposed to be done in said Resolution of Intention, to the extent of the district, and to the grades to which the improvements are to be constructed, or raising any other objection, are hereby overruled and denied.

Section 3. That the boundaries of the Assessment district for said Acquisition and Improvement District No. 2 of the City of San Diego as proposed in said Resolution of Intention are hereby adopted and established as the boundaries of said assessment district.

Section 4. That the grades to which said improvements and work are to be constructed as finally determined are those set forth in the plans, profiles, detail drawings and specifications referred to in said Resolution of Intention.

Passed and adopted by the said Common Council of the said City of San Diego, California, this 7th day of November, 1927, by the following vote, to-wit: AYES-Councilmen Bruschi, Dowell, Maire, McMullen and Seifert

NOES-None

ABSENT-None

HARRY C. CLARK President of the Common Council of the City of San Diego, California. I HEREBY CERTIFY that the above and foregoing Resolution was passed by the Common Council of the said City of San Diego, at the time and by the vote, above stated. ALLEN H. WRIGHT City Clerk of the City of San Diego, California, and Ex-Officio Clerk of the Common Council of the City of San Diego. By CLARK M. FOOTE, JR., Deputy.

> R E S O L U T I O N NO. 43475 CONFIRMING THE SUPERINTENDENT OF STREETS' ASSESSMENT NO. 1055, FOR WORK UPON ALLEY IN BLOCK 45, SHERMAN'S ADDITION IN THE CITY OF SAN DIEGO, CALIFORNIA, UNDER RESOLUTION OF INTENTION NO. 41052.

Notice of the time and place fixed for the hearing of appeals in the matter of Assessment No. 1055, made by the Superintendent of Streets of said City to cover the cost and expenses of the work done upon Alley in Block 45, Sherman's Addition, in said City, under Resolution of Intention No. 41052, adopted by the Common Council on the 28th day of March, 1927, having been duly given and made in the manner required by law, and the legal time for filing such appeals and the time fixed for hearing thereon having passed and elapsed, and no appeals in the matter of said assessment having been filed, and the Common Council being satisfied with the correctness of said Assessment; NOW THEREFORE. BE IT RESOLVED by the Common Council of the City of San Diego, that the said Assessment No. 1055 of the said Superintendent of Streets made to cover the cost and expenses of the work done upon Alley in Block 45, Sherman's Addition within the limits as described in said resolution of Intention No. 41052, be, and the same is hereby approved and confirmed, and the Superintendent of Streets is hereby authorized to attach his warrant thereto and record the same in the manner and form required by law. Said warrant shall bear date of this order.

近天的 化丁酮基丁酮

R E S O L U T I O N NO. 43476 CONFIRMING THE SUPERINTENDENT OF STREETS' ASSESSMENT NO. 1057 FOR WORK UPON ALLEY IN BLOCK 50, UNIVERSITY HEIGHTS IN THE CITY OF SAN DIEGO, CALIFORNIA, UNDER RESOLUTION OF INTENTION NO. 41053.

Notice of the time and place fixed for the hearing of appeals in the matter of Assessment No. 1057, made by the Superintendent of Streets of said City to cover the cost and expenses of the work done upon Alley in Block 50, University Heights in said City, under Resolution of Intention No. 41053, adopted by the Common Council on the 28th day of March, 1927, having been duly given and made in the manner required by law, and the legal time for filing such appeals and the time fixed for hearing thereon having passed and elapsed, and no appeals in the matter of said assessment having been filed, and the Common Council being satisfied with the correctness of said Assessment; NOW THEREFORE,

BE IT RESOLVED by the Common Council of the City of San Diego, that the said Assessment No. 1057 of the said Superintendent of Streetsmade to cover the cost and expenses of the work done upon Alley in Block 50, University Heights, within the limits as described in said Resolution of Intention No. 41053, be, and the same ishereby approved and confirmed, and the Superintendent of Streets is hereby authorized to attach his warrant thereto and record the same in the manner and form required by law. Said warrant shall bear date of this order.

### RESOLUTION NO. 43477

BE IT RESOLVED by the Common Council of the City of San Diego, as follows: That the appeal of J. B. Moss, filed in the Office of the City Clerk October 26th, 1927, under Document No. 213974, from the Superintendent of Streets' Assessment No. 1054, made to cover the costs and expenses of the work done upon the Alley in Block 223, San Diego Land & Town Company's Addition, in said City, under Resolution of Intention No. 41055, adopted by the Common Council March 28th, 1927, be, and the said appeal is hereby overruled:

And the Superintendent of Streets' said Assessment No. 1054 is hereby confirmed and approved, and the Superintendent of Streets of said City is hereby authorized and directed to attach his warrant thereto and record and issue the same in the manner and form provided by law.

### RESOLUTION NO. 43478

BE IT RESOLVED by the Common Council of the City of San Diego, as follows:

That the plans, drawings, typical cross-sections and specifications for the paving and otherwise improving of DEWEY STREET, between the northeasterly line of Main Street and the north line of San Diego Land & Town Company's Addition; and of 26th STREET, between the north line of N Street and the north line of San Diego Land & Town Company's Addition, in the City of San Diego, California, as prepared by the City Engineer of said City, and filed in the Office of the City Clerk of said City October 29, 1927, under Document No. 214158, be, and the same are hereby approved and adopted as the Official plans, drawings, typical cross-sections and specifications for doing the said work and making said improvement.

AND BE IT FURTHER RESOLVED, that that certain plat No. 1167, showing the exterior boundaries of the district of lands in said City to be included in the Assessment for the improvement of said Streets, within the limits above mentioned, be, and the same is hereby approved; and the City Clerk of said City is hereby directed to file said plat in the Office of the City Engineer of said City.

### RESOLUTION NO. 43479

BE IT RESOLVED by the Common Council of the City of San Diego, as follows: That the plans, drawings, typical cross-sections and specifications for the construction and installation of a water main in DIAMOND STREET, between the westerly line of Lamont Street and thw westerly line of Pendleton Street, in the City of San Diego, California, as prepared by the City Engineer of said City, and filed in the Office of the City Clerk of said City October 29, 1927, under Document No. 214178, be, and the same are hereby approved and adopted as the Official plans, drawings, typical cross-sections and specifications for doing the said work and making said improvement.

AND BE IT FURTHER RESOLVED that that certain plat No. 1175, showing the exterior boundaries of the district of lands in said City to be included in the assessment for the said improvement, within the limits above mentioned, be, and the same is hereby approved; and the City Clerk of said City is hereby directed to file said plat in the office of the City Engineer of said City.

### RESOLUTION NO. 43480

BE IT RESOLVED by the Common Council of the City of San Diego, as follows: That the plans, drawings, typical cross-sections and specifications for the grading and otherwise improving of ESTRELLA AVENUE, between the north line of University Avenue and the north line of Trojan Avenue; of POLK AVENUE, between the westerly line of Estrella Avenue and a line drawn parallel to and distant 25 feet westerly from the westerly line of Estrella Avenue; and of PUBLIC RIGHTS-OF-WAY over Lots 6 and 15, of Block 23, Lots 24 to 31 of Block 31, Lots 34 to 36 of Block 34, and Lots 16 and 17 of Block 35, Fairmount Addition, in the City of San Diego, California, as prepared by the City Engineer of said City, and filed in the Office of the City Clerk of said City September 12, 1927, under Document No. 212189, be, and the same are hereby approved and adopted as the Official plans, drawings, typical cross-sections and specifications for doing the said work and making said improvement.

AND BE IT FURTHER RESOLVED, that that certain plat No. 1078, showing the exterior boundaries of the district of lands in said City to be included in the Assessment for the improvement of said Streets and public rights-of-way, within the limits above mentioned, be, and the same is hereby approved; and the City Clerk of said City is hereby directed to file said plat in the Office of the City Engineer of said City.

BE IT RESOLVED by the Common Council of the City of San Diego, as follows: That the plans, drawings, typical cross-sections and specifications for the paving and otherwise improving of HERSCHEL AVENUE, between the southerly line of Silverado Street and the northwesterly line of Torrey Road, in the City of San Diego, California, as prepared by the City Engineer of said City, and filed in the Office of the City Clerk of said City October 29, 1927, under Document No. 214150, be, and the same are hereby approved and adopted as the official plans, drawings, typical cross-sections and specifications for doing the said work and making said improvement.

AND BE IT FURTHER RESOLVED, that that certain plat No. 1122, showing the exterior boundaries of the district of lands in said City to be included in the Assessment for the improvement of said Herschel Avenue, within the limits above mentioned, be, and the same is hereby approved; and the City Clerk of said City is hereby directed to file said plat in the Office of the City Engineer of said City.

### RESOLUTION NO. 43482

BE IT RESOLVED by the Common Council of the City of San Diego, as follows: That the plans, drawings, typical cross-sections and specifications for the paving and otherwise improving of MAIN STREET, between the northwesterly line of Sigsbee Street and the west line of 31st Street; of BEARDSLEY STREET, between the northeasterly line of Main Street and the southwesterly line of Logan Avenue; and of 26TH STREET, between the southeasterly line of Schley Street produced northeasterly and the northeasterly line of Main street, in the City of San Diego, California, as prepared by the City Engineer of said City and filed in the Office of the City Clerk of said City October 29, 1927, under Document No. 214159, be, and the same are hereby approved and adopted as the official plans, drawings, typical cross-sections and specifications for doing the said work and making said improvement.

AND BE IT FURTHER RESOLVED, that that certain plat No. 1042, showing the exterior boundaries of the district of lands in said City to be included in the assessment for the improvement of said Streets, within the limits above mentioned, be, and the same is hereby approved; and the City Clerk of said City is hereby directed to file said plat in the Office of the City Engineer of said City.

#### RESOLUTION' NO. 43483

BE IT RESOLVED by the Common Council of the City of San Diego, as follows: That the plans, drawings, typical cross-sections and specifications for the paving and otherwise improving of the following named public Streets, Avenues and Public right-of way in said City, to-wit: 28TH STREET, WEBSTER AVENUE, CLAY AVENUE, BANCROFT STREET, SAMPSON STREET, EVERETT AVENUE, G STREET, EVANS STREET, and a PUBLIC RIGHT-OF-WAY over a portion of Lot B, Block 8, Central Homestead, each within the limits and as particularly described and designated upon the said plans, drawings, typical cross-sections and specifications, as prepared by the City Engineer of said City, and filed in the Office of the City Clerk of said City October 29, 1927, under Document No. 214160, be, and the same are hereby approved and adopted as the official plans, drawings, typical cross-sections and specifications for doing the said work and making said improvement.

AND BE IT FURTHER RESOLVED, that that certain plat No. 1065, showing the exterior boundaries of the district of lands in said City to be included in the assessment for the improvement of said Streets, Avenues and public right-of-way, within the said limits, be and the same is hereby approved; and the City Clerk of said City is hereby directed to file said plat in the Office of the City Engineer of said City.

### RESOLUTION OF AWARD NO: 43484 IBIS STREET.

RESOLVED, that the Common Council of the City of San Diego, California, having in open session on the 31st Day of October, 1927, opened, examined and publicly declared all sealed proposals or bids for the following work to be done and improvement to be made in said City, to-wit:

All the Street work and improvement described in Resolution of Intention No. 42890 adopted by the Common Council September 12, 1927, and on file in the Office of the City Clerk of said City, for the grading, paving and otherwise improving of IBIS STREET, in said City, within the limits and as particularly described in said Resolution of Intention.

For a particular description of the work reference is hereby made to said Resolution of Intention.

The costs and expenses of said work and improvement are to be assessed upon the district which is more particularly described in said Resolution of Intention.

The said Common Council determined that serial bonds extending over a period of nine years from the second day of January next succeeding the fifteenth day of the next November following their date, bearing interest at the rate of seven per cent. per annum, shall be issued to represent assessments of twenty-five dollars or more for the expenses of said work and improvement, as provided by the Improvement Act of 1911, and amendments thereto.

For further particulars, reference is hereby made to said Resolution of Intention.

Said Common Council hereby rejects all of said proposals or bids. except the next herein mentioned, and hereby awards the contract for said work or improvement to the lowest. regular, responsible bidder, to-wit: To F. K. HAWKINS at the prices named in his bid, for said work. on file in the office of the Clerk of said City of San Diego, to-wit:

Embankment, per cubic yard,  $\ldots$ 0.50 0.60 Four-inch water main with all appurtenances, laid, per lineal foot, . \$ 1.60 Twelve-inch corr. iron pipe culvert, laid, per lineal foot, . . . . \$ 2.50 The City Clerk of said City is hereby directed to cause a notice of this award to

be published twice in the Evening Tribune, a daily newspaper published and circulated in said City, and hereby designated for that purpose by said Common Council.

Passed and adopted by the said Common Council of the said City of San Diego, California, this 7th day of November, 1927, by the following vote, to-wit: AYES-Councilmen Bruschi, Dowell, Maire, McMullen and Seifert NOES-None ABSENT-None

HARRY C. CLARK President of the Common Council of the City of San Diego, California. I HEREBY CERTIFY that the above and foregoing Resolution of Award was passed by the Common Council of the said City of San Diego, at the time and by the vote above stated. ALLEN H. WRIGHT

City Clerk of the City of San Diego, California, and Ex-Officio Clerk of the Common Council of the City of San Diego. By CLARK M. FOOTE, JR.,

Deputy.

(SEAL)

### RESOLUTION OF AWARD NO. 43485

ALIEY IN BLOCK 28 NORMAL HEIGHTS, AND FELTON STREET.

RESOLVED, that the Common Council of the City of San Diego, California, having in open session on the 31st day of October, 1927, opened, examined and publicly declared all sealed proposals or bids for the following work to be done and improvement to be made in said City, to-wit:

Ald the Street work and improvement described in Resolution of Intention No. 42889. adopted by the Common Council September 12, 1927, and on file in the Office of the City Clerk of said City, for the grading; paving and otherwise improving of the ALLEY IN BLOCK 28, NORMAL HEIGHTS, and FELTON STREET, in said City, within the limits and as particularly described in said Resolution of Intention.

For a particular description of the work reference is hereby made to said Resolution of Intention.

The costs and expenses of said work and improvement are to be assessed upon the district which is more particularly described in said Resolution of Intention.

The said Common Council determined that serial bonds extending over a period of nine years from the second day of January next succeeding the fifteenth day of the next November following their date, bearing interest at the rate of seven per cent. per annum, shall be issued to represent assessments of twenty-five dollars or more for the expenses of said work and improvement, as provided by the Improvement Act of 1911, and amendments thereto.

For further particulars, reference is hereby made to said Resolution of Intention.

Said Common Council hereby rejects all of said proposals or bids, except the next here in mentioned, and hereby awards the contract for said work or improvement to the lowest, regular, responsible bidder, to-wit: To VA.A. OLSON at the prices named in his bid, for said work, on file in the Office of the Clerk of said City of San Diego. to-wit:

	- •			
Excavation, per cubic yard,	• • • • • • • • •	• • • • • •	• • • ¥	1.70
Pavement, per square foot,			\$	0.219
Curb, per lineal foot,			S	0,60
Four-inch sewer laterals, EACH,			\$	20.00
Six-inch sewer laterals, EACH,			\$	25.00
Six-inch water main with all appurt	enances, laid, ne	r lineal foo	t\$	2,30
Eight-inch water main with all appu	rtenances, laid,	per lineal f	oot \$	2.60

The City Clerk of said City is hereby directed to cause a notice of this award to be published twice in the Evening Tribune, a daily newspaper published and circulated in said City, and hereby designated for that purpose by said Common Council.

Passed and adopted by the said Common Council of the said City of San Diego, California, this 7th day of November, 1927, by the following vote, to-wit: AYES-Councilmen Bruschi, Dowell, Maire, McMullen and Seifert NOES-None

ABSENT-None

HARRY C. CLARK

President of the Common Council of the City of San Diego, California. I HEREBY CERTIFY that the above and foregoing Resolution of Award was passed by the Common Council of the said City of San Diego, at the time and by the vote above stated. ALLEN H. WRIGHT

City Clerk of the City of San Diego, California, and Ex-Officio Clerk of the Common Council of the City of San Diego.

(SEAL)

By CLARK M. FOOTE, JR., Deputy.

RESOLUTION OF AWARD NO. 43486

ALLEY IN BLOCK 21, UNIVERSITY HEIGHTS. RESOLVED, that the Common Council of the City of San Diego, California, having in open session on the 31st day of October, 1927, opened, examined and publicly declared all sealed proposals or bids for the following work to be done and improvement to be made in said City, to-wit:

All the Street work and improvement described in Resolution of Intention No. 42888, adopted by the Common Council September 12, 1927, and on file in the Office of the City Clerk of said City, for the grading, paving and otherwise improving of the ALLEY IN BLOCK 21, UNIVERSITY HEIGHTS, in said City, within the limits and as particularly described in said Resolution of Intention.

For a particular description of the work reference is hereby made to said Resolution of Intention.

The costs and expenses of said work and improvement are to be assessed upon the district which is more particularly described in said Resolution of Intention.

The said Common Council determined that serial bonds extending over a period of nine years from the second day of January next succeeding the fifteenth day of the next November following their date, bearing interest at the rate of seven per cent. per annum, shall be issued to represent assessments of twenty-five dollars or more for the expenses of said work and improvement, as provided by the Improvement Act of 1911, and amendments thereto.

For further particulars, reference is hereby made to said Resolution of Intention.

Said Common Council hereby rejects all of said proposals or bids, except the next herein mentioned, and hereby awards the contract for said work or improvement to the lowest. regular, responsible bidder, to-wit: To V. A. OLSON at the prices named in his bid, for said work, on file in the Office of the Clerk of said City of San Diego, to-wit:

Excavation, per cubic yard,	•	• •	•	•						· · · ·	\$ 1,30
Embankment, per cubic yard,			•								\$ 0.30
Pavement, per square foot,		•	•								\$ 0.215
Four-inch sewer laterals, E	A CH	· ·	•	•	• •	•••	•••	• • •	·	••••	\$ 20.00

The City Clerk of said City is hereby directed to cause a notice of this award to be published twice in the Evening Tribune, a daily newspaper published and circulated in said City, and hereby designated for that purpose by said Common Council. Passed and adopted by the said Common Council of the said City of San Diego,

California, this 7th day of November, 1927, by the following vote, to-wit: AYES-Councilmen Brusch, Dowell, Maire, McMullen and Seifert

NOES-None ABSENT-None President of the Common Council of the City of San Diego, California

I HEREBY CERTIFY that the above and foregoing Resolution of Award was passed by the Common Council of the said City of San Diego, at the time and by the vote above stated. ALLEN H. WRIGHT

(SEAL)

City Clerk of the City of San Diego, California, and Ex-Officio Clerk of the Common Council of the City of San Diego. By CLARK M. FOOTE, JR.,

Deputy.

### RESOLUTION ORDERING WORK NO. 43487 MISSION AVENUE.

RESOLVED, that the Common Council of the City of San Diego, California, that the public interest and convenience require the work hereinafter described to be done, and therefore the said Common Council hereby orders the following work to be done and improvement to be made in said City, to-wit:

All the Street work described in Resolution of Intention No. 43119, adopted by the Common Council October 3, 1927, and on file in the Office of the City Clerk of said City, for the construction of sidewalks and curbs in MISSION AVENUE, in said City, within the limits and as particularly described in said Resolution of Intention.

For a particular description of the work reference is hereby made to said Resolution of Intention.

The said Common Council determined that serial bonds extending over a period of nine years from the second day of January next succeeding the fifteenth day of the next November following their date, bearing interest at the rate of seven per cent. per annum, shall be issued to represent assessments of twenty-five dollars or more for the expenses of said work and improvement, as provided by the Improvement Act of 1911, and amendments thereto.

For further particulars, reference is hereby made to said Resolution of Intention.

The City Clerk of said City is hereby directed to post conspicuously for five (5) days, on or near the Council chamber door of the said Common Council, in the manner and form required by law, a notice with specifications inviting sealed proposals or bids for doing the work ordered; and said Clerk is hereby directed to publish twice in the Evening Tribune, a daily newspaper published and circulated in said City, and hereby designated for that purpose by said Common Council a notice inviting such proposals for doing the said work, and referring to the specifications posted or on file.

Passed and adopted by the Common Council of the said City of San Diego, California, this 7th day of November, 1927, by the following vote, to-wit: AYES-Councilmen Bruschi, Dowell, Maire, McMullen and Seifert NOES-None ABSENT-None

### HARRY C. CLARK

President of the Common Council of the City of San Diego, California. I HEREBY CERTIFY that the above and foregoing Resolution Ordering Work was passed by the Common Council of the said City of San Diego, at the time and by the vote above stated. ALLEN H. WRIGHT City Clerk of the City of San Diego. California. and Ex-Officio

(SEAL)

City Clerk of the City of  $S_{an}$  Diego, California, and  $E_{x-}$  Officio Clerk of the Common Council of the City of San Diego. By CLARK M. FOOTE, JR.,

Deputy.

### RESOLUTION ORDERING WORK NO. 43488 WIGHTMAN STREET.

RESOLVED by the Common Council of the City of San Diego, California, that the public interest and convenience require the work hereinafter described to be done, and therefore the said Common Council hereby orders the following work to be done and improvement to be made in said City. to-wit:

All the Street work and improvement described in Resolution of Intention No. 43120 adopted by the Common Council October 3, 1927, and on file in the Office of the City Clerk of said City, for the grading, paving and otherwise improving of WIGHTMAN STREET, in said City, within the limits and as particularly described in said Resolution of Intention.

For a particular description of the work reference is hereby made to said Resolution of Intention.

The costs and expenses of said work and improvement are to be assessed upon the district which is more particularly described in said Resolution of Intention.

The said Common Council determined that serial bonds extending over a period of nine years from the second day of January next succeeding the fifteenth day of the next November following their date, bearing interest at the rate of seven per cent. per annum, shall be issued to represent assessments of twenty-five dollars or more for the expenses of said work and improvement, as provided by the Improvement Act of 1911, and amendments thereto.

For further particulars, reference is hereby made to said Resolution of Intention.

The City Clerk of said City is hereby directed to post conspicuously for five (5) days, on or near the Council chamber door of the said Common Council, in the manner and form required by law, a notice with specifications inviting sealed proposals or bids for doing the work ordered; and said Clerk is hereby directed to publish twice in the Evening Tribune, a daily newspaper published and circulated in said City, and hereby designated for that purpose by said Common Council a notice inviting such proposals for doing the said work, and referring to the specifications posted or on file.

Passed and adopted by the Common Council of the said City of San Diego, California, this 7th day of November, 1927, by the following vote, to-wit: AYES-Councilmen Bruschi, Dowell, Maire, McMullen and Seifert NOES-None ABSENT-None HARRY C. CLARK

President of the Common Council of the City of San Diego, California.

I HEREBY CERTIFY that the above and foregoing Resolution Ordering Work was passed by the Common Council of the said City of San Diego, at the time and by the vote above stated. ALLEN H. WRIGHT

(SEAL)

City Clerk of the City of San Diego, California, and Ex-Officio Clerk of the Common Council of the City of San Diego. By CLARK M. FOOTE, JR.

Deputy.

### RESOLUTION ORDERING WORK NO. 43489 28TH STREET.

RESOLVED, by the Common Council of the City of San Diego, California, that the public interest and convenience require the work hereinafter described to be done, and therefore the said Common Council hereby orders the following work to be done and improvement to be made in said City, to-wit:

All the Street work and improvement described in Resolution of Intention No. 43121 adopted by the Common Council October 3, 1927, and on file in the Office of the City clerk of said City, for the grading, paving and otherwise improving of 28TH STREET, in said vity, within the limits and as particularly described in said Resolution of Intention.

For a particular description of the work reference is hereby made to said Resolution of Intention.

The costs and expenses of said work and improvement are to be assessed upon the district which is more particularly described in said Resolution of Intention.

The said Common Council determined that serial bonds extending over a period of nine years from the second day of January next succeeding the fifteenth day of the next November following their date, bearing interest at the rate of seven per cent. per annum, shall be issued to represent assessments of twenty-five dollars or more for the expenses of said work and improvement, as provided by the Improvement Act of 1911, and amendments thereto.

For further particulars, reference is hereby made to said Resolution of Intention. The City Clerk of said City is hereby directed to post conspicuously for five (5)

days, on or near the Council chamber door of the said Common Council, in the manner and form required by law, a notice with specifications inviting sealed proposals or bids for doing the work ordered; and said Clerk is hereby directed to publish twice in the Evening Tribune, a daily newspaper published and circulated in said City, and hereby designated for that purpose by said Common Council a notice inviting such proposals for doing the said work, and referring to the specifications posted or on file.

Passed and adopted by the Common Council of the said City of San Diego, California, this 7th day of November, 1927, by the following vote, to-wit: AYES-Councilmen Bruschi, Dowell, Maire, McMullen and Seifert NOES-None ABSENT-None

HARRY C. CLARK

President of the Common Council of the City of San Diego, California. I HEREBY CERTIFY that the above and foregoing Resolution Ordering Work was passed by the Common Council of the said City of San Diego, at the time and by the vote above stated. ALLEN H. WRIGHT

City Clerk of the City of San Diego, California, and Ex-Officio Clerk of the Common Council of the City of San Diego:

(SEAL)

By CLARK M. FOOTE, JR.

Deputy.

### RESOLUTION ORDERING WORK NO. 43490 ALLEY IN BLOCK 4, CLIFTON ADDITION TO CITY HEIGHTS, REDWOOD STREET AND. THOFN STREET.

RESOLVED, by the Common Council of the City of San Diego, California, that the public interest and convenience require the work hereinafter described to be done, and therefore the said Common Council hereby orders the following work to be done and improvement to be made in said City, to-wit:

All the improvement described in Resolution of Intention No. 42960 adopted by the Common Council September 19, 1927, and on file in the Office of the City Clerk of said Uity, for the construction of water mains in the ALLEY IN BLOCK 4, CLIFTON ADDITION TO CITY HEIGHTS REDWOOD STREET and THORN STREET, in said City, within the limits and as particularly described in said Resolution of Intention.

For a particular description of the work reference is hereby made to said Resolution of Intention.

The costs and expenses of said work and improvement are to be assessed upon the dis-

which is more particularly described in said Resolution of Intention.

The said Common Council determined that serial bonds extending over a period of nine years from the second day of January next succeeding the fifteenth day of the next November following their date, bearing interest at the rate of seven per cent. per annum, shall be issued to represent assessments of twenty-five dollars or more for the expenses of said work and improvement, as provided by the Improvement Act of 1911, and amendments thereto.

For further particulars, reference is hereby made to said Resolution of Intention. The City Clerk of said City is hereby directed to post conspicuously for five (5) days, on or near the Council Chamber door of the said Common Council, in the manner and form required by law, a notice with specifications inviting sealed proposals of bids for doing the work ordered; and said Clerk is hereby directed to publish twice, in the Evening Tribune, a daily newspaper published and circulated in said City, and hereby designated for that purpose by said Common Council a notice inviting such proposals for doing the said work, and referring to the specifications posted or on file.

Passed and adopted by the Common Council of the said City of San Diego, California, this 7th day of November, 1927, by the following vote, to-wit: AYES-Councilmen Bruschi, Dowell, Maire, McMullen and Seifert NOES-None

ABSENT-None

HARRY C. CLARK

President of the Common Council of the City of San Diego. California. I HEREBY CERTIFY that the above and foregoing Resolution Ordering Work was passed by the Common Council of the said City of San Diego, at the time and by the vote above stated. ALLEN H. WRIGHT City Clerk of the City of San Diego. California. and Ex-Officio (SEAL) Clerk of the Common Council of the City of San Diego. By CLARK M. FOOTE, JR.,

Deputy.

### RESOLUTION ORDERING IMPROVEMENT NO. 43491 MISSION BEACH LIGHTING DISTRICT NO. 2.

RESOLVED by the Common Council of the City of San Diego, California, that the public interest and convenience of said City require that the following improvement be made within said City, and therefore the said Common Council hereby orders the said following improvement to be made, to-wit:

The furnishing of electric current for the lighting of the thirty-seven (37) 600candle power lamps on bracket arms attached to the poles between the Street railway tracks on MISSION BOULEVARD, between the southerly extremity of said Mission Boulevard and the southerly line of San Fernando Place, in Mission Beach, in the City of San Diego, California; together with the maintenance of said bracket arms, wires, conduits and lamps on said Mission Boulevard, between the limits above mentioned. Such furnishing of electric current and such maintenance of appliances shall be for the period of two years from and after the 17th day of August, 1927, to-wit, to and including the 16th day of August, 1929.

All of said work shall be done strictly in accordance with the plans and specifications contained in the report of the City Engineer of said City, being document entitled: "Engineer's Report for Mission Beach Lighting District No. 2", on file in the Office of the City Clerk of said City.

AND BE IT FURTHER RESOLVED that said Common Council declares, and said Common Council does hereby declare, that on the 31st day of October, 1927, said Common Council did by Resolution No. 43381 confirm the proposed assessment of the total amount of the costs and expenses of said proposed improvement, heretofore made and filed with the Clerk of said Common Council by the City Engineer of said City, and which said proposed assessment is contained in Document entitled: "Engineer's Report for Mission Beach Lighting District No. 2", on file in the Office of said City Clerk; and adopted as a whole the report of said City Engineer, as contained in said Document.

AND BE IT FURTHER RESOLVED that the said assessment is hereby levied upon the respective subdivisions of land in the assessment district, more particularly described in said assessment and report, and the diagram attached thereto, and made a part thereof.

That the Clerk of said City of San Diego is hereby directed to transmit to the Tax Collector of the said City of San Diego, the diagram and assessment contained in said report of said City Engineer.

Passed and adopted by the said Common Council of the said City of San Diego, California, this 7th day of November, 1927, by the following vote, to-wit: AYES-Councilmen Bruschi, Dowell, Maire, McMullen and Seifert NOES-None

ABSENT-None HARRY C. CLARK President of the Common Council of the City of San Diego, California. I HEREBY CERTIFY that the above and foregoing Resolution was passed by the Common Council of the said City of San Diego, at the time and by the vote, above stated.

ALLEN HI. WRIGHT

(SEAL)

j in

City Clerk of the City of San Diego, California, and Ex-Officio Clerk of the Common Council of said City of San Diego. By CLARK M. FOOTE, JR.,

Deputy.

ЩĘ.

RESOLUTION NO. 43492 ACQUISITION AND IMPROVEMENT DISTRICT NO. 2, BEFORE

THE COMMON COUNCIL OF THE CITY OF SAN DIEGO, COUNTY

OF SAN DIEGO, STATE OF CALIFORNIA.

IN THE MATTER OF ACQUISITION AND IMPROVEMENT DISTRICT NO. 2. OF

THE CITY OF SAN DIEGO, CALIFORNIA. )

RESOLUTION ORDERING IMPROVEMENT.

WHEREAS, on the 17th day of October, 1927, this Common Council of the City of San Diego, California, proceeding under the provisions of the "Acquisition and Improvement Act of 1925", as amended, duly passed and adopted its Resolution of Intention in the above entitled matter to order certain work to be done as therein fully described, and

WHEREAS, said Resolution was duly published twice in the "Evening Tribune", the newspaper designated in said Resolution of Intention as the newspaper in which the same shall be published, said publications having been made on the 19th and 20th days of October, 1927, which said facts appear from the Affidavit of the Principal Clerk of the Printers and Publishers of the Evening Tribune, on file herein, and

WHEREAS, on the 19th day of October, 1927, the Superintendent of Work heretofore appointed by this Common Council in the above numbered Acquisition and Improvement District caused to be conspicuously posted along the line of the work described in said Resolution of Intention at not more than three hundred feet in distance apart, and not less than three in all, Notices of the adoption of said Resolution of Intention, which consisted of a copy of the Resolution of Intention, in the manner and form required by law, which said facts appear from the Affidavit of said Superintendent of Work on file herein, and

WHEREAS, at the time and place in the said Resolution of Intention specified, a full, fair and impartial hearing was accorded all persons having any objections to the things proposed to be done as set forth in said Resolution of Intention, and

WHEREAS, thereafter and on this day and date this Common Council adopted its Resolution passing upon all protests presented, both written and oral, and made its final determination as to the boundaries of the Assessment District and the grades to which the contemplated work and improvements are to be constructed, reference to which said Resolution is hereby made, and

WHEREAS, evidence has been received as to the necessity for the improvements contemplated and the benefits to be derived therefrom,

NOW, THEREFORE, BE IT RESOLVED BY THE COMMON COUNCIL OF THE CITY OF SAN DIEGO, CALIFORNIA, PROCEEDING UNDER AND BY VIRTUE OF THE SAID "ACQUISITION AND IMPROVEMENT ACT OF 1925", AS AMENDED, AND IT IS HEREBY FOUND, DETERMINED AND ORDERED AS FOLLOWS: Section 1. That the Resolution of Intention has been duly and legally published as

Section 1. That the Resolution of Intention has been duly and legally published as required by law and that the "Notice of Public Improvement"; consisting of a copy of the Resolution of Intention, therein directed to be posted, has been duly and legally posted in the time, form, manner and number as required by law; that all protests or objections presented have been disposed of in the time, form and manner as required by law; that this Common Council has now acquired jurisdiction to order the things proposed to be done as set forth in said Resolution of Intention.

Section 2. That the public interest, convenience and necessity require, and it is hereby ordered, that the improvements and work described in said Resolution of Intention and in the plans, profiles, detail drawings and specifications therefor referred to, be made and four, and reference is hereby made to said Resolution of Intention for a description of the work and improvement to be done and for the boundaries of the assessment district to be benefited, and the grades to which said work and improvement shall be constructed.

Section 3. That Monday, the 21st day of November, 1927, at ten o'clock A.M. of said day is hereby fixed as the time for receiving Bids for the doing of said work and improvements, and the Clerk of this Common Council is hereby directed to give notice accordingly, inviting sealed Bids for the doing of the same, by posting and keeping posted for five days at or near the chamber door of this. Common Council a "Native Inviting Sealed Bids" for the doing of the same; all as required by the provisions of Section 12 of the said "Acquisition and Improvement Act of 1925", as amended.

Section 4. That th defray the expenses of the things herein proposed to be done, bonds will be issued in accordance with the provisions of the said "Acquisition and Improvement Act of 1925", as amended, to the total amount of the same, said bonds to bear interest at the rate of seven per cent. (7%) per annum, payable semi-annually, the first interest payment to be made on the second day of January or the second day of July (whichever month first succeeds the date of the bonds) next succeeding one year after the date of such bonds; the aggregate principal of all bonds issued under the proceedings to be paid and discharged within fifteen (15) years after the date of issuance, approximately one-eleventh (1/11) of said aggregate principal to be paid annually, all in gold coin, and the first payment on the aggregate principal of the bonds issued shall be made five years after the issuance thereof. There shall be eleven (11) installments of payment on said principal.

Section 5. A special fund for the payment of said bonds shall be constituted by the levy of special assessment taxes upon the lands within the Assessment District, according to the assessed value of said lands, exclusive of the improvements thereon, except as otherwise provided in the Act hereinbefore mentioned, and excluding the lands specifically ex-cluded from the assessment in the Resolution of Intention on file herein, except as otherwise provided in the Act hereinbefore mentioned, as amended, and in accordance with the zones and percentages as heretofore finally determined by this Common Council, which said district shall be known as "Acquisition and Improvement District No. 2 of the City of San Diego, California".

Passed and adopted by the said Common Council of the said City of San Diego. California, this 7th day of November, 1927, by the following vote, to-wit: AYES-Councilmen Bruschi, Dowell, Maire, McMullen and Seifert NOES-None ABSENT-None

HARRY C. CLARK President of the Common Council of the City of San Diego, California. I HEREBY CERTIFY that the above and foregoing Resolution was passed by the Common Council of the said City of San Diego, at the time and by the vote, above stated. ALLEN H. WRIGHT

City Clerk of the City of San Diego, California, and Ex-Officio Clerk of the Common Council of the City of San Diego.

(SEAL)

By CLARK M. FOOTE, JR.,

Deputy.

RESOLUTION OF INTENTION NO. 43493 28TH STREET, WEBSTER AVENUE, CLAY AVENUE, BANCROFT STREET, SAMPSON STREET, EVERETT AVENUE, G STREET, EVANS STREET, AND PUBLIC RIGHT-OF-WAY.

RESOLVED that it is the intention of the Common Council of the City of San Diego, California, to order the following work to be done and improvement to be made in said City, to-wit:

That portions of 28TH STREET, in said City, between the south line of C Street and the north line of National Avenue (excepting that portion of said 28th Street required by law to be kept in order or repair by the San Diego & Arizona Railway Company having tracks thereon), be graded, and paved with a two-inch asphalt concrete wearing surface laid upon a six-inch asphalt concrete base, and that cement concrete curbs, cement concrete sidewalks, cement concrete curb inlets and appurtemances, cement concrete culvert and appurtemances, cement concrete sewer main, connections, fiftings and appurtenances, cement concrete manholes, connections, fittings and appurtenances, cement concrete sewer laterals and appurtenances, cast iron water main, connections, fittings and appurtenances, cast iron gate valves, valve boxes and covers, cast iron fire hydrants, connections, fittings and appurtenances, and copper water service connections and appurtenances be constructed therein;

That portions of WEBSTER AVENUE, in said City, between the west line of Bancroft Street and the east line of 28th Street, be paved with a two-inch asphalt concrete wearing surface laid upon a four-inch asphalt concrete base, and that cement concrete curbs, cement concrete sidewalks, cast iron water main, connections, fiftings and appurtenances, cast iron gate valves, valve boxes and covers, cast iron fire hydrants, connections, fittings and appurtenances, and copper water service connections and appurtenances be constructed therein;

That portions of CLAY AVENUE in said City, between the west line of Bancroft Street

and the east line of 28th Street, be paved with a two-inch asphalt concrete wearing surface laid upon a four-inch asphalt concrete base, and that cement concrete curbs, cement concrete sidewalks, cast iron water main, connections, fittings and appurtenances, cast iron gate valves, valve boxes and covers, cast iron fire hydrant, connections, fittings and appurtenances, and copper water service connections and appurtenances be constructed therein;

That portions of BANCROFT STREET, in said City, between the south line of Clay Avenue produced east and the north line of Webster Avenue produced east, be paved with a two-inch asphalt concrete wearing surface laid upon a four-inch asphalt concrete base, and that cement concrete sidewalks, cement concrete curb inlets and appurtenances, cement concrete culvert, connections, fittings and appurtenances, cement concrete storm drain cleanouts and appurtenances, corrugated iron pipe culvert, connections, fittings and appurtenances, cast iron water main, connections, fittings and appurtenances, cast iron gate valves, valve boxes and covers, and copper water service connections and appurtenances be constructed therein;

That the said work hereinabove described on BANCROFT STREET, between the north line of Clay Avenue produced east and the south line of Webster Avenue produced east, shall be done to the modified grade shown and indicated upon the plans and profiles on file in the Office of the City Clerk of said City, and hereinafter referred to; and reference is hereby made to said plans, and profiles for the description of the grade at which the work is to be done. That portions of SAMPSON STREET, in said City, between the west line of 28th Street and a line drawn parallel to and distant 144 feet southwesterly from the northwesterly production of the southwesterly line of Railroad Avenue, be graded, and paved with a Portland cement concrete pavement (excepting that portion of said Sampson Street required by law to be kept in order or repair by the San Diego & Arizona Railway Company having tracks thereon), and that cement concrete curbs, cement concrete sidewalks, cement concrete curb inlets and appurtenances, cement concrete storm drains and appurtenances, cement concrete culvert, connections and appurtenances, cement concrete storm drain cleanouts and appurtenances, cast iron water main, connections, fittings and appurtenances, cast iron gate valves, valve boxes and covers, cast iron fire hydrants, connections, fittings and appurtenances, and copper water service connections and appurtenances be constructed therein; That the said work hereinabove described on SAMPSON STREET, between the southwest-

That the said work hereinabove described on SAMPSON STREET, between the southwesterly line of Colton Street produced northwesterly and the southwesterly line of Main Street, shall be done to the modified grade shown and indicated upon the plans and profiles on file in the Office of the City Clerk of said City, and hereinafter referred to; and reference is hereby made to said plans and profiles for the description of the grade at which the work is to be done.

That portions of EVERETT AVENUE, in said City, between the west line of 28th Street and the southeasterly line of Evans Street, be graded, and paved with a two-inch asphalt concrete wearing surface laid upon a four-inch asphalt concrete base, and that cement concrete curbs, cement concrete sidewalks, cast iron water main, connections, fittings and appurtenances, cast iron gate valves, valve boxes and covers, and copper water service connections and appurtenances be constructed therein;

That the said work hereinabove described on the southwesterly line of EVERETT AVE-NUE, between the west line of 28th Street and the southeasterly line of Evans Street, shall be done to the modified grade shown and indicated upon the plans and profiles on file in the Office of the City Clerk of said City, and hereinafter referred to; and reference is hereby made to said plans and profiles for the description of the grade at which the work is to be done. That portions of G STREET, in said City, between the west line of 28th Street and the east line of 27th Street, be graded, and that cement concrete curbs, cement concrete sidewalks, and cement concrete gutters be constructed therein;

That cement concrete curbs, cement concrete sidewalks, cast iron water main, connections, fittings and appurtenances, and cast iron gate valve, valve box and cover be constructed in portions of EVANS STREET, in said City, between the north line of Lot C, Block 11, N. W. Hensley's Addition produced westerly and a line drawn parallel to and distant 10 feet southwesterly from the southwesterly line of Everett Avenue produced northwesterly;

That a corrugated iron pipe culvert, connections, fittings and appurtenances be constructed in, over and across a PUBLIC RIGHT-OF-WAY over a portion of Lot B, Block 8, Central Homestead, in said City.

All of the said work hereinbefore generally described shall be constructed in the manner, at the locations, within the limits, of the materials, and of the dimensions as shown upon and in accordance with the plans, profiles, drawings, typical cross-sections and specifications therefor contained in Document No. 214160, on file in the Office of the City Clerk of said City, and copies of which are on file in the Office of the City Engineer of said City, and by this reference thereto all said plans, profiles, drawings, typical cross-sections and specifications are made a part hereof.

The said Common Council hereby determines and declares that serial bonds shall be issued to represent each assessment of twenty-five dollars or more remaining unpaid after the full expiration of thirty days from the date of the warrant, to represent the expenses of said work and improvement. Said serial bonds shall extend over a period of nine years from the second day of January next succeeding the fifteenth day of the next November following their date, and an even annual proportion of the principal sum thereof shall be payable by coupon on the second day of January every year after the fifteenth day of the next November following their date until the whole is paid. Said bonds shall bear interest at the rate of seven per cent. per annum, interest payable semi-annually by coupon, on all sums unpaidmuntil the whole of said principal and interest are paid. Said bonds shall be issued and the principal and interest thereof shall be paid underand in pursuance of the Improvement Act of 1911, and amendments thereto.

That the contemplated work and improvement hereinbefore mentioned is in the opinion of said Common Council of more than local and ordinary public benefit, and the expenses of such work and improvement are made chargeable upon the district hereinafter described, and said Common Council does hereby declare said district to be the district benefited by said work and improvement, and to be assessed to pay the costs and expenses thereof. Said district is described as follows, to-wit: All that real property in the said City of San Diego included within the exterior boundary lines of said district, as shown upon that certain plat No. 1065, indicating the exterior boundary lines of such district, which plat, approved by the Common Council, is on file in the Office of the City Engineer of said City; excepting therefrom all public streets, roads, alleys, avenues and highways. Reference is hereby made to said plat for a particular description of such district.

NOTICE IS HEREBY GIVEN, that on Monday, the 5th day of December, 1927, at 10:00 o'clock A.M., in the Council Chamber of the City Hall of said The City of San Diego, any and all persons having any objections to the proposed work or improvement, or to the modified grade to which said work is to be done, may appear before said Common Council and show cause why said proposed improvement should not be carried out in accordance with this Resolution. That the Clerk of said City be, and he is hereby directed to cause this Resolution

of Intention to be published twice in the Evening Tribune, a daily newspaper published and circulated in said City, and hereby designated for that purpose by the Common Council.

That the Street Superintendent of said City shall, after the adoption of this Resolution of Intention, cause to be conspicuously posted along the line of said contemplated work or improvement, at not more than three hundred feet in distance apart, but not less than three in all, notices of the passage of this Resolution of Intention, and when the work to be done is only upon an entire crossing or intersection, or any part thereof, he shall cause such notices to be conspicuously posted in front of each quarter block or irregular block liable to be assessed, and when the work is chargeable upon a district, he shall cause such notices to be conspicuously posted upon all open Streets within such district at not more than three hundred feet in distance apart on each Street so posted; all in the time, form and manner required by law; and thereupon said Superintendent of Streets shall cause to be filed in the Office of the City Clerk of said City, an affidavit showing the posting of said notices of improvement.

The Common Council does not deem it advisable that the Clerk mail copies of the notice of improvement to owners or reputed owners, and he is not required to mail the same.

All of the herein proposed work shall be done in pursuance of an Act of the Legislature of the State of California, designated as the "Improvement Act of 1911", approved April 7, 1911, and amendments thereto.

Passed and adopted by the said Common Council of the said City of San Diego, California, this 7th day of November, 1927, by the following vote, to-wit: AYES-Councilmen Bruschi, Dowell, Maire, McMullen and Seifert NOES-None ABSENT-None

# HARRY C. CLARK

President of the Common Council of the City of San Diego, California. I HEREBY CERTIFY that the above and foregoing Resolution of Intention was passed by the Common Council of the said City of San Diego, at the time and by the vote above stated. ALLEN H. WRIGHT (SEAL)

# City Clerk of the City of San Diego, California, and Ex-Officio Clerk of the Common Council of the City of San Diego. By CLARK M. FOORE, JR.,

Deputy.

# RESOLUTION OF INTENTION NO. 43494 DIAMOND STREET.

RESOLVED, that it is the intention of the Common Council of the City of San Diego, California, to order the following work to be done and improvement to be made in said City, to-wit:

That a cast iron water main, connections, fittings and appurtenances, cast iron fire hydrants, connections, fittings and appurtenances, and cast iron gate valves, valve boxes and covers be constructed in portions of DIAMOND STREET, in said City, between the westerly line of Lamont Street and the westerly line of Pendleton Street.

All of the said work hereinbefore generally described shall be constructed in the manner, at the locations, within the limits, of the materials, and of the dimensions as shown upon and in accordance with the plans, profiles, drawings, typical cross-sections and specifications therefor contained in Document No. 214178, on file in the Office of the City Clerk of said City, and copies of which are on file in the Office of the City Engineer of said City, and by this reference thereto all said plans, profiles, drawings, typical cross-sections and specifications are made a part hereof.

The said Common Council hereby determines and declares that serial bonds shall be issued to represent each assessment of twenty-five dollars or more remaining unpaid after the full expiration of thirty days from the date of the warrant, to represent the expenses of said work and improvement. Said serial bonds shall extend over a period of nine years from the second day of January next succeeding the fifteenth day of the next November following their date, and an even annual proportion of the principal sum thereof shall be payable by coupon on the second day of January every year after the fifteenth day of the next November following their date until the whole is paid. Said bonds shall bear interest at the rate of seven per cent. per annum, interest payable semi-annually by coupon, on all sums unpaid until the whole of said principal and interest are paid. Said bonds shall be issued and the principal and interest thereof shall be paid under and in pursuance of the Improvement Act of 1911, and amendments thereto.

That the contemplated work and improvementable reinbefore mentioned is in the opinion of said Common Council of more than local and ordinary public benefit, and the expenses of such work and improvement are made chargeable upon the district hereinafter described, and said Common Council does here by declare said district to be the district benefited by said work and improvement, and to be assessed to pay the costs and expenses thereof. Said district is described as follows, to-wit: All that real property in the said City of San Diego included within the exterior boundary lines of said district, as shown upon that certain plat No. 1175, indicating the exterior boundary lines of such district, which plat, approved by the Common Council, is on file in the Office of the City Engineer of said City; excepting therefrom all public streets, roads, alleys, avenues and highways. Reference is hereby made to said plat for a particular description of such district.

NOTICE IS HEREBY GIVEN, that on Monday, the 5th day of December, 1927, at 10:00 o'clock A.M., in the Council Chamber of the City Hall of said The City of San Diego, any and all persons having any objections to the proposed work or improvement may appear before said Common Council and show cause why said proposed improvement should not be carried out in accordance with this Resolution.

That the Clerk of said City be, and he is hereby directed to cause this Resolution of Intention to be published twice in the Evening Tribune, a daily newspaper published and circulated in said City, and hereby designated for that purpose by the Common Council.

That the Street Superintendent of said City shall, after the adoption of this Resolution of Intention, cause to be conspicuously posted along the line of said contemplated work or improvement, at not more than three hundred feet in distance apart, but not less than three in all, notices of the passage of this Resolution of Intention, and when the work to be done is only upon an entire crossing or intersection, or any part thereof, he shall cause such notices to be conspicuously posted in front of each quarter block or irregular block liable to be assessed, and when the work is chargeable upon a district, he shall cause such notices to be conspicuously posted upon all open Streets within such district at not more than three hundred feet in distance apart on each Street so posted; all in the time, form and manner required by law; and thereupon said Superintendent of Streets shall cause to be filed in the Office of the City Clerk of said City, an affidavit showing the posting of said notices of improvement.

The Common Council does not deem it advisable that the Clerk mail copies of the Notice of Improvement to owners or reputed owners, and he is not required to mail the same. All of the herein proposed work shall be done in pursuance of an Act of the Legislature of the State of California, designated as the "Improvement Act of 1911," approved April 7, 1911, and amendments thereto. Passed and adopted by the said Common Council of the said City of San Diego. California, this 7th day of November, 1927, by the following vote, to-wit: AYES-Councilmen Bruschi, Dowell, Maire, McMullen and Seifert NOES-None ABSENT-None HARRY C. CLARK President of the Common Council of the City of San Diego, California. I HEREBY CERTIFY that the above and foregoing Resolution of Intention was passed by the Common Council of the said City of San Diego, at the time and by the vote above stated. ALLEN H. WRIGHT City Clerk of the City of San Diego, California, and Ex-Officio (SEAL) Clerk of the Common Council of the City of San Diego. By CLARK M. FOOTE, JR., Deputy.

# RESOLUTION OF INTENTION NO. 43495

HERSCHEL AVENUE.

RESOLVED, that it is the intention of the Common Council of the City of San Diego, California, to order the following work to be done and improvement to be made in said City; to-wit:

That portions of HERSCHEL AVENUE, in said City, between the southerly line of Silverado Street and the northwesterly line of Torrey Road, be paved with a Portland cement concrete pavement, and that cement concrete sewer laterals and appurtenances, cast iron water main, connections, fiftings and appurtenances, cast iron gate valves, valve boxes and covers, cast iron fire hydrant, connections, fittings and appurtenances, and copper water service connections and appurtenances be constructed therein.

All of the said work hereinbefore generally described shall be constructed in the manner, at the locations, within the limits, of the materials, and of the dimensions as shown upon and in accordance with the plans, profiles, drawings, typical cross-sections and specifications therefor contained in Document No. 214150, on file in the office of the City Clerk of said City, and copies of which are on file in the Office of the City Engineer of said City, and byythis reference thereto all said plans, profiles, drawings, typical cross-sections and specifications are made a part hereof.

The said Common Council hereby determines and declares that serial bonds shall be issued to represent each assessment of twenty-five dollars or more remaining unpaid after the full expiration of thirty days from the date of the warrant, to represent the expenses of said work and improvement. Said serial bonds shall extend overa period of nine years from the second day of January next succeeding the fifteenth day of the next November following their date, and an even annual proportion of the principal sum thereof shall be payable by coupon on the second day of January every year after the fifteenth day of the next November following their date until the whole is paid. Said bonds shall bear interest at the rate of seven per cent. per annum, interest payable semi-annually by coupon, on all sums unpaid until the whole of said principal and interest are paid. Said bonds shall be issued and the principal and interest thereof shall be paid under and in pursuance of the Improvement Act of 1911, and amendments thereto.

That the contemplated work and improvement hereinbefore mentioned is in the opinion of said Common Council of more than local and ordinary public benefit, and the expenses of such work and improvement are made chargeable upon the district hereinafter described, and said Common Council does hereby declare said district to be the district benefited by said work and improvement, and to be assessed to pay the costs and expenses thereof. Said district is described as follows, to-wit: All that real property in the said City of San Diego included within the exterior boundary lines of said district, as shown upon that certain plat No. 1122, indicating the exterior boundary lines of such district, which plat, approved by the common Council, is on file in the Office of the City Engineer of said City; excepting therefrom all public streets, roads, alleys, avenues and highways. Reference is hereby made to said plat for a particular description of such district.

NOTICE IS HEREBY GIVEN, that on Monday, the 5th day of December, 1927, at 10:00 o'clock A.M., in the 'Council Chamber of the City Hall of said The City of San Diego, any and all persons having any objections to the proposed work or improvement may appear before said Common Council and show cause why said proposed improvement should not be carried out in accordance with this Resolution.

That the Clerk of said City be, and he is hereby directed to cause this Resolution of Intention to be published twice in the Evening Tribune, a daily newspaper published and circulated in said City, and hereby designated for that purpose by the Common Council.

That the Street Superintendent of said City shall, after the adoption of this Resolution of Intention, cause to be conspicuously posted along the line of said contemplated work or improvement, at not more than three hundred feet in distance apart, but not less than three in all, notice of the passage of this Resolution of Intention, and when the work to be done is only upon an entire crossing or intersection, or any part thereof, he shall cause such notices to be conspicuously posted in front of each quarter block or irregular block liable to be assessed, and when the work is chargeable upon a district, he shall cause such notices to be conspicuously posted upon all open Streets within such district at not more than three hundred feet in distance apart on each Street so posted; all in the time, form and manner required by law; and the reupon said Superintendent of Streets shall cause to be filed in the Office of the City Clerk of said City, and affidavit showing the posting of said notices of improvement.

The Common Council does not deem it advisable that the Clerk mail copies of the Notice of Improvement to owners or reputed owners, and he is not required to mail the same.

All of the herein proposed work shall be done in pursuance of an Act of the Legislature of the State of California, designated as the "Improvement Act of 1911," approved April 7, 1911, and amendments thereto.

Passed and adopted by the said Common Council of the said City of San Diego. California, this 7th day of November, 1927, by the following vote, to-wit: AYES-Councilmen Bruschi, Dowell, Maire, McMullen and Seifert NOES-None ABSENT-None

HARRY C. CLARK President of the Common Council of the City of San Diego. California. I HEREBY CERTIFY that the above and foregoing Resolution of Intention was passed by the Common Council of the said City of San Diego, at the time and by the vote above stated. ALLEN H. WRIGHT City Clerk of the City of San Diego. California. and Ex-Officio Clerk of the Common Council of the City of San Diego.

(SEAL)

By CLARK M. FOOTE, JR.,

Deputy.

C

#### RESOLUTION OF INTENTION NO. 43496

MAIN STREET, BEARDSLEY STREET AND 26TH STREET.

RESOLVED, that it is the intention of the Common Council of the City of San Diego. California. to order the following work to be done and improvement to be made in said City, to-wit:

That portions of MAIN STREET, in said City, between the northwesterly line of Sigsbee Street and the west line of 31st Street, be paved with a Portland cement concrete pavement, and that cement concrete curbs, cement concrete sidewalks, cast iron water main, connections, fittings and appurtenances, cast iron gate valves, valve boxes and covers, cast iron fire hydrants, connections, fittings and appurtenances, and copper water service connections and appurtenances be constructed therein;

That portions of BEARDSLEY STREET, in said City, between the northeasterly line of Main Street and the southwesterly line of Logan Avenue, be paved with a Portland cement concrete pavement, and that cement concrete curbs and copper water service connections and appurtenances be constructed therein;

That portions of 26TH STREET, in said City, between the southeasterly line of Schley Street produced northeasterly and the northeasterly line of Main Street, be paved with a Portland cement concrete pavement.

All of the said work hereinbefore generally described shall be constructed in the manner, at the locations, within the limits, of the materials, and of the dimensions as shown upon and in accordance with the plans, profiles, drawings, typical cross-sections and specifications therefor contained in Document No. 214159, on file in the Office of the City Clerk of said City, and copies of which are on file in the Office of the City Engineer of said City, and by this reference thereto all said plans, profiles, drawings, typical crosssections and specifications are made a part hereof.

The said Common Council hereby determines and declares that serial bonds shall be issued to represent each assessment of twenty-five dollars or more remaining unpaid after the full expiration of thirty days from the date of the warrant, to represent the expenses of said work and improvement. Said serial bonds shall extend over a period of nine years from the second day of January next succeeding the fifteenth day of the next November following their date, and an even annual proportion of the principal sum thereof shall be payable by coupon on the second day of January every year after the fifteenth day of the next November following their date until the whole is paid. Said bonds shall bear interest at the rate of seven per cent. per annum, interest payable semi-annually by coupon, on all sums unpaid until the whole of said principal and interest are paid. Said bonds shall be issued and the principal and interest thereof shall be paid under and in pursuance of the Improvem ment Act of 1911, and amendments thereto.

That the contemplated work and improvement hereinbefore mentioned is in the opinion of said Common Council of more than local and ordinary public benefit, and the expenses of such work and improvement are made chargeable upon the district hereinafter described, and said Common Council does hereby declare said district to be the district benefited by said work and improvement, and to be assessed to pay the costs and expenses thereof. Said district is described as follows, to-wit: All that real property in the said City of San Diego includ ed within the exterior boundary lines of said district, as shown upon that certain plat No. 1042, indicating the exterior boundary lines of such district, which plat, approved by the Common Council, is on file in the Office of the City Engineer of said City; excepting the refrom all public streets, roads, alleys, avenues and highways. Reference is hereby made to said plat for a particular description of such district.

NOTICE IS HEREBY GIVEN, that on Monday, the 5th day of December, 1927, at 10:00 o'clock A.M., in the Council Chamber of the City Hall of said the City of San Diego, any and all persons having any objections to the proposed work or improvement may appear before said Common Council and show cause why said proposed improvement should not be carried out in accordance with this Resolution.

That the Clerk of said City be, and he is hereby directed to cause this Resolution of Intention to be published twice in the Evening Tribune, a daily newspaper published and circulated in said City, and hereby designated for that purpose by the Common Council.

That the Street Superintendent of said City shall, after the adoption of this Resolution of Intention, cause to be conspicuously posted along the line of said contemplated work or improvement, at not more than three hundred feet in distance apart, but not less than three in all, notices of the passage of this Resolution of Intention, and when the work to be done is only upon an entire crossing or intersection, or any part thereof, he shall cause such notices to be conspicuously posted in front of each quarter block or irregular block liable to be assessed, and when the work is chargeable upon a district, he shall cause such notices to be conspicuously posted upon all open Streets within such district at not more than three hundred feet in distance apart on each Street so posted; all in the time. form and manner required by law; and the reupon said Superintendent of Streets shall cause to be filed in the Office of the City Clerk of said City, an affidavit showing the posting of said notices of improvement.

The Common Council does not deem it advisable that the Clerk mail copies of the Notice of Improvement to owners or reputed owners, and he is not required to mail the same.

All of the herein proposed work shall be done in pursuance of an Act of the Legislature of the State of California, designated as the "Improvement Act of 1911," approved April 7, 1911, and amendments the reto.

Passed and adopted by the said Common Council of the said City of San Diego, California, this 7th day of November, 1927, by the following vote, to=wit: AYES-Councilmen Bruschi, Dowell, Maire, McMullen and Seifert NOES-None ABSENT-None

HARRY C. CLARK

President of the Common Council of the City of San Diego, California. I HEREBY CERTIFY that the above and foregoing Resolution of Intention was passed by the Common Council of the said City of San Diego, at the time and by the vote above stated. ALLEN H. WRIGHT

> City Clerk of the City of San Diego, California, and Ex-Officio Clerk of the Common Council of the City of San Diego.

(SEAL)

By CLARK M. FOOTE, JR., Deputy.

# RESOLUTION OF INTENTION No. 43497 DEWEY STREET AND 26TH STREET.

RESOLVED, that it is the intention of the Common Council of the City of San Diego, California, to order the following work to be done and improvement to be made in said City,

to-wit:

That portions of DEWEY STREET, in said City, between the northeasterly line of Main Street and the north line of San Diego Land & Town Company's Addition, be paved with a twoinch asphalt concrete wearing surface laid upon a four-inch asphalt concrete base, and that cement concrete curbs and copper water service connections and appurtenances be constructed therein; also, as a part of said work, the surfacing of the existing gutters, between the southwesterly line of National Avenue and a line drawn parallel to and distant 140 feet southwesterly from the southwesterly line of National Avenue, with a two-inch asphalt concrete wearing surface.

That portions of 26TH STREET, in said City, between the north line of N Street and the north line of San Diego Land & Town Company's Addition, be paved with a two-inch asphalt concrete wearing surface laid upon a four-inch asphalt concrete base (excepting that portion of said Street required by law to be kept in order or repair by the San Diego & Arizona Railway Company having tracks thereon), and that cement concrete curbs and cement concrete sidewalks be constructed therein.

All of the said work hereinbefore generally described shall be constructed in the manner, at the locations, within the limits, of the materials, and of the dimensions as shown upon and in accordance with the plans, profiles, drawings, typical cross-sections and specifications therefor contained in Document No. 214158, on file in the Office of the City Clerk of said City, and copies of which are on file in the Office of the City Engineer of said City, and by this reference thereto all said plans, profiles, drawings, typical crosssections and specifications are made a part hereof.

That said Common Council hereby determines and declares that serial bonds shall be issued to represent each assessment of twenty-five dollars or more remaining unpaid after the full expiration of thirty days from the date of the warrant, to represent the expenses of said work and improvement. Said serial bonds shall extend over a period of nine years from the second day of January next succeeding the fifteenth day of the next November following their date, and an even annual proportion of the principal sum thereof shall be payable

by coupon on the second day of January every year after the fifteenth day of the next November following their date until the whole is paid. Said bonds shall bear interest at the rate of seven per cent. per annum, interest payable semi-annually by coupon, on all sums unpaid until the whole of said principal and interest are paid. Said bonds shall be issued and the principal and interest thereof shall be paid under and in pursuance of the Improvement Act of 1911, and amendments thereto.

That the contemplated work and improvement hereinbefore mentioned is in the opinion of said Common Council of more than local and ordinary public benefit, and the expenses of such work and improvement are made chargeable upon the district hereinafter described, and said Common Council does hereby declare said district to be the district benefited by said work and improvement, and to be assessed to pay the costs and expenses thereof. Said district is described as follows, to-wit: All that real property in the said City of San Diego included within the exterior boundary lines of said district, as shown upon that certain plat No. 1167, indicating the exterior boundary lines of such district, which plat, approved by the Common Council, is on file in the Office of the City Engineer of said City; excepting therefrom all public streets, roads, alleys, avenues and highways. Reference is hereby made to said plat for a particular description of such district.

NOTICE IS HEREBY GIVEN, that on Monday, the 5th day of December, 1927, at 10:00 o'clock A.M., in the Council Chamber of the City Hall of said The City of San Diego, any and all persons having any objections to the proposed work or improvement may appear before said Common Council and show cause why said proposed improvement should not be carried out in accordance with this Resolution.

That the Clerk of said City be, and he is hereby directed to cause this Resolution of Intention to be published twice in the Evening Tribune, a daily newspaper published and circulated in said City, and hereby designated for that purpose by the Common Council.

That the Street Superintendent of said City shall, after the adoption of this Resolution of Intention, cause to be conspicuously posted along the line of said contemplated work or improvement, at not more than three hundred feet in distance apart, but not less than three in all, notices of the passage of this Resolution of Intention, and when the work to be done is only upon an entire crossing or intersection, or any part thereof, he shall cause such notices to be conspicuously posted in front of each quarter block or irregular block liable to be assessed, and when the work is chargeable upon a district, he shall cause such notices to be conspicuously posted upon all open Streets within such district at not more then three hundred feet in distance apart on each Street so posted; all in the time, form and manner required by law; and thereupon said Superintendent of Streets shall cause to be filed in the Office of the City Clerk of said City, an affidavit showing the posting of said notices of improvement.

The Common Council does not deem it advisable that the Clerk mail copies of the Notice of Improvement to owners or reputed owners, and he is not required to mail the same. All of the herein proposed work shall be done in pursuance of an Act of the Legis-

lature of the State of California, designated as the "Improvement Act of 1911," approved April 7, 1911, and amendments thereto. Passed and adopted by the said Common Council of the said City of San Diego.

California, this 7th day of November, 1927, by the following vote, to-wit: AYES-Councilmen Bruschi, Dowell, Maire, McMullen and Seifert NOES-None

ABSENT-None HARRY C. CLARK President of the Common Council of the City of San Diego, California. I HEREBY CERTIFY that the above and foregoing Resolution of Intention was passed by the Common Council of the said City of San Diego, at the time and by the vote above stated. ALLEN H. WRIGHT City Clerk of the City of San Diego, California, and Ex-Officio Clerk of the Common Council of the City of San Diego. By CLARK M. FOOTE, JR., Deputy.

#### RESOLUTION OF INTENTION NO. 43498

ESTRELLA AVENUE, POLK AVENUE AND PUBLIC RIGHTS-OF-WAY.

RESOLVED, that it is the intention of the Common Council of the City of San Diego, California, to order the following work to be done and improvement to be made in said City, to-wit:

That portions of ESTRELLA AVENUE, in said City, between the north line of University Avenue and the north line of Trojan Avenue, be graded, and that cement concrete curb inlets and appurtenances, and cement concrete culverts, connections, fittings and appurtenances be constructed therein;

That a cement concrete culvert, connections, fittings and appurtenances be constructed

in portions of POLK AVENUE, in said City, between the westerly line of Estrella Avenue and a line drawn parallel to and distant 25 feet westerly from the westerly line of Estrella Avenue; That a cement concrete culvert, connections, fittings and appurtenances be constructed in, over and across a PUBLIC RIGHT-OF-WAY, in said City, over portions of Lots 24, 25, 26, 27, 28, 29, 30 and 31, Block 31, Fairmount Addition to City Heights;

That a cement concrete culvert, connections, fittings and appurtenances be constructed in, over and across a PUBLIC RIFHT-OF-WAY over a portion of Lot 6, Block 23, Fairmount Addition to City Heights, in said City;

That a cement concrete culvert, connections, fittings and appurtenances be constructed in, over and across a PUBLIC RIGHT-OF-WAY, over a portion of Lot 15, Block 23, Fairmount Addition to City Heights, in said City;

That a cement concrete culvert, connections, fittings and appurtenances be constructed in, over and across a PUBLIC RIGHT-OF-WAY over portions of Lots 16 and 17, Block 35, Fairmount Addition to City Heights, in said City;

That a cement concrete culvert, connections, fittings and appurtenances be constructed in, over and across a PUBLIC RIGHT-OF-WAY over portions of Lots 34, 35 and 36, Block 34, Fairmount Addition to City Heights, in said City.

All of the said work hereinbefore generally described shall be constructed in the manner, at the locations, within the limits, of the materials, and of the dimensions as shown upon and in accordance with the plans, profiles, drawings, typical cross-sections and specifications therefor contained in Document No. 212189, on file in the Office of the City Clerk of said City, and copies of which are on file in the Office of the City Engineer of said City, and be this reference thereto all said plans, profiles, drawings, typical cross-sections and specifications are made a part hereof.

The said Common Council hereby determines and declares that serial bonds shall be issued to represent each assessment of twenty-five dollars or more remaining unpaid after the full expiration of thirty days from the date of the warrant, to represent the expenses of said work and improvement. Said serial bonds shall extend over a period of nine years from the

second day of January next succeeding the fifteenth day of the next November following their date, and an even annual proportion of the principal sum thereof shall be payable by coupon on the second day of January every year after the fifteenth day of the next November following their date until the whole is paid. Said bonds shall bear interest at the rate of seven per cent. per annum, interest payable semi-annually by coupon, on all sums unpaid until the whole of said principal and interest are paid. Said bonds shall be issued and the principal and interest thereof shall be paid under and in pursuance of the Improvement Act of 1911, and amendments thereto.

That the contemplated work and improvement hereinbefore mentioned is in the opinion of said Common Council of more than local and ordinary public benefit, and the expenses of such work and improvement are made chargeable upon the district hereinafter described, and said Common Council does hereby declare said district to be the district benefited by said work and improvement, and to be assessed to pay the costs and expenses thereof. Said dis-trict is described as follows, to-wit: All that real property in the said City of San Diego included within the exterior boundary lines of said district, as shown upon that certain plat No. 1078, indicating the exterior boundary lines of such district, which plat, approved by the Common Council, is on file in the Office of the City Engineer of said City; excepting therefrom all public streets, roads, alleys, avenues and highways. Reference is hereby made to said plat for a particular description of such district.

NOTICE IS HEREBY GIVEN, that on Monday, the 5th day of December, 1927, at 10:00 o'clock A.M., in the Council Chamber of the City Hall of said The City of San Diego, any and all persons having any objections to the proposed work or improvement may appear before said Common Council and show cause why said proposed improvement should hot be carried out in accordance with this Resolution.

That the Clerk of said City be, and he is hereby directed to cause this Resolution of Intention to be published twice in the Evening Tribune, a daily newspaper publiched and circulated in said City, and hereby designated for that purpose by the Common Council. That the Street Superintendent of said City shall, after the adoptionnof this

Resolution of Intention, cause to be conspicuously posted along the line of said contemplated work or improvement, at not more than three hundred feet in distance apart, but not less than three in all, notices of the passage of this Resolution of Intention, and when the work to be done is only upon an entire crossing or intersection, or any part thereof, he shall cause such notices to be conspicuously posted in front of each quarter block or irregular block liable to be assessed, and when the work is chargeable upon a district, he shall cause such notices to be conspicuously posted upon all open Streets within such district at not more than three hundred feet in distance apart on each Street so posted; all in the time, form and manner required by law; and thereupon said Superintendent of Streets shall cause to be filed in the Office of the City Clerk of said City, an affidavit showing the posting of said notices of improvement.

The Common Council does not deem it advisable that the Clerk mail copies of the Notice of Improvement to owners or reputed owners, and he is not required to mail the same.

All of the herein proposed work shall be done in pursuance of an Act of the Legislature of the State of California, designated as the "Improvement Act of 1911," approved April 7, 1911, and amendments thereto.

Passed and adopted by the said Common Council of the said Caty of San Diego, California, this 7th day of November, 1927, by the following vote, to-wit: AYES-Councilmen Bruschi, Dowell, Maire, McMullen and Seifert NOES-None ABSENT-None

HARRY C. CLARK President of the Common Council of the City of San Diego, California. I HEREBY CERTIFY that the above and foregoing Resolution of Intention was passed by the Common Council of the said City of San Diego, at the time and by the vote above stated. ALLEN H. WRIGHT

(SEAL)

City Clerk of the City of San Diego. California. and Ex-Officio Clerk of the Common Council of the City of San Diego. By CLARK M. FOOTE, JR.

Deputy.

# **RESOLUTION OF INTENTION NO. 43499** CARRIZO DRIVE.

BE IT RESOLVED by the Common Council of the City of San Diego. that the public interest and convenience of said City require the closing up of a portion of the Street hereinafter mentioned; and

BE IT FURTHER RESOLVED, that it is the intention of said Common Council to order the closing of that portion of CARRIZO DRIVE, in La Jolla Country Club Heights, in the City of San Diego, California, described as follows:

Beginning at a point where the easterly line of Carrizo Drive intersects the southerly boundary line of La Jolla Country Club Heights, according to Map thereof No. 1975, filed in the Office of the County Recorder of San Diego County, California; thence along said easterly line N. 41° 32' 30" E. 145.98 feet; thence along a tangent curve to the left having a radius of 181.97 feet and a central angle of 79° 51', an arc distance of 253.60 feet; thence leaving said easterly line on a line radial to said curve S. 51° 41' 30" West 40 feet to a point on the westerly line of said drive; said point being on the arc of a curve whose center bears South 51° 41' 30" West 141.97 feet; thence southerly along said westerly line an arc distance on said curve of 197.86 feet; thence tangent to said curve South 41° 32' 30" West 206.44 feet to intersection with the southerly boundary line of said La Jolla Country Club Heights; thence along said southerly boundary line N. 75° 03' E. 72.37 feet to the point of beginning.

That it is not deemed necessary that any land be taken therefor.

That the exterior boundaries of the district of lands in said City to be affected by said work and improvement, and to be assessed to pay the damages, costs and expenses thereof, are described as follows:

Beginning at the southeasterly comer of Lot 27, Block C, La Jolla Country Club Heights; thence northerly along the easterly lines of Lots 27, 24 and 23 of said Block C to the northeasterly corner of said Lot 23; thence southwesterly along the northwesterly line of said Lot 23 to the northwesterly corner thereof; thence southwesterly along a line radial to the curve of Carrizo Drive to a point distant 50 feet southwesterly from the southwesterly line of Carrizo Drive; thence southeasterly, southerly and southwesterly along a line parallel to and distant 50 feet from the westerly line of Carrizo Drive to the southerly line of La Jolla Country Club Heights; thence northeasterly along the southerly line of Country Club Heights to the southeast corner of Lot 27, Block C La Jolla Country Club Heights, the place of beginning; excepting therefrom all public Streets, Roads, Alleys, Avenues and Highways.

That THE EVENING TRIBUNE, a daily newspaper published and circulated, and of general circulation, in the said City of San Diego, be, and it is hereby designated as the newspaper in which the Street Superintendent of said City shall cause to be published, in the manner and form required by law, notice of the passage of this Resolution of Intention, and the said Street Superintendent is hereby directed to cause notices of the passage of this Resolution to betposted, in the manner and form required by law, and to cause a notice-similar in substance to be published in said newspaper for a period of ten days in the manner required by law.

Passed and adopted by the said Common Council of the said City of San Diego, California, this 7th day of November, 1927, by the following vote. to-wit: AYES-Councilmen Bruschi, Dowell, Maire, McMullen and Seifert NOES-None ABSENT-None

HARRY C. CLARK President of the Common Council of the City of San Diego, California. I HEREBY CERTIFY that the above and foregoing Resolution of Intention was passed by the Common Council of the said City of San Diego, at the time and by the vote above stated. ALLEN H. WRIGHT

(SEAL)

City Clerk of the City of San Diego, California, and Ex-Officio Clerk of the Common Council of the said City of San Diego. By CLARK M. FOOTE, JR., Deputy.

RESOLUTION NO. 43500 GRANTING JAMES P. GIBSON PERMISSION TO IMPROVE A PORTION OF SEVENTH STREET BY PRIVATE CONTRACT.

BE IT RESOLVED by the Common Council of the City of San Diego, as follows: That in accordance with the petition filed under Document No. 214220 in the Office of the City Clerk of said City on October 31, 1927, permission is hereby granted to James P. Gibson to pave and construct sewer and water mains in SEVENTH STREET, between University Avenue and a point 390 feet north of University Avenue, in the City of San Diego, California, by private contract; said work to be done in accordance with specifications to be furnished by the City Engineer of said City;

Provided, that as part of said work, said property owners shall construct and install sufficient and proper fences, guards and barriers to safeguard said Street, and shall also construct all necessary conduits, drains, pipes, catch-basing and gutters for the proper drainage of said Street, between said points.

In case any electric poles or apparatus, or any public service pipes or conduits are encountered in the course of such private improvement, the person making such improvement shall serve notice upon the person, company or corporation owning or controlling such public utilities, to lower, remove or protect the same before such private improvement shall be made. That all of said work shall be done under the direction and to the satisfaction of

the Superintendent of Streets of said City, and all surplus dirt shall be deposited at the places designated by said Superintendent of Streets.

That said work shall be commenced on or before the 15th day of November, 1927, and shall be fully completed on or before the 15th day of February, 1928.

Passed and adopted by the said Common Council of the said City of San Diego, California, this 7th day of November, 1927, by the following vote, to-wit: AYES-Councilmen Bruschi, Dowell, Maire, McMullen and Seifert

NOES-None ABSENT-None

HARRY C. CLARK

President of the Common Council of the City of San Diego, California. I HEREBY CERTIFY that the above and foregoing Resolution was passed by the Common Council of the said City of San Diego, at the time and by the vote above stated.

ALLEN H. WRIGHT

(SEAL)

City Clerk of the City of San Diego, California, and Ex-Officio Clerk of the Common Council of said City. f sala City. By CLARK M. FOOTE, JR., Deputy.

# RESOLUTION NO. 43501

BE IT RESOLVED by the Common Council of the City of San Diego, as follows: That the Diagram of the property affected or benefited by the work of improvement to be done on Orange Avenue, 52nd Street, 49th Street, et al, grading, in said City of San Diego, as described in Resolution of Intention No. 40454, and to be assessed to pay the expenses thereof, which said diagram has been made by the City Engineer of the City of San Diego, California, pursuant to directions from this Common Council, and which said diagram is dated November 4th, 1927, be, and the same is hereby approved.

And the Clerk of said City is directed at the same time of this approval, to certify the fact and date thereof, and to immediately deliver said diagram so certified to the Superintendent of Streets of said City.

# RESOLUTION NO. 43502

BE IT RESOLVED by the Common Council of the City of San Diego, as follows:

That the Diagram of the property affected or benefited by the work of improvement to be done on Ohio Street, paving, in said City of San Diego, as described in Resolution of Intention No. 42448, and to be assessed to pay the expenses thereof, which said diagram has been made by the City Engineer of the City of San Diego, California, pursuant to directions from this Common Council, and which said diagram is dated November 4th, 1927, bg, and the same is hereby approved.

And the Clerk of said City is directed at the same time of this approval, to certify the fact and date thereof, and to immediately deliver said diagram so certified to the Superintendent of Streets of said City.

## RESOLUTION NO. 43503

BE IT RESOLVED by the Common Council of the City of San Diego, as follows: That the Diagram of the property affected or benefited by the work of improvement to be done on Soledad Ave., Lookout Dr., Hillside Dri, Boulevard Pl., and Alley La Jolla Hills, paving, in said City of San Diego, as described in Resolution of Intention No. 41340, and to be assessed to pay the expenses thereof, which said diagram has been made by the City Engineer of the City of San Diego, California, pursuant to directions from this Common Council, and which said diagram is dated November 4th, 1927, be, and the same is hereby approved.

And the Clerk of said City is directed at the same time of this approval, to certify the fact and date thereof, and to immediately deliver said diagram so certified to the Superintendent of Streets of said City.

## RESOLUTION NO. 43504

BE IT RESOLVED by the Common Council of the City of San Diego, as follows: That the Diagram of the property affected or benefited by the work of improvement to be done on 60th Street, Esther Street, 59th Street, Alice Street, 58th Street, El Cerrito Drive, Madison Avenue, Ashby Street, El Cajon Avenue, Adams Avenue, and Public Rights of Way in said City of San Diego, as described in Resolution of Intention No. 40225, and to be assessed to pay the expenses thereof, which said diagram has been made by the City Engineer of The City of San Diego, California, pursuant to directions from this Common Council, and which said diagram is dated November 4th, 1927, be, and the same is hereby approved. And the Clerk of said City is directed at the same time of this approval, to certify

the fact and date thereof, and to immediately deliver said diagram so certified to the Superintendent of Streets of said City.

> RESOLUTION NO. 43505 DIRECTING NOTICE OF FILING OF ASSESSMENT AND OF THE TIME AND PLACE OF HEARING THEREOF.

RESOLVED, by the Common Council of the City of San Diego, California:

That the City Clerk of said City be, and he is hereby, authorized and directed to give notice of the filing by the Superintendent of Streets of said City of his assessment No. 1068, made to cover the costs and expenses of the work done upon Crystal Drive, Dixie Drive, Ocean Boulevard, Loring Street, Wilbur Avenue, Beryl Street, Law Street and Public Rights of Way in said City, under Resolution of Intention No. 40537, adopted February 7,1927 by said Council and also of the time and the place, to be therein fixed by said Clerk, when all persons interested in said work or assessment will be heard by said Common Council, by posting, mailing and publishing such notice in the manner and form required by law, requiring all persons interested therein and feeling aggrieved thereby, to file in writing their appeals therefrom, prior to the day fixed for said hearing. Such notice shall be published twice in the EVENING TRIBUNE, a newspaper published and circulated daily in said City (except Sunday) and hereby designated for that purpose. The first publication of such notice shall be not less than fifteen (15) days before the time fixed for such hearing.

RESOLUTION NO. 43506

DIRECTING NOTICE OF FILING OF ASSESSMENT AND OF THE

TIME AND PLACE OF HEARING THEREOF.

RESOLVED, by the Common Council of the City of San Diego, California: That the City Clerk of said City be, and he is hereby, authorized and directed to give notice of the filing by the Superintendent of Streets of said City of his assessment No. 1067, made to cover the costs and expenses of the work done upon Ocean Front Walk and Public Rights of Way in said City; under Resolution of Intention No. 39795, adopted November 29,1926, by said Council and also of the time and the place, to be therein fixed by said Clerk, when all persons interested in said work or assessment will be heard by said Common Council, by posting, mailing and publishing such notice in manner and form required by law, requiring all persons interested therein and feeling aggrieved thereby, to file in writing their appeals therefrom, prior to the day fixed for said hearing. Such notice shall be published twice in the EVENING TRIBUNE, a newspaper published and circulated daily in said City (except Sunday) and here by designated for that purpose. The first publication of such notice shall be not less than fifteen (15) days before the time fixed for such hearing.

# RESOLUTION NO. 43507

BE IT RESOLVED by the Common Council of the City of San Diego, as follows:

That the City Engineer is hereby directed to furnish this Common Council with plans, drawings, typical cross-sections and specifications for the paving of COAST BOULEVARD, between Jenner Street and the northeasterly line of Lot 12, Block 57, La Jolla Park; of COAST BOULE-VARD SOUTH, between Jenner Street and Coast Boulevard; and OCEAN STREET, between Coast Boulevard and Coast Boulevard South, in said City.

That said City Engineer is further directed to prepare a plat showing the exterior boundaries of the district of lands in said City to be affected and benefited by, and to be assessed to pay the costs and expenses of said improvement.

#### RESOLUTION NO. 43508

BE IT RESOLVED by the Common Council of the City of San Diego, as follows: That the City Engineer is hereby directed to furnish this Common Council with elevations for the establishment of the grade of FLORIDA COURT, between Florida Street and Georgia Street, in the City of San Diego, California.

## RESOLUTION NO. 43509

BE IT RESOLVED by the Common Council of the City of San Diego, as follows:

That the City Engineer is hereby directed to furnish this Common Council with plans. drawings, typical cross-sections and specifications for the paving, sidewalking and curbing of QUINCE STREET, east of 30th Street, in said City.

That said City Engineer is further directed to prepare a plat showing the exterior boundaries of the district of lands in said City to be affected and benefited by, and to be assessed to pay the costs and expenses of said improvement.

## RESOLUTION NO. 43510

BE IT RESOLVED by the Common Council of the City of San Diego, as follows:

That the City Engineer is hereby directed to furnish the Common Council with a diagram of the property affected and benefited by the work and improvement on Alley Block 58. Amended Map of City Heights, paving, as particularly described in Resolution of Intention No. 42523 and to be assessed to pay the expenses thereof.

## RESOLUTION NO. 43511

BE IT RESOLVED by the Common Council of the City of San Diego, as follows: That the City Engineer is hereby directed to furnish the Common Council with a dia-

gram of the property affected and benefited by the work and improvement on Paving Georgia Court and Florida Street, as particularly described in Resolution of Intention No. 42526 and to be assessed to pay the expenses thereof.

# RESOLUTION NO. 43512

BE IT RESOLVED by the Common Council of the City of San Diego, as follows: That the City Engineer is hereby directed to furnish the Common Council with a diagram of the property affected and benefited by the work and improvement on Goldfinch, Thorn, Upas, Falcon, Redwood, Spruce Streets, and Fairfield Drive, paving, as particularly described in Resolution of Intention No. 42445 and to be assessed to pay the expenses thereof.

1 .

# RESOLUTION NO. 43513

BE IT RESOLVED by the Common Council of the City of San Diego, as follows: That the City Engineer is hereby directed to furnish the Common Council with a diagram of the property affected and benefited by the work and improvement on Narragansett Avenue, paving, as particularly described in Resolution of Intention No. 42525 and to be assessed to pay the expense thereof.

# RESOLUTION NO. 43514

BE IT RESOLVED by the Common Council of the City of San Diego, as follows: That the City Engineer is hereby directed to furnish the Common Council with a diagram of the property affected and benefited by the work and improvement on Trumbull, Hill, Leroy and Evergreen Streets, paving, as particularly described in Resolution of Intention No. 42446 and to be assessed to pay the expenses thereof.

R E S O L U T I O N NO. 43515 BE IT RESOLVED by the Common Council of the City of San Diego, as follows: That Resolution No. 43103, adopted by the Common Council of the City of San Diego on October 3rd, 1927, and Resolution of Intention No. 43122, adopted by said Common Council on October 3rd, 1927, for the improvement of Kearney Avenue, Sigsbee Street, N Street, 18th Street and 19th Street, each within the limits and as particularly described in said Resolution No. 43122, be, and the same are hereby repealed.

# RESOLUTIO'N NO. 43516

BE IT RESOLVED by the Common Council of the City of San Diego, as follows: That a majority of the members of the Common Council be, and they are hereby authorized and directed to enter into contract with Edgar F. Hastings for the construction of two fire stations, to be located on Lot 31, Block 61, Normal Heights and on the west 50 feet of Lots 1 and 2, Block D, Southlook Addition, in accordance with the plans and specifications referred to in said contract, and for the contract price therein set forth.

# RESOLUTION NO. 43517

BE IT RESOLVED by the Common Council of the City of San Diego, as follows: That a loading and unloading zone of 18 feet be and it is hereby extablished on the east side of Columbia Street, north of Broadway, to comprise nine feet north and nine feet south of the center of the present gasoline service pump in front of 1011 Columbia Street. The manager of Operation is hereby instructed to have the curb painted to carry this zoning into effect.

# RESOLUTION NO. 43518

BE IT RESOLVED by the Common Gouncil of the City of San Diego, as follows: That the Manager of Operation be and he is hereby instructed to have a blinker light installed in connection with the traffic sign post at or near the intersection of 12th Street and Russ Boulevard.

## RESOLUTION NO. 43519

BE IT RESOLVED by the Common Council of the City of San Diego, as follows: That Resolution No. 42576, adopted August 8th, 1927, granting property owners until October 15th, 1927, within which to sidewalk in front of Lot J, Block 333, Horton's Addition, and directing the City Engineer to give notice to property owners, be, and the same is hereby repealed.(Drawn at request of Louis C. Maire)

# RESOLUTION NO. 43520

BE IT RESOLVED by the Common Council of the City of San Diego, as follows: That the San Diego Consolidated Gas and Electric Company be, and it is hereby authorized and directed to install 600 c.p. Street lamps at the following locations: Mansfield & Mt. View Dr. Trias & Whitman Sts. Bancroft & Ivy Sts. 38th & Thorn Sts.

College & High Sts.

# RESOLUTION NO. 43521

BE IT RESOLVED by the Common Council of the City of San Diego, as follows: That the members of the City Traffic Commission and the City Attorney be, and they are hereby authorized to attend the second annual convention or conference of the California Municipal Traffic League, to be held in Los Angeles on November 18, 19 and 20, at which will be considered the uniform traffic ordinance, recently approved by the League of California Municipalities, and now being adopted by various Cities of the State, and such delegates are hereby authorized to incur the necessary expenses incident to such attendance.

# RESOLUTION NO. 43522

BE IT RESOLVED by the Common Council of the City of San Diego, as follows: That the offer of the Westinghouse Electric & Manufacturing Company, filed in the Office of the City Clerk, November 3, 1927, under Document No. 214315, agreeing to furnish Style #352689 safety coils to any and all contractor's desiring to bid on the installation of an ornamental lighting system in THIRD STREET, from A Street to F Street, in said City, at the price named in said offer and license agreement, be, and the said offer is hereby accepted.

BE IT RESOLVED by the Common Council of the City of San Diego, Aslfollows: That the deed of A. Will Angier and M'liss B. Angier, executed in favor of the City of San Diego, bearing date october 26, 1927, conveying to said City an easement and right of way for sewer purposes through, along and across a portion of the east 40 feet of Falcon Street closed to public use by action of the Common Council of said City, contiguous and adjoining Lot C, Block 375, Horton's Addition, according to Map thereof on file in the Office of the County Recorder of San Diego County, California, be, and the said deed is hereby accepted on the conditions therein expressed;

And the City Clerk of said City is hereby authorized and directed to file and said deed of record in the Office of the County Recorder of San Diego County, California, together with a certified copy of this Resolution.

# RESOLUTION NO. 43524

BE IT RESOLVED by the Common Council of the City of San Diego, as follows: That the deed of N. J. Baxman and Tillie S. Baxman, and Frank F. Faust and Ruth K. Faust, executed in favor of the City of San Diego, bearing date October 4, 1927, conveying to said City an easement and right of way for drain pipe purposes through, along and across a portion of Lot 6, Block 23, Fairmount Addition to City Heights, according to Map thereof No. 1035, filed in the Office of the County Recorder of San Diego County, California, be, and the said deed is hereby accepted on the conditions therein expressed;

And the City Clerk of said City is hereby authorized and directed to file the said deed of record in the Office of the County Recorder of San Diego County, California, together with a certifiedcopy of this Resolution.

### RESOLUTION NO. 43525

BE IT RESOLVED by the Common Council of the City of San Diego, as follows: That the subordination Agreement between Citizens Trust and Savings Bank and the City of San Diego, bearing date October 24, 1927, wherein said Citizens Trust and Savings Bank subordinates all its right, title and interest under a deed of trust to the right of way and easement heretofore conveyed to The City of San Diego for drain pipe purposes through, along and across a portion of Lots 25 and 26, Block 196, University Heights, according to Amended Map thereof made by G. A. d'Hemecourt, filed in the Office of the County Recorder

of San Diego County, California, be, and the said subordination agreement is hereby accepted on the conditions therein expressed;

And the City Clerk of said City is hereby authorized and directed to file the said subordination agreement of record in the Office of the County Recorder of San Diego County, California, together with a certified copy of this Resolution.

## RESOLUTION NO. 43526

BE IT RESOLVED by the Common Council of the City of San Diego, as follows: That the quitclaim deed of Myrtle Gottstein, executed in favor of the City of San Diego, bearing date October 15, 1927, releasing and quitclaiming to said City an easement and right of way for drain pipe purposes through, along and across a portion of Lots 25 and 26, Block 196, University Heights, according to Amended Map thereof made by G.A.d'Hemecourt, filed in the Office of the County Recorder of San Diego County, California, be, and the said quitclaim deed is hereby accepted on the conditions therein expressed;

And the City Clerk of said City is hereby authorized and directed to file the said quitclaim deed of record in the Office of the County Recorder of San Diego County, California, together with a certified copy of this Resolution.

# RESOLUTION NO. 43527

BE IT RESOLVED by the Common Council of the City of San Diego, as follows:

That the quitclaim deed of the Hibernia Savings and Loan Society, executed in favor of the City of San Diego, bearing date October 26, 1927, releasing and quitclaiming to said City an easement and right of way for drain pipe purposes through, along and across a portion of Lot 15, Block 23, Fairmount Addition to City Heights, according to Map thereof No. 1035, filed in the Office of the County Recorder of San Diego County, California, be, and the said quitclaim deed is hereby accepted on the conditions therein expressed;

And the City Clerk of said City is hereby authorized and directed to file the said quitclaim deed of record in the Office of the County Recorder of San Diego County, California, together with a certified copy of this Resolution.

RESOLUTION NO. 43528

BE IT RESOLVED by the Common Council of the City of San Diego, as follows: That the deed of George C. Hull and Minnie M. Hull, executed in favor of the City of San Diego, bearing date September 7, 1927, conveying to said City an easement and right of way for mewer purposes through, along and across the north 5 feet of Lot 28, Block 5, Sun Harbor Tract No. 1, and the south 5 feet of Lot 29, Block 5, said Sun Harbor Tract No. 1, according to Map thereof No. 1619, filed in the Office of the County Recorder of San Diego County, California, be, and the said deed is hereby accepted on the conditions therein expressed; And the City Clerk of said City is hereby authorized and directed to file the said deed of record in the Office of the County Recorder of San Diego County, California, together with a certified copy of this Resolution.

## RESOLUTION NO. 43529

BE IT RESOLVED by the Common Council of the City of San Diego, as follows:

That the deed of Sylvester Kipp and Belinda A. Kipp, executed in favor of the City of San Diego, bearing date October 10: 1927, conveying to said City an easement and right of way for drain pipe purposes through, along and across a portion of Lots 26, 27 and 28, Block 31, Fairmount Addition to City Heights, according to Map thereof No. 1035, filed in the Office of the County Recorder of San Diego County, California, be, and the said deed is hereby accepted on the conditions therein expressed;

And the City Clerk of said City is hereby authorized and directed to file the said deed of record in the Office of the County Recorder of San Diego County, California, together with a certified copy of this Resolution.

BE IT RESOLVED by the Common Council of the City of San Diego, as follows: That the deed of Los Angeles Bond and Securities Company, a corporation, executed in favor of the City of San Diego, bearing date October 18, 1927, releasing and quitclaiming to said City an easement and right of way for drain pipe purposes through, along and across a portion of Lots 24, 25, 26, 27 and 28, Block 31, Fairmount Addition to City Heights, according to Map thereof No. 1035, filed in the Office of the County Recorder of San Diego County, California, be, and the said deed is hereby accepted on the conditions therein expressed;

And the City Clerk of said City is hereby authorized and directed to file the said deed of record in the Office of the County Recorder of San Diego County, California, together with a certified copy of this Resolution.

## RESOLUTION NO. 43531

H

BE IT RESOLVED by the Common Council of the City of San Diego, as follows: That the deed of the Mercy Hospital of the Sisters of Mercy of the City of San Diego, California, a corporation, executed in favor of the City of San Diego, bearing date October 7, 1927, conveying to said City an easement and right of way for drain pipe purposes through, along and across a portion of Lot 15, Block 23, Fairmount Addition to City Heights, according to Map thereof No. 1035, filed in the Office of the County Recorder of San Diego County, California, be, and the said deed is hereby accepted on the conditions therein expressed;

And the City Clerk of said City is hereby authorized and directed to file the said deed of record in the Office of the County Recorder of San Diego County, California, together with a certified copy of this Resolution.

# RESOLUTION NO. 43532

BE IT RESOLVED by the Common Council of the City of San Diego, as follows: That the deed of Beulah Proffer, executed in favor of the City of San Diego, bearing date October 14, 1927, conveying to said City an easement and right of way for drain piep purposes through, along and across a portion of Lots 24 and 25, Block 31, Fairmount Addition to City Heights, according to Map thereof Nol 1035, filed in the Office of the County Recorder of San Diego County, California, be, and the said deed is hereby accepted on the conditions therein expressed;

And the City Clerk of said City is hereby authorized and directed to file the said deed of record in the Office of the County Recorder of San Diego County, California, together with a certified copy of this Resolution.

RESOLUTION NO. 43533 BE IT RESOLVED by the Common Council of the City of San Diego, as follows: That the deed of Lynn A. Schafer, executed in favor of the City of San Diego, bearing date September 27, 1927, conveying to said City an easement and right of way for drain pipe purposes through, along and across a portion of Lots 16 and 17, Block 35, Fairmount Addition to City Heights, according to Map thereof No. 1035, filed in the Office of the County Recorder of San Diego County, California, be, and the said deed is hereby accepted on the conditions therein expressed;

And the City Clerk of said City is hereby authorized and directed to file the said deed of record in the Office of the County Recorder of San Diego County, California, together with a certified copy of this Resolution.

# RESOLUTION NO. 43534

BE IT RESOLVED by the Common Council of the City of San Diego, as follows: That the deed of the Western States Finance Corporation, executed in favor of the City of San Diego, bearing date October 10, 1927, conveying to said City an easement and right of way for drain pipe purposes through, along and across a portion of Lots 25 and 26, Block 196, University Heights, according to Amended Map thereof made by G. A. d'Hemecourt, filed in the Office of the County Recorder of San Diego County, California, be, and the said deedd is hereby accepted on the conditions therein expressed;

And the City Clerk of said City is hereby authorized and directed to file the said deed of record in the Office of the County Recorder of San Diego County, California, together with a certified copy of this Resolution.

# RESOLUTION NO. 43535

BE IT RESOLVED by the Common Council of the City of San Diego, as follows:

That the deed of Emmett Yates and Rosario Yates, and Minnie Baldwin and Anna Zanzig, executed in favor of the City of San Diego, bearing date October 7, 1927, conveying to said City an easement and right of way for drain pipe purposes through, along and across a portion of Lots 19 and 20, Block 196, University Heights, according to Amended Map thereof made by G. A. d'Hemecourt, filed in the Office of the County Recorder of San Diego County, California, be, and the said deed is hereby accepted on the conditions therein expressed;

And the City Clerk of said City is hereby authorized and directed to file the said deed of record in the Office of the County Recorder of San Diego County, California, together with a certified copy of this Resolution.

# RESOLUTION NO. 43536

BE IT RESOLVED by the Common Council of the City of San Diego, as follows: Pursuant to the provisions of paragraphs 14 and 15 of the specifications incorporated in and made a part of that certain contract between the City of San Diego and Edwards, Wildey & Dixon Company, executed on the 7th day of February, 1927, and contained in Document No. 200853, on file in the Office of the City Clerk of said City, said Edwards, Wildey & Dixon Company, be, and it is hereby authorized and directed to furnish the necessary labor and material for the following extra work, to-wit:

5 "

The moving of the concrete laboratory to the Upper Dam Site; estimated cost \$250.00; The installation of sand point sump, etc., for water supply; estimated cost \$ 80.00. BE IT FURTHER RESOLVED, that the Assistant Manager of Operation in charge of Water Development of the City of San Diego, be, and he is hereby authorized to issue the necessary extra work orders providing for said extra work and the furnishing of said materials. as is authorized by the terms and provisions of said paragraphs 14 and 15 of the specifications attached to and incorporated in said contract hereinabove described.

BE IT RESOLVED by the Common Council of the City of San Diego, as follows: That permission be, and it is hereby granted to J. H. Lemmon, c/o Merchants' Hotel, City, to move his peanut and popcorn stand from its present location to 43rd Street, at the southwest corner of University Avenue.

RESOLVED by the Common Council of the City of San Diego, as follows: That the City Auditor be, and he is hereby authorized and directed to issue to L. D. Gaskins, 2808 Kettner Boulevard, a free license to peddle razor strop dressing on the Streets. subject to regulation by the Police Department.

#### RESOLUTION NO. 43539

BE IT RESOLVED by the Common Council of the City of San Diego, as follows: That this Common Council hereby goes on record as being strictly opposed to the use of finger prints, or similar system by the Civil Service Commission.

# RESOLUTION NO. 43540

BE IT RESOLVED by the Common Council of the City of San Diego, as follows: That the City Engineer be, and he is hereby authorized and directed to advance the work of preparing plans for the improvement of Genter Street, between La Jolla Boulevard and Girard Avenue, from its present position to the list of jobs on which plans are to be immediately prepared.

# RESOLUTION NO. 43541

BE IT RESOLVED by the Common Council of the City of San Diego, as follows: That the City Auditor be, and he is hereby authorized and directed to issue to William R. Hamer, c/o Hotel Welcome, 5th & G Streets, a free license to sell knife sharpeners on the Street, subject to location instructions from the Police Department.

# RESOLUTION NO. 43542

BE IT RESOLVED by the Common Council of the City of San Diego, as follows: That the City Auditor be, and he is hereby authorized and directed to issue to J. M. Porter, 930 - 8th Street, a regular dance hall license to operate on every Saturday night during the last quarter of 1927 at 9th and G Streets.

# RESOLUTION NO. 43543

BE IT RESOLVED by the Common Council of the City of San Diego, as follows: That the City Auditor be, and he is hereby authorized and directed to issue to A. M. Wendel. P. O. Box 221, Lemon Grove, California, a free license to sell eggs, rabbits, flowers and furs grown by himself.

#### RESOLUTION NO. 43544

BE IT RESOLVED by the Common Council of the City of San Diego, as follows: That the City Auditor be, and he is hereby authorized and directed to issue to Chapter A. R. P. E. O., c/o Mrs. A. M. Lesem, 4016 Randolph Street, a free license to con-duct a rummage sale at Cherokee and University Avenues on November 9th, 10th, 11th, and 12th, 1927, for charity benefit.

#### R E S O L U T I O N NO. 43545

BE IT RESOLVED by the Common Council of the City of San Diego, as follows: That the City Auditor be, and he is hereby authorized and directed to issue to Viola Woodcock. Route 1, Box 77, Carlsbad, California, a free license to sell jams and jellies made by herself.

### RESOLUTION NO. 43546.

BE IT RESOLVED by the Common Council of the City of San Diego, as follows: That the City Auditor be, and he is hereby authorized and directed to issue to A. Kneass, c/o Magestic Hotel, 5th & F Streets, City, a free license to sell lead pencils

on the Street, subject to location instructions from the Police Department.

#### RESOLUTION NO. 43547

BE IT RESOLVED by the Common Council of the City of San Diego, as follows: That permission be, and it is hereby granted to the Community Chest Campaign c/o Mel Baker, 850 Third Street, to erect a Board about November 12th at the Plaza showing the progress of the drive. This permission is granted with the understanding that this Board will be erected outside of the fence, and will be vertical.

#### RESOLUTION NO. 43548

BE IT RESOLVED by the Common Council of the City of San Diego, as follows: That permission be, and it is hereby granted to Maud P. Carter, to install fourinch soil pipe connection from house located at 3619 Alexia Place to cesspool on the same fifty-foot lot, but at the rearrof 3621 Alexia Place under separate ownership,

## RESOLUTION NO. 43549

BE IT RESOLVED by the Common Council of the City of San Diego, as follows:

That the provisions of Sections 22 and 23 of Ordinance No. 8924 of the Ordinances of the City of San Diego, California, approved January 23, 1923, as amended by Ordinance No.9383, approved February 25, 1924, insofar as the terms and provisions of said Ordinance relate to Lots 11 and 12, Sheldon's Subdivision of Horton's Addition, owned by J.K.Stickney, 1112 First National Bank Building, be, and the **same** are hereby suspended. This permission is granted with the understanding that the buildings to be erected on the above premises will be at least five (5) feet from the front property line.

BE IT RESOLVED by the Common Council of the City of San Diego, as follows: That the provisions of Sections 22 and 23 of Ordinance No. 8924 of the Ordinances of the City of San Diego, California, approved January 23, 1923, as amended by Ordinance No. 9383, approved February 25, 1924, insofar as the terms and provisions of said Ordinance relate to the east 62<sup>1</sup>/<sub>3</sub> feet of Lots 25 and 26, Block 25, Park Villas, owned by H. M. Finch, be and the same are hereby suspended. Permission is specifically given to construct an oil station on the property mentioned, provided that the buildings to be erected will be at least nine feet from the property line on Myrtle Street and eleven feet from the property line of Grimm Street.

# RESOLUTION NO. 43551 ADOPTING MAP OF AQUAMAR VISTA, AND ACCEPTING THE PUBLIC STREETS AND EASEMENT THEREIN.

BE IT RESOLVED by the Common Council of the City of San Diego, as follows: Said Common Council hereby finds that that certain Map, entitled: "AQUAMAR VISTA, being a subdivision of Acre Lot Seven (7) Pueblo Lot Number 1784, Pacific Beach, according to Map No. 791, filed in the Office of the County Recorder of San Diego County, State of Californiak and those portions of the vacated Streets adjoining the above described property, all being in the City of San Diego, County of San Diego, State of California, more particularly described and bounded as follows:

Beginning at the intersection of the south line of Sapphire Street with the east line of Fanuel Street; thence north 14° 36' West along the easterly line of Fanuel Street and its northerly and southerly production, 716.07 feet to its intersection with the center line of Agate Avenue as it formerly existed; thence North 75° 25' East along the said center line of Agate Avenue as formerly existed, 532.48 feet to its intersection with the center line of Gresham Street as it formerly existed; thence South 14° 48' 27" East along the said center line of Gresham Street as it formerly existed, 731.23 feet to its intersection with the easterly prolongation of the northerly line of Hollywood Park, according to Map No. 1263 thereof, on file in the Office of said County Recorder; thence South 75° 26' West along the said easterly prolongation and northerly line of Hollywood Park, 114.29 feet; thence North 14° 45' West 15.0 feet; thence South #5° 26' West, 420.80 feet to the point or place of beginning," as surveyed by R. A. Floyd, Civil Engineer, is made in the manner and form prescribed by law, and conforms to the surrounding surveys; and that said Map and the subdivision of land shown thereon is hereby allowed; and said Common Council hereby accepts on behalf of the public the following Streets shown on said Map, to-wit: Aquamar Lane, Sapphire Street and Foothill Boulevard, and easement shown thereon for public utilities purposes. And said Streets and easement are hereby declared to be public Streets and easement, and dedicated to the public use.

The Clerk of said City is hereby authorized and directed to endorse upon said Map, as and for the act of this Common Council, that said Streets and easement are accepted on behalf of the public as hereinbefore stated.

Passed and adopted by the said Common Council of the said City of San Diego, California, this 7th day of November, 1927, by the following vote, to-wit: AYES-Councilmen Bruschi, Dowell, Maire, McMullen and Seifert NOES-None ABSENT-None

HARRY C. CLARK President of the Common Council of the City of San Diego, California. I HEREBY CERTIFY that the above and foregoing Resolution was passed by the Common Council of the said City of San Diego, at the time and by the vote, above stated. ALLEN H. WRIGHT

(SEAL)

50

City Clerk of the City of San Diego, California, and Ex-Officio Clerk of the Common Council of the City of San Diego. By CLARK M. FOOTE, JR.,

Deputy.

9

# R E S O L U T I O N NO. 43552 ADOPTING MAP OF ARBOLES, AND ACCEPTING THE PUBLIC STREETS THEREIN.

BE IT RESOLVED by the Common Council of the City of San Diego, as follows: Said Common Council hereby finds that that certain Map, entitled: "ARBOLES: All that portion of Lot 9, of Lemon Villa, in the City of San Diego, County of San Diego, State of California, according to the Map thereof No. 734, filed in the Office of the Recorder of said San Diego County, December 2, 1892, described as follows:

Commencing at a point on the East line of said Lot 9, which is 538 feet North from the Southeast corner thereof; thence N. 89° 19' W. parallel with the South line of said Lot, 307 feet; thence N. 0° 41' E., parallel with the East line of said Lot 69.66 feet; thence S. 89° 19' E. 105 feet; thence N. 0° 41' E., 391.02 feet to the Southerly line of El Cajon Avenue; thence N. 80° 39' E. along said southerly line of El Cajon Avenue, 205.14 feet to a point on the East line of said Lot, being also the West line of 56th Street; thence S. 0° 41' W. along said East line of said Lot and said West line of 56th Street, 496.42 feet to the point of commencement", as surveyed by D. A. Loebenstein, C.E., is made in the manner and form prescribed by law, and conforms to the surrounding surveys; and that said Map and the subdivision of land shown thereon is hereby allowed; and said Common Council hereby accepts on behalf of the public the following Streets shown on said Map, to-wit: Adelaide Avenue and portion of El Cajon Avenue, and the unnamed alley shown thereon, for public utilities purposes. And said Streets and alley are hereby declared to be public Streets and Alley, and dedicated to the public use.

The Clerk of said City is hereby authorized and directed to endorse upon said Map, as and for the act of this Common Council, that said Streets and Alley are accepted on behalf of the public as hereinbefore stated.

Passed and adopted by the said Common Council of the said City of San Diego, California, this 7th day of November, 1927, by the following vote, to-wit: AYES-Councilmen Bruschi, Dowell, Maire, McMullen and Seifert NOES-None ABSENT-None

HARRY C. CLARK

President of the Common Council of the City of San Diego, California. I HEREBY CERTIFY that the above and foregoing Resolution was passed by the Common Council of the said City of San Diego, at the time and by the vote, above stated. ALLEN H. WRIGHT City Clerk of the City of San Diego, California, and Ex-Officio Clerk of the Common Council of the City of San Diego. By CLARK M. FOOTE, JR., Deputy.

BE IT RESOLVED by the Common Council of the City of San Diego, as follows: That permission be, and it is hereby granted to Paul J. Hayes, Chief of Detectives in the Police Department, to attend the convention of the Peace Officers Association of the State of California, which convenes in Sacramento, November 14th, 15th and 16th, 1927.

#### RESOLUTION NO. 43554

BE IT RESOLVED by the Common Council of the City of San Diego, as follows: That Ordinance No. 9625 of the Ordinances of the City of San Diego, entitled, "An Ordinance incorporating certain territory in La Jolla, in the City of San Diego, California, into A, B, C and D Zones, as defined by Ordinance No. 8924 of the Ordinances of said City," approved September 3rd, 1924, insofar as the terms and provisionsof said Ordinance relate to Lots 17, 18, 19 and 20, Block 7, La Jolla Strand, owned by F. A. Jackson, et al., be, and the same is hereby suspended.

I HEREBY CERTIFY that the above and foregoing is a full, true and correct copy of Resolutions Nos. 43467, 43468, 43469, 43470, 43471, 43472, 43473, 43474, 43475, 43476, 43477, 43478, 43479, 43480, 43481, 43482, 43483, 43484, 43485, 43486, 43487, 43488, 43489, 43490, 43491, 43492, 43493, 43494, 43495, 43496, 43497, 43498, 43499, 43500, 43501, 43502, 43503, 43504, 43505, 43506, 43507, 43508, 43609, 43510, 43511, 43512, 43513, 43514, 43515, 43516, 43517, 43518, 43519, 43520, 43521, 43522, 43523, 43524, 43525, 43526, 43527, 43528, 43529, 43530, 43531, 43532, 43533, 43534, 43535, 43536, 43537, 43538, 43539, 43540, 43541, 43542, 43543, 43544, 43545, 43546, 43547, 43548, 43549, 43550, 43551, 43552, 43553, 43554, of the Resolutions of the City of San Diego, California, as adopted by the Common Council of the said City on the 7th day of November. 1927.

ALLEN H. WRIGHT City Clerk of the City of San Diego, California. By Luguet m. adstrom Deputy. By Mrs. H.

 $RES(\emptyset LUTION NO. 43555$ 

BE IT RESOLVED, by the Common Council of the City of San Diego, as follows: That the proposed assessment of the total amount of the costs and expenses of the work or improvement of furnishing electric current for the lighting of STATE STREET, between the northerly curb line of B Street and the southeasterly curb line of Elm Street, in the City of San Diego, California, together with the maintenance of the posts, wires, conduits and lamps on said State Street, between the points above mentioned, made and filed with the Clerk of said Common Council by the City Engineer of said City of San Diego, and which said proposed assessment is contained in the document entitled: "Engineer's Report for State Street Lighting District No. 1", filed October 14, 1927, in the Office of said City Clerk, be, and the same is hereby confirmed.

AND BE IT FURTHER RESOLVED, that the report of said City Engineer, heretofore made and filed with the Clerk of said Common Council, being contained in said Document hereinabove referred to, be, and the same hereby is adopted as a whole.

#### RESOLUTION NO. 43556

BE IT RESOLVED, by the Common Council of the City of San Diego, as follows: That the proposed assessment of the total amount of the costs and expenses of the work or improvement of furnishing electric current for the lighting of SIXTH STREET, between the southerly line of Upas Street produced easterly and the southerly line of Lot J, Block 260, Horton's Addition, produced easterly; of SPRUCE STREET, between the easterly line of Fifth Street and the westerly line of Sixth Street; and of FIFTH STREET, between the southerly durb line of Spruce Street and a point 100 feet southerly from the southerly line of Spruce Street, in the City of San Diego, California, together with the maintenance of the posts, wires, conduits and lamps on said Sixth Street, Spruce Street and Fifth Street, between the points above mentioned, made and filed with the Clerk of said Common Council by the City Engineer of said City of San Diego, and which said proposed assessment is contained in the document entitled: "Engineer's Report for Sixth Street Lighting District No. A", filed October 14, 1927, in the Office of said City Clerk, be, and the same is hereby confirmed. AND BE IT FURTHER RESOLVED, that the report of said City Engineer, heretofore made

AND BE IT FURTHER RESOLVED, that the report of said City Engineer, heretofore made and filed with the Clerk of said Common Council, being contained in said document hereinabove referred to, be, and the same hereby is adopted as a whole.

RESOLUTION NO. 43557

BE IT RESOLVED by the Common Council of the City of San Diego, as follows: That the proposed assessment of the total amount of the costs and expenses of the work or improvement of furnishing electric current for the lighting of TWELFTH STREET, between the southerly line of Market Street and the northerly line of Imperial Avenue; of NATIONAL AVENUE, between the easterly line of Twelfth Street and the northwesterly curb line of Sixteenth Street; and of IMPERIAL AVENUE, between the northeasterly line of National Avenue and the westerly curb line of Thirteenth Street, in the City of. San Diego, California, together with the maintenance of the posts, wires, conduits and hamps on said Twelfth Street, National Avenue and Imperial Avenue, between the points above mentioned, made and filed with the Clerk of said Common Council by the City Engineer of said City of San Diego, and which said proposed assessment is contained in the document entitled: "Engineer's Report for San Diego Lighting District No. 3", filed October 14, 1927, in the Office of said City Clerk, be, and the same is nereby confirmed.

AND BE IT FURTHER RESOLVED, that the report of said City Engineer, heretofore made and filed with the clerk of said Common Council, being contained in said Document hereinabove referred to, be, and the same hereby is adopted as a whole.

RESOLUTION NO. 43558

CONFIRMING THE SUPERINTENDENT OF STREETS' ASSESSMENT NO. 1060, FOR WORK UPON DWIGHT STREET, IN THE CITY OF SAN DIEGO, CALIFORNIA, UNDER RESOLUTION OF INTENTION NO. 41271.

Notice of the time and place fixed for the hearing of appeals in the matter of Assessment No. 1060, made by the Superintendent of Streets of said City to cover the cost and expenses of the work done upon Dwight Street in said City, under Resolution of Intention No. 41271, adopted by the Common Council on the 11th day of April, 1927, having been duly given and made in the manner required by law, and the legal time for filing such appeals and the time fixed for hearing thereon having passed and elapsed, and no appeals in the matter of said assessment having been filed, and the Common Council being satisfied with the correctness of said assessment; NOW, THEREFORE,

BE IT RESOLVED, by the Common Council of the City of San Diego, that the said Assessment No. 1060, of the said Superintendent of Streets made to cover the cost and expenses of the work done upon Dwight Street within the limits as described in said Resolution of Intention No. 41271, be, and the same is hereby approved and confirmed, and the Superintendent of Streets is hereby authorized to attach his warrant thereto and record the same in the manner and form required by law. Said warrant shall bear date of this order.

> R E S O L U T I O N NO. 43559 CONFIRMING THE SUPERINTENDENT OF STREETS' ASSESSMENT NO. 1063, FOR WORK UPON ALLEY IN BLOCK 213, UNIVERSITY HEIGHTS IN THE CITY OF SAN DIEGO, CALIFORNIA, UNDER RESOLUTION OF INTENTION NO. 40595.

Notice of the time and place fixed for the hearing of appeals in the matter of Assessment No. 1063, made by the Superintendent of Streets of said City to cover the cost and expenses of the work done upon Alley in Block 213, University Heights in said City, under Resolution of Intention No. 40595, adopted by the Common Council on the 14th day of February 1927, having been duly given and made in the manner required by law, and the legal time for filing such appeals and the time fixed for hearing thereon having passed and elapsed, and no appeals in the matter of said assessment having been filed, and the Common Council being satisfied with the correctness of said assessment; NOW THEREFORE,

BE IT RESOLVED by the Common Council of the City of San Diego, that the said Assessment No. 1063 of the said Superintendent of Streets made to cover the cost and expenses of the work done upon Alley in Block 213, University Heights within the limits as described in said Resolution of Intention No. 40595, be, and the same is hereby approved and confirmed, and the Superintendent of Streets is hereby authorized to attach his warrant thereto and record the same in the manner and form required by law. Said warrant shall bear date of this order.

R E S O L U T I O N NO. 43560 CONFIRMING THE SUPERINTENDENT OF STREETS' ASSESSMENT NO. 1062 FOR WORK UPON ALLEY IN BLOCK 201, UNIVERSITY HEIGHTS AND UNTVERSITY AVENUE IN THE CITY OF SAN DIEGO, CALIFORNIA, UNDER RESOLUTION OF INTENTION NO. 40701.

Notice of the time and place fixed for the hearing of appeals in the matter of Assessment No. 1062, made by the Superintendent of Streets of said City to cover the cost and expenses of the work done upon Alley in Block 201, University Heights, and University Avenue, in said City, under Resolution of Intention No. 40701, adopted by the Common Council on the 21st day of February, 1927, having been duly given and made in the manner required by law, and the legal time for filing such appeals and the time fixed for hearing thereon having passed and elapsed, and no appeals in the matter of said assessment having been filed, and the Common Council being satisfied with the correctness of said assessment; NOW THEREFORE,

BE IT RESOLVED by the Common Council of the City of San Diego, that the said Assessment No. 1062 of the said Superintendent of Streets made to cover the cost and expenses of the work done upon Alley in Block 201, University Heights, and University Avenue, within the limits as described in said Resolution of Intention No. 40701, be, and the same is hereby approved and confirmed, and the Superintendent of Streets is hereby authorized to attach his warrant thereto and record the same in the manner and form required by law. Said warrant shall bear date of this order.

R E S O L U T I O N NO. 43561 CONFIRMING THE SUPERINTENDENT OF STREETS' ASSESSMENT NO. 1061, FOR WORK UPON ISLAND AVENUE IN THE CITY OF SAN DIEGO, CALIFORNIA, UNDER RESOLUTION OF INTENTION NO. 41891.

Notice of the time and place fixed for the hearing of appeals in the matter of Assessment No. 1061, made by the Superintendent of Streets of said City to cover the cost and expenses of the work done upon Island Avenue in said City, under Resolution of Intention No. 41891, adopted by the Common Council on the 6th day of June, 1927, having been duly given and made in the manner required by law, and the legal time for filing such appeals and the time fixed for hearing thereon having passed and elapsed, and no appeals in the matter of said Assessment having been filed, and the Common Council being satisfied with the correctness of

said Assessment; NOW THEREFORE,

BE IT RESOLVED by the Common Council of the City of San Diego, that the said Assessment No. 1061 of the said Superintendent of Streets made to cover the cost and expenses of the work done upon Island Avenue within the limits as described in said Resolution of Intention No. 41891, be, and the same is hereby approved and confirmed, and the Superintendent of Streets is hereby authorized to attach his warrant thereto and record the same in the manner and form required by law. Said warrant shall bear date of this order.

# RESOLUTION NO. 43562

CONFIRMING THE SUPERINTENDENT OF STREETS' ASSESSMENT NO. 1065, FOR WORK UPON GROVE STREET IN THE CITY OF

SAN DIEGO, CALIFORNIA, UNDER RESOLUTION OF INTENTION

NO. 40921.

Notice of the time and place fixed for the hearing of appeals in the matter of Assessment No. 1065, made by the Superintendent of Streets of said City to cover the cost and expenses of the work done upon Grove Street in said City, under Resolution of Intention No. 40921, adopted by the Common Council on the 14th day of March, 1927, having been duly given and made in the manner required by law, and the legal time for filing such appeals and the time fixed for hearing thereon having passed and elapsed, and no appeals in the matter of said assessment having been filed, and the Common Council being satisfied with the correctness of said assess ment; NOW THEREFORE,

BE IT RESOLVED by the Common Council of the City of San Diego, that the said Assessment No. 1065 of the said Superintendent of Streets made to cover the cost and expenses of the work done upon Grove Street within the limits as described in said Resolution of Intention No. 40921, be, and the same is hereby approved and confirmed, and the Superintendent of Streets is hereby authorized to attach his warrant thereto and record the same in the manner and form required by law. Said warrant shall bear date of this order.

BE IT RESOLVED by the Common Council of the City of San Diego, as follows: That the plans, drawings, typical cross-sections and specifications for the grading, paving and otherwise improving of the ALLEY IN BLOCK 476, SUBDIVISION OF PART OF THE EAST ONE-HALF OF PUEBLO LOT 1122, between the east line of Goldfinch Street and the west line of Eagle Street, in the City of San Diego, California, as prepared by the City Engineer of said City, and filed in the Office of the City Clerk of said City November 5, 1927, under Document No. 214446, be, and the same are hereby approved and adopted as the official plans, drawings, typical cross-sections and specifications for doing the said work and making said improvement.

AND BE IT FURTHER RESOLVED, that that certain plat No. 1086, showing the exterior boundaries of the district of lands in said City to be included in the assessment for the improvement of said Alley, within the limits above mentioned, be, and the same is hereby approved; and the City Clerk of said City is hereby directed to file said plat in the office of the City Engineer of said City.

## RESOLUTION NO. 43564

BE IT RESOLVED by the Common Council of the City of San Diego, as follows: That the plans, drawings, typical cross-sections and specifications for the grading, paving and otherwise improving of BARR AVENUE, between the east line of Hawk Street and the southerly production of the easterly line of Goldfinch Street; of GOLDFINCH STREET, between the north line of Barr Avenue and a line drawn parallel to and distant 360 feet north from the north line of Barr Avenue; and of HAWK STREET, between the westerly production of the north and south linessof Barr Avenue, in the City of San Diego, California, as prepared by the City Engineer of said City, and filed in the Office of the City Clerk of said City November 7, 1927, under Document No. 214449, be, and the same are hereby approved and adopted as the official plans, drawings, typical cross-sections and specifications for doing the said work and making said improvement.

AND BE IT FURTHER RESOLVED, that that certain plat No. 1165, showing the exterior boundaries of the district of lands in said City to be included in the assessment for the improvement of said Barr Avenue, Goldfinch Street and Hawk Street, within the limits above mentioned, be, and the same is hereby **approved**; and the City Clerk of said City is hereby directed to file said plat in the Office of the City Engineer of said City.

#### RESOLUTION NO. 43565,

BE IT RESOLVED by the Common Council of the City of San Diego, as follows: That the plans, drawings, typical cross-sections and specifications for the paving and otherwise improving of J STREET, between the west line of 26th Street and the west line of 25th Street, in the City of San Diego, California, as prepared by the City Engineer of said City and filed in the Office of the City Clerk of said City, November 5, 1927, under Document No. 214447, be, and the same are hereby approved and adopted as the official plans, drawings, typical cross-sections and specifications for doing the said work and making said improvement,

AND BE IT FURTHER RESOLVED, that that certain plat No. 1142, showing the exterior boundaries of the district of lands in said <sup>C</sup>ity to be included in the assessment for the improvement of said J Street, within the limits above mentioned, be, and the same is hereby approved; and the City Clerk of said City is hereby directed to file said plat in the Office of the City Engineer of said <sup>C</sup>ity.

# RESOLUTION NO. 43566

BE IT RESOLVED by the Common Council of the City of San Diego, as follows: That the plans, drawings, typical cross-sections and specifications for the paving and otherwise improving of KEARNEY AVENUE, between the northwesterly line of Sicard Street and the northwesterly termination of said Kearney Avenue in N Street and 18th Street; of SIGSBEE STREET, between the northeasterly line of Logan Avenue and the south line of Sherman's Addition; of N STREET, between the easterly line of 18th Street; of 18th STREET, between the south line of Imperial Avenue and the northwesterly production of the southwesterly line of Kearney Avenue; and of 19TH STREET, between the south line of Imperial Avenue and the south line of Sherman's Addition, in the City of San Diego, California, as prepared by the City Engineer of said City, and filed in the Office of the City Clerk of said City November 7, 1927, under Document No. 214536, be, and the same are hereby approved and adopted as the Official plans, drawings, typical cross-sections and specifications for doing the said work and making said improvement.

AND BE IT FURTHER RESOLVED, that that certain plat No. 952, showing the exterior boundaries of the district of lands in said City, to be included in the assessment for the improvement of said Kearney Avenue, Sigsbee Street, N Street, 18th Street and 19th Street, within the limits above mentioned, be, and the same is hereby approved; and the City Clerk of said City is hereby directed to file said plat in the Office of the City Engineer of said City.

# RESOLUTION NO. 43567

BE IT RESOLVED. by the Common Council of the City of San Diego, as follows: That the plans, drawings, typical cross-sections and specifications for the paving and otherwise improving of PESCADERO AVENUE, between the southeasterly line of Sunset Cliffs Boulevard and the southeasterly line of Froude Street; of BERMUDA AVENUE, between a line drawn parallel to and distant 368.40 feet northwesterly from the northwesterly line of Sunset Cliffs Boulevard and the northwesterly line of Santa Barbara Street; of EBERS STREET, between the southwesterly line of Pescadero Avenue and the northeasterly line of Point Loma Avenue; of FROUDE STREET, between the southwesterly line of Pescadero Avenue and the northeasterly line of Point Loma Avenue; and of POINT LOMA AVENUE, between a line drawn parallel to and distant 8 feet northwesterly from the northwesterly line of Ebers Street and a line drawn parallel to and distant 8 feet southeasterly from the southwesterly production of the southeasterly line of Froude Street, in the City of San Diego, California, as prepared by the City Engineer of said City, and filed in the Office of the City Clerk of said City, October 22, 1927, under Document No. 213856, be, and the same are hereby approved and adopted as the official plans. drawings, typical cross-sections and specifications for doing the said work and making said improvement.

AND BE IT FURTHER RESOLVED, that that certain plat No. 1058, showing the exterior boundaries of the district of lands in said City to be included in the assessment for the improvement of said Pescadero Avenue, Bermuda Avenue, Ebers Street, Froude Street and Point Loma Avenue, within the limits above mentioned, be, and the same is hereby approved; and the City Clerk of said City is hereby directed to file said plat in the Office of the City Engineer of said City.

BE IT RESOLVED by the Common Council of the City of San Diego, as follows: That the plans, drawings, typical cross-sections and specifications for the paving and otherwise improving of 38TH STREET, between the southerly line of Monroe Avenue and the northerly line of El Cajon Avenue, in the City of San Diego, California, as prepared by the City Engineer of said City, and filed in the Office of the City Clerk of said City November 5, 1927, under Document No. 214445, be, and the same are hereby approved and adopted as the official plans, drawings, typical cross-sections and specifications for doing the said work and making said improvement.

AND BE IT FURTHER RESOLVED that that certain plat No. 1132, showing the exterior boundaries of the district of lands in said City to be included in the assessment for the improvement of said 38th Street, within the limits above mentioned, be, and the same is hereby approved; and the City Clerk of said City is hereby directed to file said plat in the Office of the City Engineer of said City.

## RESOLUTION OF AWARD NO . 43569 WILSON AVENUE.

RESOLVED, that the Common Council of the City of San Diego, California, having in open session on the 7th day of November, 1927, opened, examined and publicly declared all sealed proposals or bids for the following work to be done and improvement to be made in said City, to-wit:

All the Street work and improvement described in Resolution of Intention No. 42891, adopted by the Common Council, September 12, 1927, and on file in the Office of the City Clerk of said City, for the paving and otherwise improving of WILSON AVENUE, in said City, within the limits and as particularly described in said Resolution of Intention.

For a particular description of the work reference is hereby made to said Resolution of Intention.

The costs and expenses of said work and improvement are to be assessed upon the district which is more particularly described in said Resolution of Intention.

The said Common Council determined that serial bonds extending over a period of nine years from the second day of January next succeeding the fifteenth day of the next November following their date, bearing interest at the rate of seven per cent. per annum, shall be issued to represent assessments of twenty-five dollars or more for the expenses of said work and improvement, as provided by the Improvement Act of 1911, and amendments thereto.

For further particulars, reference is hereby made to said Resolution of Intention. Said Common Council hereby rejects all of said proposals or bids, except the next herein mentioned, and hereby awards the contract for said work or improvement to the lowest, regular, responsible bidder, to-wit: To BUTTERFIELD CONSTRUCTION CO. at the prices named in its bid, for said work, on file in the Office of the Clerk of said City of San Diego, to-wit:

The City Clerk of said City is hereby directed to cause a notice of this award to be published twice in the Evening Tribune, a daily newspaper published and circulated in said City, and hereby designated for that purpose by said Common Council.

Passed and adopted by the said Common Council of the said City of San Diego, California, this 14th day of November, 1927, by the following vote, to-wit: AYES-Councilmen Bruschi, Dowell, Maire, McMullen And Seifert NOES-None

ABSENT-None

# HARRY C. CLARK

# President of the Common Council of the City of San Diego, California. I HEREBY CERTIFY that the above and foregoing Resolution of Award was passed by the Common Council of the said City of San Diego, at the time and by the vote above stated. ALLEN H. WRIGHT City Clerk of the City of San Diego, California, and Ex-Officio Clerk of the Common Council of the City of San Diego.

By CLARK M. FOOTE, JR.,

Deputy

# RESOLUTION OF AWARD NO. 43570) ALLEY IN BLOCK 17, FAIRMOUNT ADDITION TO CITY HEIGHTS RESOLVED, that the Common Council of the City of San Diego, California, having in open session on the 7th day of November, 1927, opened, examined and publicly declared all sealed proposals or bids for the following work to be done and improvement to be made in said City, to-wit:

All the Street work and improvement described in Resolution of Intention No. 42614, adopted by the Common Council on August 15, 1927, and on file in the Office of the City Clerk of said City, for the grading and paving and otherwise improving of the ALLEY IN BLOCK 17, FAIRMOUNT ADDITION TO CITY HEIGHTS, in the City of San Diego, California, within the limits and as particularly described in said Resolution of Intention.

For a particular description of the work reference is hereby made to said Resolution of Intention.

The costs and expenses of said work and improvement are to be assessed upon the district which is more particularly described in said Resolution of Intention.

The said Common Council determined that serial bonds extending over a period of nine years from the second day of January next succeeding the fifteenth day of the next November following their date, bearing interest at the rate of seven per cent. per annum, shall be issued to represent assessments of twenty-five dollars or more for the expenses of said work and improvement, as provided by the Improvement Act of 1911, and amendments thereto.

Passed and adopted by the said Common Council of the said City of San Diego, California, this 14th day of November, 1927, by the following vote, to-wit: AYES-Councilmen Bruschi, Dowell, Maire, McMullen and Seifert NOES-None ABSENT-None

HARRY C. CLARK President of the Common Council of the City of San Diego, California. I HEREBY CERTIFY that the above and foregoing Resolution of Award was passed by the Common Council of the said City of San Diego, at the time and by the vote above stated. ALLEN H. WRIGHT

City Clerk of the City of San Diego, California, and Ex-Officio Clerk of the Common Council of the City of San Diego. By CLARK M. FOOTE, JR.,

Deputy.

# RESOLUTION OF AWARD NO. 43571 ALLEY IN BLOCK 1, EASTGATE.

RESOLVED, that the Common Council of the City of San Diego, California, having in open session on the 7th day of November, 1927, opened, examined and publicly declared all sealed proposals or bids for the following work to be done and improvement to be made in said City, togwit:

All the Street work and improvement described in Resolution of Intention No. 42447, adopted by the Common Council July 25, 1927, and on file in the Office of the City Clerk of said City, for the paving and otherwise improving of the ALLEY IN BLOCK 1, EASTGATE, in said City, within the limits and as particularly described in said Resolution of Intention.

For a particular description of the work reference is hereby made to said Resolution of Intention.

The costs and expenses of said work and improvement are to be assessed upon the district which is more particularly described in said Resolution of Intention.

The said Common Council determined that serial bonds extending over a period of nine years from the second day of January next succeeding the fifteenth day of the next November following their date, bearing interest at the rate of seven per cent. per annum, shall be issued to represent assessments of twenty-five dollars or more for the expenses of said work and improvement, as provided by the Improvement Act of 1911, and amendments thereto.

For further particulars, reference is hereby made to said Resolution of Intention. Said Common Council hereby rejects all of said proposals or bids, except the next herein mentioned, and hereby awards the contract for said worknor improvement to the lowest, regular, responsible bidder, to-wit: To BODENHAMER CONSTRUCTION CO. at the prices named in its bid, for said work, on file in the Office of the Clerk of said City of San Diego, to-wit:

 $\mathbb{R}$ 

The City Clerk of said City is hereby directed to cause a notice of this award to be published twice in the Evening Tribune, a daily newspaper published and circulated in said City, and hereby designated for that purpose by said Common Council. Passed and adopted by the said Common Council of the said City of San Diego,

Passed and adopted by the said Common Council of the said City of San Diego, California, this 14th day of November, 1927, by the following vote, to-wit: AYES-Councilmen Bruschi, Dowell, Maire, McMullen and Seifert NOES-None ABSENT-None

HARRY C. CLARK

President of the Common Council of the City of San Diego, California. I HEREBY CERTIFY that the above and foregoing Resolution of Award was passed by the Common Council of the said City of San Diego, at the time and by the vote above stated. ALLEN H. WRIGHT

City Clerk of the City of San Diego, California, and  $\mathbb{E}_{x-Officio}$  Clerk of the Common Council of the City of San Diego.

By CLARK M. FOOTE, JR.,

Deputy.

RESOLUTION OF AWARD NO. 43572

FIVE POINTS LIGHTING DISTRICT NO. 1. RESOLVED, that the Common Council of the City of San Diego, California, having in

(SEAL)

(SEAL)

open session on the 7th day of Nowember, 1927, opened, examined and publicly declared all sealed proposals or bids offered for doing the following work, to-wit:

The furnishing of electric current for the lighting of the ornamental Street lights located on the following Streets and Boulevard in the City of San Diego, California. to-wit:

INDIA STREET, between the southeasterly curb line of Andrews Street and the northwesterly curb line of Chaimers Street;

The southwesterly side of KETTNER BOULEVARD, between the southeasterly curb line of Winder Street and the northwesterly line of Chalmers Street;

CALIFORNIA STREET, between the southwesterly prolongation of the southeasterly curb line of Pringle Street and the northwesterly line of Winder Street produced southwesterly;

MOORE STREET, between the southeasterly curb line of Noell Street and the southwesterly line of California Street;.....

ANDREWS STREET, between the southwesterly curb line of India Street and the northeasterly curb line of California Street;

WINDER STREET, between the southwesterly curb line of Kettner Boulevard and the northerly line of Hancock Street; and

HANCOCK STREET, between the northeasterly line of California Street and its termination in Chalmers Street and Kettner Boulevard;

Together with the maintenance of the posts, wires, conduits and lamps on said Streets and boulevard, within said limits. Such furnishing of electric current and such maintenance of appliances shall be for the period of one year from amd after the 5th day of August, 1927, to-wit, to and including the 4th day of August, 1928.

All of said work shall be done strictly in accordance with the plans and specifications contained in the report of the City Engineer of said City, being document entitled: "Engineer's Report on Five Points Lighting District No. 1", on file in the Office of the City Clerk of said City of San Diego.

Said Common Council hereby rejects all of said proposals or bids, except the next herein mentioned, and hereby awards the contract for said work to the lowest, responsible bidder, to-wit: To SAN DIEGO CONSOLIDATED GAS & ELECTRIC COMPANY, a corporation, at the prices specified in its bid for said work, on file in the Office of the Clerk of said City of San Diego. to-wit: TWO THOUSAND THREE HUNDRED AND SEVENTY-THREE DOLLARS, (\$2,373.00). And said Common Council does hereby require and fix the sum of six hundred (600) dollars as the penal sum of the undertaking to be given for the faithful performance of the contract for the doing of said work. The Clerk of said City of San Diego is hereby directed to serve written notice upon the said San Diego Consolidated Gas & Electric Company, the bidder depositing the said lowest responsible bid, that the contract has been awarded to said bidder, for the doing of said work. AND BE IT FURTHER RESOLVED, that a majority of the members of the Common Council of said City of San Diego be, and they hereby are, authorized and directed to enter into said contract with said San Diego Consolidated Gas & Electric Company on behalf of said City of San Diego. Passed and adopted by the said Common Council of the said City of San Diego. California, this 14th day of November, 1927, by the following vote, to-wit: AYES-Councilmen Bruschi, Dowell, Maire, McMullen and Seifert NOES-None ABSENT-None HARRY C. CLARK President of the Common Council of the City of San Diego, California. I HEREBY CERTIFY that the above and foregoing Resolution was passed by the Common Council of the said City of San Diego, at the time and by the vote, above stated. ALLEN H. WRIGHT City Clerk of the City of San Diego, California, and Ex-Officio Clerk of the Common Council of said City of San Diego. (SEAL) By CLARK M. FOOTE, JR. Deputy. RESOLUTION OF AWARD NO. 43573 INDIA STREET LIGHTING DISTRICT NO. 1. RESOLVED, that the Common Council of the City of San Diego, California, having in open session on the 7th day of November, 1927, opened, examined and publicly declared all sealed proposals or bids offered for doing the following work, to-wit: The furnishing of electric current for the lighting of the ornamental Street lights located on INDIA STREET, between the southerly curb line of Ivy Street and the northerly curb line of B Street, in the City of San Diego, California; together with the maintenance of the posts, wires, conduits and lamps on said India Street, within said limits. Such furnishing of electirc current and such maintenance of appliances shall be for the period of nine months and twenty days from and after the 11th day of September, 1927, to-wit, to and including the 30th day of June, 1928. All of said work shall be done strictly in accordance with the plans and specifications contained in the report of the City Engineer of said City, being document entitled: "Engineer's Report on India Street Lighting "istrict No. 1", on file in the Office of the City Clerk of said City. Said Common Council hereby rejects all of said proposals or bids, except the next herein mentioned, and hereby awards the contract for said work to the lowest, responsible bidder, to-wit: To SAN DIEGO CONSOLIDATED GAS & ELECTRIC COMPANY, a corporation, at the prices specified in its bid for said work, on file in the Office of the Clerk of said City of San Diego, to-wit: Thirty-two Hundred and Twenty-four and 55/100 Dollars, (\$3,224.55). And said Common Council does hereby require and fix the sum of eight hundred and ten (810) dollars as the penal sum of the undertaking to be given for the faithful performance of the contract for the doing of said work. The Clerk of said City of San Diego is hereby directed to serve written notice upon the said San Diego Consolidated Gas & Electric Company, the bidder depositing the said lowest responsible bid, that the contract has been awarded to said bidder, for the doing of said work. AND BE IT FURTHER RESOLVED, that a majority of the members of the Common Council of said City of San Diego be, and they hereby are, authorized and directed to enter into said contract with said San Diego Consolidated Gas & Electric Company on Behalf of said City of San Diego. Passed and adopted by the said Common Council of the said City of San Diego, California, this 14th day of November, 1927, by the following vote, to-wit: AYES-Councilmen Bruschi, Dowell, Maire, McMullen and Seifert NOES-None ABSENT-None HARRY C. CLARK President of the Common Council of the City of San Diego, California. I HEREBY CERTIFY that the above and foregoing Resolution was passed by the Common Council of the said City of San Diego, at the time and by the vote, above stated. ALLEN H. WRIGHT City Clerk of the City of San Diego, California, and Ex-Officio Clerk of the Common Council of said City of San Diego. (SEAL) BY CLARK M. FOOTE, JR., Deputy.

92

## RESOLUTION OF AWARD NO. 43574

ADAMS AVENUE LIGHTING DISTRICT NO. 1.

RESOLVED, that the Common Council of the City of San Diego, California, having in open session on the 7th day of November, 1927, opened, examined and publicly declared all sealed proposals or bids offered for doing the following work, to-wit:

The furnishing of electric current for the lighting of the ornamental Street lights on ADAMS AVENUE, between the easterly curb line of Boundary Street and the westerly curb line of 36th Street, in the City of San Diego, California; together with the maintenance of the posts, wires, conduits and lamps on the said Adams Avenue, within the said limits. Such furnishing of electric current and such maintenance of appliances shall be for the period of one year from and after the 28th Day of August, 1927, to-wit, to and including the 27th day of August, 1928.

All of said work shall be done strictly in accordance with the plans and specifications contained in the report of the City Engineer of said City, being document entitled: "Engineer's Report on Adams Avenue Lighting District No. 1", on file in the Office of the City Clerk of said City. Said Common Council hereby rejects all of said proposals or bids, except the next herein mentioned, and hereby awards the contract for said work to the lowest, responsible bidder, to-wit: To SAN DIEGO CONSOLIDATED GAS & ELECTRIC COMPANY, a corporation, at the prices specified in its bid for said work, on file in the Office of the Clerk of said City of San Diego, to-wit: Twenty-four Hundred and Twelve Dollars (\$2412.00).

And said Common Council does hereby require and fix the sum of six hundred and ten (610) dollars as the penal sum of the undertaking to be given for the faithful performance of the contract for the doing of said work.

The Clerk of said City of San Diego is hereby directed to serve written notice upon the said San Diego Consolidated Gas & Electric Company, the bidder depositing the said lowest responsible bid, that the contract has been awarded to said bidder, for the doing of said work.

AND BE IT FURTHER RESOLVED, that a majority of the members of the Common Council of said City of San Diego be, and they hereby are, authorized and directed to enter into said contract with said San Diego Consolidated Gas & Electric Company on behalf of said City of San Diego.

Passed and adopted by the said Common Council of the said City of San Diego, California, this 14th day of November, 1927, by the following vote, to-wit: AYES-Councilmen Bruschi, Dowell, Maire, McMullen and Seifert NOES-None ABSENT-None

HARRY C. CLARK

President of the Common Council of the City of San Diego, California. I HEREBY CERTIFY that the above and foregoing kesolution was passed by the Common Council of the said City of San Diego, at the time and by the vote, above stated.

ALLEN H. WRIGHT

(SEAL)

City Clerk of the City of San Diego, California, and Ex-Officio Clerk of the Common Council of said City of San Diego. By CLARK M. FOOTE, JR.,

Deputy.

# RESOLUTION OF AWARD NO. 43575

SANTA MONICA LIGHTING DISTRICT NO. 1. RESOLVED, that the Common Council of the City of San Diegol California, having in open session on the 7th day of November, 1927, opened, examined and publicly declared all sealed proposals or bids offered for doing the following work, to-wit: The furnishing of electric current for the lighting of the ornamental Street lights

The furnishing of electric current for the lighting of the ornamental Street lights located on SANTA MONICA AVENUE, between the southeasterly curb line of Abbott Street and the northwesterly curb line of Bacon Street, in the City of San Diego, California; together with the maintenance of the posts, wires, conduits and lamps on said Street, within said limits. Such furnishing of electric current and such maintenance of appliances shall be for the period of one year and twenty-three days from and after the 22nd day of July, 1927, to-wit, to and including the 13th day of August, 1928.

All of said work shall be done strictly in accordance with the plans and specifications contained in the report of the City Engineer of said City, being document entitled: "Engineer's Report on Santa Monica Lighting District No. 1", on file in the Office of the City Clerk of said City.

Said Common Council hereby rejects all of said proposals or bids, except the next herein mentioned, and hereby awards the contract for said work to the lowest, responsible bidder, to-wit: To SAN DIEGO CONSOLIDATED GAS & ELECTRIC COMPANY, a corporation, at the prices specified in its bid for said work, on file in the Office of the Clerk of said City of San Diego, to-wit: Four Hundred and Twenty-seven and 70/100 dollars (\$427.70).

And said Common Council does hereby require and fix the sum of one hundred and ten (111) dollars as the penal sum of the undertaking to be given for the faithful performance of the contract for the doing of said work.

The Clerk of said City of San Diego is hereby directed to serve written notice upon the said San Diego Consolidated Gas & Electric Company the bidder depositing the said lowest responsible bid, that the contract has been awarded to said bidder, for the doing of said work.

AND BE IT FURTHER RESOLVED, that a majority of the members of the Common Council of said City of San Diego be, and they hereby are, authorized and directed to enter into said contract with said San Diego Consolidated Gas & Electric Company on behalf of said City of San Diego.

Passed and adopted by the said Common Council of the said City of San Diego, California, this 14th day of November, 1927, by the following vote, to-wit: AYES-Councilmen Bruschi, Dowell, Maire, <sup>M</sup>cMullen and Seifert NOES-None ABSENT-None

HARRY C. CLARK President of the Common Council of the City of San Diego, California. I HEREBY CERTIFY that the above and foregoing Resolution was passed by the Common Council of the said City of San Diego, at the time and by the vote, above stated. ALLEN H. WRIGHT City Clerk of the City of San Diego, California, and Ex-Officio Clerk of the Common Council of said City of San Diego. By CLARK M. FOOTE, JR., Deputy.

> RESOLUTION ORDERING WORK NO. 43576 ROBINSON AVENUE, ROBINSON PLACE, RICHMOND STREET, ESSEX STREET, ALLEY IN BLOCK 2, UNIVERSITY PLACE, ALBERT STREET, PENNSYLVANIA AVENUE, AND PUBLIC RIGHTS-OF-WAY.

RESOLVED, by the Common Council of the City of San Diego, California, that the public interest and convenience require the work hereinafter described to be done, and therefore the said Common Council hereby orders the following work to be done and improvement to be made in said City, to-wit:

All the Street work and improvement described in Resolution of Intention No. 43182, adopted by the Common Council October 10, 1927, and on file in the Office of the City Clerk of said City, for the paving and otherwise improving of ROBINSON AVENUE, ROBINSON PLACE, RICHMOND STREET, ESSEX STREET, ALLEY IN BLOCK 2, UNIVERSITY PLACE, ALBERT STREET, PENNSYLVANIA AVENUE, and PUBLIC RIGHTS-OF-WAY, in said City, within the limits and as particularly described in said Resolution of Intention.

For a particular description of the work reference is hereby made to said Resolution of Intention. The costs and expenses of said work and improvement are to be assessed upon the district which is more particularly described in said Resolution of Intention. The said Common Council determined that serial bonds extending over a period of nine years from the second day of January next succeeding the fifteenth day of the next November following their date, bearing interest at the rate of seven per cent. per annum, shall be issued to represent assessments of twenty-five dollars or more for the expenses of said work and improvement, as provided by the Improvement Act of 1911, and amendments thereto. For further particulars, reference is hereby made to said Resolution of Intention. The City Clerk of said City is hereby directed to post conspicuously for five (5) days, on or near the Council Chamber door of the said Common Council, in the manner and form required by law, a notice with specifications inviting sealed proposals or bids for doing the work ordered; and said Clerk is hereby directed to publish twice in the Evening Tribune, a daily newspaper published and circulated in said City, and hereby designated for that purpose by said Common Council a notice inviting such proposals for doing the said work, and referring to the specifications posted or on file. Passed and adopted by the Common Council of the said City of San Diego, California, this 14th day of November, 1927, by the following vote, to-wit: AYES-Councilmen Bruschi, Dowell, Maire, McMullen and Seifert NOES-None ABSENT-None HARRY C. CLARK President of the Common Council of the City of San Diego, California. I HEREBY CERTIFY that the above and foregoing Resolution Ordering Work was passed by the Common Council of the said City of San Diego, at the time and by the vote above stated. ALLEN H. WRIGHT City Clerk of the City of San Diego, California, and Ex-Officio Clerk of the Common Council of the City of San Diego. (SEAL) By CLARK M. FOOTE, JR Deputy. RESOLUTION ORDERING WORK NO. 43577 SANTA MONICA AVENUE. RESOLVED, by the Common Council of the City of San Diego, California, that the public interest and convenience require the work hereinafter described to be done, and therefore the said Common Council hereby orders the following work to be done and improvement to be made in said City, to-wit: All the Street work and improvement described in Resolution of Intention No. 43185 adopted by the Common Council October 10, 1927, and on file in the Office of the City Clerk of said City, for the paving and otherwise improving of SANTA MONICA AVENUE, in said City, within the limits and as particularly described in said Resolution of Intention. For a particular description of the work reference is hereby made to said Resolution of Intention. The costs and expenses of said work and improvement are to be assessed upon the district which is more particularly described in said Resolution of Intention. The said Common Council determined that serial bonds extending over a period of nine years from the second day of January next succeeding the fifteenth day of the next November following their date, bearing interest at the rate of seven per cent. per annum. shall be issued to represent assessments of twenty-five dollars or more for the expenses of said work and improvement, as provided by the Improvement Act of 1911, and amendments thereto. For further particulars, reference is hereby made to said Resolution of Intention. The City Clerk of said City is hereby directed to post conspicuously for five (5) days, on or near the Council Chamber door of the said Common Council, in the manner and form required by law, annotice with specifications inviting sealed proposals or bids for doing the work ordered; and said Clerk is hereby directed to publish twice in the Evening Tribune. a daily newspaper published and circulated in said City, and hereby designated for that purpose by said Common Council a notice inviting such proposals for doing the said work, and referring to the specifications posted or on file. Passed and adopted by the Common Council of the said City of San Diego, California, this 14th day of November, 1927, by the following vote, to-wit: AYES-Councilmen Bruschi, Dowell, Maire, McMullen and Seifert. NOES-None ABSENT\_None HARRY C. CLARK President of the Common Council of the City of San Diego, California.

the Common Council of the said City of San Diego, at the time and by the vote above stated. ALLEN H. WRIGHT City Clerk of the City of San Diego, California, and Ex-Officio Clerk of the Common Council of the City of San Diego. By CLARK M. FOOTE, JR., Deputy.

I HEREBY CERTIFY that the above and foregoing Resolution Ordering Work was passed by

# RESOLUTION ORDERING WORK NO. 43578

# SWIFT AVENUE.

RESOLVED by the Common Council of the City of San Diego, California, that the public interest and convenience require the work hereinafter described to be done, and therefore the said Common Council hereby orders the following work to be done and improvement to be made in said City, to-wit:

All the Street work and improvement described in Resolution of Intention No. 43118, adopted by the Common Council, October 3, 1927, and on file in the Office of the City Clerk of said City, for the paving and otherwise improving of SWIFT AVENUE, in said City, within the limits and as particularly described in said Resolution of Intention.

For a particular description of the work reference is hereby made to said Resolution of Intention.

The costs and expenses of said work and improvement are to be assessed upon the district which is more particularly described in said Resolution of Intention.

The said Common Council determined that serial bonds extending over a period of nine years from the second day of January next succeeding the fifteenth day of the next November following their date, bearing interest at the rate of seven per cent. per annum, shall be issued to represent assessments of twenty-five dollars or more for the expenses of said work and improvement, as provided by the Improvement Act of 1911, and amendments thereto.

For further particulars, reference is hereby made to said Resolution of Intention.

The City Clerk of said City is hereby directed to post conspicuously for five (5) days, on or near the Council chamber door of the said Common Council, in the manner and form required by law, a notice with specifications inviting sealed proposals or bids for doing the work ordered; and said Clerk is hereby directed to publish twice in the Evening Tribune, a daily newspaper published and circulated in said City, and hereby designated for that purpose by said Common Council a notice inviting such proposals for doing the said work, and referring to the specifications posted or on file.

Passed and adopted by the Common Council of the said City of San Diego, California, this 14th day of November, 1927, by the following vote, to-wit: AYES\_Councilmen Bruschi, Dowell, Maire, McMullen and Seifert NOES\_None ABSENT-None

HARRY C. CLARK President of the Common Council of the City of San Diego, California. I HEREBY CERTIFY that the above and foregoing Resolution Ordering Work was passed by the Common Council of the said City of San Diego, at the time and by the vote above stated. ALLEN H. WRIGHT

City Clerk of the City of San Diego, California, and Ex-Officio Clerk of the Common Council of the City of San Diego.

By CLARK M. FOOTE, JR.,

Deputy.

95

# RESOLUTION ORDERING WORK NO. 43579 ALLEY IN BLOCK 65, PARK VILLAS.

RESOLVED by the Common Council of the City of San Diego, California, that the public interest and convenience require the work hereinafter described to be done, and therefore the said Common Council hereby orders the following work to be done and improvement to be made in said City, towwit:

All the Street work and improvement described in Resolution of Intention No. 43184, adopted by the Common Council October 10, 1927, and on file in the Office of the City Clerk of said City, for the grading, paving and otherwise improving of the ALLEY IN BLOCK 65. PARK VILLAS, in said City, within the limits and as particularly described in said Resolution of Intention.

For a particular description of the work reference is hereby made to said Resolution of Intention.

The costs and expenses of said work and improvement are to be assessed upon the district which is more particularly described in said Resolution of Intention.

The said Common Council determined that serial bonds extending over a period of nine years from the second day of January next succeeding the fifteenth day of the next November following their date, bearing interest at the rate of seven per cent. per annum, shall be issued to represent assessments of ntwenty-five dollars or more for the expenses of said work and improvement, as provided by the Improvement Act of 1911, and amendments thereto.

For further particulars, reference is hereby made to said Resolution of Intention.

The City Clerk of said City is hereby directed to post conspicuously for five (5) days, on or near the Council chamber door of the said Common Council, in the manner and form required by law, a notice with specifications inviting sealed proposals or bids for doing the work ordered; and said Clerk is hereby directed to publishetwice in the Evening Tribune,

a daily newspaper published and circulated in said City, and hereby designated for that purpose by said Common Council a notice inviting such proposals for doing the said work, and referring to the specifications posted or on file.

Passed and adopted by the Common Council of the said City of San Diego, California, this 14th day of November, 1927, by the following vote, to-wit: AYES-Councilmen Bruschi, Dowell, Maire, Mc<sup>M</sup>ullen and Seifert NOES-None

ABSENT-None

(SEAL)

HARRY C. CLARK

President of the Common Council of the City of San Diego, California. I HEREBY CERTIFY that the above and foregoing Resolution Ordering Work was passed by the Common Council of the said City of San Diego, at the time and by the vote above stated. ALLEN H. WRIGHT

City Clerk of the City of San Diego, California, and Ex-Officio Clerk of the Common Council of the City of San Diego.

By CLARK M. FOOTE, JR.

(SEAL)

RESOLUTION ORDERING IMPROVEMENT NO. 43580 LOGAN AVENUE LIGHTING DISTRICT NO. 1.

Deputy.

RESOLVED by the Common Council of the City of San Diego, California, that the public interest and convenience of said City require that the following improvement be made within said City, and therefore the said Common Council hereby orders the said following improvement to be made, to-wit:

The furnishing of electric current for the lighting of LOGAN AVENUE, between the northwesterly line of Evans Street and the easterly line of 26th Street; and of 26TH STREET, between the southerly line of Marcey Street produced westerly and the northerly line of National Avenue, in the City of San Diego, California; together with the maintenance of the posts, wires, conduits and lamps on said Logan Avenue and 26th Street, within said limits. Such furnishing of electric current and such maintenance of appliances shall be for the period of one year from and after November 16, 1927, to-wit, to and including November 15, 1928.

All of said work shall be done strictly in accordance with the plans and specifications contained in the report of the City Engineer of said City, being document entitled: "Engineer's Report for Logan Avenue Lighting District No. 1", on file in the Office of the City Clerk of said City.

AND BE IT FURTHER RESOLVED that said Common Council declares, and said Common Council does hereby declare, that on the 7th day of November, 1927 said Common Council did by Resolution No. 43471 confirm the proposed assessment of the total amount of the costs and expenses of said proposed improvement, heretofore made and filed with the Clerk of said Common Council by the City Engineer of said City, and which said proposed assessment is contained in Document entitled: "Engineer's Report on Logan Avenue Lighting District No. 1", on file in the Office of said City Clerk; and adopted as a whole the report of said City Engineer, as contained in said Document.

AND BE IT FURTHER RESOLVED that the said assessment is hereby levied upon the respective subdivisions of land in the assessment district, more particularly described in said Assessment and report, and the diagram attached thereto, and made a part thereof.

That the Clerk of said City of San Diego is hereby directed to transmit to the Tax Collector of the said City of San Diego, the diagram and assessment contained in said report

of said City Engineer. Passed and adopted by the said Common Council of the said City of San Diego, California, this 14th day of November, 1927, by the following vote, to-wit: AYES-Councilmen Bruschi, Dowell, Maire, McMullen and Seifert NUES-None ABSENT-None HARRY C. CLARK President of the Common Council of the City of San Diego, California. I HEREBY CERTIFY that the above and foregoing Resolution was passed by the Common Council of the said City of San Diego, at the time and by the vote, above stated. ALLEN H. WRIGHT City Clerk of the City of San Diego, California, and Ex-Officio Clerk of the Common Council of said City of San Diego. (SEAL) By CLARK M. FOOTE, JR., Deputy. RESOLUTION ORDERING IMPROVEMENT NO. 43581 SUNSET CLIFFS LIGHTING DISTRICT NO. 1. RESOLVED by the Common Council of the City of San Diego, California, that the public interest and convenience of said City require that the following improvement be made within said City, and therefore the said Common Council hereby orders the said following improvement to be made, to-wit: The furnishing of electric current for the lighting of the following Streets in the City of San Diego, California, to-wit: The southwesterly side of POINT LOMA AVENUE, between the southeasterly line of Sunset Cliffs Boulevard and the northwesterly line of Santa Barbara Street; ADAIR STREET, between the southeasterly line of Sunset Cliffs Boulevard and the northwesterly line of Santa Barbara Street; TIVOLI STREET, between the southeasterly line of Devonshire Drive and the northwesterly line of Santa Barbara Street; GRANGER STREET, between the southeasterly line of Devonshire Drive and the northwest erly line of Novara Street; OSPREY STREET, between the southeasterly line of Sunset Cliffs Boulevard and the northwesterly line of Novara Street; ALHAMBRA STREET, between the easterly line of Devonshire Drive and the northwesterly line of Novara Street; TERRACE STREET, between the easterly line of Devonshire Drive and the northwesterly line of Novara Street; The southeasterly side of SUNSET CLIFFS BOULEVARD, between the northerly line of Hill Street and the southwesterly curb line of Point Loma Avenue; CORDOVA STREET, between the northerly curb line of Hill Street and the southeasterly line of Sunset Cliffs Boulevard; DEVONSHIRE DRIVE, between the northwesterly line of Novara Street and the southwesterly line of Adair Street; EBERS STREET. between the northeasterly line of Adair Street and the southwesterly line of Point Loma Avenue; FROUDE STREET, between the southwesterly line of Point Loma Avenue and the easterly line of Sunset Cliffs Boulevard; GUIZOT STREET, between the easterly line of Sunset Cliffs Boulevard and the southwesterly line of Point Loma Avenue; The northwesterly side of NOVARA STREET, between the southeasterly line of Devonshire Drive and the westerly line of Santa Barbara Street; The northwesterly side of SANTA BARBARA STREET, between the southwesterly line of Point Loma Avenue and the southeasterly prolongation of the southwesterly line of the Alley in Block 8, Sunset Cliffs; and The northerly side of HILL STREET, between the easterly line of Sunset Cliffs Boule-vard and the southerly prolongation of the westerly line of Devonshire Drive; Together with the maintenance of the posts, wires, conduits and lamps on said Streets, within said limits. Such furnishing of electric current and such maintenance of appliances shall be for the period of two years from and after the 1st day of October, 1927, to-wit, to and including the 30th day of September, 1929. All of said work shall be done strictly in accordance with the plans and specifications contained in the report of the City Engineer of said City, being document entitled: "Engineer's Report for Sunset Cliffs Lighting District No. 1", on file in the Office of the City Clerk of said City.

96

AND BE IT FURTHER RESOLVED that said Common Council declares, and said Common Council does hereby declare, that on the 7th day of November, 1927, said Common Council did by Reso-

of said proposed improvement, heretofore made and filed with the Clerk of said Common Council by the City Engineer of said City, and which said proposed assessment is contained in Document entitled; "Engineer's Report for Sunset Cliffs Lighting District No. 1", on file in the Office of said City Clerk; and adopted as a whole the report of said City Engineer, as contained in said Document.

AND BE IT FURTHER RESOLVED that the said assessment is hereby levied upon the respective subdivisions of land in the assessment district, more particularly described in said assessment and report, and the diagram attached thereto, and made a part thereof.

That the Clerk of said City of San Diego is hereby directed to transmit to the Tax Collector of the said City of San Diego, the diagram and assessment contained in said report of said City Engineer.

Passed and adopted by the said Common Council of the said City of San Diego, California, this 14th day of November, 1927, by the following vote, to-wit: AYES-Councilmen Bruschi, Dowell, Maire, McMullen and Seifert NOES-None ABSENT-None

HARRY C. CLARK

President of the Common Council of the City of San Diego, California. I HEREBY CERTIFY that the above and foregoing Resolution was passed by the Common Council of the said City of San Diego, at the time and by the vote, above stated. ALLEN H. WRIGHT City Clerk of the City of San Diego, California, and Ex-Officio Clerk of the Common Council of said City of San Diego. By CLARK M. FOOTE, JR., Deputy. RESOLUTION ORDERING IMPROVEMENT NO. 43582

SIXTEENTH STREET LIGHTING DISTRICT NO. 1. RESOLVED by the Common Council of the City of San Diego, California, that the public interest and convenience of said City require that the following improvement be made within said City, and therefore the said Common Council hereby orders the said following improvement to be made, to-wit:

The furnishing of electric current for the lighting of SIXTEENTH STREET, between the southerly curb line of C Street and the southerly line of Sherman's Addition. in the City of San Diego, California; together with the maintenance of the posts, wires, conduits and lamps on said Sixteenth Street, within said limits. Such furnishing of electric current and such maintenance of appliances shall be for the period of seven months and eighteen days from and after the 13th day of November, 1927, to-wit, to and including the 30th day of June, 1928.

All of said work shall be done strictly in accordance with the plans and specifications contained in the report of the City Engineer of said City, being document entitled: "Engineer's Report for Sixteenth Street Lighting District No. 1", on file in the Office of the City Clerk of said City.

AND BE IT FURTHER RESOLVED that said Common Council declares, and said Common Council does hereby declare, that on the 7th day of November, 1927, said Common Council did by Resolution No. 43470 confirm the proposed assessment of the total amount of the costs and expenses of said proposed improvement, heretofore made and filed with the Clerk of said Common Council by the City Engineer of said City, and which **said** proposed assessment is contained in Document entitled: "Engineer's Report for Sixteenth Street Lighting District No. 1", on file in the Office of said City Clerk; and adopted as a whole the report of said City Engineer, as contained in said Document.

AND BE IT FURTHER RESOLVED that the said assessment is chereby levied upon the respective subdivisions of land in the assessment district, more particularly described in said assessment report, and the diagram attached thereto, and made a part thereof.

That the Clerk of said City of San Diego is hereby directed to transmit to the Tax Collector of the said City of San Diego, the diagram and assessment contained in said report of said City Engineer.

Passed and adopted by the said Common Council of the said City of San Diego. California, this 14th day of November, 1927, by the following vote, to-wit: AYES-Councilmen Bruschi, Dowell, Maire, McMullen and Seifert NOES-None ABSENT-None

HARRY C. CLARK

President of the Common Council of the City of San Diego, California. I HEREBY CERTIFY that the above and foregoing Resolution was passed by the Common Council of the said City of San Diego, at the time and by the vote, above stated. ALLEN H. WRIGHT

(SEAL)

City Clerk of the City of San Diego, California, and Ex-Officio Clerk of the Common Council of said City of San Diego. By CLARK M. FOOTE, JR

Deputy.

RESOLUTION OF INTENTION NO. 43583 PESCADERO AVENUE, BERMUDA AVENUE, EBERS STREET, FROUDE STREET AND POINT LOMA AVENUE.

RESOLVED, that it is the intention of the Common Council of the City of San Diego, California, to order the following work to be done and improvement to be made in said City, to-wit:

That portions of PESCADERO AVENUE, in said City, between the southeasterly line of Sunset Cliffs Boulevard and the southeasterly line of Froude Street, be paved with a Portland cement concrete pavement, and that cement concrete curbs, cement concrete sidewalks, cast iron water main, connections, fittings and appurtenances, cast iron fire hydrants, connections, fittings and appurtenances, cast iron gate valves, valve boxes and covers, and copper water service connections and appurtenances be constructed therein;

That the said work hereinabove described on PESCADERO AVENUE, between the southeasterly line of Sunset Cliffs Boulevard and the southeasterly line of Froude Street, shall be done to the modified grade shown and indicated upon the plans and profiles on file in the Office of the City Clerk of said City, and hereinafter referred to; and reference is hereby made to said plans and profiles for the description of the grade at which the work is to be done.

That portions of BERMUDA AVENUE, in said City, between a line drawn parallel to and distant 368.40 feet northwesterly from the northwesterly line of Sunset Cliffs Boulevard and the northwesterly line of Santa Barbara Street, be graded, and paved with a Portland cement concrete pavement, and that cement concrete curbs, cement concrete sidewalks, cast iron water main, connections, fittings and appurtenances, cast iron gate valves, valve boxes and covers cast iron fire hydrants, connections, fittings and appurtenances, copper water service connections and appurtenances, wire link highway guard fence, and cement concrete retaining wall and appurtenances be constructed therein; also, as a part of said work, the surfacing of the existing gutters, within the above described limits, with a four-inch Portland cement concrete pavement; That the said work hereinabove described on BERMUDA AVENUE, between a line drawn parallel to and distant 245 feet northwesterly from the northwesterly line of Sunset Cliffs Boulevard and a line drawn parallel to and distant 368.40 feet northwesterly from the northwesterly line of Sunset Cliffs Boulevard, shall be done to the modified grade shown and indicated upon the plans and profiles on file in the Office of the City Clerk of said City, and hereinafter referred to; and reference is hereby made to said plans and profiles for the description of the grade at which the work is to be done.

That portions of EBERS STREET, in said City, between the southwesterly line of Pescadero Avenue and the northeasterly line of Point Loma Avenue, be paved with a Portland cement concrete pavement, and that cement concrete curbs, and cement concrete sidewalks be constructed therein;

That portions of FROUDE STREET, in said City, between the southwesterly line of Pescadero Avenue and the northeasterly line of Point Loma Avenue, be paved with a Portland cement concrete pavement, and that cement concrete curbs, cement concrete sidewalks, cast iron water main, connections, fittings and appurtenances, and cast iron gate valves, valve boxes and covers be constructed therein;

That the said work hereinabove described on FROUDE STREET, between the southwesterly line of Pescadero Avenue and the northeasterlyline of Bermuda Avenue. shall be done to the modified grade shown and indicated upon the plans and profiles on file in the Office of the City Clerk of said City, and hereinafter referred to; and reference is hereby made to said plans and profiles for the description of the grade at which the work is to be done.

That portions of POINT LOMA AVENUE, in said City, between a line drawn parallel to and distant 8 feet northwesterly from the northwesterly line of Ebers Street and a line drawn parallel to and distant 8 feet southwesterly from the southwesterly production of the southeasterly line of Froude Street, be paved with a Portland cement concrete pavement, and that cement concrete curbs, cement concrete sidewalks, and cast iron gate valves, valve boxes and covers be constructed therein.

All of the said work hereinbefore generally described shall be constructed in the manner, at the locations, within the limits, of the materials, and of the dimensions as shown upon and in accordance with the plans, profiles, drawings, typical cross-sections and specifications therefor contained in Document No. 213856, on file in the Office of the City Clerk of said City, and copies of which are on file in the Office of the City Engineer of said City, and by this reference thereto all said plans, profiles, drawings, typical cross-sections and specifications are made a part hereof.

The said Common Council hereby determines and declares that serial bonds shall be issued to represent each assessment of twenty-five dollars or more remaining unpaid after the full expiration of thirty days from the date of the warrant, to represent the expenses of said work and improvement. Said serial bonds shall extend over a period of nine years from the second day of January next succeeding the fifteenth day of the next November following their date, and an even annual proportion of the principal sum thereof shall be payable by coupon on the second day of January every year after the fifteenth day of the next November following their date until the whole is paid. Said bonds shall bear interest at the rate of seven per cent. per annum, interest payable semi-annually by coupon, on all sums unpaid until the whole of said principal and interest are paid. Said bonds shall be issued and the principal and interest thereof shall be pard under and in pursuance of the Improvement Act of 1911, and amendments thereto.

That the contemplated work and improvement hereinbefore mentioned is in the opinion of said Common Council of more than local and ordinary public benefit, and the expenses of such work and improvement are made chargeable upon the district hereinafter described, and said Common Council does hereby declare said district to be the district benefited by said work and improvement, and to be assessed to pay the costs and expenses thereof. Said district is described as follows, to-wit: All that real property in the said City of San Diego included within the exterior boundary lines of said district, as shown upon that certain plat No. 1058, indicating the exterior boundary lines of such district, which plat, approved by the Common Council, is on file in the Office of the City Engineer of said City; excepting therefrom all public streets, roads, alleys, avenues and highways. Reference is hereby made to said plat for a particular description of such district.

NOTICE IS HEREBY GIVEN, that on Monday, the 12th day of December, 1927, at 10:00 o'clock A.M., in the Council Chamber of the City Hall of said The City of San Diego, any and all persons having any objections to the proposed work or improvement, or to the modified grade to which said work is to be done, may appear before said Common Council and show cause why said proposed improvement should not be carried out in accordance with this Resolution.

That the Clerk of said City be, and he is hereby directed to cause this Resolution of Intention to be published twice in the Evening Tribune, a daily newspaper published and circulated in said City, and hereby designated for that purpose by the Common Council.

That the Street Superintendent of said City shall, after the adoption of this Resolution of Intention, cause to be conspicuously posted along the line of said contemplated work or improvement, at not more then three hundred feet in distance apart, but not less than three in all, notices of the passage of this Resolution of Intention, and when the work to be done is only upon an entire crossing or intersection, or any part thereof, he shall cause such notices to be conspicuously posted in front of each quarter block or irregular block liable to be assessed, and when the work is chargeable upon a district, he shall cause such notices to be conspicuously posted upon all open Streets within such district at not more than three hundred feet in distance apart on each Street so posted; all in the time, form and manner required by law; and thereupon said Superintendent of Streets shall cause to be filed in the Office of the City Clerk of said City, an affidavit showing the posting of said notices of improvement.

The Common Council does not deem it advisable that the Clerk mail copies of the notice of Improvement to owners or reputed owners, and he is not required to mail the same.

All of the herein proposed work shall be done in pursuance of an Act of the Legislature of the State of California, designated as the "Improvement Act of 1911", approved April 7. 1911, and amendments thereto.

Passed and adopted by the said common council of the said City of San Diego, California, this 44th day of November, 1927, by the following vote, to-wit: AYES-Councilmen Bruschi, Dowell, Maire, McMullen and Seifert NOES-None ABSENT-None

HARRY C. CLARK

President of the Common Council of the City of San Diego, California.

I HEREBY CERTIFY that the above and foregoing Resolution of Intention was passed by the Common Council of the said City of San Diego, at the time and by the vote above stated. ALLEN H. WRIGHT City Clerk of the City of San Diego, California, and Ex-Officio (SEAL) (SEAL) Clerk of the Common Council of the City of San Diego. By CLARK M. FOOTE, JR., Deputy.

# RESOLUTION OF INTENTION NO. 43584

KEARNEY AVENUE, SIGSBEE STREET, N STREET, 18TH STREET

AND 19TH STREET.

RESOLVED that it is the intention of the Common Council of the City of San Diego, California, to order the following work to be done and improvement to be made in said City, to-wit:

That portions of KEARNEY AVENUE, in said City, between the northwesterly line of Sicard Street and the northwesterly termination of said Kearney Avenue in N Street and 18th Street, be paved with a Portland cement concrete pavement, and that cement concrete curbs, cement concrete sidewalks, cement concrete curb inlets and appurtenances, cement concrete culvert, connections, fittings and appurtenances, cast iron water main, connections, fittings and appurtenances, and cast iron gate valves, valve boxes and covers be constructed therein;

That portions of SIGSBEE STREET, in said City, between the northeasterly line of Logan Avenue and the southline of Sherman's Addition, be paved with a Portland cement concrete pavement, and that cement concrete curbs, cement concrete sidewalks, cement conctete curb inlets and appurtenances, cement concrete culverts, connections, fittings and appurtenances, cast iron water main, connections, fittings, and appurtenances, and cast iron gate valves, valve boxes and covers be constructed therein; That portions of N STREET, in said City, between the easterly line of 18th Street and a line drawn parallel to and distant 40 feet east from the east line of 18th Street, be paved with a Portland cement concrete pavement (excepting that portion of said N Street required by law to be kept in order or repair by the San Diego and Arizona Railway Company having tracks thereon);

That the said work hereinabove described on N STREET, between the east line of 18th Street and a line drawn parallel to and distant 40 feet east from the east line of 18th Street, shall be done to the modified grade shown and indicated upon the plans and profiles on file in the Office of the City Clerk of said City, and hereinafter referred to; and reference is hereby made to said plans and profiles for the description of the grade at which the work is to be done.

That portions of 18TH STREET, in said City, between the south line of Imperial Avenue and the northwesterly production of the southwesterly line of Kearney Avenue, be paved with a Portland cement concrete pavement, (excepting that portion of said 18th Street required by law to be kept in order or repair by the San Diego and Arizona Railway Company having tracks thereon), and that cement concrete curbs, cement concrete sidewalks, and cement concrete sewer laterals and appurtenances be constructed therein;

That the said work hereinabove described on 18TH STREET, between a line drawn parallel to and distant 25 feet north from the north line of N Street and the northwesterly production of the southwesterly line of Kearney Avenue, shall be done to the modified grade shown and indicated upon the plans and profiles on file in the Office of the City Clerk of said City, and hereinafter referred to; and reference is hereby made to said plans and profiles for the description of the grade at which the work is to be done.

That portions of 19TH STREET, in said City, between the south line of Imperial Avenue and the south line of Sherman's Addition, be paved with a Portland cement concrete pavement (excepting that portion of said 19th Street required by law to be kept in order or repair by the San Diego and Arizona Railway Company having tracks thereon), and that cement concrete curbs, cement concrete sidewalks, cement concrete sewer main, connections, fittings and appurtenances, cement concrete dead end, cement concrete sewer laterals and appurtenances, cast iron water main, connections, fittings and appurtenances, and copper water service connections and appurtenances be constructed therein;

That the said work hereinabove described on 19TH STREET, between a line drawn parallel to and distant 50 feet north from the north line of N Street and the south line of Sherman's Addition, shall be done to the modified grade shown and indicated upon the plans and profiles on file in the Office of the City Clerk of said City, and hereinafter referred to; and reference is hereby made to said plans and profiles for the description of the grade at which the work is to be done.

All of the said work hereinbefore generally described shall be constructed in the manner, at the locations, within the limits, of the materials, and of the dimensions as shown upon and in accordance with the plans, profiles, drawings, typical cross-sections and specifications therefor contained in Document No. 214536, on file in the Office of the City Clerk of said City, and copies of which are on file in the Office of the City Engineer of said City, and by this reference thereto all said plans, profiles, drawings, typical cross-sections and specifications are made a part hereof.

The said Common Council hereby determines and declares that serial bonds shall be issued to represent each assessment of twenty-five dollars or more remaining unpaid after the full expiration of thirty days from the date of the warrant, to represent the expenses of said work and improvement. Said serial bonds shall extend over a period of nine years from the second day of January next succeeding the fifteenth day of the next November following their date, and an even annual proportion of the principal sum thereof shall be payable by coupon on the second day of January every year after the fifteenth day of the next November following their date until the whole is paid. Said bonds shall bear interest at the rate of seven per cent. per annum, interest payable semi-annually by coupon, on all sums unpaid until the whole of said principal and interest are paid. Said bonds shall be issued and the principal and interest thereof shall be paid under and in pursuance of the Improvement Act of 1911, and amendments thereto.

That the contemplated work and improvement hereinbefore mentioned is in the opinion of said Common Council of more than local and ordinary public benefit, and the expenses of such work and improvement are made chargeable upon the district hereinafter described, and said Common Council does hereby declare said district to be the district benefited by said work and improvement, and to be assessed to pay the costs and expenses thereof. Said district is described as follows, to-wit: All that real property in the said City of San Diego included within the exterior boundary lines of said district, as shown upon that certain plat No. 952, indicating the exterior boundary lines of such district, which plat, approved by the Common Council, is on file in the Office of the City Engineer of said City; excepting therefrom all public streets, roads, alleys, avenues and highways, Reference is hereby made to said plat for a particular description of such district.

NOTICE IS HEREBY GIVEN, that on Monday, the 12th day of December, 1927, at 10:00 o'clock A.M., in the Council Chamber of the City Hall of said The City of San Diego, any and all persons having any objections to the proposed work or improvement, or to the modified grade to which said work is to be done, may appear before said Common Council and show cause why said proposed improvement should not be carried out in accordance with this Resolution. That the Clerk of said City be, and he is hereby directed to cause this Resolution of Intention to be published twice in the Evening Tribune, a daily newspaper published and circulated in said City, and here by designated for that purpose by the Common Council. That the Street Superintendent of said City shall, after the adoption of this Resolution of Intention, cause to be conspicuously posted along the line of said contemplated work or improvement, at not more than three hundred feet in distance apart, but not less than three in all, notices of the passage of this Resolution of Intention, and when the work to be done is only upon an entire crossing or intersection, or any part thereof, he shall cause such notices to be conspicuously posted in front of each quarter block or irregular block liable to be assessed, and when the work is chargeable upon a district, he shall cause such notices to be conspicuously posted upon all open Streets within such district at not more than three hundred feet in distance apart on each Street so posted; all in the time, form and manner required by law; and thereupon said Superintendent of Streets shall cause to be filed in the Office of the City Clerk of said City, an affidavit showing the posting of said notices of improvement.

The Common Council does not deem it advisable that the Clerk mail copies of the notice of improvement to owners or reputed owners, and he is not required to mail the same.

All of the herein proposed work shall be done in pursuance of an Act of the Legislature of the State of California, designated as the "Improvement Act of 1911", approved April 7, 1911, and amendments thereto.

Passed and adopted by the said Common Council of the said City of San Diego, California, this 14th day of November, 1927, by the following vote, to-wit: AYES-Councilmen Bruschi, Dowell, Maire, McMullen and Seifert NOES-None

ABSENT-None

HARRY C. CLARK

President of the Common Council of the City of San Diego, California.

I HEREBY CERTIFY that the above and foregoing Resolution of Intention was passed by the Common Council of the said City of San Diego, at the time and by the vote above stated. ALLEN H. WRIGHT City Clerk of the City of San Diego, California, and Ex-Officio Clerk of the Common Council of the City of San Diego. (SEAL) By CLARK M. FOOTE, JR., Deputy. RESOLUTION OF INTENTION NO. 43585 BARR AVENUE, GOLDFINCH STREET AND HAWK STREET. RESOLVED that ite is the intention of the Common Council of the City of San Diego, California, to order the following work to be done and improvement to be made in said City, to-wit: That portions of BARR AVENUE, in said City, between the east line of Hawk Street and the southerly production of the easterly line ofnGoldfinch Street, be graded, and paved with a Portland cement concrete pavement, and that cement concrete curbs, cement concrete sidewalks, cement concrete sewer main, connections, fittings and appurtenances, cement concrete manholes, connections, fittings and appurtenances, cast iron water main, connections, fittings and appurtenances, cast iron gate valves, valve boxes and covers, and copper water service connections and appurtenances be constructed therein; That portions of GOLDFINCH STREET, in said City, between the north line of Barr Avenue and a line drawn parallel to and distant 360 feet north from the north line of Barr Avenue, be graded, and paved with a Portland cement concrete pavement, and that cement concrete curbs, cement concrete sidewalks, cement concrete curb inlets and appurtenances, cor-rugated iron pipe culvert, connections, fittings and appurtenances, cast iron water main, connections, fittings and appurtenances, cast iron fire hydrants, connections, fittings and appurtenances, and copper water service connections and appurtenances be constructed therein That cement concrete sidewalks, and cast iron water main, connections, fittings and appurtenances be constructed in portions of HAWK STREET, in said City, between the westerly production of the north and south lines of Barr Avenue. All of the said work hereinbefore generally described shall be constructed in the nammer, at the locations, within the limits, of the materials, and of the dimensions as shown upon and in accordance with the plans, profiles, drawings, typical cross-sections and specifications therefor contained in Document No. 214449, on file in the Office of the City Clerk of said City, and copies of which are on file in the Office of the City Engineer of said City, and by this reference thereto all said plans, profiles, drawings, typical cross-sections and specifications are made a part hereof. The said Common Council hereby determines and declares that serial bonds shall be issued to represent each assessment of twenty-five dollars or more remaining unpaid after the full expiration of thirty days from the date of the warrant, to represent the expenses of said work and improvement. Said serial bonds shall extend over a period of nine years from the second day of January next succeeding the fifteenth day of the next November following their date, and an even annual proportion of the principal sum thereof shall be payable by coupon on the second day of January every year after the fifteenth day of the next November following their date until the whole is paid. Said bonds shall bear interest at the rate of seven per cent. per annum, interest payable semi-annually by coupon, on all sums unpaid until the whole of said principal and interest are paid. Said bonds shall be issued and the principal and interest thereof shall be paid under and inpursuance of the Improvement Act of 1911, and amendments thereto. That the contemplated work and improvement hereinbeforementioned is in the opinion of said Common Council of more than local and ordinary public benefit, and the expenses of such work and improvement are made chargeable upon the district hereinafter described, and said Common Council does hereby declare said district to be the district benefited by said work and improvement, and to be assessed to pay the costs and expenses thereof. Said distric is described as follows, to-wit: All that real property in the said City of San Diegoincluded within the exterior boundary lines of said district, as shown upon that certain plat No. 1165, indicating the exterior boundary lines of such district, which plat, approved by the Common Council, is on file in the Office of the City Engineer of said City; excepting therefrom all public streets, roads, alleys, avenues and highways. Reference is hereby made to said plat for a particular description of such district. NOTICE IS HEREBY GIVEN, that on Monday, the 12th day of December, 1927, at 10:00 o'clock A.M. in the Council Chamber of the City Hall of said the City of San Diego, any and all persons having any objections to the proposed work or improvement Amay appear before said

Common Council and show cause why said proposed improvement should not be carried out in accordance with this Resolution. That the Clerk of said City be, and he is hereby directed to cause this Resolution of Intention to be published twice in the Evening Tribune, a daily newspaper published and circulated in said City, and hereby designated for that purpose by the Common Council.

That the Street Superintendent of said City shall, after the adoption of this Resolution of Intention, cause to be conspicuously posted along the line of said contemplated work or improvement, at not more than three hundred feet in distance apart, but not less than three in all, notices of the passage of this Resolution of Intention, and when the work to be done is only upon an entire crossing or intersection, or any part thereof, he shall cause such notices to be conspicuously posted in front of each quarter block or irregular block liable to be assessed, and when the work is chargeable upon a district, he shall cause such notices to be conspicuously posted upon all open streets within such district at not more than three hundred feet in distance apart on each Street so posted; all in the time, form and manner required by law; and thereupon said Superintendent of Streets shall cause to be filed in the Office of the City Clerk of said City, an affidavit showing the posting of said notices of improvement.

The Common Council does not deem it advisable that the Clerk mail copies of the Notice of Improvement to owners or reputed owners, and he is not required to mail the same.

All of the herein proposed work shall be done in pursuance of an Act of the Legislature of the State of California, designated as the "Improvement Act of 1911," approved April 7, 1911, and amendments thereto.

Passed and adopted by the said Common Council of the said City of San Diego, California, this 14th day of November, 1927, by the following vote, to-wit: AYES-Councilmen Bruschi, Dowell, Maire, McMullen and Seifert NOES-None ABSENT-None

## HARRY C. CLARK

President of the Common Council of the City of San Diego, California. I HEREBY CERTIFY that the above and foregoing Resolution of Intention was passed by the Common Council of the said City of San Diego, at the time and by the vote above stated. ALLEN H. WRIGHT (SEAL) City Clerk of the City of San Diego, California, and Ex-Officio

Clerk of the Common Council of the City of San Diego.

By CLARK M. FOOTE, JR., Deputy.

RESOLUTION OR INTENTION NO. 43586 ALLEN IN BLOCK 476, SUBDIVISION OF PART OF THE EAST ONE-HALF OF PUEBLO LOT 1122.

RESOLVED that it is the intention of the Common Council of the City of San Diego, California, to order the following work to be done and improvement to be made in said City, to-wit:

That the ALLEY IN BLOCK 476, SUBDIVISION OF PART OF THE EAST ONE-HALF OF PUEBLO LOT 1122, in said City, between the east line of Goldfinch Street and the west line of Eagle Street be graded, and paved with a Portland cement concrete pavement, and that cement concrete catchbasin and appurtenances, cement concrete culvert, connections, fittings and appurtenances, and cast iron water main, connections, fittings and appurtenances be constructed therein.

All of the said work hereinbefore generally described shall be constructed in the manner, at the locations, within the limits, of the materials, and of the dimensions as shown upon and in accordance with the plans, profiles, drawings, typical cross-sections and specifications therefor contained in Document No. 214446, on file in the Office of the City Clerk of said City, and copies of which are on file in the Office of the City Engineer of said City, and by this reference thereto all said plans, profiles, drawings, typical cross-sections and specifications are made a part hereof.

The said Common Council hereby determines and declares that serial bonds shall be issued to represent each assessment of twenty-five dollars or more remaining unpaid after the full expiration of thirty days from the date of the warrant, to represent the expenses of said work and improvement. Said serial bonds shall extend over a period of nine years from the second day of January next-succeeding the fifteenth day of the next November following their date, and an even annual proportion of the principal sum thereof shall be payable by coupon on the second day of January every year after the fifteenth day of the next November following their date until the whole is paid. Said bonds **sh**all bear interest at the rate of seven per cent. per annum, interest payable semi-annually by coupon, on all sums unpaid until the whole of said principal and interest are paid. Said bonds shall be issued and the principal and interest thereof shall be paid under and in pursuance of the Improvement Act of 1911, and amendments thereto.

That the contemplated work and improvement hereinbefore mentioned is in the opinion of said Common Council of more than local and ordinary public benefit, and the expenses of such work and improvement are made chargeable upon the district hereinafter described, and said Common Council does hereby declare said district to be the district benefited by said work and improvement, and to be assessed to pay the costs and expenses thereof. Said district is described as follows, to-wit: All that real property in the said City of San Diego included within the exterior boundary lines of said district, as shown upon that certain plat No. 1086, indicating the exterior boundary lines of such district, which plat, approved by the Common Council, is on file in the Office of the City Engineer of said City; excepting therefrom all public Streets, roads, alleys, avenues and highways. Reference is hereby made to said plat for a particular description of such district.

said plat for a particular description of such district. NOTICE IS HEREBY GIVEN, that on Monday, the 12th day of December, 1927, at 10:00 o'clock A.M., in the Council Chamber of the City Hall of said the City of San Diego, any and all persons having any objections to the proposed work or improvement may appear before said Common Council and show cause why said proposed improvement should not be carried out in accordance with this Resolution.

That the Clerk of said City be, and he is hereby directed to cause this Resolution of Intention to be published twice in the Evening Tribune, a daily newspaper published and circulated in said City, and hereby designated for that purpose by the Common Council.

That the Street Superintendent of said City shall, after the adoption of this Resolution of Intention, cause to be conspicuously posted along the line of said contemplated work or improvement, at not more than three hundred feet in distance apart, but not less than three in all, notices of the passage of this Resolution of Intention, and when the work to be done is only upon an entire crossing or intersection, or any part thereof, he shall cause such notices to be conspicuously posted in front of each quarter block or irregular block liable to be assessed, and when the work is chargeable upon a district, he shall cause such notices to be conspicuously posted upon all open Streets within such district at not more than three hundred feet in distance apart on each Street so posted; all in the time, form and manner required by law; and thereupon said Superintendent of Streets shall cause to be filed in the Office of the City Clerk of said City, an affidavit showing the posting of said notices of improvement.

The Common Council does not deem it advisable that the Clerk mail copies of the Notice of Improvement to owners or reputed owners, and he is not required to mail the same.

All of the herein proposed work shall be done in pursuance of an Act of the Legislature of the State of California, designated as the "Improvement Act of 1911," approved April 7, 1911, and amendments thereto.

Passed and adopted by the said Common Councilof the said City of San Diego, California, this 14th day of November, 1927, by the following vote, to-wit: AYES-Councilmen Bruschi, Dowell, Maire, McMullen and Seifert NOES-None ABSENT-None HARRY C. CLARK

President of the Common Council of the City of San Diego, California. I HEREBY CERTIFY that the above and foregoing Resolution of Intention was passed by the Common Council of the said City of San Diego, at the time and by the vote above stated. ALLEN H. WRIGHT City Clerk of the City of San Diego, California, and Ex-Officio Clerk of the Common Council of the City of San Diego.

By CLARK M. FOOTE, JR.,

Deputy.

# RESOLUTION OF INTENTION NO. 43587 38TH STREET.

RESOLVED that it is the intention of the Common Council of the City of San Diego, California, to order the following work to be done and improvement to be made in said City, to-wit:

That portions of 38TH STREET, in said City, between the southerly line of Monroe Avenue and the northerly line of El Cajon Avenue, be paved with a two-inch asphalt concrete wearing surface laid upon a four-inch asphalt concrete base, and that cement concrete curbs, cement concrete sidewalks, cast iron water main, connections, fittings and appurtenances, cast iron gate valves, valve boxes and covers, cast iron fire hydrants, connections, fittings and appurtenances, and copper water service connections and appurtenances be constructed therein. All of the said work hereinbefore generally described shall be constructed in the manner, at the locations, within the limits, of the materials, and of the dimensions as shown upon and in accordance with the plans, profiles, drawings, typical cross-sections and specifications therefor contained in Document No. 214445, on file in the Office of the City Clerk of said City, and copies of which are on file in the Office of the City Engineer of said City, and by this reference thereto all said plans, profiles, drawings, typical cross-sections and specifications are made a part hereof.

The said common Council hereby determines and declares that serial bonds shall be issued to represent each assessment of twenty-five dollars or more remaining unpaid after the full expiration of thirty days from the date of the warrant, to represent the expenses of said work and improvement. Said serial bonds shall extend over a period of nine years from the second day of January next succeeding the fifteenth day of the next November follow ing their date, and an even annual proportion of the principal sum thereof shall be payable by coupon on the second day of January every year after the fifteenth day of the next November following their date until the whole is paid. Said bonds shall bear interest at the rate of seven per cent. per annum, interest payable semi-annually by coupon, on all sums unpaid until the whole of said principal and interest are paid. Said bonds shall be issued and the principal and interest thereof shall be paid under and in pursuance of the Improvement Act of 1911, and amendments thereto.

That the contemplated work and improvement hereinbefore mentioned is in the opinion of said Common Council of more than local and ordinary public benefit, and the expenses of such work and improvement are made chargeable upon the district hereinafter described, and said Common Souncil does hereby declare said district to be the district benefited by said work and improvement, and to be assessed to pay the costs and expenses thereof. Said district is described as follows, to-wit: All that real property in the said City of San Diego included within the exterior boundary lines of said district, as shown upon that certain plat No. 1132, indicating the exterior boundary lines of such district, which plat, approved by the Common Council, is on file in the office of the City Engineer of said City; excepting therefrom all public streets, roads, alleys, avenues and highways. Reference is hereby made to said plat for a particular description of such district.

NOTICE IS HEREBY GIVEN, that on Monday, the 12th day of December, 1927, at 10:00 o'clock A.M., in the Council Chamber of the City Hall of said the City of San Diego, any and all persons having any objections to the proposed work or improvement may appear before said Common Council and show cause why said proposed improvement should not be carried out in accordance with this Resolution.

That the Clerk of said City be, and he is hereby directed to cause this Resolution of Intention to be published twice in the Evening Tribune, a daily newspaper published and circulated in said City, and hereby designated for that purpose by the Common Council.

That the Street Superintendent of said City shall, after the adoption of this Resolution of Intention, cause to be conspicuously posted along the line of said contemplated work or improvement, at not more than three hundred feet in distance apart, but not less than three in all, notices of the passage of this Resolution of Intention, and when the work to be done is only upon an entire crossing or intersection, or any part thereof, he shall cause such notices to be conspicuously posted in front of each quarter block or irregular block liable to be assessed, and when the work is chargeable upon a district, he shall cause such notices to be conspicuously posted upon all open Streets within such district at not more then three hundred feet in distance apart on each Street so posted; all in the time, form and manner required by law; and thereupon said Superintendent of Streets shall cause to be filed in the Office of the City Clerk of said City, an affidavit showing the posting of said notices of improvement.2

The Common Council does not deem it advisable that the Clerk mail copies of the Notice of Improvement to owners or reputed owners, and he is not required to mail the same,

All of the herein proposed work shall be done in pursuance of an Act of the Legislature of the State of California, designated as the "Improvement Act of 1911," approved April 7, 1911, and amendments thereto.

Passed and adopted by the said Common Council of the said City of San Diego, California, this 14th day of November, 1927, by the following vote, to-wit: AYES-Councilmen Bruschi, Dowell, Maire, McMullen and Seifert NOES-None ABSENT-None

HARRY C. CLARK President of the Common Gouncil of the City of San Diego, California. I HEREBY CERTIFY that the above and foregoing Resolution of Intention was passed by the Common Council of the said City of San Diego, at the time and by the vote above stated. ALLEN H. WRIGHT City Clerk of the City of San Diego. Colifornia and Fra Officia

(SEAL)

City Clerk of the City of San Diego, California, and Ex-Officio Clerk of the Common Council of the City of San Diego. By CLARK M. FOOTE, JR.,

Deputy.

#### RESOLUTION OF INTENTION NO. 43588 J STREET.

RESOLVED that it is the intention of the Common Council of the City of San Diego, California, to order the following work to be done and improvement to be made in said City, to-wit:

That portions of J STREET, in said City, between the west line of 26th Street and the west line of 25th Street, be paved with a Portland cement concrete pavement, and that cement concrete culverts, connections, fittings and appurtenances, cast iron water main, connections, fittings and appurtenances, cast iron gate valves, valve boxes and covers, and copper water service connections and appurtenances be constructed therein.

All of the said work hereinbefore generally described shall be constructed in the manner, at the locations, within the limits, of the materials, and of the dimensions as shown upon and in accordance with the plans, profiles, drawings, typical cross-sectiona and specifications therefor contained in Document No. 214447, on file in the Office of the City Clerk of said City, and copies of which are on file in the office of the City Engineer of said City, and by this reference thereto all said plans, profiles, drawings, typical cross-sections and specifications are made a part hereof.

The said Common Council hereby determines and declares that serial bonds shall be issued to represent each assessment of twenty-five dollars or more remaining unpaid after the full expiration of thirty days from the date of the warrant, to represent the expenses of said work and improvement. Said serial bonds shall extend over a period of nine years from the second day of January next succeeding the fifteenth day of the next November following their date, and an even annual proportion of the principal sum thereof shall be payable by coupon on the second day of January every year after the fifteenth day of the next November following their date until the whole is paid. Said bonds shall bear interest at the rate of seven per cent. per annum, interest payable semi-annually by coupon, on all sums unpaid until the whole of said principal and interest are paid. Said bonds shall be issued and the principal and interest thereof shall be paid under and in pursuance of the Improvement Act of 1911, and amendments thereto.

That the contemplated work and improvement hereinbefore mentioned is in the opinion of said Common Council of more than local and ordinary public benefit, and the expenses of such work and improvement are made chargeable upon the district hereinafter described, and said Common Council does hereby declare said district to be the district benefited by said work and improvement, and to be assessed to pay the costs and expenses thereof. Said district is described as follows, to-wit: All that real property in the said City of San Diego included within the exterior boundary lines of said district, as shown upon that certain plat No. 1142, indicating the exterior boundary lines of such district, which plat, approved by the Common Council, is on file in the office of the City Engineer of said City; excepting therefrom all public Streets, roads, alleys, avenues and highways. Reference is hereby made to said plat for a particular description of such district.

NOTICE IS HEREBY GIVEN, that on Monday, the 12th day of December, 1927, at 10:00 o'clock A.M., in the Council Chamber of the City Hall of said the City of San Diego, any and all persons having any objections to the proposed work or improvement may appear before said Common Council and show cause why said proposed improvement should not be carried out in accordance with this Resolution.

That the Clerk of said City be, and he is hereby directed to cause this Resolution of Intention to be published twice in the Evening Tribune, a daily newspaper published and circulated in said City, and hereby designated for that purpose by the Common Council. That the Street Superintendent of said City shall, after the adoption of this

That the Street Superintendent of said City shall, after the adoption of this Resolution of Intention, cause to be conspicuously posted along the line of said contemplated work or improvement, at not more than three hundred feet in distance apart, but not less than three in all, notices of the passage of this Resolution of Intention, and when the work to be done is only upon an entire crossing or intersection, or any part thereof, he shall cause such notices to be conspicuously posted in front of each quarter block or irregular block liable to be assessed, and when the work is chargeable upon a district, he shall cause such notices to be conspicuously posted upon all open streets within such district at not more than three hundred feet in distance apart on each Street so posted; all in the time, form and manner required by law; ant thereupon said Superintendent of Streets shall cause to be filed in the Office of the City Clerk of said City, an affidavit showing the posting of said notices of improvement.

The Common Council does not deem it advisable that the Clerk mail copies of the Notice of Improvement to owners or reputed owners, and he is not required to mail the same.

All of the herein proposed work shall be done in pursuance of an Act of the Legislature of the State of California, designated as the "Improvement Act of 1911," approved April 7, 1911, and amendments thereto.

April 7, 1911, and amendments thereto. Passed and adopted by the said Common Council of the said City of San Diego, California, this 14th day of November, 1927, by the following vote, to-wit: AYES-Councilmen Bruschi, Dowell, Maire, McMullen and Seifert NOES-None ABSENT-None

HARRY C. CLARK President of the Common Council of the City of San Diego, California. I HEREBY CERTIFY that the above and foregoing Resolution of Intention was passed by the Common Council of the said City of San Diego, at the time and by the vote above stated. ALLEN H. WRIGHT

(SEAL)

City Clerk of the City of San Diego, California, and Ex-Officio Clerk of the Common Council of the City of San Diego.

By CLARK M. FOOTE, JR., Deputy.

# RESOLUTION NO. 43589

BE IT RESOLVED by the Common Council of the City of San Diego, as follows:

That the Diagram of the property affected or benefited by the work of improvement to be done on Siesta Dr., Cajon Way, Madison Ave., 55th St., & Public Rights of Way, grading, in said City of San Diego, as described in Resolution of Intention No. 41336, and to be assessed to pay the expenses thereof, which said diagram has been made by the City Engineer of the City of San Diego, California, pursuant to directions from this Common Council, and which said diagram is dated November 10th, 1927, be, and the same is hereby approved.

And the Clerk of said City is directed at the same time of this approval, to certify the fact and date thereof, and to immediately deliver said diagram so certified to the Superintendent of Streets of said City.

#### RESOLUTION NO. 43590

BE IT RESOLVED by the Common Council of the City of San Diego, as follows: That the Diagram of the property affected or benefited by the work of improvement to be done on Alley Block 61, Amended Map of City Heights, paving, in said City of San Diego, as described in Resolution of Intention No. 41890, and to be assessed to pay the expanses thereof, which said diagram has been made by the City Engineer of the City of San Diego, California, pursuant to directions from this Common Council, and which said diagram is dated November 10th, 1927, bg, and the same is hereby approved.

And the Clerk of said City is directed at the same time of this approval, to certify the fact and date thereof, and to immediately deliver said diagram so certified to the Superintendent of Streets of said City.

RESOLUTION NO. 43591

DIRECTING NOTICE OF FILING OF ASSESSMENT AND OF THE TIME AND PLACE OF HEARING THEREOF.

RESOLVED, by the Common Council of the City of San Diego, California:

That the City Clerk of said City be, and he is hereby, authorized and directed to give notice of the filing by the Superintendent of Streets of said City of his assessment No. 1069, made to cover the costs and expenses of the work done upon Dolphin Place, Abalone Place, Chelsea Avenue, Electric Avenue, Beaumont Avenue, Waverly Avenue, Belevue Avenue, Taft Avenue, Linda Rosa Avenue, Bird Rock Avenue, La Jolla Boulevard, Sea Rose Place, Alleys in Blocks A and B of Resubdivision of Portion of Bird Rock City By the Sea, Forward Street, Midway Street, Colima Street, Crocker Street and Public Rights of Way over Lots 4 and 5, Block J and Lot 1, Block I, of Resubdivision of Portion of Bird Rock City By the Sea, and Lot 16, Block 27, Bird Rock Addition in said City, under Resolution of Intention No. 39938, adopted December 13, 1926, by said Council and also of the time and the place, to be therein fixed by said Clerk, when all persons interested in said work or assessment will be heard by said Common Council, by posting, mailing and publishing such notice in manner and form required by law, requiring all persons interested therein and feeling aggrieved thereby, to file in writing their appeals therefrom, prior to the day fixed for said hearing. Such notice shall be published twice in the EVENING TRIBUNE, a newspaper published and circulated daily in said City (except Sunday) and hereby designated for that purpose. The first publication of such notice shall be not less than fifteen (15) days before the time fixed for such hearing.

> R E S O L U T I O N NO. 43592 DIRECTING NOTICE OF FILING OF ASSESSMENT AND OF THE TIME AND PLACE OF HEARING THEREOF.

RESOLVED, by the Common Council of the City of San Diego, California: That the City Clerk of said City be, and he is hereby, authorized and directed to give notice of the filing by the Superintendent of Streets of said City of his assessment No. 1072, made to cover the costs and expenses of the work done upon Broadway in said City, under Resolution of Intention No. 41593, adopted May 9, 1927, by **Said** Council and also of the time and the place, to be therein fixed by said Clerk, when all persons interested in said work or assessment will be heard by said Common Council, by posting, mailing and publishing such notice in manner and form required by law, requiring all persons interested therein and feeling aggrieved thereby, to file in writing their appeals therefrom, prior to the day fixed for said hearing. Such notice shall be published twice in the EVENING TRIBUNE, a newspaper published and circulated daily in said City (except Sunday) and hereby designated for that purpose. The first publication of such notice shall be not less than fifteen (15) days before the time fixed for such hearing.

# R E S O L U T I O N NO. 43593 DIRECTING NOTICE OF FILING OF ASSESSMENT AND OF THE TIME AND PLACE OF HEARING THEREOF.

RESOLVED, by the Common Council of the City of San Diego, California: That the City Clerk of said City be, and he is hereby, authorized and directed to give notice of the filing by the Superintendent of Streets of said City of his assessment No. 1073, made to cover the costs and expenses of the work done upon Alley, Block 17, University Heights and Referee's Partition Map of East One-Half of Pheblo Lot 1110 in said City, under Resolution of Intention No. 41749, adopted May 23, 1927, by said Council and also of the time and the place, to be therein fixed by said Clerk, when all persons interested in said work or assessment will be heard by said Common Council, by posting, mailing and publishing such notice in manner and form required by law, requiring all persons interested therein and feeling aggrieved thereby, to file in writing their appeals therefrom, prior to the day fixed for said hearing. Such notice shall be published twice in the EVENING TRIBUNE, a newspaper published and circulated daily in said City (except Sunday) and hereby designated for that purpose. The first publication of such notice shall be not less than fifteen (15) days/before the time fixed for such hearing.

> R E S O L U T I O N NO. 43594 DIRECTING NOTICE OF FILING OF ASSESSMENT AND OF THE TIME AND PLACE OF HEARING THEREOF.

RESOLVED, by the Common Council of the City of San Diego, California: That the City Clerk of said City be, and he is hereby, authorized and directed to give notice of the filing by the Superintendent of Streets of said City of his assessment No. 1071, made to cover the costs and expenses of the work done upon Ohio Street in said City, under Resolution of Intention No. 42448, adopted July 25, 1927, by said Council and also of the time and the place, to be therein fixed by said Clerk, when all persons interested in said work or assessment will be heard by said Common Council, by posting, mailing and publishing such notice in manner and form required by law, requiring all persons interested therein and feeling aggrieved thereby, to file in writing their appeals therefrom, prior to the day fixed for said hearing. Such notice shall be published twice in the EVENING TRIBUNE, a newspaper published and circulated daily in said City (except Sunday) and hereby designated for that purpose. The first publication of such notice shall be not less than fifteen (15) days before the time fixed for such hearing.

> R E S O L U T I O N NO. 43595 DIRECTING NOTICE OF FILING OF ASSESSMENT AND OF THE TIME AND PLACE OF HEARING THEREOF.

RESOLVED, by the Common Council of the City of San Diego, California:

That the City Clerk of said City be, and he is hereby, authorized and directed to give notice of the filing by the Superintendent of Streets of said City of his assessment No. 1070, made to cover the costs and expenses of the work done upon Elliott Street and Rosecrans Street in said City, under Resolution of Intention No. 41750, adopted May 23, 1927, by said Council and also of the time and the place, to be therein fixed by said Clerk, when all persons interested in said work or assessment will be heard by said Common Council, by posting, mailing and publishing such notice in manner and form required by law, requiring all persons interested therein and feeling aggrieved thereby, to file in writing their appeals therefrom, prior to the day fixed for said hearing. Such notice shall be published twice in the EVENING TRIBUNE, a newspaper published and circulated daily in said City (except Sunday) and hereby designated for that purpose. The first publication of such notice shall be not less than fifteen (15) days before the time fixed for such hearing.

# RESOLUTION NO. 43596

BE IT RESOLVED by the Common Council of the City of San Diego, as follows: That the City Engineer is hereby directed to furnish the Common Council with a diagram of the property affected and benefited by the work and improvement on Alley Block 74, University Heights, paving, as particularly described in Resolution of Intention No. 42613, and to be assessed to pay the expenses thereof.

# RESOLUTION NO. 43597

BE IT RESOLVED by the Common Council of the City of San Diego, as follows:

That the City Engineer is hereby directed to furnish the Common Council with a diagram of the property affected and benefited by the work and improvement on Spruce Street, Ibis Street and State Street, paving, as particularly described in Resolution of Intention No. 42524 and to be assessed to pay the expenses thereof.

BE IT RESOLVED by the Common Council of the City of San Diego, as follows: That a majority of the members of the Common Council of the City of San Diego, be, and they are hereby authorized to execute that certain Agreement between the City of San Diego and the Great Western Improvement Company; wherein and whereby The City of San Diego licenses said Company to construct and maintain a wire fence revetment for the protection of the property belonging to said Great Western Improvement Company along the banks of the San Vicente Creek, over and across the southeast quarter of the southeast quarter of Section 36, Township 14, south, Range 1 West, S.B.M., in the County of San Diego, State of California.

# RESOLUTION NO. 43599

BE IT RESOLVED by the Common Council of the City of San Diego, as follows: That the City Clerk of said City be, and he is hereby authorized and directed to file of record in the Office of the County Recorder of San Diego County, California, that certain Grant deed dated October 10th, 1926, wherein and whereby James W. Smith and Jennie E. Smith, husband and wife, convey and grant to Beulah Proffer lots 24 and 25, Block 31, of Fairmont Addition to City Heights, in the City of San Diego, County of San Diego, State of California, according to Map thereof No. 1035, filed in the Office of said County Recorder March 8, 1907.

#### RESOLUTION NO. 43600

BE IT RESOLVED by the Common Council of the City of San Diego, as follows: That permission be, and it is hereby granted to Agnes Hurley to tear down a board and batten pent house on the roof of the Little Hotel, at 8045 Jenner Street, and to build in its place a room constructed of wood studs, plastered inside and out with metal lath and plaster, subject to inspection from the Building Department. This property is inside the La Jolla Fire Limits.

# RESOLUTION NO. 43601

BE IT RESOLVED by the Common Council of the City of San Diego, as follows: That the City Auditor be, and he is hereby authorized and directed to issue to the Neighbors of Woodcraft, c/o Harriet A. Young, 4168 - 30th Street, a free license to conduct a Rummage Sale at 3096 National Avenue, on November 11th, 12th and 14th, 1927.

# RESOLUTION NO. 43602

BE IT RESOLVED by the Common Council of the City of San Diego, as follows: That the City Auditor be, and he is hereby authorized to issue to operators of concessions at Mission Beach special licenses for the six-month period beginning October 15th, 1927 and ending April 14th, 1928, of \$15.00 for the period mentioned.

# RESOLUTION NO. 43603

BE IT RESOLVED by the Common Council of the City of San Diego, as follows: That permission be, and it is hereby granted to the San Diego Firemen's Relief Association to carry banners on private cars advertising the 18th Annual Ball for the San Diego Firemen's Relief Association and Pension Funds, which will be held at Mission Beach on November 23rd, 1927.

## RESOLUTION NO. 43604

BE IT RESOLVED by the Common Council of the City of San Diego, as follows: That permission be, and it is hereby granted to D. A. Loebenstein to subdivide a portion of Pueblo Lot 1286, as petitioned for under Document No. 214535, provided that the Streets of the proposed subdivision are made fifty feet wide instead of forth feet wide.

# RESOLUTION NO. 43605

BE IT RESOLVED by the Common Council of the City of San Diego, as follows: That permission be, and it is hereby granted to D. A. Loebenstein to subdivide a portion of Pueblo Lot 141, as petitioned for under Document No. 214580.

RESOLUTION NO. 43606

BE IT RESOLVED by the Common Council of the City of San Diego, as follows: That Resolution No. 43550, granting H. M. Finch a special building permit on Lots 25 and 26, Block 25, Park Villas, be, and the same is hereby repealed. The Building Inspector is hereby authorized and directed to stop any work now being done under the permit granted by the Resolution mentioned above.

## RESOLUTION NO. 43607

BE IT RESOLVED by the Common Council of the City of San Diego, as follows: Whereas the San Diego Electric Railway Company has submitted for our consideration their application to the Railroad Commission of the State of California for certificate of public convenience and necessity, containing certain proposed changes in fare schedules on the San Diego-El Cajon Stage Line, serving La Mesa and other intermediate points, providing for the consolidation of this line with the existing **electric ra**ilway system, and subject to the general regulation and fare system in effect on the San Diego Electric Railway Company%s system, including provision for universal transfer to other rail and bus lines; and

Whereas, we note that there are two instances of increases in local fares between La Mesa and El Cajon, we consider that these are offset by numerous reductions in fares and the universal transfer privilege; and

Whereas we understand that some time may be saved if the matter may be considered by the Railroad Commission of the State of California, without public hearing, therefore,

BE IT RESOLVED, that the Common Council of the City of San Diego, in regular session assembled, hereby signifies its approbation of the proposed fare schedule and regulations, and recommends to the Railroad Commission of the State of California the granting of the certificate of public convenience and necessity, and authorization of the proposed tariffs, including the zone system of fares with transfer privileges, and

The City Clerk is hereby directed to hand a certified copy of this Resolution to the San Diego Electric Railway Dompany to be used in connection with their application to the Railroad Commission of the State of California.

106

BE IT RESOLVED by the Common Council of the City of San Diego, as follows: That the County Board of Supervisors be, and it is hereby directed to defer opening of bids on Market Street Extension, until the County, City and Improvement District Engineers can confer as to the points raised and suggestions set out in Document No. 214714, on file in the City Clerk's Office.

## R E S O L U T I O N NO. 43609

BE IT RESOLVED by the Common Council of the City of San Diego, as follows: That the City Engineer is hereby directed to furnish this Common Council with plans drawings, typical cross-sections and specifications for the construction of a sewer line on Newton Avenue from Highland Avenue to a point approximately 1200 feet westerly, connecting Highland Square with existing sewer system.

That said City-Engineer is further directed to prepare a plat showing the exterior boundaries of the district of lands in said City to be affected and benefited by, and to be assessed to pay the costs and expenses of said improvement.

# RESOLUTION NO. 43610

BE IT RESOLVED by the Common Council of the City of San Diego, as follows: That permission be, and it is hereby granted to Al Fairbrother, c/o La Jolla Light, to build a temporary shed in the rear of the Office at 1039 Wall Street, of galvanized sheet iron. This property is inside the La Jolla Fire limits.

# RESOLUTION NO. 43611

BE IT RESOLVED by the Common Council of the City of San Diego, as follows: That Perry M. Watt be, and he is hereby appointed a Patrolman in the San Diego Police Department to fill an existing gacancy, as recommended by the Chief of Police in Document No: 214639.

## RESOLUTION NO. 43612

BE IT RESOLVED by the Common Council of the City of San Diego, as follows: That the Pacific Telephone and Telegraph Company, be, and it is hereby directed to place the contemplated pole line on Broadway east of 30th Street in the Alley in Block 95, E. W. Morse's Subdivision.

I HEREBY CEDRTIFY that the above and foregoing is a full, true and correct copy of Resolutions Nos. 43555, 43556, 43557, 43558, 43559, 43560, 43561, 43562, 43563, 43564, 43565, 43566, 43567, 43568, 43569, 43570, 43571, 43572, 43573, 43574, 43575, 43576, 43577, 43578, 43579, 43580, 43581, 43582, 43583, 43584, 43585, 43586, 43587, 43588, 43589, 43590, 43591, 43592, 43593, 43594, 43595, 43596, 43597, 43598, 43599, 43600, 43601, 43602, 43603, 43604, 43605, 43606, 43607, 43608, 43609, 43610, 43611, 43612, of the Resolutions of the City of San Diego, California, as adopted by the Common Council of the said City on the A4th day of November, 1927.

ALLEN H. WRIGHT City Clerk of the City of San Diego, California.

By Kelen m. Willig Deputy.

RESOLUTION NO. 43613 BE IT RESOLVED by the Common Council of the City of San Diego, as follows: That the protest of John L. Ernsting filed in the Office of the City Clerk November 21st, 1927, under Document No. 215025; and the protest of Norine C. Reed, filed in the Office of the City Clerk, November 17th, 1927, under Document No. 214868, each against the work of paving and otherwise improving of CURTIS STREET, DUMAS STREET, ELLIOTT STREET and other Streets, under Resolution of Intention No. 43338, adopted by the Common Council on October 24th, 1927, be, and the said protests are and each of them is hereby overruled.

# RESOLUTION NO. 43614

BE IT RESOLVED by the Common Council of the City of San Diego, as follows: That the plans, drawings, typical cross-sections and specifications for the grading paving and otherwise improving of the ALLEY IN BLOCK 63, AMENDED MAP OF CITY HEIGHTS, between the north line of Landis Street and the south line of Wightman Street, in the City of San Diego, California, as prepared by the City Engineer of said City, and filed in the Office of the City Clerk of said City, October 29, 1927, under Document No. 214149, be, and the same are hereby approved and adopted as the official plans, drawings, typical cross-sections and specifications for doing the said work and making said improvement.

AND BE IT FURTHER RESOLVED, that that certain plat No. 1144, showing the exterior boundaries of the district of lands in said City to be included in the assessment for the improvement of said Alley, within the limits above mentioned, be, and the same is hereby approved; and the City Clerk of said City is hereby directed to file said plat in the Office of the City Engineer of said Gity.

#### RESOLUTION NO. 43615

BE IT RESOLVED by the Common Council of the City of San Diego, as follows:

That the plans, drawings, typical cross-sections and specifications for the improvement of portions of the following named public streets, avenues, place, way, alleys and rightof-way, in said City, topwit: BOUNDARY STREET, 33RD STREET, DWIGHT STREET, FELTON STREET, MYRTLE AVENUE, WIGHTMAN STREET, LANDIS STREET, UPAS STREET, GREGORY STREET, THORN STREET, McKINLEY STREET, NILE STREET, VAN COUVER AVENUE, BOWDITCH PLACE COOPER AVENUE, HALLER STREET, REDWOOD STREET, QUINCE STREET, OLIVE STREET, WABASH AVENUE, ALLEYS IN BLOCKS 57, 58, 60 AND 61, PARK VILLAS, ALLEY IN BLOCK D, ALTADENA, ALLEYS IN BLOCKS 2, 3, 4, 5, 6, 7, 14, 15, 16, 17, 18, 19, 20, 21, as shown on the Amended Map of City Heights, Public Rights-of-Way and UnNamed Public Way, each within the limits and as particularly described and designated upon the said plans, drawings, typical cross-sections and specifications as prepared by the City Engineer of said City and filed in the Office of the City Clerk of said City November 12, 1927, under Document No. 214754, be, and the same are hereby approved and adopted as the Official plans, drawings, typical cross-sections and specifications for doing the said work and making said improvement.

AND BE IT FURTHER RESOLVED, that that certain plat No. 1115, showing the exterior boundaries of the district of lands in said City to be included in the Assessment for the improvement hereinabove referred to, be, and the same is hereby approved; and the City clerk of said City is hereby directed to file said plat in the Office of the City Engineer of said City.

# RESOLUTION NO. 43616

BE IT RESOLVED by the Common Council of the City of San Diego, as follows:

That the plans, drawings, typical cross-sections and specifications for the paving and otherwise improving of E STREET, between the easterly line of 26th Street and the westerly line of 27th Street, in the City of San Diego, California, as prepared by the City Engineer of said City, and filed in the Office of the City Clerk of said City November 12, 1927, under Document No. 214756, be, and the same are hereby approved and adopted as the Official plans, drawings, typical cross-sections and specifications for doing the said work and making said improvement.

AND BE IT FURTHER RESOLVED, that that certain plat No. 1147, showing the exterior boundaries of the district of lands in said City to be included in the assessment for the improvement of said E Street, within the limits above mentioned, be, and the same is hereby approved; and the City Clerk of said City is hereby directed to file said plat in the Office of the City Engineer of said City.

# RESOLUTION NO. 43617

BE IT RESOLVED by the Common Council of the City of San Diego, as follows: That the plans, drawings, typical cross-sections and specifications for the paving and curbing of POLK AVENUE, between the east line of Swift Avenue and the westerly line of 35th Street, in the City of San Diego, California, as prepared by the City Engineer of said City, and filed in the Office of the City Clerk of said City November 12, 1927, under Document No. 214755, be, and the same are hereby approved and adopted as the Official plans, drawings, typical cross-sections and specifications for doing the said work and making said improvement.

AND BE IT FURTHER RESOLVED, that that certain plat No. 1111, showing the exterior boundaries of the district of lands in said City to be included in the assessment for the improvement of said Polk Avenue, within the limits above mentioned, be, and the same is hereby approved; and the City Clerk of said City is hereby directed to file said plat in the Office of the City Engineer of said City.

# RESOLUTION NO. 43618

BE IT RESOLVED by the Common Council of the City of San Diego, as follows: That the plans, drawings, typical cross-sections and specifications for the grading, paving and otherwise improving of WOOLMAN AVENUE, between the northeasterly line of Boundary Street produced southeasterly and the west line of 47th Street, in the City of San Diego, California, as prepared by the City Engineer of said City, and filed in the Office of the City Clerk of said City November 12, 1927, under Document No. 214758, be, and the same are hereby approved and adopted as the Official plans, drawings, typical cross-sections and specifications for doing the said work and making said improvement.

AND BE IT FURTHER RESOLVED, that that certain plat No. 1172, showing the exterior boundaries of the district of lands in said City to be included in the assessment for the improvement of said Woolman Avenue, within the limits above mentioned, be, and the same is hereby approved; and the City Clerk of said City is hereby directed to file said plat in the Office of the City Engineer of said City.

# RESOLUTION OF AWARD NO. 43619

ACHILLES DRIVE, 38TH STREET AND 39TH STREET.

RESOLVED, that the Common Council of the City of San Diego, California, having in open session on the 14th day of November, 1927, opened, examined and publicly declared all sealed proposals or bids for the following work to be done and improvement to be made in said City, to-wit:

All the Street work and improvement described in Resolution of Intention No. 42733, adopted by the Common Council on August 29, 1927, and on file in the Office of the City Clerk of said City, for the paving and otherwise improving of ACHILLES DRIVE, 38TH STREET and 39TH STREET, in the City of San Diego, California, within the limits and as particularly described in said Resolution of Intention.

For a particular description of the work reference is hereby made to said Resolution of Intention.

The costs and expenses of said work and improvement are to be assessed upon the dis-

trict which is more particularly described in said Resolution of Intention.

The said Common Council determined that serial bonds extending over a period of nine years from the second day of January next succeeding the fifteenth day of the next November following their date, bearing interest at the rate of seven per cent. per annum, shall be issued to represent assessments of twenty-five dollars or more for the expenses of said work and improvement, as provided by the Improvement Act of 1911, and amendments thereto. For further particulars, reference is hereby made to said Resolution of Intention. Said Common Council hereby rejects all of said proposals or bids, except the next herein mentioned, and hereby awards the contract for said work or improvement to the lowest, regular. responsible bidder, to-wit: To DAVID H. RYAN at the prices named in his bid, for

published twice in the Evening Tribune, a daily newspaper published and circulated in said City, and hereby designated for that purpose by said Common Council. Passed and adopted by the said Common Council of the said City of San Diego.

California, this 21st day of November, 1927, by the following vote, to-wit: AYES-Councilmen Bruschi, Dowell, Maire, McMullen and Seifert NOES-None

ABSENT-None

HARRY C. CLARK President of the Common Council of the City of San Diego, California.

I HEREBY CERTIFY that the above and foregoing Resolution of Award was passed by the Common Council of the said City of San Diego, at the time and by the vote above stated. ALLEN H. WRIGHT City Clerk of the City of San Diego, California, and Ex-Officio Clerk of the Common Council of the City of San Diego. (SEAL) By CLARK M. FOOTE, JR., Deputy. RESOLUTION OF AWARD NO. 43620 ELLISON PLACE AND PUBLIC RIGHT-OF-WAY. RESOLVED, that the Common Council of the City of San Diego, California, having in open session on the 14th day of November, 1927, opened, examined and publicly declared all sealed proposals or bids for the following work to be done and improvement to be made in said City, to-wit: All the Street work and improvement described in Resolution of Intention No. 42959. adopted by the Common Council September 19, 1927, and on file in the Office of the City Clerk of said City, for the grading and otherwise improving of ELLISON PLACE and PUBLIC Right-of-Way, in said City, within the limits and as particularly described in said Resolution of Intention. For a particular description of the work reference is hereby made to said Resolution of Intention. The costs and expenses of said work and improvement are to be assessed upon the dis trict which is more particularly described in said Resolution of Intention. The said Common Council determined that serial bonds extending over a period of nine years from the second day of January next succeeding the fifteenth day of the next November following their date, bearing interest at the rate of seven per cent. per annum, shall be issued to represent assessments of twenty-five dollars or more for the expenses of said work and improvement, as provided by the Improvement Act of 1911, and amendments thereto. For further particulars, reference is hereby made to said Resolution of Intention. Said Common Council hereby rejects all of said proposals or bids, except the next herein mentioned, and hereby awards the contract for said work or improvement to the lowest regular, responsible bidder, to-wit: To V. A. OLSON at the prices named in his bid, for said work, on file in the Office of the Clerk of said City of San Diego, to-wit: Embankment, per cubic yard, .... 1.40 Type B2 15' curb inlets, EACH, ..... 120.00 Type B2 6' curb inlets, EACH, ..... 70.00 Eighteen-inch corrugated iron pipe culvert, laid, per lineal foot, .... 3.00 Eighteen-inch reinforced concrete pipe culvert, laid, per lineal foot, .... 3.25 be published twice in the Evening Tribune, a daily newspaper published and circulated in said City, and hereby designated for that purpose by said Common Council. Passed and adopted by the said Common Council of the said City of San Diego, California, this 21st day of November, 1927, by the following vote, to-wit: AYES-Councilmen Bruschi, Dowell, Maire, McMullen and Seifert NOES-None ABSENT-None HARRY C. CLARK President of the Common Council of the City of San Diego, California. I HEREBY CERTIFY that the above and foregoing Resolution of Award was passed by the Common Council of the said City of San Diego, at the time and by the vote above stated. ALLEN H. WRIGHT City Clerk of the City of San Diego, California, and Ex-Officio Clerk of the Common Council of the City of San Diego. (SEAL) By CLARK M. FOOTE, JR., Deputy. RESOLUTION OF AWARD NO. 43621 ALABAMA STREET AND MONROE AVENUE. RESOLVED, that the Common Council of the City of San Diego, California, having in open session on the 14th day of November, 1927, opened, examined and publicly declared all sealed proposals or bids for the following work to be done and improvement to be made in said City, to-wit: All the Street work and improvement described in Resolution of Intention No; 42957

Sec. 1

adopted by the Common Council September 19, 1927, and on file in the Office of the City Clerk of said City, for the paving and otherwise improving of ALABAMA STREET and MONROE AVENUE, in

said City, within the limits and as particularly described in said Resolution of Intention.

For a particular description of the work reference is hereby made to said Resolution of Intention.

The costs and expenses of said work and improvement are to be assessed upon the district which is more particularly described in said Resolution of Intention.

The said Common Council determined that serial bonds extending over a period of nine years from the second day of January next succeeding the fifteenth day of the next November following their date, bearing interest at the rate of seven per cent. per annum, shall be issued to represent assessments of twenty-five dollars or more for the expenses of said work and improvement, as provided by the Improvement Act of 1911, and amendments thereto.

 published twice in the Evening Tribune, a daily newspaper published and circulated in said City, and hereby designated for that purpose by said Common Council.

Passed and adopted by the said Common Council of the said City of San Diego, California, this 21st day of November, 1927, by the following vote, to-wit: AYES-Councilmen Bruschi, Dowell, Maire, McMullen and Seifert NOES-None

ABSENT-None

HARRY C. CLARK

President of the Common Council of the City of San Diego. California. I HEREBY CERTIFY that the above and foregoing Resolution of Award was passed by the Common Council of the said City of San Diego, at the time and by the vote above stated. ALLEN H. WRIGHT

> City Clerk of the City of San Diego, California, and Ex-Officio Clerk of the Common Council of the City of San Diego.

(SEAL)

By CLARK M. FOOTE, JR.,

Deputy.

## RESOLUTION OF AWARD NO. 43622

ORNAMENTAL LIGHTING SYSTEM ON THIRD STREET.

RESOLVED, that the Common Council of the City of San Diego, California, having in open session on the 14th day of November, 1927, opened, examined and publicly declared all sealed proposals or bids for the following work to be done and improvement to be made in said City, to-wit:

All the improvement described in Resolution of Intention No. 42961 adopted by the Common Council, September 19, 1927, and on file in the Office of the City Clerk of said City, for the construction and installation of an ORNAMENTAL LIGHTING SYSTEM ON THIRD STREET, in said City, within the limits and as particularly described in said Resolution of Intention.

For a particular description of the work reference is hereby made to said Resolution of Intention.

The costs and expenses of said work and improvement are to be assessed upon the district which is more particularly described in said Resolution of Intention. The said Common Council determined that serial bonds extending over a period of nine

years from the second day of January next succeeding the fifteenth day of the next November following their date, bearing interest at the rate of seven per cent. per annum, shall be issued to represent assessments of twenty-five dollars or more for the expenses of said work and improvement, as provided by the Improvement Act of 1911, and amendments thereto.

For further particulars, reference is hereby made to said Resolution of Intention. Said Common Council hereby rejects all of said proposals or bids, except the next herein mentioned, and hereby awards the contract for said work or improvement to the lowest, regular, responsible bidder, to-wit: To WALKER & MARTIN at the prices named in its bid, for said work, on file in the Office of the Clerk of said City of San Diego, to-wit:

The construction and installation of an ORNAMENTAL LIGHTING SYSTEM ON THIRD STREET, between the south curb line of A Street and the south line of F Street, together with all accessories, appurtenances and appliances, also the removal of standards as shown on the plans, all of said work to be done for the sum of \$14,962.00

The City Clerk of said City is hereby directed to cause a notice of this award to be published twice in the Evening Tribune, a daily newspaper published and circulated in said City, and hereby designated for that purpose by said Common Council.

Passed and adopted by the said Common Council of the said City of San Diego, California, this 21st day of November, 1927, by the following vote, to-wit: AYES-Councilmen Bruschi, Dowell, Maire, McMullen and Seifert

NOES-None ABSENT-None.

HARRY C. CLARK

President of the Common Council of the City of San Diego, California. I HEREBY CERTIFY that the above and foregoing Resolution of Award was passed by the Common Council of the said City of San Diego, at the time and by the vote above stated.

ALLEN H. WRIGHT

(SEAL)

City Clerk of the City of San Diego, California, and Ex-Officio Clerk of the Common Council of the City of San Diego.

By CLARK M. FOOTE, JR.,

Deputy.

## RESOLUTION ORDERING WORK NO. 43623 MENLO AVENUE.

RESOLVED by the Common Council of the City of San Diego, California, that the public interest and convenience require the work hereinafter described to be done, and therefore the said CommonCouncil hereby orders the following work to be done and improvement to be made in City, to-wit: All the Street work described in Resolution of Intention No. 43271 adopted by the Common Council October 17, 1927, and on file in the Office of the City Clerk of said City, for the grading and construction of curbs and sidewalks in MENLO AVENUE, in said City, within the limits and as particularly described in said Resolution of Intention.

For a particular description of the work reference is hereby made to said Resolution of Intention.

The costs and expenses of said work and improvement are to be assessed upon the district which is more particularly described in said Resolution of Intention.

The said Common Council determined that serial bonds extending over a period of nine years from the second day of January next succeeding the fifteenth day of the next November following their date, bearing interest at the rate of seven per cent. per annum, shall be issued to represent assessments of twenty-five dollars or more for the expenses of said work and improvement as provided by the Improvement Act of 1911, and amendments thereto.

For further particulars, reference is hereby made to said Resolution of Intention. The Gity Clerk of said City is hereby directed to post conspicuously for five (5) days, on or near the Council chamber door of the said Common Council, in the manner and form required by law, a notice with specifications inviting sealed proposals or bids for doing the work ordered; and said Clerk is hereby directed to publish twice in the Evening Tribune, a daily newspaper published and circulated in said City, and hereby designated for that purpose by said Common Council a notice inviting such proposals for doing the said work, and referring to the specifications posted or on file.

Passed and adopted by the Common Council of the said City of San Diego, California. this 21st day of November, 1927, by the following vote, to-wit: AYES-Councilmen Bruschi, Dowell, Maire, McMullen and Seifert NOES\_None

ABSENT-None

)

HARRY C. CLARK

President of the Common Council of the City of San Diego, California.

I HEREBY CERTIFY that the above and foregoing Resolution Ordering Work was passed by the Common Council of the said City of San Diego, at the time and by the vote above stated. ALLEN H. WRIGHT City Clerk of the City of San Diego, California, and Ex-Officio Clerk of the Common Council of the City of San Diego. (SEAL) By CLARK M. FOOTE, JR., Deputy. RESOLUTION ORDERING WORK NO. 43624 48TH STREET, TROJAN AVENUE, EUCLID AVENUE, ALLEY IN BLOCK 31, FAIRMOUNT ADDITION TO CITY HEIGHTS, AND PUBLIC RIGHTS-OF-WAY. RESOLVED, by the Common Council of the City of San Diego, California, that the public interest and convenience require the work hereinafter described to be done, and therefore the said Common Council hereby orders the following work to be done and improvement to be made in said City, to-wit: All the Street work and improvement described in Resolution of Intention No. 43274, adopted by the Common Council October 17, 1927, and on file in the Office of the City Clerk of said City, for the grading, paving and otherwise improving of 48TH STREET, TROJAN AVENUE, EUCLID AVENUE, ALLEY IN BLOCK 31, FAIRMOUNT ADDITION TO CITY HEIGHTS, and PUBLIC RIGHTS-OF-WAY, in said City, within the limits and as particularly described in said Resolution of Intention. For a particular description of the work reference is hereby made to said Resolution of Intention. The costs and expenses of said work and improvement are to be assessed upon the district which is more particularly described in said Resolution of Intention. The said Common Council determined that serial bonds extending over a period of nine years from the second day of January next succeeding the fifteenth day of the next November following their date, bearing interest at the rate of seven per cent. per annum, shall be issued to represent assessments of twenty-five dollars or more for the expenses of said work and improvement, as provided by the Improvement Act of 1911, and amendments thereto. For further particulars, reference is hereby made to said Resolution of Intention. The City Clerk of said City is hereby directed to post conspicuously for five (5) days, on or near the Council Chamber door of the said Common Council, in the manner and form required by law, a notice with specifications inviting sealed proposals or bids for doing the work ordered; and said Clerk is hereby directed to publish twice in the Evening Tribune, a daily newspaper published and circulated in said City, and hereby designated for that purpose by said Common Council a notice inviting such proposals for doing the said work, and referring to the specifications posted or on file. Passed and adopted by the Common Council of the said City of San Diego, California, this 21st day of November, 1927, by the following vote, to-wit: AYES-Councilmen Bruschi, Dowell, Maire, McMullen and Seifert NOES-None ABSENT-None HARRY C. CLARK President of the Common Council of the City of San Diego, California. I HEREBY CERTIFY that the above and foregoing Resolution Ordering Work was passed by the Common Council of the said City of San Diego, at the time and by the vote above stated. ALLEN H. WRIGHT City Clerk of the City of San Diego, California, and Ex-Officio Clerk of the Common Council of the City of San Diego. (SEAL) By CLARK M. FOOTE, JR., Deputy. RESOLUTION ORDERING WORK NO. 43625 WINONA AVENUE, 50TH STREET, ALTADENA AVENUE, AND MONROE AVENUE. RESOLVED, by the Common Council of the City of San Diego, California, that the public interest and convenience require the work hereinafter described to be done, and therefore the said Common Council hereby orders the following work to be done and improvement to be made in said City, to-wit:

All the Street work and improvement described in Resolution of Intention No. 43275 adopted by the Common Council, October 17, 1927, and on file in the Office of the City Clerk of said City, for the grading, paving and otherwise improving of WINONA AVENUE, 50TH STREET, ALTADENA AVENUE, and MONROE AVENUE, in said City, within the limits and as particularly described in said Resolution of Intention.

Den e wentetenlan deservisites of the work networks is hereby wels to said Deselvision

of Intention.

The costs and expenses of said work and improvement are to be assessed upon the district which is more particularly described in said Resolution of Intention.

The said Common Council determined that serial bonds extending over a period of nine years from the second day of January next succeeding the fifteenth day of the next November following their date, bearing interest at the rate of seven per cent. per annum, shall be issued to represent assessments of twenty-five dollars or more for the expenses of said work and improvement, as provided by the Improvement Act of 1911, and amendments thereto.

For further particulars, reference is hereby made to said Resolution of Intention. The City Clerk of said City is hereby directed to post conspicuously for five (5) days, on or near the Council chamber door of the said Common Council, in the manner and form required by law, a notice with specifications inviting sealed proposals or bids for doing the work ordered; and said Clerk is hereby directed to publish twice in the Evening Tribune, a daily newspaper published and circulated in said City, and hereby designated for that purpose by said Common Council a notice inviting such proposals for doing the said work, and referring to the specifications posted or on file.

Passed and adopted by the Common Council of the said City of San Diego, California, this 21st day of November, 1927, by the following vote, to-wit: AYES-Councilmen Bruschi, Dowell, Maire, McMullen and Seifert NOES-None ABSENT-None

\$

HARRY C. CLARK President of the Common Council of the City of San Diego, California. I HEREBY CERTIFY that the above and foregoing Resolution Ordering Work was passed by the Common Council of the said City of San Diego, at the time and by the vote above stated. ALLEN H. WRIGHT City Clerk of the City of San Diego, California, and Ex-Officio Clerk of the Common Council of the City of San Diego. By EEARKWM. FOOTE, JR. Deputy.

## RESOLUTION ORDERING WORK NO. 43626

POLK AVENUE.

RESOLVED, by the Common Council of the City of San Diego, California, that the public interest and convenience require the work hereinafter described to be done, and therefore the said Common Council hereby orders the following work to be done and improvement to be made in said City, to-wit:

All the Street work described in Resolution of Intention No. 43272, adopted by the Common Council, October 17, 1927, and on file in the Office of the City Clerk of said City, for the paving and sidewalking of POLK AVENUE, in said City, within the limits and as particularly described in said Resolution of Intention.

For a particular description of the work reference is hereby made to said Resolution of Intention.

The costs and expenses of said work and improvement are to be assessed upon the district which is more particularly described in said Resolution of Intention.

The said Common Council determined that serial bonds extending over a period of nine years from the second day of January next succeeding the fifteenth day of the next November following their date, bearing interest at the rate of seven per cent. per annum, shall be issued to represent assessments of twenty-five dollars or more for the expenses of said work and improvement, as provided by the Improvement Act of 1911, and amendments thereto.

For further particulars, reference is hereby made to said Resolution of Intention. The City Clerk of said City is hereby directed to post conspicuously for five (5) days, on or near the Council chamber door of the said Common Council, in the manner and form required by law, a notice with specifications inviting sealed proposals or bids for doing the work ordered; and said Clerk is hereby directed to publish twice in the Evening Tribune, a daily newspaper published and circulated in said City, and hereby designated for that purpose by said Common Council a notice inviting such proposals for doing the said work, and referring to the specifications posted or on file.

Passed and adopted by the Common Council of the said City of San Diego, California, this 21st day of November, 1927, by the following vote, to-wit: AYES-Councilmen Bruschi; Dowell, Maire, McMullen and Seifert NOES-None

ABSENT-None

HARRY C. CLARK

President of the Common Council of the City of San Diego, California. I HEREBY CERTIFY that the above and foregoing Resolution Ordering Work was passed by the Common Council of the said City of San Diego, at the time and by the vote above stated.

ALLEN H. WRIGHT

(SEAL)

City Clerk of the City of San Diego, California, and Ex-Officio Clerk of the Common Council of the City of San Diego.

By CLARK M. FOOTE, JR.,

Deputy.

## RESOLUTION ORDERING WORK NO. 43627 40TH STREET.

RESOLVED, by the Common Council of the City of San Diego, California, that the public interest and convenience require the work hereinafter described to be done, and therefore the said Common Council hereby orders the following work to be done and improvement to be made in said City, to-wit:

All the Street work described in Resolution of Intention No. 43273, adopted by the Common Council October 17, 1927, and on file in the Office of the City Clerk of said City, for the grading, paving and construction of sidewalks, and curbs on 40TH STREET, in said City, within the limits and as particularly described in said Resolution of Intention.

For a particular description of the work reference is hereby made to said Resolution of Intention.

The costs and expenses of said work and improvement are to be assessed upon the district which is more particularly described in said Resolution of Intention.

The said Common Council determined that serial bonds extending over a period of nine years from the second day of January next succeeding the fifteenth day of the next November following their date, bearing interest at the rate of seven per cent. per annum, shall be issued to represent assessments of twenty-five dollars or more for the expenses of said work and improvement, as provided by the Improvement Act of 1911, and amendments thereto.

For further particulars, reference is hereby made to said Resolution of Intention.

The City Clerk of said City is hereby directed to post conspicuously for five (5) days, on or near the Council chamber door of the said Common Council, in the manner and form required by law, a notice with specifications inviting sealed proposals or bids for doing the work ordered; and said Clerk is hereby directed to publish twice in the Evening Tribune. a daily newspaper published and circulated in said City, and hereby designated for that purpose by said common council a notice inviting such proposals for doing the said work, and referring to the specifications posted or on file. Passed and adopted by the Common Council of the said City of San Diego, California. this 21st day of November, 1927, by the following vote, to-wit: AYES-Councilmen Bruschi, Dowell, Maire, McMullen and Seifert NOES-None **ABSENT-None** HARRY C. CLARK President of the Common Council of the City of San Diego, California. I HEREBY CERTIFY that the above and foregoing Resolution Ordering Work was passed by the Common Council of the said City of San Diego, at the time and by the vote above stated. ALLEN H. WRIGHT City Clerk of the City of San Diego, California, and Ex-Officio (SEAL) Clerk of the Common Council of the City of San Diego. By CLARK M. FOOTE, JR., Deputy.

# RESOLUTION ORDERING IMPROVEMENT NO. 43628

STATE STREET LIGHTING DISTRICT NO. 1.

RESOLVED by the Common Council of the City of San Diego, California, that the public interest and convenience of said City require that the following improvement be made within said City, and therefore the said Common Council hereby orders the said following improvement to be made, to-wit:

The furnishing of electric current for the lighting of STATE STREET, between the northerly curb line of B Street and the southeasterly curb line of Elm Street, in the city of San Diego, California; together with the maintenance of the posts, wires, conduits and lamps on said State Street, within said limits. Such furnishing of electric current and such maintenance of appliances shall be for the period of six months and one day from and after the 31st day of December, 1927, to-wit, to and including the 30th day of June, 1928.

All of said work shall be done strictly in accordance with the plans and specifications contained in the report of the City Engineer of said City, being document entitled: "Engineer's Report for State Street Lighting District No. 1", on file in the Office of the City Clerk of said City.

AND BE IT FURTHER RESOLVED that said Common Council declares, and said Common Council does hereby declare, that on the 14th day of November, 1927, said Common Council did by Resolution No. 43555 confirm the proposed assessment of the total amount of the costs and expenses of said proposed improvement, heretofore made and filed with the Clerk of said Common Council by the City Engineer of said City, and which said proposed assessment is contained in Document entitled: "Engineer's Report for State Street Lighting District No. 1", on file in the Office of said City Clerk; and adopted as a whole the report of said City Engineer, as contained in said Document.

AND BE IT FURTHER RESOLVED that the said assessment is hereby levied upon the respective subdivisions of land in the assessment district, more particularly described in said assessment and report, and the diagram attached thereto, and made a part thereof.

That the Clerk of said City of San Diego is hereby directed to transmit to the Tax Collector of the said City of San Diego, the diagram and assessment contained in said report of said City Engineer.

Passed and adopted by the said Common Council of the said City of San Diego, California, this 21st day of November, 1927, by the following vote, to-wit: Ayes-Councilmen Bruschi, Dowell, Maire, McMullen and Seifert NOES-None ABSENT-None

HARRY C. CLARK President of the Common Council of the City of San Diego, California. I HEREBY CERTIFY that the above and foregoing Resolution was passed by the Common Council of the said City of San Diego, at the time and by the vote, above stated. ALLEN H. WRIGHT

(SEAL)

City Clerk of the City of San Diego, California, and Ex-Officio Clerk of the Common Council of said City of San Diego. By CLARK M. FOOTE, JR., Deputy.

RESOLUTION ORDERING IMPROVEMENT NO. 43629 SIXTH STREET LIGHTING DISTRICT NO. 1.

RESOLVED by the Common Council of the City of San Diego, California, that the public interest and convenience of said City require that the following improvement be made within said City, and therefore the said Common Council hereby orders the said following improvement to be made, to-wit:

THE furnishing of electric current for the lighting of ten (10) Novalux bracket lamps located on the west side of SIXTH STREET, in said City, between the southerly line of Upas Street produced easterly and the southerly line of Lot J, Block 260, Horton's Addition, produced easterly; and the lighting of four (4) Union Metal Mfg. Co. standards No. 1775, located on the south side of SPRUCE STREET, in said City, between the easterly line of Fifth Street and the westerly line of Sixth Street, and on the east side of FIFTH STREET, between the southerly curb line of Spruce Street and a point 100 feet southerly from the southerly line of Spruce Street; together with the maintenance of the posts, bracket arms, wires, conduits and lamps on said Streets, within said limits. Such furnishing of electrict current and such maintenance of appliances shall be for the period of two years from and after the 23rd day of December, 1927, to-wit, to and including the 22nd day of December, 1929.

All of said work shall be done strictly in accordance with the plans and specifications contained in the report of the City Engineer of said City, being document entitled: "Engineer's Report for Sixth Street Lighting District No. 1", on file in the Office of the City Clerk of said City.

AND BE IT FURTHER RESOLVED that said Common Council declares, and said Common Council does hereby declare, that on the 14th day of November, 1927, said Common Council did by Resolution No. 43556 confirm the proposed assessment of the total amount of the costs and expenses of said proposed improvement, heretofore made and filed with the Clerk of said Common Council by the City Engineer of said City, and which said proposed assessment is contained in Document entitled: "Engineer's Report for Sixth Street Lighting District No. 1", on file in the Office of said City Clerk; and adopted as a whole the report of said City Engineer, as contained in said Document.

AND BE IT FURTHER RESOLVED that the said assessment is hereby levied upon the respect tive subdivisions of land in the assessment district, more particularly described in said assessment and report, and the diagram attached thereto, and made a part thereof. That the Clerk of said City of San Diego is hereby directed to transmit to the Tax Collector of the said City of San Diego, the diagram and assessment contained in said report of said City Engineer. Passed and adopted by the said Common Council of the said City of San Diego, California, this 21st day of November, 1927, by the following vote, to=wit: AYES-Councilmen Bruschi, Dowell, Maire, McMullen and Seifert NOES-None ABSENT-None HARRY C. CLARK President of the Common Council of the City of San Diego, California. I HEREBY CERTIFY that the above and foregoing Resolution was passed by the Common Council of the said City of San Diego, at the time and by the vote, above stated. ALLEN H. WRIGHT City Clerk of the City of San Diego, California, and Ex-Officio Clerk of the Common Council of said City of San Diego. (SEAL) By CLARK M. FOOTE, JR., Deputy. RESOLUTION ORDERING IMPROVEMENT NO. 43630 SAN DIEGO LIGHTING DISTRICT NO. 3. RESOLVED by the Common Council of the City of San Diego, California, that the public interest and convenience of said City require that the following improvement be made with in said City, and therefore the said Common Council hereby orders the said following improvement to be made, to-wit:

The furnishing of electric current for the lighting of the following Streets in the City of San Diego, California, to-wit:

TWELFTH STREET, between the southerly line of Market Street and the northerly line of Imperial Avenue;

NATIONAL AVENUE, between the easterly line of Twelfth Street and the northwesterly curb line of Sixteenth Street; and

The northerly side of IMPERIAL AVENUE, between the northeasterly line of National Avenue and the westerly curb line of Thirteenth Street;

Together with the maintenance of the posts, wires, conduits and lamps on said Twelfth Street, National Avenue and Imperial Avenue, within the limits above mentioned. Such furnishing of electric current and such maintenance of appliances shall be for the period of six months and nineteen days from and after the 13th day of December, 1927, to-wit, to and including the 30th day of June, 1928.

All of said work shall be done strictly in accordance with the plans and specifications contained in the report of the City Engineer of said City, being document entitled: "Engineer's Report for San Diego Lighting District No. 3", on file in the Office of the City Clerk of said City.

AND BE IT FURTHER RESOLVED that said Common Council declares, and said Common Council does hereby declare, that on the 14th day of November, 1927, said Common Council did by Resolution No. 43557 confirm the proposed assessment of the total amount of the costs and expenses of said proposed improvement, heretofore made and filed with the Clerk of said Common Council by the City Engineer of said City, and which said proposed assessment is contained in Document entitled: "Engineer's Report for San Diego Lighting District No. 3", on file in the Office of said City Clerk; and adopted as a whole the report of said City Engineer, as contained in said Document.

AND BE IT FURTHER RESOLVED that the said assessment is hereby levied upon the respective subdivisions of land in the assessment district, more particularly described in said assessment and report, and the diagram attached thereto, and made a part thereof.

That the Clerk of said city of San Diego is hereby directed to transmit to the Tax Collector of the said City of San Diego, the diagram and assessment contained in said report of said City Engineer.

Passed and adopted by the said Common Council of the said City of San Diego, California, this 21st day of November, 1927, by the following vote, to-wit: AYES-Councilmen Bruschi, Dowell, Maire, McMullen and Seifert NOES-None ABSENT-None

HARRY C. CLARK President of the Common Council of the City of San Diego, California. I HEREBY CERTIFY that the above and foregoing Resolution was passed by the Common Council of the said City of San Diego, at the time and by the vote, above stated.

ALLEN H. WRIGHT

Deputy.

(SEAL)

City Clerk of the City of San Diego, California, and Ex-Officio Clerk of the Common Council of said City of San Diego. By CLARK M. FOOTE, JR.,

RESOLUTION ORDERING WORK NO. 43631

GUY STREET, VIEW POINT DRIVE, LINWOOD STREET, COLUMBIA STREET, CONGRESS STREET, BANDINI STREET, AND MILLER STREET.

RESOLVED, by the Common Council of the City of San Diego, California, that the public interest and convenience of said City require the work hereinafter described to be done, and the time prescribed during which objections to said work and improvement might be made having expired, and no objection thereto having been made, and said Common Council hereby finding that no assessment is necessary therefor:

NOW, THEREFORE, the said Common Council hereby orders the following work to be done in said City, to-wit: The closing of

The unclosed portions of GUY STREET, in said City, between the southeasterly line of Bandini Street and the northwesterly line of Alameda Place;

All of the unclosed portions of VIEW POINT DRIVE, within View Point Park, in said City; All of the unclosed portions of LINWOOD STREET, in said City, between the southeasterly line of Bandini Street and the northwesterly line of Alameda Place;

Add of the unclosed portions of COLUMBIA STREET, in said City, between the southeasterly line of Bandini Street and the northwesterly line of Alameda Place;

CONGRESS STREET, in said City, between the southwesterly prolongation of the northwesterly line of Bandini Street and the intersection of Congress Street and the southwesterly line of Middletown Addition;

BANDINI STREET, in said City, between the southwesterly line of Linwood Street and the southwesterly line of Middletown Addition; and

MILLER STREET, in said City, between the southeasterly prolongation of the southwesterly line of Columbia Street and the southwesterly line of Middletown Addition; And the said portions of said Streets are hereby closed. Passed and adopted by the said Common Council of the said City of San Diego. California, this 21st day of November, 1927, by the following vote, towwit: AYES-Councilmen Bruschi, Dowell, Maire, McMullen and Seifert NOES-None ABSENT-None HARRY C. CLARK President of the Common Council of the City of San Diego, California. I HEREBY CERTIFY that the above and foregoing Resolution was passed by the Common Council of the said City of San Diego, at the time and by the vote, above stated. ALLEN H. WRIGHT Dity Clerk of the City of San Diego, California, and Ex-Officio Clerk of the Common Council of the City of San-Diego. (SEAL) By CLARK M. FOOTE, JR., Deputy.

# RESOLUTION OF DERING WORK NO. 43632

SIXTH STREET.

RESOLVED, by the Common Council of the City of San Diego, California, that the public interest and convenience of said City require the work hereinafter described to be done, and the time prescribed during which objections to said work and improvement might be made having expired, and no objection thereto having been made, and said Common Council hereby finding that no assessment is necessary therefor:

NOW, THEREFORE, the said Common Council hereby orders the following work to be done in said City, to-wit:

The alosing of that

The closing of that portion of SIXTH STREET in said City, particularly described as follows: Beginning at a point on the easterly prolongation of the northerly line of Lewis Street, a distance of 15 feet easterly from the easterly line of Block 3, Fifth Street Addition; thence easterly along the said easterly prolongation of the northerly line of Lewis Street a distance of 25 feet to a point; thence northerly along a line parallel to the east-erly line of Block 3, Fifth Street Addition, a distance of 100 feet to a point; thence west-erly along a line parallel to the northerly line of Lewis Street a distance of 25 feet to a point; thence southerly along a line parallel to the northerly line of Lewis Street a distance of 25 feet to a point; thence southerly along a line parallel to the easterly line of Block 3, Fifth Street Addition, a distance of 100 feet to the point of beginning; And the said portion of said Street is hereby closed. Passed and adopted by the said Common Council of the said City of San Diego, California, this 21st day of November, 1927, by the following vote, to-wit: AYES-Councilmen Bruschi, Dowell, Maire, McMullen and Seifert NOES-None ABSENT-None HARRY C. CLARK President of the Common Council of the City of San Diego, California. I HEREBY CERTITY that the above andforegoing Resolution was passed by the Common Council of the said City of San Diego, at the time and by the vote, above stated. ALLEN H. WRIGHT City Clerk of the City of San Diego, California, and Ex-Officio Clerk of the Common Council of the City of San Diego. (SEAL) By CLARK M. FOOTE, JR., Deputy. RESOLUTION NO. 43633 DIRECTING NOTICE INVITING SEALED PROPOSALS, MISSION BEACH LIGHTING DISTRICT NO. 2. BE IT RESOLVED by the Common Council of the City of San Diego, California, as follows: That the City Clerk of the City of San Diego, California, be, and he hereby is, directed to publish for two days, in the newspaper hereinafter designated, in the manner and form required by law, notice inviting sealed proposals or bids for doing all of the following work, to-wit: The furnishing of electric current for the lighting of the thirty-seven (37) 600candle power lamps on bracket arms attached to the poles between the Street railway tracks on MISSION BOULEVARD, between the southerly extremity of said Mission Boulevard and the southerly line of San Fernando Place, in Mission Beach, in the City of San Diego, California; together with the maintenance of said bracket arms, wires, conduits and lamps on said Mission Boulevard, between the limits above mentioned. Such furnishing of electric current and such maintenance of appliances shall be for the period of two years from and after the 17th day of August, 1927, to-wit, to and including the 16th day of August, 1929. All of said work shall be done strictly in accordance with the plans and specifications contained in the report of the City Engineer of said City, being Document entitled: "Engineer's Report for Mission Beach Lighting District No. 2", on file in the Office of the City Clerk of said City of San Diego. That the Evening Tribune, a daily newspaper, published and circulated and of general circulation in said City of San Diego, is hereby designated as the newspaper in which said notice inviting sealed proposals for doing the said work, shall be published, in the manner and form, and by the persons required by law. Passed and adopted by the said Common Council of the said City of San Diego. California, this 21st day of November, 1927, by the following vote, to-wit: AYES-Councilmen Bruschi, Dowell, Maire, McMullen and Seifert NOES-None ABSENT-None HARRY C. CLARK President of the Common Council of the City of San Diego. California. I HEREBY CERTIFY that the above and foregoing Resolution was passed by the Common Council of the said City of San Diego, at the time and by the vote, above stated. ALLEN H. WRIGHT City Clerk of the City of San Diego, California, and Ex-Officio Clerk of the Common Council of said City of San Diego. (SEAL) By CLARK M. FOOTE, JR., Deputy.

. . .

1.10

#### RESOLUTION OF INTENTION NO. 43634

WOOLMAN AVENUE.

RESOLVED, that it is the intention of the Common Council of the City of San Diego. California, to order the following work to be done and improvement to be made in said City. to-wit:

That portions of WOOLMAN AVENUE, in said City, between the northeasterly line of Boundary Street produced southeasterly and the west line of 47th Street, be graded, and paved with a Portland cement concrete pavement, and that cement concrete curb inlets and appurtenances, cement concrete storm drains and appurtenances, cement concrete culverts, connections, fittings and appurtenances, and reinforced cement concrete retaining wall and appurtenances be constructed therein.

All of the said work hereinbefore generally described shall be constructed in the manner, at the locations, within the limits, of the materials, and of the dimensions as shown upon and in accordance with the plans, profiles, drawings, typical cross-sections and specifications therefor contained in Document No. 214758, on file in the Office of the City Clerk of said City, and copies of which are on file in the Office of the City Engineer of said City, and by this reference thereto all said plans, profiles, drawings, typical cross-sections and specifications are made a part hereof.

The said Common Council hereby determines and declares that serial bonds shall be issued to represent each assessment of twenty-five dollars or more remaining unpaid after the full expiration of thirty days from the date of the warrant, to represent the expenses of said work and improvement. Said serial bonds shall extend over a period of nine years from the second day of January next succeeding the fifteenth day of the next November following their date, and an even annual proportion of the principal sum thereof shall be payable by coupon on the second day of January every year after the fifteenth day of the next November follow-ing their date until the whole is paid. Said bonds shall bear interest at the rate of seven per cent. per annum, interest payable semi-annually by coupon, on all sums unpaid until the whole of said principal and interest are paid. Said bonds shall be issued and the principal

and interest thereof shall be paid under and in pursuance of the Improvement Act of 1911. and amendments theretol

That the contemplated work and improvement hereinbefore mentioned is in the opinion of said Common Council of more than local and ordinary public benefit, and the expenses of such work and improvement are made chargeable upon the district hereinafter described, and said Common Council does hereby declare said district to be the district benefited by said work and improvement, and to be assessed to pay the costs and expenses thereof. Said district is described as follows, to-wit: All that real property in the said City of San Diego included within the exterior boundary lines of said district, as shown upon that certain plat No. 1172. indicating the exterior boundary lines of such district, which plat, approved by the Common Council, is on file in the Office of the City Engineer of said City; excepting therefrom all public streets, roads, alleys, avenues and highways. Reference is hereby made to said plat for a particular description of such district.

NOTICE IS HEREBY GIVEN, that on Monday, the 19th day of December, 1927, at 10:00 o'clock A.M., in the Council Chamber of the City Hall of said The City of San Diego, any and all persons having any objections to the proposed work or improvement may appear before said Common Council and show cause why said proposed improvement should not be carried out in accordance with this Resolution.

That the Clerk of said City be, and he is hereby directed to cause this Resolution of Intention to be published twice in the Evening Tribune, a daily newspaper published and circulated in said City, and hereby designated for that purpose by the Common Council. That the Street Superintendent of said City shall, after the adoption of this

Resolution of Intention, cause to be conspicuously posted along the line of said contemplated work or improvement, at not more than three hundred feet in distance apart, but not less than three in all, notices of the passage of this Resolution of Intention, and when the work to be done is only upon an entire crossing or intersection, or any part thereof, he shall cause such notices to be conspicuously posted in front of each quarter block or irregular block liable to be assessed, and when the work is chargeable upon a district, he shall cause such notices to be conspicuously posted upon all open Streets within such district at not more than three hundred feet in distance apart on each Street so posted; all in the time, form and manner required by law; and thereupon said Superintendent of Streets shall cause to be filed in the Office of the City Clerk of said City, an affidavit showing the posting of said notices of improvement.

The Common Council does not deem it advisable that the Clerk mail copies of the Notice of Improvement to owners or reputed owners, and he is not required to mail the same.

All of the herein proposed work shall be done in pursuance of an Act of the Legislature of the State of California, designated as the "Improvement Act of 1911," approved April 7, 1911, and amendments thereto.

Passed and adopted by the said Common Council of the said City of San Diego. California, this 21st day of November, 1927, by the following vote, to-wit: AYES-Councilmen Bruschi, Dowell, Maire, McMullen and Seifert NOES-None ABSENT-None

HARRY C. CLARK

President of the Common Council of the City of San Diego, California. I HEREBY CERTIFY that the above and foregoing Resolution of Intention was passed by the Common Council of the said City of San Diego, at the time and by the vote above stated. ALLEN H. WRIGHT

City Clerk of the City of San Diego, California, and Ex-Officio Clerk of the Common Council of the City of San Diego.

(SEAL)

By CLARK M. FOOTE, JR.,

Deputy.

#### RESOLUTION OF INTENTION NO. 43635 POLK AVENUE.

RESOLVED, that it is the intention of the Common council of the City of San Diego, California, to order the following work to be done and improvement to be made in said City, to-wit:

That portions of POLK AVENUE, in said City, between the east line of Swift Avenue and the westerly line of 35th Street, be paved with a two-inch asphalt concrete wearing surface laid upon a four-inch asphalt concrete base, and that cement concrete curbs be constructed therein.

All of the said work hereinbefore generally described shall be constructed in the manner, at the locations, within the limits, of the materials, and of the dimensions as shown upon and in accordance with the plans, profiles, drawings, typical cross-sections and specifications therefor contained in Document No. 214755, on file in the Office of the City Clerk of said City, and copies of which are on file in the Office of the City Engineer of said City, and by this reference thereto all said plans, profiles, drawings, typical cross sections and specifications are made a part hereof. The said Common Council hereby determines and declares that serial bonds shall be issued to represent each assessment of twenty-five dollars or more remaining unpaid after the full expiration of thirty days from the date of the warrant. to represent the expenses of said work and improvement. Said serialbonds shall extend over a period of nine years from the second day of January next succeeding the fifteenth day of the next November following their date, and an even annual proportion of the principal sum thereof shall be payable by coupon on the second day of January every year after the fifteenth day of the next November following their date until the whole is paid. Said bonds shall bear interest at the rate of seven per cent. per annum, interest payable semi-annually by coupon, on all sums unpaid until the whole of said principal and interest are paid. Said bonds shall be issued and the principal and interest thereof shall be paid under and in pursuance of the Improvement Act of 1911. and amendments theretol That the contemplated work and improvement hereinbefore mentioned is in the opinion of said Common Council of more than local and ordinary public benefit, and the expenses of such work and improvement are made chargeable upon the district hereinafter described, and said Common Council does hereby declare said district to be the district benefited by said work and improvement, and to be assessed to pay the costs and expenses thereof. Said district is described as follows, to-wit: All that real property in the said City of San Diego included within the exterior boundary lines of said district, as shown upon that certain plat No. 1111, indicating the exterior boundary lines of such district, which plat, approved by the Common Council, is on file in the Office of the City Engineer of said City; excepting therefrom all public streets, roads, alleys, avenues and highways. Reference is hereby made to said plat for a particular description of such district.

NOTICE IS HEREBY GIVEN, that on Monday, the 19th day of December, 1927, at 10:00 o'Clock A.M., in the Council Chamber of the City Hall of said the City of San Diego, any and all persons having any objections to the proposed work or improvement may appear before said Common Council and show cause why said proposed improvement should not be carried out in accordance with this Resolution.

That the Clerk of said City be, and he is hereby directed to cause this Resolution of Intention to be published twice in the Evening Tribune, a daily newspaper published and circulated in said City, and hereby designated for that purpose by the Common Council.

That the Street Superintendent of said City shall, after the adoption of this Resolution of Intention, cause to be conspicuously posted along the line of said contemplated work or improvement, at not more than three hundred feet in distance apart, but not less than three in all, notices of the passage of this Resolution of Intention, and when the work to be done is only upon an entire crossing or intersection, or any part thereof, he shall cause such notices to be conspicuously posted in front of each quarter block or irregular block liable to be assessed, and when the work is chargeable upon a district, he shall cause such notices to be conspicuously posted upon all open Streets within such district at not more than three hundred feet in distance apart on each Street so posted; all in the time, form and manner required by law; and thereupon said Superintendent of Streets shall cause to be filed in the Office of the City Clerk of said City, an affidavit showing the posting of said notices of improvement.

The Common Council does not deem it advisable that the Clerk mail copies of the Notice of Improvement to owners or reputed owners, and he is not required to mail the same. All of the herein proposed work shall be done in pursuance of an Act of the Legislature of the State of California, designated as the "Improvement Act of 1911," approved

April 7, 1911, and amendments thereto. Passed and adopted by the said Common Council of the said City of San Diego, California, this 21st day of November, 1927, by the following vote, to-wit: AYES-Councilmen Bruschi, Dowell, Maire, McMullen and Seifert NOES-None ABSENT-None

HARRY C. CLARK

President of the Common Council of the City of San Diego, Californiai I HEREBY CERTIFY that the above and foregoing Resolution of Intention was passed by the Common Council of the said City of San Diego; at the time and by the vote above stated. ALLEN H. WRIGHT

(SEAL)

16

City Clerk of the City of San Diego, California, and Ex-Officio Clerk of the Common Council of the City of San Diego. By CLARK M. FOOTE, JR.

Deputy.

#### RESOLUTION OF INTENTION NO. 43636 E STREET.

RESOLVED, that it is the intention of the Common Council of the City of San Diego, California, to order the following work to be done and improvement to be made in said City, to-wit:

That portions of E STREET, in said City, between the easterly line of 26th Street and the westerly line of 27th Street, be paved with a Portland cement concrete pavement, and that cast iron water main, connections, fittings and appurtenances, cast iron gate valves, valve boxes and covers, and copper water service connections and appurtenances be constructed therein.

All of the said work hereinbefore generally described shall be constructed in the manner, at the locations, within the limits, of the materials, and of the dimensions as shown upon and in accordance with the plans, profiles, drawings, typical cross-sections and specifications therefor contained in Document No. 214756, on file in the Office of the City Clerk of said City, and copies of which are on file in the Office of the City Engineer of said City, and by this reference thereto all said plans, profiles, drawings, typical cross-sections and specifications are made a part hereof.

The said Common Council hereby determines and declares that serial bonds shall be issued to represent each assessment of twenty-five dollars or more remaining unpaid after the full expiration of thirty days from the date of the warrant, to represent the expenses of said work and improvement. Said serial bonds shall extend over a period of nine years from the second day of January next succeeding the fifteenth day of the next November follow  $\frac{1}{4}$ ing their date, and an even annual proportion of the principal sum thereof shall be payable by coupon on the second day of January every year after the fifteenth day of the next November following their date until the whole is paid. Said bonds shall bear interest at the rate of seven per cent. per annum, interest payable semi-annually by coupon, on all sums unpaid until the whole of said principal and interest are paid. Said bonds shall be issued and the principal and interest thereof shall be paid under and in pursuance of the improvement Act of 1911, and amendments thereto. That the contemplated work and improvement hereinbefore mentioned is in the opinion of said Common Council of more than local and ordinary public benefit, and the expenses of such work and improvement are made chargeable upon the district hereinafter described, and said Common Council does hereby declare said district to be the district benefited by said work and improvement. and to be assessed to pay the costs and expenses thereof. Said district is described as follows, to-wit: All that real property in the said City of San Diego included within the exterior boundary lines of said district, as shown upon that certain plat No. 1147, indicating the exterior boundary lines of such district, which plat, approved by the Common Council, is on file in the Office of the City Engineer of said City; excepting therefrom all public Streets, roads, alleys, avenues and highways. Reference is hereby made to said plat for a particular description of such district.

NOTICE IS HEREBY GIVEN, that on Monday, the 19th day of December, 1927, at 10:00 o'clock A.M. in the Council Chamber of the City Hall of said The City of San Diego, any and all persons having any objections to the proposed work or improvement may appear before said Common Council and show cause why said proposed improvement should not be carried out in accordance with this Resolution.

That the Clerk of said City be, and he is hereby directed to cause this Resolution of Intention to be published twice in the Evening Tribune, a daily newspaper published and circulated in said City, and hereby designated for that purpose by the Common Council.

That the Street Superintendent of said City shall, after the adoption of this Resolution of Intention, cause to be conspicuously posted along the line of said contemplated work or improvement, at not more than three hundred feet in distance apart, but not less than three in all, notices of the passage of this Resolution of Intention, and when the work to be done is only upon an entire crossing or intersection, or any part thereof, he shall cause such notices to be conspicuously posted in front of each quarter block or irregular block liable to be assessed, and when the work is chargeable upon a district, he shall cause

•

such notices to be conspicuously posted upon all open Streets within such district at not more than three hundred feet in distance apart on each Street so posted; all in the time, form and manner required by law; and thereupon said Superintendent of Streets shall cause to be filed in the Office of the City Clerk of said City, an affidavit showing the posting of said notices of improvement.

The Common Council does not deem it advisable that the Clerk mail copies of the Notice of Improvement to owners or reputed owners, and he is not required to mail the same.

All of the herein proposed work shall be done in pursuance of an Act of the Legislature of the State of California, designated as the "Improvement Act of 1911," approved April 7, 1911, and amendments thereto.

Passed and adopted by the said Common Council of the said City of San Diego, California, this 21st day of November, 1927, by the following vote, to-wit: AYES-Councilmen Bruschi, Dowell, Maire, McMullen and Seifert NOES-None ABSENT-None

## HARRY C. CLARK

President of the Common Council of the City of San Diego, California. I HEREBY CERTIFY that the above and foregoing Resolution of Intention was passed by the Common Council of the said City of San Diego, at the time and by the vote above stated. ALLEN H. WRIGHT

City Clerk of the City of San Diego, California, and Ex\_Officio Clerk of the Common Council of the City of San Diego.

By CLARK M. FOOTE, JR.

Deputy.

.....

s; '

## RESOLUTION OF INTENTION NO. 43637 ALLEY IN BLOCK 63, AMENDED MAP OF CITY HEIGHTS.

RESOLVED, that it is the intention of the Common Council of the City of San Diego, California, to order the following work to be done and improvement to be made in said City, to-wit:

That the ALLEY IN BLOCK 63, AMENDED MAP OF CITY HEIGHTS, in said City, between the north line of Landis Street and the south line of Wightman Street, be graded, and paved with a Portland cement concrete pavement, and that cement concrete sewer laterals and appurtenances and copper water service connections and appurtenances be constructed therein.

All of the said work hereinbefore generally described shall be constructed in the manner, at the locations, within the limits, of the materials, and of the dimensions as shown upon and in accordance with the plans, profiles, drawings, typical cross-sections and specifications therefor contained in Document No. 214149, on file in the Office of the City Clerk of said City, and copies of which are on file in the Office of the City Engineer of said City, and by this reference thereto all said plans, profiles, drawings, typical crosssections and specifications are made a part hereof.

The said Common Council hereby determines and declares that serial bonds shall be issued to represent each assessment of twenty-five dollars or more remaining unpaid after the full expiration of thirty days from the date of the warrant, to represent the expenses of said work and improvement. Said serial bonds shall extend over a period of nine years from the second day of January next succeeding the fifteenth day of the next November following their date, and an even annual proportion of the principal sum thereof shall be payable by coupon on the second day of January every year after the fifteenth day of the next November following their date until the whole is paid. Said bonds shall bear interest at the rate of seven per cent. per annum, interest payable semi-annually by coupon, on all sums unpaid until the whole of said principal and interest are paid. Said bonds shall be issued and the principal and interest thereof shall be paid under and in pursuance of the Improvement Act of 1911, and amendments thereto.

That the contemplated work and improvement hereinbefore mentioned is in the opinion of said Common Council of more than local and ordinary public benefit, and the expenses of such work and improvement are made chargeable upon the district hereinafter described, and said CommonCouncil does hereby declare said district to be the district benefited by said work and improvement, and to be assessed to pay the costs and expenses thereof. Said district is described as follows, to-wit: All that real property in the said City of San Diego included within the exterior boundary lines of said district, as shown upon that certain plat No. 1144, indicating the exterior boundary lines of such district, which plat, approved by the Common Council, is on file in the Office of the City Engineer of said City; excepting therefrom all public streets, roads, alleys, avenues and highways. Reference is hereby made to said plat for a particular description of such district.

NOTICE IS HEREBY GIVEN, that on Monday, the 19th day of December, 1927, at 10:00 o'clock A.M., in the Council Chamber of the City Hall of said the City of San Diego, any and all persons having any objections to the proposed work or improvement may appear before said Common Council and show cause why said proposed improvement should not be carried out in accordance with this Resolution.

That the Clerk of said City be, and he is hereby directed to cause this Resolution of Intention to be published twice in the Evening Tribune, a daily newspaper published and circulated in said City, and hereby designated for that purpose by the Common Council.

That the Street Superintendent of said City shall, after the adoption of this Resolution of Intention, cause to be conspicuously posted along the line of said contemplated work or improvement, at not more than three hundred feet in distance apart, but not less than three in all, notices of the passage of this Resolution of Intention, and when the work to be done is only upon an entire crossing or intersection, or any part thereof, he shall cause such notices to be conspicuously posted in front of each quarter block or irregular block liable to be assessed, and when the work is chargeable upon a district, he shall cause such notices to be conspicuously posted upon all open Streets within such district at not more than three hundred feet in distance apart on each Street so posted; all in the time, form and manner required by law; and thereupon said Superintendent of Streets shall cause to be filed in the Office of the City Clerk of said City, an affidavit showing the posting of said notices of improvement.

The Common Council does not deem it advisable that the Clerk mail copies of the Notice of Improvement to owners or reputed owners, and he is not required to mail the same.

All of the herein proposed work shall be done in pursuance of an Act of the Legislature of the State of California, designated as the "Improvement Act of 1911," approved April 7, 1911, and amendments thereto.

Passed and adopted by the said Common Council of the said City of San Diego, California, this Elst day of November, 1927, by the following vote, to-wit: AYES-Councilmen Bruschi, Dowell, Maire, McMullen and Sgifert NOES-None

ABSENT-None ·

(SEAL)

HARRY C. CLARK

President of the Common Council of the City of San Diego, California.

I HEREBY CERTIFY that the above and foregoing Resolution of Intention was passed by the Common Council of the said City of San Diego, at the time and by the vote above stated. ALLEN H. WRIGHT

18

(SEAL)

City Clerk of the City of San Diego, California, and Ex-Officio Clerk of the Common Council of the City of San Diego. By CLARK M. FOOTE, JR.,

Deputy.

## RESOLUTION OF INTENTION NO. 43638

BOUNDARY STREET, 33RD STREET, DWIGHT STREET, FELTON STREET, MYRTLE AVENUE, WIGHTMAN STREET, LANDIS STREET, UPAS STREET, GREGORY STREET, THORN STREET, MCKINLEY STREET, NILE STREET, VANCOUVER AVENUE, BOWDITCH PLACE, COOPER AVENUE, HALLER STREET, REDWOOD STREET, QUINCE STREET, OLIVE STREET, WABASH AVENUE, ALLEYS IN BLOCKS 57, 58, 60 and 61, PARK VILLAS, ALLEY IN BLOCK D, ALTA-DENA, ALLEYS IN BLOCKS 2, 3, 4, 5, 6, 7, 14, 15, 16, 17, 18, 19, 20, 21 and 22, as shown on the Amended Map of

City Heights, PUBLIC RIGHTS-OF-WAY AND UNNAMED PUBLIC WAYS'. RESOLVED, that it is the intention of the Common Council of the City of San Diego, California, to order the following work to be done and improvement to be made in said City, to-wit:

That portions of BOUNDARY STREET, in said City, between the north line of University Avenue and the easterly production of the north line of Redwood Street, be graded, and paved with a two-inch asphalt concrete wearing surface laid upon a four-inch asphalt concrete base, and that cement concrete curbs, cement concrete sidewalks, cement concrete sewer main, connections, fittings and appurtenances, cement concrete manholes, connections, fittings and appurtenances, cement concrete storm drains, connections, fittings and appurtenances, cement concrete storm drain cleanouts and appurtenances, cement concrete culverts, connections, fittings and appurtenances, cement concrete curb inlets and appurtenances, cast iron water main, connections, fittings and appurtenances, cast iron gate valves, valve boxes and covers, and copper water service connections and appurtenances be constructed therein; also, as a part of said work, the regrading of portions of said Boundary Street, between the southerly line of University Avenue and the westerly production of the southerly line of Wightman Street;

That the said work hereinabove described on BOUNDARY STREET, between the southerly line of University Avenue and the westerly production of the southerly line of Wightman Street, and between the north line of Myrtle Avenue and the westerly production of the northerly line of Redwood Street, shall be done to the modified grade shown and indicated upon the plans and profiles on file in the Office of the City Clerk of said City, and hereinafter referred to; and reference is hereby made to said plans and profiles for the description of the grade at which the work to be done.

That portions of 33RD STREET, in said City, between the southwesterly line of Boundary Street and the north line of Upas Street, be paved with a Portland cement concrete pavement, and that cement concrete curbs, cement concrete sidewalks, cast iron water main, connections, fittings and appurtenances, cast iron fire hydrants, connections, fittings and apputrtenances, cast iron gate valves, valve boxes and covers, copper water service connections and appurtenances, cement concrete storm drains, connections, fittings and appurtenances, cement concrete storm drain cleanouts and appurtenances, cement concrete culverts, connections, fittings and appurtenances, and cement concrete curb inlets and appurtenances be constructed therein; also, as part of said work, the regrading of portions of said 33RD STREET, between the southwesterly line of Boundary Street and a line drawn parallel to and distant 147 feet southerly from the easterly production of the southerly line of Wightman Street;

That the said work hereinabove described on 33RD STREET, between the southwesterly line of Boundary Street and a line drawn parallel to and distant 147 feet southerly from the easterly production of the southerly line of Wightman Street, shall be done to the grade shown and indicated upon the plans and profiles on file in the Office of the City Clerk of said City, and hereinafter referred to; and reference is hereby made to said plans, and profiles for the description of the grade at which the work is to be done.

That portions of DWIGHT STREET, in said City, between the east line of 32nd Street and the southwesterly line of Boundary Street, be paved with a Portland cement concrete pavement, and that cement concrete curbs, cement concrete sidewalks, cement concrete storm drains, connections, fittings and appurtenances, cement concrete storm drain cleanouts and appurtenances, cement concrete culverts, connections, fittings and appurtenances, cement concrete curb inlets and appurtenances, and cast iron water main, connections, fittings and appurtenances be constructed therein;

That a cement concrete sewer main, connections, fittings and appurtenances be constructed in portions of DWIGHT STREET, in said City, betweem Vancouver Avenue and Nile Street. That portions of FELTON STREET, in said City, between the southwesterly line of Boun-dary Street and the north line of Upas Street, be paved with a Portland cement concrete pavement. and that cement concrete curbs, cement concrete sidewalks, cement concrete storm drain, connections, fittings and appurtenances, cement concrete storm drain cleanouts and appurtenances, cement concrete culverts, connections, fittings and appurtenances, cement concrete curb inlets and appurtenances, cast iron water main, connections, fittings and appurtenances, cast iron fire hydrants, connections, fittings and appurtenances, cast iron gate valves, valve boxes and covers, and copper water service connections and appurtenances be constructed therein. That portions of MYRTLE AVENUE, in said City, between a line drawn parallel to and distant 15 feet west from the west line of 33rd Street and the southwesterly line of Boundary Street, be paved with a two-inch asphalt concrete wearing surface laid upon a four-inch asphalt concrete base, and that cement concrete curbs, cement concrete sewer main, connections, fittings and appurtenances, cement concrete storm drain, connections, fittings and appurtenances, cement concrete storm drain cleanouts and appurtenances, cement concrete culvert, connections, fittings and appurtenances, and cement concrete curb inlets and appurtenances be constructed therein. That portions of MYRTLE AVENUE, in said City, between the northeasterly line of Boundary Street and the southwesterly line of Vancouver Avenue, be paved with a two-inch asphalt concrete wearing surface laid upon a four-inch asphalt concrete base, and that cement concrete curbs, cement concrete sidewalks, cement concrete sewer main, connections, fittings and appurtenances, cement concrete manhole, connections, fittings and appurtenances, and cast iron gate valve, valve box and cover be constructed therein; That the said work hereinabove described on MYRTLE AVENUE, between the northeasterly line of Boundary Street and a line drawn parallel to and distant 3.58 feet northeasterly from the northeasterly line of Boundary Street, shall be done to the grade shown and indicated upon the plans and profiles on file in the Office of the City Clerk of said City, and hereinafter referred to; and reference is hereby made to said plans and profiles for the description of the grade at which the work is to be done. - 1 That portions of WIGHTMAN STREET, in said City, between the west line of 33rd Street and a line drawn parallel to and distant 125 feet westerly from the westerly line of 33rd Street, be regraded, and that coment concrete curbs and cement concrete sidewalks be constructed therein;

That the said work hereinabove described on WIGHTMAN STREET, between the west line of 33rd Street and a line drawn parallel to and distant 125 feet west from the west Tine of 33rd Street, shall be done to the modified grade shown and indicated upon the plans and profiles on file in the Office of the City Clerk of said City, and hereinafter referred to; and reference is hereby made to said plans and profiles for the description of the grade at which the work is to be done.

That portions of LANDIS STREET, in said City, between the northeasterly line of Boundary Street and the southwesterly line of Nile Street, be graded, and that cement concrete curbs and cement concrete sidewalks be constructed therein;

That the said work hereinabove described on LANDIS STREET, between the northeasterly line of Boundary Street and the southwesterly line of Nile Street, shall be done to the modified grade shown and indicated upon the plans and profiles on file in the Office of the City Clerk of said City, and hereinafter referred to; and reference is hereby made to said plans and profiles for the description of the grade at which the work is to be done.

That portions of UPAS STREET, in said City, between the southerly production of the westerly line of the Alley in Block 58, Park Villas, and the easterly termination of said Upas Street in Boundary Street, be graded, and paved with a two-inch asphalt concrete wearing surface laid upon a four-inch asphalt concrete base, and that cement concrete curbs, cement concrete sidewalks, cement concrete sewer main, connections, fittings and appurtenances, cement concrete manholes, connections, fittings and appurtensewer laterals and appurtenances, cement concrete storm drain, connections, fittings and appurtenances, cement concrete storm drain, connections, fittings and velves, valve boxes and covers be constructed therein.

That portions of GREGORY STREET, in said City, between the south line of Upas Street and the north line of Redwood Street, be paved with a two-inch asphalt concrete wearing surface laid upon a four-inch asphalt concrete base, and that cement concrete sewer main, connections, fittings and appurtenances, cement concrete manholes, connections, fittings and appurtenances, cemeent concrete dead ends and appurtenances, cement concrete sewer laterals and appurtenances, cast iron water main, connections, fittings and appurtenances, cast iron fire hydrants, connections fittings and appurtenances, cast iron gate valves, valve boxes and covers, and copper water service connections and appurtenances be constructed therein;

That the said work hereinabove described on GREGORY STREET, between the north line of Thorn Street and the south line of Upas Street, shall be done to the modified grade shown and indicated upon the plans and profiles on file in the Office of the City Clerk of said City, and hereinafter referred to; and reference is hereby made to said plans and profiles for the description of the grade at which the work is to be done.

That portions of THORN STREET, in said City, between the east line of Gregory Street and the easterly termination of said Thorn Street in McKinley Street, be graded, and paved with a two-inch asphalt concrete wearing surface laid upon a four-inch asphalt concrete base and that cement concrete curbs, cement concrete sidewalks, cast iron water main, connections, fittings and appurtemances, and cast iron gate valves, valve boxes and covers be constructed therein;

That the said work hereinabove described on THORN STREET, between the east line of Gregory Street and the easterly termination of said Thorn Street in McKinley Street, shall be done to the modified grade shown and indicated upon the plans and profiles on file in the Office of the City Clerk of said City, and hereinafter referred to; and reference is hereby made to said plans and profiles.for the description of the grade at which the work is to be done.

That portions of THORN STREET, in said City, between the northeasterly line of Boundary Street and a line drawn parallel to and distant 235 feet northeasterly from the southeasterly production of the northeasterly line of Vancouver Avenue, be graded, and paved with a Portland cement concrete pavement, and that cement concrete curbs, cement concrete sidewalks, cement concrete curb inlet and appurtenances, cement concrete sewer main, connections, fittings and appurtenances, cement concrete manholes, connections, fittings and appurtenances, cast iron water main, connections, fittings and appurtenances, cast iron fire hydrants, connections, fittings and appurtenances, cast iron gate valves, valve boxes and covers, and wire link highway guard fence be constructed therein.

That portions of McKINLEY STREET, in said City, between the northerly line of Redwood Street and the northeasterly termination of said McKinley Street in Boundary Street, be graded, and paved with a two-inch asphalt concrete wearing surface laid upon a four-inch asphalt concrete base, and that cement concrete curbs, cement concrete sidewalks, cement concrete sewer main, connections, fittings and appurtenances, cement concrete dead end and appurtenances, cement concrete sewer laterals and appurtenances, cement concrete storm drains, connections, fittings and appurtenances, cement concrete culvert, connections, fittings and appurtenances, cement concrete curb inlets and appurtenances, cast iron water main, connections, fittings and appurtenances, cast iron gate valve, valve boxes and covers, and copper water service connections and appurtenances be constructed therein; That the said work hereinabove described on McKINLEY STREET, between the north line of Redwood Street and the northeasterly termination of said McKintey Street in Boundary Street, shall be done to the modified grade shown and indicated upon the plans and profiles on file in the Office of the City Clerk of said City, and hereinafter referred to; and reference is hereby made to said plans and profiles for the description of the grade at which the work is to be done.

That portions of NIEE STREET, in said City, between the southeasterly line of Thorn Street and the southwesterly line of Vancouver Avenue, be graded, and paved with a Portland cement concrete pavement, and that cement concrete curbs, cement concrete sidewalks, cement concrete sewer main, connections, fittings and appurtenances, and cement concrete manholes, connections, fittings and appurtenances be constructed therein.

That cement concrete sewer main, connections, fittings and appurtenances, cement concrete manholes, connections, fittings and appurtenances, and cement concrete dead end and appurtenances be constructed in portions of VAN COUVER AVENUE, in said City, between the northwesterly line of Quince Street and a line drawn from the northeasterly corner of Block Q, Montclair, to the northwesterly corner of Block R, Montclair.

That a cement concrete sewer main, connections, fittings and appurtenances, and cement concrete manholes, connections, fittings and appurtenances be constructed in portions of BOWDITCH PLACE, in said City, between the northwesterly line of Cooper Avenue and the easterly termination of said Bowditch Place in Nile Street.

.

That a cement concrete sewer main, connections, fittings and appurtenances, and cement concrete manholes, connections, fittings and appurtenancesbe constructed in portions of COOPER AVENUE, in said City, between the southeasterly production of the northeasterly and southwesterly lines of Bowditch Place. That a cement concrete sewer main, connections, fittings and appurtenances, cement concrete manholes, connections, fittings and appurtenances, and cement concrete dead ends and appurtenances be constructed in portions of HALLER STREET, in said City, between the southeasterly line of Thorn Street and the northwesterly line of Quince Street;

That a cement concrete sewer main, connections, fittings and appurtenances, and cement concrete manhole, connections, fittings and appurtenances be constructed in portions of REDWOOD STREET, in said City, between the northeasterly line of Boundary Street and the southwesterly line of Haller Street.

That a cement concrete sewer main, connections, fittings and appurtenances, and cement concrete manholes, connections, fittings and appurtenances be constructed in portions of QUINCE STREET, in said City, between the northeasterly line of Boundary Street and the southwesterly line of Vancouver Avenue.

That a cement concrete sewer main, connections, fittings and appurtenances, and cement concrete manholes, connections, fittings and appurtenances be constructed in portions of OLIVE STREET, in said City, between the northeasterly line of Vancouver Avenue and the southwesterly line of Wabash Avenue.

That a cement concrete sewer main, connections, fittings and appurtenances, and cement concrete manholes, connections, fittings and appurtenances be constructed in portions of WABASH AVENUE, in said City, between the westerly production of the southerlyline of Redwood Street and the northeasterly production of the southeasterly line of Olive Street.

That a cement concrete sewer main, connections, fittings and appurtenances, cement concrete manholes, connections, fittings and appurtenances, cement concrete dead end and appurtenances, and cement concrete culvert, connections, fittings and appurtenances be constructed in portions of the ALLEY IN BLOCK 57, PARK VILLAS, in said City, between the south line of Dwight Street and the north line of Myrtle Avenue.

That a cement concrete sewer main, connections, fittings and appurtenances, and cement concrete manhole, connections, fittings and appurtenances be constructed in portions of the ALLEY IN BLOCK 58, PARK VILLAS, in said City, between the north line of Upas Street and the south line of Myrtle Avenue.

That a cement concrete sewer main, connections, fittings and appurtenances, and cement concrete manhole, connections, fittings, and appurtenances be constructed in portions of the ALLEY IN BLOCK 60, PARK VILLAS, in said City, between the southwesterly line of Boundary Street and the north line of Myrtle Avenue.

That a cement concrete sewer main, connections, fittings and appurtenances, and cement concrete manholes, connections, fittings and appurtenances be constructed in portions of the ALLEY IN BLOCK 61, PARK VILLAS, in said City, between the southerly line of Myrtle Avenue and the northerly line of Upas Street.

That a cement concrete sewer main, connections, fittings and appurtenances, and cement concrete dead end and appurtenances be constructed in portions of the ALLEY IN BLOCK D, ATTADENA, in said City, between the north line of Thorn Street and the south line of Upas Street.

That a cement concrete sewer main, connections, fittings and appurtenances, cement concrete manholes, connections, fittings and appurtenances, and cement concrete dead end and appurtenances, be constructed in portions of the ALIEY IN BLOCK 2, AMENDED MAP OF CITY HEIGHTS, in said City, between the southerly line of Dwight Street and the northerly line of Myrtle Avenue.

That a cement concrete sewer main, connections, fittings and appurtenances, and cement concrete manhole, connections, fittings and appurtenances be constructed in portions of the ALLEY IN BLOCK 3, AMENDED MAP OF CITY HEIGHTS, in said City, between the south line of Myrtle Avenue and the north line of Thorn Street.

That a cement concrete sewer main, connections, fittings and appurtenances, and cement concrete manhole, connections, fittings and appurtenances be constructed in portions of the ALLEY IN BLOCK 4, as shown on the AMENDED MAP OF CITY HEIGHTS, in said City, between the south line of Thorn Street and the north line of Redwood Street.

That a cement concrete sewer main, connections, fittings and appurtenances, and cement concrete manhole, connections, fittings and appurtenances be constructed in portions of the ALLEY IN BLOCK 5, as shown on the AMENDED MAP OF CITY HEIGHTS, in said City, between the north line of Quince Street and the south line of Redwood Street.

That a cement concrete sewer main, connections, fittings and appurtenances, and cement concrete manhole, connections, fittings and appurtenances be constructed in portions of the ALLEY IN BLOCK 6, as shown on the AMENDED MAP OF CITY HEIGHTS, in said City, between the south line of Quince Street and Bowditch Place.

That a cement concrete sewer main, connections, fittings and appurtenances, and cement concrete dead end and appurtenances be constructed in portions of the ALLEY IN BLOCK 7, as: shown on the AMENDED MAP OF CITY HEIGHTS, in said City, between the south line of Cooper Avenue and the north line of Maple Street.

That a cement concrete sewer main, connections, fittings and appurtenances, and cement concrete manholes, connections, fittings and appurtenances be constructed in portions of the ALLEY IN BLOCK 14, as shown on the AMENDED MAP OF CITY HEIGHTS, in said City, between the south line of Redwood Street and the north line of Quince Street. That a cement concrete sewer main, connections, fittings and appurtenances, and cement concrete manholes, connections, fittings and appurtenances be constructed in portions of the ALLEY IN BLOCK 15, as shown on the AMENDED MAP OF CITY HEIGHTS, in said City, between the south line of Thorn Street and the north line of Redwood Street. That a cement concrete sewer main, connections, fittings and appurtenances, and cement concrete manhole, connections, fittings and appurtenances, and cement concrete manhole, connections, fittings and appurtenances be constructed in portions of the ALLEY IN BLOCK 16, AMENDED MAP OF CITY HEIGHTS, in said City, between the south line of Thorn Street and the north line of Redwood Street. That a cement concrete sewer main, connections, fittings and appurtenances, and cement concrete manhole, connections, fittings and appurtenances be constructed in portions of the ALLEY IN BLOCK 16, AMENDED MAP OF CITY HEIGHTS, in said City, between the south line of Myrtle Avenue and the north line of Thorn Street.

That a cement concrete sewer main, connections, fittings and appurtenances, cement concrete manhole, connections, fittings and appurtenances, and cement concrete dead ends and appurtenances be constructed in portions of the AELEY IN BLOCK 17, AMENDED MAR OF CITY HEIGHTS, in said City, between the south line of Dwight Street and the north line of Myrtle Avenue.

in said City, between the south line of Dwight Street and the north line of Myrtle Avenue. That a cement concrete sewer main, connections, fittings and appurtenances be constructed in portions of the ALLEY IN BLOCK 18, AMENDED MAP OF CITY HEIGHTS, in said City, between the north line of Dwight Street and the south line of Landis Street.

That a cement concrete sewer main, connections, fittings and appurtenances, and cement concrete dead end and appurtenances be constructed in portions of the ALLEY IN BLOCK 19, AMENDED MAP OF CITY HEIGHTS, in said City, between the north line of Thorn Street and the south line of Myrtle Avenue.

That a cement concrete sewer main, connections, fittings and appurtenances, and cement concrete manholes, connections, fittings and appurtenances be constructed in portions of the ALLEY IN BLOCK 20, as shown on the AMENDED MAP OF CITY HEIGHTS, in said City, between the south line of Thorn Street and the north line of Redwood Street. That a cement concrete sewer main, connections, fittings and appurtenances, cement concrete manholes, connections, fittings and appurtenances, and cement concrete dead end and appurtenances be constructed in portions of the ALLEY IN BLOCK 21, as shown on the AMENDED MAP OF CITY HEIGHTS, in said City, between the south line of Redwood Street and the north line of Quince Street.

That a cement concrete sewer main, connections, fittings and appurtenances, cement concrete manhole, connections, fittings and appurtenances, and cement concrete dead end and appurtenances be constructed in portions of the ALLEY IN BLOCK 22, as shown on the AMENDED MAP OF CITY HEIGHTS, in said City, between the south line of Quince Street and the north line of Olive Street.

That a cement concrete sewer main, connections, fittings and appurtenances, and cement concrete manhole, connections, fittings and cements concretes manholes, connections) fittings and cements concretes manholes, connections, fittings and cements, concretes manholes, connections, fittings, fittings and cements, concretes, concretes, constructed in portions of the UNNAMED PUBLIC WAY IN BLOCK 30, as shown on the AMENDED MAP OF CITY HEIGHTS, in said City, between the south line of Redwood Street and the north line of Quince Street.

That a cement concrete sewer main, connections, fittings and appurtenances, and cement concrete manhole, connections, fittings and appurtenances be constructed in portions of the UNNAMED PUBLIC WAY IN BLOCK 22, as shown on the AMENDED MAP OF CITY HEIGHTS, in said City, between the east line of Vancouver Avenue and the west line of Haller Street.

That a cement concrete sewer main, connections, fittings and appurtenances, and cement concrete manhole, connections, fittings and appurtenances be constructed in, over and across a PUBLIC RIGHT OF WAY OVER BLOCK O, MONTCLAIR, in said City.

That a cement concrete sewer main, connections, fittings and appurtenances be constructed in, over and across a PUBLIC RIGHT-OF-WAY OVER LOTS 42, 43, 44, 45, 46 and 47, BLOCK 6, AMENDED MAP OF CITY HEIGHTS, in said City.

That a cement concrete sewer main, connections, fittings and appurtenances be constructed in, over and across a PUBLIC RIGHT-OF-WAY over Lots 1, 2, 3, and 4, BLOCK E, MONT-CLAIR, in said City.

That a cement concrete sewer main, connections, fittings and appurtenances be constructed in, over and across a PUBLIC RIGHT-OF-WAY OVER LOTS 21, 22, 23 AND 24, BLOCK 4, AMENDED MAP OF CITY HEIGHTS, in said City.

That a cement concrete sewer main, connections, fittings and appurtenances, and cement concrete manholes, connections, fittings and appurtenances be constructed in, over and across a PUBLIC RIGHT-OF-WAY OVER LOSTS 11, 12, 13, 14, 15, 16, 17, 18, 19 AND 20, BLOCK D, MONTCLAIR, in said City.

That a cement concrete storm drain, connections, fittings and appurtenances, and cement concrete sewer main, connections, fittings and appurtenances be constructed in, over and across a PUBLIC RIGHT-OF-WAY, Over LOTS 4, 5, 6, 7, 8, 9, AND 10, BLOCK D, MONTCLAIR, in said City.

That a cement concrete sewer main, connections, fittings and appurtenances be constructed in, over and across a PUBLIC RIGHT-OF-WAY Over LOTS 26, 27, 28, 29, 30 AND 31, BLOCK G, MONTCLAIR, in said City.

That a cement concrete sewer main, connections, fittings and appurtenances be constructed in, over and across a PUBLIC RIGHT-OF-WAY OVER LOTS 16, 17 AND 18, BLOCK 30, AMENDED MAP OF CITY HEIGHTS, in said City.

That a cement concrete sewer main, connections, fittings and appurtenances be constructed in, over and across a PUBLIC RIGHT-OF-WAY OVER LOT 10, BLOCK H, MONTCLAIR, in said City.

That a cement concrete storm drain, connections, fittings and appurtenances be constructed in, over and across a PUBLIC RIGHT-OF-WAY OVER LOTS 9, 10, 11 AND 12, BLOCK 61, PARK VILLAS, in said City.

That a cement concrete storm drain, connections, fittings and appurtenances be constructed in, over and across a PUBLIC RIGHT OF WAY OVER LOTS 29 AND 30, BLOCK D, ALTADENA, in said City.

That a cement concrete storm drain, connections, fittings and appurtenances be constructed in, over and across a PUBLIC RIGHT-OF-WAY OVER LOTS 1, 5, 6, 7, 19, 20, 21, 22 AND 23, BLOCK E, ALTADENA, in said City.

All of the said work hereinbefore generally described shall be constructed in the manner, at the locations, within the limits, of the materials, and of the dimensions as shown upon and in accordance with the plans, profiles, drawings, typical cross-sections and specifications therefor contained in Document No. 214754, on file in the Office of the City Ulerk of said City, and copies of which are on file in the Office of the City Engineer of said City, and by this reference thereto all said plans, profiles, drawings, typical cross-sections and specifications are made a part hereof.

The said Common Council hereby determines and declares that serial bonds shall be issued to represent each assessment of twenty-five dollars or more remaining unpaid after the full expiration of thirty days from the date of the warrant. to represent the expenses of said work and improvement. Said serial bonds shall extend over a period of nine years from the second day of January next succeeding the fifteenth day of the next November follow ing their date, and an even annual proportion of the principal sum thereof shall be payable by coupon on the second day of January every year after the fifteenth day of the next November following their date until the whole is paid.' Said bonds shall bear interest at the rate of seven per cent. per annum. interest payable semi-annually by coupon. on all sums unpaid until the whole of said principal and interest are paid. Said bonds shall be issued and the principal and interest thereof shall be paid under and in pursuance of the Improvement Act of 1911, and amendments theretol That the contemplated work and improvement hereinbefore mentioned is in the opinion of said Common Council of more than local and ordinary public benefit, and the expenses of such work and improvement are made chargeable upon the district hereinafter described, and said Common Council does hereby declare said district to be the district benefited by said work and improvement, and to be assessed to pay the costs and expenses thereof. Said district is described as follows, to-wit: All that real property in the said City of San Diego included within the exterior boundary lines of said district, as shown upon that certain plat No. 1115, indicating the exterior boundary lines of such district, which plat, approved by the Common Council, is on file in the Office of the City Engineer of said City; excepting therefrom all public streets, roads, alleys, avenues and highways. Reference is hereby made to said plat for a particular description of such district. NOTICE IS HEREBY GIVEN, that on Monday, the 19th day of December, 1927, at 10:00 o'clock A.M., in the Council Chamber of the City Hall of said the City of San Diego, any and all persons having any objections to the proposed work or improvement, or to the grade to which said work is to be done, may appear before said Common Council and show cause why said proposed improvement should not be carried out in accordance with this Resolution.

1

That the Clerk of said City be, and he is hereby directed to cause this Resolution of Intention to be published twice in the Evening Tribune, a daily newspaper published and circulated in said City, and hereby designated for that purpose by the Common Council.

That the Street Superintendent of said City shall, after the adoption of this Resolution of Intention, cause to be conspicuously posted along the line of said contemplated work or improvement, at not more than three hundred feet in distance apart, but not less than three in all, notices of the passage of this Resolution of Intention, and when the work to be done is only upon an entire crossing or intersection, or any part thereof, he shall cause such notices to be conspicuously posted in front of each quarter block or irregular block liable to be assessed, and when the work is chargeable upon a district, he shall cause such notices to be conspicuously posted upon all open Streets within such district at not more than three hundred feet in distance apart on each Street so posted; all in the time, form and manner required by law; and thereupon said Superintendent of Streets shall cause to be filed in the Office of the City Clerk of said City, an affidavit showing the posting of said notices. of improvement. The Common Council does not deem it advisable that the Clerk mail copies of the notice of improvement to owners or reputed owners, and he is not required to mail the same. All of the herein proposed work shall be done in pursuance of an Act of the Legislature of the State of California, designated as the "Improvement Act of 1911", approved April 7, 1911, and amendments thereto. Passed and adopted by the said Common Council of the said City of San Diego. California, this 21st day of November, 1927, by the following vote, to-wit: AYES-Councilmen Bruschi, Dowell, Maire, McMullen and Seifert NOES-None ABSENT-None HARRY C. CLARK President of the Common Council of the City of San Diego. California I HEREBY CERTIFY that the above and foregoing resolution of intention was passed by the common council of the said City of San Diego, at the time and by the vote above stated. ALLEN H. WRHGHT City Clerk of the City of San Diego, California, and Ex-Officio (SEAL) Clerk of the Common Council of the City of San Diego. By CLARK M. FOOTE, JR. Deputy. R E S O L U T I O N NO. 43639APPOINTING TIME AND PLACE FOR HEARING PROTESTS, AND DIRECTING CLERK TO GIVE NOTICE OF SAID HEARING. LA JOLLA LIGHTING DISTRICT NO. 1. Whereas, the City Engineer of the City of San Diego, California, having made and filed on the 16th day of November, 1927, with the Clerk of the Common Council of said City of San Diego, a report, in writing, as required by Resolution of Intention No. 43186. adopted by said Common Council on the 10th day of October, 1927, and on file in the Office of the City Clerk of said City, and said Clerk having presented the said report to said Common Council for consideration, and said report appearing in all particulars to be in the form and substance required by law, NOW THEREFORE, BE IT RESOLVED, by the Common Council of the City of San Diego, as follows: . That Monday, the 19th day of December, 1927, at 10:00 o'clock in the forenoon of said day, and the gouncil Chamber on the second floor of the City Hall, situate on the southwest corner of Fifth and G Streets, in said City of San Diego, be, and the same hereby are appointed as the time and place for hearing protests in relation to the following proposed improvement. to-wit: The furnishing of electric current for the lighting of the following Streets in the City of San Diego, California, to-wit: LA JOLIA BOULEVARD, between the northerly line of Genter Street produced west and the southerly line of Prospect Street; PROSPECT STREET, between the westerly line of La Jolla Boulevard and the termination of said Prospect Street in Prospect Place; PROSPECT PLACE, between the termination of Prospect Street in Prospect Place and a line 2.5 feet southerly from the southerly line of Torrey Road; GIRARD AVENUE, between the northerly line of Silverado Street and the southerly line of Prospect Street; WALL STREET, BEtween the easterly line of Girard Avenue and the westerly line of Ivanhoe Avenue; and HERSCHEL AVENUE, between the southerly line of Prospect Street and the northerly line of Silverado Street; Together with the maintenance of the posts, wires, conduits and lamps on the said Streets, within the limits above mentioned. Such furnishing of electric current and such maintenance of appliances shall be for the period beginning on the 1st day of January, 1928, and ending on the 31st day of December, 1928.

All of said work shall be done strictly in accordance with the plans and specifications contained in the report of the City Engineer of said City, being Document entitled: "Engineer's Report on La Jolla Lighting District No. 1", on file in the Office of the City

Clerk of said City. And said Clerk of said Common Council is hereby directed to cause to be conspicuously posted along all Streets and parts of Streets and other public places and rights of way owned or held by said City where any work or improvement described in said Resolution of In-tention is to be done or made, notices of the passage of said Resolution of Intention and of the filing of said report, in the manner and in the form required by law, and shall also the filling of said report, in the manner and in the form required by law, and shall also cause a notice similar in substance to be published by two consecutive insertions in the Evening Tribune, a daily newspaper published and circulated in the City of San Diego, said newspaper being hereby designated by said Common Council for that purpose. And said Clerk is hereby further directed to post and publish the said notice, as above provided, at least ten days before the date set for the hearing of said protests. Passed and adopted by the said Common Council of the said City of San Diego,

California, this 21st day of November, 1927, by the following vote, to-wit: AYES-/ Councilmen Bruschi, Dowell, Maire, McMullen and Seifert NOES-None

ABSENT-None

122

HARRY C. CLARK President of the Common Council of the City of San Diego, California. I HEREBY CERTIFY that the above and foregoing Resolution was passed by the Common Council of the said City of San Diego, at the time and by the vote above stated. ALLEN H. WRIGHT City Clerk of the City of San Diego, California, and Ex-Officio (SEAL) Clerk of the Common Council of the City of San Diego. By CLARK M. FOOTE, JR., Deputy.

RESOLUTION NO. 43640 GRANTING PROPERTY OWNERS PERMISSION TO PAVE THE ALLEY IN M. GURWELL'S SUBDIVISION BY PRIVATE CONTRACT.

. BE IT RESOLVED by the Common Council of the City of San Diego, as follows:

That in accordance with the petition filed under Document No. 213939 in the Office of the City Clerk of said City on October 24, 1927, permission is hereby granted to M. Gurwell, D. E. and Nellie G. Taylor, Elsie Alyce Hall, H. H. Hall, Jennie V. G. Niederhauser, Samuel W. Niederhauser and C. H; Smith to pave the ALLEY IN M. GURWELL'S SUBDIVISION, in the City of San Diego, California, by private contract; said work to be done in accordance with specifications to be furnished by the City Engineer of said City.

Provided, that as part of said work, said property owners shall construct and install sufficient and proper fences, guards and barriers to safeguard said Street, and shall also construct all necessary conduits, drains, pipes, catch-basins and gutters for the proper drainage of said Street, between said points.

In case any electric poles or apparatus, or any public service pipes or conduits are encountered in the course of such private improvement, the person making such improvement shall serve notice upon the person, company or corporation owning or controlling such public utilities, to lower, remove or protect the same before such private improvement shall be made.

That all of said work shall be done under the direction and to the satisfaction of the Superintendent of Streets of said City, and all surplus dirt shall be deposited at the places designated by said Superintendent of Streets.

That said work shall be commenced on or before the 1st day of December, 1927, and shall be fully completed on or before the 1st day of January, 1928.

Passed and adopted by the said Common Council of the said City of San Diego, California, this 21st day of November, 1927, by the following vote, to-wit: AYES-Councilmen Bruschi, Dowell, Maire, McMullen and Seifert NOES-None ABSENT-None

HARRY C. CLARK

President of the Common Council of the City of San Diego, California. I HEREBY CERTIFY that the above and foregoing Resolution was passed by the Common Council of the said City of San Diego, at the time and by the vote above stated. ALLEN H. WRIGHT

City Clerk of the City of San Diego, California, and Ex-Officio Clerk of the Common Council of said City.

(SEAL)

By CLARK M. FOOTE, JR.,

Deputy.

## RESOLUTION NO. 43641

GRANTING SAM S. PORTER PERMISSION TO PAVE A PORTION

OF OTSEGO DRIVE BY PRIVATE CONTRACT.

BE IT RESOLVED by the Common Council of the City of San Diego, as follows: That in accordance with the petition filed under Document No. 214655, in the Office of the City Clerk of said City on November 10, 1927, permission is hereby granted to Sam S. Porter to pave a portion of OTSEGO DRIVE, at Curlew Street, in the City of San Diego, California, by private contract and according to the plan thereof attached to said Document No. 214655; said work to be done in accordance with specifications to be furnished by the City Engineer of said City;

Provided, that as part of said work, said property owners shall construct and install sufficient and proper fences, guards and barriers to safeguard said Street, and shall also construct all necessary conduits, drains, pipes, catch-basins and gutters for the proper drainage of said Street, between said points.

In case any electric poles or apparatus, or any public service pipes or conduits are encountered in the course of such private improvement, the person making such improvement shall serve notice upon the person, company or corporation owning or controlling such public utilities, to lower, remove or protect the same before such private improvement shall be made.

That all of said work shall be done under the direction and to the satisfaction of the Superintendent of Streets of said City, and all surplus dirt shall be deposited at the places designated by said Superintendent of Streets.

That said work shall be commenced on or before the 1st day of December, 1927, and shall be fully completed on or before the 1st day of February, 1928.

Passed and adopted by the said Common Council of the said City of San Diego, California, this 21st day of November, 1927, by the following vote, to-wit: AYES-Councilmen Bruschi, Dowell, Maire, McMullen and Seifert NOES-None

ABSENT-None

HARRY C. CLARK

President of the Common Council of the City of San Diego, California, I HEREBY CERTIFY that the above and foregoing Resolution was passed by the Common Council of the said City of San Diego, at the time and by the vote above stated. ALLEN H. WRIGHT City Clerk of the City of San Diego, California, and Ex-Officio Clerk of the Common Council of said City. By CLARK M. FOOTE, JR Deputy.

#### RESOLUTION NO. 43642

GRANTING MERCY HOSPITAL OF THE SISTERS OF MERCY OF THE CITY OF SAN DIEGO, CALIFORNIA, PERMISSION TO IM-PROVE A PORTION OF SEVENTH STREET BY PRIVATE CONTRACT. BE IT RESOLVED by the Common Council of the City of San Diego, as follows:

That in accordance with the petition filed under Document No. 214189, in the Office of the City Clerk of said City on October 29, 1927, permission is hereby granted to Mercy Hospital of the Sisters of Mercy of the City of San Diego, California, to pave, construct sidewalks and curbs and install sewer and water mains in SEVENTH STREET, between University Avenue and Washington Street, in the City of San Diego, California, by private contract; said work to be done in accordance with specifications to be furnished by the City Engineer of said City;

Provided, that as part of said Work, said property owners shall construct and install sufficient and proper fences, guards and barriers to safeguard said Street, and shall also construct all necessary conduits, drains, pipes, catch-basins and gutters for the proper drainage of said Street, between said points.

In case any electric poles or apparatus, or any public service pipes or conduits are encountered in the course of such private improvement, the person making such improvement shall serve notice upon the person, company or corporation owning or controlling such public utilities, to lower, remove or protect the same before such private improvement shall be made.

That all of said work shall be done under the direction and to the satisfaction of the Superintendent of Streets of said City, and all surplus dirt shall be deposited at the places designated by said Superintendent of Streets.

That said work shall be commenced on or before the 1st day of December, 1927, and shall be fully completed on or before the 1st day of February, 1928.

Passed and adopted by the said Common Council of the said City of San Diego, California, this 21st day of November, 1927, by the following vote, to-wit: AYES-Councilmen Bruschi. Dowell, Maire. McMullen and Seifert NOES-None

#### HARRY C. CLARK

President of the Common Council of the City of San Diego, California. I HEREBY CERTIFY that the above and foregoing Resolution was passed by the Common Council of the said City of San Diego, at the time and by the vote above stated. ALLEN H. WRIGHT

City Clerk of the City of San Diego, California, and Ex-Officio Clerk of the Common Council of said City. By CLARK M. FOOTE, JR.

Deputy.

## RESOLUTION NO. 43643

BE IT RESOLVED by the Common Council of the City of San Diego, as follows: That the Diagram of the property affected or benefited by the work of improvement to be done on Brant, Albatross, Front, First, Olive, Palm Streets, et al., paving, in said City of San Diego, as described in Resolution of Intention No. 41830, and to be assessed to pay the expenses thereof, which said diagram has been made by the City Engineer of the City of San Diego, California, pursuant to directions from this Common Council, and which said diagram is dated November 18th, 1927, be, and the same is hereby approved.

And The Clerk of said City is directed at the same time of this approval, to certify the fact and date thereof, and to immediately deliver said diagram so certified to the Superintendent of Streets of said City.

## RESOLUTION NO. 43644

BE IT RESOLVED by the Common Council of the City of San Diego, as follows: That the Diagram of the property affected or benefited by the work of improvement to be done on Paving Diamond Street, Missouri Street, et al., in said City of San Diego, as described in Resolution of Intention No. 40923, and to be assessed to pay the expenses thereof, which said diagram has been made by the City Engineer of the City of San Diego, California, pursuant to directions from this Common Council, and which said diagram is dated November 18th, 1927, be, and the same is hereby approved.

And the Clerk of said City is directed at the same time of this approval, to certify the fact and date thereof, and to immediately deliver said diagram so certified to the Superintendent of Streets of said City.

## RESOLUTION NO. 43645

BE IT RESOLVED by the Common Council of the City of San Diego, as follows: That the Diagram of the property affected or benefited by the work of improvement to be done on Fir Street, paving, in said City of San Diego, as described in Resolution of Intention No. 42193, and to be assessed to pay the expenses thereof, which said diagram has been made by the City Engineer of the City of San Diego, California, pursuant to directions from this Common Council, and which said diagram is dated November 18th, 1927, be, and the same is hereby approved.

And the Clerk of said City is directed at the same time of this approval, to certify the fact and date thereof, and to immediately deliver said diagram so certified to the Superintendent of Streets of said City.

## RESOLUTION NO. 43646

BE IT RESOLVED by the Common Council of the City of San Diego, as follows: That the Diagram of the property affected or benefited by the work of improvement

124

ABSENT-None

(SEAL)

to be done on Longview Road and Sunset Boulevard, paving, in said City of San Diego, as described in Resolution of Intention No. 42191, and to be assessed to pay the expenses there of, which said diagram has been made by the City Engineer of the City of San Diego, California, pursuant to directions from this Common Council, and which said diagram is dated November, 18th, 1927, be, and the same is hereby approved.

And the Clerk of said City is directed at the same time of this approval, to certify the fact and date thereof, and to immediately deliver said diagram so certified to the Superintendent of Streets of said City.

### RESOLUTION NO. 43647

BE IT RESOLVED by the Common Council of the City of San Diego, as follows: That the Diagram of the property affected or benefited by the work of improvement to be done on Orange Avenue, Polk Avenue, Bancroft Street and Boundary Street, paving, in said City of San Diego, as described in Resolution of Intention No. 41594, and to be assessed to pay the expenses thereof, which said diagram has been made by the City Engineer of the City of San Diego, California, pursuant to directions from this Common Council, and which said diagram is dated November, 19th, 1927, be, and the same is hereby approved. And the Clerk of said City is directed at the same time of this approval, to certi-

fy the fact and date thereof, and ti immediately deliver said diagram so certified to the Superintendent of Streets of said City.

> . RESOLUTION NO. 43648 DIRECTING NOTICE OF FILING OF ASSESSMENT AND OF THE TIME AND PLACE OF HEARING THEREOF.

RESOLVED, by the Common Council of the City of San Diego. California:

That the City Clerk of said City be, and he is hereby, authorized and directed to give notice of the filing by the Superintendent of Streets of said City of his assessment No. 1075, made to cover the costs and expenses of the work done upon Alley, Block 39, La Jolla Park, in said City, under Resolution of Intention No. 41889, adopted June 6, 1927, by said Council and also of the time and the place, to be therein fixed by said Clerk, when all persons interested in said work or assessment will be heard by said Common Council, by posting, mailing and publishing such notice in manner and form required by law, requiring all persons interested therein and feeling aggrieved thereby, to file in writing their appeals therefrom, prior to the day fixed for said hearing. Such notice shall be published twice in the EVENING TRIBUNE, a newspaper published and circulated daily in said City (except Sunday) and hereby designated for that purpose. The first publication of such notice shall be not less than fifteen (15) days before the time fixed for such hearing.

> R E S O L U T I O N NO. 43649 DIRECTING NOTICE OF FILING OF ASSESSMENT AND OF THE TIME AND PLACE OF HEARING THEREOF.

RESOLVED, by the Common Council of the City of San Diego, California: That the City Clerk of said City be, and he is hereby, authorized and directed to give notice of the filing by the Superintendent of Streets of said City of his assessment No. 1074, made to cover the costs and expenses of the work done upon Loring Street, Beryl Street, Law Street, Cass Street, Allison Street and Wilbur Avenue in said City, under Resolution of Intention No. 40922, adopted March 14, 1927, by said Council and also of the time and the place, to be therein fixed by said Clerk, when all persons interested in said work or assessment will be heard by said Common Council, by posting, mailing and publishing3 such notice in manner and form required by law, requiring all persons interested therein and feeling aggrieved thereby, to file in writing their appeals therefrom, prior to the day fixed for said hearing. Such notice shall be published twice in the EVENING TRIBUNE, A newspaper published and circulated daily in said City (except Sunday) and hereby designated for that purpose. The first publication of such notice shall be not less than fifteen (15) days before the time fixed for such hearing.

#### RESOLUTION NO. 43650

BE IT RESOLVED by the Common Council of the City of San Diego, as follows: That the City Engineer is hereby directed to furnish this Common Council with plans, drawings, typical cross-sections and specifications for the construction and installation of WATER MAINS IN THE ALLEYS IN BLOCKS 69, 80, 96, 108 AND 125, AMENDED MAP OF CITY HEIGHTS, in said City.

That said City Engineer is further directed to prepare a plat showing the exterior boundaries of the district of lands in said City to be affected and benefited by, and to be assessed to pay the costs and expenses of said improvement.

## RESOLUTION NO. 43651

BE IT RESOLVED by the Common Council of the City of San Diego, as follows:

That the City Engineer is hereby directed to furnish this Common Council with plans, drawings, typical cross-sections and specifications for the grading, paving and curbing, and construction of sewers in UDAL STREET, between Locust Street and Evergreen Street, in said City.

That said City Engineer is further directed to prepare a plat showing the exterior boundaries of the district of lands in said City to be affected and benefited by, and to be assessed to pay the costs and expenses of said improvement.

## RESOLUTION NO. 43652

BE IT RESOLVED by the Common Council of the City of San Diego, as follows:

That Monday the 28th day of November, 1927, at the hour of 10:00 o'clock A.M., in the Council Chamber of the City Hall in the City of San Diego, California, is hereby fixed as the time and place for hereing the protest of the W. H. HOPKINS et al against the opening and extending of 68TH STREET, in said City, under Resolution of Intention No. 43124, adopted by the Common Council, October 3rd, 1927; and the City Clerk of said City is hereby authorized and directed to give notice of said hearing in the manner and form required by law.

## $\mathbf{R} \in \mathbf{S} \circ \mathbf{L} \cup \mathbf{T} \mathbf{I} \circ \mathbf{N} \quad \mathbf{NO.} \quad 43653$

BE IT RESOLVED by the Common Council of the City of San Diego, as follows: That a majority of the members of the Common Council be, and they are hereby authorized and directed to enter into contract with H. H. Peterson for the construction of an outfall sewer across the property of the United States Marine Corps Base, in accordance with the plans and specifications referred to in said contract and for the contract price therein set forth.

### RESOLUTION NO. 43654

BE IT RESOLVED by the Common Council of the City of San Diego, as follows: That the deed of Agnes B. Bollinger, Sue Elizabeth Abbott and Margaret L. Fickeisen, executed in favor of the City of San Diego, bearing date September 14, 1927, conveying to said City all of Lots 1 and 34, and the westerly 17.2 feet of Lots 2 and 33, Block 3 of Ocean Villa Tract, according to Map thereof No. 977, and all of Lot 1, and the westerly 17.2 feet of Lot 2, Block 3, First Addition to Ocean Villa Tract, according to Map thereof No. 1039, said Maps being on file in the Office of the County Recorder of San Diego County, California, be, and the said deed is hereby accepted; and the lands therein conveyed are hereby set aside and dedicated to the public use as and for a public Street and the same is hereby named ALLISON STREET;

And the City Clerk of said City is hereby authorized and directed to file the said deed of record in the Office of the County Recorder of San Diego County, California, together with a certified copy of this Resolution.

## RESOLUTION NO. 43655

BE IT RESOLVED by the Common Council of the City of San Diego, as follows: That the deed of Lemuel L. Fish and Lula I. Fish, executed in favor of the City of San Diego, bearing date September 10, 1927, conveying to said City an easement and right of way for deposit of earth material over, upon and across the West 10 feet of Lots 43, and 44, Block 195, University Heights, according to Amended Map thereof made by G.A.d'Hemecourt, filed in the Office of the County Recorder of San Diego County, California, be and the said deed is hereby accepted on the conditions therein expressed;

And the City Clerk of said City is hereby authorized and directed to file the said deed of record in the Office of the County Recorder of San Diego County, California, together with a certified copy of this Resolution.

### RESOLUTION NO. 43656

BE IT RESOLVED by the Common Council of the City of San Diego, as follows: That the deed of Howard R. Kavanagh, executed in favor of the City of San Diego, bearing date October 26, 1927, conveying to said City an easement and right of way for sewer purposes through, along and across the northeasterly six feet of Lot 4, Block 34, Point Loma Heights, according to the Official Map thereof on file in the Office of the County Recorder of San Diego County, California, be, and the said deed is hereby accepted on the conditions therein expressed;

And the City Clerk of said City is hereby authorized and directed to file the said deed of record in the Office of the County Recorder of San Diego County, California, together with a certified copy of this Resolution.

#### RESOLUTION NO. 43657

BE IT RESOLVED by the Common Council of the City of San Diego, as follows: That the deed of Nora Marshall, executed in favor of the City of San Diego, bearing date October 3, 1927, conveying to said City an easement and right of way for sewer purposes through, along and across the northwesterly six feet of Lot 17, Block 5, Loma Alta No. 1, according to Map thereof No. 1078 filed in the Office of the County Recorder of San Diego County, California, be, and the said deed is hereby accepted on the conditions therein expressed;

And the City Clerk of said City is hereby authorized and directed to file the said deed of record in the Office of the County Recorder of San Diego County, California, together with a certified copy of this Resolution.

# RESOLUTION NO. 43658

BE IT RESOLVED by the Common Council of the City of San Diego, as follows: That the deed of Adolph Muebleisen and Vesta C. Muehleisen, executed in favor of the City of San Diego, bearing date October 7, 1927, conveying to said City an easement and right of way for sewer purposes through, along and across a portion of the northeasterly 1/2 of State Street closed and a portion of the northwesterly 15 feet of Vine Street closed adjoining and contiguous to Lots 5 and 6, Block 152, Middletown, according to Map thereof on file in the Office of the County Recorder of San Diego County, California, be, and the said deed is hereby accpeted on the conditions therein expressed;

And the City Clerk of said City is hereby authorized and directed to file the said deed of record in the Office of the County Recorder of San Diego County, California, together with a certified copy of this Resolution.

## RESOLUTION NO. 43659

BE IT RESOLVED by the Common Council of the City of San Diego, as follows: That the deed of Catherine Watson Paton, Marjory Ireland and Annie McNab, executed in favor of the City of San Diego, bearing date October 11, 1927, conveying to said City an easement and right of way for sewer purposes through, along and across the northwesterly six feet of Lots 17, Block 5, Loma Alta No. 1, according to Map thereof No. 1078, filed in the Office of the County Recorder of San Diego County, California, be, and the said deed is hereby accepted on the conditions therein expressed;

And the City Clerk of said City is hereby authorized and directed to file the said deed of record in the Office of the County Recorder of San Diego County, California, together with a certified copy of this Resolution.

## RESOLUTION NO. 43660

BE IT RESOLVED by the Common Council of the City of San Diego, as follows: That the deed of Malvine Rottman, Charles Kraushaar, Morris Breitbard and Bessie Breitbard, William Wolff and Katherine Wolff, executed in favor of the City of San Diego, bearing date October 31, 1927, conveying to said City for Street purposes a portion of Lot 11, in Block 180 of the Subdivision of Pueblo Lot 1157 for Mannasse and Schiller, according to Map thereof No. 209, filed in the Office of the County Recorder of San Diego County, California, July 11, 1870, be, and the said deed is hereby accepted, and the lands therein conveyed are hereby set aside and dedicated to the public use as and for a public Street and the same is hereby named 17TH STREET;

And the City Clerk of said City is hereby authorized and directed to file the said deed of record in the Office of the County Recorder of San Diego County, California, together with a certified copy of this Resolution.

### RESOLUTION NO. 43661

BE IT RESOLVED by the Common Council of the City of San Diego, as follows: That the quitclaim deed of Fay Smith and Nellie M. Smith, executed in favor of the City of San Diego, bearing date October 21, 1927, conveying to said City an easement and right of way for the deposit of earth material over, upon and across the West 10 feet of Lots 43, and 44, Block 195, University Heights, according to Amended Map thereof made by G. A. d'Hemecourt, filed in the Office of the County Recorder of San Diego County, California, be, and the said quitclaim deed is hereby accepted on the conditions therein expressed;

And the City Clerk of said City is hereby authorized and directed to file the said deed of record in the Office of the County Recorder of San Diego County, California, together with a certified copy of this Resolution.

### RESOLUTION NO. 43662

BE IT RESOLVED by the common council of the City of San Diego, as follows: That the subordination agreement between the Southern Title & Trust Company and The City of San Diego, bearing date November 2, 1927, wherein said Southern Title & Trust Company subordinates all its right, title and interest under a certain deed of trust to the right of way and easement heretofore conveyed to the City of San Diego for sewer purposes, through, along and across a portion of the northeasterly 1/2 of State Street closed to public use and a portion of the northwesterly 15 feet of Vine Street closed to public use, adjoining and contiguous to Lots 5 and 6, Block 152, Middletown, be, and the said subordination agreement is hereby accepted on the conditions therein expressed;

And the City Clerk of said City is hereby authorized and directed to file the said subordination agreement of record in the Office of the County Recorder of San Diego County, California, together with a certified copy of this Resolution.

## RESOLUTION NO. 43663

BE IT RESOLVED by the Common Council of the City of San Diego, as follows:

That the Subordination Agreement between the Union Trust Company of San Diego and the City of San Diego, bearing date November 1st, 1927, wherein said Union Trust Company of San Diego subordinates all of its right, title and interest under a certain deed of trust, to the right of way and easement heretofore conveyed to the City of San Diego for deposit of earth material over, upon and across the west 10 feet of Lots 43 and 44, Block 195, University Heights, according to Amended Map thereof made by G. A. d'Hemecourt, filed in the Office of the County Recorder of San Diego County, California, be, and the said subordination agreement is hereby accepted on the conditions therein expressed;

And the City Clerk of said City is hereby authorized and directed to file the said subordination agreement of record in the Office of the County Recorder of San Diego County, California. together with a certified copy of this Resolution.

## RESOLUTION NO. 43664

BE IT RESOLVED by the Common Council of the City of San Diego, as follows: That the deed of James E. Young and Minnie L. Young, executed in favor of the City of San Diego, bearing date August 16, 1927, conveying to said City for Street purposes a portion of Block 408, Old San Diego, according to Miscellaneous Map No. 40, thereof on file in the Office of the County Recorder of San Diego County, California, be, and the said deed is hereby accepted; and the lands therein conveyed are hereby set aside and dedicated to the public use as and for a public Street and the same is hereby named SAN DIEGO AVENUE;

And the City Clerk of said City is hereby authorized and directed to file the said deed of record in the Office of the County Recorder of San Diego County, California, together with a certified copy of this Resolution.

## RESOLUTION NO. 43**6**65

BE IT RESOLVED by the Common Council of the City of San Diego, as follows: That the deed of James E. Young and Minnie L. Young, executed in favor of the City of San Diego, bearing date August 16, 1927, conveying to said City for Street purposes a portion of Lot 1, Block 408, Old San Diego, according to Map thereof on file in the Office of the County Recorder of San Diego County, California, be, and the said deed is hereby accepted,

and the lands therein conveyed are hereby set aside and dedicated to the public use as and for a public Street and the same is hereby named SAN DIEGO AVENUE; And the City Clerk of said City is hereby authorized and directed to file the said deed of record in the Office of the County Recorder of San Diego County, California, together with a certified copy of this Resolution.

## RESOLUTION NO. 43666

BE IT RESOLVED by the Common Council of the City of San Diego, as follows: That the City Auditor be, and he is hereby authorized and directed to issue to Wm. H. Jones, 522 - 7th Street, a free license to sell pencils on the Street.

## RESOLUTION NO. 43667

BE IT RESOLVED by the Common Council of the City of San Diego, as follows: That the protest of Mrs. Jemima H. Heldring et al, filed in the Office of the City Clerk November 5th, 1927, under Document No. 214482, against the work of paving and otherwise improving of Lincoln Avenue, under Resolution of Intention No. 43183, adopted by the Common Council, October 10th, 1927, be, and the said protest is hereby sustained;

And that Resolution No. 43171, adopted October 10th, 1927, adopting the plans and specifications for said work and Resolution of Intention No. 43183, adopted October 10th, 1927, for said work and improvement, be, and the same are hereby repealed and all subsequent proceedings taken thereunder are hereby abandoned.

#### RESOLUTION NO. 43668

BE IT RESOLVED by the Common Council of the City of San Diego, as follows: That the City Attorney, be, and he is hereby directed to render to this Common Council an opinion as to whether or not the Board of Supervisors have authority to exempt City-owned property in the County of San Diego from taxation;

And also whether or not the City can assess County owned property lying within the limits of the City of San Diego.

## RESOLUTION NO. 43669

BE IT RESOLVED by the Common Council of the City of San Diego, as follows:

That the City Auditor be, and he is hereby authorized and directed to issue to Dan Schonbach, c/o Admiral Hotel, a free license to make and sell small tintype pictures on the Street, outside of the congested district. This license is to cover the service of no assistants whatever.

### RESOLUTION NO. 43670

BE IT RESOLVED by the Common Council of the City of San Diego, as follows: That an extension of thirty (30) days from December 1, 1927, be, and it is hereby granted to M. D. Goodbody, within which to complete the contract for paving and otherwise improving El Cajon Avenue, 58th Street, et al., as more particularly described in Resolution of Intention No. 40163, adopted January 3, 1927. The Superintendent of Streets is hereby authorized and directed to endorse said extension of time upon the contract for the doing of said work.

### RESOLUTION NO. 43671

BE IT RESOLVED by the Common Council of the City of San Diego, as follows: That the City Auditor be, and he is hereby authorized to issue to C. M. Pearson, 1051 Fourth Street, a regular license to conduct an auction sale at the location mentioned. beginning December 1st, 1927. Permission is also given to conduct this Sale in the evening.

## RESOLUTION NO. 43672

BE IT RESOLVED by the Common Council of the City of San Diego, as follows: That the City Auditor be, and he is hereby authorized and directed to issue to R. P. Miller, c/o Olympia Rooms, a free license for a period of two weeks ending December 6th, 1927, to sell lead pencils, subject to instructions as to location from the Police Department.

## RESOLUTION NO. 43673

BE IT RESOLVED by the Common Council of the City of San Diego, as follows: That the City Auditor be, and he is hereby authorized and directed to issue to Albert Johnson, 425 E Street, a free license for a period of two weeks ending December 6th, 1927, to sell peneils on the Streets, subject to location instructions from the Police Department.

## R E S O L U T I O N NO. 43674 GRANTING RUSS LUMBER & MILL CO. PERMISSION TO PAVE A PORTION OF FRONT STREET BY PRIVATE CONTRACT.

BE IT RESOLVED by the Common Council of the City of San Diego, as follows: That in accordance with the petition filed under Document No. 214502 in the Office of the City Clerk of said City on November 5, 1927, permission is hereby granted to Russ Lumber & Mill Co. to pave FRONT STREET, between the south line of Island Avenue and the north line of the right-of-way of the San Diego & Arizona Railway Company, in the City of San Diego, California, by private contract; said work to be done in accordance with specifications to be furnished by the City Engineer of said City; such permission being granted on the condition that the said Russ Lumber & Mill Co., or its successors in interest, shall, when so requesteddby the City of San Diego, replace the contemplated commercial gutter with a standard curbing and sidewalk.

Provided, that as part of said work, said property owners shall construct and install sufficient and proper fences, guards and barriers to safeguard said Street, and shall also construct all necessary conduits, drains, pipes, catch-basins and gutters for the proper drainage of said Street, between said points.

In case any electric poles or apparatus, or any public service pipes or conduits are encountered in the course of such private improvement, the person making such improvement shall serve notice upon the person, company or corporation owning or controlling such public utilities, to lower, remove or protect the same before such private improvement shall be made.

That all of said work shall be done under the direction and to the satisfaction of the Superintendent of Streets of said City, and all surplus dirt shall be deposited at the places designated by said Superintendent of Streets.

That said work shall be commenced on or before the 1st day of December, 1927, and shall be fully completed on or before the 1st day of February, 1928.

Passed and adopted by the said Common Council of the said City of San Diego, California, this 21st day of November, 1927, by the following vote, towit: AYES-Councilmen Bruschi, Dowell, Maire, McMullen and Seifert NOES-None

ABSENT-None

HARRY C. CLARK

President of the Common Council of the City of San Diego, California. I HEREBY CERTIFY that the above and foregoing Resolution was passed by the Common Council of the said City of San Diego, at the time and by the vote above stated. ALLEN H. WRIGHT

(SEAL)

City Clerk of the City of San Diego, California, and Ex-Officio Clerk of the Common Council of said City.

By CLARK M. FOOTE, JR.,

Deputy.

R E S O L U T I O N NO. 43675 ACQUISITION AND IMPROVEMENT DISTRICT NO. 2, BEFORE THE COMMON COUNCIL OF THE CITY OF SAN DIEGO, COUNTY OF SAN DIEGO, STATE OF CALIFORNIA. IN THE MATTER OF ACQUISITION ) AND IMPROVEMENT DISTRICT NO.2. ) RESOLUTION OF AWARD OF CONTRACT.

OF THE CITY OF SAN DIEGO,

CALIFORNIA.

WHEREAS, this Common Council of the City of San Diego, California, proceeding under and by virtue of the "Acquisition and Improvement Act of 1925", as amended, and in the matter of Acquisition and Improvement District No. 2 of the City of San Diego, did on November 7, 1927, duly adopt a Resolution wherein and whereby it ordered certain work to be done upon the Streets in the said Acquisition and Improvement District, which said work is particularly described in the Resolution of Intention in said matter, passed and adopted by this Common Council on October 17, 1927, which said Resolution of Intention is hereby expressly referred to for further particulars; and

WHEREAS, the said Resolution Ordering Improvement did require and direct the Clerk of this Common Council to give notice in the manner required by law inviting sealed bids for the doing of said work; and

WHEREAS, said Notice has been posted and published in the manner and form, and for the time required by law and the provisions of said Resolution; and

WHEREAS, in response to said Notice sealed bids for the **doing** of the said work have been delivered to the Clerk of this Common Council, and this Common Council did, in open session, on November 21, 1927, publicly open, examine and declare all bids received for the performance of said work, and the bid hereinafter mentioned having been accompanied by a bond in the manner and form and for the amount required by law, and acceptable to this Common Council.

NOW, THEREFORE, the Common Council of the City of San Diego, California, hereby resolves as follows:

Section 1. That this Common Council hereby rejects all of said bids except that next herein mentioned, and hereby awards the contract for the performance of said work and improvement to the lowest regular responsible bidder, to-wit: DAVID H. RYAN at the prices named in his bid for doing said work, which bid is on file in the Office of the Clerk of said Common Council. and which prices are as follows, to-wit:

. 50 .19 1.60 ALLEN H. WRIGHT. City Clerk of the City of San Diego, California. (SEAL) By CLARK M. FOOTE, JR. Deputy. SECTION 2. That the Clerk of this Common Council be and he is hereby directed to post, and keep posted for five days, at or near the Chamber Door of this Common Council, duly attested by him, a Notice of this Award, and to publish the same for two days in the "Evening Tribune", the newspaper heretofore designated by this Common Council for making all publications incident to the proceedings in the matter of said Acquisition and Improvement District. Passed and adopted by the said Common Council of the said City of San Diego, California, this 21st day of November, 1927, by the following vote, to-wit: AYES-Councilmen Bruschi, Dowell, Maire, McMullen and Seifert NOES-None ABSENT-None HARRY C. CLARK President of the Common Council of the City of San Diego, California. I HEREBY CERTIFY that the above and foregoing Resolution was passed by the Common Council of the said City of San Diego, at the time and by the vote, above stated. ALLEN H. WRIGHT City Clerk of the City of San Diego, California, and Ex-Officio Clerk of the Common Council of the City of San Diego. By CLARK M. FOOTE, JR. Deputy. RESOLUTION NO. 43676 IN THE MATTER OF ACQUISITION ) RESOLUTION DIRECTING THE AND IMPROVEMENT DISTRICT NO. PERSON TO PREPARE AND FUR-3, OF THE CITY OF SAN DIEGO. NISH SPECIFICATIONS FOR THE PROPOSED WORK. BE IT RESOLVED BY THE COMMON COUNCIL OF THE CITY OF SAN DIEGO, AS FOLLOWS: Section 1. That D. A. LOEBENSTEIN, a competent person, be, and he is hereby appointed and designated for the purpose of preparing and furnishing the Specifications

a constant and a second

Start and the second

for the work proposed to be made and done in the above numbered Acquisition and Improvement District; the same to be prepared and furnished in compliance with the requirements of the "Acquisiton and Improvement Act of 1925."

Section 2. And for the preparation and furnishing of the said specifications, his compensation shall be, and is hereby fixed at four per cent. (4%) of the contract cost of the said work.

Passed and adopted by the said Common Council of the said City of San Diego, California, this 21st day of November, 1927, by the following vote, to-wit: AYES-Councilmen Bruschi, Dowell, Maire, McMullen and Seifert NOES-None ABSENT-None HARRY C. CLARK President of the Common Council of the City of San Diego. California. I HEREBY CERTIFY that the above and foregoing Resolution was passed by the Common Council of the said City of San Diego, at the time and by the vote, above stated. ALLEN H. WRIGHT City Clerk of the City of San Diego, California, and  $E_{\rm X}$ -Officio Clerk of the Common Gouncil of the City of San Diego. (SEAL) By CLARK M. FOOTE, JR., Deputy. RESOLUTION NO. 43677 IN THE MATTER OF ACQUISITION ) RESOLUTION APPOINTING AND IMPROVEMENT DISTRICT NO. AND EMPLOYING "ENGINEER ) OF WORK". 3. OF THE CITY OF SAN DIEGO. BÉ IT RESOLVED BY THE COMMON COUNCIL OF THE CITY OF SAN DIEGO, AS FOLLOWS: Section 1. That D. A. LOEBENSTEIN, a competent engineer, be, and he is hereby appointed and employed as "Engineer of Work," for the purpose of doing and furnishing all the civil engineering work or services, surveying and all similar work or services necessary to the proper performance of the work to be done in the above numbered Acquisition and Improvement District. Section 2. And for the doing of the matters and things hereinbefore mentioned, his compensation shall be, and is hereby, fixed at three per cent. (3%) of the contract cost of

the said work.

(SEAL)

Passed and adopted by the said Common Council of the said City of San Diego, California, this 21st day of November, 1927, by the following vote, to-wit: AYES-Councilmen Bruschi, Dowell, Maire, McMullen and Seifert NOES-None ABSENT-None HARRY C. CLARK President of the Common Council of the City of San Diego, California I HEREBY CERTIFY that the above and foregoing Resolution was passed by the Common Council of the said City of San Diego, at the time and by the vote, above stated. ALLEN H. WRIGHT City Clerk of the City of San Diego, California, and Ex-Officio Clerk of the Common Council of the City of San Diego. (SEAL) By CLARK M. FOOTE, JR., Deputy. RESOLUTION NO. 43678 RESOLUTION APPOINTING IN THE MATTER OF ACQUISITION CROUCH & SANDERS TO AND IMPROVEMENT DISTRICT NO. ) · PREPARE PROCEEDINGS. 3. OF THE CITY OF SAN DIEGO. BÉ IT RESOLVED by the Common Council of the City of San Diego, as follows: Section 1. That CROUCH & SANDERS, a Co-partnership composed of Charles C. Crouch and Hugh A. Sanders, competent attorneys, are hereby employed to prepare all of the proceedings to be taken in the matter of the above numbered Acquisition and Improvement District, including resolutions, notices, orders, contracts, pleadings, judgements, court documents, and any, or all matters incident to the the consummation of the contemplated improvement and acquisition. Section 2. And for the doing of the matters and things hereinbefore mentioned, their compensation shall be, and is hereby fixed at two per cent. (2%) of the contract cost of the said work and acquisition. Passed and adopted by the said Common Council of the said City of San Diego, California, this 21st day of November, 1927, by the following vote, to-wit: AYES-Councilmen Bruschi, Dowell, Maire, McMullen and Seifert NOES-None ABSENT-None HA RRY C. CLARK President of the Common Council of the City of San Diego, California. I HEREBY CERTIFY that the above and foregoing Resolution was passed by the Common Council of the said City of San Diego, at the time and by the vote, above stated. ALLEN H. WRIGHT City Clerk of the City of San Diego, California, and Ex-Officio Clerk of the Common Council of the City of San Diego. (SEAL) By CLARK M. FOOTE, JR., Deputy. RESOLUTION NO. 43679 BE IT RESOLVED by the Common Council of the City of San Diego, as follows: That permission be, and it is hereby granted to the Mercy Hospital to occupy Lewis Street between Fifth and Sixth Streets, in front of the nurses' home November 21st, 22nd and 23rd, 1927, for use of a Bazaar for the benefit of the Mercy Hospital. RESOLUTION NO. 43680 RESOLUTION DIRECTING APPLICATION TO STATE BOARD OF HEALTH FOR PERMIT TO CONSTRUCT SEWER SYSTEM IN PACIFIC BEACH. BE IT RESOLVED by the Common Council of the City of San Diego, as follows: That pursuant and subject to the terms, conditions and provisions of the Public Health Act of the State of California, approved March 23, 1907, and all amendments thereto, application be made by the City of San Diego to the State Board of Health of the State of California, for permit and authority to construct and maintain an outfall sewer pipe line from a settling tank to be constructed at Loring Street, in Pacific Beach, said pipe line to extend approximately 1400 feet beyond the mean high tide line, into the waters of the Pacific Ocean, in accordance with the plans, and specifications therefor.

BE IT FUHTHER RESOLVED, that Harry C. Clark, Mayor of said City of San Diego, be, and he is hereby authorized and directed to cause the necessary data to be prepared and investigation to be made, and in the name of the said City of San Diego to sign and file

such application with the said State Board of Health. Passed and adopted by the said Common Council of the said City of San Diego, California, this 21st day of November, 1927, by the following vote, to-wit: AYES-Councilmen Bruschi, Dowell, Maire, McMullen and Seifert NOES- None ABSENT-None HARRY C. CLARK President of the Common Council of the City of San Diego, California. I HEREBY CERTIFY that the above and foregoing Resolution was passed by the Common Council of the said City of San Diego, at the time and by the vote, above stated. ALLEN H. WRIGHT City Clerk of the City of San Diego, California, and Ex-Officio Clerk of the Common Council of the City of San Diego. (SEAL) By CLARK M. FOOTE, JR., Deputy. RESOLUTION NO. 43681 BE IT RESOLVED by the Common Council of the City of San Diego, as follows: That James Gleason, be, and he is hereby appointed a Special Police Officer, without compensation, as recommended by the Chief of Police in Document No. 215006. RESOLUTION NO. 43682 BE IT RESOLVED by the Common Council of the City of San Diego, as follows: That Roy P. Knotts, be, and he is hereby appointed a Special Police Officer, with-out compensation, as recommended by the Chief of Police in Document No. 215005.

RESOLUTION NO. 43683

BE IT RESOLVED by the Common Council of the City of San Diego, as follows: That permission be, and it is hereby granted to the San Diego State College to have a parage of automobiles on Wednesday, November 23rd, 1927, in the downtown district, subject to police regulation, and with a motorcycle escort, providing that all machines are driven at the legal rate of speed.

131

#### RESOLUTION NO. 43684

BE IT RESOLVED by the Common Council of the City of San Diego, as follows: That permission be, and it is hereby granted to the North Park Business Club, 3822 - 30th Street, to place approximately 100 small evergreen trees in front of business houses in the North Park District.

## RESOLUTION NO. 43685

BE IT RESOLVED by the Common Council of the City of San Diego, as follows: That permission be, and it is hereby granted to the Capitol Electric Company to construct a sign reading "Vitaphone" in 27"to 15" letters, above the marquee on the Plaza Theatre at 323 Plaza Street.

## RESOLUTION NO. 43686 ·

BE IT RESOLVED by the Common Council of the City of San Diego, as follows: That the Purchasing Agent be, and he is hereby authorized and directed to sell at public auction to the highest bidder, 1 Byron-Jackson six-inch sand pump; to be sold as is and where is.

### RESOLUTION NO. 43687

BE IT RESOLVED by the Common Council of the City of San Diego, as follows: That permission be, and it is hereby granted to the First United Brethren Church, at 48th Street and Polk Avenue, to connect the parsonage building on Lots 19 to 23, Block 31, Fairmount Addition, to the existing cesspool on the property mentioned.

## RESOLUTION NO. 43688

BE IT RESOLVED by the Common Council of the City of San Diego, as follows: That the Manager of Operation be, and he is hereby authorized and directed to replace the curb where same has been cut out for a service station at Grim and Myrtle Streets; such cutting having been done under permit granted by Resolution No. 43550; which was afterward rescinded.

#### RESOLUTION NO. 43689

BE IT RESOLVED by the Common Council of the City of San Diego, as follows: That William Bendall be, and he is hereby appointed a special Police Officer, without compensation, as recommended by the Chief of Police under date of November 21, 1927. It is understood that Mr. Bendall will be allowed to use a Patrol Box Key in the Mission Hills district.

> R E S O L U T I O N NO. 43690 OVERRULING AND SUSTAINING APPEALS AND MODIFYING ASSESSMENT - 44TH STREET.

BE IT RESOLVED by the Common Council of the City of San Diego, as follows: That the appeal of Mrs. W. F. McCoy, filed in the Office of the City Clerk October 8, 1927, under Document No. 213303; and the appeal of E. F. Humphrey, et al., filed in the Office of said City Clerk October 13, 1927, under Document No. 213484; and the appeal of Richard G. Dilley, filed October 11, 1927, under Document No. 213438, all from the Superintendent of Streets' Assessment No. 1046, made to cover the costs and expenses of the work done upon FORTY-FOURTH STREET, in said City, as described in Resolution of Intention No. 41155, adopted by the Common Council of said City, April 4, 1927, be, and the said appeals are, and each of them is hereby overruled.

BE IT FURTHER RESOLVED, that the appeal of E. F. Humphrey, filed in the Office of said City Clerk on October 14, 1927, under Document No. 213554, from the Superintendent of Streets' Assessment No. 1046, made to cover the costs and expenses of the work done on said Forty-fourth Street, in said City, as described in said Resolution of Intention No. 41155, adopted by the Common Council of said, City April 4, 1927, be, and the said appeal is hereby sustained. BE IT FURTHER RESOLVED, that the Superintendent of Streets' said Assessment No. 1046 be, and the same is hereby modified in the following particulars, to-wit: The amount represented by Assessment No. 23 is changed from \$ 8.97 to \$ 7.34; The amount represented by Assessment No. 20 is changed from \$112.06 to \$113.69. AND BE IT FURTHER RESOLVED, that the said Superintendent of Streets of said City, be and he is hereby authorized and directed to amend and modify the original Assessment No. 1046. to conform to the modifications thereof as hereinabove determined. Passed and adopted by the said Common Council of said City of San Diego, California, this 21st day of November, 1927, by the following vote, to-wit: AYES\_Councilmen Bruschi, Dowell, Maire, McMullen and Seifert NOES-None ABSENT-None HARRY C. CLARK President of the Common Council of the City of San Diego, California. I HEREBY CERTIFY that the above and foregoing Resolution was passed by the Common Council of the said City of San Diego, at the time and by the vote, above stated. ALLEN H. WRIGHT City Clerk of the City of San Diego, California, and Ex-Officio Clerk of the Common Council of the City of San Diego. (SEAL) By CLARK M. FOOTE, JR., • . · · Deputy. . . • : . . . . .

## RESOLUTION NO. 43691

CONFIRMING ASSESSMENT NO. 1046 - FORTY-FOURTH STREET.

BE IT RESOLVED by the Common Council of the City of San Diego, as follows: That the Superintendent of Streets' Assessment No. 1046, made to cover the costs and expenses of the work done upon 44TH STREET, in said City, under Resolution of Intention No. 41155, adopted by the Common Council April 4, 1927, as corrected and modified by Resolution No. 43690, be, and the said Assessment is hereby confirmed and approved as so corrected and modified;

And the Superintendent of Streets is hereby authorized and directed to attach his warrant to the said assessment and record and issue the same in the manner and form required by law.

## R E S O L U T I O N. NO. 43692 OVERRULING AND SUSTAINING APPEALS AND MODIFYING ASSESSMENT - EMERALD STREET, FELSPAR STREET AND OTHER STREETS AND ALLEYS.

BE IT RESOLVED by the Common Council of the City of San Diego, as follows: That the appeal of Wm. Mills, filed in the Office of the City Clerk November 1, 1927, under Document No. 214253; and the appeal of Effie A. Bent and Mary L. Bent, filed in the Office of said City Clerk November 4, 1927, under Document No. 214373; and the appeal of Ellen Jackson, filed in the Office of said City Clerk November 4, 1927, under Document No. 214356; and the appeal of J. M. Bohannon, filed in the Office of said City Clerk November 5, 1927, under Document No. 214457; and the appeal of Mrs. D. W. Baboock and Mr. D. W. Babook, filed in the Office of the said City Clerk November 7, 1927, under Document No. 214534; and the appeal of E. A. Bent and M. L. Bent, filed in the Office of said City Clerk November 7, 1927, under Document No. 214537; and the appeal of Mrs. D. W. Babook November 7, 1927, under Document No. 214537; and the appeal of M. E. MacLaury, filed in the Office of said City Clerk November 10, 1927, under Document No. 214642; and the appeal of S. J. Maloney, filed in the Office of said City Clerk November 12, 1927, under Document No. 214705; and the appeal of Crystal Pier Amusement Company, filed in the Office of said City Clerk November 12, 1927, under Document No. 214734; and the appeal of Charles W. Davies, filed in the Office of said City Clerk November 12, 1927, under Document No. 214706; and the appeal of Henry Daubert, filed in the Office of said City Clerk November 12, 1927, under Document No. 214709; and the appeal of Norma Selby, filed in the Office of said City Clerk, November 12, 1927, under Document No. 214700; and the appeal of J. C. Seymour, filed in the Office of said City Clerk November 12, 1927, under Document No. 214703; and the appeal of E. F. Joslin, filed in the Office of said City Clerk November 12, 1927, under Document No. 214704; and the appeal. Of Norma Selby, filed in the Office of Lots 3 to 6 inclusive, Block 259, Pacific Beach, all from the Superintendent of Streets' Assessment No. 1065,

BE IT FURTHER RESOLVED, that the appeal of John Starr, filed in the Office of the City Clerk November 12, 1927, under Document No. 214711, as the same affects the north 50 feet of Lot 4, Block 259, Pacific Beach, be, and the same is hereby sustained.

AND BE IT FURTHER RESOLVED, that the Superintendent of Streets' said Assessment No. 1066 be, and the same is hereby modified in the following particulars, to-wit:

The amount represented by Assessment No. 597 is changed from \$ 62.37 to \$ 40.90; The amount represented by Assessment No. 599 is changed from \$190.08 to \$211.55; AND BE IT FURTHER RESOLVED, that the said Superintendent of Streets of said City be, and he is hereby authorized and directed to amend and modify the original Assessment No. 1066 to conform to the modifications thereof as hereinabove determined.

Passed and adopted by the said Common Council of the said City of San Diego, California, this 21st day of November, 1927, by the following vote to-wit: AYES-Councilmen Bruschi, Dowell, Maire, McMullen and Seifert NOES-None

ABSENT-None

## HARRY C. CLARK

President of the Common Council of the City of San Diego, California. I HEREBY CERTIFY that the above and foregoing Resolution was passed by the Common Council of the said City of San Diego, at the time and byethe vote, above stated.

ALLEN H. WRIGHT City Clerk of the City of San Diego, California, and Ex-Officio Clerk of the Common Council of the City of San Diego.

(SEAL)

By CLARK M. FOOTE, JR

Deputy.

## RESOLUTION NO. 43693

CONFIRMING AMENDED ASSESSMENT - EMERALD, FELSPAR AND OTHER STREETS.

BE IT RESOLVED by the Common Council of the City of San Diego, as follows: That the Superintendent of Streets' Assessment No. 1066, made to cover the costs and expenses of the work done upon - EMERALD STREET, FELSPAR STREET, GARNET STREET, ALLISON STREET, HORNBLEND STREET, GRAND AVENUE, THOMAS AVENUE, CASS STREET, BAYARD STREET, OCEAN BOULEVARD and the ALLEYS IN BLOCKS 156, 157, 190, 191, 192, 193, 194, 195, 224, 225, 226, 227, 228, 229, 260, and 261, PACIFIC BEACH, in said City, as described in Resolution of Intention No. 40455, adopted by the Common Council of said City, January 31, 1927, as corrected and modified by Resolution No. 43692, be, and the said assessment is hereby confirmed and approved as so corrected and modified;

And the Superintendent of Streets is hereby authorized and directed to attach his warrant to the said assessment and record and issue the same in the manner and form required by law.

I HEREBY CERTIFY that the above and foregoing is a full, true and correct copy of Resolutions Nos. 43613, 43614, 43615, 43616, 43617, 43618, 43619, 43620, 43621, 43622, 43623, 43624, 43625, 43626, 43627, 43628, 43629, 43630, 43631, 43632, 43633, 43634, 43635, 43636, 43637, 43638, 43639, 43640, 43641, 43642, 43643, 43644, 43645, 43646, 43647, 43648, 43649, 43650, 43651, 43652, 43653, 43654, 43655, 43656, 43657, 43658, 43659, 43660, 43661, 43662, 43663, 43664, 43665, 43666, 43667, 43668, 43669, 43670, 43671, 43672, 43673, 43674, 43675, 43676, 43677, 43678, 43679, 43680, 43681, 43682, 43683, 43684, 43685, 43686, 43687, 43688, 43689, 43690, 43691, 43692, 43693, of the Resolutions of the City of San Diego, California, as adopted by the Common Council of the said City of San Diego on the 21st day of November. 1927. ALLEN H. WRIGHT

City Clerk of the City of San Diego, California.

Helen m. Willig Deputy.

## RESOLUTION NO. 43694

BE IT RESOLVED by the Common Council of the City of San Diego, as follows: That the protest of Jessie E. Flemming et al. filed in the Office of the City Clerk November 21st, 1927, under Document No. 215224, against the work of paving the Alley in Block 11, University Heights, as per Resolution of Intention No. 43402, adopted by the Common Council, October 31st, 1927, be, and the said protest is hereby overruled.

## RESOLUTION NO. 43695

BE IT RESOLVED by the Common Council of the City of San Diego, as follows: That the protest of Fred Fickas, et al, filed in the Office of the City Clerk November 28th, 1927, under Document No. 215965, against the paving of the Alley in Block 63, Sherman's Addition et al, as per Resolution of Intention No. 43401, adopted by the Common Council October 31st, 1927, be, and the said protest is hereby overruled. That Resolution No. 43386, adopted October 31st, 1927, approving the plans and plat of Assessment district for said work and improvement and Resolution of Intention No. 43401, odopted October 31st, 1927, for the reving of said Alley be and the same are berefy re-

adopted October 31st, 1927, for the paving of said Alley, be, and the same are hereby repealed and all subsequent proceedings taken the reunder are hereby abandoned.

## RESOLUTION NO. 43696 SUSTAINING AND OVERRULING APPEALS AND MODIFYING

ASSESSMENT - GEORGIA STREET.

BE IT RESOLVED by the Common Council of the City of San Diego, as follows:

That the appeal of J. C. Fjerostad, filed in the Office of the City Clerk of said City, November 10, 1927, under Document No. 214656; and the appeal of Mary Settle, filed in the Office of said City Clerk November 17, 1927, under Document No. 214900; and the appeal of N. C. Jensen, filed in the Office of said City Clerk November 9, 1927, under Document No. 214617, all from the Superintendent of Streets' Assessment No. 1064, made to cover the costs and expenses of the work done upon GEORGIA STREET, in said City, under Resolution of Intention No. 41337, adopted by the Common Council April 18, 1927, be, and the said appeals are, and each of them is, hereby sustained.

BE IT FURTHER RESOLVED, that the appeal of Hilda Penwell Trower, filed in the Office of said City Clerk November 19, 1927, under Document No. 215023, from the Superintendent of Streets' Assessment No. 1064, for the above mentioned work, be, and the said appeal is hereby overruled.

AND BE IT FURTHER RESOLVED, that the Superintendent of Streets? said Assessment No. 1064. be, and the same is hereby modified in the following particulars, to-wit:

۰,								Lowing particulars, to-wit:	
								shall remain \$ 18.82;	
	The	amount	represented	by	Assessment	No.	2 8	shall remain \$ 18.82;	
	$\mathtt{The}$	amount	represented	by	Assessment	No.	3.	shall remain \$23.40;	
	The	amount	represented	by	Assessment	No.	4.s	shall remain \$ 23.40;	۰.
								shall remain \$ 94.67;	
								shall remain \$465.30;	
								is changed from \$ 154.28 to \$ 154.45;	
								is changed from \$ 135.09 to \$ 135.32;	
	The	amount	represented	hv	Assessment	No	9	is changed from \$ 129.96 to \$ 130.19;	
•	The	amount	represented	hv	Assessment	No	٦Õ	is changed from $\frac{1}{9}$ 124.86 to $\frac{1}{9}$ 125.09;	
	The	amount	represented	hv	Assessment	No	11	is changed from \$ 122.03 to \$ 122.26;	
	The	amount	represented	by	Assessment	No	12	is changed from $\frac{1}{2}$ 110.10 to $\frac{1}{2}$ 110.33;	
•								shall remain $$11.93;$	
								is changed from $\frac{1}{7}$ 62.69 to $\frac{1}{7}$ 63.38;	
•		amount	represented	by	Assessment	NO.	,14 1 E	is changed from $3155.57$ to $40.00$ ;	
								is changed from \$ 155.37 to \$ 156.22;	
·	The	amount	represented	by	Assessment	NO.		is changed from \$ 175.70 to \$ 176.78;	
·								is changed from  42.36 to  42.83;	
								shallaremainr\$8.06;	
								is changed from \$ 113.97 to \$ 114.20;	
								is changed from \$ 113.97 to \$ 114.20;	
•								shall remain \$8.06;	
								shall remain \$9.99;	
								is changed from \$ 134.45 to \$ 134.68;	
	The	amount	represented	Ъу	Assessment	No.	24	is changed from \$ 130.07 to \$ 130.30;	
	The	amount	represented	by	Assessment	No.	25	is changed from \$ 65.04 to \$ 65.16;	
	The	amount	re,presented	by	Assessment	No.	26	is changed from \$ 65.04 to \$ 65.16; is changed from \$ 170.30 to \$ 170.47;	
	$\mathtt{The}$	amount	represented	Ъy	Assessment	No.	27	is changed from \$ 170.30 to \$ 170.47;	
	The	amount	represented	by	Assessment	No.	28	shall remain \$497.90;	
	The	amount	represented	by	Assessment	No .	29	shall remain \$-96.78;	
	The	amount	represented	by	Assessment	No.	30	shall remain \$ 25.51;	
	The	amount	represented	by	Assessment	No.	31	shall remain \$ 25.51;	
	The	amount	represented	by	Assessment	No.	32	shall remain \$ 20.93;	
								shall remain \$ 20.93;	
								is changed from \$ 33.89 to \$ 34.26;	
	The	amount	represented	hv	Assessment	No	35	is changed from $\frac{5}{8}$ 38.12 to $\frac{5}{8}$ 38.54:	
	The	amount	represented	hv	Assessment	No	36	is changed from \$ 38.12 to \$ 38.54; is changed from \$ 146.05 to \$ 146.80;	
•	The	amount	ren resented	hν	Assessment	No	37	is changed from $\frac{1}{2}$ 108.33 to $\frac{1}{2}$ 108.56;	
•	The	amount	represented	hΨ	Assessment	No	38	shall remain $\$$ 7.25;	
	The	a mount	represented	b w	Assessment	No.	39	shall remain \$ 6.45;	
	The	amount	represented	by by	Assessment	No.	40	shall remain \$ 6.45;	
								shall remain \$ 7.25;	
	The	amount	represented	by hw	Assessment	No.	41	Shall remain $\psi$ (, $\psi$ );	
	The	amount	represented	by	ASSessment	NO.	46	is changed from $\phi$ 108.55 to $\phi$ 108.56;	
	THE		represented	bу	Assessment	NO.	40	is changed from $p$ 122.05 to $p$ 122.26;	
•	The	amount	represented	ру	Assessment	NO.	44	is changed from # 122.03 to # 122.26;	
	The	amount	represented	ру	Assessment	NO.	45	is changed from \$ 108.33 to \$ 108.56; is changed from \$ 122.03 to \$ 122.26; is changed from \$ 122.03 to \$ 122.26; is changed from \$ 122.03 to \$ 122.26; is changed from \$ 122.03 to \$ 122.26;	
	The	amount	rep resented	bу	Assessment	NO •	46	is changed from ¥ 122.03 to \$ 122.26;	
	The	amount	represented	by	Assessment	No.	47	is changed from $122.03$ to $122.26$ ; is changed from $73.22$ to $73.36$ ;	
	The	amount	re pre se nte d	bу	Assessment	No.	48	is changed from # 122.03 to # 122.26;	
	The	amount	represented	bу	Assessment	NO.	49	is changed from § 73.22 to § 73.36;	
,	The	amount	represented	Ъÿ	Assessment	No.	50	is changed from \$ 48.82 to \$ 48.91;	
			· · ·						

						-N			- Courses	d	ь	, 	╀
ś	The The	amount	represented	hv	Assessment	No. 51	is is	changed	from	\$ 122.03	to S	122.26;	
	The	amount	represented	by	Assessment	No. 52	is	changed	from	\$ 122.03	to 🏺	122.26;	
	The	amount	represented	ЪУ	Assessment	No. 53	is is	changed	from	\$ <b>122.03</b>	to Ş	122.26;	
	The	amount	represented represented	by	Assessment	No. 55	13	changed	from	₩ 122.03 \$ 140.58		122.26; 140.81:	
	The	amount	represented	by	Assessment	No. 56	is	changed	from	\$ 122.03	to 🖗	122.26;	
	The	amount	represented	by	Assessment	No. 57	' is	changed	from	¥ 122.03	to 🖇	122.26;	
	The	amount	represented represented	by	Assessment	No. 58	is is	changed	from	\$ 122.03 \$ 122.03	to y	122.26;	
	The	amount	represented	b y hv	Assessment	NO. 59		changed	from	\$ 122.03	το \$	122.26;	
	The	amount	represented	by	Assessment	No. 61	. is	changed	from	\$ 122.03	to 💲	122.26;	
	The	amount	represented	by	Assessment	No. 62	is	changed	from	\$ 122.03	to 💱	122.26;	
	The	amount	represented represented	by by	Assessment	No. 63	) 18 . is	changed	from	\$ 218.05	το φ το \$	219.60;	
	The	amount	represented	by	Assessment	No. 65	i i s	changed	from	\$ 218.06	to 🖏	219.60;	
	The	amount	represented	by	Assessment	No. 66	is is	changed	from	\$ 122.03	to 🖗	122.26;	
	The	amount	represented represented	by	Assessment	No. 67	is is	changed	from	\$ 122.03 \$ 122.03	to ∵∰ to ∰	122.26; 122.26;	
	The	amount	represented	hv	Assessment	No. 69	) is	changed	from	\$ 122.03	to 💲	122.26:	
	The	amount	represented	bv	Assessment	No. 70	) is	changed	from	\$ 122.03	to \$	122.26;	
	The	amount	represented	bу	Assessment	No. 71	. is	changed	Trom	\$.117. <b>.</b> 15	to \$	117.37;	
	The	amount	represented represented	by hv	Assessment	No. 72	s sna S is	changed	from	8 122-03	to \$	122.26:	
	The	amount	represented	by	Assessment	No. 74	: is	changed	from	Ş 56 <b>.</b> 13	to \$	56.24;	
	The	amount	represented	Ъy	Assessment	No. 75	5 is	changed	from	\$ 65.90	to \$	66.03;	
	/III 1		represented represented	7	A	Mo no	1 2 ~		f m am	4 199 OZ	το ψ το \$8	122.26; 122.26;	
	The	amount	represented	by	Assessment	No. 78	is is	changed	from	¥ 122.03	to \$	122.26;	
	The	amount	represented	by	Assessment	No. 79	) is	changed	from	\$ 122.03	to 🛱	122.26;	
	The	amount	represented	by	Assessment	No. 80	) 18	changed	from	\$ 122.03	to #	122.26; 122.26;	
	The	amount	represented represented represented represented represented represented represented	by	Assessment	$N_0$ . 82	is is	changed	from	\$ 122.03	to \$	122.26;	
	The	a mount	represented	by	Assessment	No. 83	5 is	changed	from	\$ 122.03	to 🛊	122.26;	
	The	amount	represented	by	Assessment	No. 84	: 18 ; 10	changed	from	\$ 122.03 \$ 122.03	to ÿ to ∰	122.26;	
	The	amount	represented	by by	Assessment	No. 86		changed	from	\$ 122.03	to \$	122.26;	
	The	amount	represented	by	Assessment	No. 87	; is	cha nge d	from	\$ 122.03	to 🛱	122.26;	
	The	amount	represented	by	Assessment	No. 88	) is	changed	from	\$ 140.58	to \$	140.81;	Ï
	The	amount	represented	by by	Assessment	No. 90	) is	changed	from	\$ 236.61	to \$	238.15;	
	The	amount	represented	by	Assessment	No. 91	iș	changed	from	§ 175.70	to 🖞	176.78;	
	The	amount	represented represented represented represented represented represented represented represented represented represented represented represented	by by	Assessment	No. 92	: 18 5 sh	cnanged ll rema	in \$ 8	.₩ 42.36 1.06:	το ψ	42.85;	
	The	amount	represented represented	by	Assessment	No. 94	is	changed	from	\$ 113.97	to 🖸	114.20;	
	The	amount	rep resent ed	by	Assessment	No. 95	is is	changed	from	\$ 113.97	to Ş	114.20;	
			represented rep <b>r</b> esentêd										
	The	amount	represented represented represented represented represented represented represented represented represented represented represented	by	Assessment	No. 98	is is	changed	from	\$ 113.97	to 🛱	114.20;	
	The	amount	represented	by	Assessment	No. 99	) is	changed	from		to \$	122.26;	
	The	amount	represented	by bv	Assessment	$N_{0.101}$	, 18 . is	changed	from	\$ 122.03	to #	122.26;	
	The	amount	represented	by	Assessment	No.102	is	changed	from	\$ 122.03	to \$	122.26;	
	The	amount	represented	by	Assessment	No.103	5 is	changed	from	\$ 122.03	to s	122.26;	
	The	amount	represented	by	Assessment	No.104		changed	from	\$ 122.03	to \$	122.26;	
	The	amount	represented represented represented	by	Assessment	No.106	) is	changed	from	÷ 61.02	to 🛱	61.14;	
	The	amount	represented	by by	Assessment	No.107	18 18	changed	1 rom from	\$ 61.02 \$ 182.03	το φ το \$	6114; 122.26;	
	$\mathtt{The}$	amount	represented	by	Assessment	No.109	) is	changed	from	ş 122.03	to \$	122.26;	
			represented									122.26;	
	The	amount	represented represented	by hv	Assessment	No.112	. is 2 is	changed	from		το φ το \$	122.26; 122.26;	
•	The	amount	represented	bу	Assessment	No.113	5 is	changed	from	\$ 122.03	to 🛱	122.26;	
			represented										
	The	amount	represented represented	by bv	Assessment		bis	changed changed	from	\$ 122.03 \$ 122.03		122.26; 122.26;	
	The	amount	represented	by	Assessment	No.117	' is	changed	from	\$ 162.20	to \$	162.43;	
	The	amount	represented	by	Assessment	No.118	) is	changed	from	\$ 97.63	to \$	97.82;	
	The The	amount	represented represented	by by	Assessment	NO.120	) 18 ) 18	changed	from	₽ 24.40 \$ 236.61	to a to ŝ	24.45; 238.15:	
•	The	amount	represented	by	Assessment	No.121	. is	changed	from	\$ 218.06	to \$	219.60;	
:	The	amount	${\tt represented}$	Ъy	Assessmenț	No.122	is	changed	from	\$ 122.03	to Ş	122.26;	
	The The	amount	represented represented	by hv	Assessment	$NO \cdot 123$	) 15 . is	changed	from	\$ 122.03	το 🌮 to 🕏	122.26;	
	The	amount.	represented	Ъу	Assessment	No.125	) is	changed	from	\$ 122.03	to 🏶	122.26;	
			represented										
			represented represented										
	The	amount	represented	by	Assessment	No.129	is	changed	from	\$.122.03	to \$	122.26;	
•			represented										
•			represented represented										
	The	amount	represented	bу	Assessmenț	No.133	is is	changed	from	\$ 122.03	to 🏶	122.26;	
	The	amount	represented	Ъy	Assessment	No.134	: is	changed	from	\$ 122.03	to Ş	122.26;	
	⊥ <i>ne</i> The	amount amount	represented represented	by bv	Assessment Assessment	No.136	is	changed	from	\$ 122.03	to S	122.26:	
	The	a mount	represented	ЪУ	Assessment	No.187	is	changed	from	\$ 122.03	to 🖇	122.26;	
	$\mathtt{The}$	am o unt	represented	Ъy	Assessment	No.138	) is	<b>c</b> hanged	from	🖗 122 <b>.</b> 03	to \$	122,26;	
	The	amount	represented represented	by bv	Assessment	No.139	is) is	changed	from	\$ 122_03	to #	122.26:	
•	The	amount	represented	Ъy	Assessment	No.141	. is	changed	from	\$ 122.03	to \$	122.26;	
	The	amount	represented represented	by	Assessment	No.142	is	changed	from	\$ 122.03	to \$	122.26;	
	The	amount	$\mathbf{re}$ p $\mathbf{r}$ e se n $\mathbf{t}$ e d	by	Assessment	No.144	sh	all rema	in 🖇 8	.06;			
•	The	amount	represented	Ъу	Assessme nt	No.145	is	changed	from	\$ 42.36	to 🛱	42.83;	
	ر. و		•										
												. ,	

(> .

9

, •

: !

134.

•

. •

١

-

.

. ;

·

·

						,		۰.		
	T	he	amount	represented	by	Assessment	No.	146	is changed from \$ 175.70 to \$ 176.78;	
	Т	hé	amount	represented	by	Assessment	No.	147	shall remain \$ 104.88;	
	. T	he	amount	represented	by by	Assessment	NO.	148	shall remain \$ 123.43; shall remain \$ 104.88;	
	Т	he	amount	represented	by	Assessment	No.	150	shall remain \$ 123.43;	
	T	he	amount	represented	by	Assessment	No.	151	shall remain \$ 104.88;	
	T T	'he 'he	amount	represented	by bv	Assessment	NO.	152 153	shall remain \$ 104.88; shall remain \$ 104.88;	
	T	he	amount	repre se nt e d	by	Assessment	No.	154	shall remain \$ 104.88;	
	T	he	amount	represented	Ъy	Assessment	No.	155	shall remain \$ 104.88; shall remain \$ 104.88;	
				-	-					
	Ţ	he	amount	represented	by	Assessment	No.	158	is changed from \$ 81.32 to \$ 81.48;	
	T T	he	amount	represented	by by	Assessment	No. No	159	shall remain \$ 104.88; is changed from \$ 81.32 to \$ 81.48; is changed from \$ 40.71 to \$ 40.79; is changed from \$ 122.03 to \$ 122.26; is changed from \$ 40.71 to \$ 40.79; is changed from \$ 81.32 to \$ 81.48; is changed from \$ 122.03 to \$ 122.26; is changed from \$ 122.03 to \$ 122.26;	
	Ţ Ţ	he	amount	represented	by	Assessment	No.	161	is changed from \$ 40.71 to \$ 40.79;	
	T T	he	amount	re pre sented	by	Assessment	No.	162	is changed from \$ 81.32 to \$ 81.48;	
	. Ц Т	'he	amount	represented	by bv	Assessment	NO.	163	is changed from \$ 122.03 to \$ 122.26;	
	Ţ	he	amount	represented	by	Assessment	No.	165	is changed from \$ 122.03 to \$ 122.26;	
	. Т п	'he	amount	represented	bу bч	Assessment	No.	166	is changed from \$ 122.03 to \$ 122.26;	
	· · · · · · · · · · · · · · · · · · ·	he	amount	represented	by	Assessment	No.	168	is changed from \$ 116.36 to \$ 116.59;	
					~ 0					l
	. <u>Т</u> т	'he 'he	amount	represented	by bv	Assessment	NO.	170 1771	shall remain \$ 5.67; shall remain \$ 6.45;	
	Т	he	amount	represented	by	Assessment	No.	172	is changed from \$ 115.58 to \$ 115.81;	
									is changed from \$ 115.58 to \$ 115.81;	
	T T	'he	amount	represented	by by	Assessment	No.	.175	shall remain \$ 6.45; is changed from \$ 33.89 to \$ 34.26;	
	Ŀ	'he	amount	represented	ЪУ	Assessment	No 🖕	176	is changed from \$ 184.17 to \$ 185.34;	
	П п	he he	amount	represented	by hv	Assessment	No.	177 178	is changed from \$ 184.17 to \$ 185.34; is changed from \$ 15.65 to \$ 15.84;	
	• 1	'he	amount	represented	by	Assessment	No.	179	shall remain 🗳 1.93;	
	1	he	amount	rrepresented	Ъy	Assessment	No.	180	is changed from \$ 57.79 to \$ 57.91;	
		'ne 'he	a mount amount	represented	by bv	Assessment	No.	181	is changed from \$ 57.79 to \$ 57.91; is changed from \$ 115.58 to \$ 115.81;	ŀ
	r í	'he	amount	represented	by	Assessment	No÷	183	is changed from \$ 19.08 to \$ 19.31;	ļ
	. 1 	he	amount	represented	by by	Assessment	No. No	184	is changed from \$ 122.03 to \$ 122.26; is changed from \$ 122.03 to \$ 122.26;	
	· · I	he	amount	represented	by	Assessment	No.	186	is changed from $\frac{1}{2}$ 140.58 to $\frac{1}{2}$ 140.81;	
	I I	he	amount	represented	by	Assessment	No.	187	is changed from \$ 122.03 to \$ 122.26;	
	і і Т	'ne 'he	amount	represented	by bv	Assessment	No.	189	is changed from \$ 122.03 to \$ 122.26; is changed from \$ 122.03 to \$ 122.26;	
	T T	he	amount	represented	by	Assessment	No•	190	is changed from § 122.03 to § 122.26;	
	<u>п</u>	he	amount	represented	by by	Assessment	No.	191	is changed from \$ 122.03 to \$ 122.26; is changed from \$ 122.03 to \$ 122.26;	
	r L	he	amount	represented	bу	Assessment	No.	193	shall remain $\$$ 104.88;	
	Γ	'he	amount	represented	Ъy	Assessment	No.	194	shall remain \$ 104.88;~	
									shall remain \$ 104.88; shall remain \$ 104.88;	
	L j	'he	a mount	represented	Ъу	Assessment	No 🖌	197	shall remain \$ 104.88;	
									shall remain # 104.88; shall remain # 104.88;	
									shall remain \$ 104.88;	
	L j	'he	amount	represented	by	Assessment	No.	201	shall remain 🏺 104.88;	
									shall remain # 104.88; shall remain # 104.88;	
	I I	'he	amount	represented	Ъy	Assessment	No.	204	shall remain \$ 22.57;	
	1 1 1	he he	amount	represented	by by	Assessment	No. No	205	is changed from \$ 17.15 to \$ 0.70; is changed from \$ 17.15 to \$ 0.70;	1
	T T	'he	amount	represented	bv	Assessment	No.	207	is changed from \$ 17.15 to \$ 0.70:	
-	1	he	amount	represented	by	Assessment	No.	208	is changed from # 17.15 to # 17.38;	
	r T	'he	amount	represented	by by	Assessment	No.	209 210	is changed from \$ 17.15 to \$ 17.38; is changed from \$ 17.15 to \$ 17.38;	
	L ,	'he	amount	represented	by	Assessment	No.	211	is changed from 🖗 17.15 to 👙 17.38;	
	Г т	'ne 'he	a mount.	represented	by by	Assessment Assessment	No. No:	z12 213	is changed from \$ 17.15 to \$ 17.38; is changed from \$ 17.15 to \$ 17.38;	
	L I	'he	a mo unt	represented	by	Assessment	No.	214	shall remain 🖗 0.01;	
									shall remain \$ 0.01; is changed from \$ 17.15 to \$ 17.38;	
	r j	'he	amount	represented	by	Assessment	No.	217	is changed from \$ 17.15 to \$ 17.38;	
	ם ו	'he	amount	represented	by	Assessment	No.	218	shall remain \$ 0.01;	
									is changed from \$ 27.44 to \$ 27.81; is changed from \$ 85.74 to \$ 86.91;	
	r j	he	amount	represented	by	Assessment	No.	221	is changed from 🖗 88.48 to 💲 89.69;	
									is changed from \$ 24.69 to \$ 25.03; shall remain \$ 0.01;	
	I I	'he	amount	represented	by	Assessment	No.	<b>2</b> 24	is changed from \$ 17.15 to \$ 17.38;	
	I I	'he	amount	represented	by	Assessment	No.	225	is changed from \$ 17.15 to \$ 17.38;	
									shall remain \$ 0.01; is changed from \$ 17.15 to \$ 17.38;	
	I I	'he	amount	represented	by	Assessment	No.	228	is changed from \$ 17.15 to \$ 17.38;	
									is changed from \$ 8.57 to \$ 8.69; is changed from \$ 8.57 to \$ 8.69;	
	L I	'he	amount	represented	Ъy	Assessment	No.	231	is changed from \$ 17.15 to \$ 17.38;	
									is changed from \$ 17.15 to \$ 17.38;	
									is changed from \$ 17.15 to \$ 17.38; is changed from \$ 16.53 to \$ 0.71;	
	L I	'he	amount	represented	by	Assessment	No.	235	is changed from \$ 0.21 to \$ 0.14;	
									is changed from \$ 0.21 to \$ 0.14; is changed from \$ 0.21 to \$ 0.14;	
	I I	he	amount	represented	Ъy	Assessment.	No.	238	is changed from \$ 0.21 to \$ 0.14;	
									is changed from \$ 0.21 to \$ 0.14;	
	1	11G	anount	rebrégenreg	ъŷ	n soc ssing II [	тч () •	£40	is changed from \$ 0.21 to \$ 0.14;	
						,				
	8									

;

135

,

The amount represented by Assessment No. 241 is changed from \$ 16.53 to 0.71;The amount represented by Assessment No. 242 is changed from 16.53 to 0.71;The amount represented by Assessment No. 243 is changed from 0.21 to 0.14; The amount represented by Assessment No. 244 is changed from 0.21 to 0.14; The amount represented by Assessment No. 245 is changed from \$ 0.21 to \$ 0.14; The amount represented by Assessment No. 246 is changed from \$ 38.12 to \$ 38.54; The amount represented by Assessment No. 247 is changed from \$ 38.12 to \$ 38.54; The amount represented by Assessment No. 248 is changed from \$ 141.81 to \$ 142.51; The amount represented by Assessment No. 249 is changed from \$ 107.52 to \$ 107.75; The amount represented by Assessment No. 250 shall remain \$ 7.25; The amount represented by Assessment No. 251 shall remain \$ 7.25; The amount represented by Assessment No. 250 shall remain § 7.25; The amount represented by Assessment No. 251 shall remain § 7.25; The amount represented by Assessment No. 252 isochanged from § 122.03 to § 122.26; The amount represented by Assessment No. 253 is changed from § 122.03 to § 122.26; The amount represented by Assessment No. 254 is changed from § 122.03 to § 122.26; The amount represented by Assessment No. 255 is changed from § 140.58 to § 140.81; The amount represented by Assessment No. 255 is changed from § 140.58 to § 140.81; The amount represented by Assessment No. 256 is changed from § 122.03 to § 122.26; The amount represented by Assessment No. 257 is changed from § 122.03 to § 122.26; The amount represented by Assessment No. 258 is changed from § 122.03 to § 122.26; The amount represented by Assessment No. 258 is changed from § 122.03 to § 122.26; The amount represented by Assessment No. 259 is changed from § 122.03 to § 122.26; The amount represented by Assessment No. 260 is changed from § 122.03 to § 122.26; The amount represented by Assessment No. 260 is changed from § 122.03 to § 122.26; The amount represented by Assessment No. 261 is changed from § 122.03 to § 122.26; The amount represented by Assessment No. 261 is changed from § 122.03 to § 122.26; The amount represented by Assessment No. 261 is changed from § 122.03 to § 122.26; The amount represented by Assessment No. 262 is changed from § 122.03 to § 122.26; The amount represented by Assessment No. 262 is changed from § 122.03 to § 122.26; The amount represented by Assessment No. 262 is changed from § 122.03 to § 122.26; The amount represented by Assessment No. 262 is changed from § 115.58 to § 115.81; The amount represented by Assessment No. 263 shall remain § 6.45; The amount represented by Assessment No. 263 shall remain § 6.45; The amount represented by Assessment No. 264 shall remain \$ 6.45; The amount represented by Assessment No. 265 is changed from \$ 115.58 to \$ 115.81; The amount represented by Assessment No. 266 is changed from \$ 122.03 to \$ 122.26; The amount represented by Assessment No. 267 is changed from \$ 122.03 to \$ 122.26; The amount represented by Assessment No. 268 is changed from \$ 122.03 to \$ 122.26; The amount represented by Assessment No. 269 is changed from \$ 122.03 to \$ 122.26; The amount represented by Assessment No. 270 is changed from \$ 122.03 to \$ 122.26; The amount represented by Assessment No. 271 is changed from \$ 122.03 to \$ 122.26; The amount represented by Assessment No. 272 is changed from \$ 140.58 to \$ 140.81; The amount represented by Assessment No. 273 is changed from \$ 122.03 to \$ 122.26; The amount represented by Assessment No. 274 is changed from \$ 122.03 to \$ 122.26; The amount represented by Assessment No. 274 is changed from \$ 122.03 to \$ 122.26; The amount represented by Assessment No. 275 is changed from \$ 218.06 to \$ 219.60; The amount represented by Assessment No. 276 is changed from \$ 167.23 to \$ 168.21; The amount represented by Assessment No. 277 is changed from \$ 50.82 to \$ 51.38; The amount represented by Assessment No. 278 shall remain \$ 9.67; The amount represented by Assessment No. 279 is changed from \$ 112.36 to \$ 112.59; The amount represented by Assessment No. 280 is changed from \$ 122.03 to \$ 122.26; The amount represented by Assessment No. 281 shall remain # 17.28; The amount represented by Assessment No. 282 is changed from \$ 61.02 to \$ 61.14; The amount represented by Assessment No. 283 is changed from § The amount represented by Assessment No. 283 is changed from \$ 61.02 to \$ The amount represented by Assessment No. 284 is changed from \$ 122.03 to \$ 61.14; 122.26; The amount represented by Assessment No. 285 is changed from \$ 122.03 to \$ 122.26; The amount represented by Assessment No. 286 is changed from \$ 61.02 to § 61.14; The amount represented by Assessment No. 287 is changed from \$ 61.02 to \$ 61.14; The amount represented by Assessment No. 288 is changed from \$ 122.03 to \$ 122.26; The amount represented by Assessment No. 289 is changed from \$ 122.03 to \$ 122.26; The amount represented by Assessment No. 290 is changed from \$ 122.03 to \$ 122.26; The amount represented by Assessment No. 291 is changed from \$ 122.03 to \$ 122.26; The amount represented by Assessment No. 291 is changed from \$ 122.03 to \$ 122.26; The amount represented by Assessment No. 291 is changed from \$ 122.03 to \$ 122.26; The amount represented by Assessment No. 292 is changed from \$ 122.03 to \$ 122.26; The amount represented by Assessment No. 292 is changed from \$ 122.03 to \$ 122.26; The amount represented by Assessment No. 293 is changed from \$ 122.03 to \$ 122.26; The amount represented by Assessment No. 294 is changed from \$ 61.02 to 🖇 61.14; The amount represented by Assessment No. 295 is changed from \$ 61.02 to 🖗 61.14; The amount represented by Assessment No. 296 is changed from  $\frac{122.03}{122.03}$  to  $\frac{122.26}{122.26}$ ; The amount represented by Assessment No. 297 is changed from  $\frac{122.03}{122.03}$  to  $\frac{122.26}{122.26}$ ; The amount represented by Assessment No. 298 is changed from § 122.03 to § 122.26; The amount represented by Assessment No. 299 is changed from § 122.03 to § 122.26; The amount represented by Assessment No. 300 is changed from § 122.03 to § 122.26; The amount represented by Assessment No. 301 is changed from  $\frac{1}{2}$  122.03 to  $\frac{1}{2}$  122.26; The amount represented by Assessment No. 302 is changed from  $\frac{1}{2}$  115.58 to  $\frac{1}{2}$  115.81; The amount represented by Assessment No. 303 shall remain \$ 6.45; The amount represented by Assessment No. 304 shall remain \$ 6.45; The amount represented by Assessment No. 305 is changed from \$ 115.58 to \$ 115.81; The amount represented by Assessment No. 306 is changed from \$ 110.42 to \$ 110.65; The amount represented by Assessment No. 307 shall remain \$ 5.16; The amount represented by Assessment No. 308 shall remain \$ 6,45;

136

:

The amount represented by Assessment No. 309 is changed from \$ 33.89 to \$ 34	.26;
The amount represented by Assessment No. 310 is changed from \$ 27.11 to \$ 27	.41;
The amount represented by Assessment No. 311 is changed from \$ 157.06 to \$ 157	
The amount represented by Assessment No. 3D2 is changed from \$ 164.04 to \$ 165	.10;
	21;
The amount represented by Assessment No. 314 is changed from \$ 122.03 to \$ 122	
The amount represented by Assessment No. 315 is changed from \$ 140.58 to \$ 140	.81;
The amount represented by Assessment No. 316 is changed from \$ 122.03 to \$ 122	.26;
The amount represented by Assessment No. 317 is changed from # 122.03 to # 122	
The amount represented by Assessment No. 318 is changed from \$ 115.58 to \$ 115	.81;
The amount <b>represented</b> by Assessment No. 319 shall remain \$ 6.45;	
The amount represented by Assessment No. 320 shall remain \$17.28;	
The amount represented by Assessment No. 321 shall remain \$ 5,67;	
The amount represented by Assessment No. 322 is changed from \$ 116.36 to \$ 116	
The amount represented by Assessment No. 323 is changed from \$ 115.58 to \$ 115	.81;
The amount represented by Assessment No. 324 shall remain \$ 6.45;	
The amount represented by Assessment No. 325 is changed from \$ 33.89 to \$ 34	
The amount represented by Assessment No. 326 is changed from \$ 184.17 to \$ 185	
The amount represented by Assessment No. 327 is changed from \$ 50.82 to \$ 51	
The amount represented by Assessment No. 328 is changed from \$ 167.23 to \$ 168	
The amount represented by Assessment No. 329 is changed from \$ 112.92 to \$ 113	
The amount represented by Assessment No. 330 is changed from \$ 17.97 to \$ 18	.01;
The amount represented by Assessment No. 331 shall remain \$ 9.67;	
The amount represented by Assessment No. 332 shall remain \$ 9.67;	
The amount represented by Assessment No. 333 is changed from \$ 130.91 to \$ 131	
The amount represented by Assessment No. 334 is changed from § 49.44 to § 49	
The amount represented by Assessment No. 335 is changed from \$ 62.92 to \$ 63	•05;

,

.

				•						
					7		NIC	776	is shanged from \$ 112 36 to \$ 112 59.	
		The	amount	represented	by	Assessment	NO.	330	is changed from \$ 112.36 to \$ 112.59; is changed from \$ 130.91 to \$ 131.14;	
		The	amount	represented	b y by	Assessment	NO.	338	is changed from \$ 71.90 to \$ 72.05;	
		The	amount	represented	by hv	Assessment	No	339	is changed from \$ 252.90 to \$ 204.56;	
		The	amount	represented	bv	Assessment	No.	340	is changed from \$ 122.03 to \$ 126.43;	
		The	amount	represented	by	Assessment	No.	341	. is changed from \$ 122.03 to \$ 126.43;	
		The	amount	represented	bv	Assessment	No.	342	is changed from \$ 122.03 to \$ 126.43;	
		$\mathrm{The}$	a mount	represented	by	Assessment	No.	343	is changed from \$ 122.03 to § 126.43;	
		The	amount	represented	ЪУ	Assessment	No.	344	is changed from \$ 122.03 to \$ 126.43;	
	,	The	amount	represented	by	Assessment	No.	345	is changed from \$ 122.03 to \$ 126.43;	
		The	amount	represented	by	Assessment	No.	346	is changed from \$ 140.58 to \$ 144.98;	
		The	amount	represented	bу	Assessment	NO.	347	is changed from \$ 122.03 to \$ 126.43;	
		The	amount	represented	by	Assessment	NO •	348	is changed from \$ 122.03 to \$ 126.43;	
		The	amount	represented	by	Assessment	NO.	049 750	is changed from \$ 122.03 to \$ 126.43;	
		The	amount	represented	b y b y	Assessment	NO.	350 351	is changed from \$ 107.04 to \$ 111.04; is changed from \$ 8.54 to \$ 8.73;	
		The	amount	represented	by	Assessment	No.	352	is changed from  6.45 to  6.64;	
		The	amount	represented	uy hv	Assessment.	No.	353	is changed from \$ 33.89 to \$ 34.45;	
	•	The	amount	represented	by hv	Assessment	No	354	is changed from \$ 44.89 to \$ 45.58;	
		The	amount	represented	by bv	Assessment	No	355	is changed from \$ 139.28 to \$ 143.72;	
		The	amount	represented	bv	Assessment	No.	356	is changed from \$ 111.48 to \$ 112.51;	
		The	amount	represented	bν	Assessment	No.	357	' is changed from \$ 368.32 to \$ 369.72;	,
		The	amount	represented	bv	Assessment	No.	358	) is changed from \$ 178.48 to \$ 178.85;	
		Thə	amount	represented	by	Assessment	No.	359	is changed from \$ 252.24 to \$ 253.36;	
		The	amount	represented	Ъy	Assessment	No.	360	) shall remain \$ 14.57;	
		The	amount	rep resented	by	Assessment	No.	361	shall remain \$ 21.79;	
		The	amount	represented	bу	Assessment	No.	362	shall remain \$ 21.79;	
		The	amount	represented	Ъy	Assessment	No 🛛	363	shall remain \$ 92.94;	
		The	amount	represented	bу	Assessment	No.	364	shall remain # 466.06;	
		The	a mount.	represented	by	Assessment	No.	365	5 shall remain \$ 127.88;	
		The	amount	represented	by.	Assessment	NO.	366	shall remain \$ 106.18;	
		The	amount	represented	рγ	Assessment	NO•	367	' shall remain \$ 106.18; 3 shall remain \$ 106.18;	
		The	amount	represented	by	Assessment	NO.	360	8 shall remain \$ 106.18; 9 shall remain \$ 106.18;	
		The	a mount	represented	by by	Assessment	NO	370	) shall remain \$ 106.18;	
		The	amount	represented	by bv	Assessment	No	371	is changed from \$ 123.33 to \$ 123.56;	
		The	amount	represented	bv	Assessment	No.	372	is changed from \$ 123.33 to \$ 123.56;	
		The	amount	represented	by	Assessment	No.	373	is changed from \$ 123.33 to \$ 123.56;	
		The	a mo unt	renresented	bΨ	Assessment	No.	374	is changed from 5 118.81 to 5 119.04;	
		The	amount	represented	Ъy	Assessment	No.	375	5 is changed from \$ 118.81 to \$ 119.04; 5 is changed from \$ 118.81 to \$ 119.04;	
	8	The	amount	represented	Ъy	Assessment	No.	376	is changed from \$ 118.81 to \$ 119.04;	
		The	amount	represented	ЪУ	Assessment	No.	377	is changed from \$ 118.81 to \$ 119.04;	
		The	amount	represented	Ъy	Assessment	No.	378	is changed from \$ 118.81 to \$ 119.04;	
		The	amount	represented	by	Assessment	No.	379	) is changed from \$ 118.81 to \$ 119.04;	
,		The	amount	represented	by	Assessment	NO.	380	) is changed from # 118.81 to \$ 119.04;	
		The	amount	represented	by	Assessment	NO•	202	is changed from \$ 118.81 to \$ 119.04;	
		The	amount	represented	by by	Assessment	NO.	383	2 is changed from \$ 201.12 to \$ 202.48; 3 is changed from \$ 218.06 to \$ 219.60;	
		The	e mon nt	represented	hy	Assessment	NO	384	is changed from \$ 122.03 to \$ 122.26;	
		The	amount	represented	h v	Assessment	No	385	is changed from \$ 122.03 to \$ 122.26;	
		The	amount	represented	by	Assessment	No.	386	is changed from \$ 122.03 to \$ 122.26;	
		The	amount	represented	by	Assessment	No.	38.7	' is changed from \$ 122.03 to \$ 122.26;	
		The	amount	represented	by	Assessment	$N_{O}$ .	388	3 is changed from \$ 122.03 to \$ 122.26;	
		The	amount	represented	by	Assessment	No•	38 <b>9</b>	) is changed from \$ 122.03 to \$ 122.26;	
		The	a mou nt	represented	by	Assessment	No.	390	) is changed from \$ 122.03 to \$ 122.26;	
		The	amount	represented	ЪУ	Assessment	No.	391	is changed from \$ 122.03 to \$ 122.26;	,
		The	amount	represented	by	Assessment	NO •	.392	2 is changed from \$ 144.10 to \$ 144.33;	
		The	amount	represented	ру	Assessment	NO •	393	is changed from \$ 125.55 to \$ 125.78;	
	· · ·								1  is changed from  144.10  to  144.33;	
		The	a mount	represented	by	Assessment	NO.	390	5 shall remain \$ 108.40; 5 shall remain \$ 108.40;	
									shall remain $$108.40;$	
		The	amount	represented	by by	Assessment	No.	398	shall remain \$ 126.95;	
		The	amount	represented	bv	Assessment	No -	399	shall remain \$ 108.40;	
		The	amount	represented	bv	Assessment	No.	400	) shall remain  146.67;	
	·	The	amount	represented	by	Assessment	No.	401	L shall remain \$ 466.06;	
		The	amount	represented	by	As se sis meint	NO.	402	2 shall remain \$ 92.94;	
		The	a mount	represented	by	Assessment	No.	403	3 shall remain \$ 21.79;	
		The	a mount	represented	by				shall remain § 9.67;	
	14 .	(11)	0	man magazit a d	h **	A - D - C O Miero +	NI a	405	$5 \text{ choll memory } \oplus 9 \text{ OG}$	

137

The amount represented by Assessment No. 405 shall remain \$ 8.06; The amount represented by Assessment No. 406 shall remain \$ 1.61; The amount represented by Assessment No. 407 shall remain \$ 1.61; The amount represented by Assessment No. 408 shall remain \$ 8.06; The amount represented by Assessment No. 409 is changed from \$ 61.95 to \$ 62.51; The amount represented by Assessment No. 410 is changed from \$ 11.12 to \$ 11.23; The amount represented by Assessment No. 411 is changed from \$ 198.33 to \$ 198.70; The amount represented by Assessment No. 412 is changed from \$ 287.02 to \$ 288.41; AND BE IT FURTHER RESOLVED that the said Superintendent of Streets of said City be, 1 and he is hereby authorized and directed to amend and modify the original Assessment No. 1064, to conform to the modifications thereof as hereinabove determined. Passed and adopted by the said Common Council of the said City of San Diego, California, this 28th day of November, 1927, by the following vote, to-wit: AYES-Councilmen Bruschi, Dowell, Maire, And McMullen NOES-None ABSENT- Councilman Seifert HARRY C. CLARK President of the Common Council of the City of San Diego, California. I HEREBY CERTIFY that the above and foregoing Resolution was passed by the Common Council of the said City of San Diego, at the time and by the vote, above stated. ALLEN H. WRIGHT City Clerk of the City of San Diego, California, and Ex-Officio Clerk of the Common Council of the City of San Diego. (SEAL) By CLARK M. FOOTE, JR., . Deputy. · . •

RESOLUTION NO. 43697

CONFIRMING AMENDED ASSESSMENT NO. 1064 - GEORGIA STREET. BE IT RESOLVED by the Common Council of the City of San Diego, as follows: That the Superintendent of Streets' Assessment No. 1064, made to cover the costs and expenses of the work done upon GEORGIA STREET, in said City, under Resolution of Intention No. 41337, adopted by the Common Council, April 18, 1927, as corrected and modified by Resolution No. 43696, be, and the said assessment is hereby confirmed and approved as so corrected and modified;

And the Superintendent of Streets is hereby authorized and directed to attach his warrant to the said assessment and record and issue the same in the manner and form required by law.

## RESOLUTION NO. 43698

BE IT RESOLVED by the Common Council of the City of San Diego, as follows: That the protest of W. H. Hopkins et al, filed in the Office of the City Clerk November 10th, 1927, under Document No. 214697, against the opening and extending of 68TH STREET, between Wunderlin Avenue and Brooklyn Avenue, under Resolution of Intention No. 43124, adopted by the Common Council, October 3rd, 1927, be, and the said protest is hereby overruled.

## RESOLUTION NO. 43699

BE IT RESOLVED by the Common Council of the City of San Diego, as follows: That the plans, drawings, typical cross-sections and specifications for the paving and otherwise improving of ALABAMA STREET, between the south line of Polk Avenue and the south line of El Gajon Avenue, in the City of San Diego, California, as prepared by the City Engineer of said City, and filed in the Office of the City Clerk of said City, November 19, 1927, under Document No. 215020, be, and the same are hereby approved and adopted as the Official plans, drawings, typical cross-sections and specifications for doing the said work and making said improvement.

AND BE IT FURTHER RESOLVED, that that certain plat No. 1162, showing the exterior boundaries of the district of lands in said City to be included in the Assessment for the improvement of said Alabama Street, within the limits above mentioned, be, and the same is hereby approved; and the City Clerk of said City is hereby directed to file said plat in the Office of the City Engineer of said City.

## RESOLUTION NO. 43700

BE IT RESOLVED by the Common Council of the City of San Diego, as follows: That the plans, drawings, typical cross-sections and specifications for the grading, and otherwise improving of 49TH STREET, between the north line of Woolman Avenue and the south line of Imperial Avenue, in the City of San Diego, California, as prepared by the City Engineer of said City, and filed in the Office of the City Clerk of said City, November 19, 1927, under Document No. 215012, be, and the same are hereby approved and adopted as the Official plans, drawings, typical cross-sections and specifications for doing the said work and making said improvement.

AND BE IT FURTHER RESOLVED, that that certain plat No. 1152, showing the exterior boundaries of the district of lands in said City to be included in the assessment for the improvement of said 49th Street, within the limits above mentioned, be, and the same is hereby approved; and the City Clerk of said City is hereby directed to file said plat in the Office of the City Engineer of said City.

## RESOLUTION NO. 43701

BE IT RESOLVED by the Common Council of the City of San Diego, as follows:

That the plans, drawings, typical cross-sections and specifications for the grading, paving and construction of sidewalks and curbs on MYRTLE AVENUE, between the easterly line of Villa Terrace and the westerly line of 30th Street, in the City of San Diego, California, as prepared by the City Engineer of said City, and filed in the Office of the City Clerk of said City, October 29, 1927, under Document No. 214148, be, and the same are hereby approved and adopted as the Official plans, drawings, typical cross-sections and specifications for doing the said work and making said improvement.

AND BE IT FURTHER RESOLVED, that that certain plat No. 1109, showing the exterior boundaries of the district of lands in said City to be included in the assessment for the improvement of said Myrtle Avenue, within the limits above mentioned, be, and the same is hereby approved; and the City Clerk of said City is hereby directed to file said plat in the Office of the City Engineer of said City.

#### $R \in S \cap L \cup T \cup N \cap NO. 43702$

BE IT RESOLVED, by the Common Council of the City of San Diego, as follows: That the plans, drawings, typical cross-sections and specifications for the paving, and otherwise improving of 36TH STREET, between the north line of Landis Street and the north line of Dwight Street, in the City of San Diego, California, as prepared by the City Engineer of said City, and filed in the Office of the City Clerk of said City, November 5, 1927, under Document No. 214448, be, and the same are hereby approved and adopted as the Official plans, drawings, typical cross-sections and specifications for doing the said work and making said improvement.

AND BE IT FURTHER RESOLVED, that that certain plat No. 1146, showing the exterior boundaries of the district of lands in said City to be included in the assessment for the improvement of said 36th Street, within the limits above mentioned, be, and the same is hereby approved; and the City Clerk of said City is hereby directed to file said plat in the Office of the City Engineer of said City.

### RESOLUTION NO. 43703

BE IT RESOLVED by the Common Council of the City of San Diego, as follows:

That the plans, drawings, typical cross-sections and specifications for the improving of portions of the following named public Streets and Avenues, in said City, to-wit: VOLTAIRE STREET, MUIR AVENUE, BRIGHTON AVENUE, CAPE MAY AVENUE, SARATOGA AVENUE, NEWPORT AVENUE, NIAGARA AVENUE, GUIZOT STREET and BACON STREET, each within the limits and as particularly described and designated upon the said plans, drawings, typical cross-sections and specifications, as prepared by the City Engineer of said City and filed in the Office of the City Clerk of said City, November 19, 1927, under Document No. 215021, be, and the same are hereby approved and adopted as the official plans, drawings, typical cross-sections and specifications for doing the said work and making said improvement. AND BE IT FURTHER RESOLVED, that that certain plat No. 1163, showing the exterior boundaries of the district of lands in said City to be included in the assessment for the improvement of said Streets and Avenues, within the limits specified in said plans, be, and the same is hereby approved; and the City Clerk of said City is hereby directed to file said plat in the Office of the City Engineer of said City.

> RESOLUTION OF AWARD NO. 43704 WORKS AVENUE, BOUNDARY STREET, ILLINOIS STREET, ADAMS AVENUE, ALLEY IN BLOCK <u>60</u>, NORMAL HEIGHTS, AND PUBLIC RIGHT-OF-WAY.

RESOLVED, that the Common Council of the City of San Diego, California, having in open session on the 21st day of November, 1927, opened, examined and publicly declared all sealed proposals or bids for the following work to be done and improvement to be made in said City. to-wit:

All the Street work and improvement described in Resolution of Intention No. 43017, adopted by the Common Council, September 26, 1927, and on file in the Office of the City Clerk of said City, for-the grading, paving and otherwise improving of WORKS AVENUE, BOUNDARY STREET, ILLINOIS STREET, ADAMS AVENUE, ALLEY IN BLOCK 60, NORMAL HEIGHTS, and PUBLIC RIGHT-OF-WAY, in said City, within the limits and as particularly described in said Resolution of Intention.

For a particular description of the work reference is hereby made to said Resolution of Intention.

The costs and expenses of said work and improvement are to be assessed upon the district which is more particularly described in said Resolution of Intention.

The said Common Council determined that serial bonds extending over a period of nine years from the second day of January next succeeding the fifteenth day of the next November following their date, bearing interest at the rate of seven per cent. per annum, shall be issued to represent assessments of twenty-five dollars or more for the expenses of said work and improvement, as provided by the Improvement Act of 1911, and amendments thereto.

For further particulars, reference is hereby made to said Resolution of Intention. Said Common Council hereby rejects all of said proposals or bids, except the next herein mentioned, and hereby awards the contract for said work or improvement to the lowest, regular, responsible bidder, to-wit: To BERT NOBLE at the prices named in his bid, for said work, on file in the Office of the Clerk of said City of San Diego, togwit:

on the fit die office of the office of para orey of pan propo, to anto		1
Excavation, per cubic yard,	0.90	
Embankment, per cubic yard,	0.45	
Pavement. per square foot	0.162	
Sidewalk, per square foot,	0.20	
Six-inch curb, per lineal foot,	0.50	
Eight-inch curb per lineal foot	3 0.60	
Six-inch water main with all appurtenances, laid, per lineal foot, Four-inch water main with all appurtenances, laid, per lineal foot, . Eight-inch water main with all appurtenances, laid, per lineal foot, .	1.50	
Four-inch water main with all appurtenances, laid, per lineal foot, .	1.40	
Eight-inch water main with all appurtenances, laid, per lineal foot,	2.00	
Water services, EACH,	20.00	
Fire hydrants with connection to main, EACH,	150.00	
Six-inch sewer main, laid, per lineal foot,	) <b>1.10</b>	
Dead ends. EACH,	5.00-	
Manholes, EACH,	75.00	
Four-inch sewer laterals, EACH,	<b>20.00</b>	
Six-inch sewer laterals, EACH,	\$ 20.00	
The City Clerk of said City is hereby directed to cause a notice of thi	s award to	be

published twice in the Evening Tribune, a daily newspaper published and circulated in said City, and hereby designated for that purpose by said Common Council.

Passed and adopted by the said Common Council of the said City of San Diego, California, this 28th day of November, 1927, by the following vote, to-wit: AYES-Councilmen Bruschi, Dowell, Maire and McMullen NOES-None ABSENT-Councilman Seifert

HARRY C. CLARK President of the Common Council of the City of San Diego, California. I HEREBY CERTIFY that the above and foregoing Resolution of Award was passed by the Common Council of the said City of San Diego, at the time and by the vote above stated. ALLEN H. WRIGHT

City	Cle rk	of the	City o	f San	Diego	, Calif	cornia,	and	Ex-Officio
lerk	of th	ne Commo	n Coun	cil of	the	Čity of	San D	iego.	
					By CL	ARK M	FOOTE	JR	

Deputy.

(SEAL)

### RESOLUTION OF AWARD NO. 43705

BOUNDARY STREET AND MEADE AVENUE.

RESOLVED that the Common Council of the City of San Diego, California, having in open session on the 21st day of November, 1927, opened, examined and publicly declared all sealed proposals or bids for the following work to be done and improvement to be made in said City, to-wit:

All the Street work and improvement described in Resolution of Intention No. 43018, adopted by the Common Council, September 26, 1927, and on file inothe Office of the City Clerk of said City, for the grading, paving and otherwise improving of BOUNDARY STREET and MEADE AVENUE, in said City, within the limits and as particularly described in said Resolution of Intention.

For a particular description of the work reference is hereby made to said Resolution of Intention.

The costs and expenses of said work and improvement are to be assessed upon the district which is more particularly described in said Resolution of Intention.

The said Common Council determined that serial bonds extending over a period of nine years from the second day of January next succeeding the fifteenth day of the next November following their date, bearing interest at the rate of seven per cent. per annum, shall be issued to represent assessments of twenty-five dollars or more for the expenses of said work and improvement, as provided by the Improvement Act of 1911, and amendments thereto.

For further particulars, reference is hereby made to said Resolution of Intention.

Said Common Council hereby rejects all of said proposals or bids, except the next herein mentioned, and hereby awards the contract for said work or improvement to the lowest, regular, responsible bidder, to-wit: To BERT NOBLE at the prices named in his bid, for said work, on file in the Office of the Clerk of said City of San Diego, to-wit: 40

Excavation, per cubic yard, .... 0.00 Embankment, per cubic yard, .... 0.00 Pavement, per square foot, .... 0.165 Sidewalk, per square foot, .... 0.165 Curb, per lineal foot, .... 0.021 Curb, per lineal foot, .... 0.65 Four-inch sewer laterals, EACH, .... 25.00 Water services, EACH, .... 25.00 Four-inch water main with all appurtenances, laid, per lineal foot, ... 1.30 The City Clerk of said City is hereby directed to cause a notice of this award to be

published twice in the Evening Tribune, a daily newspaper published and circulated in said City, and hereby designated for that purpose by said Common Council. Passed and adopted by the said Common Council of the said City of San Diego.

California, this 28th day of November, 1927, by the following vote, to-wit: AYES-Councilmen Bruschi, Dowell, Maire and McMullen NOES-None

ABSENT\_Councilman Seifert

(SEAL)

HARRY C. CLARK

President of the Common Council of the City of San Diego, California. I HEREBY CERTIFY that the above and foregoing Resolution of Award was passed by the Common Council of the said City of San Diego, at the time and by the vote above stated. ALLEN H. WRIGHT

City Clerk of the City of San Diego, California, and Ex-Officio Clerk of the Common Council of the City of San Diego. By CLARK M. FOOTE, JR.,

Deputy.

## RESOLUTION OF AWARD NO. 43706

MADISON AVENUE, CHEROKEE AVENUE, MISSION AVENUE, AND MOUNTAIN VIEW DRIVE.

RESOLVED, that the Common Council of the City of San Diego, California, having in open session on the 21st day of November, 1927, opened, examined and publicly declared all sealed proposals or bids for the following work to be done and improvement to be made in said City, to-wit:

All the Street work and improvement described in Resolution of Intention No. 43019, adopted by the Common Council, September 26, 1927, and on file in the Office of the City Clerk of said City, for the paving and otherwise improving of MADISON AVENUE, CHEROKEE AVENUE, MISSION AVENUE and MOUNTAIN VIEW DRIVE, in said City, within the limits and as particularly described in said Resolution of Intention.

For a particular description of the work reference is hereby made to said Resolution of Intention.

The costs and expenses of said work and improvement are to be assessed upon the district which is more particularly described in said Resolution of Intention.

The said Common Council determined that serial bonds extending over a period of nine years from the second day of January next succeeding the fifteenth day of the next November following their date, bearing interest at the rate of seven per cent. per annum, shall be issued to represent assessments of twenty-five dollars or more for the expenses of said work and improvement, as provided by the ImprovementAct of 1911, and amendments thereto.

For further particulars, reference is hereby made to said Resolution of Intention. Said Common Council hereby rejects all of said proposals or bids, except the next herein mentioned, and hereby awards the contract for saie work or improvement to the lowest, regular, responsible bidder, to-wit: To BERT NOBLE at the prices named in his bid, for said work, on file in the Office of the Clerk of said City of San Diego, to-wit:

Pavement, per square foot,	, .
Sidewalk, per square foot,	
Curb, per lineal foot,	
Four-inch sewer laterals, EACH,	
Eight-inch water main with all appurtenances, laid, per lineal foot \$ 2.00	
Four-inch water main with all appurtenances, laid, per lineal foot, . \$ 1.50	
Six-inch water main with all appurtenances, laid, per lineal foot \$ 2.10	
Fire hydrants with connection to main, EACH,	

The City Clerk of said City is hereby directed to cause a notice of this award to be published twice in the Evening Tribune, a daily newspaper published and circulated in said City, and hereby designated for that purpose by said Common Council.

Passed and adopted by the said Common Council of the said City of San Diego, California, this 28th day of November, 1927, by the following vote, to-wit: AYES-Councilmen Bruschi, Dowell, Maire, End McMullen

NOES-None

**j** (1)

.

 ABSENT-Councilman Seffert
 HARRY C. CLARK

 President of the Common Council of the City of San Diego, California.

 I HEREBY CERTIFY that the above and foregoing Resolution of Award was passed by the

 Common Council of the said City of San Diego, at the time and by the vote above stated.

 ALLEN H. WRIGHT

 (SEAL)

 City Clerk of the Common Council of the City of San Diego.

 By CLARK M. FOOTE, JR.,

 Deputy.

## RESOLUTION OF AWARD NO. 43707

LANDIS STREET.

RESOLVED, that the Common Council of the City of San Diego, California, having in open session on the 21st day of November, 1927, opened, examined and publicly declared all sealed proposals or bids for the following work to be done and improvement to be made in said City, to-wit:

All the Street work and improvement described in Resolution of Intention No. 43020, adopted by the Common Council, September 26, 1927, and on file in the Office of the City Clerk of said City, for the paving and otherwise improving of LANDIS STREET, in said City, within the limits and as particularly described in said Resolution of Intention.

For a particular description of the work reference is hereby made to said Resolution of Intention.

The costs and expenses of said work and improvement are to be assessed upon the district which is more particularly described in said Resolution of Intention. The said Common Council determined that serial bonds extending over a period of nine years from the second day of January mext succeeding the fifteenth day of the mext November following their date, bearing interest at the rate of seven per cent. per annum, shall be issued to represent assessments of twenty-five dollars or more for the expenses of said work and improvement, as provided by the Improvement Act of 1911, and amendments thereto. For further particulars, reference is hereby made to said Resolution of Intention.

The City Clerk of said City is hereby directed to cause a notice of this award to be published twice in the Evening Tribune, a daily newspaper published and circulated in said City, and hereby designated for that purpose by said Common Council.

Passed and adtoped by the said Common Council of the said City of San Diego, California, this 28th day of November, 1927, by the following vote, to-wit: AYES-Councilmen Bruschi, Dowell, Maire, and McMullen

NOES-None

ABSENT-Councilman Seifert

HARRY C. CLARK

President of the Common Council of the City of San Diego, Californial. I HEREBY CERTIFY that the above and foregoing Resolution of Award was passed by the Common Council of the said City of San Diego, at the time and by the vote above stated. ALLEN H. WRIGHT

(SEAL)

City Clerk of the City of San Diego, California, and Ex-Officio Clerk of the Common Council of the City of San Diego. By CLARK M.FOOTE, JR.,

Deputy.

#### RESOLUTION ORDERING WORK NO. 43708 IBSEN STREET.

RESOLVED by the Common Council of the City of San Diego, California, that the public interest and convenience require the work hereinafter described to be done, and therefore the said Common Council hereby orders the following work to be done and improvement to be made in said City, to-wit:

All the Street work described in Resolution of Intention No. 43334 adopted by the Common Council, October 24, 1927, and on file in the Office of the City Clerk of said City, for the paving of IBSEN STREET, in said City, within the limits and as particularly described in said Resolution of Intention.

For a particular description of the work reference is hereby made to said Resolution of Intention.

The costs and expenses of said work and improvement are to be assessed upon the district which is more particularly described in said Resolution of Intention.

The said Common Council determined that serial bonds extending over a period of nine years from the second day of January next succeeding the fifteenth day of the next November following their date, bearing interest at the rate of seven per cent. per annum, shall be issued to represent assessments of twenty-five dollars or more for the expenses of said work and improvement, as provided by the Improvement Act of 1911, and amendments thereto.

For further particulars, reference is hereby made to said Resolution of Intention. The City Clerk of said City is hereby directed to post conspicuously for five (5)

days, on or near the Council Chamber door of the said Common Council, in the manner and form required by law, a notice with specifications inviting sealed proposals or bids for doing the work ordered; and said Clerk is hereby directed to publish twice in the Evening Tribune, a daily newspaper published and circulated in said City, and hereby designated for that purpose by said Common Council a notice inviting such proposals for doing the said work, and referring to the specifications posted or on file.

Passed and adopted by the Common Council of the said City of San Diego, California, this 28th day of November, 1927, by the following vote, to-wit: AYES-Councilmen Bruschi, Dowell, Maire2and McMullen NOES-None

ABSENT-Councilman Seifert

HARRY C. CLARK

President of the Common Council of the City of San Diego, California. I HEREBY CERTIFY that the above and foregoing Resolution Ordering Work was passed

by the Common Council of the said City of San Diego, at the time and by the vote above stated. ALLEN H. WRIGHT City Clerk of the City of San Diego, California, and Ex-Officio (SEAL) Clerk of the Common Council of the City of San Diego. By CLARK M. FOOTE, JR., Deputy.

> RESOLUTION ORDERING WORK NO. 43709 FOURTH STREET AND PUBLIC RIGHT-OF-WAY.

RESOLVED, by the Common Council of the City of San Diego, California, that the public interest and convenience require the work hereinafter described to be done, and therefore the said Common Council hereby orders the following work to be done and improvement to be made in said City, to-wit:

All the Street work and improvement described in Resolution of Intention No. 43337, adopted by the Common Council October 24, 1927, and on file in the Office of the City Clerk of said City, for the paving and otherwise improving of FOURTH STREET and PUBLIC RIGHT-OF-WAY, in said City, within the limits and as particularly described in said Resolution of Intention.

For a particular description of the work reference is hereby made to said Resolution of Intention.

The costs and expenses of said work and improvement are to be assessed upon the district which is more particularly described in said Resolution of Intention.

The said Common Council determined that serial bonds extending over a period of nine years from the second day of January next succeeding the fifteenth day of the next November following their date, bearing interest at the rate of seven per cent. per annum, shall be issued to represent assessments of twenty-five dollars or more for the expenses of said work and improvement, as provided by the Improvement Act of 1911, and amendments thereto.

and the second second

For further particulars, reference is hereby made to said Resolution of Intention.

The City Clerk of said City is hereby directed to post conspicuously for five (5) days, on or near the Council Chamber door of the said Common Council, in the manner and form required by law, a notice with specifications inviting sealed proposals or bids for doing the work ordered; and said Clerk is hereby directed to publish twice in the Evening Tribune, a daily newspaper published and circulated in said City, and hereby designated for that purpose by said Common Council a notice inviting such proposals for doing the said work, and referring to the specifications posted or on file. Passed and adopted by the Common Council of the said City of San Diego, California, this 28th day of November, 1927, by the following vote, to-wit: AYES-Councilmen Bruschi, Dowell, Maire, and McMullen NOES-None ABSENT-Councilman Seifert HARRY C. CLARK President of the Common Council of the City of San Diego, California I HEREBY CERTIFY that the above and foregoing Resolution Ordering Work was passed by the Common Council of the said City of San Diego, at the time and by the vote above stated. ALLEN H. WRIGHT City Clerk of the City of San Diego, California, and Ex-Officio Clerk of the Common Council of the City of San Diego. (SEAL) By CLARK M. FOOTE, JR., Deputy. RESOLUTION ORDERING WORK NO. 43710 ORNAMENTAL LIGHTING SYSTEM ON CURTIS STREET, DUMAS STREET, ELLIOTT STREET, FREEMAN STREET, GOLDSMITH STREET, HOMER S STREET, IBSEN STREET, JAMES STREET, KINGSLEY STREET, LYTTON STREET, ROSECRANS STREET, CHATSWORTH BOULEVARD, CLOVE STREET, PLUM STREET, WILLOW STREET, EVERGREEN STREET AND LOCUST STREET. RESOLVED, by the Common Council of the City of San Diego, California, that the public interest and convenience require the work hereinafter described to be done, and therefore the said Common Council hereby orders the following work to be done and improvement to be made in said City, to-wit: All the improvement described in Resolution of Intention No. 43338, adopted by the Common Council October 24, 1927, and on file in the Office of the City Clerk of said City, for the construction and installation of an ORNAMENTAL LIGHTING SYSTEM ON CURTIS STREET, DUMAS STREET, ELLIOTT STREET, FREEMAN STREET, GOLDSMITH STREET, HOMER STREET, IBSEN STREET, JAMES STREET, KINGSLEY STREET, LYTTON STREET, ROSECRANS STREET, CHATSWORTH BOULEVARD, CLOVE STREET, PLUM STREET, WILLOW STREET, EVERGREEN STREET and LOCUST STREET, in said City, within the limits and as particularly described in said Resolution of Intention. For a particular description of the work reference is hereby made to said Resolution of Intention. The costs and expenses of said work and improvement are to be assessed upon the dis # trict which is more particularly described in said Resolution of Intention. The said Common Council determined that serial bonds extending over a period of nine years from the second day of January next succeeding the fifteenth day of the next November following their date, bearing interest at the rate of seven per cent. per annum, shall be issued to represent assessments of twenty-five dollars or more for the expenses of said work and improvement, as provided by the Improvement Act of 1911, and amendments theretol For further particulars, reference is hereby made to said Resolution of Intention. The City Clerk of said City is hereby directed to post conspicuouslynfor five (5) days, on or near the Council Chamber door of the said Common Council, in the manner and form required by law, a notice with specifications inviting sealed proposals or bids for doing the work ordered; and said Clerk is hereby directed to publish twice in the Evening Tribune, a daily newspaper published and circulated in said City, and hereby designated for that purpose by said Common Council a notice inviting such proposals for doing the said work, and referring to the specifications posted or on file. Passed and adopted by the Common Council of the said City of San Diego, California, this 28th day of November, 1927, by the following vote, to-wit: AYES-Councilmen Bruschi, Dowell, Maire, and McMullen NOES-None ABSENT-Councilman Seifert HARRY C. CLARK President of the Common Council of the City of San Diego, California. I HEREBY CERTIFY that the above and foregoing Resolution Ordering Work was passed by the Common Council of the said City of San Diego, at the time and by the vote above stated. ALLEN H. WRIGHT

(SEAL)

City Clerk of the City of San Diego, California, and Ex-Officio

By CLARK M. FOOTE, JR.,

Deputy.

And the second

Clerk of the Common Council of the City of San Diego.

## RESOLUTION ORDERING WORK NO. 43711

CAPPS STREET.

RESOLVED by the Common Council of the City of San Diego, California, that the public interest and convenience require the work hereinafter described to be done, and therefore the said Common Council hereby orders the following work to be done and improvement to be made in said City, to-wit: All the Street work described in Resolution of Intemeion No. 43335 adopted by the

Common Council, October 24, 1927, and on file in the Office of the City Clerk of said City, for the grading, paving, sidewalking and curbing of CAPPS STREET, in said City, within the limits and as particularly described in said Resolution of Intention.

For a particular description of the work reference is hereby made to said Resolution of Intention.

The costs and expenses of said work and improvement are to be assessed upon the district which is more particularly described in said Resolution of Intention.

The said Common Council determined that serial bonds extending over a period of nine years from the second day of January next succeeding the fifteenth day of the next November following their date, bearing interest at the rate of seven per cent. per annum, shall be issued to represent assessments of twenty-five dollars or more for the expenses of said work and improvement, as provided by the Improvement Act of 1911, and amendments thereto.

For further particulars, reference is hereby made to said Resolution of Intention.

The City Clerk of said City is mereby directed to post conspicuously for five (5) days, on or near the Council Chamber door of the said Common Council, in the manner and form required by law, a notice with specifications inviting sealed proposals or bids for doing the work ordered; and said Clerk is hereby directed to publish twice in the Evening Tribune, a

newspaper published and circulated in said City, and hereby designated for that purpose by said Common Council a notice inviting such proposals for doing the said work, and referring to the specifications posted or on file.

Passed and adopted by the Common Council of the said City of San Diego, California, this 28th day of November, 1927, by the following vote, to-wit: AYES-Councilmen Bruschi, Dowell, Maire, and McMullen NOES-None

ABSENT-Councilman Seifert

HARRY C. CLARK

President of the Common Council of the City of San Diego, California. I HEREBY CERTIFY that the above and foregoing Resolution Ordering Work was passed by the Common Council of the said City of San Diego, at the time and by the vote above stated. ALLEN H. WRIGHT

(SEAL)

City Clerk of the City of San Diego, California, and Ex-Officio Clerk of the Common Council of the City of San Diego. By CLARK M. FOOTE, JR.,

Députy.

RESOLUTION ORDERING WORK NO. 43712 49TH STREET.

RESOLVED, by the Common Council of the City of San Diego, California, that the public interest and convenience require the work hereinafter described to be done, and therefore the said Common Council hereby orders the following work to be done and improvement to be made in said City, to-wit:

All the Street work and improvement described in Resolution of Intention No. 43336, adopted by the Common Council, October 24, 1927, and on file in the Office of the City Clerk of said City, for the paving and otherwise improving of 49th Street, in said City, within the limits and as particularly described in said Resolution of Intention.

For a particular description of the work reference is hereby made to said Resolution of Intention.

The costs and expenses of said work and improvement are to be assessed upon the district which is more particularly described in said Resolution of Intention.

The said Common Council determined that serial bonds extending over a period of nine years from the second day of January next succeeding the fifteenth day of the next November following their date, bearing interest at the rate of seven per cent. per annum, shall be issued to represent assessments of twenty-five dollars or more for the expenses of said work and improvement, as provided by the Improvement Act of 1911, and amendments thereto.

For further particulars, reference is hereby made to said Resolution of Intention. The City Clerk of said City is hereby directed to post conspicuously for five (5)

days, on or near the Council Chamber door of the said Common Council, in the manner and form required by law, a notice with specifications inviting sealed proposals or bids for doing the work ordered; and said Clerk is hereby directed to publish twice in the Evening Tribune, a daily newspaper published and circulated in said City, and hereby designated for that purpose by said Common Council a notice inviting such proposals for doing the said work, and referring to the specifications posted or on file.

Passed and adopted by the Common Council of the said City of San Diego, California, this 28th day of November, 1927, by the following vote, to-wit: AYES-Councilmen Bruschi, Dowell, Maire, and McMullen NOES-None

ABSENT-Councilman Seifert

(SEAL)

HARRY C. CLARK

President of the Common Council of the City of San Diego, California. I HEREBY CERTIFY that the above and foregoing Resolution Ordering Work was passed by the Common Council of the said City of San Diego, at the time and by the vote above stated. ALLEN H. WRIGHT

City Clerk of the City of San Diego, California, and Ex-Officio Clerk of the Common Council of the City of San Diego.

By CLARK M. FOOTE, JR.,

Deputy.

R E S O L U T I O N NO. 43713 REJECTING BIDS, AND DIRECTING CITY CLERK TO READVER-TISE FOR SEALED PROPOSALS OR BIDS ON THE ALLEY IN BLOCK 1, MOUNTAIN VIEW AND BLOCK 16, FAIRMOUNT ADD-ITION TO CITY HEIGHTS, WIGHTMAN STREET, AND UNIVER-SITY AVENUE, IN THE CITY OF SAN DIEGO, CALIFORNIA.

WHEREAS, the Common Council of the City of San Diego, California, did in open session on Monday, the 14th day of November, 1927, open, examine and publicly declare all sealed proposals or bids offered for doing the work ordered in Resolution Ordering Work No. 43330, adopted by said Common Council on October 24, 1927, wherein and whereby said Common Council did order certain work and improvement to be done and made upon the ALLEY IN BLOCK 1, MOUNTAIN VIEW AND BLOCK 16, FAIRMOUNT ADDITION TO CITY HEIGHTS, WIGHTMAN STREET, and UNIVER<sup>2</sup> SITY AVENUE, in said City, within the limits described in Resolution of Intention No. 42958, adopted by the Common Council September 19, 1927, which Resolution is by reference thereto incorporated herein and made a part hereof; and

WHEREAS, this Common Council deems it for the public good to reject all proposals or bids offered for doing said work, NOW, THEREFORE,

BE IT RESOLVED by the Common Council of the City of San Diego, as follows:

That the Common Council hereby rejects all of the proposals and bids offered for doing the said work described in said Resolution Ordering Work No. 43330, and more particularly described in Resolution of Intention No. 42958.

AND BE IT FURTHER RESOLVED, that the City Clerk of said City, be, and he is hereby authorized and directed to readvertise notice calling for sealed proposals or bids for doing the work described in said Resolution No. 43330 ordering the improvement work on said ALLEY IN BLOCK 1, MOUNTAIN VIEW AND BLOCK 16, FAIRMOUNT ADDITION TO CITY HEIGHTS, WIGHTMAN STREET, and UNIVERSITY AVENUE, as in the first instance. That said readvertising shall be done and made in strict conformity to the orders and directions contained in said Resolution No. 43330 ordering work, and for the time and in the manner and in the newspaper in said Resolution No. 43330 particularly designated and ordered.

Passed and adopted by the said Common Council of the said City of San Diego, California, this 28th day of November, 1927, by the following vote, te-wit: AYES-Councilmen Bruschi, Dowell, Maire and McMullen NOES-None

ABSENT-Councilman Seifert

HARRY C. CLARK

President of the Common Council of the City of San Diego, California.

I HEREBY CERTIFY that the above and foregoing Resolution was passed by the Common Council of the said City of San Diego, at the time and by the vote, above stated. ALLEN H. WRIGHT

(SEAL)

City Clerk of the City of San Diego, California, and Ex-Officio Clerk of the Common Council of the City of San Diego. By CLARK M. FOOTE, JR.,

Deputy.

## RESOLUTION OF INTENTION NO. 43714 MYRTLE AVENUE.

RESOLVED, that it is the intention of the Common Council of the City of San Diego, California, to order the following work to be done and improvement to be made in said City, to-wit:

That portions of MYRTLE AVENUE, in said City, between the easterly line of Villa Terrace and the westerly line of 30th Street, be graded, and paved with a Portland cement concrete pavement with coloring coat of oil, and that cement concrete curbs and cement concrete sidewalks be constructed therein;

That the said work hereinabove described on MYRTLE AVENUE, between the easterly line of Villa Terrace and the westerly line of Pershing Avenue, shall be done to the modified grade shown and indicated upon the plans and profiles on file in the Office of the City Clerk of said City, and hereinafter referred to; and reference is hereby made to said plans and profiles for the description of the grade at which the work is to be done.

All of the said work hereinbefore generally described shall be constructed in the manner, at the locations, within the limits, of the materials, and of the dimensions as shown upon and in accordance with the plans, profiles, drawings, typical cross-sections and specifications therefor contained in Document No. 214148, on file in the Office of the City Clerk of said City, and copies of which are on file in the Office of the City Engineer of said City, and by this reference the reto all said plans, profiles, drawings, typical cross-sections and specifications are made a part hereof.

The said Common Council hereby determines and declares that serial bonds shall be issued to represent each assessment of twenty-five dollars or more remaining unpaid after the full expiration of thirty days from the date of the warrant, to represent the expenses of said work and improvement. Said serial bonds shall extend over a period of nine years from the second day of January next succeeding the fifteenth day of the next November following their date, and an even annual proportion of the principal sum thereof shall be payable by coupon on the second day of January every year after the fifteenth day of the next November following their date until the whole is paid. Said bonds shall bear interest at the rate of seven per cent. per annum, interest payable semi-annually by coupon, on all sums unpaid until the whole of said principal and interest are paid. Said bonds shall be issued and the principal and interest thereof shall be paid under and in pursuance of the Improvement Act of 1911, and amendments thereto.

That the contemplated work and improvement hereinbefore mentioned is in the opinion of said Common Council of more than local and ordinary public benefit, and the expenses of such work and improvement are made chargeable upon the district hereinafter described, and said Common Council does hereby declare said district to be the district benefited by said work and improvement, and to be assessed to pay the costs and expenses thereof. Said district is described as follows, to-wit: All that real property in the said City of San Diego included within the exterior boundary lines of said district, as shown upon that certain plat No. 1109, indicating the exterior boundary lines of such district, which plat, approved by the Common Council, is on file in the Office of the City Engineer of said City; excepting therefrom all public streets, roads, allgys, avenues and highways. Reference is hereby made to said plat for a particular description of such district.

NOTICE IS HEREBY GIVEN, that on Tuesday, the 27th day of December, 1927, at 10:00 o'clock A.M., in the Council Chamber of the City Hall of said the City of San Diego, any and all persons having any objections to the proposed work or improvement, or to the modified grade to which said work is to be done, may appear before said Common Council and show cause why said proposed improvement should not be carried out in accordance with this Resolution.

That the Clerk of said City be, and he is hereby directed to cause this Resolution of Intention to be published twice in the Evening Tribune, a daily newspaper published and circulated in said City, and hereby designated for that purpose by the Common Council.

That the Street Superintendent of said City shall, after the adoption of this Resolution of Intention, cause to be conspicuously posted along the line of said contemplated work or improvement, at not more than three hundred feet in distance apart, but not less than three in all, notices of the passage of this Resolution of Intention, and when the work to be done is only upon an entire crossing or intersection, or any part thereof, he shall cause such notices to be conspicuously posted in front of each quarter block or irregular block liable to be assessed, and when the work is chargeable upon a district, he shall cause such notices to be conspicuously posted upon all open Streets within such district at not more than three hundred feet in distance apart on each Street so posted; all in the time, form and manner required by law; and the reupon said Superintendent of Streets shall cause to be filed in the Office of the City Clerk of said City, an affidavit showing the posting of such notices of improvement.

The Common Council does not deem it advisable that the Clerk mail copies of the notice of improvement to owners or reputed owners, and he is not required to mail the same.

All of the herein proposed work shall be done in pursuance of an Act of the Legislature of the State of California, designated as the "Improvement Act of 1911", approved April 7, 1911, and amendments thereto.

Passed and adopted by the said Common Council of the said City of San Diego, California, this 28th day of November, 1927, by the following vote, to-wit: AYES-Councilmen Bruschi, Dowell, Maire, and McMullen NOES-None

ABSENT-Kouncilman Seifert

## HARRY C. CLARK

President of the Common Council of the City of San Diego, California. I HEREBY CERTIFY that the above and foregoing Resolution of Intention was passed by the Common Council of the said City of San Diego, at the time and by the vote above stated. ALLEN H. WRIGHT City Clerk of the City of San Diego, California, and Ex-Officio (SEAL) Clerk of the Common Council of the City of San Diego. By CLARK M. FOOTE, JR., Deputy. RESOLUTION OF INTENTION NO. 43715 VOLTAIRE STREET, MUIR AVENUE, BRIGHTON AVENUE, CAPE MAY AVENUE, SARATOGA AVENUE, NEWPORT AVENUE, NIAGARA AVENUE, GUIZOT STREET, AND BACON STREET.

RESOLVED, that it is the intention of the Common Council of the City of San Diego, California, to order the following work to be done and improvement to be made in said City, to-wit:

That a cast iron water main, connections, fittings and appurtenances, and cast iron gate valve, valve box and cover be constructed in portions of VOLTAIRE STREET, in said City, between the northeasterly production of the northwesterly and southeasterly lines of Guizot Street.

That portions of MUIR AVENUE, in said City, between the southeasterly line of Guizot Street and the northwesterly line of Venice Street, be graded, and paved with a Portland cement concrete pavement with coloring coat of oil, and that cement concrete curbs, cement concrete sidewalks, cement concrete sewer laterals and appurtenances, cast iron water main, connections, fittings and appurtenances, cast iron gate valves, valve boxes and covers, and cast iron fire hydrants, connections, fittings and appurtenances be constructed therein.

cast iron fire hydrants, connections, fittings and appurtenances be constructed therein. That portions of BRIGHTON AVENUE, in said City, between the southeasterly line of Guizot Street and the northwesterly line of Venice Street, be paved with a Portland cement concrete pavement with coloraing coat of oil, and that cement concrete curbs, cement concrete sidewalks, cast iron water main, connections, fittings and appurtenances, cast iron gate valves, valve boxes and covers, cast iron fire hydrants, connections, fittings and appurtenances, and copper water service connections and appurtenances be constructed therein.

That portions of CAPE MAY AVENUE, in said City, between the westerly line of Venice Street and the southwesterly production of the southeasterly line of Spray Street, be graded, and paved with a Portland cement concrete pavement with coloring coat of oil, and that cement concrete curbs, cement concrete sidewalks, cement concrete sewer laterals and appurtenances, cement concrete storm drain and appurtenances, cement concrete storm drain cleanouts and appurtenances, cement concrete curb inlets and appurtenances, cement concrete culverts, connections, fittings and appurtenances, cast iron water main, connections, fittings and appurtenances, cast iron gate valves, valve boxes and covers, cast iron fire hydrants, connections, fittings and appurtenances be constructed therein;

That the said work hereinabove described on CAPE MAY AVENUE, between the southeasterly line of Sunset Cliffs Boulevard and a line drawn parallel to and distant 16 feet southeasterly from the southeasterly line of Guizot Street, shall be done to the modified grade shown and indicated upon the plans and profiles on file in the Office of the City Clerk of said City, and hereinafter referred to; and reference is hereby made to said plans and profiles for the description of the grade at which the work is to be done.

That portions of SARATOGA AVENUE, in said City, between the northwesterly line of Abbott Street and the westerly line of Venice Street, be graded, and paved with a Bortland cement concrete pavement with coloring coat of oil, and that cement concrete curbs, cement concrete sidewalks, cement concrete sewer laterals and appurtenances, cast iron water main, connections, fittings and appurtenances, cast iron gate valves, valve hoxes and covers, cast iron fire hydrants, connections, fittings and appurtenances, and copper water service connections and appurtenances be constructed therein;

That the said work hereinabove described on SARATOGA AVENUE, between the northwesterly line of Ebers Street and a line drawn parallel to and distant 60 feet southeasterly from the southeasterly line of Guizot Street, shall be done to the modified grade shown and indicated upon the plans and profiles on file in the Office of the City Clerk of said City, and hereinafter referred to; and reference is hereby made to said plans and profiles for the descroption of the grade at which the work is to be done.

That portions of NEWPORT AVENUE, in said City, between the southeasterly line of Sunset Cliffs Boulevard and the northwesterly line of Venice Street, be graded, and paved with a Portland cement concrete pavement, with coloring coat of oil, and that cement concrete curbs, cement concrete sidewalks, cement concrete storm drain, connections, fittings and appurtenances, cement concrete storm drain cleanouts and appurtenances, cement concrete culverts, connections, fittings and appurtenances, cement concrete curb inlets and appurtenances, cast iron water main, connections, fittings and appurtenances, cast iron gate valves, valve boxes and covers, cast iron fire hydrants, connections, fittings and appurtenances, and copper water service connections and appurtenances be constructed therein;

That the said work hereinabove described on NEWPORT AVENUE, between a line drawn parallel to, and distant 150 feet northwesterly from the northwesterly line of Ebers Street and the southeasterly line of Guizot Street, shall be done to the modified grade shown and indicated upon the plans and profiles on file in the Office of the City Clerk of said City, and hereinafter referred to; and reference is hereby made to said plans and profiles for the description of the grade at which the work is to be done.

That portions of Niagara Avenue, in said City, between the northwesterly line of Sunset Cliffs Boulevard and the southeasterly line of Santa Barbara Street, be graded, and paved with a Portland cement concrete pavement with coloring coat of oil, and that cement concrete curbs, cement concrete sidewalks, cast iron water main, connections, fittings and appurtenances, cast iron gate valves, valve boxes and covers, cast iron fire hydrants, connections, fittings and appurtenances, and copper water service connections and appurtenances by constructed therein;

That the said work hereinbefore described on NIAGARA AVENUE, between the northwesterly line of Guizot Street and a line drawn parallel to and distant 200 feet northwesterly from the northwesterly line of Ebers Street, shall be done to the modified grade shown and indicated upon the plans and profiles on file in the Office of the City Clerk of said City, and hereinafter referred to; and reference is hereby made to said plans and profiles for the description of the grade at which the work is to be done.

That portions of GUIZOT STREET, in said City, between the southwesterly line of Voltaire Street and the northeasterly line of Del Monte Avenue, be graded, and paved with a Portland cement concrete pavement, with coloring coat of oil, and that cement concrete curbs, cement concrete sidewalks, cement concrete storm drain, connections, fittings and appurtenances, cement concrete storm drain cleanouts and appurtenances, cement concrete culverts, connections, fittings and appurtenances, cement concrete culverts, connections, fittings and appurtenances, cement concrete ances, cast iron water main, connections, fittings and appurtenances, and cast iron gate valves, valve boxes and covers be constructed therein; also, as a part of said work, the surfacing of the existing gutters on said GUIZOT STREET, between the southwesterly line of Brighton Avenue and the northeasterly line of Newport Avenue, with a four-inch Portland cement concrete pavement;

That the said work hereinabove described on GUIZOT STREET, between the northeasterly line of Del Monte Avenue and the northeasterly line of Newport Avenue, shall be done to the modified grade shown and indicated upon the plans and profiles on file in the Office of the City Clerk of said City, and hereinafter referred to; and reference is hereby made to said plans and profiles for the description of the grade at which the work is to be done. That a cement concrete curb inlet and appurtenances be constructed in portions of BACON STREET, in said City, between the southwesterly line of Cape May Avenue and a line drawn parallel to and distant 15 feet southwesterly from the southwesterly line of Cape May Avenue.

All of the said work hereinbefore generally described shall be constructed in the manner, at the locations, within the limits, of the materials, and of the dimensions as shown upon and in accordance with the plans, profiles, drawings, typical cross-sections and specifications therefor contained in Document No. 215021, on file in the Office of the City Clerk of said City, and copies of which are on file in the Office of the City Engineer of said City, and by this reference thereto all said plans, profiles, drawings, typical cross-sections and specifications are made a part hereof.

The said Common Council hereby determines and declares that serial bonds shall be issued to represent each assessment of twenty-five dollars or more remaining unpaid after the full expiration of thirty days from the date of the warrant, to represent the expenses of said work and improvement. Said serial bonds shall extend over a period of nine years from the second day of January next succeeding the fifteenth day of the next November following their date, and an even annual proportion of the principal sum thereof shall be payable by coupon on the second day of January every year after the fifteenth day of the next November following their date until the whole is paid. Said bonds shall bear interest at the rate of seven per cent. per annum, interest payable semi-annually by coupon, on all sums unpaid until the whole of said principal and interest are paid. Said bonds shall be issued and the principal and interest thereof shall be paid under and in pursuance of the Improvement Act of 1911, and amendments thereto.

That the contemplated work and improvement hereinbefore mentioned is in the opinion of said Common Council of more than local and ordinary public benefit, and the expenses of such work and improvement are made chargeable upon the district hereinafter described, and said Common Council does hereby declare said district to be the district benefited by said work and improvement, and to be assessed to pay the costs and expenses thereof. Said district is described as follows, to-wit: All that real property in the said City of San Diego included within the exterior boundary lines of said district, as shown upon that certain plat No. 1163, indicating the exterior boundary lines of such district, which plat, approved by the Common Council, is on file in the Office of the City Engineer of said City; excepting therefrom all public streets, roads, alleys, avenues and highways. Reference is hereby made to said plat for a particular description of such district.

NOTICE IS HEREBY GIVEN, that on Tuesday, the 27th day of December, 1927, at 10:00 o'clock A.M., in the Council Chamber of the City Hall of said the City of San Diego, any and all persons having any objections to the proposed work or improvement, or to the modified grade to which said work is to be done, may appear before said Common Council and show cause why said proposed improvement should not be carried out in accordance with this Resolution.

That the Clerk of said City be, and he is hereby directed to cause this Resolution of Intention to be published twice in the Evening Tribune, a daily newspaper published and circulated in said City, and hereby designated for that purpose by the Common Council.

That the Street Superintendent of said City shall, after the adoption of this Resolution of Intention, cause to be conspicuously posted along the line of said contemplated work or improvement, at not more than three hundred feet in distance apart, but not less than three in all, notices of the passage of this Resolution of Intention, and when the work to be done is only upon an entire crossing or intersection, or any part thereof, he shall cause such notices to be conspicuously posted in front of each quarter block or irregular block liable to be assessed, and when the work is chargeable upon a district, he shall cause such notices to be conspicuously posted upon all open Streets within such district at not more than three hundred feet in distance apart on each Street so posted; all in the time, form and manner required by law; and thereupon said Superintendent of Streets shall cause to be filed in the Office of the City Clerk of said City, an affidavit showing the posting of said notices of improvement.

The Common Council does not deem it advisable that the Clerk mail copies of the notice of improvement to owners or reputed owners, and he is not required to mail the same.

All of the herein proposed work shall be done in pursuance of an Act of the Legislature of the State of California, designated as the "Improvement Act of 1911", approved April 7, 1911, and amendments thereto.

Passed and adopted by the said Common Council of the said City of San Diego, California, this 28th day of November, 1927, by the following vote, to-wit: AYES-Councilmen Bruschi, Dowell, Maire and McMullen

NOES-None ABSENT-Councilman Seifert

(SEAL)

#### HARRY C. CLARK

President of the Common Council of the City of San Diego, California. I HEREBY CERTIFY that the above and foregoing Resolution of Intention was passed by the Common Council of the said City of San Diego, at the time and by the vote above stated.

ALLEN H. WRIGHT

Deputy.

City Clerk of the City of San Diego, California, and Ex-Officio Clerk of the Common Council of the City of San Diego. By CLARK M. FOOTE, JR.,

RESOLUTION OF INTENTION NO. 43716 36TH STREET.

RESOLVED, that it is the intention of the Common Council of the City of San Diego, California, to order the following work to be done and improvement to be made in said City, to-wit:

That portions of 36TH STREET, in said City, between the north line of Landis Street and the north line of Dwight Street, be paved with a two-inch asphalt concrete wearing surface laid upon a four-inch asphalt concrete base, and that cement concrete curbs be constructed therein.

All of the said work hereinbefore generally described shall be constructed in the manner, at the locations, within the limits, of the materials, and of the dimensions as shown upon and in accordance with the plans, profiles, drawings, typical cross-sections and specifications therefore contained in Document No. 214448, on file in the Office of the City Clerk of said City, and copies of which are on file in the Office of the City Engineer of said City, and by this reference thereto all said plans, profiles, drawings, typical cross-sections and specifications are made a part hereof.

The said Common Council hereby determines and declares that serial bonds shall be issued to represent each assessment of twenty-five dollars or more remaining unpaid after the full expiration of thirty days from the date of the warrant, to represent the expenses of said work and improvement. Said serial bonds shall extend over a period of nine years from the second day of January next succeeding the fifteenth day of the next November following their date, and an even annual proportion of the principal sum thereof shall be payable by coupon on the second day of January every year after the fifteenth day of the next November following their date until the whole is paid. Said bonds shall bear interest at the rate of seven per cent. per annum, interest payable semi-annually by coupon, on all sums unpaid until the whole of said principal and interest are paid. Said bonds shall be issued and the principal and interest thereof shall be paid under and in pursuance of the Improvement Act of 1911, and amendments thereto.

That the contemplated work and improvement hereinbefore mentioned is in the opinion of said Common Council of more than local and ordinary public benefit, and the expenses of such work and improvement are made chargeable upon the district hereinafter described, and said Common Council does hereby declare said district to be the district benefited by said work and improvement, and to be assessed to pay the costs and expenses thereof. Said district is described as follows, to-wit; All that real property in the said City of San Diego included within the exterior boundary lines of said district, as shown upon that certain plat No. 1146, indicating the exterior boundary lines of such district, which plat, approved by the Common Council, is on file in the Office of the City Engineer of said City; excepting therefrom all public streets, roads, alleys, avenues and highways. Reference is hereby made to said plat for a particular description of such district.

NOTICE IS HEREBY GIVEN, that on Tuesday, the 27th day of December, 1927, at 10:00 o'clock A.M., in the Council Chamber of the City Hall of said The City of San Diego, any and all persons having any objections to the proposed work QT improvement may appear before said Common Council and show cause why said proposed improvement should not be carried out in accordance with this Resolution.

That the Clerk of said City, be, and he is hereby directed to cause this Resolution of Intention to be published twice in the Evening Tribune, a daily newspaper published and circulated in said City, and hereby designated for that purpose by the Common Council.

That the Street Superintendent of said City shall, after the adoption of this Resolution of Intention, cause to be conspicuously posted along the line of said contemplated work or improvement, at not more than three hundred feet in distance apart, but not less than three in all, notices of the passage of this Resolution of Intention, and when the work to be done is only upon an entire crossing or intersection, or any part thereof, he shall cause such notices to be conspicuously posted in front of each quarter block or irregular block liable to be assessed, and when the work is chargeable upon a district, he shall cause such notices to be conspicuously posted upon all open Streets within such district at not more than three hundred feet in distance apart on each Street so posted; all in the time, form and manner required by law; and thereupon said Superintendent of Streets shall cause to be filed in the Office of the City Clerk of said City, and affidavit showing the posting of said notices of improvement.

The Common Council does not deem it advisable that the Clerk mail copies of the Notice of Improvement to owners or reputed owners, and he is not required to mail the same.

All of the herein proposed work shall be done in pursuance of an Act of the Legislature of the State of California, designated as the "Improvement Act of 1911," approved April 7, 1911, and amendments thereto.

Passed and adopted by the said Common Council of the said City of San Diego, California, this 28th day of November, 1927, by the following vote, to-wit: AYES-Councilmen Bruschi, Dowell, Maire, McMullen NOES-None

ABSENT-Councilman Seifert

HARRY C. CLARK

President of the Common Council of the City of San Diego, California. I HEREBY CERTIFY that the above and foregoing Resolution of Intention was passed by the Common Council of the said City of San Diego, at the time and by the vote above stated. ALLEN H. WRIGHT

(SEAL)

City Clerk of the City of San Diego, California, and Ex-Officio Clerk of the Common Council of the City of San Diego.

By CLARK M. FOOTE, JR.

Deputy.

#### RESOLUTION OF INTENTION NO. 43717 49TH STREET.

RESOLVED, that it is the intention of the Common Council of the City of San Diego, California, to order the following work to be done and improvement to be made in said City, to-wit:

That portions of 49TH STREET, in said City, between the north line of Woolman Avenue and the south line of Imperial Avenue, be graded, and that cement concrete curbs, cement concrete sidewalks and cement concrete culverts, connections, fittings and appurtenances be

constructed therein.

All of the said work hereinbefore generally described shall be constructed in the manner, at the locations, within the limits, of the materials, and of the dimensions as shown upon and in accordance with the plans, profiles, drawings, typical cross-sections and specifications therefor contained in Document No. 215012, on file in the Office of the City Clerk of said City, and copies of which are on file in the Office of the City Engineer of said City, and by this reference thereto all said plans, profiles, drawings, typical cross-sections and specifications are made a part hereof.

The said Common Council hereby determines and declares that serial bonds shall be issued to represent each assessment of twenty-five dollars or more remaining unpaid after the full expiration of thirty days from the date of the warrant, to represent the expenses of said work and improvement. Said serial bonds shall extend over a period of nine years from the second day of January next succeeding the fifteenth day of the next November following their date, and an even annual proportion of the principal sum thereof shall be payable by coupon on the second day of January every year after the fifteenth day of the next November following their date untio the whole is paid. Said bonds shall bear interest at the rate of seven per cent. per annum, interest payable semi-annually by coupon, on all sums unpaid until the whole of said principal and interest are paid. Said bonds shall be issued and the principal and interest thereof shall be paid under and in pursuance of the Improvement Act of 1911, and amendments thereto.

That the contemplated work and improvement hereinbefore mentioned is in the opinion of said Common Council of more than local and ordinary public benefit, and the expenses of such work and improvement are made chargeable upon the district hereinafter described, and said Common Council does hereby declare said district to be the district benefited by said work and improvement, and to be assessed to pay the costs and expenses thereof. Said district is described as follows, to-wit: All that real property in the said City of San Diego included within the exterior boundary lines of said district, as shown upon that certain plat No. 1152, indicating the exterior boundary lines of such district, which plat, approved by the Common Council, is on file in the Office of the City Engineer of said City; excepting the refrom all public streets, roads, alleys, avenues and highways. Reference is hereby made to said plat for a particular description of such district.

NOTICE IS HEREBY GIVEN, that on Tuesday, the 27th day of December, 1927, at 10:00 o'clock A.M., in the Council Chamber of the City Hall of said the City of San Diego, any and all persons having any objections to the proposed work or improvement may appear before said Common Council and show cause why said proposed improvement should not be carried out in accordance with this Resolution.

That the Clerk of said City be, and he is hereby directed to cause this Resolution of Intention to be published twice in the Evening Tribune, a daily newspaper published and circulated in said City, and hereby designated for that purpose by the Common Council.

That the Street Superintendent of said City shall, after the adoption of this Resolution of Intention, cause to be conspicuously posted along the line of said contemplated work or improvement, at not more than three hundred feet in distance apart, but not less than three in all, notices of the passage of this Resolution of Intention, and when the work to be done is only upon an entire crossing or intersection, or any part thereof, he shall cause such notices to be conspicuously posted in front of each quarter block or irregular block liable to be assessed, and when the work is chargeable upon a district, he shall cause such notices to be conspicuously posted upon all open Streets within such district at not more then three hundred feet in distance apart on each Street so posted; all in the time, form and manner required by law; and thereupon said Superintendent of Streets shall cause to be filed in the Office of the City Clerk of said City, an affidavit showing the posting of said notices of improvement.

The common council does not deem it advisable that the Clerk mail copies of the Notice of Improvement to owners or reputed owners, and he is not required to mail the same.

All of the herein proposed work shall be done in pursuance of an Act of the Legislature of the State of California, designated as the "Improvement Act of 1911," approved April 7, 1911, and amendments thereto.

Passed and adopted by the said Common Council of the said City of San Diego, California, this 28th day of November, 1927, by the following vote, to-wit: AYES-Councilmen Bruschi, Dowell, Maire and McMullen NOES-None

ABSENT-Councilman Seifert

HARRY C. CLARK

President of the Common Council of the City of San Diego, California. I HEREBY CERTIFY that the above and foregoing Resolution of Intention was passed by the Common Council of the said City of San Diego, at the time and by the vote above stated. ALLEN H. WRIGHT

(SEAL)

-25

City Clerk of the City of San Diego, California, and Ex-Officio Clerk of the Common Council of the City of San Diego.

By CLARK M. FOOTE, JR.,

Deputy.

.

#### RESOLUTION OF INTENTION NO. 43718 ALABAMA STREET.

RESOLVED, that it is the intention of the Common Council of the City of San Diego, California, to order the following work to be done and improvement to be made in said City, to-wit:

That portions of ALABEMA STREET, in said City, between the south line of Polk Avenue and the south line of El Cajon Avenue, be paved with a two-inch asphalt concrete wearing surface laid upon a four-inch asphalt concrete base, and that cement concrete sewer lateral and appurtenances, cast iron water main, connections, fittings and appurtenances, cast iron gate valves, valve boxes and covers, and copper water service connections and appurtenances be constructed of therein.

All of the said work hereinbefore generally described shall be constructed in the manner, at the locations, within the limits, of the materials, and of the dimensions as shown upon and in accordance with the plans, profiles, drawings, typical cross-sections and specifications therefor contained in Document No. 215020, on file in the Office of the City Clerk of said City, and copies of which are on file in the Office of the City Engineer of said City, and by this reference thereto all said plans, profiles, drawings, typical cross-sections and specifications are made a part hereof.

The said Common Council hereby determines and declares that serial bonds shall be issued to represent each assessment of twenty-five dollars or more remaining unpaid after the full expiration of thirty days from the date of the warrant, to represent the expenses of said work and improvement. Said serial bonds shall extend over a period of nine years from the second day of January next succeeding the fifteenth day of the next November following their date, and an even annual proportion of the principal sum thereof shall be payable by coupon on the second day of January every year after the fifteenth day of the next November following their date until the whole is paid. Said bonds shall bear interest at the rate of seven per cent. per annum, interest payable semi-annually by coupon, on all sums unpaid until the whole of said principal and interest are paid. Said bonds shall be issued and the principal and interest thereof, shall be paid under and in pursuance of the Improvement Act of 1911, and amendments thereto. That the contemplated work and improvement hereinbefore mentioned is in the opinion of said Common Council of more than local and ordinary public benefit, and the expenses of such work and improvement are made chargeable upon the district hereinafter described, and said Common Council does hereby declare said district to be the district benefited by said work and improvement, and to be assessed to pay the costs and expenses thereof. Said district is described as follows, to-wit: All that real property in the said City of San Diego included within the exterior boundary lines of said district, as shown upon that certain plat No. 1162, indicating the exterior boundary lines of such district, which plat, approved by the Common Council, is on file in the Office of the City Engineer of said City; excepting therefrom all public streets, roads, alleys, avenues and highways. Reference is hereby made to said plat for a particular description of such district.

NOTICE IS HEREBY GIVEN, THAT on Tuesday, the 27th day of December, 1927, at 10:00 o'clock A.M., in the Council Chamber of the City Hall of said The City of San Diego, any and all persons having any objections to the proposed work or improvement may appear before said Common Council and show cause why said proposed improvement should not be carried out in accordance with this Resolution.

That the Clerk of said City be, and he is hereby directed to cause this Resolution of Intention to be published twice in the Evening Tribune, a daily newspaper published and circulated in said City, and hereby designated for that purpose by the Common Council. That the Stine

That the Street Superintendent of said City shall, after the adoption of this Resolution of Intention, cause to be conspicuously posted along the line of said contemplated work or improvement, at not more than three hundred feet in distance apart, but not less than three in all, notices of the passage of this Resolution of Intention, and when the work to be done is only upon an entire crossing or intersection, or any part thereof, he shall cause such notices to be conspicuously posted in front of each quarter block or irregular block liable to be assessed, and when the work is chargeable upon a district, he shall cause such notices to be conspicuously posted upon all open Streets within such district at not more than three hundred feet in distance apart on each Street so posted; all in the time, form and manner required by law; and thereupon said Superintendent of Streets shall cause to be filed in the Office of the City Clerk of said City, an affidavit showing the posting of said notices of improvement.

The Common Council does not deem it advisable that the Clerk mail copies of the Notice of Improvement to owners or reputed owners, and he is not required to mail the same.

All of the herein proposed work shall be done in pursuance of an Act of the Legislature of the State of California, designated as the "Improvement Act of 1911," approved April 7, 1911, and amendments thereto.

Passed and adopted by the said Common Council of the said City of San Diego, California, this 28th day of November, 1927, by the following vote, to-wit: AYES-Councilmen Bruschi, Dowell, Maire, McMullen NOES-None

ABSENT-Councilman Seifert

HARRY C. CLARK

President of the Common Council of the City of San Diego, California. I HEREBY CERTIFY that the above and foregoing Resolution of Intention was passed by the Common Council of the said City of San Diego, at the time and by the vote above stated. ALLEN H. WRIGHT

City Clerk of the City of San Diego, California, and Ex-Officio Clerk of the Common Council of the City of San Diego. By CLARK M. FOOTE, JR.

(SEAL)

Deputy.

RESOLUTION OF INTENTION NO. 43719

VOLTAIRE STREET LIGHTING DISTRICT NO. 1.

RESOLVED, that it is the intention of the Common Council of the City of San Diego, California, pursuant to Chapter 247 of the Statutes of the State of California, approved June 6, 1913, (Statutes of 1913, page 421), to order the following work to be done and improvement to be made in said City, to-wit: -

The furnishing of electric current for the lighting of VOLTAIRE STREET, between the northwesterly curb line of Froude Street and the southeasterly curb line of Abbott Street, in the City of San Diego, California; together with the maintenance of the posts, wires, conduits and lamps on said Voltaire Street, within said limits. Such furnishing of electric current and such maintenance of appliances shall be for the period of eight months and twenty-eight days from and after the 16th day of November, 1927, to-wit, to and including the 13th day of August, 1928.

Said work of improvement shall be done in all respects according to, at the places shown by, and of the materials provided for, in the plans and specifications therefor to be hereafter prepared by the City Engineer of said City, and furnished to this Common Council, as hereinafter set forth.

That the exterior boundaries of the district in said City of San Diego to be benefited by said improvement, and to be assessed to pay the costs and expenses thereof, and to

be known as the assessment district, are hereby specified as follows, to-wit: Beginning at the point of intersection of the southeasterly prolongation of the northeasterly line of the Alley in Block 14, Ocean Beach Park, with a line parallel to and distant 10 feet southeasterly from the northwesterly line of Froude Street; thence northwesterly along the southeasterly prolongation of the northeasterly line and the northeasterly line of the said Alley in Block 14 to the most westerly corner of Lot 30, Block 14, Ocean Beach Park; thence northwesterly on a line parallel to and distant 100 feet southwesterly from the southwesterly line of Voltaire Street to a point distant 10 feet northwesterly from the southeasterly line of Abbott Street; thence northeasterly on a line parallel to and distant 10 feet northwesterly from the southeasterly line of Abbott Street to a point distant 100 feet northeasterly from the northeasterly line of Voltaire Street; thence southeasterly on a line parallel to and distant 100 feet northeasterly from the northeasterly line of Voltaire Street to a point 10 feet southeasterly from the northwesterly line of Froude Street; thence southwesterly on a line parallel to and distant 10 feet southeasterly from the northwesterly line of Froude Street to the point or place of beginning; excepting therefrom all public Streets, roads, alleys, avenues and highways.

Said Common Council does hereby order that four-fifths of the costs and expenses of said improvement shall be assessed upon the district above described, and one-fifth of the costs and expenses of said improvement shall be paid out of the Treasury of said City. from the Street Light Fund of said City.

BE IT FURTHER RESOLVED, that this Common Council by virtue of authority vested in it by provisions of Chapter 620 of the Statutes of the State of California, approved June 4, 1915, (Statutes 1915, page 1171) and acts amendatory thereof and supplemental thereto, does hereby determine to exercise the right, to the exclusion of all other bidders, to acquire in the name of the City of San Diego, California, at the sale for any delinquency arising from the name of the City of San Diego, California, at the sale for any delinquency arising from the non-payment of any assessment which shall be made and levied in these proceedings, any lien which shall accrue, or any property which is required to be sold, under the said law appertaining to said proceedings, for the non-payment of any such assessment or any delinquency incurred by the non-payment thereof.

That the Superintendent of the Purchasing Department of the City of San Diego. California, be, and he is hereby designated for the purpose, and is hereby directed to attend at any sale of property to be made for any delinquency of any assessment to be made and levied in this proceeding and at such sale he is hereby empowered to bid in and acquire. in the name of the City of San Diego, California, to the exclusion of other bidders, all liens and delinquent property at such delinquent sales.

That the proposed improvement is hereby referred to the City Engineer of said City. and said City Engineer is hereby directed to make and file, with the Clerk of said Common, Council, a report, in writing, presenting the following:

1. Plans and specifications for the work required in order to make said improvements;

2. An estimate of the cost of said improvement and of the incidental expenses in connection therewith;

3. A diagram showing the district above referred to, and also the boundaries and dimensions of the respective subdivisions of the land within said district, each of which subdivisions shall be given a separate number in red ink upon said diagram.

4. A proposed assessment of the total amount of the costs and expenses of the proposed improvement upon the several subdivisions of land in said district in proportion to the estimated benefits to be received by such subdivisions, respectively, from said improvement; provided, that whenever any portion or percentage of the cost and expenses of such improvement is ordered to be paid out of the treasury of the municipality, as hereinabove provided, the amount of such portion or percentage shall first be deducted from the total estimated cost and expenses of such improvement, and the assessment upon property, proposed in said report, shall include only the remainder of said estimated costs and expenses. Said assessment shall refer to such subdivisions upon said diagram by the respective red ink numbers thereof, and shall show the names of the owners, if known, otherwise designating them as unknown. No mistake in the name of the owner of any parcel of land shall affect the validity of the assessment thereon.

This proceeding shall be designated as Voltaire St. Lighting District No. 1. Passed and adopted by the said Common Council of the said City of San Diego, California, this 28th day of November, 1927, by the following vote, to-wit: AYES-Councilmen Bruschi, Dowell, Maire, McMullen NOES-None

ABSENT-Councilman Seifert

HARRY C. CLARK

President of the Common Council of the City of San Diego, California I HEREBY CERTIFY that the above and foregoing Resolution was passed by the Common Council of the said City of San Diego, at the time and by the vote, above stated. ALLEN H. WRIGHT

City Clerk of the City of San Diego, California, and Ex-Officio Clerk of the Common Council of the City of San Diego. (SEAL) By CLARK M. FOOTE, JR., Deputy.

#### RESOLUTION NO. 43720

BE IT RESOLVED by the Common Council of the City of San Diego, as follows: That the Diagram of the property affected or benefited by the work of improvement to be done on Alleys in Blocks 97 and 114, E. W. Morse's Addition, sewers, in said City of San Diego, as described in Resolution of Intention No. 41595, and to be assessed to pay the expenses thereof, which said diagram has been made by the City Engineer of the City of San

Diego, California, pursuant to directions from this Common Council, and which said diagram is dated November 25th, 1927, be, and the same is hereby approved. And the Clerk of said City is directed at the same time of this approval, to certify the fact and date thereof, and to immediately deliver said diagram so certified to the Superintendent of Streets of said City.

> RESOLUTION NO. 43721 DIRECTING NOTICE OF FILING OF ASSESSMENT AND OF THE TIME AND PLACE OF HEARING THEREOF.

RESOLVED, by the Common Council of the City of San Diego, California: That the City Clerk of said City be, and he is hereby, authorized and directed to give notice of the filing by the Superintendent of Streets of said City of his assessment No. 1076, made to cover the costs and expenses of the work done upon Alley, Block 187, University Heights in said City, under Resolution of Intention No. 41748, adopted May 23,1927, by said Council and also of the time and the place, to be therein fixed by said Clerk, when all persons interested in said work or assessment will be heard by said Common Council, by posting, mailing and publishing such notice in manner and form required by law, requiring all person's interested therein and feeling aggrieved thereby, to file in writing their appeals therefrom, prior to the day fixed for said hearing. Such notice shall be published twice in the EVENING TRIBUNE, a newspaper published and circulated daily in said City (except Sunday) and hereby designated for that purpose. The first publication of such notice shall be not less than fifteen (15) days before the time fixed for such hearing.

#### RESOLUTION NO. 43722

BE IT RESOLVED by the Common Council of the City of San Diego, as follows: That the City Engineer is hereby directed to furnish this Common Council with plans. drawings, typical cross-sections and specifications for the paving of the ALLEY IN BLOCK 30 LA JOLLA PARK, in said City.

That said City Engineer is further directed to prepare a plat showing the exterior boundaries of the district of lands in said City to be affected and benefited by, and to be assessed to pay the costs and expenses of said improvement.

#### RESOLUTION NO. 43723

BE IT RESOLVED by the Common Council of the City of San Diego, as follows: That the City Engineer is hereby directed to furnish this Common Council with plans, drawings, typical cross-sections and specifications for the paving, sidewalking and curbing of McCLINTOCK STREET, between El Cajon Avenue and Monroe Avenue, in said City.

That said City Engineer is further directed to prepare a plat showing the exterior boundaries of the district of lands in said City to be affected and benefited by, and to be assessed to pay the costs and expenses of said improvement.

#### RESOLUTION NO. 43724

BE IT RESOLVED by the Common Council of the City of San Diego, as follows: That the City Engineer is hereby directed to furnish this Common Council with plans, drawings. typical cross-sections and specifications for the paving and otherwise improving of MISSISSIPPI STREET, between Adams Avenue and Polk Avenue, in said City.

11

That said City Engineer is further directed to prepare a plat showing the exterior boundaries of the district of lands in said City to be affected and benefited by, and to be assessed to pay the costs and expenses of said improvement.

#### RESOLUTION NO. 43725

BE IT RESOLVED by the Common Council of the City of San Diego, as follows: That the City Engineer is hereby directed to furnish the Common Council with a diagram of the property affected and benefited by the work and improvment on Alabama Street.

Mississippi Street, et al., paving, as particularly described in Resolution of Intention No. 42732 and to be assessed to pay the expenses thereof.

151

#### RESOLUTION NO. 43726

BE IT RESOLVED by the Common Council of the City of San Diego, as follows: That the City Engineer is hereby directed to furnish the Common Council with a diagram of the property affected and benefited by the work and improvement on Paving 47th Street. 46th Street, Menlo Avenue, et al., as particularly described in Resolution of Intention No. 42734 and to be assessed to pay the expenses thereof.

#### RESOLUTION NO. 43727

BE IT RESOLVED by the Common Council of the City of San Diego. as follows: That the Building Inspector be, and he is hereby authorized and directed to stop building operations under permit No. 40696, issued to Mr. Crook at 2329 C Street. until the City Attorney passes upon the legality of the structure now being erected at 24th and C Streets, in alleged violation of the set-back ordinance.

#### RESOLUTION NO. 43728

BE IT RESOLVED by the Common Council of the City of San Diego, as follows: That the City Auditor be, and he is hereby authorized and directed to issue to Isaac Barsimato, 4442 - 44th Street, a free license to sell pillow cases, scarfs, handkerchiefs, table cloths, and carpets.

#### RESOLUTION NO. 43729

BE IT RESOLVED by the Common Council of the City of San Diego, as follows: That the City Auditor be, and he is hereby authorized and directed to issue to John M. Donald, 743 E Street, a free license to sell pencils on the Street, subject to location instructions from the Police Department.

### RESOLUTION NO. 43730.

BE IT RESOLVED by the Common Council of the City of San Diego, as follows: That permission be, and it is hereby granted to the Salvation Army, 932 3rd Street, to place kettles on the sidewalks collecting money for Christman Dinners for the poor, as done in previous years, with the understanding that these kettles will be put inside the Property Line when possible.

#### RESOLUTION NO. 43731

BE IT RESOLVED by the Common Council of the City of San Diego, as follows: That the City Auditor be, and he is hereby authorized and directed to issue to H. Campbell, 812 Diamond Street, Pacific Beach, a regular paid licnese to operate a dance hall for the last quarter of 1927 at the location mentioned.

#### RESOLUTION NO. 43732

BE IT RESOLVED by the Common Council of the City of San Diego, as follows: That the City Auditor be, and he is hereby authorized and directed to issue to Chapter D.M.P.E.O. a free license to conduct a Rummage Sale at 2581 Imperial Avenue between the 3rd and 7th of December, 1927, inclusive. c/o Mrs. Maud E. Post, 1026 Douglas St. City.

#### RESOLUTION NO. 43733

BE IT RESOLVED by the Common Council of the City of San Diego, as follows:

That the following permits be, and they are hereby granted to DeWitt C. Mitchell Post No. 201, Americal Legion, effective December 1st, 2nd and 3rd, 1927, and subject to Police Regulation.

Permission to hold a Street Carnival on Fairmount Avenue, between University Avenue and Polk Avenue.

Permission to close Fairmount Avenue, between University Avenue and Polk Avenues from 6:00 P.M. to midnight.

Permission to operate wheels, etc., provided that all devices comply with City and State Regulations.

Permission to hold an open air dance on Fairmount Avenue.

Permission to erect booths and bandstand, with free inspection by the Departments interested.

Permission to use City-owned flags for decoration purposes on Fairmount Avenue and on University Avenue, between 42nd Street and Fairmount Avenue.

#### RESOLUTION NO. 43734

BE IT RESOLVED by the Common Council of the City of San Diego, as follows: That permission be, and it is hereby granted to Sam Shelley to build a temporary steel canopy and fence at 523 West Broadway.

#### RESOLUTION NO. 43735.

BE IT RESOLVED by the Common Council of the City of San Diego, as follows:

That the Provisions of Sections 22 and 23 of Ordinance No. 8924 of the Ordinances of the City of San Diego, California, approved January 23, 1923, as amended by Ordinance No. 9383, approved February 25, 1924, insofar as the terms and provisions of said Ordinance relate to Lot K, Block 241, Horton's Addition, owned by John E. McDonough, be and the same are hereby suspended.

#### RESOLUTION NO. 43736

BE IT RESOLVED by the Common Council of the City of San Diego, as follows: That Wm. Templeton Johnson, Park Commissioner, be, and he is hereby granted a leave of absence of thirty days from November 24th, 1927, with permission to leave the State.

#### RESOLUTION NO. 43737

BE IT RESOLVED by the Common Council of the City of San Diego, as follows: That an extension of sixty (60) days time from November 29th, 1927, be, and it is hereby granted to Jack Konrad, within which to complete the contract for sidewalking and otherwise improving 44th Street, as more particularly described in Resolution of Intention No. 41155. The Superintendent of Streets is hereby authorized and directed to endorse said extension of time upon the contract for the doing of said work.

#### R E S O L U T I O N ; NO. 43738

BE IT RESOLVED by the Common Council of the City of San Diego, as follows: That an extension of sixty (60) days time from December 1st, 1927, be, and it is hereby granted to Griffith Company, within which to complete the contract for paving and otherwise improving Olive Street, as more particularly described in Resolution of Intention No. 40762, adopted February 28, 1927. The Superintendent of Streets is hereby authorized and directed to endorse said extension of time upon the contract for the doing of said work.

RESOLVED by the Common Council of the City of San Diego, as follows: That an extension of sixty (60) days time from  $\tilde{D}_e$  cember 1st, 1927, be, and it is hereby granted to Griffith Company within which to complete the contract for paving and otherwise improving Elm Street, as more particularly described in Resolution of Intention No. 40763, dated February 28, 1927. The Superintendent of Streets is hereby authorized and directed to endorse said extension of time upon the contract for the doing of said work.

#### RESOLUTION NO. 43740

BE IT RESOLVED by the Common Council of the City of San Diego, as follows: That an extension of thirty (30) days time, from December 30th, 1927, be, and it is hereby granted to M. D. Goodbody, within which to complete the contract for paving and other wise improving San Elijo Street, Qualtrough Street, et al., as more particularly described in Resolution of Intention No. 40302, adopted January 17, 1927. The Superintendent of Streets is hereby authorized and directed to endorse said extension of time upon the contract for the doing of said work.

#### RESOLUTION NO. 43741

BE IT RESOLVED by the Common Council of the City of San Diego, as follows: That W. H. O'Connor be, and he is hereby appointed a Sergeant of Police, as recommended by the Chief of Police in Document No. 215232.

#### RESOLUTION NO. 43742

BE IT RESOLVED by the Common Council of the City of San Diego, as follows: That Harold W. B. Baker, be, and he is hereby appointed a special Police Officer, without compensation, as recommended by the Chief of Police in Document No. 215687.

#### RESOLUTION NO. 43743

BE IT RESOLVED by the Common Council of the City of San Diego, as follows: That Miss Sarah Crosby, be, and she is hereby appointed a special Police Officer, without compensation, as recommended by the Chief of Police in Document No. 215688.

#### RESOLUTION NO. 43744

ADOPTING MAP OF UNIT NO. 3 OF EL CERRITO HEIGHTS, AND ACCEPTING THE PUBLIC STREETS AND PATH THEREIN.

BE IT RESOLVED by the Common Council of the City of San Diego. as follows: Said Common Council hereby finds that that certain map entitled: "UNIT NO. 3 of EL CERRITO HEIGHTS, being a Subdivision of a portion of Lots 14, 15, 16, 18, 19, and 20 of Waterville Hts., according to Map No. 748, filed in the Office of the County Recorder, and of a Portion of Lots 42 and 43 of Seaman's Subdivision, according to Map No. 71, filed in the Office of said County Recorder, and of a Portion of 61st Street adjoining said Lot 20 on the East as vacated May 23, 1927, by Resolution No. 41747, of the Common Council of the City of San Diego, County of San Diego, State of California, and described as a whole as follows: Beginning at the point of intersection of the Westerly line of Lot 42, Seaman's Subdivision with the Southerly line of University Avenue as now located, said point being S. O° 41' W. 1156.49 feet from the Northwest corner of Lot 14. Waterville Heights; thence N. 0° 41' E. 207.83 ft. along the west line of said Lot 42 to its intersection with a line drawn parallel with and 150 ft. at right angles Northwesterly from the center line of University Avenue; thence Easterly along said parallel line by the following courses and distances: N. 60° 41' E., 219.89 feet; N. 47° 52' E. 708.84 feet; N. 58° 30' 30" E. 1145.23 feet; N. 55° 37' 30" E. 229.36 feet; and N. 69° 12' 30" E. 461.69 feet to the East line of said Waterville Heights; thence S. O° 39' W. along said East line, 322.32 feet to its intersection with a line drawn parallel with and 150 feet at right angles Southeasterly from the center line of University Avenue; thence Westerly along said parallel line by the following courses and distances: S. 69° 12' 30" W. 308.15 feet; S. 55° 37' 30" W. 201.17 feet; S. 58° 30' 30" W. 1124.85 feet; S. 47° 52' W. 714.61 feet; and S. 60° 41' W. 426.83 feet to a point on the West line of said Lot 42, Seaman's Subd.; thence N. 0° 41' E. along said West line, 138.55 feet to the point of beginning", as surveyed by D. A. Loebenstein, Civil Engineer, is made in the manner and form prescribed by law, and conforms to the surrounding surveys; and that said Map and the subdivision of land shown thereon is hereby allowed; and said Common Council hereby accepts on behalf of the public the following Streets shown on said Map, to-wit: Hacienda Street, Juanita Street, 60th Street, portion of University Avenue, Chollas Road, and unnamed path. And said Streets and path are hereby declared to be public Streets and path, and dedicated to the public use.

The Clerk of said City is hereby authorized and directed to endorse upon said Map. as and for the act of this Common Council, that said Streets and path are accepted on behalf of the public as hereinbefore stated.

Passed and adopted by the said Common Council of the said City of San Diego. California, this 28th day of November, 1927, by the following vote, to-wit: AYES-Councilmen Bruschi, Dowell, McMullen and Seifert NOES-None

ABSENT-Councilman Maire

HARRY C. CLARK

President of the Common Council of the City of San Diego, California.

I HEREBY CERTIFY that the above and foregoing Resolution was passed by the Common Council of the said City of San Diego, at the time and by the vote, above stated. ALLEN H. WRICHT

(SEAL)

City Clerk of the City of San Diego, California, and Ex-Officio Clerk of the Common Council of the City of San Diego. By CLARK M. FOOTE, JR.,

Deputy.

RESOLUTION NO. 43745 OVERRULING AND SUSTAINING APPEAL AND MODIFYING DIA-GRAM AND ASSESSMENT - CRYSTAL DRIVE, ET AL.

BE IT RESOLVED by the Common Council of the City of San Diego, as follows:

That the appeal of Elsie M. Babcock, E. S. Babcock and others, filed in the Office of the City Clerk of said City, November 25, 1927, under Document No. 215689, from the Super-intendent of Streets' Assessment No. 1068, made to cover the costs and expenses of the work done upon CRYSTAL DRIVE, DIXIE DRIVE, OCEAN BOULEVARD, LORING STREET, WILBUR AVENUE, BERYL STREET, LAW STREET AND PUBLIC RIGHTS OF WAY, in said City, as described in Resolution of In-tencion No. 40537, adopted by the Common Council, February 7, 1927, be, and the said appeal is hereby overruled;

BE IT FURTHER RESOLVED, that the appeal of the San Diego Electric Railway Company, filed in the Office of the said City Clerk, November 28, 1927, under Document No. 215991, from the Superintendent of Streets' said Assessment No. 1068, made to cover the costs and expenses of the above mentioned work, be, and the said appeal is hereby sustained. AND BE IT FURTHER RESOLVED, that the Superintendent of Streets be, and he is hereby ordered and directed to modify and correct the diagram of the property affected and benefited by the work and improvement, as described in Fesolution of Intention No. 40537, adopted by

by the work and improvement, as described in Resolution of Intention No. 40537, adopted by the Common Council, February 7, 1927, in the following particulars, to-wit: Change the lot and parcel of land represented on said diagram by Assessment No. 90

to conform to the following description, to-wit:

All that portion of Lot 36, Block 41, Subdivision of Acre Lots 12 to 15 inclusive, and 39 to 41 inclusive and portions of Acre Lots 16, 37, 45 and 46, and Blocks 150 and 151 of Pacific Beach, inclusive of a portion of the Alley in said block closed, adjoining said portion of said lot on the south, described and bounded as follows:

Beginning at the northwesterly corner of said lot; thence southerly along the westerly line of said lot to an intersection with the original center line of the alley in said block; thence easterly along the original center line of the alley in said block to an intersection with the easterly line of said lot; thence northerly along the easterly line of said lot a distance of 25.13 feet to a point; thence northwesterly in a direct line to a point on the northerly line of said lot, distant 12.12 feet easterly from the northwesterly corner of said lot; thence westerly along the northerly line of said lot to the point or place of beginning;

That Assessment No. 117 shall represent -

All that portion of Lot 36, Block 41, Subdivision of Acre Lots 12 to 15, inclusive, and 39 to 41, inclusive and portions of Acre Lots 16, 37, 45 & 46, and Blocks 150 & 151, of Pacific Beach, described and bounded as follows:

Beginning at the northeasterly corner of said lot; thence southerly along the easterly line of said lot a distance of 99.87 feet to a point; thence northwesterly in a direct line to a point on the northerly line of said lot distant 22.88 feet westerly from the northeasterly corner of said lot; thence easterly along the northerly line of said lot to the point or place of beginning.

AND BE IT FURTHER RESOLVED, that the Superintendent of Streets' said Assessment No. 1068 be, and the same is hereby modified in the following particulars, to-wit:

The amount represented by Assessment No. 90 is changed from \$246.54 to \$218.01;

The lands represented by Assessment No. 117 are assessed for the sum of 28.53. AND BE IT FURTHER RESOLVED that the said Superintendent of Streets of said City be,

and he is hereby authorized and directed to amend and modify the diagram and original Assessment No. 1068 to conform to the modifications the reof as hereinabove determined.

Passed and adopted by the said Common Council of the said City of San Diego, California, this 28th day of November, 1927, by the following vote, to-wit: AYES-Councilmen Bruschi, Dowell, Maire, and McMullen

NOES-None

ABSENT-Councilman Seifert

HARRY C. CLARK President of the Common Council of the City of San Diego, California. I HEREBY CERTIFY that the above and foregoing Resolution was passed by the Common Council of the said City of San Diego, at the time and by the vote, above stated.

ALLEN H. WRIGHT City Clerk of the City of San Diego. California. and Ex-Officio (SEAL) Clerk of the Common Council of the City of San Diego. By CLARK M. FOOTE, JR., Deputy. RESOLUTION NO. 43746 CONFIRMING AMENDED DIAGRAM AND ASSESSMENT - CRYSTAL DRIVE, ET AL. BE IT RESOLVED by the Common Council of the City of San Diego, as follows: That the Superintendent of Streets' diagram and Assessment No. 1068, made to cover the costs and expenses of the work done upon CRYSTAL DRIVE, DIXIE DRIVE, OCEAN BOULEVARD, LORING STREET, WILBUR AVENUE, BERYL STREET, LAW STREET AND PUBLIC RIGHTS OF WAY, in said City, under Resolution of Intention No. 40537, adopted by the Common Council February 7, 1927 as corrected and modified by Resolution No. 43745, be, and the said diagram and assessment is hereby confirmed and approved as so corrected and modified; And the Superintendent of Streets is hereby authorized and directed to attach his warrant to the said assessment and record and issue the same in the manner and form required by law. RESOLUUTION NO. 43747 DECLARING THE RESULT OF THE SPECIAL ELECTION HELD IN THE CITY OF SAN DIEGO, CALIFORNIA, ON TUESDAY, NOVEMBER 22ND, A.D. 1927. WHEREAS, a Special Election was held in The City of San Diego, California. on the 22nd day of November, A. D. 1927, in pursuance of the provisions of Ordinance No. 11322 of the ordinances of the said City, entitled, "An Ordinance calling a Special • • Election in The City of San Diego, California, and submitting to the voters thereof propositions for the incurring of a bonded indebtedness," adopted by the Common Council of said City on October 6th, 1927, and approved by the Mayor of said City on said October 6th, 1927; and

WHEREAS, at said special election the propositions mentioned in said Ordinance, and hereinafter particularly set forth, were actually submitted to the qualified voters of said City; and

WHEREAS, all the various election boards appointed pursuant to the terms and provisions of said Ordinance No. 11322 have made returns of the said election to the City Clerk and to the Common Council, all as required by law; and

WHEREAS, all of said returns have been at the meeting of the Common Council held at this time, which is the Monday following the day of said election, publicly opened and canvassed by the said Common Council, and the ballots cast at said election for and against the incurring of a bonded indebtedness have been duly estimated by the said Common Council, and the result thereof ascertained;

NOW, THEREFORE, the result of said election is, and is hereby declared to be, as follows:

The whole number of ballots cast in said City at said Special Election on the guestion of incurring a bonded indebtedness is Twenty three thousand, thirty two.

That on the proposition which reads as follows:

"Proposition I. Shall The City of San Diego incur a bonded indebtedness of \$650,000.00 for the acquisition, construction and completion of a Municipal Air Port on the tide lands of the Bay of San Diego, between Laurel Street and the U. S. Marine Baser"

The vote was, in each of the election precincts defined in said Ordinance No. 11322:

PRECINCT NO. L:

					•	
	For said proposition, Against said proposition, Void ballots,	12 2 0	votes votes			
	PRECINCT NO. 2:					
	For said proposition, Against said proposition, Void ballots,	116 14 0	votes votes			
	PRECINCT NO. 3:	•				
	For said proposition, Against said proposition, Void ballots,	61 7 0	votes votes		•	
	PRECINCT NO. 4:	ſ				х. ,
	For said proposition, Against said proposition, Void ballots,	71 7 0	votes votes	. '		
	PRECINCT NO. 5:			21	ı	
	For said proposition, Against said proposition, Void ballots,	117 17 0	votes votes			
	PRECINCT NO. 6:			· · · ·		
	For said proposition, Against said proposition, Void ballots,	156 27 1	votes votes			
· ,	PRECINCT NO. 7:	,		Ň		
· · ·	For said proposition, Against said proposition, Void ballots,	186 45 3	votes votes			
	PRECINCT NO. 8:		· · ·			
	For said proposition, Against said proposition, Void ballots,	122 39 0	votes votes		·	
	PRECINCT NO. 9:	at the state	١	``````````````````````````````````````		
	For said proposition, Against said proposition, Void ballots,	80 24 0	Votes votes		•	
	PRECINCT NO. 10:					. <i>.</i>
	For said proposition, Against said proposition, Void ballots,	121 33 0	votes votes			-
	PRECINCT NO. 11: For said proposition, Against said proposition, Void ballots,	m 72 25 1	votes votes		•	
						I.

: .

٠

·. .

.

•			
PRECINCT NO. 12: For said proposition, Against said proposition, Void ballots.	103 4 0	votes votes	
PRECINCT NO. 13: For said proposition, Against said proposition,	128 11	votes votes	
Void ballots, PRECINCT NO. 14: For said proposition, Against said proposition,	1 187 15	votes	
Void ballots, PRECINCT NO. 15: For said proposition, Against said proposition,	0 105 23	votes votes	
Void ballots, PRECINCT NO. 16: For said proposition, Against said proposition,	1 11 10	votes votes	
Void ballots, PRECINCT NO. 17: For said proposition, Against said proposition,	0 104 31	votes votes	
Void ballots, PRECINCT NO. 18: For said proposition,	0 6 <b>7</b>	votes	
Against said proposition, Void ballots, PRECINCT NO. 191 For said proposition,	31 0 78	votes votes	
Against said proposition, Void ballots, PRECINCT NO. 20: For said proposition,	28 0 66	votes	
Against said proposition, Void ballots, PRECINCT NO. 21:	25 0	votes	
For said proposition, Against said proposition, Void ballots, PRECINCT NO. 22:	107 32 1	votes votes	
For said proposition, Against said proposition, Void ballots, PRECINCT NO. 23:	101 34 0	votes votes	
For said proposition, Against said proposition, Void ballots, PRECINCT NO. 24:	117 24 1	votes votes	
For said proposition, Against said proposition, Void ballots,	114 53 0	votes votes	
PRECINCT NO. 25: For said proposition, Against said proposition, Void ballots,	108 26 0	votes	
PRECINCT NO. 26: For said proposition, Against said proposition, Void ballots,	114 28 0	votes votes	
PRECINCT NO. 27: For said proposition, Against said proposition, Void ballots,	104 32 0	votes Votes	
PRECINCT NO. 28: For said proposition, Against said proposition, Void ballots,	92 20 1	votes votes	
PRECINCT NO. 29: For said proposition, Against said proposition, Void ballots,	64 28 0	votes votes	
PRECINCT NO. 30: For said proposition, Against said proposition, Void ballots,	111 37 0	votes votes	
PRECINCT NO. 31: For said proposition, Against said proposition, Void ballots.	109 20 0	votes ' votes	
PRECINCT NO. 32: For said proposition, Against said proposition, Void ballots.	125 42 0	votes	
PRECINCT NO. 33: For said proposition, Against said proposition, Vond ballots.	87 38 1	votes votes	
PRECINCT NO. 34: For said proposition, Against said proposition, Void ballots,	116 28	votes votes	
PRECINCT NO. 35: For said proposition, Against said proposition,	0 129 40	votes votes	
Void ballots,	6		

•

•

.

,

1

,

.

and the second second

.

٠.

• . , ."

.

,

ž

PRECINCT NO. 36: For said proposition.	95	votes
Against said proposition, Void Ballots, PRECINCT NO. 37:	23 1	votes
For said proposition, Against said proposition, Void ballots,	119 58 1	votes votes
PRECINCT NO. 38: For said proposition, Against said proposition, Void ballots,	71 28 0	votes votes
PRECINCT NO. 39: For said proposition, Against said proposition, Void ballots,	62 38 1	votes votes
PRECINCT NO. 400 For said proposition, Against said proposition, Void ballots.	108 22 0	votes votes
PRECINCT NO. 41: For said proposition, Against said proposition, Void ballots.	132 36 0	votes votes
PRECINCT NO. 42: For said proposition, Against said proposition.	94 31	votes votes
Void ballots, PRECINCT NO. 43: For said proposition, Against said proposition,	2 137 22	votes votes
Void ballots, PRECINCT NO. 44: For said proposition, Against said proposition,	. 0 126 20	votes votes
Void ballots, PRECINCT NO. 45: For said proposition, Against said proposition,	1 119 14	votes votes
Void ballots, PRECINCT NO. 46: For said proposition, Against said proposition.	0 100 10	votes
Void ballots, PRECINCT NO. 47: For said proposition, Against said proposition,	0 100 29	votes
Void ballots, PRECINCT NO. 48: For said proposition,	0 73	votes
Against said proposition, Void ballots, PRECINCT NO. 49:	24 1	votes
For said proposition, Against said proposition, Void ballots, PRECINCT NO. 50:	96 31 1	votes vot3s
For said proposition, Against said proposition, Void ballots, PRECINCT NO. 51:	86 13 0	votes votes
For said proposition, Against said proposition, Void ballots, PRECINCT NO. 52:	70 20 0	votes votes
For said proposition, Against said proposition, Void ballots, PRECINCT NO. 53:	91 28 0	votes votes
For said proposition, Against said proposition, Void ballots.	74 22 0	votes votes
PRECINCT NO. 54: For said proposition, Against said proposition, Void ballots,	66 31 0	votes votes
PRECINCT NO. 55: For said proposition, Against said proposition, Void ballots,	62 38 0	votes votes
PRECINCT NO. 56: For said proposition, Against said proposition, Void ballots.	85 25 1	votes votes
PRECINCT NO. 57: For said proposition, Against said proposition, Void ballots,	86 21 0	votes votes
PRECINCT NO. 58: For said proposition, Against said proposition, Void ballots	41 15	votes votes
PRECINCT NO. 59: For said proposition, Against said proposition, Void ballots.	0 94 25 0	votes votes

PRECINCT NO. 60: For said proposition, Against said proposition,	134 24 0	votes votes	
Void ballots, PRECINCT NO. 61: For said proposition, Against said proposition, Void ballots.	104 26 0	votes votes	
PRECINCT NO. 62: For said proposition, Against said proposition, Void ballots.	84 24 0	votes votes	
PRECINCT NO. 63: For said proposition, Against said proposition, Void ballots,	91 32 1	votes votes	
PRECINCT NO. 64: For said proposition, Against said proposition, Void ballots, PRECINCT NO. 65:	110 11 0	votes votes	
FRECINCT NO. 65. For said proposition, Against said proposition, Void ballots, PRECINCT NO. 66:	<b>87</b> 22 0	votes votes	
For said proposition, Against said proposition, Void Ballots, PRECINCT NO. 67:	103 23 2	votes votes	
For said proposition, Against said proposition, Void ballots, PRECINCT NO. 68:	122 31 0	votes votes	
For said proposition, Against said proposition, Void ballots, PRECINCT NO. 69:	129 28 0	votes votes	
For said proposition, Against said proposition, Void ballots, PRECINCT NO. 70:	145 29 1	votes votes	•
For said proposition, Against said proposition, Void ballots, PRECINCT NO. 71:	79 8 0	votes votes	
For said proposition, Against said proposition, Void ballots, PRECINCT NO. 72:	90 17 2	votes votes	
For said proposition, Against said proposition, Void ballots, PRECINCT NO. 73:	158 29 2	votes votes	
For said proposition, Against said proposition, Void ballots, PRECINCT NO. 74:	114 27 0	votes votes	
For said proposition, Against said proposition, Void ballots, PRECINCT NO. 75:	90 15 0	votes votes	
For said proposition, Against said proposition, Void ballots, PRECINCT NO. 76:	90 21 0	votes votes	
For said proposition, Against said proposition, Void ballots, PRECINCT NO. 77:	133 15 0	votes votes	
For said proposition, Against said proposition, Void ballots, PRECINCT NO. 78:	80 16 0	votes	
For said proposition, Against said proposition, Void ballots, PRECINCT NO. 79: For said proposition,	88 22 0	votes votes	
Against said proposition, Void ballots, PRECINCT NO. 80: For said proposition.	76 16 2 73	votes votes	
Against said proposition, Void ballots, PRECINCT NO. 81: For said proposition.	8 0	votes votes	
Against said proposition, Against said proposition, Void ballots, PRECINCT NO. 82: For said proposition.	64 24 0 104	votes votes votes	
Against said proposition, Void ballots, PRECINCT NO. 83: For said proposition,	104 29 1 134	votes	
Against said proposition, Void ballots,	28 1	votes	

· · · · · ·

.

1

and the state of the second

PRECINCT NO. 84:		
For said proposition, Against said proposition, Void ballots.	95 15 0	votes votes
PRECINCT NO. 85: For said proposition, Against said proposition, Void ballots.	105 28 0	votes votes
PRECINCT NO. 86: For said proposition, Against said proposition,	127 6	votes votes
Void ballots, PRECINCT NO. 87: For said proposition, Against said proposition,	0 156 29	votes votes
Void ballots, PRECINCT NO. 88: For said proposition, Against said proposition.	1 158 30	v <b>ote</b> s votes
Void ballots, PRECINCT NO. 89: For said proposition,	1 92	votes
Against said proposition, Void ballots, PRECINCT NO. 90: For said proposition,	33 1 111	votes
Against said proposition, Void ballots, PRECINCT NO. 91:	<b>19</b> 0	votes
For said proposition, Against said proposition, Void ballots, PRECINCT NO. 92:	110 28 0	votes
For said proposition, Against said proposition, Void ballots, PRECINCT NO. 93:	148 22 0	votes votes
For said proposition, Against said proposition, Void ballots,	131 20 0	votes votes
PRECINCT NO. 94: For said proposition, Against said proposition, Void ballots,	137 30 0	votes
PRECINCT NO. 95: For said proposition, Against said proposition, Void ballots,	90 19 0	votes votes
PRECINCT NO. 96: For said proposition, Against said proposition, Void ballots,	92 36 1	votes
PRECINCT NO. 97: For said proposition, Against said proposition, Void ballots, PRECINCT NO. 98:	69 28 0	votes votes
For said proposition, Against said proposition, Void ballots, PRECINCT NO. 99:	97 11 0	votes votes
For said proposition, Against said proposition, Void ballots, PRECINCT NO. 100:	85 22 4	votes votes
For said proposition, Against said proposition, Void ballots, PRECINCT NO. 101:	74 15 1	votes votes
For said proposition, Against said proposition, Void ballots, PRECINCT NO. 102:	76 48 . 0	votes votes
For said proposition, Against said proposition, Void ballots, PFECINCT NO. 103:	92 34 1	votes votes
For said proposition, Against said proposition, Void ballots, PRECINCT NO. 104:	85 18 0	votes votes
For said proposition, Against said proposition, Void ballots, PRECINCT NO. 105:	107 27 1	votes votes
For said proposition, Against said proposition, Void ballots,	113 31 0	votes votes
PRECINCT NO. 106: For said proposition, Against said proposition, Void ballots,	168 28 0	votes votes
PRECINCT NO. 107: For said proposition, Against said proposition, Void ballots,	106 17 0	votes vot <b>e</b> s

,

PRECINCT NO. 108: For said proposition, 79 Against said proposition, 24 Void ballots, 0 votes votes -. ICT NO. 109: For said proposition, 124 Against said proposition, 29 PRECINCT NO. 109: votes votes - • NCT NO. 110:133For said proposition,133Against said proposition,33Void ballots,0NCT NO. 111:0For said proposition,149Against said proposition,34Void ballots,0NCT NO. 112:0 PRECINCT NO. 110: votes votes PRECINCT NO. 111: votes votes O For said proposition, 166 votes Against said proposition, 28 votes Void ballots, 1 ICT NO. 113: For said proposition PRECINCT NO. 112: Against said proposition,<br/>Against said proposition,<br/>For said proposition,<br/>Against said proposition,<br/>For said proposition,<br/>Against said proposition,<br PRECINCT NO. 113: PRECINCT NO. 114: PRECINCT NO. 115: PRECINCT NO. 116: PFECINCT NO. 117: PRECINCT NO. 118: PRECINCT NO. 119: PRECINCT NO. 120; PRECINCT NO. 121: PRECINCT NO. 122: PRECINCT NO. 123: PRECINCT NO. 124:

PRECINCT NO. 125:	. 0	
For said proposition, Against said proposition, Void ballots, PRECINCT NO. 126:	68 16 0	votes votes
For said proposition, Against said proposition, Void ballots, PRECINCT NO. 127:	46 5 0	votes votes
For said proposition, Against said proposition, Void ballots, PRECINCT NO. 128:	73 10 2	votes votes
For said proposition, Against said proposition, Void ballots, PRECINCT NO. 129:	75 13 0	₩otes votes
For said proposition, Against said proposition, Void ballots, PRECINCT NO. 130:	54 8 0	votes votes
For said proposition, Against said proposition, Void ballots, PRECINCT NO. 131:	51 5 0	votes votes
For said proposition, J Against said proposition, Void ballots,	68 12 0	votes votes

12. 1.

			_
 PRECINCT NO. 132: For said proposition.	32	votes	
Against said proposition, Void ballots, PRECINCT NO. 133:	8	votes	
For said proposition, Against said proposition, Void ballots,	43 5 0	votes votes	
PRECINCT NO. 134: For said proposition, Against said proposition, Void ballots.	56 2 0	votes votes	
PRECINCT NO. 135: For said proposition, Against said proposition, Void ballots.	82 22 1	votes votes	
PRECINCT NO. 136: For said proposition, Against said proposition, Void ballots.	71 13 1	votes votes	
PRECINCT NO. 137: For said proposition, Against said proposition, Void ballots.	65 12 0	votes votes	
PRECINCT NO. 138: For said proposition, Against said proposition, Void ballots.	70 9 2	votes votes	
PRECINCT NO. 139: For said proposition, Against said proposition, Void ballots,	50 12	votes votes	
PRECINCT NO. 140: For said proposition, Against said proposition, Void ballots,	69 4 0	votes votes	
PRECINCT NO. 141: For said proposition, Against said proposition, Void ballots,	66 20 1	votes votes	
PRECINCT NO. 142: For said proposition, Against said proposition, Void ballots,	77 8 0	votes votes	
PRECINCT NO. 143: For said proposition, Against said proposition, Void ballots,	101 17	votes votes	
PRECINCT NO. 144: For said proposition, Against said proposition.		votes votes	
Void ballots, PRECINCT NO. 145: For said proposition, Against said proposition, Void ballots,	1 142 29 0	votes votes	
PRECINCT NO. 146: For said proposition, Against said proposition, Void ballots,	120 14	votes votes	
PRECINCT NO. 147: For said proposition, Against said proposition, Void ballots,	27	votes votes	
PRECINCT NO. 148: For said proposition; Against said proposition, Void ballots,	1 146 14 1	votes votes	
PRECINCT NO. 149: For said proposition, Against said proposition, Void ballots.	88 3 1	votes votes	
PRECINCT NO. 150: For said proposition, Against said proposition, Void ballots,	66	votes votes	
PRECINCT NO. 151: For said proposition, Against said proposition, Void ballots,	78	votes votes	
PRECINCT NO. 152: For said proposition, Against said proposition, Void ballots,	28 9 0	votes votes	
PRECINCT NO. 153: For said proposition, Against said proposition, Void ballots.	57 3 0	votes	
PRECINCT NO. 154: For said proposition, Against said proposition, Void ballots.	41 4 0	votes votes	
PRECINCT NO. 155: For said proposition, Against said proposition, Void ballots,	50 9 0	votes votes	

.

.

**1**60

. .

·

,

i

PREC	INCT NO. 156: For said proposition, Against said proposition,	42 7 0	votes votes
PREC	Void ballots, CINCT NO. 157: For said proposition, Against said proposition,	58 23	votes
PREC	Void ballots, CINCT NO. 158: For said proposition, Against said proposition,	1 58 7	votes votes
PREC	Void ballots, INCT NO. 159: For said proposition, Against said proposition,	1 68 9	votes votes
PREC	Void ballots, CINCT NO. 160; For said proposition, Against said proposition,	. 1 55 14	votes votes
PREC	Void ballots, INCT NO. 161: For said proposition, Against said proposition,	. 0 45 10	votes votes
PREC	Void ballots, INCT NO. 162: For said proposition, Against said proposition,	. 0 43 18	votes
PREC	Void ballots, CINCT NO. 163: For said proposition, Against said proposition,	0 50 16	votes votes
PREC	Void ballots, INCT NO. 164: For said proposition, Against said proposition.	0 60 22	votes votes
PREC	Void ballots, INCT NO. 165: For said proposition,	. 0 91	votes
PREC	Against said proposition, Void ballots, XINCT NO. 166: For said proposition,	19 0 75	votes votes
PREC	Against said proposition, Void ballots, CINCT NO.167: For said proposition.	24 1 129	votes
PREO	Against said proposition, Void ballots, CINCT NO. 168: For said proposition,	22 0 86	votes votes
PREC	Against said proposition, Void ballots, CINCT NO. 169:	27 1	votes
PREC	For said proposition, Against said proposition, Void ballots, CINCT NO. 170:	74 18 0	votes votes
PREC	For said proposition, Against said proposition, Void ballots, CINCT NO. 171:	106 29 0	votes votes
PREC	For said proposition, Against said proposition, Void ballots, NNCT NO. 172:	60 13 1	votes votes
	For said proposition, Against said proposition, Void ballots, NNCT NO. 173:	102 23 0	votes votes
	For said proposition, Against said proposition, Void ballots, SINCT NO. 174:	56 33 . 0	votes votes
	For said proposition, Against said proposition, Void ballots, ZINCT NO. 175:	89 18 . 1	votes votes
	For said proposition, Against said proposition, Void ballots,	61 17 2	votes votes
	NCT NO. 176: For said proposition, Against said proposition, Void ballots,	60 14 0	votes votes
	INCT NO. 177: For said proposition, Against said proposition, Void ballots,	81 16 0	votes votes
	INCT NO. 178: For said proposition, Against said proposition, Void ballots,	96 33 0	votes votes
PREC	INCT NO. 179: For said proposition, Against said proposition, Void ballots,	75 27 . 1	votes votes
	• .		

÷.,

/

••

.

.

1

Ϋ́,

.

.

`

• .

.

5 m

.

PRECINCT NO. 180: For said proposition,	49	votes
Against said proposition, Void ballots, PRECINCT NO. 181:	14 1	votes
For said proposition, Against said proposition, Void ballots, PRECINCT NO. 182:	80 17 0	votes votes
For said proposition, Against said proposition, Void ballots,	66 19 0	votes votes
PRECINCT NO. 183: For said proposition, Against said proposition,	56 7	votes votes
Void ballots, PRECINCT NO. 184: For said proposition,	0 59	votes votes
Against said proposition; Void ballots, PRECINCT NO. 185: For said proposition;	17 0 30	votes
Against said proposition, Void ballots, PRECINCT NO. 186:		votes
For said proposition, Against said proposition, Void ballots,	41 12 2	votes
PRECINCT NO. 187: For said proposition, Against said proposition, Void ballots.	59 17 0	votes votes
PRECINCT NO. 188: For said proposition; Against said proposition;	68 20	votes votes
Void ballots, PRECINCT NO. 189: For said proposition,	0 51	votes
Against said proposition, Void ballots, PRECINCT NO. 190: For said proposition.	21 0 90	votes votes
Against said proposition, Void ballots, PRECINCT NO. 191:	21 0	votes
For said proposition, Against said proposition, Void ballots,	59 17 0	votes votes
PRECINCT NO. 192: For said proposition, Against said proposition, Void ballots,	42 17 0	votes votes
PRECINCT NO. 193: For said proposition, Against said proposition,	82 27	votes votes
Void ballots, PRECINCT NO. 194: For said proposition, Against said proposition,	0 62 12	votes votes
Void ballots, PRECINCT NO. 195: For said proposition,	0 88	votes
Against said proposition, Void ballots, PRECINCT NO. 196: For said proposition,	17 2 7 <b>7</b>	votes votes
Against said proposition, Void ballots, PHECINCT NO. 197:	10 1	votes
For said proposition, Against said proposition, Void ballots, PRECINCT NO. 198:	35 14 0	votes votes
For said proposition, Against said proposition, Void ballots,	5 <b>4</b> 18 1	votes votes
PRECINCT NO. 199: For said proposition, Against said proposition, Void ballots,	74 21 1	votes votes
PRECINCT NO. 200: For said proposition, Against said proposition.	106 22	votes votes
Void ballots, PRECINCT NO. 201: For said proposition, Against said proposition,	0 59 20	votes votes
Void ballots, PRECINCT NO. 202: For said proposition,	. 0 46	votes
Against said proposition, Void ballots, PRECINCT NO. 203: '	. 0	votés
For said proposition, Against said proposition, Void ballots,	77 28 0	votes votes

. . .

٢ ŀ

•

.

PRECINCT NO. 204: For said proposition, 74votes Against said proposition, 42 votes Void ballots, 0 PRECINCT NO. 205: For said proposition, 45votes Against said proposition. 10 votes Void ballots, 0

That the total number of votes given in said City in favor of said proposition is 18238 and the total number of votes given against said proposition is 4408 and the total number of void ballots is 90 , and said proposition has received the vote of two-thirds of all the voters voting on such proposition at said election.

That on the proposition which reads as follows: "Proposition II. Shall The City of San Diego incur a bonded indebtedness of \$200,000.00 for the acquisition, construc-tion and completion of an addition and extension of the Broadway Pier, to the Pier-head line, including a shed, elevated passenger walk, landing platforms, gang-planks and accessories thereon:"

the vote was, in each of the election precincts defined in said Ordinance No. 11322:

PRECINCT NO. I:			
For said proposition.	4	votes	
Against said proposition.	. 7	votes	
Void ballots,	0.		
PRECINCT NO. 2:			
For said proposition,	81	votes	
Against said proposition,	. 38	votes	
Void ballots,	. 0		
PRECINCT NO. 3:			
For said proposition,	49	votes	
Against said proposition,	. 20	votes	
Void ballots,	0	•	
PRECINCT NO. 4:		•	
For said proposition,	47	votes	
Against said proposition,	. 26	votes	
Void ballots,	0	• .	-
PRECINCT NO. 5:	0		
For said proposition,	76		
Against said proposition,	. 46	votes	
Void ballots,	0	•	
PRECINCT NO. 6:			
For said proposition,	107		
Against said proposition,		votes	
Void ballots,	1	•	•
PRECINCT NO. 7:			
For said proposition,	129	votes	
Against said proposition,	. 81	votes	
Void ballots,	3		
PRECINCT NO. 8:			
For said proposition,	89	votes	
Against said proposition, Void ballots.	. 60	votes	
PRECINCT NO. 9:	0		
	51		
For said proposition, Against said proposition,	54	votes	
Void ballots.	. <b>41</b> 0	votes	
PRECINCT NO. 10:	0	•	
For said proposition.	83	votés	
Against said proposition.	. 63	votes	
Void ballots,	0.	voles	
PRECINCT NO. 11:	U,	•	
For said proposition,	46	votes	1
Against said proposition.	. 43	votes	
Void ballots.	l.		
PRECINCT NO. 12:	-		
For said proposition,	102 v	votes	
Against said proposition,	4	votes	
Void ballots,	0.		
PRECINCT NO. 13:			
For said proposition,	105	votes	
Against said proposition,	. 26	votes	
Void ballots.	<b>1</b> .		
PRECINCT NO. 14:			
For said proposition,	135	votes	
Against said proposition,	51	votes	
Void ballots,	0.		
PRECINCT NO. 15:		•	
For said proposition,	78	votes	
Against said proposition,	. 39	votes	
Void ballots,	1		
PRECINCT NO. 16:	-		
For said proposition,	9	votes	
Against said proposition,	11	votes	
Void ballots,	0.		
PRECINCT NO. 17:	~ ~		
For said proposition,	71	votes	
Against said proposition,	. 54	votes	
Void ballots,	0		
نىنى			

163

,

,

۵.

'.....

1.33名 (1) (1)

PRECINCT NO. 18: For said proposition, Against said proposition,	49 44	votes votes
Void ballots, PRECINCT NO. 19: For said proposition,	0 47	votes
Against said proposition, Void ballots, PRECINCT NO. 20: For said proposition,	51 0 48	votes
Against said proposition, Void ballots, PRECINCT NO. 21:	41 0	votes
For said proposition, Against said proposition, Void ballots, PRECINCT NO. 22:	63 70 1	votes votes
For said proposition, Against said proposition, Void ballots,	75 55 0	votes votes
PRECINCT NO. 23: For said proposition, Against said proposition, Void ballots,	84 50 1	votes votes
PRECINCT NO. 24: For said proposition, Against said proposition,	77 83 .0	votes votes
Void ballots, PRECINCT NO. 25: For said proposition, Against said proposition,	78 51	votes votes
Void ballots, PRECINCT NO. 26: For said proposition, Against said proposition.	0 75 60	votes votes
Void ballots, PRECINCT NO. 27: For said proposition,	0 64	votes
Against said proposition, Void ballots, PRECINCT NO. 28:	58 0 64	votes
For said proposition, Against said proposition, Void ballots, PRECINCT NO. 29:	38 1	votes
For said proposition, Against said proposition, Void ballots, PHECINCT NO. 30:	35 47 0	votes
For said proposition, Against said proposition, Void ballots,	75 63 0	votes votes
PRECINCT NO. 31: For said proposition, Against said proposition, Void ballots.	75 44 0	votes votes
PRECINCT NO. 32: For said proposition, Against said proposition,	81 71	votes votes
Void ballots, PRECINCT NO. 33: For said proposition, Against said proposition,	D 53 59	votes votes
Void ballots, PRECINCT NO. 34: For said proposition, Against said proposition.	1 88 51	votes votes
Void ballots, PRECINCT NO. 35: For said proposition,	0 92	votes
Against said proposition, Void ballots, PRECINCT NO. 36: For said proposition,	72 6 40	votes votes
Against said proposition, Void ballots, PRECINCT NO. 37: For said proposition,	60 1 85	votes
Against said proposition, Void ballots, PRECINCT NO. 38:	82 1	votes
For said proposition, Against said proposition, Void ballots, PRECINCT NO. 39:	48 47 0	votes votes
For said proposition, Against said proposition, Void ballots,	31 56 1	votes votes
PRECINCT NO. 40: For said proposition, Against said proposition, Void ballots,	78 40 0	votes votes
PRECINCT NO. 41: For said proposition, Against said proposition,	87 69 0	votes votes
Void ballots,	Υ	

.

Ň

1) 15

PRECINCT NO. 42: For said proposition,	55	votes
Against said proposition.	61	votes
Void ballots,	2	
PRECINCT NO. 43:		
For said proposition,	98	votes
Against said proposition,	<sup>'</sup> 48	votes
Void ballots, PRECINCT NO. 44:	· 0 ·	
For said proposition,	94	votes
Against said proposition,	<b>4</b> 0	votes
Void ballots.	· 1	
PRECINCT NO. 45:		
For said proposition,	<b>78</b> 6	votes
Against said proposition,	- 38	votes
Void ballots,	÷ 0	
PRECINCT NO. 46:	68	
For said proposition, Against said proposition.	35	votes votes
Void ballots.	•0	VOLES
PRECINCT NO. 47:	• •	
For said proposition,	72	votes
Against said proposition,	48	votes
Void ballots,	· 0	
PRECINCT NO. 48:		
For said proposition,	46	votes
Against said proposition,	44 ·1	votes
Void ballots, PRECINCT NO. 49:	· T	
For said proposition,	81	votes
Against said proposition,	$45^{-1}$	votes
Void ballots,	·l	
PRECINCT NO. 50:		•
For said proposition,	56	votes
Against said proposition,	35	votes
Weid ballots, PRECINCT NO. 51:	۰O	
For said proposition,	47	votes
Against said proposition.	36	votes
Void ballots,	-0	
PRECINCT NO. 52:		
For said proposition,	64	votes
Against said proposition,	47	votes
Void ballots, PRECINCT NO. 53:	· 0	
For said proposition,	53	votes
Against said proposition,	41	votes
Void ballots.		10105
PRECINCT NO. 54:	۰.	
For said proposition,	55	votes
Against said proposition,	40	votes
Void ballots, PRECINCT NO. 55:	·0·	
For said proposition,	47	mot o o
Against said proposition,	51	votes votes
Void ballots.	Ő	10105
PRECINCT NO. 56:	•	
For said proposition,	55	votes
Against said proposition,	47	votes
Void ballots,	·l	
PRECINCT NO. 57:	<b>6</b> 7	• • •
For said proposition, Against said proposition,	51 48	votes votes
Void ballots.	40 <sup>,</sup> 0	VULUD
PRECINCT NO. 58:	Ŭ	
For said proposition,	32 -	votes
Against said proposition,	20	votes
Void ballots,	0	

25.5

165

£.,

(in ( n

:

Void ballots,	0	
PRECINCT NO. 59:	77	
For said proposition,	73	votes
Against said proposition,	37	votes
Void ballots,	0	
PRECINCT NO. 60:	0.5	
For said proposition,	95	votes
Against said proposition,	53	votes
Void ballots,	0	
PRECINCT NO. 61:		· ·,
For said proposition,	84	votes
Against said proposition,	44	votes
Void ballots,	0	
PRECINCT NO. 62:		• , •
For said proposition,	65	votes
Against said proposition,	35	votes
Void ballots,	0	
PRECINCT NO. 63:		
For said proposition,	72	votes
Against said proposition,	36	votes
Void ballots	ŀ	
PRECINCT NO. 64:		· •
For said proposition,	77	votes
Against said proposition.	36	votes
Void ballots	Ó	
PRECINCT NO. 65:		· •
For said proposition.	75	votes
Against said proposition.	27	votes
Void ballots,	Ō	
7	-	

Ĵ,

PRECINCT NO.66: For said proposition, Against said proposition,	64 52	votes votes	
Void ballots, PRECINCT NO. 67: For said proposition, Against said proposition,	2 105 41	votes votes	
Void ballots, PRECINCT NO. 68: For said proposition, Against said proposition,	. 0 79 67	votes	) )
Void ballots, PRECINCT NO. 69: For said proposition, Against said proposition	0 107 56	votes votes	
Void ballots, PRECINCT NO. 70: For said proposition,	, l 67	votes	
Against said proposition, Void ballots, PRECINCT NO. 71: For said proposition,	m15 0 74	votes votes	
Against said proposition, Void ballots, PRECINCT NO. 72: For said proposition,	33 2 125	votes	
Against said proposition, Void ballots, PRECINCT NO. 73:	54 2	votes	
For said proposition, Against said proposition, Void ballots, PRECINCT NO. 74:	73 53 . 0	votes votes	
For said proposition, Against said proposition, Void ballots, PRECINCT NO. 75:	66 27 0	votes votes	
For said proposition, Against said proposition, Void ballots, PRECINCT NO. 76:	78 30 0	votes votes	
For said proposition, Against said proposition, Void ballots,	95 40 0	votes votes	
PRECINCT NO. 77: For said proposition, Against said proposition Void ballots,	64 28 0	votes votes	
PRECINCT NO. 78: For said proposition, Against said proposition, Void ballots.	65 35 0	votes votes	
PRECINCT NO. 79: For said proposition, Against said proposition, Void ballots.	64 22 2	votes votes	
PRECINCT NO. 80: For said proposition, Against said proposition,	52 20 0	votes votes	
Void ballots, PRECINCT NO. 81: For said proposition, Against said proposition,	40 38	votes votes	
Void ballots, PEECINCT NO. 82: For said proposition, Against said proposition,	0 91 45	votes votes	
Void ballots, PRECINCT NO. 93: For said proposition, Against said proposition,	1 88 64	votes	
Void ballots, PRECINCT NO. 84: For said proposition,	1 67 32	votes votes	
Against said proposition, Void ballots, PRECINCT NO. 85: For said proposition,	0 75	votes	
Against said proposition, Void ballots, PRECINCT NO. 86: For said proposition,	51 _ 0 _ 85	votes	
Against said proposition, Void ballots, PRECINCT NO. 87: For said proposition,	38 0 1 <b>11</b>	votes	
Against said proposition, Void ballots, PRECINCT NO. 88: For said proposition.	57 1 120	votes	
Against said proposition, Void ballots, PRECINCT NO. 89:	57 _ 1	votes votes	
For said proposition, Against said proposition, Void ballots, PRECINCT NO. 90:	72 45 1	votes votes	
For said proposition, Against said proposition, Void ballots,	91 32 0	votes votes	

••••

.

## 166

·5

*.*..

· "

PRECINCT NO. 91: For said proposition, Against said proposition.	72 56	votes votes
Void ballots, PRECINCT NO. 92: For said proposition,	.0 96	votes
Against said proposition, Void ballots, PFECINCT NO. 93:	.0	votes
For said proposition, Against said proposition, Void ballots, PRECINCT NO. 94:	94 43 .0	votes votes
Against said proposition, Void ballots,	100 56 0	votes votes
PRECINCT NO. 95: For said proposition, Against said proposition, Void ballots.	51 47 0	votes votes
PRECINCT NO. 96: For said proposition, Against said proposition, Void ballots.	74 51	votes votes
PRECINCT NO. 97: For said proposition, Against said proposition,	42 46	votes votes
Void ballots, PRECINCT NO. 98: For said proposition, Against said proposition.	0 56 42	votes votes
Void ballots, PRECINCT NO. 99: For said proposition,	- <b>1</b> 2 0 48	votes
Against said proposition, Void ballots, PRECINCT NO. 100: For said proposition,	43 4 49	votes votes
Against said proposition, Void ballots, PRECINCT NO. 101:	37 1	votes
For said proposition, Against said proposition, Void ballots, PRECINCT NO. 102:	43 69 0	votes votes
For said proposition, Against said proposition, Void ballots,	58 59 1.	votes votes
PRECINCT NO. 103: For said proposition, Against said proposition, Void ballots,	52 42 0.	votes votes
PRECINCT NO. 104: For said proposition, Against said proposition, Void ballots.	69 57 1	votes votes
PRECINCT NO. 105: For said proposition, Against said proposition,	80 57	votes votes
Void ballots, PRECINCT NO. 106: For said proposition, Against said proposition.	0. 118 68	votes votes
Void ballots, PRECINCT NO. 107: For said proposition,	0 69	votes
Against said proposition, Void ballots, PRECINCT NO. 108: For said proposition,	46 0 45	votes votes
Against said proposition, Void ballots, PRECINCT NO. 109: For said proposition,	37 0 92	votes votes
Against said proposition, Void ballots, PRECINCT NO. 110:	<b>49</b> 0.	votes
For said proposition, Against said proposition, Void ballots, PRECINCT NO. 111:	90 59 0.	votes votes
For said proposition, Against said proposition, Void ballots, PRECINCT NO. 112:	109 63 0	votes votes
For said proposition, Against said proposition, Void ballots,	101 75 1	votes
PRECINCT NO. 113: For said proposition, Against said proposition, Void ballots,	50 65 1	votes votes
PRECINCT NO. 114: For said proposition, Against said proposition.	51 47	votes votes
Void ballots,	0.	

:

167

,

•

. -

•		and the second second second second	
PRECINCT NO. 115: For said proposition, Against said proposition,	71 53		
Void ballots, PRECINCT NO. 116: For said proposition.	0 66	votes	
Against said proposition, Void ballots, PRECINCT NO. 117: For said proposition.	54 2 93	votes	
Against said proposition, Void ballots, PPECINCT NO. 118:	64 0	votes votes	
For said proposition, Against said proposition, Void ballots, PRECINCT NO. 119:	73 56 2	votes votes	
For said proposition, Against said proposition, Void ballots, PRECINCT NO. 120:	48 71 0	votes votes	
For said proposition, Against said proposition, Void ballots	86 56 0	votes votes	
PRECINCT NO. 121: For said proposition, Against said proposition, Void ballots.	82 37 0	votes votes	
PRECINCT NO. 122: For said proposition, Against said proposition, Void ballots,	40 18 0	votes votes	
PRECINCT NO. 123: For said proposition, Against said proposition.	73 23	votes votes	
Void ballots, PRECINCT NO. 124: For said proposition, Against said proposition,	0 75 15	votes votes	
Void ballots, PRECINCT NO. 125: For said proposition, Against said proposition,	0 46 30	votes votes	
Void ballots, PRECINCT NO. 126: For said proposition, Against said proposition,	0 39 8	votes votes	
Void ballots, PRECINCT NO. 127: For said proposition, Against said proposition,	0 60 18	votes	
Void ballots, PRECINCT NO. 128: For said proposition.	2 56	votes	
Against said proposition, Void ballots, PRECINCT NO. 129: For said proposition,	24 0 42	votes votes	
Against said proposition, Void ballots, PRECINCT NO. 130: For said proposition,	16 0 39	votes	
Against said proposition, Void ballots, PFECINCT NO. 131:	11 0	votes	
For said proposition, Against said proposition, Void ballots, PRECINCT NO. 132:	58 17 0	votes votes	
For said proposition, Against said proposition, Void ballots, PRECINCT NO. 133:	22 14 1	votes votes	
For said proposition, Against said proposition, Void ballots, PRECINCT NO. 134:	33 14 0	votes votes	
For said proposition, Against said proposition, Void ballots, PRECINCT NO. 135:	44 7 0	votes votes	
For said proposition, Against said proposition, Void ballots, PRECINCT NO. 136:	68 28 1	votes votes	
For said proposition, Against said proposition, Void ballots	52 17 1	votes votes	
PRECINCT NO. 137: For said proposition, Against said proposition, Void ballots,	49 25 0	votes votes	
PRECINCT NO. 138: For said proposition, Against said proposition, Void ballots,	48 23 2	votes votes	
·			

: : :

.

.

INCT NO. 139: For said proposition, 43 votes Against said proposition, 18 votes Void ballots, 0 PRECINCT NO. 139: PRECINCT NO. 140: For said proposition, 54 votes Against said proposition, 10 Void ballots, 0 NCT NO. 141: NCT NO. 141: For said proposition, 50 votes Against said proposition, 37 votes I PRECINCT NO. 141: NCT NO. 142: For said proposition, 58 votes Against said proposition, 19 votes Used ballots 0 PRECINCT NO. 142: NCT NO. 143: For said proposition, 105 votes Against said proposition, 43 votes Void ballots. 5 PRECINCT NO. 143: Against said proposition,45votesVoid ballots,5NCT NO. 144:For said proposition,81votesAgainst said proposition,32votesVoid ballots,1NCT NO. 145L108votesFor said proposition,108votesAgainst said proposition,48votesVoid ballots,00NCT NO. 146:00 PRECINCT NO. 144: PRECINCT NO. 1451 PRECINCT NO. 146: NCT NO. 146:98votesFor said proposition,98votesAgainst said proposition,23votesVoid ballots,0NCT NO. 147:0For said proposition,94votesAgainst said proposition,51votesVoid ballots,1NCT NO. 148:1 PRECINCT NO. 147: Void Dallots, NCT NO. 148: For said proposition, 105 Against said proposition, 45 Word ballots. 1 PRECINCT NO. 148: votes votes Void ballots,1NCT NO. 149:67For said proposition,67Against said proposition,17Void ballots,1NCT NO. 150:1For said proposition,52Against said proposition,19Void ballots,0NCT NO. 151:60For said proposition,60Against said proposition,60Against said proposition,33Void ballots,0NCT NO. 151:60For said proposition,24Void ballots,0NCT NO. 152:7For said proposition,8Void ballots,0NCT NO. 153:60For said proposition,44Against said proposition,44Against said proposition,11:void ballots,0NCT NO. 153:0For said proposition,11:void ballots,0NCT NO. 154:0For said proposition,35votes0 PRECINCT NO. 149: PRECINCT NO. 150: PRECINCT NO. 151: PRECINCT NO. 152: PRECINCT NO. 153: PRECINCT NO. 154: NCT NO. 154: For said proposition, 35 votes Against said proposition, 9 votes Void ballots, 0 NCT NO. 155: PRECINCT NO. 155: For said proposition, 39 Against said proposition, 19 votes

169

Void ballots,	0	
PRECINCT NO. 156:	,	
For said proposition,	28	votes
Against said proposition,	17	votes
Void ballots,	0	•
PRECINCT NO. 157:	<u>.</u>	
For said proposition,	52	votes
Against said proposition,	29	votes
Void ballots,	·l	
PRECINCT NO. 158:		
For said proposition,	43	votes
Against said proposition,	14	votes
Void ballots, PRECINCT NO. 159:	I	
	ćo	
For said proposition, Against said proposition,	60	votes
Void ballots,	12 1	votes
PRECINCT NO. 160:	Ŧ	
For said proposition.	50	Tata č
Against said proposition.	14	voteš votes
Void ballots.	14 0	voles
PRECINCT NO. 161:	0	
For said proposition.	37	votes
Against said proposition.	· 17	votes
Void ballots,		
PRECINCT NO. 162:	Ũ	
For said proposition,	28	votes
Against said proposition	· 29	votes
Void ballots,		
· · · · · · · · · · · · · · · · · · ·	0	

votes

NCT NO. 163:For said proposition,44Against said proposition,18Void ballots.0 PRECINCT NO. 163: votes votes Void ballots, Volu Dallots, NCT NO. 164: For said proposition, 40 Against said proposition, 31 PRECINCT NO. 164: votes votes Void ballots, Void ballots, NCT NO. 165: For said proposition, 61 Against said proposition, 38 Used ballots 0 PRECINCT NO. 165: votes votes Void ballots, PRECINCT NO. 166: NCT NO. 166: For said proposition, 62 Against said proposition, 32 Void ballots, 1 votes votes Void ballots, Void ballots, NCT NO. 167: For said proposition, 90 votes Against said proposition, 58 votes Weid ballots 0 PRECINCT NO. 167: PRECINCT NO. 168: NCT NO. 168: For said proposition, 67 Against said proposition, 43 Void ballots, 1 votes votes Void ballots, Void ballots, NCT NO. 169: For said proposition, 54 votes Against said proposition, 31 votes 0 PRECINCT NO. 169: Void ballots, PRECINCT NO. 170: NCT NO. 170: For said proposition, 83 votes Against said proposition, 40 votes Void ballots, 0 NCT NO. 171: NCT NO. 171:0For said proposition,37 votesAgainst said proposition,27 votesVoid ballots,1NCT NO. 172:77 votesFor said proposition,77 votesAgainst said proposition,41 votesVoid ballots,0Void ballots,0Vor NO. 173:For said proposition PRECINCT NO. 171: PRECINCT NO. 172: PRECINCT NO. 173: NCT NO. 173: For said proposition, 49 votes Against said proposition, 30 votes Void ballots, 0 Void ballots, NCT NO. 174: For said proposition, 52 votes Against said proposition, 42 votes Void ballots. 1 PRECINCT NO. 174: NCT NO. 175:For said proposition,48Against said proposition,28Void ballots,2 PRECINCT NO. 175: votes votes Void ballots, NCT NO. 176: For said proposition, 43 Against said proposition, 23 Neid ballots 0 Void ballots, PRECINCT NO. 176: votes votes Void ballots, NCT NO. 177: For said proposition, 63 votes Against said proposition, 25 votes Woid ballots 0 Void ballots, PRECINCT NO. 177: Void ballous, NCT NO. 178: For said proposition, 63 Against said proposition, 54 PRECINCT NO. 178: votes votes Void ballots, PRECINCT NO. 179: NCT NO. 179: For said proposition, 56 votes Against said proposition, 41 votes Void ballots

# 1

PRECINCT NO. 180:			
For said proposition,	42	votes	
Against said proposition,	18	votes	
Void ballots,	l	votes	
PRECINCT NO. 181:			
For said proposition,	61	votes	
Against said proposition,	25	votes	
Void ballots,	0		
PRECINCT NO. 182:			
For said proposition,	48	votes	
Against said proposition,	35	votes	
Void ballots,	0		
PRECINCT NO. 183:			
For said proposition,	49	votes	
Against said proposition,	10	votes	
Void ballots,	0		•
PRECINCT NO. 184:			
For said proposition,	37	votes	
Against said proposition,	28	votes	
Void ballots,	0		
PRECINCT NO. 185:			
For said proposition,	25		
Against said/proposition,	15	votes	
Void ballots,	0		
PRECINCT NO. 186:	·		
For said proposition,	24	votes	
Against said proposition,	26	votes	
Void ballots,	2		
PRECINCT NO. 187:	50	Tataa	
For said proposition,	· 50	votes	
Against said proposition,	21	votes	
Void ballots,	0		

Void ballots,

1

· · ·

PPECINCT NO. 188:		,	
For said proposition.	36	votes	
Against said proposition.	··· 39	votes	
Void ballots,	Ö	10100	
PRECINCT NO. 189:			
For said proposition,	41	votes	
Against said proposition.	26	votes	
Void ballots,	Õ		
PRECINCT NO. 190:			
For said proposition,	64	votes	
Against said proposition.	39	votes	
Void ballots	0		
PRECINCT NO. 191:	• •		
For said proposition,	47	votes	
Against said proposition.	29	votes	
Void ballots,	0		
PRECINCT NO. 192:			
For said proposition,	30	votes	
Against said proposition.	30	votes	
Void ballots	0		
PFECINCT NO. 193:			
For said proposition,	6Ż	votes	
Against said proposition.	41	votes	
Void ballots,	0		
PRECINCT NO. 194:			
For said proposition,	55	votes	
Against said proposition,	18	votes	
Void ballots,	0	10100	
PRECINCT NO. 195:			
For said proposition,	60	votes	
Against said proposition,	35	votes	
Void ballots,	. 2	VOLEB	
PRECINCT NO. 196:	~ .		
For said proposition,	54	votes	
Against said proposition,	27	votes	
Void ballots,	~/ 1	10165	
PRECINCT NO. 197:			
For said proposition,	22	votes	
Against said proposition,	20	votes	
Void ballots,	õ	VOLUD	
PRECINCT NO. 198:			
For said proposition,	33	votes	
Against said proposition,	30	votes	
Void ballots,	ĩ	10105	
PRECINCT NO. 199:			
For said proposition,	57	votes	
Against said proposition,	34	votes	
Void ballots,	ĩ	10100	
PRECINCT NO. 200:			
For said proposition.	76	votes	
Against said proposition.	51	votes	
Void ballots.	ō		
PRECINCT NO. 201:	. ,	,	
For said proposition,	50	votes	
Against said proposition.	24	votes	
Void ballots.	0		
PRECINCT NO. 202:			
For said proposition.	35	votes	
Against said proposition,	14	votes	
Void ballots.	O <sup>.</sup>		
PRECINCT NO. 203:			
For said proposition,	. 50	votes	
Against said proposition.	<b>48</b>	votes	
Void ballots.	Ō		
PRECINCT NO. 204:			
For said proposition.	55	votes	
Against said proposition.	52	votes	
Void ballots,	0		
PRECINCT NO. 205:			
For said proposition,	39	votes	
Against said proposition.	14	votes	
Void ballots,	0		

That the total number of votes given in said City in favor of said proposition is <u>13.148</u> and the total number of votes given against said propesition is <u>7.957</u>, and the total number of void ballots is <u>90</u>, and said proposition has not received the vote of two-thirds of all the voters voting on such proposition at said election. That on the proposition which reads as follows: "Proposition III. Shall The City of San Diego incur a bonded indebtedness of \$100,000.00 for the acquisition, construction and completion of the first unit of a Municipal Recreational Area at La Playa, in The City of San Diego, Consisting of the dredging, bulkheading and filling in of a portion of Zone "G" of the tide lands at La Playa, in said City?"

PRECINCT NO. 1:

For said proposition,	4	votes
Against said proposition,	7	votes
Void ballots,	0;	

.

· · · ·

.

PRECINCT NO. 2: For said proposition, Against said proposition,	51 62	votes
Void ballots, PRECINCT NO. 3: For said proposition,	0 0 19	votes
Against said proposition, Void ballots, PRECINCT NO. 4:	39 0	votes
For said proposition, Against said proposition, Void ballots, PRECINCT NO. 5:	26 45 0	votes votes
For said proposition, Against said proposition, Void ballots.	36 82 0	votes votes
PRECINCT NO. 6: For said proposition, Against said proposition, Void ballots.	39 122 1	votes votes
PRECINCT NO. 7: For said proposition, Against said proposition,	46 152	votes votes
Void ballots, PRECINCT NO. 8: For said proposition, Against said proposition.	58 58 85	votes votes
Void ballots, PRECINCT NO. 9: For said proposition,	. 0 30	votes
Against said proposition, Void ballots, PRECINCT NO. 10: For said proposition,	62 . 0 43	votes
Against said proposition, Void ballots, PRECINCT NO. 11:	93 0	votes
For said proposition, Against said proposition, Void ballots,	20 67 . 1	votes votes
PRECINCT NO. 12: For said proposition, Against said proposition, Void ballots.	40 62 0	votes votes
PRECINCT NO. 13: For said proposition, Against said proposition, Void ballots,	96 40 1	votes votes
PRECINCT NO. 14: For said proposition, Against said proposition.	93 95	vot <b>ė</b> s votes
Void ballots, PRECINCT NO. 15: For said proposition, Against said proposition,	. 0 42 69	votes votes
Void ballots, PFECINCT NO. 16: For said proposition.	. 1 1	votes
Against said proposition, Void ballots, PRECINCT NO. 17: For said proposition,	15 0 40	votes votes
Against said proposition, Void ballots, PRECINCT NO. 18:	83 . 0	votes
For said proposition, Against said proposition, Void ballots, PRECINCT NO. 19:	25 64 . 0	votes votes
For said proposition, Against said proposition, Void ballots,	19 79 0	votes votes
PRECINCT NO. 20: For said proposition, Against said proposition, Void ballots,	30 60 0	votes votes
PRECINCT NO. 21: For said proposition, Against said proposition, Void ballots,	38 93 1	votes votes
PRECINCT NO. 22: For said proposition, Against said proposition,	42 82	votes
Void ballots, PRECINCT NO. 23: For said proposition, Against said proposition,	0 33 93	votes
Void ballots, PRECINCT NO. 24: For said proposition,	<b>L</b> 43	votes
Against said proposition, Void ballots, PRECINCT NO. 25: For said proposition.	.113 0 50	votes
Against said proposition, Void ballots,	74 . 0	votes votes

`

,

•

.

PRECINCT NO. 26: For said proposition, Against said proposition, Void ballots,	42 90 0	votes votes	
PRECINCT NO. 27: For said proposition, Against said proposition, Void ballots,	31 85 0	votes votes	
PRECINCT NO. 28: For said proposition, Against said proposition, Void ballots.	31 67 1	votes votes	
PRECINCT NO. 29: For said proposition, Against said proposition, Void ballots,	26 56 0	votes votes	
PRECINCT NO. 30: For said proposition, Against said proposition, Void ballots,	37 96 0	votes votes	
PRECINCT NO. 31: For said proposition, Against said proposition, Void ballots,	48 68 0	votes votes	
PRECINCT NO. 32: For said proposition, Against said proposition, Void ballots,	44 102 0	votes votes	
PRECINCT NO. 33: For said proposition, Against said proposition, Void ballots,	23 90 1	votes votes	
PRECINCT NO. 34: For said proposition, Against said proposition, Void ballots,	48 86 0	votes	
PRECINCT NO. 35: For said proposition, Against said proposition, Void ballots,	41 120 6	votes votes	
PRECINCT NO. 36: For said proposition, Against said proposition, Void ballots,	26 76 1	votes votes	
PRECINCT NO. 37: For said proposition, Against said proposition, Void ballots,	55 110 1	votes votes	
PRECINCT NO. 38: For said proposition, Against said proposition, Void ballots,	29 63 0	votes votes	•
PRECINCT NO. 39: For said proposition, Against said proposition, Void ballots,	21 69 1	votes votes	
PRECINCT NO. 40: For said proposition, Against said proposition, Void ballots,	43 70 0	votes votes	
PRECINCT NO. 41: For said proposition, Against said proposition, Void ballots,	50 96 0	votes votes	
PRECINCT NO. 42: For said proposition, Against said proposition, Void ballots, PRECINCT NO. 43:	37 78 2	votes votes	
For said proposition, Against said proposition, Void ballots, PRECINCT NO. 44:	55 88 0	votes votes	
For said proposition, Against said proposition, Void ballots, PRECINCT NO. 45:	49 83 1	votes votes	
For said proposition, Against said proposition, Void ballots, PRECINCT NO. 46:	47 72 0	votes votes	
For said proposition, Against said proposition, Void ballots, PRECINCT NO. 47:	39 61 0	votes votes	
For said proposition, Against said proposition, Void ballots, PRECINCT NO. 48:	45 75 0	votes votes	
For said proposition, Against said proposition, Void ballots, PRECINCT NO. 49:	22 64 1	votes votes votes	
For said proposition, Against said proposition, Void ballots,	44 77 1	votes votes	

. .

South States

•

.

.

PRECINCT NO. 50: For said proposition, Against said proposition, Void ballots,	32 54 0		
PFECINCT NO. 51: For said proposition, Against said proposition, Void ballots,	19 68 0	votes votes	
PRECINCT NO. 52: For said proposition, Against said proposition, Void ballots,	38 68 0	votes votes	
PRECINCT NO. 53: For said proposition, Against said proposition, Void ballots,	31 60 0	votes votes	
PRECINCT NO. 54: For said proposition, Against said proposition, Void ballots,	26 66 0	votes votes	
PRECINCT NO. 55: For said proposition, Against said proposition, Void ballots,	26 68 0	votes votes	
PRECINCT NO. 56: For said proposition, Against said proposition, Void ballots,	28 71 1	votes votes	
PRECINCT NO. 57: For said proposition, Against said proposition, Void ballots,	30 65 0	votes votes	
PRECINCT NO. 58; For said proposition, Against said proposition, Void ballots,	19 27 0	votes votes	
PRECINCT NO. 59: For said proposition, Against said proposition, Void ballots,	47 66 0	votes votes	
PRECINCT NO. 60: For said proposition, Against said proposition, Void ballots,	39 110 0	votes votes	
PRECINCT NO. 61: For said proposition, Against said proposition, Void ballots, PFECINCT NO. 62:	37 81 0	votes votes	
For said proposition, Against said proposition, Void ballots, PRECINCT NO. 63:	34 60 0	votes votes	
For said proposition, Against said proposition, Void ballots, PRECINCT NO. 64:	42 70 1	votes votes	
For said proposition, Against said proposition, Void ballots, PRECINCT NO. 65:	43 66 0	votes votes	
For Said proposition, Against said proposition, Void ballots, PRECINCT NO. 66:	44 58 0	votes votes	
For said proposition, Against said proposition, Void ballots, PRECINCT NO. 67:	43 81 2	votes votes	
For said proposition, Against said proposition, Void ballots, PRECINCT NO. 68:	55 84 0	votes votes	
For said proposition, Against said proposition, Void ballots, PRECINCT NO. 69:	72 84 0	votes votes	
For said proposition, Against said proposition, Void ballots, PRECINCT NO. 70:	48 109 1	votes votes	
For said proposition, Against said proposition, Void ballots, PRECINCT NO. 71:	31 47 0	votes votes	
For said proposition, Against said proposition, Void ballots, PRECINCT NO. 72:	43 55 2	votes votes	
For said proposition, Against said proposition, Void ballots, PRECINCT NO. 73:	60 117 2	votes votes	
For said proposition, Against said proposition, Void ballots,	41 89 0	votes votes	

.

,

n n

18

PRECINCT NO. 74: For said proposition, Against said proposition, Void ballots,	35 58 0	votes votes
PRECINCT NO. 75: For said proposition, Against said proposition, Void ballots,	44	votes votes
PRECINCT NO. 76: For saidpproposition, Against said proposition, Void ballots,	57 80 0	vo tes votes
PRECINCT NO. 77: For said proposition, Against said proposition, Void ballots,	32 60 - 0	votes votes
PRECINCT NO. 78: For said proposition, Against said proposition, Void ballots, PRECINCT NO. 79:	46 55 0	votes votes
For said proposition, Against said proposition, Void ballots, PRECINCT NO. 80:	33 55 2	votes votes
For said proposition, Against said proposition, Void ballots, PRECINCT NO. 81:	30 39 0	votes votes
For said proposition, Against said proposition, Void ballots, PRECINCT NO. 82:	20 50 0	votes votes
For said proposition, Against said proposition, Void ballots, PRECINCT NO. 83:	52 82 1	votes votes
For said proposition, Against said proposition, Void ballots, PRECINCT NO. 84:	48 99 1	votes votes
For said proposition, Against said proposition, Void ballots, PRECINCT NO. 85:	28 70 0	votes votes
For said proposition, Against said proposition, Void ballots, PRECINCT NO. 86:	34 85 0	votes votes
For said proposition, Against said proposition, Void ballots, PRECINCT NO. 87:	43 75 0	votes votes
For said proposition, Against said proposition, Void ballots, PRECINCT NO. 88:	60 105 1	votes votes
For said proposition, Against said proposition, Void ballots, PRECINCT NO. 89:	68 102 1	votes votes
For said proposition, Against said proposition, Void ballots, PRECINCT NO. 90:	34 76 1	votes votes
For said proposition, Against said proposition, Void ballots, PRECINCT NO. 91:	46 71 0	votes votes
For said proposition, Against said proposition, Void ballots, PRECINCT NO. 92:	47 76 0	votes votes
For said proposition, Against said proposition, Void ballots. PRECINCT NO. 93:	67 89 0	votes votes
For said proposition, Against said proposition, Void ballots, PRECINCT NO. 94:	47 89 · 0	votes
For said proposition, Against said proposition, Void ballots, PRECINCT NO. 95:	58 96 0	votes votes
For said proposition, Against said proposition, Void ballots, PRECINCT NO. 96:	30 68 0	votes votes
For said proposition, Against said proposition, Void ballots. PRECINCT NO. 97:	38 74 1	votes votes
For said proposition, Against said proposition, Void ballots,	20 61 0	votes votes

----

.

";·

v

:

۲.

· · · · · · · · · · · · · · · · · · ·			
PRECINCT NO. 98: For said proposition, Against said proposition,	30 65		
Void ballots, PRECINCT NO. 99: For said proposition, Against said proposition,	0 21 73	votes votes	
Void ballots, PRECINCT NO. 100: For said proposition.	4 29	votes	
Against said proposition, Void ballots, PRECINCT NO. 101: For said proposition,	54 1 23	votes votes	
Against said proposition, Void ballots, PRECINCT NO. 102: For said proposition,	87 0	votes	
Against said proposition, Void ballots, PRECINCT NO. 103:	85 1	votes	
For said proposition, Against said proposition, Void ballots, PRECINCT NO. 104:	29 64 0	votes votes	
For said proposition, Against said proposition, Void ballots, PRECINCT NO. 105:	40 85 1	votes votes	
For said proposition, Against said proposition, Void ballots,	32 103 0	votes vot <b>e</b> s	
PRECINCT NO. 106: For said proposition, Against said proposition, Void ballots,	75 106 0	votes votes	
PRECINCT NO. 107: For said proposition, Against said proposition, Void ballots,	36 77 0	votes votes	
PRECINCT NO. 108: For said proposition, Against said proposition, Void ballots,	26 58 0	votes votes	
PRECINCT NO. 109: For said proposition, Against said proposition, Void ballots,	41 89	votes votes	
PRECINCT NO. 110: For said proposition, Against said proposition.	0 50 91	votes votes	
Void ballots, PRECINCT NO. 111: For said proposition, Against said proposition,	0 61 107	votes votes	
Void ballots, PRECINCT NO. 112; For said proposition, Against said proposition,	0 57 116	votes votes	
Void ballots, PRECINCT NO. 113: For said proposition, Against said proposition,	i 22 89	votes	
Void ballots, PRECINCT NO. 114: For said proposition.	1 18	votes votes	
Against said proposition, Void ballots, PRECINCT NO. 115: For said proposition,	75 0 29	votes	
Against said proposition, Void ballots, PRECINCT NO. 116: For said proposition,	91 0 44	votes votes	
Against said proposition, Void ballots, PRECINCT NO. 117: For said proposition.	76 2	votes	
Against said proposition, Void ballots, PRECINCT NO. 118:	53 98 0	votes votes	
For said proposition, Against said proposition, Void ballots, PRECINCT NO. 119:	44 85 <b>2</b>	votes votes	
For said <b>p</b> roposition, Against said proposition, Void ballots, PRECINCT NO. <b>12</b> 0:	16: 100 0	votes votes	
For said proposition, Against said proposition, Void ballots, PRECINCT NO. 121:	51 91 0	votes votes	-
For said proposition, Against said proposition, Void ballots,	41 77 0	votes votes	

3 ٠٢١

\*

.

PRECINCT NO. 122:		
For said proposition,	23	votes
Against said proposition,	35	votes
Void ballots,	•	voles
PRECINCT NO. 123:	0	
TRECINCT NU. 120:		
For said proposition,	35	votes
Against said proposition,	58	votes
Void ballots	0	,
PRECINCT NO. 124:		
For said proposition,	38	votes
Against opid managition		
Against said proposition,	46	votes
Void ballots,	0	
PFECINCT NO. 125:	• - •	
For said proposition,	26	votes
Against said proposition,	49	votes
Void ballots,	-0	
PRECINCT NO. 126:		
For said proposition.	96	mataa
	26	votes
Against said proposition,	21	votes
Void ballots,	. 0	
PRECINCT NO. 127:		
For said proposition.	31	votes
Against said proposition.	35	votes
Void ballots,	2	VOLOD
PFECINCT NO. 128:	. <b>L</b>	
For said proposition,	37	votes
Against said proposition,	44	votes
Void ballots.	0	
PRECINCT NO. 129:		
For said proposition.	25	votes
Against said proposition.	30	
		votes
Void ballots,	0	
PRECINCT NO. 130:	•	·.
For said proposition,	22	votes
Against said proposition,	26	votes
Void ballots	0	
PRECINCT NO. 131		
For said proposition,	34	Tataa
Accinct coid managition		votes
Against said proposition,	33	votes
Void ballots,	0	
PRECINCT NO. 132:	· .	
For said proposition,	19	votes
Against said proposition.	17	votes
Void ballots	1	VOUCE
PRECINCT NO. 133:		
	67	
For said proposition,	21	votes
Against said proposition,	24	votes
Void ballots,	0	
PRECINCT NO. 134:	. ,	
For said proposition,	33	votes
Against said proposition.	16	votes
Void ballots	10	VULES
PRECINCT NO. 135:	0	
For said proposition,	48	votes
Against said proposition,	41	votes
Void ballots,	l	
PRECINCT NO. 136:	•	•
For said proposition,	37	votes
Against said proposition,	30	
		'votes
Void ballots,	1	
PRECINCT NO. 137:	•	• •
For said proposition,	32	votes
Against said proposition,	39	votes
Void ballots	Ó	
PRECINCT NO. 138:		
For said proposition,	27	woto c
Against said proposition,		votes
Void bullete	38	votes

V

1

ŗ,

PRECINCT NO. 139:	· 2				
For said proposition,	19	votes			
Against said proposition,	37	votes			
Void ballots,	. 0	10105			
PRECINCT NO. 140:	. 0				
For said proposition.	31	votes			
Against said proposition,					
Void ballots.	' 31 0	votes			
	· 0				
PRECINCT NO. 141:		•			
For said proposition,	25	votes			
Against said proposition,	52	votes		•	
Void ballots,	· l				
PRECINCT NO. 142:		- · .	-		••
For said proposition,	36	votes			
Against said proposition,	36	votes			
Void ballots,	. 0	10 000			
PRECINCT NO. 143:	Ŭ				
For said proposition,	<b>59</b> <sup>,</sup>	***			
Against said proposition.		.votes			
Void ballete	79	votes			
Void ballots,	• 5				
PFECINCT NO. 144:		•		1	
For said proposition,	42	votes			
Against said proposition,	- 63	votes			
Void ballots,	· 1				
PRECINCT NO. 145:					
For said proposition,	62	votes			
Against said proposition,	93	votes			
Void, ballot,s.	; 0		×		
	· · ·			* • • * •	•

······		
PRECINCT NO. 146: For said proposition, Against said proposition, Void ballots,	46 76 0	votes votes
PRECINCT NO. 147: For said proposition, Against said proposition, Void ballots,	50 79 1	votes votes
PRECINCT NO. 148: For said proposition, Against said proposition, Void ballots.	75 77 1	vo te s vo te s
PRECINCT NO. 149: For said proposition, Against said proposition, Void ballots.	41 33 1	votes votes
PRECINCT NO. 150: For said proposition, Against said proposition, Void ballots.	27 36 0	votes votes
PRECINCT NO. 151: For said proposition, Against said proposition, Void ballots.	41 52 0	votes votes
PRECINCT NO. 152: For said proposition, Against said proposition, Void ballots.	20 15 0	votes votes
PRECINCT NO. 153: For said proposition, Against said proposition, Void ballots.	32 22 0	votes votes
PRECINCT NO. 154: For said proposition, Against said proposition, Void ballots,	28 11 0	votes votes
PRECINCT NO. 155: For said proposition, Against said proposition, Void ballots,	25 27 0	votes votes
PRECINCT NO. 156: For said proposition, Against said proposition, Void ballots,	22 23 0	votes votes
PRECINCT NO. 157: For said proposition, Against said proposition, Void ballots,	46 23 1	votes votes
PRECINCT NO. 158: For said proposition, Against said proposition, Void ballots,	30 27 1	votes votes
PRECINCT NO. 159: For said proposition, Against said proposition, Void ballots,	33 36 1	votes votes
PRECINCT NO. 160: For said proposition, Against said proposition, Void ballots, PRECINCT NO. 161:	36 30 0	vo tes vo tes
FRECINCT NO. 161: For said proposition, Against said proposition, Void ballots, PRECINCT NO. 162:	23 26 0	votes votes
FRECINCI NO. 162: For said proposition, Against said proposition, Void ballots, PRECINCT NO. 163:	21 35 0	votes votes
For said proposition, Against said proposition, Void ballots, PRECINCT NO. 164:	20 42 0	votes votes
For said proposition, Against said proposition, Void ballots, PRECINCT NO. 165:	23 47 0	votes votes
For said proposition, Against said proposition, Void ballots, PRECINCT NO. 166:	31 65 0	votes votes
For said proposition, Against said proposition, Void ballots, PRECINCT NO. 167:	35 60 1	votes votes
For said proposition, Against said proposition, Void ballots, PRECINCT NO. 168:	46 93 0	votes votes
For said proposition, Against said proposition, Void ballots, PRECINCT NO. 169:	37 73 1	votes votes
For said proposition, Against said proposition, Void ballots,	34 55 0	votes votes
		4

	PRECINCT NO. 170: For said proposition, Against said proposition, Void ballots	51 75	votes votes	
	Void ballots, PRECINCT NO. 171: For said proposition, Against said proposition, Void ballots,	0 19 45 1	votes votes	·
÷.	PRECINCT NO. 172: For said proposition, Against said proposition, Void ballots,	41 79 0	votes votes	
	PRECINCT NO. 173: For said proposition, Against said proposition, Void ballots, PRECINCT NO. 174:	28 49 0	votes votes	
	FRECINCI NO. 174. For said proposition, Against said proposition, Void ballots, PRECINCT NO. 175:	27 63 1	votes votes	
	For said proposition, Against said proposition, Void ballots, PRECINCT NO. 176:	23 50 2	votes votes	
	For said proposition, Against said proposition, Void ballots, PRECINCT NO. 177:	30 38 0	votes votes	
	For said proposition, Against said proposition, Void ballots, PRECINCT NO. 178:	, <b>29</b> 60 . 0	votes votes	
	For said proposition, Against said proposition, Void ballots, PRECINCT NO. 179:	28 82 0	votes votes	
	For said proposition, Against said proposition, Void ballots, PRECINCT NO. 180:	43 54 1	votes	
	For said proposition, Against said proposition, Void ballots, PRECINCT NO. 181: For said proposition	27 31 1	votes	
	For said proposition, Against said proposition, Void ballots, PRECINCT NO. 182: For said proposition,	36 44 0 28	votës votes votes	
	Against said proposition, Void ballots, PRECINCT NO. 183: For said proposition,	28 55 0 33	votes	•
	Against said proposition, Void ballots, PRECINCT NO. 184: For said proposition,	25 0 26	votes	
	Against said proposition, Void ballots, PRECINCT NO. 185: For said proposition.	37 0 19	votes	
	Against said proposition, Void ballots, PHECINCT NO. 186: For said proposition,	· 0 · 15	votes	
	Against said proposition, Void ballots, PRECINCT NO. 187: For said proposition, Against said proposition,	33 2 26 43	votes	
	Against said proposition, Void ballots, PRECINCT NO. 188: For said proposition, Against said proposition.	43 0 26 47	votes votes votes	
	Void ballots, PRECINCT NO. 189: For said proposition, Against said proposition.	47 0 27 41		
	Void ballots, PRECINCT NO. 190: For said proposition, Against said proposition,	0 31 68		
	Void ballots, PRECINCT NO. 191: For said proposition, Against said proposition,	0	votes votes	
	Void ballots, PRECINCT NO. 192: For said proposition, Against said proposition, Void ballots	30	votes votes	·
	Void ballots, PRECINCT NO. 193: For said proposition, Against said proposition, Void ballots,	0 38 57 0	votes votes	

179

			·
PRECINCT NO. 194:			
For said proposition,	33	votes	
Against said proposition,	37	votes	
Void ballots,	0		
PRECINCT NO. 195:			
For said proposition,	29	votes	
Against said proposition,	63	votes	
Void ballots,	2		
PRECINCT NO. 196:			
For said proposition,	् 32	votes	
Against said proposition,	45	votes	
Void ballots, PRECINCT NO. 197:	1		
	14	Tataa	
For said proposition, Against said proposition.	<b>3</b> 0	votes votes	
Void ballots,	0	VULES	
PRECINCT NO. 198:			
For said proposition,	24	votes	
Against said proposition,	37	votes	
Void ballots.	1		
PRECINCT NO. 199:			
For said proposition,	29	votes	
Against said proposition,	57	votes	
Void ballots,	1	e .	
PRECINCT NO. 200:	,		
For said proposition,	47	votes	
Against said proposition,	73	votes	
Void ballots, PRECINCT NO. 201:	0		
For said proposition.	25	votes	
Against said proposition.	$\frac{25}{45}$	votes	
Void ballots.	±0 0	10165	
PRECINCT NO. 202:			
For said proposition,	23	votes	
Against said proposition.	25	votes	
Void ballots,	0		
PRECINCT NO. 203:			
For said proposition,	34	votes	
Against said proposition,	60	votes	
Void ballots,	0	·	
PRECINCT NO. 204:	<b>0</b> 0		
For said proposition,	28	votes	
Against said proposition, Void hallots	77	votes	
Void ballots, PRECINCT NO. 205:	0		
For said proposition,	22	votes	
Against said proposition.	31	votes	,
Void hellota	51	10100	

80

That the total number of votes given in said City in favor of said proposition is 7.387 , and the total number of votes given against said proposition is 13.083 , and the total number of void ballots is 90 and said proposition has not received the vote of two-thirds of all the voters voting on such proposition at said election.

0

Void ballots.

That on the proposition which reads as follows:

"Proposition IV. Shall The City of San Diego incur a bonded indebtedness of \$65,000.00 for the acquisition, construction and completion of a municipal improvement on the tide lands of the Bay of San Diego, consisting of the paving of a portion of Belt Street, extending from approximately the foot of Columbia Street to approximately the foot of Eighth Street, and the paving of portions of Columbia Street, First Street, Third Street, Fifth Street and Eighth Street, from the southerly line of the Fight-of-Way of the Archison, Topeka & Santa Fe Railway Company

to the southerly line of Harbor Street, together with the installation thereon and therein of storm drains?"

the vote was, in each of the election precincts defined in said Ordinance No. 11322:

PRECINCT NO. 1: For said proposition, 4 votes Against said proposition, 7 votes Void ballots, 0. PRECINCT NO. 2: For said proposition, 64 votes and proposition, 47 votes Void ballots, Ο. PRECINCT NO. 3: For said proposition. 25 votes Against said proposition, 23 votes Void ballots, . **O** . PRECINCT NO. 4: For said proposition. 29 votes Against said proposition, 43 votes Void ballots, . 0. PRECINCT NO. 5: For said proposition, 57 votes Against said proposition, 57 votes Void ballots, .0. PRECINCT NO. 6: For said proposition, 58 votes Against said proposition, 58 votes 98 votes Void ballots. 1

PRECINCT NO. 7: For said proposition, Against said proposition, Void ballots.	74 95 3	votes votes
PRECINCT NO. 8: For said proposition, Against said proposition, Void ballots.	62 79 0	votes votes
PRECINCT NO. 9: For said proposition, Against said proposition, Void ballots,	34 55 0	votes votes
PFECINCT NO. 10: For said proposition, Against said proposition, Void ballots,	59 79 0	votes votes
PRECINCT NO. 11: For said proposition, Against said proposition, Void ballots,	29 59 1	votes votes
PRECINCT NO. 12: For said proposition, Against said proposition, Void ballots,	93 10 0	votes votes
PRECINCT NO. 13: For said proposition, Against said proposition, Void ballots,	93 41 1	votes votes
PRECINCT NO. 14: For said proposition, Against said proposition, Void ballots,	105 73 0	votes votes
PRECINCT NO. 15: For said proposition, Against said proposition, Void ballots,	52 60 1	votes votes
PRECINCT NO. 16: For said proposition, Against said proposition, Void ballots,	13 0	votes votes
PRECINCT NO. 17: For said proposition, Against said proposition, Void ballots,	47 73 0	votes votes
PRECINCT NO. 18: For said proposition, Against said proposition, Void ballots,	30 59 0	votes votes
PRECINCT NO. 19: For said proposition, Against said proposition, Void ballots,	34 64 0	votes votes
PRECINCT NO. 20: For said proposition, Against said proposition, Void ballots,	36 53 0	votes votes
PRECINCT NO. 21: For said proposition, Against said proposition, Void ballots,	4 <b>4</b> 86 1	votes votes
PRECINCT NO. 22: For said proposition, Against said proposition, Void ballots,	51 75 0	votes votes
PRECINCT NO. 23: For said proposition, Against said proposition, Void ballots, PRECINCT NO. 24:	54 72 1	votes votes
FRECINCY NO. 24: For said proposition, Against said proposition, Void ballots, PRECINCT NO. 25:	45 103 0	votes votes
FRECINCI NO. 25. For said proposition, Against said proposition, Void ballots, PRECINCT NO. 26:	60 71 0	votes votes
FARCIACT NO. 20. For said proposition, Against said proposition, Void ballots, PRECINCT NO. 27:	52 79 0	votes votes
For said proposition, Against said proposition, Void ballots, PRECINCT NO. 28:	43 76 0	votes votes
For said proposition, Against said proposition, Void ballots, PRECINCT NO. 29:	41 56 1	votes votes
For said proposition, Against said proposition, Void ballots, PRECINCT NO. 30:	32 56 0	votes votes
For said proposition, Against said proposition, Void ballots,	47 82 0	votes votes

*F*l

PRECINCT NO. 31: For said proposition,		votes		
Against said proposition, Void ballots, PRECINCT NO. 32:	54 0	votes	·	-
For said proposition, Against said proposition, Void ballots,	54 98 D	votes votes		
PRECINCT NO. 33: For said proposition, Against said proposition,	34 72	votes votes		· ·
Void ballots, PRECINCT NO. 34: For said proposition,	· 1 63	votes		· ·
Against said proposition, Void ballots, PRECINCT NO. 35:	68 0	votes	· · ·	:
For said proposition, Against said proposition, Void ballots,	59 98 . 6	votes votes		
PRECINCT NO. <b>%6:</b> For said proposition, Against said proposition, Void ballots, PRECINCT NO. <b>37:</b>	35 64 1	votes votes		
For said proposition, Against said proposition, Void ballots,	57 106 1	votes votes		
PRECINCT NO. 38: For said proposition, Against said proposition,	35 57 0	votes votes	* :	
Void ballots, PRECINCT NO. 39: For said proposition, Against said proposition,	19 70	votes		
Void ballots, PRECINCT NO. 40: For said proposition, Against said proposition,		votes votes		
Void ballots, PRECINCT NO. 41: For said proposition,	. 0 52	votes		
Against said proposition, Void ballots, PRECINCT NO. 42: For said proposition,	88 0 44	votes		
Against said proposition, Foid ballots, PRECINCT NO. 43:		votes		
For said proposition, Against said proposition, Void ballots,		votes votes		
PRECINCT NO. 44: For said proposition, Against said proposition, Void ballots,		votes votes	· · · · · ·	
PRECINCT NO. 45: For said proposition, Against said proposition,	56 56	votes		
Void ballots, PRECINCT NO. 46: For said proposition, Against said proposition,		votes		
Void ballots, PRECINCT NO. 47: For said proposition,	· 0 53	votes		
Against said proposition, Void ballots, PRECINCT NO. 48:	. 0			
For said proposition, Against said proposition, Void ballots, PRECINCT NO. 49:	57 55 1	votes votes		
For said proposition, Against said proposition, Void ballots, PFECINCT NO. 50:	65 56 . 1	vo tes votes		
For said proposition, Against said proposition, Void ballots,	48 41 . 0	votes votes		
PRECINCT NO. 51: For said proposition, Against said proposition, Void ballots.	35 48 0	votes votes		
PRECINCT NO. 52: For said proposition, Against said proposition,	49 56	votes votes		
Void ballots, PRECINCT NO. 53: For said proposition, Against said proposition,	、 <sup>0</sup> 34 51	votes votes		
Void ballots, PRECINCT NO. 54: For said proposition,	0 . 27	votes		
Against said proposition, Void ballots,	64 . O	votes		

NCT NO. 55: For said proposition, 38 votes Against said proposition, 59 votes Void ballots, 0 NCT NO. 56: For said proposition, 35 votes Against said proposition, 44 votes Against said proposition, 44 votes Against said proposition, 44 votes Against said proposition, 26 votes Void ballots, 0 NCT NO. 58: For said proposition, 21 votes Void ballots, 0 NCT NO. 59: For said proposition, 55 votes Against said proposition, 55 votes Against said proposition, 56 votes Void ballots, 0 NCT NO. 60: For said proposition, 70 votes Against said proposition, 60 votes Void ballots, 0 NCT NO. 61: For said proposition, 60 votes Void ballots, 0 NCT NO. 62: For said proposition, 60 votes Void ballots, 0 NCT NO. 62: For said proposition, 48 votes Void ballots, 0 NCT NO. 63: For said proposition, 56 votes Void ballots, 0 NCT NO. 63: For said proposition, 56 votes Void ballots, 0 NCT NO. 64: For said proposition, 56 votes Void ballots, 0 NCT NO. 65: For said proposition, 56 votes Against said proposition, 56 votes Void ballots, 0 NCT NO. 66: For said proposition, 54 votes Void ballots, 0 NCT NO. 66: For said proposition, 54 votes Void ballots, 0 NCT NO. 66: For said proposition, 54 votes Void ballots, 0 NCT NO. 66: For said proposition, 61 votes Against said proposition, 54 votes Void ballots, 0 NCT NO. 66: For said proposition, 62 votes Void ballots, 0 NCT NO. 66: For said proposition, 62 votes Void ballots, 0 NCT NO. 66: For said proposition, 62 votes Void ballots, 0 NCT NO. 66: For said proposition, 62 votes Void ballots, 0 NCT NO. 63: For said proposition, 64 votes Void ballots, 0 NCT NO. 71: For said proposition, 43 votes Void ballots, 0 NCT NO. 71: For said proposition, 45 votes Void ballots, 0 NCT NO. 71: For said proposition, 45 votes PRECINCT NO. 55: PRECINCT NO. 56: PRECINCT NO. 57: PRECINCT NO. 58: PRECINCT NO. 59: PRECINCT NO. 60: PRECINCT NO. 61: PRECINCT NO. 62: PRECINCT NO. 63: PRECINCT NO. 64: PRECINCT NO. 65: PRECINCT NO. 66: PRECINCT NO. 67: PRECINCT NO. 68: PRECINCT NO. 69: PRECINCT NO. 70: Void Dallots, NCT NO. 71: For said proposition, 48 Against said proposition, 49 PRECINCT NO. 71: votes votes

PRECINCT NO. 72:		<b>د</b> .		
For said proposition, Against said proposition.			votes votes	
Void ballots, PRECINCT NO. 73:		2		
For said proposition, Against said proposition, Void ballots,			votes votes	
PRECINCT NO. 74: For said proposition,			votes	
Against said proposition, Void ballots, PRECINCT NO. 75:	2	38 0	votes	
For said proposition, Against said proposition, Void ballots,			votes votes	
PRECINCT NO. 76: For said proposition,	8	3 <b>4</b>	votes	
Against said proposition, Void ballots, PRECINCT NO. 77:	. 4	9 0	votes	
For said proposition, Against said proposition, Void ballots,		-	votes votes	
PRECINCT NO. 78: For said proposition, Against said proposition, Void ballots,		-	vo te s vo te s	·

•			
 PRECINCT NO. 79: For said proposition, Against said proposition, Void ballots,	51 35 2	votes votes	
PRECINCT NO. 80: For said proposition, Against said proposition, Void ballots.	41 28 0	votes votes	
PRECINCT NO. 81: For said proposition, Against said proposition, Void ballots.	26 49 0	votes votes	
PRECINCT NO. 82: For said proposition, Against said proposition, Void ballots.	82 60 1	votes	
PRECINCT NO. 83: For said proposition, Against said proposition, Void ballots,	68 80 1	votes votes	
PRECINCT NO. 84: For said proposition, Against said proposition, Void ballots,	51 48 0	votes votes	
PRECINCT NO. 85: For said proposition, Against said proposition, Void ballots,	40 78 0	votes votes	
PRECINCT NO. 86: For said proposition, Against said proposition, Void ballots,	62 54 0	votes votes	
PRECINCT NO. 87: For said proposition, Against said proposition, Void ballots,	77 90 1	votes votes	
PRECINCT NO. 88: For said proposition, Against said proposition, Void ballots,	8 <sup>5</sup> 77 1	votes votes	, .
PRECINCT NO. 89: For said proposition, Against said proposition, Void ballots,	47 65 1	votes votes	
PRECINCT NO. 90: For said proposition, Against said proposition, Void ballots,	51 68 0	votes votes	
PRECINCT NO. 91: For said proposition, Against said proposition, Void ballots,	56 67 0	votes votes	
PRECINCT NO. 92: For said proposition, Against said proposition, Void ballots,	78 78 0	votes votes	
PRECINCT NO. 93: For said proposition, Against said proposition, Void ballots,	64 69 0	votes votes	
PRECINCT NO. 94: For said proposition, Against said proposition, Void ballots,	78 75 0	votes votes	
PRECINCT NO. 95: For said proposition, Against said proposition, Void ballots,	40 59 0	votes votes	
PRECINCT NO. 96: For said proposition, Against said proposition, Void ballots,	42 78 1	votes votes	
PRECINCT NO. 97: For said proposition, Against said proposition, Void ballots,	26 52 0	votes votes	
PRECINCT NO. 98: For said proposition, Against said proposition, Void ballots,	32 56 0	votes. votes	
PRECINCT NO. 99: For said proposition, Against said proposition, Void ballots,	35 55 4	votes votes	
PRECINCT NO. 100: For said proposition, Against said proposition, Void ballots,	31 52 1	votes votes	
PRECINCT NO. 101: For said proposition, Against said proposition, Void ballots, PRECINCT NO. 102:	32 84 0	votes votes	
For said proposition, Against said proposition, Void ballots,	34 77 1	votes votes	

.

1

184

·		
PRECINCT NO. 103: For said proposition, Against said proposition, Void ballots,	30 59 0	votes votes
PRECINCT NO. 104: For said proposition, Against said proposition, Void ballots,	49 76 1	votes votes
PRECINCT NO. 105: For said proposition, Against said proposition, Void ballots,	47 85 0	votes votes
PRECINCT NO. 106: For said proposition, Against said proposition, Void ballots,	89 95 0	votes votes
PRECINCT NO. 107: For said proposition, Against said proposition, Void ballots, PRECINCT NO. 108:	58 53 0	votes votes
For said proposition, Against said proposition, Void ballots, PRECINCT NO. 109:	35 48 0	votes votes ,
For said proposition, Against said proposition, Void ballots, PRECINCT NO. 110:	55 75 . 0	votes votes
For said proposition, Against said proposition, Void ballots, PRECINCT NO. 111:	72 77 0	votes votes
For said proposition, Against said proposition, Void ballots, PRECINCT NO. 112:	8 <del>4</del> 86 0	votes votes
For said proposition, Against said proposition, Void ballots, PRECINCT NO. 113:	74 98 1	votes votes
For said proposition, Against said proposition, Void ballots, PRECINCT NO. 114:	25 85 1	votes votes
For said proposition, Against said proposition, Void ballots, PRECINCT NO. 115:	33 61 0	votes votes
For said proposition, Against said proposition, Void ballots, PRECINCT NO. 116:	49 74 0	votes votes
For said proposition, Against said proposition, Void ballots, PRECINCT NO. 117:	54 63 2	votes votes
For said proposition, Against said proposition, Void ballots, PRECINCT NO. 118:	64 85 0	votes votes
For said proposition, Against said proposition, Void ballots, PRECINCT NO. 119:	51 79 2	votes votes
For said proposition, Against said proposition, Void ballots, PRECINCT NO. 120:	27 89 0	votes votes
For said proposition, Against said proposition, Void ballots, PRECINCT NO. 121:	68 72 0	botes votes
For said proposition, Against said proposition, Void ballots, PRECINCT NO. 122:	58 51 0	votes votes
For said proposition, Against said proposition, Void ballots, PRECINCT NO. 123:	33 24 0	votes votes
For said proposition, Against said proposition, Void ballots, PRECINCT NO. 124:	53 40) 0	votes votes
For said proposition, Against said proposition, Void ballots, PRECINCT NO. 125:	55 30 0	votes votes
For said proposition, Against said proposition, Void ballots, PRECINCT NO. 126:	39 34 0	votes votes
For said proposition, Against said proposition, Void ballots,	34 14 0	votes votes

۰.

1. 1.

. . .

185

Ť.

4,

. . .

·

.

۰.

.

PRECINCT NO. 127: For said proposition, Against said proposition,	42 26	votes votes
Void ballots, PRECINCT NO. 128: For said proposition,	2 46	votes
Against said proposition, Void ballots, PRECINCT NO. 129:	34 0 32	votes
For said <b>pr</b> oposition, Against said proposition, Void ballots, PRECINCT NO. <b>13</b> 0:	20 0	votes
For said proposition, Against said proposition, Void ballots,	30 18 0	votes votes
PRECINCT NO. 131: For said proposition, Against said proposition, Void ballots,	43 25 0	votes votes
PRECINCT NO. 132: For said proposition, Against said proposition,	24 14	
Void ballots, PRECINCT NO. 133: For said proposition, Against said proposition,	1 20 21	votes votes
Void ballots, PRECINCT NO. 134: For said proposition,	0 38	votes
Against said proposition, Void ballots, PRECINCT NO. 135: For said proposition,	12 0 61	votes
Against said proposition, Void ballots, PRECINCT NO. 136:	33 1	votes
For said proposition, Against said proposition, Void ballots, PRECINCT NO. 137:	39 24 1	votes votes
For said proposition, Against said proposition, Void ballots,	38 31 0	votes votes
PRECINCT NO. 138: For said proposition, Against said proposition; Void ballots.	37 27 2	votes votes
PRECINCT NO. 139: For said proposition, Against said proposition, Void ballots.	28 29 0	votes votes
PRECINCT NO. 140: For said proposition, Against said proposition,	44 23	votes votes
Void ballots, PRECINCT NO. 141: For said proposition, Against said proposition.	0 38 40	votes votes
Void ballots, PRECINCT NO. 142: For said proposition,	. l 56	votes
Against said proposition, Void ballots, PRECINCT NO. 143: For said proposition,	22 0 83	votes
Against said proposition, Void ballots, PRECINCT NO. 144:	54 54	votes
For said proposition, Against said proposition, Void ballots, PRECINCT NO. 145:	60 44 1	votes votes
For said proposition, Against said proposition, Void ballots,	93 35 0	votes votes
PRECINCT NO. 146: For said proposition, Against said proposition, Void ballots,	74 43 0	votes votes
PRECINCT NO. 147: For said proposition, Against said proposition.	77 64	votes votes
Void ballots, PRECINCT NO. 148: For said proposition, Against <b>s</b> aid proposition,	1 75 77	votes votes
Void ballots, PRECINCT NO. 149: For said proposition;	1 52	votes
Against said proposition, Void ballots, PRECINCT NO. 150: For said proposition;	26 1 39	votes
Against said proposition, Void ballots,	25 0	votes
:		,

. . .

PRECINCT NO. 151: For said proposition, Against said proposition, Void ballots.	56 36 0	votes votes	
PRECINCT NO. 152: For said proposition, Against said proposition, Void ballots,	23 9 0	votes votes	
PRECINCT NO. 153: For said proposition, Against said proposition, Void ballots,	40 16 0	votes votes	
PRECINCT NO. 154: For said proposition, Against said proposition, Void ballots,	32 10 0	votes votes	
PRECINCT NO. 155: For said proposition, Against said proposition, Void ballots.	31 22 0	votes votes	
PRECINCT NO. 156: For said proposition, Against said proposition, Void ballots,	25 20 0	votes votes	
PRECINCT NO. 157: For said proposition, Against said proposition,	51 18	votes votes	
Void ballots, PRECINCT NO. 158: For said proposition, Against said proposition,	1 41 17	votes votes	
Void ballots, PRECINCT NO. 159: For said proposition, Against said proposition,	1 46 25	votes votes	
Void ballots, PRECINCT NO. 160: For said proposition, Against said proposition,	1 44 18	votes votes	
Void ballots, PFECINCT NO. 161: For said proposition, Against said proposition,	0 24 26	votes votes	
Void ballots, PRECINCT NO. 162: For said proposition, Against said proposition,	0 21 35	vo te s vo te s	
Void ballots, PRECINCT NO. 163: For said proposition, Against said proposition.	0 30 30	votes votes	
Void ballots, PRECINCT NO. 164: For said proposition, Against said proposition.	0 36 37	votes	
Void ballots, PRECINCT NO. 165: For said proposition, Against said proposition.	0 50 43	votes votes	
Void ballots, PRECINCT NO. 166: For said proposition; Against said proposition.	0 55 39	votes	
Void ballots, PRECINCT NO. 167: For said proposition, Against said proposition.	74 63	votes votes	
Void ballots, PRECINCT NO. 168: For said proposition, Against said proposition.	0 55 52	votes votes	
Void ballots, PRECINCT NO. 169: For said proposition; Against said proposition.	1 34 51	votes	
Void ballots, PRECINCT NO. 170: For said proposition, Against said proposition,	62 5 <b>5</b>	vo tes vo tes	
Void ballots, PRECINCT NO. 171: For said proposition, Against said proposition,	0 24 41	votes votes	
Void ballots, PRECINCT NO. 172: For said proposition, Against said proposition,	1 53 56	votes votes votes	
Void ballots, PRECINCT NO. 173: For said proposition,	, O 39	vòtes	
Against said proposition, Void ballots, PHECINCT NO. 174: For said proposition,	38 0 39	votes votes	
Against said proposition, Void ballots,	55 1	votes	

PRECINCT NO. 175: For said proposition, Against said proposition, Void Ballots.	33 42 2	votes votes	
PRECINCT NO. 176: For said proposition, Ágainst said proposition, Void ballots.	36 31 0	votes votes	
PRECINCT NO. 177: For said proposition, Against said proposition, Void ballots.	41 43 0	votes votes	
PRECINCT NO. 178: For said proposition, Against said proposition, Void ballots.	46 66 0	votes votes	
PRECINCT NO. 179: For said proposition, Against said proposition, Void ballots,	45 53 1	votes votes	
PRECINCT NO. 180: For said proposition, Against said proposition, Void ballots,	36 25 1	votes votes	
PRECINCT NO. 181: For said proposition, Against said proposition, Void ballots,	43 40 0	votes votes	
PRECINCT NO. 182: For said proposition, Against said proposition, Void ballots,	41 41 0	votes votes	
PRECINCT NO. 183: For said proposition, Against said proposition, Void ballots,	37 19 0	votes votes	
PRECINCT NO. 184: For said proposition, Against said proposition, Void ballots,	36 31 0	votes votes	
PRECINCT NO. 185: For said proposition, Against said proposition, Void ballots, PRECINCT NO. 186:	20 17 0	votes votes	
FRECINCT NO. 100: Fôr said prôpôsition, Against said proposition, Void ballots, PRECINCT NO. 187:	17 30 2	votes votes	
FRECINCT NO. 187: For said proposition, Against said proposition, Void ballots, PRECINCT NO. 188:	38 26 0	votes votes	
For said proposition, Against said proposition, Void ballots, PRECINCT NO. 189:	25 48 0	votes votes	
For said proposition, Against said proposition, Void ballots, PRECINCT NO. 190:	34 34 0	votes votes	
For said proposition, Against said proposition, Void ballots, PRECINCT NO. 191:	47 49 0	votes votes	
For said proposition, Against said proposition, Void ballots, PRECINCT NO. 192:	25 40 0	votes votes	•
For said proposition, Against said proposition, Void ballots, PRECINCT NO. 193:	28 31 0	votes votes	
For said proposition, Against said proposition, Void ballots, PRECINCT NO. 194:	60 40 0	votes votes	
For said proposition, Against said proposition, Void ballots, PRECINCT NO. 195:	46 27 0	votes votes	
For said proposition, Against said proposition, Void ballots, PRECINCT NO. 196:	43 47 2	votes votes	
For said proposition, Against said proposition, Void ballots, PRECINCT NO. 197:	43 35 1	votes votes	·
For said proposition, Against said proposition, Void ballots, PRECINCT NO. 198:	16 26 0	votes votes	
For said proposition, Against said proposition, Void ballots,	27 31 1	votes votes	

۰.

PRECINCT NO. 199:			
For said proposition,	42	votes	
Against said proposition.	47	votes	
Void ballots	1		
PRECINCT NO. 200:	· ·		
For said proposition,	64	votes	
Against said proposition.	56	votes	
Void ballots	0		
PRECINCT NO. 201:			
For said proposition,	·33	votes	
Against said proposition.	36	votes	
Void ballots,	0		
PRECINCT NO. 202:	· ·		
For said proposition,	24	votes	
Against said proposition,	25	votes	
Void ballots,	0		
PRECINCT NO. 203:			
For said proposition,	46	votes	
Against said proposition,	48	votes	
Void ballots,	0		
PRECINCT NO. 204:	· · ·		
For said proposition,	41	votes	
Against said proposition,	6 <b>6</b>	votes	
Void ballots,	0		
PRECINCT NO. 205:			
For said proposition,	23	votes	
Against said proposition,	30	vo te s	
Void ballots,	0		
	· •		

2.1

That the total number of votes given in said City in favor of said proposition is 9.702, and the total number of votes given against said proposition is 10.614, and the total number of void ballots is 90, and said proposition has not received the vote of two-thirds of all the voters voting on such proposition at said election.

That on the proposition which reads as follows:

"Proposition V. Shall The City of San Diego incur a bonded indebtedness of \$50,000.00 for the acquisition, construction and completion of municipal improvements in the Bay of San Diego, consisting of the construction of 210 feet of concrete bulkhead in the Bay of San Diego, between the south line of the Broadway Pier and the north line of the U. S. Navy Pier, and the filling in of the lands behind said bulkhead with dredged materials; also the paving of the unfinished portion of Harbor Street, from the north line of Municipal Pier No. 1 to the north line of the existing pavement at the wharf at the foot of E Street?"

the vote was, in each of the election precincts defined in said Ordinance No. 11322:

, in the second s		oara or	d mance
PRECINCT NO. 1:			
For said proposition.	4	totes	
Against said proposition.	7	votes	
Void ballots,	ò		
· .	•		
PRECINCT NO. 2:			
For said proposition.	75	votes	
Against said proposition.	39		
Void ballots.	0		
PRECINCT NO. 3:			
For said proposition,	37	votes	
Against said proposition.	25		
Void ballots,	0		
PRECINCT NO. 4:			
For said proposition,	35	votes	
Against said proposition.	33		
Void ballots	0		
PRECINCT NO. 5:			
For said proposition,	70	votes	
Against said proposition.	45	votes	
Void ballots.	0		
PRECINCT NO. 6:	_		
For said proposition.	91	votes	
Against said proposition.	74	votes	
Void ballots	1		
PRECINCT NO. 7:			
For said proposition,	76.	votes	
Against said proposition.	78		
Void ballots,	3		
PRECINCT NO. 8:			
	79	votes	
Against said proposition.	70	votes	
Void ballots,	0		
PRECINCT NO. 9:			
For said proposition,	41	votes	
Against said proposition.	48	votes	
Void ballots.	0		J
PRECINCT NO. 10:			
For said proposition,	76	votes	
Against said proposition.	67	votes	
Void ballots.	0		
PRECINCT NO. 11:	_		
For said proposition, Against said proposition, Void ballots,	37	votes	
Void ballots	51	votes	
	1		

PRECINCT NO. 12: For said proposition, 98 Against said proposition, 5 Void ballots, 0 votes votes Void ballots, Void Dallots, NCT NO. 13: For said proposition, 99 votes Against said proposition, 36 votes Usid ballots 1 PRECINCT NO. 13: VCT NO. 14: For said proposition, 125 votes Against said proposition, 56 votes 0 PRECINCT NO. 14: **.** .. PRECINCT NO. 15: NCT NO. 15: For said proposition, 64 votes Against said proposition, 54 votes Void ballots, 1 NCT NO. 16: NCT NO. 16: For said proposition, 6 votes Against said proposition, 13 votes Void ballots. 0 PRECINCT NO. 16: Void ballots, ICT NO. 17: For said proposition, 60 votes Against said proposition, 61 votes Void ballots 0 PRECINCT NO. 17: Void ballots, NCT NO. 18: For said proposition, 43 votes Against said proposition, 46 votes Unid ballots 0 PRECINCT NO. 18: ICT NO. 19:For said proposition,Against said proposition,54Void ballots,0 PRECINCT NO. 19: votes votes PRECINCT NO. 20: For said proposition, 40 votes Against said proposition, 47 votes Void ballots, 0 NCT NO. 21: For said proposition, 60 Against said proposition, 71 Void ballots, 1 PRECINCT NO. 21: votes votes Void barrows, NCT NO. 22: For said proposition, 69 Against said proposition, 61 Void ballots. 0 PRECINCT NO. 22: votes votes INCT NO. 23: For said proposition, 67 votes Against said proposition, 63 votes 1 PRECINCT NO. 23: NCT NO. 24:65For said proposition,65Against said proposition,86Noid ballots0 PRECINCT NO. 24: votes votes Void ballots, NCT NO. 25: For said proposition, 70 Against said proposition, 60 PRECINCT NO. 25: votes votes Void ballots, PRECINCT NO. 26: NCT NO. 26: For said proposition, 68 Against said proposition, 64 Void ballots, 0 votes votes Void ballots, PRECINCT NO. 27: ICT NO. 27:61For said proposition,62Against said proposition,62Void ballots.0 votes votes PRECINCT NO. 28: ror said proposition,53 votesAgainst said proposition,40 votesVoid ballots.7

PRECINCT NO. 29:	, <u>,</u> <b>⊥</b>	
For said proposition, Against said proposition, Void ballots, PRECINCT NO. 30:	35 45 0	votes votes
For said proposition, Against said proposition, Void ballots, PRECINCT NO. 31:	65 69 0	votes votes
For said proposition, Against said proposition, Void ballots, PRECINCT NO. 32:	66 54 0	votes votes
For said proposition, Against said proposition, Void ballots, PRECINCT NO. 33:	79 71 0	votes votes
For said proposition, Against said proposition, Void ballots, PRECINCT NO. 34:	51 59 1	votes votes
For said proposition, Against said proposition, Void ballots, PRECINCT NO. 35:	<b>79</b> 52 0	votes votes
For said proposition, Against said proposition, Void ballots,	79 79 6	votes votes

PRECINCT NO. 36: For said proposition, Against said proposition, Void ballots,		42 59 1	votes votes	
PRECINCT NO. 37: For said proposition, Against said proposition, Void ballots.		73 94 1	votes votes	
PRECINCT NO. 38: For said proposition, Against said proposition, Void ballots.		45 48 0	votes votes	
PRECINCT NO. 39: For said proposition, Against said proposition, Void ballots,	• •	27 65 1	votes votes	
PHECINCT NO. 40: For said proposition, Against said proposition, Void ballots, PRECINCT NO. 41:		71 42 0	votes votes	
FRECINCI NO. 41. For said proposition, Against said proposition, Void ballots, PRECINCT NO. 42:		74 72 0	votes votes	
For said proposition, Against said proposition, Void ballots, PRECINCT NO. 43:		58 58 2	votes votes	
For said proposition, Against said proposition, Void ballots, PRECINCT NO. 44:	•	85 56 0	votes	
For said proposition, Against said proposition, Void ballots, PRECINCT NO. 45:		88 49 1	votes votes	
For said proposition, Against said proposition, Void ballots, PRECINCT NO. 46:	· · ·	74 44 0	votes votes	
For said proposition, Against said proposition, Void ballots, PRECINCT.NO. 47:		68 32 0	votes votes	
For said proposition, Against said proposition, Void ballots, PRECINCT NO. 48:		66 52 0	cotes votes	
For said proposition, Against said proposition, Void ballots, PRECINCT NO. 49:		45 45 1	votes votes	
For said proposition, Against said proposition, Void ballots, PRECINCT NO. 50:		78 45 1	votes votes	
For said proposition, Againstesaid proposition, Void ballots, PRECINCT NO. 51:		58 34 0	votes votes	
For said proposition, Against said proposition, Void ballots, PRECINCT NO. 52:		44 39 0	votes votes	
For said proposition, Against said proposition, Void ballots, PRECINCT NO. 53:		54 <sup>.</sup> 51 0	votes votes	
For said proposition, Against said proposition, Void ballots, PRECINCT NO. 54:		50 <sup>.</sup> 40 0	votes votes	
For said proposition, Against said proposition, Void ballots, PRECINCT NO. 55:		38 52 0	votes votes	
For said proposition, Against said proposition, Void ballots, PRECINCT NO. 56:	, ,	45 51 0	votes votes	
For said proposition, Against said proposition, Void ballots, PRECINCT NO. 57:	•	46 53 1	votes votes	
For said proposition, Against said proposition, Void ballots, PRECINCT NO. 58:	:	53 46 0	votes votes	
For said proposition, Against said proposition, Void ballots, PRECINCT NO. 59:	•	27 · 21 0	votes votes	
For said proposition, Against said proposition, Void ballots,		69 43 0	votes votes	

	PRECINCT NO. 60:				
	For said proposition, Against said proposition, Void ballots,		86 57 0	votes votes	
	PRECINCT NO. 61: For said proposition, Against said proposition,		75 51	votes votes	
	Void ballots, PRECINCT NO. 62: For said proposition,		. 0 58	votes	
	Against said proposition, Void ballots, PRECINCT NO. 63:		<b>37</b> 0	votes	
	For said proposition, Against said proposition, Void ballots,		64 46 1	votes votes	 s
	PRECINCT NO. 64: For said proposition, Against said proposition, Void ballots,	• •	74 36 0	votes votes	
	PRECINCT NO. 65: For said proposition, Against said proposition,		64 40	votes votes	
,	Void ballots, PRECINCT NO. 66: For said proposition, Against said proposition,		0 65 53	votes votes	
	Void ballots, PRECINCT NO. 67: For said proposition,		2 91	votes	
	Against said proposition Void ballots, PRECINCT NO. 68:	•	<b>49</b> 0	votes	
	For said proposition, Against said proposition, Void ballots,		70 72 0	votes votes	
	PRECINCT NO. 69: For said proposition, Against said proposition, Void ballots.		104 60 1	Votes votes	
	PRECINCT NO. 70: For said proposition, Against said proposition,		60 21	votes votes	
	Void ballots, PRECINCT NO. 71: For said proposition, Against said proposition,		. 0 <sub>0</sub> 60 36	votes votes	
	Void ballots, PRECINCT NO. 72: For said proposition, Against said proposition,	•	2 115 50	votes votes	
	Void ballots, PRECINCT NO. 73: For said proposition,		. 2 68	votes	
	Against said proposition, Void ballots, PRECINCT NO. 74:	•	59 . 0	votes	-
	For said proposition, Against said proposition, Void ballots, PRECINCT NO. 75:		70 25 0	votes votes	
	For said proposition, Against said proposition, Void ballots,	· .	71 36 . 0	votes votes	
	PRECINCT NO. 76: For said proposition, Against said proposition, Void ballots,		90 45 . 0	votes votes	
	PRECINCT NO. 77: For said proposition, Against said proposition, Void ballots.		64 27 0	votes votes	
	PRECINCT NO. 78: For said proposition, Against said proposition, Void ballots,		64 38 0	votes votes	
	PRECINCT NO. 79: For said proposition, Against said proposition,	<sup>.</sup>	59 24	votes votes	
	Void ballots, PRECINCT NO. 80: For said proposition, Against said proposition,	· · ·	2 50 24	votes votes	
	Void ballots, PRECINCT NC. 81: For said proposition,	• •	0 30	votes	
	Against said proposition, Void ballots, PRECINCT NO. 82:	•	45 0	votes	
	For said proposition, Against said proposition, Void ballots, PRECINCT NO. 83:		71 44 . 1	votes votes	
	For said proposition, Against said proposition, Void ballots,		87 62 1	votes votes	
					١

i

a trace of a

192

and the second se

.

2 • •

....

**'**Э

٠,

5

'

· · · ·

•

.

				_
	PRECINCT NO. 84: For said proposition, Against said proposition, Void ballots,	61 39 0	votes votes	
	PRECINCT NO. 85: For said proposition, Against said proposition, Void ballots,	60 62 0	votes votes	
	PRECINCT NO. 86: For said proposition, Against said proposition, Void ballots,	78 39 0	votes votes	
	PRECINCT NO. 87: For said proposition, Against said proposition, Void ballots.	100 68 1	votes votes	
	PRECINCT NO. 88: For said proposition, Against said proposition, Void ballots.	105 61 1	votes votes	
	PRECINCT NO. 89: For said proposition, Against said proposition, Void ballots,	63 49 1	votes	
	PRECINCT NO. 90: For said proposition, Against said proposition, Void ballots,	6 <b>7</b> 54 0	votes votes	
	PRECINCT NO. 91: For said proposition, Against said proposition, Void ballots.	6 <b>6</b> 58 0	votes votes	
	PRECINCT NO. 92: For said proposition, Against said proposition, Void ballots,	94 61 0	votes votes	
	PRECINCT NO. 93: For said proposition, Against said proposition, Void ballots,	89 48 0	votes votes	
	PRECINCT NO. 94: For said proposition, Against said proposition, Void ballots,	95 55 0	votes votes	
	PRECINCT'NO. 95: For said proposition, Against said proposition, Void ballots,	49 49 0	votes votes	
	PRECINCT NO. 96: For said proposition, Against said proposition, Void ballots.	62 57 1	votes votes	
	PRECINCT NO. 97: For said proposition, Against said proposition, Void ballots,	36 46 0	votes votes	
,	PRECINCT NO. 98: For said proposition, Against said proposition, Void ballots,	38 49 0	votes votes	
	PRECINCT NO. 99; For said proposition, Against said proposition, Void ballots,	44 48 4	votes votes	
	PRECINCT NO. 100: For said proposition, Against said proposition, Void ballots,	41 42 1	votes votes	
	PRECINCT NO. 101: For said proposition, Against said proposition, Void ballots,	46 68 0	votes votes	
	PRECINCT NO. 102: For said proposition, Against said proposition, Void ballots,	55 61 1	votes votes	
	PRECINCT NO. 103: For said proposition, Against said proposition, Void ballots,	41 50 0	votes votes	
	PRECINCT NO. 104: For said proposition, Against said proposition, Void ballots,	66 59 1	votes votes	
	PRECINCT NO. 105: For said proposition, Against said proposition, Void ballots,	67 66 0	votes votes	
	PRECINCT NO. 106: For said proposition, Against said proposition, Void ballots,	<b>10</b> 4 80 0	Votes votes	
	PRECINCT NO. 107: For said proposition, Against said proposition, Void ballots,	70 45 0	votes votes	

· .

ц

:

٠

. .

PRECINCT NO. 108: For said proposition, Against said proposition, Void ballots	46 36 0	votes votes
Void ballots, PRECINCT NO. 109: For said proposition, Against said proposition, Void ballots	77 58 0	votes votes
Void ballots, PRECINCT NO. 110: For said proposition, Against said proposition, Vaid ballots	94 66 0	votes
Void ballots, PRECINCT NO. 111: For said proposition, Against said proposition,	103 66 0	votes votes
Void ballots, PRECINCT NO. 112: For said proposition, Against said proposition,	93 84 1	votes votes
Void ballots, PRECINCT NO. 113: For said proposition, Against said proposition, Void ballots,	39 75 1	votes votes
PRECINCT NO. 114: For said proposition, Against said proposition, Void ballots,	4 <b>4</b> 52 0	votes votes
PRECINCT NO. 115: For said proposition, Against said proposition, Void ballots,	67 57 0	votes votes
PRECINCT NO. 116: For said proposition, Against said proposition, Void ballots,	72 46 2	votes votes
PRECINCT NO. 117: For said proposition, Against said proposition, Void ballots,	88 64 0	votes votes
PRECINCT NO. 118: For said proposition, Against said proposition, Void ballots.	74 56 2	votes votes
PRECINCT NO. 119: For said proposition, Against said proposition, Void ballots,	39 74 0	votes votes
PRECINCT NO. 120: For said proposition, Against said proposition, Void ballots,	86 59 0	votes votes votes
PRECINCT NO. 121: For said proposition, Against said proposition, Void ballots,	84 36 0	votes votes
PRECINCT NO. 122: For said proposition, Against said proposition, Void ballots,	39 20 0	votes votes
PRECINCT NO. 123: For said proposition, Against said proposition, Void ballots,	67 28 0	votes
PRECINCT NO. 124: For said proposition, Against said proposition, Void ballots,	68 17 0	votes votes
PRECINCT NO. 125: For said proposition, Against said proposition, Void ballots,	46 31 0	votes votes
PRECINCT NO. 126: For said proposition, Against said proposition, Void ballots,	37 11 0	votes votes
PRECINCT NO. 127: For said proposition, Against said proposition, Void ballots, PRECINCE NO. 129:	56 18 2	votes votes
PRECINCT NO. 128: For said proposition, Against said proposition, Void ballots, PRECINCT NO. 129:	59 20 0	votes votes
For said proposition, Against said proposition, Void ballots, PRECINCT NO. 130:	37 20 0	votes votes
FRECINCT NO. 150. For said proposition, Against said proposition, Void ballots, PRECINCT NO. 131:	42 12 0	votes
For said proposition, Against said proposition, Void ballots,	49 22 0	votes votes

*,* ·

. ...

1

•

	PRECINCT NO. 132: For said proposition, Against said proposition, Void ballots.	26 13 1	votes votes	
	PRECINCT NO. 133: For said proposition, Against said proposition, Void Ballots.	32 12 0	votes v <b>o</b> tes	
	PRECINCT NO. 134: For said proposition, Against said proposition, Void ballots,	45 7 0	votes votes	
	PRECINCT NO. 135: For said proposition, Against said proposition, Void ballots,	65 30 1	votes votes	
	PRECINCT NO. 136: For said proposition, Against said proposition, Void ballots, PRECINCT NO. 137:	44 23 1	votes votes	
	For said proposition, Against said proposition, Void ballots, PRECINCT NO. 138:	43 26 0	votes votes	
1	For said proposition, Against said proposition, Void ballots, PRECINCT NO. 139:	44 23 2	votes votes	
	For said proposition, Against said proposition, Void ballots, PRECINCT NO. 140:	40 20 0	votes votes	
	For said proposition, Against said proposition, Void ballots, PRECINCT NO. 141:	43 19 0	votes votes	
	For said proposition, Against said proposition, Void ballots, PRECINCT NO. 142:	51 29 1	votes votes	
	For said proposition, Against said proposition, Void ballots, PRECINCT NO. 143:	62 17 0	votes votes	
	For said proposition, Against said proposition, Void ballots, PRECINCT NO. 144:	104 33 5	votes votes	
	For said proposition, Against said proposition, Void ballots, PRECINCT NO. 145:	84 29 1	votes votes	
	For said proposition, Against said proposition, Void ballots, PRECINCT NO. 146:	107 46 0	votes	
	For said proposition, Against said proposition, Void ballots, PRECINCT NO. 147:	93 26 0	votes votes	
	For said proposition, Against said proposition, Void ballots, PRECINCT NO. 148:	80 58 <b>1</b>	votes votes	
	For said proposition, Against said proposition, Void ballots, PRECINCT NO. 149:	101 48 1	votes votes	
	For said proposition, Against said proposition, Void ballots, PRECINCT NO. 150:	59 21 1	votes votes	
	For said proposition, Against said proposition, Void ballots, PRECINCT NO. 151:	51 13 0	votes * votes	
	For said proposition, Against said proposition, Void ballots, PRECINCT NO. 152:	68 27 0	votes votes	
	For said proposition, Against said proposition, Void ballots, PRECINCT NO. 153:	22 10 0	votes	
	For said proposition, Against said proposition, Void ballots, PRECINCT NO. 154:	45 9 0	votes	
	For said proposition, Against said proposition, Void ballots, PRECINCT NO. 155:	36 6 0	votes votes	
	For said proposition, Against said proposition, Void ballots,	32 22 0	votes votes	

	· · · · · · · · · · · · · · · · · · ·		- <u></u> ,	
	PRECINCT NO. 156: For said proposition, Against said proposition, Void ballots,	29 16 0	votes votes	
	PRECINCT NO. 157: For said proposition, Against said proposition, Void ballots,	51 19 1	votes votes	-
	PRECINCT NO. 158: For said proposition, Against said proposition, Void ballots,	44 14 1	votes votes	
	PRECINCT NO. 159: For said proposition, Against said proposition, Void ballots.	57 16 1	votes v <b>o</b> tes	
	PRECINCT NO. 160: For said proposition, Against said proposition, Void ballots,	46 18 0	votes votes	
	PRECINCT NO. 161: For said proposition, Against said proposition, Void ballots,	33 20 0	votes votes	
·	PRECINCT NO. 162: For said proposition, Against said proposition, Void ballots,	39 19 0	votes votes	
	PRECINCT NO. 163: For said proposition, Against said proposition, Void ballots,	37 26 0	votes votes	
	PRECINCT NO. 164: For said proposition, Against said proposition, Void ballots,	46 25 0	votes votes	
	PRECINCT NO. 165: For said proposition, Against said proposition, Void ballots,	· ·	votes votes	
	PRECINCT NO. 166: For said proposition, Against said proposition, Void ballots,	62 31 1	votes votes	
	PRECINCT NO. 167: For said proposition, Against said proposition, Void ballots,		votes votes	
	PRECINCT NO. 168: For said proposition, Against said proposition, Void ballots,	70 40 1	votes votes	
	PRECINCT NO. 169: For said proposition, Against said proposition, Void ballots,	45	votes votes	
	PRECINCT NO. 170: For said proposition, Against said proposition, Void ballots,	79 41 0	votes votes	
	PRECINCT NO. 171: For said proposition, Against said proposition, Void ballots,	35 31 1	votes votes	
	PRECINCT NO. 172: For said proposition, Against said proposition, Void ballots,	71 45 0	votes votes	
	PRECINCT NO. 173: For said proposition, Against said proposition, Void ballots.	44 34 0	votes votes	
	PRECINCT NO. 174: For said proposition, Against said proposition, Void ballots,	52 49 1	votes votes	
	PRECINCT NO. 175: For said proposition, Against said proposition, Void ballots,	39 33 2	votes votes	
	PRECINCT NO. 176: For said proposition, Against said proposition, Void ballots,	42 26 0	votes votes	
	PRECINCT NO. 177: For said proposition, Against said proposition, Void ballots,	50 <b>34</b> 0	votes	
	PRECINCT NO. 178: For said proposition, Against said proposition, Void ballots,	57 59 0	votes votes	
	PRECINCT NO. 179: For said proposition, Against said proposition, Void ballots,	48 48 1	votes votes	
				•

.

PRECINCT NO. 180: For said proposition, 35 Against said proposition, 23 Void ballots, 1 NCT NO. 181: votes votes Void Dallots, NCT NO. 181: For said proposition, 56 Against said proposition, 27 PRECINCT NO. 181: votes votes Void ballous, NCT NO. 182: For said proposition, 53 votes Against said proposition, 30 votes 0 PRECINCT NO. 182: NCT NO. 183:For said proposition,42 votesAgainst said proposition,17 votesVoid ballots,0NCT NO. 184:41 votesFor said proposition,42 votesAgainst said proposition,26 votesVoid ballots,0 PRECINCT NO. 183: PRECINCT NO. 184: PRECINCT NO. 185: NCT NO. 185:For said proposition,23 votesAgainst said proposition,18 votesVoid ballots,0NCT NO. 186:0 Void ballots, NCT NO. 186: For said proposition, 21 votes Against said proposition, 28 votes Void ballots, 2 NCT NO. 187: For said proposition, 43 votes Against said proposition, 26 votes Void ballots, 0 NCT NO. 188: Void ballots, 0 PRECINCT NO. 186: PRECINCT NO. 187: Void ballots, NCT NO. 188: For said proposition, 41 votes Against said proposition, 36 votes Void ballots, 0 NCT NO. 189: For said proposition, 36 votes Against said proposition, 31 votes Void ballots, 0 PRECINCT NO. 188: PRECINCT NO. 189: Void ballots,0NCT NO. 190:For said proposition,61 votesAgainst said proposition,37 votesVoid ballots,0NCT NO. 191:0For said proposition,34 votesAgainst said proposition,33 votesVoid ballots,0NCT NO. 191:7For said proposition,34 votesAgainst said proposition,34 votesVoid ballots,0NCT NO. 192:7For said proposition,28 votesAgainst said proposition,30 votesVoid ballots,0NCT NO. 193:64 votesFor said proposition,36 votesVoid ballots,0NCT NO. 193:7For said proposition,64 votesAgainst said proposition,36 votesVoid ballots,0 PRECINCT NO. 190: PRECINCT NO. 191: PRECINCT NO. 192: PRECINCT NO. 193: , O Void ballots, Void ballots, 48 Against said proposition, 24 Void ballots, 0 PRECINCT NO. 194: For said proposition, votes votes PRECINCT NO. 195: NCT NO. 195: For said proposition, 54 Against said proposition, 44 Void ballots, 2 votes votes PRECINCT NO. 196: For said proposition, 54 votes Against said proposition, 30 votes

Void ballots,	•	l	10105	
PRECINCT NO. 197:				
For said proposition,		24	votes	
Against said proposition,		21	votes	
Void ballots,	•	Ŏ		
PRECINCT NO. 198:		_		
For said proposition,		39	votes	
Against said proposition,		25	vo te s	
Void ballots,		. l		
PRECINCT NO. 199:				
For said proposition,		47	votes	
Against said proposition,		46	votes	
Void ballots,		_ <b>1</b> _		
PRECINCT NO. 200:				
For said proposition,		63	votes	
Against said proposition,		53	votes	
Void ballots,		. O <u>.</u>	•	
PRECINCT NO. 201:		70		
For said proposition,	. *	38	votes	
Against said proposition,		34	votes	
Void ballots,		0		
PRECINCT NO. 202:		70		
For said proposition,		30	votes	
Against said proposition,		23	votes	
Void ballots, PRECINCT NO. 203:		. 0 <u>.</u>		
		E O		
For said proposition,		50	votes	
Against said proposition,		44	votes	
Void ballots,		0		

			· , ·
	<u>म्रम्</u>	CINCT NO. 204:	
	, et i te i , , , , , , , , , , , , , , , , , , ,	For said proposition, Against said proposition, Void ballots.	49 votes 58 votes 0
	PRE	CINCT NO. 205: For said proposition.	
		Against said proposition, Void ballots,	30 votes 220 votes 0
~	That	the total number of votes gi	ven in said City in favor of said
p	roposition is <u>12,057</u> roposition is <u>8,58</u>	and the total nu	ber of votes given against said mber of void ballots is90
a S	nd said proposition has uch proposition at said	not received the vote of two election.	-thirds of all the voters voting on
	That	; on the proposition which rea	ds as follows:
		incur a bonded indebtedness acquisition, construction ar ments in Balboa Park, in sat paving of that certain road to Sixth Street, otherwise k Street to Upas Street, toget walls, curbs and sidewalks a paving of that certain road contiguous to Date Street, k	nd completion of improve- d City, consisting of the or highway therein contiguous nown as Park Avenue, from Date her with the construction of long the same; and the or highway in Balboa Park, between Sixth Street and Ninth
		Street, together with the co same?"	nstruction of curbs along the
tl	ne vote was, in wach of	the election precincts defin	ed in said Ordinance No. 11322:
	PREC	INCT NO. 1: For said proposition.	4 votes
		Against said proposition, Void ballots.	
	PREC	INCT NO. 2: For said proposition,	48 votes
	<u>े</u> बद्ध त	Against said proposition, Void ballots, INCT NO. 3:	65 votes O
		For said proposition.	28 votes
		Against said proposition, Void ballots,	33 votes 0
	FREC	INCT NO. 4: For said proposition,	30 votes
	ר בונ <b>ז</b> רז	Against said proposition, Void ballots,	42 votes 0
	PREC	INCT NO. 5: For said proposition,	62 votes
	ה גד <b>רו</b> ה	Against said proposition, Void ballots,	53 votes O
	PREU	INCT NO. 6: For said proposition,	78 votes
		Against said proposition, Void ballots,	90 votes l
	PREC	INCT NO. 7: For said proposition,	81 votes
	מוכדרו סובררו	Against said proposition, Void ballots,	124 votes 3
	PREC.	INCT NO. 8: For said proposition,	67 votes
•		Against said proposition, Void ballots,	76 votes O
	PREC.	INCT NO. 9: For said proposition,	36 votes
		Against said proposition, Void ballots,	53 votes O
	PREC.	INCT NO. 10: For said proposition,	60 votes
	רוי איז רון הט	Against said proposition, Void ballots,	81 votes 0
		NCT NO. 11: For said proposition,	29 votes
	אורד נד	Against said proposition, Void ballots,	56 votes l
	PRE C.	NCT NO. 12: For said proposition,	94 votes
	וי יוסים	Against said proposition, Void ballots, NCT NO. 13:	l0 votes 0
	, FREG	For said proposition,	99 votes
	די יוסט	Against said proposition, Void ballots, NCT NO. 14:	38 votes l
	EUF 01	For said proposition,	118 votes
	ייעמט	Against said proposition, Void ballots, NCT NO. 15:	68 votes O
	PRECI	For said proposition,	50 v <b>ot</b> es
	, הוכורד	Against said proposition, Void ballots,	60 votes l
	PRECI	NCT NO. 16: For said proposition,	8 votes
		Against said proposition.	12 votes

.

198

V

PRECINCT NO. 17: For said proposition, Against said proposition, 88 votes 42 votes 0 Void ballots, PRECINCT NO. 18: NCT NO. 18:For said proposition,55Against said proposition,40 votes 40 0 votes Void ballots, PRECINCT NO. 19: For said proposition, 53 votes Against said proposition, 47 votes Void ballots, 0 PRECINCT NO. 20: . For said proposition, 45votes Against said proposition, 41 votes Void ballots, 0 PRECINCT NO. 21: . For said proposition, 67 votes Against said proposition, Void ballots. 66 votes 1 NCT NO. 22: For said proposition, Against said proposition, PRECINCT NO. 22: . 70 votes 58 votes Void ballots, 0 PRECINCT NO. 23: For said proposition, 51 votes 77 Against said proposition, votes Void ballots, 1 PRECINCT NO. 24: . For said proposition, 81 votes 77 Against said proposition, votes Void ballots, 0 PRECINCT NO. 25: . For said proposition, Against said proposition, 78 votes 52 0 votes Void ballots, PRECINCT NO. 26: For said proposition, 65 Against said proposition, 65 Void ballots, 0 votes votes PRECINCT NO. 27: For said proposition, 76 votes Against said proposition, 51 votes Void ballots, 0 PRECINCT NO. 28: For said proposition. 51 votes Against said proposition, 44 votes Void ballots, 1 PRECINCT NO. 29: For said proposition,  $\mathbf{48}$ **votes** 33 Against said proposition, votes Void ballots, 0 PRECINCT NO. 30: For said proposition, 67 votes 68 Against said proposition, votes Void ballots, 0 PRECINCT NO. 31: For said proposition, 68 votes Against said proposition, 57 votes Void ballots Q PRECINCT NO. 32: For said proposition, 71 votes Against said proposition, 82 votes 0. Void ballots, PRECINCT NO. 33: For said proposition, Against said proposition, 50 votes

199

ţ

	Void ballots, PRECINCT NO. 34:	<b>1</b>	
	For said proposition, Against said proposition, Void ballots, PRECINCT NO. 35:	81 58 0	votes votes
	For said proposition, Against said proposition, Void ballots, PRECINCT NO. 36:	83 82 . 6	votes votes
	For said proposition, Against said proposition, Void ballots, PRECINCT NO. 37:	43 63 1	votes votes
	For said proposition, Against said proposition, Void balldots, PRECINCT NO. 38:	82 86 . 1	votes votes
	For said proposition, Against said proposition, Void ballots, PRECINCT NO. 39:	37 53 0	votes votes
]	For said proposition, Against said proposition, Void ballots, PRECINCT NO.40:	28 64 1	votes votes
	For said proposition, Against said proposition, Void ballots,	67 50 . 0	votes votes

Void bollot

61

votes

200 .

٦,

. \*

: :... 1

,

PRECINCT NO. 41: For said proposition, Against said proposition, Void ballots:	80 75 0	votes votes	
PRECINCT NO. 42: For said proposition, Against said proposition, Void ballots.	59 56 2	votes votes vot	
PRECINCT NO. 43: For said proposition, Against said proposition, Void ballots, PRECINCT NO. 44:	78 68 0	votes votes	
For said proposition, Against said proposition, Void ballots, PRECINCT NO. 45:	84 53 1	votes votes	
For said proposition, Against said proposition, Void ballots, PRECINCT NO. 46:	72 49 0	votes votes	
For said proposition, Against said proposition, Void ballots, PRECINCT NO. 47:	64 37 0	votes votes	
For said proposition, Against said proposition, Void ballots, PRECINCT NO. 48:	69 54 0	votes votes	
For said proposition, Against said proposition, Void ballots, PRECINCT NO. 49:	45 47 - 1	votes votes	
For said proposition, Against said proposition, Void ballots, PRECINCT NO. 50: For said proposition,	75 47 1 51	votes	
Against said proposition, Void ballots, PRECINCT NO. 51: For said proposition.	40 0 45	votes votes votes	
Against said proposition, Void ballots, PRECINCT NO. 52: For said proposition.	45 0 69	votes	
Against said proposition, Void ballots, PRECINCT NO. 53: For said proposition.	41 0 44	votes	
Against said proposition, Void ballots, PRECINCT NO. 54: For said proposition,	48 0 46	votes	
Against said proposition, Void ballots, PRECINCT NO. 55: For said proposition, Against said proposition,	51 0 47 47	votes votes votes	
Void ballots, PRECINCT NO. 56: For said proposition, Against said proposition,	0 65 44	votes	
Void ballots, PRECINCT NO. 57: For said proposition, Against said proposition.	<b>L</b> 65 39	votes	
Void ballots, PRECINCT NO. 58: For said proposition, Against said proposition,	0 38 14	votes votes	
Void ballots, PRECINCT NO. 59: For said proposition, Against said proposition, Void ballots,	0 774 4 <b>1</b> 0	votes votes	
PRECINCT NO. 60: For said proposition, Against said proposition, Void ballots.	104 47 0	votes votes	
PRECINCT NO. 61: For said proposition, Against said proposition, Void ballots,	73 52	votes votes	
PRECINCT NO. 62: For said proposition, Against said proposition, Void ballots, PRECINCE NO. 63:	57 44 0	votes votes	
PRECINCT NO. 63: For said proposition, Against said proposition, Void ballots, PRECINCT NO. 64:	74 42 . <b>1</b>	votes votes	
FRECINCT NO. 64: For said proposition, Against said proposition, Void ballots,	79 37 0	votes votes	

\*

۰.

,

ţ

, ,

PRECINCT NO. 65: For said proposition, Against said proposition, Void ballots,	69 34 0	votes votes	
PRECINCT NO. 66: For said proposition, Against said proposition, Void ballots,	78 40 2	votes votes	
PRECINCT NO. 67: For said proposition, Against said proposition, Void ballots,	85 57 0	votes votes	
PRECINCT NO. 68: For said proposition, Against said proposition, Void ballots,	90 60 0	votes votes	
PRECINCT NO. 69: For said proposition, Against said proposition, Void ballots,	111 57 1	votes votes	
PRECINCT NO. 70: For said proposition, Against said proposition, Void ballots,	43 34 0	votes votes	
PRECINCT NO. 71: For said proposition, Against said proposition, Void ballots, PRECINCT NO. 72:	50 47 2	votes votes	
FRECINCI NO. 72. For said proposition, Against said proposition, Void ballots, PRECINCT NO. 73:	116 63 2	votes votes	
FRECINCI NO. 75. For said proposition, Against said proposition, Void ballots, PRECINCT NO. 74:		votes votes	
For said proposition, Against said proposition, Void ballots, PRECINCT NO. 75:	73 26 0	votes votes	
For said proposition, Against said proposition, Void ballots, PRECINCT NO. 76:	79 34 0	votes votes	
For said proposition, Against said proposition, Void ballots, PRECINCT NO. 77:	107 36 0	votes votes	
For said proposition, Against said proposition, Void ballots, PRECINCT NO. 78:	68 29 0	votes votes	
For said proposition, Against said proposition, Void ballots, PRECINCT NO. 79:	76 29 0	votes votes	
For said proposition, Against said proposition, Void ballots, PRECINCT NO. 80:	71 19 2	votes votes	
For said proposition, Against said proposition, Void ballots, PRECINCT NO. 81:	53 21 0	votes	
For said proposition, Against said proposition, Void ballots, PRECINCT NO. 82:	50 30 0	votes votes	
For said proposition, Against said proposition, Void ballots, PRECINCT NO. 83:	67 34 1	votes votes	
For said proposition, Against said proposition, Void ballots, PRECINCT NO. 84:	104 49 1	votes	
For said proposition, Against said proposition, Void ballots, PRECINCT NO. 85:	66 37 0	votes votes	,
For said proposition, Against said proposition, Void ballots, PRECINCT NO. 86:	69 58 0	votes	
For said proposition, Against said proposition, Void ballots, PRECINCT NO. 87:	82 40 0	votes	
For said proposition, Against said proposition, Void ballots, PRECINCT NO. 88:	113 62 1	votes	
For said proposition, Against said proposition, Void ballots,	101 69 1	votes votes	

PRECINCT NO. 89: For said proposition, Against said proposition, Void ballots,	64 50 1	votes votes
PRECINCT NO. 90: For said proposition, Against said proposition, Void ballots,	71 50 0	votes votes
PRECINCT NO. 91: For said proposition, Against said proposition, Void ballots,	69 55 0	votes votes
PRECINCT NO. 92: For said proposition, Against said proposition, Void ballots,	104 56 0	votes votes
PRECINCT NO. 93: For said proposition, Against said proposition, Void ballots,	85 57 0	votes votes
PRECINCT NO. 94: For said proposition, Against said proposition, Void ballots,	99 59 0	votes votes
PRECINCT NO. 95: For said proposition, Against said proposition, Void ballots,	44 56 0	votes
PRECINCT NO. 96: For said proposition, Against said proposition, Void ballots,	59 24 1	votes votes
PRECINCT NO. 97: For said proposition, Against said proposition, Void ballots,	28 51 0	votes votes
PRECINCT NO. 98: For said proposition, Against said proposition, Void ballots,	46 50 0	votes votes
PRECINCT NO. 99: For said proposition, Against said proposition, Void ballots,	54 42 4	vo te s vo te s
PRECINCT NO. 100: For said proposition, Against said proposition, Void ballots,	37 47 1	votes votes
PRECINCT NO. 101: For said proposition, Against said proposition, Void ballots,	41 79 0	
PRECINCT NO. 102: For said proposition, Against said proposition, Void ballots,		votes votes
PRECINCT NO. 103: For said proposition, Against said proposition, Void ballots,	37 58 0	votes
PRECINCT NO. 104: For said proposition, Against said proposition, Void ballots,	60 64 1	votes votes
PRECINCT NO. 105: For said proposition, Against said proposition, Void ballots, PRECINCT NO. 106:	55 77 0	votes votes
FRECINCI NO. 108. For said proposition, Against said proposition, Void ballots, PRECINCT NO. 107:	115 76 0	
For said proposition, Against said proposition, Void ballots, PRECINCT NO. 108:-	79 39 0	votes votes
For said proposition, Against said proposition, Void ballots, PRECINCT NO. 109:	40 46 0	votes votes
FRECINCT NO. 109: For said proposition, Against said proposition, Void ballots, PRECINCT NO. 110:	74 63 0	votes votes
For said proposition, Against said proposition, Void ballots,	93 60 0	votes votes
PRECINCT NO. 111: For said proposition, Against said proposition, Void ballots,	1 <b>17</b> 58 0	votes votes
PRECINCT NO. 112: For said proposition, Against said proposition, Void ballots,	109 74 1	votes votes

۰.

For said proposition, 55 votes Against said proposition, 64 votes Void ballots, 1 VCT NO. 114: PRECINCT NO. 113: For said proposition,<br/>Against said proposition,<br/>Sources55votesAgainst said proposition,<br/>Against said proposition,<br/>Sources1For said proposition,<br/>Against said proposition,<br/>Against said proposition,<br/>Against said proposition,<br/>Against said proposition,<br/>Sources36Void ballots,<br/>Nort NO. 116:0For said proposition,<br/>Against said proposition,<br/>Ag PRECINCT NO. 114: PRECINCT NO. 115: PRECINCT NO. 116: PRECINCT NO. 117: PRECINCT NO. 118: PRECINCT NO. 119: PRECINCT NO. 120: PRECINCT NO. 121: PRECINCT NO. 122: PRECINCT NO. 123: PRECINCT NO. 124: PRECINCT NO. 125: PRECINCT NO. 126: PRECINCT NO. 127: PRECINCT NO. 128: , Void ballots, 0 Void ballots, NCT NO. 129: For said proposition, 54 Against said proposition, 9 PRECINCT NO. 129: votes votes Void ballots,

PRECINCT NO. 130:	· •		
For said proposition,	37	votes	
Against said proposition.	15	votes	
Void ballots	. 0		
PRECINCT NO. 131:			
For said proposition,	<b>4</b> 9	votes	
Against said proposition.	24	votes	
Void ballots,	. O		
PRECINCT NO. 132:	• . •		
For said proposition,	\ 21	votes	
Against said proposition,	17	votes	
Void ballots,	, l		
PRECINCT NO. 133:			
For said proposition,	- 27	votes	
Against said proposition,	19	votes	
Void ballots,	. 0		
PRECINCT NO. 134:	· · ·		
For said proposition,	<b>41</b>	votes	
Against said proposition,	` <b>11</b>	votes	
Void ballots,	. 0		
PRECINCT NO. 135:	• . •		
For said proposition,	68	votes	
Against said proposition,	28	votes	
Void ballots,	. 1		
PRECINCT NO. 136:	•		
For said proposition,	51		
Against said proposition,	21	votes	
Void ballots,	. · <b>1</b>		
•			

. .

.

PEECUNGT NO. 137:49VotesVotesFor said proposition, Against said proposition, A				
PECELNOT NO. 138: For said proposition, 37 votes Votes Votes Votes Precure void ballots, 2 Precure void ballots, 3 Precure void ballots, 3 Precure void ballots, 3 Precure void ballots, 3 Precure void ballots, 4 Precure void ballots, 4	For said proposition, Against said proposition,	24		
For said proposition, Against said proposition, So votes37votesVoid ballots, PECHATON, Against said proposition, Against said proposition, A	PRECINCT NO. 138: For said proposition, Against said proposition, Void ballots,	30		
For said proposition, 56 votes Void ballots, 0 PECINC NO. 141: For said proposition, 60 votes Void ballots, 1 PECONC NO. 142: For said proposition, 65 votes Against said proposition, 67 votes Void ballots, 0 PECONC NO. 143: For said proposition, 116 votes Against said proposition, 26 votes Void ballots, 5 PECONC NO. 143: For said proposition, 26 votes Void ballots, 5 PECONC NO. 143: For said proposition, 26 votes Void ballots, 1 PECONC NO. 143: For said proposition, 26 votes Void ballots, 1 PECONC NO. 143: For said proposition, 26 votes Void ballots, 1 PECONC NO. 144: For said proposition, 26 votes Void ballots, 1 PECONC NO. 144: For said proposition, 27 votes Void ballots, 1 PECONC NO. 144: For said proposition, 101 PECONC NO. 144: For said proposition, 27 votes Void ballots, 1 PECONC NO. 144: For said proposition, 39 votes Void ballots, 1 PECONC NO. 144: For said proposition, 57 votes Against said proposition, 57 votes Void ballots, 1 PECONC NO. 144: For said proposition, 57 votes Against said proposition, 27 votes Void ballots, 1 PECONC NO. 145: For said proposition, 57 votes Against said proposition, 27 votes Void ballots, 1 PECONC NO. 150: For said proposition, 57 votes Against said proposition, 27 votes Void ballots, 0 PECONC NO. 151: For said proposition, 26 votes Against said proposition, 27 votes Void ballots, 0 PECONC NO. 152: For said proposition, 26 votes Against said proposition, 27 votes Void ballots, 0 PECONC NO. 152: For said proposition, 56 votes Against said proposition, 57 votes PECONC NO. 152: For said proposition, 57 votes PECONC NO. 152: For said proposition, 56 votes Against said proposition, 57 votes Void ballots, 0 PECONC NO. 152: For said proposition, 57 votes PECONC NO. 155: For said proposition, 57 votes PECONC NO. 156: For said proposition, 57 votes PECONC NO. 1	For said proposition, Against said proposition, Void ballots,	25	,	
For said proposition, 60 votes Void ballots, 1 PREUKC NO. 142: For said proposition, 65 votes Void ballots, 0 PREUKC NO. 143: For said proposition, 16 votes Void ballots, 5 PREUKC NO. 144: For said proposition, 16 votes Void ballots, 5 PREUKC NO. 144: For said proposition, 26 votes Void ballots, 1 PREUKC NO. 144: For said proposition, 25 votes Void ballots, 1 PREUKC NO. 145: For said proposition, 25 votes Void ballots, 0 PREUKC NO. 145: For said proposition, 26 votes Void ballots, 0 PREUKC NO. 145: For said proposition, 100 votes Void ballots, 0 PREUKC NO. 145: For said proposition, 24 votes Void ballots, 0 PREUKC NO. 145: For said proposition, 24 votes Void ballots, 0 PREUKC NO. 145: For said proposition, 25 votes Void ballots, 0 PREUKC NO. 145: For said proposition, 39 votes Void ballots, 1 PREUKC NO. 145: For said proposition, 27 votes Void ballots, 1 PREUKC NO. 145: For said proposition, 27 votes Void ballots, 1 PREUKC NO. 145: For said proposition, 27 votes Void ballots, 1 PREUKC NO. 150: For said proposition, 27 votes Void ballots, 1 PREUKC NO. 150: For said proposition, 27 votes Void ballots, 0 PREUKC NO. 151: For said proposition, 27 votes Void ballots, 0 PREUKC NO. 151: For said proposition, 26 votes Void ballots, 0 PREUKC NO. 152: For said proposition, 36 votes Void ballots, 0 PREUKC NO. 155: For said proposition, 26 votes Void ballots, 0 PREUKC NO. 155: For said proposition, 26 votes Void ballots, 0 PREUKC NO. 155: For said proposition, 26 votes PREUKC NO. 155: For said proposition, 40 votes PRE	For said proposition, Against said proposition, Void ballots,	12		
For said proposition,65votesAgainst said proposition,116votesProf said proposition,26votesAgainst said proposition,26votesVoid ballots,5votesPRECHCT NO. 144:5For said proposition,25votesVoid ballots,10votesProf said proposition,25votesVoid ballots,10votesProf said proposition,29votesAgainst said proposition,24votesProf said proposition,10votesAgainst said proposition,24votesProceller No. 146:0votesProceller No. 146:1votesProceller No. 148:1votesProceller No. 148:1votesProceller No. 149:1votesProceller No. 149:1votesProceller No. 149:1votesProceller No. 149:1votesProceller No. 160:2votesProceller No. 161:0votesProceller No. 161:0votesProceller No. 162:0votesProceller No. 163:0votesProceller No. 163:0votesProceller No. 164:0votesProceller No. 165:0votesProceller No. 165:0votesProceller No. 165:0votesProceller No. 165:0Proceller No. 165:0 <td>For said proposition, Against said proposition, Void ballots,</td> <td>17</td> <td></td> <td></td>	For said proposition, Against said proposition, Void ballots,	17		
For said proposition, 116 votes Void ballots, 5 PRECINCT NO. 144: For said proposition, 26 votes Against said proposition, 26 votes Against said proposition, 27 votes Against said proposition, 29 votes Against said proposition, 20 votes Against said proposition, 24 votes Void ballots, 0 PRECINCT NO. 146: For said proposition, 24 votes Void ballots, 0 PRECINCT NO. 147: For said proposition, 24 votes Void ballots, 1 PRECINCT NO. 147: For said proposition, 39 votes Void ballots, 1 PRECINCT NO. 148: For said proposition, 63 votes Void ballots, 1 PRECINCT NO. 148: For said proposition, 63 votes Void ballots, 1 PRECINCT NO. 148: For said proposition, 63 votes Void ballots, 1 PRECINCT NO. 149: For said proposition, 22 votes Void ballots, 1 PRECINCT NO. 149: For said proposition, 22 votes Void ballots, 1 PRECINCT NO. 149: For said proposition, 27 votes Against said proposition, 27 votes Void ballots, 1 For said proposition, 27 votes Void ballots, 0 For said proposition, 27 votes Void ballots, 0 PRECINCT NO. 150: For said proposition, 26 votes Against said proposition, 27 votes Void ballots, 0 PRECINCT NO. 150: For said proposition, 26 votes Against said proposition, 27 votes Void ballots, 0 PRECINCT NO. 151: For said proposition, 26 votes Against said proposition, 27 votes Void ballots, 0 PRECINCT NO. 152: For said proposition, 26 votes Against said proposition, 35 votes Void ballots, 0 PRECINCT NO. 155: For said proposition, 35 votes Against said proposition, 40 votes Void ballots, 1 PRECINCT NO. 166: For said proposition, 40 votes Against said proposition, 40 votes Against said proposition, 40 votes Against said proposition, 40 votes Against said proposition, 40 votes	For said proposition, Against said proposition, Void ballots,	17		
For said proposition, 25 votes Void ballots, 1 FRECINCT NO. 145: For said proposition, 35 votes Void ballots, 0 FRECINCT NO. 146: For said proposition, 101 votes Against said proposition, 24 votes Void ballots, 0 FRECINCT NO. 147: For said proposition, 115 votes Against said proposition, 39 votes Void ballots, 1 FRECINCT NO. 147: For said proposition, 39 votes Void ballots, 1 FRECINCT NO. 148: For said proposition, 65 votes Against said proposition, 57 votes Against said proposition, 27 votes Void ballots, 1 FRECINCT NO. 148: For said proposition, 44 votes Against said proposition, 56 votes Against said proposition, 50 votes Void ballots, 0 FRECINCT NO. 152: For said proposition, 40 votes Against said proposition, 50 votes Void ballots, 0 FRECINCT NO. 155: For said proposition, 35 votes Against said proposition, 35 votes Against said proposition, 57 votes Against said proposition, 50	For said proposition, Against said proposition, Void ballots,	26		
For said proposition, Against said proposition, Void ballots,129 So votesPRECINCT NO. 146:0For said proposition, Against said prop	For said proposition, Against said proposition, Void ballots,	25		
For said proposition, Against said proposition, Void ballots,101votes votesPRECINCT NO. 147: For said proposition, Against said proposition, <td>For said proposition, Against said proposition, Void ballots,</td> <td>35</td> <td></td> <td></td>	For said proposition, Against said proposition, Void ballots,	35		
For said proposition, Against said proposition	For said proposition, Against said proposition, Void ballots,	24		
For said proposition, Against said proposition, Stores79votes votesPECINCT NO. 149:1'For said proposition, Void ballots,1PERCINCT NO. 150: PERCINCT NO. 151:1For said proposition, Against said proposition, Against said proposition, Against said proposition, Against said proposition, Against said proposition, Stores Void ballots, PECINCT NO. 151: For said proposition, For said proposition, Stores Void ballots, PERCINCT NO. 152: For said proposition, PERCINCT NO. 152: For said proposition, PERCINCT NO. 152: For said proposition, Void ballots, PERCINCT NO. 153: For said proposition, Void ballots, PEECINCT NO. 154: For said proposition, Against said proposition, Void ballots, PEECINCT NO. 154: For said proposition, PEECINCT NO. 154: For said proposition, Against said proposition, Stores Void ballots, PEECINCT NO. 154: For said proposition, Stores Void ballots, PEECINCT NO. 156: For said proposition, Stores Void ballots, PEECINCT NO. 156: For said proposition, Stores Void ballots, PEECINCT NO. 157: For said proposition, Stores Void ballots, PEECINCT NO. 156: For said proposition, Against said proposition, Stores Void ballots, PEECINCT NO. 157: For said proposition, PEECINCT NO. 157: For said proposition, Stores Void ballots, PEECINCT NO. 158: For said proposition, Stores Void ballots, PEECINCT NO. 158: For said proposition, Stores Void ballots, PEECINCT NO. 158: For said proposition, Stores Void ballots, PEECINCT NO. 159: For said proposition, Stores PEECINCT NO. 159: For said proposition, Stores PEECINCT NO. 159: For said proposition, PEECINCT NO.	For said proposition, Against said proposition, Void ballots,	39		
For said proposition, Against said proposition, Void ballots,57votesPHECINCT NO. 150: For said proposition, Against said proposition, Void ballots,44votesPRECINCT NO. 151: For said proposition, Void ballots,0PRECINCT NO. 151: For said proposition, Void ballots,56votesPRECINCT NO. 152: Void ballots,0PRECINCT NO. 152: Pros said proposition, Against said proposition, Against said proposition, Void ballots,25votesPRECINCT NO. 152: Pros said proposition, Against said proposition	For said proposition, Against said proposition, Void ballots,	63		
For said proposition, Against said proposition, Void ballots,44votes VoiesPRECINCT NO. 151:0For said proposition, Against said proposition, Against said proposition, Against said proposition, Against said proposition, Void ballots, For said proposition, Against said proposition, Void ballots, PRECINCT NO. 152:For said proposition, Against said proposition, Against said proposition, Against said proposition, Against said proposition, Against said proposition, Void ballots, PRECINCT NO. 153:For said proposition, Against said proposition, PRECINCT NO. 156: For said proposition, Against said proposition, PRECINCT NO. 157: For said proposition, PRECINCT NO. 157: For said proposition, 	For said proposition, Against said proposition, Void ballots,	22		
For said proposition, Against said proposition, Void ballots,56votesVoid ballots,0PRECINCT NO. 152: For said proposition, Against said proposition, Against said proposition, Against said proposition, 	For said proposition, Against said proposition, Void ballots,	27		
For said proposition, Against said proposition, Void ballots,25votesVoid ballots, Void ballots,0PRECINCT NO. 153: For said proposition, Against said proposition, Against said proposition, Against said proposition, Void ballots, For said proposition, 	For said proposition, Against said proposition, Void ballots,	35		
For said proposition,40votesAgainst said proposition,15votesVoid ballots,0PRECINCT NO. 154:34votesFor said proposition,9votesAgainst said proposition,9votesVoid ballots,0PRECINCT NO. 155:6For said proposition,23Void ballots,0PRECINCT NO. 155:For said proposition,23Void ballots,0PRECINCT NO. 156:For said proposition,26Void ballots,0PRECINCT NO. 157:For said proposition,19void ballots,0PRECINCT NO. 157:For said proposition,19void ballots,1PRECINCT NO. 158:For said proposition,20votesVoid ballots,Void ballots,1PRECINCT NO. 159:For said proposition,20Void ballots,1PRECINCT NO. 159:For said proposition,25Void ballots,1PRECINCT NO. 159:For said proposition,25Void ballots,1PRECINCT NO. 160:For said proposition,40VotesAgainst said proposition,25Void ballots,1PRECINCT NO. 160:For said proposition,25Void ballots,1PRECINCT NO. 160:For said proposition,40Votes	For said proposition, Against said proposition, Void ballots,	9		·
For said proposition,34votesAgainst said proposition,9votesVoid ballots,0PRECINCT NO. 155:33For said proposition,23Against said proposition,23Void ballots,0PRECINCT NO. 156:0For said proposition,26Against said proposition,19Against said proposition,19Against said proposition,19Void ballots,0PRECINCT NO. 156:0For said proposition,19void ballots,0PRECINCT NO. 157:0For said proposition,19void ballots,1PRECINCT NO. 158:1For said proposition,20void ballots,1PRECINCT NO. 159:1For said proposition,25void ballots,1PRECINCT NO. 159:5For said proposition,25Void ballots,1PRECINCT NO. 160:1For said proposition,25Void ballots,1PRECINCT NO. 160:1For said proposition,40votes23Void ballots,1PRECINCT NO. 160:22For said proposition,22Votes22Votes22Votes23Votes24Votes25Votes25Votes25Votes25Votes2	For said proposition, Against said proposition, Void ballots,	15		
For said proposition,33votesAgainst said proposition,23votesVoid ballots,0PRECINCT NO. 156:6For said proposition,19Against said proposition,19Void ballots,0PRECINCT NO. 157:0For said proposition,55Against said proposition,19Void ballots,0PRECINCT NO. 157:19For said proposition,19Void ballots,1PRECINCT NO. 157:1For said proposition,40void ballots,1PRECINCT NO. 158:1For said proposition,20Void ballots,1PRECINCT NO. 159:1For said proposition,46void ballots,1PRECINCT NO. 159:1For said proposition,25Void ballots,1PRECINCT NO. 160:1For said proposition,25Void ballots,1PRECINCT NO. 160:25For said proposition,25Void ballots,1PRECINCT NO. 160:25For said proposition,40Votes40Against said proposition,22Votes23Votes24Votes25For said proposition,22For said proposition,22For said proposition,24For said proposition,24For said proposition,24	For said proposition, Against said proposition, Void ballots,	9		
For said proposition,26votesAgainst said proposition,19votesVoid ballots,0PRECINCT NO. 157:55votesFor said proposition,19votesAgainst said proposition,19votesVoid ballots,1PRECINCT NO. 158:1For said proposition,40votesAgainst said proposition,20votesVoid ballots,1PRECINCT NO. 159:1For said proposition,46votesAgainst said proposition,25votesVoid ballots,1PRECINCT NO. 160:1For said proposition,25votesAgainst said proposition,20votesAgainst said proposition,25votesAgainst said proposition,25votesAgainst said proposition,22votesFor said proposition,22votes	For said proposition, Against said proposition, Void ballots,	23		,
For said proposition,55votesAgainst said proposition,19votesVoid ballots,1PRECINCT NO. 158:40votesFor said proposition,40votesAgainst said proposition,20votesVoid ballots,1PRECINCT NO. 159:1For said proposition,46votesAgainst said proposition,25votesVoid ballots,1PRECINCT NO. 160:1For said proposition,40votesAgainst said proposition,25votesYoid ballots,1PRECINCT NO. 160:22votes	For said proposition, Against said proposition, Void ballots,	19		-
For said proposition,40 votesAgainst said proposition,20 votesVoid ballots,1PRECINCT NO. 159:1For said proposition,46 votesAgainst said proposition,25 votesVoid ballots,1PRECINCT NO. 160:1For said proposition,40 votesAgainst said proposition,22 votes	For said proposition, Against said proposition, Void ballots,	19		
For said proposition,46 votesAgainst said proposition,25 votesVoid ballots,1PRECINCT NO. 160:40 votesAgainst said proposition,22 votes	For said proposition, Against said proposition, Void ballots,	20		
For said proposition, 40 votes Against said proposition, 22 votes	For said proposition, Against said proposition, Void ballots,	25		•
	For said proposition, Against said proposition,	22		

PRECINCT NO. 161: For said proposition, Against said proposition, Void ballots,	29 23 0	votes votes
PRECINCT NO. 162: For said proposition, Against said proposition, Void Ballots,	25 31 0	votes votes
PRECINCT NO. 163: For said proposition, Against said proposition, Void ballots.	40 19 0	votes
PRECINCT NO. 164: For said proposition, Against said proposition, Void ballots.	42 34 0	votes votes
PRECINCT NO. 165: For said proposition, Against said proposition, Void ballots,	61 39 0	votes votes
PRECINCT NO. 166: For said proposition, Against said proposition, Void ballots.	67 27 1	votes votes
PRECINCT NO. 167: For said proposition, Against said proposition, Void ballots,	85 60 0	votes votes
PRECINCT NO. 168: For said proposition, Against said proposition,	63 45	votes votes
Void ballots, PRECINCT NO. 169: For said proposition, Against said proposition,	1 49 39	votes votes
Void ballots, PRECINCT NO. 170: For said proposition, Against said proposition,	0 68 53	votes votes
Void ballots, PRECINCT NO. 171: For said proposition, Against said proposition,	0 .21 43	votes votes
Void ballots, PRECINCT NO. 172: For said proposition, Against said proposition,	1 56 60	votes
Void ballots, PRECINCT NO. 173: For said proposition, Against said proposition,	0 40 40	votes votes
Void ballots, PRECINCT NO. 174: For said proposition, Against' said proposition,	0 48 51	votes votes
Void ballots, PRECINCT NO. 175: For said proposition, Against said proposition,	1 33 41	votes votes
Void ballots, PRECINCT NO. 176: For said proposition, Against said proposition,	2 37 31	votes votes
Void ballots, PRECINCT NO. 177: For said proposition, Against said proposition,	0 42 <b>38</b>	votes votes
Void ballots, PRECINCT NO. 178: For said proposition, Against said proposition,	0 60 55	votes votes
Void ballots, PRECINCT NO. 179: For said proposition, Against said proposition,	0 56 41	votes votes
Void ballots, PRECINCT NO. 180: For said proposition, Against said proposition,	1 33 21	votes votes
Void ballots, PRECINCT NO. 181: For said proposition, Against said proposition,	1 53 33	votes votes
Void ballots, PRECINCT NO. 182: For said proposition, Against said proposition,	0 48 37	votes votes
Void ballots, PRECINCT NO. 183: For said proposition, Against said proposition,	0 38 21	votes votes
Void ballots, PRECINCT NO. 184: For said proposition, Against said proposition,	36 31	votes votes
Void ballots,	0	, 100000

.

•

,

1

, 1<sub>.</sub>,

	PRECINCT NO. 185:			
	For said proposition,	20		
	Against said proposition,	19	votes	
	Void ballots, PRECINCT NO. 186:	0		
	For said proposition.	17	votes	
	Against said proposition.	36	votes	
	Void ballots,	2		
	PRECINCT NO. 187:			
	For said proposition,	41	votes	
	Against said proposition,	27	votes	
	Void ballots,	· 0		
	PRECINCT NO. 188: For said proposition.	38	votes	
	Against said proposition,	35	votes	
	Void ballots,	Ő	voleb	
	PRECINCT NO. 189:			
	For said proposition,	41	votes	
	Against said proposition.	26	votes	
	Void ballots,	0		
	PRECINCT NO. 190:	<b>E m</b>		
	For said proposition, Against said proposition,	57	votes	
	Void ballots,	49 0	votes	
	PRECINCT NO. 191:	Ŭ	•	
	For said proposition,	28	votes	
·• .	Against said proposition,	48	votes	
	Void ballots.	0		
	PRECINCT NO. 192:			
	For said proposition,	31	votes	
	Against said proposition.	27	votes	
	Void ballots,	0		
	PRECINCT NO. 193:			
	For said proposition, Against said proposition,	58 42	votes votes	
	Void ballots,	<u> </u>	VOLES	
	PRECINCT NO. 194:			. •
	For said proposition,	<b>34</b>	votes	
`	Against said proposition.	28	votes	
	Void ballots,	0		
	PRECINCT NO. 195:			
	For said proposition,	40	votes	
	Against said proposition, Void ballots,	53 2	votes	
	PRECINCT NO. 196:	2		
	For said proposition,	. 46	votes	
	Against said proposition.	32	votes	
	Void ballots,	1	•	
	PRECINCT NO. 197:			
	For said proposition,	19	votes	
	Against said proposition, Void ballots,	23	votes	
	PRECINCT NO. 198:	0		
	For said proposition,	36	votes	
	Aga inst said proposition,	27	votes	
	Void ballots,	1		
	PRECINCT NO. 199:			
	For said proposition,	36	votes	
	Against said proposition,	53	votes	
	Void ballots, PRECINCT NO. 200:	l		
	For said proposition.	53	Tratag	
	Against said proposition,	55 66	votes votes	•
	Void ballots.	0	voles	
	PRECINCT NO. 201:			
	For said proposition.	37	votes	
	Against said proposition,	36	votes	
	Void ballots,	. 0		
	PRECINCT NO. 202:			
	For said proposition,	32	votes	
	Against said proposition, Void ballots,	18 0	votes	
	PRECINCT NO. 203:	0		
	For said proposition.	38	votes	
	Against said proposition.	55	votes	
	Void ballots,	. 0		
	PRECINCT NO. 204:			
	For said proposition,	40	votes	
	Against said proposition,	67	votes	
•	Void ballots, PRECINCT NO. 205:	0		
	For said proposition.	27	votes	
	Against said proposition,	26	votes votes	
	Void ballots,	. 0		
	<b>7</b>	-		

That the total number of votes given in said City in favor of said proposition is 12,096, and the total number of votes given against said proposition is 8,924, and the total number of void ballots is 90, and said proposition has not received the vote of two-thirds of all the voters voting on such proposition at said election.

That on the proposition which reads as follows:

"Proposition VII. Shall The City of San Diego incur a bonded indebtedness of \$65,500.00 for the acquisition, construction and completion of a municipal improvement in Balboa Park, in

said City, consisting of the widening and improving of Pershing Drive in said Balboa Park, by the grading and paving of extensions thereto, and the construction of curbs, culverts and catchbasins thereon and therein, and the construction of an extension to the bridge therein?" the vote was, in each of the election precincts defined in said Orfinance No. 11322: PRECINCT NO. 1: For said proposition, 3 votes Against said proposition, 8 votes Void ballots, 0 PRECINCT NO. 2: NCT NO. 2:For said proposition,47 votesAgainst said proposition,67 votesVoid ballots,0 NCT NO. 3: For said proposition, 24 votes Against said proposition, 36 votes Void ballots. 0 PRECINCT NO. 3: PRECINCT NO. 4: For said proposition, 29 votes Against said proposition, 43 votes Void ballots, 0 PRECINCT NO. 5: For said proposition, 59 votes Against said proposition, 59 votes Void ballots, 0 ICT NO. 6: For said proposition, 64 Against said proposition, 99 Void ballots, 1 PRECINCT NO. 6: votes votes PRECINCT NO. 7: For said proposition, 88 votes Against said proposition, 124 votes Void ballots, 3 NCT NO. 8: Void Dallots, ICT NO. 8: For said proposition, 66 votes Against said proposition, 77 votes Void ballots, 0 PRECINCT NO. 8: PRECINCT NO. 9: For said proposition, 37 Against said proposition, 52 Void ballots 0 votes votes Void ballots. NCT NO. 10: For said proposition, 59 Against said proposition, 80 Void ballots, 0 PRECINCT NO. 10: votes votes ICT NO. 11: For said proposition, 30 Against said proposition, 56 Void ballots, 1 PRECINCT NO. 11: votes votes PRECINCT NO. 12: For said proposition, 92 Against said proposition, 12 Void ballots votes votes Void ballots, ICT NO. 13: For said proposition, 98 Against said proposition, 38 Void ballots, 1 PRECINCT NO. 13: votes votes NCT NO. 14: For said proposition, 107 Against said proposition, 78 Weid ballots 0 PRECINCT NO. 14: votes votes PRECINCT NO. 15: For said proposition, 47 Against said proposition, 66 votes votes

Void ballots,	1	
PRECINCT NO. 16:	<i>c</i>	
For said proposition,	6	votes
Against said proposition,	13	votes
Void ballots,	_ <b>O</b>	
PRECINCT NO. 17:		
For said proposition,	71	votes
Against said proposition,	. 55	votes
Void ballots,	: <b>0</b>	
PRECINCT NO. 18:	. –	
For said proposition,	43	votes
Against said proposition,	-51	vo te s
Void ballots,	<u></u> 0	
PRECINCT NO. 19:		
For said proposition,	· 40	votes
Against said proposition,	58	votes
Void ballots,	0	•
PRECINCT NO. 20:		
For said proposition,	41	votes
Against said proposition,	49	vo te s
Void ballots,	<u>,</u> 0	
PRECINCT NO. 21:		
For said proposition,	- 54	votes
Against said proposition,	80	votes
Void ballots,	1	
PRECINCT NO. 22:		
For said proposition,	68	votes
Against said proposition,	61	votes
Void ballots,	0	

.

.

·			
	PFECINCT NO. 23: For said proposition, Against said proposition,	61 71	votes votes
	Void ballots, PRECINCT NO. 24:	· 1 73	votes
	For s <b>a</b> id p <b>r</b> oposition, Against said proposition, Void ballots, PRECINCT NO. 25:	86	votes
	For said proposition, Against said proposition, Void ballots,	87 43 0	votes votes
	PRECINCT NO. 26: For said proposition, Against said proposition, Void ballots,	78 56 0	votes votes
	PRECINCT NO. 27: For said proposition, Against said proposition,	75 52	votes votes
	Void ballots, PRECINCT NO. 28: For said proposition, Against said proposition,	0 59 48	votes
	Void ballots, PRECINCT NO. 29: For said proposition,	1 45	votes
	Against said proposition, Void ballots, PRECINCT NO. 30: For said proposition,	39 0 73	votes
	Against said proposition, Void ballots, PRECINCT NO. 31:	71 0	votes
	For said proposition, Against said proposition, Void ballots, PRECINCT NO. 32:	83 39 0	votes votes
	For said proposition, Against said proposition, Void ballots.	76 78 0	votes votes
	PRECINCT NO. 33: For said proposition, Against said proposition, Void ballots,	57 60 1	votes votes
	PRECINCT NO. 34: For said proposition, Against said proposition, Void ballots.	75 62 0	votes votes
	PRECINCT NO. 35: For said proposition, Against said proposition,	9 <b>2</b> 70	votes votes
	Void ballots, PRECINCT NO. 36: For said proposition, Against said proposition,	6 47 62	votes votes
	Void ballots, PRECINCT NO. 37: For said proposition, Against said proposition,	1 83 88	votes votes
	Void ballots, PRECINCT NO. 38: For said proposition,	1 43	votes
	Against said proposition, Void ballots, PRECINCT NO. 39: For said proposition,	50 0 27	votes
	Against said proposition, Void ballots, PRECINCT NO. 40:	65 1	votes
	For said proposition, Against said proposition, Void ballots, PRECINCT NO. 41:	67 56 0	votes v <b>o</b> tes
	For said proposition, Against said proposition, Void ballots,	99 59 0	votes votes
	PRECINCT NO. 42: For said proposition, Against said proposition, Void ballots,	62 50 2	votes votes
	PRECINCT NO. 43: For said proposition, Against said proposition, Void ballots,	8 <b>7</b> 60 0	votes votes
	PRECINCT NO. 44: For said proposition, Against said proposition,	91 50	votes votes
	Void ballots, PRECINCT NO. 45: For said proposition, Against said proposition,	1 92 34	votes votes
	Void ballots, PRECINCT NO. 46: For said proposition,	0 68	votes
	Against said proposition, Void ballots,	35 0	votes
·	je se		

'

•

, · ·

.

,

ECINCT NO. 47: For said proposition, 36 Void ballots, 0 ECINCT NO. 48: For said proposition, 52 Against said proposition, 41 Void ballots, 1 SCINCT NO. 49: For said proposition, 77 Against said proposition, 48 Void ballots, 1 SCINCT NO. 50: For said proposition, 59 Against said proposition, 34 Void ballots, 0 SCINCT NO. 51: For said proposition, 36 Against said proposition, 46 Void ballots, 0 SCINCT NO. 52: For said proposition, 49 Against said proposition, 46 Void ballots, 0 SCINCT NO. 52: For said proposition, 49 Against said proposition, 56 Void ballots, 0 SCINCT NO. 52: For said proposition, 56 Void ballots, 0 SCINCT NO. 53: For said proposition, 56 Void ballots, 0 CINCT NO. 55: For said proposition, 56 CINCT NO. 55: For said proposition, 40 Against said proposition, 56 Void ballots, 0 CINCT NO. 55: For said proposition, 40 Against said proposition, 51 Void ballots, 0 CINCT NO. 55: For said proposition, 40 Against said proposition, 51 Void ballots, 0 CINCT NO. 56: For said proposition, 40 Against said proposition, 54 Void ballots, 0 CINCT NO. 56: For said proposition, 54 Void ballots, 0 CINCT NO. 56: For said proposition, 45 Against said proposition, 54 Void ballots, 0 CINCT NO. 56: For said proposition, 45 Against said proposition, 45 Against said proposition, 45 Void ballots, 0 CINCT NO. 56: For said proposition, 45 Noid ballots, 0 CINCT NO. 59: For said proposition, 45 Void ballots, 0 CINCT NO. 69: For said proposition, 45 Void ballots, 0 NUNCT NO. 61: For said proposition, 54 Void ballots, 0 INCT NO. 62: For said proposition, 54 Void ballots, 0 INCT NO. 62: For said proposition, 54 Void ballots, 0 INCT NO. 62: For said proposition, 54 Void ballots, 0 INCT NO. 62: For said proposition, 54 Void ballots, 0 INCT NO. 62: For said proposition, 54 Void ballots, 0 INCT NO. 62: For said proposition, 54 Void ballots, 0 INCT NO. 62: For said proposition, 54 Void ballots, 0 INCT NO. 62: For said proposition, 54 Void ba PRECINCT NO. 47: votes votes PFECINCT NO. 48: votes votes PRECINCT NO. 49: votes votes PRECINCT NO. 50: votes votes PRECINCT NO. 51: votes votes PRECINCT NO. 52: votes votes PRECINCT NO. 53: votes votes PRECINCT NO. 54: votes votes PRECINCT NO. 55: votes votes PRECINCT NO. 56: votes votes PRECINCT NO. 57: votes votes PRECINCT NO. 58: votes votes PRECINCT NO. 59: votes votes PRECINCT NO. 60: votes votes PRECINCT NO. 61: votes votes For said proposition, 52 Against said proposition, 49 Void ballots, 0 ICT NO. 63: PRECINCT NO. 62: votes votes PRECINCT NO. 63: For said proposition, 68 Against said proposition, 46 votes votes Void ballots. 1

PRECINCT NO. 64:	·		
For said proposition,	66	votes	
Against said proposition,	<b>4</b> 8	votes	
Void ballots.	· 0		
PRECINCT NO. 65:			
For said proposition,	52	votes	
Against said proposition.	47	votes	
Void ballots	· 0		
PRECINCT NO. 66:		•	
For said proposition,	58	votes	
Against said proposition,	63	votes	
Void ballots,	. 2	10000	
PRECINCT NO. 67:	: -		
For said proposition,	78	votes	
Against said proposition.	67	votes	
Void ballots	. 0	100000	
PRECINCT NO. 68:			
For said proposition.	65	votes	
Against said proposition,	81	votes	
Void ballots,	. 0	VOUCD	
PRECINCT NO. 69:			
For said proposition,	92	votes	
Against said proposition.	72	votes	
Void ballots.	. 1	VOUGS	
PRECINCT NO. 70:	·	-	
For said proposition,	45	votes	
Against said proposition,	32	votes	
* Noid ballots,		10000	
	. 0		

PRECINCT NO. 71: For said proposition, Against said proposition, Void ballots,	46 46 2	votes votes	
PRECINCT NO. 72: For said proposition, Against said proposition, Void ballots,	105 73 2	votes votes	
PRECINCT NO. 73: For said proposition, Against said proposition, Void ballots, DEFOINCT NO. 74.	52 82 . 0	votes votes	
PRECINCT NO. 74: For said proposition, Against said proposition, Void ballots, PRECINCT NO. 75:	50 45 0	votes votes	
For said proposition, Against said proposition, Void ballots, PRECINCT NO. 76:	66 47 . 0	votes votes	
For said proposition, Against said proposition, Void ballots, PRECINCT NO. 77:	86 51 0	votes votes	
For said proposition, Against said proposition, Void ballots, PRECINCT NO. 78:	49 41 0	votes votes	
For said proposition, Against said proposition, Void ballots, PRECINCT NO. 79:	58 4 <b>4</b> . 0	votes votes	
For said proposition, Against said proposition, Void ballots, PRECINCT NO. 80:	52 37 2	votes votes	
For said proposition, Against said proposition, Void ballots, PRECINCT NO. 81:	43 29 0	votes votes	
For said proposition, Against said proposition, Void ballots, PRECINCT NO. 82: For said proposition	36 42 0	votes votes	
For said proposition, Against said proposition, Void ballots, PRECINCT NO. 83: For said proposition.	81 53 1 77	votes votes	
Against said proposition, Void ballots, PRECINCT NO. 84: For said proposition,	75 . 1 .54	votes	
Against said proposition, Void ballots, PRECINCT NO. 85: For said <b>propo</b> sition,	47 0 64	votes	
Against said proposition, Void ballots, PRECINCT NO. 86: For said proposition,	63 0 99	votes votes	
Aga inst said proposition, Void ballots, PRECINCT NO. 87: For said proposition,	28 0 140	votes	
Against said proposition, Void ballots, PRECINCT NO. 88: For said proposition,	42 1 144	votes votes	
Against said proposition, Void ballots, PRECINCT NO. 89: For said proposition, Against said proposition,	38 1 86 36	votes votes votes	
Void ballots, PRECINCT NO. 90: For said proposition, Against said proposition,	94 33	votes	
Void ballots, PRECINCT NO. 91: For said proposition, Against said proposition,	0 91 42	votes	
Void ballots, PRECINCT NO. 92: For said proposition, Against said proposition.	0 130 37	votes votes	
Void ballots, PRECINCT NO. 93: For said proposition, Against said proposition, Void ballots	© 110 41	votes votes	
Void ballots, PRECINCT NO. 94: For said proposition, Against said proposition, Void ballots,	0 119 41 0	votes votes	
	^ U		

•

:

1

and the second second

210

PRECINCT NO. 95: For said proposition, Against said proposition, Void ballots,	59 40 0	votes votes
PRECINCT NO. 96: For said proposition, Against said proposition, Void ballots,	61 61 1	votes votes
PRECINCT NO. 97: For said proposition, Against said proposition, Void ballots,	35 46 0	votes
PRECINCT NO. 98: For said proposition, Against said proposition, Void ballots,	52 43 0	votes votes
PRECINCT NO. 99: For said proposition, Against said proposition, Void ballots, PRECINCT NO. 100:	66 36 4	votes votes
For said proposition, Against said proposition, Void ballots, PRECINCT NO. 101:	42 45 1	votes votes
For said proposition, Against said proposition, Void ballots, PRECINCT NO. 102:	47 70 0	votes votes
For said proposition, Against said proposition, Void ballots, PRECINCT NO. 103:	57 61 1	votes votes
For said proposition, Against said proposition, Void ballots, PRECINCT NO. 104:	43 54 0	votes votes
For said proposition, Against said proposition, Void ballots, PRECINCT NO. 105:	76 51 1	votes votes
For said proposition, Against said proposition, Void ballots, PRECINCT NO. 106:	83 59 0	votes votes
For said proposition, Against said proposition, Void ballots, PRECINCT NO. 107:	138 60 0	votes votes
For said proposition, Against said proposition, Void ballots, PRECINCT NO. 108:	86 36 0	votes votes
For said proposition, Against said proposition, Void ballots, PRECINCT NO. 109:	6 <b>2</b> 33 0	votes votes
For said proposition, Against said proposition, Void ballots, PRECINCT NO. 110:	113 35 0	votes votes
For said proposition, Against said proposition, Void ballots, PRECINCT NO. 111:	119 41 0	votes votes
For said proposition, Against said proposition, Void ballots, PFECINCT NO. 112:	100 67 0	votes votes
For said proposition, Against said proposition, Void ballots, PRECINCT NO. 113:	94 84 1	votes votes
For said proposition, Against said proposition, Void ballots, PRECINCT NO. 114:	47 68 1	votes votes
For said proposition, Against said proposition, Void ballots, PRECINCT NO. 115:	39 56 0	votes votes
For said proposition, Against said proposition, Void ballots, PRECINCT NO. 116:	61 68 0	votes votes
For said proposition, Against said proposition, Void ballots, PRECINCT NO. 117:	57 64 2	votes votes
For said proposition, Against said proposition, Void ballots, PRECINCT NO. 118:	60 82 0	votes votes
For said proposition, Against said proposition, Void ballots,	52 70 2	votes votes

: ; ; ;

1.2

- 7 - T

211

•

		·····
PRECINCT NO. 119: For said proposition, Against said proposition, Void ballots,		rotes rotes
PRECINCT NO. 120: For said proposition, Against said proposition, Void ballots.		rotes rotes
PRECINCT NO. 121: For said proposition, Against said proposition, Void ballots.		rotes rotes
PRECINCT NO. 122: For said proposition, Against said proposition, Void ballots.		otes
PRECINCT NO. 123: For said proposition, Against said proposition, Void ballots,		otes otes
PRECINCT NO. 124: For said proposition, Against said proposition, Void ballots,		otes otes
PRECINCT NO. 125: For said proposition, Against said proposition, Void ballots,		otes otes
PRECINCT NO. 125: For said proposition, Against said proposition, Void ballots,		otes otes
PRECINCT NO. 127: For said proposition, Against said proposition, Void ballots,	-	otes otes
PRECINCT NO. 128: For said proposition, Against said proposition, Void ballots,		otes otes
PRECINCT NO. 129: For said proposition, Against said proposition, Void ballots, PRECINCT NO. 130:		otes otes
For said proposition, Against said p <b>r</b> oposition, Void ballots,		otes otes
PRECINCT NO. 131: For said proposition, Against said proposition, Void ballots, PRECINCT NO. 132:	-	otes
For said proposition, Against said proposition, Void ballots, PRECINCT NO. 133:		otes
For said proposition, Against said proposition, Void ballots, PRECINCT NO. 134:		otes
For said proposition, Against said proposition, Void ballots, PRECINCT NO. 135:		otes otes
For said proposition, Against said proposition, Void ballots, PRECINCT NO. 136:		otes otes
For said proposition, Against said proposition, Void ballots, PRECINCT NO. 137:		otes otes
For said proposition, Against said proposition, Void ballots, PRECINCT NO. 138:		otes
For said proposition, Against said proposition, Void ballots, PRECINCT NO. 139:		otes otes
For said proposition, Against said proposition, Void ballots, PRECINCT NO. 140:	_	otes
For said proposition, Against said proposition, Void ballots, PRECINCT NO. 141:	-	tes tes
For said proposition, Against said proposition, Void ballots, PRECINCT NO. 142:	_	tes otes
For said proposition, Against said proposition, Void ballots,		tes

· · ·

PRECINCT NO. 143: For said proposition, Against said proposition, Void ballots.	96 50 5	votes votes	
PRECINCT NO. 144: For said proposition, Against said proposition, Void ballots.	73 38 1	votes votes	
PRECINCT NO. 145: For said proposition, Against said proposition, Void ballots,	106 54 0	votes votes	
PRECINCT NO. 146: For said proposition, Against said proposition, Void ballots,	83 40 0	votes votes	
PRECINCT NO. 147: For said proposition, Against said proposition, Void ballots, PRECINCT NO. 148:	93 53 1	vote s vote s	
For said proposition, Against said proposition, Void ballots, PRECINCT NO. 149:	62 79 1	votes votes	
For said proposition, Against said proposition, Void ballots, PRECINCT NO. 150:	50 26 1	votes votes	
For said proposition, Against said proposition, Void ballots, PRECINCT NO. 151:	36 29 0	votes votes	
For said proposition, Against said proposition, Void ballots, PRECINCT NO. 152:	52 39 0	votes votes	
For said proposition, Against said proposition, Void ballots, PRECINCT NO. 153:	26 8 0	votes votes	
For said proposition, Agaiast said proposition, Void ballots, PRECINCT NO. 154:	40 15 0	votes votes	
For said proposition, Against said proposition, Void ballots, PRECINCT NO. 155:	32 8 0	votes votes	
For said proposition, Against said proposition, Void ballots, PRECINCT NO. 156:	27 25 0	votes votes	•
For said proposition, Against said proposition, Void ballots, PRECINCT NO. 157:	30 16 0	votes votes	
For said proposition, Against said proposition, Void ballots, PRECINCT NO. 158:	51 24 1	votes votes	
For said proposition, Against said proposition, Void ballots, PRECINCT NO. 159:	42 19 1	votes votes	
For said proposition, Against said proposition, Void ballots, PRECINCT NO. 160:	44 25 1	votes votes	
For said proposition, Against said proposition, Void ballots, PRECINCT NO. 161:	42 23 0	votes votes	• •
For said proposition, Against said proposition, Void ballots, PRECINCT NO. 162:	25 24 0	votes votes	
For said proposition, Against said proposition, Void ballots, PRECINCT NO. 163:	27 28 0	votes votes	
For said proposition, Against said proposition, Void ballots, PRECINCT NO. 164:	36 28 0	votes votes	
For said proposition, Against said proposition, Void ballots, PRECINCT NO. 165:	40 36 0	votes votes	
For said proposition, Against said proposition, Void ballots, PRECINCT NO. 166:	54 42 0	votes votes	
For said proposition, Against said proposition, Void ballots,	60 34 . 1	votes votes	

가지 아이가 있는

PRECINCT NO. 167:	· ·		
For said proposition, Against said proposition,	<b>7</b> 5 63	votes votes	
Void ballots, PRECINCT NO. 168:	× 0		
For said proposition,	52	votes	
Against said proposition, Void ballots,	<b>5</b> 6		
PRECINCT NO. 169:	. <b>1</b>		
For said proposition, Against said proposition.	42 45		
Void ballots	45 0	votes	
PRECINCT NO. 170: For said proposition,	64	votes	
Against said proposition.	60		
Void ballots, PRECINCT NO. 171:	. 0		
For said proposition,	- 24		
Against said proposition, Void ballots,	41 1	votes	
PRECINCT NO. 172: For said proposition,			
Against said proposition	52 59	votes votes	
Void vallots, PRECINCT NO. 173:	0		
For said proposition.	39	votes	
Against said proposition, Void ballots,	40 0'	votes	
PRECINCT NO. 174:	. 0*		
For said proposition, Against said proposition,	36 63	votes	
Void ballots.	1	votes	
PRECINCT NO. 175: For said proposition.	29	votes	
Against said proposition,	46	votes	
Void ballots, PRECINCT NO. 176:	2		
For said proposition,	36	votes	
Against said proposition, Void ballots,	33 0	votes	
PRECINCT NO. 177:	. ,		
For said proposition, Against said proposition,	45 37	votes votes	
Void ballots, PRECINCT NO. 178:	Ó		
For said proposition.	53	votes	
Against said proposition, Void ballots,	59 <sup>.</sup> 0	votes	
PRECINCT NO. 179:	· •		
For said proposition, Against said proposition.	50 43	votes votes	
Void ballots	10	00005	
PRECINCT NO. 180: For said proposition,	32	votes	
Against said proposition, Void ballots,	29	votes	
PRECINCT NO. 181:	<b>1</b>		
For said proposition, Against said proposition,	45		
Void ballots.	44 0	votes	
PRECINCT NO. 182: For said proposition,			
Against said proposition.	<b>43</b> 40	votes votes	
Void ballots, PFECINCT NO. 183:	. 0		
For said proposition.	40	votes	
Against said proposition, Void ballots,	20 0	votes	
PFECINCT NO. 184:			
For said proposition, Against said proposition,	28 36	votes votes	
Void ballots, OPRECINCT NO. 185:	Ō		
For said proposition.	19	votes	
Against said proposition, Void ballots,	20	votes	
PRECINCT NO. 186:	• 0		
For said proposition, Against said proposition,	20 31	votes	
Void ballots.	2	votes	
PRECINCT NO. 187: For said proposition,	32	votes	
Against said proposition.	33	votes	
Void ballots, PRECINCT NO. 188:	· 0 <sub>.</sub>		
For said proposition.		votes	
Against said proposition, Void ballots,	39 0	votes	
PRECINCT NO. 189: For said proposition,	. ,		
Against said proposition.	$\begin{array}{c} 44\\ 25\end{array}$	votes votes	
Void ballots, PRECINCT NO. 190:	Ō		
For said proposition.	53	votes	
Against said proposition, Void ballots,	46	votes	
······································	U U		

and the second second

.

4,

÷.,.

1 25.4

PRECINCT NO. 191:	•		
For said proposition.	31	votes	
Against said proposition,	40	votes	
Void ballots,	· 0		
PRECINCT NO. 192:			
For said proposition,	22	votes	
Against said proposition,	. 35	votes	
Void ballots, PRECINCT NO. 193:	0		
For said proposition,	57	votes	
Against said proposition,	42	votes	
Void ballots.		VUILES	
PRECINCT NO. 194:	· · · · ·		
For said proposition.	34	votes	
Against said proposition.	36	votes	
Void ballots	. 0		
PRECINCT NO. 195:	· ·		
For said proposition,	30	votes	
Against said proposition,	62	votes	
Void ballots,	. 2		
PRECINCT NO. 196:	 		
For said proposition, Against said proposition.	· 41	votes	
Void ballots.	35 . 1	votes	
PRECINCT NO. 197:	· <u> </u>		
For said proposition.	12	votes	
Against said proposition.	29	votes	
Void ballotsk	. 0		
PRECINCT NO. 198:			
For said proposition,	35	votes	
Against said proposition,	27	votes	
Void ballots,	1		
PRECINCT NO. 199:			
For said proposition, Against said proposition,	<b>3</b> 2 58	votes	
Void ballots,	1	votes	
PRECINCT NO. 200:	<u>т</u>		
For said proposition.	43	votes	
Against said proposition.	72	votes	
Void ballots,	. 0		
PRECINCT NO. 201:	: .		
For said proposition,	34	votes	
Against said proposition,	36	votes	
Void ballots,	. 0		
PRECINCT NO. 202:			
For said proposition, Against said proposition.	26 25	votes	
Void ballots,	. 0	votes	
PRECINCT NO. 203:			
For said proposition.	<b>4</b> 0	votes	
Against said proposition.	53	votes	
Void ballots,	· 0 `		
PRECINCT NO. 204:	•		
For said proposition,	39	votes	
Against said proposition,	69	votes	
Void ballots, PRECINCT NO. 205:	· 0		
For said proposition,	23	***	
Against said proposition,	20 30	votes votes	
Void ballets,	. 0	100	

That the total number of votes given in said City in favor of said proposition is 11,621 , and the total number of votes given against said proposition is 9,446 , and the total number of void ballots is 90 , and said proposition has not received the vote of two-thirds of all the voters voting on such proposition at said election.

That on the proposition which reads as follows:

ation of a water system the ref of the fairways and greens the struction of a municipal club	for the improvement of Balboa Park, in said City, by the construction and installation therein of an eighteen-hole Golf Course, including the install- ation of a water system therefor, and the grassing of the fairways and greens thereon, and the con- struction of a municipal club house thereon?" ch of the election precincts defined in said Ordinance No. 11322:				
PRECINCT NO. 1:					
For seid proposition					
For said proposition, Against said proposition,	5				
Void ballots,	0	VULES			
PRECINCT NO. 2:	0				
PRECINCT NO. 2: For said proposition, Against said proposition,	41	votes			
Against said proposition		votes			
Void ballots.	· 0				
PRECINCT NO. 3:	Ŭ				
For said proposition	23	votes			
Against said proposition	36	votes			
Void ballots	Ō				
Void ballots, PRECINCT NO. 4:	•				
	24	votes			
Against said proposition,	45	VOTES			

.

PRECINCT NO. 5: For said proposition, Against said proposition, Void ballots,	38 80 0	votes votes		
PRECINCT NO. 6: For said proposition, Against said proposition, Void ballots,	47 111 1	votes votes		
PRECINCT NO. 7: For said proposition, Against said proposition, Void ballots,	58 147 3	votes votes		
PRECINCT NO. 8: For said proposition, Against said proposition, Void ballots,	50 86 . 0	votes votes		
PRECINCT NO. 9: For said proposition, Against said proposition, Void ballots,	26 61 . 0	votes votes		
PRECINCT NO. 10: For said proposition, Against said proposition, Void ballots,	45 96 0	votes votes		
PRECINCT NO. 11: For said proposition, Against said proposition, Void ballots,	21 63 1	vo te s vo te s		
PRECINCT NO. 12: For said proposition, Against said proposition, Void ballots,	12 87 0	votes	·	
PRECINCT NO. 13: For said proposition, Against said proposition, Void ballots,	81 53 1	votes votes		
PRECINCT NO. 14: For said proposition, Against said proposition, Void ballots,	102 80 0	votes votes		
PRECINCT NO. 15: For said proposition, Against said proposition, Void ballots,	34 82 1	votes votes		
PRECINCT NO. 16: For said proposition, Against said proposition, Void ballots,	5 15 0	votes votes		
PRECINCT NO. 17: For said proposition, Against said proposition, Void ballots,	46 76 0	votes votes		
PRECINCT NO. 18: For said proposition, Against said proposition, Void ballots,	24 70 0	votes votes		
PRECINCT NO. 19: For said proposition, Against said proposition, Void ballots,	24 77 0	votes votes		
PRECINCT NO. 20: For said proposition, Against said proposition, Void ballots,	22 70 0	votes votes		
PRECINCT NO. 21: For said proposition, Against said proposition, Void ballots,	41 92 1	votes votes		
PRECINCT NO. 22: For said proposition, Against said proposition, Void ballots, PRECINCT NO. 23:	35 90 0	votes votes		<b>*</b>
For said proposition, Against said proposition, Void ballots, PRECINCT NO. 24:	24 102 1	votes votes		
For said proposition, Against said proposition, Void ballots, PRECINCT NO. 25:	36 115 0	votes votes		
For said proposition, Against said proposition, Void ballots, PRECINCT NO. 26:	55 70 0	votes votes		
For said proposition, Against said proposition, Void ballots, PRECINCT NO. 27:	41 88 0	votes votes		
For said proposition, Against said proposition, Void ballots, PRECINCT NO. 28:	31 91 0	votes votes		
For said proposition, Against said proposition, Void ballots,	33 64 1	votes votes		

PRECINCT NO. 29: For said proposition, Against said proposition, Void ballots,	25 55 0	votes votes	
PRECINCT NO. 30: For said proposition, Against said proposition, Void ballots,	37 99 0	votes votes	
PRECINCT NO. 31: For said proposition, Against said proposition, Void ballots, PRECINCT.NO. 32:	49 70 0	votes votes	
FACINCT.NO. 52: For said proposition, Against said proposition, Void ballots, PRECINCT NO. 33:	52 101 <b>D</b>	votes vo <b>te</b> s	
For said proposition, Against said proposition, Void ballots, PRECINCT NO. 34:	21 90 1	votes	
For said proposition, Against said proposition, Void ballots, PRECINCT NO. 35:	41 96 0	votes votes	
For said proposition, Against said proposition, Void ballots, PRECINCT NO. 36:	37 123 6	votes	
For said proposition, Against said proposition, Void ballots, PRECINCT NO. 37:	12 87 1	votes votes	
For said proposition, Against said proposition, Void ballots, PRECINCT NO. 38:	46 121 1	votes votes	
FRECINCI NO. 50. For said proposition, Against said proposition, Void ballots, PRECINCT NO. 39:	27 65 0	votes votes	
For said proposition, Against said proposition, Void ballots, PRECINCT NO. 40:	20 71 1	votes votes	
For said proposition, Against said proposition, Void ballots, PRECINCT NO. 41:	45 74 0	votes votes	
For said proposition, Against said proposition, Void ballots, PRECINCT NO. 42:	45 100 0	votes votes	
For said proposition, Against said proposition, Void ballots, PFECINCT NO. 43:	16 96 2	votes	.•
For said proposition, Against said proposition, Void ballots, PRECINCT NO. 44:	50 93 0	votes votes	
For said proposition, Against said proposition, Void ballots, PRECINCT NO. 45:	51 85 1	votes votes	
For said proposition, Against said proposition, Void ballots, PRECINCT NO. 46:	37 83 0	votes votes	
For said proposition, Against said <b>pr</b> oposition, Void ballots, PRECINCT NO. 47:	41 59 0	votes votes	
For said proposition, Against said proposition, Void ballots, PRECINCT NO. 48:	52 67 0	votes votes	
For said proposition, Against said proposition, Void ballots, PRECINCT NO. 49:	26 65 1	votes votes	
For said proposition, Against said proposition, Void ballots, PRECINCT NO.50:	50 74 1	votes votes	
For said proposition, Against said proposition, Void ballots, PRECINCT NO. 51:	43 51 0	votes votes	·
For said proposition, Against said proposition, Void ballots, PRECINCT NO. 52:	21 56 0	votes votes	
For said proposition, Against said proposition, Void ballots,	38 64 0	votes votes	

¥

.

ſ

、 			
PRECINCT NO. 53: For said proposition, Against said proposition, Void ballots,	29 59 0	votes votes	
PRECINCT NO. 54: For said proposition, Against said proposition, Void ballots,	28 65 0	votes votes	
PRECINCT NO. 55: For said proposition, Against said proposition, Void ballots,	29 67 0	votes votes	
PRECINCT NO. 56: For said proposition, Against said proposition, Void ballots,	32 70 1	votes votes	
PRECINCT NO. 57: For said proposition, Against said proposition, Void ballots,	22 71 0	votes votes	
PRECINCT NO. 58: For said proposition, Against said proposition, Void ballots,	24 24 0	votes votes	
PRECINCT NO. 59: For said proposition, Against said proposition, Void ballots,	45 69 0	votes votes	
PRECINCT NO. 60: For said proposition, Against said proposition, Void ballots,	59 87 0	votes votes	
PRECINCT NO. 61: For said proposition, Against said proposition, Void ballots,	38 79 0	votes votes	
PRECINCT NO. 62: For said proposition, Against said proposition, Void ballots,	34 59 0	votes votes	
PRECINCT NO. 63: For said proposition, Against said proposition, Void ballots,	55 56 1	vo tes vo tes	
PRECINCT NO. 64: For said proposition, Against said proposition, Void ballots,	64 50 0	votes votes	
PRECINCT NO. 65: For said proposition, Against said proposition, Void ballots,	50 52 0	votes votes	
PRECINCT NO. 66: For said proposition, Against said proposition, Void ballots,	62 41 2	votes votes	
PRECINCT NO. 67: For said proposition, Against said proposition, Void ballots,	64 73 0	votes votes	
PRECINCT NO. 68: For said proposition, Against said proposition, Void ballots,	59 85 0	votes votes	
PRECINCT NO. 69: For said proposition, Against said proposition, Void ballots, PRECINCT NO. 70:	89 73 1	votes votes	
For said proposition, Against said proposition, Void ballots, PRECINCT NO. 71:	30 46 0	votes votes	
For said proposition, Against said proposition, Void ballots, PRECINCT NO. 72:	36 62 2	votes votes	
For said proposition, Against said proposition, Void ballots, PRECINCT NO. 73:	79 94 2	votes votes	
For said proposition, Against said proposition, Void ballots, PRECINCT NO. 74:	45 85 0	votes votes	
For said proposition, Against said proposition, Void ballots, PRECINCT NO. 75:	53 41 0	votes votes	
For said proposition, Against said proposition, Void ballots, PRECINCT NO. 76:	60 53 0	votes votes	
For said proposition, Against said proposition, Void ballots,	77 64 . 0	votes votes	

l A	CT NO. 77: For said proposition, Against said proposition, Void ballots.	44 47 0	votes votes	
PRECIN( H P V	CT NO. 78: For said proposition, Against said proposition, Void ballots.	48 54 0	votes votes	
F F V	CT NO. 79: For said proposition, Against said proposition, Void ballots,	45 42 2	votes votes	
. 1 . 1 . 1 . 1	CT NO. 80: Nor said proposition, gainst said proposition, Noid ballots,	24 39 0	votes votes	
H ني ۲	CT NO. 81: For said proposition, Against said proposition, Void ballots, CT NO. 82:	21 52 0	votes votes	
F F V	For said proposition, gainst said proposition, Void ballots, CT NO. 83:	67 34 1	votes votes	
H A V	For said proposition, gainst said proposition, Void ballots, CT NO. 84:	57 95 1	votes votes	
E £ V	or said proposition, gainst said proposition, Void ballots, CT NO. 85:	39 61 0	votes votes	
A V PRECIN(	or said proposition, gainst said proposition, Void ballots, MT NO. 86:	27 96 0	votes votes	
A V PRECIN (	or said proposition, gainst said proposition, foid ballots, XT NO. 87:	58 60 0	votes votes	
A V PRECIN(	for said proposition, gainst said proposition, Void ballots, NT NO. 88:	67 106 1	votes	
A V PRECINC	or said proposition, gainst said proposition, Void ballots, XT NO. 89:	85 87 1 38	votes votes	
A V PRECINC	or said proposition, gainst said proposition, oid ballots, T NO. 90: or said proposition,	58 74 1 50	votes votes votes	
A V PRECINO	gainst said proposition, oid tallots, T NO. 91: or said proposition.	69 0 45	votes	
A V PRECINC	gainst said proposition, oid ballots, T NO. 92: or said proposition.	82 0	votes	
A V PRECINC F	gainst said proposition, oid ballots. T NO. 93: or said proposition.	93 0 60	votes	
V PRECINC F	gainst said proposition, oid ballots, T NO. 94: or said proposition,	77 0 64	votes	
V PRECINC F	gainst said proposition, oid ballots, T NO. 95: or said proposition,	87 0 28	votes	
V PRECINC F	gainst said proposition, oid ballots, T NO. 96: or said proposition,	71 0 : . 31	votes	
V PRECINC F	gainst said proposition, oid ballots, T NO. 97: or said proposition,	92 1 17	votes	
V PRECINC F	gainst said proposition, oid ballots, T NO. 98: or said proposition, cainst said proposition	66 D 28	votes	
V PRECINC F	gainst said proposition, oid ballots, T NO. 99: or said proposition, gainst said proposition,	63 0 18 70	votes votes votes	
V PRECINC F	gainst said proposition, oid ballots, T NO. 100: or said proposition, gainst said proposition,	70 4 21 61	votes votes votes	
v	oid ballots,	· 1	10100	

All and a second

,, J 219

• •

·· · · · ·

:

PRECINCT NO. 101: For said proposition, Against said proposition, Void ballots	18 99 0	votes votes
Void ballots, PRECINCT NO. 102: For said proposition, Against said proposition, Void ballots,	24 87 1	votes votes
PRECINCT NO. 103: For said proposition, Against said proposition, Void ballots,	18 73 0	votes
PRECINCT NO. 104: For said proposition, Against said proposition, Void ballots,	31 93 1	votes votes
PRECINCT NO. 105: For said proposition, Against said proposition, Void ballots,	33 99 0	votes votes
PRECINCT NO. 106: For said proposition, Against said proposition, Void ballots, PRECINCT NO. 107:	82 107 0	votes
For said proposition, Against said proposition, Void ballots, PRECINCT NO. 108:	49 62 0	votes
For said proposition, Against said proposition, Void ballots, PRECINCT NO. 109:	28 58 0	votes votes
For said proposition, Against said proposition, Void ballots, PRECINCT NO. 110:	55 78 0	votes votes
For said proposition, Against said proposition, Void ballots, PRECINCT NO. 111:	82 72 0	votes votes
For said proposition, Against said proposition, Void ballots, PRECINCT NO. 112:	84 85 0	votes votes
For said proposition, Against said proposition, Void ballots, PRECINCT NO. 113:	71 100 1	votes votes
For said proposition, Against said proposition, Void ballots, PRECINCT NO. 114:	30 85 1	votes votes
For said proposition, Against said proposition, Void ballots, PRECINCT NO. 115:	21 72 0	votes
For said proposition, Against said proposition, Void ballots, PRECINCT NO. 116:	42 83 0	votes votes
For said proposition, Against said proposition, Void ballots, PRECINCT NO. 117:	46 72 2	votes votes
For said proposition, Against said proposition, Void ballots, PRECINCT NO. 118:	66 85 ©	
For said proposition, Against said proposition, Void ballots, PRECINCT NO. 119:	54 76 2	votes votes
For said proposition, Against said proposition, Void ballots, PRECINCT NO. 120:	26 93 0	
For said proposition, Against said proposition, Void ballots, PRECINCT NO. 121:	70 73 0	votes
For said proposition, Against said proposition, Void ballots, PRECINCT NO. 122:	46 <b>66</b> 6 Ø	votes
For said proposition, Against said proposition, Void ballots, PFECINCT NO. 123:	19 37 0	votes
For said proposition, Against said proposition, Void ballots, PRECINCT NO. 124:	39 52 0	votes
For said proposition, Against said proposition, Void ballots,	45 38 0	votes

· ·

ł

تونيعنية : ر

. -

.

`.

. . .

in y

e?

. . .

. . .

			•.
PRECINCT NO. 125: For said proposition, Against said proposition, Void ballots,	31 39 0	votes votes	
PRECINCT NO. 126: For said proposition, Against said proposition, Void ballots,	25 23 0	, votes votes	
PRECINCT NO. 127: For said proposition, Against said proposition, Void ballots,	22 48 2	votes votes	
PRECINCT NO. 128: For said proposition, Against said proposition, Void ballots,	39 44 0	votes votes	
PRECINCT NO. 129: For said proposition, Against said proposition, Void ballots,	<b>25</b> 28 0	votes votes	
PRECINCT NO. 130: For said proposition, Against said proposition, Void ballots,	27 24 0	votes votes	
PRECINCT NO. 131: For said proposition, Against said proposition, Void ballots,	33 35 0	votes votes	
PRECINCT NO. 132: For said proposition, Against said proposition, Void ballots,	15 23 1	votes votes	
PRECINCT NO. 133: For said proposition, Against said proposition, Void ballots,	16 29 0	votes votes	
PRECINCT NO. 134: For said proposition, Against said proposition, Void ballots,	29 21 . 0	votes votes	
PRECINCT NO. 135: For said proposition, Against said proposition, Void ballots,	47 44 1	votes votes	
PRECINCT NO. 136: For said proposition, Against said proposition, Void ballots,	34 36 1	votes votes	
PRECINCT NO. 137: For said proposition, Against said proposition, Void ballots,	25 42 0	votes votes	
PRECINCT NO. 138: For said proposition, Against said proposition, Void ballots,	29 35 2	votes votes	
PRECINCT NO. 139: For said proposition, Against said proposition, Void ballots,	23 35 0	votes votes	
PRECINCT NO. 140: For said proposition, Against said proposition, Void ballots, PRECINCT NO. 141;	44 20 0	votes votes	
FRECINCT NO. 141: For said proposition, Against said proposition, Void ballots, PRECINCT NO. 142:	26 51 <b>1</b>	votes votes	
FRECINCI NO. 142: For said proposition, Against said proposition, Void ballots, PRECINCT NO. 143:	50 29 0	votes votes	
For said proposition, Against said proposition, Void ballots, PRECINCT NO. 144:	80 55 5	votes votes	
For said proposition, Against said proposition, Void ballots, PRECINCT NO. 145:	59 52 1	votes votes	
For said proposition, Against said proposition, Void ballots, PRECINCT NO. 146:	89 69 0	votes votes	
For said proposition, Against said proposition, Void ballots, PRECINCT NO. 147:	62 64 0	votes votes	
FALCINCT NO. 147. For said proposition, Against said proposition, Void ballots, PRECINCT NO. 148:	70 71 1	votes votes	
For said proposition, Against said proposition, Void ballots,	44 97 1	votes votes	
		•	

·

	PFECINCT NO. 149: For said proposition, Against said proposition.	41 31	votes votes		
	Void ballots, PRECINCT NO. 150: For said proposition.	1 27	votes	٦	
	Against said proposition, Void ballots, PRECINCT NO. 151:	35 0	votes		
	For said proposition, Against said proposition, Void ballots,	37 54 0	votes votes		
	PRECINCT NO. 152: For said proposition, Against said proposition,	22 11	<b>vo</b> tes votes		
Ň	Void ballots, PRECINCT NO. 153: For said proposition, Against said proposition,	0 27 24	votes		
	Void ballots, PFECINCT NO. 154: For said proposition.	0 32	votes votes		
	Against said proposition, Void ballots, PRECINCT NO. 155:	11 0	votes		
×	For said proposition, Against said proposition, Void ballots,	17 37 0	votes votes		
	PRECINCT NO. 156: For said proposition, Against said proposition, Void ballots.	20 27 0	votes votes		
	PRECINCT NO. 157: For said proposition, Against said proposition,	45 32	votes votes		
	Void ballots, PRECINCT NO. 158	1			
	For said proposition, Against said proposition, Void ballots, PRECINCT NO. 159:	33 23 1	votes votes		
	For said proposition, Against said proposition, Void ballots,	34 34 1	votes votes		
	PRECINCT NO. 160: For said proposition, Against said proposition,	25 38	votes		
	Void ballots, PRECINCT NO. 161: For said proposition, Against said proposition,	0 20 31	votes votes		
	Void ballots, PRECINCT NO. 162: For said proposition.	0	~		
	Against said proposition, Void ballots, PRECINCT NO. 163:	38 0	votes		
	For said proposition, Against said proposition, Void ballots, PRECINCT NO. 164:	21 37 0	votes votes		
· .	For said proposition, Against said proposition, Void ballots,	22 51 0	votes votes		
	PRECINCT NO. 165: For said proposition, Against said proposition,	43 56	votes votes		
	Void ballots, PRECINCT NO. 166: For said proposition, Against said proposition,	. 0 49 47	votes votes		
,	Void ballots, PRECINCT NO. 167: For said proposition,	1 60	votes		
	Against said proposition, Void ballots, PFECINCT NO. 168:	80 0	votes		
	For said proposition, Against said proposition, Void ballots, PRECINCT NO. 169:	37 70 1	votes votes		
	For said proposition, Against said proposition, Void ballots	40 50 0	votes votes		
	PRECINCT NO. 170: For said proposition, Against said proposition, Void ballots,	42 75	votes votes		
	PRECINCT NO. 171: For said proposition, Against said proposition.	. 0 11 55	votes votes		
	Void ballots, PRECINCT NO. 172: For said proposition, Against said proposition.	1 30 84	votes		
	Void ballots,	. 0.	votes		
	Against said proposition, Void ballots,	22 55 0	votes votes		

	PRECINCT NO. 174: For said proposition, Against said proposition, Void ballots,	21 75 1	votes votes	
	PRECINCT NO. 175: For said proposition, Against said proposition, Void ballots.	7 64 2	votes votes	
•	PRECINCT NO. 176: For said proposition, Against said proposition, Void ballots,	27 40 0	votes votes	
	PRECINCT NO. 177: For said proposition, Against said proposition, Void ballots,	25 57 0	votes votes	
	PRECINCT NO. 178: For said proposition, Against said proposition, Void ballots, PRECINCT NO. 179:	41 69 0	votes votes	
	For said proposition, Against said proposition, Void ballots,	31 67 1	votes votes	
	PRECINCT NO. 180: For said proposition, Against said proposition, Void ballots,	25 36 1	votes votes	
	PRECINCT NO. 181: For said proposition, A.gainst said proposition, Void ballots,	33 49 0	votes votes	
	PRECINCT NO. 182: For said proposition, Against said proposition, Void ballots,	26 53 0	votes votes	
	PRECINCT NO. 183: For said proposition, Against said proposition, Void Ballots;	25 30 0	votes votes	
	PRECINCT NO. 184: For said proposition, Against said proposition, Void ballots, PRECINCT NO. 185:	18 43 0	votes votes	
	For said proposition, Against said proposition, Void ballots,	16 21 O	votes votes	
	PRECINCT NO. 186: For said proposition, Against said proposition, Void ballots,	6 44 2	votes votes	
	PRECINCT NO. 187: For said proposition, Against said proposition, Void ballots,	25 39 0	votes	
	PRECINCT NO. 188: For said proposition, Against said proposition, Void ballots, PRECINCT NO. 189:	23 52 Q	votes votes	
	FARCHNET NO. 189. For said proposition, Against said proposition, Void ballots, PRECINCT NO. 190:	30 38 0	votes votes	· .
	FARCHNET NO. 190: For said proposition, Against said proposition, Void ballots, PRECINCT NO. 191:	27 72 0	votes votes	
	For said proposition, Against said proposition, Void ballots, PRECINCT NO. 192:	16 52 0	votes votes	
	For said proposition, Against said proposition, Void ballots, PRECINCT NO. 193:	15 44 0	votes votes	
	For said proposition, Against said proposition, Void ballots, PRECINCT NO. 194:	32 64 0	votes votes	,
	For said proposition, Against said proposition, Void ballots, PRECINCT NO. 195:	24 · 47 0	votes votes	
	For said proposition, Against said proposition, Void ballots, PRECINCT NO. 196:	20 72 2	votes votes	
	For said proposition, Against said proposition, Void ballots, PRECINCT NO. 197:	25 52 1	votes votes	
	For said proposition, Against said proposition, Void ballots,	10 31 0	votes votes	

· ·

٦.

.

, . . .

· . ......

 $\mathcal{T}$ 

.

PRECINCT NO. 198:			
For said proposition,	13	votes	
Against said proposition,	47	votes	
Void ballots,	Д,		
PRECINCT NO. 199:			
For said proposition,	24	votes	
Against said proposition,	63	votes	
Void ballots,	1		
PRECINCT NO. 200:			
For saïd proposition,	17	votes	
Against said proposition,	97	votes	
Void ballots,	O:		
PRECINCT NO. 201:			
For said proposition,	25	votes	
Against said proposition,	44	votes	
Void ballots,	Q		
PRECINCT NO. 202:	_		
For said proposition,	15	votes	
Against said proposition,	35	votes	
Void ballots,	0		
PRECINCT NO. 203:	0.0		
For said proposition,	28	votes	
Against said proposition,	65	votes	
Void balllots,	0		
PRECINCT NO. 204:	0.5		
For said proposition,	25	votes	
Against said proposition,	84	votes	
Void ballots,	0		
PRECINCT NO. 205:	· • • •		
For said proposition,	20	votes	
Against said proposition,	32	votes	
Void ballots,	0		

. . .

. . Ì

224

That the total number of votes given in said City in favor of said proposition is 7.622, and the total number of votes given against said proposition is <u>Twelve Thousand Eight Hundred Ninety Three</u>, and the total number of void ballots is <u>Ninety</u>, and said proposition has not received the vote of two-thirds of all the voters voting on such proposition at said election.

That on the proposition which reads as follows:

"Proposition IX. Shall The City of San Diego incur a bonded indebtedness of \$250,000.00 for the acquisition, construction and completion of extensions and additions to the water distribution system of said City?"

the vote was, in each of the election precincts defined in said Ordinance No. 11322:

PRECINCT NO. 1:	٠		
For said proposition,	9	votes	
Against said proposition,	9 4	votes	
Void ballots.	0	Veteb	
PRECINCT NO. 2:	Ŭ,		
For said proposition,	6 <b>7</b>	votes	
Against said proposition,	44	votes	
Void ballots,	Ō		
PRECINCT NO. 3:	,		
For said proposition.	<b>35</b> E	votes	
Against said proposition,	27	votes	
Void ballots.	; Ö,		
PRECINCT NO. 4:			
For said proposition.	39	votes	
Against said proposition,	31	votes	
Void ballots.	0		
PRECINCT NO. 5:	•		
For said proposition,	74	votes	
Against said proposition.	<b>41</b> `	votes	
Void ballots.	. O.	,	
PRECINCT NO. 6:			
For said proposition,	74	votes	
Against said proposition	87	votes	
Void ballots,	1		
PRECINCT NO. 7:			
For said proposition,	121	votes	
Against said proposition,	95	votes	
Void ballots,	<u>,</u> З,		
PRECINCT NO. 8:			
For said proposition, Against said proposition,	79	votes	
Against said proposition,	62	votes	
Void ballots,	, O <sup>.</sup> ,		
PRECINCT NO. 9:			
For said proposition,		votes	
Against said proposition,	49	votes	
Void ballots,	. O.		
PRECINCT NO. 10:	~		
For said proposition,	72	votes	
Against said proposition,	72	votes	
Void ballots, PRECINCT NO. 11:	0		
For said proposition,	39	votes	
Against said proposition,	47	votes	
Void ballots, PRECINCT NO. 12:	1.		
	0.0		
For said proposition,	92	votes	
Against said proposition,	9	votes	
Void ballots,	0		

PRECINCT NO. 13:			
For said proposition.	102	votes	
Against said proposition.	32	votes	
Void ballots.	l		
PRECINCT NO. 14:	·		
For said proposition,	121	votes	
Against said proposition, Void ballots,	· 66	votes	
PRECINCT NO. 15:	0		
For said proposition,	. 62	70 40 0	
Against said proposition,	51	votes votes	
Void ballots,	, 51 1	voles	
PRECINCT NO. 16:	<u></u>		
For said proposition,	lÒ	votes	
Against said proposition,	10	votes	
Void ballots	0		
PRECINCT NO. 17:	• •		
For said proposition,	71	votes	
Against said proposition.	50	votes	
Void ballots,	0		
PRECINCT NO. 18:	: .		
For said proposition,	50	votes	
Against said proposition,	44	votes	
Void ballots, PRECINCT NO. 19:	0		
For said proposition.			
Against said proposition.	46 50	voites	
Void ballots,	0	votes	
PRECINCT NO. 20:			
For said proposition,	51	votes	
Against said proposition.	42	votes	
Void ballots,	0		
PRECINCT NO. 21:			
For said proposition,	68	votes	
Against said proposition,	62	votes	
Void ballots, PRECINCT NO. 22:	1		
	:		
For said proposition, Against said proposition,	69 69	votes	
Void ballots,	60 0	votes	
PFECINCT NO. 23:	0		
For said proposition,	62	votes	
Against said proposition.	68	votes	
Void ballots.	1		
PRECINCT NO. 24:	: .		
For said proposition,	69	votes	
Against said proposition,	83	votes	
Void ballots,	0		
PRECINCT NO. 25:			
For said proposition,	74	votes	
Against said proposition, Void ballots,	53 0	votes	
PRECINCT NO. 26:	. 0		
For said proposition,	63	votes	
Against said proposition.	6.6	votes	
Void ballots.	Ō		
PRECINCT NO. 27:			
For said proposition,	74	votes	
Against said proposition,	48	votes	
Void ballots, PRECINCT NO. 28:	0		
For said proposition,	: 		
Against said proposition,	65 77	votes	
Void ballots,	37 1	vo te s	
PRECINCT NO. 29:	. <b>1</b>		
For said proposition,	54	votes	
Against said proposition.	32	votes	
FVoid ballots.	õ		
PRECINCT NO. 30:			

the first of the f

1

Marine Chester &

0

225

`

٠. -2 12

ŝ

PRECINCT NO. 30:			
For said proposition.	. 87	votes	
Against said proposition.	49	votes	
Void ballots,	0	VOUCE	
PRECINCT NO. 31:	· • •	-	
For said proposition,	81	votes	
Against said proposition,	41	votes	
Void ballots	0 1	Voles	
PRECINCT NO. 32:	. 0		
For said proposition,	90	votes	
Against said proposition,	67	votes	
Void ballots.	<u>o</u>	VOICS	
PRECINCT NO. 33:			
For said proposition,	58	votes	
Against said proposition,	53	votes	
Void ballots.	ت ۲	voices	
PRECINCT NO. 34:	, т	•	
For said proposition.	84	votes	
Against said proposition,	52	votes	
Void ballots.	õ	VOLES	
PFECINCT NO. 35:	<i>,</i> 0		
For said proposition,	. 94	votes	
Against said proposition.	63	votes	
Void ballots.	6		
PRECINCT NO. 36:	. 0		
For said proposition,	46	votes	
Against said proposition,	60	votes	
Void ballots,	1	10100	
· · · · · · · · · · · · · · · · · · ·	. –		

	PRECINCT NO. 37: For said proposition, Against said proposition,	85	votes votes			
	Void ballots, PRECINCT NO. 38: For said proposition, Against said proposition,		votes votes			
	Void ballots, PRECINCT NO. 39: For said proposition,	. 0.	votes			
	Against said proposition, Void ballots, PRECINCT NO. 40:		votes			
	For said proposition, Against said proposition, Void ballots,		votes votes			
	PRECINCT NO. 41: For said proposition, Against said proposition, Void ballots.		votes votes			
	PRECINCT NO. 42: For said proposition, Against said proposition,		votes votes			
	Void ballots, PFECINCT NO. 43: For said proposition,		votes			
	Against said proposition, Void ballots, PRECINCT NO. 44:	59 0	votes			
	For said proposition, Against said proposition, Void ballots, PRECINCT NO. 45:	84 50 1	votes votes			
	For said proposition, Against said proposition, Void ballots.		votes votes			
·.	PRECINCT NO. 46: For said proposition, Against said proposition, Void ballots.	59 39 0	votes votes			
	PRECINCT NO. 47: For said proposition, Against said proposition.	69 49	votes votes			
_	Void ballots, PRECINCT NO. 48: For said proposition,	0 40	votes			
	Against said proposition, Void ballots, PRECINCT NO. 49: For said proposition.	46 · 1 78	votes votes			
	Against said proposition, Void ballots, PRECINCT NO. 50:	44 1	votes			
	For said proposition, Against said proposition, Void ballots, PRECINCT NO. 51:	50 36 0	votes votes			
	For said proposition, Against said proposition, Void ballots.	46 40 0	votes votes			
	PRECINCT NO. 52: For said proposition, Against said proposition, Void ballots.	59 48 0	votes votes			
	PRECINCT NO. 53: For said proposition, Against said proposition.	45 43	votes votes			
	Void ballots, PRECINCT NO. 54: For said proposition,	0 43	votes			
	Against said proposition, Void ballots, PRECINCT NO. 55: For said proposition,	49 0 40	votes			
	Against said proposition, Void ballots, PRECINCT NO. 56:	56 0	votes votes			
	For said proposition, Against said proposition, Void ballots, PRECINCT NO. 57:	43 60 1	votes votes		• ,	
	For said proposition, Against said proposition, Void ballots.	56 40 0	votes votes			
	PRECINCT NO. 58: For said proposition, Against said proposition.	: 34 16	vo.tes votes			
	Void ballots, PRECINCT NO. 59: For said proposition, Mgainst said proposition,	0 70 40	votes votes	· ,	, etc.	· · ·
	Void ballots, PRECINCT NO. 60: For said proposition.	• 0 • 0 • 90	votes votes			
	Against said proposition, Void ballots,	58 0	votes			
						1

	PRECINCT NO. 61: For said proposition, Against said proposition,	71 49	votes votes	
	Void ballots, PRECINCT NO. 62: For said proposition, Against said proposition,	. 0 60 37	votes votes	
	Void ballots, PRECINCT NO. 63: For said proposition,	0 73	votes	
	Against said proposition, Void ballots, PRECINCT NO. 64: For said proposition,	40 . 1 76	votes votes	
	Against said proposition, Void ballots, PRECINCT NO. 65:	35 0	votes	
	For said proposition, Against said proposition, Void ballots, PRECINCT NO. 66:	63 35 0	votes votes	
	For said proposition, Against said proposition, Void ballots, PRECINCT NO. 67:	65 53 . 2	votes votes	
	For said proposition, Against said proposition, Void ballots,	85 57 0	votes votes	
	PRECINCT NO. 68: For said proposition, Against said proposition, Void ballots,	72 71 . 0	votes votes	
	PRECINCT NO. 69: For said proposition, Against said proposition, Void ballots,	105 54 1	votes votes	
	PRECINCT NO. 70: For said proposition, Against said proposition, Void ballots,	55 24 0	votes votes	
	PRECINCT NO. 71: For said proposition, Against said proposition, Void ballots.	56 42 2	votes votes	
<b>e</b>	PRECINCT NO. 72: For said proposition, Against said proposition, Void ballots,	115 57 2	votes votes	
	PRECINCT NO. 73: For said proposition, Against said proposition, Void ballots.	72 60 0	votes votes	
	PRECINCT NO. 74: For said proposition, Against said proposition,	61 35	votes votes	
	Void ballots, PRECINCT NO. 75: For said proposition, Against said proposition,	0 79 31	votes votes	
	Void ballots, PRECINCT NO. 76: For said proposition, Against said proposition,	0 98 37	votes votes	
	Void ballots, PRECINCT NO. 77: For said proposition,	0 60	votes	
	Against said proposition, Void ballots, PRECINCT NO. 78: For said proposition,	38 0 54	votes	
	Against said proposition, Void ballots, PRECINCT NO. 79: For said proposition,	43 0 58	votes votes	
	Against said proposition, Void ballots, PRECINCT NO. 80:	28 . 2	votes	
	For said proposition, Against said proposition, Void ballots, PRECINCT NO. 81:	48 23 . 0	votes votes	
	For said proposition, Against said proposition, Void ballots, PRECINCT NO. 82:	29 41 . 0	votes votes	
	For said proposition, Against said proposition, Void ballots, PRECINCT NO. 83:	80 51 . <b>1</b>	votes votes	
	For said proposition, Against said proposition, Void ballots,	90 62 1	votes votes	
,	PRECINCT NO. 84: For said proposition, Against said proposition, Void ballots,	57 41 0	votes votes	
	PRECINCT NO. 85: For said proposition, Against said proposition, Void ballots,	60 62 0	vo <b>tes</b> votes	

Spelar 21

		and the second se
PRECINCT NO. 86: For said proposition, Against said proposition, Void ballots,	74 43 00	votes votes
PRECINCT NO. 87: For said proposition, Against said proposition, Void ballots,	98 67 1	votes votes
PRECINCT NO. 88: For said proposition, Against said proposition, Void ballots,	106 63 1	vo tes votes
PRECINCT NO. 89: For said proposition, Against said proposition, Void ballots,	48 63 1	votes votes
PRECINCT NO. 90: For said proposition, Against said proposition, Void ballots.	68 54 0	votes votes
PRECINCT NO. 91: For said proposition, Against said proposition, Void ballots,	57 67 0	votes votes
PRECINCT NO. 92: For said proposition, Against said proposition, Void ballots,	96 64 0	votes votes
PRECINCT NO. 93: For said proposition, Against said proposition, Void ballots,	94 48 0	votes votes
PRECINCT NO. 94: For said proposition, Against said proposition, Void ballots,	99 53 0	votes votes
PRECINCT NO. 95: For said proposition, Against said proposition, Void ballots,	47 51 0	votes votes
PRECINCT NO. 96: For said proposition, Against said proposition, Void ballots,	56 67 1	votes votes
PRECINCT NO. 97: For said proposition, Against said proposition, Void ballots,	33 45 0	votes votes
PRECINCT NO. 98: For said proposition, Against said proposition, Void ballots	59 40 0	votes votes
PRECINCT NO. 99: For said proposition, Against said proposition, Void ballots,	48 47 4	votes votes
PRECINCT NO. 100: For said proposition, Against said proposition, Void ballots,	48 38 1	v <b>o</b> tes votes
PRECINCT NO. 101: For said proposition, Against said proposition, Void ballots,	50 65 0	votes votes
PRECINCT NO. 102: For said proposition, Against said proposition, Void ballots,	54 62 1	votes votes
PRECINCT NO. 103: For said proposition, Against said proposition.	51 40	votes votes
Void ballots, PRECINCT NO. 104: For said proposition, Against said proposition, Void ballots	. 0 70 50	votes votes
Void ballots, PRECINCT NO. 105: For said proposition, Against said proposition, Void ballots	. 1 72 64	votes votes
Void ballots, PRECINCT NO. 106: For said proposition, Against said proposition,	0 113 76	votes votes
Void ballots, PRECINCT NO. 107: For said proposition, Against said proposition,	0 73 42	votes votes
Void ballots, PRECINCT NO. 108: For said proposition, Against said proposition,	0 46 38	votes votes
Void ballots, PRECINCT NO. 109: For said proposition, Against said proposition,	0 65 69	votes votes

•

PRECINCT NO. 110: For said proposition, Against said proposition, Void ballots,	84 61 0	votes votes	
PRECINCT NO. 111: For said proposition, Against said proposition, Void ballots,	94 75 0	votes votes	
PRECINCT NO. 112: For said proposition, Against said proposition, Void ballots,	95 82 1	votes votes	
PRECINCT NO. 113: For said proposition, Against said proposition, Void ballots,	51 63 1	votes votes	
PRECINCT NO. 114: For said proposition, Against said proposition, Void ballots,	38 56 0	votes votes	
PRECINCT NO. 115: For said proposition, Against said proposition, Void ballots,	75 48 0	votes	
PRECINCT NO. 116: For said proposition, Against said proposition, Void ballots,	67 54 2	votes	
PRECINCT NO. 117: For said proposition, Against said proposition, Void ballots,	77 75 0	votes votes	
 PRECINCT NO. 118: For said proposition, Against said proposition, Void ballots,	65 68 2	votes votes	
PRECINCT NO. 119: For said proposition, Against said proposition, Void ballots,	35 83 0	votes votes	
PRECINCT NO. 120: For said proposition, Against said proposition, Void ballots,	72 65 0	votes votes	
PRECINCT NO. 121: For said proposition, Against said proposition, Void ballots,	67 46 0	votes votes	
PRECINCT NO. 122: For said proposition, Against said proposition, Void ballots,	43 15 0	votes votes	
PRECINCT NO. 123: For said proposition, Against said proposition, Void ballots,	63 31 0	votes votes	
PRECINCT NO. 124: For said proposition, Against said proposition, Void ballots,	58 28 0	votes votes	
PRECINCT NO. 125: For said proposition, Against said proposition, Void ballots,	41 33 0	votes votes	
PRECINCT NO. 126: For said proposition, Against said proposition, Void ballots,	35 12 0	votes votes	
PRECINCT NO. 127: For said proposition, Against said proposition, Void ballots,	46 23 2	votes votes	
PRECINCT NO. 128: For said proposition, Against said proposition, Void ballots,	52 31 0	votes votes	
PFECINCT NO. 129: For said proposition, Against said proposition, Void ballots.	33 18 0	votes votes	
PRECINCT NO. 130: For said proposition, Against said proposition, Void ballots.	35 13 0	votes votes	
PRECINCT NO. 131: For said proposition, Against said proposition, Void ballots.	50 20 0	votes votes	
PRECINCT NO. 132: For said proposition, Against said proposition, Void ballots.	19 13 1	votes votes	
PRECINCT NO. 133: For said proposition, Against said proposition, Void ballots,	28 18 0	votes votes	
	·		

PRECINCT NO. 134: For said proposition, Against said proposition, Void ballots,	37 11 0	votes votes	
PRECINCT NO. 135: For said proposition, Against said proposition, Void ballots,	65 28 1	votes votes	
PRECINCT NO. 136: For said proposition, Against said proposition, Void ballots,	45 27 . 1	votes votes	
PRECINCT NO. 137: For said proposition, Against said proposition, Void ballots,	41 30 0	votes votes	
PRECINCT NO. 138: For said proposition, Against said proposition, Void ballots,	36 26 2	votes votes	
PRECINCT NO. 139: For said proposition, Against said proposition, Void ballots,	39 23 0	votes votes	
PRECINCT NO. 140: For said proposition, Against said proposition, Void ballots,	44 20 0	votes votes	
PRECINCT NO. 141: For said proposition, Against said proposition, Void ballots,	42 36 1	votes votes	
PRECINCT NO. 142: For said proposition, Against said proposition, Void ballots,	58 19 0	votes votes	
PRECINCT NO. 143: For said proposition, Against said proposition, Void ballots,	92 46 5	votes votes	
PRECINCT NO. 144: For said proposition, Against said proposition, Void ballots,	72 34 1	votes votes	
PRECINCT NO. 145: For said proposition, Against said proposition, Void ballots,	109 45 0	votes votes	
PRECINCT NO. 146: For said proposition, Against said proposition, Void ballots,	83 34 0	votes votes	
PRECINCT NO. 147: For said proposition, Against said proposition, Void ballots,	80 60 1	votes votes	
PRECINCT NO. 148: For said proposition, Against said proposition, Void ballots,	72 68 1	votes votes	
PRECINCT NO. 149: For said proposition, Against said proposition, Void ballots,	53 23 1	votes votes	
PRECINCT NO. 150: For said proposition, Against said proposition, Void ballots,	45 20 0	votes votes	
PRECINCT NO. 151: For said proposition, Against said proposition, Void ballots,	54 34 0	votes votes	
PRECINCT NO. 152: For said proposition, Against said proposition, Void ballots,	25 8 0	votes votes	
PRECINCT NO. 153: For said proposition, Against said proposition, Void ballots,	40 11 0	votes votes	
PRECINCT NO. 154: For said proposition, Against said proposition, Void ballots,	38 5 0	votés	
PRECINCT NO. 155: For said proposition, Against said proposition, Void ballots, PRECINCT NO. 156:	31 22 0	votes votes	
FRECINCT NO. 156: For said proposition, Against said proposition, Void ballots, PRECINCT NO. 157:	26 19 0	votes votes	
For said proposition, Against said proposition, Void ballots,	57 18 1	votes votes	

. •

.

230

.

.\*

· · · · ·		
PRECINCT NO. 158:		
For said proposition,	46	votes
Against said proposition,	14	votes
Void ballots,	1	
PRECINCT NO. 159:		
For said proposition,	57	votes
Against said proposition,	14	votes
Void ballots,	1	
PRECINCT NO. 160:		
For said proposition.	26	votes
Against said proposition,	21	votes
Void ballots,	$\overline{\mathbb{O}}$	
PRECINCT NO. 161:		
For said proposition,	30,	votes
Against said proposition.	21	votes
Void ballots.	0	
PRECINCT NO. 162:		
For said proposition,	27	votes
Against said proposition,	27	votes
Void ballots,	0	

	Against said proposition,	27	votes	
	Void ballots, PRECINCT NO. 163:	. 0		
	For said proposition,	41	votes	
;	Against said proposition.	2.0	votes	
•	Void ballots, PRECINCT NO. 164:	. 0		
	For said proposition.	42	votes	
•	Against said proposition.	32	votes	
	Void ballots,	. 0	••	
	PRECINCT NO. 165: For said proposition.	70	mtoo	
	Against said proposition,	70 · 32	votes votes	
	Void ballots,	0		
	PRECINCT NO. 166:		, .	
	For said proposition,	63 26	votes	
	Against said proposition, Void ballots,	~0 1	votes	
	PRECINCT.NO. 167:	. —		
	For said proposition,	81	votes	
	Against said proposition, Void ballots.	57 · Q	votes	
	PRECINCT NO. 168:	. <u></u> u		
	For said proposition,	60	votes	
	Against said proposition,	46	votes	
	Void ballots, PRECINCT NO. 169:	, <b>1</b>	,	
	For said proposition,	53	votes	
	Against said proposition,	34	votes	
	Void ballots,	. 0		
	PRECINCT NO. 170: For said proposition,	95	votes	
	Against said proposition,	31	votes	
	Void ballots,	0	,	
	PRECINCT NO. 171:		·	
	For said proposition, Against said proposition,	- <b>39</b> 28	votes votes	
	Void ballots.	. ĩ		
	PRECINCT NO. 172:	•	· · ·	
	For said proposition,	67	votes	
	Against said proposition, Void ballots,	4 <b>7</b> 0	votes	
	PRECINCT NO. 173:			
	For said proposition	16	Tratas	

Against said proposition.	47	votes	
Void ballots,	0	•	
PRECINCT NO. 173:			
For said proposition,	$46^{-1}$	votes	
Against said proposition,	34	votes	
Void ballots.	0 <sup>-</sup>		
PRECINCT NO. 174:			
For said proposition,	52	votes	
Against said proposition.	44	votes	
Void ballots,	, l	•	

•

1 3

.

PRECINCT NO. 175:			
For said proposition.	40	votes	
Against said proposition.	35	votes	
Void ballots,	. 2		
PRECINCT NO. 176:		•	
For said proposition,	38	votes	
Against said proposition,	29	votes	
Void ballots,	. 0		
PRECINCT NO. 177:	50		
For said proposition,	52	votes	
Against said proposition, Void ballots,	33	votes	
PRECINCT NO. 178:	. 0		
For said proposition.	50	votes	•
Against said proposition,	64	votes	
Void ballots,	$\overline{0}$	10.000	
PRECINCT NO. 179:			
For said proposition.	54	votes	
Against said proposition.	41	votes	
Void ballots,	1		
PRECINCT NO. 180:		,	
For said proposition,	35	votes	
Against said proposition,	23	votes	
Void ballots,	. l	•	
PRECINCT NO. 181:			
For said proposition,	53	votes	
Against said proposition, Void ballets	. 30	votes	
Void ballots,	0		
PRECINCT NO. 182: For said proposition.			
Against said proposition.	45	votes	
Void ballots,	40.	votes	
	Q		

۰.

-	1			
	PRECINCT NO. 183: For said proposition,	40	votes	
	Against said proposition, Void ballots, PRECINCT NO. 184:	16 0	votes	
	For said proposition, Against said proposition, Void ballots, PRECINCT NO. 185:	36 26 0	votes votes	
	For said proposition, Against said proposition, Void ballots,	21 16 0	votes votes	J N
,	PRECINCT NO. 186: For said proposition, Against said proposition, Void ballots,	18 28 2	votes votes	
	PRECINCT NO. 187: For said proposition, Against said proposition, Void ballots.	22 0	votes votes	· ·
	PRECINCT NO. 188: For said proposition, Against said proposition, Void ballots,	34 37 0	votes votes	
	PRECINCT NO. 189: For said proposition, Against said proposition, Void ballots,	38 30 0	votes votes	
	PRECINCT NO. 190: For said proposition, Against said proposition, Void ballots,	53 40 0	votes votes	
	PRECINCT NO. 191: For said proposition, Against said proposition, Void ballots,	36 29 0	votes votes	
	PRECINCT NO. 192: For said proposition, Against said proposition, Void ballots,	34 23 0	votes votes	
· .	PRECINCT NO. 193: For said proposition, Against said proposition, Void ballots,	65 63 0	votes votes	
· ·	PRECINCT NO. 194: For said proposition, Against said proposition, Void ballots,	50 24 0	votes votes	
	PRECINCT NO. 195: For said proposition, Against said proposition, Void ballots,	52 43 2	votes votes	• . •
ĸ	PRECINCT NO. 196: For said proposition, Against said proposition, Void ballots,	43 34 1	votes votes	<b>,</b> '
	PRECINCT NO. 197: For said proposition, Against said proposition, Void ballots,	20 23 0	votes votes	
	PRECINCT NO. 198: For said proposition, Against said proposition, Void ballots,	36 30 1	votes votes	· · · · · · · · · · · · · · · · · · ·
	PRECINCT NO. 199: For said proposition, Against said proposition, Void ballots, PRECINCT NO. 200:	48 42 1	votes votes	
· · ·	For said proposition, Against said proposition, Void ballots, PRECINCT NO. 201:	69 56 0	votes votes	,
	For said proposition, Against said proposition, Void ballots, PRECINCT NO. 202:	45 28 0	votes votes	
	For said proposition, Against said proposition, Void ballots, PRECINCT NO. 203:	28 23 0	votes votes	
	For said proposition, Against said proposition, Void ballots.	49 46 . 0	votes votes	
·.	PRECINCT NO. 204: For said proposition, Against said proposition, Void ballots, PRECINCT NO. 205:	56 56 0	votes votes	
	PRECINCT NO. 205: For said proposition, Against said proposition, Void ballots,	34 21 0	votes votes	

That the total number of votes given in said City in favor of said proposition is <u>Twelve Thousand</u>. <u>Twenty-three (12,023)</u>, and the total number of votes given against said proposition is <u>Eight Thousand Six Hundred Fifty (8,650)</u>, and the total number of void ballots is <u>Ninety (90)</u>, and said proposition has not received the vote of two-thirds of all the voters voting on such proposition at said election. Passed and adopted by the said Common Council of the said City of San Diego, California, this 28th day of November, 1927, by the following vote, to-wit: AYES-Councilmen Bruschi, Dowell, McMullen and Seifert NOES- None ABSENT - Councilman Maire

HARRY C. CLARK President of the Common Council of the City of San Diego, California. I HEREBY CERTIFY that the above and foregoing Resolution was passed by the Common Council of the said City of San Diego, at the time and by the vote, above stated. ALLEN H. WRIGHT City Clerk of the City of San Diego, California, and Ex-Officio Clerk of the Common Council of the City of San Diego. By CLARK M. FOOTE, JR., Deputy.

I HEREBY CERTIFY that the above and foregoing is a full, true and correct copy of Resolutions Nos. 43694, 43695, 43696, 43697, 43698, 43699, 43700, 43701, 43702, 43703, 43704, 43705, 43706, 43707, 43708, 43709, 43710, 43711, 43712, 43713, 43714, 43715, 43716, 43717, 43718, 43719, 43720, 43721, 43722, 43723, 43724, 43725, 43726, 43727, 43728, 43729, 43730, 43731, 43732, 43733, 43734, 43735, 43736, 43737, 43738, 43739, 43740, 43741, 43742, 43743, 43744, 43745, 43746, 43747, of the Resolutions of the City of San Diego, California as adopted by the Common Council of said City on the 28th day of November, 1927.

ALLEN H. WRIGHT

City Clerk of the City of San Diego, California.

By\_ Kelen M. Willig \_\_\_\_\_Deputy.

. .

,

,

#### RESOLUTION NO. 43748

EE IT RESOLVED by the Common Council of the City of San Diego, as follows: That permission be, and it is hereby granted to the Southwest Union Securities Corporation to construct a small temporary building 8 x 10 on Lot One (1) Block Twelve (12) La Jolla Strand, to be used as a Tract Office, with the understanding that this building will be removed within one year from the date of this Resolution.

#### RESOLUTION NO. 43749

BE IT RESOLVED by the Common Council of the City of San Diego, as follows: That permission be, and it is hereby granted to Mearl Joy Booty, 1439 Union Street, to construct a bungalow court to within two (2) feet of the front property line on Lot 5 Block 107, Middletown. That the provisions of Sections 22 and 23 of Ordinance No. 8924 of the Ordinances of the City of San Diego, California, approved January 23, 1923, as amended by Ordinance No. 9383 approved February 25, 1924, insofar as the terms and provisions of said Ordinance relate to the property above mentioned, be, and the same are hereby suspended.

#### $\mathbf{R} \in \mathbf{S} \circ \mathbf{L} \cup \mathbf{T} \mathbf{I} \circ \mathbf{N} \quad \mathbf{NO.} \quad \mathbf{43750}$

BE IT RESOLVED by the Common Council of the City of San Diego, as follows: That the Contract of the Remington-Rand Business Service for furnishing furniture and shelving to the Public Library, under Document No. 213084, has been completed to the satisfaction of the Purchasing Department, and the work is hereby accepted.

#### $R \in S \cap L \cup T \cup N$ NO: 43751

BE IT RESOLVED by the Common Council of the City of San Diego, as follows: That the City Auditor be, and he is hereby authorized and directed to issue to Henry Welden, General Delivery, a free license to sell shoe laces and pencils on the Street, subject to location instructions from the Police Department.

## RESOLUTION NO. 43752

BE IT RESOLVED by the Common Council of the City of San Diego, as follows: That the Purchasing Agent be, and he is hereby suthorized and directed to secure a lease for the period of one year for the quarters occupied at present by the Police Court at the southwest corner of 2nd and G Streets, at the best figure obtainable, not to exceed \$175.00 per month.

#### RESOLUTION NO. 43753

BE IT RESOLVED by the Common Council of the City of San Diego, as follows: That the City Auditor and the City Treasurer be and they are hereby authorized and directed to make the necessary arrangements for payment to City Employees before Christmas their salaries for the first half of December, 1927.

I HEREBY CERTIFY that the above and foregoing is a full, true and correct copy of Resolutions Nos. 43748, 43749, 43750, 43751, 43752, 43753, 62 the Resolutions of the City of San Diego, California as adopted by the Common Council of said City on the 1st day of December, 1927.

> ALLEN H. WRIGHT City Clerk of the City of **S**an Diego, California.

Helen M. Wille Deputy.

#### RESOLUTION NO. 43754

BE IT RESOLVED by the Common Council of the City of San Diego, as follows: That the protest of W. H. Nichols et al filed in the Office of the City Clerk, December 5th, 1927, under Document No. 216328; and the protest of A.T. and S.F.Railway Company filed in the office of the City Clerk December 5th, 1927, under Document No. 216317, each against the work of paving and otherwise improving 28th Street, Webster Avenue, Clay Avenue, Bancroft Street, Sampson Street, and other Streets, under Resolution of Intention No. 43493, adopted by the Common Council, November 7th, 1927, be, and the said protests are and each of them is hereby overruled.

And Resolution of Intention No. 43493, adopted November 7th, 1927, for paving and otherwise improving the above named Streets, be, and the same is hereby repealed and all

other proceedings are hereby abandoned.

## RESOLUTION NO. 43755

BE IT RESOLVED by the Common Council of the City of San Diego, as follows: That the City Engineer be; and he is hereby directed to eliminate 28TH STREET AND BANCROFT STREET from the plans for paving said Streets under Resolution of Intention No. 43493, which Resolution was repealed December 5th, 1927.

#### RESOLUTION NO. 43756

BE IT RESOLVED by the Common Council of the City of San Diego, as follows: That the protest of Wm. J. Glasson et al filed in the Office of the City Clerk December 3rd, 1927, under Document No. 216244; and the protest of Mike Amador et al filed in the Office of the City Clerk December 5th, 1927, under Document No. 216315; and the protest of J. E. McClard et al filed in the Office of the City Clerk December 5th, 1927, under Document No. 216314; and the protest of Mrs. Tom M. Turner et al filed in the Office of the City Clerk December 5th, 1927, under Document No. 216329, each against the work of paving and otherwise improving MAIN STREET, in said City, as per Resolution of Intention No. 43496, adopted by the Common Council November 7th, 1927, be, and the said protests are and each of them is hereby overruled.

#### RESOLUTION NO. 43757

BE IT RESOLVED by the Common Council of the City of San Diego, as follows:

That the protest of Ollie F. Barlow et al filed in the Office of the City Clerk December 5th, 1927, under Document No. 216313; and the protest of L.L.Fish et al filed in the Office of the City Clerk December 3rd, 1927, under Document No. 216225, each against the work of paving the alley in Block 195, University Heights, under Resolution of Intention No. 43404, adopted by the Common Council October 31st, 1927, be, and each of them is hereby overruled.

## RESOLUTION NO. 43758

BE IT RESOLVED by the Common Council of the City of San Diego, as follows: That the appeal of F. R. Holt filed in the Office of the City Clerk November 29th, 1927, under Document No. 216039, against the costs and expenses of the Work done upon BROADWAY, in said City under Resolution of Intention No. 41593, adopted by the Common Council May 9th, 1927, be, and the said appeal is hereby overruled;

And the Superintendent of Streets'said Assessment No. 1072 is hereby confirmed and approved, and the Superintendent of Streets of said City is hereby authorized and directed to attach his warrant thereto and record and issue the same in the manner and form provided by law.

## RESOLUTION NO. 43759

BE IT RESOLVED by the Common Council of the City of San Diego, as follows: That the appeal of T. C. Dinsdale filed in the Office of the City Clerk December 2nd, 1927, under Document No. 216156; and the appeal of J.D.Smith filed in the Office of the City Clerk November 28th, 1927, under Document No. 215992; and the appeal of A.R.Wells filed in the Office of the City Clerk December 3rd, 1927, under Document No. 216243; and the appeal of A. Von Laere filed in the Office of the City Clerk, December 3rd, 1927, under Document No. 216210; and the appeal of G. P. Klass filed in the Office of the City Clerk December 2nd, 1927, under Document No. 216147; and the appeal of Gertrude Heaton filed in the Office of the City Clerk November 25th, 1927, under Document No. 215693; and the appeal of Mrs. M. Jackson filed in the Office of the City Clerk December, 1st, 1927, under Document No. 216133; and the appeal of A. U. Bennett filed in the Office of the City Clerk November 28th, 1927, from the Superintendent of Streets' Assessment No. 1069, made to cover the costs and expenses of the work done upon Dolphin Place, Abalone Place, Chelsea Avenue and other Streets, in said City under Resolution of Intention No. 39938, adopted December 13th, 1926, be, and the said appeal are and each of them is hereby overruled;

And the Superintendent of Streets' said Assessment No. 1069 is hereby confirmed and approved, and the Superintendent of Streets of said City is hereby authorized and directed to attach his warrant thereto and record and issue the same in the manner and form provided by law.

## R E S O L U T I O N NO. 43760 CONFIRMING THE SUPERINTENDENT OF STREETS' ASSESSMENT NO. 1070 FOR WORK UPON ELLIOTT STREET AND ROSECRANS STREET IN THE CITY OF SAN DIEGO, CALIFORNIA, UNDER RESOLUTION OF INTENTION NO. 41750.

Notice of the time and place fixed for the hearing of appeals in the matter of Assessment No. 1070, made by the Superintendent of Streets of said City to cover the cost and expenses of the work done upon Elicott Stteet and Rosecrans Street in said City, under Resolution of Intention No. 41750, adopted by the Common Council on the 23rd day of May, 1927, having been duly given and made in the manner required by law, and the legal time for filing such appeals and the time fixed for hearing thereon having passed and elapsed, and no appeals in the matter of said assessment having been filed, and the Common Council being satisfied with the correctness of said assessment; NOW, THEREFORE,

BE IT RESOLVED by the Common Council of the City of San Diego, that the said Assessment No. 1070 of the said Superintendent of Streets made to cover the cost and expenses of the work done upon Elliott Street and Rosecrans Street within the limits as described in said Resolution of Intention No. 41750, be, and the same is hereby approved and confirmed, and the Superintendent of Streets is hereby authorized to attach his warrant thereto and record the same in the manner and form required by law. Said warrant shall bear date of this order.

## RESOLUTION NO. 43761

CONFIRMING THE SUPERINTENDENT OF STREETS' ASSESSMENT NO. 1073 FOR WORK UPON ALLEY IN BLOCK 17, UNIVERSITY HEIGHTS AND REFEREE'S PARTITION MAP OF EAST ONE-HALF OF PUEBLO LOT 1110 IN THE CITY OF SAN DIEGO, CALIFOR-NIA, UNDER RESOLUTION OF INTENTION NO. 41749.

Notice of the time and place fixed for the hearing of appeals in the matter of Assessment No. 1073, made by the Superintendent of Streets of said City to cover the cost and expenses of the work done upon Alley in Block 17, University Heights and Referse's Partition Map of East One-Half of Pueblo Lot 1110 in said City, under Resolution of Intention No. 41749, adopted by the Common Council on the 23rd day of May, 1927, having been duly given and made in the manner required by law, and the legal time for filing such appeals and the time fixed for hearing thereon having passed and elapsed, and no appeals in the

matter of said assessment having been filed, and the Common Council being satisfied with the correctness of said assessment; NOW THEREFORE

BE IT RESOLVED by the Common Council of the City of San Diego, that the said Assessment No. 1073, of the said Superintendent of Streets made to cover the cost and expenses of the work done upon Alley in Block 17, University Heights and referee's Partition Map of East One-half of Pueblo Lot 1110 within the limits as described in said Resolution of Intention No. 41749, be, and the same is hereby approved and confirmed, and the Superintendent of Streets is hereby authorized to attach his warrant thereto and record the same in the manner and form required by law. Said warrant shall bear date of this order.

#### RESOLUTION NO. 43762

CONFIRMING THE SUPERINTENDENT OF STREETS' ASSESSMENT NO. 1071 FOR WORK UPON OHIO STREET IN THE CITY OF SAN DIEGO, CALIFORNIA, UNDER RESOLUTION OF INTENTION NO. 42448.

Notice of the time and place fixed for the hearing of appeals in the matter of Assessment No. 1071, made by the Superintendent of Streets of said City to cover the cost and expenses of the work done upon Ohio Street in said City, under Resolution of Intention No. 42448, adopted by the Common Council on the 25th day of July, 1927, having been duly given and made in the manner required by law, and the legal time for filing such appeals and the time fixed for hearing thereon having passed and elapsed, and no appeals in the matter of said assessment having been filed, and the Common Council being satisfied with the correctness of said assessment; NOW THEREFORE,

BE IT RESOLVED by the Common Council of the City of San Diego, that the said Assessment No. 1071 of the said Superintendent of Streets made to cover the cost and expenses of the work done upon Ohio Street within the limits as described in said Resolution of Intention No. 42448, be, and the same is hereby approved and confirmed, and the Superintendent of Streets is hereby authorized to attach his warrant thereto and record the same in the manner and form required by law. Said warrant shall bear date of this order.

235

## RESOLUTION NO. 43763

BE IT RESOLVED by the Common Council of the City of San Diego, as follows: That the plans, drawings, typical cross-sections and specifications for the paving and otherwise improving of Arizona Street, between the south line of Polk Avenue and the north line of El Cajon Avenue, in the City of San Diego, California, as prepared by the City Engineer of said City, and filed in the Office of the City Clerk of said City, November 26,1927, under Document No. 215925, be, and the same are hereby approved and adopted as the official plans, drawings, typical cross-sections and specifications for doing the said work and making said improvement.

AND BE IT FURTHER RESOLVED, that that certain plat No. 1120, showing the exterior boundaries of the district of lands in said City to be included in the assessment for the improvement of said Arizona Street, within the limits above mentioned, be, and the same is hereby approved; and the City Clerk of said City is hereby directed to file said plat in the Office of the City Engineer of said City.

#### RESOLUTION NO. 43764

BE IT RESOLVED by the Common Council of the City of San Diego, as follows: That the plans, drawings, typical cross-sections and specifications for the paving and otherwise improving of JEFFERSON STREET, between the southeasterly line of Witherby Street and the southwesterly line of California Street; of CALIFORNIA STREET, between the northwesterly line of Henry Street produced southwesterly and the northeasterly production of the southeasterly line of Lot 8, Block 202 Middletown; of WITHERBY STREET, between the northwesterly production of the northeasterly and southwesterly lines of Jefferson Street; of ESTUDILLO STREET, between the southeasterly production of the southwesterly line of Lot 7, Block 205, Middletown, and the southwesterly line of Jefferson Street; of BANDINI STREET, between the southeasterly production of the southwesterly line of Lot 7, Block 217, Middletown and the southwesterly line of Jefferson Street; and of PUBLIC RIGHTS-OF-WAY over Lots 8, 9, 10, 11 and 12, Block 202, Lots 7, 8, 9, 10, 11 and 12 in Block 205, Lots 7, 8, 9, 10, 11 and 12 in Block 214, and Lots 7, 8, 9, 10, 11 and 12 in Block 217, of Middletown, in the City of San Diego, California, as prepared by the City Engineer of said City, and filed in the Office of the City Clerk of said City, November 19, 1927, under Document No. 215011, be, and the same are hereby approved and adopted as the official plans, drawings, typical crosssections and specifications for doing the said work and making said improvement.

AND BE IT FURTHER RESOLVED, that that certain plat No. 1092, showing the exterior boundaries of the district of lands in said City to be included in the assessment for the improvement of said Streets and public rights-of-way, within the limits above mentioned, be, and the same is hereby approved; and the City Clerk of said City is hereby directed to file said plat in the Office of the City Engineer of said City.

#### RESOLUTION NO. 43765

BE IT RESOLVED by the Common Council of the City of San Diego, as follows: That the plans, drawings, typical cross-sections and specifications for the grading, paving and otherwise improving of MARINE STREET, between the east line of Neptune Place and t the westerly line of Draper Avenue produced northerly; of SEA LANE, between the east line of Neptune Place and the easterly line of Monte Vista Avenue produced southerly; of VISTA DEL MAR AVENUE, between the northerly line of Sea Lane and the north line of La Jolla Beach; of MONTE VISTA AVENUE, between the northerly line of Sea Lane and the northerly line of La Jolla Beach; of OLIVETAS AVENUE, between the northerly line of Sea Lane and the northerly line of La Jolla Beach; and of CUVIER STREET, between the northerly line of Sea Lane and the southerly line of Pearl Street, in the City of San Diego, California, as prepared by the City Engineer of said City, and filed in the Office of the City Clerk of said City November 19,1927, under Document No. 215022, be, and the same are hereby approved and adopted as the official plans, drawings, typical cross-sections and specifications for doing the said work and making said improvement.

AND BE IT FURTHER RESOLVED, that that certain plat No. 1087, showing the exterior boundaries of the district of lands in said City to be included in the assessment for the improvement of said Streets, within the limits above mentioned, be, and the same is hereby approved; and the City Clerk of said City is hereby directed to file said plat in the Office of the City Engineer of said City.

#### RESOLUTION NO. 43766

BE IT RESOLVED by the Common Council of the City of San Diego, as follows:

That the plans, drawings, typical cross-sections and specifications for the grading, paving, sidewalking and curbing of MYRTLE AVENUE, between the easterly line of Mississippi Street and the westerly line of Texas Street, in the City of San Diego, California, as prepared by the City Engineer of said City, and filed in the Office of the City Clerk of said City, November 26, 1927, under Document No. 215928; be, and the same are hereby approved and adopted as the Official plans, drawings, typical cross-sections and specifications for doing the said work and making said improvement.

AND BE IT FURTHER RESOLVED, that that certain plat No. 1169, showing the exterior boundaries of the district of lands in said City to be included in the assessment for the improvement of said Myrtle Avenue, within the limits above mentioned, be, and the same is hereby approved; and the City Clerk of said City is hereby directed to file said plat in the Office of the City Engineer of said City.

**E** E S O L U T I O N NO. 43767 BE-IT RESOLVED by the Common Council of the City of San Diego, as follows: THAT the plans, drawings, typical cross-sections and specifications for the paving and otherwise improving of 31ST STREET, between the northerly line of Elm Street and the northerly-line of Grape Street, in the City of San Diego, California, as prepared by the City Engineer of said City, and filed in the Office of the City Clerk of said City October 29, 1927, under Document No: 214151, be, and the same are hereby approved and adopted as the official plans, drawings, typical cross-sections and specifications for doing the said work and making said improvement.

AND BE IT FURTHER RESOLVED, that that certain plat No. 1155, showing the exterior boundaries of the district of lands in said City to be included in the assessment for the improvement of said 31st Street, within the limits above mentioned, be, and the same is hereby approved; and the City Clerk of said City is hereby directed to file said plat in the Office of the City Engineer of said City.

RESOLUTIONUOF AWARD NO. 43768 ALLEY IN BLOCK 4, CLIFTON ADDITION TO CITY HEIGHTS, REDWOOD STREET AND THORN STREET.

RESOLVED, that the Common Council of the City of San Diego, California, having in open session on the 28th day of November, 1927, opened, examined and publicly declared all sealed proposals or bids for the following work to be done and improvement to be made in said City, to-wit:

All the improvement described in Resolution of Intention No. 42960 adopted by the Common Council September 19, 1927, and on file in the Office of the City Clerk of said City, for the construction of water mains in the ALLEY IN BLOCK 4, CLIFTON ADDITION TO CHTY HEIGHTS, REDWOOD STREET and THORM STREET, in said City, within the limits and as particularly described in said Resolution of Intention.

For a particular description of the work reference is hereby made to said Resolution of Intention.

The costs and expenses of said work and improvement are to be assessed upon the district which is more particularly described in said Resolution of Intention.

The said Common Council determined that serial bonds extending over a period of nine years from the second day of January next succeeding the fifteenth day of the next November following their date, bearing interest at the rate of seven per cent. per annum, shall be issued to represent assessments of twenty-five dollars or more for the expenses of said work and improvement, as provided by the Improvement Act of 1911, and amendments thereto.

For further particulars, reference is hereby made to said Resolution of Intention. Said Common Council hereby rejects all of said proposals or bids, except the next herein mentioned, and hereby awards the contract for said work or improvement to the lowest, regular, responsible bidder, to-wit: To H. H. PETERSON at the prices named in his bid, for said work, on file in the Office of the Clker of said City of San Diego, to-wit:

Six-inch water main with all appurtenances, laid, per lineal foot, \$2.00 The City Clerk of said City is hereby directed to cause a notice of this award to be published twice in the Evening Tribune, a daily newspaper published and circulated in said City, and hereby designated for that purpose by said Common Council.

Passed and adopted by the said Common Council of the said City of San Diego, California, this 5th day of December, 1927, by the following vote, to-wit: AYES-Councilmen Bruschi, Dowell, Maire, McMullen and Seifert NOES-None

ABSENT-None

# FRANK W. SEIFERT

President prostempore of the Common Council of the City of San Diego, California. I HEREBY CERTIFY that the above and foregoing Resolution of Award was passed by the Common Council of the said City of San Diego, at the time and by the vote above stated.

ALLEN H. WRIGHT

(SEAL)

14.5

City Clerk of the City of San Diego, California, and Ex-Officio Clerk of the Common Council of the City of San Diego, By CLARK M. FOOTE, JR.,

Deputy.

## RESOLUTION OF AWARD NO. 43769 MISSION AVENUE.

RESOLVED, that the Common Council of the City of San Diego, California, having in open session on the 28th day of November, 1927, opened, examined and publicly declared all sealed proposals or bids for the following work to be done and improvement to be made in said City, to-wit:

All the Street work described in Resolution of Intention No. 43119 adopted by the Common Council October 3, 1927, and on file in the Office of the City Clerk of said City, for the construction of sidewalks and curbs in MISSION AVENUE, in said City, within the limits and as particularly described in said Resolution of Intention.

For a particular description of the work reference is hereby made to said Resolution of Intention.

The said Common Council determined that serial bonds extending over a period of nine years from the second day of January next succeeding the fifteenth day of the next November following their date, bearing interest at the rate of seven per cent. per annum, shall be issued to represent assessments of twenty-five dollars or more for the expenses of said work and improvement, as provided by the Improvement Act of 1911, and amendments thereto.

For further particulars, reference is hereby made to said Resolution of Intention. Said Common Council hereby rejects all of said proposals or bids, except the next herein mentioned, and hereby awards the contract for said work or improvement to the lowest, regular, responsible bidder, to-wit: To V. A. OLSON at the prices named in his bid, for said work, on file in the Office of the Clerk of said City of San Diego, to-wit: The City Clerk of said City is hereby directed to cause a notice of this award to be published twice in the Evening Tribune, a daily newspaper published and circulated in said City, and hereby designated for that purpose by said Common Council. Passed and adopted by the said Common Council of the said City of San Diego, California, this 5th day of December, 1927, by the following vote, to-wit: AYES-Councilmen Bruschi, Dowell, Maire, McMullen and Seifert NOE'S-None ABSENT-None FRANK W. SEIFERT President pro tempore of the Common Council of the City of San Diego, California. I HEREBY CERTIFY that the above and foregoing Resolution of Award was passed by the Common Council of the said City of San Diego, at the time and by the vote above stated. ALLEN H. WRIGHT City Clerk of the City of San Diego, California, and Ex-Officio (SEAL) Clerk of the Common Council of the City of San Diego. By CLARK M. FOOTE, JR., Deputy. RESOLUTION OF AWARD NO. 43770 WIGHTMAN STREET. RESOLVED, that the Common Council of the City of San Diego, California, having in open session on the 28th day of November, 1927, opened, examined and publicly declared all sealed proposals or bids for the following work to be done and improvement to be made in said City, to-wit:

All the Street work and improvement described in Resolution of Intention No. 43120 adopted by the Common Council October 3, 1927, and on file in the Office of the City Clerk of said City, for the grading, paving and otherwise improving of WIGHTMAN STREET, in said City, within the limits and as particularly described in said Resolution of Intention.

For a particular description of the work reference is hereby made to said Resolution of Intention.

The costs and expenses of said work and improvement are to be assessed upon the district which is more particularly described in said Resolution of Intention.

The said Common Council determined that serial bonds extending over a period of nine years from the second day of January next succeeding the fifteenth day of the next November following their date, bearing interest at the rate of seven per cent. per annum, shall be issued to represent assessments of twenty-five dollars or more for the expenses of said work and improvement, as provided by the Improvement Act of 1911, and amendments thereto.

For further particulars, reference is hereby made to said Resolution of Intention. Said Common Council hereby rejects all of said proposals or bids, except the next herein mentioned, and hereby awards the contract for said work or improvement to the lowest, regular, responsible bidder, to-wit: To BUTTERFIELD CONSTRUCTION CO. at the prices named in its bid, for said work, on file in the office of the Clerk of said City of San Diego, to-wit:

Excavation, per cubic yard,	
Embankment, per cubic yard,	
Pavement, per square foot,	
Sidewalk, per square foot,	
Curb, per lineal foot,	
Water services, EACH,	
Six-inch water pipe with all appurtenances, laid, per lineal foot,	
Six-inch sewer main, laid, per lineal foot,	
Manholes, EACH,	
Dead ends, EACH,	
Four-inch sewer laterals (concrete), EACH,	
Six-inch sewer laterals (concrete), EACH,	
Four-inch sewer laterals (C.I.), EACH,	
Six-inch sewer laterals (C.I.), EACH,	
Fire hydrants with connection to main, EACH,	
mi and an in a state to humber device the area a method of the among to h	<u> </u>

The City Clerk of said City is hereby directed to cause a notice of this award to be published twice in the Evening Tribune, a daily newspaper published and circulated in said City, and hereby designated for that purpose by said Common Council.

Passed and adopted by the said Common Council of the said City of San Diego, California, this 5th day of December, 1927, by the following vote, to-wit: AYES-Councilmen Bruschi, Dowell, Maire, McMullen and Seifert NOES-None

ABSENT-None

FRANK W. SEIFERT

President protempore of the Common Council of the City of San Diego, California.

I HEREBY CERTIFY that the above and foregoing Resolution of Award was passed by the Common Council of the said City of San Diego, at the time and by the vote above stated. ALLEN H. WRIGHT

City Clerk of the City of San Diego, California, and Ex-Officio Elerktof the Common Council of the City of San Diego.

(SEAL)

By CLARK M. FOOTE, JR.,

Deputy.

#### RESOLUTION OF AWARD NO. 43771 28TH STREET.

RESOLVED, that the Common Council of the City of San Diego, California, having in open session on the 28th day of November, 1927, opened, examined and publicly declared all sealed proposals or bids for the following work to be done and improvement to be made in said City, to-wit:

All the Street work and improvement described in Resolution of Intention No. 43121 adopted by the Common Council October 3, 1927, and on file in the Office of the City Clerk of said City, for the grading, paving and otherwise improving of 28TH STREET, in said City, within the limits and as particularly described in said Resolution of Intention.

For a particular description of the work reference is hereby made to said Resolution of Intention.

The costs and expenses of said work and improvement are to be assessed upon the district which is more particularly described in said Resolution of Intention.

The said Common Council determined that serial bonds extending over a period of nine years from the second day of January next succeeding the fifteenth day of the next November following their date, bearing interest at the rate of seven per cent. per annum, shall be issued to represent assessments of twenty-five dollars or more for the expenses of said work and improvement, as provided by the Improvement Act of 1911, and amendments thereto. For further particulars, reference is hereby made to said Resolution of Intention. Said Common Council hereby rejects all of said proposals or bids, except the next herein mentioned, and hereby awards the contract for said work or improvement to the lowest, regular, responsible bidder, to-wit: To GRIFFITH COMPANY at the prices named in its bid, for said work, on file in the Office of the Clerk of said City of San Diego, to-wit: 1.00 The City Clerk of said City is hereby directed to cause a notice of this award to be published twice in the Evening Tribune, a daily newspaper published and circulated in said City, and hereby designated for that purpose by said Common Council. Passed and adopted by the said Common Council of the said City of San Diego, California, this 5th day of December, 1927, by the following vote, to-wit: AYES-Councilmen Bruschi, Dowell, Maire, McMullen and Seifert NOE S-None ABSENT-None FRANK W. SEIFERT President pro tempore of the Common Council of the City of San Diego, California. · · ··· · ·

· I HEREBY CERTIFY that the above and foregoing Resolution of Award was passed by the Common Council of the said City of San Diego, at the time and by the wote above stated. ALLEN H. WRIGHT City Clerk of the City of San Diego, California, and Ex-Officio (SEAL) Clerk of the Common Council of the City of San Diego: By CLARK M. FOOTE, JR Deputy. RESOLUTION ORDERING WORK NO. 43772 ALLEY IN BLOCK 11 UNIVERSITY HEIGHTS AND BLOCK 11, UNIVERSITY HEIGHTS SUBDIVISION OF PUEBLO LOT 1113. RESOLVED, by the Common Council of the City of San Diego, California, that the public interest and convenience require the work hereinafter described to be done, and therefore the said Common Council hereby orders the following work to be done and improvement to be made in said City, to-wit: All the Street work and improvement described in Resolution of Intention No. 43402, adopted by the Common Council October 31, 1927, and on file in the Office of the City Clerk of said City, for the grading, paving and otherwise improving of the ALLEY IN BLOCK 11, UNIVERSITY HEIGHTS AND BLOCK 11 UNIVERSITY HEIGHTS SUBDIVISION OF PUEBLO LOT 1113, in said City, within the limits and as particularly described in said Resolution of Intention. For a particular description of the work reference is hereby made to said Resolution of Intention. The costs and expenses of said work and improvement are to be assessed upon the dis # trict which is more particularly described in said Resolution of Intention. The said Common Council determined that serial bonds extending over a period of nine years from the second day of January next succeeding the fifteenth day of the next November following their date, bearing interest at the rate of seven per cent. per annum, shall be issued to represent assessments of twenty-five dollars or more for the expenses of said work and improvement, as provided by the Improvement Act of 1911, and amendments thereto. For further particulars, reference is hereby made to said Resolution of Intention. The City Clerk of said City is hereby directed to post conspicuously for five (5) days, on or near the Council Chamber door of the said Common Council, in the manner and form required by law, a notice with specifications inviting sealed proposals or bids for doing the work ordered; and said Clerk is hereby directed to publish twice in the Evening Tribune, a daily newspaper published and circulated in said City, and hereby designated for that purpose by said Common Council a notice inviting such proposals for doing the said work, and re " ferring to the specifications posted or on file. Passed and adopted by the Common Council of the said City of San Diego, California, this 5th day of December, 1927, by the following vote, towwit: -AYES-Councilmen Bruschi, Dowell, Maire, McMullen and Seifert NOE S-None ABSENT-None FRANK W. SEIFERT President pro tempore of the Common Council of the City of San Diego, California. I HEREBY CERTIFY that the above and foregoing Resolution Ordering Work was passed by the Common Council of the said City of San Diego, at the time and by the vote above stated. ALLEN H. WRIGHT" City Clerk of the City of San Diego, California, and Ex-Officio Clerk of the Common Council of the City of San Diego. (SEAL) By CLARK M. FOOTE, JR., Deputy: **RESOLUTION ORDERING WORK NO. 43773** ALLEY IN BLOCK 75, UNIVERSITY HEIGHTS. RESOLVED, by the Common Council of the City of San Diego, California, that the public interest and convenience require the work hereinafter described to be done, and therefore the said Common Council hereby orders the following work to be done and improvement to be made in said City, to-wit: All the Street work and improvement described in Resolution of Intention No. 43403, adopted by the Common Council October 31, 1927, and on file in the Office of the City Clerk of said City, for the grading, paving and otherwise improving of the ALLEY IN BLOCK 75, UNIVERSITY HEIGHTS, in said City, within the limits and as particularly described in said Resolution of Intention. For a particular description of the work reference is hereby made to said R<sub>é</sub>solution. of Intention.

The costs and expenses of said work and improvement are to be assessed upon the district which is more particularly described in said Resolution of Intention.

The said Common Council determined that serial bonds extending over a period of nine years from the second day of January next succeeding the fifteenth day of the next November following their date, bearing interest at the rate of seven per cent. per annum, shall be issued to represent assessments of twenty-five dollars or more for the expenses of said work and improvement, as provided by the Improvement Act of 1911, and amendments thereto.

For further particulars, reference is hereby made to said Resolution of Intention.

The City Clerk of said City is hereby directed to post conspicuously for five (5) days, on or near the Council chamber door of the said Common Council, in the manner and form required by law, a notice with specifications inviting sealed proposals of bids for doing the work or dered; and said Clerk is hereby directed to publish twice in the Evening Tribune, a daily newspaper published and circulated in said City, and hereby designated for that purpose by said Common Council a notice inviting such proposals for doing the said work, and referring to the specifications posted or on file.

Passed and adopted by the Common Council of the said City of San Diego, California, this 5th day of December, 1927, by the following vote, to-wit: AYES-Councilmen Bruschi, Dowell, Maire, McMullen and Seifert NOES-None

## ABSENT-None

FRANK W. SEIFERT

President pro tempore of the Common Council of The City of San Diego, California.

I HEREBY CERTIFY that the above and foregoing Resolution Ordering Work was passed by the Common Council of the said City of San Diego, at the time and by the vote above stated. ALLEN H. WRIGHT City Clerk of the City of San Diego, California, and Ex-Officio (SEAL) Clerk of the Common Council of the City of San Diego. By CLARK M. FOOTE, JR.,

Deputy.

RESOLUTION ORDERING WORK NO. 43774 ALLEY IN GRANDVIEW ADDITION AND BLOCK 53, C.L.CARR'S SUBDIVISION, AND 28TH STREET.

RESOLVED by the Common Council of the City of San Diego, California, that the public interest and convenience require the work hereinafter described to be done, and therefore the said Common Council hereby orders the following work to be done and improvement to be made in said City, to-wit:

All the Street work and improvement described in Resolution of Intention No. 43400, adopted by the Common Council, October 31, 1927, and on file in the Office of the City Clerk of said City, for the grading, paving and otherwise improving of the ALLEY IN GRANDVIEW ADD-ITION AND BLOCK 53, C. L. CARR'S SUBDIVISION, and 28TH STREET, in said City, within the limits and as particularly described in said Resolution of Intention.

For a particular description of the work reference is hereby made to said Resolution of Intention.

The costs and expenses of said work and improvement are to be assessed upon the distpict which is more particularly described in said Resolution of Intention.

The said Common Council determined that serial bonds extending over a period of nine years from the second day of January next succeeding the fifteenth day of the next November following their date, bearing interest at the rate of seven per cent. per annum, shall be issued to represent assessments of twenty-five dollars or more for the expenses of said work and improvement, as provided by the Improvement Act of 1911, and amendments thereto.

For further particulars, reference is hereby made to said Resolution of Intention.

The City Clerk of said City is hereby directed to post conspicuously for five (5) days, on or near the Council chamber door of the said Common Council, in the manner and form required by law, a notice with specifications inviting sealed proposals or bids for doing the work ordered; and said Clerk is hereby directed to publish twice in the Evening Tribune, a daily newspaper published and circulated in said City, and hereby designated for that purpose by said Common Council a notice inviting such proposals for doing the said work, and referring to the specifications posted or on file.

Passed and adopted by the Common Council of the said City of San Diego, California, this 5th day of December, 1927, by the following vote, to-wit: AYES-Councilmen Bruschi, Dowell, Maire, McMullen and Seifert NOES-None ABSENT-None

#### FRANK W. SEIFERT

# President pro tempore of the Common Council of

The City of San Diego, California. I HEREBY CERTIFY that the above and foregoing Resolution Ordering Work was passed by the Common Council of the said City of San Diego, at the time and by the vote above stated. ALLEN H. WRIGHT

(SEAL)

- 4

City Clerk of the City of San Diego, California, and Ex-Officio Clerk of the Common Council of the City of San Diego. By CLARK M. FOOTE, JR.,

Deputy.

## RESOLUTION ORDERING WORK NO. 43775 SUNSET CLIFFS BOULEVARD.

RESOLVED, by the Common Council of the City of San Diego, California, that the public interest and convenience require the work hereinafter described to be done, and therefore the said Common Council hereby orders the following work to be done and improvement to be made in said City, to-wit:

All the Street work and improvement described in Resolution of Intention No. 43399, adopted by the Common Council, October 31, 1927, and on file in the Office of the City Clerk of said City, for the paving and otherwise improving of SUNSET CLIFFS BOULEVARD, in said City, within the limits and as particularly described in said Resolution of Intention.

For a particular description of the work reference is hereby made to said Resolution of Intention.

The costs and expenses of said work and improvement are to be assessed upon the district which is more particularly described in said Resolution of Intention.

The said Common Council determined that sevial bonds extending over a period of nine years from the second day of January next succeeding the fifteenth day of the next November following their date, bearing interest at the rate of seven per cent. per annum, shall be issued to represent assessments of twenty-five dollars of more for the expenses of said work and improvement, as provided by the Improvement Act of 1911, and amendments thereto.

For further particulars, reference is hereby made to said Resolution of Intention. The City Clerk of said City is hereby directed to post conspicuously for five (5) days, on or near the Council chamber door of the said Common Council, in the manner and form

required by law, a notice with specifications inviting sealed proposals or bids for doing the work ordered; and said Clerk is hereby directed to publish twice in the Evening Tribune, a daily newspaper published and circulated in said City, and hereby designated for that purpose by said Common Council a notice inviting such proposals for doing the said work, and referring to the specifications posted or on file.

Passed and adopted by the Common Council of the said City of San Diego, California, this 5th day of December, 1927, by the following vote, to-wit: AYES-Councilmen Bruschi, Dowell, Maire, McMullen and Seifert

NOES-None ABSENT-None

(SEAL)

FRANK W. SEIFERT

President pro tempore of the Common Council of the City of San Diego, California.

I HEREBY CERTIFY that the above and foregoing Resolution Ordering Work was passed by the Common Council of the said City of San Diego, at the time and by the vote above stated. ALLEN H. WRIGHT

City Clerk of the City of San Diego, California, and Ex-Officio Clerk of the Common Council of the City of San Diego.

By CLARK M. FOOTE, JR.,

Deputy.

## RESOLUTION ORDERING WORK NO. 43776

WHITTIER STREET, EDITH LANE, WILLOW STREET, WESTCLIFFE PLACE, ROSECRANS STREET AND PUBLIC RIGHTS-OF-WAY. RESOLVED, by the Common Council of the City of San Diego, California, that the public interest and convenience require the work hereinafter described to be done, and therefore the said Common Council hereby orders the following work to be done and improvement to be made in said City, to-wit:

All the Street work and improvement described in Resolution of Intention Nol 43398, adopted by the Common Council October 31, 1927, and on file in the Office of the City Clerk of said City, for the grading, paving and otherwise improving of WHITTIER STREET, EDITH LANE, WILLOW STREET, WESTCLIFFE PLACE, ROSECRANS STREET and PUBLIC RIGHTS-OF-WAY, in said City, within the limits and as particularly described in said Resolution of Intention.

For a particular description of the work reference is hereby made to said Resolution of intention.

The costs and expenses of said work and improvement are to be assessed upon the district which is more particularly described in said Resolution of Intention.

The said Common Council determined that serial bonds extending over a period of mine years from the second day of January next succeeding the fifteenth day of the next November following their date, bearing interest at the rate of seven per cent. per annum, shall be issued to represent assessments of twenty-five dollars or more for the expenses of said work and improvement, as provided by the Improvement Act of 1911, and amendments thereto:

For further particulars, reference is hereby made to said Resolution of Intention. The City Clerk of said City is hereby directed to post conspicuously for five (5) days, on or near the Council chamber door of the said Common Council, in the manner and form required by law, a notice with specifications inviting sealed proposals or bids for doing the work ordered; and said Clerk is hereby directed to publishetwice in the Evening Tribune, a daily newspaper published and circulated in said City, and hereby designated for that purpose by said Common Council a notice inviting such proposals for doing the said work, and referring to the specifications posted or on file.

Passed and adopted by the Common Council of the said City of San Diego, California, this 5th day of December, 1927, by the following vote, to-wit: AYES-Councilmen Bruschi, Dowell, Maire, McMullen and Seifert NOES-None ABSENT-None

> FRANK W. SEIFERT President pro tempore of the Common Council of the

City of San Diego, California.

I HEREBY CERTIFY that the above and foregoing Resolution Ordering Work was passed by the Common Council of the said City of San Diego, at the time and by the vote above stated. ALLEN H. WRIGHT

City Clerk of the City of San Diego, California, and Dx-Officio Clerk of the Common Council of the City of San Diego. By CALRK M. FOOTE, JR.,

Deputy.

R E S O L U T I O N NO: 43777 REJECTING BIDS, AND DIRECTING CITY CLERK TO RE-ADVERTISE FOR SEALED PROPOSALS OR BIDS ON THE ALLEY IN BLOCK 164, UNIVERSITY HEIGHTS.

(SEAL)

WHEREAS, the Common Council of the City of San Diego, California, did in open session on Monday, November 21, 1927, open, examine and publicly declare all sealed proposals or bids offered for doing the work orderednin Resolution Ordering Work No. 43397, adopted by said Common Council on October 31, 1927, wherein and whereby said Common Council did order certain work and improvement to be done and made upon the ALLEY IN BLOCK 164, UNIVERSITY HEIGHTS, in said City, within the limits described in Resolution of Intention No. 43021, adopted by the Common Council September 26, 1927, which Resolution is by reference thereto incorporated herein and made a part hereof; and

WHEREAS, this Common Council deems it for the public good to reject all proposals or bids offered for doing said work, NOW, THEREFORE,

BE IT RESOLVED by the Common Council of the City of San Diego, as follows:

That the Common Council hereby rejects all of the proposals and bids offered for doing the said work described in said Resolution Ordering Work No. 43397, and more particularly described in Resolution of Intention No. 43021.

AND BE IT FURTHER RESOLVED, that the City Clerk of said City be, and he is hereby authorized and directdd to readvertise notice calling for sealed proposals or bids for doing the work described in said Resolution No. 43397, ordering the improvement work on said ALLEY IN BLOCK 164, UNIVERSITY HEIGHTS, as in the first instance. That said readvertising shall be done and made in strict conformity to the orders and directions contained in said Resolution No. 43397 ordering work, and for the time and in the manner and in the newspaper in said Resolution No. 43397 particularly designated and ordered.

Passed and adopted by the said Common Council of the said City of San Diego, California, this 5th day of December, 1927, by the following vote, to-wit: AYES-Councilmen Bruschi, Dowell, Maire, McMullen and Seifert NOES-None

ABSENT-None FRANK W. SEIFERT President protempore of the Common Council of the City of San Diego, California. I HEREBY CERTIFY that the above and foregoing Resolution was passed by the Common Council of the said City of San Diego, at the time and by the vote, above stated. ALLEN H. WRIGHT City Clerk of the City of San Diego, California, and Ex-Officio Clerk of the Common Council of the City of San Diego. By CLARK M. FOOTE, JR., Deputy:

#### RESOLUTION ORDERING WORK NO. 43778 68TH STREET.

WHEREAS, the public interest and convenience of said City require the work hereinafter described to be done; and

WHEREAS, objections against the extent of the district of lands to be affected by the said improvement having been filed, and said objections having been duly and regularly set down for hearing, and notice thereof having been duly given in the manner required by law, and after hearing upon the said objections having been duly had, the same were by order of the Common Council of the City of San Diego, by its order duly given and made, denied and overruled, and the time prescribed during which objections to said work and improvement might be made having expired, NOW, THEREFORE,

BE IT RESOLVED by the Common Council of the City of San Diego, as follows:

That the said Common Council hereby orders the following work to be done and improvement to be made in said City, to-wit: The opening and extending of 68TH STREET, in said City, between Wunderlin Avenue and Brooklyn Avenue, in accordance with Resolution of Intention No. 43124, declaring the intention of said Common Council to order said work done, adopted by said Common Council on the 3rd day of October, 1927.

BE IT FURTHER RESOLVED, that subject to removal by said Common Council at any time for cause, J. M. Loop, Frank Thompson and Ed. A. Seare be, and they are hereby appointed Commissioners to assess the benefits and damages, and to have general supervision of the proposed work and improvement until the completion thereof, in compliance with that certain Act of the Legislature of the State of California, entitled: "An Act to provide for laying out, opening, extending, widening, straightening, or closing up in whole or in part, any Street, square, lane, alley, court or place within municipalities, and to condemn and acquire any and all land and property necessary or convenient for that purpose," approved March 6,1889, and all Acts supplementary thereto, or amendatory thereof. Before profeeding with the performance of their duties, each of said Commissioners

Before profeeding with the performance of their duties, each of said Commissioners shall file with the Clerk of this Common Council an affidavit, and a bond to the State of California, in the sum of five thousand dollars (\$5,000.00); to faithfully perform the duties of his office, in the manner and form required by law.

AND BE IT FURTHER RESOLVED, that the Compensation of said Commissioners be, and the same is hereby fixed at the sum of Fifty and no/100 dollars (\$50.00) for each of said Commissioners.

Passed and adopted by the said Common Council of the said City of San Diego, California, this 5th day of December, 1927, by the following vote, to-wit: ATES-Councilmen Bruschi, Dowell, Maire, McMullen and Seifert NOES-None ABSENT-None

FRANK W. SEIFERT

President pro tempore of the Common Council

of the City of San Diego, California.

I HEREBY CERTIFY that the above and foregoing Resolution was passed by the Common Council of the said City of San Diego, at the time and by the vote, above stated.

ALLEN H. WRIGHT

(SEAL)

City Clerk of the City of San Diego; California; and Ex-Officio Clerk of the Common Council of the City of San Diego. By CLARK M. FOOTE, JR.,

Deputy.

241

## R E S O L U T I O N NO: 43779 DIRECTING NOTICE INVITING SEALED PROPOSALS. LOGAN AVENUE LIGHTING DISTRICT NO: 1.

BE IT RESOLVED by the Common Council of the City of San Diego, California, as follows:

That the City Clerk of the City of San Diego, California, be, and he hereby is, directed to publish for two days, in the newspaper hereinafter designated, in the manner and form required by law, notice inviting sealed proposals or bids for doing all of the following work, to-wit:

The furnishing of electric current for the lighting of LOGAN AVENUE, between the northwesterly line of Evans Street and the easterly line of 26th Street; and of 26TH STREET, between the southerly line of Marcey Street produced westerly and the northerly line of National Avenue, in the City of San Diego, California; together with the maintenance of the posts, wires, conduits and lamps on said Logan Avenue and 26th Street, within said limits. Such furnishing of electric current and such maintenance of appliances shall be for the period of one year from and after November 16, 1927, to-wit, to and including November 15, 1928.

All of said work shall be done strictly in accordance with the plans and specifications contained in the report of the City Engineer of said City, being Document entitled: "Engineer's Report on Logan Avenue lighting District No. 1" on file in the Office of the City Clerk of said City of San Diego.

That The Evening Tribune, a daily newspaper, published and circulated and of general circulation in said City of San Diego, is hereby designated as the newspaper in which said notice inviting sealed proposals for doing the said work, shall be published, in the manner and form, and by the persons required by law.

Passed and adopted by the said Common Council of the said City of San Diego, California, this 5th day of December, 1927, by the following vote, to-wit: AYES-Councilmen Bruschi, Dowell, Maire, McMullen and Seifert NOES-None

ABSENT-None

(SEAL)

#### FRANK W. SEIFERT

## President pro tempore of the Common Council of the

City of San Diego, California.

I HEREBY CERTIFY that the above and foregoing Resolution was passed by the Common Council of the said City of San Diego, at the time and by the vote, above stated.

ALLEN HI WRIGHT

City Clerk of the CITY of San Diego, California, and Ex-Officio

Clerk of the Common Council of said City of San Diego.

By CLARK M. FOOTE, JR.,

Deputy:

#### RESOLUTION NO. 43780

DIRECTING NOTICE INVITING SEALED PROPOSALS. SUNSET

CLIFFS LIGHTING DISTRICT NO. 1.

BE IT RESOLVED by the Common Council of the City of San Diego, California, as follows:

That the City Clerk of the City of San Diego, California, be, and he hereby is, directed to publish for two days, in the newspaper hereinafter designated, in the manner and form required by law, notice inviting sealed proposals or bids for doing all of the following work, to-wit:

The furnishing of electric current for the lighting of the following Streets in the City of San Diego, California, to-wit:

The southwesterly side of POINT LOMA AMENUE, between the southeasterly line of Sunset Cliffs Boulevard and the northwesterly line of Santa Barbara Street;

ADAIR STREET, between the southeasterly line of Sunset Cliffs Boulevard and the northwesterly line of Santa Barbara Street;

TIVOLI STREET, between the southeasterly line of Devonshire Drive and the northwesterly line of Santa Barbara Street;

GRANGER STREET, between the southeasterly line of Devonshire Drive and the northwesterly line of Novara Street; OSPREY STREET, between the southeasterly line of Sunset Cliffs Boulevard and the northwesterly line of Novara Street; ALHAMBRA STREET, between the easterly line of Devonshire Drive and the northwesterly line of Novara Street; TERRACE STREET, between the easterly line of Devonshire D, ive and the northwesterly line of Novara Street; The southeasterly side of SUNSET CLIFFS BOULEVARD, between the northerly line of Hill Street and the southwesterly curb line of Point Loma Avenue; CORDOVA STREET, between the northerly curb line of Hill Street and the southeasterly line of Sunset Cliffs Boulevard; DEVONSHIRE DRIVE, between the northwesterly line of Novara Street and the southwesterly line of Adair Street; EBERS STREET, between the northeasterly line of Adair Street and the southwesterly line of Point Loma Avenue; FROUDE STREET, between the southwesterly line of Point Loma Avenue and the easterly line of Sunset Chiffs Boulevard; GUIZOT STREET, between the easterly line of Sunset Cliffs Boulevard and the southwesterly line of Point Loma Avenue; The northwesterly side of NOVARA STREET, between the southeasterly line of Devonshire Drive and the westerly line of Santa Barbara Street; The northwesterly side of SANTA BARBARA STREET, between the southwesterly line of Point Loma Avenue and the southeasterly prolongation of the southwesterly line of the Alley in Block 8, Sunset Cliffs; and The northerly side of Hill Street, between the easterly line of Sunset Cliffs Boulevard and the southerly prolongation of the westerly line of Devonshire Drive; Together with the maintenance of the posts, wires, conduits and lamps on said Streets, within said limits. Such furnishing of electric current and such maintenance of appliances shall be for the period of two years from and after the 1st day of October, 1927, to-wit, to and including the 30th day of September, 1929. All of said work shall be done strictly in accordance with the plans, and specifications contained in the report of the City Engineer of said City, being Document entitled: "Engineer's Report for Sunset Cliffs Lighting District No. 1", on file in the Office of the City Clerk of said City of San Diego. That the Evening Tribune, a daily newspaper, published and circulated and of general circulation in said City of San Diego, is hereby designated as the newspaper in which said notice inviting sealed proposals for doing the said work, shall be published, in the manner and form, and by the persons required by law. Passed and adopted by the said Common Council of the said City of San Diego, California, this 5th day of December, 1927, by the following vote, to-wit: AYES-Councilmen Bruschi, Dowell, Maire, McMullen and Serfert NOES-None ABSENT-None FRANK W. SEIFERT President pro tempore of the Common Council of the City of San Diego, California. I HEREBY CERTIFY that the above and foregoing Resolution was passed by the Common Council of the said City of San Diego, at the time and by the vote, above stated. ALLEN H. WRIGHT City Clerk of the City of San Diego, California, and Ex-Officio (SEAL) Clerk of the Common Council of said City of San Diego. By CLARK M. FOOTE, JR., Deputy. RESOLUTION NO. 43781 DIRECTING NOTICE INVITING SEALED PROPOSALS. SIXTEENTH STREET LIGHTING DISTRICT NO. 1. BE IT RESOLVED by the Common Council of the City of San Diego, California, as follows: That the City Clerk of the City of San Diego, California, be, and he hereby is, directed to publish for two days, in the newspaper hereinafter designated, in the manner and form required by law, notice inviting sealed proposals or bids for doing all of the following work, to-wit:

The furnishing of electric current for the lighting of SIXTEENTH STREET, between the southerly curb line of C Street and the southerly line of Sherman's Addition, in the City of San Diego, California; together with the maintenance of the posts, wires, conduits and lamps on said Sixteenth Street, within said limits. Such furnishing of electric current and such maintenance of appliances shall be for the period of seven months and eighteen days from and after the 13th day of November, 1927, to-wit, to and including the 30th day of June, 1928.

All of said work shall be done strictly in accordance with the plans and specifications contained in the report of the City Engineer of said City, being Document entitled, "Engineer's Report on Sixteenth Street Lighting District No. 1" on file in the Office of the City Clerk of said City of San Diego.

That the Evening Tribune, a daily newspaper, published and circulated and of general circulation in said City of San Diego, is hereby designated as the newspaper in which said notice inviting sealed proposals for doing the said work, shall be published, in the manner and form, and by the persons required by law.

Passed and adopted by the said Common Council of the said City of San Diego, California, this 5th day of December, 1927, by the following vote, to-wit: AYES-Councilmen Bruschi, Dowell, Maire, McMullen and Seifert NOES-None ABSENT-None

FRANK W. SEIFERT President pro tempore of the Common Council of

The City of San Diego, California.

I HEREBY CERTIFY that the above and foregoing Resolution was passed by the Common Council of the said-City of San Diego, at the time and by the vote, above stated. ALLEN H. WRIGHT

City Clerk of the City of San Diego, California, and Ex-Officio Clerk of the Common Council of said City of San Diego.

By CLARK M. FOOTE, JR.,

Deputy.

(SEAL)

RESOLUTION OF INTENTION NO. 43782 MARINE STREET, SEA LANE, VISTA DEL MAR AVENUE, MONTE VISTA AVENUE, OLIVETAS AVENUE AND CUVIER STREET.

RESOLVED, that it is the intention of the Common Council of the City of San Diego, California, to order the following work to be done and improvement to be made in said City, to-wit:

That portions of MARINE STREET, in said City, between the east line of Neptune Place and the westerly line of Draper Avenue produced nor therly, be graded, and paved with a Portland cement concrete pavement, and that cement concrete curbs, cement concrete sidewalks, cement concrete sewer laterals and appurtenances, cement concrete sewer main, connections, fittings and appurtenances, cement concrete manholes, connections, fittings and appurtenances, cement concrete dead ends and appurtenances, cement concrete curb inlets and appurtenances, corrugated iron pipe culvert, connections, fittings and appurtenances, cast iron water main, connections, fittings and appurtenances, cast iron-gate-valves, valve boxes and covers, cast iron fire hydrants, connections, fittings and appurtenances, copper water a service connections and appurtenances, and reinforced cement concrete retaining walls and steps with galvanized iron pipe hand rails, connections, fittings and appurtenances be constructed therein.

That portions of SEA LANE, in said City, between the east line of Neptune Place and the easterly line of Monte Vista Avenue produced southerly, be paved with a Portland cement concrete pavement, and that cement concrete curbs, cement concrete sidewalks, cement concrete sewer main, connections, fittings and appurtenances, cement concrete manhole, connections, fittings and appurtenances, cement concrete sewer laterals, and appurtenances, cement concrete curb inlet and appurtenances corrugated iron pipe culverts, connections, fittings and appurtenances, cast iron water main, connections, fittings and appurtenances, cast iron gate valves, valve boxes and covers, and reinforced cement concrete retaining walls and steps with galvanized iron pipe hand rails, connections, fittings and appurtenances be constructed therein.

That portions of VISTA DEL MAR AVENUE, in said City, between the northerly line of Sea Lane and the north line of La Jolla Beach, be graded, and paved with a Portland cement concrete pavement, and that cement concrete curbs, cement concrete sidewalks, cement concrete sewer main, connections, fittings and appurtenances, cement concrete manholes, connections, fittings and appurtenances, cement concrete dead ends and appurtenances, cement concrete sewer laterals and appurtenances, cast iron water main, connections, fittings and appurtenances, cast iron gate valves, valve boxes and covers, cast iron fire hydrants, connections, fittings and appurtenances, and copper water service connections and appurtenances be constructed therein.

That portions of MONTE VISTA AVENUE, in said City, between the northerly line of Sea Lane and the northerly line of La Jolla Beach, be graded, and paved with a Portland cement concrete pavement, and that cement concrete curbs, cement concrete sidewalks, cement concrete sewer laterals and appurtenances, cast iron water main, connections, fittings and appurtenances, cast iron gate valve, valve boxes and covers, cast iron fire hydrants, connections, fittings and appurtenances, and copper water service connections and appurtenances be constructed therein.

That portions of OLIVETAS AVENUE, in said City, between the northerly line of Sea Lane and the northerly line of La Jolla Beach, be graded, and paved with a Portland cement concrete pavement, and that cement concrete curbs, cement concrete sidewalks, cement concrete sewer laterals and appurtenances, cast iron water main, connections, fittings and appurtenances, cast iron gate valves, valve boxes and covers, and copper water service connections and appurtenances be constructed therein.

That portions of CUVIER STREET, in said City, between the northerly line of Sea Lane and the southerly line of Pearl Street, be graded, and that cement concrete curbs and cement concrete sidewalks be constructed therein.

All of the said work hereinbefore generally described shall be constructed in the manner, at the locations, within the limits, of the materials, and of the dimensions as shown upon and in accordance with the plans, profiles, drawings, typical cross-sections and specifications therefor contained in Document No. 215022, on file in the Office of the City Clerk of said City, and copies of which are on file in the Office of the City Engineer of said City, and by this reference thereto all said plans, profiles, drawings, typical cross-sections and specifications are made a part hereof.

The said Common Council hereby determines and declares that serial bonds shall be issued to represent each assessment of twenty-five dollars or more remaining unpaid after the full expiration of thirty days from the date of the warrant, to represent the expenses of said work and improvement. Said serial bonds shall extend over a period of nine years from the second day of January next succeeding the fifteenth day of the next November following their date, and an even annual proportion of the principal sum thereof shall be payable by coupon on the second day of January every year after the fifteenth day of the next November following their date until the whole is paid. Said bonds shall bear interest at

the rate of seven per cent. per annum, interest payable semi-annually by coupon, on all sums unpaid until the whole of said principal and interest are paid. Said bonds shall be issued and the principal and interest thereof shall be paid under and in pursuance of the Improvement Act of 1911, and amendments thereto.

That the contemplated work and improvement hereinbefore mentioned is in the opinion of said Common Council of more than local and ordinary public benefit, and the expenses of such work and improvement are made chargeable upon the district hereinafter described, and said Common Council does hereby declare said district to be the district benefited by said work and improvement, and to be assessed to pay the costs and expenses thereof. Said district is described as follows, to-wit: All that real property in the said City of San Diego included within the exterior boundary lines of said district, as shown upon that certain plat No. 1087 , indicating the exterior boundary lines of such district, which plat, approved by the Common Council, is on file in the office of the City Engineer of said City; excepting therefrom all public streets, roads, alleys, avenues and highways. Reference is hereby made to said plat for a particular description of such district.

NOTICE IS HEREBY GIVEN, that on Tuesday, the 3rd day of January, 1928, at 10:00 o'clock A.M., in the Council Chamber of the City Hall of said The City of San Diego, any and all persons having any objections to the proposed work or improvement may appear before said Common Council and show cause why said proposed improvement should not be carried out in accordance with this resolution.

That the Clerk of said City be, and he is hereby directed to cause this resolution of intention to be published twice in the Evening Tribune, a daily newspaper published and circulated in said City, and hereby designated for that purpose by the Common Council.

That the Street Superintendent of said City shall, after the adoption of this resolution of intention, cause to be conspicuously posted along the line of said contemplated work or improvement, at not more than three hundred feet in distance apart, but not less than three in all, notices of the passage of this resolution of intention, and when the work to be done is only upon an entire crossing or intersection, or any part thereof, he shall cause such notices to be conspicuously posted in front of each quarter block or irregular block liable to be assessed, and when the work is chargeable upon a district, he shall cause such notices to be conspicuously posted upon all open streets within such district at not more than three hundred feet in distance apart on each street so posted; all in the time, form and manner required by law; and thereupon said Superintendent of Streets shall cause to be filed in the office of the City Clerk of said City, an affidavit showing the posting of said notices of improvement.

The Common Council does not deem it advisable that the Clerk mail copies of the Notice of Improvement to owners or reputed owners, and he is not required to mail the same.

All of the herein proposed work shall be done in pursuance of an Act of the Legislature of the State of California, designated as the "Improvement Act of 1911," approved April 7, 1911, and amendments thereto.

Passed and adopted by the said Common Council of the said City of San Diego, California, this 5th day of December, 1927, by the following vote, to-wit: AYES-Councilmen Bruschi, Dowell, Maire, McMullen and Seifert NOES-None

ABSENT-None

#### FRANK W. SEIFERT

President Pro Tempore of the Common Council of The City of San Diego, California.

I HEREBY CERTIFY that the above and foregoing Resolution of Intention was passed by the Common Council of the said City of San Diego, at the time and by the vote above stated. ALLEN H. WRIGHT

City Clerk of the City of San Diego, California , and Ex-Officio Clerk of the Common Council of the City of San Diego. By CLARK M. FOOTE, JR.,

(SEAL)

### RESOLUTION OF INTENTION NO. 43783 31st Street.

RESOLVED, that it is the intention of the Common Council of The City of San Diego, California, to order the following work to be done and improvement to be made in said City, to-wit:

That portions of 31ST STREET, in said City, between the northerly line of Elm Street and the northerly line of Grape Street, be paved with a Portland cement concrete pavement with coloring coat of oil, and that cast iron water main, connections, fittings and appurtenances, cast iron gate valves, valve boxes and covers, and copper water service connections and appurtenances be constructed therein;

That the said work hereinabove described on 31ST STREET, between the north line of Elm Street and the south line of Grape Street, shall be done to the modified grade shown and indicated upon the plans and profiles on file in the office of the City Clerk of said City, and hereinafter referred to; and reference is hereby made to said plans and profiles for the description of the grade at which the work is to be done.

All of the said work hereinbefore generally described shall be constructed in the manner, at the locations, within the limits, of the materials, and of the dimensions as shown upon and in accordance with the plans, profiles, drawings, typical cross-sections and specifications therefor contained in Document No. <u>214151</u>, on file in the office of the City Clerk of said City, and copies of which are on file in the office of the City Engineer of said City, and by this reference thereto all said plans, profiles, drawings, typical crosssections and specifications are made a part hereof.

The said Common Council hereby determines and declares that serial bonds shall be issued to represent each assessment of twenty-five dollars or more remaining unpaid after the full expiration of thirty days from the date of the warrant, to represent the expenses of said work and improvement. Said serial bonds shall extend over a period of nine years from the second day of January next succeeding the fifteenth day of the next November following their date, and an even annual proportion of the principal sum thereof shall be payable by coupon on the second day of January every year after the fifteenth day of the next November following their date until the whole is paid. Said bonds shall bear interest at the rate of seven per cent. per annum, interest payable semi-annually by coupon, on all sums unpaid until the whole of said principal and interest are paid. Said bonds shall be issued and the principal and interest thereof shall be paid under and in pursuance of the Improvement Act of 1911, and amendments thereto.

That the contemplated work and improvement hereinbefore mentioned is in the opinion of said Common Council of more than local and ordinary public benefit, and the expenses of such work and improvement are made chargeable upon the district hereinafter described, and said Common Council does hereby declare said district to be the district benefited by said work and improvement, and to be assessed to pay the costs and expenses thereof. Said district is described as follows, to-wit: All that real property in the said City of San Diego included within the exterior boundary lines of said district, as shown upon that certain plat No. 1155, indicating the exterior boundary lines of such district, which plat, approved by the Common Council, is on file in the Office of the City Engineer of said City; excepting therefrom all public streets, roads, alleys, avenues and highwasy. Reference is hereby made to said plat for a particular description of such district.

-i

Deputy

NOTICE IS HEREBY GIVEN, that on Tuesday, the 3rd day of January, 1928, at 10:00 o'clock A.M., in the Council Chamber of the City Hall of said the City of San Diego, any and all persons having any objections to the proposed work or improvement, or to the modified grade to which said work is to be done, may appear before said Common Council and show cause why said proposed improvement should not be carried out in accordance with this Resolution.

That the Clerk of said City be, and he is hereby directed to cause this Resolution of Intention to be published twice in the Evening Tribune. a daily newspaper published and circulated in said City, and hereby designated for that purpose by the Common Council.

That the Street Superintendent of said City shall, after the adoption of this Resolution of Intention, cause to be conspicuously posted along the line of said contemplated work or improvement, at not more than three hundred feet in distance apart, but not less than three in all, notices of the passage of this Resolution of Intention, and when the work to be done is only upon an entire crossing or intersection, or any part thereof, he shall cause such notices to be conspicuously posted in front of each quarter block or irregular block liable to be assessed, and when the work is chargeable upon a district, he shall cause such notices to be conspicuously posted upon all open Streets within such district at not more than three hundred feet in distance apart on each Street so posted; all in the time, form and manner required by law; and thereupon said Superintendent of Streets shall cause to be filed in the Office of the City Clerk of said City, an affidavit showing the posting of said notices of improvement.

The Common Council does not deem it advisable that the Clerk mail copies of the notice of improvement to owners or reputed owners, and he is not required to mail the same.

All of the herein proposed work shall be done in pursuance of an Act of the Legislature of the State of California, designated as the "Improvement Act of 1911," approved April 7, 1911, and amendments thereto.

Passed and adopted by the said Common Council of the said City of San Diego, California, this 5th day of December, 1927, by the following vote, to-wit: AYES-Councilmen Bruschi, Dowell, Maire, McMullen and Seifert NOES-None ABSENT-None

#### FRANK W. SEIFERT

President prottempore of the Common Council of The City of San Diego, California.

I HEREBY CERTIFY that the above and foregoing Resolution of Intention was passed by the Common Council of the said City of San Diego, at the time and by the vote above stated. ALLEN H, WRIGHT

(SEAL)

City Clerk of the City of San Diego, California, and Ex-Officio Clerk of the Common Council of the City of San Diego, By CLARK M. FOOTE, JR.,

Deputy.

245

## RESOLUTION OF INTENTION NO. 43784 MYRTLE AVENUE.

RESOLVED, that it is the intention of the Common Council of the City of San Diego, California, to order the following work to be done and improvement to be made in said City, to-wit:

That portions of MYRTLE AVENUE, in said City, between the easterly line of Mississippi Street and the westerly line of Texas Street, be graded, and paved with a 1-1/2-inch asphalt concrete wearing surface laid upon a five-inch Portland cement concrete base, and that cement concrete curbs and cement concrete sidewalks be constructed therein;

That the said work hereinabove described on MYRTLE AVENUE, between the easterly line of Mississippi Street and the west line of Texas Street, shall be done to the modified grade shown and indicated upon the plans and profiles on file in the Office of the City Clerk of said City, and hereinafter referred to; and reference is hereby made to said plans and profiles for the description of the grade at which the work is to be done.

All of the said work hereinbefore generally described shall be constructed in the manner, at the locations, within the limits, of the materials, and of the dimensions as shown upon and in accordance with the plans, profiles, drawings, typical cross-sections and specifications therefor contained in Document No. 215928, on file in the Office of the City Clerk of said City, and copies of which are on file in the Office of the City Engineer of said City, and by this reference thereto all said plans, profiles, drawings, typical cross-sections and specifications are made a part hereof.

The said Common Council hereby determines and declares that serial bonds shall be issued to represent each assessment of twenty-five dollars or more remaining unpaid after the full expiration of thirty days from the date of the warrant, to represent the expenses of said work and improvement. Said serial bonds shall extend over a period of nine years from the second day of January next succeeding the fifteenth day of the next November follow ing their date, and an even annual proportion of the principal sum thereof shall be payable by coupon on the second day of January every year after the fifteenth day of the next November following their date until the whole is paid. Said bonds shall bear interest at the rate of seven per cent. per annum, interest payable semi-annually by coupon, on all sums unpaid until the whole of said principal and interest are paid. Said bonds shall be issued and the principal and interest thereof shall be paid under and in pursuance of the Improvement Act of 1911, and amendments thereto.

That the contemplated work and improvement hereinbefore mentioned is in the opinion of said Common Council of more than local and ordinary public benefit, and the expenses of such work and improvement are made chargeable upon the district hereinafter described, and said Common Council does hereby declare said district to be the district benefited by said work and improvement, and to be assessed to pay the costs and expenses thereof. Said district is described as follows, to-wit: All that real property in the said City of San Diego included within the exterior boundary lines of said district, as shown upon that certain plat No. 1169, indicating the exterior boundary lines of such district, which plat, approved by the Common Council, is on file in the Office of the City Engineer of said City; excepting therefrom all public streets, roads, alleys, avenues and highways. Reference is hereby made to said plat for a particular description of such district.

NOTICE IS HEREBY GIVEN, that on Tuesday, the 3rd day of January, 1928, at 10:00 o'clock A.M., in the Council Chamber of the City Hall of said the City of San Diego, any and all persons having any objections to the proposed work or improvement, or to the modified grade to which said work is to be done, may appear before said Common Council and show cause why said proposed improvement should not be carried out in accordance with this Resolution. That the Clerk of said City be, and he is hereby directed to cause this Resolution of Intention to be published twice in the Evening Tribune, a daily newspaper published and circulated in said City, and hereby designated for that purpose by the Common Council. That the Street Superintendent of said City shall, after the adoption of this Resolution of Intention, cause to be conspicuously posted along the line of said contemplated work or improvement, at not more than three hundred feet in distance apart, but not less than three in all, notices of the passage of this Resolution of Intention, and when the work to be done is only upon an entire crossing or intersection, or any part thereof, he shall cause such notices to be conspicuously posted in front of each quarter block or irregular block liable to be assessed, and when the work is chargeable upon a district, he shall cause such notices to be conspicuously posted upon all open Streets within such district at nor more than three hundred feet in distance apart on each Street so posted; all in the time, form and manner required by law; and thereupon said Superintendent of Streets shall cause to be filed in the Office of the City Clerk of said City, an affidavit showing the posting of said notices of improvement.

The Common Council does not deem it advisable that the Clerk mail copies of the notice of improvement to owners or reputed owners, and he is not required to mail the same. All of the herein proposed work shall be done in pursuance of an Act of the Legislature of the State of California, designated as the "Improvement Act of 1911", approved April 7, 1911, and amendments thereto.

Passed and adopted by the said Common Council of the said City of San Diego, California, this 5th day of December, 1927, by the following vote, to-wit: AYES-Councilmen Bruschi, Dowell, Maire, McMullen and Seifert NCES-None

ABSENT-None

FRANK W. SEIFERT President pro tempore of the Common Council of The City of San Diego, California.

I

I HEREBY CERTIFY that the above and foregoing Resolution of Intention was passed by the Common Council of the said City of San Diego, at the time and by the vote above stated. ALLEN H. WRIGHT City Clerk of the City of San Diego, California, and Ex-Officio (SEAL) Clerk of the Common Council of the City of San Diego. By CLARK M. FOOTE, JR., Deputy. RESOLUTION OF INTENTION NO. 43785 JEFFERSON STREET, CALIFORNIA STREET, WITHERBY STREET, ESTUDILLO STREET, BANDINI STREET AND PUBLIC RIGHTS-OF-WAY. RESOLVED, that it is the intention of the Common Council of the City of San Diego, California, to order the following work to be done and improvement to be made in said City, to-wit: That portions of JEFFERSON STREET, in said City, between the southeasterly line of Witherby Street and the southwesterly line of California Street, be paved with a Portland cement concrete pavement, and that cement concrete curbs, cement concrete sidewalks, cement concrete sewer main, connections, fittings and appurtenances, cement concrete dead end and appurtenances, cement concrete sewer laterals and appurtenances, cast iron water main, connections, fittings and appurtenances, cast iron gate valves, valve boxes and covers, cast iron fire hydrants, connections, fittings and appurtenances, copper water service connections and appurtenances, and wire link highway guard fence be constructed therein. That portions of CALIFORNIA STREET, in said City, between the northwesterly line of Henry Street produced southwesterly and the northeasterly production of the southeasterly line of Lot 8, Block 202, Middletown, be paved with a Portland cement concrete pavement, and that cement concrete curbs, cement concrete sidewalks, cast iron water main, connections, fittings and appurtenances, and cast iron gate valve, valve box and cover be constructed therein. That a cast iron water main, connections, fittings and appurtenances, and cast iron gate valve, valve box and cover be constructed in portions of WITHERBY STREET, in said City, between the northwesterly productions of the northeasterly and southwesterly lines of Jefferson Street. That a cement concrete sewer main, connections, fittings and appurtenances be constructed in portions of ESTUDILLO STREET, in said City, between the southeasterly production of the southwesterly line of Lot 7, Block 205, Middletown, and the southwesterly line of Jefferson Street. That a cement concrete sewer main, connections, fittings and appurtenances, and cement concrete manhole, connections, fittings and appurtenances be constructed in portions of BANDINI STREET, in said City, between the southeasterly production of the southwesterly line of Lot 7, Block 217, Middletown, and the southwesterly line of Jefferson Street. That a cement concrete sewer main, connections, fittings and appurtenances, and cement concrete dead end and appurtenances be constructed in, over and across a PUBLIC RIGHT-OR-WAY over Lots 8, 9, 10, 11 and 12, Block 202, Middletown, in said City. That a cement concrete sewer main, connections, fittings and appurtenances, cement concrete manhole, connections, fittings and appurtenances, and cement concrete dead end and appurtenances be constructed in, over and across a PUBLIC RIGHT-OF-WAY over Lots 7, 8, 9, 10, 11 and 12, Block 205, Middletown, in said City. That a cement concrete sewer main, connections, fittings and appurtenances, and cement concrete dead end and appurtenances be constructed in, over and across a PUBLIC RIGHT-OF-WAY over Lots 7, 8, 9, 10, 11 and 12, Block 214, Middletown, in said City. That a cement concrete sewer main, connections, fittings and appurtenances, and cement concrete dead end and appurtenances be constructed in, over and across a PUBLIC RIGHT-OF-WAY over Lots 7, 8, 9, 10, 11 and 12, Block 217, Middletown, in said City. All of the said work hereinbefore generally described shall be constructed in the manner, at the locations, within the limits, of the materials, and of the dimensions as shown upon and in accordance with the plans, profiles, drawings, typical cross-sections and specifications therefor contained in Document No. 215011, on file in the Office of the City Clerk of said City, and copies of which are on file in the Office of the City Engineer of said City, and by this reference thereto all said plans, profiles, drawings, typical cross-sections and specifications are made a part hereof. The said Common Council hereby determines and declares that serial bonds shall be issued to represent each assessment of twenty-five dollars or more remaining unpaid after

the full expiration of thirty days from the date of the warrant, to represent the expenses of said work and improvement. Said serial bonds shall extend over a period of nine years from the second day of January next succeeding the fifteenth day of the next November following their date, and an even annual proportion of the principal sum thereof shall be payable by coupon on the second day of January every year after the fifteenth day of the next November following their date until the whole is paid. Said bonds shall bear interest at the rate of seven per cent. per annum, interest payable semi-annually by coupon, on all sums unpaid until the whole of said principal and interest are paid. Said bonds shall be issued and the principal and interest thereof shall be paid under and in pursuance of the Improvement Act of 1911, and amendments thereto. That the contemplated work and improvement hereinbefore mentioned is in the opinion of said Common Council of more than local and ordinary public benefit, and the expenses of such work and improvement are made chargeable upon the district hereinafter described, and said Common Council does hereby declare said district to be the district benefited by said workkand improvement, and to be assessed to pay the costs and expenses thereof. Said district is described as follows, to-wit: All that real property in the said City of San Diego included within the exterior boundary lines of said district, as shown upon that certain plat No. 1092, indicating the exterior boundary lines of such district, which plat, approved by the Common Council, is on file in the Office of the City Engineer of said City; excepting therefrom all public streets, roads, alleys, avenues and highways. Reference is hereby made to said plat for a particular description of such district.

NOTICE IS HEREBY GIVEN, that on Tuesday, the 3rd day of January, 1928, at 10:00 o'clock A.M., in the Council Chamber of the City Hall of said the City of San Diego, any and all persons having any objections to the proposed work or improvement may appear before said Common Council and show cause why said proposed improvement should not be carried out in accordance with this Resolution.

That the Clerk of said City be, and he is hereby directed to cause this Resolution of Intention to be published twice in the Evening Tribune, a daily newspaper published and circulated in said City, and hereby designated for that purpose by the Common Council. That the Street Superintendent of said City shall, after the adoption of this Resolution of Intention, cause to be conspicuously posted along the line of said contemplated work or improvement, at not more than three hundred feet in distance apart, but not less than three in all, notices of the passage of this Resolution of Intention, and when the work to be done is only upon an entire crossing or intersection, or any part thereof, he shall cause such notices to be conspicuously posted in front of each quarter block or irregular block liable to be assessed, and when the work is chargeable upon a district, he shall cause such notices to be conspicuously posted upon all open Streets within such district at not more than three hundred feet in distance apart on each Street so posted; all in the time, form and manner required by law; and thereupon said Superintendent of Streets shall cause to be filed in the Office of the City Clerk of said City, an affidavit showing the posting of said notices of improvement.

The Common Council does not deem it advisable that the Clerk mail copies of the Notice of Improvement to owners or reputed owners, and he is not required to mail the same.

All of the herein proposed work shall be done in pursuance of an Act of the Legislature of the State of California, designated as the "Improvement Act of 1911," approved April 7, 1911, and amendments thereto!

Passed and adopted by the said Common Council of the said City of **S**an Diego, California, this 5th day of December, 1927, by the following vote, to-wit: AYES-Councilmen Bruschi, Dowell, Maire, McMullen and Seifert NOES-None ABSENT-None

FRANK W. SEIFERT

## President pro tempore of the Common Council of

The City of San Diego, California. I HEREBY CERTIFY that the above and foregoing Resolution of Intention was passed by the Common Council of the said City of San Diego, at the time and by the vote above stated. ALLEN H. WRIGHT

(SEAL)

City Clerk of the City of San Diego, California, and Ex-Officio Clerk of the Common Council of the City of San Diego. By CLARK M. FOOTE, JR.,

Deputy.

## RESOLUTION OF INTENTION NO: 43786 ARIZONA STREET.

RESOLVED, that it is the intention of the Common Council of the City of San Diego, California, to order the following work to be done and improvement to be made in said City, to-wit:

That portions of ARIZONA STREET, in said City, between the south line of Polk Avenue and the north line of El Cajon Avenue, be paved with a two-inch asphalt concrete wearing surface laid upon a four-inch asphalt concrete base, and that cement concrete sewer laterals and appurtenances, cast iron water main, connections, fittings and appurtenances, cast iron gate valves, valve boxes and covers, cast iron fire hydrants, connections, fittings and appurtenances, and copper water service connections and appurtenances be constructed the rein.

All of the said work hereinbefore generally described shall be constructed in the manner, at the locations, within the limits, of the materials, and of the dimensions as shown upon and in accordance with the plans, profiles, drawings, typical cross-sections and specifications therefor contained in Document No. 215925, on file in the Office of the City Clerk of said City, and copies of which are on file in the Office of the City Engineer of said City, and by this reference thereto all said plans, profiles, drawings, typical cross-sections and specifications are made a part hereof.

The said Common Council hereby determines and declares that serial bonds shall be issued to represent each assessment of twenty-five dollars or more remaining unpaid after the full expiration of thirty days from the date of the warrant, to represent the expenses of said work and improvement. Said serial bonds shall extend over a period of nine years from the second day of January next succeeding the fifteenth day of the next November following their date, and an even annual proportion of the principal sum thereof shall be payable by coupon on the second day of January every year after the fifteenth day of the next November following their date until the whole is paid. Said bonds shall bear interest at the rate of seven per cent. per annum, interest payable semi-annually by coupon, on all sums unpaid until the whole of said principal and interest are paid. Said bonds shall be issued and the principal and interest thereof shall be paid under and in pursuance of the Improvement Act of 1911, and amendments thereto.

That the contemplated work and improvement hereinbefore mentioned is in the opinion of said Common Council of more than local and ordinary public benefit, and the expenses of such work and improvement are made chargeable upon the district hereinafter described, and -said Common Council does hereby declare said district to be the district benefited by said work and improvement, and to be assessed to pay the costs and expenses thereof. Said district is described as follows, to-wit: All that real property in the said City of San Diego included within the exterior boundary lines of said district, as shown upon that certain plat No. 1120, indicating the exterior boundary lines of such district, which plat, approved by the Common Council, is on file in the Office of the City Engineer of said City; excepting therefrom all public streets, roads, alleys, avenues and highways. Reference is hereby made to said plat for a particular description of such district.

NOTICE IS HEREBY GIVEN, that on Tuesday, the 3rd day of January, 1928, at 10:00 o'clock A.M., in the Council Chamber of the City Hall of said The City of San Diego, any and all persons having any objections to the proposed work or improvement may appear before said Common Council and show cause why said proposed improvement should not be carried out in accordance with this Resolution.

That the Clerk of said City be, and he is hereby directed to cause this Resolution of Intention to be published twice in the Evening Tribune, a daily newspaper published and circulated in said City, and hereby designated for that purpose by the Common Council. That the Street Superintendent of said City shall, after the adoption of this

That the Street Superintendent of said City shall, after the adoption of this Resolution of Intention, cause to be conspicuously posted along the line of said contemplated work or improvement, at not more than three hundred feet in distance apart, but not less than three in all, notices of the passage of this Resolution of Intention, and when the work to be done is only upon an entire crossing or intersection, or any part thereof, he shall cause such notices to be conspicuously posted in front of each quarter block or irregular block liable to be assessed, and when the work is chargeable upon a district, he shall cause such notices to be conspicuously posted upon all open Streets within such district at not more than three hundred feet in distance apart on each Street so posted; all in the time, form and manner required by law; and thereupon said Superintendent of Streets shall cause to be filed in the Office of the City Clerk of said City, an affidavit showing the posting of said notices of improvement.

The Common Council does not deem it advisable that the Clerk mail copies of the Notice of Improvement to owners or reputed owners, and he is not required to mail the same.

All of the herein proposed work shall be done in pursance of an Act of the Legislature of the State of California, designated as the "Improvement Act of 1911," approved April 7, 1911, and amendments thereto. Passed and adopted by the said Common Council of the said City of San Diego, California, this 5th day of December, 1927, by the following vote, to-wit: AYES-Councilmen Bruschi, Dowell, Maire, McMullen and Seifert NOES-None ABSENT-None FRANK W. SEIFERT President pro tempore of the Common Council of The City of San Diego, California. I HEREBY CERTIFY that the above and foregoing Resolution of Intention was passed by the Common Council of the said City of San Diego, at the time and by the vote above stated. ALLEN H. WRIGHT City Clerk of the City of San Diego, California, and Ex-Officio Clerk of the Common Council of the City of San Diego. (SEAL) By CLARK M. FOOTE, JR., Deputy. **RESOLUTION OF INTENTION NO. 43787** FIVE POINTS LIGHTING DISTRICT NO. 2. RESOLVED, that it is the intention of the Common Council of the City of San Diego, California, pursuant to Chapter 247 of the Statutes of the State of California, approved June 6, 1913, (Statutes of 1913, page 421), to order the following work to be done and improvement to be made in said City, to-wit: The furnishing of electric current for the lighting of the ornamental Street lights located on the following Streets in the City of San Diego, California, to-wit: WEST ATLANTIC STREET, between the northwesterly curb line of Harasthy Street and the southeasterly line of Witherby Street; HARASTHY STREET, between the southwesterly line of California Street and the northeasterly line of West Atlantic Street; and HANCOCK STREET, between the southeasterly line of Harasthy Street and the northwesterly curb line of Emory Street; Together with the maintenance of the posts, wires, conduits and lamps on said Streets, within said limits. Such furnishing of electric current and such maintenance of appliances shall be for the period of one year from and after the 1st day of December, 1927, to-wit, to and including the 30th day of November, 1928. Said work of improvement shall be done in all respects according to, at the places shown by, and of the materials provided for, in the plans and specifications therefor to be hereafter prepared by the City Engineer of said City, and furnished to this Common Council, as hereinafter set forth. That the exterior boundaries of the district in said City of San Diego to be benefited by said improvement, and to be assessed to pay the costs and expenses thereof, and to be known as the assessment district, are hereby specified as follows, to-wit: Beginning at the point of intersection of the southwesterly line of California Street with the southeasterly line of Harasthy Street; thence southeasterly along the southwesterly line of California Street to the northwesterly line of Emory Street; thence southwesterly along the northwesterly line of Emory Street to a point distant 100 feet southwesterly from the southwesterly line of Hancock Street; thence northwesterly on a line parallel to and distant 100 feet southwesterly from the southwesterly line of Hancock Street to a point distant 50 feet southeasterly from the southeasterly line of Harasthy Street; thence southwesterly on a line parallel to and distant 50 feet southeasterly from the southeasterly line of Harasthy Street to the northeasterly line of West Atlantic Street; thence southwesterly in a direct line to the point of intersection of the southwesterly line of West Atlantic Street with the northwesterly line of Harasthy Street; thence southwesterly along the southwesterly line of Harasthy Street to a point distant 100 feet southwesterly from the southwesterly line of West Atlantic Street; thence northwesterly on a line parallel to and distant 100 feet southwesterly from the southwesterly line of West Atlantic Street to the southeasterly line of Witherby Street; thence northeasterly along the southeasterly line of Witherby Street to an intersection with a line parallel to and distant 100 feet northeasterly from the northeasterly line of West Atlantic Street; thence southeasterly on a line parallel to and distant 100 feet northeasterly from the northeasterly line of West Atlantic Street to a point distant 50 feet northwesterly from the northwesterly line of Harasthy Street; thence northeasterly on a line parallel to and distant 50 feet northwesterly from the northwesterly line of Harasthy Street to the southwesterly line of Moore Street; thence southeasterly along the southwesterly line of Moore Street to the southwesterly line of California Street; thence southeasterly along the southwesterly line of California Street to the point or place of beginning; excepting therefrom

all public streets, roads, alleys, avenues and highways.

Said Common Council does hereby order that four-fifths of the costs and expenses of said improvement shall be assessed upon the district above described, and one-fifth of the costs and expenses of said improvement shall be paid out of the Treasury of said City, from the Street Light Fund of said City.

BE IT FURTHER RESOLVED, that this Common Council by virtue of authority vested in it by provisions of Chapter 620 of the Statutes of the State of California, approved June 4, 1915, (Statutes 1915, page 1171) and acts amendatory thereof and supplemental thereto, does hereby determine to exercise the right, to the exclusion of all other bidders, to acquire in the name of the City of San Diego, California, at the sale for any delinquency arising from the non-payment of any assessment which shall be made and levied in these proceedings, any lien which shall accrue, or any property which is required to be sold, under the said law appertaining to said proceedings, for the non-payment of any such assessment or any delinquency incurred by the non-payment thereof.

That the Superintendent of the Furchasing Department of the City of San Diego, California, be, and he is hereby designated for the purpose, and is hereby directed to attend at any sale of property to be made for any delinquency of any assessment to be made and levied in this proceeding and at such sale he is hereby empowered to bid in and acquire, in the name of the City of San Diego, California, to the exclusion of other bidders, all liens and delinquent property at such delinquent sales.

That the proposed improvement is hereby referred to the City Engineer of said City, and said City Engineer is hereby directed to make and file, with the Clerk of said Common Council, a report, in writing, presenting the following:

1. Plans and specifications for the work required in order to make said improvements;

2. An estimate of the cost of said improvement and of the incidental expenses in connection therewith;

3. A diagram showing the district above referred to, and also the boundaries and dimensions of the respective subdivisions of the land within said district, each of which subdivisions shall be given a separate number in red ink upon said diagram.

4. A proposed assessment of the total amount of the costs and expenses of the proposed improvement upon the several subdivisions of land in said district in proportion to the estimated benefits to be received by such subdivisons, respectively, from said improvement; provided, that whenever any portion or percentage of the cost and expenses of such improvement is ordered to be paid out of the treasury of the municipality, as hereinabove provided, the amount of such portion or percentage shall first be deducted from the total estimated cost and expenses of such improvement, and the assessment upon property, proposed in said report, shall include only the remainder of said estimated costs and expenses. Said assessment shall refer to such subdivisions upon said diagram by the respective red ink numbers thereof, and shall show the names of the owners, if known, otherwise designating them as unknown. No mistake in the name of the owner of any parcel of land shall affect the validity of the assessment thereon.

This proceeding shall be designated as Five Points Lighting District No. 2. Pagsed and adopted by the said Common Council of the said City of San Diego, California, this 5th day of December, 1927, by the following vote, to-wit: AYES-Councilmen Bruschi, Dowell, Maire, McMullen and Seifert NOES-None

ABSENT-None

The City of San Diego, California. I HEREBY CERTIFY that the above and foregoing Resolution was passed by the Common Council of the said City of San Diego, at the time and by the vote, above stated. ALLEN H. WRIGHT

(SEAL) ·

City Clerk of the City of San Diego, California, and Ex-Officio Clerk of the Common Council of the City of San Diego. By CLARK M. FOOTE, JR.,

FRANK W. SEIFERT President pro tempore of the Common Council of

RESOLUTION NO: 43788

GRANTING PROPERTY OWNERS PERMISSION TO GRADE, SIDE-WALK AND CURE A PORTION OF UPAS STREET BY PRIVATE CONTRACT.

BE IT RESOLVED by the Common Council of the City of San Diego, as follows: That in accordance with the petition filed under Document No.215055 in the Office of the City Clerk of said City on November 21, 1927, permission is hereby granted to A.F.Molina, John C. McIntosh, Leon R. Alexander and Roscoe Smith to grade, sidewalk and

curb the North one-half of UPAS STREET, between Texas Street and Louisiana Street, in the City of San Diego, California, by private contract; said work to be done in accordance with specifications to be furnished by the City Engineer of said City; Provided, that as part of said work, said property owners shall construct and install

sufficient and proper fences, guards and barriers to safeguard said Street, and shall also construct all necessary conduits, drains, pipes, catch-basins and gutters for the proper drainage of said Street, between said points.

In case any electric poles or apparatus, or any public service pipes or conduits are encountered in the course of such private improvement, the person making such improvement shall serve notice upon the person, company or corporation owning or controlling such public utilities, to lower, remove or protect the same before such private improvement shall be made.

That all of said work shall be done under the direction and to the satisfaction of the Superintendent of Streets of said City, and all surplus dirt shall be deposited at the places designated by said Superintendent of Streets.

That said work shall be commenced on or before the 15th day of December, 1927, and shall be fully completed on or before the 15th day of February, 1928.

Passed and adopted by the said Common Council of the said City of San Diego, California, this 5th day of December, 1927, by the following vote, to-wit: AYES-Councilmen Bruschi, Dowell, Maire, McMullen and Seifert NOES-None ABSENT-None

FRANK W. SEIFERT.

President pro tempore of the Common Council of the City of San Diego, California.

I HEREBY CERTIFY that the above and foregoing Resolution was passed by the Common Council of the said City of San Diego, at the time and be the vote above stated.

ALLEN H. WRIGHT

(SEAL)

City Clerk of the City of San Diego, California, and Ex-Officio Clerk of the Common Council of said City.

By CLARK M. FOOTE, JR1,

Deputy.

Deputy.

#### RESOLUTION NO. 43789

BE IT RESOLVED by the Common Council of the City of San Diego, as follows: That the Diagram of the property affected or benefited by the work of improvement to be done on Grading, Una, Vesta, Acacia, Woden and 38th Street, in said City of San Diego, as described in Resolution of Intention No. 41412, and to be assessed to pay the expenses thereof, which said diagram has been made by the City Engineer of the City of San Diego, California, pursuant to directions from this Common Council, and which said diagram is dated December 2nd, 1927, be, and the same is hereby approved.

And the Clerk of said City is directed at the same time of this approval, to certify the fact and date thereof, and to immediately deliver said diagram so certified to the Superintendent of Streets of said City.

#### RESOLUTION NO. 43790

BE IT RESOLVED by the Common Council of the City of San Diego, as follows:

That the Diagram of the property affected or benefited by the work of improvement to be done on Arosa Street, Gilcher Street, et al., grading, in said City of San Diego, as described in Resolution of Intention No. 41751, and to be assessed to pay the expenses there of, which said diagram has been made by the City Engineer of the City of San Diego, California pursuant to directions from this Common Council, and which said diagram is dated December 2nd, 1927, be, and the same is hereby approved. And the Clerk of said City is directed at the same time of this approval, to certify the fact and date thereof, and to immediately deliver said diagram so certified to the Superintendent of Streets of said City.

#### $R \in S \cap L \cup T \cup O \cap NO: 43791$

BE IT RESOLVED by the Common Council of the City of San Diego, as follows: That the Diagram of the property affected or benefited by the work of improvement to be done on Dwight Street, 47th Street, et al., paving, in said City of San Diego, as described in Resolution of Intention No. 42005, and to be assessed to pay the expenses thereof, which said diagram has been made by the City Engineer of the City of San Diego, California, pursuant to directions from this Common Council, and which said diagram is dated December 2nd, 1927, be, and the same is hereby approved.

And the Clerk of said City is directed at the same time of this approval, to certify the fact and date thereof, and to immediately deliver said diagram so certified to the Superintendent of Streets of said City.

> RESOLUTION NO. 43792 DIRECTING NOTICE OF FILING OF ASSESSMENT AND OF THE TIME AND PLACE OF HEARING THE REOF.

RESOLVED, by the Common Council of the City of San Diego, California: That the City Clerk of said City be, and he is hereby, authorized and directed to give notice of the filing by the Superintendent of Streets of said City of his assessment Noi 1077, made to cover the costs and expenses of the work done upon Coronado Avenue, Del Mar Avenue, Orchard Avenue, Pescadero Avenue, Ebers Street, Froude Street and Guizot Street, in said City, under Resolution of Intention No. 40228, adopted January 10, 1927, by said Council and also of the time and the place, to be therein fixed by said Clerk, when all persons interested in said work or assessment will be heard by said Common Council, by posting, mailing and publishing such notice in manner and form required by law, requiring all persons interested therein and feeling aggrieved thereby, to file in writing their appeals therefrom, prfor to the day fixed for said hearing. Such notice shall be published twice in the EVENING TRIBUNE, a newspaper published and circulated daily in said City (except Sunday) and hereby designated for that purpose. The first publication of such notice shall be not less than fifteen (15) days before the time fixed for such hearing.

> R E S O L U T I O N NO. 43793 DIRECTING NOTICE OF FILING OF ASSESSMENT AND OF THE TIME AND PLACE OF HEARING THEREOF.

RESOLVED, by the Common Council of the City of San Diego, California: That the City Clerk of said City be, and he is hereby, authorized and directed to give notice of the filing by the Superintendent of Streets of said City of his assessment No. 1078, made to cover the costs and expenses of the work done upon San Elijo Street, Qualtrough Street, Owen Street, Rogers Street, Rosecrans Street and Public rights of way in said City, under Resolution of Intention No. 40302, adopted January 17th, 1927, by said Council and also of the time and the place, to be therein fixed by said Clerk, when all persons interested in said work or assessment will be heard by said Common Council, by posting, mailing and publishting such notice in manner and form required by law, requiring all persons interested therein and feeling aggrieved thereby, to file in writing their appeals therefrom, prior to the day fixed for said hearing. Such notice shall be published twice in the EVENING TRIBUNE, a newspaper published and circulated daily in said City (except Sunday) and hereby designated for that purpose. The first publication of such notice shall be not less than fifteen (15) days before the time fixed for said hearing.

> R E S O L U T I O N NO. 43794 DIRECING NOTICE OF FILING OF ASSESSMENT AND OF THE TIME AND PLACE OF HEARING THEREOF.

RESOLVED, by the Common Council of the City of San Diego, California: That the City Clerk of said City be, and he is hereby, authorized and directed to give notice of the filing by the Superintendent of Streets of said City of his assessment No. 1079, made to cover the costs and expenses of the work done upon KAIMIA STREET, in said City, under Resolution of Intention No. 41596, adopted May 9th, 1927, by said Council and also of the time and the place, to be therein fixed by said Clerk, when all persons interested in said work or assessment will be heard by said Common Council, by posting, mailing and publishing such notice in manner and form required by law, requiring all persons interested therein and feeling aggrieved thereby, to file in writing their appeals therefrom, prior to the day fixed for said hearing. Such notice shall be published twice in the EVENING TRIBUNE, a newspaper published and circulated daily in said City (except Sunday) and hereby designated for that purpose. The first publication of such notice shall be not less than fifteen (15) days before the time fixed for such hearing.

## RESOLUTION NO. 43795

BE IT RESOLVED by the Common Council of the City of San Diego, as follows: That the City Engineer is hereby directed to furnish this Common Council with plans, drawings, typical cross-sections and specifications for the paving, with a four-inch asphalt base and two-inch Warrenite Bitulithic Wearing Surface, of MONTECITO WAY, between Front Street and Fourth Street, in said City.

That said City Engineer is further directed to prepare a plat showing the exterior boundaries of the district of lands in said City to be affected and benefited by, and to be assessed to pay the costs and expenses of said improvement.

#### RESOLUTION NO. 43796

1

BE IT RESOLVED by the Common Council of the City of San Diego, as follows:

That the City Engineer is hereby directed to prepare and furnish to the Commissioners appointed in the matter of opening 68TH STREET, between Wunderlin Avenue and Brooklyn Avenue, a plat of the assessment district showing the land to be taken for the said work or improvement and the lands assessed; showing the relative location of each district block, lot, or portion of lot, and its dimensions. Each block and lot, or portion of lot, to be taken or assessed, shall be designated and described in said plat by an appropriate number.

BE IT RESOLVED by the Common Council of the City of San Diego, as follows: That the City Engineer is hereby directed to furnish the Common Council with a diagram of the property affected and benefited by the work and improvement on Paving Alley Block 251, University Heights, as particularly described in Resolution of Intention No.42731 and to be assessed to pay the expenses thereof.

#### $\mathbf{R} \in \mathbf{S} \circ \mathbf{L} \cup \mathbf{T} \mathbf{I} \circ \mathbf{N} \quad \mathbf{NO.} \quad \mathbf{43798}$

BE IT RESOLVED by the Common Council of the City of San Diego, as follows: That the City Engineer is hereby directed to furnish the Common Council with a diagram of the property affected and benefited bynthe work and improvement on Paving Chatsworth Blvd., Tennyson St., Centraloma Dr., Arlington Dr., Warrington St., Ridge Road, et al., as particularly described in Resolution of Intention No. 42833 and to be assessed to pay the expenses thereof.

#### RESOLUTION NO. 43799

BE IT RESOLVED by the Common Council of the City of San Diego, as follows: That the City Engineer is hereby directed to furnish the Common Council with a diagram of the property affected and benefited by the work and improvement on Paving El Cajon Avenue, Winona Avenue, 51st Street, Estrella Avenue, and public rights-of-way, as particularly described in Resolution of Intention No. 42830 and to be assessed to pay the expenses thereof.

#### RESOLUT ION NO. 43800

BE IT RESOLVED by the Common Council of the City of San Diego, as follows: That the resignation of Frank M. Downer, Jr., as deputy City Attorney, be, and it is hereby accepted.

That the Common Council does hereby express its appreciation of the services performed by Mr. Downer during his incumbency of the Office.

#### RESOLUTION NO. 43801

BE IT RESOLVED by the Common Council of the City of San Diego, as follows: That H. B. Daniel be, and he is hereby appointed Assistant City Attorney (Deputy City Attorney) of the City of San Diego, to fill the vacancy created by the resignation of Frank M. Downer, Jr.; such appointment to become effective December 15, 1927.

#### RESOLUTIO Nº NO. 43802

BE IT RESOLVED by the Common Council of the City of San Diego, as follows: That the City Attorney be and he is hereby requested to prepare an Ordinance amending the present license Ordinance whereby there will be required a license fee to be fixed by the Common Council for each legalized merchandise wending machine, operated within the City, handling tobacco, cigars, cigarettes, gum, etc.

# RESOLUTION NO: 43803

BE IT RESOLVED by the Common Council of the City of San Diego, as follows: That the Manager of Operation be and he is hereby authorized to provide a foreman to oversee road work to be done within the Military Reservation on Point Loma, the labor to be furnished by the military authorities.

#### RESOLUTION NO. 43804

BE IT RESOLVED by the Common Council of the City of San Diego, as follows: That the deed of the Bank of Italy National Trust and Savings Association, executed in favor of the City of San Diego, bearing date November 4, 1927, conveying to said City an easement and right of way for sewer purposes through, along and across the north 40 feet of Lot 5, in Block 1, of Normal Heights, according to Map thereof No. 985, filed in the Office of the County Recorder of San Diego County, California, May 9, 1906, be, and the said deed is hereby accepted on the conditions therein expressed;

And the City Clerk of said City is hereby authorized and directed to file the said deed of record in the Office of the County Recorder of San Diego County, California, together with a certified copy of this Resolution.

#### R E S O L U T I O N NO. 43805

BE IT RESOLVED by the Common Council of the City of San Diego, as follows: That the deed of John Bird and Mary A. Bird, executed in favor of the City of San Diego, bearing date July 25, 1927, conveying to said City an easement and right of way for sewer purposes through, along and across a portion of Lot 25, in Block "A" of Teralta Heights according to map thereof No. 1009, filed in the Office of the County Recorder of San Diego County, California, October 5, 1906, be, and the said deed is hereby accepted on the conditions therein expressed;

And the City Clerk of said City is hereby authorized and directed to file the said deed of record in the Office of the County Recorder of San Diego County, California, together with a certified copy of this Resolution.

#### RESOLUTION NO. 43806

BE IT RESOLVED by the Common Council of the City of San Diego, as follows:

That the deed of Palmer Hughes and Marian Rogers Hughes, executed in favor of the City of San Diego, bearing date November 15, 1927, conveying to said City an easement and right of way for sewer purposes through, along and across a portion of Lot 19, in Block 2, in Center Addition to La Jolla Park, according to map thereof on file in the Office of the County Recorder of San Diego County, California, be, and the said deed is hereby accepted on the conditions therein expressed;

And the City Clerk of said City is hereby authorized and directed to file the said deed of record in the Office of the County Recorder of San Diego County, California, together with a certified copy of this Resolution.

BE IT RESOLVED by the Common Council of the City of San Diego, as follows: That the deed of James Hervey Johnson, executed in favor of the City of San Diego, bearing date September 7, 1927, conveying to said City for Street purposes a portion of Lot 5, Map of Pueblo Lot 1783, according to Map thereof No. 839, on file in the Office of the County Recorder of San Diego County, California, be, and the said deed is hereby accepted; and the lands therein conveyed are hereby set aside and dedicated to the public use as and for a public Street and the same is hereby named ALLISON STREET:

And the City Clerk of said City is hereby authorized and directed to file the said deed of record in the Office of the County Recorder of San Diego County, California, together with a certified copy of this Resolution.

# R ESOLUTION NO. 43808

BE IT RESOLVED by the Common Council of the City of San Diego, as follows: That the deed of R. E. McCoy and Vera N. McCoy, executed in favor of the City of San Diego, bearing date August 10, 1927, conveying to said City for sewer purposes an easement and right of way through, along and across Lot 5, in Block B of Normal Heights, being a resubdivision of Villa Lots 117 to 127 inclusive, and a portion of Villa Lot 116 of Normal Heights according to Map No. 1156, filed in the Office of the County Recorder of San Diego County, California, December 10, 1908, be, and the said deed is hereby accepted on the conditions therein expressed;

And the City Clerk of said City is hereby authorized and directed to file the said deed of record in the Office of the County Recorder of San Diego County, California, together with a certified copy of this Resolution.

## RESOLUTION NO. 43809

BE IT RESOLVED by the Common Council of the City of San Diego, as follows: That the deed of the San Diego Electric Railway Company, executed in favor of the City of San Diego, bearing date November 3, 1927, conveying to said City a portion of the westerly 330 feet of the south 660 feet of the east 80 acres of Pueblo Lot 1793 of the Pueblo Lands of The City of San Diego, designated as Depot Grounds on the Map of Pacific Beach No. 854, on file in the Office of the County Recorder of San Diego County, California, be, and the said deed is hereby accepted; and the lands therein conveyed are hereby set aside and dedicated to the public use as and for a public Street and the same is hereby named ALLISON STREET;

And the City Clerk of said City is hereby authorized and directed to file the said deed of record in the Office of the County Recorder of San Diego County, California, together with a certified-copy of this Resolution.

## RESOLUTION NO. 43810

BE IT RESOLVED by the Common Council of the City of San Diego; as follows: That the deed of Harry H. Schwartz, executed in favor of the City of San Diego, bearing date October 21, 1927, conveying to said City an easement and right of way'for sewer purposes through, along and across the East 1/2 of Lots G and H, of Block 129, in Horton's Addition, according to Map thereof on file in the Office of the County Recorder of San Diego County, California, be, and the said deed is hereby accepted on the conditions therein expressed;

And the City Clerk of said City is hereby authorized and directed to file the said deed of record in the Office of the County Recorder of San Diego County, California, together with a certified copy of this Resolution.

#### $R \in S \cap L \cup T \mid O \mid N \cap A3811$

BE IT RESOLVED by the Common Council of the City of San Diego, as follows:

That the deed of the Southern Investmant Company, a corporation, executed in favor of the City of San Diego, bearing date November 10, 1927, conveying to said City an easement and right of way for sewer purposes through, along and across the northerly 100 feet of Lot 4, in Block "E" in Starkey's Prospect Park, according to Map thereof No. 1729, filed in the Office of the County Recorder of San Diego County, California, May 6, 1922, be, and the said deed is hereby accepted on the conditions therein expressed;

And the City Clerk of said City is hereby authorized and directed to file the said deed of record in the Office of the County Recorder of San Diego County, California, togeth er with a certified copy of this Resolution.

 $\mathbf{RESOLUTION} \quad \mathbf{NO.} \quad \mathbf{43812}$ 

BE IT RESOLVED by the Common Council of the City of San Diego, as follows: That the deed of Robert L. Sterling and Gertrude Sterling, executed in favor of the City of San Diego, bearing date October 26, 1927, conveying to said City an easement and right of way for sewer purposes through, along and across the north 40 feet of Lot 5, in Block 1 of Normal Heights, according to Map thereof on file in the Office of the County Recorder of San Diego County, California, be, and the said deed is hereby accepted on the conditions therein expressed;

And the City Clerk of said City is hereby authorized and directed to file the said deed of record in the Office of the County Recorder of San Diego County, California, together with a certified copy of this Resolution.

#### $\mathbf{R} \in \mathbf{S} \cup \mathbf{L} \cup \mathbf{T} \quad \mathbf{I} \cup \mathbf{N} \quad \mathbf{NO.} \quad \mathbf{43813}$

BE IT RESOLVED by the Common Council of the City of San Diego, as follows:

That the deed of the Union Trust Company of San Diego, a corporation, executed in favor of the City of San Diego, bearing date November 19, 1927, conveying to said City for Street purposes all of Lots 1 and 34, and the westerly 17.2 feet of Lots 2 and 33, in Block 2, Ocean Villa Tract, according to Map thereof Nol 977, on file in the Office of the County Recorder of San Diego County, California, be, and the said deed is hereby accepted; and the lands therein conveyed are hereby set aside and dedicated to the public Street, and the same is hereby named ALLISON STREET;

And the City Clerk of said City is hereby authorized and directed to file the said deed of record in the Office of the County Recorder of San Diego County, California, together with a certified copy of this Resolution.

BE IT RESOLVED by the Common Council of the City of San Diego, as follows: That the plans and specifications for the construction of a two-story fire station to be erected on Lots 2 and 3, Block 155, Middletown, in the City of San Diego, California, as contained in Document No. 216373, on file in the Office of the City Clerk of said City, be, and the same are hereby approved and adopted.

BE IT FURTHER RESOLVED, that the Superintendent of the Purchasing Department of the City of San Diego be, and he is hereby authorized and directed to advertise for sealed proposals or bids for the construction of a two-story fire station on Lots 2 and 3, Block 155, Middletown, in said City; all of said work to be done as shown upon and according to the plans, drawings and specifications therefor contained in said Document No. 216373, filed in the Office of the City Clerk of said City December 5th, 1927.

That said advertisement for bids shall be made in accordance with the provisions of Ordinance No. 5051 of the Ordinances of said City.

# RESOLUTION NO. 43815

BE IT RESOLVED by the Common Council of the City of San Diego, as follows: That the materials furnished and work performed under the authority of Ordinance No. 11275 of the Ordinances of the City of San Diego, entitled, "An Ordinance appropriating the sum of \$2000.00 from the Reserve Fund of the City of San Diego, for the purchase and installation of wood stave pipe bands for the wood stave pipe line to be installed between the Bonita Wye and the south end of the steel syphon across the Sweetwater River," approved August 29, 1927, be, and the same is hereby accepted on behalf of the City of San Diego.

And the City Auditor of said City is hereby authorized and directed to honor requisitions for the payment of the contract price for said work, in accordance with the terms and provisions of said contract, as contained in Document No. 213314, on file in the Office of the City Clerk of said City.

R E S O L U T I O N NO. 43816 BE IT RESOLVED by the Common Council of the City of San Diego, as follows:

That the materials furnished and work performed by the Luitwieler Pumping Engine Company, in connection with the reconditioning of the eight filter units at the Lower Otay Filtration Plant, under contract contained in Document No. 212480, on file in the Office of the City Clerk of the City of San Diego, be, and the same is hereby accepted on behalf of the City of San Diego.

And the City Auditor of said City is hereby authorized and directed to honor requisitions for the payment of the contract price for said work, in accordance with the terms and provisions of said contract.

## RESOLUTION NO. 43817

BE IT RESOLVED by the Common Council of the City of San Diego, as follows: That permission be and it is hereby granted for the use of the second floor of the premises at 1041 Seventh Street as a business college, as petitioned for by L. G. Perna.

## RESOLUTION NO. 43818

BE IT RESOLVED by the Common Council of the City of San Diego, as follows: That the City Auditor be, and he is hereby authorized and directed to issue to Thomas J. O'Brien, 131 - 17th Street, a free license to sell fruit and vegetables.

#### $R \in \mathbf{S} \cup L \cup T \mid \mathbf{O} \setminus \mathbf{N} \cup \mathbf{A}$

BE IT RESOLVED by the Common Council of the City of San Diego, as follows: That permission be, and it is hereby granted to the Mercy Hospital to sell tickets on the Streets for entertainments, dance, etc., for the benefit of the Institution; the funds acquired by this method to be used in the payment of taxes.

## RESOLUTION NO. 43820

BE IT RESOLVED by the Common Council of the City of San Diego, as follows: That permission be and it is hereby granted to J. GOLDGRABER to sell at public auction his stock of rugs and linen goods at 1216 Fifth Street for a period of ten days, beginning Dec. 19.

#### RESOLUTION No. 43821

BE IT RESOLVED by the Common Council of the City of San Diego, as follows: That permission be, and it is hereby granted to Mrs. P. J. Curley to build a store building and apartment out to the property line on 38th Street, near Orange Avenue, it being the purpose of this special permit to suspend the provisions of Sections 22 and 23 of Ord. No. 8924 of the Ordinances of the City of San Diego, California, approved Jan. 23, 1923, as amended by Ord. No. 9383, approved Feb. 25, 1924, insofar as said sections would apply to the set-back applicable to said property.

#### RESOLUTION NO. 43822

BE IT RESOLVED by the Common Council of the City of San Diego, as follows: That the City Auditor be and he is hereby authorized to issue a free license to Amaroc Post No. 1512, Veterans of Foreign Wars, to hold a ball at the Mission Beach Ball Room on the night of Jan. 14.

Permission is further granted to said post to place three automobiles on 5th Street and on Broadway at points to be designated by the Chief of Police, from which to sell tickets for said ball, and said post is also given permission to place a banner across the sidewalk on the north side of the Plaza advertising said ball.

#### RESOLUTION NO. 43823

BE IT RESOLVED by the Common Council of the City of San Diego, as follows:

That the Chamber of Commerce be, and it is hereby given permission to use the temporary ticket booth already erected on the sidewalk on the north side of Plaza for the sale of tickets for the Speed Boat Races to be held on Dec. 10 and 11, said booth to be removed thereafter.

ŝ

R E S O L U T I O N NO. 43824 BE IT RESOLVED by the Common Council of the City of San Diego, as follows: That the City Auditor be and he is hereby authorized to issue a free license to Frisby Smith to sell outside the congested district a poem entitled "Greetings from San Diego."

254

## RESOLUTION NO. 43825

BE IT RESOLVED by the Common Council of the City of San Diego, as follows: That the City Auditor be and he is hereby authorized to issue a free permit to the W.W.C.A. Business Women's Federation to hold a rummage sale at 2179 Logan Avenue on Dec. 9, 10, 12 and 13.

R E S O L U T I O N NO. 43826 BE IT RESOLVED by the Common Council of the City of San Diego, as follows: That the City Auditor be and he is hereby authorized to issue to Clifford Donald Goodman a free license to peddle fruit and vegetables from house to house.

R = S O L U T I O N NO: 43827

BE IT RESOLVED by the Common Council of the City of San Diego, as follows: That the provisions of Sections 22 and 23 of Ordinance No. 8924 of the Ordinances of the City of San Diego, California, approved January 23, 1923, as amended by Ordinance No. 9383, approved February 25, 1924, insofar as the terms and provisions of said Ordinance relate to lots 33 and 34, Block 12, Pauly's Addition, owned by O.K.Wilson, be, and the same are hereby suspended. This permission is granted with the understanding that the buildings to be erected on the above premises will be at least sixteen (16) feet from the-property line.

## RESOLUTION NO. 43828

BE IT RESOLVED by the Common Council of the City of San Diego, as follows: That the Provisions of Sections 22 and 23 of Ordinance No. 8924 of the Ordinances of the City of San Diego, California, approved January 23, 1923, as amended by Ordinance No. 9383, approved February 25, 1924, insofar as the terms and provisions of said Ordinance relate to Lots 9 and 10, Block 47, University Heights, Owned by F. W. VanHorne, be and the same are hereby suspended. This permission is granted to allow a living room of house at 4563 Georgia Street to extend two feet beyond the average distance of the rest of the houses in the block.

## RESOLUTION NO. 43829

BE IT RESOLVED by the Common Council of the City of San Diego, as follows: That Ordinance No. 9432 of the Ordinances of the City of San Diego, entitled "An Ordinance incorporating certain territory of the City of San Diego into "A" Zone as defined by Ordinance No. 8924 of the Ordinances of the City of San Diego," approved April 9th, 1924, insofar as the terms and provisions of said Ordinance relate to Lots 33 and 34, Block 4, Blair's Highlands, owned by W. H. Martin, be, and the same is hereby suspended; providing that the set-back is kept on Granada Street.

## RESOLUTION NO: 43830.

BE IT RESOLVED by the Common Council of the City of San Diego, as follows: That permission be, and it is hereby granted to Mrs. Jessie Fowler, 2854 Palm Street, to erect 5 room stucco on the northwest corner of 29th and Palm Streets, providing set-back is kept on 29th Street without regard to facing of the house. That Ordinance No. 9432 of the Ordinances of the City of San Diego, entitled, "An Ordinance incorporating certain territory of the City of San Diego into "A" Zone as defined by Ordinance No. 8924 of the Ordinances of the City of San Diego," approved April 9th, 1924, be, and the same is hereby suspended, insofar as the terms and provisions of said Ordinance relate to the corner mentioned.

## RESOLUTION NO. 43831

BE IT RESOLVED by the Common Council of the City of San Diggo, as follows: That permission be, and it is hereby granted to the Pure Milk Dairy Company to remove the ornamental lamp post situated in front of new proposed building at 344 - Twelfth Street to a position seventeen feet north of its present bocation, providing that the expense of moving is borne by the Pure Milk Dairy Company.

#### $\mathbf{RE} \quad \mathbf{SOLUTION} \quad \mathbf{NO.43832}$

BE IT RESOLVED by the Common Council of the City of San Diego, as follows: That an extension of thirty (30) days time from December 1, 1927, be, and it is hereby granted to V. A. Olson, within which to complete the contract for paying and otherwise improving the Alley in Block 9, Subdivision of Lots 20 to 50, Block N. Teralta, as more particularly described in Resolution of Intention No. 41157, adopted April 4th, 1927. The Superintendent of Streets is hereby authorized and directed to endorse said extension of time upon the contract for the doing of the said work.

#### RESOLUTION NO: 43833

BE IT RESOLVED by the Common Council of the City of San Diego, as follows: That permission be, and it is hereby granted to the Purchasing Department to purchase without advertising for bids certain equipment for the Fire Department, authorized by Ordinance No. 11434.

# RESOLUTIO N NO. 43834

BE IT RESOLVED by the Common Council of the City of San Diego, as follows: That the following promotions be, and they are hereby made in the San Diego Fire Department; as recommended in Document No. 216185: J.N.Kelley From Fireman 1st Class to Auto Driver, J.E.Ellis From Fireman 2nd Class to 1st Class W.T.Perry F.om fireman 2nd Class to 1st Class All above effective December 1st, 1927.

RESOLUTION NO. 43835 BE IT RESOLVED, by the Common Council of the City of San Diego, as follows: That the City Auditor be, and he is hereby authorized to issue airplane licenses to the following persons, as recommended under Document No. 216318: Joseph Whiting, Pacific Hotel, Sutdent Pilot, Student Instruction Ralph B. Sutton, 3556 Mississippi St., Student Pilot, Geo. Ralph Atkins, 532 Grape St., Student Pilot, Nels Pearson, 1142 Union St., Student Pilot, Geo. E.Smith, 4478 Bancroft St., Student Pilot, Archie Pell Atherton, Naval Air Station, Student Pilot, C.P.Renille, U.S.S.Stoddert, #302, Student Pilot, Francis Gordon Kaiser, 1534 A St., Student Pilot, Richard O. Curry, 505 W.Grape St., Student Pilot, Phillip E. Tayler, 505 W. Grape St., Student Pilot, Sterling A. Montayee, 2112 - 5th St., Student Pilot, Roy M. Campbell, 4143 Georgia St., Student Pilot Wesley Linda, 2430-2nd St., Student Pilot, Robert H. Kulas, 740 Highland Avenue, Student Pilot, Luther Linda, 2430 - 2nd St., Student Pilot, Reynaldo Aguiral, Police Station, Tiajuana, Mexico, Student Pilot, Student Instruction Wayme E. Reitz, 1354 India St., Student Pilot, Minard Cole, 1218 Union St., Student Pilot, 11 11 Paul Wilcox, 3200 Barnett Ave., Student Pilot, 11 Kenneth A. Hough, 3200 Barnett Ave., Student Pilot 11 11 Ray Colbertson, 3200 Barnett Avenue., Student Pilot, 11 Dwight V. Hall, 3200 Barnett Ave., Student Pilot, \*\* Louis Rarmussen, 3200 Barnett Ave., Student Pilot, 11 Glen T. Miller, National City, Calif., Student Pilot, 11 11 William A. Monday, 3200 Barnett Ave., Commercial Pilot, according to plane flown Gordon Kingsley, San Diego Airport, Commercial Pilot, " 11 11 11 11 Laurence F. Dettling, Mahoney Aircraft Factory, Private Pilot " 11 11 James R. Hennessey, 224 Beech St., Private Airplane #38, None T. K. Brown, 741, Front St., Private Airplane #37, James R. Hennessey, 224 Beech St., Private Pilot, according to plane flown

RESOLUTION NO. 43836

BE IT RESOLVED by the Common Council of the City of San Diego, as follows: That the City Auditor be, and he is hereby authorized and directed to issue to Raymond D. Muth, 4114 Louisiana Street, a free license to sell toys and novelties made by himself.

I HEREBY CERTIFY that the above and foregoing is a full, true and correct copy of Resolutions Nos. 43754, 43755, 43756, 43757, 43758, 43759, 43760, 43761, 43762, 43763, 43764, 43765, 43766, 43767, 43768, 43769. 43770, 43771, 43772, 43773, 43774, 43775, 43776, 43777, 43778, 43779, 43780, 43781, 43782, 43783, 43784, 43785, 43786, 43787, 43788, 43789, 43790, 43791, 43792, 43793, 43794, 43795, 43796, 43797, 43798, 43799, 43800, 43801, 43802, 43803, 43804, 43805, 43806, 43807, 43808, 43809, 43810, 43811, 43812, 43813, 43814, 43815, 43816, 43817, 43818, 43819, 43820, 43821, 43822, 43823, 43824, 43825, 43826, 43827, 43828, 43829, 43830, 43831, 43832, 43833, 43834, 43835, 43836, of the Resolutions of the City of San Diego, California, as adopted by the Common Council of said City on the 5th day of December, 1927. ALLEN H. WRIGHT

City Clerk of the City' of San Diego, California.

By \_\_\_\_\_ Deputy.

255

#### RESOLUTION NO. 43837

BE IT RESOLVED by the Common Council of the City of San Diego, as follows: That the protest of Rose Stewart, et al filed in the Office of the City Clerk December 8th, 1927, under Document No. 216469, against the work of paving and otherwise improving Pescadero Avenue, Bermuda Avenue, Ebers Street and other Streets, in said City, as per Resolution of Intention No. 43583, adopted by the Common Council, November 14th, 1927 be, and the said protest is hereby overruled.

RESOLUTION NO. 43838

BE IT RESOLVED by the Common Council of the City of San Diego, as follows: That the protest of R. R. Cooper et al filed in the Office of the City Clerk, December 10th, 1927, under Document No. 216526, against the work of paying and otherwise improving J STREET, under Resolution of Intention No. 43588, adopted by the Common Council November 14th, 1927, be, and the said protests is hereby sustained;

And that Resolution Nol 43565, adopted November 14th, 1927, adopting the planssand specifications for said work and improvement; and that Resolution of Intention No. 43588, adopted November 14th, 1927, be, and the same are hereby repealed and all subsequent proceedings taken thereunder are hereby abandoned.

#### RESOLUTION NO: 43839

BE IT RESOLVED by the Common Council of the City of San Diego, as follows: That the appeal of Elga L. Brewer, filed in the Office of the City Clerk, December 7th, 1927, under Document No: 216413, from the Superintendent of Streets' Assessment No. 1075, made to cover the costs and expenses of the work done upon the Alley in Block 39, La Jolla Park, in said City, under Resolution of Intention No. 41889, adopted by the Common Council June 6th, 1927, be, and the said appeal is hereby overruled; And the Superintendent of Streets' said Assessment No. 1075 is hereby confirmed and approved, and the Superintendent of Streets' of said City is hereby authorized and directed to attach his warrant thereto and record and issue the same in the manner and form provided by law. • • •

BE IT RESOLVED by the Common Council of the City of San Diego, as follows: That the plans, drawings, typical cross-sections and specifications for the grading and otherwise improving of FILBERT STREET, between the southeasterly line of Siva Street and a line drawn parallel to and distant 220 feet southeasterly from the southeasterly line of ' Woden Street; of THOR STREET, between the northeasterly line of Filbert Street and the southwesterly line of Main Street; of VESTA STREET, between the northeasterly line of Filbert Street and the southwesterly line of Main Street; and of WODEN STREET, between the southwesterly line of Main Street and a line drawn parallel to and distant 141 feet southwesterly from the southwesterly line of Filbert Street, in the City of San Diego, California, as prepared by the City Engineer of said City, and filed in the Office of the City Clerk of said City December 3, 1927, under Document No. 216220, be, and the same are hereby approved and adopted as the official plans, drawings, typical cross-sections and specifications for doing the said work and making said improvement:

AND BE IT FURTHER RESOLVED, that that certain plat No. 977, showing the exterior boundaries of the district of lands in said City to be included in the assessment for the improvement of said Streets, within the limits above mentioned, be, and the same is hereby approved; and the City Clerk of said City is hereby directed to file said plat in the Office of the City Engineer of said City.

#### RESOLUTION NO: 43841

BE IT RESOLVED by the Common Council of the City of San Diego, as follows: That the plans, drawings, typical cross-sections and specifications for the improvement of the following named public Streets and public right-of-way in said City, to-wit: TEAK STREET, S STREET, T STREET, 38TH STREET, 39TH STREET, WOOLMAN AVENUE AND A PUBLIC RIGHT-OF-WAY OVER LOT 16, BLOCK 1, STETSON'S ADDITION, each within the limits and as particularly described and designated upon the said plans, drawings, typical cross-sections and specifications, as prepared by the City Engineer of said City, and filed in the Office of the City Clerk of said City, December 3, 1927, under Document No. 216219, be, and the same are hereby approved and adopted as the official plans, drawings, typical cross-sections and specifications for doing the said work and making said improvement.

AND BE IT FURTHER RESOLVED, that that certain plat No. 1134, showing the exterior boundaries of the district of lands in said City to be included in the assessment for the improvement of said streets and right-of-way, within the limits above mentioned, be, and the same is hereby approved; and the City Clerk of said City is hereby directed to file said plat in the Office of the City Engineer of said City.

#### RESOLUTION OF AWARD NO. 43842 SANTA MONICA AVENUE.

RESOLVED, that the Common Council of the City of San Diego, California, having in open session on the 5th day of December, 1927, opened, examined and publicly declared all sealed proposals or bids for the following work to be done and improvement to be made in said City, to-wit:

All the Street work and improvement described in Resolution of Intention No. 43185 adopted by the Common Council, October 10, 1927, and on file in the Office of the City Clerk of said City, for the paving and otherwise improving of SANTA MONICA AVENUE, in said City, within the limits and as particularly described in said Resolution of Intention.

For a particular description of the work-reference is hereby made to said Resolution of Intention.

The costs and expenses of said work and improvement are to be assessed upon the district which is more particularly described in said Resolution of Intention.

The said Common Council determined that serial bonds extending over a period of nine years from the second day of January next succeeding the fifteenth day of the next November following their date, bearing interest at the rate of seven per cent. per annum, shall be issued to represent assessments of twenty-five dollars or more for the expenses of said work and improvement, as provided by the Improvement Act of 1911, and amendments thereto.

For further particulars, reference is hereby made to said Resolution of Intention. Said Common Council hereby rejects all of said proposals or bids, except the next herein mentioned, and hereby awards the contract for said work or improvement to the lowest, regular, responsible bidder, to-wit: To BEN PEARCE at the prices named in his bid, for said work, on file in the Office of the Clerk of said City of San Diego, to-wit:

Pavement, per sque	are foot,			. \$ 0.19
Six-inch water mai	n with all appurten	ances, laid, pe	er lineal foo	t 💲 1.60
Water services, EA	.сн,	· • • • • • • • •	• • • • • •	\$ 25.00
Fire hydrants with	connection to main	1, EACH,		🕸 150.00
	1 7 Older 1 - leave leave	<b>7 7 1 1 1 1</b>		

The City Clerk of said City is hereby directed to cause a notice of this award to be

published twice in the Evening Tribune, a daily newspaper published and circulated in said City, and hereby designated for that purpose by said Common Council. Passed and adopted by the said Common Council of the said City of San Diego, California, this 12th day of December, 1927, by the following vote, to-wit: AYES Councilmen Bruschi, Dowell, McMullen and Seifert NOES-None ABSETN-Councilman Mairs HARRY C. CLARK President of the Common Council of the City of San Diego, California. I HEREBY BCERTIFY that the above and foregoing Resolution of Award was passed by the Common Council of the said City of San Diego, at the time and by the vote above stated. ALLEN H. WRIGHT City Clerk of the City of San Diego, California, and Ex-Officio (SEAL) Clerk of the Common Council of the Citynof San Diego. By CLARK M. FOOTE, JR., Deputy. RESOLUTION OF AWARD NO. 43843 ROBINSON AVENUE, ROBINSON PLACE, RICHMOND STREET, ESSEX STREET, ALLEY IN BLOCK 2, UNIVERSITY PLACE, ALBERT STREET, PENNSYLVANIA AVENUE, AND PUBLIC RIGHTS-OF-WAY. RESOLVED, that the Common Council of the City of San Diego, California, having in open session on the 5th day of December, 1927, opened, examined and publicly declared all sealed proposals or bids for the following work to be done and improvement to be made in said City, to-wit:

All the Street work and improvement described in Resolution of Intention No. 43182, adopted by the Common Council October 10, 1927, and on file in the Office of the City Člerk of said City, for the paving and otherwise improving of ROBINSON AVENUE, ROBINSON PLACE, RECEMOND STREET, ESSEX STREET, ALLEY IN BLOCK 2, UNIVERSITY PLACE, ALBERT STREET, PENNSYLVANIA AVENUE, and PUBLIC RIGHTS-OF-WAY, in said City, within the limits and as particularly described in said Resolution of Intention.

For a particular description of the work reference is hereby made to said Resolution of Intention.

The costs and expenses of said work and improvement are to be assessed upon the district which is more particularly described in said Resolution of Intention.

The said Common Council determined that serial bonds extending over a period of nine years from the second day of January next succeeding the fifteenth day of the next November following their date, bearing interest at the rate of seven per cent. per annum, shall be issued to represent assessments of twenty-five dollars or more for the expenses of said work and improvement, as provided by the Improvement Act of 1911, and amendments thereto.

For further particulars, reference is hereby made to said Resolution of Intention. Said Common Council hereby rejects all of said proposals or bids, except the next herein mentiomed, and hereby awards the contract for said work or improvement to the lowest, regular, responsible bidder, to-wit: To DAVID H. RYAN at the prices named in his bid, for said work, on file in the Office of the Clerk of said City of San Diego. to-wit:

lOI	k, on file in the Office of the Clerk of Said City of San Diego, to-wit	<b>:</b>	
	Pavement, per square foot,	0.16	
	Sidewalk, per square foot,	0.18	
	Curb, per lineal foot,	0.60	
	Water services, EACH,	26.00	
	Four-inch water main with all appurtenances, laid, per lineal foot, . \$		
	Wire link highway guard fence, installed, per lineal foot,	1.50	
	Fire hydrants with connection to main, EACH,	- 210.00	
	Eighteen- inch D.S. concrete pipe culvert, laid, per lineal foot, \$		
	Twenty-four-inch 14-gauge corrugated iron pipe culvert, laid,		
	per lineal foot,		
	Twelve-inch 16-gauge corrugated iron pipe culvert, laid, per		
	lineal foot, ,	2.40	
	Eighteen-inch 16-gauge corrugated iron pipe culvert,		
	laid, per lineal foot,	2.70	
	15' type A2 curb inlets, EACH,		
	Standard type "E" curb inlets, EACH,		
	15' type B2 curb inlets, EACH,		
	Type A storm drain cleanouts, EACH,		
	10' type B2 curb inlets, EACH,	90.00	
			-

The City Clerk of said City is hereby directed to cause a notice of this award to be published twice in the Evening Tribune, a daily newspaper published and circulated in said City, and hereby designated for that purpose by said Common Council.

Passed and adopted by the said Common Council of the said City of San Diego, California, this 12th day of December, 1927, by the following vote, to-wit: AYES-Councilmen Bruschi, Dowell, McMullen and Seifert NOES-None

ABSENT-Councilman Maire

#### HARRY C. CLARK

President of the Common Council of the City of San Diego, California. I HEREBY CERTIFY that the above and foregoing Resolution of Award was passed by the Common Council of the said City of San Diego, at the time and by the vote above stated. ALLEN H. WRIGHT

> City Clerk of the City of **S**an Diego, California, and Ex-Officio Clerk of the Common Council of the City of San Diego. By CLARK M. FOOTE, JR.,

> > Deputy.

(SEAL)

RESOLUTION OF AWARD NO. 43844 SWIFT AVENUE.

RESOLVED, that the Common Council of the City of San Diego, California, having in open session on the 5th day of December, 1927, opened, examined and publicly declared all sealed proposals or bids for the following work to be done and improvement to be made in said City, to-wit:

All the Street work and improvement described in Resolution of Intention No. 43118, adopted by the Common Council, October 3, 1927, and on file in the Office of the City Clerk of said City, for the paving and otherwise improving of SWIFT AVENUE, in said City, within the limits and as particularly described in said Resolution of Intention.

For a particular description of the work reference is hereby made to said Resolution of Intention.

The costs and expenses of said work and improvement are to be assessed upon the district which is more particularly described in said Resolution of Intention.

The said Common Council determined that serial bonds extending over a period of nine years from the second day of January next succeeding the fifteenth day of the next November following their date, bearing interest at the rate of seven per cent. per annum, shall be issued to represent assessments of twenty-five dollars or more for the expenses of said work and improvement, as provided by the Improvement fact of 1911, and amendments thereto.

For further particulars, reference is hereby made to said Resolution of Intention.

Said Common Council hereby rejects all of said proposals or bids, except the next herein mentioned, and hereby awards the contract for said work or improvement to the lowest, regular, responsible bidder, to-wit: To R. E. HAZARD CONTRACTING CO. at the prices named in its bid, for said work, on file in the office of the Clerk of said City of San Diego, to-wit:

The City Clerk of said City is hereby directed to cause a notice of this award to be published twice in the Evening Tribune, a daily newspaper published and circulated in said City, and hereby designated fot that purpose by said Common Council.

Passed and adpted by the said Common Council of the said City of San Diego, California, this 12th day of December, 1927, by the following vote, to-wit: AYES-Councilmen Bruschi, Dowell, McMullen and Seifert NOES-None

ABSENT-Councilman Maire

HARRY C. CLARK President of the Common Council of the City of San Diego, California.

I HEREBY CERTIFY that the above and foregoing Resolution of Award was passed by the Common Council of the said City of San Diego, at the time and by the vote above stated. ALLEN H. WRIGHT City Clerk of the City of San Diego, California, and Ex-Officio (SEAL) Clerk of the Common Council of the Cityof San Diego. CLARK M. FOOTE, JR., Deputy. RESOLUTION OF AWARD NO. 43845 ALLEY IN BLOCK 65, PARK VILLAS. RESOLVED, that the Common Council of the City of San Diego, California, having in open session on the 5th day of December, 1927, opened, examined and publicly declared all sealed proposals or bids for the following work to be done and improvement to be made in said City, to-wit: All the Street work and improvement described in Resolution of Intention No. 43184 adopted by the Common Council, October 10, 1927, and on file in the Office of the City Clerk of said City, for the grading, paving and otherwise improving of the ALLEY IN BLOCK 65, PARK VILLAS, in said City, within the limits and as particularly described in said Resolution of Intention.  $\sim$ Foa a particular description of the work reference is hereby made to said Resolution of Intention. The costs and expenses of said work and improvement are to be assessed upon the district which is more particularly described in said Resolution of Intention. The said Common Council determined that serial bonds extending over a period of nine years from the second day of January next succeeding the fifteenth day of the next November following their date, bearing interest at the rate of seven per cent. per annum, shall be issued to represent assessments of twenty-five dollars or more for the expenses of said work and improvement, as provided by the Improvement Act of 1911, and amendments thereto. For further particulars, reference is hereby made to said Resolution of Intention. Said Common Council hereby rejects all of said proposals or bids, except the next herein mentioned, and hereby awards the contract for said work or improvement to the lowest, regular, responsible bidder, to-wit: To JAMES P. GIBSON at the prices named in his bid, for said work, on file in the Office of the Clerk of said City of San Diego, to-wit: The City Clerk of said City is hereby directed to cause a notice of this award to be published twice in the Evening Tribune, a daily newspaper published and circulated in said City, and hereby designated for that purpose by said Common Council. Passed and adopted by the said Common Council of the said City of San Diego, California, this 12th day of December, 1927, by the following vote, to-wit: AYES-Councilmen Bruschi, Dowell, McMullen and Seifert NOES-None ABSENT-Councilman Maire HARRY C. CLARK President of the Common Council of the City of San Diego, California. I HEREBY CERTIFY that the above and foregoing Resolution of Award was passed by the Common Council of the said City of San Diego, at the time and by the vote above stated. ALLEN H. WRIGHT City Clerk of the City of San Diego, California, and Ex-Officio Clerk of the Common Council of the City of San\_Diego. (SEAL) By CLARK M. FOOTE, JR., Deputy. RESOLUTION ORDERING WORK NO. 43846 HERSCHEL AVENUE. RESOLVED, by the Common Council of the City of San Diego, California, that the public interest and convenience require the work hereinafter described to be done, and therefore the said Common Council hereby orders the following work to be done and improvement to be made in said City, towwit: All the Street work and improvement described in Resolution of Intention No. 43495, adopted by the Common Council, November 7, 1927, and on file in the Office of the City Clerk of said City, for the paving and otherwise improving of HERSCHEL AVENUE, in said City, within

the limits and as particularly described in said Resolution of Intention. For a particular description of the work reference is hereby made to said Resolution

of Intention.

The costs and expenses of said work and improvement are to be assessed upon the district which is more particularly described in said Resolution of Intention.

The said Common Council determined that serial bonds extending over a period of nine years from the second day of January next succeeding the fifteenth day of the next November following their date, bearing interest at the rate of seven per cent. per annum, shall be issued to represent assessments of twenty-five dollars or more for the expenses of said work and improvement, as provided by the Improvement Act of 1911, and amendments thereto.

For further particulars, reference is hereby made to said Resolution of Intention.

The City Clerk of said City is hereby directed to post conspicuously for five (5) days, on or near the Council Chamber door of the said Common Council, in the manner and form required by law, a notice with specifications inviting sealed proposals or bids for doing the work ordered; and said Clerk is hereby directed to publish twice in the Evening Tribune, a daily newspaper published and circulated in said City, and hereby designated for that purpose by said Common Council a notice inviting such proposals for doing the said work, and referring to the specifications posted or on file.

Passed and adopted by the Common Council of the said City of San Diego, California, this 12th day of December, 1927, by the following vote, to-wit: AYES-Councilmen Bruschi, Dowell, McMullen and Seifert NOES None

ABSEÑT-Councilman Maire

#### HARRY C. CLARK

President of the Common Council of the City of San Diego, California. I HEREBY CERTIFY that the above and foregoing Resolution Ordering Work was passed by the Common Council of the said City of San Diego, at the time and by the vote above stated. ALLEN H. WRIGHT City Clerk of the City of San Diego, California, and Ex-Officio (SEAL) (SEAL) By CLARK M. FOOTE, JR., Deputy.

#### RESOLUTION ORDERING WORK NO. 43847

ESTRELLA AVENUE, POLK AVENUE AND PUBLIC RIGHTS-OF-WAY.

RESOLVED, by the Common Council of the City of San Diego, California, that the public interest and convenience require the work hereinafter described to be done, and therefore the said Common Council hereby orders the following work to be done and improvement to be made in said City, to-wit:

All the Street work and improvement described in Resolution of Intention No. 43498 adopted by the Common Council November 7, 1927, and on file in the Office of the City Clerk of said City, for the grading and otherwise improving of ESTRELLA AVENUE, POLK AVENUE and PUBLIC RIGHTS-OF-WAY, in said City, within the limits and as particularly described in said Resolution of Intention.

For a particular description of the work reference is hereby made to said Resolution of Intention.

The costs and expenses of said work and improvement are to be assessed upon the district which is more particularly described in said Resolution of Intention.

The said Common Council determined that serial bonds extending over a period of nine years from the second day of January next succeeding the fifteenth day of the next November following their date, bearing interest at the rate of seven per cent. per annum, shall be issued to represent assessments of twenty-five dollars or more for the expenses of said work and improvement, as provided by the Improvement Act of 1911, and amendments thereto.

For further particulars, reference is hereby made to said Resolution of Intention.

The City Clerk of said City-is hereby directed to post conspicuously for five (5) days, on or near the Council chamber door of the said Common Council, in the manner and form required by law, a notice with specifications inviting sealed proposals or bids for doing the work ordered; and said Clerk is hereby directed to publish twice in the Evening Tribune, a daily newspaper published and circulated in said City, and hereby designated for that purpose by said Common Council a notice inviting such proposals for doing the said work, and referring to the specifications posted or on file.

Passed and adopted by the Common Council of the said City of San Die go, California, this 12th day of December, 1927, by the following vote,to-wit: AYES-Councilmen Bruschi, Dowell, McMullen and Seifert NOES-None

ABSENT-Councilman Maire

HARRY C. CLARK

President of the Common Council of the City of San Diego, California. I HEREBY CERTIFY that the above and foregoing Resolution Ordering Work was passed by the Common Council of the said City of San Diego, at the time and by the vote above stated. ALLEN H. WRIGHT

City Clerk of the City of San Diego, California, and Ex-Officio Clerk of the CommonfCouncileof the City of San Diego.

By CLARK M. FOOTE, JR.,

Deputy.

(SEAL)

## RESOLUTION ORDERING WORK NO. 43848 DEWEY STREET AND 26TH STREET.

RESOLVED by the Common Council of the City of San Diego, California, that the public interest and convenience require the work hereinafter described to be done, and therefore the said Common Council hereby orders the following work to be done and improvement to be made in said City, to-wit:

All the Street Work and improvement described in Resolution of Intention N<sub>0</sub>. 43497, adopted by the Common Council, November 7, 1927, and on file in the Office of the City Clerk of said City, for the paving and otherwise improving of DEWEY STREET and 26TH STREET, in said City, within the limits and as particularly described in said Resolution of Intention.

For a particular description of the work reference is hereby made to said Resolution of Intention.

The costs and expenses of said work and improvement are to be assessed upon the district which is more particularly described in said Resolution of Intention.

The said Common Council determined that serial bonds extending over a period of nine years from the second day of January next succeeding the fifteenth day of the next November following their date, bearing interest at the rate of seven per cent. per annum, shall be issued to represent assessments of twenty-five dollars or more for the expenses of said work and improvement, as provided by the Improvement Act of 1911, and amendments thereto.

For further particulars, reference is hereby made to said Resolution of Intention. The City Clerk of said City is hereby directed to post conspicuously for five (5) days, on or near the Council Chamber door of the said Common Council, in the manner and form required by law, a notice with specifications inviting sealed proposals or bids for doing the work ordered; and said Clerk is hereby directed to publish twice in The Evening Tribune, a daily newspaper published and circulated in said City, and hereby designated for that purpose by said Common Council a notice inviting such proposals for doing the said work, and referring to the specifications posted or on file. Passed and adopted by the Common Council of the said City of San Diego, California. this 12th day of December, 1927, by the following vote, to-wit: AYES-Councilmen Bruschi, Dowell, McMullen and Seifert NOES-None ABSENT-Councilman Maire, HARRY C. CLARK President of the Common Council of the City of San Diego, California. I HEREBY CERTIFY that the above and foregoing Resolution Ordering Work was passed by the Common Council of the said City of San Diego, at the time and by the vote above stated. ALLEN H. WRIGHT City Clerk of the City of San Diego, California, and Ex-Officio (SEAL) Clerk of the Common Council of the City of San Diego. By CLARK M. FOOTE, JR., Deputy:

#### RESOLUTION ORDERING WORK NO. 43849 MAIN STREET, BEARDSLEY STREET and 26TH STREET.

RESOLVED, by the Common Council of the City of San Diego, California, that the public interest and convenience require the work hereinafter described to be done, and therefore the said Common Council hereby orders the following work to be done and improvement to be made in said City, to-wit:

All the Street work and improvement described in Resolution of Intention No. 43496, adopted by the Common Council November 7, 1927, and on file in the Office of the City Clerk of said City, for the paving and otherwise improving of MAIN STREET, BEARDSLEY STREET and 26TH STREET, in said City, within the limits and as particularly described in said Resolution of Intention.

For a particular description of the work reference is hereby made to said Resolution of Intention. The costs and expenses of said work and improvement are to be assessed upon the district which is more particularly described in said Resolution of Intention. The said Common Council determined that serial bonds extending over a period of nine years from the second day of January next succeeding the fifteenth day of the next November following their date, bearing interest at the rate of seven per cent. per annum, shall be issued to represent assessments of twenty-five dollars or more for the expenses of said work and improvement, as provided by the Improvement Act of 1911, and amendments thereto. For further particulars, reference is hereby made to said Resolution of Intention. The City Clerk of said City is hereby directed to post conspicuously for five (5) days, on or near the Council chamber door of the said Common Council, in the manner and form required by law, a notice with specifications inviting sealed proposals or bids for doing the work ordered; and said Clerk is hereby directed to publish twice in the Evening Tribune, a daily newspaper published and circulated in said City, and hereby designated for that purpose by said Common Council a notice inviting such proposals for doing the said work, and referring to the specifications posted or on file. Passed and adopted by the Common Council of the said City of San Diego, California, this 12th day of December, 1927, by the following vote, to-wit: AYES-Councilmen Bruschi, Dowell, McMullen and Seifert NOES-None ABSENT-Councilman Maire HARRY C. CLARK President of the Common Council of the City of San Diego, California. I HEREBY CERTIFY that the above and foregoing Resolution Ordering Work was passed by the Common Council of the said City of San Diego, at the time and by the vote above stated. ALLEN H. WRIGHT City Clerk of the City of San Diego, California, and Ex-Officio Clerk of the Common Council of the City of San Diego. (SEAL) By CLARK M. FOOTE, JR., Deputy. **RESOLUTION OF INTENTION NO: 43850** / TEAK STREET, S STREET, T STREET, 38TH STREET, 39TH STREET, WOOLMAN AVENUE AND PUBLIC RIGHTOOF-WAY. RESOLVED, that it is the intention of the Common Council of the City of San Diego, California, to order the following work to be done and improvement to be made in said City, to-wit: That portions of TEAK STREET, in said City, between the easterly line of 37th Street and the westerly line of 38th Street, be graded, and that cement concrete curbs, cement concrete sidewalks, cement concrete culvert, connections, fittings and appurtenances, and cement concrete curb inlet and appurtenances be constructed therein; That portions of TEAK STREET, in said City, between the easterly line of 38th Street and the westerly line of 40th Street, be graded, and that cement concrete curbs and cement concrete sidewalks be constructed therein; That portions of S STREET, in said City, between the easterly line of 37th Street and the westerly line of 38th Street, be graded, and that cement concrete curbs and cement concrete sidewalks be constructed therein; That portions of S STREET, in said City, between the easterly line of 38th Street and the westerly line of 40th Street, be graded, and paved with a Portland cement concrete pavement with coloring coat of oil, and that cement concrete curbs, cement concrete sidewalks, cast iron water main, connections, fittings and appurtenances, cast iron gate valves, valve boxes and covers, cast iron fire hydrants, connections, fittings and appurtenances, and copper water services and appurtenances be construced therein; That portions of T STREET, in said City, between the easterly line of 37th Street and the westerly line of 40th Street, be graded, and that cement concrete curbs and cement concrete sidewalks be constructed therein; That a cast iron water main, connections, fittings and appurtenances, and cast iron gate valves, valve boxes and covers be constructed in portions of 38TH STREET, in said City, between the westerly productions of the north and south lines of S Street; That portions of 39TH STREET, in said City, between the southerly line of S Street and the northerly line of T Street, be graded, and that cement concrete curbs and cement concrete sidewalks be constructed therein; That a cement concrete curb outlet and appurtenances be constructed in portions of WOOLMAN AVENUE, in said City, between the easterly line of 37th Street and the westerly line of 38th Street;

That a cement concrete culvert, connections, fittings and appurtenances, and cement

concrete curb outlet and appurtenances be constructed in, over and across a PUBLIC RIGHT-OF-WAY over Lot 16, Block 1, Stetson's Addition, in said City.

All of the said work hereinbefore generally described shall be constructed in the manner, at the locations, within the limits, of the materials, and of the dimensions as shown upon and in accordance with the plans, profiles, drawings, typical cross-sections and specifications therefor contained in Document No. 216219, on file in the Office of the City Clerk of said City, and copies of which are on file in the Office of the City Engineer of said City, and by this reference thereto all said plans, profiles, drawings, typical cross-sections and specifications are made a part hereof.

The said Common Council hereby determines and declares that serial bonds shall be issued to represent each assessment of twenty-five dollars or more remaining unpaid after the full expiration of thirty days from the date of the warrant, to represent the expenses of said work and improvement. Said serial bonds shall extend over a period of nine years from the second day of January next succeeding the fifteenth day of the next November following their date, and an even annual proportion of the principal sum thereof shall be payable by coupon on the second day of January every year after the fifteenth day of the next November following their date until the whole is paid. Said bonds shall bear interest at the rate of seven per cent. per annum, interest payable semi-annually by coupon, on all sums unpaid until the whole of said principal and interest are paid. Said bonds shall be issued and the principal and interest thereof shall be paid under and in pursuance of the Improvement Act of 1911, and amendments theretol

That the contemplated work and improvement hereinbefore mentioned is in the opinion of said Common Council of more than local and ordinary public benefit, and the expenses of such work and improvement are made chargeable upon the district hereinafter described, and said Common Council does hereby declare said district to be the district benefited by said work and improvement, and to be assessed to pay the costs and expenses thereof. S<sub>n</sub>id district is described as follows, to-wit: All that real property in the said City of San Diego included within the exterior boundary lines of said district, as shown upon that certain plat No. 1134, indicating the exterior boundary lines of such district, which plat, approved by the Common Council, is on file in the Office of the City Engineer of said City; excepting there-from all public streets, roads, alleys, avenues and highways. Reference is hereby made to said plat for a particular description of such district.

NOTICE IS HEREBY GIVEN, that on Monday, the 9th day of January, 1928, at 10:00 o'clock A.M., in the Council Chamber of the City Hall of said the City of San Diego, any and all persons having any objections to the proposed work or improvement may appear before said Common Council and show cause why said proposed improvement should not be carried out in accordance with this Resolution.

That the Clerk of said City be, and he is hereby directed to cause this resolution of intention to be published twice in the Evening Tribune, a daily newspaper published and circulated in said City, and hereby designated for that purpose by the Common Council.

That the Street Superintendent of said City shall, after the adoption of this Resolution of Intention, cause to be conspicuously posted along the line of said contemplated work or improvement, at not more than three hundred feet in distance apart, but not less than three in all, notices of the passage of this Resolution of Intention, and when the work to be done is only upon an entire crossing or intersection, or any part thereof, he shall cause such notices to be conspicuously posted in front of each quarter block or irregular block liable to be assessed, and when the work is chargeable upon a district, he shall cause such notices to be conspicuously posted upon all open Streets within such district at not more than three hundred feet in distance apart on each Street so posted; all in the time, form and manner required by law; and thereupon said Superintendent of Streets shall cause to be filed in the Office of the City Clerk-of said City, an affidavit showing the posting of said notices of improvement.

The Common Council does not deem it advisable that the Clerk mail copies of the Notice of Improvement to owners or reputed owners, and he is not required to mail the same:

All of the herein proposed work shall be done in pursuance of an Act of the Legislature of the State of California, designated as the "Improvement Act of 1911," approved April 7, 1911, and amendments thereto.

PASSED and adopted by the said Common Council of the said City of San Diego, California, this 12th day of December, 1927, by the following vote, to-wit: AYES-Councilmen Bruschi, Dowell, McMullen and Seifert NOES-None

ABSENT-Councilman Maire

HARRY C. CLARK

President of the Common Council of the City of San Diego, California. I HEREBY CERTIFY that the above and foregoing R solution of Intention was passed by the Common Council of the said City of San Diego, at the time and by the vote above stated. ALLEN H. WRIGHT

(SEAL)

City Clerk of the City of San Diego, California, and Ex-Officio Clerk of the Common Council of the City of San Diego.

By CLARK M. FOOTE, JR.,

Deputy.

261

#### RESOLUTION OF INTENTION NO. 43851

FILBERT STREET, THORN STREET, VESTA STREET AND WODEN STREET.

RESOLVED, that it is the intention of the Common Council of the City of San Diego, California, to order the following work to be done and improvement to be made in said City, to-wit:

That portions of FILBERT STREET, in said City, between the southeasterly line of Siva Street and a line drawn parallel to and distant 220 feet southeasterly from the southeasterly line of Woden Street, be graded, and that cement concrete curbs, cement concrete sidewalks, cement concrete curb inlet and appurtenances, corrugated iron pipe culvert, connections, fittings and appurtenances, wire link highway guard fence, cast iron water main, connections, fittings and appurtenances, cast iron fire hydrants, connections, fittings and appurtenances, valve boxes and covers be constructed therein.

That portions of THOR STREET, in said City, between the northeasterly line of Filbert Street and the southwesterly line of Main Street, be graded, and that cement concrete curbs and cement concrete sidewalks, be constructed therein;

That portions of VESTA STREET, in said City, between the northeasterly line of Filbert Street and the southwesterly line of Main Street, be graded, and that cement concrete curbs, cement concrete sidewalks and cast iron gate valves, valve boxes and covers be constructed therein;

That portions of WODEN STREET, in said City, between the southwesterly line of Main Street and a line drawn parallel to and distant 141 feet southwesterly from the southwesterly line of Filbert Street, be graded, and that cement concrete curbs, cement concrete sidewalks cast iron water main, connections, fittings and appurtenances, and cast iron gate valves, valve boxes and covers be constructed therein; All of the said work hereinbefore generally described shall be constructed in the manner, at the locations, within the limits, of the materials, and of the dimensions as shown upon and in accordance with the plans, profiles, drawings, typical cross-sections and specifications therefor contained in Document No. 216220, on file in the Office of the City Clerk of said City, and copies of which are on file in the Office of the City Engineer of said City and by this reference thereto all said plans, profiles, drawings, typical cross-sections and specifications are made a part hereof. The said Common Council hereby determines and declares that serial bonds shall be issued to represent each assessment of twenty-five dollars or more remaining unpaid after the full expiration of thirty days from the date of the warrant, to pepresent the expenses of said work and improvement. Said serial bonds shall extend over a period of nine years from the second day of January next succeeding the fifteenth day of the next November following their date, and an even annual proportion of the principal sum thereof shall be payable by coupon on the second day of January every year after the fifteenth day of the next November following their date until the whole is paid. Said bonds shall bear interest at the rate of seven per cent. per annum, interest payable semi-annually by coupon, on all sums unpaid until the whole of said principal and interest are paid. Said bonds shall be issued and the principal and interest thereof shall be paid under and in pursuance of the Improvement Act of 1911, and amendments thereto. That the contemplated work and improvement hereinbefore mentioned is in the opinion of said Common Council of more than local and ordinary public benefit, and the expenses of such work and improvement are made chargeable upon the district hereinafter described, and said Common Council does hereby declare said district to be the district benefited by said work and improvement, and to be assessed to pay the costs and expenses thereof. Said district is described as follows, to-wit: All that real property in the said City of San Diego included within the exterior boundary lines of said district, as shown upon that certain plat No.

977, indicating the esterior boundary lines of such district, which plat, approved by the Common Council, is on file in the Office of the City Engineer of said City; excepting therefrom all public streets, roads, alleys, avenues and highways. Reference is hereby made to said plat for a particular description of such district. NOTICE IS HEREBY GIVEN, that on Monday, the 9th day of January, 1928, at 10:00 o'clock A.M., in the Council Chamber of the City Hall of said The City of San Diego, any and all persons having any objections to the proposed work or improvement may appear before said Common Council and show cause why said proposed improvement should not be carried out in accordance with this Resolution. That the Clerk of said City be, and he is hereby directed to cause this Resolution of Intention to be published twice in the Evening Tribune, a daily newspaper published and circulated in said City, and hereby designated for that purpose by the Common Council. That the Street Superintendent of said City shall, after the adoption of this Resolution of Intention, cause to be conspicuously posted along the line of said contemplated work or improvement, at not more than three hundred feet in distance apart, but not less than three in all, notices of the passage of this Resolution of Intention, and when the work to be done is only upon an entire crossing or intersection, or any part thereof, he shall cause a such notices to be conspicuously posted in front of each quarter block or irregular block lia ble to be assessed, and when the work is chargeable upon a district, he shall cause such notices to be conspicuously posted upon all open Streets within such district at not more than three hundred feet in distance apart on each Street so posted; all in the time, form and manner required by law; and thereupon said Superintendent of Streets shall cause to be filed in the Office of the City Clerk of Said City, an affidavit showing the posting of said notices of improvement. The Common Council does not deem it advisable that the Clerk mail copies of the Notice of Improvement to owners or reputed owners, and he is not required to mail the same. All of the herein proposed work shall be done in pursuance of an Act of the Legislature of the State of California, designated as the "Improvement Act of 1911," approved April 7, 1911, and amendments thereto. Passed and adopted by the said Common Council of the said City of San Diego, California, this 12th day of December, 1927, by the following vote, to-wit: AYES-Councilmen Bruschi, Dowell, McMullen and Seifert NOE S-None ABSENT-Councilman Maire HARRY C. CLARK President of the Common Council of the City of San Diego, California I HEREBY CERTIFY that the above and foregoing Resolution of Intention was passed by the Common Council of the said City of San Diego, at the time and by the vote above stated. ALLEN H. WRIGHT City Clerk of the City of San Diego, California, and Ex-Officio (SEAL) Clerk of the Common Council of the City of San Diego. By CLARK M. FOOTE, JR., Deputy. RESOLUTION NO. 43852 DIRECTING NOTICE INVITING SEALED PROPOSALS. STATE STREET LIGHTING DISTRICT NO. 1. BE IT RESOLVED by the Common Council of the City of San Diego, California, as follows: That the City Clerk of the City of San Diego, California, be, and he hereby is, directed to publish for two days, in the newspaper hereinafter designated, in the manner and form required by law, notice inviting sealed proposals or bids for doing all of the following work, to-wit: The furnishing of electric current for the lighting of STATE STREET, between the northerly curb line of B Street and the southeasterly curb line of Elm Street, in the City of San Diego, California; together with the maintenance of the posts, wires, conduits and lamps on said State Street, within said limits. Such furnishing of electric current and such maintenance of appliances shall be for the period ofmsix months and one day from and after the 31st day of December, 1927, to-wit, to and including the 30th day of June, 1928. All of said work shall be done strictly in accordance with the plans and specifications contained in the report of the City Engineer of said City, being document entitled: "Engineer's Report for State Street Lighting District No. 1", on file in the Office of the City Clerk of said City. That the Evening Tribune, a daily newspaper, published and circulated and of general circulation in said City of San Diego, is hereby designated as the newspaper in which said notice inviting sealed proposals for doing the said work, shall be published, in the manner and form, and by the persons required by law.

	Passed and adopted by the said Common Council of the said City of San Diego;
	California, this 12th day of December, 1927, by the following vote, to-wit:
	AYES-Councilmen Bruschi, Dowell, McMullen and Seifert
	NOE S-None
	ABSENT-Councilman Maire
	HARRY C. CLARK
	President of the Common Council of the City of San Diego, California.
	I HEREBY CERTIFY that the above and foregoing Resolution was passed by the Common
	Council of the said City of San Diego, at the time and by the vote, above stated.
	ALLEN H. WRIGHT
	City Clerk of the City of San Diego; California, and Ex-Officio
	(SEAL) Clerk of the Common Council of said City of San Diego.
	By CLARK M. FOOTE, JR.,
	Deputy.
	RESOLUTION NO. 43853
	DIRECTING NOTICE INVITING SEALED PROPOSALS. SIXTH
	STREET LIGHTING DISTRICT NO. 1.
	BE IT RESOLVED by the Common Council of the City of San Diego, California,
	as follows:
	That the City Clerk of the City of San Diego, California, be, and he hereby is,
	That the city clerk of the city of San Diego, california, be, and he hereby 16,
	directed to publish for two days, in the newspaper hereifafter designated, in the menner
	and form required by law, notice inviting sealed proposals or bids for doing all of the
	following work, to-wit:
	The furnishing of electric current for the lighting of ten (10) Novalux bracket
	lamps located on the west side of SIXTH STREET, in said City, between the southerly line
	Tamps to dated on the west studies and the south and the studies of the to Black Southertonic Add
·	of Upas Street produced easterly and the southerly line of Lot J, Block 260, Horton's Add-
	ition, produced easterly; and the lighting of four (4) Union Metal Mfg. Co. standards No.

1775 located on the south side of SPRUCE STREET, in said City, between the easterly line of Fifth Street and the westerly line of Sixth Street, and on the east side of FIFTH STREET, between the southerly curb line of Spruce Street and a point 100 feet southerly from the southerly line of Spruce Street; together with the maintenance of the posts, bracket arms, wires, conduits and lamps on said Streets, within waid limits. Such furnishing of electric current and such maintenance of appliances shall be for the period of two years from and after the 23rd day of December, 1927, to-wit, to and including the 22nd day of December, 1929.

All of said work shall be done strictly in accordance with the plans and specifications contained in the report of the City Engineer of said City, being document entitled: "Engineer's R port for Sixth Street Lighting District No. 1", on file in the Office of the City Clerk of said City.

That the Evening Tribune, a daily newspaper, published and circulated and of general circulation in said City of San Diego, is hereby designated as the newspaper in which said notice inviting sealed proposals for doing the said work, shall be published, in the manner and form, and by the persons required by law.

Passed and adopted by the said Common Council of the said City of San Diego, California, this 12th day of December, 1927, by the following vote, to-wit: AYES-Councilmen Bruschi, Dowell, McMullen and Seifert NOES-None ABSENT-Councilman Maire

HARRY C. CLARK

President of the Common Council of the City of San Diego, California. I HEREBY CERTIFY that the above and foregoing Resolution was passed by the Common Council of the said City of San Diego, at the time and by the vote, above stated.

ALLEN H. WRIGHT

(SEAL)

City Clerk of the City of San Diego, California, and Ex-Officio Clerk of the Common Council of said City of San Diego. By CLARK M. FOOTE, JR.,

Deputyl

RESSOLUTION NO. 43854 DIRECTING NOTICE INVITING SEALED PROPOSALS. SAN DIEGO LIGHTING DISTRICT NO. 3.

BE IT RESOLVED by the Common Council of the City of San Diego, California, as follows:

That the City Clerk of the City of San Diego, California, be, and he hereby is, directed to publish for two days, in the newspaper hereinafter designated, in the manner and form required by law, notice inviting sealed proposals or bids for doing all of the following work, to-wit:

The furnishing of electric current for the lighting of the following Streets in the City of San Diego, California, to-wit:

TWELFTH STREET, between the southerly line of Market Street and the northerly line of Imperial Avenue;

NATIONAL AVENUE, between the easterly line of Twelfth Street and the northwesterly curb line of Sixteenth Street; and

The northerly side of IMPERIAL AVENUE, between the northeasterly line of National Avenue and the westerly curb line of Thirteenth Street;

Together with the maintenance of the posts, wires, conduits and lamps on said Twelfth Street, National Avenue and Imperial Avenue, within the limits above mentiomed. Such furnishing of electric current and such maintenance of appliances shall be for the period of six months and nineteen days from and after the 13th day of December, 1927, to-wit: to and including the 30th day of June, 1928.

All of said work shall be done strictly in accordance with the plans and specifications contained in the report of the City Engineer of said City, being document entitled: "Engineer's Report for San Diego Lighting District No. 3", on file in the office of the City Clerk of said City.

That The Evening Tribune, a daily newspaper, published and circulated and of general circulation in said City of San Diego, is hereby designated as the newspaper in which said notice inviting sealed proposals for doing the said work, shall be published, in the manner and form, and by the persons required by law.

Passed and adopted by the said Common Council of the said City of San Diego, California, this 12th day of December, 1927, by the following vote, to-wit: AYES-Councilmen Bruschi, Dowell, McMullen and Seifert NOES=None

ABSENT-Councilman Maire

(SEAL)

HARRY C. CLARK

President of the Common Council of the City of San Diego, California.

I HEREBY CERTIFY that the above and foregoing Resolution was passed by the Common Council of the said City of San Diego, at the time and by the vote, above stated.

ALLEN H. WRIGHT

City <sup>C</sup>lerk of the City of San Diego, California, and Ex-Officio Clerk of the Common Council of said City of San Diego.

By CLARK M. FOOTE, JR.,

Deputy.

· .

# RESOLUTION NO. 43855

BE IT RESOLVED by the Common Council of the City of San Diego, as follows: That the Diagram of the property affected or benefited by the work of improvement to be done on Goldfinch, Thorn, Upas, Falcon, Redwood, Spruce Streets, and Fairfield Drive, paving, in said City of San Diego, as described in Resolution of Intention N<sub>0</sub>. 42445, and to be assessed to pay the expenses thereof, which said diagram has been made by the City Engineer of the City of San Diego, California, pursuant to directions from this Common Council, and which said diagram is dated December 9th, 1927, be, and the same is hereby approved.

And the Clerk of said City is directed at the same time of this approval, to certify the fact and date thereof, and to immediately deliver said diagram so certified to the Superintendent of Streets of said City.

#### RESOLUTION NO. 43856

BE IT RESOLVED by the Common Council of the City of San Diego, as follows:

That the Diagram of the property affected or benefited by the work of improvement to be done on Albatross Street and Walnut Avenue, paving, in said City of San Diego, as described in Resolution of Intention No. 42192, and to be assessed to pay the expenses thereof, which said diagram has been made by the City Engineer of the City of San Diego, California, pursuant to directions from this Common Council, and which said diagram is dated December 9th, 1927, be, and the same is hereby approved. And the Clerk of said City is directed at the same time of this approval, to certify the fact and date thereof, and to immediately deliver said diagram so certified to the Superintendent of Streets of said City.

#### RESOLUTION NO. 43857

BE IT RESOLVED by the Common Council of the City of San Diego, as follows: That the Diagram of the property affected or benefited by the work of improvement to be done on Narragansett Avenue, paving, in said City of San Diego, as described in Resolution of Intention No. 42525, and to be assessed to pay the expenses thereof, which said diagram has beeen made by the City Engineer of The City of San Diego, California, pursuant to directions from this Common Council, and which said diagram is dated December 9th, 1927, be, and the same is hereby approved.

And the Clerk of said City is directed at the same time of this approval, to certify the fact and date thereof, and to immediately deliver said diagram so certified to the Superintendent of Streets of said City.

#### $R \in S O L U T I O N - NO. 43858$

BE IT RESOLVED by the Common Council of the City of San Diego, as follows: That the Diagram of the property affected or benefited by the work of improvement to be done on N Street, 17th Street, et al., grading, in said City of San Diego, as described in Resolution of Intention No. 41752, and to be assessed to pay the expenses thereof, which said diagram has been made by the City Engineer of the City of San Diego, California, pursuant to directions from this Common Council, and which said diagram is dated December 9th, 1927, be, and the same is hereby approved.

And the Clerk of said City is directed at the same time of this approval, to certify the fact and date thereof, and to immediately deliver said diagram so certified to the Superintendent of Streets of said City.

#### RESOLUTION NO. 43859

BE IT RESOLVED by the Common Council of the City of San Diego, as follows: That the Diagram of the property affected or benefited by the work of improvement to be done on Spruce Street, Ibis Street and State Street, paving, in said City of San Diego, as described in Resolution of Intention N<sub>0</sub>. 42524, and to be assessed to pay the expenses thereof, which said diagram has been made by the City Engineer of the City of San Diego, California, pursuant to directions from this Common Council, and which said diagram is dated December 9th, 1927, be, and the same is hereby approved.

And the Clerk of said City is directed at the same time of this approval, to certify the fact and date thereof, and to immediately deliver said diagram so certified to the Superintendent of Streets of said City.

> RESOLUTION NO. 43860 DIRECTING NOTICE OF FILING OF ASSESSMENT AND OF THE TIME AND PLACE OF HEARING THEREOF.

RESOLVED, by the Common Council of the City of San Diego, California: That the City Clerk of said City be, and he is hereby, authorized and directed to give notice of the filing by the Superintendent of Streets of said City of his assessment NO. 1083, made to cover the costs and expenses of the work done upon VOLTAIRE STREET in said City, under Resolution of Intention No. 41409, adopted April 25, 1927, by said Council and also of the time and the place, to be therein fixed by said Clerk, when all persons interested in said work or assessment will be heard by said Common Council, by posting, mailing and publishing such notice in manner and form required by law, requiring all persons interested therein and feeling aggrieved thereby, to file in writing their appeals therefrom, prior to the day fixed for said hearing. Such notice shall be published twice in the EVENING TRIBUNE, a newspaper published and circulated daily in said City (except Sunday) and hereby designated for that purpose. The first publication of such notice shall be not less than fifteen (15) days before the time fixed for such hearing.

> R E S O L U T I O N NO. 43861 DIRECTING NOTICE OF FILING OF ASSESSMENT AND OF THE TIME AND PLACE OF HEARING THEREOF.

RESOLVED, by the Common Council of the City of San Diego, California: That the City Clerk of said City be, and he is hereby authorized and directed to give notice of the filing by the Superintendent of Streets of said City of his assessment No 1081, made to cover the costs and expenses of the work done upon West Atlantic Street, Harasthy Street, Hancock Street, Emory Street, California, Street, Andrews Street, Witherby Street, Subway Street, Kurtz Street, Bandini Street, Sutherland Street, Noell Street, Estudillo Street, Wright Street, Couts Street, Barnett Avenue and Public Rights of Way in said City, under Resolution of Intention No. 40766, adopted February 28, 1927, by said Council and also of the time and the place, to be therein fixed by said Clerk, when all persons interested in said work or assessment will be heard by said Common Council, by posting, mailing and publishing such notice in manner and form required by law, requiring all persons interested therein and feeling aggrieved thereby, to file in writing their appeals therefrom, prior to the day fixed for said hearing. Such notice shall be published twice in the EVENING TRIBUNE, a news paper published and circulated daily in said City (except Sunday) and hereby designated for that purpose. The first publication of such notice shall be not less than fifteen (15) days before the time fixed for such hearing.

RESOLUTION NO. 43862

DIRECTING NOTICE OF FILING OF ASSESSMENT AND OF THE TIME AND PLACE OF HEARING THEREOF.

RESOLVED by the Common Council of the City of San Diego, California:

That the City Clerk of said City be, and he is hereby, authorized and directed to give notice of the filing by the Superintendent of Streets of said City of his assessment No. 1082, made to cover the costs and expenses of the work done upon Ingalls Street, Montecito Way and Public Rights of Way in said City, under Resolution of Intention No. 41056, adopted March 28, 1927, by said Council and also of the time and the place, to be therein fixed by said Clerk, when all persons interested in said work or assessment will be heard by said Common Council, by posting, mailing and publishing such notice in manner and form required by law, requiring all persons interested therein and feeling aggrieved thereby, to file in writing their appeals therefrom, prior to the day fixed for said hearing. Such notice shall be published twice in the EVENING TRIBUNE, a newspaper published and circulated daily in said City (except Sunday) and hereby designated for that purpose. The first publication of such notice shald be not less than fifteen (15) days before the time fixed for such hearing.

## R E S O L U T I O N NO. 43863 DIRECTING NOTICE OF FILING OF ASSESSMENT AND OF THE TIME AND PLACE OF HEARING THEREOF.

RESOLVED by the Common Council of the City of San Diego, California:

That the City Clerk of said City be, and he is hereby, authorized and directed to give notice of the filing by the Superintendent of Streets of said City of his assessment No. 1080, made to cover the costs and expenses of the work done upon Acacia, Una, Vesta, Woden and 38th Streets in said City, under Resolution of Intention No. 41412, adopted April 25,1927, by said Council and also of the time and the place, to be therein fixed by said Clerk, when all persons interested in said work or assessment will be heard by said Common Council, by posting, mailing and publishing such notice in manner and form required by law, requiring all persons interested therein and feeling aggrieved thereby, to file in writing their appeals therefrom, prior to the day fixed for said hearing. Such notice shall be published twice in the EVENING TRIBUNE, a newspaper published and circulated daily in said City (except Sunday) and hereby designated for that purpose. The first publication of such notice shall be not less than fifteen (15) days before the time fixed for such hearing.

# RESOLUTION NO. 43864

BE IT RESOLVED by the Common Council of the City of San Diego, as follows: That the City Engineer is hereby directed to furnish this Common Council with plans, drawings, typical cross-sections and specifications for the paving of the ALLEY IN BLOCK 22, NORMAL HEIGHTS, in said City.

That said City Engineer is further directed to prepare a plat showing the exterior boundaries of the district of lands in said City to be affected and benefited by, and to be assessed to pay the costs and expenses of said improvement.

## RESOLUTION NO. 43865

BE IT RESOLVED by the Common Council of the City of San Diego, as follows: That the City Engineer is hereby directed to furnish this Common Council with plans, drawings, typical cross-sections and specifications for the paving of the ALLEY IN BLOCK 224, SAN DIEGO LAND & TOWN COMPANY'S ADDITION, in said City.

That said City Engineer is further directed to prepare a plat showing the exterior boundaries of the district of lands in said City to be affected and benefited by, and to be assessed to pay the costs and expenses of said improvement.

# RESOLUTION NO. 43866

BE IT RESOLVED by the Common Council of the City of San Diego, as follows:

That the City Engineer is hereby directed to furnish this Common Council with plans, drawings, typical cross-sections and specifications for the paving of CHEROKEE AVENUE, between El Cajon Avenue and Madison Avenue, in said City, with a Warrénite Bitulithic Wearing surface laid on a four-inch asphalt base.

That said City Engineer is further directed to prepare a plat showing the exterior boundaries of the district of lands in said City to be affected and benefited by, and to be assessed to pay the costs and expenses of said improvement.

## RESOLUTION NO. 43867

BE IT RESOLVED by the Common Council of the City of San Diego, as follows: That the City Engineer is hereby directed to furnish this Common Council with plans, drawings, typical cross-sections and specifications for the paving, sidewalking and curbing of WESTBOURNE STREET, between La Jolla Boulevard and Neptune Place; and of NEPTUNE PLACE, between Bon Air Street and Westbourne Street, in said City.

That said City Engineer is further directed to prepare a plat showing the exterior boundaries of the district of lands in said City to be affected and benefited by, and to be assessed to pay the costs and expenses of said improvement.

## $\mathbf{R} \in \mathbf{S} \circ \mathbf{L} \cup \mathbf{T} \mathbf{I} \circ \mathbf{N} \quad \mathbf{NO.} \quad \mathbf{43868}$

BE IT RESOLVED by the Common Council of the City of San Diego, as follows: That it be and is hereby determined by this Common Council that the east side of Bancroft Street between Elm and Grape Streets in front of Lots 1 and 2 Block 23 San Diego Property Union be improved between said points by the construction of cement sidewalks thereon, in accordance with the specifications for such work as contained in Ordinance No. 10485, of the Ordinances of said City.

That the owners of property fronting on said Street between said points shall have until the 1st day of February 1928 within which to construct said sidewalk thereon at private contract.

That the City Engineer be, and he is hereby authorized and directed to give notice that said improvement has been decided upon and that property owners desiring to construct sidewalk thereon at private contract must complete said work on or before the said 1st day of February, 1928.

### $\mathbf{R} \in \mathbf{S} \cup \mathbf{L} \cup \mathbf{T} \mid \mathbf{O} \cup \mathbf{N} \quad \mathbf{NO} \cdot \mathbf{43869}$

BE IT RESOLVED by the Common Council of the City of San Diego, as follows:

That parallel parking be, and it is hereby established on both sides of Second Street, between A Street and Market Street, to allow more room for Police and Fire apparatus using this Street.

That a "No Parking" space of 18 feet be, and it is hereby established in front of the El Sueno Court at 3318 Adams Avenue.

That a "Loading and Unloading Zone" of 18 feet be, and it is hereby established in front of the Majestic Hotel, at 536 F Street.

That a "Loading and Unloading Zone" of 18 feet be, and it is hereby established on the east side of Sixth Street, the northerly termination of which will be 66 feet south of Broadway. 266

## RESOLUTION NO: 43870

BE IT RESOLVED by the Common Council of the City of San Diego, as follows: That the City Auditor be, and he is hereby authorized to issue to E. T. Nettle, 4515 - 38th Street, a free license to sell canned goods, etc., during 1928. The Health Department are also authorized to issue this man a free food handling permit for 1928.

#### RESOLUTION NO. 43871

BE IT RESOLVED by the Common Council of the City of San Diego, as follows: That the City Auditor be, and he is hereby authorized and directed to issue to Eugene D. McNicholl, 1133 - 4th Street, a free license to sell novelties, subject to location instructions for his work from the Police Department.

#### RESOLUTION NO: 43872

BE IT RESOLVED by the Common Council of the City of San Diego, as follows: That the Provisions of Sections 22 and 23 of Ordinance No. 8924 of the Ordinances of the City of San Diego, California, approved January 23, 1923, as amended by Ordinance No. 9383, approved February 25, 1924, insofar as the terms and provisions of said Ordinance re-late to Lot 5, Block 49, Seaman and Choate's Addition, owned by J. F. Roberts, 2896 Clay Street, be, and the same are hereby suspended. Permission is hereby given to build a garage to the front property line on the lot mentioned above.

 $\ddot{R} = S O L U T I O N NO. 43873$ BE IT RESOLVED by the Common Council of the City of San Diego, as follows: That the City Engineer is hereby directed to furnish the Common Council with a diagram of the property affected and benefited by the work and improvement on Grading Palomar Avenue, Retaheim Way, et al., as particularly described in Resolution of Intention No. 42834 and to be assessed to pay the expenses thereof.

> RESOLUTION NO. 43874 DIRECTING CANCELLATION OF CITY TAXES AGAINST DOTS 1 AND 2, BLOCK 165, SHERMAN'S ADDITION.

WHEREAS, it appears to this Common Council that the San Diego School District is the owner of Lots 1 and 2, Block 65, Sherman's Addition, in the City of San Diego, County of San Diego, State of California; and

WHEREAS, City taxes exist of record against the said Lots for the year 1927, in the sum of \$30.44; and

WHEREAS, the San Diego School District, by purchase of said real property in the month of December, 1926, is the owner thereof, and by reason of the fact that the said property owned by the San Diego School District is used exclusively for public school purposes said property is exempt from taxation, NOW THEREFORE,

BE IT RESOLVED by the Common Council of the City of San Diego, as follows:

That the City Auditor, the City Clerk and the City Tax Collector of said City be, and they are and each of them is hereby authorized and directed to cancel any taxes, penalties or costs against said real property for the year 1927 existing of record on the books in their respective offices.

Passed and adopted by the said Common Council of the said City of San Diego, California, this 12th day of December, 1927, by the following vote, to-wit: AYES-Councilmen Bruschi, Dowell, McMullen and Seifert NOES-None

ABSENT-Councilman Maire

(SEAL)

## HARRY C. CLARK

President of the Common Council of the City of San Diego, California. I HEREBY CERTIFY that the above and foregoing Resolution was passed by the Common Council of the said City of San Diego, at the time and by the vote, above stated. ALLEN H. WRIGHT

City Clerk of the City of San Diego, California, and Ex-Officio Clerk of the Common Council of the City of San Diego.

By CLARK M. FOOTE, JR.,

Deputy.

 $R \in S \cap L \cup T \mid O \mid NO. 43875$ 

BE IT RESOLVED by the Common Council of the City of San Diego, as follows: That the Superintendent of the Purchasing Department of said City be, and he is

hereby requested to furnish to this Common Council a complete inventory of all City owned real property, giving the legal descriptions thereof, and including the Pueblo Lands of the City of San Diego.

Also, that said Superintendent of the Purchasing Department is hereby requested to furnish to this Common Council an estimate of the cost of a re-survey of the Pueblo Lands owned by the City of San Diego.

## RESOLUTION NO. 43876

BE IT RESOLVED by the Common Council of the City of San Diego, as follows: The City Attorney is hereby requested for an opinion as to the legality of the past and present City Assessor taking 6% on all unsecured personal property assessed by them.

# RESOLUTION NO. 43877

BE IT RESOLVED by the Common Council of the City of San Diego, as follows: The City Assessor is hereby requested to notify all deputies in his Office to inform all tax payers owning sufficient real estate in the City of San Diego that they can pay their personal property tax at the same time as their real property tax.

## RESOLUTION NO. 43878

BE IT RESOLVED by the Common Council of the City of San Diego, as follows: That the City Auditor be, and he is hereby authorized and directed to issue to Vito Quinci, 4133 Wabash Avenue, a free license to sell fish outside of the congested district, subject to inspection by the Health Department.

BE IT RESOLVED by the Common Council of the City of San Diego, as follows: That permission be, and it is hereby granted to C. Donald Goodman to use his free license to sell fruit and vegetables until January 1st, 1928, to sell these products from a parked truck, located at some intersection satisfactory to the Police Department.

#### $\mathbf{R} \in \mathbf{S} \circ \mathbf{L} \cup \mathbf{T} \mathbf{I} \circ \mathbf{N} \quad \mathbf{NO} \cdot \mathbf{43880}$

BE IT RESOLVED by the Common Council of the City of San Diego, as follows: That the City Auditor be, and he is hereby authorized and directed to issue to Eugene C. Merrill, 1611 Pennsylvania Avenue, a free license to sell honey produced on his own ranch.

RESOLUTION NO. 43881

BE IT RESOLVED by the Common Council of the City of San Diego, as follows: That the City Auditor be, and he is hereby authorized and directed to issue to C. McLearan, 3035 L Street, a free license to sell pencils on the Street, subject to location instructions from the Police Department.

#### RESOLUTION NO. 43882

BE IT RESOLVED by the Common Council of the City of San Diego, as follows: That the San Diego Consolidated Gas and Electric Company be, and they are hereby authorized and directed to install an arc light of 600 c.p. at the intersection of 32nd and Maple Streets, instead of at Maple and Pamo Streets as provided by Resolution No. 40802.

## RESOLUTION NO. 43883

BE IT RESOLVED by the Common Council of the City of San Diego, as follows: That the Superintendent of Streets be, and he is hereby authorized and directed to have the sidewalk in front of Lot 19, Block 15, Cleveland Heights, replaced by the property owners at once. This is to reinstate the sidewalk on the west side of Albatross Street north of Walnut Avenue.

## **BESOLUTION** NO. 43884

BE IT RESOLVED by the Common Council of the City of San Diego, as follows: That the Manager of Operation be, and he is hereby authorized and directed to investigate the matter of a drainage system for the district at Witherby and West Atlantic Streets, and to submit recommendations as to the best way to take care of such drainage.

#### RESOLUTION NO. 43885

BE IT RESOLVED by the Common Council of the City of San Diego, as follows: That the City Auditor be, and he is hereby authorized and directed to issue to the First Friends Church, c/o Nora F. Baker, 1746 Island Avenue, to hold a rummage sale, on the 13th, 14th and 17th of December 1927; either at 2179 Logan Avenue or at 31st and National Avenue.

#### RESOLUTION NO. 43886

BE IT RESOLVED by the Common Council of the City of San Diego, as follows: That the Purchasing Department be, and they are hereby authorized and directed to advertise for bids for the paving of La Jolla Canyon Drive, as filed under Document No. 216625 (Plans & Specifications), and recommended by the Engineer under Document No. 216627.

## RESOLUTION NO. 43887

BE IT RESOLVED by the Common Council of the City of San Diego, as follows: That the Furchasing Agent be, and he is hereby authorized and directed to contract in the open market, without advertising for bids, for the East San Diego Branch Library, a tile drain around the building to a depth of not less than 2' 6" connected to sewer, and counter sunk water proof wall in front.

#### RESOLUTION NO: 43888

BE IT RESOLVED by the Common Council of the City of San Diego, as follows: That any and all oil leases now pending, which have not been signed by the Council or by the lessees, be, and the same are hereby dropped without further action.

## RESOLUTION NO. 43889

BE IT RESOLVED by the Common Council of the City of San Diego, as follows: That the City Auditor be, and he is hereby authorized and directed to set aside \$2000.00 of the Advertising Fund for use in work of the Boulder Dam Association.

#### RESOLUTION NO. 43890

BE IT RESOLVED by the Common Council of the City of San Diego, as follows: That Councilman Edward H. Dowell, be, and he is hereby appointed a special representative to further the Boulder Dam project at Washington, D.C., and he is hereby authorized to incur the necessary expense incident to a trip to the Capitol for that purpose.

## RESOLUTION NO. 43891

BE IT RESOLVED by the Common Council of the City of San Diego, as follows: That Councilman Frank W. Seifert be, and he is hereby authorized and directed to act as a committee of one to arrange for a one page advertisement in the San Diego Union Annual Edition, and to check said advertisement to see that it meets the City's requirements. It is understood that this advertisement will be paid for from the Advertising Fund created by Ordinance No. 11450.

RESOLUTION NO. 43892 BE IT RESOLVED by the Common Council of the City of San Diego, as follows: That Eugene Cardini be, and he is hereby appointed a Special Police Officer, to act without compensation, as recommended by the Chief of Police in Document No. 216445.

## RESOLUTION NO: 43893

BE IT RESOLVED by the Common Council of the City of San Diego, as follows: That Edward A. Dieckmann be, and he is hereby appointed a Special Police Officer without compensation, as recommended by the Chief of Police in Document No. 216446.

# RESOLUTION NO. 43894

BE IT RESOLVED by the Common Council of the City of San Diego, as follows: That the City Clerk of the City of San Diego be, and he is hereby authorized and directed to advertise for sale, the following described municipal bonds of the City of San Diego, to-wit:

Fifteen (15) El Capitan Dam Bonds of the City of San Diego, California, each of which is of the denomination of one thousand dollars (\$1000.00), numbered as follows:

518, 519, 520, 521, 522, 523, 524, 525, 526, 527, 528, 529, 530, 531, and 532. All of which bonds were issued by The City of San Diego, California, by virtue of Ordinance No. 9708 of the Ordinances of the City of San Diego, approved November 24th, 1924. Said advertisement shall be published in the official newspaper of said The City of San Diego for a period of ten (10) consecutive days.

#### RESOLUTION NO. 43895

OVERRULING AND SUSTAINING APPEALS AND MODIFYING DIA-GRAM AND ASSESSMENT - LORING, BERYL AND OTHER STREETS.

BE IT RESOLVED by the Common Council of the City of San Diego, as follows: That the appeal of Arthur Geoffrion and Florence Geoffrion, filed in the Office of the City Clerk of said City December 9, 1927, under Document No. 216485; and the appeal of Eva E. Haley, filed in the Office of said City Clerk, December 2, 1927, under Document No. 216179, both from the Superintendent of Streets' Assessment No. 1074, made to cover the costs and expenses of the work done upon LORING STREET, BERYL STREET, LAW STREET, CASS STREET ALLISON STREET and WILBUR AVENUE, in said City, as described in Resolution of Intention No. 40922, adopted by the Common Council, March 14, 1927, be, and the said appeals are, and each of them is hereby overruled.

BE IT FURTHER RESOLVED, that the appeal of the San Diego Electric Railway Company, filed in the Office of said City Clerk December 8, 1927, under Document No. 216467, from the Superintendent of Streets' Assessment No. 1074 for the above mentioned work, be, and the said appeal is hereby sustained.

AND BE IT FURTHER RESOLVED, that the Superintendent of Streets be, and he is hereby ordered and directed to modify and correct the diagram of the property affected and benefited by the work and improvement, as described in Resolution of Intention No. 40922, adopted by the Common Council March 14, 1927, in the following particulars, to-wit:

Change the lot and parcel of land represented on said diagram by Assessment No. 381 to conform to the following description, to-wit:

All that portion of Lot 36, Block 41, Subdivision of Acre Lots 12 to 15 inclusive, and portions of Acre Lots 16, 37, 45, and 46 and Blocks 150 and 151, of Pacific Beach inclusive of a portion of the Alley in said block closed, adjoining said portion of said lot on the south, described and bounded as follows:

Beginning at the northwesterly corner of said Lot; thence southerly along the westerly line of said lot to an intersection with the original center line of the alley in said block; thence easterly along the original center line of the Alley in said block to an intersection with the easterly line of said lot; thence northerly along the easterly line of said lot a distance of 25.13 feet to a point on the northerly line of said lot distant 2.12 feet easterly from the northwesterly corner of said lot; thence westerly along the northerly line of said lot to the point or place of beginning;

That assessment No. 415 shall represent -

-11

All that portion of Lot 36, Block 41, Subdivision of Acre Lots 12 to 15 inclusive, and 39 to 41 inclusive and portions of Acre Lots 16, 37, 45 and 46, and Blocks 150 and 151, of Pacific Beach, described and bounded as follows:

Beginning at the northeasterly corner of said lot; thence southerly along the easterly line of said lot a distance of 99.87 feet to a point; thence northwesterly in a direct line to a point on the northerly line of said lot distant 22.88 feet westerly from the northeasterly corner of said lot; thence easterly along the northerly line of said lot to the point or place of beginning.

AND BE IT FURTHER RESOLVED, that the Superintendent of Streets' said Assessment No. 1074 be, and the same is hereby modified in the following particulars, to-wit: The amount represented by Assessment No. 381 is changed from \$ 179.06 to \$ 37.98; Assess the lands represented by Assessment No. 415 for the sum of \$ 141.08. AND BE IT FURTHER RESOLVED that the said Superintendent of Streets of said City be, and he is hereby authorized and directed to amend and modify the diagram and original Assessment No: 1074 to conform to the modifications thereof as hereinabove determined. Passed and adopted by the said Common Council of the said City of San Diego,. California, this 12th day of December, 1927, by the following vote, to-wit: AYES-Councidman Bruschi, Dowell, McMullen and Seifert NOES-None ABSENT-Councilman Maire HARRY C. CLARK President of the Common Council of the City of San Diego, California. I HEREBY CERTIFY that the above and foregoing Resolution was passed by the Common Council of the said City of San Diego, at the time and by the vote, above stated. ALLEN H. WRIGHT City Clerk of the City of San Diego, California, and Ex-Officio Clerk of the Common Council of the City of San Diego. (SEAL) By CLARK M. FOOTE, JR., Deputy. RESOLUTION NO. 43896 CONFIRMING MODIFIED DIAGRAM AND ASSESSMENT - LORING AND OTHER STREETS. BE IT RESOLVED by the Common Council of the City of San Diego, as follows:

That the Superintendent of Streets' diagram and Assessment No. 1074 made to cover the costs and expenses of the work done upon LORING STREET, BERYL STREET, LAW STREET, CASS STREET, ALLISON STREET and WILBUR AVENUE, in said City, under Resolution of Intention No. 40922, adopted by the Common Council March 14, 1927, as corrected and modified by Resolution No. 43895, be, and the said diagram and assessment are hereby confirmed and approved as so corrected and modified; and the Superintendent of Streets is hereby authorized and directed to attach his warrant to the said assessment and record and issue the same in the manner and form required by law.

I HEREBY CERTIFY that the above and foregoing is a full, true and correct copy of Resolutions Nos. 43837, 43838, 43839, 43840, 43841, 43842, 43843, 43844, 43845, 43846, 43847 43848, 43849, 43850, 43851, 43852, 43853, 43854, 43855, 43856, 43857, 43858, 43859, 43860, 43861, 43862, 43863, 43864, 43865, 43866, 43867, 43868, 43869, 43870, 43871, 43872, 43873, 43874, 43875, 43876, 43877, 43878, 43879, 43880, 43881, 43882, 43883, 43884, 43885, 43886, 43887, 43887, 43888, 43889, 43890, 43891, 43892, 43893, 43894, 43895, 43896, of the Resolutions of the City of San Diego, California, as adopted by the Common Council of said City on the 12 th day of December, 1927.

ALLEN H. WRIGHT

City Clerk of the City of San Diego, California.

By\_\_\_\_\_ Helen M. Willig\_\_\_\_\_ Deputy.

R E S O L U T I O N NO. 43897 BE IT RESOLVED by the Common Council of the City of San Diego, as follows: That the protest of Wm. F. Foote et al filed in the Office of the City Clerk December 17th, 1927, under Document No. 216780, against the work of paving and otherwise improving Boundary Street, 33rd Street, Dwight Street, Felton Street, Myrtle Avenue and other Streets, under Resolution of Intention No. 43638, adopted by the Common Council on November 21st, 1927, be, and the said protest is hereby overruled.

# RESOLUTION NO. 43898

BE IT RESOLVED by the Common Council of the City of San Diego, as follows: That the appeal of Wm. R. Burns, et ux, filedin the office of the City Clerk November 26th, 1927, under Document No. 215918; and the appeal of Beatrice Allen filed in the office of the City Clerk November 26th, 1927, under Document No. 215956; and the appeal of H. C. Thomas filed in the Office of the City Clerk November 25th, 1927, under Document No. 215690, from the Superintendent of Streets' Assessment No. 1067, made to cover the costs and expenses of the work done on Ocean Front Walk and Public Rights of Way, in said City, under Resolution of Intention No. 39795, adopted by the Common Council, November 29th, 1926, be, and the said appeals are hereby coverruled;

And the Superintendent of Streets' said Assessment No. 1067 is hereby confirmed and approved, and the Superintendent of Streets of said City is hereby authorized and directed to attach his warrant thereto and record and issue the same in the manner and form provided by law.

## RESOLUTION NO. 43899

BE IT RESOLVED by the Common Council of the City of San Diego, as follows: That the protest of John C. Sgobassi et al, filed in the Office of the City Clerk December 8th, 1927, under Document No. 216472, against the work of paving and otherwise improving of KEARNEY AVENUE and othersStreets, under Resolution of Intention No. 43584, adopted by the Common Council, November 14th, 1927, be, and the said protest is hereby overruled.

#### RESOLUTION NO. 43900

BE IT RESOLVED by the Common Council of the City of San Diego, as follows: That Resolution No. 43566, adopted by the Common Council, November 14th, 1927, adopting and approving the plans and specifications and plat of assessment district for paving and otherwise improving KEARNEY AVENUE and other Streets; and that Resolution of Intention No. 43584, adopted by the Common Council, November 14th, 1927, be, and the same are hereby repealed and all subsequent proceedings taken thereunder are hereby abandoned.

RESOLUTION NO: 43901

BE IT RESOLVED by the Common Council of the City of San Diego, as follows:

That the City Engineer be and he is hereby directed to prepare new plans and specifications for paving and otherwise improving KEARNEY AVENUE and other Streets with Six inches of Asphaltic Cement Concrete pavement.

RESOLUTION NO. 43902

BE IT RESOLVED by the Common Council of the City of San Diego, as follows: That the proposed assessment of the total amount of the costs and expenses of the work or improvement of furnishing electric current for the lighting of LA JOLLA BOULEVARD, BETWEEN THE NORTHERLY LINE of Genter Street produced west and the southerly line of Prospect Street; of PROSPECT STREET, between the westerly line of La Jolla Boulevard and the termination of said Prospect Street in Prospect Place; of PROSPECT PLACE, between the termination of Prospect Street in Prospect Place and a line 2.5 feet southerly from the southerly line of Torrey Road; of GIRARD AVENUE, between the northerly line of Silverado Street and the southerly line of Prospect Street; of WALL STREET, between the easterly line of Girard Avenue and the westerly line of Ivanhoe Avenue; and of HERSCHEL AVENUE, between the southerly line of Prospect Street and the northerly line of Silverado Street, all in the City of San Diego, California, together with the maintenance of the posts, wires, conduits and lamps on said Streets, between the points above mentioned, made and filed with the Clerk of said Common Council by the City Engineer of said City of San Diego, and which said proposed assessment is contained in the Document entitled: "Engineer's Report on La Jolla Lighting District No. 1", filed November 16, 1927, in the Office of said City Clerk, be, and the same is hereby confirmed. FURTHER

AND BE ITARESOLVED, that the report of said City Engineer, heretofore made and filed with the Clerk of said Common Council, being contained in said Document hereinabove referred to, be, and the same hereby is adopted as a whole.

#### 

BE IT RESOLVED by the Common Council of the City of San Diego, as follows: That the plans, drawings, typical cross-sections and specifications for the paving and otherwise improving of AUBURN DRIVE, between the easterly line of Euclid Avenue and a line drawn from the most southerly corner of Lot 56, Block 2, Resubdivision of Block 1 to 12, inclusive of Fairmount Addition, to the most easterly corner of Lot 37, Block 3, Resubdivision of Blocks 1 to 12 inclusive of Fairmount Addition, in the City of San Dieto, California, as prepared by the City Engineer of said City, and filed in the Office of the City Clerk of said City, December 3, 1927, under Document No. 216218, be, and the same are herewith approved and adopted as the official plans, drawings, typical cross-sections and specifications for doing the said work and making said improvement.

AND BE IT FURTHER RESOLVED, that that certain plat No. 1136, showing the exterior boundaries of the district of lands in said City to be included in the Assessment for the improvement of said Auburn Drive, within the limits above mentioned, be, and the same is hereby approved; and the City Clerk of said City is hereby directed to file said plat in the Office of the City Engineer of said City.

#### RESOLUTION NO.43904

BE IT RESOLVED by the Common Council of the City of San Diego, as follows: That the plans, drawings, typical cross-sections and specifications for the grading, paving and otherwise improving of HAMILTON STREET, between the north line of El Cajon Avenue and the north line of University Avenue, in the City of San Diego, California, as prepared by the City Engineer of said City, and filed in the Office of the City Clerk of said City, November 26, 1927, under Document N. 215927, be, and the same are hereby approved and adopted as the Official plans, drawings, typical cross-sections and specifications for doing the said work and making said improvement.

AND BE IT FURTHER RESOLVED, that that certain plat No. 1125, showing the exterior boundaries of the district of lands in said City to be included in the assessment for the improvement of said Hamilton Street, within the limits above mentioned, be, and the same is hereby approved; and the City Clerk of said City is hereby directed to file said plat in the Office of the City Engineer of said City.

## RESOLUTION OF AWARD NO. 43905/ 40TH STREET.

RESOLVED, that the Common Council of the City of San Diego, California, having in open session on the 12th day of December, 1927, opened, examined and publicly declared all sealed proposals or bids for the following work to be done and improvement to be made in said City, to-wit:

All the Street work described in Resolution of Intention No. 43273 adopted by the Common Council, October 17, 1927, and on file in the Office of the City Clerk of said City, for the grading, paving and construction of sidewalks and curbs on 40TH STREET, in said City, within the limits and as particularly described in said Resolution of Intention.

For a particular description of the work reference is hereby made to said Resolution of Intention.

The costs and expenses of said work and improvement are to be assessed upon the district which is more particularly described in said Resolution of Intention.

The said Common Council determined that serial bonds extending over a period of nine years from the second day of January next succeeding the fifteenth day of the next November following their date, bearing interest at the rate of seven per cent. per annum, shall be issued to represent assessments of twenty-five dollars or more for the expenses of said work and improvement, as provided by the Improvement Act of 1911, and amendments theretol

For further particulars, reference is hereby made to said Resolution of Intention. Said Common Council hereby rejects all of said proposals or bids, except the next herein mentioned, and hereby awards the contract for said work or improvement to the lowest, regular, responsible bidder, to-wit: To G. R. DALEY at the prices named in his bid, for said work, on file in the Office of the Clerk of said City of San Diego, to-wit:

work, on file in the Office of the Clerk of said City of San Diego, to-wil:	1
Excavation, per cubic yard,	
Pavement, per square foot,	
Sidewalk, per square foot,	
Curb, per lineal foot,	
The City Clerk of said City is hereby directed to cause a notice of this award to b	e
published twice in the Evening Tribune, a daily newspaper published and circulated in said	
City, and hereby designated for that purpose by said Common Council.	
Passed and adopted by the said Common Council of the said City of San Diego,	1
California, this 19th day of December, 1927, by the following vote, to-wit:	
AYES-Councilmen Bruschi, Dowell, Maire, McMullen and Seifert	
NOE S-None	

ABSENT-None HARRY C. CLARK President of the Common Council of the City of San Diego, California. I HEREBY CERTIFY that the above and foregoing Resolution of Award was passed by the Common Council of the said City of San Diego, at the time and by the vote above stated. ALLEN H. WRIGHT City Clerk of the City of San Diego, California, and Ex-Officio (SEAL) Clerk of the Common Council of the City of San Diego. By CLARK M. FOOTE, JR., Deputy. RESOLUTION OF AWARD NO. 43906

48TH STREET, TROJAN AVENUE, EUCLID AVENUE, ALLEY IN BLOCK 31, FAIRMOUNT ADDITION TO CITY HEIGHTS, AND PUBLIC REGHTS-OF-WAY.

RESOLVED, that the Common Council of the City of San Diego, California, having in open session on the 12th day of December, 1927, opened, examined and publicly declared all sealed proposals or bids for the following work to be done and improvement to be made in said City, to-wit:

All the Street work and improvement described in Resolution of Intention No. 43274, adopted by the Common Council, October 17, 1927, and on file in the Office of the City Clerk of said City, for the grading, paving and otherwise improving of 48TH STREET, TROJAN AVENUE, EUCLID AVENUE, ALLEY IN BLOCK 31, FAIRMOUNT ADDITION TO CITY HEIGHTS, and PUBLIC RIGHTS-OF-WAY, in said City, within the limits and as particularly described in said Resolution of Intention.

For a particular description of the work reference is hereby made to said Resolution of Intention.

The costs and expenses of said work and improvement are to be assessed upon the district which is more particularly described in said Resolution of Intention. The said Common Council determined that serial bonds extending over a period of nine years from the second day of January next succeeding the fifteenth day of the next November following their date, bearing interest at the rate of seven per cent. per annum, shall be issued to represent assessments of twenty-five dollars or more for the expenses of said work and improvement, as provided by the Improvement Act of 1911, and amendments thereto.

For further particulars, reference is hereby made to said Resolution of Intention. Said Common Council hereby rejects all of said proposals or bids, except the next herein mentioned, and hereby awards the contract for said work or improvement to the lowest, regular, responsible bidder, to-wit: To WATSON & SUTTON at the prices named in its bid, for said work, on file in the Office of the Clerk of said City of San Diego, to-wit:

La	work, on file in the dified of the clerk of sald city of San Diego, to-wit:		
	Excavation, per cubic yard,	0.54	ļ
	Embankment, per cubiç yard,	0.10	
	Pavement, per square foot,		
	Sidewalk, per square foot,		
	Curb, per lineal foot;	0.52	
	Water services, EACH,	19.00	
•	Fire hydrants with connection to main, EACH,		
	Six-inch water main with all appurtenances, laid, per lineal foot,\$		
	Eight-inch water main with all appurtenances, laid, per lineal foot, .	1.70	
	Twenty-four-inch R.C.pipe culvert, laid, per lineal foot (M.S.),	4.45	
	Thirty-inch R.C. pipe culvert, laid, per lineal foot, (M.S.),	6.00	
	Eighteen-inch R.C. pipe culvert, laid, per lineal foot, (M.S.),	3.00	
	Twenty-four-inch R.C. pipe culvert, laid, per lineal foot, (L.S.),	4.45	
	15' type A2 curb inlets, EACH,	125.00	
	Type D catch basins, EACH,	75.00	Í
	10' type A2 curb inlets, EACH,	9 <b>0.</b> 00	
	Type A storm drain cleanouts, EACH,	90.00	
	10' type B2 curb inlets, EACH,	90.00	
	Thirty-six-inch R.C. pipe culvert, laid, per lineal foot, (M.S.), \$		
	The City Clerk of said City is hereby directed to cause a notice of thi	s award to	1

The City Clerk of said City is hereby directed to cause a notice of this award to be published twice in the Evening Tribune, a daily newspaper published and circulated in said City, and hereby designated for that purpose by said Common Council.

Passed and adopted by the said Common Council of the said City of San Diego, California, this 19th day of December, 1927, by the following vote, to-wit: AYES-Councilmen Bruschi, Dowell, Maire, McMullen and Seifert NOES=None ABSENT-None

HARRY C. CLARK.

President of the Common Council of the City of San Diego, California. I HEREBY CERTIFY that the above and foregoing Resolution of Award was passed by the Common Council of the said City of San Diego, at the time and by the vote above stated. ALLEN H. WRIGHT

City Clerk of the City of San Diego, California, and Ex-Officio Clerk of the Common Council of the City of San Diego. By CLARK M. FOOTE, JR.,

Deputy.

# RESOLUTION OF AWARD NO. 43907

WINONA AVENUE, 50TH STREET, ALTADENA AVENUE, AND MONROE AVENUE.

(SEAL)

RESOLVED, that the Common Council of the City of San Diego, California, having in open session on the 12th day of December, 1927, opened, examined and publicly declared all sealed proposals or bids for the following work to be done and improvement to be made in said City, to-wit:

All the Street work and improvement described in Resolution of Intention No. 43275, adopted by the Common Council, October, 17, 1927, and on file in the Office of the City Clerk of said City, for the grading, paving and otherwise improving of WINONA AVENUE, 50th STREET, ALTADENA AVENUE, AND MONROE AVENUE, in said City, within the limits and as particularly described in said Resolution of Intention.

For a particular description of the worksreference is hereby made to said Resolution of Intention.

The costs and expenses of said work and improvement are to be assessed upon the district which is more particularly described in said Resolution of Intention.

The said Common Council determined that serial bonds extending over a period of nine years from the second day of January next succeeding the fifteenth day of the next November following their date, bearing interest at the rate of seven per cent. per annum, shall be issued to represent assessments of twenty-five dollars or more for the expenses of said work and improvement, as provided by the Improvement Act of 1911, and amendments thereto.

and improvement, as provided by the Improvement Act of 1911, and amendments thereto.	
For further particulars, reference is hereby made to said Resolution of Intention	1.
Said Common Council hereby rejects all of said proposals or bids, except the next	.
herein mentioned, and hereby awards the contract for said work or improvement to the lowes	it;
regular, responsible bidder, to-wit: To V. R. DENNIS CONSTRUCTION CO. at the prices named	in
its bid, for said work, on file in the Office of the Clerk of said City of San Diego, to-w	/it:
Excavation, per cubic yard,	
Embankment, per cubic yard,	
Pavement, per square foot, $\ldots$	
Sidewalk, per square foot, $\ldots$	
Curb, per lineal foot,	
Water services, EACH,	
Fire hydrants with connection to main, EACH, 140.00	
Six-inch water main with all appurtenances, laid, per lineal foot, 1.26	
The City Clerk of said City is hereby directed to cause a notice of this award to	he
published twice in the Evening Tribune, a daily newspaper published and circulated in said	Ĩ
City, and hereby designated for that purpose by said Common Council.	•
Passed and adopted by the said Common Council of the said City of San Diego,	
Pagged and adopted by the said common council of the said city of Jan Diego,	
California, this 19th day of December, 1927, by the following vote, to-wit:	
AYES-Councilmen Bruschi, Dowell, Maire, McMullen and Seifert	.
NOES-None	
ABSENT-None	
HARRY C. CLARK	
President of the Common Council of the City of San Diego, Californ	1120
I HEREBY CERTIFY that the above and foregoing Resolution of Award was passed by t	'ue
Common Council of the said City of San Diego, at the time and by the vote above stated.	
ALLEN H. WRIGHT	.
City Clerk of the City of San Diego, California, and Ex-Offic	210
(SEAL) Clerk of the Common Council of the City of San Diego.	
By CLARK M. FOOTE, JR.,	1
Deputy.	ł
	1

## RESOLUTION OF AWARD NO. 43908 POLK AVENUE.

RESOLVED, that the Common Council of the City of San Diego, California, having in open session on the 12th day of December, 1927, opened, examined and publicly declared all sealed proposalsnor bids for the following work to be done and improvement to be made in sai City, to-wit: All the Street work described in Resolution of Intention No. 43272 adopted by the Common Council October, 17, 1927, and on file in the Office of the City Clerk of said City, for the paving and sidewalking of POLK AVENUE, in said City, within the limits and as particularly described in said Resolution of Intention. For a particular description of the work reference is hereby made to said Resolution of Intention. The Costs and expenses of said work and improvement are to be assessed upon the dis trict which is more particularly described in said Resolution of Intention. The said Common Council determined that serial bonds extending over a period of nine years from the second day of January next succeeding the fifteenth day of the next November following their date, bearing interest at the rate of seven per cent. per annum, shall be issued to represent assessments of twenty-five dollars or more for the expenses of said work and improvement, as provided by the Improvement Act of 1911, and amendments thereto. For further particulars, reference is hereby made to said Resolution of Intention. Said Common Council hereby rejects all of said proposals or bids, except the next herein mentioned, and hereby awards the contract for said work or improvement to the lowest, regular, responsible bidder, to-wit: To LAKESIDE CONSTRUCTION CO. at the prices named in its bid, for said work, on file in the Office of the Clerk of said City of San Diego, to-wit: The City Clerk of said City is hereby directed to cause a notice of this award to te published twice in the Evening Tribune, a daily newspaper published and circulated in said City, and hereby designated for that purpose by said Common Council. Passed and adopted by the said Common Council of the said City of San Diego, California, this 19th day of December, 1927, by the following vote, to-wit: AYES-Councilmen Bruschi, Dowell, Maire, McMullen and Seifert NOES-None ABSENT-None HARRY C. CLARK President of the Common Council of the City of San Diego, California. I HEREBY CERTIFY that the above and foregoing Resolution of Award was passed by the Common Council of the said City of San Diego, at the time and by the vote above stated. ALLEN H. WRIGHT City Clerk of the City of San Diego, California, and Ex-Officio (SEAL) Clerk of the Common Council of the City of San Diego. By CLARK M. FOOTE, JR., Deputy. RESOLUTION OF AWARD NO. 43909 MENLO AVENUE. RESOLVED, that the Common Council of the City of San Diego, California, having in open session on the 12th day of December, 1927, opened, examined and publicly declared all sealed proposals or bids for the following work to be done and improvement to be made in said City, to-wit: All the Street work described in Resolution of Intention No. 43271 adopted by the Common Council, October 17, 1927, and on file in the Office of the City Clerk of said City, for the grading and construction of burbs and sidewalks, in MENLO AVENUE, in said City, within the limits and as particularly described in said Resolution of Intention. For a particular description of the work reference is hereby made to said Resolution of Intention. The costs and expenses of said work and improvement are to be assessed upon the dis-

trict which is more particularly described in said Resolution of Intention. The said Common Council determined that serial bonds extending over a periodcofinine years from the second day of January next succeeding the fifteenth day of the next November following their date, bearing interest at the rate of seven per cent. per annum, shall be issued to represent assessments of twenty-five dollars or more for the expenses of said work

and improvement, as provided by the Improvement Act of 1911, and amendments thereto.

For further particulars, reference is hereby made to said Resolution of Intention. Said Common Council hereby rejects all of said proposals or bids, except the next herein mentioned, and hereby awards the contract for said work or improvement to the lowest, regular, responsible bidder, to-wit: To LAKESIDE CONSTRUCTION CO. at the prices named in its bid, for said work, on file in the Office of the Clerk of said City of San Diego, to-wit: The City Clerk of said City is hereby directed to cause a notice of this award to be published twice in the Evening Tribune, a daily newspaper published and circulated in said City, and hereby designated for that purpose by said Common Council. Passed and adopted by the said Common Council of the said City of San Diego, California, this 19th day of December, 1927, by the following vote, to-wit: AYES-Councilmen Bruschi, Dowell, Maire, McMullen and Seifert NOES-None ABSENT-None HARRY C. CLARK President of the Common Council of the City of San Diego, California. I HEREBY CERTIFY that the above and foregoing Resolution of Award was passed by the Common Council of the said City of San Diego, at the time and by the vote above stated. ALLEN H. WRIGHT City Clerk of the City of San Diego, California, and Ex-Officio Clerk of the Common Council of the City of San Diego. (SEAL) By CLARK M. FOOTE, JR., Deputy. RESOLUTION OF AWARD NO. 43910 MISSION BEACH LIGHTING DISTRICT NO. 2. RESOLVED, that the Common Council of the City of San Diego, California, having in open session on the 12th day of December, 1927, opened, examined and published declared all sealed proposals or bids offered fro doing the following work, to-wit:

· · ·

The furnishing of electric current for the lighting of the thirty-seven (37) 600candle power lamps on bracket arms attached to the polesnbetween the Street railway tracks on MISSION BOULEVARD, between the southerly extremity of said Mission Boulevard and the southerly line of San Fernando Place, in Mission Beach, in the City of San Diego, California; together with the maintenance of said bracket arms, wires, conduits and lamps on said Mission Boulevard, between the limits above mentioned. Such furnishing of electric current and such maintenance of appliances shall be for the period of two years from and after the 17th day of August 1927, to-wit, to and including the 16th day of August, 1929.

All of said work shall be done strictly in accordance with the plans and specifications contained in the report of the City Engineer of said City, being document entitled: "Engineer's Report for Mission Beach Lighting District No. 2," filed October 1, 1927, in the Office of the City Clerk of said City.

Said Common Council hereby rejects all of said proposals or bids, except the next herein mentioned, and hereby awards the contract for said work to the lowest, responsible bidder, to-wit: To SAN DIEGO CONSOLIDATED GAS & ELECTRIC COMPANY at the prices specified in its bid for said work, on file in the Office of the Clerk of said City of San Diego, to-wit: THIRTY-NINE HUNDRED AND NINETY-SIX DOLLARS (\$3996.00).

And said Common Council does hereby require and fix the sum of One Thousand (1000) dollars as the penal sum of the undertaking to be given for the faithful performance of the contract for the doing of said work.

The Clerk of said City of San Diego is hereby directed to serve written notice upon the said SAN DIEGO CONSOLIDATED GAS & ELECTRIC COMPANY the bidder depositing the said lowest responsible bid, that the contract has been awarded to said bidder, for the doing of said work.

AND BE IT FURTHER RESOLVED, that a majority of the members of the Common Council of said City of San Diego be, and they hereby are, authorized and directed to enter into said contract with said SAN DIEGO CONSOLIDATED GAS & ELECTRIC COMPANY on behalf of said City of San Diego.

Passed and adopted by the said Common Council of the said City of San Diego, California, this 19th day of December, 1927, by the following vote, to-wit: AYES-Councilmen Bruschi, Dowell, Maire, McMullen and Seifert NOES-None

ABSENT-None

HARRY C. CLARK President of the Common Council of the City of San Diego, California. I HEREBY CERTIFY that the above and foregoing Resolution was passed by the Common Council of the said City of San Diego, at the time and by the vote, above stated. ALLEN\_H. WRIGHT

Deputy.

۰, ۱ . .

(SEAL)

City Clerk of the City of San Diego, California, and Ex-Officio Clerk of the Common Council of said City of San Diego. By CLARK M. FOOTE, JR.,

**RESOLUTION ORDERING WORK NO. 43911** 

BARR AVENUE, GOLDFINCH STREET AND HAWK STREET.

RESOLVED, by the Common Council of the City of San Diego, California, that the public interest and convenience require the work hereinafter described to be done, and therefore the said Common Council hereby orders the following work to be done and improvement to be made in said City, to-wit:

All the Street work and improvement described in Resolution of Intention No. 43585, adopted by the Common Council, November 14, 1927, and on file in the Office of the City Clerk of said City, for the grading, paving and otherwise improving of BARR AVENUE, GOLDFINCH STREET and HAWK STREET, in said City, within the limits and as particularly described in said Resolution of Intention.

For a particular description of the work reference is hereby made to said Resolution of Intention.

The costs and expenses of said work and improvement are to be assessed upon the district which is more particularly described in said Resolution of Intention.

The said Common Council determined that serial bonds extending over a period of nine years from the second day of January next succeeding the fifteenth day of the next November following their date, bearing interest at the right of seven per cent. per annum, shall be issued to represent assessments of twenty-five dollars or more for the expenses of said work and improvement, as provided by the Improvement Act of 1911, and amendments thereto.

For further particulars, reference is hereby made to said Resolution of Intention. The City Clerk of said City is hereby directed to post conspicuously for five (5) days, on or near the Council Chamber door of the said Common Council, in the manner and form required by law, a notice with specifications inviting sealed proposals or bids for doing the work ordered; and said Clerk is hereby directed to publish twice in the Evening Tribune, a daily newspaper published and circulated in said City, and hereby designated for that purpose by said Common Council a notice inviting such proposals for doing the said work, and referring to the specifications posted or on file. Passed and adopted by the Common Council of the said City of San Diego, California, this 19th day of December, 1927, by the following vote, to-wit: AYES-Councilmen Bruschi, Dowell, Maire, McMullen and Seifert NOES-None ABSENT-None HARRY C. CLARK President of the Common Council of the City of San Diego, California. I HEREBY CERTIFY that the above and foregoing Resolution Ordering Work was passed by the Common Council of the said City of San Diego, at the time and by the vote above stated. ALLEN H. WRIGHT City Clerk of the City of San Diego, California, and Ex-Officio Clerk of the Common Council of the City of San Diego. (SEAL) By CLARK M. FOOTE, JR., Deputy. RESOLUTION ORDERING WORK NO. 43912 PESCADERO AVENUE, BERMUDA AVENUE, EBERS STREET, FROUDE STREET AND POINT LOMA AVENUE. RESOLVED by the Common Council of the City of San Diego, California, that the public interest and convenience require the work hereinafter described to be done, and therefore the said Common Council hereby orders the following work to be done and improvement to be made in said City, to-wit:

All the Street work and improvement described in Resolution of Intention No. 43583 adopted by the Common Council November 14, 1927, and on file in the Office of the City Clerk of said City, for the paving and otherwise improving of PESCADERO AVENUE, BERMUDA AVENUE, EBERS STREET, FROUDE STREET and POINT LOMA AVENUE, in said City, within the limits and as particularly described in said Resolution of Intention.

For a particular description of the work reference is hereby made to said Resolution of Intention.

The costs and expenses of said work and improvement are to be assessed upon the district which is more particularly described in said Resolution of Intention.

The said Common Council determined that serial bonds extending over a period of nine years from the second day of January next succeeding the fifteenth day of the next November following their date, bearing interest at the rate of seven per cent. per annum, shall be issued to represent assessments of twenty-five dollars of more for the expenses of said work and improvement, as provided by the Improvement Act of 1911, and amendments thereto.

For further particulars, reference is hereby made to said Resolution of Intention.

The City Clerk of said City is hereby directed to post conspicuously for five (5) days, on or near the Council Ghamber door of the said Common Council, in the manner and form required by law, a notice with specifications inviting sealed proposals or bids for doing the work orderéd; and said Clerk is hereby directed to publish twice in the Evening Tribune, a daily newspaper published and circulated in said City, and hereby designated for that purpose by said Common Council a notice inviting such proposals for doing the said work, and referring to the specifications posted or on file.

Passed and adopted by the Common Council of the said City of San Diego, California, this 19th day of December, 1927, by the following vote, to-wit: AYES-Councilmen Bruschi, Dowell, Maire, McMullen and Seifert NOES-None

ABSENT-None

#### HARRY C. CLARK

President of the Common Council of the City of San Diego, California. I HEREBY CERTIFY that the above and foregoing Resolution Ordering Work was passed by the Common Council of the said City of San Diego, at the time and by the vote above stated. ALLEN H. WRIGHT

(SEAL)

City Clerk of the City of San Diego, California, and Ex-Officio Clerk of the Common Council of the City of San Diego. By CLARK M. FOOTE, JR.,

Deputy.

#### RESOLUTION ORDERING WORK NO. 43913 DIAMOND STREET.

RESOLVED by the Common Council of the City of San Diego, California, that the public interest and convenience require the work hereinafter described to be done, and therefore the said Common Council hereby orders the following work to be done and improvement to be made in said City, to-wit:

All the improvement described in Resolution of Intention No. 43494 adopted by the Common Council November 7, 1927, and on file in the Office of the City Clerk of said City, for the construction and installation of a WATER MAIN IN DIAMOND STREET, in said City, within the limits and as particularly described in said Resolution of Intention.

For a particular description of the work reference is hereby made to said Resolution of Intention.

The costs and expenses of said work and improvement are to be assessed upon the district which is more particularly described in said Resolution of Intention.

The said Common Council determined that serial bonds extending over a period of nine years from the second day of January next succeeding the fifteenth day of the next November following their date, bearing interest at the rate of seven per cent. per annum, shall be issued to represent assessments of twenty-five dollars or more for the expenses of said work and improvement, as provided by the Improvement Act of 1911, and amendments thereto.

For further particulars, reference is hereby made to said Resolution of Intention. The City Clerk of said City is hereby directed to post conspicuously for five (5)

days, on or near the Council chamber door of the said Common Council, in the manner and form required by law, a notice with specifications inviting sealed proposals or bids for doing the work ordered; and said Clerk is hereby directed to publish twice in The Evening Tribune, a daily newspaper published and circulated in said City, and hereby designated for that purpose by said Common Council a notice inviting such proposals for doing the said work, and referring to the specifications posted or on file.

Passed and adopted by the Common Council of the said City of San Diego, California, this 19th day of December, 1927, by the following vote, to-wit: AYES-Councilmen Bruschi, Dowell, Maire, McMullen and Seifert

NOES-None ABSENT-None HARRY C. CLARK President of the Common Council of the City of San Diego, California. I HEREBY CERTIFY that the above and foregoing Resolution Ordering Work was passed by the Common Council of the said City of San Diego, at the time and by the vote above stated. ALLEN H. WRIGHT City Clerk of theCity of San Diego, California, and Ex-Officio (SEAL) City Clerk of the Common Council of the City of San Diego. By CLARK M. FOOTE, JR., Deputy.

RESOLUTION ORDERING WORK NO. 43914

ALLEY IN BLOCK 195, UNIVERSITY HEIGHTS.

RESOLVED, by the Common Council of the City of San Diego, California, that the public interest and convenience require the work hereinafter described to be done, and therefore the said Common Council hereby orders the following work to be done and improvement to be made in said City, to-wit:

All the Street work described in Resolution of Intention No. 43404 adopted by the Common Council October 31, 1927, and on file in the Office of the City Clerk of said City, for the grading, paving and construction of curbs in the ALLEY IN BLOCK 195, UNIVERSITY HEIGHTS, in said City, within the limits and as particularly described in said Resolution of Intention.

For a particular description of the work reference is hereby made to said Resolution of Intention.

The costs and expenses of said work and improvement are to be assessed upon the district which is more particularly described in said Resolution of Intention.

The said Common Council determined that serial bonds extending over a period of nine years from the second day of January next succeeding the fifteenth day of the next November following their date, bearing interest at the rate of seven per cent. per annum, shall be issued to represent assessments of twenty-five dollars or more for the expenses of said work and improvement, as provided by the Improvement Act of 1911, and amendments thereto.

For further particulars, reference is hereby made to said Resolution of Intention. The City Clerk of said City is hereby directed to post conspicuously for five (5) days, on or near the Council chamber door of the said Common Council, in the manner and form required by law, a notice with specifications inviting sealed proposals or bids for doing the work ordered; and said Clerk is hereby directed to publish twice in the Evening Tribune, a daily newspaper published and circulated in said City, and hereby designated for that purpose by said Common Council a notice inviting such proposals for doing the said work, and referring to the specifications posted or on file.

Passed and adopted by the Common Council of the said City of San Diego, California, this 19th day of December, 1927, by the following vote, to-wit: AYES-Councilmen Bruschi, Dowell, Maire, McMullen and Seifert NOES-None ABSENT-None

HARRY C. CLARK

President of the Common Council of the City of San Diego, California. I HEREBY CERTIFY that the above and foregoing Resolution Ordering Work was passed by the Common Council of the said City of San Diego, at the time and by the vote above stated. ALLEN H. WRIGHT

City Clerk of the City of San Diego, California, and Ex-Officio Clerk of the Common Council of the City of San Diego. By CLARK M. FOOTE, JR.,

## Deputy.

## RESOLUTION OF INTENTION NO. 43915 AUBURN DRIVE.

RESOLVED, that it is the intention of the Common Council of the City of San Diego, California, to order the following work to be done and improvement to be made in said City, to-wit:

That portions of AUBURN DRIVE, in said City, between the easterly line of Euclid Avenue and a line drawn from the most southerly corner of Lot 56, Block 2, Resubdivision of Blocks 1 to 12 inclusive of Fairmount Addition, to the most easterly corner of Lot 37, Block 5, Resubdivision of Blocks 1 to 12 inclusive of Fairmount Addition, be paved with a Portland cement concrete pavement with coloring coat of oil, and that cement concrete sidewalks, cement concrete sewer main, connections, fittings and appurtenances, cement concrete manhole, connections, fittings and appurtenances, cement concrete dead end and appurtenances, cement concrete sewer laterals and appurtenances, cast iron water main, connections, fittings and appurtenances, cast iron gate valves, valve boxes and covers, cast iron fire hydrants, connections, fittings and appurtenances, and copper water service connections and appurtenances be constructed therein.

All of the said work hereinbefore generally described shall be constructed in the manner, at the locations, within the limits, of the materials, and of the dimensions as shown upon and in accordance with the plans, profiles, drawings, typical cross-sections and specifications therefore contained in Document No. 216218, on file in the office of the City Clerk of said City, and copies of which are on file in the Office of the City Engineer of said City, and by this reference thereto all said plans, profiles, drawings, typical cross-sections and specifications are made a part hereof.

The said Common Council hereby determines and declares that serial bonds shall be issued to represent each assessment of twenty-five dollars or more remaining unpaid after the full expiration of thirty days from the date of the warrant, to represent the expenses of said work and improvement. Said serial bonds shall extend over a period of nine years from the second day of January next succeeding the fifteenth day of the next November following their date, and an even annual proportion of the principal sum thereof shall be payable by coupon on the second day of January every year after the fifteenth day of the next November following their date until the whole is paid. Said bonds shall bear interest at the rate of seven per cent. per annum, interest payable semi-annually by coupon, on all sums unpaid until the whole of said principal and interest are paid. Said bonds shall be issued and the principal and interest thereof shall be paid under and in pursuance of the Improvement Act of 1911, and amendments thereto.

That the contemplated work and improvement hereinbefore mentioned is in the opinion of said Common Council of more than local and ordinary public benefit, and the expenses of such work and improvement are made chargeable upon the district hereinafter described, and said Common Council does hereby declare said district to be the district benefited by said work and improvement, and to be assessed to pay the costs and expenses thereof. Said district is described as follows, to-wit: All that real property in the said City of San Diego included within the exterior boundary lines of said district, as shown upon that certain plat No. 1136, indicating the exterior boundary lines of such district, which plat, approved by the Common Council, is on file in the Office of the City Engineer of said City; excepting therefrom all public streets, roads, alleys, avenues and highways. Reference is hereby made to said plat for a particular description of such district.

(SEAL)

NOTICE IS HEREBY GIVEN, that on Monday, the 16th day of January, 1928, at 10:00 o'clock A.M., in the Council Chamber of the City Hall of said The City of San Diego, any and all persons having any objections to the proposed work or improvement may appear before said Common Council and show cause why said proposed improvement should not be carried out in accordance with this Rasolution.

That the Clerk of said City be, and he is hereby directed to cause this Resolution of Intention to be published twice in the Evening Tribune, a daily newspaper published and circulated in said City, and hereby designated for that purpose by the Common Council.

That the Street Superintendent of said City shall, after the adoption of this Resolution of Intention, cause to be conspicuously posted along the line of said contemplated work or improvement, at not more than three hundred feet in distance apart, but not less than three in all, notices of the passage of this Resolution of Intention, and when the work to be done is only upon an entire crossing or intersection, or any part thereof, he shall cause such notices to be conspicuously posted in front of each quarter block or irregular block liable to be assessed, and when the work is chargeable upon a district, he shall cause such notices to be conspicuously posted upon all open Streets within such district at not more than three hundred feet in distance apart on each Street so posted; all in the time, form and manner required by law; and thereupon said Superintendent of Streets shall cause to be filed in the Office of the City Clerk of said City, an affidavit showing the posting of said notices of improvement.

The Common Council does not deem it advisable that the Clerk mail copies of the Notice of Improvement to owners or reputed owners, and he is not required to mail the same.

All of the herein proposed work shall be done in pursuance of an Act of the Legislature of the State of California, designated as the "Improvement Act of 1911," approved April 7, 1911, and amendments thereto.

Passed and adopted by the said Common Council of the said City of San Diego, California, this 19th day of December, 1927, by the following vote, to-wit: AYES-Councilmen Bruschi, Dowell, Maire, McMullen and Seifert NOES-None

ABSENT-None

HARRY C. CLARK

President of the Common Council of the City of San Diego, California, I HEREBY CERTIFY that the above and foregoing Resolution of Intention was passed by the Common Council of the said City of San Diego, at the time and by the vote above stated. ALLEN H. WRIGHT

(SEAL)

City Clerk of the City of San Diego, California, and Ex-Officio Clerk of the Common Council of the City of San Diego. By CLARK M. FOOTE, JR,

Deputy.

RESOLUTION OF INTENTION NO. 43916 HAMILTON STREET.

RESOLVED, that it is the intention of the Common Council of the City of San Diego, California, to order the following work to be done and improvement to be made in said City, to-wit:

That portions of HAMILTON STREET, in said City, between the north line of El Cajon Avenue and the north line of University Avenue, be graded, and paved with a 1-1/2-inch asphalt concrete wearing surface laid upon a five-inch Portland cement concrete base, and that cement concrete curbs, cement concrete sewer main, connections, fittings and appurtenances, cement concrete sewer laterals and appurtenances, cement concrete manholes, connections, fittings and appurtenances, cement concrete dead end and appurtenances, cast iron water main, connections, fittings and appurtenances, cast iron gate valves, valve boxes and covers, cast iron fire hydrants, connections, fittings and appurtenances, and copper water service connections and appurtenances be constructed therein.

All of the said work hereinbefore generally described shall be constructed in the manner, at the locations, within the limits, of the materials, and of the dimensions as shown upon and in accordance with the plans, profiles, drawings, typical cross-sections and specifications therefor contained in Document No. 215927, on file in the Office of the City Clerk of said City, and copies of which are on file in the Office of the City Engineer of said City, and by this reference thereto all said plans, profiles, drawings, typical crosssections and specifications are made a part hereof.

The said Common Council hereby determines and declares that serial bonds shall be issued to represent each assessment of twenty-five dollars' or more remaining unpaid after the full expiration of thirty days from the date of the warrant, to represent the expenses of said work and improvement. Said seriel bonds shall extend over a period of nine years from the second day of January next succeeding the fifteenth day of the next November follow ing their date, and an even annual proportion of the principal sum thereof shall be payable by coupon on the second day of January every year after the fifteenth day of the next November following their date until the whole is paid. Said bonds shall bear interest at the rate of seven per cent. per annum, interest payable semi-annually by coupon, on all sums uppaid until the whole of said principal and interest are paid. Said bonds shall be issued and the principal and interest thereof shall be paid under and in pursuance of the Improvement Act of 1911, and amendments thereto.

That the contemplated work and improvement hereinbefore mentioned is in the opinion of said Common -Council of more than local and ordinary public benefit, and the expenses of such work and improvement are made chargeable upon the district hereinafter described, and said Common Council does hereby declare said district to be the district benefited by said work and improvement, and to be assessed to pay the costs and expenses thereof. Said district is described as follows, to-wit: All that real property in the said City of San Diego includ# ed within the exterior boundary lines of said district, as shown upon that certain plat No. 1125, indicating the exterior boundary lines of such district, which plat, approved by the Common Council, is on file in the Office of the City Engineer of said City; excepting therefrom all public streets, roads, alleys, avenues and highways. Reference is hereby made to said plat for a particular description of such district.

NOTICE IS HEREBY GIVEN, that on Monday, the 16th day of January, 1928, at 10:00 o'clock A.M., in the Council Chamber of the City Hall of said The City of San Diego, any and all persons having any objections to the proposed work or improvement may appear before said Common Council and show cause why said proposed improvement should not be carried out in accordance with this Resolution.

That the Clerk of said City be, and he is hereby directed to cause this Resolution of Intention to be published twice in the Evening Tribune, a daily newspaper published and circulated in said City, and hereby designated for that purpose by the Common Council.

That the Street Superintendent of said City shall, after the adoption of this Resolution of Intention, cause to be conspicuously posted along the line of said contemplated work or improvement, at not more than three hundred feet in distance apart, but not less tham three in all, notices of the passage of this Resolution of Intention, and when the work to be done is only upon an entire crossing or intersection, or any part thereof, he shall cause such notices to be conspicuously posted in front of each quarter block or irregular block liable to be assessed, and when the work is chargeable upon a district, he shall cause notices to be conspicuously posted upon all open Streets within such district at not more than three hundred feet in distance apart on each Street so posted; all in the time, form and manner re quired by law; and thereupon said Superintendent of Streets shall cause to be filed in the Office of the City Clerk of said City, an affidavit showing the posting of said notices of improvement.

The Common Council does not deem it advisable that the Clerk mail copies of the Notice of Improvement to owners or reputed owners, and he is not required to mail the same.

All of the herein proposed work shall be done in pursuance of an Act of the Legisla# ture of the State of California, designated as the "Improvement Act of 1911," approved April 7, 1911, and amendments thereto.

Passed and adopted by the said Common Council of the said City of San Diego, California, this 19th day of December, 1927, by the following vote, to-wit: AYES-Councilmen Bruschi, Dowell, Maire, McMullen and Seifert NOES-None ABSENT-None

HARRY C. CLARK

President of the Common Council of the City of San Diego, California

I HEREBY CERTIFY that the above and foregoing Resolution of Intention was passed by the Common Council of the said City of San Diego, at the time and by the vote above stated. ALLEN H. WRIGHT

(SEAL)

City Clerk of the City of San Diego, California, and Ex-Officio Clerk of the Common Council of the City of San Diego. By CLARK M. FOOTE, JR.,

Deputy.

## RESOLUTION NO. 43917 GRANTING E. & I. L. CARTER PERMISSION TO IMPROVE A PORTION OF WALNUT AVENUE BY PRIVATE CONTRACT.

BE IT RESOLVED by the Common Council of the City of San Diego, as follows: That in accordance with the petition filed under Document No. 216184 in the Office of the City Clerk of said City on December 2, 1927, permission is hereby granted to E. and I. L. Carter to grade, sidewalk and curb the north half of WALNUT AVENUE, between Ibis Street and a line 100 feet west of Ibis Street, in the City of San Diego, California, by private contract; said work to be done in accordance with specifications to be furnished by the City Engineer of said City;

Provided, that as part of said work, said property owners shall construct and install sufficient and proper fences, guards and barriers to safeguard said Street, and shall also construct all necessary conduits, drains, pipes, catch-basins and gutters for the proper drainage of said Street, between said points.

In case any electric poles or apparatus, or any public service pipes or conduits are encountered in the course of such private improvement, the person making such improvement shall serve notice upon the person, company or corporation owning or controlling such public utilities, to lower, remove or protect the same before such private improvement shall be made.

That all of said work shall be done under the direction and to the satisfaction of the Superintendent of Streets of said City, and all surplus dirt shall be deposited at the places designated by said Superintendent of Streets.

That said work shall be commenced on or before the 1st day of January, 1928, and shall be fully completed on or before the 1st day of March, 1928.

Passed and adopted by the said Common Council of the said City of San Diego, California, this 19th day of December, 1927, by the following vote, to-wit: AYES-Councilmen Bruschi, Dowell, Maire, McMullen and Seifert NOES-None ABSENT-None

HARRY C. CLARK

President of the Common Council of the City of San Diego, California. I HEREBY CERTIFY that the above and foregoing Resolution was passed by the Common Council of the said City of San Diego, at the time and by the vote above stated. ALLEN H. WRIGHT

> City Clerk of the City of San Diego, California, and Ex-Officio Clerk of the Common Council of said City.

(SEAL)

By CLARK M. FOOTE, JR.,

Deputy.

## RESOLUTION NO. 43918

BE IT RESOLVED by the Common Council of the City of San Diego, as follows: That the Diagram of the property affected or benefited by the work of improvement to be done on Paving Texas, Hamilton, Oregon, and other Streets, in said City of San Diego, as described in Resolution of Intention No. 41534, and to be assessed to pay the expenses thereof, which said diagram has been made by the City Engineer of the City of San Diego, California, pursuant to directions from this Common Council, and which said diagram is dated December 16th, 1927, be, and the same is hereby approved.

And the Clerk of said City is directed at the same time of this approval, to certify the fact and date thereof, and to immediately deliver said diagram so certified to the Superintendent of Streets of said City.

#### $R \in S \cap L \cup T \mid O \mid N \mid NO \cdot 43919$

DIRECTING NOTICE OF FILING OF ASSESSMENT AND OF THE TIME AND PLACE OF HEARING THEREOF.

RESOLVED, by the Common Council of the City of San Diego, California. That the City Clerk of said City be, and he is hereby; authorized and directed to give notice of the filing by the Superintendent of Streets of said City of his assessment No. 1085, made to cover the costs and expenses of the work done upon Elm Street in said City, under Resolution of Intention No. 40763, adopted February 28, 1927, by said Council and also of the time and the place, to be therein fixed by said Clerk, when all persons interested in said work or assessment will be heard by said Common Council, by posting, mailing and publishing such notice in manner and form required by law, requiring all persons interested therein and feeling aggrieved thereby, to file in writing their appeals therefrom, prior to the day fixed for said hearing. Such notice shall be published twice in the EVENING TRIBUNE, A newspaper published and circulated daily in said City (except Sunday) and hereby designated for that purpose. The first publication of such notice shall be not less than fifteen (15) days before the time fixed for such hearing.

# RESOLUTION NO. 43920 DIRECTING NOTICE OF FILING OF ASSESSMENT AND OF THE

#### TIME AND PLACE OF HEARING THEREOF.

RESOLVED by the Common Council of the City of San Diego, California:

That the City Clerk of said City be, and he is hereby, authorized and directed to give notice of the filing by the Superintendent of Streets of said City of his assessment No. 1084, made to cover the costs and expenses of the work done upon Olive Street in said City, under Resolution of Intention No. 40762, adopted February 28, 1927, by said Council and also of the time and the place, to be therein fixed by said Clerk, when all persons interested in said work or assessment will be heard by said Common Council, by posting, mailing and publishing such notice in manner and form required by law, requiring all persons interested therein and feeling aggrieved thereby, to file in writing their appeals therefrom, prior to the day fixed for said hearing. Such notice shall be published twice in the EVENING TRIBUNE, a newspaper published and circulated daily in said City (except Sunday) and hereby designated for that purpose. The first publication of such notice shall be not less than fifteen (15) days before the time fixed for such hearing.

1

#### RESOLUTION NO. 43921

BE IT RESOLVED by the Common Council of the City of San Diego, as follows:

That the City Engineer of said City is hereby directed to furnish this Common Council with plans, drawings, typical cross-sections and specifications for the paving ofd the Alley in Block 2, Frary Heights, in said City.

That said City Engineer is further directed to prepare a plat showing the exterior boundaries of the district of lands in said City to be affected and benefited by, and to be assessed to pay the costs and expenses of said improvement.

## RESOLUTION NO. 43922

BE IT RESOLVED by the Common Council of the City of San Diego, as follows: That the City Engineer is hereby directed to furnish this Common Council with plans drawings, typical cross-sections and specifications for the paving of RUNNEYMEADE LANE, in said City.

That said City Engineer is further directed to prepare a plat showing the exterior boundaries of the district of lands in said City to be affected and benefited by, and to be assessed to pay the costs and expenses of said improvement.

## $R \in S O L U T I O N NO. 43923$

BE IT RESOLVED by the Common Council of the City of San Diego, as follows: That the City Engineer is hereby directed to furnish the Common Council with a diagram of the property affected and benefited by the work and improvement on Paving Alley Block 1, Eastgate, as particularly described in Resolution of Intention No. 42447 and to be assessed to pay the expenses thereof.

R E S O L U T I O N NO. 43924BE IT RESOLVED by the Common Council of the City of San Diego, as follows: That the City Engineer is hereby directed to furnish the Common Council with a diagram of the property affected and benefited by the work and improvement on Alley in Block 17, Fairmount Addition to City Heights, paving, as particularly described in Resolution of Intention No. 42614 and to be assessed to pay the expenses thereof.

# RESOLUTION NO. 43925

BE IT RESOLVED by the Common Council of the City of San Diego, as follows: That the City Engineer is hereby directed to furnish the Common Council with a diagram of the property affected and benefited by the work and improvement on Paving Alley Block 28, Normal Heights, as particularly described in Resolution of Intention No. 42889 and to be assessed to pay the expenses thereof.

## RESOLUTION NO. 43926

BE IT RESOLVED by the Common Council of the City of San Diego, as follows: That the City Engineer is hereby directed to furnish the Common Council with a diagram of the property affected and benefited by the work and improvement on Paving Alley Block 21, University Heights, as particularly described in Resolution of Intention No. 42888 and to be assessed to pay the expenses thereof.

#### $R \in S \cap L \cup T \mid O \mid NO \cdot 43927$

BE IT RESOLVED by the Common Council of the City of San Diego, as follows: That the City Engineer is hereby directed to furnish the Common Council with a diagram of the property affected and benefited by the work and improvement on Paving Achilles Drive, 38th Street and 39th Street, as particularly described in Resolution of Intention No. 42733 and to be assessed to pay the expenses thereof.

#### RESOLUTION NO: 43928

BE IT RESOLVED by the Common Council of the City of San Diego, as follows: That the City Engineer is hereby directed to furnish the Common Council with a diagram of the property affected and benefited by the work and improvement on Paving Alabama Street and Monroe Avenue, as particularly described in Resolution of Intention No. 42957 and to be assessed to pay the expenses thereof.

#### RESOLUTION NO. 43929

BE IT RESOLVED by the Common Council of the City of San Diego, as follows:

That the City Engineer is hereby directed to furnish the Common Council with a diagram of the property affected and benefited by the work and improvement on Paving Ibis Streekt as particularly described in Resolution of Intention No. 42890 and to be assessed to pay the expenses thereof.

#### RESOLUTION NO. 43930

BE IT RESOLVED by the Common Council of the City of San Diego, as follows: That the City Engineer is hereby directed to furnish the Common Council with a diagram of the property affected and benefited by the work and improvement on Paving Wilson Avenue, as particularly described in Resolution of Intention No. 42891 and to be assessed to pay the expenses thereof.

## RESOLUTION NO. 43931

BE IT RESOLVED by the Common Council of the City of San Diego, as follows: That the Loading and Unloading zone on the west side of Fifth Avenue, between Market and G Streets be and it is hereby changed to the 18' lying immediately north of a point 90 feet north of Market Street.

#### RESOLUTION NO. 43932

BE IT RESOLVED by the Common Council of the City of San Diego, as follows:

That Broadway Extension, at its intersection with Euclid Avenue Extension, be, and it is hereby declared to be a Boulevard.

BE IT RESOLVED by the Common Council of the City of San Diego, as follows: That on the filing and approval of the subdivision map of Reynard Hills, the City Attorney of said City be authorized to file a distclaimer in Superior Court case No. 54384, entitled: "Union Trust Company of San Diego; a corporation, plaintiff, vs. The City of S<sub>a</sub>n Diego et al., defendants".

## RESOLUTION NO. 43934

BE IT RESOLVED by the Common Council of the City of San Diego, as follows: That the City Auditor be, and he is hereby authorized and directed to issue to John W. Crawford, 2011 Logan Avenue, a free license to sell Holly Berries on the Street, subject to location instructions from the Police Department.

> R E S O L U T I O N NO. 43935 DIRECTING APPLICATION TO STATE BOARD OF HEALTH FOR PERMIT TO CONSTRUCT SEWER SYSTEM OUTFALL IN PORTIONS OF MIDDLETOWN, OLD SAN DIEGO, UNIVERSITY HEIGHTS AND MISSION VALLEY DISTRICTS.

BE IT RESOLVED by the Common Council of the City of San Diego, as follows: That pursuant and subject to the terms, conditions and provisions of the Public Health Act of the State of California, approved March 23, 1907, and all amendments thereto, application by the City of San Diego be made to the State Board of Health of the State of California, for permit to construct and maintain a sewer system in portions of Middletown, Old San Diego, University Heights and Mission Valley Districts and an out-fall sewer line serving the above mentioned district in, over and across the United Stated Marine Corps Base, public property of the United States, to a connection with the existing United States Government outfall sewer, in accordance with the plans and specifications accompanying this application; and

That Harry C. Clark, Mayor of said City, be, and he is hereby authorized and directed to cause the necessary data to be prepared and investigation to be made, and in the name of The City of San Diego to sign and file such application to the Said State Board of Health.

Passed and adopted by the said Common Council of the said City of San Diego, California, this 19th day of December, 1927, by the following vote, to-wit: AYES-Councilmen Bruschi, Dowell, Maire, McMullen and Seifert NOES-None ABSENT-None

HARRY C. CLARK

President of the Common Council of the City of San Diego, California. I HEREEY CERTIFY that the above and foregoing Resolution was passed by the Common Council of the said City of San Diego, at the time and by the vote, above stated. ALLEN H. WRIGHT

> City Clerk of the City of San Diego, California, and Ex-Officio Clerk of the Common Council of the City of San Diego. By CLARK M. FOOTE, JR.,

Deputy.

R E S O L UIT I O N NO. 43936 SETTING ASIDE AND DEDICATING CERTAIN CITY PROPERTY AS AND FOR PUBLIC RIGHTS OF WAY FOR THE CONSTRUCTION

AND MAINTENANCE OF A SEWER LINE.

BE IT RESOLVED by the Common Council of the City of San Diego, as follows: That the following-described lands belonging to the City of San Diego be, and the same are hereby set aside and dedicated to the public use as and for public rights of way for the construction and maintenance of a sewer line, to-wit:

(1) A strip of land ten (10) feet in width over and across LOT 3, BLOCK 420, OLD SAN DIEGO, being five (5) feet on each side of the following described center line: Beginning at a point on the southeasterly line of said Lot 3, Block 420, Old San Diego, distant 10.79 feet northeasterly from the most southerly corner of said lot; thence in a northwesterly direction along a line making an angle of 69° 23' with the northeasterly prolongation of the southeasterly line of said lot, a distance of 57.17 feet to a point; thence on an angle of 44° 53' to the left from the last described course a distance of 75.18 feet to a point on the southwesterly line of said Lot distant 27.95 feet southeasterly from the most westerly corner of said lot.

(2) A strip of land ten (10) feet in width, over and across BLOCK 440, OLD SAN DIECO, being five (5) feet on each side of the following described center line: Beginning at a point on the northeasterly line of said Block 440, Old San Diego, distant 87.84 feet northwesterly from the most easterly corner of said block; thence northwesterly along a line making an angle of 26° 35' with the northeasterly line of said block a distance of 123.35 feet to a point; thence on an angle of 76° 59' to the left a distance of 110.3 feet to a point; thence on an angle of 64° 24' to the right, a distance of 48 feet to a point; thence on an angle of 59° 48' to the right, a distance of 95.41 feet to an intersection with the northwesterly line of said block at a point distant 158.02 feet southwesterly from the most northerly corner of said Block 440.

(SEAL)

 $\mathcal{D}$ 

Also, beginning at a point on the northwesterly line of said BLOCK 440, OLD SAN DIECO, distant 158.02 feet southwesterly from the most northerly corner of said block; thence southeasterly along a line making an angle of 69° 23' with the northwesterly line of said block, a distance of 95.41 feet to the true point of beginning; thence in a southeasterly direction in a direct line to a point on the southeasterly line of said block distant 282.61 feet southwesterly from the most easterly corner of said block.

(3) A strip of land ten (10) feet in width, over and across LOTS 2 AND 3, BLOCK 446, OLD SAN DIEGO, AND A PORTION OF TWIGGS STREET CLOSED TO PUBLIC USE, ADJOINING SAID LOT 3 ON THE SOUTHEAST, and being five (5) feet on each side of the following described center line; Beginning at a point on the southwesterly prolongation of the center line of Twiggs Street distant 39.53 feet southwesterly from the intersection of said southwesterly prolongation of the center line of Twiggs Street with the southwesterly line of Fort Stockton Drive; thence northwesterly in a direct line to a point on the southwesterly line of Fort Stockton Drive distant 191.38 feet northwesterly from the intersection of said southwesterly line of Fort Stockton Drive with the southwesterly prolongation of the center line of Twiggs Street.

(4) A strip of land six (6) feet in width in, over and across a portion of ARISTA STREET, CLOSED TO PUBLIC USE, and lying northwesterly of and contiguous to the northwesterly line of lots 26 to 39, inclusive, of Presidio Ridge, according to Map thereof No. 1760, on file in the Office of the County Recorder of San Diego County, California, between the southwesterly line of Pine Street and the northeasterly line of Lot 24, of said Presidio Ridge.

Also, a strip of land six (6) feet in width in, over and across a portion of ARISTA STREET, CLOSED TO PUBLIC USE, and lying northwesterly of and contiguous to the original center line of said Arista Street as it formerly existed between the northeasterly line of Sunset Boulevard and a line drawn parallel to and distant 165 feet northeasterly from the northeasterly line of Sunset Boulavard. (5) A stip of land six (6) feet in width in, over and across a portion of FORT STOCK-TON DRIVE, CLOSED TO PUBLIC USE, and lying northeasterly of and contiguous to the northeaster ly line of Presidio Ridge, according to map thereof No. 1760, on file in the Office of the County Recorder of San Diego County, California, between the southeasterly line of Conde Street and the northwesterly line of Lot 26 of said Presidio Ridge. (6) A strip of land ten (10) feet in width, over and across LOT 2, BLOCK 499, OLD SAN DIEGO, being five (5) feet on each side of the following described center line: Beginning at a point on the northeasterly line of Old San Diego distant 131.45 feet southeasterly from the point of intersection of the center line of Conde Street with said northeasterly line of Old San Diego; thence westerly in a direct line to a point on the northwesterly line of said Lot 2, Block 499, Old San Diego, distant 64.04 feet southwesterly from the most northerly corner of said lot. (7) A strip of land ten (10) feet in width, over and across LOT 4, BLOCK 464, OLD SAN DIEGO, being five (5) feet on each side of the following described center line: Beginning at a point on the southeasterly line of said lot distant 113.6 feet northeasterly from the most southerly corner of said lot; thence northwesterly in a direct line to a point on the northwesterly line of said lot distant 105.82 feet northeasterly from the most westerly corner of said lot. BE IT FURTHER RESOLVED, that the City Clerk of said City be, and he is hereby directed to file a certified copy of this Resolution in the Office of the County Recorder of San Diego County, California. Passed and adopted by the said Common Council of the said City of San Diego, California, this 19th day of December, 1927, by the following vote, to-wit: AYES-Councilmen Bruschi, Dowell, Maire, McMullen and Seifert NOES-None lif. ABSENT-None Reco. HARRY C. CLARK the President of the Common Council of the City of San Diego, California I HEREBY CERTIFY that the above and foregoing Resolution was passed by the Common :orrec Council of the said City of San Diego, at the time and by the vote, above stated. ALLEN H. WRIGHT City Clerk of the City of San Diego, California, and Ex-Officio ia. (SEAL) Clerk of the Common Council of the City of San Diego. By CLARK M. FOOTE, JR Deputy.  $R \in S \cap L \cup T \mid O \mid NO \cdot 43937$ BE IT RESOLVED by the CommonCouncil of the City of San Diego, as follows: That the City Auditor be, and he is hereby authorized and directed to issue to the Pleasant View Baptist Church, c/o N. R. Gipson, 3014 Imperial Avenue, a free license to solicititoys, gifts, etc., for Christmas tree program to be held on December 23rd, 1927. RESOLUTION NO. 43938 BE IT RESOLVED by the Common Council of the City of San Diego, as follows: That permission be, and it is hereby granted to Col. E. N. Jones, Park Commissioner, to leave the State for a period of fifteen days commencing December 20th, 1927. RESOLUTION NO. 43939 BE IT RESOLVED by the Common Council of the City of San Diego, as follows: That the City Auditor be, and he is hereby authorized and directed to issue to A. Grindle, 2905 India Street, a free license to sell poinsetta blossoms from a parked automobile, on Friday and Saturday, December 23rd and 24th, 1927, outside of the district bounded by 3rd Street, 7th Street, E Street and C Street. R E S O L U T I O N NO. 43940BE IT RESOLVED by the Common Council of the City of San Diego, as follows: That permission be, and it is hereby granted to Luella B. Mendenhall, 3131 Herman Avenue, to rent her private garages without paying license fee to the City, providing that

## RESOLUTION NO. 43941

she complies with State and Federal regulations.

BE IT RESOLVED by the Common Council of the City of San Diego, as follows:

That permission be, and it is hereby granted to A. H. Chapman, 1925 La Jolla Avenue, to install a cesspool at 1925 La Jolla Boulevard, to take care of plumbing fixtures on the rear of the property at the above address. It is understood that this plumbing will be connected to sewer in Moore Street, as soon as same is completed.

#### RESOLUTION NO. 43942

BE IT RESOLVED by the Common Council of the City of San Diego, as follows: That the City Attorney be, and he is hereby authorized and directed to represent the City at a hearing before the Railroad Commission of the State of California, to be held Thursday, December 29th, 1927, at 9:00 a.m. in the Court House at San Diego California, in the matter of the application of the San Diego and Arizona Railway Company to discontinue separate passenger service on its Lakeside Branch Line.

#### RESOLUTION NO. 43943

BE IT RESOLVED by the Common Council of the City of San Diego, as follows: That the Purchasing Agent be, and he is hereby authorized and directed to have the airport bonds lithographed, and all measures taken that will expedite the sale of these bonds, so that dredging operations may be started as soon as possible.

# RESOLUTION NO. 43944.

BE IT RESOLVED by the Common Council of the <sup>C</sup>ity of San Diego, as follows: That Resolution No. 40036, adopted December 20th, 1926, directing the Engineer to furnish report on lands to open a Street from Rosecrans Street to Voltaire Street over the old Electric Railway Right-of-Way, be, and the same is hereby repealed and the proceedings abandoned, until such time as the property owners submit a majority petition requesting this work.

## RESOLUTION NO. 43945

BE IT RESOLVED by the Common Council of the City of San Diego, as follows: That an extension of thirty (30) days time from December 31, 1927, be, and it is hereby granted to G. R. Daley within which to complete the contract for paving and otherwise improving West Atlantic Street, et al., as more particularly described in Resolution of Intention No. 40766, adopted February 28, 1927. The Superintendent of Streets is hereby authorized and directed to endorse said extension of time upon the contract for the doing of said work.

## RESOLUTION NO. 43946

BE IT RESOLVED by the Common Council of the City of San Diego, as follows: That an extension of Thirty (30) days time from January 1st, 1928, be, and it is hereby granted to M. D. Goodbody within which to complete the contract for paving and otherwise improving El Cajon Avenue, 58th Street, et al., as more particularly described in Resolution of Intention No. 40163, dated January 3rd, 1927. The Superintendent of Streets is hereby authorized and directed to endorse said extension of time upon the contract for the doing of said work.

## RESOLUTION NO: 43947

BE IT RESOLVED by the Common Council of the City of San Diego, as follows: In the con-That an extension of thirty (30) days time from December 31st, 1927, be, and the contract for paving and otherwise improving Orange Avenue, Polk Avenue, et al., as more particularly described in Resolution of Intention No. 41594, adopted by the Common Council. The Superintendent of Streets is hereby authorized and directed to endorse said extension of time upon the contract for the doing of said work.

#### RESOLUTION NO. 43948

BE IT RESOLVED by the Common Council of the City of San Diego, as follows: That permission be, and it is hereby granted to the Exclusive Florists, 6th and B Streets, to continue to usea small stand constructed aroung a pillar in front of their store (1198 - 6th Street) for a period of five days ending December Twenty-fourth, 1927, for the sale of potted plants.

#### RESOLUTION NO. 43949

BE IT RESOLVED by the Common Council of the City of San Diego, as follows: That the Purchasing Agent be, and he is hereby authorized to purchase in the Open Market, without advertising for bids, approximately 600 feet of 16-inch concrete pipe for drain in West Atlantic Street.

I HEREBY CERTIFY that the above and foregoing is a full, true and correct copy of Resolutions Nos. 43897, 43898, 43899, 43900, 43901, 43902, 43903, 43904, 43905, 43906, 43907, 43908, 43909, 43910, 43911, 43912, 43913, 43914, 43915, 43916, 43917, 43918, 43919, 43920, 43921, 43922, 43923, 43924, 43925, 43926, 43927, 43928, 43929, 43930, 43931, 43932, 43933, 43934, 43935, 43936, 43937, 43938, 43939, 43940, 43941, 43942, 43943, 43944, 43945, 43946, 43947, 43948, 43949, of the Resolutions of the City of San Diego, California, as adopted by the Common Council of said City on the 19th day of December, 1927.

ALLEN H. WRIGHT City Clerk of the City of San Diego, California. By mrs. H. By August Deputy.

RESOLUTIQ'N NO. 43950

BE IT RESOLVED by the Common Council of the City of San Diego, as follows: That the protest of A. L. Young, et al, filed in the Office of the City Clerk December 23rd, 1927, under Document No. 217057, against the work of paving and otherwise improving MUIR AVENUE, VOLTAIRE STREET, BRIGHTON AVENUE and other Streets, under Resolution of Intention No. 43715, adopted by the Common Council, November 28th, 1927, be, and the same is hereby overruled.

#### RESOLUTION NO: 43951

BE IT RESOLVED by the Common Council of the City of San Diego, as follows: That the protest of Mabel Lambrecht, et al, filed in the Office of the City Clerk December 19th, 1927, under Document No. 2168832, against the paving of the Alley in Block 63, City Heights, under Resolution of Intention No. 43637, adopted by the Common Council, November 21st, 1927, be, and the same is hereby overruled.

## $R \in S \cap L \cup T \mid O \mid NO. 43952$

BE IT RESOLVED by the Common Council of the City of San Diego, as follows: That the protest of Madge Kroyer, et al filed in the Office of the City Clerk, December 16th, 1927, under document No. 216770, against the paving and otherwise improving of Woolman Avenue, under Resolution of Intention No. 43634, adopted by the Common Council November 21st, 1927, be, and the said protest is hereby overruled.

# RESOLUTION NO. 43953

BE IT RESOLVED by the Common Council of the City of San Diego, as follows:

That the Appeal of Maude M. DeFresne, filed in the Office of the City Clerk,

December 24th, 1927, under Document No. 217155, from the Superintendent of Streets' Assessment No. 1079, made to cover the costs and expenses of the work done upon KALMIA STREET, in said City, under Resolution of Intention No. 41596, adopted by the Common Council, May 9th, 1927, be, and the said appeal is hereby overruled;

And the Superintendent of Streets' said Assessment No. 1079 is hereby confirmed and approved, and the Superintendent of Streets of said City is hereby authorized and directed to attach his warrant thereto and record and issue the same in the manner and form provided by law.

R E S O L U T I O N NO. 43954 CONFIRMING THE SUPERINTENDENT OF STREETS' ASSESSMENT NO. 1076, FOR WORK UPON ALLEY IN BLOCK 187, UNIVERSITY HEIGHTS IN THE CITY OF SAN DIEGO, CALIFORNIA, UNDER RE-SOLUTION OF INTENTION NO. 41748.

Notice of the time and place fixed for the hearing of appeals in the matter of Assessment No. 1076, made by the Superintendent of Streets of said City to cover the cost and expenses of the work done upon Alley in Block 187, University Heights, in said City, under Resolution of Intention No. 41748, adopted by the Common Council on the 23rd day of May, 1927, having been duly given and made in the manner required by law, and the legal time for filing such appeals and the time fixed for hearing thereon having passed and elapsed, and no appeals in the matter of said assessment having been filed, and the Common Council being satisfied with the correctness of said assessment; NOW, THEREFORE, BE IT RESOLVED by the Common Council of the City of San Diego, that the said Assess-

BE IT RESOLVED by the Common Council of the City of San Diego, that the said Assessment No. 1076, of the said Superintendent of Streets made to cover the cost and expenses of the work done upon Alley in Block 187, University Heights, within the limits as described in said Resolution of Intention No. 41748, be, and the same is hereby approved and confirmed, and the Superintendent of Streets is hereby authorized to attach his warrant thereto and record the same in the manner and form required by law. Said warrant shall bear date of this order.

#### RESOLUTION NO. 43955

BE IT RESOLVED by the Common Council of the City of San Diego, as follows: That the plans, drawings, typical cross-sections and specifications for the construction and installation of a SANITARY SEWER SYSTEM IN PORTIONS OF MIDDLETOWN, OLD SAN DIEGO, UNIVERSITY HEIGHTS AND MISSION VALLEY districts, in said City, within the limits and as particularly described and designated upon the said plans, drawings, typical cross-sections and specifications as prepared by the City Engineer of said City and filed in the Office of the City Clerk of said City, December 23, 1927, under Document No. 217059, be, and the same are hereby approved and adopted as the official plans, drawings, typical cross-sections and specifications for doing the said work and making said improvement.

AND BE IT FURTHER RESOLVED, that that certain plat No. 692, showing the exterior boundaries of the district of lands in said City to be included in the assessment for the said improvement, within the limits above mentioned, be, and the same is hereby approved; and the City Clerk of said City is hereby directed to file said plat in the Office of the City Engineer of said City.

## RESOLUTION OF AWARD NO. 43956 IBSEN STREET.

RESOLVED, that the Common Council of the City of San Diego, California, having in open session on the 19th day of December, 1927, opened, examined and publicly declared all sealed proposals or bids for the following work to be done and improvement to be made in said City, to-wit:

All the Street work described in Resolution of Intention No. 43334 adopted by the Common Council, October 24, 1927, and on file in the Office of the City Clerk of said City, for the paving of IBSEN STREET, in said City, within the limits and as particularly described in said Resolution of Intention.

For a particular description of the work reference is hereby made to said Resolution of Intention.

The costs and expenses of said work and improvement are to be assessed upon the district which is more particularly described in said Resolution of Intention.

The said Common Council determined that serial bonds extending over a period of nine years from the second day of January next succeeding the fifteenth day of the next November following their date, bearing interest at the rate of seven per cent. per annum, shall be issued to represent assessments of twenty-five dollars or more for the expenses of said work and improvement, as provided by the Improvement Act of 1911, and amendments thereto.

For further particulars, reference is hereby made to said Resolution of Intention. Said Common Council hereby rejects all of said proposals or bids, except the next herein mentioned, and hereby awards the contract for said work or improvement to the lowest, regular, responsible bidder, to-wit: To G. R. DALEY at the prices named in his bid, for said work, on file in the Office of the Clerk of said City of San Diego, to-wit:

Pavement, per square foot, . . . . . . \$ 0.18

The City Clerk of said City is hereby directed to cause a notice of this award to be published twice in the Evening Tribune, a daily newspaper published and circulated in said City, and hereby designated for that purpose by said Common Council.

Passed and adopted by the said Common Council of the said City of San Diego, California, this 27th day of December, 1927, by the following vote, to-wit: AYES-Councilmen Bruschi, Dowell, Maire, McMullen and Seifert NOES-None ABSENT-None HARRY C. CLARK President of the Common Council of the City of San Diego, California. I HEREBY CERTIFY that the above and foregoing Resolution of Award was passed by the Common Council of the said City of San Diego, at the time and by the vote above stated. ALLEN H. WRIGHT City Clerk of the City of San Diego, California, and Ex-Officio (SEAL) Clerk of the Common Council of the City of San Diego. By CLARK M. FOOTE, JR., Deputy. RESOLUTION OF AWARD NO. 43957 ORNAMENTAL LIGHTING SYSTEM ON CURTIS STREET. DUMAS STREET, ELLIOTT STREET, FREEMAN STREET, GOLDSMITH STREET, HOMER STREET, IBSEN STREET, JAMES STREET, KINGSLEY STREET, LYTTON STREET, ROSE CRANS STREET, CHATSWORTH BOULEVARD, CLOVE STREET, PILLM STREET, WILLOW STREET, EVERGREEN STREET AND LOCUST STREET. RESOLVED that the Common Council of the City of San Diego, California, having in open session on the 19th day of December, 1927, opened, examined and publicly declared all sealed proposals or bids for the following work to be done and improvement to be mzde in said City, to-wit: All the improvement described in Resolution of Intention No. 43338, adopted by the Common Council, October 24, 1927, and on file, in the Office of the City Clerk of said City, for the construction and installation of an ORNAMENTAL LIGHTING SYSTEM ON CURTIS STREET, DUMAS STREET, ELLIOTT STREET, FREEMAN STREET, GOLDSMITH STREET, HOMER STREET, IBSEN STREET, JAMES STREET, KINGSLEY STREET, LYTTON STREET, ROSECRANS STREET, CHATSWORTH BOULEVARD, CLOVE

STREET, PLUM STREET, WILLOW STREET, EVERGREEN STREET and LOCUST STREET, IN said City, within the limits and as particularly described in said Resolution of Intention.

For a particular description of the work reference is hereby made to said Resolution of Intention.

The costs and expenses of said work and improvement are to be assessed upon the district which is more particularly described in said Resolution of Intention.

The said Common Council determined that serial bonds extending over a period of nine years from the second day of January next succeeding the fifteenth day of the next November following their date, bearing interest at the rate of seven per cent. per annum, shall be issued to represent assessments of twenty-five dollars or more for the expenses of said work and improvement, as provided by the Improvement Act of 1911, and amendments thereto.

For further particulars, reference is hereby made to said Resolution of Intention. Said Common Council hereby rejects all of said proposals or bids, except the next herein mentioned, and hereby awards the contract for said work or improvement to the lowest,

regular, responsible bidder, to-wit: To WALKER & MARTIN at the prices named in its bid, for said work, on file in the Office of the Clerk of said City of San Diego, to-wit:

The construction and installation of an ORNAMENTAL LIGHTING SYSTEM, together with all appliances and appurtemances; and the removal of existing standards, all as shown on the plans and as more particularly described in Resolution of Intention No. 43338, complete for the sum of, \$13,806.00.

The City Clerk of said City is hereby directed to cause a notice of this award to be published twice in the Evening Tribune, a daily newspaper published and circulated in said City, and hereby designated for that purpose by said Common Council.

Passed and adopted by the said Common Council of the said City of San Diego, California, this 27th day of December, 1927, by the following vote, to-wit: AYES-Councilmen Bruschi, Dowell, Maire, McMullen and Seifert NOES-None

ABSENT-None

HARRY C. CLARK

President of the Common Council of the City of San Diego, California. I HEREBY CERTIFY that the above and foregoing Resolution of Award was passed by the Common Council of the said City of San Diego, at the time and by the vote above stated. ALLEN H. WRIGHT

City Clerk of the City of San Diego, California, and Ex-Officio Clerk of the Common Council of the City of San Diego.

(SEAL)

By CLARK M. FOOTE, JR.,

Deputy.

#### RESOLUTION OF AWARD NO. 43958 CAPPS STREET.

RESOLVED, that the Common Council of the City of San Diego, California, having in open session on the 19th day of December, 1927, opened, examined and publicly declared all sealed proposals or bids for the following work to be done and improvement to be made in said City, to-wit:

All the Street work described in Resolution of Intention No. 43335, adopted by the Common Council, October 24, 1927, and on file in the Office of the City Clerk of said City, for the grading, paving, sidewalking and curbing of CAPPS STREET, in said City, within the limits and as particularly described in said Resolution of Intention.

For a particular description of the work reference is hereby made to said Resolution of Intention.

The costs and expenses of said work and improvement are to be assessed upon the district which is more particularly described in said Resolution of Intention.

The said Common Council determined that serial bonds extending over a period of nine years from the second day of January next succeeding the fifteenth day of the next November following their date, bearing interest at the rate of seven per cent. per annum, shall be issued to represent assessments of twenty-five dollars or more for the expenses of said work and improvement, as provided by the Improvement Act of 1911, and amendments thereto.

For further particulars, feference is hereby made to said Resolution of Intention. Said Common Council hereby rejects all of said proposals or bids, except the next herein mentioned, and hereby awards the contract for said work or improvement to the lowest, regular, responsible bidder, to-wit: To GRIFFITH COMPANY at the prizes named in its bid, for said work, on file in the Office of the Clerk of said City of San Diego. to-wit:

•	work, on tile in the Office of								
	Excavation, per cubic yard,	• •		•		• • • •		• • • \$	0.40
	Embankment, per cubic yard,	• •		•	• • •			\$	0.01
	Pavement, per square foot,		• • •			• • •			0.165
	Sidewalk, per square foot,				• • •	• • •		5	0.18
	Curb, per lineal foot,	•	• • •	• •				\$	0.60
	The $City Clerk of said City$	is (	harehy	·	ractad	+'0 001	so a notico	of this	owowd to

The city clerk of said city is hereby directed to cause a notice of this award to be published twice in the Evening Tribune, a daily newspaper published and circulated in said City, and hereby designated for that purpose by said Common Council. Passed and adopted by the said Common Council of the said City of San Diego. California, this 27th day of December, 1927, by the following vote, to-wit: AYES-Councilmen Bruschi, Dowell, Maire, McMullen and Seifert NOES-None ABSENT-None HARRY C. CLARK President of the Common Council of the City of San Diego. California. I HEREBY CERTIFY that the above and foregoing Resolution of Award was passed by the Common Council of the said City of San Diego, at the time and by the vote above stated. ALLEN H. WRIGHT City Clerk of the City of San Diego, California, and Ex-Officio (SEAL) Clerk of the Common Council of the City of San Diego. By CLARK M. FOOTE, JR., Deputy. RESOLUTION OF AWARD NO. 43959 ALLEY IN BLOCK 1, MOUNTAIN VIEW AND BLOCK 16, FAIR-MOUNT ADDITION TO CITY HEIGHTS, WIGHTMAN STREET AND

UNIVERSITY AVENUE.

RESOLVED, that the Common Council of the City of San Diego, California, having in open session on the 19th day of December, 1927, opened, examined and publicly declared all sealed proposlas or bids for the following work to be done and improvement to be made in said City, to-wit:

All the Street work and improvement described in Resolution of Intention No. 42958, adopted by the Common council, September 19, 1927, and on file in the Office of the City Clerk

of said City, for the grading, paving and otherwise improving of the ALLEY IN BLOCK 1. MOUN-TAIN VIEW AND BLOCK 16, FAIRMOUNT ADDITION TO CITY HEIGHTS, WIGHTMAN STREET and UNIVERSITY AVENUE, in said City, within the limits and as particularly described in said Resolution of Intention. For a particular description of the work reference is hereby made to said Resolution of Intention. The costs and expenses of said work and improvement are to be assessed upon the district which is more particularly described in said Resolution of Intention. The said Common Council determined that serial bonds extending over a period of nine years from the second day of January next succeeding the fifteenth day of the next November following their date, bearing interest at the rate of seven per cent. per annum, shall be issued to represent assessments of twenty-five dollars or more for the expenses of said work and improvement, as provided by the Improvement Act of 1911, and amendments thereto. For further particulars, reference is hereby made to said Resolution of Intention. Said Common Council hereby rejects all of said proposals orbids, except the next herein mentioned, and hereby awards the contract for said work or improvement to the lowest, regular, responsible bidder, to-wit: To LAKESIDE CONSTRUCTION CO. at the prices named in its bid, for said work, on file in the Office of the Clerk of said City of San Diego, to-wit: The City Clerk of said City is hereby directed to cause a notice of this award to be published twice in the Evening Tribune, a daily newspaper published and circulated in said City, and hereby designated for that purpose by said Common Council. Passed and adopted by the said Common Council of the said City of San Diego, California, this 27th day of December, 1927, by the following vote, towwit: AYES-Councilmen Bruschi, Dowell, Maire, McMullen and Seifert NOES-None ABSENT-None HARRY C. CLARK President of the Common Council of the City of San Diego, California. I HEREBY CERTIFY that the above and foregoing Resolution of Award was passed by the Common Council of the said City of San Diego, at the time and by the vote above stated: ALLEN H. WRIGHT City Clerk of the City of San Diego, California, and Ex-Officio (SEAL) Clerk of the Common Council of the City of San Diego. by CLARK M. FOOTE, JR., Deputy. RESOLUTION OF AWARD NO. 43960 49TH STREET. RESOLVED, that the Common Council of the City of San Diego, California, having in open session on the 19th day of December, 1927, opened, examined and publicly declared all sealed proposals or bids for the following work to be done and improvement to be made in said City, to-wit: All the Street work and improvement described in Resolution of Intention No. 43336. adopted by the Common Council, October 24, 1927, and on file in the Office of the City Clerk of said City, for the paving and otherwise improving of 49TH STREET, in said City, within the limits and as particularly described in said Resolution of Intention. For a particular description of the work reference is hereby made to said Resolution of Intention. The costs and expenses of said work and improvement are to be assessed upon the district which is more particularly described in said Resolution of Intention. The said Common Council determined that serial bonds extending over a period of nine years from the second day of January next succeeding the fifteenth day of the next November following their date, bearing interest at the rate of seven per cent. per annum, shall be issued to represent assessments of twenty-five dollars or more for the expenses of said work and improvement, as provided by the Improvement Act of 1911, and amendments thereto. For further particulars, reference is hereby made to said Resolution of Intention. Said Common Council hereby rejects all of said proposals or bids, except the next herein mentioned, and hereby awards the contract for said work or improvement to the lowest. regular, responsible bidder, to-wit: To G. R. DALEY at the prices named in his bid, for said work, on file in the Office of the Clerk of said City of San Diego, to-wit: 0:159 The City Clerk of said City is hereby directed to cause a notice of this award to be published twice in the Evening Tribune, a daily newspaper published and circulated in said City, and hereby designated for that purpose by said Common Council. Passed and adopted by the said Common Council of the said City of San Diego. California, this 27th day of December, 1927, by the following vote, to-wit: AYES-Councilmen Bruschi, Dowell, Maire, McMullen and Seifert NOES-None ABSENT-None HARRY C. CLARK President of the Common Council of the City of San Diego, California. I HEREBY CERTIFY that the above and foregoing Resolution of Award was passed by the Common Council of the said City of San Diego, at the time and by the vote above stated. ALLEN H. WRIGHT City Clerk of the City of San Diego, California, and Ex-Officio Clerk of the Common Council of the City of San Diego. (SEAL) By CLARK M. FOOTE, JR., Deputy.

RESOLUTION ORDERING WORK NO. 43961 BOUNDARY STREET, 33RD STREET, DWIGHT STREET, FELTON STREET, MYRTLE AVENUE, WIGHTMAN STREET, LANDIS STREET, UPAS STREET, GREGORY STREET, THORN STREET, MCKINLEY STREET, NILE STREET, VANCOUVER AVENUE, BOWDITCH PLACE, COOPER AVENUE, HALLER STREET, REDWOOD STREET, QUINCE STREET, OLIVE STREET, WABASH AVENUE, ALLEYS IN BLOCKS 57, 58, 60 and 61, PARK VILLAS, ALLEY IN BLOCK D, ALTA-DENA, ÁLLEYS IN BLOCKS 2, 3, 4, 5, 6, 7, 14, 15, 16, 17, 18, 19, 20, 21 and 22, as SHOWN ON THE AMENDED MAP OF CITY HEIGHTS, PUBLIC RIGHTS-OF-WAY AND UNNAMED PUBLIC WAYS.

RESOLVED, by the Common Council of the City of San Diego, California, that the public interest and convenience require the work hereinafter described to be done, and therefore the said Common Council hereby orders the following work to be done and improvement to be made in said City, to-wit:

All the Street work and improvement described in Resolution of Intention No. 43638. adopted by the Common Council, November 21, 1927, and on file in the Office of the City Clerk of said City, for the grading, paving and otherwise improving of BOUNDARY STREET, 33RD STREET DWIGHT STREET, FELTON STREET, MYRTLE AVENUE, WIGHTMAN STREET, LANDIS STREET, UPAS STREET, GREGORY STREET, THORN STREET, MCKINLEY STREET, NILE STREET, VANCOUVER AVENUÉ, BOWDITCH PLACE, COOPER AVENUE, HALLER STREET, REDWOOD STREET, QUINCE STREET, OLIVE STREET, WABASH AVENUE, ALLEYS IN BLOCKS 57, 58, 60 AND 61, PARK VILLAS, ALLEY IN BLOCK D, ALTADENA, ALLEYS IN BLOCKS 2, 3, 4, 5, 6, 7, 14, 15, 16, 17, 18, 19, 20, 21 AND 22, as shown on the Amended Map of City Heights, PUBLIC RIGHTS-OF-WAY and UNNAMED PUBLIC WAYS, in said City, within the limits and as particularly described in said Resolution of Intention.

For a particular description of the work reference is hereby made to said Resolution of Intention.

The costs and expenses of said work and improvement are to be assessed upon the district which is more particularly described in said Resolution of Intention.

The said Common Council determined that serial bonds extending over a period of nine years from the second day of January next succeeding the fifteenth day of the next November following their date, bearing interest at the rate of seven per cent. per annum, shall be issued to represent assessments of twenty-five dollars or more for the expenses of said work and improvement, as provided by the Improvement Act of 1911, and amendments thereto.

For further particulars, reference is hereby made to said Resolution of Intention. The City Clerk of said City is hereby directed to post conspicuously for five (5) days, on or near the Council Chamber Door of the said Common Council, in the manner and form required by law, a notice with specifications inviting sealed proposals or bids for doing the work ordered; and said Clerk is hereby directed to publish twice in the Evening Tribune, a daily newspaper published and circulated in said City, and hereby designated for that purpose

by said Common Council a notice inviting such proposals for doing the said work, and referring to the specifications posted or on file. Passed and adopted by the Common Council of the said City of San Diego, California, this 27th day of December, 1927, by the following vote, to-wit: AYES-Councilmen Bruschi, Dowell, Maire, McMullen and Seifert

NOES-None ABSENT-None

HARRY C. CLARK President of the Common Council of the City of San Diego, California. I HEREBY CERTIFY that the above and foregoing Resolution Ordering Work was passed by the Common Council of the said City of San Diego, at the time and by the vote above stated. ALLEN H. WRIGHT City Clerk of the City of San Diego, California, and Ex-Officio Clerk of the Common Council of the City of San Diego. (SEAL) By CLARK M. FOOTE, JR.,

> RESOLUTION ORDERING WORK NO. 43962 38TH STREET.

RESOLVED, By the Common Council of the City of San Diego, California, that the public interest and convenience require the work hereinafter described to be done, and therefore the said Common Council hereby orders the following work to be done and improvement to be made in said City, to-wit:

All the Street work and improvement described in Resolution of Intention No. 43587 adopted by the Common Council, November 14, 1927, and on file in the Office of the City Clerk of said City, for the paving and otherwise improving of 38TH STREET, in said City, within the limits and as particularly described in said Resolution of Intention.

For a particular description of the work reference is hereby made to said Resolution of Intention.

The costs and expenses of said work and improvement are to be assessed upon the district which is more particularly described in said Resolution of Intention.

The said Common Council determined that serial bonds extending over a period of nine years from the second day of January next succeeding the fifteenth day of the next November following their date, bearing interest at the rate of seven per cent. per annum, shall be issued to represent assessments of twenty-five dollars or more for the expenses of said work and improvement, as provided by the Improvement Act of 1911, and amendments thereto.

For further particulars, reference is hereby made to said Resolution of Intention. The City Clerk of said City is hereby directed to post conspicuously for five (5) days, on or near the Council chamber door of the said Common Council, in the manner and form required by law, a notice with specifications inviting sealed proposals or bids for doing the work ordered; and said Clerk is hereby directed to publish twice in the Evening Tribune, a daily newspaper published and circulated in said City, and hereby designated for that purpose by said Common Council a notice inviting such proposals for doing the said work, and referring to the specifications posted or on file.

Passed and adopted by the Common Council of the said City of San Diego, California. this 27th day of December, 1927, by the following vote, to=wit: AYES-Councilmen Bruschi, Dowell, Maire, McMullen and Seifert NOES-None

ABSENT-None

#### HARRY C. CLARK

President of the Common Council of the City of San Diego, California. I HEREBY CERTIFY that the above and foregoing Resolution ordering Work was passed by the Common Council of the said City of San Diego, at the time and by the vote above stated. ALLEN H. WRIGHT City Clerk of the City of San Diego, California, and Ex-Officio Clerk of the Common Council of the City of San Diego.

(SEAL)

BY CLARK M. FOOTE, JR., Deputy.

Deputy.

RESOLUTION ORDERING WORK NO. 43963 ALLEY IN BLOCK 476, SUBDIVISION OF PART OF THE EAST ONE-HALF OF PUEBLO LOT 1122.

RESOLVED, By the Common Council of the City of San Diego, California, that the public interest and convenience reauire the work hereinafter described to be done, and therefore the said Common Council hereby orders the following work to be done and improvement to be made in said City, to-wit:

All the Street work and improvement described in Resolution of Intention No. 43586, adopted by the Common Council, November 14, 1927, and on file in the Office of the City Clerk of said City, for the grading, paving and otherwise improving of the ALLEY IN BLOCK 476, SUB-DIVISION OF PART OF THE EAST ONE-HALF OF PUEBLO LOT 1122, in said City, within the limits and as particularly described in said Resolution of Intention.

For a particular description of the work reference is hereby made to said Resolution of Intention.

The costs and expenses of said work and improvement are to be assessed upon the district which is more particularly described in said Resolution of Intention.

The said Common Council determined that serial bonds extending over a period of nine years from the second day of January next succeeding the fifteenth day of the next November following their date, bearing interest at the rate of seven per cent. per annum, shall be issued to represent assessments of twenty-five dollars or more for the expenses of said work and improvement, as provided by the Improvement Act of 1911, and amendments thereto.

For further particulars, reference is hereby made to said Resolution of Intention.

The City Clerk of said City is hereby directed to post conspicuously for five (5) days, on or near the Council chamber door of the said Common Council, in the manner and form required by law, a notice with specifications inviting sealed proposals or bids for doing the work ordered; and said Clerk is hereby directed to publish twice in The Evening Tribune, a daily newspaper published and circulated in said City, and hereby designated for that purpose by said Common Council a notice inviting such proposals for doing the said work, and referring to the specifications posted or on file.

Passed and adopted by the Common Council of the said City of San Diego, California, this 27th day of December, 1927, by the following vote, to-wit: AYES-Councilmen Bruschi, Dowell, Maire, McMullen and Seifert NOES-None ABSENT-None

#### HARRY C. CLARK

President of the Common Council of the City of San Diego, California. I HEREBY CERTIFY that the above and foregoing Resolution Ordering Work was passed by the Common Council of the said City of San Diego, at the time and by the vote above stated. ALLEN H. WRIGHT

City Clerk of the City of San Diego, California, and Ex-Officio Clerk of the Common Council of the City of San Diego. By CLARK M. FOOTE, JR.,

Deputy.

RESOLUTION OF INTENTION NO. 43964 SANITARY SEWER SYSTEM IN PORTIONS OF MIDDLETOWN, OLD SAN DIEGO, UNIVERSITY HEIGHTS AND MISSION VALLEY DISTRICTS.

RESOLVED, that it is the intention of the Common Council of the City of San Diego, California, to order the following work to be done and improvement to be made in said City, to-wit:

That a SANITARY SEWER SYSTEM, consisting of cement concrete sewer mains, connections, fittings and appurtenances, cement concrete manholes, connections, fittings and appurtenances, cement concrete dead ends and appurtenances, cement concrete piers and appurtenances, and cast iron sewer mains, connections, fittings and appurtenances be constructed in, over and across portions of the following streets, avenues, alleys, public rights-of-way and Public Property of the City of San Diego, in said City, to-wit:

MARYLAND AVENUE, between the westerly production of the south line of Tyler Avenue and a line drawn parallel to and distant 200 feet southerly from the westerly production of the south line of Tyler Avenue;

BUCHANAN AVENUE, between the easterly production of the northerly line of Hayes Avenue and the southerly production of the easterly line of Massachusetts Street;

NEW JERSEY STREET, between the southeasterly line of Proctor Place produced northeasterly and the northeasterly line of Buchanan Avenue;

MISSION GRADE, between the east line of Pueblo Lot 1118 and the southerly line of Pueblo Lot D;

GOLDEN GATE DRIVE, between the northerly production of the easterly line of Delaware Street and the northerly production of the westerly line of Massachusetts Street;

(SEAL)

MADISON AVENUE, between the northerly production of the easterly line of Massachusetts Street and its westerly termination;

HOFFMAN STREET, between the westerly line of Rhode Island Street and the easterly line of Massachusetts Street;

OKLAHOMA STREET, between the northeasterly line of Buchanan Avenue and the westerly line of Maryland Street;

RHODE ISLAND STREET, between the south line of Madison Avenue and its southwesterly termination;

MASSACHUSETTS STREET, between the northeasterly line of Buchanan Avenue and the southerly line of Golden Gate Drive;

NEW HAMPSHIRE STREET, between the southerly line of Madison Avenue and its southwesterly termination;

ALLEYS IN BLOCKS 31 AND 32 UNIVERSITY HEIGHTS, between the north line of Madison Avenue and the south line of Golden Gate Drive;

ALLEY IN UNIVERSITY HEIGHTS, RESUBDIVISION OF A PORTION OF PUEBLO LOT D AND 1117, lying east of and adjacent to Villa Lots 200 to 208 inclusive in said subdivision, between the south line of Madison Avenue and the north line of Oklahoma Street;

ALLEY IN UNIVERSITY HEIGHTS RESUBDIVISION OF A PORTION OF PUEBLO LOT D AND 1117, lying east of and adjacent to Villa Lots 183 to 190 inclusive, in said subdivision, between the south line of Madison Avenue and the southerly termination of said Alley;

ALLEY IN UNIVERSITY HEIGHTS RESUBDIVISION OF A PORTION OF PUEBLO LOT D AND 1117, 1ying west of and adjacent to Villa Lots 172 to 180 inclusive, and north of and adjacent to Villa Lot 159, in said subdivision, between the south line of Madison Avenue and the east line of Rhode Island Street;

ALLEY IN UNIVERSITY HEIGHTS RESUBDIVISION OF A PORTION OF PUEBLO LOT D AND 1117, lying east of and adjacent to Villa Lots 123 to 132 inclusive, in said subdivision, between the south line of Madison Avenue and the north line of Hoffman Street;

ALLEY IN UNIVERSITY HEIGHTS RESUBDIVISION OF A PORTION OF PUEBLO LOT D AND 1117, 1ying west of and adjacent to Villa Lots 265 to 285 inclusive, in said subdivision, between the southeasterly line of Arch Street and the northeasterly line of Meade Avenue; ARBOR DRIVE, between the west line of Ingalls Street and the west line of Goldfinch Street; BARR AVENUE, between the east line of Goldfinch Street and the west line of Falcon. Street;

FREMONT STREET, between the northerly production of the east line of Lark Street and the east line of Ibis Street produced north;

ARCADIA DRIVE, for its entire length in Avalon Heights;

AVALON DRIVE, for its entire length in Avalon Heights;

COURT WAY, for its entire length in Franklin Court;

FALCON STREET, between the southerly line of Barr Avenue and a line drawn parallel to and distant 75 feet northerly from the northerly line of Barr Avenue;

GOLDFINCH STREET, between a line drawn parallel to and distant 25 feet southerly from the southerly line of Hunter Street and the north line of Florence Heights No. 2 Addition; HAWK STREET, between the north line of Arbor Drive and its northerly termination in

Arcadia Drive; IBIS STREET, between the north line of Montecito Way and the north line of Arbor Drive; JACKDAW STREET, between the north line of Hunter Street and the southerly line of 

1 6 8

Fremont Street;

MONTECITO WAY, between the westerly line of Ingalls Street and the easterly line of Lark Street;

ALLEN IN BLOCK 4, FLORENCE HEIGHTS NO. 2 ADDITION, between the north line of Barr Avenue and the north line of Lot 28, in Block 4, Florence Heights No. 2 Addition produced easterly;

ALLEY IN BLOCK 5, FLORENCE HEIGHTS NO. 2 ADDITION, between the north line of Barr Avenue and the north line of Florence Heights No. 2 Addition;

ARBOR DRIVE, between the northerly productions of the westerly line of Stephens Street and the northerly line of Montecito Way;

PLUMOSA WAY, between the westerly production of the northerly and southerly lines of Lot F, Plumosa Terrace;

RANDOLPH STREET, between the northerly line of Plumosa Way and the easterly production of the northerly line of Lot 1, Randolph Terrace;

HUNTER STREET, between the northerly production of the easterly line of Palmetto Way and the northerly production of the westerly line of Lot 1, Block 1, North Florence Heights;

CAMINO DEL RIO, between the northeasterly line of Old San Diego and the easterly line of Pueblo Lot 1120;

AMPUDIA STREET, between the southwesterly line of Cherry Street and the northeasterly line of Pine Street;

ARISTA STREET, between the southwesterly line of Cherry Street and the northeasterly line of Pine Street;

PINE STREET, between the southwesterly production of the southeasterly line of Arista Street and the southeasterly line of Smith Street;

CONDE STREET, between the northeasterly line of Old San Diego and a line drawn parallel to and distant 300 feet southwesterly from the southeasterly production of the southwesterly line of Fort Stockton Drive;

CHERRY STREET, between the northwesterly line of Harney Street and the northwesterly line of Conde Street;

FORT STOCKTON DRIVE, between the southwesterly production of the northwesterly line of Twiggs Street and the southwesterly production of the southeasterly line of Mason Street;

ARISTA DRIVE, between the northeasterly line of Hickory Street and the northwesterly prolongation of the northeasterly line of Lot 5, Block 503, Presidio Ridge;

ARISTA COURT, for its entire length in Presidio Ridge; HARNEY STREET, between the southwesterly line of Cherry Street and a line drawn parallel to and distant 120 feet southwesterly from the southwesterly line of Fort Stockton Drive;

MASON STREET, between the northwesterly productions of the northeasterly and south-westerly lines of Lot 1, Block 445, Old San Diego;

SMITH STREET, between the southwesterly line of Pine Street and a line drawn parallel to and distant 170 feet southwesterly from the southwesterly line of Pine Street;

JACKSON STREET, between the southwesterly line of Pine Street and a line drawn parallel to and distant 300 feet southwesterly from the southwesterly line of Pine Street;

AMPUDIA STREET, between the northeasterly line of Sunset Boulevard and the northwest erly production of the southwesterly line of Whitman Street;

SUNSET BOULEVARD, between the southwesterly production of the northwesterly line of Hortensia Street and the northwesterly line of Rosecrans Street;

TWIGGS STREET, between the southwesterly line of Sunset Boulevard and the northeasterly line of Jefferson Street;

TWIGGS STREET, between the northeasterly line of Pine Street and a line drawn parall to and distant 50 feet northeasterly from the northeasterly line of Pine Street; ROSECRANS STREET, between the southwesterly line of Hickory Street and the northeasterly line of Whitman Street; WHITMAN STREET, between the northwesterly line of Wallace Street and the southeasterly line of Gaines Street; CHESTNUT STREET, between the southeasterly line of Rosecrans Street and a line drawn parallel to and distant 350 feet southeasterly from the southeasterly line of Taylor Street; TAYLOR STREET, between the southeasterly production of the southwesterly line of Fort Stockton Drive and its southwesterly termination in Rosecrans Street; WALLACE STREET, between the southeasterly production of the northeasterly line of Whitman Street and the northeasterly line of Juan Street; WALLACE STREET, Between the southwesterly line of San Diego Avenue and the northeasterly line of Congress Street; MASON STREET, between the southwesterly line of Juan Street and the northeasterly line of Calhoun Street; MASON STREET, between the southwesterly line of San Diego Avenue and the northeasterly line of Jefferson Street; UNNAMED PUBLIC WAY IN BLOCK 455, OLD SAN DIEGO, for its entire length; SMITH STREET, between the southwesterly line of Congress Street and the northeasterly line of the Atchison, Topeka and Santa Fe Railway right-of-way; JUAN STREET, between the northwesterly line of Rosecrans Street and the northwesterly line of Twiggs Street; CALHOUN STREET, between the southeasterly line of Taylor Street and the northwesterly line of Twiggs Street; SAN DIEGO AVENUE, between the northeasterly production of the northwesterly line of Wallace Street and the northwesterly line of Witherby Street; CONGRESS STREET, between the southwesterly production of the northwesterly line of Wallace Street and the northwesterly line of Hortensia Street;

JEFFERSON STREET, between the southwesterly production of the southeasterly line of Mason Street and the northwesterly line of Trias Street; WHITMAN STREET, between the southwesterly production of the southeasterly line of Hortensia Street and the northwesterly line of Witherby Street; JUAN STREET, between the southwesterly production of the northwesterly line of Long View Manor and a line drawn parallel to and distant 50 feet northwesterly from the southwesterly production of the northwesterly line of Long View Manor; GUY STREET, between the southeasterly line of Hortensia Street and the northwesterly line of Witherby Street; MOORE STREET, between the northwesterly line of Conde Street and the northwesterly line of Trias Street; HARNEY STREET, between the southwesterly line of Sunset Boulevard and a line drawn parallel to and distant 350 feet southwesterly from the southwesterly line of Jefferson Street; CONDE STREET, between the southwesterly line of Moore Street and its northeasterly termination between Blocks 480 and 491, Old San Diego; ARISTA STREET, between the northeasterly line of Moore Street and its northeasterly termination between Blocks 491 and 508. Old San Diego; AMPUDIA STREET, between the southwesterly line of Hancock Street and the southwesterly line of San Diego Avenue; TRIAS STREET, between the southwesterly line of Hancock Street and the southwesterly line of San Diego Avenue; HORTENSIA STREET, between the northeasterly line of Hancock Street and the southwesterly line of Juan Street; HORTENSIA STREET, between the northeasterly line of Sunset Boulevard and the southeasterly line of Whitman Street; WITHERBY STREET, between the southeasterly production of the northeasterly line of Hancock Street and the northwesterly production of the northeasterly line of Linwood Street; COUTS STREET, between the northeasterly line of Kurtz Street and the southwesterly line of Hancock Street; LINWOOD STREET, between the southeasterly line of Witherby Street and the northwesterly line of Bandini Street; COLUMBIA STREET, between the southeasterly line of Witherby Street and a line drawn parallel to and distant 150 feet southeasterly from the southeasterly line of Bandini Street; CONGRESS STREET, between the southeasterly line of Witherby Street and the southwesterly production of the northwesterly line of Couts Street; LA JOLLA AVENUE, between the southeasterly line of Witherby Street and the northwesterly line of Bandini Street; HANCOCK STREET, between the northwesterly line of Ampudia Street and the northwesterly line of Harasthy Street; KURTZ STREET, between the southeasterly line of Witherby Street and the southeasterly line of Bean Street; WEST ATLANTIC STREET, between the southeasterly line of Harasthy Street and the southwesterly production of the northwesterly line of Bean Street; BARNETT AVENUE, between the northwesterly line of Witherby Street and the northeasterly line of Hancock Street; BANDINI STREET, between the northeasterly line of West Atlantic Street and the southwesterly line of Kurtz Street; NOELL STREET, between the northeasterly line of Hancock Street and the southwesterly line of Moore Street; CLAYTON STREET, between the northeasterly line of West Atlantic Street and the south westerly line of Kurtz Street; EMORY STREET, between the northeasterly line of West Atlantic Street and the southwesterly line of Kurtz Street; PUBLIC RIGHTS-OF-WAY over Villa Lots 92, 147, 148, 181, 182, 222, 223, 224, 225, 226, 227, 228, 229, 230, 231, 232, 233, 234, 235, 244, 245, 246, 298, 299, 309, 331, 332, 333, 334, 335, 336, 337, 338, 342, 343, 344, 345, 346, 347, 361 and 362, University Heights Resubdivision of a Bortion of Pueblo Lot D and 1117; PUBLIC RIGHT-OF-WAY over Lots 1 and 2, Track 1350; PUBLIC RIGHT-OF-WAY over Pueblo Lot 1118; PUBLIC RIGHT-OF-WAY over Pueblo Lot 1119; PUBLIC RIGHTS-OF-WAY over Lots 13, 14, 15, 16, 18, 19 and A, Randolph Terrace; PUBLIC RIGHT-OF-WAY over Lot 5, Franklin Court; PUBLIC RIGHT-OF-WAY over a portion of the ALLEY IN AVALON HEIGHTS closed to public use, lying between Lots 4 and 5, said Avalon Heights; PUBLIC RIGHTS-OF-WAY over Lots A, B, 5, 6, 18, 21, 31, 32, 33, 34, 38, 39 and 40, AVALON HEIGHTS: PUBLIC RIGHTS-OF-WAY over Lots 18, 19, 20, 21, 22, 23, 24, 25, 26, 27, 28, 29 and 30 Block 3, Florence Heights No. 2 Addition;

PUBLIC RIGHTS-OF-WAY over Lot 28, Block 4, Florence Heights No. 2 Addition;
PUBLIC RIGHTS-OF-WAY over lots 1 and 2, Block 5, Florence Heights No. 2 Addition;
PUBLIC RIGHTS-OF-WAY over Lots 1, 2, 3, 4, 5, 6, 7, 8, 9, 10, 13, 14 and 15, Block
2, Arnold and Choate's Pueblo Lot B Addition;
PUBLIC RIGHT-OF-WAY over a portion of Hunter Street closed to public use, lying be-
tween 2 and 19, Arnold and Choate's Pueblo Lot B Additton;
PUBLIC RIGHTS-OF-WAY over Lots 1, 2, 3, 4, 5, 6, 7, 8, 9, 10, 17, 18, 19, 20, 21, 22,
23, 24, Block 6, Arnold and Choate's Pueblo Lot B Addition;
PUBLIC RIGHTS-OF-WAY over Lots 6, 7, 8, 9, 10, 11, 12, 19, 20, 21, 22, 23 and 24, in
Block 7, Arnold and Choate's Pueblo Lot B Addition;
PUBLIC RIGHTS-OF-WAY over Lots 9, 10, 11, 12, 16, 17, 18, 19, 20, 21, 22, 23 and 24,
Block 15, Arnold and Choate's Pueblo Lot B Addition;
PUBLIC RIGHTS-OF-WAY over Lots 13, 14, 15, 16, 17, 18,219, 20, 21, 22, 23 and 24,
Block 19, Arnold and Choate's Pueblo Lot B Addition;
PUBLIC RIGHT-OF-WAY over a portion of Arbor Drive closed to public use, lying between
Blocks 19 and 22, Arnold and Choate's Pueblo Lot B Addition;
PUBLIC RIGHT-OF-WAY over a portion of the intersection of Arbor Dirve with Ingalls
Street. closed to public use;
PUBLIC RIGHTS-OF-WAY over Lots 13, 14, 15, 16, 17, 18, 19, 20, 21, 22, 23 and 24,
Block 22, Arnold and Choate's Pueblo Lot B Addition;
PUBLIC RIGHT-OF-WAY over a portion of Hunter Street closed to public use, lying be-
tween Lot 1, North Florence Heights and Lot 1, Block 1, North Florence Heights;
PUBLIC RIGHT-OF-WAY over portions of Lots 1 and 2. North Florence Heights;
PUBLIC RIGHTS-OF-WAY over Lots A, B, C, D, E, F, H and I, Plumosa Terrace;
PUBLIC RIGHTS-OF-WAY over a portion of Lot 12, Block 2, North Florence Heights, in-
clusive of a portion of Hunter Street closed, adjoining said lot on the north;
person of a person of another below denote, adjoining bala for on the horten,

PUBLIC RIGHTS-OF-WAY over a portion of Lot 11, Block 2, North Florence Heights, inclusive of a portion of Stephens Street closed, adjoining said lot on the west; PUBLIC RIGHTS-OF-WAY over portion of Villa Lot 54, Mission Hills, inclusive of a portion of Arbor Drive closed, adjoining said portion of said lot on the east; PUBLIC RIGHTS-OF-WAY over portions of Villa Lots 55, 56, 57, 58 and 59, Mission Hills; PUBLIC RIGHTS OF-Way over portions of Pueblo Lot 1120; PUBLIC RIGHTS-OF-WAY over a portion of Villa Lot 1, Mission Hills, inclusive of a portion of Pine Street closed, adjoining said portion of said lot on the southwest; PUBLIC RIGHTS-OF-WAY over Villa Lots 1, 2, 3 and 4, Mission Hills No. 2; PUBLIC RIGHT-OF-WAY over Lot 3, Block 528, Old San Diego, inclusive of a portion of Hortensia Street closed, adjoining said lot on the southeast; PUBLIC RIGHT-OF-WAY over a portion of Hortensia Street closed to public use, between the southeasterly production of the northeasterly line of Lot 4, Block 528, Old San Diego, and the southeasterly production of the northeasterly line of Lot 4, Block 529, Old San Diego; PUBLIC RIGHT-OF-WAY over a portion of Cherry Street closed to public use, lying between Blocks 528 and 529, Old San Diego; PUBLIC RIGHTS-OF-WAY over Lots 1, 2, and 3, Block 501, Old San Diego; PUBLIC RIGHTS-OF-WAY over Lots 26, 27, 28, 29 and 30, Presidio Ridge; PUBLIC RIGHTS-OF-WAY over Lot 22, Presidio Ridge; PUBLIC RIGHT-OF-WAY over a closed portion of the intersection of Hickory Street with Conde Street, lying northwesterly of and adjacent to Lot 15, Presidio Ridge; PUBLIC RIGHTS-OF-WAY over Lots 4 and 5, Block D, Presidio Hills; PUBLIC RIGHTS-OF-WAY over Lots 2 and 3, Block 475, Old San Diego; PUBLIC RIGHTS-OF-WAY over Lot 3, Block 468, Old San Diego; PUBLIC RIGHTS-OF-WAY over Lot 2, Block 468, Old San Diego; PUBLIC RIGHTS-OF-WAY over Lot 2, Block 468, Old San Diego, inclusive of a portion of Twiggs Street closed, adjoining said lot on the northwest: PUBLIC RIGHTS-OF-WAY over portion of the intersection of Mason Street with Fort Stockton Drive, closed to public use; PUBLIC RIGHES-OF-WAY over Lots 1, 3 and 4, Block 472, Old San Diego; PUBLIC RIGHES-OF-WAY over Lots 1, 2 and 3, Block 470, Old San Diego; PUBLIC RIGHT-OF-WAY over Lots 1 and 4, Block 444, Old San Diego; PUBLIC RIGHT-OF-WAY over Lots 1 and 4, Block 420, Old San Diego; PUBLIC RIGHTS-OF-WAY over Lots 2 and 3, Block 414, Old San Diego; inclusive of a portion of Fort Stockton Drive, closed, adjoining said lot on the northeast; PUBLIC RIGHT-OF-WAY over portions of Twiggs Street closed, lying northwesterly of and adjacent to lots 1 and 2, Block 465, Old San Diego; PUBLIC RIGHT-OF-WAY over Lot 1, Block 464, Old San Diego; PUBLIC RIGHT-OF-WAY over Lot 1, Block 479, Old San Diego; PUBLIC RIGHT-OF-WAY over Lot 4, Block 479, Old San Diego; PUBLIC RIGHT-OF-WAY over Lot 4, Block 479, Old San Diego; Conde Street closed, adjoining said lot on the southeast; PUBLIC RIGHT-OF-WAY over Lot 1, Block 492, Old San Diego, inclusive of a portion of Conde Street closed, adjoining said lot on the northwest; PUBLIC RIGHT-OF-WAY over a portion of Ampudia Street closed to public use, lying between Blocks 507 and 520, Old San Diego; PUBLIC RIGHT-OF-WAY over a portion of Lot 4, Block 492, Old San Diego, inclusive of a portion of Arista Street closed, adjoining said lot on the southeast; PUBLIC RIGHT-OF-WAY over a portion of Arista Street closed to public use, lying southeasterly of and adjacent to Lot 3, Block 492, Old San Diego; PUBLIC RIGHT-OF-WAY over Lots 1 and 2, Block 507, Old San Diego, inclusive of a portion of Arista Street closed, adjoining said lots on the northwest; PUBLIC RIGHTS-OF-WAY over Lot 3, Block 507, Old San Diego; PUBLIC RIGHT-Of-WAY over Lot 2, Block 407, Old San Diego, inclusive of a portion of Taylor Street closed, adjoining said lot on the northwest; PUBLIC RIGHT-OF-WAY over Lot 1, Block 407, Old San Diego; PUBLIC RIGHT-OF-WAY over Lot 4, Block 407, Old San Diego, inclusive of a portion of Congress Street closed, adjoining said lot on the southwest; PUBLIC RIGHT-OF-WAY over Lot 2, Block 428, Old San Diego, inclusive of a portion of Congress Street closed, adjoining said lot on the northeast; PUBLIC RIGHT-OF-WAY over Lot 3, Block 428, Old San Diego; PUBLIC RIGHT-OF-WAY over Lot 4, Block 428, Old San Diego, inclusive of a portion of Smith Street closed, adjoining said lot on the southeast; PUBLIC RIGHT-OF-WAY over Lot 1, Block 435, Old San Diego, inclusive of a portion of Smith Street closed, adjoining said lot on the northwest; PUBLIC RIGHT-OF-WAY over a portion of Jefferson Street closed to public use, lying between Blocks 435 and 434. Old San Diego; PUBLIC RIGHT-OF-WAY over Lot 3, Block 434, Old San Diego, inclusive of a portion of Mason Street closed, adjoining said lot on the southeast; PUBLIC RIGHT-OF-WAY over Lot 2, Block 455, Old San Diego, inclusive of a portion of Mason Street closed, adjoining said lot on the northwest; PUBLIC RIGHT-OF-WAY over Lot 4, Block 455, Old San Diego, inclusive of a portion of Twiggs Street closed, adjoining said lot on the southeast; PUBLIC RIGHT-OF-WAY over Lot 1, Block 455, Old San Diego; PUBLIC RIGHT-OF-WAY over Lot 1, Block 460, Old San Diego, inclusive of a portion of Twiggs Street closed, adjoining said lot on the northwest; PUBLIC RIGHT-OF-WAY over Lot 4, Block 460, Old San Diego, inclusive of a portion of Moore Street closed, adjoining said lot on the southwest; PUBLIC RIGHT-OF-WAY over Lot 2, Block 484, Old San Diego, inclusive of a portion of Moore Street closed, adjoining said lot on the northeast; PUBLIC RIGHT-OF-WAY over Lot 3, Block 484, Old San Diego, inclusive of a portion of Conde Street closed, adjoining said lot on the southeast; PUBLIC RIGHT-OF-WAY over Lot 2, Block 487, Old San Diego, inclusive of a portion of Conde Street closed, adjoining said lot on the northwest; PUBLIC RIGHT-OF-WAY over Lot 3, Block 487, Old San Diego; PUBLIC RIGHT-OF-WAY over Lot 4, Block 487, Old San Diego, inclusive of a portion of Arista Street closed, adjoining said lot on the southeast; PUBLIC RIGHT-OF-WAY over Lot 1, Block 512, Old San Diego, inclusive of a portion of Arista Street closed, adjoining said lot on the northwest; PUBLIC RIGHT-OF-WAY over Lot 4, Block 512, Old San Diego, inclusive of a portion of Hancock Street closed, adjoining said lot on the southwest; PUBLIC RIGHT-OF-WAY over Lot 2, Block 514, Old San Diego; PUBLIC RIGHT-OF-WAY over Lot 3, Block 514, Old San Diego, inclusive of a portion of Trias Street closed, adjoining said lot on the southeast; PUBLIC RIGHT-OF-WAY over Lot 2, Block 541, Old San Diego, inclusive of a portion of Trias Street closed, adjoining said lot on the northwest; PUBLIC RIGHT-OF-WAY over Lot 2, Block 541, Old San Diego, inclusive of a portion of Trias Street closed, adjoining said lot on the northwest; PUBLIC RIGHT-OF-WAY over Lots 1, 3 and 4. Block 541, Old San Diego; PUBLIC RIGHT-OF-WAY over Lots 1, 3 and 4, Block 541, Old San Diego; PUBLIC RIGHT-OF-WAY over portion of HORTENSIA STREET closed to public use, lying between Blocks 541 and 542, Old San Diego;

PUBLIC RIGHT-OF-WAY over a portion of KURTZ STREET closed to public use, lying between the northeasterly production of the northwesterly line of Pueblo Lot 326 and the north westerly line of Witherby Street; PUBLIC RIGHT-OF-WAY over Pueblo Lot 326; PUBLIC RIGHT-OF-WAY over Lot 13, Aloha Court; PUBLIC RIGHTS-OF-WAY over Lots M and J, Fremont Heights; PUBLIC RIGHT-OF-WAY over Lots 7 and 11, Longview Manor; PUBLIC RIGHT-OF-WAY over a portion of TRIAS STREET closed to public use, lying between Block 520. Old San Diego and Longview Manor; PUBLIC RIGHT-OF-WAY over Lots 2 and 3, Block 520, Old San Diego; PUBLIC RIGHT-OF-WAY over a portion of Trias Street closed to public use, lying between Block 519 Old San Diego and Block 536 Old San Diego; PUBLIC RIGHTS-OF-WAY over portion of Ampudia Street closed to public use, lying between Blocks 508 and 519 Old San Diego; PUBLIC RIGHT-OF-WAY over portions of Arista Street closed to public use. lying between Blocks 491 and 508, 01d San Diego; PUBLIC RIGHT-OF-WAY over portions of Conde Street closed to public use, lying between Blocks 480 and 491 Old San Diego; PUBLIC RIGHTS-OF-WAY over Lots 1 and 4, Block 537, Old San Diego; PUBLIC RIGHTS-OF-WAY over Lots 1, 2 and 4, Block 546, Old San Diego; PUBLIC RIGHTS-OF-WAY over Lots 1, 2, 3, 4, 5, 6, 7, 8, 9, 10 and 11, Block 226, Middletown; PUBLIC RIGHT-OF-WAY over Lot 3, Block 420, Old San Diego; PUBLIC RIGHT-OF-WAY over Lots 1, 2, 3 and 4, Block 440, Old San Diego; PUBLIC RIGHT-OF-WAY over Lot 2, Block 446, Old San Diego; PUBLIC RIGHT-OF-WAY over Lot 3, Block 446, Old San Diego, inclusive of a portion of Twiggs Street closed, adjoining said lot on the southeast; PUBLIC RIGHT-OF-WAY over a portion of Arista Street closed to public use, lying between Presidio Ridge and Block 497, Old San Diego; PUBLIC RIGHT-OF-WAY over a portion of Fort Stockton Drive closed to public use, lying between Presidio Ridge and Block 497, Old San Diego; PUBLIC RIGHT-OF-WAY over Lot 2, Block 499, Old San Diego; PUBLIC RIGHT-OF-WAY over Lot 4, Block 464, Old San Diego; PUBLIC RIGHT-OF-WAY over a portion of Arista Street closed to public use, lying between Blocks 493 and 506, Old San Diego. All of the said work hereinbefore generally described shall be constructed in the manner, at the locations, within the limits, of the materials, and of the dimensions as shown upon and in accordance with the plans, profiles, drawings, typical cross-sections and specifications therefor contained in Document No. 217059, on file in the Office of the City Clerk of said City, and copies of which are on file in the Office of the City Engineer of said City, and by this reference thereto all said plans, profiles, drawings, typical cross-sections and specifications are made a part hereof. The said Common Council hereby determines and declares that serial bonds shall be issued to represent each assessment of twenty-five dollars or more remaining unpaid after the full expiration of thirty days from the date of the warrant, to represent the expenses of said work and improvement. Said serial bonds shall extend over a period of nine years from the second day of January next succeeding the fifteenth day of the next November following their date, and an even annual proportion of the principal sum thereof shall be payable by coupon on the second day of January every year after the fifteenth day of the next November following their date until the whole is paid. Said bonds shall bear interest at the rate of seven per cent. per annum, interest payable semi-annually by coupon, on all sums unpaid until the whole of said principal and interest are paid. Said bonds shall be issued and the principal and interest thereof shall be paid under and in pursuance of the Improvement Act of 1911, and amendments thereto. That the contemplated work and improvement hereinbefore mentioned is in the opinion of said Common Council of more than local and ordinary public benefit, and the expenses of

of said Common Council of more than local and ordinary public benefit, and the expenses of such work and improvement are made chargeable upon the district hereinafter described, and said Common Council does hereby declare said district to be the district benefited by said work and improvement, and to be assessed to pay the costs and expenses thereof. Said district is described as follows, to-wit: All that real property in the said City of San Diego included within the exterior boundary lines of said district, as shown upon that certain plat No. 692, indicating the exterior boundary lines of such district, which plat, approved by the Common Council, is on file in the Office of the City Engineer of said City; excepting therefrom all public streets, roads, alleys, avenues and highways. Reference is hereby made to said plat for a particular description of such district.

NOTICE IS HEREBY GIVEN, that on Monday, the 23rd day of January, 1928, at 10:00 o'clock A.M., in the Council Chamber of the City Hall of said The City of San Diego, any and all persons having any objections to the proposed work or improvement may appear before

said Common Council and show cause why said proposed improvement should not be carried out in accordance with this Resolution.

That the Clerk of said City be, and he is hereby directed to cause this Resolution of Intention to be published twice in the Evening Tribune, a daily newspaper published and circulated in said City, and hereby designated for that purpose by the Common Council. That the Street Superintendent of said City shall, after the adoption of this re-

That the Street Superintendent of said City shall, after the adoption of this resolution of intention, cause to be conspicuously posted along the line of said contemplated work or improvement, at not more than three hundred feet in distance apart, but not less than three in all, notices of the passage of this resolution of intention, and when the work to be done is only upon an entire crossing or intersection, or any part thereof, he shall cause such notices to be conspicuously posted in front of each quarter block or irregular block liable to be assessed, and when the work is chargeable upon a district, he shall cause such notices to be conspicuously posted upon all open streets within such district at not more than three hundred feet in distance apart on each Street so posted; all in the time, form and manner required by law; and thereupon said Superintendent of Streets shall cause to be filed in the Office of the City Clerk of said City, an affidavit showing the posting of said notices of improvement.

The common council does not deem it advisable that the Clerk mail copies of the Notice of Improvement to owners or reputed owners, and he is not required to mail the same.

All of the herein proposed work shall be done in pursuance of an Act of the Legislature of the State of California, designated as the "Improvement Act of 1911", approved April 7, 1911, and amendments thereto.

Passed and adopted by the said Common Council of the said City of San Diego, California, this 27th day of December, 1927, by the following vote, to-wit: AYES-Councilmen Bruschi, Dowell, Maire, McMullen and Seifert NOES-None

ABSENT-None

HARRY C. CLARK

President of the Common Council of the City of San Diego, California.

I HEREBY CERTIFY that the above and foregoing Resolution of Intention was passed by the Common Council of the said City of San Diego, at the time and by the vote above stated. ALLEN H. WRIGHT

(SEAL)

City Clerk of the City of San Diego, California, and Ex-Officio Clerk of the Common Council of the City of San Diego. By CLARK M. FOOTE, JR.,

Deputy.

### RESOLUTION ORDERING IMPROVEMENT NO. 43965 LA JOLLA LIGHTING DISTRICT NO. 1.

RESOLVED by the Common Council of the City of San Diego, California, that the public interest and convenience of said City require, that the following improvement be made within said City, and therefore the said Common Council hereby orders the said following improvement to be made, to-wit:

The furnishing of electric current for the lighting of LA JOLLA BOULEVARD, between the northerly line of Genter Street produced west and the southerly line of Prospect Street; of PROSPECT STREET, between the westerly line of La Jolla Boulevard and the termination of said Prospect Street in Prospect Place; of PROSECT PLACE, between the termination of Prospect Street in Prospect Place and a line 2.5 feet southerly from the southerly line of Torrey Road; of GIRARD AVENUE, between the northerly line of Silverado Street and the southerly line of Prospect Street; of WALL STREET, between the easterly line of Girard Avenue and the westerly line of Ivanhoe Avenue; and of HERSCHEL AVENUE, between the southerly line of Prospect Street and the northerly line of Silverado Street, all in the City of San Diego, California; together with the maintenance of the posts, wires, conduits and lamps on the said La Jolla Boulevard, Prospect Street, Prospect Place, Girard Avenue, Wall Street and Herschel Avenue, within the limits above mentioned. Such furnishing of electric current and such maintenance of appliances shall be for the period beginning on the 1st day of January, 1928, and ending on the 31st day of December, 1928.

All of said work shall be done strictly in accordance with the plans and specifications contained in the report of the City Engineer of said City, being Document entitled: "Engineer's Report on La Jolla Lighting District No. 1", filed November 16, 1927, in the Office of the City Clerk of said City.

AND BE IT FURTHER RESOLVED that said Common Council declares, and said Common Council does hereby declare, that on the 19th day of December, 1927, said Common Council did by Resolution No. 43902 confirm the proposed assessment of the total amount of the costs and expenses of said proposed improvement, heretofore made and filed with the Clerk of said Common Council by the City Engineer of said City, and which said proposed assessment is contained in Document entitled: "Engineer's Report on La Jolla Lighting District No. 1", on file in the Office of said City Clerk; and adopted as a whole the report of said City Engineer, as contained in said Document.

AND BE IT FURTHER RESOLVED that the said Assessment is hereby levied upon the respective subdivisions of land in the assessment district, more particularly described in said Assessment and report, and the diagram attached thereto, and made a part thereof.

That the Clerk of said City of San Diego is hereby directed to transmit to the Tax Collector of the said City of San Diego, the diagram and assessment contained in said report of said City Engineer.

Passed and adopted by the said Common Council of the said City of San Diego, California, this 27th day of December, 1927, by the following vote, to=wit: AYES-Councilmen Bruschi, Dowell, Maire, McMullen and Seifert NOES-None

ABSENT-None

(SEAL)

HARRY C. CLARK President of the Common Council of the City of San Diego, California. I HEREBY CERTIFY that the above and foregoing Resolution was passed by the Common Council of the said City of San Diego, at the time and by the vote, above stated.

ALLEN H. WRIGHT

City Clerk of the City of San Điego, California, and Ex-Officio Clerk of the Common Council of said City of San Diego.

By CLARK M. FOOTE, JR.,

Deputy.

### RESOLUTION ORDERING WORK NO. 43966 CARRIZO DRIVE.

RESOLVED, by the Common Council of the City of San Diego, California, that the public interest and convenience of said City require the work hereinafter described to be done, and the time prescribed during which objections to said work and improvement might be made having expired, and no objection thereto having been made, and said Common Council hereby finding that no assessment is necessary therefor:

NOW, THEREFORE, the said Common Council hereby orders the following work to be done in said City, to-wit: The closing of that portion of CARRIZO DRIVE, in La Jolla Country Club Heights, in the City of San Diego, California, described as follows: Beginning at a point where the easterly line of Carrizo Drive intersects the souther-

Beginning at a point where the easterly line of Carrizo Drive intersects the southerly boundary line of La Jolla Country Club Heights, according to Map thereof No. 1975 filed in the Office of the County Recorder of San Diego County, California; thence along said easterly line N. 41° 32' 30" E. 145.98 feet; thence along a tangent curve to the left having a radius of 181.97 feet and a central angle of 79° 51', an arc distance of 253.60 feet; thence leaving said easterly line on a line radial to said curve S. 51° 41' 30" West 40 feet to a point on the westerly line of said drive; said point being on the arc of a curve whose center bears South 51° 41' 30" West 141.97 feet; thence tangent to said curve South 41° 32' 30" West 206.44 feet to intersection with the southerly boundary line of said La Jolla Country Club Heights; thence along said southerly boundary line N. 75° 03' E. 72.37 feet to the point of beginning;

And the said portion of Carrizo Drive is hereby closed.

Passed and adopted by the said Common Council of the said City of San Diego, California, this 27th day of December, 1927, by the following vote, to-wit: AYES-Councilmen Bruschi, Dowell, Maire, McMullen and Seifert NOES-None

ABSENT-None

HARRY C. CLARK President of the Common Council of the City of San Diego, California. I HEREBY CERTIFY that the above and foregoing Resolution was passed by the Common Council of the said City of San Diego, at the time and by the vote, above stated. ALLEN H. WRIGHT City Clerk of the City of San Diego, California, and Ex-Officio Clerk of the Common Council of the City of San Diego. By CLARK M. FOOTE, JR., Deputy!

RESOLUTION ORDERING WORK NO. 43967 TUNA LANE RESOLVED, by the Common Council of the City of San Diego, California, that the public interest and convenience of said City require the work hereinafter described to be done; and the time prescribed during which objections to said work and improvement might be made having expired, and no objection thereto having been made, and said Common Council hereby finding that no assessment is necessary therefor: NOW, THEREFORE, that said Common Council hereby orders the following work to be done in said City, to-wit: The chosing of that portion of TUNA LANE, in Pacific Beach, in the City of San Diego, California, particularly described as follows: Beginning at the southwest corner of Lot 27, Soledad Terrace, Pacific Beach; thence North 43° 36' East and along the Southerly line of said Lot 27, a distance of 142.56 feet; thence North 60° Ol' East a distance of 70.76 feet to a point on the Northerly line of Lot 28 of Soledad Terrace; thence South 43° 36' West and along the Northerly line of said Lot 28 a distance of 178 feet to the most westerly corner of said Lot 28; thence South 75° 15' west a distance of 38.08 feet to the point of beginning; And the said portion of said Tuna Lane is hereby closed. Passed and adopted by the said Common Council of the said City of San Diego. California, this 27th day of December, 1927, by the following vote, to-wit: AYES-Councilmen Bruschi, Dowell, Maire, McMullen and Seifert NOES-None ABSENT-None HARRY C. CLARK President of the Common Council of the City of San Diego, California. I HEREBY CERTIFY that the above and foregoing Resolution was passed by the Common Council of the said City of San Diego, at the time and by the vote, above stated. ALLEN H. WRIGHT City Clerk of the City of San Diego, California, and Ex-Officio (SEAL) Clerk of the Commonf Council of the City of San Diego: By CLARK M. FOOTE, JR., Deputy. RESOLUTION NO. 43968 APPOINTING TIME AND PLACE FOR HEARING PROTESTS, AND DIRECTING CLERK TO GIVE NOTICE OF SAID HEARING. FIVE POINTS LIGHTING DISTRICT NO. 2. WHEREAS, the City Engineer of the City of San Diego, California, having made and filed on the 19th day of December, 1927, with the Clerk of the Common Council of said City of San Diego, a report, in writing, as required by Resolution of Intention No. 43787, adopted by said Common Council on the 5th day of December, 1927, and on file in the Office of the City Clerk of said City, and said Clerk having presented the said report to said Common Council for consideration, and said report appearing in all particulars to be in the form and substance required by law, NOW, THEREFORE, BE IT RESOLVED, by the Common Council of the City of San Diego as follows: That Monday, the 23rd day of January, 1928, at 10:00 o'clock in the forenoon of said day, and the Council Chamber on the second floor of the City Hall, situate on the southwest corner of Fifth and G Streets, in said City of San Diego, be, and the same hereby are, appointed as the time and place for hearing protests in relation to the following proposed improvement to-wit: The furnishing of electric current for the lighting of the ornamental Street lights located on the following Streets in the City of San Diego, California, to-wit: WEST ATLANTIC STREET, between the northwesterly curb line of Harasthy Street and the southeasterly line of Witherby Street; HARASTHY STREET, between the southwesterly line of California Street and the northeasterly line of West Atlantic Street; and HAN COCK STREET, between the southeasterly line of Harasthy Street and the northwesterly curb line of Emory Street; Together with the maintenance of the posts, wires, conduits and lamps on said Streets, within said limits. Such furnishing of electric current and such maintenance of appliances shall be for the period of one year from and after the 1st day of December, 1927, to-wit, to and including the 30th day of November, 1928. All of said work shall be done strictly in accordance with the plans and specifications contained in the report of the City Engineer of said City, being Document entitled: "Engineer's Report for Five Points Lighting District No. 2", on file in the Office of the City Clerk of said City. And said Clerk of said Common Council is hereby directed to cause to be conspicuously posted along all Streets and parts of Streets and other public places and rights of way owned or held by said City where any work or improvement described in said Resolution of Intention is to be done or made, notices of the passage of said Resolution of Intention and of the filing of said report, in the manner and in the form required by law, and shall also cause a notice similar in substance to be published by two consecutive insertions in the Evening Tribune, a daily newspaper published and circulated in the City of San Diego, said newspaper being hereby designated by said Common Council for that purpose. And said Clerk is hereby further directed to post and publish the said notice. as above provided, at least ten days before the date set for the hearing of said protests. Passed and adopted by the said Common Council of the said City of San Diego. California, this 27th day of December, 1927, by the following vote, to-wit: AYES-Councilmen Bruschi, Dowell, Maire, McMullen and Seifert NOES-None ABSENT-None HARRY C. CLARK President of the Common Council of the City of San Diego, California. I HEREBY CERTIFY that the above and foregoing Resolution was passed by the Common Council of the said City of San Diego, at the time and by the vote, above stated. ALLEN H. WRIGHT City Clerk of the City of San Diego, California, and Ex-Officio Clerk of the Common Council of the City of San Diego. (SEAL) By CLARK M. FOOTE, JR., Deputy.

292

R E S O L U T I O N NO. 43969 APPOINTING TIME AND PLACE FOR HEARING PROTESTS, AND DIRECTING CLERK TO GIVE NOTICE OF SAID HEARING. VOLTAIRE STREET LICHTING DISTRICT NO. 1.

WHEREAS, the City Engineer of the City of San Diego, California, having made and filed on the 19th day of December, 1927, with the Clerk of the Common Council of said City of San Diego, a report, in writing, as required by Resolution of Intention No. 43719, adopted by said Common Council on the 28th day of November, 1927, and on file in the Office of the City Clerk of said City, and said Clerk having presented the said report to said Common Council for consideration, and said report appearing in all particulars to be in the form and substance required by law, NOW THEREFORE,

BE IT RESOLVED by the Common Council of the City of San Diego, as follows:

That Monday, the 23rd day of January, 1928, at 10:00 o'clock in the forenoon of said day, and the Council Chamber on the second floor of the City Hall, situate on the southwest corner of Fifth and G Streets, in said City of San Diego, be, and the same hereby are, appointed as the time and place for hearing protests in relation to the following proposed improvement, to-wit:

The furnishing of electric current for the lighting of VOLTAIRE STREET, between the northwesterly curb line of Froude Street and the southeasterly curb line of Abbott Street, in the City of San Diego, California; together with the maintenance of the posts, wires, conduits and lamps on said Voltaire Street, within said limits. Such furnishing of electric current and such maintenance of appliances shall be for the period of eight months and twenty-eight days from and after the 16th day of November, 1927, to-wit, to and including the 13th day of August, 1928.

All of said work shall be done strictly in accordance with the plans and specifications contained in the report of the City Engineer of said City, being Document entitled: "Engineer's Report for Voltaire Street Lighting District No. 1", on file in the Office of the City Clerk of said City.

And said Clerk of said Common Council is hereby directed to cause to be conspicuously posted along all Streets and parts of Streets and other public places and rights of way owned or held by said City where any work or improvement described in said Resolution of Intention is to be done or made, notices of the passage of said Resolution of Intention and of the filing of said report, in the manner and in the form required by law, and shall also cause a notice similar in substance to be published by two consecutive insertions in the Evening Tribune, a daily newspaper published and circulated in the City of San Diego, said newspaper being hereby designated by said Common Council for that purpose.

And said Clerk is hereby further directed to post and publish the said notice, as above provided, at least ten days before the date set for the hearing of said protests. Passed and adopted by the said Common Council of the said City of San Diego,

California, this\_27th day of December, 1927, by the following vote, to-wit: AYES-Councilmen Bruschi, Dowell, Maire, McMullen and Seifert NOES-None ABSENT-None

HARRY C. CLARK

Deputy.

President of the Common Council of the City of San Diego, California. I HEREBY CERTIFY that the above and foregoing Resolution was passed by the Common Council of the said City of San Diego, at the time and by the vote, above stated. ALLEN H. WRIGHT

City Clerk of the City of San Diego, California, and Ex-Officio Clerk of the Common Council of the City of San Diego. By CLARK M. FOOTE, JR.,

(SEAL)

### $\mathbf{R} \in \mathbf{S} \cup \mathbf{L} \cup \mathbf{T} \mathbf{I} \cup \mathbf{N}$ NO. 43970

BE IT RESOLVED by the Common Council of the City of San Diego, as follows: Pursuant to the provisions of the specifications incorporated in and made a part of that certain contract between The Western Pipe & Steel Company of California and the City of San Diego, executed on the 10th day of May, 1926, and on file in the Office of the City Clerk of said City under Document No. 189100, the Western Pipe & Steel Company of California, be, and it is hereby authorized and directed to do the following extra work and furnish the following extra materials, as authorized by said contract, in connection with the construction and completion of the El Capitañ pipe line:

Bell and spigot baow-off and air valve saddles-surplus material not used account changes from bell and spigot construction to \$ 410.04 BE IT FURTHER RESOLVED that the Assistant Manager of Operation be, and he is hereby authorized to issue the necessary work orders providing for said extra work and the furnishing of said materials, as is authorized by the terms and provisions of said specifications incorporated in said contract hereinabove described. Passed and adopted by the said Common Council of the said City of San Diego. California, this 27th day of December, 1927, by the following vote, to-wit: AYES-Councilmen Bruschi, Dowell, Maire, McMullen and Seifert NOES-None ABSENT-None HARRY C. CLARK President of the Common Council of the City of San Diego, California. I HEREBY CERTIFY that the above and foregoing Resolution was passed by the Common Council of the said City of San Diego, at the time and by the vote, above stated. ALLEN H. WRIGHT City Clerk of the City of San Diego, California, and Ex-Officio (SEAL) Clerk of the Common Council of the City of San Diego. By CLARK M. FOOTE, JR., Deputy.

R E S O L U T I O N NO. 43971 DIRECTING NOTICE OF FILING OF ASSESSMENT AND OF THE TIME AND PLACE OF HEARING THEREOF.

RESOLVED, by the Common Council of the City of San Diego, California: That the City Clerk of said City be, and he is hereby, authorized and directed to give notice of the filing by the Superintendent of Streets of said City of his assessment No. 1086, made to cover the costs and expenses of the work done upon Soledad Avenue, Lookout Drive, Hillside Drive, Boulevard Place and Alley in La Jolla Hills in said City, under Resolution of Intention No. 41340, adopted April 18, 1927, by said Council and also of the time and the place, to be therein fixed by said Clerk, when all persons interested in said work of assessment will be heard by said Common Council, by posting, mailing and publishing such notice in manner and form required by law, requiring all persons interested therein and feeling aggrieved thereby, to file in writing their appeals therefrom, prior to the day fixed for said hearing. Such notice shall be published twice in the EVENING TRIBUNE, a newspaper published and circulated daily in said City (except Sunday) and hereby designated for that purpose. The first publication of such notice shall be not less than fifteen (15) days before the time fixed for such hearing.

### R E S O L U T I O N NO. 43972 DIRECTING NOTICE OF FILING OF ASSESSMENT AND OF THE TIME AND PLACE OF HEARING THEREOF.

RESOLVED, by the Common Council of the City of San Diego, California: That the City Clerk of said City be, and he is hereby, authorized and directed to give notice of the filing by the Superintendent of Streets of said City of his assessment No. 1087, made to cover the costs and expenses of the work done upon Orange Avenue, 52nd Street, 49th Street, Winona Avenue and Public Rights of way in said City, under Resolution of Intention No. 40454, adopted January 31st, 1927, by said Council and also of the time and the place, to be therein fixed by said Clerk, when all persons interested in said work or assessment will be heard by said Common Council, by posting, mailing and publishing such notice in manner and form required by law, requiring all persons interested therein and feeling aggrieved thereby, to file in writing their appeals therefrom, prior to the day fixed for said hearing. Such notice shall be published twice in the EVENING TRIBUNE, a newspaper published and circulated daily in said City (except Sunday) and hereby designated for that purpose. The first publication of such notice shall be not less than fifteen (15) days before the time fixed for such hearing.

### RE S O L UT I ON NO. 43973 DIRECTING NOTICE OF FILING OF ASSESSMENT AND OF THE TIME AND PLACE OF HEARING THEREOF.

RESOLVED, by the Common Council of the City of San Diego, California: That the City Clerk of said City be, and he is hereby, atthorized and directed to give notice of the filing by the Superintendent of Streets of said City of his assessment No. 1088, made to cover the costs and expenses of the work done upon Fir Street, in said City, under Resolution of Intention No. 42193, adopted July 5, 1927, by said Council and also of the time and the place, to be therein fixed by said Clerk, when all persons interested in said work or assessment will be heard by said Common Council, by posting, mailing and publishing such notice in manner and form required by law, requiring all persons interested therein and feeling aggrieved thereby, to file in writing their appeals therefrom, prior to the day fixed for said hearing. Such notice shall be published twice in the EVENING TRIBUNE, a newspaper published and circulated daily in said City (except Sunday) and hereby designated for that purpose. The first publication of such notice shall be not less than fifteen (15) days before the time fixed for such hearing.

# RESOLUTION NO. 43974

BE IT RESOLVED by the Common Council of the City of San Diego, as follows: That a majority of the members of the Common Council be, and they are hereby authorized and directed to enter into a lease with Mathias F. Heller for the premises known as No. 3053 Imperial Avenue, same to be used for the purpose of a branch library, for the term and on the conditions set forth in said lease.

### RESOLUTION NO. 43975

BE IT RESOLVED by the Common Council of the City of San Diego, as follows: That a majority of the members of the Common Council be, and they are hereby authorized and directed to enter into a lease with J. W. Lindsay and C. F. Wells for the premises known as 648 Second Street, same to be used for the prupose of a garage, for the term and on the conditions set forth in said lease.

# RESOLUTION NO. 43976

BE IT RESOLVED by the Common Council of the City of San Diego, as follows: That the manager of operation be and he is hereby instructed to place "School crosswalks" and "Slow" signs at the intersections of Sunset Cliffs Boulevard with Santa Monica and Newport avenues as protection for children attending the public school.

### RESOLUTION NO. 43977

BE IT RESOLVED by the Common Council of the City of San Diego, as follows! That Imperial Avenue be made a boulevard at its intersection with Fairmount Avenue, and that the manager of operation be and he is hereby instructed to have the proper signs placed to regulate traffic north and south bound on said Fairmount Avenue.

### RESOLUTION NO: 43978

BE IT RESOLVED by the Common Council of the City of San Diego, as follows; That the City Auditor be, and he is hereby authorized and directed to issue to Patrick F. Keating, 3940 Mississippi Street, a free license for his two boys to sell potato chips, from house to house subject to regulation by the Health Department.

### RESOLUTION NO. 43979

BE IT RESOLVED by the Common Council of the City of San Diego, as follows: That it be and is hereby determined by this Common Council that Second Street, between Quince Street and the end of the paved portion South of Quince Street, be improved by the construction of cement sidewalk there on, in accordance with the specifications for such work as contained in Ordinance No. 6299 of the Ordinance of said City.

That the owners of property fronting on said Street between said points shall have until the 1st day of March, 1928, within which to construct said sidewalk thereon at private contract.

That the City Engineer be and he is hereby authorized and directed to give notice that said improvement has been decided upon, and that property owners desiring to construct sidewalk thereon at private contract must complete said work on or before the said 1st day of March, 1928.

#### RESOLUTION NO. 43980

BE IT RESOLVED by the Common Council of the City of San Diego, as follows: That the City Auditor be, and he is hereby authorized and directed to issue to J. H. MacDonald, c/o Welcome Hotel, 5th & G Streets, a free license to sell toys, stain remover and silver polish made by himself for a period of three months ending March 28th, 1928.

#### RESOLUTION NO. 43981

BE IT RESOLVED by the Common Council of the City of San Diego, as follows: That James E. O'Keefe is hereby requested to attend the meeting of the special committee created by Resolution of the League of California Municipalities, to be held at Los Angeles, December 31st, 1927, as City Attorney representing the City of San Diego.

### RESOLUTION NO. 43982

BE IT RESOLVED by the Common Council of the City of San Diego, as follows: That the City Auditor be, and he is hereby authorized to issue to George Sotier a regular license for 1928, payable quarterly instead of semi-annually, for selling fruit and vegetables from house to house. 4316 Mechanic Street.

#### RESOLUTION NO. 43983

BE IT RESOLVED by the Common Council of the City of San Diego, as follows: That the City Auditor be, and he is hereby authorized and directed to issue to William J. Goetz, a regular paid license to operate a dance hall for the first quarter of 1928 at the K of P Hall, 3rd and E Streets. (635 - 15th Street)

### RESOLUTION NO. 43984

BE IT RESOLVED by the Common Council of the City of San Diego, as follows: That the City Auditor be, and he is hereby authorized to issue to R. E. Paterson a regular paid dance hall license for the first quarter of 1928 at 636 Fourth Street.

### RESOLUTION NO. 43985

BE IT RESOLVED by the Common Council of the City of San Diego, as follows: That the Provisions of Sections 22 and 23 of Ordinance No. 8924 of the Ordinances of the City of San Diego, California, approved January 23, 1923, as amended by Ordinance No. 9383, approved February 25, 1924, insofar as the terms and provisions of said Ordinance relate to Lots J, K and 10 feet of I, in Block 5, Horton's Addition, owned by Catherine Gymer, be, and the same are hereby suspended. Permission is specifically given to build an apartment house on the property mentioned flush with the property line.

# RESOLUTION NO: 43986

BE IT RESOLVED by the Common Council of the City of San Diego, as follows: That an extension of thirty (30) days time from December 31, 1927, be, and it is hereby granted to Olof Nelson, within which to complete the contract for grading and otherwise improving 36th Street, Pardee Street, et al., as more particularly described in Resolution of Intention No. 40396, adopted January 24, 1927. The Superintendent of Streets is hereby authorized and directed to endorse said extension of time upon the contract for the doing of said work.

#### RESOLUTION NO. 43987

BE IT RESOLVED by the Common Council of the City of San Diego, as follows:

That an extension of thirty (30) days time from December 31st, 1927, be, and it is hereby granted to Olof Nelson within which to complete the contract for sewers in Alleys Block 97 and 114, E. W. Morse's Addition, as more particularly described in Resolution of Intention No. 41595. The Superintendent of Streets is hereby authorized and directed to endorse said extension of time upon the contract for the doing of said work.

#### RESOLUTION NO. 43988

BE IT RESOLVED by the Common Council of the City of San Diego, as follows: That an extension of thirty (30) days time from December 31, 1927, be, and it is hereby granted to Olof Nelson, within which to complete the contract for grading and otherwise improving Siesta Drive, Cajon Way, et al., as more particularly described in Resolution of Intention No. 41336, adopted April 18th, 1927. The Superintendent of Streets is hereby authorized and directed to endorse said extension of time upon the contract for the doing of said work.

# RESOLUTION NO. 43989

٦.

BE IT RESOLVED by the Common Council of the City of San Diego, as follows:

That an extension of thirty (30) days time from December 31st, 1927, be, and it is hereby granted to Olof Nelson, within which to complete the contract for water main in Alley Block 62, City Heights Annex No. 1, as more particularly described in Resolution of Intention No. 41411, adopted April 25th, 1927. The Superintendent of Streets is hereby authorized and directed to endorse said extension of time upon the contract for the doing of said work.

### RESOLUTION NO. 43990

BE IT RESOLVED by the Common Council of the City of San Diego, as follows: That an extension of thirty (30) days time from January 1, 1928, be, and it is hereby granted to V. A. Olson, within which to complete the contract for paving the Alley in Block 9, Subdivision of Lots 20 to 50, Block N, Teralta, et al., as more particularly described in Resolution of Intention No. 41157, adopted April 4th, 1927. The Superintendent of of Streets is hereby authorized and directed to endorse said extension of time upon the contract for the doing of said work.

### RESOLUTION NO. 43991

BE IT RESOLVED by the Common Council of the City of San Diego, as follows: That an extension of sixty (60) days time from December 1, 1927, be, and it is hereby granted to Watson & Sutton, within which to complete the contract for grading Coronado Avenue, et al., as more particularly described in Resolution of Intention No. 40228, adopted January 10th, 1927. The Superintendent of Streets is hereby authorized and directed to endorse said extension of time upon the contract for the doing of said work.

### RESOLUTION NO. 43992

BE IT RESOLVED by the Common Council of the City of San Diego, as follows: That an extension of sixty (60) days time from January 1st, 1928, be, and it is hereby granted to Watson & Sutton within which to complete the contract for paving 60th, Esther, El Cerrito Drive, et al., as particularly described in Resolution of Intention No. 40225, adopted January 10th, 1927. The Superintendent of Streets is hereby authorized and directed to endorse said extension of time upon the contract for the doing of said work.

# RESOLUTION NO. 43993

BE IT RESOLVED by the Common Council of the City of San Diego, as follows: That an extension of thirty (30) days time from January 1, 1928, be, and it is hereby granted to Storm & Butts, within which to complete the contract for the construction of the Mission Beach Seawall as more particularly described in Resolution of Intention No.39794. The Superintendent of Streets is hereby authorized and directed to endorse said extension of time upon the contract for the doing of said work.

### RESOLUTION NO. 43994

BE IT RESOLVED by the Common Council of the City of San Diego, as follows: That the City Attorney, be, and he is hereby authorized to file a disclaimer in escrow with regard to Superior Court case No. 54384, entitled: "Union Trust Company of San Diego, a corporation, plaintiff, vs The City of San Diego et al., defendents"; authorizong the ase of this disclaimer as outlined by Resolution No. 43933, adopted December 19th, 1927.

### RESOLUTION NO. 43995

BE IT RESOLVED by the Common Council of the City of San Diego, as follows: That the Street Superintendent be, and he is hereby authorized and directed to install drains in Mission Beach Boulevard by day labor. The Purchasing Department is hereby authorized and directed to purchase supplies and to honor pay roll requisitions covering this work, without advertising for bids and without the usual \$500.00 limit.

### RESOLUTION NO. 43996

BE IT RESOLVED by the Common Council of the City of San Diego, as follows: That the City Engineer is hereby directed to furnish this Common Council with plans, drawings, typical cross-sections and specifications for the paving of the ALLEY IN BLOCK 2, FRARY HEIGHTS, in said City; also, for storm drain to serve said Alley.

That the City Engineer is further directed to prepare a plat showing the exterior boundaries of the district of lands in said City to be affected and benefited by, and to be assessed to pay the costs and expenses of said improvement.

#### RESOLUTION NO. 43997

BE IT RESOLVED by the Common Council of the City of San Diego, as follows: That the resignations of Herman Allen and F. McCleneghan as deputy City Attorneys, effective January 1st, 1928, be, and the same are hereby accepted, as recommended by the

City Attorney under Document No. 217201.

That this Common Council hereby extends a vote of appreciation to the above Deputies for the services rendered to the City during their term of Office.

### RESOLUTION NO. 43998

BE IT RESOLVED by the Common Council of the City of San Diego, as follows:

That Hans P. L. Beck be, and he is hereby appointed Deputy City Attorney of the City of San Diego, to fill the vacancy created by the resignation of Herman Allen; such appointment to become effect January 1st, 1928.

### RESOLUTION NO. 43999

BE IT RESOLVED by the Common Council of the City of San Diego, as follows: That Arthur L. Mundo be, and he is hereby appointed Deputy City Attorney of the City of San Diego, to fill the vacancy created by the resignation of F. McCleneghan; such appoint ment to become effective January 1st, 1928.

# RESOLUTION NO. 44000

BE IT RESOLVED by the Common Council of the City of San Diego, as follows: That J. R. Oliver be, and he is hereby appointed a Patrolman in the Police Department to fill an existing vacancy, as recommended by the Chief of Police in Document No. 217112:

### RESOLUTION NO. 44001

BE IT RESOLVED by the Common Council of the City of San Diego, as follows: That Lawrence Gill be, and he is hereby appointed a Patrolman in the Police Department to fill an existing vacancy, as recommended by the Chief of Police in Document No. 216992. RESOLUTION NO. 44002

BE IT RESOLVED by the Common Council of the City of San Diego, as follows: That the following promotions be, and they are hereby made in the San Diego Fire Department, as recommended; in Document No. 217168: Fireman 2nd Class to Fireman 1st Class. R. J. CLARK Effective December 23rd, 1927. F. H. MILLER Fireman 2nd Class to Fireman 1st Class, Effective December 16th, 1927.

L. H. PLAISTED G. C. TWEED

Probation man to Fireman 4th Class, Effective December 16th, 1927. Probation man to Fireman 4th Class. Effective December 17th, 1927.

RESOLUTION NO. 44003

BE IT RESOLVED by the Common Council of the City of San Diego, as follows: That the Purchasing Department is hereby authorized to purchase in the open market without advertising for bids two dump trucks @ \$1500 for the use of the Operating Department.

R E S O L U T I O N NO. 44004

BE IT RESOLVED by the Common Council of the City of San Diego, as follows: That the Provisions of Sections 22 and 23 of Ordinance No. 8924 of the Ordinances of the City of San Diego, California, approved, January 23, 1923, as amended by Ordinance No. 9383, approved February 25, 1924, insofar as the terms and provisions of said Ordinance relate to Lot 8, Block 15, Middletown, owned by K. Seneca, be, and the same are hereby suspended. Permission is specifically given to build a public garage and salesrooms out to the front property line on the lot mentioned.

#### RESOLUTION NO. 44005

BE TT RESOLVED by the Common Council of the City of San Diego, as follows: That Ordinance No. 9766 of the Ordinances of the City of San Diego, entitled, "An Ordinance incorporating certain territory in the City of San Diego, California, into B Zone, as defined by Ordinance No. 8924 of the Ordinances of said City," approved January 6th, 1925, insofar as the terms and provisions of said Ordinance relate to Lot C, Block 281, Horton's Addition, owned by B. W. Sinclair, be, and the same is hereby suspended.

RESOLUTION NO. 44006

RESOLUTION SUSTAINING APPEAL AND MODIFYING DIAGRAM AND ASSESSMENT - SAN ELIJO STREET, QUALTROUGH STREET AND OTHERS.

BE IT RESOLVED by the Common Council of the City of San Diego, as follows: That the appeal of O. W. Cotton, filed in the Office of the City Clerk, December 20, 1927, under Document No. 216927, from the Superintendent of Streets' Assessment No. 1078, made to cover the costs and expenses of the work done upon SAN ELIJO STREET, QUALTROUGH STREET, OWEN STREET, ROGERS STREET, ROSECRANS STREET and PUBLIC RIGHTS OF WAY, in said City, under Resolution of Intention No. 40302, adopted by the Common Council, January 17, 1927, be, and the said appeal is hereby sustained.

BE IT FURTHER RESOLVED, that the Superintendent of Streets be, and he is hereby ordered and directed to modify and correct the diagram of the property affected and benefited by the work and improvement, as described in Resolution of Intention No. 40302, adopted by the Common Council, January 17, 1927, in the following particulars, to-wit:

Change the lot and parcel of land represented on said diagram by Assessment No. 13 to conform to the following description, to-wit:

The South 75 feet of the East 100 feet of bootx Sx, Block 161, La Playa; That Assessment No. 24 shall represent -

The north 75 feet of the East 100 feet of Loxx XX, Block 161, La Playa.

BE IT FURTHER RESOLVED, that the Superintendent of Streets' said Assessment No.

1078, be, and the same is hereby modified in the following particulars, to-wit:

The amount represented by Assessment No. 13 is changed from \$ 1676.13 to \$ 610.13; Assess the lands represented by Assessment No. 24 for the sum of \$ 1066.00.

AND BE IT FURTHER RESOLVED that the said Superintendent of Streets of said City, be, and he is hereby authorized and directed to amend and modify the diagram and original Assessment No. 1078 to conform to the modifications thereof as hereinabove determined.

Passed and adopted by the said Common Council of the said City of San Diego. California, this 27th day of December, 1927, by the following vote, to-wit: AYES-Councilmen Bruschi, Dowell, Maire, McMullen and Seifert NOES-None ABSENT-None HARRY C. CLARK President of the Common Council of the City of San Diego, California. I HEREBY CERTIFY that the above and foregoing Resolution was passed by the Common Council of the said City of San Diego, at the time and by the vote, above stated. ALLEN H. WRIGHT City Clerk of the City of San Diego, California, and Ex-Officio Clerk of the Common Council of the City of San Diego: (SEAL) . By CLARK M. FOOTE, JR., Deputy. RESOLUTION NO. 44007 CONFIRMING AMENDED DIAGRAM AND ASSESSMENT - SAN ELIJO STREET AND OTHERS. BE IT RESOLVED by the Common Council of the City of San Diego, as follows: That the Superintendent of Streets' diagram and Assessment No. 1078, made to cover the costs and expenses of the work done upon SAN ELIJO STREET, QUALTROUGH STREET, OWEN STREET, ROGERS STREET, ROSE CRANS STREET and PUBLIC RIGHTS OF WAY, in said City, under Resolution of Intention No. 40302, adopted by the Common Council, January 17, 1927, as corrected and modified by Resolution No. 44006, be, and the said diagram and assessment are hereby confirmed and approved as so corrected and modified; and the Superintendent of Streets is hereby authorized and directed to attach his warrant to the said assessment and record and issue the same in the manner and form required by law.

Ξţ.

298

I HEREBY CERTIFY that the above and foregoing is a full, true and correct copy of Resolutions Nos. 43950, 43951, 43952, 43953, 43954, 43955, 43956, 43957, 43958, 43959, 43960, 43961, 43962, 43963, 43964, 43965, 43966, 43967, 43968, 43969, 43970, 43971, 43972, 43973, 43974, 43975, 43976, 43977, 43978, 43979, 43980, 43981, 43982, 43983, 43984, 43985, 43986, 43987, 43988, 43989, 43990, 43991, 43992, 43993, 43994, 43995, 43996, 43997, 43998, 43999, 44000, 44001, 44002, 44003, 44004, 44005, 44006, 44007, of the Resolutions of the City of San Diego, California, as adopted by the Common Council of said City on the 27th day of December, 1927.

ALLEN H. WRIGHT City Clerk of the City of San Diego, California.

By\_\_\_\_\_ Helen In Willig \_\_\_\_ Deputy.

# RESOLUTION NO. 44008

BE IT RESOLVED by the Common Council of the City of San Diego, as follows: That the Mayor and Common Council of the City of San Diego request a right of way from the Department of the Interior for the laying of a 48" and 36" steel and cast iron pipe line and for the construction of a tunnel conduit across certain Government lands for the purpose of conveying a domestic water supply from the Sutherland Dam and Reservoir to the City of San Diego, more particularly described as follows:

Across Sections 19, 20 and 30, T. 12 S, R. 2 E. and Section 25, T. 12 S., R. 1 E., S.B.B. & M. in the County of San Diego, State of California as surveyed and described in said Application and shown on accompanying blue print certified to by Harry C. Clark, Mayor of the City of San Diego and J. W. Williams, Assistant City Manager in Charge of Water Development for the City of San Diego.

Said right of way to be of sufficient width to allow for the construction, maintenance and operation of said pipe lines, tunnels and conduits as are necessary to convey a water supply to the City of San Diego from the Sutherland Dam and Reservoir site located in Section 21. T. 12 S. R. 2 E, S. B. B. & M.

### RESOLUTION NO. 44009

BE IT RESOLVED by the Common Council of the City of San Diegol as follows: That the map prepared in the Office of the Bureau of Water Development showing the center line survey of the conduit, pipe line and tunnel from the Sutherland Dam and Reservoir through and across United States Public Lands to the City of San Diego is hereby accepted by the Common Council of the City of San Diegol

### RESOLUTION NO. 44010

BE IT RESOLVED by the Common Council of the City of San Diego, as follows: That the Mayor and Common Council of the City of San Diego request a permit from the Board of Supervisors of the County of San Diego, State of California for a right of way along certain County Highways for the laying and maintaining of a 36" steel or cast iron pipe for domestic water supply for the City of San Diego. The permit for a right of way over said County highways is more particularly described as follows:

From Sutherland Dam to San Vicente Creek, said line entering the County road known as County Road Survey No. 280 near the north line of Section 36, T. 12 S, R. 1 E, S.B.& M., thence following said Road Survey No. 280 and Magnolia Avenue in Valle de los Amigos to a point 650 feet more or less north of the County highway from San Diego to Julian; also beginning at the north line of the South 1/2 of Section 14, T. 13 S, R. 1 E, S. B. & M. along the County road lying along the north and south quarter section line in Sections 14 and 23, T. 13 S, R. 1 E. to the north line of the South 1/2 of Section 23; thence west on County road on north line of south 1/2 of Sections 23 and 22 to north and south 1/4 section line in Section 22; thence south on County road on north and south 1/4 Section line in Sections 22 and 27 to east and west 1/4 section line in Sections 27 and 28; thence west on County road to west line of east 1/2 of Section 28; thence south on County road to south line of Section 28; thence west on County road 2800 feet more or less to private property.

Said description is more particularly shown on blue print accompanying said application as well as the location of said pipe line in said County highways.

# RESOLUTION NO: 44011

WHEREAS, Resolution No. 42470, adopted on the 25th day of July, 1927, authorized the execution of a lease with F. C. Hopkins, of certain property under the control of the City of San Diego, and connected with the San Dieguito Water System, for the term of three years ending November 30th, 1929, at a rental of two hundred seventy dollars (\$270.00) per year, payable quarterly in advance; and WHEREAS, said lease has been signed by the members of the Common Council, but has not been signed by the Lessee; and WHEREAS, the Superintendent of the Purchasing Departments recommends a reduction of said rental from two hundred seventy dollars (\$270.00) per year, to one hundred eighty dollars (\$180.00) per year, due to the fact that the Lessee has had to make a great many repairs, and will have to make additional repairs; and

WHEREAS, it appearing to this Common Council that it is for the best interests of the City of San Diego to adopt said recommendation, NOW, THEREFORE,

BE IT RESOLVED by the Common Council of the City of San Diego, as follows:

That the rental of the property heretofore leased to F. C. Hopkins, and which said lease is contained in Document No. 209810, on file in the Office of the City Clerk of the City of San Diego, be, and the same is hereby reduced from two hundred seventy dollars (\$270.00) per year to One hundred eighty dollars (\$180.00) per year.

BE IT RURTHER RESOLVED, that the City Clerk of said City be, and he is hereby author ized and directed to correct and amend the said lease in the above particular before the same is presented to the Lessee for his execution.

Passed and adopted by the said Common Council of the said City of San Diego, California, this 29th day of December, 1927, by the following vote, to-wit: AYES-Councilmen Bruschi, Dowell, Maire, McMullen and Seifert NOES-None ABSENT-None

> FRANK W. SEIFERT President pro tempore of the Common Council of the City of San Diego, California.

I HEREBY CERTIFY that the above and foregoing Resolution was passed by the Common Council of the said City of San Diego, at the time and by the vote, above stated. ALLEN H. WRIGHT (SEAL) City Clerk of the City of San Diego, California, and Ex-Officio Clerk of the Common Council of the City of San Diego. By CLARK M. FOOTE, JR., Deputy.

### RESOLUTION NO. 44012

BE IT RESOLVED, by the Common Council of the City of San Diego, as follows: That the following equipment and materials furnished by Wallace & Tiernan Company, under and by virtue of the contract between said Company and the City of San Diego, as contained in Document No. 210236, on file in the Office of the City Clerk of said City, to-wit: 2 ADAMV Chlorinators

- 1 Chloroscale
- 1 18 x 7-1/2 C.I. Venturi tube
- 1 Simplex Meter Register

be, and the same are hereby accepted on behalf of the City of San Diego.

And the City Auditor of said City is hereby authorized and directed to honor requisitions for the payment of the contract price for said work, in accordance with the terms and provisions of said contract.

### RESOLUTION NO. 44013

BE IT RESOLVED by the Common Council of the City of San Diego, as follows: That the City Engineer is hereby directed to furnish the Common Council with a diagram of the property affected and benefited by the work and improvement on Water Main in Alley Block 4, Clifton Additon to City Heights, as particularly described in Resolution of Intention No. 42960 and to be assessed to pay the expenses thereof.

### RESOLUTION NO. 44014

BE IT RESOLVED by the Common Council of the City of San Diego, as follows: That the City Engineer is hereby directed to furnish the Common Council with a diagram of the property affected and benefited by the work and improvement on Paving Boundary Street and Meade Avenue, as particularly described in Resolution of Intention No. 43018 and to be assessed to pay the expenses thereof.

#### RESOLUTION NO: 44015

BE IT RESOLVED by the Common Council of the City of San Diego, as follows: That the City Engineer is hereby directed to furnish the Common Council with a diagram of the property affected and benefited by the work and improvement on Grading Ellison Place as particularly described in Resolution of Intention No. 42959 and to be assessed to pay the expenses thereof.

### RESOLUTION NO. 44016

BE IT RESOLVED by the Common Council of the City of San Diego, as follows: That the City Engineer is hereby directed to furnish the Common Council with a diagram of the property affected and benefited by the work and improvement on paving Landis Street as particularly described in Resolution of Intention No. 43020 and to be assessed to pay the expenses thereof.

### RESOLUTION NO. 44017

BE IT RESOLVED by the Common Council of the City of San Diego, as follows: That the City Engineer is hereby directed to furnish the Common Council with a diagram of the property affected and benefited by the work and improvement on Paving Madison Avenue, Cherokee Avenue, et al., as particularly described in Resolution of Intention No. 43019 and to be assessed to pay the expenses thereof.

### RESOLUTION NO. 44018

BE IT RESOLVED by the Common Council of the City of San Diego, as follows:

That the City Engineer is hereby directed to furnish the Common Council with a diagram of the property affected and benefited by the work and improvement on Paving Santa Monica Avenue as particularly described in Resolution of Intention No. 43185 and to be assessed to pay the expenses thereof.

### RESOLUTION NO. 44019

BE IT RESOLVED by the Common Council of the City of San Diego, as follows: That the City Engineer is hereby directed to furnish the Common Council with a diagram of the property affected and benefited by the work and improvement on Lighting Third Street, as particularly described in Resolution of Intention No. 42961 and to be assessed to pay the expenses thereof.

## RESOLUTION NO. 44020

BE IT RESOLVED by the Common Council of the City of San Diego, as follows:

That the City Engineer is hereby directed to furnish the Common Council with a diagram of the property affected and benefited by the work and improvement on Paving Works Avenue, Boundary Street, et al., as particularly described in Resolution of Intention No. 43017 and to be assessed to pay the expenses thereof.

### RESOLUTION NO. 44021

BE IT RESOLVED by the Common Council of the City of San Diego, as follows:

That the bid of H. H. Johnston, as contained in Document No. 217180, on file in the Office of the City Clerk of the City of San Diego, for the grading and paving of Woolman Avenue, between Boundary and 40th Streets and laying curbs, sidewalks and gutters on same, in accordance with the plans and specifications on file in the Office of the City Purchasing Agent of said City, be, and the same is hereby accepted.

That a majority of the members of the Common Council of the City of San Diego be, and they are hereby authorized to enter into a contract with H. H. Johnston, for the work hereinabove described, at the prices contained in his said bid.

#### RESOLUTION NO. 44022

BE IT RESOLVED by the Common Council of the City of San Diego, as follows:

That the copper tubing heretofore furnished by the Machinery Pipe & Supply Company, pursuant to the terms and provisions of that certain contract on file in the Office of the City Clerk of said City, known and numbered as Document No. 207467, entered into between the Machinery Pipe & Supply Company and the City of San Diego on the 6th day of June, 1927, be, and the same is hereby accepted on behalf of the City of San Diego. And the City Auditor of said City is hereby authorized and directed to honor requisitions for the payment of the contract price for said work, in accordance with the terms and provisions of said contract.

RESOLUTION NO. 44023

BE IT RESOLVED by the Common Council of the City of San Diego, as follows: That the deed of Myer Rubin (also known as M. Rubin), and Ethel Rubin, husband and wife, executed on the 2nd day of November, 1927, conveying to the City of San Diego portions of lots 7, 9 and 10, and all of Lot 8, in block 180 of the Subdivision of Pueblo Lot 1157 for Mannasse & Schiller, according to map thereof No. 209, on file in the Office of the County Recorder of San Diego County, California, be, and the same is hereby accepted; and the lands therein conveyed be, and the same are hereby set aside and dedicated as and for a public Street in said City, which said Street is hereby named SEVENTEENTH STREET.

That the City Clerk of said City be, and he is hereby authorized and directed to file said deed, together with a copy of this Resolution, of record in the Office of the County Recorder of San Diego County, California.

 $\mathbb{R} = \mathbb{R} = \mathbb{S} \cap \mathbb{L} \cup \mathbb{T} = \mathbb{I} \cap \mathbb{N} \cap \mathbb{N} \cap \mathbb{O}$ 

WHEREAS, by reason of an error on the records of the City Assessor's Office, it appears to this Common Council that an assessment has been levied by the City of San Diego for the year 1925, upon Lots 2 and 25, Block 32, University Heights, in the City of San Diego, State of California; and

WHEREAS, it appearing to this Common Council that said lots have been acquired by the City of SAN DIEGO as and for a public Street in said City, and that the taxes thereon should be cancelled, NOW, THEREFORE,

BE IT RESOLVED by the Common Council of the City of San Diego, as follows:

That the assessment for the year 1925, levied by the Assessor of the City of San Diego on Lots 2 and 25, Block 32, University Heights, in the City of San Diego, be, and the same is hereby cancelled, and the City Tax Collector, City Auditor and City Olerk be, and they are hereby authorized and directed to cancel any record of any delinquency for the year 1925 against said property appearing on the books on file in the respective offices of said Officers herein specified.

I Hereby Approve the cancellation of the foregoing Assessment, for the reasons hereinabove stated, this 11th day of July, 1927.

S. J. HIGGINS, City Attorney.

By F. MCCLENEGHAN, Deputy. Passed and adopted by the said Common Council of the said City of San Diego, California, this 29th day of December, 1927, by the following vote, to=wit: AYES-Councilmen Bruschi, Dowell, Maire, McMullen and Seifert NOES-None ABSENT-None

HARRY C. CLARK President of the Common Council of the City of San Diego, California. I HEREBY CERTIFY that the above and foregoing Resolution was passed by the Common Council of the said City of San Diego, at the time and by the vote, above stated.

(SEAL)

÷ .

۰.

ALLEN H. WRIGHT City Clerk of the City of San Diego, California, and Ex-Officio Clerk of the Common Council of the City of San Diego. By CLARK M. FOOTE, JR.,

· · /

De pu**t**y.

RESOLUTION NO. 44025

BE IT RESOLVED by the Common Council of the City of San Diego, as follows: That the City Attorney be, and he is hereby authorized and directed to give an opinion as to the legal effect of raising the spillway at Lake Hodges Dam as recommended by Engineer J. W. Williams in Document No. 217287.

 $\mathbf{R} \in \mathbf{S} \cup \mathbf{L} \cup \mathbf{T} \mid \mathbf{O} \mid \mathbf{N} \cup \mathbf{N} \cup \mathbf{A}$ 

BE IT RESOLVED by the Common Council of the City of San Diego, as follows: That the City Attorney be, and he is hereby authorized and directed to render an opinion as to the legal effect of the City work at El Capitan Site No. 3, as recommended by Engineer J. W. Williams in Document No. 217287.

### RESOLUTION NO. 44027

BE IT RESOLVED by the Common Council of the City of San Diego, as follows: That the Building Inspector be, and he is hereby authorized and directed to issue to Hughes and Lewis a building permit on Pueblo land for the construction of an oil station, when the lease with the City has been duly signed.

### RESOLUTION NO. 44028

BE IT RESOLVED by the Common Council of the City of San Diego, as follows: That the Purchasing Agent be, and he is hereby authorized and directed to advertise for the sale at auction of Lots 7 and 8, Block 237, Lincoln Park.

# - R E S O L U T I O N NO. 44029

BE IT RESOLVED by the Common Council of the City of San Diego, as follows: That the City Auditor be, and he is hereby authorized and directed to issue to Ed. Miller, 32nd and Arizona Street, a free license to sell fruit and vegetables from house to house.

## RESOLUTION NO. 44030

BE IT RESOLVED by the Common Council of the City of San Diego, as follows: That the City Auditor be, and he is hereby authorized to issue a regular paid dance hall license to Victor Ratliff to operate during the first quarter of 1928 at 1106 Broadway.

RESOLUTION NO. 44031

BE IT RESOLVED by the Common Council of the City of San Diego, as follows:

That the City Auditor be, and he is hereby authorized to issue a regular paid dance hall license to Roy P. Knotts and Harry E. Prey to operate during the first quarter of 1928 at 3047 University Avenue. (2475 Market Street)

30

#### RESOLUTION NO. 44032

BE IT RESOLVED by the Common Council of the City of San Diego, as follows: That the City Auditor be, and he is hereby authorized to issue to J. M. Porter a regular paid license to operate a dance hall at 9th and G Streets on Saturday nights during the first quarter of 1928.

# RESOLUTION NO: 44033

BE IT RESOLVED by the Common Council of the City of San Diego, as follows: That the City Auditor be, and he is hereby authorized to issue a regular paid license to the Mission Beach Company to operate the Mission Beach Ballroom during the first quarter of 1928.

### RESOLUTION NO: 44034

BE IT RESOLVED by the Common Council of the City of San Diego, as follows: That an extension of sixty (60) days time from January 1st, 1928, be, and it is hereby granted to Griffith Company, within which to complete the contract for paving and otherwise improving Marcey Avenue and Logan Avenue, as more particularly described in Resolution of Intention No. 41950, adopted June 13, 1927. The Superintendent of Streets is hereby authorized and directed to endorse said extension of time upon the contract for the doing of said work.

#### RESOLUTION NO. 44035

BE IT RESOLVED by the Common Council of the City of San Diego, as follows: That an extension of thirty (30) days time from December 31st, 1927, be, and it is hereby granted to Griffith Company, within which to complete the contract for paving and otherwise improving Long Branch Avenue, as more particularly described in Resolution of Intention No. 40764, adopted February 28, 1927. The Superintendent of Streets is hereby authorized and directed to endorse said extension of time upon the contract for the doing of said work.

#### RESOLUTION NO. 44036

BE IT RESOLVED by the Common Council of the City of San Diego, as follows: That an extension of thirty (30) days time from December 31st, 1927, be, and it is hereby granted to Griffith Company within which to complete the contract for paving and otherwise improving Ingalls Street, Montecito Way, et al., as more particularly described in Resolution of Intention No. 41056, adopted March 28th, 1927. The Superintendent of Streets is hereby authorized and directed to endorse said extension of times upon the contract for the doing of said work.

### RESOLUTION NO: 44037


BE IT RESOLVED by the Common Council of the City of San Diego, as follows: That an extension of sixty (60) days time from December 31, 1927, be, and it is hereby grantéd to F. K. Hawkins within which to complete the contract for paving and otherwise improving Reno Street, Estrella Street, et al, as more particularly described in Resolution of Intention No. 41413, adopted April 25th, 1927. The Superintendent of Streets is hereby authorized and directed to endorse said extension of time upon the contract for the doing of said work.

# RESOLUTION NO. 44038

BE IT RESOLVED by the Common Council of the City of San Diego, as follows: That Dr. Wm. F. McColl be, and he is hereby appointed as Assistant Police Surgeon, effective January 1st, 1928, as recommended by the Chief of Police in Document No. 217241.

I HEREBY CERTIFY that the above and foregoing is a full, true and correct copy of Resolutions Nos. 44008, 44009, 44010, 44011, 44012, 44013, 44014, 44015, 44016, 44017, 44018k 44019, 44020, 44021, 44022, 44023, 44024, 44025, 44026, 44027, 44028, 44029, 44030, 44031, 44032, 44033, 44034, 44035, 44036, 44037, 44038, of the Resolutions of the City of San Diego, California, as adopted by the Common Council of said City on the 29th day of December, 1927. ALLEN H. WRIGHT

City Clerk of the City of San Diego, California.



### RESOLUTION NO. 44039

BE IT RESOLVED by the Common Council of the City of San Diego, as follows: That the protest of S. G. Yeargin, et al filed in the Office of the City Clerk, December 31st, 1927, under Document No. 217492, against the paving and otherwise improving of Myrtle Avenue, under Resolution of Intention No. 43784, adopted by the Common Council December 5th, 1927, be, and the said protest is hereby overruled.

#### RESOLUTION NO. 44040 ·

BE IT RESOLVED by the Common Council of the City of San Diego, as follows: That the appeal of Anna Mulligan et al filed in the Office of the City Clerk, December 31st, 1927, under Document No. 217537; and the appeal of Hugh A. Sanders filed in the Office of the City Clerk, December 28th, 1927, under Document No. 217239; and the appeal of Mattie R. Bowersock filed in the Office of the City Clerk, December 29th, 1927, under Document No. 217304, from the Superintendent of Streets' Assessment No. 1082, made to cover the costs and expenses of the work done upon Ingalls Street, Montecito Way and Public Rights of Way under Resolution of Intention No. 41056, adopted by the Common Council March 28th, 1927, be, and the said appeals are hereby overruled; 302

And the Superintendent of Streets' said Assessment No. 1082 is hereby confirmed and approved, and the Superintendent of Streets of said City is hereby authorized and directed to attach his warrant thereto and record and issue the same in the manner and form provided by law.

### RESOLUTION NO. 44041

BE IT RESOLVED by the Common Council of the City of San Diego, as follows: That the City Auditor be, and he is hereby authorized and directed to issue to Jacob Alcaraz, 33 - 15th Street, a free license to sell Tamales at the Ferris & Ferris Drug Store, subject to regulation by the Health Department.

# RESOLUTION NO. 44042

BE IT RESOLVED by the Common Council of the City of San Diego, as follows: That the appeal of 0. P. Creamer, filed in the Office of the City Clerk, December 28th, 1927, under Document No. 217259; and the appeal of Charlotte E. Joseph filed in the Office of the City Clerk December 21st, 1927, under Document No. 216973; from the Superintendent of Streets' Assessment No. 1083, made to cover the costs and expenses of the work done upon Voltaire Street, under Resolution of Intention No. 41409, adopted by the Common Council April 25th, 1927, be, and the said appeals are hereby overruled;

And the Superintendent of Streets' said Assessment No. 1083 is hereby confirmed and approved, and the superintendent of Streets of said City is hereby authorized and directed to attach his warrant thereto and record and issue the same in the manner and form provided by law.

### RESOLUTION NO. 44043

BE IT RESOLVED by the Common Council of the City of San Diego, as follows: That the offer of the Union Metal Company, selling agents for Union Metal Manufacturing Company and General Electric Company, filed in the Office of the City Clerk, December 2, 1927, under Document No. 216176, agreeing to furnish Design No. 1775, Union Metal Manufacturing Company's Standards, complete, equipped with G. E. Catalog No. 258986, Form No. 12, Novalux Units, 118 globe and 1118 canopy and dome refractor, to any and all contractors desiring to bid on the installation of an Ornamental lighting system in FOURTH STREET, between Ivy Street and Robinson Avenue, at the price named in said Offer and license agreement, be, and the said Offer is hereby accepted,

### RESOLUTION NO. 44044

BE IT RESOLVED by the Common Council of the City of San Diego, as follows: That the offer of the Westinghouse Electric & Manufacturing Company, filed in the Office of the City Clerk, December 3, 1927, under Document No. 216214, agreeing to furnish Style #352688 safety coils to any and all contractors desiring to bid on the installation of an ornamental lighting system in Fourth Street, between Ivy Street and Robinson Avenue, at the price named in said offer and license agreement, be, and the said offer is hereby accepted.

### RESOLUTION NO. 44045

BE IT RESOLVED by the Common Council of the City of San Diego, as follows: That the plans, drawings, typical cross-sections and specifications for the grading, paving and otherwise improving of FIRST STREET, between the north line of Lewis Street and a line drawn parallel to and distant 220 feet northerly from the westerly production of the northerly line of Arbor Drive; and of ARBOR DRIVE, between the easterly line of Front Street and the easterly line of Bachman Blace, in the City of San Diego, California, as prepared by the City Engineer of said Gity, and filed in the Office of the City Clerk of said City, November 26, 1927, under Document No. 215926, be, and the same are hereby approved and adopted as the Official plans, drawings, typical cross-sections and specifications for doing the said work and making said improvement.

AND BE IT FURTHER RESOLVED, that that certain plat No. 1149, showing the exterior boundaries of the district of lands in said City to be included in the assessment for the improvement of said First Street and Arbor Drive, within the limits above mentioned, be, and the same is hereby approved; and the City Clerk of said City is hereby directed to file said plat in the Office of the City Engineer of said City.

#### RESOLUTION NO. 44046

BE IT RESOLVED by the Common Council of the City of San Diego, as follows:

That the plans, drawings, typical cross-sections and specifications for the construction and installation of an ORNAMENTAL LIGHTING SYSTEM ON FOURTH STREET, between the north curb line of Ivy Street and the south curb line of Robinson Street, and on WALNUT AVENUE, between the west line of Fourth Street produced south and the east line of Fourth Street produced north, in the City of San Diego, California, as prepared by the City Engineer of said City, and filed in the office of the City Clerk of said City, December 3, 1927, under Document No. 216215, be, and the same are hereby approved and adopted as the Official plans, drawings, typical crosssections and specifications for doing the said work and making said improvement.

sections and specifications for doing the said work and making said improvement. AND BE IT FURTHER RESOLVED, that that certain plat No. 1028, showing the exterior boundaries of the district of lands in said City to be included in the assessment for the improvement of said Fourth Street and Walnut Avenue, within the limits above mentioned, be, and the same is hereby approved; and the City Clerk of said City is hereby directed to file said plat in the Office of the City Engineer of said City.

### RESOLUTION NO. 44047

BE IT RESOLVED by the Common Council of the City of San Diego, as follows:

That the plans, drawings, typical crossesections and specifications for the grading, paving and otherwise improving of LANDIS STREET, between the east line of Central Avenue and the west line of Euclid Avenue, in the City of San Diego, California, as prepared by the City Engineer of said City, and filed in the Office of the City Clerk of said City, November 28, 1927, under Document No. 215985, be, and the same are hereby approved and adopted as the Official plans, drawings, typical cross-sections and specifications for doing the said work and making said improvement.

AND BE IT FURTHER RESOLVED, that that certain plat No. 1148, showing the exterior boundaries of the district of lands in said City to be included in the assessment for the improvement of said Landis Street, within the limits above mentioned, be, and the same is hereby approved; and the City Clerk of said City is hereby directed to file said plat in the Office of the City Engineer of said City.

### RESOLUUTION NO. 44048

BE IT RESOLVED, by the Common Council of the City of San Diego, as follows: That the plans, drawings, typical cross-sections and specifications for the grading, paving and otherwise improving of LOMA PASS, between the southerly line of Sunset Boulevard and the southwesterly production of the southeasterly line of Sheridan Avenue; and of SHERIDAN AVENUE, between the easterly line of Loma Pass and the westerly line of Alameda Drive, in the City of San Diego, California, as prepared by the City Engineer of said City, and filed in the Office of the City Clerk of said City, November 12, 1927, under Document No. 214757, be, and the same are hereby approved and adopted as the official plans, drawings, typical crosssections and specifications for doing the said work and making said improvement.

AND BE IT FURTHER RESOLVED, that that certain plat No. 1145, showing the exterior boundaries of the district of lands in said City to be included in the assessment for the improvement of said Loma Pass and Sheridan Avenue, within the limits above mentioned, be, and the same is hereby approved; and the City Clerk of said City is hereby directed to file said plat in the Office of the City Engineer of said City.

#### RESOLUTION NO. 44049

BE IT RESOLVED, by the Common Council of the City of San Diego, as follows: That the plans, drawings, typical cross-sections and specifications for the paving and otherwise improving of MEADE AVENUE, between the easterly line of Utah Street and the westerly line of Iowa Street; of OHIO STREET, between the south line of El Cajon Avenue and the south line of Lot 3, Partition Map-of the east one-half of Pueblo Lot G; and of IOWA STREET, between the easterly production of the northerly line of Meade Avenue and a line drawn parallel to and distant 25 feet southerly from the easterly production of the southerly line of Meade Avenue, in the City of San Diego, California, as prepared by the City Engineer of said City, and filed in the Office of the City Clerk of said City, December 3, 1927, under Document No. 216216, be, and the same are hereby approved and adopted as the official plans, drawings, typical cross-sections and specifications for doing the said work and making said improvement.

AND BE IT FURTHER RESOLVED, that that certain plat No. 1121, showing the exterior boundaries of the district of lands in said City to be included in the assessment for the improvement of said Meade Avenue, Ohio Street and Iowa Street, within the limits above mentioned, be, and the same is hereby approved; and the City Clerk of said City is hereby directed to file said plat in the Office of the City Engineer of said City.

# RESOLUTION OF AWARD NO. 44050 ALLEY IN BLOCK 164, UNIVERSITY HEIGHTS.

RESOLVED, that the Common Council of the City of San Diego, California, having in open session on the 27th day of December, 1927, opened, examined and publicly declared all sealed proposals or bids for the following work to be done and improvement to be made in said City, to-wit:

All the Street work and improvement described in Resolution of Intention No. 43021, adopted by the Common Council, September 26, 1927, and on file in the Office of the City Clerk of said City, for the grading, paving and otherwise improving of the ALLEY IN BLOCK 164, UNIVERSITY HEIGHTS, in said City, within the limits and as particularly described in said Resolution of Intention.

For a particular description of the work reference is hereby made to said Resolution of Intention.

The costs and expenses of said work and improvement are to be assessed upon the district which is more particularly described in said Resolution of Intention.

The said Common Council determined that serial bonds extending over a period of nime years from the second day of January next succeeding the fifteenth day of the next November following their date, bearing interest at the rate of seven per cent. per annum, shall be issued to represent assessments of twenty-five dollars or more for the expenses of said work and improvement, as provided by the Improvement Act of 1911, and amendments thereto.

For further particulars, reference is hereby made to said Resolution of Intention. Said Common Council hereby rejects all of said proposals or bids, except the next herein mentioned, and hereby awards the contract for said work or improvement to the lowest, regular, responsible bidder, to-wit: To V. A. OLSON at the prices named in his bid, for said work, on file in the Office of the Clerk of said City of San Diego, to-wit:

·		OTOTE OT		01 Dom 21080,	 
	Excavation, per cubic yard,				 . \$ 2.00
	Embankment, per cubic yard,		• • • • •		 . \$ 0.01 ·
	Pavement, per square foot,	••••		•••••••	 \$ 0.21
	Four-inch sewer leterels F	PA CH			

Four-inch sewer laterals, EACH, . . . The City Clerk of said City is hereby directed to cause a notice of this award to be published twice in the Evening Tribune, a daily newspaper published and circulated in said City, and hereby designated for that purpose by said Common Council. Passed and adopted by the said Common Council of the said City of San Diego. California, this 3rd day of January, 1928, by the following vote, to-wit: AYES-Councilmen Bruschi, Maire, McMullen and Seifert NOES-None ABSENT-Councilman Dowell HARRY C. CLARK President of the Common Council of the City of San Diego. California. T HEREBY CERTIFY that the above and foregoing Resolution of Award was passed by the Common Council of the said City of San Diego, at the time and by the vote above stated. ALLEN H. WRIGHT City Clerk of the City of San Diego, California, and Ex-Officio Clerk of the Common Council of the City of San Diego. (SEAL) By CLARK M. FOOTE, JR., Deputy.

### RESOLUTION NO. 44051 SUNSET CLIFFS BOULEVARD.

RESOLVED, that the Common Council of the City of San Diego, California, having in open session on the 27th day of December, 1927, opened, examined and publicly declared all sealed proposals or bids for the following work to be done and improvement to be made in said City, to-wit:

said City, to-wit: All the Street work and improvement described in Resolution of Intention No. 43399 adopted by the Common Council, October 31, 1927, and on file in the Office of the City Clerk of said City, for the paving and otherwise improving of SUNSET CLIFFS BOULEVARD, in said City, within the limits and as particularly described in said Resolution of Intention.

For a particular description of the work reference is hereby made to said Resolution of Intention.

The costs and expenses of said work and improvement are to be assessed upon the dis $rac{l}{l}$ trict which is more particularly described in said Resolution of Intention. The said Common Council determined that serial bonds extending over a period of nine years from the second day of January next succeeding the fifteenth day of the next November following their date, bearing interest at the rate of seven per cent. per annum, shall be issued to represent assessments of twenty-five dollars or more for the expenses of said work and improvement, as provided by the Improvement Act of 1911, and amendments thereto. Fordfurther particulars, reference is hereby made to said Resolution of Intention. Said Common Council hereby rejects all of said proposals or bids, except the next herein mentioned, and hereby awards the contract for said work or improvement to the lowest, regular, responsible bidder, to-wit: To G. R. DALEY at the prices named in his bid, for said work, on file in the Office of the Clerk of said City of San Diego, to-wit: 0.1630.06 0.18 0.65 5.20 Removal of existing pavement, as shown on the plans, complete The City Clerk of said City is hereby directed to cause a notice of this award to be published twice in the Evening Tribune, a daily newspaper published and circulated in saia City, and hereby designated for that purpose by said Common Council. Passed and adopted by the said Common Council of the said City of San Diego. California, this 3rd day of January, 1928, by the following vote, to-wit: AYES-Councilmen Bruschi, Maire, McMullen and Seifert NOES-None ABSENT-Councilman Dowell HARRY C. CLARK President of the Common Council of the City of San Diego, California I HEREBY CERTIFY that the above and foregoing Resolution of Award was passed by the Common Council of the said City of San Diego, at the time and by the vote above stated. ALLEN H. WRIGHT City Clerk of the City of San Diego, California, and Ex-Officio Clerk of the Common Council of the City of San Diego. (SEAL) By CLARK M. FOOTE, JR., Deputy. RESOLUTION OF AWARD NO. 44052 ALLEY IN BLOCK 11 UNIVERSITY HEIGHTS AND BLOCK 11. UNIVERSITY HEIGHTS SUBDIVISION OF PUEBLO LOT 1113. RESOLVED, that the Common Council of the City of San Diego, California, having in open session on the 27th day of December, 1927, opened, examined and publicly declared all sealed proposals or bids for the following work to be done and improvement of be made in said City, to-wit: All the Street work and improvement described in Resolution of Intention No. 43402 adopted by the Common Council, October 31, 1927, and on file in the Office of the City Clerk of said City, for the grading, paving and otherwise improving of the ALLEY IN BLOCK 11, UNIVERSITY HEIGHTS AND BLOCK IL UNIVERSITY HEIGHTS SUBDIVISION OF PUEBLO LOT 1113, in said City, within the limits and as particularly described in said Resolution of Intention. For a particular description of the work reference is hereby made to said Resolution of Intention. The costs and expenses of said work and improvement are to be assessed upon the district which is more particularly described in said Resolution of Intention. The said Common Council determined that serial bonds extending over a period of nine years from the second day of January next succeeding the fifteenth day of the next November following their date, bearing interest at the rate of seven per cent. per annum, shall be issued to represent assessments of twenty-five dollars or more for the expenses of said work and improvement, as provided by the Improvement Act of 1911, and amendments thereto. For further particulars, reference is hereby made to said Resolution of Intention. Said Common Council hereby rejects all of said proposals or bids, except the next herein mentioned, and hereby awards the contract for said work or improvement to the lowest, regular, responsible bidder, to-wit: To V. A. OLSON at the prices named in his bid, for said work, on file in the Office of the Clerk of said City of San Diego, to-wit: 

be published twice in the Evening Tribune, a daily newspaper published and circulated in said City, and hereby designated for that purpose by said Common Council. Passed and adopted by the said Common Council of the said City of San Diego, California, this 3rd day of January, 1928, by the following vote, to-wit: AYES-Councilmen Bruschi, Maire, McMullen and Seifert NOES-None ABSENT-Councilman Dowell HARRY C. CLARK President of the Common Council of the City of San Diego. California. I HEREBY CERTIFY that the above and foregoing Resolution of Award was passed by the Common Council of the said City of San Diego, at the time and by the vote above stated. ALLEN H. WRIGHT City Clerk of the City of San Diego, California, and Ex-Officio Clerk of the Common Council of the City of San Diego. (SEAL) f the City of \_\_\_\_\_ By CLARK M. FOOTE, JR., Deputy. RESOLUTION OF AWARD NO. 44053 ALLEY IN GRANDVIEW ADDITION AND BLOCK 53, C.L. CARR'S SUBDIVISION, AND 28TH STREET. RESOLVED, that the Common Council of the City of San Diego, California, having in open session on the 27th day of December, 1927, opened, examined and publicly declared all sealed proposals or bids for the following work to be done and improvement to be made in said City, to-wit:

All the Street work and improvement described in Resolution of Intention No. 43400, adopted by the Common Council, October 31, 1927, and on file in the Office of the City Clerk of said City, for the grading, paving and otherwise improving of the ALLEY IN GRANDVIEW ADD- ITION AND BLOCK 53, C. L. CARR'S SUBDIVISION, and 28TH STREET, in said City, within the limits and as particularly described in said Resolution of Intention.

For a particular description of the work reference is hereby made to said Resolution of Intention.

The costs and expenses of said work and improvement are to be assessed upon the district which is more particularly described in said Resolution of Intention.

The said Common Council determined that serial bonds extending over a period of nine years from the second day of January next succeeding the fifteenth day of the next November following their date, bearing interest at the rate of seven per cent. per annum, shall be issued to represent assessments of twenty-five dollars or more for the expenses of said work and improvement, as provided by the Improvement Act of 1911, and amendments thereto.

For further particulars, reference is hereby made to said Resolution of Intention. Said Common Council hereby rejects all of said proposals or bids, except the next herein mentioned, and hereby awards the contract for said work or improvement to the lowest, regular, responsible bidder, to-wit: To V. A. OLSON at the prices named in his bid, for said work. on file in the Office of the Clerk of said City of San Diego, to-wit:

Excavation, per cubic yard, $\ldots$ $\ldots$ $\ldots$ $\ldots$ $\ldots$ $0$	•40
Embankment, per cubic yard,	.65
Pavement, per square foot,	.19
Sidewalk, per square foot,	
Curb, per lineal foot,	•40
Four-inch sewer laterals. RACH	.00

The City Clerk of said City is hereby directed to cause a notice of this award to be published twice in the Evening Tribune, a daily newspaper published and circulated in said City, and hereby designated for that purpose by said Common Council.

Passed and adopted by the said Common Council of the said City of San Diego, California, this 3rd day of January, 1928, by the following vote, to-wit: AYES-Councilmen Bruschi, Maire, McMullen and Seifert NOES-None

ABSENT-Councilman Dowell

HARRY C. CLARK

By CLARK M. FOOTE, JR.

Deputy.

President of the Common Council of the City of San Diego, California. I HEREBY CERTIFY that the above and foregoing Resolution of Award was passed by the Common Council of the said City of San Diego, at the time and by the vote above stated. ALLEN H. WRIGHT

City Clerk of the City of San Diego, California, and Ex-Officio Clerk of the Common Council of the City of San Diego.

(SEAL)

RESOLUTION OF AWARD NO. 44054

SUNSET CLIFFS LIGHTING DISTRICT NO. 1.

RESOLVED, that the Common Council of the City of San Diego, California, having in open session on the 27th day of December, 1927, opened, examined and publicly declared all seaded proposals or bids offered for doing the following work, to-wit:

The furnishing of electric current for the lighting of the following Streets in the City of San Diego, California, to-wit:

The southwesterly side of POINT LOMA AVENUE, between the southeasterly line of Sunset Cliffs Boulevard and the northwesterly line of Santa Barbara Street;

ADAIR STREET, between the southeasterly line of Sunset Cliffs Boulevard and the northwesterly line of Santa Barbara Street;

TIVOLI STREET, between the southeasterly line of Devonshire Drive and the northwesterly line of Santa Barbara Street;

GRANGER STREET, between the southeasterly line of Devonshire Drive and the northwesterly line of Novara Street;

OSPREY STREET. between the southeasterly line of Sunset Cliffs Boulevard and the northwesterly line of Novara Street;

ALHAMBRA STREET, between the easterly line of Devonshire Drive and the northwesterly line of Novara Street:

TERFACE STREET, between the easterly line of Devonshire Drive and the northwesterly line of Novara Street;

The southeasterly side of SUNSET CLIFFS BOULEVARD, between the northerly line of Hill Street and the southwesterly curb line of Point Loma Avenue;

CORDOVA STREET, between the northerly curb line of Hill Street and the southeasterly line of Sunset Cliffs Boulevard;

DEVONSHIRE DRIVE, between the northwesterly line of Novara Street and the southwesterly line of Adair Street;

EBERS STREET, between the northeasterly line of Adair Street and the southwesterly line of Point Loma Avenue;

FROUDE STREET, between the southwesterly line of Point Loma Avenue and the easterly line of Sunset Cliffs Boulevard;

GUIZOT STREET, between the easterly line of Sunset Cliffs Boulevard and the southwesterly line of Point Loma Avenue;

The northwesterly side of NOVARA STREET, between the southeasterly line of Devonshire. Drive and the westerly line of Santa Barbara Street;

The northwesterly side of SANTA BARBARA STREET, between the southwesterly line of Point Loma Avenue and the southeasterly prolongation of the southwesterly line of the Alley in Block 8, Sunset Cliffs; and

The northerly side of HILL STREET, between the easterly line of Sunset Cliffs Boulevard and the southerly prolongation of the westerly line of Devonshire Drive;

Together with the maintenance of the posts, wires, conduits and lamps on said Streets, within said limits. Such furnishing of electric current and such maintenance of appliances shall be for the period of two years from and after the 1st day of October, 1927, to-wit, to and including the 30th day of September, 1929.

All of said work shall be done strictly in accordance with the plans and specifications contained in the report of the City Engineer of said City, being document entitled: "Engineer's Report for SunsetCliffs Lighting District No. 1," filed October 7, 1927, in the Office of the City Clerk of said City.

Said Common Council hereby rejects all of said proposals or bids, except the next herein mentioned, and hereby awards the contract for said work to the lowest, responsible bidder, to-wit: To SAN DIEGO CONSOLIDATED GAS & ELECTRIC COMPANY at the prices specified in its bid for said work, on file in the Office of the Clerk of said City of San Diego, to-wit: Fifty-one Hundred and Forty-eight Dollars (\$5148.00).

And said Common Council does hereby require and fix the sum of twelve hundred and ninety (1290) dollars as the penal sum of the undertaking to be given for the faithful performance of the contract for the doing of said work.

The Clerk of said City of San Diego is hereby directed to serve written notice upon the said San Diego Consolidated Gas & Electric Company the bidder depositing the said lowest responsible bid, that the contract has been awarded to said bidder, for the doing of said work. AND BE IT FURTHER RESOLVED, that a majority of the members of the Common Council of

said City of San Diego be, and they hereby are, authorized and directed to enter into said contract with said San Diego Consolidated Gas & Electric Company on behalf of said City of San Diego.

Passed and adopted by the said Common Council of the said City of San Diego, California, this 3rd day of January, 1928, by the following vote, to-wit: AYES-Councilmen Bruschi, Maire, McMullen and Seifert NOES-None

ABSENT-Councilman Dowell

HARRY C. CLARK

President of the Common Council of the City of San Diego, California. I HEREBY CERTIFY that the above and foregoing Resolution was passed by the Common Council of the said City of San Diego, at the time and by the vote, above stated. ALLEN H. WRIGHT

	City	Cle:	rk of	the	City	of S	San	Diego	, Cal:	ifo	rnia,	and	Ex-Offi	cio
SEAL)	Clerk	of	the	Commo	n Cou	nci!	l of	said	City	of	San	Diego	•	
				•				By CI	ARK M	• F(	DOTE,	JR.,		

Deputy.

Deputy.

# RESOLUTION OF AWARD NO. 44055

SIXTEENTH STREET LIGHTING DISTRICT NO. 1.

RESOLVED, that the Common Council of the City of San Diego, California, having in open session on the 27th day of December, 1927, opened, examined and publicly declared all sealed proposals or bids offered for doing the following work, to-wit:

The furnishing of electric current for the lighting of SIXTEENTH STREET, between the southerly curb line of C Street and the southerly line of Sherman's Addition, in the City of San Diego, California; together with the maintenance of the posts, wires, conduits and lamps on said Sixteenth Street, within said limits. Such furnishing of electric current and such maintenance of appliances shall be for the period of seven months and eighteen days from and after the 13th day of November, 1927, to-wit, to and including the 30th day of June, 1928.

All of said work shall be done strictly in accordance with the plans and specifications contained in the report of the City Engineer of said City, being document entitled: "Engineer's Report for Sixteenth Street Lighting District No. 1", filed October 7, 1927, in the Office of the City Clerk of said City.

Said Common Council hereby rejects all of said proposals or bids, except the next herein mentioned, and hereby awards the contract for said work to the lowest, responsible bidder, to-wit: To SAN DIEGO CONSOLIDATED GAS & ELECTRIC COMPANY at the prices specified in its bid for said work, on file in the Office of the Clerk of said City of San Diego, to-wit; Twenty-five Hundred and Sixty-seven and 28/100 Dollars (\$2567.28).

And said Common Council does hereby require and fix the sum of six hundred and fifty (650) dollars as the penal sum of the undertaking to be given for the faithful performance of the contract for the doing of said work.

The Clerk of said City of San Diego is hereby directed to serve written notice upon the said San Diego Consolidated Gas & Electric Company the bidder depositing the said lowest responsible bid, that the contract has been awarded to said bidder, for the doing of said work.

AND BE IT FURTHER RESOLVED, that a majority of the members of the Common Council of said City of San Diego be, and they hereby are, authorized and directed to enter into said contract with said San Diego Consolidated Gas & Electric Company on behalf of said City of San Diego.

Passed and adopted by the said Common Council of the said City of San Diego, California, this 3rd day of January, 1928, by the following vote, to-wit: AYES-Councilmen Bruschi, Maire, McMullen and Seifert NOES-None

ABSENT-Councilman Dowell

(SEAL)

# HARRY C. CLARK

President of the Common Council of the City of San Diego, California. I HEREBY CERTIFY that the above and foregoing Resolution was passed by the Common Council of the said City of San Diego, at the time and by the vote, above stated. ALLEN H. WRIGHT

City Clerk of the City of San Diego, California, and Ex-Officio Clerk of the Common Council of said City of San Diego. By CLARK M. FOOTE, JR.,

# RESOLUTION NO. 44056

BE IT RESOLVED by the Common Council of the City of San Diego, as follows: That the City Auditor be, and he is hereby authorized and directed to issue to Henry Welden, c/o Magestic Hotel, 6th & F Streets, a free license to sell pencils outside of the congested district.

# RESOLUTION OF AWARD NO. 44057

LOGAN AVENUE LIGHTING DISTRICT NO. 1.

RESOLVED, that the Common gouncil of the City of San Diego, California, having in open session on the 27th day of December, 1927, opened, examined and publicly declared all sealed proposals or bids offered for doing the following work, to-wit: The furnishing of electric current for the lighting of LOGAN AVENUE, between the

The furnishing of electric current for the lighting of LOGAN AVENUE, between the northwesterly line of Evans Street and the easterly line of 26th Street; and of 26TH STREET, between the southerly line of Marcey Street produced westerly and the northerly line of National Avenue, in the City of San Diego, California; together with the maintenance of the posts, wires, conduits and lamps on said Logan Avenue and 26th Street, within said limits. Such furnishing of electric current and such maintenance of appliances shall be for the period of one year from and after November 16, 1927, to-wit, to and including November 15th, 1928. All of said work shall be done strictly in accordance with the plans and specifica-

All of said work shall be done strictly in accordance with the plans and specifications contained in the report of the City Engineer of said City, being document entitled: "Engineer's Report on Logan Avenue Lighting District No. 1," filed October 7, 1927, in the Office of the City Clerk of said City.

Said Common Council hereby rejects all of said proposals or bids, except the next herein mentioned, and hereby awards the contract for said work to the lowest, responsible bidder, to-wit: To SAN DIEGO CONSOLIDATED GAS & ELECTRIC COMPANY at the prices spedified in its bid for said work, on file in the office of the Clerk of said City of San Diego, to-wit: One Thousand and Twenty Dollars (\$1,020.00).

And said Common Council does hereby require and fix the sum of Two Hundred and fifty-five (255) dollars as the penal sum of the undertaking to be given for the faithful performance of the contract for the doing od said work.

The Clerk of said City of San Diego is hereby directed to serve written notice upon the said SAN DIEGO CONSOLIDATED GAS & ELECTRIC COMPANY the bidder depositing the said lowest responsible bid, that the contract has been awarded to said bidder, for the doing of said work.

AND BE IT FURTHER RESOLVED, that a majority of the members of the Common Council of said City of San Diego be, and they hereby are, authorized and directed to enter into said contract with said SAN DIEGO CONSOLIDATED GAS & ELECTRIC COMPANY on behalf of said City of San Diego.

Passed and adopted by the said Common Council of the said City of San Diego, California, this 3rd day of January, 1928, by the following vote, to-wit: AYES-Councilmen Bruschi, Maire, McMullen and Seifert NOES-None

ABSENT-Councilman Dowell

HARRY C. CLARK

President of the Common Council of the City of San Diego, California. I HEREBY CERTIFY that the above and foregoing Resolution was passed by the Common Council of the said City of San Diego, at the time and by the vote, above stated.

ALLEN H. WRIGHT

City Clerk of the City of San Diego, California, and Ex-Officio Clerk of the Common Council of said City of San Diego. By CLARK M. FOOTE, JR.,

(SEAL)

Deputy.

### RESOLUTION ORDERING WORK NO. 44058 WOOLMAN AVENUE.

RESOLVED, by the Common Council of the City of San Diego, California, that the public interest and convenience require the work hereinafter described to be done, and therefore the said Common Council hereby orders the following work to be done and improvement to be made in said City, to-wit:

All the Street work and improvement described in Resolution of Intention No. 43634 adopted by the Common Council, November 21, 1927, and on file in the Office of the City Clerk of said City, for the grading, paving and otherwise improving of WOOLMAN AVENUE, in said City, within the limits and as particularly described in said Resolution of Intention.

For a particular description of the work reference is hereby made to said Resolution of Intention.

The costs and expenses of said work and improvement are to be assessed upon the district which is more particularly described in said Resolution of Intention.

The said Common Council determined that serial bonds extending over a period of nine years from the second day of January next succeeding the fifteenth day of the next November following their date, bearing interest at the rate of seven per cent. per annum, shall be issued to represent assessments of twenty-five dollars or more for the expenses of said work and improvement, as provided by the Improvement Act of 1911, and amendments thereto.

For further particulars, reference is hereby made to said Resolution of Intention.

The City Clerk of said City is hereby directed to post conspicuously for five (5) days, on or near the Council chamber door of the said Common Council, in the manner and form required by law, a notice with specifications inviting sealed proposals or bids for doing the work ordered; and said Clerk is hereby directed to publish twice in the Evening Tribune, a daily newspaper published and circulated in said City, and hereby designated for that purpose by said Common Council a notice inviting such proposals for doing the said work, and referring to the specifications posted or on file.

Passed and adopted by the Common Council of the said City of San Diego, California, this 3rd day of January, 1928, by the following vote, to-wit: AYES-Councilmen Bruschi, Maire, McMullen and Seifert NOES-None ABSENT-Councilman Dowell

HARRY C. CLARK President of the Common Council of the City of San Diego, California. I HEREBY CERTIFY that the above and foregoing Resolution Ordering Work was passed by the Common Council of the said City of San Diego, at the time and by the vote above stated. ALLEN H. WRIGHT

City Clerk of the City of San Diego, California, and Ex-Officio Clerk of the Common Council of the City of San Diego.

(SEAL)

By CLARK M. FOOTE, JR.,

Deputy.

### RESOLUTION ORDERING WORK NO. 44059

VOLTAIRE STREET, MUIR AVENUE, BRIGHTON AVENUE, CAPE MAY AVENUE, SARATOGA AVENUE, NEWPORT AVENUE, NIAGARA AVENUE, GUIZOT STREET, AND BACON STREET.

RESOLVED, by the Common Council of the City of San Diego, California, that the public interest and convenience require the work hereinafter described to be done, and therefore the said Common Council hereby orders the following work to be done and improvement to be made in said City, to-wit:

All the Street work and improvement described in Resolution of Intention No. 43715. adopted by the Common Council, November 28, 1927, and on file in the Office of the City Clerk of said City, for the grading, paving and otherwise improving of VOLTAIRE STREET, MUIR AVENUE, BRIGHTON AVENUE, CAPE MAY AVENUE, SARATOGA AVENUE, NEWPORT AVENUE, NIAGARA AVENUE, GUIZOT STREET, and BACON STREET, in said City, within the limits and as particularly described in said Resolution of Intention.

For a particular description of the work reference is hereby made to said Resolution of Intention.

The costs and expenses of said work and improvement are to be assessed upon the district which is more particularly described in said Resolution of Intention.

The said Common Council determined that serial bonds extending over a period of nine years from the second day of January next succeeding the fifteenth day of the next November following their date, bearing interest at the rate of sevenaper cent. per annum, shall be issued to represent assessments of twenty-five dollars or more for the expenses of said work and improvement, as provided by the Improvement Act of 1911, and amendments thereto.

For further particulars, reference is hereby made to said Resolution of Intention. The City Clerk of said City is hereby directed to post conspicuously for five (5) days, on or near the Council Chamber door of the said Common Council, in the manner and form

required by law, a notice with specifications inviting sealed proposals or bids for doing the work ordered; and said Clerk is hereby directed to publish twide in the Evening Tribune, a daily newspaper published and circulated in said City, and hereby designated for that purpose by said Common Council a notice inviting such proposals for doing the said work, and referring to the specifications posted or on file. Passed and adopted by the Common Council of the said City of San Diego, California, this 3rd day of January, 1928, by the following vote, to-wit: AYES-Councilmen Bruschi, Maire, McMullen and Seifert NOES-None ABSENT-Councilman Dowell HARRY C. CLARK President of the Common Council of the City of San Diego, California I HEREBY CERTIFY that the above and foregoing Resolution ordering work was passed by the Common Council of the said City of San Diego, at the time and by the vote above stated. ALLEN H. WRIGHT City Clerk of the City of San Diego, California, and Ex-Officio Clerk of the Common Council of the City of San Diego. (SEAL) By CLARK M. FOOTE, JR., Deputy. RESOLUTION ORDERING WORK NO. 44060 POLK AVENUE. RESOLVED, by the Common Council of the City of San Diego, California, that the public interest and convenience require the work hereinafter described to be done, and therefore the said Common Council hereby orders the following work to be done and improvement to be made in said City, to-wit: All the Street work described in Resolution of Intention No. 43635 adopted by the Common Council, November 21, 1927, and on file in the Office of the City Clerk of said City, for the paving and curbing of POLK AVENUE, in said City, within the limits and as particular ly described in said Resolution of Intention. For a particular description of the work reference is hereby made to said Resolution of Intention. The costs and expenses of said work and improvement are to be assessed upon the district which is more particularly described in said Resolution of Intention. The said Common Council determined that serial bonds extending over a period of nine years from the second day of January next succeeding the fifteenth day of the next November following their date, bearing interest at the rate of seven per cent. per annum, shall be issued to represent assessments of twenty-five dollars or more for the expenses of said work and improvement, as provided by the Improvement Act of 1911, and amendments thereto. For further particulars, reference is hereby made to said Resolution of Intention. The City Clerk of said City is hereby directed to post conspicuously for five (5) days, on or near the Council Chamber door of the said Common Council, in the manner and form required by law, a notice with specifications inviting sealed proposals or bids for doing the work ordered; and said Clerk is hereby directed to publish twice in the Evening Tribune, a daily newspaper published and circulated in said City, and hereby designated for that purpose by said Common Council a notice inviting such proposals for doing the said work, and referring to the specifications posted or on file. Passed and adopted by the Common Council of the said City of San Diego, California, this 3rd day of January, 1928, by the following vote, to-wit: AYES-Councilmen Bruschi, Maire, McMullen, and Seifert NOES-None ABSENT-Councilman Dowell HARRY C. CLARK President of the Common Council of the City of San Diego, California. I HEREBY CERTIFY that the above and foregoing Resolution Ordering Work was passed by the Common Council of the said City of San Diego, at the time and by the vote above stated. ALLEN H. WRIGHT City Clerk of the City of San Diego, California, and Ex-Officio Clerk of the Common Council of the City of San Diego. (SEAL) By CLARK M. FOOTE, JR., Deputy.

.

RESOLUTION ORDERING WORK NO. 44061

E STREET.

RESOLVED, by the Common Council of the City of San Diego, California, that the public ingerest and convenience require the work hereinafter described to be done, and therefore

the said Common Council hereby orders the following work to be done and improvement to be made in said City, to-wit:

All the Street work and improvement described in Resolution of Intention No. 43636, adopted by the Common Council of said City on November 21, 1927, and on file in the Office of the City Clerk of said City, for the paving and otherwise improving of E STREET, in said City, within the limits and as particularly described in said Resolution of Intention.

For a particular description of the work reference is hereby made to said Resolution of Intention.

The costs and expenses of said work and improvement are to be assessed upon the district which is more particularly described in said Resolution of Intention.

The said Common Council determined that serial bonds extending over a period of nine years from the second day of January next succeeding the fifteenth day of the next November following their date, bearing interest at the rate of seven per cent. per annum, shall be issued to represent assessments of twenty-five dollars or more for the expenses of said work and improvement, as provided by the Improvement Act of 1911, and amendments thereto.

For further particulars, reference is hereby made to dsaid pResolution of Intention ve (5) The City Clerk of said City is hereby directed to post conspicuously for five (5) days, on or near the Council Chamber door of the said Common Council, in the manner and form required by law, a notice with specifications inviting sealed proposals or bids for doing the work ordered; and said Clerk is hereby directed to publish twice in the Evening Tribune, a daily newspaper published and circulated in said City, and hereby designated for that purpose by said Common Council a notice inviting such proposals for doing the said work, and referring to the specifications posted or on file.

Passed and adopted by the Common Council of the said City of San Diego, California, this 3rd day of January, 1928, by the following vote, to-wit: AYES-Councilmen Bruschi, Maire, McMullen and Seifert NOES-None

ABSENT-Councilman Dowell

HARRY C. CLARK

President of the Common Council of the City of San Diego, California.

I HEREBY CERTIFY that the above and foregoing Resolution Ordering Work was passed by the Common Council of the said City of San Diego, at the time and by the vote above stated. ALLEN H. WRIGHT

City Clerk of the City of San Diego, California, and Ex-Officio Clerk of the Common Council of the City of San Diego. By CLARK M. FOOTE, JR.,

RESOLUTION OF INTENTION NO. 44062

FIRST STREET AND ARBOR DRIVE.

RESOLVED, that it is the intention of the Common Council of the City of San Diego. California, to order the following work to be done and improvement to be made in said City, to-wit:

That portions of FIRST STREET, in said City, between the north line of Lewis Street and a line drawn parallel to and distant 220 feet northerly from the westerly production of the northerly line of Arbor Drive, be graded, and paved with a two-inch Warrenite Bitulithic wearing surface laid upon a four-inch asphalt concrete base, and that cement concrete curbs, cement concrete sidewalks, cement concrete curb inlets and appurtenances, corrugated iron pipe culvert, connections, fittings and appurtenances, cast iron water main, connections, fittings and appurtenances, cast iron gate valves, valve boxes and covers, and copper water service connections and appurtenances be constructed therein;

That the said work hereinabove described on FIRST STREET, between the northerly line of Arbor Drive and a line drawn parallel to and distant 155 feet northerly from the westerly production of the northerly line of Arbor Drive, shall be done to the modified grade shown and indicated upon the plans and profiles on file in the Office of the City Clerk of said City, and hereinafter referred to; and reference is hereby made to said plans and profiles for the description of the grade at which the work is to be done.

That portions of ARBOR DRIVE, in said City, between the easterly line of Front Street and the easterly line of Bachman Place, be paved with a two-inch Warrenite Bitulithic wearing surface laid upon a four-inch asphalt concrete base, and that cement concrete curbs, cement concrete sidewalks, cement concrete curb inlets and appurtenances, corrugated iron pipe culverts, connections, fittings and appurtenances, cement concrete sewer laterals and appurtenances, cast iron water main, connections, fittings and appurtenances, cast iron gate valves, valve boxes and covers, copper water service connections and appurtenances, and wire link highway guard fence be constructed therein.

Reference is hereby made to the Warrenite License Agreement of the Warren Brothers Company of Boston, Massachusetts, dated July 10, 1923, and on file in the Office of the City Clerk of the City of San Diego, under Document No. 152433.

All of the said work hereinbefore generally described shall be constructed in the manner, at the locations, within the limits, of the materials, and of the dimensions as shown upon and in accordance with the plans, profiles, drawings, typical cross-sections and specifications therefore contained in Document No. 215926, on file in the Office of the City Clerk of said City, and copies of which are on file in the Office of the City Engineer of said City, and by this reference thereto all said plans, profiles, drawings, typical crosssections and specifications are made a part hereof.

The said Common Council hereby determines and declares that serial bonds shall be issued to represent each assessment of twenty-five dollars or more remaining unpaid after the full expiration of thirty days from the date of the warrant, to represent the expenses of said work and improvement. Said serial bonds shall extend over a period of nine years from the second day of January next succeeding the fifteenth day of the next November follow ing their date, and an even annual proportion of the principal sum thereof shall be payable by coupon on the second day of January every year after the fifteenth day of the next November following their date until the whole is paid. Said bonds shall bear interest at the rate of seven per cent. per annum, interest payable semi-annually by coupon, on all sums unpaid until the whole of said principal and interest are paid. Said bonds shall be issued and the principal and interest thereof shall be paid under and in pursuance of the Improvement Act of 1911, and amendments thereto.

That the contemplated work and improvement hereinbefore mentioned is in the opinion of said Common Council of more than local and ordinary public benefit, and the expenses of such work and improvement are made chargeable upon the district hereinafter described, and said Common Council does hereby declare said district to be the district benefited by said work and improvement, and to be assessed to pay the costs and expenses thereof. Said district is described assfollows, to-wit: All that real property in the said City of San Diego included within the exterior boundary lines of said district, as shown upon that certain plat No. 1149, indicating the exterior boundary lines of such district, which plat, approved by the Common Council, is on file in the Office of the City Engineer of said City; excepting therefrom all public streets, roads, alleys, avenues and highways. Reference is hereby made

(SEAL)

to said plat for a particular description of such district.

NOTICE IS HEREBY GIVEN, that on Monday, the 30th day of January, 1928, at 10:00 o'clock A.M., in the Council Chamber of the City Hall of said the City of San Diego, any and all persons having any objections to the proposed work or improvement, or to the modified grade to which said work is to be done, may appear before said Common Council and show cause why said proposed improvement should not be carried out in accordance with this Resolution.

That the Clerk of said City be, and he is hereby directed to cause this Resolution of Intention to be published twice in the Evening Tribune, a daily newspaper published and circulated in said City, and hereby designated for that purpose by the Common Council.

That the Street Superintendent of said City shall, after the adoption of this Resolution of Intention, cause to be conspicuously posted along the line of said contemplated work or improvement, at not more than three hundred feet in distance apart, but not less than three in all, notices of the passage of this Resolution of Intention, and when the work to be done is only upon an entire crossing or intersection, or any part thereof, he shall cause such notices to be conspicuously posted in front of each quarter block or irregular block liable to be assessed, and when the work is chargeable upon a district, he shall cause such notices to be conspicuously posted upon all open Streets within such district at not more than three hundred feet in distance apart on each Street so posted; all in the time form and manner required by law; and thereupon said Superintendent of Streets shall cause to be filed in the Office of the City Clerk of said City, an affidavit showing the posting of said notices of improvement.

The Common Council does not deem it advisable that the Clerk mail copies of the notice of improvement to owners or reputed owners, and he is not required to mail the same.

All of the herein proposed work shall be done in pursuance of an Act of the Legislature of the State of California, designated as the "Improvement Act of 1911", approved April 7, 1911, and amendments thereto.

Passed and adopted by the said Common Council of the said <sup>C</sup>ity of San Diego, California, this 3rd day of January, 1928, by the following vote, to-wit: AYES-Councilmen Bruschi, Maire, McMullen and Seifert NOES-None

ABSENT-Councilman Dowell

#### HARFY C. CLARK

President of the Common Council of the City of San Diego, California. I HEREBY CERTIFY that the above and foregoing Resolution of Intention was passed by the Common Council of the said City of San Diego, at the time and by the vote above stated. ALLEN H. WRIGHT

(SEAL)

310

City Clerk of the City of San Diego, California, and Ex-Officio Clerk of the Common Council of the City of San Diego. By CLARK M. FOOTE, JR.,

Deputy.

# RESOLUTION OF INTENTION NO. 44063

MEADE AVENUE, IOWA STREET AND OHIO STREET. RESOLVED, that it is the intention of the Common Council of the City of San Diego, California, to order the following work to be done and improvement to be made in said City, to-wit:

That portions of MEADE AVENUE, in said City, between the easterly line of Utah Street and the westerly line of Iowa Street, be paved with a two-inch asphalt concrete wearing surface laid upon a four-inch asphalt concrete base, and that cast iron water main, connections, fittings and appurtemances, and cast iron gate valves, valve boxes and covers be constructed therein.

That portions of OHIO STREET, in said City, between the south line of El Cajon Avenue and the south line of Lot 3, Partition Map of the East One-half of Pueblo Lot G, be paved with a two-inch asphalt concrete wearing surface laid upon a four-inch asphalt concrete base and that cement concrete curbs, cement concrete sidewalks, cast iron water main, connections, fittings and appurtenances, cast iron gate valves, valve boxes and covers, cast iron fire hydrant, connections, fittings and appurtenances, and copper water service connection and appurtenances be constructed therein.

That portions of IOWA STREET, in said City, between the easterly production of the northerly line of Meade Avenue and a line drawn parallel to and distant 25 feet southerly from the easterly production of the southerly line of Meade Avenue, be paved with a twoinch asphalt concrete wearing surface laid upon a four-inch asphalt concrete base.

All of the said work hereinbefore generally described shall be constructed in the manner, at the locations, within the limits, of the materials, and of the dimensions as shown upon and in accordance with the plans, profiles, drawings, typical cross-sections and specifications therefor contained in Document No. 216216, on file in the Office of the City Clerk of said City, and copies of which are on file in the Office of the City Engineer of said City, and by this reference thereto all said plans, profiles, drawings, typical cross-sections and specifications are made a part hereof.

The said Common Council hereby determines and declares that serial bonds shall be issued to represent each assessment of twenty-five dollars or more remaining unpaid after the full expiration of thirty days from the date of the warrant, to represent the expenses of said work and improvement. Said serial bonds shall extend over a period of nine years from the second day of January next succeeding the fifteenth day of the next November following their date, and an even annual proportion of the principal sum thereof shall be payable by coupon on the second day of January every year after the fifteenth day of the next November following their date until the whole is paid. Said bonds shall bear interest at the rate of seven per cent. per annum, interest payable semi-annually by coupon, on all sums unpaid until the whole of said principal and interest are paid. Said bonds shall be issued and the principal and interest thereof shall be paid under and in pursuance of the Improvement Act of 1911, and amendments thereto.

That the contemplated work and improvement hereinbefore mentioned is in the opinion of said Common Council of more than local and ordinary public benefit, and the expenses of such work and improvement are made chargeable upon the district hereinafter described, and said Common Council does hereby declare said district to be the district benefited by said work and improvement, and to be assessed to pay the costs and expenses thereof. Said district is described as follows, to-wit: All that real property in the said City of San Diego included within the exterior boundary lines of said district, as shown upon that certain plat No. 1121, indicating the exterior boundary lines of such district, which plat, approved by the Common Council, is on file in the office of the City Engineer of said City; excepting therefrom all public streets, roads, alleys, avenues and highways. Reference is hereby made to said plat for a particular description of such district.

NOTICE IS HEREBY GIVEN, that on Monday, the 50th day of January, 1928, at 10:00

o'clock A.M., in the Council Chamber of the City Hall of said The City of San Diego, any and all persons having any objections to the proposed work or improvement may appear before said Common Council and show cause why said proposed improvementshould not be carried out in accordance with this Resolution.

That the Clerk of said City be, and he is hereby directed to cause this Resolution of Intention to be published twice in the Evening Tribune, a daily newspaper published and circulated in said City, and hereby designated for that purpose by the Common Council.

That the Street Superintendent of said City shall, after the adoption of this Resolution of Intention, cause to be conspicuously posted along the line of said contemplated work or improvement, at not more than three hundred feet in distance apart, but not less than three in all, notices of the passage of this Resolution of Intention, and when the work to be done is only upon an entire crossing or intersection, or any part thereof, he shall cause such notices to be conspicuously posted in front of each quarter block or irregular block liable to be assessed, and when the work is chargeable upon a district, he shall cause such notices to be conspicuously posted upon all open Streets within such district at not more than three hundred feet in distance apart on each Street so posted; all in the time, form and manner required by law; and thereupon-said Superintendent of Streets shall cause to be filed in the Office of the City Clerk of said City, and affidavit showing the posting of said notices of improvement.

The Common Council does not deem it advisable that the Clerk mail copies of the Notice of Improvement to owners or reputed owners, and he is not required to mail the same.

All of the herein proposed work shall be done in pursuance of an Act of the Legislature of the State of California, designated as the "Improvement Act of 1911," approved April 7, 1911, and amendments thereto.

Passed and adopted by the said Common Council of the said City of San Diego, California, this 3rd day of January, 1928, by the following vote, to-wit: AYES-Councilmen Bruschi, Maire, McMullen and Seifert

NOES=None

ABSENT-Councilman Dowell

HARRY C. CLARK

President of the Common Council of the City of San Diego, California.

I HEREBY CERTIFY that the above and foregoing Resolution of Intention was passed by the Common Council of the said City of San Diego, at the time and by the vote above stated. ALLEN H. WRIGHT

(SEAL)

City Clerk of the City of San Diego, California, and Ex-Officio Clerk of the Common Council of the City of San Diego. By CLARK M. FOOTE, JR.;

Deputy.

311

RESOLUTION OF INTENTION NO. 44064 LANDIS STREET.

RESOLVED, that it is the intention of the Common Council of the City of San Diego, California, to order the following work to be done and improvement to be made in said City, to-wit:

That portions of LANDIS STREET, in said City, between the east line of Central Avenue and the west line of Euclid Avenue, be graded, and paved with a two-inch asphalt concrete wearing surface laid upon a four-inch asphalt concrete base, and that cement concrete sidewalks, cement concrete curbs, cast iron water main, connections, fittings and appurtenances, and cast iron gate valves, valve boxes and covers be constructed therein.

All of the said work hereinbefore generally described shall be constructed in the manner, at the locations, within the limits, of the materials, and of the dimensions as shown upon and in accordance with the plans, profiles, drawings, typical cross-sections and specifications therefor contained in Document No. 215985, on file in the Office of the City Clerk of said City, and copies of which are on file in the Office of the City Engineer of said City, and by this reference thereto all said plans, profiles, drawings, typical cross-sections and specifications are made a part hereof.

The said Common Council hereby determines and declares that serial bonds shall be issued to represent each assessment of twenty-five dollars or more remaining unpaid after the full expiration of thirty days from the date of the warrant, to represent the expenses of said work and improvement. Said serial bonds shall extend over a period of nine years from the second day of January next succeeding the fifteenth day of the next November following their date, and an even annual proportion of the principal sum thereof shall be payable by coupon on the second day of January every year after the fifteenth day of the next November following their date until the whole is paid. Said bonds shall bear interest at the rate of seven per cent. per annum, interest payable semi-annually by coupon, on all sums unpaid until the whole of said principal and interest are paid. Said bonds shall be issued and the principal and interest thereof shall be paid under and in pursuance of the Improvement A ct of 1911, and amendments thereto.

That the contemplated work and improvement hereinbefore mentioned is in the opinion of said Common Council of more than local and ordinary public benefit, and the expenses of such work and improvement are made chargeable upon the district hereinafter described, and said Common Council does hereby declare said district to be the district benefited by said work and improvement, and to be assessed to pay the costs and expenses thereof. Said district is described as follows, to-wit: All the real property in the said City of San Diego included within the exterior boundary lines of said district, as shown upon that certain plat No. 1148, indicating the exterior boundary lines of such district, which plat, approved by the Common Council, is on file in the Office of the City Engineer of said City; excepting therefrom all public streets, roads, alleys, avenues and highways. Reference is hereby made to said plat for a particular description of such district.

said plat for a particular description of such district. NOTICE IS HEREBY GIVEN, that on Monday, the 30th day of January, 1928, at 10:00 o'clock A.M., in the Council Chamber of the City Hall of said The City of San Diego, any and all persons having any objections to the proposed work or improvement may appear before said Common Council and show cause why said proposed improvement should not be carried out in accordance with this Resolution.

That the Clerk of said City be, and he is hereby directed to cause this Resolution of Intention to be published twice in the Evening Tribune, a daily newspaper published and circulated in said City, and hereby designated for that purpose by the Common Council.

That the Street Superintendent of said City shall, after the adoption of this Resolu ion of intention, cause to be conspicuously posted along the line of said contemplated work or improvement, at not more than three hundred feet in distance apart, but not less than three in all, notices of the passage of this Resolution of Intention, and when the work to be done is only upon an entire crossing or intersection; or any part thereof, he shall cause such notices to be conspicuously posted in front of each quarter block or irregular block liable to be assessed, and when the work is chargeable upon a district, he shall cause such notices to be conspicuously posted upon all open Streets within such district at not more than three hundred feet in distance apart on each Street so posted; all in the time, form and manner required by law; and thereupon said Superintendent of Streets shall cause to be filed in the Office of the City Clerk of said City, an affidavit showing the posting of said notices of

improvement.

The Common Council does not deem it advisable that the Clerk mail copies of the Notice of Improvement to owners or reputed owners, and he is not required to mail the same.

All of the herein proposed work shall be done in pursuance of an Act of the Legislature of the State of California, designated as the "Improvement Act of 1911," approved April 7, 1911, and amendments thereto.

Passed and adopted by the said Common Council of the said City of San Diego, California, this 3rd day of January, 1928, by the following vote, to-wit: A YES-Councilmen Bruschi, Maire, McMullen and Seifert

NOES-None

ABSENT-Councilman Dowell

HARRY C. CLARK

President of the Common Council of the City of San Diego, California. I HEREBY CERTIFY that the above and foregoing Resolution of Intention was passed by the Common Council of the said City of San Diego, at the time and by the vote above stated. ALLEN H. WRIGHT City Clerk of the City of San Diego, California, and Ex-Officio

(SEAL)

Clerk of the Common Council of the City of San Diego. By CLARK M. FOOTE, JR.,

Deputy.

# RESOLUTION OF INTENTION NO. 44065

LOMA PASS AND SHERIDAN AVENUE.

RESOLVED, that it is the intention of the Common Council of the City of San Diego, California, to order the following work to be done and improvement to be made in said City, to-wit: That portions of LOMA PASS, in said City, between the southerly line of Sunset Boulevard and the southwesterly production of the southeasterly line of Sheridan Avenue, be graded, and paved with a two-inch asphalt concrete wearing surface laid upon a four-inch asphalt concrete base, and that cement concrete curbs, cement concrete curb inlets and appurtenances, cement concrete culverts, connections, fittings and appurtenances, corrugated iron pipe culvert, connections, fittings and appurtenances, and cement concrete junction box, connections, fittings and appurtenances be constructed therein;

That the said work hereinabove described on LOMA PASS, between the southwesterly production of the southeasterly line of Sheridan Avenue and a line drawn at right angles to the westerly line of Loma Pass at a point on said westerly line distant 53.37 feet northerly from the southeasterly corner of Lot 1, Block A, Resubdivision of Blocks 7, 8, 10 and a portion of 9, and Lot A, Inspiration Heights, shall be done to the grade shown and indicated upon the plans and profiles on file in the Office of the City Clerk of said City, and hereinafter referred to; and reference is hereby made to said plans and profiles for the description of the grade at which the work is to be done.

That portions of SHERIDAN AVENUE, in said City, between the easterly line of Homa Pass and the westerly line of Alameda Drive, be graded, and paved with a two-inch asphalt concrete wearing surface laid upon a four-inch asphalt concrete base, and that cement concrete curbs, cement concrete curb inlets and appurtenances, cement concrete culvert, connections, fittings and appurtenances, and cast iron water main, connections, fittings and appurtenances be constructed therein;

THAT the said work hereinabove described on SHERIDAN AVENUE, between the easterly line of Loma Pass and a line drawn at right angles to the northwesterly line of Sheridan Avenue at a point on the northwesterly line of Sheridan Avenue distant 82.96 feet southwesterly from the southeasterly corner of Lot 6, Block 6, Amended Map of Block 2 and 6, Inspiration Heights, shall be done to the grade shown and indicated upon the plans and profiles on file in the Office of the City Clerk of said City, and hereinafter referred to; and reference is hereby made to said plans and profiles for the description of the grade at which the work is to be done.

All of the said work hereinbefore generally described shall be constructed in the manner, at the locations, within the limits, of the materials, and of the dimensions as shown upon and in accordance with the plans, profiles, drawings, typical cross-sections and specifications therefor contained in Document No. 214757, on file in the Office of the City Clerk of said City, and copies of which are on file in the Office of the City Engineer of said City, and by this reference thereto all said plans, profiles, drawings, typical cross-sections and specifications are made a part hereof.

The said Common Council hereby determines and declares that serial bonds shall be issued to represent each assessment of twenty-five dollars or more remaining unpaid after the full expiration of thirty days from the date of the warrant, to represent the expenses of said work and improvement. Said serial bonds shall extend over a period of nine years from the second day of January next succeeding the fifteenth day of the next November following their date, and an exen annual proportion of the principal sum thereof shall be payable by coupon on the second day of January every year after the fifteenth day of the next November following their date until the whole is paid. Said bonds shall bear interest at the rate of seven per cent. per annum, interest payable semi-annually by coupon, on all sums unpaid until the whole of said principal and interest are paid. Said bonds shall be issued and the principal and interest thereof shall be paid under and in pursuance of the Improvement Act of 1911, and amendments thereto.

That the contemplated work and improvement hereinbefore mentioned is in the opinion of said Common Council of more than local and ordinary public benefit, and the expenses of such work and improvement are made chargeable upon the district hereinafter described, and said Common Council does hereby declare said district to be the district benefited by said work and improvement, and to be assessed to pay the costs and expenses thereof. Said district is described as follows, to-wit: All that real property in the said City of San Diego included within the exterior boundary lines of said district, as shown upon that certain plat No. 1145, indicating the exterior boundary lines of such district, which plat, approved by the Common Council, is on file in the Office of the City Engineer of said City; excepting therefrom all public streets, roads, alleys, avenues and highways. Reference is hereby made to said plat for a particular description of such district.

NOTICE IS HEREBY GIVEN, that on Monday, the 30th day of January, 1928, at 10:00 o'clock A.M., in the Council Chamber of the City Hall of said The City of San Diego, any and all persons having any objections to the proposed work or improvement, or to the grade to which said work is to be done, may appear before said Common Council and show cause why said proposed improvement should not be carried out in accordance with this Resolution.

That the Clerk of said City be, and he is hereby directed to cause this Resolution of Intention to be published twice in the Evening Tribune, a daily newspaper published and circulated in said City, and hereby designated for that purpose by the Common Council.

That the Street Superintendent of said City shall, after the adoption of this

Resolution of Intention, cause to be conspicuously posted along the line of said contemplated work or improvement, at not more than three hundred feet in distance apart, but not less than three in all, notices of the passage of this Resolution of Intention, and when the work to be done is only upon an entire crossing or intersection, or any part thereof, he shall cause such notices to be conspicuously posted in front of each quarter block or irregular block liable to be assessed, and when the work is chargeable upon a district, he shall cause such notices to be conspicuously posted upon all open Streets within such district at not more then three hundred feet in distance apart on each Street so posted; all in the time, form and manner required by law; and thereupon said Superintendent of Streets shall cause to be filed in the Office of the City Clerk of said City, an affidavit showing the posting of said notices of improvement.

The Common Council does not deem it advisable that the Clerk mail copies of the notice of improvement to owners or reputed owners, and he is not required to mail the same.

All of the herein proposed work shall be done in pursuance of an Act of the Legislature of the State of California, designated as the "Improvement Act of 1911", approved April 7, 1911, and amendments thereto.

Passed and adopted by the said Common Council of the said City of San Diego, California, this 3rd day of January, 1928, by the following vote, to-wit: AYES-Councilmen Bruschi, Maire, McMullen and Seifert

### NOES-None

ABSENT-Councilman Dowell

#### HARRY C. CLARK

President of the Common Council of the City of San Diego, California. I HEREBY CERTIFY that the above and foregoing Resolution of Intention was passed by the Common Council of the said City of San Diego, at the time and by the vote above stated. ALLEN H. WRIGHT City Clerk of the City of San Diego, California, and Ex-Officio Clerk of the Common Council of the City of San Diego. By CLARK M. FOOTE, JR., Deputy.

#### RESOLUTION OF INTENTION NO. 44066

ORNAMENTAL LIGHTING SYSTEM ON FOURTH STREET AND WALNUT AVENUE.

RESOLVED, that it is the intention of the Common Council of the City of San Diego, California, to order the following work to be done and improvement to be made in said City, to-wit:

That an ORNAMENTAL LIGHTING SYSTEM, consisting of pressed steel lighting standards, cement concrete foundations, globes, refractors, lamps, canopies, safety coils, metal conduits, cables, wires, fittings and appurtenances, be constructed in, over and across the following Streets in said City, to-wit:

FOURTH STREET, between the north curb line of Ivy Street and the south curb line of Robinson Street; and

WALNUT AVENUE, between the west line of Fourth Street produced south and the east line of Fourth Street produced north.

All of the said work hereinbefore generally described shall be constructed in the manner, at the locations, within the limits, of the materials, and of the dimensions as shown upon and in accordance with the plans, profiles, drawings, typical cross-sections and specifications therefor contained in Document No. 216215, on file in the Office of the City Clerk of said City, and copies of which are on file in the Office of the City Engineer of said City, and by this reference thereto all said plans, profiles, drawings, typical cross-sections and specifications are made a part hereof.

The said Common Council hereby determines and declares that serial bonds shall be issued to represent each assessment of twenty-five dollars or more remaining unpaid after the full expiration of thirty days from the date of the warrant, to represent the expenses of said work and improvement. Said serial bonds shall extend over a period of nine years from the second day of January next succeeding the fifteenth day of the next November following their date, and an even annual proportion of the principal sum thereof shall be payable by coupon on the second day of January every year after the fifteenth day of the next November following their date until the whole is paid. Said bonds shall bear interest at the rate of seven per cent. per annum, interest payable semi-annually by coupon, on all sums unpaid until the whole of said principal and interest are paid. Said bonds shall be issued and the principal and interest thereof shall be paid under and in pursuance of the Improvement Act of 1911, and amendments thereto.

That the contemplated work and improvement hereinbefore mentioned is in the opinion of said Common Council of more than local and ordinary public benefit, and the expenses of such work and improvement are made chargeable upon the district hereinafter described, and said Common Council does hereby declare said district to be the district benefited by said work and improvement, and to be assessed to pay the costs and expenses thereof. Said district is described as follows, to-wit: All that real property in the said City of San Diego included within the exterior boundary lines of said district, as shown upon that certain plat No. 1028, indicating the exterior boundary lines of such district, which plat, approved by the Common Council, is on file in the Office of the City Engineer of said City; excepting therefrom all public Streets, roads, alleys, avenues and highways. Reference is hereby made to said plat for a particular description of such district.

NOTICE IS HEREBY GIVEN, that on Monday, the 30th day of January, 1928, at 10:00 o'clock A.M., in the Council Chamber of the City Hall of said The City of San Diego, any and all persons having any objections to the proposed work or improvement may appear before said Common Council and show cause why said proposed improvement should not be carried out in accordance with this Resolution.

That the Clerk of said City be, and he is hereby directed to cause this Resolution of Intention to be published twice in the Evening Tribune, a daily newspaper published and circulated in said City, and hereby designated for that purpose by the Common Council.

That the Street Superintendent of said City shall, after the adoption of this Resolution of Intention, cause to be conspicuously posted along the line of said contemplated work or improvement, at not more than three hundred feet in distance apart, but not less than three in all, notices of the passage of this Resolution of Intention, and when the work to be done is only upon an entire crossing or intersection, or any part thereof, he shall cause such notices to be conspicuously posted in front of each quarter block or irregular block liable to be assessed, and when the work is chargeable upon a district, he shall cause such notices to be conspicuously posted upon all open streets within such district at not more then three hundred feet in distance apart on each Street so posted; all in the time, form and manner required by law; and thereupon said Superintendent of Streets shall cause to be filed in the Office of the City Clerk of said City, an affidavit showing the posting of said notices of improvement.

The Common Council does not deem it advisable that the Clerk mail copies of the Notice of Improvement to owners or reputed owners, and he is not required to mail the same.

All of the herein proposed work shall be done in pursuance of an Act of the Legislature of the State of California, designated as the "Improvement Act of 1911," approved April 7, 1911, and amendments thereto. Passed and adopted by the said Common Council of the said City of San Diego, California, this 3rd day of January, 1928, by the following vote, to-wit: AYES\_Councilmen Bruschi, Maire, McMullen and Seifert NOES-None ABSENT-Councilman Dowell HARRY C. CLARK President of the Common Council of the City of San Diego, California. I HEREBY CERTIFY that the above and foregoing Resolution of Intention was passed by the Common Council of the said City of San Diego, at the time and by the vote above stated. ALLEN H. WRIGHT City Clerk of the City of San Diego, California, and Ex-Officio SEAL) Clerk of the Common Council of the City of San Diego. By CLARK M. FOOTE, JR., Deputy. , . , , ; RESOLUTION NO. 44067 BE IT RESOLVED by the Common Council of the City of San Diego, as follows: That the Diagram of the property affected or benefited by the work of improvement to be done on Marcey Avenue and Logan Avenue, paving, in said City of San Diego, as described in Resolution of Intention No. 41950, and to be assessed to pay the expenses thereof, which said diagram has been made by the City Engineer of the City of San Diego, California, pursuant to directions from this Common Council, and which said diagram is dated December 30th, 1927, be, and the same is hereby approved. And the Clerk of said City is directed at the same time of this approval, to certify the fact and date thereof, and to immediately deliver said diagram so certified to the Superintendent of Streets of said City.

R E S O L U T I O N NO. 44068 DIRECTING NOTICE OF FILING OF ASSESSMENT AND OF THE TIME AND PLACE OF HEARING THEREOF.

314

RESOLVED, by the Common Council of the City of San Diego, California: That the City Clerk of said City be, and he is hereby, authorized and directed to give notice of the filing by the Superintendent of Streets of said City of his assessment No. 1090, made to cover the costs and expenses of the work done upon 60th Street, Esther Street, 59th Street, Alice Street, 58th Street, El Cerrito Drive, Madison Avenue, Ashby Street, El Cajon Avenue, Adams Avenue in said City, under Resolution of Intention No.40225, adopted January 10, 1927, by said Council and also of the time and the place, to be therein fixed by said Clerk, when all persons interested in said work or assessment will be heard by said Common Council, by posting, mailing and publishing such notice in manner and form required by law, requiring all persons interested therein and feeling aggrieved thereby, to file in writing their appeals therefrom, prior to the day fixed for said hearing. Such notice shall be published twice in the EVENING TRIBUNE, a newspaper published and circulated daily in said City (except Sunday) and hereby designated for that purpose. The first publication of such notice shall be not less than fifteen (15) days before the time fixed for such hearing.

# R E S O L U T I O N NO. 44069 DIRECTING NOTICE OF FILING OF ASSESSMENT AND OF THE TIME AND PLACE OF HEARING THEREOF.

RESOLVED, By the Common Council of the City of San Diego, California: That the City Clerk of said City be, and he is hereby authorized and directed to give notice of the filing by the Superintendent of Streets of said City of his assessment No.1089 made to cover the costs and expenses of the work done upon Long Branch Avenue in said City; under Resolution of Intention No. 40764, adopted February 28, 1927, by said Council and also of the time and the place, to be therein fixed by said Clerk, when all persons interested in said work or assessment will be heard by said Common Council, by posting, mailing and publishing such notice in manner and form required by law, requiring all persons interested therein and feeling aggrieved thereby, to file in writing their appeals therefrom, prior to the day fixed for said hearing. Such notice shall be published twice in the EVENING TRIBUNE, a news paper published and circulated daily in said City (except Sunday) and hereby designated for that purpose. The first publication of such notice shall be not less than fifteen (15) days before the time fixed for such hearing.

# R E S O L U T I O N NO. 44070 DIRECTING NOTICE OF FILING OF ASSESSMENT AND OF THE TIME AND PLACE OF HEARING THEREOF.-

RESOLVED, by the Common Council of the City of San Diego, California: That the City Clerk of said City be, and he is hereby, authorized and directed to give notice of the filing by the Superintendent of Streets of said City of his assessment No. 1091, made to cover the costs and expenses of the work done upon 36th Street, Pardee Street, 35th Street, Francis Street, Tompkins Street, L Street and Imperial Avenue in said City, under Resolution of Intention No. 40396, adopted January 24, 1927, by said Council and also of the time and the place, to be therein fixed by said Clerk, when all persons interested in said work or assessment will be heard by said Common Council, by posting, mailing and publishing such notice in manner and form required by law, requiring all persons interested therein and feeling aggrieved thereby, to file in writing their appeals therefrom, prior to the day fixed for said hearing. Such notice shall be published twice in the EVENING TRIBUNE, a newspaper published and circulated daily in said City (except Sunday) and hereby designated for that purpose. The first publication of such notice shall be not less than fifteen (15) days before the time fixed for such hearing.

# RESOLUTION NO. 44071 DIRECTING NOTICE OF FILING OF ASSESSMENT AND OF THE TIME AND PLACE OF HEARING THEREOF.

RESOLVED, by the Common Council of the City of San Diego, California: That the Sity Clerk of said City be, and he is hereby, atthcrized and directed to give notice of the filing by the Superintendent of Streets of said City of his assessment No. 1092, made to cover the costs and expenses of the work done upon Alley, Block 9, Subdivision of Lots 20 to 50, Block N, Teralta, Orange Avenue and Polk Avenue in said City, under Resolution of Intention No. 41157, adopted April 4, 1927, by said Council and also of the time and the place, to be therein fixed by said Clerk, when all persons interested in said work or assessment will be heard by said Common Council, by posting, mailing and publishing such notice in manner and form required by law, requiring all persons interested therein and feeling aggrieved thereby, to file in writing their appeals therefrom, prior to the day fixed for said hearing. Such notice shall be published twice in the EVENING TRIBUNE, a newspaper published and circulated daily in said City (except Sunday) and hereby designated for that purpose. The first publication of such notice shall be not less than fifteen (15) days before the time fixed for such hearing.

# RESOLUTION NO. 44072

DIRECTING NOTICE OF FILING OF ASSESSMENT AND OF THE

TIME AND PLACE OF HEARING THEREOF.

RESOLVED, by the Common Council of the City of San Diego, California:

That the City Clerk of said City be, and he is hereby, authorized and directed to give notice of the filing by the Superintendent of Streets of said City of his assessment No. 1093, made to cover the costs and expenses of the work done upon Alley, Block 61, Amended Map of City Heights in said City, under Resolution of Intention No. 41890, adopted June 6, 1927, by said Council and also of the time and the place, to be therein fixed by said Clerk, when all persons interested in said work or assessment will be heard by said Common Council, by posting, mailing and publishing such notice in manner and form required by law, requiring all persons interested therein and feeling aggrieved thereby, to file in writing their appeals therefrom, prior to the day fixed for said hearing. Such notice shall be published twice in the EVENING TRIBUNE, a newspaper published and circulated daily in said City (except Sunday) and hereby designated for that purpose. The first publication of such notice shall be not less than fifteen (15) days before the time fixed for such hearing.

# RESOLUTION NO. 44073

BE IT RESOLVED by the Common Council of the City of San Diego, as follows:

That the Common Council here by rejects all of the proposals and bids offered for doing the work ordered in Resolution Ordering Work No. 43709, adopted by said Common Council on November 28, 1927, for the paving and otherwise improving of FOURTH STREET and PUBLIC RIGHT-OF-WAY, in said City, within the limits described in Resolution of Intention No. 43337, adopted by the Common Council, October 24, 1927. BE IT FURTHER RESOLVED, that Resolution No. 43323, adopted by the Common Council on

BE IT FURTHER RESOLVED, that Resolution No. 43323, adopted by the Common Council on October 24, 1927, approving the plans submitted under Document No. 213605 for the improvement of said FOURTH STREET, between the north line of Lewis Street and a line drawn parallel to and distant 275 feet north from the north line of Arbor Drive, and of a PUBLIC RIGHT-OF-WAY over a portion of Fourth Street closed, in said City, and Resolution of Intention No. 43337, adopted by the Common Council on October 24, 1927, for the improvement of said Fourth Street and Public Right-of-Way, be, and the said Resolutions are hereby repealed, and the proceedings taken subsequent thereto are hereby abandoned.

### RESOLUTION NO. 44074

BE IT RESOLVED by the Common Council of the City of San Diego, as follows: That the City Engineer is hereby directed to furnish this Common Council with plans, drawings, typical cross-sections and specifications for the construction of sidewalks on NARRAGANSETT AVENUE, between Sunset Cliffs Boulevard and Guizot Street, in said City.

That said City Engineer is further directed to prepare a plat showing the exterior boundaries of the district of lands in said City to be affected and benefited by, and to be assessed to pay the costs and expenses of said improvement.

# RESOLUTION NO. 44075

BE IT RESOLVED by the Common Council of the City of San Diego, as follows: That permission be, and it is here by granted to the Independent Electrical Company to erect a sign at 333 B Street, for the Continental Building and Loan Co., said sign to be 8 inches wider than is usually allowed.

### RESOLUTION NO. 44076

BE IT RESOLVED by the Common Council of the City of San Diego, as follows: That the City Euditor be, and he is hereby authorized and directed to issue to Spiros Stavos, 1858 Julian Avenue, a free license for a period of six months ending June 30th, 1928, to sell fruit and vegetables.

### RESOLUTION NO. 44077

BE IT RESOLVED by the Common Council of the City of San Diego, as follows: That the City Engineer is hereby directed to furnish this Common Council with plans, drawings, typical cross-sections and specifications for the grading and paving of the ALLEY IN BLOCK 5, Blair's Highland Addition, in said City.

That said City Engineer is further directed to prepare a plat showing the exterior boundaries of the district of lands in said City to be affected and benefited by, and to be assessed to pay the costs and expenses of said improvement.

#### RESOLUTION NO. 44078

BE IT RESOLVED by the Common Council of the City of San Diego, as follows: That the City Engineer is hereby directed to furnish this Common Council with plans, drawings, typical cross-sections and specifications for the paving of the ALLEY IN BLOCK 129, UNIVERSITY HEIGHTS, in said City.

That said City Engineer is further directed to prepare a plat showing the exterior boundaries of the district of lands in said City to be affected and benefited by, and to be assessed to pay the costs and expenses of said improvement.

#### RESOLUTION NO. 44079

BE IT RESOLVED by the Common Council of the City of San Diego, as follows: That the City Engineer is hereby directed to furnish this Common Council with elevations for the establishment of the grade of COMMONWEALTH AVENUE, between Ivy Street and Juniper Street, in said City.

RESOLUTION NO. 44080

BE IT RESOLVED by the Common Council of the City of San Diego, as follows:

That the City Engineer is here by directed to furnish this Common Council with plans, drawings, typical cross-sections and specifications for the paving, with asphalt concrete pavement, open specifications, of FOURTH STREET, between Lewis Street and a line 275 feet north of the north line of Arbor Drive, in said City, according to the recommendations of the City Engineer filed December 27, 1927, under Document No. 217107, in the Office of the City Clerk.

That said City Engineer is further directed to prepare a plat showing the exterior boundaries of the district of lands in said City to be affected and benefited by, and to be assessed to pay the costs and expenses of said improvement.

### RESOLUTION NO. 44081

BE IT RESOLVED by the Common Council of the City of San Diego, as follows:

That the City Engineer is here by directed to furnish this Common Council with plans, drawings, typical cross-sections and specifications for the paving of G STREET, between 27th Street and 28th Street, in said City.

That said City Engineer is further directed to prepare a plat showing the exterior boundaries of the district of lands in said City to be affected and benefited by, and to be assessed to pay the costs and expenses of said improvement.

#### RESOLUTION NO. 44082

BE IT RESOLVED by the Common Council of the City of San Diego, as follows:

That the City Engineer is hereby directed to furnish this Common Council with plans, drawings, typical cross-sections and specifications for the installation of WATER MAINS to serve LOMA ALTA NO. 2, in said City.

That said City Engineer is further directed to prepare a plat showing the exterior boundaries of the district of lands in said City to be affected and benefited by, and to be assessed to pay the costs and expenses of said improvement.

316

#### R E S O L U T I O N NO. 44083

BE IT RESOLVED by the Common Council of the City of San Diego, as follows: That the City Engineer is hereby directed to furnish this Common Council with plans, drawings, typical cross-sections and specifications for the paving of POLK AVENUE, between Wabash Avenue and Swift Avenue, in said City, with a four-inch asphalt base and twoinch Warrenite Bitulithic wearing surface.

That said City Engineer is further directed to prepare a plat showing the exterior boundaries of the district of lands in said City to be affected and bænefited by, and to be assessed to pay the costs and expenses of said improvement.

#### RESOLUTION NO. 44084

BE IT RESOLVED by the Common Council of the City of San Diego, as follows: That the City Engineer is hereby directed to furnish this Common Council with plans, drawings, typical cross-sections and specifications for the paving, with a Warrenite pavement of 37TH STREET, between El Cajon Avenue and Mountain View Drive, in said City.

That said City Engineer is further directed to prepare a plat showing the exterior boundaries of the district of lands in said City to be affected and behefited by, and to be assessed to pay the costs and expenses of said improvement.

#### RESOLUTION NO. 44085

BE IT RESOLVED by the Common Council of the City of San Diego, as follows: That the City Engineer is hereby directed to furnish this Common Council with plans, drawings, typical cross-sections and specifications for the paving, sidewalking and curbing of 28TH STREET, between National Avenue and Colton Avenue, in said City.

That said City Engineer is further directed to prepare a plat showing the exterior boundaries of the district of lands in said City to be affected and benefited by, and to be assessed to pay the costs and expenses of said improvement.

### RESOLUTION NO. 44086

BE IT RESOLVED by the Common Council of the City of San Diego, as follows: That a majority of the members of the Common Council of said City are hereby authorized and empowered to enter into a lease with Jack V. Reavis for the leasing to said City of of a portion of the premises at 666 Second Street, in said City, to be used as a City Justice's Court room, for the term of one year, commencing January 1st, 1928, at a rental as follows: One hundred and fifty dollars (\$150.00) per month for the first six months of said term, and one hundred and seventy-five dollars (\$175.00) per month for the remaining six months of said term.

### RESOLUTION NO. 44087

BE IT RESOLVED by the Common Council of the City of San Diego, as follows: That the City Auditor be, and he is hereby authorized and directed to issue to John A. Oats a free license to play musical instruments on the S treet, subject to location instructions from the Police Department.

### RESOLUTION NO. 44088

BE IT RESOLVED by the Common Council of the City of S an Diego, as follows: That the City Auditor be, and he is hereby authorized and directed to issue to Ceasar Jacobson, 347 Hawthorn Street, a free license to sell fruit and vegetables.

### RESOLUTION NO. 44089

BE IT RESOLVED BY the Common Council of the City of San Diego, as follows: That the City Auditor be, and he is hereby authorized and directed to issue to Morris Greenberg, 216 - 24th Street, a free license to sell fruit and vegetables from house to house.

# RESOLUTION NO. 44090

BE IT RESOLVED by the Common Council of the City of San Diego, as follows: That the City Auditor be, and he is hereby authorized and directed to issue to A shley Ward, 849 - 10th Street, a free license to sell pencils and gum on the Street, subject to location instructions from the Police Department.

RESOLUTION NO. 44091

BE IT RESOLVED by the Common Council of the City of San Diego, as follows: That an extension of sixty (60) days time from January 7th, 1928, be, and it is hereby granted to the V. R. Dennis Construction Company, within which to complete the contract for paving and otherwise improving Albatross Street and Walnut Avenue, as more particularly described in Resolution of Intention No. 42192.

The Superintendent of Streets is hereby authorized and directed to endorse said time upon the contract for the doing of said work.

### RESOLUTION NO. 44092

BE IT RESOLVED by the Common Council of the City of S an Diego, as follows: That Wm. Templeton Johnson, Park Commissioner, be, and he is hereby granted an extension of fifteen (15) days time from December 24th, 1927, on his leave of absence granted in Resolution No. 43736.

### RESOLUTION NO. 44093

. .

BE IT RESOLVED by the Common Council of the City of San Diego, as follows: That permission be, and it is hereby granted to the San Diego Trust and Savings Bank to move a light standard from its present location 85 feet south of the south line of C Street to a point 8 feet farther south; providing the cost of moving said light is paid by the San Diego Trust and Savings Bank.

, **1** ,

### RESOLUTION NO. 44094

BE IT RESOLVED by the Common Council of the City of San Diego, as follows: That Resolution No. 43904 and Resolution of Intention No. 43016, for paving Hamilton Street between El Cajon and University Avenues, be and the same are hereby repealed. The City Engineer is hereby directed to submit plans for this work with a wearing surface of Warrenite-Bitulithic material as petitioned for under Document No. 199883.

えきがていた シルドーム

317

# RESOLUTION NO. 44095

OVERRULING AND SUSTAINING APPEALS AND MODIFYING ASSESSMENT - ACACIA; UNA AND OTHER STREETS.

1 st all and a start

BE IT RESOLVED by the Common Council of the City of San Diego, as follows: That the appeal of Sydney A. Smith, filed in the Office of the City Clerk, December 30, 1927, under Document No. 217444, from the Superintendent of Streets' Assessment No. 1080, made to cover the costs and expenses of the work done upon ACACIA STREET; UNA STREET, VESTA STREET, WODEN STREET and 38TH STREET, in said City, under Resolution of Intention No. 41412, adopted by the Common Council April 25, 1927, be, and the said appeal is hereby overruled.

BE IT FURTHER RESOLVED, that the appeal of J. C. Hartley, filed in the Office of the City Clerk, December 31, 1927, under Document No. 217491, from the Superintendent of S treets' said Assessment No. 1080 for the above mentioned work, be, and the said appeal is hereby sustained.

AND BE IT FURTHER RESOLVED, that the Superintendent of Streets' said Assessment No 1080, be, and the same is hereby modified in the following particulars, to-wit:

Ο,	be,			ne is hereby									a		
•••				represented								56.24 t			
				represented								30.25 t			
				represented								21.22			
				represented											
				represented								2.17 1			
				represented								2.17 1			
				represented								2.17			
				represented								2.17			
				represented								2.17			
				represented								2.17			
				represented								2.17			
				represented											
;				represented											
				represented								2.17			
				represented								2.17			
				represented								2.17 t			
				represented								2.17 t			
				represented								2.17 t			
				represented								2.17 1			
				represented								2.17 1			
				represented								2.17 1			
				represented								2.17 1		-	
				represented.								1.22 t			
				represented								2.17 1			
		The	amount	represented	by	Assessment	No.	347	is	changed	from	\$		127.32;	
				represented								2.82 t			
		The	amount	represented	by	Assessment	No.	349	is	changed	from	\$ 1.87 1			
		The	amount	represented	by	Assessment	No:	374	is	changed	from	\$ 62.55			
		The	amount	represented	by-	Assessment	No.	375-	is	changed	from	\$ 64.12 1			
		The	amount	represented	by	Assessment	No.	377	is	changed-	from	\$ 0.99 1			
				represented								2.17			
				represented								2.17			
				represented								2.17 1			
				represented								2.17			
				represented								2.17 1			ł
				represented								2.17 1			
				represented								2.17 1	п		l I
				represented								2.17			
				represented								2.17 1			
				represented											
				represented											
				represented								1.85 t			
				represented								2.17 1			
				represented											
				represented								2.17 t			
				represented								2.17 t			
				represented	•					<u> </u>		 64.11 t			
				represented								62.55 t			
				represented								1-87 t			İ.
				represented								1.87 1			
				represented								1.87 1		1.95;	
				represented								1.87 1			
				represented								1.87 t			
				represented								1.87 t			
				represented								0.31 t			
		The	amount	represented	by	Assessment	No.	453	is	changed	from	\$ 1.87 ·t			
				represented								0.93 1			
				represented								0.93 t			
				represented								1.87 1			
				represented								1.87 1			
				represented								2.03 t			
				represented								2.17 t			
				represented								2.17 t			
				represented								2.17 t			
				represented								2.17			
				represented								2.17 t			
				represented								2.17 1			
				represented								126.67 t			
				represented								2.17 t			
				represented	-					-		 2.17 t	co \$	2725;	
		The	amount	represented	by	assessment	No.	497	is	changed	from	\$ 2.17 t	to \$	2.25;	
										•			7	,	

2:25; The amount represented by Assessment No. 498 is changed from \$ 2.17 to \$ The amount represented by Assessment No. 499 is changed from \$ 2.17 to \$ 2.25; 2.17 to \$ 2.25; The amount represented by Assessment No. 500 is changed from \$ The amount represented by Assessment No. 501 is changed from \$ 2.17 to \$ 2.25; 2.17 to \$ 2.25; 2.17 to \$ 2.25; The amount represented by Assessment No. 502 is changed from \$ The amount represented by Assessment No. 503 is changed from \$ 2.17 to \$ 2.25; The amount represented by Assessment No. 504 is changed from \$ The amount represented by Assessment No. 505 is changed from \$ 2.17 to \$ 2.25; The amount represented by Assessment No. 506 is changed from \$ 126.71 to \$ 127.32; 57.40; The amount represented by Assessment No. 527 is changed from \$ 55.47 to \$ The amount represented by Assessment No. 531 is changed from \$ 50.79 to \$ 52.94; The amount represented by Assessment No. 655 is changed from \$ 126.71 to \$ 127.32; 2.17 to \$ The amount represented by Assessment No. 656 is changed from \$ 2.25; 2.25; The amount represented by Assessment No. 657 is changed from \$ 2.17 to \$ The amount represented by Assessment No. 658 is changed from \$ 2.17 to \$ 2.25; The amount represented by Assessment No. 659 is changed from \$ 2.17 to \$ 2.25; The amount represented by Assessment No. 660 is changed from \$ \$ 2.17 to 2.25; The amount represented by Assessment No. 661 is changed from \$ 2.17 to 2.25; The amount represented by Assessment No. 662 is changed from \$ 2.17 to 2.25; The amount represented by Assessment No. 663 is changed from \$ 2.17 to \$ ' 2.25; The amount represented by Assessment No. 664 is changed from \$ 2.17 to 2.25; \$ The amount represented by Assessment No. 665 is changed from \$ 2.17 to 2.25; The amount represented by Assessment No. 666 is changed from \$ 2.17 to \$ 2.25; The amount represented by Assessment No. 680 is changed from \$ 126.71 to \$ 127.32; The amount represented by Assessment No. 681 is changed from 2.17 to \$ 2.25; The amount represented by Assessment No. 682 is changed from 2.17 to 2.25; 2.17 to The amount represented by Assessment No. 683 is changed from \$ 2.25; The amount represented by Assessment No. 684 is changed from 2.17 to 2.25; The amount represented by Assessment No. 685 is changed from \$ 2.17 to 2.25; The amount represented by Assessment No. 686 is changed from \$ 2.17 to 2.25; The amount represented by Assessment No. 687 is changed from \$ The amount represented by Assessment No. 688 is changed from \$ 2.17 to 2.25; 2.25; 2.17.to The amount represented by Assessment No. 689 is changed from \$ 2.17 to 2.25; The amount represented by Assessment No. 690 is changed from \$ 2.17 to \$ 2.25; \$ The amount represented by Assessment No. 691 is changed from \$ 2.17 to 2.25; The amount represented by-Assessment No. 692 is changed from \$ 2.17 to \$ 2.25; 2.17 to \$ The amount represented by Assessment No. 693 is changed from \$ 2.25; 2.25; The amount represented by Assessment No. 694 is changed from \$ 2.17 to \$ The amount represented by Assessment No. 695 is changed from \$ 2.17 to \$ 2.25; The amount represented by Assessment No. 696 is changed from \$ 2.17 to \$ 2.25; 2.25; The amount represented by Assessment No. 697 is changed from \$ 2.17 to \$ The amount represented by Assessment No. 698 is changed from \$ 2.17 to \$ 2.25; 2.17 to \$ The amount represented by Assessment No. 699 is changed from \$ 2.25; 2.17 to The amount represented by Assessment No. 700 is changed from \$ \$ 2.25; 2.17 to The amount represented by Assessment No. 701 is changed from \$ \$ 2.25; 2.17 to \$ The amount represented by Assessment No. 702 is changed from \$ 2.25; The amount represented by Assessment No. 703 is changed from \$ 126.71 to \$ 127.32; The amount represented by Assessment No. 726 is changed from \$ 126.71 to \$ 127.32; The amount represented by Assessment No. 727 is changed from \$ 2.17 to \$ 2.25; 2.17 to \$ The amount represented by Assessment No. 728 is changed from \$ 2.25; 2.17 to \$ The amount represented by Assessment No. 729 is changed from \$ 2.25; The amount represented by Assessment No. 730 is changed from \$ 2.17 to \$ 2.25; The amount represented by Assessment No. 731 is changed from \$ 2.17 to \$ 2.25; 2.25; The amount represented by Assessment No. 732 is changed from \$ 2.17 to \$ The amount represented by Assessment No. 733 is changed from \$ \$ 2.17 to 2.25; The amount represented by Assessment No. 734 is changed from \$ 2.17 to \$ 2.25; The amount represented by Assessment No. 735 is changed from \$ \$ 2.17 to 2.25; The amount represented by Assessment No. 736 is changed from \$ \$ 2.17 to 2.25; The amount represented by Assessment No. 737 is changed from \$ 2.17 to \$ 2.25; The amount represented by Assessment No. 738 is changed from \$ 2.17 to \$ 2.25; The amount represented by Assessment No. 738 is changed from \$ The amount represented by Assessment No. 739 is changed from \$ The amount represented by Assessment No. 740 is changed from \$ The amount represented by Assessment No. 741 is changed from \$ The amount represented by Assessment No. 742 is changed from \$ The amount represented by Assessment No. 743 is changed from \$ The amount represented by Assessment No. 744 is changed from \$ The amount represented by Assessment No. 745 is changed from \$ The amount represented by Assessment No. 745 is changed from \$ The amount represented by Assessment No. 745 is changed from \$ The amount represented by Assessment No. 745 is changed from \$ 2.17 to \$ 2.25; 2.17 to \$

318

The amount represented by Assessment No. 745 is changed from \$ 2.17 to \$ 2.25; The amount represented by Assessment No. 746 is changed from \$ 2.17 to \$ 2.25; The amount represented by Assessment No. 747 is changed from \$ 2.17 to \$ 2.25; The amount represented by Assessment No. 748 is changed from \$ 2.17 to \$ 2.25; The amount represented by Assessment No. 749 is changed from \$ 126.71 to \$ 127.32; The amount represented by Assessment No. 750 is changed from \$ 2.17 to \$ 2.25; The amount represented by Assessment No. 750 is changed from \$ 2.17 to \$ 2.25; The amount represented by Assessment No. 751 is changed from \$ 2.17 to \$ 2.25; The amount represented by Assessment No. 752 is changed from \$ 2.17 to \$ 2.25; The amount represented by Assessment No. 753 is changed from \$ 2.17 to \$ 2.25; The amount represented by Assessment No. 753 is changed from \$ 2.17 to \$ 2.25; The amount represented by Assessment No. 754 is changed from \$ 2.17 to \$ 2.25; The amount represented by Assessment No. 754 is changed from \$ 2.17 to \$ 2.25; The amount represented by Assessment No. 755 is changed from \$ 2.17 to \$ 2.25; The amount represented by Assessment No. 755 is changed from \$ 2.17 to \$ 2.25; The amount represented by Assessment No. 755 is changed from \$ 2.17 to \$ 2.25; The amount represented by Assessment No. 756 is changed from \$ 2.17 to \$ 2.25; The amount represented by Assessment No. 757 is changed from \$ 2.17 to \$ 2.25; The amount represented by Assessment No. 758 is changed from \$ 2.17 to \$ 2.25; The amount represented by Assessment No. 759 is changed from \$ 2.17 to \$ 2.25; The amount represented by Assessment No. 760 is changed from \$ 2.17 to \$ 2.25; The amount represented by Assessment No. 761 is changed from \$ 126.71 to \$ 127.32: AND BE IT FURTHER RESOLVED that the said Superintendent of Streets of said City be and he is hereby authorized and directed to amend and modify the original Assessment No. 1080 to conform to the modifications thereof as hereinabove determined. Passed and adopted by said Common Council of the said City of San Diego, California, this 3rd day of January, 1928, by the following vote, to 9wit: AYES-Councilmen Bruschi, Maire, McMullen and Seifert NOES-None ABSENT-Councilman Dowell HARRY C. CLARK . President of the Common Council of the City of San Diego, California. I HEREBY CERTIFY that the above and foregoing Resolution was passed by the Common Council of the said City of San Diego, at the time and by the vote above stated.

2.25;

ALLEN H. WRIGHT City Clerk of the City of San Diego, California, and Ex-Officio Clerk of the Common Council of the City of San Diego. By CLARK M. FOOTE; JR.

Deputy.

319

### RESOLUTION NO. 44096 CONFIRMING AMENDED ASSESSMENT - ACACIA; UNA AND OTHER STREETS.

BE IT RESOLVED by the Common Council of the City of San Diego, as follows: That the Superintendent of Streets' diagram and Assessment No. 1080, made to cover the costs and expenses of the work done upon ACACIA STREET, UNA STREET, VESTA STREET, WODEN STREET, and 38TH STREET, in said City, under Resolution of Intention No. 41412, adopted by the Common Council April 25, 1927, as-corrected and modified by Resolution Nol 44095, be, and the said diagram and assessment are hereby confirmed and approved as so corrected and modified;

And the Superintendent of Streets is hereby authorized and directed to attach his warrant to the said assessment and record and issue the same in the manner and form required by law.

### R E S O L U T I O N NO. 44097OVERRULING AND SUSTAINING APPEALS AND MODIFYING DIA-GRAM AND ASSESSMENT - CORONADO AVENUE? DEL MAR AVENUE AND OTHERS.

BE IT RESOLVED; by the Common Council of the City of San Diego, as follows:

That the appeal of Rudolp Hoerner and Stella Hoerner, filed in the Office of the City Clerk of said City, December 20, 1927, under Document No. 216926; and the appeal of E.F.Russell, filed in the Office of said City Clerk, December 27, 1927, under Document No.217161; and the appeal of O. P. Fletcher, filed in the Office of said City Clerk, December 22, 1927, under Document No. 216991; and the appeal of H. N. Cable, filed in the Office of said City Clerk December 24, 1927, under Document No. 217156; and the appeal of James H. Armstrong and Ida I. Armstrong, filed in the Office of said City Clerk, December 19, 1927, under Document No. 216855; and the appeal of L. Owen Van Hook, Jr., and Jessie M. Van Hook, filed in the Office of said City Clerk, December 27, 1927, under Document No. 21-7160; and the appeal of R.G.Topping, filed in the Office of said City Clerk, December 20, 1927, under Document No. 216922; and the appeal of Estella M. Thorne, filed in the Office of said City Clerk, December 24, 1927, under Document No. 217111; all\_from the Superintendent of Streets' Assessment No. 1077, made to cover the costs and expenses of the work done upon CORONADO AVENUE; DEL MAR AVENUE; ORCHARD AVENUE PESCADERO AVENUE, EBERS STREET, FROUDE STREET and GUIZOT STREET, in said City, under Resolution of Intention No. 40228, adopted by the Common Council, January 10, 1927, be, and the said appeals are, and each of them is, hereby overruled.

BE IT FURTHER RESOLVED, that the appeal of Helen V. Murphy, filed in the Office of said City Clerk, December 22, 1927, under Document No. 216990; and the appeal of Helen V. Murphy, filed in the Office of said City Clerk, December 17, 1927, under Document No. 216776; and the appeal of Orlando Hayes, filed in the Office of said City Clerk, December 23, 1927, under Document No. 217061, all from the Superintendent of Streets' Assessment No. 1077 for the above mentioned work, be, and the said appeals are and each of them is, hereby sustained.

And BE IT FURTHER RESOLVED, that the Superintendent of Streets, be, and he is hereby ordered and directed to modify and correct the diagram of the property affected and benefited by the work and improvement, as described in Resolution of Intention No. 40228, adopted by the Common Council, January 10, 1927, in the following particulars, to-wit:

Change the lot and parcel of land represented on said diagram by Assessment No. 617, to conform to the following description, to-wit:

The southerly 40 feet of Lot 45, Block 18, Ocean Beach;

Change the lot and parcel of land represented on said diagram by Assessment No. 618 to conform to the following description, to-wit:

The Southerly 40 feet of Lot 46, Block 18, Ocean Beach;

Change the lot and parcel of land represented on said diagram by Assessment No. 619 to conform to the following description, to-wit:

The Southerly 40 feet of Lot 47, Block 18, Ocean Beach;

Change the lot and parcel of land represented on said diagram by Assessment No. 620 to conform to the following description, to-wit:

The Southerly 40 feet of Lot 48, Block 18, Ocean Beach;

That Assessment No. 1414 shall represent the northerly 100 feet of Lot 48, Block 18, Ocean Beach:

That Assessment No. 1415 shall represent the northerly 100 feet of Lot 47. Block 18.

(SEAL)

		Ina	L ASSES	sment NO. T.	±το	snall repre-	sent the	110	runeriy .	TOO Teer	OT TO	, 47 <b>,</b>	BTOCK TO	∍,
	Ocean					_			-			•		
		Tha	t Asses	sment No. 14	416	shall repre-	sent the	no	rtherly	100 feet	of Lot	; 46,	Block 18	З,
	Ocean											•		•
		Tha	t Asses	sment No. 14	417	shall repre	sent the	no	rtherly	100 feet	of Lot	; 45,	Block 18	З,
,	Ocean											-	1	•
		AND	BE IT 1	FURTHER RES	OLVE:	D, that the	Superin	ten	dent of	Streets!	said A	ssess	sment No.	•
	1077,	be, a	and the	same is he	reby	modified in	n the fo	110	wing par	ticulars	, to-wi	t:		
		The	amount	represented	l by	Assessment	No. 617	is	changed	from \$	43.56	to \$	12.45;	
						Assessment					43.56	to \$	12.45;	
						Assessment					43.96	to \$	12.56;	
						Assessment					104.92		29.97;	
						Assessment					44.30			
						Assessment					44.30		40.35;	
						Assessment					16.94		15.48;	
						Assessment					11.91		10.84;	
						Assessment							40.35;	)
	× .					Assessment					44.30		40.35;	
						Assessment					1.20		1.67;	
						Assessment					1.00		1.39;	
						Assessment					1.00		1.39;	
						Assessment					4.98		6.95;	
					•	Assessment			0	· ·	29.90		41.68;	
				•	•	Assessment			•		11.56	•	16.12;	
						Assessment					61.07		80.70;	
				-	-	Assessment			-		62.38		82.01;	
						Assessment					63.69		83.32;	
				-	•	Assessment			-		65.00			
		The	amount	represented	i by	Assessment	No.1126	is	changed	from \$	66.31	to \$	85.94;	

74.00 to \$ 67.6**9**; The amount represented by Assessment No. 1131 is changed from \$ 134.63 to \$ 122.75; 83.21 to \$ 75.91; The amount represented by Assessment No. 1132 is changed from \$ 13.64 to \$ 13.33; The amount represented by Assessment No. 1133 is changed from \$ 1.67; The amount represented by Assessment No. 1134 is changed from \$ 1.86 to \$ The amount represented by Assessment No. 1135 is changed from \$ 1.86 to \$ 1.67; 1.86 to \$ 1.67; The amount represented by Assessment No. 1136 is changed from \$ The amount represented by Assessment No. 1137 is changed from \$ 1.86 to \$ 1.67 The amount represented by Assessment No. 1138 is changed from \$ 1.86 to \$ 1.67 The amount represented by Assessment No. 1139 is changed from \$ 1.86 to \$ 1.67 The amount represented by Assessment No. 1157 is changed from \$ 74.95; 82.19 to \$ 83.32; 91.20 to \$ The amount represented by Assessment No. 1158 is changed from \$ The amount represented by Assessment No. 1159 is changed from \$ 92.51 to \$ 84.63; The amount represented by Assessment No. 1160 is changed from \$ 85.94; 93.82 to \$ The amount represented by Assessment No. 1161 is changed from \$ 196.44 to \$ 188.56; The amount represented by Assessment No. 1172 is changed from \$ 196.44 to \$ 188.56; 85.94; The amount represented by Assessment No. 1173 is changed from \$ 93.82 to \$ 84.63; 92.51 to \$ The amount represented by Assessment No. 1174 is changed from \$ 83.32; The amount represented by Assessment No. 1175 is changed from \$ 91.20 to \$ The amount represented by Assessment No. 1176 is changed from \$ 86.94 to \$ 79.34; Thexamount represented xby xAssessment xNox x1414 xfor xthe Assess the lands represented by Assessment No. 1414 for the sum of \$ 74.95; Assess the lands represented by Assessment No. 1415 for the sum of \$ 31.40; Assess the lands represented by Assessment No. 1416 for the sum of \$ 31.11: Assess the lands represented by Assessment No. 1417 for the sum of \$ 31.11; AND BE IT FURTHER RESOLVED that the said Superintendent of Streets of said City be, and he is hereby authorized and directed to amend and modify the diagram and original Assessment No. 1077 to conform to the modifications thereof as hereinabove determined. Passed and adopted by the said Common Council of the said City of San Diego, California, this 3rd day of January, 1928, by the following vote, to-wit: AYES-Councilmen Bruschi, Maire, McMullen and Seifert NOES-None ABSENT-Councilman Dowell HARRY C. CLARK President of the Common Council of the City of San Diego, California. I HEREBY CERTIFY that the above and foregoing Resolution was passed by the Common Council of the said City of San Diego, at the time and by the vote, above stated. ALLEN H. WRIGHT City Clerk of the City of San Diego, California, and Ex-Officio (SEAL) Clerk of the Common Council of the City of San Diego. By CLARK M. FOOTE; JR., Deputy. RESOLUTION NO. 44098 CONFIRMING AMENDED DIAGRAM AND ASSESSMENT - CORONADO AVE. AND OTHERS.

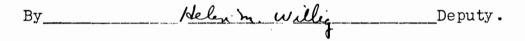
68:74;

BE IT RESOLVED by the Common Council of the City of San Diego, as follows: That the Superintendent of Streets' diagram and Assessment No. 1077, made to cover the costs and expenses of the work done upon CORONADO AVENUE, DEL MAR AVENUE, ORCHARD AVENUE, PESCADERO AVENUE, EBERS STREET, FROUDE STREET and GUIZOT STREET, in said City, under Resolution of Intention No. 40228, adopted by the Common Council, January 10, 1927, as corrected and modified by Resolution No. 44097, be, and the said diagram and assessment are hereby confirmed and approved as so corrected and modified;

And the Superintendent of Streets is hereby authorized and directed to attach his warrant to the said assessment and record and issue the same in the manner and form required by law.

I HEREBY CERTIFY that the above and foregoing is a full, true and correct copy of Resolutions Nos. 44039, 44040, 44041, 44042, 44043, 44044, 44045, 44046, 44047, 44048, 44049, 44050, 44051, 44052, 44053, 44054, 44055, 44056, 44057, 44058, 44059, 44060, 44061, 44062, 44063, 44064, 44065, 44066, 44067, 44068, 44069, 44070, 44071, 44072, 44073, 44074, 44075, 44076, 44077, 44078, 44079, 44080, 44081, 44082, 44083, 44084, 44085, 44086, 44087, 44088, 44089, 44090, 44091, 44092, 44093, 44094, 44095, 44096, 44097, 44098, of the Resolutions of City of San Diego, California, as adopted by the Common Council of said City on the 3rd day แย of January, 1928.

> ALLEN H. WRIGHT City Clerk of the City of San Diego, California.



RESOLUTION NO. 44099

BE IT RESOLVED by the Common Council of the City of San Diego, as follows: That the City Auditor be, and he is hereby authorized and directed to issue to Ah Kim, 669 - 1st Street, a free license to sell fruit and vegetables.

### RESOLUTION NO. 44100

BE IT RESOLVED by the Common Council of the City of San Diego, as follows: That the City Auditor be, and he is hereby authorized and directed to issue to Ah Sing, 221 J Street, a free license to sell fruit and vegetables.

#### R E S O L U T I O N NO. 44101

BE IT RESOLVED by the Common Council of the City of San Diego, as follows: That the City Auditor be, and he is hereby authorized and directed to issue to A.B.Mattson, 4385 Alabama Street, a free license to sell fruit and vegetables.

RESOLUTION NO. 44102

BE IT RESOLVED by the Common Council of the City of San Diego, as follows: That the City Auditor be, and he is hereby authorized and directed to issue to Ernest L. Campbell, c/o Angelus Hotel, Room 70, City, a free license to sell pencils on the Street, subject to location instructions from the Police Department.

RESOLUTION NO. 44103

BE IT RESOLVED by the Common Council of the City of San Diego, as follows: That the City Auditor be, and he is hereby authorized and directed to issue to Tom Moon, 460 - 3rd Street, a free license to sell fruit and vegetables.

RESOLUTION NO. 44104

BE IT RESOLVED by the Common Council of the City of San Diego; as follows: That the City Auditor be, and he is hereby authorized and directed to issue to Henry C. Wood, 4165 Landis Street, a free license to sell Indian Foot Relief in the City of San Diego.

# RESOLUTION NO. 44105

BE IT RESOLVED by the Common Council of the City of San Diego, as follows: That the Health Department be, and they are hereby authorized and directed to issue to J. H. Lemmon, 665 - 7th Street, a free food handling permit to sell peanuts; popcorn, etc., at a stand on Fifth and Market Streets.

> R E S O L U T I O N NO. 44106 ACCEPTING THE BID OF ANGLO LONDON PARIS COMPANY FOR \$15,000.00 EL CAPITAN DAM BONDS OF THE CITY OF SAN DIEGO, CALIFORNIA.

OF SAN DIEGO; CALIFORNIA. BE IT RESOLVED, by the Common Council of the City of San Diego, as follows: That the bid of ANGLO LONDON PARIS COMPANY, of date, December 31, 1927, to purchase fifteen thousand dollars (\$15,000.00) El Capitan Dam Bonds of the City of San Diego, which said bid has been filed in the Office of the City Clerk of said City on January 3rd, 1928, under Document No. 217629, be, and the same is hereby accepted. That said bid hereby accepted is in the following words and figures, to-wit:

"ANGLO LONDON PARIS COMPANY San Francisco

December 31, 1927.

Honorable Common Council, City of San Diego, California.

Gentlemen:

For \$15,000 par value El Capitan Dam Bonds of the City of San Diego, we hereby bid you par and accrued interest to date of delivery, plus a premium of \$218.00

The bonds above bid for are more particularly described as follows: \$15,000 par value El Capitan Dam bonds of the City of San Diego, California; dated January 1, 1925; of the denomination of \$1,000 each; bearing interest at the rate of five per cent (5%) per annum; payable semi-annually; and maturing:

\$15,000 par value on January 1, 1930.

The above bid is made with the understanding that if successful, we shall be furnished, without cost to ourselves, with the satisfactory opinion of Messrs. Thomson, Wood & Hoffman of New York, City, New York, approving the legality of the above bonds in all respects.

Enclosed please find our certified check for \$160. drawn upon the Anglo & London Paris National Bank, which is to be returned to us in the event this bid is not accepted.

Very truly yours,

#### ANGLO LONDON PARIS COMPANY

MSP.T

### By M. S. Prosser

Encl."

hat said El Capitan Dam Bonds are hereby sold and awarded to said Anglo London

	That said El Capitan Dam Bonds are hereby sold and awarded to said Anglo London	
	Paris Company, upon the terms of said bid, as hereinabove set forth.	
Ì	That the City Clerk of said City be, and he is hereby authorized and directed, upon	
- 1	receipt of the Treasurer's receipt for the amount of said bid, to deliver said bonds to said	1,
		i
	purchaser.	1
	Passed and adopted by the said Common Council of the said City of San Diego,	
	California, this 5th day of January, 1928, by the following vote; to-wit:	
	AYES-Councilmen Bruschi, Maire, McMullen and Seifert	
1		
	NOES-None	
	ABSENT-Councilman Dowell	
	HARRY C. CLARK	ŀ
	President of the Common Council of the City of San Diego, California	
- 1	T UEDEDY CEDMINY that the change and connect of the original participation of the connect of the	•
	I HEREBY CERTIFY that the above and foregoing Resolution was passed by the Common	
	Council of the said City of San Diego, at the time and by the vote, above stated.	
	ALLEN H. WRIGHT	1
	City Clerk of the City of San Diego, California, and Ex-Officio	1
	(SEAL) Clerk of the Common Coucil of the of the City of San Diego.	
	By CLARK M. FOOTE; JR.	
	Deputy.	
		1.
	RESOLUTION NO. 44107	1
	WHEREAS, An Act of the Legislature of the State of California, regulating and	
	licensing businesses handling motor vehicle fuels (Statutes of 1923, page 571, as amended	
	May 23, 1925), created a "Motor Vehicle Fuel Fund;" and	
	WHEREAS, Section 13, sub-section b of said Act provides:	
	"One-half of all moneys remaining in said 'motor vehicle fuel fund' after the	
	a second hand is a second of the house here here here here here the acustic of the	
	refunds herein provided for have been paid shall be paid therefrom to the counties of the State as hereinafter provided in the proportion which the number of vehicles registered in	1.
	State as neremaiter provided in one properties and a conteres registered in	·
		1

each of said counties bears to the total number of such vehicles registered in the State as determined by the places of residence of the owners to whom the registration certificates for such vehicles have been issued by the state during the current year, and it is hereby made the duty of the motor vehicle department to furnish to the State controller a record of the number of such registrations by counties. All such amounts so paid to the several counties shall be paid into a special road improvement fund. Such fund shall be expended by the County receiving it exclusively in the construction and maintenance of roads, bridges and culverts in each such county. In the event that any county has not established such a road fund, its proportion of such fund shall be retained by the state until provision for such a road fund has been made, and it shall then be paid over to such county." and,

WHEREAS; no part of said money is expended for the construction and maintenance of roads within the City of San Diego; and

WHEREAS, certain roads within the City of San Diego are of benefit to and used by the County of San Diego generally; and

WHEREAS, it is the belief of this Common Council that a part of the moneys received by the County of San Diego from said fund should be expended in the construction and maintenance of roads in the City of San Diego, NOW, THEREFORE,

BE IT RESOLVED by the Common Council of the City of San Diego, as follows:

That the Board of Supervisors of the County of San Diego be, and said Board is hereby requested to provide for the expenditure of a part of said money in the construction and maintenance of roads within the limits of the City of San Diego.

BE IT FURTHER RESOLVED, that a certified copy of this resolution be presented to the Board of Supervisors of San Diego County.

Passed and adopted by the said Common Council of the said City of San Diego, California, this 5th day of January, 1928, by the following vote, to-wit: AYES-Councilmen Bruschi, Maire, McMullen and Seifert

. . .

NOES-None ABSENT-Councilman Dowell

#### HARRY C. CLARK

President of the Common Council of the City of San Diego, California I HEREBY CERTIFY that the above and foregoing Resolution was passed by the Common Council of the said City of San Diego, at the time and by the vote, above stated. ALLEN H. WRIGHT

City Clerk of the City of San Diego, California, and Ex-Officio Clerk of the Common Council of the City of San Diego. By CLARK M. FOOTE, JR.,

(SEAL)

Deputy.

I HEREBY CERTIFY that the above and foregoing is a full, true and correct copy of Resolutions Nos. 44099, 44100, 44101, 44102, 44103, 44104, 44105, 44106, 44107, of the Resolutions of the City of San Diego, California, as adopted by the Common Council of said City on the 5th day of January, 1928.

> ALLEN H. WRIGHT City Clerk of the City of San Diego, Calif.

By\_\_\_\_\_ Helen m Willig Deputy.

# RESOLUTEION NO. 44108

BE IT RESOLVED by the Common Council of the City of San Diego, as follows: That the appeal of A. C. Billon, filed in the Office of the City Clerk, January 5th, 1928, under Document No. 217756, from the Superintendent of Streets' Assessment No. 1085, made to cover the costs and expenses of the work done upon ELM STREET, in said City, under Resolution of Intention No. 40763, adopted by the Common Council February 28th, 1927, be, and the said appeal is hereby-overruled;

And the Superintendent of Streets' said Assessment No. 1085 is hereby confirmed and approved, and the Superintendent of Streets of said City is hereby authorized and directed to attach his warrant thereto and record and issue the same in the manner and form provided by law.

RESOLUTION NO: 44109

CONFIRMING THE SUPERINTENDENT OF STREETS' ASSESSMENT

NO. 1084 FOR WORK UPON-OLIVE STREET IN THE CITY OF

SAN DIEGO, CALIFORNIA, UNDER RESOLUTION OF INTENTION

NO. 40762.

Notice of the time and place fixed for the hearing of appeals in the matter of Assessment No. 1084, made by the Superintendent of Streets of said City to cover the cost and expenses of the work done upon Olive Street in said City, under Resolution of Intention No. 40762, adopted by the Common Council on the 28th day of February, 1927, having been duly given and made in the manner required by law, and the legal time for filing such appeals and the time fixed for hearing thereon having passed and elapsed, and no appeals in the matter of said assessment having been filed, and the Common Council being satisfied with the correctness of said assessment; NOW THEREFORE,

BE IT RESOLVED by the Common Council of the City of San Diego, that the said Assessment No. 1084 of the said Superintendent of Streets made to cover the cost and expenses of the work done upon Olive Street within the limits as described in said Resolution of Intention No. 40762, be, and the same is hereby approved and confirmed, and the Superintendentof Streets is hereby authorized to attach his warrant thereto and record the same in the manner and form required by law. Said warrant shall bear date of this order.

### RESOLUTION NO. 44110

BE IT RESOLVED by the Common Council of the City of San Diego, as follows: That the Diagram of the property affected or benefited by the work of improvement to be done on West Atlantic Street, Harasthy Street, Hancock Street, Emory Street, California Street, Andrews Street, Witherby Street, Subway Street, Barnett Avenue, Kurtz Street, Bandina Street, Sutherland Street, Noell Street, Estudillo Street, Wright Street, Couts Street and Public Right-of-Way, in said City of San Diego, as described in Resolution of Intention No. 40766, and to be assessed to pay the expenses thereof, which said diagram has been made by the City Engineer of the City of San Diego, California, pursuant to directions from this Common Council, and which said diagram is dated November 18th, 1927, be, and the same is hereby approved.

And the Clerk of said City is directed at the same time of this approval, to certify the fact and date thereof, and to immediately deliver said diagram so certified to the Superintendent of Streets of said City.

# RESOLUTION NO. 44111

BE IT RESOLVED, by the Common Council of the City of San Diego, as follows: That the plans, drawings, typical cross-sections and specifications for the

That the plans, drawings, typical cross-sections and specifications for the grading and paving of the ALLEY IN BLOCK 63 SHERMAN'S SUBDIVISION OF BLOCK 63, SHERMAN'S ADDITION, AND THE UNNUMBERED BLOCK IN LINCOLN PARK, lying east of and adjacent to Block 63, Sherman's Subdivision of Block 63, Sherman's Addition, in the City of San Diego, California, as prepared by the City Engineer of said City, and filed in the Office of the City Clerk of said City, December 17, 1927, under Document No. 216832, be, and the same are hereby approved and adopted as the official plans, drawings, typical cross-sections and specifications for doing the said work and making said improvement.

AND BE IT FURTHER RESOLVED, that that certain plat No. 1140, showing the exterior boundaries of the district of lands in said City to be included in the assessment for said improvement, within the limits above mentioned, be, and the same is hereby approved; and the City Clerk of said City is hereby directed to file said plat in the Office of the City Engineer of said City.

# RESOLUTION NO. 44112

BE IT RESOLVED, by the Common Council of the City of San Diego, as follows: That the plans, drawings, typical cross-sections and specifications for the regrading, paving and otherwise improving of HAWTHORN STREET, between the east line of Fifth Street and the west line of Sixth Street, in the City of San Diego, California, as prepared by the City Engineer of said City, and filed in the Office of the City Clerk of said City, December 17, 1927, under Document No. 216831, be, and the same are hereby approved and adopted as the official plans, drawings, typical cross-sections and specifications for doing the said work and making said improvement.

AND BE IT FURTHER RESOLVED, that that certain plat No. 979, showing the exterior boundaries of the district of lands in said City to be included in the assessment for the improvement of said Hawthorn Street, within the limits above mentioned, be, and the same is hereby approved; and the City Clerk of said City is hereby directed to file said plat in the Office of the City Engineer of said City.

# RESOLUTION NO. 44113

BE IT RESOLVED, by the Common Council of the City of San Diego, as follows: That the plans, drawings, typical cross-sections and specifications for the paving and otherwise improving of PENDLETON STREET, between the northerly line of Garnet Street and the northerly line of Diamond Street, in the City of San Diego, California, as prepared by the City Engineer of said City, and filed in the Office of the City Clerk of said City, December 17, 1927, under Document No. 216833, be, and the same are hereby approved and adopted as the official plans, drawings, typical cross-sections and specifications for doing the said work and making said improvement.

AND BE IT FURTHER RESOLVED, that that certain plat No. 1264, showing the exterior houndaries of the district of lands in said City to be included in the assessment for the improvement of said Pendleton Street, within the limits above mentioned, be, and the same is hereby approved; and the City Clerk of said City is hereby directed to file said plat in the Office of the City Engineer of said City.

# RESOLUTION NO. 44114

BE IT RESOLVED, by the Common Council of the City of San Diego, as follows: That the plans, drawings, typical cross-sections and specifications for the paving and otherwise improving of the following Streets and Boulevard in said City, to-wit: VOLTAIRE STREET, XENOPHON\_ STREET, CLOVE STREET; BROWNING STREET, CURTIS STREET and CHATSWORTH BOULEVARD, each within the limits and as particularly designated and described upon the said plans, drawings, typical cross-sections and specifications, as prepared by the City Engineer of said City and filed in the Office of the City Clerk of said City, December 10, 1927, under Document No. 216555, be, and the same are hereby approved and adopted as the official plans, drawings, typical

cross-sections and specifications for doing the said work and making said improvement. AND BE IT FURTHER RESOLVED, that that certain plat No. 1170, showing the exterior boundaries of the district of lands in said City to be included in the assessment for said improvement, within the limits above mentioned, be, and the same is hereby approved; and the City Clerk of said City is hereby directed to file said plat in the Office of the City Engineer of said City.

#### RESOLUTIONUOF AWARD NO. 44115

MAIN STREET, BEARDSLEY STREET AND 26TH STREET.

RESOLVED, that the Common Council of the City of San Diego, California, having in open session on the 3rd day of January, 1928, opened, examined and publicly declared all sealed proposals or bids for the following work to be done and improvement to be made in said City, to-wit:

All the Street work and improvement described in Resolution of Intention No. 43496 adopted by the Common Council, November 7, 1927, and on file in the Office of the City Clerk of said City, for the paving and otherwise improving of MAIN STREET, BEARDSLEY STREET and 26TH STREET, in said City, within the limits and as particularly described in said Resolution of Intention.

For a particular description of the work reference is hereby made to said Resolution of Intention.

ي م ر ر

The costs and expenses of said work and improvement are to be assessed upon the district which is more particularly described in said Resolution of Intention.

The said Common Council determined that serial bonds extending over a period of nine years from the second day of January next succeeding the fifteenth day of the next November following their date, bearing interest at the rate of seven per cent. per annum, shall be issued to represent assessments of twenty-five dollars or more for the expenses of said work and improvement, as provided by the Improvement Act of 1911, and amendments thereto.

For further particulars, reference is hereby made to said Resolution of Intention. Said Common Council hereby rejects all of said proposals or bids, except the next herein mentioned, and hereby awards the contract for said work or improvement to the lowest, regular, responsible bidder, to-wit: To BUTTERFIELD CONSTRUCTION CO. at the prices named in its bid, for said work, on file in the office of the Clerk of said City of San Diego, to-wit:

Pavement, per square foot, ........... 0:184 0.16 0.50 .25.00 \$ 140.00 Six-inch water main with all appurtenances, laid, per lineal foot\$ Ten-inch water main with all appurtenances, laid, per lineal foot\$ 1.30 2.20 The City Clerk of said City is hereby directed to cause a notice of this award to be published twice in the Evening Tribune, a daily newspaper published and circulated in said City, and hereby designated for that purpose by said Common Council. Passed and adopted by the said Common Council of the said City of San Diego, California, this 9th day of January, 1928, by the following vote, to-wit: AYES-Councilmen Bruschi, Maire, McMullen and Seifert NOES-None ABSENT-Councilman Dowell HARRY C. CLARK President of the Common Council of the City of San Diego, California. I HEREBY CERTIFY that the above and foregoing Resolution of Award was passed by the Common Council of the said City of San Diego, at the time and by the vote above stated. ALLEN H. WRIGHT City Clerk of the City of San Diego, California, and Ex-Officio Clerk of the Common Council of the City of San Diego. (SEAL) By CLARK M. FOOTE; JR., Deputy. RESOLUTION OF AWARD NO. 44116 ESTRELLA AVENUE, POLK AVENUE AND PUBLIC RIGHTS-OF-WAY. RESOLVED, that the Common Council of the City of San Diego, California, having in open session on the 3rd day of January, 1928, opened, examined and publicly declared all sealed proposals or bids for the following work to be done and improvement to be made in said City, to-wit: All the Street work and improvement described in Resolution of Intention No. 43498 adopted by the Common Council, November 7, 1927, and on file in the Office of the City Clerk of said City, for the grading and otherwise improving of ESTRELLA AVENUE, POLK AVENUE and PUBLIC RIGHTS-OE-WAY, in said City, within the limits and as particularly described in said Resolution of Intention. For a particular description of the work reference is hereby made to said Resolution of Intention. The costs and expenses of said work and improvement are to be assessed upon the district which is more particularly described in said Resolution of Intention. The said Common Council determined that serial bonds extending over a period of nine years from the second day of January next succeeding the fifteenth day of the next November following their date, bearing interest at the rate of seven per cent. per annum, shall be issued to represent assessments of twenty-five dollars or more for the expenses of said work and improvement, as provided by the Improvement Act of 1911, and amendments thereto. For further particulars, reference is hereby made to said Resolution of Intention. Said Common Council hereby rejects all of said proposals or bids, except the next herein mentioned, and hereby awards the contract for said work or improvement to the lowest, regular, responsible bidder, to-wit: To LAKESIDE CONSTRUCTION CO. at the prices named in its bid, for said work, on file in the Office of the Clerk of said City of San Diego, to-wit: Excavation, per cubic yard, \$0.05 Embankment, per cubic yard, \$0.55 Eighteen-inch R.C. pipe culvert, laid, per lineal foot, \$2.75 Thirty-six-inch R.C. pipe culvert, laid, per lineal foot, \$ 7.25 Twenty-four-inch R.C. pipe culvert, laid, per lineal foot, \$3.40 Thirty-inch R.C. pipe culvert, laid, per lineal foot, \$5.75 Forty-two-inch R.C. pipe culvert, laid, per lineal foot, \$9.00 15' type A2 curb inlets, EACH, \$100.00 10' type A2 curb inlets, EACH, \$ 85.00 The City Clerk of said City is hereby directed to cause a notice of this award to be published twice in the Evening Tribune, a daily newspaper published and circulated in said City, and hereby designated for that purpose by said Common Council. Passed and adopted by the said Common Council of the said City of San Diego, California, this 9th day of January, 1928, by the following vote, to-wit: AYES-Councilmen Bruschi, Maire, McMullen and Seifert

NOES-None ABSENT-Councilman Dowell HARRY C. CLARK President of the Common Council of the City of San Diego, California I HEREBY CERTIFY that the above and foregoing Resolution of Award was passed by the Common Council of the said City of San Diego, at the time and by the vote above stated. ALLEN H. WRIGHT City Clerk of the City of San Diego, California, and Ex-Officio Clerk of the Common Council of the City of San Diego. (SEAL) By CLARK M. FOOTE, JR., Deputy. RESOLUTION OF AWARD NO. 44117 DEWEY STREET AND 26TH STREET. RESOLVED, that the Common Council of the City of San Diego, California, having in open session on the 3rd day of January, 1928, opened, examined and publicly declared all sealed proposals or bids for the following work to be done and improvement to be made in said City, to-wit: All the Street work and improvement described in Resolution of Intention No. 43497 adoptedbby the Common Council, November 7, 1927, and on file in the Office of the City Clerk of said City, for the paving and otherwise improving of DEWEY STREET and 26TH STREET, in said City, within the limits and as particularly described in said Resolution of Intention. For a particular description of the work reference is hereby made to said Resolution of Intention. The costs and expenses of said work and improvement are to be assessed upon the district which is more particularly described in said Resolution of Intention.

The said Common Council determined that serial bonds extending over a period of nine years from the second day of January next succeeding the fifteenth day of the next November following their date, bearing interest at the rate of seven per cent. per annum, shall be issued to represent assessments of twenty-five dollars or more for the expenses of said work and improvement, as provided by the Improvement Act of 1911, and amendments thereto.

For further particulars, reference is hereby made to said Resolution of Intention. Said Common Council hereby rejects all of said proposals or bids, except the next herein mentioned, and hereby awards-the contract for said work or improvement to the lowest, regular, responsible bidder, to-wit: To GRIFFITH COMPANY at the prices named in its bid, for said work, on file in the Office of the Clerk of said City of San Diego, to-wit:

Pavement, per square foot, \$0.158 Sidewalk, per square foot, \$0.17 Curb, per lineal foot, \$0.65 Surfacing, per square foot, \$0.10 Water services, EACH, \$20.00

The City Clerk of said City is hereby directed to cause a notice of this award to be published twice in the Evening Tribune, a daily newspaper published and circulated in said City, and hereby designated for that purpose by said Common Council.

Passed and adopted by the said Common Council of the said City of San Diego, California, this 9th day of January, 1928, by the following vote, to-wit: AYES-Councilmen Bruschi, Maire, McMullen and Seifert NOES-None

ABSENT-Councilman Dowell

HARRY C. CLARK

President of the Common Council of the City of San Diego, California. I HEREBY CERTIFY that the above and foregoing Resolution of Award was passed by the Common Council of the said City of San Diego, at the time and by the vote above stated. ALLEN H. WRIGHT

(SEAL)

City Clerk of the City of San Diego, California, and Ex-Officio Clerk of the Common Council of the City of San Diego. By CLARK M. FOOTE;JR.,

Deputy

# RESOLUTION OF AWARD NO. 44118 HERSCHEL AVENUE.

RESOLVED, that the Common Council of the City of San Diego, California, having in open session on the 3rd day\_of January, 1928, opened, examined and publicly declared all sealed proposals or bids for the following work to be done and improvement to be made in said City, to-wit:

All the Street work and improvement described in Resolution of Intention No. 43495, adopted by the Common Council, November 7, 1927, and on file in the Office of the City Clerk of said City, for the paving and otherwise improving of HERSCHEL AVENUE; in said City, within the limits and as particularly described in said Resolution of Intention.

For a particular description of the work reference is hereby made to said Resolution of Intention.

The costs and expenses of said work and improvement are to be assessed upon the dis-

The said Common Council determined that serial bonds extending over a period of nine years from the second day of January next succeeding the fifteenth day of the next November following their date, bearing interest at the rate of seven per cent. per annum, shall be issued to represent assessments of twenty-five dollars or more for the expenses of said work and improvement, as provided by the Improvement act of 1911, and amendments thereto.

For further particulars, reference is hereby made to said Resolution of Intention. Said Common Council hereby rejects all of said proposals or bids, except the next herein mentioned, and hereby awards the contract for said work or improvement to the lowest, regular, responsible bidder, to-wit: To WATSON & SUTTON at the prices named in its bid, for said work, on file in the Office of the Clerk of said City of San Diego, to-wit:

Pavement, per square foot, . . \$ 0.194

Water services, EACH, \$ 29.00 Six-inch water main with all appurtenances, laid, per lineal foot, \$ 1.65 Four-inch water main with all appurtenances, laid, per lineal foot, \$ 1.10 Four-inch sewer laterals, EACH, \$ 34.00

Fire hydrants with connection to main, EACH, \$155.00

The City Clerk of said City is hereby directed to cause a notice of this award to be published twice in the Evening Tribune, a daily newspaper published and circulated in said City, and hereby designated for that purpose by said Common Council.

Passed and adopted by the said Common Council of the said City of San Diego, California, this 9th day of January, 1928, by the following vote, to-wit: AYES-Councilmen Bruschi, Maire, McMullen and Seifert NOES-None ABSENT-Councilman Dowell • • • • • • HARRY C. CLARK President of the Common Council of the City of San Diego, California. I HEREBY CERTIFY that the above and foregoing Resolution of Award was passed by the Common Council of the said City of San Diego, at the time and by the vote above stated. ALLEN H. WRIGHT City Clerk of the City of San Diego, California, and Ex-Officio (SEAL) Clerk of the Common Council of the City of San Diego. By CLARK M. FOOTE, JR., Deputy. RESOLUTION OF AWARD NO. 44119 STATE STREET LIGHTING DISTRICT NO. 1. RESOLVED, that the Common Council of the City of San Diego, California, having in open session on the 3rd day of January, 1928, opened, examined and publicly declared all sealed proposals or bids offered for doing the following work, to-wit: The furnishing of electric current for the lighting of STATE STREET, between the northerly curb line of B Street and the southeasterly curb line of Elm Street, in the City of San Diego, California; together with the maintenance of the posts, wires, conduits and lamps on said State Street, within said limits. Such furnishing of electric current and such maintenance of appliances shall be for the period of six months and one day from and after the 31st day of December, 1927, to-wit, to and including the 30th day of June, 1928. All of said work shall be done strictly in accordance with the plans and specifications contained in the report of the City Engineer of said City, being document entitled:

1

"Engineer's Report for State Street Lighting District No. 1", on file in the Office of the City Clerk of said City. Said Common Council hereby rejects all of said proposals or bids, except the next herein mentioned, and hereby awards the contract for said work to the lowest, responsible bidder to-wit: To SAN DIEGO CONSOLIDATED GAS & ELECTRIC COMPANY at the proces specified in its bid for said work, on file in the Office of the Clerk of said City of San Diego, to-wit: EIGHT HUNDRED EIGHTY-EIGHT AND 42/100 DOLLARS (\$888.42). And said Common Council does hereby require and fix the sum of Two Hundred and Twenty-five (225) dollars as the penal sum of the undertaking to be given for the faithful performance of the contract for the doing of said work. The Clerk of said City of San Diego is hereby directed to serve written notice upon the said SAN DIEGO CONSOLIDATED GAS & ELECTRIC COMPANY the bidder depositing the said lowest responsible bid, that the contract has been awarded to said bidder, for the doing of said work. AND BE IT FURTHER RESOLVED, that a majority of the members of the Common Council of said City of San Diego be, and they hereby are, authorized and directed to enter into said contract with said San Diego Consolidated Gas & Electric Company on behalf of said City of San Diego. Passed and adopted by the said Common Council of the said City of San Diego, California, this 9th day of January, 1928, by the following vote, to-wit: AYES-Councilmen Bruschi, Maire, McMullen and Seifert NOES-None ABSENT-Councilman Dowell HARRY C. CLARK President of the Common Council of the City of San Diego, California. I HEREBY CERTIFY that the above and foregoing Resolution was passed by the Common Council of the said City of San Diego, at the time and by the vote, above stated. ALLEN H. WRIGHT City Clerk of the City of San Diego, California, and Ex-Officio (SEAL) Clerk of the Common Council of said City of San Diego. By CLARK M. FOOTE, JR., Deputy. RESOLUTION OF AWARD NO. 44120 SAN DIEGO LIGHT-ING DISTRICT NO. 3. RESOLVED, that the Common Council of the City of San Diego, California, having in open session on the 3rd day of January, 1928, opened, examined and publicly declared all sealed proposals or bids offered for doing the following work, to-wit: The furnishing of electric current for the lighting of the following streets in the City of San Diego, California, to-wit: TWELFTH STREET, between the southerly line of Market Street and the northerly line of Imperial Avenue; NATIONAL AVENUE, between the easterly line of Twelfth Street and the northwesterly curb line of Sixteenth Street; and The northerly side of IMPERIAL AVENUE, between the northeasterly line of National Avenue and the westerly curb line of Thirteenth Street; Together with the maintenance of the posts, wires, conduits and lamps on said Twelfth Street, National Avenue and Imperial Avenue, within the limits above mentioned. Such furnishing of electric current and such maintenance of appliances shall be for the period of six months and nineteen days from and after the 13th day of December, 1927, to-wit, to and including the 30th day of June, 1928. All of said work shall be done strictly in accordance with the plans and specifical tions contained in the report of the City Engineer of said City, being document entitled: "Engineer's Report for San Diego Lighting District No. 3", on file in the Office of the City Clerk of said City. Said Common Council hereby rejects all of said proposals or bids, except the next herein mentioned, and hereby awards the contract for said work to the lowest, responsible bidder, to-wit: To SAN DIEGO CONSOLIDATED GAS & ELECTRIC COMPANY at the prices specified in its bid for said work, on file in the Office of the Clerk of said City of San Diego, to-wit: ONE THOUSAND SIXTY-TWO and 92/100 DOLLARS (\$1062.92). And said Common Council does hereby require and fix the sum of Two Hundred and Seventy (270) dollars as the penal sum of the undertaking to be given for the faithful performance of the contract for the doing of said work. The Clerk of said City of San Diego is hereby directed to serve written notice upon the said SAN DIEGO CONSOLIDATED GAS & ELECTRIC COMPANY the bidder depositing the said lowest responsible bid, that the contract has been awarded to said bidder, for the doing of said work. AND BE IT FURTHER RESOLVED, that a majority of the members of the Common Council o said City of San Diego be, and they hereby are, authorized and directed to enter into said contract with said San Diego Consolidated Gas & Electric Company on behalf of said City of San Diego. Passed and adopted by the said Common Council of the said City of San Diego, California, this 9th day of January, 1928, by the following vote, to-wit: AYES-Councilmen Bruschi, Maire, McMullen and Seifert NOES-None ABSENT-Councilman Dowell HARRY C. CLARK President of the Common Council of the City of San Diego, California, I HEREBY CERTIFY that the above and foregoing Resolution was passed by the Common Council of the said City of San Diego, at the time and by the vote, above stated. ALLEN H. WRIGHT City Clerk of the City of San Diego, California, and Ex-Officio (SEAL) Clerk of the Common Council of said City of San Diego. By CLARK M. FOOTE', JR Deputy. RESOLUTION OF AWARD NO. 44121 SIXTH STREET LIGHTING DISTRICT NO. 1. RESOLVED, that the Common Council of the City of San Diego, California, having in open session on the 3rd day of January, 1928, opened, examined and publicly declared all sealed proposals or bids offered for doing the following work, to-Wit: ,

The furnishing of electric current for the lighting of ten (10) Novalux bracket lamps located on the west side of SIXTH STREET, in said City, between the southerly line of Upas Street produced easterly and the southerly line of Lot J, Block 260, Horton's Addition, produced easterly; and the lighting of four(4) Union Metal Mfg. Co. standards No. 1775, located on the south side of SPRUCE STREET, in said City, between the easterly line of Fifth Street and the westerly line of Sixth Street, and on the east side of FIFTH STREET, between the southerly curb line of Spruce Street and a point 100 feet southerly from the southerly line of Spruce Street; together with the maintenance of the posts; bracket arms, wires, conduits and lamps on said Streets, within said limits. Such furnishing of electric current and such maintenance of appliances shall be for the period of two years from and after the 23rd day of December, 1927, to-wit, to and including the 22nd day of December, 1929.

All of said work shall be done strictly in accordance with the plans and specifications contained in the report of the City Engineer of said City, being document entitled: "Engineer's Report for Sixth Street Lighting District No. 1", on file in the Office of the City Clerk of said City.

Said Common Council hereby rejects all of said proposals or bids, except the next herein mentioned, and hereby awards the contract for said work to the lowest, responsible bidder, to-wit: To SAN DIEGO CONSOLIDATED GAS & ELECTRIC COMPANY at the prices specified in its bid for said work, on file in the Office of the Clerk of said City of San Diego, to-wit: FOURTEEN HUNDRED AND EIGHTY-EIGHT DOLLARS (\$1488.00).

And said Common Council does hereby require and fix the sum of Three Hundred and Seventy-five (375) dollars as the penal sum of the undertaking to be given for the faithful performance of the contract for the doing of said work.

The Clerk of said City of San Diego is hereby directed to serve written notice upon the said San Diego Consolidated Gas & Electric Company the bidder depositing the said lowest responsible bid, that the contract has been awarded to said bidder, for the doing of said work.

AND BE IT FUETHER RESOLVED, that a majority of the members of the Common Council of said City of San Diego be, and they hereby are, authorized and directed to enter into said contract with said San Diego Consolidated Gas & Electric Company on behalf of said City of San Diego.

Passed and adopted by the said Common Council of the said City of San Diego, California, this 9th day of January, 1928, by the following vote, to-wit: AYES-Councilmen Bruschi, Maire, McMullen and Seifert NOES-None ABSENT-Councilman Dowell

HARRY C. CLARK - President of the Common Council of the City of San Diego, California. I HEREBY CERTIFY that the above and foregoing Resolution was passed by the Common Council of the said City of San Diego, at the time and by the vote, above stated. ALLEN H. WRIGHT

(SEAL)

City Clerk of the City of San Diego, California, and Ex-Officio Clerk of the Common Council of said City of San Diego. By CLARK M. FOOTE, JR.,

Deputy.

# RESOLUTION ORDERING WORK NO. 44122 36TH STREET.

RESOLVED, by the Common Council of the City of San Diego, California, that the public interest and convenience require the work hereinafter described to be done, and therefore the said Common Council hereby orders the following work to be done and improvement to be made in said City, to-wit:

All the Street work described in Resolution of Intention No. 43716, adopted November 28, 1927, and on file in the Office of the City Clerk of said City, for the paving and curbing of 36TH STREET, in said City, within the limits and as particularly described in said Resolution of Intention.

For a particular description of the work reference is hereby made to said Resolution of Intention.

The costs and expenses of said work and improvement are to be assessed upon the district which is more particularly described in said Resolution of Intention.

The said Common Council determined that serial bonds extending over a period of nine years from the second day of January next succeeding the fifteenth day of the next November following their date, bearing interest at the rate of seven per cent. per annum, shall be issued to represent assessments of twenty-five dollars or more for the expenses of said work and improvement, as provided by the Improvement Act of 1911, and amendments thereto.

For further particulars, reference is hereby made to said Resolution of Intention. The City Clerk of said City is hereby directed to post conspicuously for five (5) days, on or near the Council chamber door of the said Common Council, in the manner and form

required by law, a notice with specifications inviting sealed proposals or bids for doing the work ordered; and said Clerk is hereby directed to publish twice in the Evening Tribune, a daily newspaper published and circulated in said City, and hereby designated for that purpose by said Common Council a notice inviting such proposals for doing the said work, and referring to the specifications posted or on file.

Passed and adopted by the Common Council of the said City of San Diego, California, this 9th day of January, 1928, by the following vote, to-wit: AYES-Councilmen Bruschi, Maire, McMullen and Seifert NOES-None

ABSENT-Councilman Dowell

HARRY C. CLARK

President of the Common Council of the City of San Diego, California. I HEREBY CERTIFY that the above and foregoing Resolution Ordering Work was passed by the Common Council of the said City of San Diego, at the time and by the vote above stated. ALLEN H. WRIGHT City Clerk of the City of San Diego, California, and Ex-Officio (SEAL) Clerk of the Common Council of the City of San Diego.

By CLARK M. FOOTE, JR.,

Deputy.

# RESOLUTION ORDERING WORK NO. 44123

ALLEY IN BLOCK 63, AMENDED MAP OF CITY HEIGHTS.

RESOLVED, by the Common Council of the City of San Diego, California, that the public interest and convenience require the work hereinafter described to be done, and therefore the said Common Council hereby orders the following work to be done and improvement to be made in said City, to-wit:

All the Street work and improvement described in Resolution of Intention No.43637, adopted by the Common Council November 21, 1927, and on file in the Office of the City Clerk of said City, for the grading, paving and otherwise improving of the ALLEY IN BLOCK 63, AMENDED MAP OF CITY HEIGHTS, in said City, within the limits and as particularly described in said Resolution of Intention. For a particular description of the work reference is hereby made to said Resolution of Intention. The costs and expenses of said work and improvement are to be assessed upon the district which is more particularly described in said Resolution of Intention. The said Common Council determined that serial bonds extending over a period of nine years from the second day of January next succeeding the fifteenth day of the next November following their date, bearing interest at the rate of seven per cent. per annum, shall be issued to represent assessments of twenty-five dollars or more for the expenses of said work and improvement, as provided by the improvement Act of 1911, and amendments thereto. For further particulars, reference is hereby made to said Resolution of Intention. The City Clerk of said City is hereby directed to post conspicuously for five (5) days, on or near the Council chamber door of the said Common Council, in the manner and form required by law, a notice with specifications inviting sealed proposals or bids for doing the work ordered; and said Clerk is hereby directed to publish twice in The Evening Tribune, a daily newspaper published and circulated in said City; and hereby designated for that purpose by said Common Council a notice inviting such proposals for doing the said work, and re# ferring to the specifications posted or on file. Passed and adopted by the Common Council of the said City of San Diego, California, this 9th day of January, 1928, by the following vote, to-wit: AYES-Councilmen Bruschi, Maire, McMullen and Seifert NOES-None ABSENT-Councilman Dowell HARRY C. CLARK President of the Common Council of the City of San Diego, California I HEREBY CERTIFY that the above and foregoing Resolution Ordering Work was passed by the Common Council of the said City of San Diego, at the time and by the vote above stated. ALLEN H. WRIGHT City Clerk of the City of San Diego, California, and Ex-Officio (SEAL) Clerk of the Common Council of the City of San Diego. By CLARK M. FOOTE, JR., Deputy. RESOLUTION NO. 44124 REJECTING BIDS; AND DIRECTING CITY CLERK TO READVERTISE FOR SEALED PROPOSALS OR BIDS ON THE ALLEY IN BLOCK 75, UNIVERSITY HEIGHTS, IN THE CITY OF SAN DIEGO, CALIFORNIA. WHEREAS, the Common Council of the City of San Diego, California, did in open session on Tuesday, the 27th day of December, 1927, open, examine and publicly declare all sealed proposals or bids offered for doing the work ordered in Resolution Ordering Work No. 43773, adopted by said Common Council on December 5, 1927, wherein and whereby said Common Council did order certain work and improvement to be done and made upon the ALLEY IN BLOCK 75, UNIVERSITY HEIGHTS, in said City, within the limits described in Resolution of Intention No. 43403, adopted by the Common Council, October 31, 1927, which Resolution is by reference thereto incorporated herein and made a part hereof; and WHEREAS, this Common Council deems it for the public good to reject all proposals or bids offered for doing said work, NOW, THEREFORE, BE IT RESOLVED by the Common Council of the City of San Diego, as follows: That the Common Council hereby rejects all of the proposals and bids offered for doing the said work described in said Resolution Ordering Work No. 43773, and more particularly described in Resolution of Intention No. 43403. AND BE IT FURTHER RESOLVED, that the City Clerk of said City be, and he is hereby authbrized and directed to readvertise notice calling for sealed proposals or bids for doing the work described in said Resolution No. 43773 ordering the improvement work on said ALLEY IN BLOCK 75, UNIVERSITY HEIGHTS, as in the first instance. The said readvertising shall be done and made in strict conformity to the orders and directions contained in said Resolution No. 43773 ordering work, and for the time and in the manner and in the newspaper in said Resolution No. 43773 particularly designated and ordered. Passed and adopted by the said Common Council of the said City of San Diego, California, this 9th day of January, 1928, by the following vote, to-wit: AYES-Councilmen Bruschi, Maire, McMullen and Seifert NOES-None ABSENT-Councilman Dôwelle • • HARRY C. CLARK President of the Common Council of theCity of San Diego, California. I HEREBY CERTIFY that the above and foregoing Resolution was passed by the Common Council of the said City of San Diego, at the time and by the vote, above stated. ALLEN H. WRIGHT City Clerk of the City of San Diego, California, and Ex-Officio (SEAL) Clerk of the Common Council of the City of San Diego. By CLARK M. FOOTE, JR., Deputy.

R E S O L U T I O N NO. 44125 REJECTING BIDS, AND DIRECTING CITY CLERK TO READVERTISE FOR SEALED PROPOSALS OR BIDS ON WHITTIER STREET, EDITH LANE, WILLOW STREET, WESTCLIFFE PLACE, ROSECRANS STREET AND PUBLIC RIGHTS-OF-WAY, IN THE CITY OF SAN DIEGO, CALIFORNIA.

WHEREAS, the Common Council of the City of San Diego, California, did in open session on Tuesday, the 27th day of December, 1927, open, examine and publicly declare all sealed proposals of bids offered for doing the work ordered in Resolution Ordering Work No. 43776, adopted by said Common Council on December 5, 1927, wherein and whereby said Common Council did order certain work and improvement to be done and made upon WHITTIER STREET; EDITH LANE, WILLOW STREET, WESTCLIFFE PLACE, ROSECRANS STREET and PUBLIC RIGHTS-OF-WAY, in said City, within the limits described in Resolution of Intention No. 43398, adopted by the Common Council, October 31, 1927, which Resolution is by reference thereto incorporated herein and made a part hereof; and

WHEREAS, this Common Council deems it for the public good to reject all proposals or bids offered for doing the said work, NOW, THEREFORE,

BE IT RESOLVED by the Common Council of the City of San Diego, as follows: That the Common Council hereby rejects all of the proposals and bids offered for doing the said work described in said Resolution Ordering Work No. 43776, and more particularly described in Resolution of Intention No. 43398.

AND BE IT FURTHER RESOLVED, that the City Clerk of said City be, and he is hereby authorized and directed to readvertise notice calling for sealed proposals or bids for doing the work described in said Resolution No. 43776 ordering the improvement work on said WHITTIER STREET, EDITH LANE, WILLOW STREET, WESTCLIFFE PLACE, Rosecrans Street and PUBLIC RIGHTS-OF-WAY, as in the first instance. That said readvertising shall be done and made in strict conformity to the orders and directionscontained in said Resolution No. 43776, ordering work, and for the time and in the manner and in the newspaper in said Resolution No. 43776 particularly designated and ordered.

Passed and adopted by the said Common Council of the said City of San Diego, California, this 9th day of January, 1928, by the following vote, to-wit: AYES-Councilmen Bruschi, Maire, McMullen and Seifert NOES-None

ABSENT-Councilman Dowell

HARRY C. CLARK City of San Diego, Cal

President of the Common Council of the City of San Diego, California. I HEREBY CERTIFY that the above and foregoing Resolution was passed by the Common Council of the said City of San Diego, at the time and by the vote, above stated.

ALLEN H. WRIGHT

Deputy.

City Clerk of the City of San Diego, and Ex-Officio Clerk of Common Council of the City of San Diego. By CLARK M. FOOTE, JR.,

(SEAL)

# R E S O L U T I O N NO. 44126 DIRECTING NOTICE INVITING SEALED PROPOSALS. LA JULLA LIGHTING DISTRICT NO. 1.

BE IT RESOLVED by the Common Council of the City of San Diego, California, as follows:

That the City Clerk of the City of San Diego, California, be, and he hereby is, directed to publish for two days, in the newspaper hereinafter designated, in the manner and form required by law, notice inviting sealed proposals or bids for doing all of the following work, to-wit:

The furnishing of electric current for the lighting of LA JOLLA BOULEVARD; between the northerly line of Genter Street produced west and the southerly line of Prospect Street; of PROSPECT STREET, between the westerly line of La Jalla Boulevard and the termination of said Prospect Street in Prospect Place; of PROSPECT PLACE; between the termination of Prospect Street in Prospect Place and a line 2.5 feet southerly from the southerly line of Torrey Road; of GIRARD AVENUE, between the northerly line of Silverado Street and the southerly line of Prospect Street; of WALL STREET, between the easterly line of Girard Avenue and the westerly line of Ivanhoe Avenue; and of HERSCHEL AVENUE, between the southerly line of Prospect Street and the northerly line of Silverado Street, all in the City of San Diego, California; together with the maintenance of the posts, wires, conduits and lamps on the said La Jolla Boulevard, Prospect Street, Prospect Place, Girard Avenue, Wall Street and Herschel Avenue, within the limits above mentioned. Such furnishing of electric current and such maintenance of appliances shall be for the period beginning on the lst day of January, 1928, and ending on the 31st day of December, 1928.

'All of said work shall be done strictly in accordance with the plans and specifications contained in the report of the City Engineer of said City, being Document entitled: "Engineer's Report on La Jolla Lighting District'No. 1" on file in the Office of the City Clerk of said City of San Diego.

That the Evening Tribune, a daily newspaper, published and circulated and of general circulation in said City of San Diego, is hereby designated as the newspaper in which said notice inviting sealed proposals for doing the said work, shall be published, in the manner and form, and by the persons required by law.

Passed and adopted by th**e s**aid Common Council of the sai**d** City of San Diego, California, this 9th day of January, 1928, by the following vote, to-wit: AYES-Councilmen Bruschi, Maire, McMullen and Seifert NOES-NONE

ABSENT-Councilman Dowell

HARRY C. CLARK President of the Common Council of the City of San Diego, California. I HEREBY CERTIFY that the above and foregoing Resolution was passed by the Common Council of the said City of San Diego, at the time and by the vote, above stated. ALLEN H. WRIGHT City Clerk of the City of San Diego, California, and Ex-Officio Clerk of the Common Council of said City of San Diego. By CLARK M. FOOTE; JR., Deputy.

- 1

### RESOLUTION OF INTENTION NO. 44127 PENDLETON STREET.

RESOLVED, that it is the intention of the Common Council of the City of San Diego, California, to order the following work to be done and improvement to be made in said City, to-wit:

That portions of PENDLETON STREET, in said City, between the northerly line of Garnet Street and the northerly line of Diamond Street, be graded, and paved with a Portland cement concrete pavement, and that cement concrete curbs, cement concrete sidewalks, cement concrete sewer main, connections, fittings and appurtenances, cement concrete manholes and appurtenances, and cast iron water main, connections, fittings and appurtenances be constructed therein.

All of the said work hereinbefore generally described shall be constructed in the manner, at the locations, within the limits, of the materials, and of the dimensions as shown upon upon and in accordance with the plans, profiles, drawings, typical cross-sections and specifications therefor contained in Document No. 216833, on file in the Office of the City Clerk of said City, and copies of which are on file in the Office of the City Engineer of said City, and by this reference thereto all said plans, profiles, drawings, typical cross-sections and specifications are made a part hereof. The said Common Council hereby determines and declares that serial bonds shall be issued to represent each assessment of twenty-five dollars or more remaining unpaid after the full expiration of thirty days from the date of the warrant, to represent the expenses of said work and improvement. Said serial bonds shall extend over a period of nine years from the second day of January next succeeding the fifteenth day of the next November following their date, and an even annual proportion of the principal sum thereof shall be payable by coupon on the second day of January every year after the fifteenth day of the next November following their date until the whole is paid. Said bonds shall bear interest at the rate of seven per cent. per annum, interest payable semi-annually by coupon, on all sums unpaid until the whole of said principal and interest are paid. Said bonds shall be issued and the principal and interest thereof shall be paid under and in pursuance of the Improvement Act of 1911, and amendments thereto.

That the contemplated work and improvement hereinbefore mentioned is in the opinion of said Common Council of more than local and ordinary public benefit, and the expenses of such work and improvement are made chargeable upon the district hereinafter described, and said Common Council does hereby declare said district to be the district benefited by said work and improvement, and to be assessed to pay the costs and expenses thereof. Said district is described as follows, to-wit: All that real property in the said City of San Diego included within the exterior boundary lines of said district, as shown upon that certain plat No. 1164, indicating the exterior boundary lines of such district, which plat, approved by the Common Council, is on file in the Office of the City Engineer of said City; excepting therefrom all public streets, roads, alleys, avenues and highways. Reference is hereby made to said plat for a particular description of such district.

NOTICE IS HEREBY GIVEN, that on Monday, the 6th day of February, 1928, at 10:00 o'clock A.M., in the Council Chamber of the City Hall of said The City of San Diego, any and all persons having any objections to the proposed work or improvement may appear before said Common Council and show cause why said proposed improvement should not be carried out in accordance with this Resolution.

That the Clerk of said City be, and he is hereby directed to cause this Resolution of Intention to be published twice in the Evening Tribune, a daily newspaper published and circulated in said City, and hereby designated for that purpose by the Common Council.

That the Street Superintendent of said City shall, after the adoption of this Resolution of Intention, cause to be conspicuously posted along the line of said contemplated work or improvement, at not more than three hundred feet in distance apart, but not less than three in all, notices of the passage of this Resolution of Intention, and when the work to be done is only upon an entire crossing or intersection, or any part thereof, he shall cause such notices to be conspicuously posted in front of each quarter block or irregular block liable to be assessed, and when the work is chargeable upon a district, he shall cause such notices to be conspicuously posted upon all open Streets within such district at not more than three hundred feet in distance apart on each Street so posted; all in the time, form and manner required by law; and thereupon said Superintendent of Streets shall cause to be filed in the Office of the City Clenk of said City, an affidavit showing the posting of said notices of improvement.

The Common Council does not deem it advisable that the Clerk mail copies of the Notice of Improvement to owners or reputed owners, and he is not required to mail the same.

All of the herein proposed work shall be done in pursuance of an Act of the Legislature of the State of California, designated as the "Improvement Act of 1911," approved April 7, 1911, and amendments thereto.

Passed and adopted by the said Common Council of the said City of San Diego, California, this 9th day of January, 1928, by the following vote, to-wit: AYES-Councilmen Bruschi, Maire, McMullen and Seifert

NOES-None

ABSENT-Councilman Dowell

# HARRY C. CLARK

President of the Common Council of the City of San Diego, California. I HEREBY CERTIFY that the above and foregoing Resolution of Intention was passed by the Common Council of the said City of San Diego, at the time and by the vote above stated. ALLEN H. WRIGHT City Clerk of the City of San Diego, California, and Ex-Officio (SEAL) Clerk of the Common Council of the City of San Diego.

By CLARK M. FOOTE, Jr

Deputy.

9<u>9</u> 2

RESOLUTION OF INTENTION NO. 44128 ALLEY IN BLOCK 63 SHERMAN'S SUBDIVISION OF BLOCK 63 SHERMAN'S ADDITION, AND THE UNNUMBERED BLOCK IN LINCOLN PARK LYING EAST OF AND ADJACENT TO BLOCK 63,

SHERMAN'S SUBDIVISION OF BLOCK 63, SHERMAN'S ADDITION.

RESOLVED, that it is the intention of the Common Council of the City of San Diego, California, to order the following work to be done and improvement to be made in said City, to-wit:

That the ALLEY IN BLOCK 63 SHERMAN'S SUBDIVISION OF BLOCK 63 SHERMAN'S ADDITION, AND THE UNNUMBERED BLOCK IN LINCOLN PARK lying east of and adjacent to Block 63, Sherman's Subdivision of Block 63, Sherman's Addition, in said City, be graded, and paved with a Portland cement concrete pavement.

All of the said work hereinbefore generally described shall be constructed in the manner, at the locations, within the limits, of the materials, and of the dimensions as shown upon and in accordance with the plans, profiles, drawings, typical cross-sections and specifications therefor contained in Document No. 216832, on file in the Office of the City Clerk of said City, and copies of which are on file in the Office of the City Engineer of said City, and by this reference thereto all said plans, profiles, drawings, typical cross-sections and specifications are made a part hereof.

The said Common Council hereby determines and declares that serial bonds shall be issued to represent each assessment of twenty-five dollars or more remaining unpaid after the full expiration of thirty days from the date of the warrant, to represent the expenses of said work and improvement. Said serial bonds shall extend over a period of nine years from the second day of January next succeeding the fifteenth day of the next November following their date, and an even annual proportion of the principal sum thereof shall be payable by coupon on the second day of January every year after the fifteenth day of the next November following their date until the whole is paid. Said bonds shall bear interest at the rate of seven per cent. per annum, interest payable semi-annually by coupon, on all sums unpaid until the whole of said principal and interest are paid; Said bonds shall be issued and the principal and interest thereof shall be paid under and in pursuance of the Improvement Act of 1911, and amendments thereto.

That the contemplated work and improvement hereinbefore mentioned is in the opinion of said Common Council of more than local and ordinary public benefit, and the expenses of such work and improvement are made chargeable upon the district hereinafter described, and said Common Council does hereby declare said district to be the district benefited by said work and improvement, and to be assessed to pay the costs and expenses thereof. Said dis-trict is described as follows, to-wit: All that real property in the said City of San Diego included within the exterior boundary lines of said district, as shown upon that certain plat No. 1140, indicating the exterior boundary lines of such district, which plat, approved by the Common Council, is on file in the Office of the City Engineer of said City; excepting therefrom all public streets, roads, alleys, avenues and highways. Reference is hereby made to said plat for a particular description of such district.

NOTICE IS HEREBY GIVEN, that on Monday, the 6th day of February, 1928, at 10:00 o'clock A.M., in the Council Chamber of the City Hall of said The City of San Diego, any and all persons having any objections to the proposed work or improvement may appear before said Common Council and show cause why said proposed improvement should not be carried out in accordance with this resolution.

That the Clerk of said City be, and he is hereby directed to cause this Resolution of Intention to be published twice in the Evening Tribune, a daily newspaper published and circulated in said City, and hereby designated for that purpose by the Common Council.

That the Street Superintendent of said City shall, after the adoption of this Resolution of Intention, cause to be donspicuously posted along the line of said contemplated work or improvement, at not more than three hundred feet in distance apart, but not less than three in all, notices of the passage of this Resolution of Intention, and when the work to be done is only upon an entire crossing or intersection, or any part thereof, he shall cause such notices to be conspicuously posted in front of each quarter block or irregular block liable to be assessed, and when the work is chargeable upon a district, he shall cause such notices to be conspicuously posted upon all open Streets within such district at not more than three hundred feet in distance apart on each Street so posted; all in the time, form and manner required by law; and thereupon said Superintendent of Streets shall cause to be filed in the Office of the City Clerk of said City, an affidavit showing the posting of said notices of improvement.

The Common Council does not deem it advisable that the Clerk mail copies of the Notice of Improvement to owners or reputed owners, and he is not required to mail the same.

All of the herein proposed work shall be done in pursuance of an Act of the Legislature of the State of California, designated as the "Improvement Act of 1911," approved April 7, 1911, and amendments thereto.

Passed and adopted by the said Common Council of the said City of San Diego, California, this 9th day of January, 1928, by the following vote, to-wit: AYES-Councilmen Bruschi, Maire, McMullen and Seifert NOES-None

ABSENT-Councilman Dowell

HARRY C. CLARK President of the Common Council of the City of San Diego, California I HEREBY CERTIFY that the above and foregoing Resolution of Intention was passed by the Common Council of the said City of San Diego, at the time and by the vote above stated. ALLEN H. WRIGHT

City Clerk of the City of San Diego, California, and Ex-Officio Clerk of the Common Council of the City of San Diego. By CLARK M. FOOTE, JR

Deputy.

# **RESOLUTION OF INTENTION NO. 44129** HAWTHORN STREET.

RESOLVED, that it is the intention of the Common Council of the City of San Diego, California, to order the following work to be done and improvement to be made in said City, to-wit:

That portions of HAWTHORN STREET, in said City, between the east line of Fifth Street and the west line of Sixth Street, be regraded, and paved with a two-inch asphalt concrete wearing surface laid upon a four-inch asphalt concrete base, and that cement concrete curbs and cement concrete sidewalks be constructed therein;

That the said work hereinabove described on HAWTHORN STREET, between the east line of Fifth Street and the west line of Sixth Street, shall be done to the modified grade shown and indicated upon the plans and profiles on file in the Office of the City Clerk of said City, and hereinafter referred to; and reference is hereby made to said plans and profiles for the description of the grade at which the work is to be done.

All of the said work hereinbefore generally described shall be constructed in the manner, at the locations, within the limits, of the materials, and of the dimensions as shown upon and in accordance with the plans, profiles, drawings, typical cross-sections and specifications therefor contained in Document No: 216831, on file in the Office of the City Clerk of said City, and copies of which are on file in the Office of the City Engineer of said City, and by this reference thereto all said plans, profiles, drawings, typical cross-sections and specifications are made a part hereof. The said Common Council hereby determines and declares that serial bonds shall be issued to represent each assessment of twenty-five dollars or more remaining unpaid after the full expiration of thirty days from the date of the warrant, to represent the expenses of said work and improvement. Said serial bonds shall extend over a period of nine years from the second day of January next succeeding the fifteenth day of the next November following their date, and an even annual proportion of the principal sum thereof shall be payable by coupon on the second day of January every year after the fifteenth day of the next November following their date until the whole is paid. Said bonds shall bear interest at the rate of seven per cent. per annum, interest payable semi-annually by coupon, on all sums unpaid until the whole of said principal and interest are paid. Said bonds shall be issued and the principal and interest thereof shall be paid under and in pursuance of the Improvement Act of 1911, and amendments thereto. That the contemplated work and improvement hereinbefore mentioned is in the opinion of said Common Council of/more than local and ordinary public benefit and the expenses of such work and improvement are made chargeable upon the district hereinafter described, and said Common Council does hereby declare said district to be the district benefited by said work and improvement, and to be assessed to pay the costs and expenses thereof. Said district is described as follows, to-wit: All that real property in the said City of San Diego included within the exterior boundary lines of said district, as shown upon that certain plat No. 979, indicating the exterior boundary lines of such district, which plat, approved by the Common Council, is on file in the Office of the City Engineer of said City; excepting therefrom all public streets, roads, alleys, avenues and highways. Reference is hereby made to said plat for a particular description of such district.

(SEAL)

NOTICE IS HEREBY GIVEN, that on Monday, the 6th day of February, 1928, at 10:00 o'clock A.M., in the Council Chamber of the City Hall of said The City of San Diego, any and all persons having any objections to the proposed work or improvement, or to the modified grade to which said work is to be done, may appear before said Common Council and show cause why said proposed improvement should not be carried out in accordance with this Resolution.

That the Clerk of said City be, and he is hereby directed to cause this Resolution of Intention to be published twice in the Evening Tribune, a daily newspaper published and circulated in said City, and hereby designated for that purpose by the Common Council.

That the Street Superintendent of said City shall, after the adoption of this Ree solution of Intention, cause to be conspicuously posted along the line of said contemplated work or improvement, at not more than three hundred feet in distance apart, but not less than three in all, notices of the passage of this Resolution of Intention, and when the work to be done is only upon an entire crossing or intersection, or any part thereof, he shall cause such notices to be conspicuously posted in front of each quarter block or irregular block liable to be assessed, and when the work is chargeable upon a district, he shall cause such notices to be conspicuously posted upon all open Streets within such district at not more than three hundred feet in distance apart on each Street so posted; all in the time, form and manner required by law; and thereupon said Superintendent of Streets shall cause to be filed in the Office of the City Clerk of said City, an affidavit showing the posting of said notices of improvement.

The Common Council does not deem it advisable that the Clerk mail copies of the notice of improvement to owners or reputed owners, and he is not required to mail the same. All of the herein proposed work shall be done in pursuance of an Act of the Legislature of the State of California, designated as the "Improvement Act of 1911", approved

April 7, 1911, and amendments thereto. Passed and adopted by the said Common Council of the said City of San Diego, California, this 9th day of January, 1928, by the following vote, to-wit: AYES-Councilmen Bruschi, Maire, McMullen and Seifert NOES-None ABSENT-Councilman Dowell

HARRY C. CLARK

President of the Common Council of the City of San Diego, California. I HEREBY CERTIFY that the above and foregoing Resolution of Intention was passed by the Common Council of the said City of San Diego, at the time and by the vote above stated. ALLEN H. WRIGHT

(SEAL)

City Clerk of the City of San Diego, California, and Ex-Officio Clerk of the Common Council of the City of San Diego. By CLARK M. FOOTE; JR.,

Deputy.

# RESOLUTION OF INTENTION NO. 44130 VOLTAIRE STREET, XENOPHON STREET, CLOVE STREET,

BROWNING STREET, -CURTIS STREET AND CHATSWORTH BOULEVARD ...

RESOLVED, that it is the intention of the Common Council of the City of San Diego, California, to order the following work to be done and improvement to be made in said City, to-wit:

That portions of VOLTAIRE STREET, in said City, between the southeasterly line of Clove Street and a line drawn parallel to and distant 100 feet southeasterly from the southeasterly line of Clove Street, be paved with a two-inch asphalt concrete wearing surface laid upon a four-inch asphalt concrete base, and that cement concrete curbs, cement concrete sidewalks, cement concrete sewer laterals and appurtenances, and copper water service connections and appurtenances be constructed therein;

That portions of XENOPHON STREET, in said City, between the northwesterly line of Clove Street and the northwesterly termination of said Xenophon Street in Roseville, be paved with a Portland cement concrete pavement with coloring coat of oil, and that cement concrete 1. curbs, cement concrete sidewalks, cement concrete sewer laterals and appurtenances, cement concrete sewer main, connections, fittings and appurtenances, cement concrete dead end and appurtenances, cast iron water main, connections, fittings and appurtenances, and copper water service connections and appurtenances be constructed therein;

That the said work hereinabove described on XENOPHON STREET, between the northwesterly line of Clove Street and the northwesterly termination of said Xenophon Street in Roseville, shall be done to the modified grade shown and indicated upon the plans and profiles on file in the Office of the City Clerk of said City, and hereinafter referred to; and reference is hereby made to said plans and profiles for the description of the grade at which the work is to be done.

That portions of CLOVE STREET, in said City, between the southwesterly line of Udal Street and Chatsworth Boulevard, be graded, and paved with a Portland cement concrete pavement with coloring coat of oil, and that cement concrete curbs, cement concrete sidewalks, cement concrete sewer main; connections, fittings and appurtenances, cement concrete manholes, connections, fittings and appurtenances, cast iron water mains, connections, fittings and appur-

tenances, and cast iron gate valves, valve boxes and covers be constructed therein; That portions of BROWNING STREET, in said City, between the southeasterly line of Chatsworth Boulevard and the northwesterly line of Willow Street, be graded, and paved with a Portland cement concrete pavement with coloring coat of oil, and that cement concrete curbs, cement concrete sidewalks, cement concrete sewer laterals and appurtenances, cast iron water main, connections, fittings and appurtenances, cast iron gate valves, valve boxes and covers, cast iron fire hydrant, connections, fittings and appurtenances, and copper water service connections and appurtenances be constructed therein;

That the said work hereinabove described on BROWNING STREET, between the southeasterly line of Chatsworth Boulevard and the northwesterly line of Willow Street, shall be done to the modified grade shown and indicated upon the plans and profiles on file in the Office of the City Clerk of said City, and hereinafter referred to; and reference is hereby made to said plans and profiles for the description of the grade at which the work is to be done.

That portions of CURTIS STREET, in said City, between the southeasterly line of Chatsworth Boulevard and the northwesterly line of Willow Street, be paved with a Portland cement concrete pavement with coloring coat of oil, and that cement concrete curbs, cement concrete sidewalks, cement concrete sewer laterals and appurtenances, cast iron water main, connections, fittings and appurtenances, cast iron fire hydrant, connections, fittings and appurtenances, cast iron gate valves, valve boxes and covers, and copper water service connections and appurtenances be constructed therein;

That a cast iron water main, connections, fittings and appurtenances, and cast iron gate valves, valve boxes and covers be constructed in portions of CHATSWORTH BOULEVARD; in said City, between the northwesterly production of the southwesterly line of Browning Street and the northwesterly production of the northeasterly line of Curtis Street.

All of the said work hereinbefore generally described shall be constructed in the manner, at the locations, within the limits, of the materials, and of the dimensions as shown upon and in accordance with the plans, profiles, drawings, typical cross-sections and specifications therefor contained in Document No. 216555, on file in the Office of the City Clerk of said City, and copies of which are on file in the Office of the City Engineer of said City and by this reference thereto all said plans, profiles, drawings, typical cross-sections and specifications are made a part hereof.

The said Common Council hereby determines and declares that serial bonds shall be issued to represent each assessment of twenty-five dollars or more remaining unpaid after the full expiration of thirty days from the date of the warrant, to represent the expenses of said work and improvement. Said serial bonds shall extend over a period of nine years from the second day of January next succeeding the fifteenth day of the next November following their date, and an even annual proportion of the principal sum thereof shall be payable by coupon on the second day of January every year after the fifteenth day of the next November following their date until the whole is paid. Said bonds shall bear interest at the rate of seven per cent. per annum, interest payable semi-annually by coupon, on all sums unpaid until the whole of said principal and interest are paid. Said bonds shall be issued and the princi pal and interest thereof shall be paid under and in pursuance of the Improvement Act of 1911, and amendments thereto.

That the contemplated work and improvement hereinbefore mentioned is in the opinion of said Common Council of more than local and ordinary public benefit, and the expenses of such work and improvement are made chargeable upon the district hereinafter described, and said Common Council does hereby declare said district to be the district benefited by said work and improvement, and to be assessed to pay the costs and expenses thereof. Said district is described as follows, to-wit: All that real property in the said City of San Diego includ ed within the exterior boundary lines of said district, as shown upon that certain plat No. 1170, indicating the exterior boundary lines of such district, which plat, approved by the Common Council, is on file in the Office of the City Engineer of said City; -excepting therefrom all public streets, roads, alleys, avenues and highways. Reference is hereby made to said plat for a particular description of such district.

NOTICE IS HEREBY GIVEN, that on Monday, the 6th day of February, 1928, at 10:00 o'clock A.M., in the Council Chamber of the City Hall of said The City of San Diego, any and all persons having any objections to the proposed work or improvement, or to the modified grade to which said work is to be done, may appear before said Common Council and show cause why said proposed improvement should not be carried out in accordance with this Resolution.

That the Clerk of said City be, and he is hereby directed to cause this Resolution of Intention to be published twice in the Evening Tribune, a daily newspaper published and circulated in said City, and hereby designated for that purpose by the Common Council.

That the Street Superintendent of said City shall, after the adoption of this Resolution of Intention, cause to be conspicuously posted along the line of said contemplated work or improvement, at not more than three hundred feet in distance apart, but not less than three in all, notices of the passage of this Resolution of Intention, and when the work to be done is only upon an entire crossing or intersection, or any part thereof, he shall cause such notices to be conspicuously posted in front of each quarter block or irregular block liable to be assessed, and when the work is chargeable upon a district, he shall cause such notices to be conspicuously posted upon all open Streets within such district at not more than three hundred feet in distance apart on each Street so posted; all in the time, form and manner required by law; and thereupon said Superintendent of Streets shall cause to be filed in the Office of the City Clerk of said City, an affidavit showing the posting of said notices of improvement.

The Common Council does not deem it advisable that the Clerk mail copies of the notice of Improvement to owners or reputed owners, and he is not required to mail the same,

All of the herein proposed work shall be done in pursuance of an Act of the Legislature of the State of California, designated as the "Improvement Act of 1911", approved April 7, 1911, and amendments thereto.

Passed and adopted by the Said Common Council of the said City of San Diego, California, this 9th day of January, 1928, by the following vote, to-wit: AYES-Councilmen Bruschi, Maire, McMullen and Seifert NOES-None ABSENT-Councilman Dowell

HARRY C. CLARK President of the Common Council of the City of San Diego, California. I HEREBY CERTIFY that the above and foregoing Resolution of Intention was passed by the Common Council of the said City of San Diego, at the time and by the vote above stated. ALLEN H. WRIGHT Eity Clerk of the City of San Diego, California, and Ex-Officio

(SEAL)

Clerk of the Common Council of the City of San Diego. By CLARK M. FOOTE, JR

Deputy

# RESOLUTION OF INTENTION NO. 44131 NICHOLSO STREET.

RESOLVED, that it is the intention of the Common Council of the City of San Diego, California, to change the grade of NICHOLS. STREET, in the City of San Diego, California, between the southeasterly line of Rosecrans Street and the northwesterly line of San Antonio Street, as follows, to-wit:

At the intersection of the southwesterly line of Nichols Street and the southeasterly line of Rosecrans Street, the grade elevation to remain at 41.00 feet.

At the intersection of the northeasterly line of Nichols Street and the southeasterly line of Rosecrans Street, the grade elevation to remain at 41.50 feet.

At the intersection of the northeasterly line of Nichols Street with the northwesterly line of San Antonio Street, change the grade elevation from 8.0 feet to 15.50 feet. At the intersection of the southwesterly line of Nichols Street with the northwest-

erly line of San Antonio Street, change the grade elevation from 7.5 feet to 16.00 feet.

And the grades of said Nichols Street, between the points hereinbefore mentioned, shall be of a uniform ascent and descent.

All of said grade elevations to be above the datum line of levels, as fixed by Ordinance No. 3950 of the Ordinances of said City.

And said Common Council hereby elects to proceed, in making said change of grade, under the provisions of the "Change of Grade Act of 1909."

That THE EVENING TRIBUNE, a daily newspaper published and circulated, and of general circulation, in the said City of San Diego, be, and it is hereby designated as the newspaper in which this Resolution of Intention shall be published for two days, and the notice of the passage thereof shall be published for six days in the manner and by the persons required by law.

That the Cherk of the said City of San Diego be, and he is hereby directed to post this Resolution of Intention conspicuously for two days on or near the Chamber door of the said Common Council, and to cause the same to be published by two insertions in said daily newspaper in the manner required by law.

That the Street Superintendent of the City of San Diego shall thereupon cause to be conspicuously posted along the Street designated in this Resolution of Intention where said change or modification of grade is proposed to be made, at not more than one hundred feet in distance apart, but not less than three in all, notices of the passage of this Resolution of Intention, in the manner and in the form required by law, and shall also cause a notice similar in substance to be published for six days in said daily newspaper in the manner required by law.

Passed and adopted by the said Common Council of the said City of San Diego, California, this 9th day of January, 1928, by the following vote, to-wit: AYES-Councilmen Bruschi, Maire, McMullen and Seifert NOES-None ABSENT-Councilman Dowell

HARRY C. CLARK

President of the Common Council of the City of San Diego, California. I HEREBY CERTIFY that the above and foregoing Resolution of Intention was passed by the Common Council of the said City of San Diego, at the time and by the vote above stated. ALLEN H. WRIGHT

> City Clerk of the City of San Diego, California, and Ex-Officio Clerk of the Common Council of the said City of San Diego.

By CLARK M. FOOTE; JR.,

Deputy.

# RESOLUTION NO. 44132

WHEREAS, the City of San Diego in the year 1923 was the owner of certain property located within the confines of the City of East San Diego, and being a part of Chollas Heights Reservoir site, and described as follows:

The south half of the northeast quarter of Section 34, Township 16, Range 2 West, S.B.M., containing 80 bacres; also the south 466.68 feet of the east 466.68 feet of the south east quarter of the northwest quarter of Section 34, Township 16, Range 2 West, S.B.M., containing 5 acres; and

WHEREAS, said property was assessed for taxation by the Assessor of the City of East San Diego for the first half of the year 1923; and

WHEREAS, the taxes upon said assessment for the first half of the year 1923 have not been paid, and are shown by tax statements of the City of San Diego No. 11893 and No. 11894 to be delinquent; and

WHEREAS, said property is now entirely within the City of San Diego be reason of the consolidation of the Cities of East San Diego and San Diego; and

WHEREAS, it appearing to this Common Council that the delinquent East San Diego taxes upon said property should be cancelled, NOW, THEREFORE,

BE IT RESOLVED by the Common Council of the City of San Diego, as follows:

That the delinquent taxes, as above stated, upon the following described property of the City of San Diego be, and the same are hereby cancelled; said property being the south half of the northeast quarter of Section 34, Township 16, Range 2 West, S.B.M., containing 80 acres; also the south 466.68 feet of the east 466.68 feet of the southeast quarter of the northwest quarter of section 34, Township 16, Range 2 West, S.B.M., containing 5 acres.

That the City Tax Collector, the City Auditor and the City Clerk be, and they are hereby authorized and directed to cancel any record of delinquency made by reason of said assessments appearing on any books on file in the respective Offices of the Officers herein named.

Cancellation of the foregoing delinquent taxes is hereby approved.

JAS. E. O'KEEFE, CITY ATTORNEY. By ARTHUR A. MUNDO,

Deputy City Attorney.

Passed and adopted by the said Common Council of the said City of San Diego, California, this 9th day of January, 1928, by the following vote, to-wit: AYES-Councilmen Bruschi, Maire, McMullen and Seifert NOES-None

ABSENT-Councilman Dowell

(SEAL)

(SEAL)

# HARRY C. CLARK

President of the Common Council of the City of San Diego, California. I HEREBY CERTIFY that the above and foregoing Resolution was passed by the Common Council of the said City of San Diego, at the time and by the vote, above stated. ALLEN H. WRIGHT

City Clerk of the City of San Diego, California, and Ex-Officio Clerk of the Common Council of the City of San Diego. By CLARK M. FOOTE, JR., Deputy.

#### RESOLUTION NO. 44133

BE IT RESOLVED, by the Common Council of the City of San Diego, as follows: That the Diagram of the property affected or benefited by the work of improvement

to be done on Paving Alley Block 251, University Heights, in said City of San Diego, as described in Resolution of Intention No. 42731, and to be assessed to pay the expenses thereof, which said diagram has been made by the City Engineer of the City of San Diego, California, pursuant to directions from this Common Council, and which said diagram is dated January 6th, 1928, be, and the same is hereby approved.

And the Clerk of said City is directed at the same time of this approval, to certify the fact and date thereof, and to immediately deliver said diagram so certified to the Superintendent of Streets of said City.

#### RESOLUTION NO. 44134

BE IT RESOLVED, by the Common Council of the City of San Diego, as follows: That the Diagram of the property affected or benefited by the work of improvement to be done on Paving Georgia Court and Florida Street, in said City of San Diego, as described in Resolution of Intention No. 42526, and to be assessed to pay the expenses thereof, which said diagram has been made by the City Engineer of the City of San Diego, California, pursuant to directions from this Common Council, and which said diagram is dated January 6th, 1928, be, and the same is hereby approved. And the Clerk of said City is directed at the same time of this approval, to certify the fact and date thereof, and to immediately deliver said diagram so certified to the Superintendent of Streets of said City.

# RESOLUTION NO. 44135

BE IT RESOLVED by the Common Council of the City of San Diego, as follows: That the Diagram of the property affected or benefited by the work of improvement to be done on Water main in Alberta Place and Hawk Street, in said City of San Diego, as described in Resolution of Intention No. 41832, and to be assessed to pay the expenses there of, which said diagram has been made by the City Engineer of the City of San Diego, California, pursuant to directions from this Common Council, and which said diagram is dated January 7th, 1928, be, and the same is hereby approved.

And the Clerk of said City is directed at the same time of this approval, to certify the fact and date thereof, and to immediately deliver said diagram so certified to the Superintendent of Streets of said City.

> R E S O L U T I O N NO. 44136 DIRECTING NOTICE OF FILING OF ASSESSMENT AND OF THE TIME AND PLACE OF HEARING THEREOF.

RESOLVED, by the Common Council of the City of San Diego, California:

That the City Clerk of said City be, and he is hereby, authorized and directed to give notice of the filing by the Superintendent of Streets of said City of his assessment No. 1094, made to cover the costs and expenses of the work done upon Alleys, Blocks 97 and 114 E. W. Morse's Subdivision and 31st Street in said City, under Resolution of Intention No. 41595, adopted May 9, 1927, By said Council and also of the time and the place, to be therein fixed by said Clerk, when all persons interested in said work or assessment will be heard by said Common Council, by posting, mailing and publishing such notice in manner and form required by law, requiring all persons interested therein and feeling aggrieved thereby, to file in writing their appeals therefrom, prior to the day fixed for said hearing. Such notice shall be published twice in the EVENING TRIBUNE; a newspaper published and circulated daily in said City (except Sunday) and hereby designated for that purpose. The first publication of such notice shall be not less than fifteen (15) days before the time fixed for such hearing.

### R E S O L U T I O N NO. 44137 DIRECTING NOTICE OF FILING OF ASSESSMENT AND OF THE TIME AND PLACE OF HEARING THEREOF.

RESOLVED, by the Common Council of the City of San Diego, California:

That the City Clerk of said City be, and he is hereby, authorized and directed to give notice of the filing by the Superintendent of Streets of said City of his assessment No. 1095, made to cover the costs and expenses of the work done upon Diamond Street, Missouri Street, Chalcedony Street, Law Street, Beryl Street, Wilbur Avenue, Loring Street, Everts Street, Fanuel Street, Gresham Street, Ingraham Street, Monmouth Drive, Lane in Block 20 **Bixetrag** North Shore Highlands, Alley in Block 16 North Shore Highlands and Public Rights of Way in said City, under Resolution of Intention No. 40923, adopted March 14, 1927, by said Council and also of the time and the place, to be therein fixed by said Clerk, when all persons interested in said work or assessment will be heard by said Common Council, by posting, mailing and publishing such notice in manner and form required by law, requiring all persons interested therein and feeling aggrieved thereby, to file in writing their appeals therefrom, prior to the day fixed for said hearing. Such notice shall be published twice in the EVENING TRIBUNE, a newspaper published and circulated daily in said City (except Sunday) and hereby designated for that purpose. The first publication of such notice shall be not less than fifteen (15) days before the time fixed for such hearing.

#### RESOLUTION NO. 44138

BE IT RESOLVED by the Common Council of the City of San Diego, as follows: That the City Engineer is hereby directed to furnish this Common Council with plans, drawings, typical cross-sections and specifications for the paving of COAST BOULEVARD SOUTH, between Coast Boulevard and Jenner Street, in said City.

That said City Engineer is further directed to prepare a plat showing the exterior boundaries of the district of lands in said City to be affected and benefited by, and to be assessed to pay the costs and expenses of said improvement.

# RESOLUTION NO. 44139

BE IT RESOLVED by the Common Council of the City of San Diego, as follows: That the City Engineer is hereby directed to furnish this Common Council with plans, drawings, typical cross-sections and specifications for the grading and paving of KEARSARGE ROAD, for its entire length; and the paving of SOLEDAD AVENUE, between Whitefield Place and Hillside Drive; of CRESPO, for its entire length; of CASTELLANA ROAD for its entire length; of PUENTE DRIVE for its entire length; of VALDES DRIVE, in Ludington Heights; and of HILLSIDE DRIVE, between Soledad Avenue and Castellana Road, in said City.

That said City Engineer is further directed to prepare a plat showing the exterior boundaries of the district of lands in said City to be affected and benefited by, and to be assessed to pay the costs and expenses of said improvement.

### RESOLUTION NO. 44140

٠r

BE IT RESOLVED by the Common Council of the City of San Diego, as follows:

That the City Engineer is hereby directed to furnish this Common Council with plans, drawings, typical cross-sections and specifications for the paving of T STREET, between 38th Street and 39th Street, in said City.

That said City Engineer is further directed to prepare a plat showing the exterior boundaries of the district of lands in said City to be affected and benefited by, and to be assessed to pay the costs and expenses of said improvement.

# RESOLUTION NO. 44141

BE IT RESOLVED by the Common Council of the City of San Diego, as follows:

That the City Engineer is hereby directed to furnish this Common Council with plans, drawings, typical cross-sections and specifications for the paving of TEXAS STREET, between Madison Avenue and a line 300 feet north of Madison Avenue, in said City. That said City Engineer is further directed to prepare a plat showing the exterior boundaries of the district of lands in said City to be affected and benefited by, and to be assessed to pay the costs and expenses of said improvement.

### RESOLUTION NO. 44142

BE IT RESOLVED by the Common Council of the City of San Diego, as follows: That a majority of the members of the Common Council of the City of San Diego, be, and they are hereby authorized and empowered to enter into a contract with Edgar F. Hastings, for the erection, construction and completion of a fire station on Lots 2 and 3, Block 155, Middletown, in the City of San Diego, at and for the price contained in the bid of said Edgar F. Hastings, contained in Document No. 217184, on file in the Office of the City Clerk of said City.

# RESOLUTION NO. 44143

BE IT RESOLVED by the Common Council of the City of San Diego, as follows: That the appeal of Del Coronado Corporation, filed in the Office of the City Clerk December 31st, 1927, under Document No. 217526; the appeal of San Diego Securities Company filed in the Office of the City Clerk, December 30th, 1927, under Document No. 217396; the appeal of Albert Coney filed in the Office of the City Clerk, December 31st, 1927; under Document No. 217533; the appeal of Geo. J. Bach filed in the Office of the City Clerk, January 4th, 1928, under Document No. 217675; the\_appeal of M. B. Salazar filed in the Office of the City Clerk, January 3rd, 1928, under Document No. 217634½; the appeal of Carleton Corbett filed in the Office of the City Clerk, December 24th, 1927, under Document No. 217154; the appeal of N. Stanley filed in the Office of the City Clerk, December 27th, 1927, under Document No. 217197; the appeal of H. T. Riglesberger filed in the Office of the City Clerk, January 3rd, 1928, under Document No. 217635½; appeal of James Corish filed in the Office of the City Clerk, December 31st, 1927, under Document No. 217395; the appeal of John Burnham & Company filed in the Office of the City Clerk, December 30th, 1927, under Document No. 217395; the appeal of John Burnham & Company filed in the Office of the City Clerk, December 31st, 1927, under Document No. 217525, and the appeal of Frank Doran filed in the Office of the City Clerk December 31st, 1927; under Document No. 217520, from the Superintendent of Streets' Assessment No. 1081, made to cover the costs and expenses of the work done upon West Atlantic Street, Harasthy Street and other Streets, under Resolution of Intention No. 40766, adopted February 28th, 1927, be, and the said appeals are hereby overruled;

And the Superintendent of Streets' said Assessment No. 1081, is hereby confirmed and approved and the Superintendent of Streets of said City is hereby authorized and directed to attach his warrant thereto and record and issue the same in the manner and form provided by law.

# RESOLUTION NO. 44144

BE IT RESOLVED by the Common Council of the City of San Diego, as follows: That the City Auditor be, and he is hereby authorized and directed to issue to Sol Hamer, 672 - 19th Street, a free license to sell fruit and vegetables.

#### RESOLUTION NO. 44145

BE IT RESOLVED by the Common Council of the City of San Diego, as follows: That the deed of Culmer C. Benton and Mary C. Benton, executed in favor of the City of San Diego, bearing date November 8, 1927, conveying to said City for Street purposes a portion of Lot 100, Point Loma Villas, according to map thereof on file in the Office of the County Recorder of San Diego County, California, be, and the said deed is hereby accepted; and the lands therein conveyed are hereby set aside and dedicated to the public use as and for a public Street and the same is hereby named ALCOTT STREET;

And the City Clerk of said City is hereby-authorized and directed to file the said deed of record in the Office of the County Recorder of San Diego County, California, together with a certified copy of this Resolution.

# RESOLUTION NO. 44146

BE IT RESOLVED by the Common Coûncil of the City of San Diego, as follows: That the deed of Theodor Berchtold and Margaret E. Berchtold, executed in favor of The City of San Diego, bearing date November 28, 1927, conveying to said City an easement and right of way for sewer purposes through, along and across Lot 28, in Block 1, Switzer Tract, according to Map thereof No. 1775 on file in the Office of the County Recorder of San Diego County, California, be, and the said deed is hereby accepted on the conditions therein expressed;

And the City Clerk of said City is hereby authorized and directed to file the said deed of record in the Office of the County Recorder of San Diego County, California, together with a certified copy of this Resolution.

# RESOLUTION NO. 44147

BE IT RESOLVED by the Common Council of the City of San Diego, as follows:

That the deed of Mamie E. Bishop and John Christen and Marie Christen, executed in favor of the City of San Diego, bearing date October 29, 1927, conveying to said City an easement and right of way for sewer purposes through, along and across the south 6 feet of Lots 1, 2, 3, 4 and 5, Block 43, Tract No. 1368, according to Map thereof No. 1368, filed in the Office of the County Recorder of San Diego County, California, be, and the said deed is hereby accepted on the conditions therein expressed;

And the City Clerk of said City is hereby authorized and directed to file the said deed of record in the Office of the County Recorder of San Diego County, California, together with a certified copy of this Resolution.

### RESOLUTION NO. 44148

BE IT RESOLVED by the Common Council of the City of San Diego, as follows: That the deed of E. G. Davies and Sarah E. Davies, executed in favor of the City of San Diego, bearing date December 7, 1927, conveying to said City for drain pipe purposes an easement and right of way through, along and across a portion of Lot 12, Block 2, Essex Place, according to Map thereof No. 1097, filed in the Office of the County Recorder of San Diego County, California, be, and the said deed is hereby accepted on the conditions therein expressed; And the City Clerk of said City is hereby authorized and directed to file the said deed of record in the Office of the County Recorder of San Diego County, California, together with a certified copy of this Resolution.

1 1997 ( P. 1997 - M. 1997

#### RESOLUTION NO. 44149

BE IT RESOLVED by the Common Council of the City of San Diego, as follows:

That the deed of Henry W. Dubber, executed in favor of the City of San Diego, bearing date December 14, 1927, conveying to said City an easement and right of way for drain pipe purposes through, along and across a portion of Lots 14, 15 and 16, Block 186, University Heights, according to Amended Map thereof made by G. A. d'Hemecourt, filed in the Office of the County Recorder of San Diego County, California, be, and the said deed is hereby accepted on the conditions therein expressed;

And the City Clerk of said City is hereby authorized and directed to file the said deed of record in the Office of the County Recorder of San Diego County, California, together with a certified copy of this Resolution.

### RESOLUTION NO. 44150

BE IT RESOLVED by the Common Council of the City of San Diego, as follows:

That the quitclaim deed of Frank Eychaner and Elizabeth Eychaner, executed in favor of the City of San Diego, bearing date November 14, 1927, quitclaiming to said City an easement and right of way for sewer purposes through, along and across the south 6 feet of Lots 47, 48, 49, 50 and 51, Block 43, Tract No. 1368, according to Map thereof No. 1368, filed in the Office of the County Recorder of San Diego County, California, be, and the said deed is hereby accepted on the conditions therein expressed;

And the City Clerk of said City is hereby authorized and directed to file the said deed of record in the Office of the County Recorder of San Diego County, California, together with a certified copy of this Resolution.

# RESOLUTION NO. 44151

BE IT RESOLVED by the Common Council of the City of San Diego, as follows:

That the quitclaim deed of the First Trust and Savings Bank of San Diego, a corporation, executed in favor of the City of San Diego, bearing date June 18, 1927, quitclaiming and releasing to said City an easement and right of way for sewer purposes through, along and across a portion of Lots 11 and 12, Block 66, Resubdivision of Blocks 39 and 56 of Normal Heights, according to map thereof No. 1048 filed in the Office of the County Recorder of San Diego County, California, May 10, 1907, be, and the said deed is hereby accepted on the conditions therein expressed;

And the City Clerk of said City is hereby authorized and directed to file the said deed of record in the Office of the County Recorder of San Diego County, California, together with a certified copy of this Resolution.

#### RESOLUTION NO. 44152

BE IT RESOLVED by the Common Council of the City of San Diego, as follows:

That the deed of Margaret G. Glascock, executed in favor of the City of San Diego, bearing date November 4, 1927, conveying to said City an easement and right of way for sewer purposes through, along and across the South 6 feet of Lots 55, 56 and 57, Block 42, Tract No. 1368, according to Map thereof No. 1368, filed in the Office of the County Recorder of San Diego County, California, be, and the said deed is hereby accepted on the conditions therein expressed;

And the City Clerk of said City is hereby authorized and directed to file the said deed of record in the Office of the County Recorder of San Diego County, California, together with a certified copy of this Resolution.

# RESOLUTION NO. 44153

BE IT RESOLVED by the Common Council of the City of San Diego, as follows: That the deed of W. V. Griffer and Edith Griffer, executed in favor of the City of San Diego, bearing date, October 29, 1927, conveying to said City an easement and right of way for sewer purposes through, along and across the south 6 feet of Lots 47, 48, 49, 50 and 51, Block 43, Tract No. 1368, according to Map thereof No. 1368, filed in the Office of the County Recorder of San Diego County, California, be, and the said deed is hereby accepted on the conditions therein expressed;

And the City Clerk of said City is hereby authorized and directed to file the said deed of record in the Office of the County Recorder of San Diego County, California, together with a certified copy of this Resolution.

#### R E S O L U T I O N NO. 44154

BE IT RESOLVED by the Common Council of the City of San Diego, as follows: That the deed of Eugene Grossman and Minnie Grossman, executed in favor of the City of San Diego, bearing date July 7, 1927, conveying to said City an easement and right of way for sewer purposes through, along and across Lots 47 and 48, Block 65, University Heights, according to Map thereof on file in the Office of the County Recorder of San Diego County, California, be, and the said deed is hereby accepted on the conditions therein expressed; And the City Clerk of said City is hereby authorized and directed to file the said deed

deed of record in the Office of the County Recorder of San Diego County, California, together with a certified copy of this Resolution.

### RESOLUTION NO. 44155

BE IT RESOLVED by the Common Council of the City of San Diego, as follows:

That the deed of May B. Harris, executed in favor of the City of San Diego, bearing date November 9, 1927, conveying to said City an easement and right of way for drain pipe purposes through, along and across a portion of Lot 1, Block 15, T.J.Higgins' Addition, according to Map thereof No. 242, filed in the Office of the County Recorder of San Diego County, California, together with a portion of the East 10 feet of Herbert Street closed to public use by action of the Common Council of said City adjoining and contiguous to said Lot 1, be, and the said deed is hereby accepted on the conditions therein expressed;

And the City Clerk-of said City is hereby authorized and directed to file the said deed of record in the Office of the County Recorder of San Diego County, California, together with a certified copy of this Resolution. 338

# RESOLUTION NO. 44156

EE IT RESOLVED by the Common Council of the City of San Diego, as follows: That the deed of Charles Hikle and Blanche Hikle, executed in favor of the City of San Diego, bearing date December 7, 1927, conveying to said City an easement and right of way for sewer purposes through, along and across Lot 5, Block 74, Middletown Addition, according to map thereof on file in the Office of the County Recorder of San Diego County, California, be, and the said deed is hereby accepted on the conditions therein expressed;

And the City Clerk of said City is hereby authorized and directed to file the said deed of record in the Office of the County Recorder of San Diego County, California, together with a certified copy of this Resolution.

# RESOLUTION NO. 44157

BE IT RESOLVED by the Common Council of the City of San Diego, as follows: That the deed of Adrian P. Lovell and Clara E. Lovell, executed in favor of the City of San Diego, bearing date December 12, 1927, conveying to said City an easement and right of way for drain pipe purposes through; along and across a portion of Lot 33, Block 186, University Heights, according to Amended Map thereof made by G. A. d'Hemecourt, filed in the Office of the County Recorder of San Diego County, California, be, and the said deed is hereby accepted on the conditions therein expressed;

And the City Clerk of said City is hereby authorized and directed to file the said deed of record in the Office of the County Recorder of San Diego County, California, together with a certified copy of this Resolution.

# RESOLUTION NO. 44158

BE IT RESOLVED by the Common Council of the City of San Diego, as follows: That the deed of W. F. Ludington and Dido K. Ludington, executed in favor of the City of San Diego, bearing date December 8, 1927, conveying to said City an easement and right of way for Street purposes through, along and across a portion of Lots 14 and 15, Ludington Heights, according to Map 2023 on file in the Office of Recorder of San Diego County, California, be, and the said deed is hereby accepted; and the lands therein conveyed are hereby set aside and dedicated to the public use ascand for a public Street and the same is hereby named CRESPO:

And the City Clerk of said City is hereby authorized and directed to file the said deed of record in the Office of the County Recorder of San Diego County, California, together with a certified copy of this Resolution.

### RESOLUTION NO. 44159

BE IT RESOLVED by the Common Council of the City of San Diego, as follows: That the deed of John B. McCann and Elizabeth R. McCann, executed in favor of the City of San Diego, bearing date December 15, 1927, conveying to said City an easement and right of way for drain pipe purposes through, along and across the north 6 feet of Lot 15, Block 73, Park Villas, according to Map thereof No. 438; filed in the Office of the County Recorder of San Diego County, California, be, and the said deed is hereby accepted on the conditions therein expressed;

And the City Clerk of said City is hereby authorized and directed to file the said deed of record in the Office of the County Recorder of San Diego County, California, together with a certified copy of this Resolution.

# RESOLUTION NO. 44160

BE IT RESOLVED by the Common Council of the City of San Diego, as follows: That the deed of Wm. R. McCloskey, executed in favor of the City of San Diego, bearing date July 28, 1927, conveying to said City an easement and right of way for sewer purposes through, along and across Lot 36, Block 1, North Highland Park, according to map thereof on file in the Office of the County Recorder of San Diego County, California, be, and the said deed is hereby accepted on the conditions therein expressed;

And the City Clerk of said City is hereby authorized and directed to file the said deed of record in the Office of the County Recorder of San Diego County, California, together with a certified copy-of this Resolution.

#### RESOLUTION NO. 44161

BE IT RESOLVED by the Common Council of the City of San Diego, as follows: That the subordination agreement between the National Bankitaly Company, a corporation, and the City of San Diego, entered into December 5, 1927, wherein said National Bankitaly Company subordinates all of its right, title and interest under a certain Deed of Trust to the right of way and easement heretofore conveyed to the City of San Diego for water and sewer pipe line purposes, through, along and across a portion of Lot 38, Block 1, Fairmount Annex No. 1, according to Map thereof No. 1128, filed in the Office of the County Recorder of San Diego County, California, be, and the said subordination agreement is hereby accepted on the conditions therein expressed;

And the City Clerk of said City is hereby authorized and directed to file the said subordination agreement of record in the Office of the County Recorder of San Diego County, California, together with a certified copy of this Resolution.

### RESOLUTION NO. 44162

BE IT RESOLVED by the Common Council of the City of San Diego, as follows:

That the deed of Charles Perrault and Advise Perrault, executed in favor of the City of San Diego, bearing date June 20, 1927, conveying to said City an Easement and right of way for sewer purposes through, along and across a portion of Lot 8, Block 27 of Normal Heights, according to Map thereof No. 985, filed in the Office of the County Recorder of San Diego County, California, May 9, 1906, be, and the said deed is hereby accepted on the conditions therein expressed;

And the City Clerk of said City is hereby authorized and directed to file the said deed of record in the Office of the County Recorder of San Diego County, California, together with a certified copy of this Resolution.

#### RESOLUTION NO. 44163

BE IT RESOLVED by the Common Council of the City of San Diego, as follows: That the deed of William E. Pitts and Emily E. Pitts, executed in favor of the City of San Diego, bearing date November 17, 1927, conveying to said City an easement and right of way for sewer purposes through, along and across the west 6 feet of Lot 38, Block 1, Fairmount Annex No. 1, according to Map thereof No. 1128, filed in the Office of the County Recorder of San Diego County, California, be, and the said deed is hereby accepted on the conditions therein expressed;

And the City Clerk of said City is hereby authorized and directed to file the said deed of record in the Office of the County Recorder of San Diego County, California, together with a certified copy of this Resolution.

# RESOLUTION NO. 44164

BE IT RESOLVED by the Common Council of the City of San Diego, as follows: That the deed of H. E. Randall and Myrthe Randall, executed in favor of the City of San Diego, bearing date October 26, 1927, conveying to said City an easement and right of way for sewer purposes through, along and across a portion of Lots 25, 26 and 27, Block 39, C. L. Carr's Addition, according to Map thereof on file in the Office of the County Recorder of San Diego County, California, be, and the said deed is hereby accepted on the conditions therein expressed;

And the City Clerk of said City is hereby authorized and directed to file the said deed of record in the Office of the County Recorder of San Diego County, California, together with a certified copy of this Resolution.

#### RESOLUTION NO. 44165

BE IT RESOLVED by the Common Council of the City of San Diego, as follows: That the deed of Jesse E. Reasor and Lena E Reasor, executed in favor of the City of San Diego, bearing date October 17, 1927, conveying to said City an easement and right of way for sewer purposes through, along and across a portion of Lots 25, 26-and 27, Block 39, C.L.Carr's Addition, according to Map thereof on file in the Office of the County Recorder of San Diego County, California, be, and the said deed is hereby accepted on the conditions therein expressed;

And the City Clerk of said City is hereby authorized and directed to file the said deed of record in the Office of the County Recorder of San Diego County, California, together with a certified copy of this Resolution.

# RESOLUTION NO. 44166

BE IT RESOLVED by the Common Council of the City of San Diego, as follows: That the deed of Sella A. Roberts, executed in favor of the City of San Diego, bearing date June 17, 1927, conveying to said City an easement and right of way for sewer purposes through, along and across a portion of Lots 1, 2, 3, and 4, in Block 290 of Boone Bros' Addition, according to Map thereof No. 465 filed in the Office of the County Recorder of San Diego County, California, January 26, 1888, be, and the said deed is hereby accepted on the conditions therein expressed.

And the City Clerk of said City is hereby authorized and directed to file the said deed of record in the Office of the County Recorder of San Diego County, California, together with a certified copy of this Resolution.

# RESOLUTION NO. 44167

BE IT RESOLVED by the Common Council of the City of San Diego, as follows: That the City Auditor be, and he is hereby authorized and directed to issue to Geo. Wilson, 841 - 9th Street, a free license to sell peanuts and popcorn.

### RESOLUTION NO. 44168

BE IT RESOLVED by the Common Council of the City of San Diego, as follows:

That the quitclaim deed of the San Diego Building and Loan Association, executed in favor of the City of San Diego, bearing date October 26, 1927, conveying to said City an easement and right of way for sewer purposes through, along and across a portion of Lots 25, 26, and 27, in Block 39 of C.L.Carr's Addition, according to Map thereof on file in the Office of the County Recorder of San Diego County, California, be, and the said deed is hereby accepted on the conditions therein expressed;

And the City Clerk of said City is hereby authorized and directed to file the said deed of record in the Office of the County Recorder of San Diego County, California, together with a certified copy of this Resolution.

#### RESOLUTION NO. 44169

BE IT RESOLVED by the Common Council of the City of San Diego, as follows:

That the quitclaim deed of the San Diego Building and Loan Association, executed in favor of the City of San Diego, bearing date October 17, 1927, quitclaiming to said City an easement and right of way for sewer purposes through, along and across a portion of Lots 25, 26, and 27, Block 39, C.L.Carr's Addition, according to Map thereof on file in the Office of the County Recorder of San Diego County, California, be, and the said deed is hereby accepted on the conditions therein expressed;

And the City Clerk of said City is hereby authorized and directed to file the said deed of record in the Office of the County Recorder of San Diego County, California, together with a certified copy of this Resolution.

#### RESOLUTION NO. 44170

BE IT RESOLVED by the Common Council of the City of San Diego, as follows: That the deed of Henry V. H. Stoever and Maria Wilson Stoever, executed in favor of the City of San Diego, bearing date November 27, 1927, conveying to said City for Street purposes a portion of Lot 61, La Jolla Hills, according to Map thereof No. 1479 on file in the Office of the County Recorder of San Diego County, California, be, and the said deed is hereby accepted; and the lands therein conveyed are herebŷ set aside and dedicated to the public use as and for a public Street and the same is hereby named CASTELLANA ROAD;

And the City Clerk of said City is hereby authorized and directed to file the said deed of record in the Office of the County Recorder of San Diego County, California, together with a certified copy of this Resolution.

# RESOLUTION NO. 44171

BE IT RESOLVED by the Common Council of the City of San Diego, as follows: That the deed of Rufus C.-Swink and Marie J. Swink, executed in favor of the City of San Diego, bearing date November 29, 1927, conveying to said City an easement and right of way for sewer purposes through, along and across and north 6 feet of the west 102.55 feet of Lot 9, Block 34, Normal Heights, according to the Official Map thereof filed in the Office of the County Recorder of San Diego County, California, be, and the said deed is hereby accepted on the conditions therein expressed;

And the Gity Clerk of said City is hereby authorized and directed to file the said deed of record in the Office of the County Recorder of San Diego County, California, together with a certified copy of this Resolution.

# RESOLUTION NO. 44172

BE IT RESOLVED by the Common Council of the City of San Diego, as follows: That the deed of the Union Trust Company of San Diego, a corporation, executed in favor of the City of San Diego, bearing date December 16, 1927, conveying to said City for Street purposes a portion of Acre Lot 11, Pueblo Lot 1784, be, and the said deed is hereby accepted; and the lands therein conveyed are hereby set aside and dedicated to the public use as and for a public Street and the same is hereby named TUNA LANE;

And the City Clerk of said City is hereby authorized and directed to file the said deed of record in the Office of the County, Recorder of San Diego County, California, together with a certified copy of this Resolution.

# RESOLUTION NO. 44173

BE IT RESOLVED by the Common Council of the City of San Diego, as follows: That the Subordination Agreement between the Union Trust Company of San Diego, a corporation, and the City of San Diego, dated December 16, 1927, wherein said Union Trust Company of San Diego subordinates all of its right, title and interest under a certain Deed of Trust to the right of way and easement heretofore conveyed to the City of San Diego for sewer purposes through, along and across the south 6 feet of Lots 1 and 2, Block 42, Tract No. 1368, according to Map thereof No. 1368, filed in the Office of the County Recorder of San Diego County, California, be, and the said deed is hereby accepted on the conditions therein expressed;

And the City Clerk of said City is hereby authorized and directed to file the said deed of record in the Office of the County Recorder of San Diego County, California, together with a certified copy of this Resolution.

# RESOLUTION NO. 44174

BE IT RESOLVED by the Common Council of the City of San Diego, as follows: That the Subordination Agreement between the Union Trust Company of San Diego and the City of San Diego, entered into November 15, 1927, wherein said Union Trust Company of San Diego subordinates all its right, title and interestrunder a certain deed of trust to the right of way and easement heretofore conveyed to the City of San Diego for drain pipe purposes, through, along and across a portion of Lot 23, Block E, Altadena, according to the Official Map thereof No. 1663, filed in the Office of the County Recorder of San Diego, County, California, be, and the said subordination agreement is hereby accepted on the conditions therein expressed;

And the City Clerk of said City is hereby authorized and directed to file the said subordination agreement of record in the Office of the County Recorder of San Diego County, California, together with a certified copy of this Resolution.

# RESOLUTION NO. 44175

BE IT RESOLVED by the Common Council of the City of San Diego, as follows: That the deed of the Union Trust Company of San Diego, a corporation, executed in favor of the City of San Diego, bearing date November 14, 1927, conveying to said City an easement and right of way for sewer purposes through, along and across the westerly 6 feet of Lot 15, the southerly 6 feet of Lots 6, 7, 8, 9 and 10, the easterly 6 feet of the southerly 6 feet of Lot 3; the easterly 6 feet of the southerly 6 feet of Lot 4, all in Block 1, Nettleship-Tye Tract No. 1, according to Map thereof No. 1931, filed in the Office of the County Recorder of San Diego County, California, be, and the said deed is hereby accepted on the conditions therein expressed;

And the City Clerk of said City is hereby authorized and directed to file the said deed of record in the Office of the County Recorder of San Diego County, California, together with a certified copy of this Resolutio

# RESOLUTION NO. 44176

BE IT RESOLVED by the Common Council of the City of San Diego, as follows: That the deed of Ruth Walker, executed in favor of the City of San Diego, bearing date November 8, 1927, conveying to said City an easement and right of way for sewer purposes through, along and across the south 6 feet of Lots 1 and 2, Block 42, Tract No. 1368, accord-ing to Map thereof No. 1368, filed in the Office of the County Recorder of San Diego County, California, be, and the said deed is hereby accepted on the conditions therein expressed; And the City Clerk of said City is hereby authorized and directed to file the said deed of record in the Office of the County Recorder of San Diego County, California, together with a certified copy of this Resolution.

### RESOLUTION NO. 44177

BE IT RESOLVED by the Common Council of the City of San Diego, as follows: That the deed of Earl E. Weyer and Elizabeth G. Weyer, executed in favor of the City of San Diego, bearing date December 2, 1927, conveying to said City an easement and right of way for sewer purposes through, along and across a portion of Lot 28, Block 35, Normal Heights, according to map thereof No. 985, filed in the Office of the County Recorder of San Diego County, California, May 9, 1906, be, and the said deed is hereby accepted on the conditions therein expressed;

And the City Clerk of said City is hereby authorized and directed to file the said deed of record in the Office of the County Recorder of San Diego County, California, together with a certified copy of this Resolution.

#### $\mathbf{R} \mathbf{E} \mathbf{S} \mathbf{O} \mathbf{L} \mathbf{U} \mathbf{T} \mathbf{I} \mathbf{O} \mathbf{N} \mathbf{NO} \mathbf{.} \mathbf{44178}$

BE IT RESOLVED by the Common Council of the City of San Diego, as follows: That the deed of Andrew W. Woods and Adele H. Woods, executed in favor of the City of San Diego, bearing date June 22, 1927, conveying to said City an easement and right of way for sewer purposes through, along and across a portion of Lots 17 and 18, Block 5, San Diego Property Union, according to map thereof on file in the Office of the County Recorder of San Diego County, California, be, and the said deed is hereby accepted on the conditions therein expressed;

And the City Clerk of said City is hereby authorized and directed to file the said deed of record in the Office of the County Recorder of San Diego County, California, together with a certified copy of this Resolution.

#### RESOLUTION NO. 44179

BE IT RESOLVED by the Common Council of the City of San Diego, as follows: That the deed of Louise A. Zumwalt and James C. Zumwalt, executed in favor of the City of San Diego, bearing date December 17, 1927, conveying to said City an easement and right of way for drain pipe purposes through, along and across a portion of Lot 40, Block 1, Amended Map of Subdivision of Lots 7 to 17, inclusive, Block N, Teralta, according to Map thereof No. 1237, filed in the Office of the County Recorder of San Diego County, California, be, and the said deed is hereby accepted on the conditions therein expressed;

And the City Clerk of said City is hereby authorized and directed to file the said deed of record in the Office of the County Recorder of San Diego County, California, together with a certified copy of this Resolution.

#### RESOLUTION NO. 44180

BE IT RESOLVED by the Common Council of the City of San Diego, as follows: That the City Auditor be, and he is hereby authorized and directed to issue to Richard Trombley, 615-3/4 Avenue 26 North, Los Angeles, California, a free license to sell transformers made by himself.

#### RESOLUTION NO. 44181

BE IT RESOLVED by the Common Council of the City of San Diego, as follows: That the City Auditor be, and he is hereby authorized to issue to C.E.Buell, 1550 Third Street, a pro-rated license for a period of two months to sell cleaner.

# RESOLUTION NO. 44182

BE IT RESOLVED by the Common Council of the City of San Diego, as follows: That the City Auditor be, and he is hereby authorized and directed to issue to Harry Resnick, 1728 Island Avenue, a free license for a period of one month to sell fruit and vegetables.

#### RESOLUTION NO. 44183

BE IT RESOLVED by the Common Council of the City of San Diego, as follows: That the City Auditor be, and he is hereby authorized and directed to issue to James S. Davidson, 888 India Street, a free license to collect and sell junk.

### RESOLUTION NO. 44184

BE IT RESOLVED by the Common Council of the City of San Diego, as follows: That the City Auditor be, and he is hereby authorized and directed to issue to E. J. Hartz, 3862 Dalbergia Street, a free license to sell fruit and vegetables from house to house.

#### RESOLUTION NO. 44185

BE IT RESOLVED by the Common Council of the City of San Diego, as follows: That the City Auditor be, and he is hereby authorized and directed to issue to John R. Denholm, 2701 Wilshire Blvd., Los Angeles, California, a free license to sell automobile trouble lights.

RESOLVED by the Common Council of the City of San Diego, as follows

That the City Auditor be, and he is hereby authorized and directed to issue to James Lilley, 3184 Newton Avenue, a free license to collect and sell junk.

### RESOLUTION NO. 44187

BE IT RESOLVED by theCommon Council of the City of San Diego, as follows: That the City Auditor be, and he is hereby authorized and directed to issue to John W. Crawford, 2011 Logan Avenue, a free license to sell fruit and vegetables.

#### RESOLUTION NO. 44188

BE IT RESOLVED by the Common Council of the City of San Diego, as follows: That the City Auditor be, and he is hereby authorized and directed to issue to O. McLeran, 3035 L Street, a free license to sell pencils on the Street, subject to location instructions from the Police Department.

# RESOLUTION NO. 44189

5

BE IT RESOLVED by the Common Council of the City of San Diego, as follows: That the Provisions of Sections 22 and 23 of Ordinance No. 8924 of the Ordinances of the City of San Diego, California, approved January 23, 1923, as amended by Ordinance No. 9383, approved February 25, 1924, insofar as the terms and provisions of said Ordinance relate to Lot 1, Block 11, Brooks Addition, owned by M. J. Kingsbury, be, and the same are hereby suspended. Permission is specifically given to build to the property line on the lot mentioned.

# RESOLUTION NO. 44190

BE IT RESOLVED by the Common Council of the City of San Diego, as follows: That W. W. Gibson, J. Allison Moore and J. J. Harrigan, be, and they are hereby appointed members of the Board of Air Control!.

### R E S O L U T I O N NO. 44191

BE IT RESOLVED by the Common Council of the City of San Diego, as follows: That the City Auditor be, and he is hereby authorized and directed to issue to xixsuextex C. N. Williams, 3662 University Avenue, a free license to sell rubber aprons from house to house.

# RESOLUTION NO. 44192

BE IT RESOLVED by the Common Council of the City of San Diego, as follows: That the City Auditor be, and he is hereby authorized and directed to issue to A. Bertschy, 1417 J Street, a free license to sell needles, safety pins, and other notions from house to house.

# RESOLUTION NO. 44193

BE IT RESOLVED by the Common Council of the City of San Diego, as follows: That the City Auditor be, and he is hereby authorized and directed to issue to J. N. Allen 1121 E Street, a free license to sell souvenirs and tobacco outside of the congested district.

### RESOLUTION NO. 44194

ķ

BE IT RESOLVED by the Common Council of the City of San Diego, as follows: That the City Auditor be, and he is hereby authorized and directed to issue to Ralph N. Earle, 1227 Prospect Street, a free license to sell antique goods at the location mentioned.

# RESOLUTION NO. 44195

BE IT RESOLVED by the Common Council of the City of San Diego, as follows: That the City Auditor be, and he is hereby authorized and directed to issue to John Stavropulos, 1027 Madison Avenue, a free license to sell fruit and vegetables, from house to house.

### RESOLUTION NO. 44196

BE IT RESOLVED by the Common Council of the City of San Diego, as follows: That the City Auditor be, and he is hereby authorized and directed to issue to J. F. Caldwell, 3844 Orange Avenue, a free license to sell novelties.

#### RESOLUTION NO. 44197

BE IT RESOLVED by the Common Council of the City of San Diego, as follows: That the City Auditor be, and he is hereby authorized and directed to issue to Jack Harrington, 4939 Muir Avenue, a free license to sell fruit and vegetables.

# RESOLUTION NO. 44198

BE IT RESOLVED by the Common Council of the City of San Diego, as follows: That the City Auditor be, and he is hereby authorized and directed to issue to Charles Schaefer, Box 222, Lemon Grove, California, a free license to sell at wholesald only fruit and vegetables.

#### RESOLUTION NO. 44199

BE IT RESOLVED by the Common Council of the City of San Diego, as follows: That the City Auditor be, and he is hereby authorized and directed to issue to J. Daniel Smith, 927 Island Avenue, a free license to sell sharpening compound made by himself.

RESOLUTION NO. 44200

### BE ITRESOLVED by the Common Council of the City of San Diego, as follows:

That the City Auditor be, and he is hereby authorized and directed to issue to Dr. John J. Ogle, 1635 Madison Avenue, a free license to sell herbs outside of the congested district.

#### RESOLUTION NO. 44201

BE IT RESOLVED by the Common Council of the City of San Diego, as follows: That the City Auditor be, and he is hereby authorized and directed to issue to Isaac Barsimato, 4244 - 44th Street, a free license to sell pillow cases, scarfs, handkerchiefs, table cloths and carpets outside of the congested district.

# RESOLUTION NO. 44202

BE IT RESOLVED by the Common Council of the City of San Diego, as follows:

That the plans, drawings, typical cross-sections and specifications for the construction of a system of storm drains in portions of the following streets, alleys and public rights-of-way in said City, to-wit: ALLEY IN BLOCK 67, UNIVERSITY HEIGHTS; MEADE AVENUE; 30TH STREET, EL CAJONMAVENUE, ILLINOIS STREET, HOWARD AVENUE, IOWA STREET? POLK AVENUE, BOUNDARY STREET; ALLEY IN BLOCK 160, UNIVERSITY HEIGHTS; LINCOLN AVENUE; ALLEY IN BLOCK 196, AMENDED MAP OF CITY HEIGHTS; UNIVERSITY AVENUE; ALLEY IN BLOCK 193, AMENDED MAP OF CITY HEIGHTS; and PUBLIC RIGHTS-OF-WAY over Lots 36, 37, 38, 39 and 40 in Block 1, Amended Map of Subdivision of lots 7 to 17 inclusive, Block N, Teralta, and over Lot 24, Block 193, Amended Map of City Heights, each within the limits and as particularly described and designated upon the said plans, drawings, typical cross-sections and specifications, as prepared by the City Engineer of said City and filed in the Office of the City Clerk of said City, December 31, 1927, under Document No. 217475, be, and the same are hereby approved and adopted as the Official plans, drawings, typical cross-sections and specifications for doing the said work and making said improvement.

AND BE IT FURTHER RESOLVED, that that certain plat No. 1127, showing the exterior boundaries of the district of lands in said City to be included in the assessment for said improvement, within the limits above mentioned, be, and the same is hereby approved; and the City Clerk of said City is hereby directed to file said plat in the Office of the City Engineer of said City.

> **RESOLUTION OF INTENTION NO. 44203** CHOLLAS STORM DRAIN SYSTEM; DISTRICT NO. 2.

RESOLVED, that it is the intention of the Common Council of the City of San Diego, California, to order the following work to be done and improvement to be made in said City, to-wit:

The construction of a system of storm drains and works appurtenant and incident thereto, consisting of cement concrete storm drains, connections, fittings and appurtenances, cement concrete storm drain cleanouts, connections, fittings and appurtenances, cement concrete curb inlets, connections, fittings and appurtenances, cement concrete culverts, connections, fittings and appurtenances, cement concrete junctions and appurtenances, cement concrete outlet and appurtenances in, over and across portions of the following Streets, alleys and public rights-of-way in said City, to-wit:

ALLEY IN BLOCK 67, UNIVERSITY HEIGHTS; between the south line of Monroe Avenue and the north line of Meade Avenue;

MEADE AVENUE, between the southerly production of the westerly line of the Alley in Block 67, University Heights, and the east line of 30th Street;

30TH STREET, between a line drawn parallel to and distant 30 feet northerly from the northerly line of Meade Avenue and the north line of El Cajon Avenue;

EL CAJON AVENUE, between the westerly line of 30th Street and the westerly line of Illinois Street;

ILLINOIS STREET, between the northerly line of El Cajon Avenue and the northerly line of Howard Avenue;

HOWARD AVENUE, between the westerly line of Illinois Street and the westerly line of Iowa Street;

IOWA STREET, between the northerly line of Howard Avenue and the northerly line of Polk Avenue;

POLK AVENUE, between the westerly line of Iowa Street and the westerly line of Boundary Street;

BOUNDARY STREET, between a line drawn parallel to and distant 100 feet northerly from the easterly production of the northerly line of Polk Avenue and the north line of Lincoln Avenue;

ALLEY IN BLOCK 160, UNIVERSITY HEIGHTS, between the westerly line of Boundary Street and the northerly line of Lincoln Avenue;

LINCOLN AVENUE, between the southerly production of the westerly line of the Alley in Block 160, University Heights, and the northerly production of the easterly line of the Alleyyin Block 196, Amended Map of City Heights;

ALLEY IN-BLOCK 196, AMENDED MAP OF CITY HEIGHTS, between the south line of Lincoln Avenue and the northerly line of University Avenue;

UNIVERSITY AVENUE, between the southerly productions of the easterly and westerly lines of the Alley in Block 196, Amended Map of City Heights; ALLEY IN BLOCK 193, AMENDED MAP OF CITY HEIGHTS, between the southerly line of

University Avenue and the westerly production of the south line of Lot 24, Block 193, Amended Map of City Heights;

PUBLIC RIGHT-OF-WAY over Lots 36, 37, 38, 39 and 40, Block 1, Amended Map of Subdivision of Lots 7 to 17, inclusive, Block N, Teralta; PUBLIC RIGHT-OF-WAY over Lot 24, Block 193, Amended Map of City Heights;

Also, as a part of said work, the lowering of the existing cement concrete sewer main, connections, fittings and appurtenances in LINCOLN AVENUE, in said City, between the northerly productions of the easterly and westerly lines of the Alley in Block 195, Amended Map of City Heights;

Also, as a part of said work, the removal and relocation of the existing cement concrete storm drain, connections, fittings and appurtenances in BOUNDARY STREET, in said City, between the westerly production of the south line of Polk Avenue and the northerly line of Lincoln Avenue.

All of the said work hereinbefore generally described shall be constructed in the manner, at the locations, within the limits, of the materials, and of the dimensions as shown upon and in accordance with the plans, profiles, drawings, typical cross-sections and specifications therefor contained in Document No. 217475, on file in the Office of the City Clerk of said City, and copies of which are on file in the Office of the City Engineer of said City, and by this reference thereto all said plans, profiles, drawings, typical cross-sections and specifications are made a part hereof.

The said Common Council hereby determines and declares that serial bonds shall be issued to represent each assessment of twenty-five dollars or more remaining unpaid after the full expiration of thirty days from the date of the warrant, to represent the expenses of said

work and improvement. Said serial bonds shall extend over a period of nine years from the second day of January next succeeding the fifteenth day of the next November following their date, and an even annual proportion of the principal sum thereof shall be payable by coupon on the second day of January every year after the fifteenth day of the next November following their date until the whole is paid. Said bonds shall bear interest at the rate of seven per cent. per annum, interest payable semi-annually by coupon, on all sums unpaid until the whole of said principal and interest are paid. Said bonds shall be issued and the principal and interest thereof shall be paid under and in pursuance of the Improvement Act of 1911, and amendments thereto.

That the contemplated work and improvement hereinbefore mentioned is in the opinion of said Common Council of more than local and ordinary public benefit, and the expenses of of such work and improvement are made chargeable upon the district hereinafter described, and said Common Council does hereby declare said district to be the district benefited by said work and improvement, and to be assessed to pay the costs and expenses thereof. Said district is described as follows, to-wit: All that real property in the said City of San Diego included within the exterior boundary lines of said district, as shown upon that certain plat No. 1127, indicating the exterior boundary lines of such district, which plat, approved by the Common Council, is on file in the Office of the City Engineer of said City; excepting therefrom all public streets, roads, alleys, avenues and highways. Reference is hereby made to said plat for a particular description of such district. NOTICE IS HEREBY GIVEN, that on Monday, the 6th day of February, 1928, at 10:00

o'clock A.M., in the Council Chamber of the City Hall of said the City of San Diego, any and all persons having any objections to the proposed work or improvement may appear before said Common Council and show cause why said proposed improvement should not be carried out in accordance with this Resolution.

That the Clerk of said City be, and he is hereby directed to cause this Resolution of Intention to be published twice in the Evening Tribune, a daily newspaper published and circulated in said City, and hereby designated for that purpose by the -Common Council.

That the Street Superintendent of said City shall, after the adoption of this Resolution of Intention, cause to be conspicuously posted along the line of said contemplated work or improvement, at not more than three hundred feet in distance apart, but not less than three in all, notices of the passage of this Resolution of Intention, and when the work to be done is only upon an entire crossing or intersection, or any part thereof, he shall cause such notices to be conspicuously posted in front of each quarter block or irregular block liable to be assessed, and when the work is chargeable upon a district, he shall cause such notices to be conspicuously posted upon all open Streets within such district at not more than three hundred feet in distance apart on each Street so posted; all in the time, form and manner required by law; and thereupon said Superintendent of Streets shall cause to be filed in the Office of the City Clerk of said City, an affidavit showing the posting of said notices of improvement.

The Common Council does not deem it advisable that the Clerk mail copies of the Notice of Improvement to owners or reputed owners, and he is not required to mail the same. All of the herein proposed work shall be done in pursuance of an Act of the Legis-

lature of the State of California, designated as the "Improvement Act of 1911," approved April 7, 1911, and amendments thereto.

Passed and adopted by the said Common Council of the said City of San Diego, California, this 9th day of January, 1928, by the following vote, to=wit: AYES-Councilmen Bruschie Maire, McMullen and Seifert NOES-None

ABSENT-Councilman Dowell

FRANK W. SEIFERT

President pro tempore, of the Common Council of the City of San Diego, California.

I HEREBY CERTIFY that the above and foregoing Resolution of Intention was passed by the Common Council of the said City of San Diego, at the time and by the vote above stated. ALLEN H. WRIGHT

(SEAL)

344

City Clerk of the City of San Diego, California, and Ex-Officio Clerk of the Common Council of the City of San Diego, By CLARK M. FOOTE, JR.,

Deputy.

R ES O L U T I O N NO. 44204 ADOPTING MAP OF LA JOLLA HERMOSA UNIT A, AND ACCEPTING THE PUBLIC HIGHWAYS AND PLAZA THEREIN.

BE IT RESOLVED by the Common Council of the City of San-Diego, as follows: Said Common Council hereby finds that that certain Map, entitled: "Map of LA JOLLA HERMOSA UNIT A, Business Center, Being a subdivision of a portion of Pueblo Lot 1773, of the Pueblo Lands of San Diego, in the City of San Diego, County of San Diego, State of California, according to the Map thereof Made by James Pascoe in 1870, and filed in the Office of the Recorder of San Diego County, California, more particularly described as follows: Beginning at the intersection of the North line of Pueblo Lot 1773 with the East boundary of La Jolla Hermosa as the same is shown on Map thereof Nol 1810 on file in the Office of the County Recorder of said San Diego County; thence following the East boundary of said La Jolla Hermosa S.28<sup>9</sup> 18' 30" E. 1469.19 feet, to the North line of La Canada; thence N. 61<sup>0</sup> 41' 30" E. along said North line, 119.88 feet, to the West line of right-of-way of the San Diego Electric Railway Co.; thence following the West line of said right-of-way the following courses and distances: N. 28° 15' 19" W., 589.08 feet; thence S. 61° 44' 41" W., 17.15 feet to the beginning of a tangent curve concave to the North having a radius of 60 feet; thence Westerly along the arc of said curve, 61.34 feet, to a point of compound curvature with a curve having a radius of 30 feet; thence Northerly along the arc of said curve, 32.91 feet, tto a point of compound curvature with a curve having a radius of 60 feet; thence Northeaster ly along the arc of said curve, 61.34 feet; thence tangent to said curve N. 61° 44' 41" E., 17.15 feet; thence N. 28° 15' 19" W., 338.78 feet to the beginning of a curve to the right having a radius of 1171.28 feet; thence along the arc of said curve a distance of 343.47 feet to a point; thence N. 28° 15' 19" W. 74.30 feet, to the North line of said Pueblo Lot 1773; thence S. 74° 46' 13" W., 51.24 feet, to a concrete monument on the original West line of the San Diego Electric Railway right-of-way; thence S. 74° 45' 30" W. 124.52 feet, to point of beginning", as surveyed by Max R. McColloms, Civil Engineer, is made in the manner and form prescribed by law, and conforms to the surrounding surveys; and that said Map and the subdivision of land shown thereon is hereby allowed; and said Common Council hereby accepte on behalf of the public the following highways shown on said Map, to-wit: Via Del Norte, Avenida Commercial, and Mira Monte Plaza, and easements shown thereon for public utilities purposes.

And said Streets and easements are hereby declared to be public Streets and easements, and dedicated to the public use.

The Clerk of said City is hereby authorized and directed to endorse upon said Map, as and for the act of this Common Council, that said Streets and easements are accepted on behalf of the public as hereinbefore stated.

Passed and adopted by the said Common Council of the said City of San Diego, California, this 9th day of January, 128, by the following vote, to-wit: AYES-Councilmen Bruschi, Maire, McMullen and Seifert NOES-None

ABSENT-Councilman Dowell

3 1

(SEAL)

FRANK W. SEIFERT President pro tempore, of the Common Council of the City of San Diego, California. I HEREBY CERTIFY that the above and foregoing Resolution was passed by the Common Council of the said City of San Diego, at the time and by the vote, above stated. ALLEN H. WRIGHT City Clerk of the City of San Diego, California, and Ex-Officio Clerk of the Common Council of the City of San Diego. By CLARK M. FOOTE, JR Deputy.

# RESOLUTION OF INTENTION NO. 44205

ALLISON STREET.

BE IT RESOLVED by the Common Council of the City of San Diego, that the public interest and convenience of said City require the closing upof a portions of the Street hereinafter mentioned; and

BE IT FURTHER RESOLVED, that it is the intention of said Common Council to order the closing of that portion of ALLISON STREET, in the City of San Diego, California, described as follows:

All that portion of Allison Street, between the south line of Turquoise Street and the north line of Tourmaline Street, lying west of the northerly prolongation of the west line of Allison Street; excepting therefrom the intersections of Allison Street with the Alley in Block 4, Ocean Villa Tract, with the Alley in Block 1, Ocean Villa Tract, and with Sapphire Street.

That it is not deemed necessary that any land be taken therefor.

That the exterior boundaries of the district of lands in said City to be affected by said work and improvement, and to be assessed to pay the damages, costs and expenses thereof, are described as follows:

Beginning at a point on the south line of Turquoise Street distant 50 feet west from the west line of Allison Street; thence southerly along a line parallel to and distant 50 feet west from the west line of Allison Street to the north line of Tourmaline Street; thence easterly along the north line of Tourmaline Street to the west line of Allison Street; thence northerly along the west line of Allison Street to the south line of Turquoise Street; thence westerly along the south line of Turquoise Street to the place of beginning; excepting therefrom all public streets, roads, alleys, avenues and highways.

That THE EVENING TRIBUNE, a daily newspaper published and circulated, and of general circulation, in the said City of San Diego, be, and it is hereby designated as the newspaper in which the Street Superintendent of said City shall cause to be published, in the manner and form required by law, notice of the passage of this Resolution of Intention, and the said Street Superintendent is hereby directed to cause notices of the passage of this Resolution to be posted in the manner and form required by law, and to cause a notice similar in substance to be published in said newspaper for a period of ten days in the manner required by law.

Passed and adopted by the said Common Council of the said City of San Diego, California, this 9th day of January, 1928, by the following vote, to-wit: AYES-Councilmen Bruschi, Maire, McMullen and Seifert NOES-None

ABSENT-Councilman Dowell

HARRY C. CLARK

Deputy.

President of the Common Council of the City of San Diego, California I HEREBY CERTIFY that the above and foregoing Resolution of Intention was passed by the Common Council of the said City of San Diego, at the time and by the vote above stated. ALLEN H. WRIGHT

> City Clerk of the City of San Diego, California, and Ex-Officio Clerk of the Common Council of the said City of San Diego. By CLARK M. FOOTE, JR.,

(SEAL)

# RESOLUTION OF INTENTION NO. 44206 SOLEDAD AVENUE.

RESOLVED, that it is the intention of the Common Council of the City of San Diego, California, to change the grade of SOLEDAD AVENUE, in said City, between a radial line drawn southwesterly from the intersection of the easterly line of Whitefield Place to the northeasterly line of Soledad Avenue, and a line drawn from themost southerly corner of Lot 10, Block D, Resubdivision of Villa Tract, La Jolla Park, according to Map thereof No. 1535, on file in the Office of the County Recorder of San Diego County, California, to the most easterly corner of Lot 1, Block F, said Resubdivision of Villa Tract, La Jolla Park, as follows, to-wit:

At the intersection of the northerly line of Soledad Avenue with the easterly line of Whitefield Place, change the grade elevation from 197.00 feet to 196.27 feet;

At a point in the northerly line of Soledad Avenue, 118.48 feet easterly from the last described point, change the grade elevation from 211.93 feet to 209.60 feet;

At a point in the northeasterly line of Soledad Avenue 24.17 feet southeasterly from the last described point, change the grade elevation from 215.55 feet to 211.70 feet;

At a point in the northeasterly line of Soledad Avenue 24.17 feet southeasterly from the last described point, change the grade elevation from 218.70 feet to 213.60 feet; At a point of reverse curve in the northeasterly line of Soledad Avenue lying

24.17 feet southeasterly from the last described point, change the grade elevation from 222.00 feet to 214.83 feet;

At a point in the northeasterly line of Soledad Avenue 16.50 feet southeasterly from the said point of reverse curve, change the grade elevation from 226.13 feet to 215.72 feet;

At a point in the northeasterly line of Soledad Avenue, where it intersects a straight line joining the most southerly corner of Lot 10, Block D, Resubdivision of Villa Tract, La Jolla Park, with the most easterly corner of Lot 1, Block F, of said Resubdivision of Villa Tract, La Jolla Park, change the grade elevation from 230.25 feet to 216.24 feet; At a point in the southwesterly line of Soledad Avenue, where it intersects the said described straight line, change the grade elevation from 230.25 feet to 216.00 feet; At a point in the southwesterly line of Soledad Avenue, where it intersects the southerly line of Kearsarge Road, change the grade elevation from 220.08 feet to 215.15 feet; At the point of compound curve in the southwesterly line of Soledad Avenue, located in the northerly line of Lot 1, Block E, of said Resubdivision of Villa Tract, La Jolla Park, being also the intersection of the southwesterly line of Soledad Avenue with the northerly line of Kearsarge Road, change the grade elevation from 203.78 feet to 201.20 feet;

At a point in the southerly line of Soledad Avenue, 36.10 feet westerly from the last described point, the grade elevation to remain at 197.00 feet.

And the grade of said Soledad Avenue, between the points hereinbefore mentioned, shall have a uniform ascent and descent,

All of said grade elevations to be above the datum line of levels, as fixed by Ordinance No. 3950 of the Ordinances of said City.

And said Common Council hereby elects to proceed, in making said change of grade, under the provisions of the "Change of Grade Act of 1909."

That THE EVENING TRIBUNE; a daily newspaper published and circulated, and of general circulation, in the said City of San Diego, be, and it is hereby designated as the newspaper in which this Resolution of Intention shall be published for two days, and the notice of the passage thereof shall be published for six days in the manner and by the persons required by law.

That the Clerk of the said City of San Diego be, and he is hereby directed to post this Resolution of Intention conspicuously for two days on or near the chamber door of the said Common Council, and to cause the same to be published by two insertions in said daily newspaper in the manner required by law.

That the Street Superintendent of the City of San Diego shall thereupon cause to be conspicuously posted along the Street designated in this Resolution of Intention where said change or modifications of grade is proposed to be made, at not more than one hundred feet in distance apart, but not less than three in all, notices of the passage of this Resolution of Intention, in the manner and in the form required by law, and shall also cause a notice similar in substance to be published for six days in said daily newspaper in the manner required by law.

Passed and adopted by the said Common Council of the said City of San Diego, California, this 9th day of January, 1928, by the following vote, to-wit: AYES-Councilmen Bruschi, Maire, McMullen and Seifert NOES-None ABSENT-Councilman Dowell

(SEAL)

President of the Common Council of the City of San Diego, California. I HEREBY CERTIFY that the above and foregoing Resolution of Intention was passed by the Common Council of the said City of San Diego, at the time and by the vote above stated. ALLEN H. WRIGHT

City Clerk of the City of San Diego, California, and Ex-Officio Clerk of the Common Council of the said City of San Diego. By CLARK M. FOOTE, JR.,

HARRY C. CLARK

Deputy.

مليد و د

# RESOLUTION OF INTENTION NO. 44207 NEWPORT AVENUE LIGHTING DISTRICT NO. 2.

RESOLVED, that it is the intention of-the Common Council of the City of San Diego, California, pursuant to Chapter 247 of the Statutes of the State of California, approved June 6, 1913 (Statutes of 1913, page 421), to order the following work to be done and improvement to be made in said City, to-wit:

The furnishing of electric current for the lighting of NEWPORT AVENUE, between the northwesterly curb line of Sunset Cliffs Boulevard-and the southeasterly curb line of Cable Sta Street, in the City of San Diego, California; together with the maintenance of the posts, wires, conduits and lamps on said Street, within said limits. Such furnishing of electric current and such maintenance of appliances shall be for the period of one year and one day from and after the 13th day of August, 1927, to-wit, to and including the 13th day of August, 1928.

Said work of improvement shall be done in all respects according to, at the places shown by, and of the materials provided for, in the plans and specifications therefor to be hereafter prepared by the City Engineer of said City, and furnished to this Common Council, as hereinafter set forth.

That the exterior boundaries of the district in said City of San Diego to be benefited by said improvement, and to be assessed to pay the costs and expenses thereof, and to be known as the assessment district, are hereby specified as follows, to-wit:

Beginning at a point on the northwesterly line of Sunset Cliffs Boulevard distant 140 feet southwesterly from the southwesterly line of Newport Avenue; thence northwesterly on a line parallel to and distant 140 feet southwesterly from the southwesterly line of Newport Avenue to a point distant 12 feet northwesterly from the southeasterly line of Cable Street; thence northeasterly on a line parallel to and distant 12 feet northwesterly from the southeasterly line of Cable Street to an intersection with a line parallel to and distant 140 feet northeasterly from the northeasterly line of Newport Avenue; thence southeasterly on a line parallel to and distant 140 feet northeasterly from the northeasterly line of Newport Avenue to a point distant 12 feet southeasterly from the northwesterly line of Sunset Cliffs Boulevard; thence southwesterly on a line parallel to and distant 12 feet southeasterly from the northwesterly line of Sunset Cliffs Boulevard to a point distant 140 feet southwesterly from the southwesterly line of Newport Avenue; thence northwesterly in a direct line to the point or place of beginning; excepting therefrom all public Streets, Roads, Alleys, Avenues and Highways.

Said Common Council does hereby order that four-fifths of the costs and expenses of said improvement shall be assessed upon the district above described, and one-fifth of the costs and expenses of said improvement shall be paid out of the Treasury of said City, from the Street Light Fund of said City.

BE IT FURTHER RESOLVED, that the Common Council by virtue of authority vested in it by provisions of Chapter 620 of the Statutes of the State of California, approved June 4, 1915, (Statutes 1915, page 1171) and acts amendatory thereof and supplemental thereto, does hereby determine to exercise the right, to the exclusion of all other bidders, to acquire in the name of the City of San Diego, California, at the sale for any delinquency arising from the nonpayment of any assessment which shall be made and levied in these proceedings, any lien which shall accrue, or any property which is required to be sold, under the said law appertaining to said proceedings, for the non-payment of any such assessment or any delinquency incurred by the non- payment thereof. That the Superintendent of the Purchasing Department of the City of San Diego, California, be, and he is hereby designated for the purpose, and is hereby directed to attend at any sale of property to be made for any delinquency of any assessment to be made and levied in this proceeding and at such sale he is hereby empowered to bid in and acquire, in the name of the City of San Diego, California, to the exclusion of other bidders, all liens and delinquent property at such delinquent sales.

That the proposed improvement is hereby referred to the City Engineer of said City, and said City Engineer is hereby directed to make and file, with the Clerk of said Common Council, a report, in writing, presenting the following: 1. Plans and specifications for the work required in order to make said improvements;

2. An estimate of the cost of said improvement and of the incidental expenses in connection therewith;

3. A diagram showing the district above referred to, and also the boundaries and dimensions of the respective subdivisions of the land within said district, each of which  ${
m sub}_{
m l}^{
m s}$ divisions shall be given a separate number in red ink upon said diagram.

4. A proposed assessment of the total amount of the costs and expenses of the proposed improvement upon the several subdivisions of land in said district in proportion to the estimated benefits to be received by such subdivisions, respectively, from said improvement; provided, that whenever any portion or percentage of the cost and expenses of such improvement is ordered to be paid out of the treasury of the municipality, as hereinabove provided, the amount of such portion or percentage shall first be deducted from the total extimated cost and expenses of such improvement, and the assessment upon property, proposed in said report, shall include only the remainder of said estimated costs and expenses. Said assessment shall refer to such subdivisions upon said diagram by the respective red ink numbers thereof, and shall show the names of the owners, if known, otherwise designating them as unknown. No mistake in the name of the owner of any parcel of land shall affect the validity of the assessment thereon.

1. i.

This proceeding shall be designated as Newport Avenue Lighting District No. 2. Passed and adopted by the said Common Council of the said City of San Diego, California, this 9th day of January, 1928, by the following vote, to-wit: AYES-Councilmen Bruschi, Maire, McMullen and Seifert

NOES-None ABSENT-Councilman Dowell

HARRY C. CLARK President of the Common Council of the City of San Diego, California I HEREBY CERTIFY that the above and foregoing Resolution was passed by the Common Council of the said City of San Diego, at the time and by the vote, above stated.

ALLEN H\_ WRIGHT City Clerk of the City of San Diego, California, and Ex-Officio Cherk of the Common Council of the City of San Diego. By CLARK M. FOOTE; JR.,

Deputy.

(SEAL)

# RE S O L U T I O N No. 44208

BE IT RESOLVED, by the Common Council of the City of San Diego, as follows: That the Superintendent of the Purchasing Department of the City of San Diego, be, and he is hereby authorized and directed to advertise for sealed proposals or bids for the following work, to-wit:

The furnishing of all materials, superintendence, labor, animals, equipment and transportation necessary for the clearing of all brush and trees from the Sutherland Reservoir site, and the removal of all debris resulting from this work; all in accordance with the plans and specifications therefor contained in Document No. 218031, filed in the Office of the City Clerk of the City of San Diego on January 9th, 1928.

That said advertisement for bids shall be made in accordance with the provisions of Ordinance No. 5051 of the Ordinances of said City.

#### RESOLUTION NO. 44209

BE IT RESOLVED by the Common Council of the City of San Diego, as follows:

That Mayor Clark, Councilman Seifert and City Clerk Wright be, and they hereby are named as the committee to supervise the advertising by the City under the new plan of municipal publicity.

### RESOLUTION NO. 44210

BE IT RESOLVED by the Common Council of the City of San Diego, as follows: That the City Engineer be, and he is hereby instructed to proceed with the preparation of plans, specifications, etc., for the following projects, regardless of the fact that the petitions for the work are not majority petitions, viz: (a) Crosby Street, (b) San Diego Avenue and (c) Allison Street.

# RESOLUTION NO. 44211

BE IT RESOLVED by the Common Council of the City of San Diego, as follows: That Councilmen Maire and McMullen be and they are hereby appointed a special committee to take up with the Board of Supervisors the matter of allocating a portion of the State gasoline tax to the work on Streets and highways within the City of San Diego, as already requested by Resolution of this body.

# RESOLUTION NO. 44212

BE IT RESOLVED by the Common Council of the City of San Diego, as follows: That the Manager of Operation be, and he is hereby requested to have prepared plans, specifications and estimate of cost of placing a storm water culvert in the canyon now bridged at Sixth Street and Brookes Avenue, and the filling in of the space now covered by the bridge.

#### RESOLUTION NO. 44213

BE IT RESOLVED by the Common Council of the City of San Diego, as follows: That the Purchasing Department Superintendent be, and he is hereby authorized to have made a special design for the Municipal Airport Bonds to include the Lindbergh Airplane, "Spirit of St.Louis," and the aviator; Col. Charles A. Lindbergh, such design to be used in lithographing the bonds soon to be issued.

# RESOLUTION NO. 44214

BE IT RESOLVED by the Common Council of the City of San Diego, as follows: That the City Auditor be, and he is hereby authorized to issue to the Parent Teachers Association of Encanto, c/o Jas. F. Hunter, Encanto, a regular paid license to operate a dance hall at the 65th Street School House during the first quarter of 1928.

#### RESOLUTION NO. 44215

BE IT RESOLVED BY THE Common Council of the City of San Diego, as follows:

That the DeWitt C. Mitchell Post No. 201, American Legion, c/o Louis G. Blanken, 1529 Market Street, be, and it is hereby granted free permit to hold a Carnival at the southwest corner of 29th Street and University Avenue from February 4th to 12th, inclusive, 1928; using the Craft Bros. attractions.

### RESOLUTION NO. 44216

BE IT RESOLVED by the Common Council of the City of San Diego, as follows:

That in preparing the proceedings for paving the parking strips in El Cajon Avenue between Boundary Street and Euclid Avenue, the interested Departments are authorized and directed to make arrangements for the City to pay for the cost of-new mains, over and above the cost of six-inch mains.

RESOLUTION NO. 44217

BE IT RESOLVED by the Common Council of the City of San Diego, as follows: That the City Auditor be, and he is hereby authorized to issue a pro-rated license for a period of three months to sell fruit and vegetables to Andreas Kostakos, 1607 W.Lewis Street.

# ·R-ESOLUTION NO. 44218

BE IT RESOLVED by the Common Council of the City of San Diego, as follows: That Frank W. Seifert, be, and he is hereby authorized to leave the State and attend a conference of aircraft manufacturers in Washington; said conference to start January 12th, 1928.

### RESOLUTION NO. 44219

BE IT RESOLVED by the Common Council of the City of San Diego, as follows: That the Chief of the Fire Department and the manager of Operation be, and they are hereby requested to investigate the matter of fire plugs needed in Encanto, recommending the locations at which these should be installed, etc.

# RESOLUTION NO. 44220

BE IT RESOLVED by the Common Council of the City of San Diego, as follows: That the City Engineer be, and he is hereby directed to prepare plans for the paving of Imperial Avenue, from the east line of Ada Streettto the west line of 40th Street, including a strip on the south side of Imperial Avenue from 36th to 40th Street, and 40th Street for its entire intersection with Imperial Avenue.

# RESOLUTION NO. 44221

BE IT RESOLVED by the Common Council of the City of San Diego, as follows: That permission be, and it is hereby granted to James J. Kaas to alter and enlarge a dry cleaning plant within the inner fire limits of La Jolla; all new construction to be Class A and to conform in all details with the present State requirements for such buildings. Lots 36, 37, 38 (Wly 1/2) Blk. 39, La Jolla Park.

# RESOLUTION NO. 44222

BE IT RESOLVED by the Common Council ôf the City of San Diego, as follows: That permission be, and it is hereby granted to the San Diego Consolidated Gas and Electric Company to construct a temporary Office building, made of galvanized iron siding, on lots G and H, Block 50, New San Diego; also a temporary frame cement shed on Lot C, Block 52, New San Diego; said lots being inside of the San Diego Fire limits.

#### RESOLUTION NO. 44223

BE IT RESOLVED by the Common Council of the City of San Diego, as follows: That the Building Inspector be, and he is hereby authorized and directed not to issue any building permits contrary to the conditions of the Zones petitioned for under Documents Nos. 216323, 216448, 215052, and 216362, pending hearings on these Zoning petitions before the City Planning Commission. The property involved comprises portions of North Florence Heights, Plumosa Terrace, 31stStreet frontage, Loma Alta No. 1 and Ocean View.

i

# RESOLUTION NO. 44224

BE IT RESOLVED by the Common Council of the City of San Diego, as follows: That the Purchasing Agent be, and he is hereby authorized and directed to contract with the Waterhou'se Signal Corporation for the replacement of recently broken automatic traffic signal at Park Boulevard and University Avenue and the replacing of the present heads with new ones; the total cost of this work not to exceed \$500.00.

# RESOLUTION NO. 44225

BE IT RESOLVED by the Common Council of the City of San Diego, as follows: That the City Auditor, be, and he is hereby authorized and directed to issue to Willis J. Conger, Box 27, Bostonia, California, a free license to collect and sell junk.

# RESOLUTION NO. 44226

BE IT RESOLVED by the Common Council of the City of San Diego, as follows: That the City Auditor be, and he is hereby authorized and directed to issue to George Adams, 1479 J Street, a free license to sell fruit and vegetables.

### RESOLUTION NO. 44227

BE IT RESOLVED by the Common Council of the City of San Diego, as follows: That the City Auditor be, and he is hereby authorized to issue the Al G. Barnes Circus a license for March 24th and 25th, 1928, for a total fee of \$450.00.

# RESOLUTION NO. 44228

BE IT RESOLVED by the Common Council of the City of San Diego, as follows: That Nelson Brothers be, and they are hereby authorized to install a sand trap in a private garage at 629 First Street, under permit No. 12232.

# RESOLUTION NO. 44229

BE IT RESOLVED by the Common Council of the City of San Diego, as follows: That the Assistant Manager of Operation be, and he is hereby authorized to change the plans and designs of the Sutherland Dam so as to include a reinforced concrete bridge across the dam and spillway, in order to make the dam and spillway accessible at all times and especially during storm periods. RESOLUTION NO. 44230

BE IT RESOLVED by the Common Council of the City of San Diego, as follows: That the Purchasing Agent be, and he is hereby authorized and directed to make arrangements for printing copies of the General License Ordinance without carrying any paid advertisement.

I HEREBY CERTIFY that the above and foregoing is a full, true and correct copy of Resolutions nos. 44108, 44109, 44110, 44111, 44112, 44113, 44114, 44115, 44116, 44117, 44118, 44119, 44120, 44121, 44122, 44123, 44124, 44125, 44126, 44127, 44128, 44129, 44130, 44131, 44132, 44133, 44134, 44135, 44136, 44137, 44138, 44139, 44140, 44141, 44142, 44143, 44144, 44145, 44146, 44147, 44148, 44149, 44150, 44151, 44152, 44153, 44154, 44155, 44156, 44157, 44158, 44159, 44160, 44161, 44162, 44163, 44164, 44165, 44166, 44167, 44168, 44169, 44170, 44171, 44172, 44173, 44174, 44175, 44176, 44177, 44178, 44179, 44180, 44181, 44182, 44183, 44184, 44185, 44186, 44187, 44188, 44189, 44190, 44191, 44192, 44193, 44194, 44195, 44196, 44197, 44198, 44199, 44200, 44201, 44202, 44203, 44204, 44205, 44206, 44207, 44208, 44209, 44210, 44211, 44212, 44213, 44214, 44215, 44216, 44217, 44218, 44219, 44220, 44221, 44222, 44223, 44224, 44225, 44226, 44227, 44228, 44229, 44230, of the Resolutions of the City of San Diego, California, as adopted by the Common Council of said City of the 9th day of January, 1928.

ALLEN H. WRIGHT City Clerk of the City of San Diego, California.

By\_\_\_\_\_ Helen m. Willig Deputy.

349

RESOLUTION NO. 44231

BE IT RESOLVED by the Common Council of the City of San Diego, as follows: T hat the Building Inspector be, and he is hereby authorized and directed to hold up any permits for oil stations at the intersection of Highland and National Avenues, pending hearing before the City Planning Commission with regard to Zoning this section.

# RESOLUTION NO. 44232

BE IT RESOLVED by the Common Council of the City of San Diego, as follows: That theplans, drawings, typical cross-sections and specifications for the grading

and paving of the ALLEY IN BLOCK 77, PARK VILLAS, between the south line of University Avenue and the north line of Wightman Street, in the City of San Diego, California, as prepared by the City Engineer of said City, and filed in the Office of the City Clerk of said City, December 10, 1927, under Document No. 216557, be, and the same are hereby approved and adopted as the official plans, drawings, typical cross-sections and specifications for doing the said work and making said improvement.

AND BE IT FURTHER RESOLVED, that that certain plat No. 1178, showing the exterior boundaries of the district of lands in said City to be included in-the assessment for the improvement of said Alley, within the limits above mentioned, be, and the same is hereby approved; and the City clerk of said City is hereby directed to file said platain the Office of the City Engineer of said City.

# RESOLUTION NO. 44233

BE IT RESOLVED by the Common Council of the City of San Diego, as follows: That the plans, drawings, typical cross-sections and specifications-for the grading and otherwise improving of the following Streets, Avenue and public rights-of-way, in said City, to-wit: EPSILON STREET; DELTA STREET, BIRCH STREET, COTTONWOOD STREET, 39TH STREET, 40TH STREET, ETA STREET, MARINE VIEW AVENUE, 42ND STREET, and PUBLIC RIGHTS-OF-WAY over Lot 26 in Block 489 of Porter's Addition, Lot 36 in Block 499 and Lot 13 in Block 498, of H. H. Daugherty's Subdivision, each within the limits and as particularly described and designated upon the said plans, drawings, typical cross-sections and specifications as prepared by the City Engineer of said City, and filed in the Office of the City Clerk of said City December 10, 1927, under Document No. 216559, be, and the same are hereby approved and adopted as the Official plans, drawings, typical cross-sections and specifications for doing the said work and making said improvement.

AND BE IT FURTHER RESOLVED, that that certain plat No. 984, showing the exterior boundaries of the district of lands in said City to be included in the assessment for said improvement, within the limits above mentioned, be, and the same is hereby approved; and the City Clerk of said City is hereby directed to file said plat in the Office of the City Engineer of said City.

### RESOLUTION NO. 44234

Ś١,

BE IT RESOLVED by the Common Council of the City of San Diego, as follows: That the plans, drawings, typical cross-sections and specifications for the paving and otherwise improving of CHEROKEE AVENUE, between the north line of Landis Street and the north line of Myrtle Avenue, in the City of San Diego, California, as prepared by the City Engineer of said City, and filed in the Office of the City Clerk of said City, December 17, 1927, under Document No. 216836, be, and the same are hereby approved and adopted as the Official plans, drawings, typical cross-sections and specifications for doing the said work and making said improvement.

AND BE IT FURTHER RESOLVED, that that certain plat No. 1166, showing the exterior boundaries of the district of lands in said City to be included in the assessment for the improvement of said Cherokee Avenue, within the limits above mentioned, be, and the same is hereby approved; and the City Clerk of said City is hereby directed to file said plat in the Office of the City Engineer of said City.

### RESOLUTION NO. 44235

BE IT RESOLVED by the Common Council of the City of San Diego, as follows: That the plans, drawings, typical cross-sections and specifications for the grading, paving and otherwise improving of LINCOLN AVENUE, between the easterly line of Florida Street and the westerly line of Wabash Avenue; and the construction of culverts over PUBLIC RIGHTS-OF-WAY over Lot 1, Block 195, Amended Map of City Heights and over Lot 16, Block 201, Amended Map of City Heights, in the City of San Diego, California, as prepared by the City Engineer of said City and filed in the Office of the City Clerk of said City, December 3, 1927, under Document No. 216217, be, and the same are hereby approved and adopted as the Official plans, drawings, typical cross-sections and specifications for doing the said work and making said improvement. AND BE IT FURTHER RESOLVED, that that certain plat No. 1103, showing the exterior boundaries of the district of lands in said City to be included in the assessment for the improvement of said Lincoln Avenue and Public Rights-of-Way, within the limits above mentioned be, and the same is hereby approved; and the City Clerk of said City is hereby directed to file said plat in the Office of the City Engineer of said City.

#### RESOLUTION NO. 44236

350

BE IT RESOLVED BY the Common Council of the City of San Diego, as follows: That the plans, drawings, typical cross-sections and specifications for the paving and otherwise improving of PENNSYLVANIA AVENUE, between the easterly line of Vermont Street and the westerly line of Richmond Street, in the City of San Diego, California, as prepared by the City Engineer of said City, and filed in the Office of the City Clerk of said City, December 17, 1927, under Document No. 216834, be, and the same are hereby approved and adopted as the Official plans, drawings, typical cross-sections and specifications for doing the said work and making said improvement.

AND BE IT FURTHER RESOLVED, that that certain plat No. 1171, showing the exterior boundaries of the district of lands in said City to be included in the assessment for the improvement of said PENNSYLVANIA AVENUE, within the limits above mentioned, be, and the same is hereby approved; and the City Clerk of said City is hereby directed to file said plat in the Office of the City Engineer of said City.

# RESOLUTION OF AWARD NO. 44237 PESCADERO AVENUE, BERMUDA AVENUE, EBERS STREET, FROUDE STREET AND POINT LOMA AVENUE.

RESOLVED, that the Common Council of the City of San Diego, California, having in open session on the 9th day of January, 1928, opened, examined and publicly declared all a sealed proposals or bids for the following work to be done and improvement to be made in said City, to-wit:

All the Street work and improvement described in Resolution of Intention No. 43583, adopted by the Common Council, November 14, 1927, and on file in the Office of the City Clerk of said City, for the paving and otherwise improving of PESCADERO AVENUE; BERMUDA AVENUE, EBERS STREET, FROUDE STREET and POINT LOMA AVENUE, in said City, within the limits and as particularly described in said Resolution of Intention.

For a particular description of the work reference is hereby made to said Resolution of Intention.

The costs and expenses of said work and improvement are to be assessed upon the district which is more particularly described in said Resolution of Intention.

The said common council determined that serial bonds extending over a period of nine years from the second day of January next succeeding the fifteenth day of the next November following their date, bearing interest at the rate of seven per cent. per annum, shall be issued to represent assessments of twenty-five dollars or more for the expenses of said work and improvement, as provided by the Improvement Act of 1911, and amendments thereto.

For further particulars, reference is hereby made to said Resolution of Intention Said Common Council hereby rejects all of said proposals or bids, except the next herein mentioned, and hereby awards the contract for said work or improvement to the lowest, regular, responsible bidder, to-wit: To BERT NOBLE at the prices named in his bid, for said work, on file in the Office of the Clerk of said City of San Diego, to-wit:

Embankment, per cubic yard, .... \$ 0.70 Pavement, per square foot, \$ 0.179 Sidewalk, per square foot, \$ 0.17 Curb, per lineal foot, \$ 0.55 Water services, Each, \$ 20.00 ··· Fire hydrants with connection to main, EACH, \$ 140.00 Surfacing, per square foot 3 0.13 Six-inch water main with all appurtenances, laid, per lineal foot, \$ 1.45 Four-inch water main with all appurtenances, laid, per lineal foot, \$ 1.20. Guard fence, installed, per l'ineal foot, \$ 1.50 Construction of retaining wall with all appurtenances as shown on the plans, complete for the sum of \$ 1450.00 The City Clerk of said City is hereby directed to cause a notice of this award to be published twice in the Evening Tribune, a daily newspaper published and circulated in said City, and hereby designated for that purpose by said Common Council. Passed and adopted by the said Common Council of the said City of San Diego, California, this 16th day of January, 1928, by the following vote, to-wit: AYES-Councilmen Bruschi, Maire, and McMullen

NOES-None ABSENT-Councilmen Dowell and Seifert President of the Common Council of the City of San-Diego, California I HEREBY CERTIFY that the above and foregoing Resolution of Award was passed by the Common Council of the said City of San Diego, at the time and by the vote above stated. ALLEN H. WRIGHT (SEAL) (SEAL) CITY Clerk of the Common Council of the City of San Diego. By CLARK M. FOOTE; JR., Deputy.

# RESOLUTION OF AWARD NO. 44238

BARR AVENUE, GOLDFINCH STREET AND HAWK STREET.

RESOLVED, that the Common Council of the City of San Diego, California, having in open session on the 9th day of January, 1928, opened, examined and publicly declared all sealed proposals or bids for the following work to be done and improvement to be made in said City, to-wit:

All the Street work and improvement described in Resolution of Intention No. 43585 adopted by the Common Council, November 14, 1927, and on file in the Office of the City Clerk of said City, for the grading, paving and otherwise improving of BARR AVENUE, GOLDFINCH STREET and HAWK STREET, in said City, within the limits and as particularly described in said Resolution of Intention.

For a particular description of the work reference is hereby made to said Resolution of Intention.

The costs and expenses of said work and improvement are to be assessed upon the district which is more particularly described in said Resolution of Intention.

The said Common Council determined that serial bonds extending over a period of nine years from the second day of January next succeeding the fifteenth day of the next November following their date, bearing interest at the rate of seven per cent. per annum, shall be issued to represent assessments of twenty-five dollars or more for the expenses of said work and improvement, as provided by the Improvement Act of 1911, and amendments thereto.

For further particulars, reference is hereby made to said Resolution of Intention. Said Common Council hereby rejects all of said proposals or bids, except the next herein mentioned, and hereby awards the contract for said work or improvement to the lowest, regular, responsible bidder, to-wit: To M. D. GOODBODY at the prices named in his bid, for said work, on file in the office of the Clerk of said City of San Diego, to-wit:

Excavation, per cubic yard, \$ 0.47 Embankment, per cubic yard, \$ 0.10 Pavement, per square foot, \$ 0.175 Sidewalk, per square foot, \$ 0.17 Curb, per lineal foot, \$ 0.55 Six-inch sewer main, laid, per lineal foot, \$ 1.25 Manholes, Each, \$ 80.00 Water services, EACH, \$ 20.00 Fire hydrants, with connection to main, EACH, \$ 150.00 Six-inch water main with all appurtenances, laid, per

Six-inch water main with all appurtenances, laid, per lineal foot, \$ 1.75 Foureinch water main with all appurtenances, laid, per lineal foot, \$ 1.50 Eighteen-inch corrugated iron pipe culvert, laid, per lineal foot, \$ 2.25 20' type B2 curb inlets, EACH, \$ 150.00

20' type B2 curb inlets, EACH, \$ 150.00 The City Clerk of said City is hereby directed to cause a notice of this award to be published twice in the Evening Tribune, a daily newspaper published and circulated in said City, and hereby designated for that purpose by said Common Council.

Passed and adopted by the said Common Council of the said City of San Diego, California, this 16th day of January, 1928, by the following vote, to-wit: AYES-Councilmen Bruschi, Maire and McMullen

NOES-None

ABSENT-Councilmen Dowell and Seifert

HARRY C. CLARK President of the Common Council of the City of San Diego, California. I HEREBY CERTIFY that the above and foregoing Resolution of Award was passed by the Common Council of the said City of San Diego, at the time and by the vote above stated. ALLEN H. WRIGHT

City Clerk of the City of San Diego, California, and Ex-Officio Clerk of the Common Council of the City of San Diego. By CLARK M. FOOTE; JR.,

Deputy.

351

(SEAL)

# RESOLUTION OF AWARD NO. 44239 DIAMOND STREET.

RESOLVED, that the Common Council of the City of San Diego, California, having in open session on the 9th day of January, 1928, opened, examined and publicly declared all sealed proposals or bids for the following work to be done and improvement to be made in said City, to-wit:

All the improvement described in Resolution of Intention No. 43494, adopted by the Common Council, November 7, 1927, and on file in the Office of the City Clerk of said City, for the construction and installation of a WATER MAIN IN DIAMOND STREET, in said City, within the limits and as particularly described in said Resolution of Intention.

For a particular description of the work reference is hereby made to said Resolution of Intention.

The costs and expenses of said work and improvement are to be assessed upon the district which is more particularly described in said Resolution of Intention.

The said Common Council determined that serial bonds extending over a period of nine years from the second day of January next succeeding the fifteenth day of the next November following their date, bearing interest at the rate of seven per cent. per annum, shall be issued to represent assessments of twenty-five dollars or more for the expenses of said work and improvement, as provided by the Improvement Act of 1911, and amendments thereto.

For further particulars, reference is hereby made to said Resolution of Intention. Said Common Council hereby rejects all of said proposals or bids, except the next herein mentioned, and hereby awards the contract for said work or improvement to the lowest, regular, responsible bidder, to-wit: To BUTTERFIELD CONSTRUCTION CO. AT THE PRICES NAMED IN its bid, for said work, on file in the Office of the Clerk of said City of San Diego, to-wit:

Six-inch water main, with all appurtenances, laid, per lineal foot, \$ 1.45 Eight-inch water main, with all appurtenances, laid, per lineal foot, \$ 2.80

Fire hydrants, wi	th connection to main, EACH, \$ 140.00
The CityClerk of s	said City is hereby directed to cause a notice of this award to
be published twice in the Eve	ening Tribune, a daily newspaper published and circulated in said
	for that purpose by said Common Council.
Passed and adopted	d by the said Common Council of the said City of San Diego,
	January, 1928, by the following vote, to-wit:
AYES-Councilmen Bruschi, Mai:	re and McMullen
NOES-None	
ABSENT-Councilmen Dowell and	
	HARRY C. CLARK
	ident of the Common Council of the City of San Diego, California.
	that the above and foregoing Resolution of Award was passed by
the Common Council of the same	id City of San Diego, at the time and by the vote above stated.
	ALLEN H. WRIGHT
	City Clerk of the City of San Diego, California, and Ex-Officio
(SEAL)	Clerk of the Common Council of the City of San Diego.
	By CLARK M. FOOTE, JR.,
	Deputy.
	RESOLUTION ORDERING WORK NO. 44240
	N STREET, CALIFORNIA STREET, WITHERBY STREET,
	O STREET, BANDINI STREET and PUBLIC RIGHTS-OF-
WAY.	o binedi, bandini binedi and robbio nichib-or-
	Common Council of the City of San Diego, California, that the
	nce require the work hereinafter described to be done, and there-
-	
fore the said Common Council hereby orders the following work to be done and improvement to	
be made in said City, to-wit	

All the Street work and improvement described in Resolution of Intention No. 43785 adopted by the Common Council, December 5, 1927, and on file in the Office of the City Clerk of said City, for the paving and otherwise improving of JEFFERSON STREET, CALIFORNIA STREET, WITHERBY STREET, ESTUDILLO STREET, BANDINI STREET and PUBLIC RIGHTS-OF-WAY, in said City, within the limits and as particularly described in said Resolution of Intention.

For a particular description of the work reference is hereby made to said Resolution of Intention.

The costs and expenses of said work and improvement are to be assessed upon the district which is more particularly described in said Resolution of Intention.

The said Common Council determined that serial bonds extending over a period of nine years from the second day of January next succeeding the fifteenth day of the next November following their date, bearing interest at the rate of seven per cent. per annum, shall be issued to represent assessments of twenty-five dollars or more for the expenses of said work and improvement, as provided by the Improvement Act of 1911, and amendments thereto.

For further particulars, reference is hereby made to said Resolution of Intention. The City Clerk of said City is hereby directed to post conspicuously for five (5) days, on or near the Council chamber door of the said Common Council, in the manner and form required by law, a notice with specifications inviting sealed proposals or bids for doing the work ordered; and said Clerk is hereby directed to publish twice in the Evening Tribune, a daily newspaper published and circulated in said City, and hereby designated for that purpose by said Common Council a notice inviting such proposals for doing the said work, and referring to the specifications posted or on file.

Paseed and adopted by the Common Council of the said City of San Diego, California, this 16th day of January, 1928, by the following vote, to-wit: AYES-Councilmen Bruschi, Maire and McMullen NOES-None

ABSENT-Councilmen Dowell and Seifert

(SEAL)

HARRY C. CLARK

President of the Common Council of the City of San Diego, California. I HEREBY CERTIFY that the above and foregoing Resolution Ordering Work was passed by the Common Council of the said City of San Diego, at the time and by the vote above stated. ALLEN H. WRIGHT

City Clerk of the City of San Diego, California, and Ex-Officio Clerk of the Common Council of the City of San Diego.

By CLARK M. FOOTE, JR., Deputy.

# RESOLUTION ORDERING WORK NO. 44241 31ST STREET.

RESOLVED, by the Common Council of the City of San Diego, California, that the public interest and convenience require the work hereinafter described to be done, and therefore the said Common Council hereby orders the following work to be done and improvement to be made in said City, to-wit:

All the Street work and improvement described in Resolution of Intention No. 43783 adopted by the Common Council, December 5, 1927, and on file in the Office of the City Clerk of said City, for the paving and otherwise improving of 31ST STREET, in said City, within the limits and as particularly described in said Resolution of Intention.

For a particular description of the work reference is hereby made to said Resolution of Intention.

The costs and expenses of said work and improvement are to be assessed upon the district which is more particularly described in said Resolution of Intention.

The said Common Council determined that serial bonds extending over a period of nine years from the second day of January next succeeding the fifteenth day of the next November following their date, bearing interest at the rate of seven per cent. per annum, shall be issued to represent assessments of twenty-five dollars or more for the expenses of said work and improvement, as provided by the Improvement Act of 1911, and amendments thereto.

For further particulars, reference is hereby made to said Resolution of Intention.

The City Clerk of said City is hereby directed to post conspicuously for five (5) days, on or near the Council chamber door of the said Common Council, in the manner and form required by law, a notice with specifications inviting sealed proposals or bids for doing the work ordered; and said Clerk is hereby directed to publish twice in the Evening Tribune, a daily newspaper published and circulated in said City, and hereby designated for that purpose by said Common Council a notice inviting such proposals for doing the said work, and referring to the specifications posted or on file.

Passed and adopted by the Common Council of the said City of San Diego, California, this 16th day of January, 1928, by the following vote, to-wit: AYES-Councilmen Bruschi, Maire, and McMullen

NOES-None ABSENT-Councilmen Dowell and Seifert President of the Common Council of the City of San Diego, California. I HEREBY CERTIFY that the above and foregoing Resolution Ordering Work was passed by the Common Council of the said City of San Diego, at the time and by the vote above stated. ALLEN H. WRIGHT City Clerk of the City of San Diego, California, and Ex-Officio (SEAL) Clerk of the Common Council of the City of San Diego. By CLARK M. FOOTE, JR., Deputy.

### RESOLUTION ORDERING WORK NO. 44242 ALABAMA STREET.

RESOLVED, by the Common Council of the City of San Diego, California, that the public interest and convenience require the work hereinafter described to be done, and therefore the said Common Council hereby orders the following work to be done and improvement to be made in said City, to-wit:

All the Street work and improvement described in Resolution of Intention No.43718 adopted by the Common Council, November 28, 1927, and on file in the Office of the City Clerk of said City, for the paving and otherwise improving of ALABAMA STREET, in said City, within the limits and as particularly described in said Resolution of Intention.

For a particular description of the work reference is hereby made to said Resolution of Intention.

The costs and expenses of said work and improvement are to be assessed upon the district which is more particularly described in said Resolution of Intention.

The said Common Council determined that serial bonds extending over a period of nine years from the second day of January next succeeding the fifteenth day of the next November following their date, bearing interest at the rate of seven per cent. per annum, shall be issued to represent assessments of twenty-five dollars or more for the expenses of said work and improvement, as provided by the Improvement Act of 1911, and amendments thereto.

For further particulars, reference is hereby made to said Resolution of Intention The City Clerk of said City is hereby directed to post conspicuously for five (5) days, on or near the Council chamber door of the said Common Council, in the manner and form required by law, a notice with specifications inviting sealed proposals or bids for doing the work ordered; and said Clerk is hereby directed to publish twice in the Evening Tribune, a daily newspaper published and circulated in said City, and hereby designated for that purpose by said Common Council a notice inviting such proposals for doing the said work, and referring to the specifications posted or on file.

Passed and adopted by the Common Council of the said City of San Diego, California, this 16th day of January, 1928, by the following vote, to-wit: AYES-Councilmen Bruschi, Maire and McMullen NOES-None

ABSENT-Councilmen Dowell and Seifert

HARRY C. CLARK

By CLARK M. FOOTE, Jr.,

Deputy.

353

President of the Common Council of the City of San Diego, California. I HEREBY CERTIFY that the above and foregoing Resolution Ordering Work was passed by the Common Council of the said City of San Diego, at the time and by the vote above stated. ALLEN H. WRIGHT

City Clerk of the City of San Diego, California, and Ex-Officio Clerk of the Common Council of the City of San Diego.

(SEAL)

#### **RESOLUTION ORDERING WORK NO. 44243** MYRTLE AVENUE.

RESOLVED, by the Common Council of the City of San Diego, California, that the public interest and convenience require the work hereinafter described to be done, and therefore the said Common Council hereby orders the following work to be done and improvement to he made in said City, to-wit:

All the Street work described in Resolution of Intention No. 43714, adopted by the Common Council, November 28, 1927, and on file in the Office of the City Clerk of said City, for the grading, paving, curbing and sidewalking of MYRTLE AVENUE, in said City, within the limits and as particularly described in said Resolution of Intention.

For a particular description of the work reference is hereby made to said Resolution of Intention.

The costs and expenses of said work and improvement are to be assessed upon the district which is more particularly described in said Resolution of Intention.

The said Common Council determined that serial bonds extending over a period of nine years from the second day of January next succeeding the fifteenth day of the next November following their date, bearing interest at the rate of seven per cent. per annum, shall be issued to represent assessments of twenty-five dollars or more for the expenses of said work and improvement, as provided by the Improvement Act of 1911, and amendments thereto.

For further particulars, reference is hereby made to said Resolution of Intention.

The City Clerk of said City is hereby directed to post conspicuously for five (5) days, on or near the Council Chamber door of the said Common Council, in the manner and form required by law, a notice with specifications inviting sealed proposals or bids for doing the work ordered; and said Clerk is hereby directed to publish twice in the Evening Tribune, a daily newspaper published and circulated in said City, and hereby designated for that purpose by said Common Council a notice inviting such proposals for doing the said work, and referring to the specifications posted or on file.

Passed and adopted by the Common Council of the said City of San Diego, California, this 16th day of January, 1928, by the following vote, to-wit: AYES-Councilmen Bruschi, Maire and McMullen NOES-None

ABSENT-Councilmen Dowell and Seifert

HARRY C. CLARK

President of the Common Council of the City of San Diego, California. I HEREBY CERTIFY that the above and foregoing Resolution Ordering Work was passed by the Common Council of the said City of San Diego, at the time and by the vote above stated. ALLEN H. WRIGHT

(SEAL)

City Clerk of the City of San Diego, California, and Ex-Officio Clerk of the Common Council of the said City of San Diego. By CLARK M. FOOTE, Jr.,

Deputy.

# RESOLUTION OF INTENTION NO. 44244

LINCOLN AVENUE AND PUBLIC RIGHTS-OF-WAY.

RESOLVED, that it is the intention of the Common Council of the City of San Diego, California, to order the following work to be done and improvement to be made in said City, to-wit:

That portions of LINCOLN AVENUE, in said City, between the easterly line of Florida Street and the westerly line of Wabash Avenue, be graded, and paved with a two-inch asphalt concrete wearing surface laid upon a four-inch asphalt concrete base, and that cement concrete curbs, cement concrete sidewalks, cement concrete curb inlets and appurtenances, cast iron water main, connections, fittings and appurtenances, cast iron gate valves, valve boxes and covers, and cast iron fire hydrants, connections, fittings and appurtenances be constructed therein; also, as a part of said work, the surfacing of the existing cement concrete gutters, within the above described limits, with a two-inch asphalt concrete wearing surface;

That the said work hereinabove described on LINCOLN AVENUE, between the west line of 33rd Street and a line drawn parallel to and distant 20.8 feet westerly from the easterly line of Boundary Street, shall be done to the modified grade shown and indicated upon the plans and profiles on file in the Office of the City Clerk of said City, and hereinafter referred to; and reference is hereby made to said plans and profiles for the description of the grade at which the work is to be done.

That a cement concrete culvert, connections, fittings and appurtenances be constructed in, over and across a PUBLIC RIGHT-OF-WAY over Lot 1, Block 195, Amended Map of City Heights, in said City.

That a cement concrete culvert, connections, fittings and appurtenances be constructed in, over and across a PUBLIC RIGHT-OF-WAY over Lot 16, Block 201, Amended Map of City Heights, in said City.

All of the said work hereinbefore generally described shall be constructed in the manner, at the locations, within the limits, of the materials, and of the dimensions as shown upon and in accordance with the plans, profiles, drawings, typical cross-sections and specifications therefor contained in Document No. 216217, on file in the Office of the City Clerk of said City, and copies of which are on file in the Office of the City Engineer of said City, and by this reference thereto all said plans, profiles, drawings, typical cross-sections and specifications are made a part hereof.

The said Common Council hereby determines and declares that serial bonds shall be issued to represent each assessment of twenty-five dollars or more remaining unpaid after the full expiration of thirty days from the date of the warrant, to represent the expenses of said work and improvement. Said serial bonds shall extend over a period of nine years from the second day of January next succeeding the fifteenth day of the next November following their date, and an even annual proportion of the principal sum thereof shall be payable by coupon on the second day of January every year after the fifteenth day of the next November following their date until the whole is paid. Said bonds shall bear interest at the rate of seven per cent. per annum, interest payable semi-annually by coupon, on all sums unpaid until the whole of said principal and interest are paid. Said bonds shall be issued and the principal and interest thereof shall be paid under and in pursuance of the Improvement Act of 1911, and amendments thereto.

That the contemplated work and improvement hereinbefore mentioned is in the opinion of said Common Council of more than local and ordinary public benefit, and the expenses of such work and improvement are made chargeable upon the district hereinafter described, and said Common Council does hereby declare said district to be the district benefited by said work and improvement, and to be assessed to pay the costs and expenses thereof. Said district is described as follows, to-wit: All that real property in the said City of San Diego includ ed within the exterior boundary lines of said district, as shown upon that certain plat No. 1103, indicating the exterior boundary lines of such district, which plat, approved by the Common Council, is on file in the Office of the City Engineer of said City; excepting therefrom all public streets, roads, alleys, avenues and highways. Reference is hereby made to said plat for a particular description of such district.

NOTICE IS HEREBY GIVEN, that on Tuesday, the 14th day of February, 1928, at 10:00 o'clock A.M., in the Council Chamber of the City Hall of said The City of San Diego, any and all persons having any objections to the proposed work of improvement may appear before said Common Council and show cause why said proposed improvement should not be carried out in accordance with this Resolution.

That the Clerk of said City be, and he is hereby directed to cause this Resolution<sup>6</sup> of Intention to be published twice in the Evening Tribune, a daily newspaper published and circulated in said City, and hereby designated for that purpose by the Common Council.

That the Street Superintendent of said City shall, after the adoption of this Resolution of Intention, cause to be conspicuously posted along the line of said contemplated work or improvement, at not more than three hundred feet in distance apart, but not less than three in all, notices of the passage of this Resolution of Intention, and when the work to be done is only upon an entire crossing or intersection, or any part thereof, he shall cause such notices to be conspicuously posted in front of each quarter block or irregular block liable to be assessed, and when the work is chargeable upon a district, he shall cause such notices to be conspicuously posted upon all open Streets within such district at not more than three hundred feet in distance apart on each Street so posted; all in the time, form and manner re quired by law; and thereupon said Superintendent of Streets shall cause to be filed in the Office of the City Clerk of said City, an affidavit showing the posting of said notices of improvement.

The Common Council does not deem it advisable that the Clerk mail copies of the Notice of Improvement to owners or reputed owners, and he is not required to mail the same.

All of the herein proposed work shall be done in pursuance of an Act of the Legislature of the State of California, designated as the "Improvement Act of 1911," approved April 7, 1911, and amendments thereto.

Passed and adopted by the said Common Council of the said City of San Diego, California, this 16th day of January, 1928, by the following vote, to-wit: AYES-Councilmen Bruschi, Maire and McMullen NOES-None

ABSENT-Councilmen Dowell and Seifert

# HARRY C. CLARK

President of the Common Council of the City of San Diego, California. I HEREBY CERTIFY that the above and foregoing Resolution of Intention was passed by the Common Council of the said City of San Diego, at the time and by the vote above stated. ALLEN H. WRIGHT

> City Clerk of the City of San Diego, California, and Ex-Officio Clerk of the Common Council of the City of San Diego.

(SEAL)

354

By CLARK M. FOOTE, JR. Deputy.

# RESOLUTION OF INTENTION NO. 44245

EPSILON STREET, DELTA STREET, BIRCH STREET, COTTONWOOD STREET, 39TH STREET, 40TH STREET, ETA STREET, MARINE VIEW AVENUE, 42ND STREET; AND PUBLIC RIGHTS-OF-WAY.

RESOLVED, that it is the intention of the Common Council of the City of San Diego, California, to order the following work to be done and improvement to be made in said City, to-wit:

That portions of EPSILON STREET, in said City, between the easterly line of 39th Street and the westerly line of Highland Avenue, be graded, and that cement concrete curbs, cement concrete sidewalks, cement concrete curb inlets and appurtenances, and cement concrete culverts, connections, fittings and appurtenances be constructed therein;

That portions of DELTA STREET, in said City, between the northeasterly line of Acacia Street and the westerly line of 40th Street, be graded, and that cement concrete curbs and cement concrete sidewalks be constructed therein;

That portions of BIRCH STREET, in said City, between the northeasterly production of the southeasterly line of Thor Street and the westerly line of 40th Street, be graded, and that cement concrete curbs, cement concrete sidewalks, cement concrete gutters, cement concrete storm drain, connections, fittings and appurtenances, and cement concrete head wall and appurtenances be constructed therein;

That portions of COTTONWOOD STREET, in said City, between the southeasterly line of Thor Street and the northwesterly production of the northeasterly line of Lot 1, Block 13, Nordica Heights No. 2, be graded, and that cement concrete curbs, cement concrete sidewalks, cement concrete curb inlets and appurtenances, cement concrete culverts, connections, fittings and appurtenances, timber bulkhead and appurtenances, pile bridge and appurtenances, and wire line highway guard fence be constructed therein; That portions of 39TH STREET, in said City, between the southerly line of Delta Street and the northeasterly line of Birch Street, be graded, and that cement concrete curbs and cement concrete sidewalks be constructed therein;

355

That portions of 40TH STREET, in said City, between the northerly line of Delta Street and the northerly line of Division Street, be graded, and paved with a Portland cement concrete pavement, and that cement concrete curbs, cement concrete sidewalks, cement concrete gutters, cast iron water main, connections, fittings and appurtenances, cast iron gate valves, valve boxes and covers, copper water service connections and appurtenances, wire link highway guard fence, timber bulkhead and appurtenances, pile bridge and appurtenances, and combination cement concrete gutters and drains be constructed therein;

That portions of ETA STREET, in said City, between the southeasterly line of 39th Street and the northerly production of the easterly line of Lot 1, Block 5, Nordi 4 Heights No. 2, be graded, and that cement concrete curbs, cement concrete sidewalks and cement concrete gutters be constructed therein;

That portions of MARINE VIEW AVENUE, in said City, between the southeasterly prolongation of the northeasterly line of Lot 19, Block 13, Nordise Heights No. 2, and a line drawn parallel to and distant-190 feet southwesterly from the southwesterly line of 40th Street produced northwesterly, be graded, and paved with a Portland cement concrete pavement, and that cement concrete curbs, cement concrete sidewalks, cast iron water main, connections, fittings and appurtenances, cast iron gate valves, valvesboxes and covers, and cast iron fire hydrants, connections, fittings and appurtenances be constructed therein;

That portions of 42ND STREET, in said City, between a line drawn parallel to and distant 20 feet northerly from the northerly line of Epsilon Street and a line drawn parallel to and distant 20 feet southerly from the southerly line of Epsilon Street, be graded, and that cement concrete curbs, cement concrete curb inlets and appurtenances, and cement concrete culverts, connections, fittings and appurtenances be constructed therein;

That a cement concrete culvert, connections, fittings and appurtenances be constructed in, over and across a PUBLIC RIGHT-OF-WAY over Lot 26, Block 489, Porter's Addition;

That a cement concrete culvert, connections, fittings and appurtenances be constructed in, over and across a PUBLIC RIGHT-OF-WAY over Lot 36, Block 499, HorHorDaugherty's Subdivision;

That a cement concrete culvert, connections, fittings and appurtenances be constructed in, over and across a PUBLIC RIGHT-OF-WAY over Lot 13, Block 498, H. H. Daugherty's Subdivision;

All of the said work hereinbefore generally described shall be constructed in the manner, at the locations, within the limits, of the materials, and of the dimensions as shown upon and in accordance with the plans, profiles, drawings, typical cross-sections and specifications therefor contained in Document No. 216559, on file in the Office of the City Clerk of said City, and copies of which are on file in the Office of the City Engineer of said City, and by this reference thereto all said plans, profiles, drawings, typical cross-sections and specifications are made a part hereof.

The said Common Council hereby determines and declares that serial bonds shall be issued to represent each assessment of twenty-five dollars or more remaining unpaid after the full expiration of thirty days from the date of the warrant, to represent the expenses of said work and improvement. Said serial bonds shall extend over a period of nine years from the second day of January next succeeding the fifteenth day of the next November following their date, and an even annual proportion of the principal sum thereof shall be payable by coupon on the second day of January every year after the fifteenth day of the next November following their date until the whole is paid. Said bonds shall bear interest at the rate of seven per cent. per annum, interest payable semi-annually by coupon; on all sums unpaid until the whole of said principal and interest are paid. Said bonds shall be issued and the principal and interest thereof shall be paid under and in pursuance of the Improvement Act of 1911, and amendments thereto.

That the contemplated work and improvement hereinbefore mentioned is in the opinion of said Common Council of more than local and ordinary public benefit, and the expenses of such work and improvement are made chargeable upon the district hereinafter described, and said Common Council does hereby declare said district to be the district benefited by said work and improvement, and to be assessed to pay the costs and expenses thereof. Said district is described as follows, to-wit: All that real property in the said City of San Diego includ ed within the exterior boundary lines of said district, as shown upon that certain plat No. 984, indicating the exterior boundary lines of such district, which plat, approved by the Common Council, is on file in the Office of the City Engineer of said City; excepting there from all public streets, roads, alleys, avenues and highways. Reference is hereby made to said plat for a particular description of such district.

NOTICE IS HEREBY GIVEN, that on Tuesday, the 14th day of February, 1928, at 10:00 o'clock A.M., in the Council Chamber of the City Hall of said the City of San Diego, any and all persons having any objections to the proposed work or improvement may appear before said Common Council and show cause why said proposed improvement should not be carried out in accordance with this Resolution.

That the Clerk of said City be, and he is hereby directed to cause this Resolution of Intention to be published twice in the Evening Tribune, a daily newspaper published and circulated in said City, and hereby designated for that purpose by the Common Council.

That the Street Superintendent of said City shall, after the adoption of this Resolution of Intention, cause to be conspicuously posted along the line of said contemplated work or improvement, at not more than three hundred feet in distance apart, but not less than three in all, notices of the passage of this Resolution of Intention, and when the work to be done is only upon an entire crossing or intersection, or any part thereof, he shall cause such notices to be conspicuously posted in front of each quarter block or irregular block liable to be assessed, and when the work is chargeable upon a district, he shall cause such notices to be conspicuously posted upon all open Streets within such district at not more than three hundred feet in distance apart on each Street so posted; all in the time, form and manner required by law; and thereupon said Superintendent of Streets shall cause to be filed in the Office of the City Clerk of said City, an affidavit showing the posting of said notices of improvement.

The Common Council does not deem it advisable that the Clerk mail copies of the Notice of Improvement owners or reputed owners, and he is not required to mail the same.

All of the herein proposed work shall be done in pursuance of an Act of the Legislature of the State of California, designated as the "Improvement Act of 1911," approved April 7, 1911, and amendments thereto.

Passed and adopted by the said Common Council of the said City of San Diego, California, this 16th day of January; 1928, by the following vote, to-wit: AYES-Councilmen Bruschi, Maire and McMullen

NOES-None

ABSENT-Councilmen Dowell and Seifert

HARRY C. CLARK President of theCommon Council of the City of San Diego, California. I HEREBY CERTIFY that the above and foregoing Resolution of Intention was passed by the Common Council of the said City of San Diego, at the time and by the vote above stated. ALLEN H. WRIGHT

(SEAL)

City Clerk of the City of San Diego, California, and Ex-Officio Clerk of the Common Council of the City of San Diego. By CLARK M. FOOTE; JR.,

Deputy.

# RESOLUTION OF INTENTION NO. 44246 CHEROKEE AVENUE.

RESOLVED, that it is the intention of the Common Council of the City of San Diego, California, to order the following work to be done and improvement to be made in said City, to-wit:

That portions of CHEROKEE AVENUE, in said City, between the north line of Landis Street and the north line of Myrtle Avenue, be, paved with a two-inch asphalt concrete wearing surface laid upon a four-inch asphalt concrete base, and that cast iron water main, connections, fittings and appurtenances be constructed therein.

All of the said work hereinbefore generally described shall be constructed in the manner, at the locations, within the limits, of the materials, and of the dimensions as shown upon and in accordance with the plans, profiles, drawings, typical cross-sections and specifications therefor contained in Document No. 216836, on file in the Office of the City Clerk of said City, and copies of which are on file in the Office of the City Engineer of said City, and by this reference thereto all said plans, profiles, drawings, typical cross-sections and specifications are made a part hereof.

The said Common Council hereby determines and declares that serial bonds shall be issued to represent each assessment of twenty-five dollars or more remaining unpaid after the full expiration of thirty days from the date of the warrant, to represent the expenses of said work and improvement. Said serial bonds shall extend over a period of nine years from the second day of January next succeeding the fifteenth day of the next November following their date, and an even annual proportion of the principal sum thereof shall be payable by coupon on the second day of January every year after the fifteenth day of the next November following their date until the whole is paid. Said bonds shall bear interest at the rate of seven per cent. per annum, interest payable semi-annually by coupon, on all sums unpaid until the whole of said principal and interest are paid. Said bonds shall be issued and the principal and interest thereof shall be paid under and in pursuance of the Improvement Act of 1911, and amendments thereto.

That the contemplated work and improvement hereinbefore mentioned is in the opinion of said Common Council of more than local and ordinary public benefit, and the expenses of such work and improvement are made chargeable upon the district hereinafter described, and said Common Council does hereby declare said district to be the district benefited by said work and improvement, and to be assessed to pay the costs and expenses thereof. Said district is described as follows, to-wit: All that real property in the said City of San Diego included within the exterior boundary lines of said district, as shown upon that certain plat No. ll66, indicating the exterior boundary lines of such district, which plat, approved by the Common Council, is on file in the Office of the City Engineer of said City; excepting therefrom all public streets, roads, alleys, avenues and highways. Reference is hereby made to said plat for a particular description of such district.

NOTICE IS HEREBY GIVEN; That on Tuesday, the 14th day of February, 1928, at 10:00 o'clock A.M., in the Council Chamber of the City Hall of said The City of San Diego, any and all persons having any objections to the proposed work or improvement may appear before said Common Council and show cause why said proposed improvement should not be carried out in accordance with this Resolution.

That the Clerk of said City be, and he is hereby directed to cause this Resolution of Intention to be published twice in the Evening Tribune, a daily newspaper published and circulated in said City, and hereby designated for that purpose by the Common Council.

That the Street Superintendent of said City shall, after the adoption of this Resolution of Intention, cause to be conspicuously posted along the line of said contemplated work or improvement, at not more than three hundred feet in distance apart, but not less than three in all, notices of the passage of this Resolution of Intention, and when the work to be done is only upon an entire crossing or intersection, or any part thereof, he shall cause such notices to be conspicuously posted in front of each quarter block or irregular block liable to be assessed, and when the work is chargeable upon a district, he shall cause such notices to be conspicuously posted upon all open Streets within such district at not more than three hundred feet in distance apart on each Street so posted; all in the time, form and manner required by law; and thereupon said Superintendent of Streets shall cause to be filed in the Office of the City Clerk of said City, an affidavit showing the posting of said said notices of improvement. The Common Council does not deem it advisable that the Clerk mail copies of the Notice of Improvement to owners or reputed owners, and he is not required to mail the same, All of the herein proposed work shall be done in pursuance of an Act of the Legislature of the State of California, designated as the "Improvement Act of 1911," approved April 7, 1911, and amendments thereto. Passed and adopted by the said Common Council of the said City of San Diego, California, this 16th day of January, 1928, by the following vote, to-wit: AYES-Councilmen Bruschi, Maire and McMullen NOES-None ABSENT-Councilmen Dowell and Seifert HARRY C. CLARK President of the Common Council of the City of San Diego, California. I HEREBY CERTIFY that the above and foregoing Resolution of Intention was passed by the Common Council of the said City of San Diego, at the time and by the vote above stated. A-LLEN H. WRIGHT City Clerk of the City of San Diego, California, and Ex-Officio Clerk of the Common Council of the City of San Diego. (SEAL) By CLARK M. FOOTE, JR., Deputy. **RESOLUTION OF INTENTION NO. 44247** PENNSYLVANIA AVENUE. RESOLVED, that it is the intention of the Common Council of the City of San Diego, California, to order the following work to be done and improvement to be made in said City, to-wit:

That portions of PENNSYLVANIA AVENUE, in said City, between the easterly line of Vermont Street and the westerly line of Richmond Street, be paved with a Portland cement concrete pavement with coloring coat of oil, and that cement concrete curbs, cement concrete sidewalks, and copper water service connections and appurtenances be constructed therein.

357

All of the said work hereinbefore generally described shall be constructed in the manner, at the locations, within the limits, of the materials, and of the dimensions as shown upon and in accordance with the plans, profiles, drawings, typical cross-sections and specifications therefor contained in Document No. 216834, on file in the Office of the City Clerk of said City, and copies of which are on file in the Office of the City Engineer of said City, and by this reference thereto all said plans, profiles, drawings, typical cross-sections and specifications are made a part hereof.

The said Common Council hereby determines and declares that serial bonds shall be issued to represent each assessment of twenty-five dollars or more remaining unpaid after the full expiration of thirty days from the date of the warrant, to represent the expenses of said work and improvement. Said serial bonds shall extend over a period of nine years from the second day of January next succeeding the fifteenth day of the next November following their date, and an even annual proportion of the principal sum thereof shall be payable by coupon on the second day of January every year after the fifteenth day of the next November following their date until the whole is paid. Said bonds shall bear interest at the rate of seven per cent. per annum, interest payable semi-annually by coupon, on all sums unpaid until the whole of said principal and interest are paid. Said bonds shall be issued and the principal and interest thereof shall be paid under and in pursuance of the Improvement Act of 1911, and amendments thereto.

That the contemplated work and improvement hereinbefore mentioned is in the opinion of said Common Council of more than local and ordinary public benefit, and the expenses of such work and improvement are made chargeable upon the district, and said Common Council does hereby declare said district to be the district benefited by said work and improvement, and to be assessed to pay the costs and expenses thereof. Said district is described as follows, to-wit: All that real property in the said City of San Diego included within the exterior boundary lines of said district, as shown upon that certain plat No. 1171, indicating the exterior boundary lines of such district, which plat, approved by the Common Council, is on file in the Office of the City Engineer of said City; excepting therefrom all public streets, rosds, alleys, avenues and highways. Reference is hereby made to said plat for a particular description of such district.

NOTICE IS HEREBY GIVEN, that on Tuesday, the 14th day of February, 1928, at 10:00 o'clock A.M., in the Council Chamber of the City Hall of said The City of San Diego, any and all persons having any objections to the proposed work or improvement may appear before said Common Council and show cause why said proposed improvement should not be carried out in accordance with this Resolution.

That the Clerk of said City be, and he is hereby directed to cause this Resolution of Intention to be published twice in the Evening Tribune, a daily newspaper published and circulated in said City, and hereby designated for that purpose by the Common Council.

That the Street Superintendent of said City shall, after the adoption of this Resolution of Intention, cause to be conspicuously posted along the line of said contemplated work or improvement, at not more than three hundred feet in distance apart, but not less than three in all, notices of the passage of this Resolution of Intention, and when the work to be done is only upon an entire crossing or intersection, or any part thereof, he shall cause such notices to be conspicuously posted in front of each quarter bhock or irregular block liable to be assessed, and when the work is chargeable upon a district, he shall cause such notices to be conspicuously posted upon all open Streets within such district at not more than three hundred feet in distance apart on each Street so posted; all in the time, form and manner required by law; and thereupon said Superintendent of Streets shall cause to be filed in the Office of the City Clerk of said City, an affidavit showing the posting of said notices of improvement.

The Common Council does not deem it advisable that the Clerk mail copies of the Notice of Improvement to owners or reputed owners, and he is not required to mail the same.

All of the herein proposed work shall be done in pursuance of an Act of the Legislature of the State of California, designated as the "Improvement Act of 1911," approved April 7, 1911, and amendments thereto.

Passed and adopted by the said Common Council of the said City of San Diego, California, this 16th day of January, 1928, by the following vote, to-wit: AYES-Councilmen Bruschi, Maire and McMullen NOES-None

ABSENT-Councilmen Dowell and Seifert

HARRY C. CLARK President of the Common Council of the City of San Diego, California. I HEREBY CERTIFY that the above and foregoing Besolution of Intention was passed by the Common Council of the said City of San Diego, at the time and by the vote above stated.

ALLEN H. WRIGHT City Clerk of the City of San Diego, California, and Ex-Officio (SEAL) Clerk of the Common Council of the City of San Diego. By CLARK M. FOOTE, Jr., Deputy.

# RESOLUTION OF INTENTION NO. 44248

# ALLEY IN BLOCK 77, PARK VILLAS.

RESOLVED, that it is the intention of the Common Council of the City of San Diego, California, to order the following work to be done and improvement to be made in said City, to-wit:

That the ALLEY IN BLOCK 77, PARK VILLAS; in said City, between the south line of University Avenue and the north line of Wightman Street, be graded, and paved with a Portland cement concrete pavement.

All of the said work hereinbefore generally described shall be constructed in the manner, at the locations, within the limits, of the materials, and of the dimensions as shown upon and in accordance with the plans, profiles, drawings, typical cross-sections and specifications therefor contained in Document No. 216557, on file in the Office of the City Clerk of said City, and copies of which are on file in the Office of the City Engineer of said City, and by this neference thereto all said plans, profiles, drawings, typical cross-sections and specifications are made a part hereof.

The said Common Council hereby determines and declares that serial bonds shall be issued to represent each assessment of twenty-five dollars or more remaining unpaid after the full expiration of thirty days from the date of the warrant, to represent the expenses of said work and improvement. Said serial bonds shall extend over a period of nine years from the second day of January next succeeding the fifteenth day of the next November following their date, and an even annual proportion of the principal sum thereof shall be payable by coupon on the second day of January every year after the fifteenth day of the next November following their date until the whole is paid. Said bonds shall bear interest at the rate of seven per cent. per annum, interest payable semi-annually by coupon, on all sums unpaid until the whole of said principal and interest are paid. Said bonds shall be issued and the principal and interest thereof shall be paid under and in pursuance of the Improvement Act of 1911, and amendments thereto.

That the contemplated work and improvement hereinbefore mentioned is in the opinion of said Common Council of more than local and ordinary public benefit, and the expenses of such work and improvement are made chargeable upon the district hereinafter described, and said Common Council does hereby declare said district to be the district benefited by said work and improvement, and to be assessed to pay the costs and expenses thereof. Said district is described as follows, to-wit: All that real property in the said City of San Diego included within the exterior boundary lines of said district, as shown upon that certain plat No. 1178; indicating the exterior boundary lines of such district, which plat, approved by the Common Council, is on file in the Office of the City Engineer of said City; excepting therefrom all public streets, roads, alleys, avenues and highways. Reference is hereby made to said plat for a particular description of such district.

NOTICE IS HEREBY GIVEN, that on Tuesday, the 14th day of February, 1928, at 10:00 b'clock A.M., in the Council Chamber of the City Hall of said The City of San Diego, any and all persons having any objections to the proposed work or improvement may appear before said Common Council and show cause why said proposed improvement should not be carried out in accordance with this Resolution.

That the Clerk of said City be, and he is hereby directed to cause this Resolution of Intention to be published twice in the Evening Tribune, a daily newspaper published and circulated in said City, and hereby designated for that purpose by the Common Council.

That the Street Superintendent of said city shall, after the adoption of this Resolution of Intention, cause to be conspicuously posted along the line of said contemplated work or improvement; at not more than three hundred feet in distance apart, but not less than three in all, notices of the passage of this Resolution of Intention, and when the work to be done is only upon an entire crossing or intersection, or any part thereof, he shall cause such notices to be conspicuously posted in front of each quarter block or irregular block liable to be assessed, and when the work is chargeable upon a district, he shall cause such notices to be conspicuously posted upon all open Streets within such district at not more than three hundred feet in distance apart on each Street so posted; all in the time, form and manner required by law; and thereupon said Superintendent of Streets shall cause to be filed in the Office of the City Clerk of said City, an affidavit showing the posting of said notices of improvement.

The Common Council does not deem it advisable that the Clerk mail copies of the Notice of Improvement to owners or reputed owners, and he is not required to mail the same.

All of the herein proposed work shall be done in pursuance of an Act of the Legislature of the State of California, designated as the "Improvement Act of 1911," approved April 7, 1911, and amendments thereto.

Passed and adopted by the said Common Council of the said City of San Diego, California, this 16th day of January, 1928, by the following vote, to-wit: AYES-Councilmen Bruschi, Maire and McMullen

ABSENT-Councilmen Dowell and Seifert

#### HARRY C. CLARK

President of the Common Council of the City of San Diego, California. I HEREBY CERTIFY that the above and foregoing Resolution of Intention was passed by the Common Council of the said City of San Diego, at the time and by the vote above stated. ALLEN H. WRIGHT

(SEAL)

City Clerk of the City of San Diego, California, and Ex-Officio Clerk of the Common Council of the City of San Diego.

By CLARK M. FOOTE, JR.,

Deputy.c

# RESOLUTION NO. 44249

ADOPTING MAP OF RESUBDIVISION OF LA JOLLA HILLS NO.

2, AND ACCEPTING THE PUBLIC STREETS THEREIN.

BE IT RESOLVED by the Common Council of the City of San Diego, as follows: Said Common Council hereby finds that that certain Map, entitled: "RESUBDIVISION. OF LA JOLLA HILLS NO. 2, according to Amended Map No. 1713. Description: Beginning at the Southwest corner of the Subdivision know as La Jolla Hills, in the City of San Diego, accord ing to map of said La Jolla Hills, No. 1479, filed in the Office of the County Recorder October 10th, 1912, and running thence North 74° 39' East along the Southeasterly boundary line of the aforesaid La Jolla Hills and the Easterly extension thereof, a distance of 967.84 feet; thence South 1° 19'-East, 105 feet; thence South 53° 39' East 220 feet; thence South 24° 39' East, 340 feet; thence South 45° 51' 40" East, 281.23 feet; thence South 74° 39' West 1276.44 feet to a point in the Westerly line of P.L. 1287; thence North 15° 21' West along said Westerly line of said Pueblo Lot 1287, 852.34 feet to the point of beginning," as surveyed by D.A.Loebenstein, C.E., is made in the manner and form prescribed by law, and conforms to the surrounding surveys; and that said Map and the subdivision of land shown thereon is hereby allowed; and said Common Council hereby accepts on behalf of the public the following Streets shown on said Map, to-wit: Hillside Drive, Valdez Drive and Gravina Drive. And said Streets are hereby declared to be public Streets, and dedicated to the public use. The Clerk of said City is hereby authorized and directed to endorse upon said Map, as and for the act of this Common Council, that said Streets are accepted on behalf of the public as hereinbefore stated. Passed and adopted by the said Common Council of the said City of San Diego, California, this 16th day of January, 1928, by the following vote, to-wit: AYES-Councilmen Bruschi, Maire and McMullen

NOES-None

ABSENT-Councilmen Dowell and Seifert

HARRY C. CLARK

President of the Common Council of the City of San Diego, California. I HEREBY CERTIFY that the above and foregoing Resolution was passed by the Common Council of the said City of San Diego, at the time and by the vote, above stated. ALLEN H. WRIGHT City Clerk of the Cityof San Diego, California, and Ex-Officio Clerk of the Common Council of the City of San Diego. By CLARK M. FOOTE? JR. Deputy. R E S O | L U T I O N NO. 44250

BE IT RESOLVED by the Common Council of the City of San Diego, as follows: That the City Auditor be, and he is hereby authorized to issue to Leslie M. Dreis, 4588 Park Boulevard, a regular paid license to operate a damce hall in the Tent Ballroom, 3047 University Avenue, during the first quarter of 1928.

#### R = S O | L U T I O N NO. 44251

BE IT RESOLVED by the Common Council of the City of San Diego, as follows:

That the Diagram of the property affected or benefited by the work of improvement to be done on Reno Street, University Avenue, Euclid Avenue, et al, paving, in said City of San Diego, as described in Resolution of Intention No. 41413, and to be assessed to pay the expenses thereof, which said diagram has been made by the City Engineer of the City of San Diego, California, pursuant to directions from this Common Council, and which said diagram is dated January 13th, 1928, be, and the same is hereby approved.

And the Clerk of said City is directed at the same time of this approval, to certify the fact and date thereof, and to immediately deliver said diagram so certified to-the Superintendent of Streets of said City.

# RESOLUTION NO. 44252

BE IT RESOLVED by the Common Council of the City of San Diego, as follows: That J. Allison Moore, be, and he is hereby appointed a Special Police Officer, without compensation, as recommended by the Chief of Police in Document No. 218173.

# R E S O L U T I O N NO. 44253 DIRECTING NOTICE OF FILING OF ASSESSMENT AND OF THE TIME AND PLACE OF HEARING THEREOF.

RESOLVED, by the Common Council of the City of San Diego, California:

That the City Clerk of said City, be, and he is hereby, authorized and directed to give notice of the filing by the Superintendent of Streets of said City of his assessment No. 1096, made to cover the costs and expenses of the work done upon Alberta Place and Hawk Street in said City, under Resolution of Intention No. 41832, adopted May 31, 1927, by said Council and also of the time and the place, to be therein fixed by said Clerk, when all persons interested in said work or assessment will be heard by said Common Council, by posting, mailing and publishing such notice in manner and form required by law, requiring all persons interested therein and feeling aggrieved thereby, to file in writing their appeals therefrom, prior to the day fixed for said hearing. Such notice shall be published twice in the EVENING TRIBUNE, a newspaper published and circulated daily in said City (except Sunday) and hereby designated for that purpose. The first publication of such notice shall be not less than fifteen (15) days before the time fixed for such hearing.

#### RESOLUTION, NO. 44254

BE IT RESOLVED by the Common Council of the City of San Diego, as follows: That the City Engineer is hereby directed to furnish this Common Council with elevations for the establishment of the grade of the ALLEY IN BLOCK 93, E.W.MORSE'S SUBDIVISION in said City.

# RESOLUTION NO. 44255

BE IT RESOLVED by the Common Council of the City of San Diego, as follows: That the City Engineer is hereby directed to furnish this Common Council with plans, drawings, typical cross-sections and specifications for the grading of TUPPER STREET, between Andrews Street and Keating Street; of KEATING STREET, between Tupper Street and Sublett Street; of SUBLETT STREET, between Keating Street and Andrews Street; and the installation of a WATER MAIN to serve Block 88, Middletown Addition, in said City.

That said City Engineer is further directed to prepare a plat showing the exterior boundaries of the district of lands in said City to be affected and benefited by, and to be assessed to pay the costs and expenses of said improvement.

#### RESOLUTION NO. 44256

BE IT RESOLVED by the Common Council of the City of San Diego, as follows: That the City Engineer is hereby directed to furnish the Common Council with a diagram of the property affected and benefited by the work and improvement on Paving Alley Block 65, Park Villas, as particularly described in Resolution of Intention No. 43184 and

to be assessed to pay the expenses thereof.

#### RESOLUTION NO. 44257

BE IT RESOLVED by the Common Council of the City of San Diego, as follows:

That the City Engineer is her eby directed to furnish the Common Council with a diagram of the property affected and benefited by the work and improvement on Grading Menlo Avenue, as particularly described in Resolution of Intention No. 43271 and to be assessed to pay the expenses thereof.

#### RESOLUTION NO. 44258

BE IT RESOLVED by the Common Council of the City of San Diego, as follows: That the City Engineer is hereby directed to furnish the Common Council with a diagram of the property affected and benefited by the work and improvement on Sidewalking Mission Avenue, as particularly described in Resolution of Intention No. 43119 and to be assessed to pay the expenses thereof.

1. "

### RESOLUTION NO. 44259

BE IT RESOLVED by the Common Council of the City of San Diego, as follows: That the City Engineer is hereby directed to furnish the Common Council with a diagram of the property affected and benefited by the work and improvement on Paving Polk Avenue, as particularly described in Resolution of Intention No. 43272 and to be assessed to pay the expenses thereof.

#### TRESOLUTION NO. 44260

BE IT RESOLVED by the Common Council of the City of San Diego, as follows: That the City Engineer is hereby directed to furnish the Common Council with a diagram of the property affected and benefited by the work and improvement on Paving Robinson Avenue, Robinson Place, et al, as particularly described in Resolution of Intention No.43182 and to be assessed to pay the expenses thereof.

#### RESOLUTION NO. 44261

BE IT RESOLVED by the Common Council of the City of San Diego, as follows: That the City Engineer is hereby directed to furnish the Common Council with a diagram of the property affected and benefited by the work and improvement on Paving Swift Avenue, as particularly described in Resolution of Intention No. 43118 and to be assessed to pay the expenses thereof.

### RESOLU'TION NO. 44262

BE IT RESOLVED by the Common Council of the City of San Diego, as follows: That the City Engineer is hereby directed to furnish the Common Council with a diagram of the property affected and benefited by the work and improvement on Paving 28th Street, as particularly described in Resolution of Intention No. 43121 and to be assessed to pay the expenses thereof.

#### RESOLUTION NO. 44263

BE IT RESOLVED by the Common Council of the City of San Diego, as follows: That the City Engineer is hereby directed to furnish the Common Council with a diagram of the property affected and benefited by the work and improvement on Paving Wightman Street, as particularly described in Resolution of Intention No. 43120 and to be assessed to pay the expenses thereof.

#### R E S O L U T I O N NO. 44264

BE IT RESOLVED by the Common Council of the City of San Diego, as follows: That a majority of the members of the Common Council of the City of San Diego, California, be, and they are hereby authorized and empowered to enter into an agreement of lease with Wm. Stone, wherein and whereby the said Wm. Stone leases to the City of San Diego those certain premises known and described as No. 1035 Prospect Street, in La Jolla, together with a parcel of land 20 x 25 feet in the rear of said premises known and described as No. 1035 Prospect Street, upon which the Lessee may erect a garage, for the term of one year from January 1st, 1928, at a monthly rental of thirty-five dollars (\$35.00); said premises to be used as Police Headquarters.

#### RESOLUTION NO. 44265

BE IT RESOLVED by the Common Council of the City of San Diego, as follows: That a majority of the members of the Common Council of the City of San Diego, be, and they are hereby authorized and empowered to enter into a lease with Samuel Sutcliffe, wherein and whereby the said Samuel Sutcliffe leases to the City of San Diego those certain premises known and described as No. 1951 Abbott Street, for the term of one year from January 1st, 1928, at a monthly rental of thirty-five dollars (\$35.00); said premises to be used as Police Headquarters.

#### RESOLUTION NO. 44266

BE IT RESOLVED by the Common Council of the City of San Diego, as follows:

That the deed of T.-C. Devereaux, executed in favor of the City of San Diego, bear ing date January 10, 1928, conveying to said City an easement and right of way for sewer pur poses through, along and across a portion of Lots 48, 47, 46, 45, 44, in Block 107 of City Heights Addition, according to the amended Map thereof No. 1007, filed in the Office of the County Recorder of San Diego County, October 3, 1906, be, and the said deed is hereby accepted on the conditions therein expressed;

And the City Clerk of said City is hereby authorized and directed to file the said deed of record in the Office of the County Recorder of San Diego County, California, together with a certified copy of this Resolution.

#### RESOLUTION NO. 44267

BE IT RESOLVED by the Common Council of the City of San Diego, as follows:

That the deed of Archie R. Gowan and Josephine Gowan, executed in favor of the City of San Diego, bearing date January 6, 1928, conveying to said City an easement and right of way for sewer purposes through, along and across the west 40 feet of Lots 22 to 24, inclusive, Block K, of Teralta Heights Subdivision No. 2, according to Map thereof on file in the Office of the County Recorder of San Diego County, California, be, and the said deed is hereby accepted on the conditions therein expressed;

And the City Clerk of said City is hereby authorized and directed to file the said deed of record in the Office of the County Recorder of San Diego County, California, together with a certified copy of this Resolution.

#### RESOLUTION NO. 44268

BE IT RESOLVED by the Common Council of the City of San Diego, as follows: That the deed of L. E. Phipps, executed in favor of the City of San Diego, bearing date January 6, 1928, conveying to said City an easement and right of way for sewer purposes through, along and across a portion of Lots 22, 23 and 24, Block K, Teralta Heights, Subdivision 2, according to Map thereof on file in the Office of the County Recorder of San Diego County, California, be, and the said deed is hereby accepted on the conditions therein expressed. And the City Clerk of said City is hereby authorized and directed to file the said deed of record in the Office of the County Recorder of San Diego County, California, together with a certified copy of this Resolution.

#### RESOLUTION NO. 44269

BE IT RESOLVED by the Common Council of the City of San Diego, as follows: That the deed of Palmer Smith and Nellie L. Smith, executed in favor of the City of San Diego, bearing date January 5, 1928, conveying to said City an easement and right of way for sewer purposes through, along Altadena, according to Map thereof on file in the Office of the County Recorder of San Diego County, California, be, and the said deed is hereby accepted on the conditions therein expressed;

361

And the City Clerk of said City is hereby authorized and directed to file the said deed of record in the Office of the County Recorder of San Diego County, California, together with a certified copy of this Resolution.

#### RESOLUTION NO. 44270

BE IT RESOLVED by the Common Council of the City of San Diego, as follows: That the Manager of Operation be and he is hereby authorized to establish and properly mark a "No Parking Zone" of 18 feet in front of the Victory Theatre at 2558 Imperial Avenue, effective during the usual hours for theatre zones.

# R E S O | L U T I O N NO. 44271

BE IT RESOLVED by the Common Council of the City of San Diego, as follows: That the Manager of Operation be and he is hereby authorized to establish a loading zone of 18 feet, commencing at the south property line of B Street, along the west side of Sixth Street, as petitioned for by the Exclusive Florists.

# RESOLUTION NO. 44272

BE IT RESOLVED by the Common Council of the City of San Diego, as follows: That the Manager of Operation be and he is hereby authorized to establish a loading zone of 18 feet on the south side of F Street, commencing at the east property line of 4th Street, in front of the Moosios Store.

#### RESOLUTION NO. 44273

BE IT RESOLVED by the Common Council of the City of San Diego, as follows: That the Manager of Operation be and he is hereby authorized to have placed at the intersection of Highland and National Avenues a red reflector, facing National Avenue.

#### RESOLUTION NO. 44274

BE IT RESOLVED by the Common Council of the City of San Diego, as follows: That permission be and it is hereby granted to the Automotive Development Company to make a demonstration of its automatic traffic signal at the intersection of 8th and F Streets, such demonstration to be under the direction of the Chief of Police.

#### RESOLUTION NO. 44275

BE IT RESOLVED by theCommon Council of the City of San Diego, as follows: That a majority of the members of the Common Council, be, and they are hereby authorized and directed to enter into contract with the General Chemical Company for the furnishing and delivery of 80 tons of Sulphate of Alumina, f.o.b. Sity spur track California and Grape Streets, San Diego, Calif., in accordance with the specifications referred to in said Contract, and for the contract price therein set forth.

# R E S O L U T I O N NO. 44276 IN THE MATTER OF WORK AND IMPROVEMENT UPON HIGHLAND

AVENUE AND DIVISION STREET IN THE COUNTY OF SAN DIEGO, STATE OF CALIFORNIA. A RESOLUTION CONSENTING TO AND GRANTING PERMISSION TO THE BOARD OF SUPERVISORS OF THE COUNTY OF SAN DIEGO, STATE OF CALIFORNIA, TO ASSUME FULL JURISDICTION OVER, AND TO PROSECUTE ALL NECESSARY PRO<sup>22</sup> CEEDINGS, AND ASSESS LANDS WITHIN THE CITY OF SAN DIEGO, FOR THE GRADING, PAVING AND OTHERWISE IMPROVING OF DIVI-SION STREET AND HIGHLAND AVENUE IN THE CITY OF SAN DIEGO, IN CONNECTION WITH WORK AND IMPROVEMENT TO BE DONE AND MADE UPON HIGHLAND AVENUE IN UNINCORPORATED TERRITORY OF

THE COUNTY OF SAN DIEGO; AND ALSO IN CONNECTION WITH WORK AND IMPROVEMENT TO BE DONE AND MADE UPON DIVISION STREET IN THE CITY OF NATIONAL CITY.

WHEREAS, on the 9th day of January, 1928, the Board of Supervisors of the County of San Diego, State of California, passed and adopted a Resolution, a certified copy of which has been by the said Board transmitted to this Common Council, wherein and whereby said Board requested this Common Council to consent to and grant permission to the Board of Supervisors of the County of San Diego, State of California, to assume full jurisdiction over, and to prosecute all necessary proceedings for the grading, paving and otherwise improving of DIVISION STREET in said City from the east line of Highland Avenue to a connection with the existing pavement in Main Street, and of HIGHLAND AVENUE in said City from the northerly line of National City to a point 200 feet northerly from the northerly line of National City, insofar as said public ways lie within the City of San Diego, and to assess lands lying within the said City of San Diego, specially benefited by, and to be assessed to pay a portion of the expenses of said work and improvement, said work and improvement to be done and made in connection with work and improvement to be done and made upon HIGHLAND AVENUE in unincorporated territory of the County of San Diego, said work and improvement to be done and made under and pursuant to the provisions of the "County Improvement Act of 1921", and amendments thereto, NOW; THEREFORE,

BE IT RESOLVED by the Common Council of the City of San Diego, as follows:

That this Common Council hereby consents to, and grants permission to the said Board of Supervisors to assume full jurisdiction over, and to prosecute all necessary proceedings for the grading, paving and otherwise improving of DIVISION STREET from the east line of Highland Avenue to a connection with the existing pavement in Main Street, and of HIGHLAND AVENUE from the northerly line of National City to a point 200 feet northerly from the northerly line of National City, insofar as the said public ways lie within the City of San Diego, and to assess lands lying within the said City of San Diego, specially benefited

by and to be assessed to pay a portion of the costs and expenses of the said work and improvement, said work and improvement to be done and made under and pursuant to the provisions of the "County Improvement Act of 1921", and amendments thereto. Passed and adopted by the said Common Council of the said City of San Diego, California, this 16th day of January, 1928, by the following vote,-to-wit: AYES-Councilmen Bruschi, Maire and McMullen NOES-None ABSENT-Councilmen Dowell and Seifert HARRY C. CLARK President of the Common Council of the City of San Diego, California. I HEREBY CERTIFY that the above and foregoing Resolution was passed by the Common Council of the said City of San Diego, at the time and by the vote, above stated. ALLEN H. WRIGHT City Clerk of the City of San Diego, California, and Ex-Officio Clerk of the Common Council of the City of San Diego. (SEAL) By CLARK M. FOOTE, JR., Deputy. RESOLUTION NO. 44277 WHEREAS, a lease was entered into on the 31st day of October, 1927, by and between THE CITY OF SAN DIEGO, as Lessor, and JAMES R. McNEECE, as Lessee, wherein and whereby the said Lessor leased to the Lessee, his heirs and assigns, the lands therein described, with the sole and exclusive right to drill for, produce, extract and take oil, gas, asphaltum and other hydrocarbon substances and water from, and store the same upon said land during the term therein, specified, which said lease is contained in Document No. 214221, on file in the Office of the City Clerk of said City; and WHEREAS, the said James R. McNeece having made application to this Common Council for an extension of ninety (90) days as relates to Pueblo Lot 1324 only, which lot is described in said lease, for the purpose of carrying out the provisions of the lease so entered into, NOW, THEREFORE, BE IT RESOLVED by the Common Council of the City of San Diego, as follows: Said Common Council does hereby grant to said James R. McNeece an extension of time for the purpose as stated and for the commencement of work in the operations and drilling of a well upon saidland for a period of ninety (90) days from the 31st day of January, 1928; provided, however, that the granting of this extension shall not in any way change or modify, or be considered as a waiver of, any of the terms and conditions expressed in said lease, except as to said extension. Passed and adopted by the said Common Council of the said City of San Diego, California, this 16th day of January, 1928, by the following vote, to-wit: AYES-Councilmen Bruschi, Maire and McMullen NOES-None ABSENT-Councilmen Dowell and Seifert HARRY C. CLARK President of the Common Council of the City of San Diego, California. I HEREBY CERTIFY that the above and foregoing Resolution was passed by the Common Council of the said City of San Diego, at the time and by the vote, above stated. ALLEN H. WRIGHT City Clerk of the City of San Diego, California, and Ex-Officio Clerk of the Common Council of the City of San Diego. (SEAL) By CLARK M. FOOTE, JR., Deputy. RESOLUTION NO. 44278 BE IT RESOLVED by theCommon Council of the City of San Diego, as follows: That a majority of the members of the Common Council of the City of San Diego, California, be, and they are hereby authorized and pmpowered to enter into a contract with the Neuner Corporation for the lithographing Airport Bonds, as recommended by the Purchasing Department under Document No. 218270. RESOLUTION NO. 44279

BE IT RESOLVED by the Common Council of the City of San Diego, as follows: That the City Auditor be, and he is hereby authorized to issue to J. R. Alvarez, 620 Third Street, a regular paid license to conduct a Spanish Vaudeville Show at the Germania Hall on the evenings of January 23rd, 24th and 25th, 1928, subject to inspection by the Fire Marshall, Building Inspector and Electrical Enspector.

#### RESOLUTION NO. 44280

BE IT RESOLWED by the Common Council of the City of San Diego, as follows: That the Superintendent of Streets be, and he is hereby-authorized and directed to make the necessary arrangements to assess the property owners in the assessment district for paving Main Street, et al., under Resolution of Intention No. 43496, for the cost of sixinch water main only, the excess cost of the water main to be paid out of funds provided by the City of San Diego.

# RESOLUTION NO. 44281

BE IT RESOLVED by the Common Council of the City of San Diego, as follows: That Mr. J. J. Harrigan be, and he is hereby appointed a Special Police Officer without compensation, as recommended by the Chief of Police in Document No. 218174.

#### RESOLUTION NO. 44282

BE IT RESOLVED by the Common Council of the City of San Diego, as follows: That W. W. Albin be, and he is hereby appointed a Special Police Officer, without compensation, as recommended by the Chief of Police in Document No. 218167.

#### RESOLUTION NO. 44283

BE IT RESOLVED by the Common Council of the City of San Diego, as follows: That W. W. Gibson be, and he is hereby appointed a Special Police <sup>O</sup>fficer, without compansation, as recommended by the Chief of Police in Document No. 218168. R E S O L U T I O N - NO. 44284

BE IT RESOLVED by the Common Council of the City of San Diego, as follows: That the following appointments be, and they are hereby made in the Police Department, as recommended by the Chief of Police in Document No. 218171:-Geo. H. Smith Assistant Machinist

Lloyd E. Miers Clerk in the Bureau of Identification James T. Todd Patrolman All appointments mentioned above are to be effective January 16th, 1928.

RESOLUTION NO. 44285

WHEREAS, it appearing to this Common Council that Lots 1 and 2, Block 7, City Heights Annex No. 1, in the City of San Diego was assessed for taxation by the Assessor of said City of San Diego for the year 1926; and

WHEREAS, it further appearing to this Common Council that the taxes upon said assessment for the year 1926, have not been paid and that the said taxes are now delinquent; and

WHEREAS, it appearing to this Common Council that said property is owned and used wholly for purposes of religious worship by the St. Mark's Episcopal Church, and that said property so owned and used is exempt from taxation under the Constitution of the State of California, and that by reason thereof, said assessment above described is unlawful, NOW, THEREFORE,

BE IT RESOLVED by the Common Council of the City of San Diego, as follows:

That the assessment for the year 1926 levied by the Assessor of the City of San Diego, upon Lots 1 and 2, Block 7, City Heights Annex No. 1, in the City of San Diego, California, be, and the same is hereby cancelled, and the City Tax Collector, City Auditor and City Clerk be, and they are hereby authorized and directed to cancel any record of any delinquency for the year 1926 against said property appearing on the books on file in the respective Offices of said officers herein specified.

I hereby approve the cancellation of the foregoing assessment for the reasons hereinabove stated, this 16th day of January, 1928.

JAS. E. O'KEEFE, City Attorney.

By ARTHUR L. MUNDO, Deputy City Attorney. Passed and adopted by the said Common Council of the said City of San Diego, California, this 16th day of January, 1928, by the following vote, to-wit: AYES-Councilmen Bruschi, Maire and McMullen NOES-None

ABSENT-Councilmen Dowell and Seifert

HARRY C. CLARK

President of the Common Council of the City of San Diego, California. I HEREBY CERTIFY that the above and foregoing Resolution was passed by the Common Council of the said City of San Diego, at the time and by the vote, above stated. ALLEN H. WRIGHT

(SEAL)

City Clerk of the City of San Diego, California, and Ex-Officio Clerk of the Common Council of the City of San Diego. By CLARK M. FOOTE; JR.,

Deputy.

363

RESOLUTION NO. 44286

OVERRULING AND SUSTAINING APPEALS AND MODIFYING DIA-

GRAM AND ASSESSMENT - ORANGE AVENUE AND OTHERS.

BE IT RESOLVED by the Common Council of the City of San Diego, as follows: That the appeal of George Dany, filed in the Office of the City Clerk of said City, January 14, 1928, under Document No. 218282; and the appeal of Alfred Hopkins, filed in the Office of the said City Clerk January 14, 1928, under Document No. 218309; and the appeal of C. G. Mitchell, Hehus & Wellman and others, filed in the Office of said City Clerk, January 14, 1928, under Document No. 218318; and the appeal of Richard Henry, filed in the Office of said City Clerk January 10, 1928, under Document No. 218113; and the appeal of Rose P. Street, filed in the Office of said City Clerk January 13, 1928, under Document No. 218206; and the appeal of Helen R. Edmondson, filed in the Office of said City Clerk, January 13, 1928, under Document No. 218244; and the appeal of Charlotte S. Barkley, filed in the Office of said City Clerk, January 14, 1928, under Document No. 218271; and the appeal of Kate H. Hoover, filed in the Office of said City Clerk January 14, 1928, under Document No. 218281, all from the Superintendent of Streets' Assessment No. 1087, made to cover the costs and expenses of the work doneupon ORANGE AVENUE, 52ND STREET, 49TH STREET, WINONA AVENUE and PUBLIC RIGHTS OF WAY, in said City, under Resolution of Intention No. 40454, adopted by the Common Council, January 31, 1927, be, and the said appeals are, and each of them is, hereby overruled. BE IT FURTHER RESOLVED, that the appeal of R. B. Cobb and Martha F. Cobb, filed in the Office of said City Clerk, January 12, 1928, under Document No. 218183, from the Superintendent of Streets' said Assessment No. 1087, made to cover the costs and expenses of the work herein above described, under Resolution of Intention No. 40454, adopted by the Common Council January 31, 1927, be, and the said appeal is hereby sustained. AND BE IT FURTHER RESOLVED, that the Superintendent of Streets be, and he is hereby ordered and directed to modify and correct the diagram of the property affected and benefited by the work and improvement, as described in Resolution of Intention No. 40454, adopted by the Common Council, January 31, 1927, in the following particulars, to-wit: Change the lot and parcel of land represented on said diagram by Assessment No.145 to conform to the following description, to-wit: The East 40 feet of Lot 1, Block 30, Fairmount Addition;

That Assessment No. 394 shall represent the West 85 feet of Lot 1, Block 30, Fairmount Addition.

AND BE IT FURTHER RESOLVED, that the Superintendent of Streets' said Assessment No. 1087 be, and the same is hereby modified in the following particulars, to-wit:

The amount represented by Assessment No. 145 is changed from \$ 188.74 to \$ 59.60; Assess the lands represented by Assessment No. 394 for the sum of \$ 129.14.

AND BE IT FURTHER RESOLVED, that the said Superintendent of Streets of said City, be, and he is hereby authorized and directed to amend and modify the diagram and original Assessment No. 1087 to conform to the modifications thereof as hereinabove determined.

Passed and adopted by the said Common Council of the said City of San Diego, California, this 16th day of January, 1928, by the following vote, to-wit:

AYES-Councilmen Bruschi, Maire and McMullen NOES-None ABSENT-Councilmen Dowell and Seifert HARRY C. CLARK President of the Common Council of the City of San Diego, California. I HEREBY CERTIFY that the above and foregoing Resolution was passed by the Commonn' Council of the said City of San Diego, at the time and by the-vote, above stated. ALLEN H. WRIGHT City Clerk of the City of San Diego, California, and Ex-Officio (SEAL) Clerk of the Common Council of the City of San Diego. By CLARK M. FOOTE, Jr., Deputy. RESOLUTION NO. 44287 CONFIRMING AMENDED DIAGRAM AND ASSESSMENT - ORANGE AVENUE AND OTHERS. BE IT RESOLVED by the Common Council of the City of San-Diego, as follows: That the Superintendent of Streets' diagram and Assessment No. 1087, made to cover the costs and expenses of the work done upon ORANGE AVENUE, 52ND STREET, 49TH STREET, WINONA AVENUE and PUBLIC RIGHTS OF WAY, in said City, under Resolution of Intention No. 40454, adopted by the Common Council, January 31, 1927, as corrected and modified by Resolution No. 44286, be, and the said diagram and assessment are hereby confirmed and approved as so corrected and modified; and the Superintendent of Streets is hereby authorized and directed to attach his warrant to the said assessment and record and issue the same in the manner and form required by law. RESOLUTION NO. 44288 OVERRULING AND SUSTAINING APPEALS AND MODIFYING DIA-GRAM AND ASSESSMENT - FIR STREET. BE IT RESOLVED by the Common Council of the City of San Diego, as follows: That the appeal of Dora Livingston, filed in the Office of the City Clerk, January 11, 1928, under Document No.218163, from the Superintendent of Streets' Assessment No. 1088, made to cover the costs and expenses of the work done upon FIR STREET, in said City, under Resolution of Intention No. 42193, adopted by the Common Council, July 5, 1927, be, and the said appeal is hereby overruled. BE IT FURTHER RESOLVED, that the appeal of Frank G. Forward, filed in the office of said City Clerk, January 9, 1928, under Document No. 218026, from the Superintendent of Streets! Assessment No. 1088 for the above mentioned work, be, and the said appeal is hereby sustained; AND BE IT FURTHER RESOLVED, that the Superintendent of Streets be, and he is hereby ordered and directed to modify and correct the diagram of the property affected and benefited by the work and improvement, as described in Resolution of Intention No. 42193, adopted by the Common Council, July 5, 1927, in the following particulars, to-wit: Change the lot and parcel of land represented on said diagram by Assessment No. 41 to conform to the following description, to-wit: The East 55 feet of Lot 1, Block 44, Seaman & Choate's Addition, inclusive of a portion of Fir Street closed on the north; Change the lot and parcel of land represented on said diagram by Assessment No. 42 to conform to the following description, to-wit: The East 55 feet of the North 20 feet of Lot 2, Block 44, Seaman & Choate's Addition; That Assessment No. 154 shall represent -The West 45 feet of Lot 1, Block 44, Seaman & Choate's Addition, including a portion of Fir Street on the north and 29th Street on the west, both closed; That Assessment No. 155 shall represent -The West 45 feet of the North 20 feet of Lot 2, Block 44, Seaman & Choate's Addition, including a portion of 29th Street on the west, closed. AND BE IT FURTHER RESOLVED, that the Superintendent of Streets' said Assessment No. 1088, be, and the same is hereby modified in the following particulars, to-wit: The amount represented by Assessment No. 41 is changed from \$ 557.17 to \$ 278.58; The amount represented by Assessment No. 42 is changed from \$ 20.42 to \$ 10.21; Assess the lands represented by Assessment No. 154 for the sum of \$ 278.59; Assess the lands represented by Assessment No. 155 for the sum of \$ 10.21. AND BE IT FURTHER RESOLVED that the said Superintendent of Streets of said City, be, and he is hereby authorized and directed to amend and modify the diagram and original Assessment No. 1088 to conform to the modifications thereof as hereinabove determined. Passed and adopted by the said Common Council of the said City of San Diego. California, this 16th day of January, 1928, by the following vote, to-wit: AYES-Councilmen Bruschi, Maire and McMullen NOES-None ABSENT-Councilmen Dowell and Seifert HARRY C. CLARK President of the Common Council of the City of San Diego, California. I HEREBY CERTIFY that the above and foregoing Resolution was passed by the Common Council of the said City of San Diego, at the time and by the vote, above stated. ALLEN H. WRIGHT City Clerk of the City of San Diego, California, and Ex-Officio (SEAL) Clerk of the Common Council of the City of San Diego. By CLARK M. FOOTE, JR., Deputy. RESOLUTION NO. 44289 CONFIRMING AMENDED DIAGRAM AND ASSESSMENT - FIR STREET. BE IT RESOLVED by the Common Council of the City of San Diego, as follows: That the Superintendent of Streets' diagram and Assessment No. 1088, made to cover the costs and expenses of the work done upon FIR STREET, in said City, under Resolution of Intention No. 42193, adopted by the Common Council, July 5, 1927, as corrected and modified by Resolution No. 44288, be, and the said diagram and assessment are hereby confirmed and approved as so corrected and modified; And the Superintendent of Streets is hereby authorized and directed to attach his warrant to the said assessment and record and issue the same in the manner and form required by law. ٦

364

I HEREBY CERTIFY that the above and foregoing is a full, true and correct copy of Resolutions Nos. 44231, 44232, 44233, 44234, 44235, 44236, 44237, 44238, 44239, 44240, 44241, 44242, 44243, 44244, 44245, 44246, 44247, 44248, 44249, 44250, 44251, 44252, 44253, 44254, 44255, 44256, 44257, 44258, 44259, 44260, 44261, 44262, 44263, 44264, 44265, 44266, 44267, 44268, 44269, 44270, 44271, 44272, 44273, 44274, 44275, 44276, 44277, 44278, 44279, 44280, 44281, 44282, 44283, 44284, 44285, 44286, 44287, 44288, 44289, of the Resolutions of the City of San Diego, California, as adopted by the Common Council of said City on the 16th, day of January, 1928.

ALLEN. H. WRIGHT City Clerk of the City of San Diego, California. Kelen M. Willig Deputy.

# RESOLUTION NO. 44290

BE IT RESOLVED, by the Common Council of the City of San Diego, as follows:

That the proposed assessment of the total amount of the costs and expenses of the work or improvement of furnishing electric current for the lighting of WEST ATLANTIC STREET, between the northwesterly curb line of Harasthy Street and the southeasterly line of Witherby Street; of HARASTHY STREET, between the southwesterly line of California Street and the northeasterly line of West Atlantic Street; and of HANCOCK Street, between the southeasterly line of Harasthy Street and the northwesterly curb line of Emory Street, in the City of San Diego, California, together with the maintenance of the posts, wires, conduits and lamps on said West Atlantic Street, Harasthy Street and Hancock Street, between the points above mentioned, made and filed with the Clerk of said Common Council by the City Engineer of said City of San Diego, and which said proposed assessment is contained in the document entitled: "Engineer's Report for Five Points Lighting District No. 2", filed December 19, 1927, in the Office of said City Clerk, be, and the same is hereby confirmed.

AND BE IT FURTHÉR RÉSOLVED, that the report of said City Engineer, heretofore made and filed with the Clerk of said Common Council, being contained in said document hereinabove referred to, be, and the same hereby is adopted as a whole.

#### RESOLUTION NO. 44291

BE IT RESOLVED, by the Common Council of the City of San Diego, as follows:

That the proposed assessment of the total amount of the costs and expenses of the work or improvement of furnishing electric current for the lighting of VOLTAIRE STREET; be-tween the northwesterly curb line of Froude Street and the southeasterly curb line of Abbott Street, in the City of San Diego, California, together with the maintenance of the posts, wires, conduits and lamps on said Voltaire Street, between the points above mentioned, made and filed with the Clerk of said Common Council by the City Engineer of said City of San Diego, and which said proposed assessment is contained in the document entitled: "Engineer's Report for Voltaire Street Lighting District No. 1", filed December 19, 1927, in the Office of said City Clerk, be, and the same is hereby confirmed. AND BE IT FURTHER RESOLVED, that the report of said City Engineer, heretofore made

and filed with the Clerk of said Common Council, being contained in said Document hereinabove referred to, be, and the same is adopted as a whole.

#### RESOLUTION NO. 44292

BE IT RESOLVED, by the Common Council of the City of San Diego, as follows:

That the plans, drawings, typical cross-sections and specifications for the grading, paving and otherwise improving of the ALLEY IN BLOCK 12, CITY HEIGHTS ANNEX NO. 2, between the south line of Myrtle Avenue and the north line of Thorn Street; of MYRTLE AVENUE, between the east line of 45th Street and the west line of Chamoune Avenue; and of THORN STREET, between the east line of 45th Street and the west line of Chamoune Avenue, in the City of San Diego, California, as prepared by the City Engineer of said City, and filed in the Office of the City Clerk of said City, December 17, 1927, under Document No. 216837, be, and the same are hereby approved and adopted as the Official plans, drawings, typical cross-sections and specifications for doing the said work and making said improvement.

AND BE IT FURTHER RESOLVED, that that certain plat No. 1154, showing the exterior boundaries of the district of lands in said City to be included in the assessment for the improvement of said Alley, Avenue and Street, within the limits above mentioned, be, and the same is hereby approved; and the City Clerk of said City is hereby directed to file said plat in the Office of the City Engineer of said City.

BE IT RESOLVED, by the Common Council of the City of San Diego, as follows: That the plans, drawings, typical cross-sections and specifications for the grading and paving of the ALLEY IN BLOCK 117, UNIVERSITY HEIGHTS, between the east line of Ohio Street and the west line of Illinois Street, in the City of San Diego, California, as prepared by the City Engineer of said City, and filed in the Office of the City Clerk of said City, December 31, 1927, under DocumentNo. 217472, be, and the same are hereby approved and adopted as the Official plans, drawings, typical cross-sections and specifications for doing the said work and making said improvement.

AND BE IT FURTHER REBOLVED, that that certain plat No. 1198, showing the exterior boundaries of the district of lands in said City to be included in the assessment for said improvement, within the limits above mentioned, be, and the same is hereby approved; and the City Clerk of said City is hereby directed to file said plat in the Office of the City Engineer of said City.

# RESOLUTION NO. 44294

,

BE IT RESOLVED, by the Common Council of the City of San Diego, as follows:

That the plans, drawings, typical cross-sections and specifications for the paving and otherwise improving of ARIZONA STREET, between the north line of El Cajon Avenue and the south line of Adams Avenue, in the City of San Diego, California, as prepared by the City En gineer of said City and filed in the Office of the City Clerk of said City, December 17, 1927, 1 under Document No. 216835, be, and the same are hereby approved and adopted as the Official plans, drawings, typical cross-sections and specifications for doing the said work and making said improvement.

AND BE IT FURTHER RESOLVED, that that certain Plat No. 1184, showing the exterior boundaries of the district of lands in said City to be included in the assessment for the improvement of said Arizona Street, within the limits above mentioned, be, and the same is hereby approved; and the City Clerk of said City is hereby directed to file said plat in the Office of the City Engineer of said City.

#### RESOLUTION NO. 44295

366

BE IT RESOLVED, by the Common Council of the City of San Diego, as follows: That the plans, drawings, typical cross-sections and specifications for the paving and sidewalking of COPELAND AVENUE, between the south line of Meade Avenue and the north line of El Cajon Avenue, in the City of San Diego, California, as prepared by the City Engineer of said City, and filed in the Office of the City Clerk of said City, December 24, 1927, under Document No. 217102, be, and the same are hereby approved and adopted as the Official plans, drawings, typical cross-sections and specifications for doing the said work and making said improvement.

AND BE IT FURTHER RESOLVED, that that certain plat No. 1076, showing the exterior boundaries of the district of lands in said City to be included in the assessment for the improvement of said Copeland Avenue, within the limits above mentioned, be, and the same is hereby approved; and the City Clerk of said City is hereby directed to file said plat in the Office of the City Engineer of said City.

#### RESOLUTION NO. 44296

BE IT RESOLVED, by the Common Council of the City of San Diego, as follows: That the plans, drawings, typical cross-sections and specifications for the paving and otherwise improving of 17TH STREET, between the south line of Broadway and the south line of E Street, in the City of San Diego, California, as prepared by the City Engineer of said City, and filed in the Office of the City Clerk of said City, December 24, 1927, under Document No. 217103, be, and the same are hereby approved and adopted as the Official plans, drawings, typical cross-sections and specifications for doing the said work and making said improvement.

AND BE IT FURTHER RESOLVED, that that certain plat No. 1080, showing the exterior boundaries of the district of lands in said City to be included in the assessment for the improvement of said 17th Street, within the limits above mentioned, be, and the same is hereby approved; and the City Clerk of said City is hereby directed to file said plat in the Office of the Gity Engineer of said City.

#### RESOLUTION OR AWARD NO. 44297

BOUNDARY STREET, 33RD STREET; DWIGHT STREET, FELTON STREET, MYRTLE AVENUE, WIGHTMAN STREET, LANDIS STREET, UPAS STREET, GREGORY STREET, THORN STREET, MCKINLEY STREET, NILE STREET, VANCOUVER AVENUE, BOWDITEH PLACE, COOPER AVENUE, HALLER STREET, REDWOOD STREET, QUINCE STREET, OLIVE STREET, WABASH AVENUE, ALLEYS IN BLOCKS 57, 58, 60 AND 61, PARK VILLAS, ALLEY IN BLOCK D, ALTA-DENA, ALLEYS IN BLOCKS 2, 3, 4, 5, 6, 7, 14, 15, 16, 17, 18, 19, 20, 21 AND 22, AS SHOWN ON THE AMENDED MAP OF

CITY HEIGHTS, PUBLIC RIGHTS-OF-WAY AND UNNAMED PUBLIC WAYS.

RESOLVED, that the Common Council of the City of San Diego, California, having in open session on the 16th day of January, 1928, opened, examined and publicly declared all sealed proposals or bids for the following work to be done and improvement to be made in said City, to-wit:

All the Street work and improvement described in Resolution of Intention No. 43638, adopted by the Common Council, November 21, 1927, and on file in the Office of the City Clerk of said City, for the grading, paving and otherwise improving of BOUNDARY STREET, 33RD STREET, DWIGHT STREET, FELTON STREET, MYRTLE AVENUE, WIGHTMAN STREET, LANDIS STREET, UPAS STREET, GREGORY STREET, THORN STREET, MCKINLEY STREET, NIEE STREET, VANCOUVER AVENUE, BOWDITCH PLACE, COOPER AVENUE, HALLER STREET, REDWOOD STREET, QUINCE STREET, OLIVE STREET, WABASH AVENUE, ALLEYS IN BLOCKS 57, 58, 60 AND 61, PARK VILLAS, ALLEY IN BLOCK D? ALTADENA? ALLEYS IN BLOCKS 2, 3, 4, 5, 6, 7, 14, 15, 16, 17, 18, 19, 20, 21 AND 22, AS SHOWN ON THE AMENDED MAP OF CITY HEIGHTS, PUBLIC RIGHTS-OF-WAY AND UNNAMED PUBLIC WAYS, in said City, within the limits and as particularly described in said Resolution of Intention.

For a particular description of the work reference is hereby made to said Resolution of Intention.

The costs and expenses of said work and improvement are to be assessed upon the district which is more particularly described in said Resolution of Intention.

The said Common Council determined that serial bonds extending over a period of nine years from the second day of January next succeeding the fifteenth day of the next November following their date, bearing interest at the rate of seven per cent. per annum, shall be issued to represent assessments of twenty-five dollars or more for the expenses of said work and improvement, as provided by the Improvement Act of 1911, and amendments thereto. For further particulars, reference is hereby made to said Resolution of Intention. Said Common Council hereby rejects all of said proposals or bids, except the next

herein mentioned, and hereby awards the contract for said work or improvement to the lowest, regular, responsible bidder, to-wit: To R. H. DOWNER at the prices named in his bid, for said work, on file in the Office of the Clerk of said City of San Diego, to-wit: Excavation, per cubic yard, \$ 0.90 Embankment, per cubic yd., \$ 0.10 Concrete pavement, per square foot, \$ 0.187 Asphalt pavement, per square foot, \$ 0.189 Sidewalk, per square foot, \$ 0.175 Curb, per-lineal foot, \$ 0.65 Water services, EACH, \$ 22.00 Fire hydrants with connection to main, EACH, \$ 160.00 Four-inch sewer laterals, EACH, \$ 28.00 Six-inch sewer laterals, EACH, \$ 28.00 Six-inch sewer main, laid, per lineal foot, \$ 1.48 Eight-inch sewer main, laid, per lineal foot, \$ 1.48 Manholes, EACH, \$ 85.00 Dropmanholes, EACH, \$ 90.00 Double dropmanholes, EACH, \$ 95.00 Dead ends, EACH, \$ 10.00 Guard fence, installed, per lineal foot, \$ 1.50 Six-inch water main, with all appurtenances, laid, per lin. ft. \$ 1.45 Four-inch water main, with all appurtenances, laid, per. lin. ft. \$ 1.25 24" R.C. pipe storm drain, M.S., laid, per lineal foot, \$ 3.40 36" R.C. pipe storm drain, M.S., laid per lineal foot, \$ 6.60 33" R.C. pipe storm drain, M.S., laid, per lineal foot, \$ 5.50 27" R.C. pipe storm drain, M.S., laid, per lineal foot, \$ 4.80 18" R.C. pipe culvert, M.S., laid, per lineal foot, \$ 3.25

Type G curb inlets, EACH, \$ 120.00 Type A storm drain cleanouts, EACh, \$ 120.00 10' type A2 curb inlets, EACH, \$ 130.00

Type B2 10' curb inlets, EACH, \$ 130.00 Type A2 20' curb inlets, EACH, \$ 130.00 24" R.C. pipe culvert, M.S., laid, per lineal foot, \$ 3.40 The City Clerk of said City is hereby directed to cause a notice of this award to be published twice in the Evening Tribune, a daily newspaper published and circulated in said. City, and hereby designated for that purpose by said Common Council.

Passed and adopted by the said Common Council of the said City of San Diego, California, this 24th day of January, 1928, by-the following vote, towwit: AYES-Councilmen Bruschi, Maire and McMullen NOES-None

ABSENT-Councilmen Dowell and Seifert

HARRY C. CLARK President of the Common Council of the City of San Diego, California. I HEREBY CERTIFY that the above and foregoing Resolution of Award was passed by the Common Council of the said City of San Diego, at the time and by the vote above stated. ALLEN H. WRIGHT

City Clerk of the City of San Diego, California, and Ex-Officio Clerk of the Common Council of the City of San Diego. By CLARK M. FOOTE; JR.,

(SEAL)

Deputy.

#### RESOLUTION OF AWARD NO. 44298 38TH STREET.

RESOLVED, that the Common Council of the City of San Diego, California, having in open session on the 16th day of January, 1928, opened, examined and publicly declared all sealed proposals or bids for the following work to be done and improvement to be made

in said City, to-wit: All the Street work and improvement described in Resolution of Intention No.43587 adopted by the Common Council, November 14, 1927, and on file in the Office of the City Clerk of said City, for the paving and otherwise improving of 38TH STREET, in said City, within the limits and as particularly described in said Resolution of Intention.

For a particular description of the work reference is hereby made to said Resolution of Intention.

The costs and expenses of said work and improvement are to be assessed upon the district which is more particularly described in said Resolution of Intention.

The said Common Council determined that serial bonds extending over a period of nine years from the second day of January next succeeding the fifteenth day of the next November following their date, bearing interest at the rate of seven per cent. per annum, shall be issued to represent assessment of twenty-five dollars or more for the expenses of said work and improvement, as provided by the Improvement Act of 1911, and amendments thereto.

For further particulars, reference is hereby made to said Resolution of Intention. Said Common Council hereby rejects all of said proposals or bids, except the next herein mentioned, and hereby awards the contract for said work or improvement to the lowest, regular, responsible bidder, to-wit: To G. R. DALEY at the prices named in his bid, for said work, on file in the Office of the Clerk of said City of San Diego, to-wit:

Pavement, per square foot, \$ 0.164

Sidewalk, per square foot, \$ 0.19

Curb, per lineal foot, \$ 0.60 Water services, EACH, \$ 18.00

Six-inch water main with all appurtenances, laid, per lineal foot, \$ 1.30 Two-inch water main with all appurtenances, laid, per lineal foot, \$ 1.00 Fire hydrants with connection to main, EACH, \$ 140.00

The City Clerk of said City is hereby directed to cause a notice of this award to be published twice in the Evening Tribune, a daily newspaper published and circulated in said City, and hereby designated for that purpose by said Common Council.

Passed and adopted by the said Common Council of the said City of San Diego, California, this 24th day of January, 1928, by the following vote, to-wit: AYES-Councilmen Bruschi, Maire, and McMullen NOES-None

ABSENT-Councilmen Dowell and Seifert

HARRY C. CLARK

President of the Common Council of the City of San Diego, California. I HEREBY CERTIFY that the above and foregoing Resolution of Award was passed by

the Common Council of the said City of San-Diego, at the time and by the vote above stated. ALLEN H. WRIGHT City Clerk of the City of San Diego, California, and Ex-Officio Clerk of the Common Council of the City of San Diego. By CLARK M. FOOTE, JR., Deputy.

#### RESOLUTION NO. 44299

BE IT RESOLVED by the Common Council of the City of San Diego, as follows: That the appeal of Mary Drury filed in the Office of the City Clerk, January 20th, 1928, under Document No. 218514, and the appeal of G. L. Wilson filed in the Office of the City Clerk, January 21st, 1928, Document No. 218563, from the Superintendent of Streets' Assessment No. 1093, made to cover the costs and expenses of the work done upon the Alley in Block 61, Amended Map of City Heights, under Resolution of Intention No. 41890, adopted by the Common Council, June 6th, 1927, be, and the said appeals are hereby overruled. And the Superintendent of Streets' said Assessment No. 1093, is hereby confirmed

and approved, and the Superintendent of Streets of said City is hereby authorized and directed to attach his warrant thereto and record and issue the same in the manner and form provided by law.

# **RESOLUTION ORDERING WORK NO. 44300**

MARINE STREET, SEA LANE, VISTA DEL MAR AVENUE, MONTE BISTA AVENUE, OLIVETAS AVENUE AND CUVIER STREET.

RESOLVED, by the Common Council of the City of San Diego, California, that the public interest and convenience require the work hereinafter described to be done, and therefore the said Common Council hereby orders the following work to be done and improvement to be made in said City, to-wit:

(SEAL)

All the Street work and improvement described in Resolution of Intention No.43782, adopted by the Common Council, December 5, 1927, and on file in the Office of the City Clerk of said City, for the grading, paving and otherwise improving of MARINE STREET, SEA LANE, VISTA DEL MAR AVENUE, MONTE VISTA AVENUE, OLIVETAS AVENUE and CUVIER STREET, in said City, within the limits and as particul**a**rly described in said Resolution of Intention.

For a particular description of the work reference is hereby made to said Resolution of Intention.

The costs and expenses of said work and improvement are to be assessed upon the district which is more particularly described in said Resolution of Intention.

The said Common Council determined that serial bonds extending over a period of nine years from the second day of January nextsucceeding the fifteenth day of the next November following their date, bearing interest at the rate of seven per cent. per annum, shall be issued to represent assessments of twenty-five dollars or more for the expenses of said work and improvement, as provided by the Improvement Act of 1911, and amendments thereto.

For further particulars, reference is hereby made to said Resolution of Intention. The City Clerk of said City is hereby directed to post conspicuously for five (5) days, on or near the Council chamber door of the said Common Council, in the manner and form required by law, a notice with specifications inviting sealed proposals or bids for doing the work ordered; and said Clerk is hereby directed to publish twice in the Evening <sup>T</sup>ribune, a daily newspaper published and circulated in said City, and hereby designated for that purpose by said Common Council a notice inviting such proposals for doing the said work, and referring to the specifications posted or on file.

Passed and adopted by the Common Council of the said City of San Diego, California, this 24th day of January, 1928, by the following vote, to-wit: AYES-Councilmen Bruschi, Maire and McMullen NOES-None

ABSENT-Councilmen Dowell and Seifert

(SEAL)

HARRY C. CLARK

President of the Common Council of the City of San Diego, California. I HEREBY CERTIFY that the above and foregoing Resolution Ordering Work was passed by theCommon Council of the said City of San Diego, at the time and by the vote above stated. ALLEN H. WRIGHT

City Clerk of the City of San Diego, California, and Ex-Officio Clerk of the Common Council of the City of San Diego.

By CLARK M. FOOTE, JR.,

Deputy.

#### RESOLUTION ORDERING WORK NO. 44301 ARIZONA STREET.

RESOLVED, by the Common Council of the City of San Diego, California, that the public interest and convenience require the work hereinafter described to be done, and therefore the said Common Council hereby orders the following work to be done and improvement to be made in said City, to-wit:

All the Street work and improvement described in Resolution of Intention No.43786 adopted by the Common Council, December 5, 1927, and on file in the Office of the City Clerk of said City, for the paving and otherwise improving of ARIZONA STREET, in said City, within the limits and as particularly described in said Resolution of Intention.

For a particular description of the work reference is hereby made to said Resolution of Intention.

The costs and expenses of said work and improvement are to be assessed upon the district which is more particularly described in said Resolution of Intention.

The said Common Council determined that serial bonds extending over a period of nine years from the second day of January next succeeding the fifteenth day of the next November following their date, bearing interest at the rate of seven per cent. per annum, shall be issued to represent assessments of twenty-five dollars or more for the expenses of said work and improvement, as provided by the Improvement Act of 1911, and amendments thereto.

For further particulars, reference is hereby made to said Resolution of Intention. The City Cherk of said City is hereby directed to post conspicuously for five (5)

days, on or near the Council chamber door of the said Common Council, in the manner and form required by law, a notice with specifications inviting sealed proposals or bids for doing the work ordered; and said Clerk is hereby directed to publish twice in The Evening Tribune, a daily newspaper published and circulated in said City, and hereby designated for that purpose by said Common Council a notice inviting such proposals for doing the said work, and referring to the specifications posted or on file.

Passed and adopted by the Common Council of the said City of San Diego, California, this 24th day of January, 1928, by the following vote, to-wit: ALES-Councilmen Bruschi, Maire and McMullen NOES-None ABSENT-Councilmen Dowell and Seifert HARRY C. CLARK President of the Common Council of the City of San Diego, California. I HEREBY CERTIFY that the above and foregoing Resolution Ordering Work was passed by the Common Council of the said City of San Diego, at the time and by the vote above stated ALLEN H. WRIGHT City Clerk of the City of San Diego, California, and Ex-Officio Clerk of the Common Council of the City of San Diego. (SEAL) By CLARK M. FOOTE, JR., Deputy. **RESOLUTION ORDERING WORK NO. 44302** MYRTLE AVENUE RESOLVED, by the Common Council of the City of San Diego, California, that the pub-- - - lic interest and convenience require the work hereinafter described to be done, and therefore the said Common Council hereby orders the following work to be done and improvement to be made in saidCity, to-wit: All the Street work described in Resolution of Intention No. 43784, adopted by the Common Council, December 5, 1927, and on file in the Office of the City Clerk of said City, for the grading, paving and construction of sidewalks, and curbs in MYRTLE AVENUE, in said City, within the limits and as particularly described in said Resolution of Intention. For a particular description of the work reference is hereby made to said Resolution of Intention.

The costs and expenses of said work and improvement are to be assessed upon the district which is more particularly described in said Resolution of Intention.

The said Common Council determined that serial bonds extending over a period of nine years from the second day of January next succeeding the fifteenth day of the next November following their date, bearing interest at the rate of seven per cent. per annum, shall be issued to represent assessments of twenty-five dollars or more for the expenses of said work and improvement, as provided by the Improvement Act of 1911, and amendments thereto.

For further particulars, reference is hereby made to said Resolution of Intention. The City Clerk of said City is hereby directed to post conspicuously for five (5) days, on or near the Council chamber door of the said Common Council, in the manner and form required by law, a notice with specifications inviting sealed proposals or bids for doing the work ordered; and said Clerk is hereby directed to publish twice in the Evening Tribune, a daily newspaper published and circulated in said City, and hereby designated for that purpose by said Common Council a notice inviting such proposals for doing the said work, and referring to the specifications posted or on file.

Passed and adopted by the Common Council of the said City of San Diego, California, this 24th day of January, 1928, by the following vote, to-wit: AYES-Councilmen Bruschi, Maire and McMullen NOES-None

ABSENT-Councilmen Dowell and Seifert

HARRY C. CLARK President of the Common Council of the City of San Diego, California. I HEREBY CERTIFY that the above and foregoing Resolution Ordering Work was passed by the Common Council of the said City of San Diego, at the time and by the vote above stated. ALLEN H. WRIGHT

City Clerk of the City of San Diego, California, and Ex-Officio Clerk of the Common Council of the City of San Diego. By CLARK M. FOOTE, JR.,

(SEAL)

(SEAL)

### RESOLUTION ORDERING WORK NO. 44303 49TH STREET.

RESOLVED, by theCommon Council of the City of San Diego, California, that the public interest and convenience require the work hereinafter described to be done, and therefore the said Common Council hereby orders the following work to be done and improvement to be made in said City, to-wit:

All the Street work and improvement described in Resolution of Intention No.43717, adopted by the Common Council, November 28, 1927, and on file in the Office of the City Clerk of said City, for the grading and otherwise improving of 49TH STREET, in said City, within the limits and as particularly described in said Resolution of Intention.

For a particular description of the work reference is hereby made to said Resolution of Intention.

The costs and expenses of said work and improvement are to be assessed upon the district which is more particularly described in said Resolution of Intention.

The said Common Council determined that serial bonds extending over a period of nine years from the second day of January next succeeding the fifteenth day of the next November following their date, bearing interest at the rate of seven per cent. per annum, shall be issued to represent assessments of twenty-five dollars or more for the expenses of sais work and improvement, as provided by the Improvement Act of 1911, and amendments thereto.

For further particulars, reference is hereby made to said Resolution of Intention. TheCity Clerk of said City is hereby directed to post conspicuously for five (5) days, on or near the Council chamber door of the said Common Council, in the manner and form required by law, a notice with specifications inviting sealed proposals or bids for doing the work ordered; and said Clerk is hereby directed to publish twice in the Evening Tribune, a daily newspaper published and circulated in said City, and hereby designated for that purpose by said Common Council a notice inviting such proposals for doing the said work, and referring to the specifications posted or on file.

Passed and adopted by the Common Council of the said City of San Diego, California, this 24th day of January, 1928, by the following vote, to-wit: AYES-Councilmen Bruschi, Maire and McMullen NOES-None

ABSENT-Councilmen Dowell and Seifert

HARRY C. CLARK

Deputy.

President of the Common Council of the City of San Diego, California. I HEREBY CERTIFY that the above and foregoing Resolution Ordering Work was passed by the Common Council of the said City of San Diego, at the time and by the vote above stated. ALLEN H. WRIGHT

> City Clerk of the City of San Diego, California, and Ex-Officio Clerk of the Common Council of the City of San Diego. By CLARK M. FOOTE, JR., Deputy.

# RESOLUTION OF INTENTION NO. 44304

# ALLEY IN BLOCK 117, UNIVERSITY HEIGHTS.

RESOLVED, that it is the intention of the Common Council of the City of San Diego, California, to order the following work to be done and improvement to be made in said City, to-wit:

That the east-and-west ALLEY IN BLOCK 117, UNIVERSITY HEIGHTS, in said City, between the east line of Ohio Street and the west line of Illinois Street, be graded, and paved with a Portland cement concrete pavement.

All of the said work hereinbefore generally described shall be constructed in the manner, at the locations, within the limits, of the materials, and of the dimensions as shown upon and in accordance with the plans, profiles, drawings, typical cross-sections and specifications therefor contained in Document No. 217472, on file in the Office of the City Clerk of said City, and copies of which are on file in the Office of the City Engineer of said City, and by this reference thereto all said plans, profiles, drawings, typical cross-sections and specifications are made a part hereof.

The said Common Council hereby determines and declares that serial bonds shall be issued to represent each assessment of twenty-five dollars or more remaining unpaid after the full expiration of thirty days from the date of the warrant, to represent the expenses of said work and improvement. Said serial bonds shall extend over a period of nine years from the second day of January next succeeding the fifteenth day of the next November following their date, and an even annual proportion of the principal sum thereof shall be payable the second s

by coupon on the second day of January every year after the fifteenth day of the next November following their date until the whole is paid. Said bonds shall bear interest at the rate of seven per cent. per annum, interest payable semi-annually by coupon, on all sums unpaid until the whole of said principal and interest are paid. Said bonds shall be issued and the principal and interest thereof shall be paid under and in pursuance of the Improvement Act of 1911, and amendments thereto.

That the contemplated work and improvement hereinbefore mentioned is in the opinion of said Common Council of more than local and ordinary public benefit, and the expenses of such work and improvement are made chargeable upon the district hereinafter described, and said Common Council does hereby declare said district to be the district benefited by said work and improvement, and to be assessed to pay the costs and expenses thereof. Said district is described as follows, to-wit: All that real property in the said City of San Diego included within the exterior boundary lines of said district, as shown upon that certain plat No. 1198, indicating the exterior boundary lines of such district, which plat, approved by theCommon Council, is on file in the Office of the City Engineer of said City; excepting therefrom all public streets, roads, alleys, avenues and highways. Reference is hereby made to said plat for a particular description of such district.

NOTICE IS HEREBY GIVEN, that on Monday, the 20th day of February, 1928, at 10:00 o'clock A.M., in the Council Chamber of the City Hall of said The City of San Diego, any and all persons having any objections to the proposed work or improvement may appear before said Common Council and show cause why said proposed improvement should not be carried out in accordance with this Resolution.

That the Clerk of said City be, and he is hereby directed to cause this Resolution of Intention to be published twice in the Evening Tribune, a daily newspaper published and circulated in said City, and hereby designated for that purpose by the Common Council.

That the Street Superintendent of said City shall, after the adoption of this Resolution of Intention, cause to be conspicuously posted along the line of said contemplated work or improvement, at not more than three hundred feet in distance apart, but not less than three in all, notices of the passage of this Resolution of Intention, and when the work to be done is only upon an entire crossing or intersection, or any part thereof, he shall cause such notices to be conspicuously posted in front of each quarter block or irregular block liable to be assessed, and when thework is chargeable upon a district, he shall cause such notices to be conspicuously posted upon all open Streets within such district at not more than three hundred feet in distance apart on each Street so posted; all in the time, form and manner required by law; and thereupon said Superintendent of Streets shall cause to be filed in theOffice of the City Clerk of said City, an affidavit showing the posting of said notices of improvement.

The Common Council does not deem it advisable that the Clerk mail copies of the Notice of Improvement to owners or reputed owners, and he is not required to mail the same.

All of the herein proposed work shall be done in pursuance of an Act of the Legislature of the State of California, designated as the "Improvement Act of 1911," approved April 7, 1911, and amendments thereto.

Passed and adopted by the said Common Council of the said City of San Diego, California, this 24th day of January, 1928, by the following vote, to-wit: AYES-Councilmen Bruschi, Maire and McMullen NOES-None

ABSENT-Councilmen Dowell and Seifert

#### HARRY C. CLARK

President of the Common Council of the City of San Diego, California. I HEREBY CERTIFY that the above and foregoing Resolution of Intention was passed by the Common Council of the said City of San Diego, at the time and by the vote above stated. ALLEN H. WRIGHT City Clerk of the City of San Diego, California, and Ex-Officio Clerk of the Common Council of the City of San Diego.

By CLARK M. FOOTE, JR.,

Deputy.

RESOLUTION OF INTENTION NO. 44305 ALLEY IN BLOCK 12, CITY HEIGHTS ANNEX NO. 2, MYRTLE

AVENUE AND THORN STREET.

RESOLVED, that it is the intention of the Common Council of theCity of San Diego, California, to order the following work to be done and improvement to be made in said City, to-wit:

That the ALLEY IN BLOCK 12, CITY HEIGHTS ANNEX NO. 2, in said City, between the south line of Myrtle Avenue and the north line of Thorn Street, be graded, and paved with a Portland cement concrete pavement, and that cement concrete sewer laterals and appurtenances, cast iron water main, connections, fittings and appurtenances, cast iron gate valve, valve box and cover, and copper water service connections and appurtenances be constructed therein;

That a cast iron water main, connections, fittings and appurtenances, cast iron gate valve, valve box and cover, and cast iron fire hydrant, connections, fittings and appurtenances be constructed in portions of MYRTLE AVENUE, in said City, between the east line of 45th Street and the west line of Chamoune Avenue;

That a cast iron water main, connections, fittings and appurtenances, and cast iron gate valve, valve box and cover be constructed in portions of THORN STREET, in said City, be tween the east line of 45th Street and the west line of Chamoune Avenue.

All of the said work hereinbefore generally described shall be constructed in the manner, at the locations, within the limits, of the materials, and of the dimensions as shown upon and in accordance with the plans, profiles, drawings, typical cross-sections and specifications therefor contained in Document No. 216837, on file in the Office of the City Clerk of said City, and copies of which are on file in the Office of the City Engineer of said City, and by this reference thereto all said plans, profiles, drawings, typical cross-sections and specifications are made a part hereof.

The said Common Council hereby determines and declares that serial bonds shall be issued to represent each assessment of twenty-five dollars or more remaining unpaid after the full expiration of thirty days from the date of the warrant, to represent the expenses of said work and improvement. Said serial bonds shall extend over a period of nine years from the second day of January next succeeding the fifteenth day of the next November following their date, and an even annual proportion of theprincipal sum thereof shall be payable by coupon on the second day of January every year after the fifteenth day of the next November following their date until the whole is paid. Said bonds shall bear interest at the rate of seven per cent. per annum, interest payable semi-annually by coupon, on all sums unpaid until the whole of said principal and interest are paid. Said bonds shall be issued and the principal and interest thereof shall be paid under and in pursuance of the Improvement Act of 1911, and amendments thereto.

That the contemplated work and improvement hereinbefore mentioned is in the opinion of said Common Council of more than local and ordinary public benefit, and the expenses of such work and improvement are made chargeable upon the district hereinafter described, and said Common Council does hereby declare said district to be the district benefited by said work and improvement, and to be assessed to pay the costs and expenses thereof. Said district is described as follows, to-wit: All that real property in the said City of San Diego included within the exterior boundary lines of said district, as shown upon that certain plat No. 1154, indicating the exterior boundary lines of such district, which plat, approved by the Common Council, is on file in the Office of the City Engineer of said City; excepting therefrom all public streets, roads, alleys, avenues and highways. Reference is hereby made to said plat for a particular description of such district.

and the first state of the

NOTICE IS HEREBY GIVEN, that on Monday, the 20th day of February, 1928, at 10:00 o'clock A.M., in the Council Chamber of the City Hall of said the City of San Diego, any and all persons having any objections to the proposed work or improvement may appear before said Common Council and show cause why said proposed improvement should not be carried out in accordance with this Resolution.

That the Clerk of said City be, and he is hereby directed to cause this Resolution of Intention to be published twice in the Evening Tribune, a daily newspaper published and circulated in said City, and hereby designated for that purpose by the Common Council.

That the Street Superintendent of said City shall, after the adoption of this Resolution of Intention, cause to be conspicuously posted along the line of said contemplated work or improvement, at not more than three hundred feet in distance apart, but not less than three in all, notices of the passage of this Resolution of Intention, and when the work to be done is only upon an entire crossing or intersection, or any part thereof, he shall cause such notices to be conspicuously posted in ffont of each quarter block or irregular block liable to be assessed, and when the work is chargeable upon a district, he shall cause such notices to be conspicuously posted upon all open streets within such district at not more than three hundred feet in distance apart on each Street so posted; all in the time, form and manner required by law; and thereupon said Superintendent of Streets shall cause to be filed in the Office of the City Clerk of said City, an affidavit showing the posting of said notices of improvement.

The Common Council does not deem it advisable that the Clerk mail copies of the Notice of Improvement to owners or reputed owners, and he is not required to mail the same.

All of the herein proposed work shall be done in pursuance of an Act of the Legislature of theState of California, designated as the "Improvement Act of 1911," approved April 7, 1911, and amendments thereto.

Passed and adopted by the said Common Council of the said City of San Diego, California, this 24th day of January, 1928, by the following vote, to-wit: AYES-Councilmen Bruschir, Maire and McMullen NOES-None

ABSENT-Councilmen Dowell and Seifert

HARRY C. CLARK

President of the Common Council of the City of San Diego, California. I HEREBY CERTIFY that the above and foregoing Resolution of Intention was passed by the Common Council of the said City of San Diego, at the time and by the vote above stated.

ALLEN H. WRIGHT

City Clerk of the City of San Diego, California, and Ex-Officio Clerk of the Common Council of the City of San Diego. By CLARK M. FOOTE, JR.,

Deputy.

RESOLUTION OF INTENTION NO. 44306 17TH STREET.

RESOLVED, that it is the intention of the Common Council of the City of San Diego, California, to order the following work to be done and improvement to be made in said City, to-wit:

That portions of 17TH STREET, in said City, between the south line of Broadway and the south line of E Street, be paved with a two-inch asphalt concrete wearing surface laid upon a four-inch asphalt concrete base, and that cement concrete curbs, cement concrete sidewalks, cement concrete sewer laterals and appurtenances, cast iron water main, connections, fittings and appurtenances, cast iron gate valves, valve boxes and covers, and copper water service connections and appurtenances be constructed therein.

All of the said work hereinbefore generally described shall be constructed in the manner, at thelocations, within the limits, of the materials, and of the dimensions as shown upon and in accordance with the plans, profiles, drawings, typical cross-sections and specifications therefor contained in Document No. 217103, on file in the Office of the City Clerk of said City, and copies of which are on file in the Office of the City Engineer of said City, and by this reference thereto all said plans, profiles, drawings, typical cross-sections and specifications are made a part hereof. The said Common Council hereby determines and declares that serial bonds shall be issued to represent each assessment of twenty-five dollars or more remaining unpaid after the full expiration of thirty days from the date of the warrant, to represent the expenses of said work and improvement. Said serial bonds shall extend over a period of nine years from the second day of January next succeeding the fifteenth day of the next November following their date, and an even annual proportion of the principal sum thereof shall be payable by coupon on the second day of January every year after the fifteenth day of the next November following their date until the whole is paid. Said bonds shall bear interest at the rate of seven per cent. per annum, interest payable semi-annually by coupon, on all sums unpaid until the whole of said principal and interest are paid. Said bonds shall be issued and the principal and interest thereof shall be paid under and in pursuance of the Improvement Act of 1911, and amendments thereto. That the contemplated work and improvement hereinbefore mentioned is in the opinion of said Common Council of more than local and ordinary public benefit, and the expenses of such work and improvement are made chargeable upon the district hereinafter described, and said Common Council does hereby declare said district to be the district benefited by said work and improvement, and to be assessed to pay the costs and expenses thereof. Said district is described as follows, to-wit: All that real property in the said City of San Diego included within the exterior boundary lines of said district, as shown upon that certain plat No. 1080, indicating the exterior boundary lines of such district, which plat, approved by the Common Council, is on file in the Office of the City Engineer of said City; excepting therefrom all public streets, roads, alleys, avenues and highways. Reference is hereby made to said plat for a particular description of such district.

(SEAL)

NOTICE IS HEREBY GIVEN, that on Monday, the 20th day of February, 1928, at 10:00 o'clock A.M., in theCouncil Chamber of the City Hall of said The City of San Diego, any and all persons having any objections to the proposed work or improvement may appear before said Common Council and show cause why said proposed improvement should not be carried out in accordance with this Resolution.

That the Clerk of said City be, and he is hereby directed to cause this Resolution of Intention to be published twice in the Evening Tribune, a daily newspaper published and circulated in said City, and hereby designated for that purpose by the Common Council.

That the Street Superintendent of said City shall, after the adoption of this Resolution of Intention, cause to be conspicuously posted along the line of said contemplated work or improvement, at not more than three hundred feet in distance apart, but not less than three in all, notices of the passage of this Resolution of Intemtion, and when the work to be done is only upon an entire crossing or intersection, or any part thereof, he shall cause such notices to be conspicuously posted in front of each quarter block or irregular block liable to be assessed, and when the work is chargeable upon a district, he shall cause such notices to be conspicuously posted upon all open Streets within such district at not more than three hundred feet in distance apart on each Street so posted; all in the time, form and manner required by law; and thereupon said Superintendent of Streets shall cause to be filed in the Office of the City Clerk of said City, an affidavit showing the posting of said notices of improvement.

The Common Council does not deem it advisable that the Clerk mail copies of the Notice of Improvement to owners or reputed owners, and he is not required to mail the same. All of the herein proposed work shall be done in pursuance of an Act of the Legis

lature of the State of California, designated as the "Improvement Act of 1911," approved April 7, 1911, and amendments thereto.

Passed and adopted by the said Common Council of the said City of San Diego, California, this 24th day of January, 1928, by the following vote, to-wit: AYES-Councilmen Bruschi, Maire and McMullen NOES-None

ABSENT-Councilmen Dowell and Seifert

(SEAL)

#### HARRY C. CLARK

President of the Common Council of the City of San Diego, California. I HEREBY CERTIFY that the above and foregoing Resolution of Intention was passed by the Common Council of the said City of San Diego, at the time and by the vote above stated. ALLEN H. WRIGHT

> City Clerk of the City of San Diego, California, and Ex-Officio Clerk of theCommon Council of the City of San Diego.

By CLARK M. FOOTE, JR., Deputy.

#### RESOLUTION OF INTENTION NO. 44307 COPELAND AVENUE.

RESOLWED, that it is the intention of the Common Council of the City of San Diego, California, to order the following work to be done and improvement to be made in said City, torwit:

That portions of COPELAND AVENUE, in said-City, between the south line of Meade Avenue and the north line of El Cajon Avenue, be paved with a two-inch asphalt concrete wearing surface laid upon a four-inch asphalt concrete base, and that cement concrete sidewalks be constructed therein.

All of the said work hereinbefore generally described shall be constructed in the manner, at the locations, within the limits, of the materials, and of the dimensions as shown upon and in accordance with the plans, profiles, drawings, typical cross-sections and specifications therefor contained in Document No. 217102, on file in the Office of the City Clerk of said City, and copies of which are on file in the Office of the City Engineer of said City, and by this reference thereto all said plans, profiles, drawings, typical cross-sections and specifications are made a part hereof.

The said Common Council hereby determines and declares that serial bonds shall be issued to represent each assessment of twenty-five dollars or more remaining unpaid after the full expiration of thirty days from the date of the warrant, to represent the expenses of said work and improvement. Said serial bonds shall extend over a period of nine years from the second day of January next succeeding the fifteenth day of the next November following their date, and an even annual proportion of the principal sum thereof shall be payable by coupon on the second day of January every year after the fifteenth day of the next November following their date until the whole is paid. Said bonds shall bear interest at the rate of seven per cent. per annum, interest payable semi-annually by coupon, on all sums unpaid until the whole of said principal and interest are paid. Said bonds shall be issued and the

principal and interest thereof shall be paid under and in pursuance of the Improvement Act of 1911, and amendments thereto.

That the contemplated work and improvement hereinbefore mentioned is in the opinion of said Common Council of more than local and ordinary public benefit, and the expenses of such work and improvement are made chargeable upon the district hereinafter described, and said Common Council does hereby declare said district to be the district benefited by said work and improvement, and to be assessed to pay the costs and expenses thereof. Said district is described as follows, to-wit: All that real property in the said City of San Diego included within the exterior boundary lines of said district, as shown upon that certain plat No. 1076, indicating the exterior boundary lines of such district, which plat, approved by the Common Council, is on file in the Office of the City Engineer of said City; excepting therefrom all public Streets, roads, alleys, avenues and highways. Reference is hereby made to said plat for a particular description of such district.

NOTICE IS HEREBY GIVEN, that on Monday, the 20th day of February, 1928, at 10:00 o'clock A.M., in the Council Chamber of the City Hall of said the City of San Diego, any and all persons having any objections to the proposed work or improvement may appear before said Common Council and show cause why said proposed improvement should not be carried out in accordance with this Resolution.

That the Clerk of said City be, and he is hereby directed to cause this Resolution of Intention to be published twice in the Evening Tribune, a daily newspaper published and circulated in said City, and hereby designated for that purpose by the Common Council.

That the Street Superintendent of said City shall, after the adoption of this Resolution of Intention, cause to be conspicuously posted along the line of said contemplated work or improvement, at not more than three hundred feet in distance apart, but not less than three in all, notices of the passage of this Resolution of Intention, and when the work to be done is only upon an entire crossing or intersection, or any part thereof, he shall cause such notices to be conspicuously posted in front of each quarter block or irregular block liable to be assessed, and when the work is chargeable upon a district, he shall cause such notices to be conspicuously posted upon all open streets within such district at not more then three hundred feet in distance apart on each Street so posted; all in the time, form and manner required by law; and thereupon said Superintendent of Streets shall cause to be filed in the Office of the-City Clerk-of said City, an affidavit showing the posting of said notices of improvement.

The Common Council does not deem it advisable that the Clerk mail copies of the Notice of Improvement to owners or reputed owners, and he is not required to mail the same.

All of the herein proposed work shall be done in pursuance of an Act of the Legislature of the State of California, designated as the "Improvement Act of 1911," approved April 7, 1911, and amendments thereto.

Passed and adopted by the said Common Council of the said City of San Diego, California, this 24th day of January, 1928, by the following vote, to-wit: AYES-Councilmen Bruschi, Maire and McMullen NOES-None ABSENT-Councilmen Dowell and Seifert

HARRY C. CLARK President of the Common Council of the City of San Diego, California. I HEREBY CERTIFY that the above and foregoing Resolution of Intention was passed by the Common Council of the said City of San Diego; at the time and by the vote above stated.

ALLEN H. WRIGHT City Clerk of the City of San Diego, California, and Ex-Officio Clerk of the Common Council of the City of San Diego. By CLARK M. FOOTE, Jr.,

Deputy.

(SEAL)

# RESOLUTION OF INTENTION NO. 44308

ARIZONA STREET.

RESOLVED, that it is the intention of the Common Council of the City of San Diego, California, to order the following work to be done and improvement to be made in said City, to-wit:

That portions of ARIZONA STREET, in said City, between the north line of El Cajon Avenue and the south line ofAdams Avenue, be paved with a two-inch Warrenite Bitulithic Wearing Surface laid upon a four-inch asphalt concrete base, and that cement concrete sewer laterals and appurtenances, cast iron water main, connections, fittings and appurtenances, cast iron gate valves, valve boxes and covers, and cast iron fire hydrants, connections, fittings and appurtenances be constructed therein; also, as a part of said work, the surfacing of the existing cement concrete gutters, within the above described limits, with a two-inch Warrenite Bitulithic Wearing Surface.

Reference is hereby made to the Warrenite License Agreement of the Warren Brothers Company of Boston, Massachusetts, dated July 10, 1923, and on file in the Office of the City Clerk of the City of San Diego, under Document No. 152433.

All of the said work hereinbefore generally described shall be constructed in the manner, at the locations, within the limits, of the materials, and of the dimensions as shown upon and in accordance with the plans, profiles, drawings, typical cross-sections and specifications therefor contained in Document No. 216835, on file in the Office of the City Clerk of said City, and copies of which are on file in the Office of the City Engineer of said City, and by this reference thereto all said plans, profiles, drawings, typical cross-sections and specifications are made a part hereof.

The said Common Council hereby determines and declares that serial bonds shall be issued to represent each assessment of twenty-five dollars or more remaining unpaid after the full expiration of thirty days from the date of the warrant, to represent the expenses of said work and improvement. Said serial bonds shall extend over a period of nine years from the second day of January next succeeding the fifteenth day of the next November following their date, and an even annual proportion of the principal sum thereof shall be payable by coupon on the second day of January every year after the fifteenth day of the next November following their date until the whole is paid. Said bonds shall bear interest at the rate of seven per cent. per annum, interest payable semi-annually by coupon, on all sums unpaid until the whole of said principal and interest are paid. Said bonds shall be issued and the principal and interest thereof shall be paid under and in pursuance of the Improvement Act of 1911, and amendments thereto.

That the contemplated work and improvement hereinbefore mentioned is in the opinion of said Common Council of more than local and ordinary public benefit, and the expenses of such work and improvement are made chargeable upon the district hereinafter described, and said Common Council does hereby declare said district to be the district benefited by said work and improvement, and to be assessed to pay the costs and expenses thereof. Said district is described as follows, to-wit: All that real property in the said City of San Diego included within the exterior boundary lines of said district, as shown upon that certain plat No.1184 indicating the exterior boundary lines of such district, which plat, approved by the Common Council, is on file in the Office of the City Engineer of said City; excepting therefrom all public Streets, roads, alleys, avenues and highways. Reference is hereby made to said plat for a particular description of such district.

NOTICE IS HEREBY GIVEN, that on Monday, the 20th day of February, 1928, at 10:00 o'clock A.M., in the Council Chamber of the City Hall of said The City of San Diego, any and all persons having any objections to the proposed work or improvement may appear before said Common Council and show cause why said proposed improvement should not be carried out in accordance with this Resolution.

That the Clerk of said City be, and he is hereby directed to cause this Resolution of Intention to be published twice in the Evening Tribune, a daily newspaper published and circulated in said City, and hereby designated for that purpose by the Common Council.

That theStreet Superintendent of said City shall, after the adoption of this Resolution of Intention, cause to be conspicuously posted along the line of said contemplated work or improvement, at not more than three hundred feet in distance apart, but not less than three in all, notices of the passage of this Resolution of Intention, and when the work to be done is only upon an entire crossing or intersection, or any part thereof, he shall cause such notices to be conspicuously posted in front of each quarter block or irregular block liable to be assessed, and when the work is chargeable upon a district, he shall cause such notices to be conspicuously posted upon all open Streets within such district at not more than three hundred feet in distance apart on each Street so posted; all in the time, form and manner required by law; and thereupon said Superintendent of Streets shall cause to be filed in the Office of the City Clerk of said City, an affidavit showing the posting of said notices of improvement. The Common Council does not deem it advisable that the Clerk mail copies of the Notice of Improvement to owners or reputed owners, and he is not required to mail the same, All of the herein proposed work shall be done in pursuance of an Act of the Legislature of the State of California, designated as the "Improvement Act of 1911," approved April 7, 1911, and amendments thereto. Passed and adopted by the said Common Council of the said City of San Diego, California, this 24th day of January, 1928, by the following vote, to-wit: AYES-Councilmen Bruschi, Maire and McMullen NOES-None ABSENT-Councilmen Dowell and Seifert ' HARRY C. CLARK ' President of the Common Council of the City of San Diego, California. I HEREBY CERTIFY that the above and foregoing Resolution of Intention was passed by the Common Council of the time and by the vote above stated. ALLEN H. WRIGHT

(SEAL)

City Clerk of the City of San Diego, California, and Ex-Officio Clerk of the Common Council of the City of San Diego.

By CLARK M. FOOTE, JR

Deputy.

R E S O L U T I O N NO. 44309 RESOLUTION OF INTENTION TO GRANT FRANCHISE TO THE SAN DIEGO ELECTRIC RAILWAY COMPANY TO OPERATE AUTO BUSSES ALONG A CERTAIN DESCRIBED ROUTE IN THE CITY OF SAN DIEGO.

WHEREAS, San Diego Electric Railway Company has made application for a franchise to operate auto busses as part of its railway system, said application having been received and filed January 7, 1928 and numbered Document 217931, along the following described route in said City:

Commencing at the center of the intersection of Laurel Street and First Street; thence running southerly on First Street to B Street; thence running easterly on B Street to Third Street; thence running southerly on Third Street to Broadway; thence running westerly on Broadway to First Street; thence running northerly on First Street to Laurel Street, the point of beginning; all within the City of San Diego, State of California, NOW, THEREFORE,

BE IT RESOLVED by the Common Council of the City of San Diego, as follows: That in the opinion of said Common Council the public interest and convenience will be subserved by the granting of said franchise to said applicant without advertising the sale thereof and without competitive bids, upon the terms and conditions as provided in Ordinance No. 8690 of the Ordinances of said City; and

BE IT FURTHER RESOLVED, that said Common Council does hereby fix the sum of fifty dollars (\$50.00) as the sum to be paid by said applicant as consideration for the sale of said franchise, which said sum has already been paid in full to the City Clerk of said City.

BE IT FURTHER RESOLVED, that there shall be published in the Official newspaper of TheCity of San Diego a notice that the Common Council proposes to grant the application of said San Diego Electric Company without competitive bids, as applied for, and that said advertisement shall state that said Common Council proposes to accept the bid of said applicant for such franchise, and that any person or persons desiring to protest the granting thereof shall file written objections thereto with the City Clerk of or before a date to be fixed in said notice, which date shall be not less than ten (10) days from the date of first publication of said notice.

BE IT FURTHER RESOLVED that said notice shall be published in such newspaper at least once a day for five successive days, or as often during said period as said newspaper is published.

Passed and adopted by the said Common Council of the said City of San Diego, California, this 24th day of January, 1928, by the following vote, to-wit: AYES-Councilmen Bruschi, Maire and McMullen NOES-None

ABSENT-Councilmen Dowell and Seifert

# HARRY C. CLARK

President of the Common Council of the City of San Diego, California. I HEREBY CERTIFY that the above and foregoing Resolution was passed by the Common Council of the said City of San Diego, at the time and by the vote, above stated. ALLEN H. WRIGHT

City Clerk of the City of San Diego, California, and Ex-Officio Clerk of the Common Council of the City of San Diego.

By CLARK M. FOOTE, JR

(SEAL)

Deputy.

#### RESOLUTION NO. 44310

APPOINTING TIME AND PLACE FOR HEARING PROTESTS; AND DIRECTING CLERK TO GIVE NOTICE OF SAID HEARING. NEW-PORT AVENUE LIGHTING DISTRICT NO. 2.

WHEREAS, The City Engineer of the City of San Diego, California, having made and filed on the 14th day of January, 1928, with the Clerk of the Common Council of said City of San Diego, a report, in writing, as required by Resolution of Intention No. 44207, adopted by said Common Council on the 9th day of January, 1928, and on file in the Office of the City Clerk of said City, and said Clerk having presented the said report to said Common Council for consideration, and said report appearing in all particulars to be in the form and substance required by law, NOW, THEREEORE;

BE IT RESOLVED, by the Common Council of the City of San Diego as follows:

That Monday, the 20th day of February, 1928, at 10:00 o'clock in the forenoon of said day, and the Council Chamber on the second floor of the City Hall, situate on the south west corner of Fifth and G Streets, in said City of San Diego, be, and the same hereby are, appointed as the time and place for hearing protests in relation to the following proposed improvement, to-wit:

The furnishing of electric current for the lighting of NEWPORT AVENUE, between the northwesterly curb line of Sunset Cliffs Boulevard and the southeasterly curb line of Cable Street, in the City of San Diego, California; together with the maintenance of the posts, wires, conduits and lamps on said Street, within said limits. Such furnishing of electric current and such maintenance of appliances shall be for the period of one year and one day from and after the 13th day of August, 1927, to-wit, to and including the 13th day of August, 1928. All of said work shall be done strictly in accordance with the plans and specifications contained in the report of the City Engineer of said City, being document entitled: "Engineer's Report for Newport Avenue Lighting District No. 2", on file in the Office of the City Clerk of Said City.

And said Clerk of said Common Council is hereby directed to cause to be conspicuously posted along all Streets and parts of Streets and other public places and rights of way owned or held by said Caty where any work or improvement described in said Resolution of Intention is to be done or made, notices of the passage of said Resolution of Intention and of the filing of said report, in the manner and in the form required by law, and shall also cause a notice similar in substance to be published by two consecutive insertions in the Evening Tribune, a daily newspaper published and circulated in the City of San Diego, said newspaper being hereby designated by said Common Council for that purpose.

And said Clerk is hereby further directed to post and publish the said notice, as above provided, at least ten days before the date set for the hearing of said protests. Passed and adopted by thesaid Common Council of the said City of San Diego,

California, this 24th day of January, 1928, by the following vote, to-wit: AYES-Councilmen Bruschi, Maire and McMullen NOES-None

ABSENT-Councilmen Dowellland Seifert

HARRY C. CLARK President of the Common Council of the City of San Diego, California. I HEREBY CERTIFY that the above and foregoing Resolution was passed by the Common Council of the said City of San Diego, at the time and by the vote, above stated. ALLEN H. WRIGHT

City Clerk of the City of San Diego, California, and Ex-Officio Clerk of the Common Council of the City of San Diego. By CLARK M. FOOTE, JR., Deputy.

R E S O L U T I O N NO. 44311 WHEREAS, on the 31st day of December, 1926, Pantages, Mills, Shreve and Company, a corporation, as principal, and Massachusetts Bonding and Insurance Company, a corporation, as surety, made, executed and delivered to the City of San Diego their joint and several bond in the sum of Thirty thousand and no/100 dollars (\$30,000.00), to insure the installation of water pipes in that certain property in the City of San Diego, known as Azure Vista; and

WHEREAS, on said date the same principal and surety made, executed and delivered to The City of San Diego their joint and several bond in the sum of Thirty-five thousand and no/100 dollars (\$35,000.00) to insure the installation of a sanitary sewer system in said Azure Vista; and

WHEREAS, a bond in the sum of One hundred eighteen thousand and no/100 dollars (\$1E8,000.00), running to the City of San Diego, on which said bond George R. Daley, a contractor, is principal, and the said Massachusetts Bonding and Insurance Company is surety, has been filed with the City of San Diego, guaranteeing the faithful performance of the work of the installation of said improvements; and

WHEREAS, it appearing to this Common Council that the conditions of said bonds for Thirty thousand and n0/100 dollars (\$30,000.00) and Thirty-five thousand and no/100 dollars (\$35,000.00) have been fulfilled and that said bonds should be declared null and void, NOW, THEREFORE,

BE IT RESOLVED by theCommon Council of the City of San Diego, as follows:

That the conditions of the obligations of said bonds in the sum of Thirty thousand and no/100 dollars \$30,000.00), and Thirty-five thousand and no/100 dollars (\$35,000.00), on which Pantages, Mills, Shreve and Company is principal, and the Massachusetts Bonding and Insurance Company is surety, have been and they are hereby declared to have been fulfilled.

That the said principal and said surety should be, and they are hereby released and exonerated from the obligations of said bonds, and said obligations are hereby declared to be null and void.

BE IT FURTHER RESOLVED, that the City Clerk of said City be, and he is hereby directed to furnish certified copies of this Resolution to the principal and surety above named.

Passed and adopted by the said Common Council of the said City of San Diego, California, this 24th day of January, 1928, by the following vote, to-wit: AYES-Councilmen Bruschi, Maire and McMullen

NOES-None

ABSENT-Councilmen Dowell and Seifert

HARRY C. CLARK

President of the Common Council of the City of San Diego, California. I HEREBY CERTIFY that the above and foregoing Resolution was passed by the Common Council of the said City of San Diego, at the time and by the vote, above stated. ALLEN H. WRIGHT City Clerk of the City of San Diego, California, and Ex-Officio Clerk of the Common Council of the City of San Diego.

(SEAL)

By CLARK M. FOOTE, Jr., Deputy

#### RESOLUTION NO. 44312

BE IT RESOLVED by the Common Council of the City of San Diego, as follows:

That the appeal of Mrs. A. R. Simpson, et al filed in the Office of the City Clerk January 23rd, 1928, under Document No. 218614, and the appeal of Chas. H. Sweet filed in the Office of the City Clerk, January 23rd, 1928, under DocumentNo. 218604, from the Superintendent of Streets' Assessment No. 1092, made to cover the costs and expenses of the work done upon the Alley in Block 9, Subdivision of Lots 20 to 50, block N, Teralta, Orange Avenue and Polk Avenue, in said City, under Resolution of Intention No. 41157, adopted by the Common Council, April 4th, 1927, be, and the said appeals are hereby overruled;

And the Superintendent of Streets' said Assessment No. 1092, is hereby confirmed and approved, and the Superintendent of Streets of said City is hereby authorized and directed to attach his warrant thereto and record and issue the same in the manner and form provided by law.

# RESOLUTION NO. 44313

BE IT RESOLVED by the Common Council of the City of San Diego, as follows:

That theCity Engineer is hereby directed to furnish this Common Council with plans, drawings, typical cross-sections and specifications for the paving of IOWA STREET, between El Cajon Avenue and Meade Avenue, in said City.

That said City Engineer is further directed to prepare a plat showing the exterior boundaries of the district of lands in said City to be affected and benefited by; and to be assessed to pay the costs and expenses of said improvement.

# RESOLUTION NO. 44314

BE IT RESOLVED by the Common Council of the City of San Diego, as follows: That the City Engineer is hereby directed to furnish this Common Council with plans, drawings, typical cross-sections and specifications for the paving of L STREET, between Fifth Street and Ninth Street. in said City/

Street and Ninth Street, in said City. That said City Engineer is further directed to prepare a plat showing the exterior boundaries of the district of lands in said City to be affected and benefited by, and to be assessed to pay the costs and expenses of said improvement.

# RESOLUTION NO. 44315

ł

BE IT RESOLVED by theCommon Council of the City ofSan Diego, as follows: That the City Engineer is hereby directed to furnish this Common Council with plans, drawings, typical cross-sections and specifications for the paving; with a Warrenite Bitulithic Wearing Surface on an asphalt concrete base, of MOUNTAIN VIEW DRIVE, between 33rd Street and Madison Avenue; of FLORA PLACE, for its entire length; and of CHEROKEE STREET, between Adams Avenue and Mountain View Drive, in said City.

That Said City Engineer is further directed to prepare a plat showing the exterior boundaries of the district of lands in said City to be affected and benefited by, and to be assessed to pay the costs and expenses of said improvement.

# -R'ESQLUTION NO. 44316

BE IT RESOLVED by the Common Council of the City of San Diego, as follows: That the bid of BERT NOBLE, contractor, for the paving of LA JOLLA CANYON DRIVE, in the City of San Diego, as contained in Document No. 218356, filed in the Office of the City Clerk of said City, be, and the same is hereby accepted; and a majority of the members of the Common Council are hereby authorized and empowered to enter into a contract with said Bert Noble for the paving of said LA JOLLA CANYON DRIVE, at the prices named in said bid con tained in said Document No. 218356.

# RESOLUTION NO. 44317

BEIT RESOLVED by the Common Council of the City of San Diego, as follows: That the Diagram of the property affected or benefited by the work of improvement to be done on Paving 28th Street, in said City of San Diego, as described in Resolution of Intention No. 43121, and to be assessed to pay the expenses thereof, which said diagram has been made by the City Engineer of the City of San Diego, California, pursuant to directions from this Common Council, oandhwhich said diagram is dated January 19th, 1928, be, and the same is hereby approved.

And the Clerk of said City is directed at the same time of this approval, to certify the fact and date thereof, and to immediately deliver said diagram so certified to the Superintendent of Streets of said City.

# RESOLUTION NO. 44318

BE IT RESOLVED by theCommon Council of the City of San Diego, as follows: That the Diagram of the property affected or benefited by the work of improvement to be done on Paving Ibis Street in said City of San Diego, as described in Resolution of Intention No. 42890, and to be assessed to pay the expenses thereof, which said diagram has been made by the City Engineer of the City of San Diego, California, pursuant to directions from this Common Council, and which said diagram is dated January 19th, 1928, be, and the same is hereby approved.

And the Clerk of said City is directed at the same time of this approval, to certify the fact and date thereof, and to immediately deliver said diagram so certified to the Superintendent of Streets of said City.

#### RESOLUTION NO. 44319

BE IT RESOLVED by the Common Council of the City of San Diego, as follows: That the Diagram of the property affected or benefited by the work of improvement to be done on Alley in Block 52, C. L. Carr's Subdivision, 27th Street, and Broadway, paving, in said City of San Diego, as described in Resolution of Intention No. 42004, and to be assessed to pay the expenses thereof, which said diagram has been made by the City Engineer of the City of San Diego, California, pursuant to directions from this Common Council, and which said diagram is dated January 19th, 1928, be, and the same is hereby approved. And the Clerk of said City is directed at the same time of this approval, to certi

fy the fact and date thereof, and to immediately deliver said diagram so certified to the Superintendent of Streets of said City.

# RESOLUTION NO. 44320

BE IT RESOLVED by theCommon Council of the City of San Diego, as follows: That the Diagram of the property affected or benefited by the work of improvement to be done on Hillside Drive, paving, in said City of San Diego, as described in Resolution of Intention No. 41339, and to be assessed to pay the expenses thereof, which said diagram has been made by the City Engineer of the City of San Diego, California, pursuant to directions from this Common Council, and which said diagram is dated January 13th, 1928, be, and the same is hereby approved.

And the Clerk of said City is directed at the same time of this approval, to certify the fact and date thereof, and to immediately deliver said diagram so certified to the Superintendent of Streets of said City.

# RESOLUTION NO. 44321

DIRECTING NOTICE OF FILING OF ASSESSMENT AND OF THE TIME AND PLACE OF HEARING THEREOF.

RESOLVED, by the Common Council of the City of San Diego, California:

That the City Clerk of said City be, and he is hereby, authorized and directed to give notice of the filing by the Superintendent of Streets of said City of his assessment No. 1099, made to cover the costs and expenses of the work done upon RENO STREET and ESTRELLA AVENUE, UNIVERSITY AVENUE and EUCLID AVENUE, in said City, under Resolution of Intention No. 41413, adopted April-25, 1927, by said Council and also of the time and the place, to be therein fixed by said Clerk, when all persons interested in said work or assessment will be heard by said Common Council, by posting, mailing and publishing such notice in manner and form required by law, requiring all persons interested therein and feeling aggrieved thereby, to file in writing their appeals therefrom, prior to the day fixed for said hearing. Such notice shall be published twice in the EVENING TRIBUNE, a newspaper published and circulated daily in said City (except Sunday) and hereby designated for that purpose. The first publication of such notice shall be not less than fifteen (15) days before the time fixed for such hearing.

# RESOLUTION NO. 44322 DIRECTING NOTICE OF FILING OF ASSESSMENT AND OF THE TIME AND PLACE OF HEARING THEREOF.

RESOLVED, by the Common Council of the City of San Diego, California: That the City Clerk of said City be, and he is hereby, authorized and directed to give notice of the filing by the Superintendent of Streets of said City of his assessment NO. 1098, made to cover the costs and expenses of the work done upon NARRAGANSETT AVENUE, in said City, under Resolution of Intention No. 42525, adopted August 1, 1927, by said Council and also of the time and the place, to be therein fixed by said Clerk, when all persons interested in said work or assessment will be heard by said Common Council, by posting, mailing and publishing such notice in manner and form required by law, requiring all persons interested therein and feeling aggrieved thereby, to file in writing their appeals therefrom, prior to the day fixed for said hearing. Such notice shall be published twice in the EVEN-ING TRIBUNE, a newspaper published and circulated daily in said City (except Sunday) and hereby designated for that purpose. The first publication of such notice shall be not less than fifteen (15) days before the time fixed for such hearing.

#### RESOLUTION NO. 44323

BE IT RESOLVED by the Common Council of the City of San Diego, aslfollows: That an extension of thirty (30) days time from January 30th, 1928, be and it is hereby granted to David H. Ryan, within which to complete the contract for paving and otherwise improving Orange Avenue, Polk Avenue, et al., as more particularly described under itesolution of Intention No. 41594. The Superintendent of Streets is hereby authorized and directed to endorse said extension of time upon the contract for the doing of said work.

#### NO. 44324 RESOLUTION

OVERRULING AND SUSTAINING APPEALS AND MODIFYING DIAGRAM AND ASSESSMENT - 36TH, PARDEE AND OTHER STREETS.

BE IT RESOLVED, by the Common council of the City of San Diego, as follows:

That the appeal of Mrs. Katherine O. Lutgens, filed in the Office of the City Clerk of said City, January 21, 1928, under Document No. 218562; and the appeal of Mrs. Mary Baillie, filed in the Office of the said City Clerk, January 20, 1928, under Document No. 218541, both from the Superintendent of Streets' Assessment No. 1091, made to cover the costs and expenses of the work done upon 36TH STREET, PARDEE STREET, 35TH STREET, FRANCIS STREET, TOMPKINS STREET, L STREET and IMPERIAL AVENUE, in said City, under Resolution of Intention No. 40396, adopted by the Common Council, January 24, 1927, be, and the said appeals are, and each of them is, hereby overruled.

BE IT FURTHER RESOLVED, that the appeal of Mrs. G. W. Sheridan, filed in the Office of said City Clerk, January 23, 1928, under Document No. 218613, from the Superintendent of Streets' said Assessment No. 1091 for the above mentioned work, be, and the said appeal is hereby sustained.

AND BE IT FURTHER RESOLVED, that the Superintendent of Streets be, and he is hereby ordered and directed to modify and correct the diagram of the property affected and benefited by the work and improvement, as described in Resolution of Intention No. 40396, adopted by the Common Council, January 24, 1927, in the following particulars, to-wit:

Change the lot and parcel of land represented on said diagram by Assessment No.29 to conform to the following description, to-wit:

The west 60 feet of Lot 6, Block 74, San Diego Homestead Union;

The Assessment No. 112 shall represent the east 50 feet of Lot 6, Block 74, San / Diego Homestead Union.

Assessment No

AND BE IT FURTHER RESOLVED, that the Superintendent of Streets' said 1091, be, and the same is hereby modified in the following particulars, to-wit: The amount represented by Assessment No. 29 is changed from \$ 556.07 to \$ 387.78; Assess the lands represented by Assessment No. 112 for the sum of \$168.29. AND BE IT EURTHER RESOLVED that the said Superintendent of Streets of said City, be, and he is hereby authorized and directed to amend and modify the diagram and original Assess ment No. 1091 to conform to the modifications thereof as hereinabove determined. Passed and adopted by the said Common Council of the said City of San Diego, California, this 24th day of January, 1928, by the following vote, to-wit: AYES-Councilmen Bruschi, Maire and McMullen NOES-None ABSENT-Councilmen Dowell and Seifert HARRY C. CLARK President of the Common Council of the City of San Diego, California I HEREBY CERTIFY that the above and foregoing Resolution was passed by the Common Council of the said City of San Diego, at the time and by the vote, above stated. ALLEN H. WRIGHT City Clerk of the City of San Diego, California, and Ex-Officio (SEAL) Clerk of the Common Council of the City of San Diego. By CLARK M. FOOTE; JR., Deputy. RESOLUTION NO. 44325 CONFIRMING AMENDED DIAGRAM AND ASSESSMENT - 36TH, PARDEE AND OTHERS. BE IT RESOLVED, by the Common Council of the City of San Diego, as follows:

That the Superintendent of Streets' diagram and Assessment No. 1091, made to cover the costs and expenses of the work done upon 36TH STREET, PARDEE STREET, 35TH STREET, FRANCIS STREET, TOMPKINS STREET, L STREET and IMPERIAL AVENUE, in said City, under Resolution of Intention No. 40396, adopted by the Common Council, January 24, 1927, as corrected and modified by Resolution No. 44324, be, and the said diagram and assessment are hereby confirmed and approved as so corrected and modified; and the Superintendent of Streets is hereby authorized and directed to attach his warrant to the said assessment and record and issue the same in the manner and form required by law.

> OV CULINGREEDS OFL U T I O N NO. 44326 OVERRULING AND SUSTAINING APPEALS AND MODIFYING ASS-ESSMENT - LONG BRANCH AVENUE.

BE IT RESOLVED, by the Common Council of the City of San Diego, as follows: That the appeal of Elvira Herrera, filed in the Office of the City Clerk of said City, January 18, 1928, under Document No. 218458, from the Superintendent of Streets' Assessment No. 1089, made to cover the costs and expenses of the work done upon LONG BRANCH AVENUE, in said City, under Resolution of Intention No. 40764, adopted by the Common Council February 28, 1927, be, and the said appeal is hereby overruled.

BÉ IT FURTHER RESOLVED, that the appeal of F. A. Stephenson, filed in the Office of said City Clerk, January 20, 1928, under DocumentNo. 218543, from the Superintendent of Streets' Assessment No. 1089, made to cover the costs and expenses of the work done upon LONG BRANCH AVENUE, in said City, under Resolution of Intention No. 40764, adopted by the Common Council, February 28, 1927, be, and the said appeal is hereby sustained. AND BE IT FURTHER RESOLVED, that the Superintendent of Streets' said Assessment

No. 1089, be, and the same is hereby modified in the following particulars, to-wit: The amount represented by Assessment No. 35 is changed from \$ 500.76 to \$ 517.84; The amount represented by Assessment No. 36 is changed from \$ 503.08 to \$ 517.85; The amount represented by Assessment No. 40 is changed from \$ 148.80 to \$ 121.93; The amount represented by Assessment No. 41 is changed from \$ 148.80 to \$ 121.93; The amount represented by Assessment No. 42 is changed from \$ 148.80 to \$ 121.93; The amount represented by Assessment No. 132 is changed from \$ 501.63 to \$ 526.01; The amount represented by Assessment No.139 is changed from \$ 501.63 to \$ 526.01; AND BE IT FURTHER RESOLVED that the said Superintendent of Streets of said City be,

and he is hereby authorized and directed to amend and modify the original Assessment No.1089 to conform to the modifications thereof as hereinabove determined.

Passed and adopted by the said Common Council of the said City of San Diego, California, this 24th day of January, 1928, by the following vote, to-wit: AYES-Councilmen Bruschi, Maire and McMullen NOES-None

ABSENT-Councilmen Dowell and Seifert

(SEAL)

#### HARRY C. CLARK

President of the Common Council of the City of San Diego, California. I HEREBY CERTIFY that the above ame foregoing Resolution was passed by the Common Council of the said City of San Diego, at the time and by the vote, above stated. ALLEN H. WRIGHT

> City Clerk of the City of San Diego, California, and Ex-Officio Clerk of the Common Council of the City of San Diego.

By CLARK M. FOOTE, JR.,

Deputy.

#### RESOLUTION NO. 44327

CONFIRMING AMENDED ASSESSMENT - LONG BRANCH AVENUE.

BE IT RESOLVED by the Common Council of the City of San Diego, as follows: That the Superintendent of Streets' Assessment No. 1089, made to cover the costs and expenses of the work done upon LONG BRANCH AVENUE, in said City, under Resolution of Intention No. 40764, adopted by the Common Council February 28, 1927, as corrected and modified by Resolution No. 44326, be, and the said assessment is hereby confirmed and approved as so corrected and modified;

And the Superintendent of Streets is hereby authorized and directed to attach his warrant to the said assessment and record and issue the same in the manner and form required by law.

RESOLUTION NO. 44328

BE IT RESOLVED by the Common Council of the City of San Diego, as follows: That the work of constructing an Outfall Sewer across the Marine Base, heretofore performed by H. H. Peterson, be, and the same is hereby accepted, as recommended by the Superintendent of Streets under Document No. 218576.

#### RESOLUTION NO. 44329

BE IT RESOLVED, by the Common Council of the City of San Diego, as follows:

That the report of the Commissioners in the matter of the opening and extending of JUAN STREET, in the City of San Diego, California, between Taylor Street and Wallace Street, filed in the Office of the City Clerk of the said City on August 23, 1927, together with the plat accompanying said report, be, and the same are hereby confirmed, approved and adopted.

plat accompanying said report, be, and the same are hereby confirmed, approved and adopted. AND BE IT FURTHER RESULVED, that the Clerk of this Common Council, be, and he is hereby directed to file in the Office of the County Recorder of the County of San Diego, California, a copy of the said Plat, appropriately designated.

And said Clerk is hereby directed to forward to the Superintendent of Streets of said City of San Diego a certified copy of the report, assessment and plat of said Commissioners, as hereby finally confirmed, approved and adopted by this Common Council.

#### RESOLUTION NO. 44330

BE IT RESOLVED by the Common Council of the City of San Diego, as follows:

That Resolution No. 44280, adopted January 16th, 1928, directing the Superintendent of Streets to arrange for the City to pay a portion of the cost of water mains in Main Street, et al be, and the same is hereby repealed.

\$

#### RESOLUTION NO. 44331

BE IT RESOLVED by the Common Council of the City of San Diego, as follows: That the San Diego Consolidated Gas and Electric Company be, and it is hereby authorized and directed to move the overhead Street light at 12th and B Streets to 30th Street about 200 feet north of A Street.

#### RESOLUTION NO. 44332

WHEREAS, it appearing to this Common Council that the following described property in the City of San Diego, County of San Diego, State of California, to-wit:

Ely 50 feet of the Wly 375.25 feet of N. 1030 feet of Sly 1060 feet of Lot 42;

Wly 50 feet of Ely 557.23 feet of S. 630 feet of Lot 42;

Nly 20 feet of So. 250 feet of Wly 323.25 feet of Lot 42;

Nly 20 feet of So. 250 feet of Ely 400 feet of Wly 723.25 feet of Lot 42; Nly 20 feet of So. 250 feet of Ely 240 feet of Wly 963.25 feet of Lot 42;

All in Horton's Purchase in Ex-Mission Lands of San Diego; was assessed for taxation by the Assessor of said City for the years 1925 and 1926; and

WHEREAS, it further appearing to this Common Council that the taxes upon said assessments have not been paid; and

WHEREAS, it further appearing to this Common Council that said property has been deeded to the City of San Diego, and the same has been accepted and dedicated to the public use as and for public Streets and Alleys in said City by Resolution No. 39710 of said City, and that the taxes thereon should be cancelled, NOW, THEREFORE,

BE IT RESOLVED by the Common Council of the City of San Diego, as follows:

That the assessments for the years 1925 and 1926, levied by the Assessor of the City of San Diego upon the property herein above described, be, and the same are hereby cancelled; and the City Tax Collector, City Auditor and City Clerk be, and they are hereby authorized and directed to cancel any certificate of sale for delinquent taxes on said lots which may be of record in their respective offices, and said officers are further directed to cancel said assessments appearing on any books on file in the respective offices of the Officers herein named.

I Hereby approve the cancellation of the foregoing assessments for the reasons hereinabove stated, this 21st day of January, 1928.

JAS. E. O'KEEFE, City Attorney. By ARTHUR L. MUNDO, Deputy City Attorney.

Deputy.

Passed and adopted by the said Common Council of the said City of San Diego, California, this 24th day of January, 1928, by the following vote, to-wit: AYES-Councilmen Bruschi, Maire and McMullen NOES-None ABSENT-Councilmen Dowell and Seifert

HARRY C. CLARK President of the Common Council of the City of San Diego, California. I HEREBY CERTIFY that the above and foregoing Resolution was passed by the Common Council of the said City of San Diego, at the time and by the vote, above stated.

ALLEN H. WRIGHT

City Clerk of the City of San Diego, California, and Ex-Officip Clerk of the Common Council of the City of San Diego. By CLARK M. FOUTE, JR.,

(SEAL)

#### RESOLUTION NO. 44333

WHEREAS, by reason of an error on the records of the City Assessor's Office, it appears to this Common Council that an assessment has been levied by the City of San Diego for the year 1926 upon all of the unnumbered block, except the south 150 feet, west of block 404 of Horton's Addition, in the City of San Diego, County of San Diego, State of California; and

WHEREAS, it appearing to this Common Council that no such property exists, and that by reason of the premises said assessment is unlawful, NOW, THEREFORE,

BE IT RESOLVED, by the Common Council of the City of San Diego, as follows: That the assessment for the year 1926 levied by the Assessor of the City of San Diego upon the unnumbered block, except the south 150 feet, west of block 404 of Horton's Addition to the City of San Diego, be, and the same is hereby cancelled, and the City Tax Collector, City Auditor and City Clerk be, and they are hereby authorized and directed to cancel any record of any delinquency for the year 1926 against said property appearing on the booksson file in the respective offices of said Officers herein specified. I Hereby approve the cancellation of the foregoing assessment for the reasons hereinabove stated, this 21st day of January, 1928. JAS. E. O'KEEFE, City Attorney By ARTHUR L. MUNDO, Deputy City Attorney. Passed and adopted by the said Common Council of the said City of San Diego, California, this 24th day of January, 1928, by the following vote, to-wit: AYES-Councilmen Bruschi, Maire and McMullen NOES-None ABSENT-Councilmen Dowell and Seifert HARRY C. CLARK President of the Common Council of the City of San Diego, California. I HEREBY CERTIFY that the above and foregoing Resolution was passed by the Common Council of the said City of San Diego, at the time and by the vote, above stated. ALLEN H. WRIGHT City Clerk of the City of San Diego, California, and Ex-Officio Clerk of the Common Council of the City of San Diego. (SEAL) By CLARK M. FOOTE, JR., Deputy. RESOLUTION-NO. 44334 OVERRULING AND SUSTAINING APPEALS AND MODIFYING ASS-ESSMENT - SOLEDAD AVENUE, LOOKOUT DRIVE AND OTHERS. BE IT RESOLVED, by the Common Council of the City of San Diego, as follows: That the appeal of Caroline C. Phelps, filed in the Office of the City Clerk of said City, January 11, 1928, under Document No. 218129; and the appeal of H. Muir, filed in the Office of said City Clerk, January 18, 1928, under Document No. 218460, Both from the Superintendent of Streets' Assessment No. 1086 made to cover the costs and expenses of the 1 ÷...

ຄິ	80	
	work done upon SOLEDAD AVENUE, LOOKOUT DRIVE, HILLSIDE DRIVE, BOULEVARD PLACE and ALLEY IN LA JOLLA HILLS; in said City, under Resolution of Intention No. 41340, adopted by the Common Council, April 18, 1927, be, and the said appeals are, and each of them is, hereby overruled BE IT FURTHER RESOLVED, that the appeal of John W. Stockton, filed in the Office of said City Clerk, January 13, 1928, under Document No. 218224, from the Superintendent of	1 1 1
	Streets' said Assessment No. 1086 for the above mentioned work, be, and the said appeal is hereby sustained. AND BE IT FURTHER RESOLVED, that the Superintendent of Streets'said Assessment No	0.
	1086, be, and the same is hereby modified in the following particulars, towwit: The amount represented by Assessment No. 1 is changed from \$ 33.27 to \$ 61.31; The amount represented by Assessment No. 2 is changed from \$ 66.54 to \$ 81.75;	
	The amount represented by Assessment No. 3 is changed from \$ 418.39 to \$ 425.61; The amount represented by Assessment No. 4 is changed from \$ 487.25 to \$ 502.89; The amount represented by Assessment No. 5 is changed from \$ 351.96 to \$ 357.12;	
	The amount represented by Assessment No. 6 is changed from \$ 425.66 to \$ 430.56; The amount represented by Assessment No. 7 is changed from \$ 346.76 to \$ 351.91; The amount represented by Assessment No. 8 shall remain \$ 45.93; The amount represented by Assessment No. 9 shall remain \$210.51;	
	The amount represented by Assessment No.10 is changed from \$ 435.14 to \$ 447.71; The amount represented by Assessment No.11 is changed from \$ 364.44 to \$ 370.51; The amount represented by Assessment No.12 is changed from \$ 347.80 to \$ 353.48;	
	The amount represented by Assessment No.13 is changed from \$ 263.35 to \$ 269.45; The amount represented by Assessment No.14 is changed from \$ 268.55 to \$ 280.09; The amount represented by Assessment No.15 is changed from \$ 324.79 to \$ 333.94;	
	The amount represented by Assessment No.16 is changed from \$ 326.11 to \$ 354.22; The amount represented by Assessment No.17 is changed from \$ 51.99 to \$ 63.87; The amount represented by Assessment No.18 is changed from \$ 367.56 to \$ 378.52; The amount represented by Assessment No.19 is changed from \$ 829.18 to \$ 876.28;	
	The amount represented by Assessment No.19 is changed from \$ 342.24 to \$ 362.37; The amount represented by Assessment No.21 is changed from \$ 214.98 to \$ 231.84; The amount represented by Assessment No.22 shall remain \$ 220.17;	
	The amount represented by Assessment No.23 shall remain \$ 230.57; The amount represented by Assessment No.24 is changed from \$ 339.99 to \$ 230.66; The amount represented by Assessment No.25 is changed from \$ 124.77 to \$ 21.29;	
	The amount represented by Assessment No.26 is changed from \$ 707.12 to \$ 711.97; The amount represented by Assessment No.27 is changed from \$ 572.38 to \$ 581.23; The amount represented by Assessment No.28 is changed from \$ 499.72 to \$ 510.65; The amount represented by Assessment No.29 is changed from \$ 529.57 to \$ 539.52;	
	The amount represented by Assessment No.29 is changed from \$ 583.31 to \$ 587.57; The amount represented by Assessment No.31 is changed from \$ 263.58 to \$ 270.62; The amount represented by Assessment No.32 is changed from \$ 270.41 to \$ 276.89;	
	The amount represented by Assessment No.33 is changed from \$ 274.25 to <u>\$</u> 281.32; The amount represented by Assessment No.34 is changed from <u>\$</u> 467.98 to <u>\$</u> 476.91; The amount represented by Assessment No.35 is changed from <u>\$</u> 466.45 to <u>\$</u> 472.38;	
	The amount represented by Assessment No.36 is changed from \$ 504.25 to \$ 508.47; The amount represented by Assessment No.37 is changed from \$ 274.57 to \$ 280.51; The amount represented by Assessment No.38 is changed from \$ 279.32 to \$ 286.09; The amount represented by Assessment No.39 is changed from \$ 282.43 to \$ 289.39;	
,	The amount represented by Assessment No.39 is changed from \$ 262.40 to \$ 269.40; The amount represented by Assessment No.40 is changed from \$ 262.50 to \$ 269.40; The amount represented by Assessment No.41 is changed from \$ 18.64 to \$ 18.66; The amount represented by Assessment No.42 is changed from \$ 275.16 to \$ 278.19;	
	The amount represented by Assessment No.43 is changed from \$ 547.06 to \$ 564.99; The amount represented by Assessment No.44 is changed from \$ 430.22 to \$ 434.54; The amount represented by Assessment No.45 is changed from \$ 503.64 to \$ 505.08;	
	The amount represented by Assessment No.46 is changed from \$ 60.65 to \$ 60.83; The amount represented by Assessment No.47 is changed from \$ 376.24 to \$ 381.25; The amount represented by Assessment No.48 is changed from \$ 290.75 to \$ 296.87; The amount represented by Assessment No.49 is changed from \$ 290.75 to \$ 296.87;	
	The amount represented by Assessment No.49 is changed from \$ 290.75 to \$ 290.87; The amount represented by Assessment No.50 is changed from \$ 287.17 to \$ 292.97; The amount represented by Assessment No.52 is changed from \$ 417.28 to \$ 422.20;	
	The amount represented by Assessment No.53 is changed from \$ 397.99 to \$ 403.01; The amount represented by Assessment No.54 is changed from \$ 353.48 to \$ 127.71; AND BE IT FURTHER RESOLVED, that the said Superintendent of Streets of said City,	
	be, and he is hereby authorized and directed to amend and modify the original Assessment N <sub>0</sub> . 1086 to conform to the modifications thereof as hereinabove determined. Passed and adopted by the said Common Council of the said City of San Diego,	
	California, this 24th day of January, 1928, by the following vote, to-wit:	

AYES-Councilmen Bruschi, Maire and McMullen NOES-None ABSENT-Councilmen Dowell andSeifert HARRY C. CLARK President of the Common Council of the C ity of San Diego, California. I HEREBY CERTIFY that the above and foregoing Resolution was passed by the Common Council of the said City of San Diego, at the time and by the vote, above stated. ALLEN H. WRIGHT City Clerk of the City\_of San Diego, California, and Ex-Officio (SEAL) Clerk of the Common Council of the City of San Diego. By CLARK M. FOOTE; JR., Deputy. RWE SOLUTION NO. 44335 CONFIRMING AMENDED ASSESSMENT - SOLEDAD AVENUE, LOOKOUT DR. AND OTHERS. BE IT RESOLVED, by the Common Council of the City of San Diego, as follows: That the Superintendent of Streets' Assessment No. 1086, made to cover the costs and expenses of the work done upon SOLEDAD AVENUE, LOOKOUT DRIVE, HILLSIDE DRIVE, BOULEVARD. PLACE and ALLEY IN LA JOLLA HILLS, in said City, under Resolution of Intention No. 41340, adopted by the Common Council April 18, 1927, as corrected and modified by Resolution No. 44334, be, and the said Assessment is hereby confirmed and approved as so corrected and modified; And the Superintendent of Streets of said City is hereby authorized and directed to attach his warrant to the said assessment and record and issue the same in the manner and form required by law.

RESOLUTION NO. 44336 OVERRULING AND SUSTAINING APPEALS AND MODIFYING DIA-GRAM AND ASSESSMENT - 60TH, ESTHER AND OTHER STREETS.

BE IT RESOLVED by the Common Council of the City of San Diego, as follows: That the appeal of Simon P. Flynn, filed in the Office of the City Clerk of said City, January 19,1928, under Document No. 218519; and the appeal of P. M. Griffin, filed in the Office of said City Clerk, January 13, 1928, under Document No. 218217; and the appeal of the Union Trust Company of San Diego, filed in the Office of said City Clerk, January 21, 1928, under Document No. 218579, all from the Superintendent of Streets' Assessment No. 1090 made to cover the costs and expenses of the work done upon 60TH STREET, ESTHER STREET, 59TH STREET, ALICE STREET, 58TH STREET, EL CERRITO DRIVE, MADISON AVENUE, ASHBY STREET, EL CAJON AVENUE and ADAMS AVENUE, in said City, under Resolution of Intention No. 40225, adopt-ed by the Common Council, January 10, 1927, be, and the said appeals are, and each of them is, hereby overruled.

BE IT FURTHER RESOLVED, that the appeal of Bessie L. Gallivan, filed in the Office of said City Clerk, January 18, 1928, under Document No. 218462, from the Superintendent of Streets' said Assessment No. 1090 for the above mentioned work, be, and the said appeal is hereby sustained.

AND BE IT FURTHER RESOLVED, that the Superintendent of Streets, be, and he is hereby ordered and directed to modify and correct the diagram of the property affected and benefited by the work and improvement, as described in Resolution of Intention No. 40225, adopted by the Common Council, January 10, 1927, in the following particulars, to-wit:

Change the lot and parcel of land represented on said diagram by Assessment No. 5, to conform to the following description, to-wit:

All that portion of Lot 17, East Redlands, described and bounded as follows: Beginning at the southeast corner of Lot 18, East Redlands, thence east along the north line of Adams Avenue a distance of 25 feet to a point; thence north 0° 04' west a distance of 10 feet to a point; thence south 89° 16' 30" east a distance of 151.53 feet to an intersection with the east line of said Lot 17; thence north along the east line of said Lot 17 a distance of 92.34 feet to a point; thence west in a direct line to a point on the east line of Lot 18, East Redlands, distant 100 feet north from the southeast corner of said Lot 18; thence south along the east line of said Lot 18 to the point or place of beginning;

Change the lot and parcel of land represented on said diagram by Assessment No. 6 to conform to the following description, to-wit:

All that portion of Lot 17, East Redlands, described and bounded as follows: Beginning at the southwest corner of Lot 18, Block 2, El Retiro, thence north 89° 16' 30" west a distance of 151.53 feet to a point; thence south 0° 04' east a distance of 50 feet to a point; thence south 89° 16' 30" east a distance of 150.84 feet to an intersection with the east line of said Lot 17; thence north along the east line of said Lot 17 to the point or place of beginning;

That Assessment No. 233 shall represent:

All that portion of Lot 17, East Redlands, described and bounded as follows: Beginning at the northwest corner of Lot 1, Block 7, El Retiro; thence north 89° 16' 30" west a distance of 150.84 feet to an intersection with the west line of said Lot 17; thence south 0° 04' east along the west line of said Lot 17 a distance of 50.005 feet to a point; thence south 89° 16' 30" east a distance of 150.15 feet to an intersection with the east line of said Lot 17; thence north along the east line of said Lot 17 to the point or place of beginning;

That Assessment No. 234 shall represent:

All that portion of Lot 17, East Redlands, described and bounded as follows: Beginning at the northwest corner of Lot 2, Block 7, El Retiro; thence north 89° 16' 30" west a distance of 150.15 feet to an intersection with the west line of said Lot 17; thence south 0° 04' east along the west line of said Lot 17 a distance of 48.21 feet to a point; thence south 89° 16' 30" east a distance of 149.50 feet to an intersection with the east line of said lot 17; thence north along the east line of said Lot 17 to the point or place of beginning;

That Assessment No. 235 shall represent:

All that portion of Lot 17, East Redlands, described and bounded as follows: Beginning at a point on the west line of said Lot 17; distant 571.425 feet north from the southwesterly corner of said Lot 17, as it now exists; thence south along the west line of said Lot 17 a distance of 50.005 feet to a point; thence south 89° 16' 30" east a distance of 175 feet to a point; thence north 0° 04' west a distance of 50.005 feet to a point; thence north 89° 16' 30" west a distance of 175 feet to the point or place of beginning; That Assessment No. 236 shall represent: All that portion of Lot 17, East Redlands, described and bounded as follows: Beginning at a point on the west line of said Lot 17 distant 521.420 feet north from the

southwesterly corner of said Lot 17; as it now exists; thence south along the west line of said Lot 17 a distance of 50.005 feet to a point; thence south 89° 16' 30" east a distance of 175 feet to a point; thence north  $0^{\circ}$  04' west a distance of 50.0055 feet to a point; thence north 89° 16' 30" west a distance of 175 feet to the point or place of beginning; That Assessment No. 237 shall represent: All that portion of Lot 17, East Redlands, described and bounded as follows: Beginning at a point on the west line of said Lot 17 distant 471.415 feet north from the southwesterly corner of said Lot 17, as it now exists; thence south along the west line of said Lot 17 a distance of 50.005 feet to a point; thence south 89° 16' 30" east a distance of 175 feet to a point; thence north 0° 04' west a distance of 50.005 feet to a point; thence north 89° 16' 30" west a distance of 175 feet to the point or place of beginning;

That Assessment No. 238 shall represent:

All that portion of Lot 17, East Redlands, described and bounded as follows: Beginning at a pointon the west line of said Lot 17, distant 421.410 feet north from the southwesterly corner of said Lot 17, as it now exists; thence south along the west line of said Lot 17 a distance of 50.005 feet to a point; thence south  $89^{\circ}$  16' 30" east a distance of 175 feet to a point; thence north  $0^{\circ}$  04' west a distance of 50.005 feet to a point; thence north  $89^{\circ}$  16' 30" west a distance of 175 feet to a point or place of beginning;

That Assessment No. 239 shall represent:

• 25

All that portion of Lot 17, East Redlands, described and bounded as follows: Beginning at a point on the west line of said Lot 17, distant 371.405 feet north from the southwesterly corner of said Lot 17, as it now exists; thence south along the west line of said Lot 17 a distance of 50.005 feet to a point; thence south 89° 16' 30" east a distance of 175 feet to a point; thence north 0° 04' west a distance of 50.005 feet to a point; thence north 89° 16' 30" west a distance of 175 feet to the point or place of beginning: That Assessment No. 240 shall represent:

All that portion of Lot 17, East Redlands, described and bounded as follows: Beginning at a point on the west line of said Lot 17, distant 321.400 feet north from the southwesterly corner of said Lot 17, as it now exists; thence south along the west line of said Lot 17 a distance of 50.005 feet to a point; thence south 89° 16' 30" east a distance of 175 feet to a point; thence north 0° 04' west a distance of 50.005 feet to a point; thence north 89° 16' 30" west a distance of 175 feet to the point or place of beginning;

That Assessment No. 241 shall represent:

All that portion of Lot 17, East Redlands, described and bounded as follows: Beginning at a point on 'the west line of said Lot 17, distant 271.395 feet north from the southwesterly corner of said Lot 17; as it now exists; thence south along the west line of said Lot 17 a distance of 49.075 feet to a point; thence south 89° 16' 30" east a distance of 175 feet to a point; thence north 0°'04' west a distance of 49.075 feet to a point; thence north 89° 16' 30" west a distance of 175 feet to the point or place of beginning; That Assessment No. 242 shall represent:

All that portion of Lot 17, East Redlands, described and bounded as follows: Beginning at a point on the west line of said Lot 17, distant 222.32 feet north from the southwesterly corner of said Lot 17, as it now exists; thence south along the west line of said Lot 17 a distance of 107.34 feet to a point; thence north 60° 21' 30" east a distance of 201.32 feet to a point; thence north 0° 04' west a distance of 6.03 feet to a point; thence north 89° 16' 30" west a distance of 175 feet to the point or place of beginning;

That Assessment No. 243 shall represent:

All that portion of Lot 17, East Redlands, described and bounded as follows: Beginning at a point on the northwesterly line of El Cajon Avenue, as it now exists, distant 160 feet northeasterly from the intersection of the east line of 60th Street with the northwesterly line of El Cajon Avenue, as it now exists; thence north 60° 21' 30" east a distance of 39.38 feet to a point; thence north 0° 04' west a distance of 115.90 feet to a point; thence south 60° 21' 30" west a distance of 39.38 feet to a point; thence south in a direct line to the point or place of beginning;

That Assessment No. 244 shall represent:

All that portion of Lot 17, East Redlands, described and bounded as follows: Beginning at a point on the northwesterly line of El Cajon Avenue, as it now exists, distant 110 feet northeasterly from the intersection of the east line of 60th Street with the northwesterly line of El Cajon Avenue, as it now exists; thence north  $60^{\circ}$  21' 30" east along the northwesterly line of El Cajon Avenue, as it now exists, a distance of 50 feet to a point; thence north  $0^{\circ}$  43' 30" east a distance of 115.90 feet to a point; thence south  $60^{\circ}$  21' 30" west a distance of 50 feet to a point; thence south  $0^{\circ}$  43' 30" west a distance of 115.90 feet to the point or place of beginning;

That Assessment No. 245 shall represent:

All that portion of Lot 17, East Redlands, described and bounded as follows: Beginning at a point on the northwesterly line of El Cajon Avenue, as it now exists; distant 60 feet northeasterly from the intersection of the east line of 60th Street with the northwesterly line of El Cajon Avenue, as it now exists; thence north 60° 21' 30" east a distance of 50 feet to a point; thence north  $0^{\circ}$  43' 30" east a distance of 115.90 feet to a point; thence south  $60^{\circ}$  21' 30" west a distance of 50 feet to a point; thence south  $0^{\circ}$  43' 30" west a distance of 115.90 feet to the point or place of beginning;

That Assessment No. 246 shall represent:

All that portion of Lot 17, East Redlands, described and bounded as follows: Beginning at the intersection of the east line of 60th Street with the northwesterly line of El Cajon Avenue; as it now exists; thence north  $60^{\circ}$  21' 30" east a distance of 60 feet to a point; thence north  $0^{\circ}$  43' 30" east a distance of 115.90 feet to a point; thence south  $60^{\circ}$  21' 30" west a distance of 61.84 feet to an intersection with the west line of said lot; thence south along the west line of said lot a distance of 114.98 feet to the point or place of beginning.

AND BE IT FURTHER RESOLVED, that the Superintendent of Streets' said Assessment No. 1090, be, and the same is hereby modified in the following particulars, to wit:

The amount represented by Assessment No. 5 is changed from \$ 47.17 to \$ 96.74; The amount represented by Assessment No. 6 is changed from \$5775.97 to \$ 43.37; Assess the lands\_reprepresented by Assessment No. 233 for the sum of \$ 420.52; Assess the lands represented by Assessment No. 234 for the sum of \$ 398.95; Assess the lands represented by Assessment No. 235 for the sum of \$ 436.51; Assess the lands represented by Assessment No. 236 for the sum of \$ 436.51; Assess the lands represented by Assessment No. 237 for the sum of \$ 436.51; Assess the lands represented by Assessment No. 238 for the sum of \$ 436.51; Assess the lands represented by Assessment No. 239 for the sum of \$ 436.51; Assess the lands represented by Assessment No. 239 for the sum of \$ 436.51; Assess the lands represented by Assessment No. 240 for the sum of \$ 436.51; Assess the lands represented by Assessment No. 240 for the sum of \$ 436.51; Assess the lands represented by Assessment No. 240 for the sum of \$ 436.51; Assess the lands represented by Assessment No. 240 for the sum of \$ 436.51; Assess the lands represented by Assessment No. 240 for the sum of \$ 436.51; Assess the lands represented by Assessment No. 241 for the sum of \$ 430.20; Assess the lands represented by Assessment No. 242 for the sum of \$ 851.31;

Assess the lands represented by Assessment No. 243 for the sum of \$ 23.25; Assess the lands represented by Assessment No. 244 for the sum of \$ 33.25; Assess the lands represented by Assessment No. 245 for the sum of \$ 33.25; Assess the lands represented by Assessment No. 246 for the sum of \$ 873.24; AND BE IT FURTHER RESOLVED that the said Superintendent of Streets of said City be and he is hereby authorized and directed to amend and modify the diagram and original Assessment No. 1090 to conform to the modifications thereof as hereinabove determined. Passed and adopted by the said Common Council of the said City of San Diego, California, this 24th day of January, 1928, by the following vote, to-wit: AYES-Councilmen Bruschi, Maire and McMullen NOES-None ABSENT-Councilmen Dowell and Seifert HARRY C. CLARK President of the Common Council of the City of San Diego, California I HEREBY CERTIFY that the above and foregoing-Resolution was passed by the Common Council of the said City of San Diego, at the time and by the vote, above stated. ALLEN H. WRIGHT City Clerk of the City of San Diego, California, and Ex-Offici (SEAL) Clerk of the Common Council of the City of San Diego. By CLARK M. FOOTE., JR., Deputy. RESOLUTION NO. 44337 CONFIRMING AMENDED DIAGRAM AND ASSESSMENT - 60TH ESTHER AND OTHER STREETS. BE IT RESOLVED, by the Common Council of the City of San Diego, as follows:

That the Superintendent of Streets' diagram and Assessment No. 1090, made to cover the costs and expenses of the work done upon 60TH STREET, ESTHER STREET, 59TH STREET, ALICE STREET, 58TH STREET, ELCERRITO DRIVE, MADISON AVENUE, ASHBY STREET, EL CAJON AVENUE and ADAMS AVENUE, in said City, under Resolution of Intention No. 40225, adopted by the Common Council January 10, 1927, as corrected and modified by Resolution No. 44336, be, and the said diagram and assessment are hereby confirmed and approved as so corrected and modified;

And the Superintendent of Streets is hereby authorized and directed to attach his warrant to the said assessment and record and issue the same in the manner and form required by law.

I HEREBY CERTIFY that the above and foregoing is a full, true and correct copy of Resolutions Nos. 44290, 44291, 44292, 44293, 44294, 44295, 44296, 44297, 44298, 44299, 44300, 44301, 44302, 44303, 44304, 44305, 44306, 44307, 44308, 44309, 44310, 44311, 44312, 44313, 44314, 44315, 44316, 44317, 44318, 44319, 44320, 44321, 44322, 44323, 44324, 44325, 44326, 44327, 44328, 44329, 44330, 44331, 44332, 44333, 44334, 44335, 44336, 44337, of the Resolutions of the City of San Diego, California, as adopted by the Common Council of said City on the 24th day of January, 1928.

ALLEN H. WRIGHT City Cl**e**rk of the City of San Diego, California.

By\_\_\_\_\_Nelen M. Willig\_\_\_\_Deputy.

R E S O L U T I O N NO. 44338 CONFIRMING THE SUPERINTENDENT OF STREETS' ASSESSMENT NO. 1094, FOR WORK UPON ALLEYS IN BLOCKS 97 AND 114, E. W. MORSE'S SUBDIVISION AND 31ST STREET IN THE CITY OF SAN DIEGO, CALIFORNIA, UNDER RESOLUTION OF INTEN-TION NO. 41595.

Notice of the time and place fixed for the hearing of appeals in the matter of Assessment No. 1094, made by the Superintendent of Streets of said City to cover the cost and expenses of the work done upon Alleys in Block 97 & 114, E. W. Morse's Subdivision and 31st Street in said City, under Resolution of Intention No. 41595, adopted by the Common Council on the 9th day of May, 1927, having been duly given and made in the manner required by law, and the legal time for filing such appeals and the time fixed for hearing thereon having passed and elapsed, and no appeals in the matter of said assessment having been filed, and the Common Council being satisfied with the correctness of said assessment; NOW THEREFORE,

BE IT RESOLVED by the Common Council of the City of San Diego, that the said Assessment No. 1094 of the said Superintendent of Streets made to cover the cost and expenses of the work done upon Alleys in Blocks 97 and 114, E. W. Morse's Subdivision and 31st Street, within the limits as described in said Resolution of Intention No. 41595, be, and the same is hereby approved and confirmed, and the Superintendent of Streets is hereby authorized to attach his warrant thereto and record the same in the manner and form required by law. Said warrant shall bear date of this order.

#### RESOLU-TION NO. 44339

BE IT RESOLVED; by the Common Council of the City of San Diego, as follows: That the protest of Mrs. C. M. Dunn, et al filed in the Office of the City Clerk January 30th, 1928, under Document No. 218965, against the paving and otherwise improving of LANDIS STREET, in said City, under Resolution of Intention No. 44064, adopted by the Common Council, January 3rd, 1928, be, and the said protest is hereby sustained.

#### RESOLUTION NO. 44340

BE IT RESOLVED, by the Common Council of the City of San Diego, as follows: That the plans, drawings, typical cross-sections and specifications for the grading and paving of the ALLEY IN BLOCK 5, HARTLEY'S NORTH PARK AND BLOCK D, McFADDEN AND BUXTON'S NORTH PARK? between the south line of Wightman Street and the north line of Landis Street, in the City of San Diego, California, as prepared by the City Engineer of said City, and filed in the Office of the City Clerk of said City, December-31, 1927, under Document No. 217477, be, and the same are hereby approved and adopted as the official plans, drawings, typical cross-sections and specifications for doing the said work and making said improvement.

AND BE IT FURTHER RESOLVED, that that certain plat No. 1150, showing the exterior boundaries of the district of lands in said City to be included in the assessment for said improvement, within the limits above mentioned, be, and the same is hereby approved; and the City Clerk of said City is hereby directed to file said plat in the Office of the City Engin-

eer of said City.

#### RESOLUTION NO. 44341

BE IT RESOLVED, by the Common Council of the City of San Diego, as follows: That the plans, drawings, typical cross-sections and specifications for the grading paving and otherwise improving of the ALLEY IN BLOCK 275, SAN DIEGO LAND & TOWN COMPANY'S ADDITION, between the southeasterly line of Evans Street and the northwesterly line of Sampson Street, in the City of San Diego, California, as prepared by the City Engineer of said City, and filed in the Office of the City Clerk of said City, January 7, 1928, under Document No. 217975, be, and the same are hereby approved and adopted as the official plans, drawings, typical cross-sections and specifications for doing the said work and making said improvement. AND BE IT FURTHER RESOLVED, that that certain plat No. 1206, showing the exterior boundaries of the district of lands in said City, to be included in the assessment for the improvement of said alley, within the limits above mentioned, be, and the same is hereby approved; and the City Clerk of said City is hereby directed to file said plat in the Office of the City Engineer of said City.

# RESOLUTION NO. 44342

BE IT RESOLVED, by the Common Council of the City of San Diego, as follows:

That the plans, drawings, typical cross-sections and specifications for the grading, paving and otherwise improving of WORKS PLACE, between the southerly line of Works Avenue and the northerly line of the Alley in Block J, University Heights Subdivision of Pueblo Lot 1113; of the ALLEY IN BLOCK J, UNIVERSITY HEIGHTS SUBDIVISION OF PUEBLO LOT 1113, between the east line of 30th Street and the westerly line of Boundary Street; and of 30TH STREET, between Works Avenue and Adams Avenue, in the City of San Diego, California, as prepared by the City Engineer of said City, and filed in the Office of the City Clerk of said City, December 31,1927, under Document No. 217473, be, and the same are hereby approved and adopted as the official plans, drawings, typical cross-sections and specifications for doing the said work and making said improvement.

AND BE IT FURTHER RESOLVED; that that certain plat No. 1180, showing the exterior boundaries of the district of lands in said City to be included in the assessment for the improvement of said Works Place, Alley in Block J, University Heights Subdivision of Pueblo Lot 1113, and 30th Street, within the limits above mentioned, be, and the same is hereby approved; and the City Clerk of said City is hereby directed to file said plat in the Office of the City Engineer of said City.

# RESOLUTION NO. 44343

BE IT RESOLVED, by the Common Council of the City of San Diego, as follows: That the plans, drawings, typical cross-sections and specifications for the paving and otherwise improving of GENTER STREET, between the easterly line of La Jolla Boulevard and the southerly production of the westerly line of Girard Avenue; and the construction of a water main in LA JOLLA BOULEVARD, between the westerly prolongations of the north and south lines of Genter Street, in the City of San Diego, California, as prepared by the City Engineer of said City, and filed in the Office of the City Clerk of said City December 31, 1927, under Document No. 217476, be, and the same are hereby approved and adopted as the Official plans, drawings, typical cross-sections and specifications for doing the said work and making said improvement.

AND BE IT FURTHER RESOLVED, that that certain plat No. 1196, showing the exterior boundaries of the district of lands in said City to be included in the assessment for the im provement of said Genter Street and La Jolla Boulevard, within the limits above mentioned, be, and the same is hereby approved; and the City Clerk of said City is hereby directed to file said plat in the Office of the City Engineer of said City.

#### R-ESOLUTION NO. 44344

23

BE IT RESOLVED, by the Common Council of the City of San Diego, as follows: That the plans, drawings, typical cross-sections and specifications for the grading, paving and construction of sidewalks and curbs in HOWARD AVENUE, between the east line of Idaho Street and the west line of Iowa Street, in the City of San Diego, California, as prepared by the City Engineer of said City, and filed in the Office of the City Clerk of said City, December 31, 1927, under Document No. 217474, be, and the same are hereby approved and adopted as the official plans, drawings, typical cross-sections and specifications for doing the said work and making said improvement.

AND BE IT FURTHER RESOLVED, that that certain plat No. 1081, showing the exterior boundaries of the district of lands in said City to be included in the assessment for the improvement of said Howard Avenue, within the limits above mentioned, be, and the same is here by approved; and the City Clerk of said City is hereby directed to file said plat in the Office of the City Engineer of said City.

> RESOLUTION OF AWARD NO. 44345 VOLTAIRE STREET, MUIR AVENUE, BRIGHTON AVENUE, CAPE MAY AVENUE, SARATOGA AVENUE, NEWPORT AVENUE, NIAGARA AVENUE, GUIZOT STREET, and BACON STREET.

RESOLVED, that the Common Council of the City of San Diego, California, having in open session on the 24th day of January, 1928, opened, examined and publicly declared all sealed proposals or bids for the following work to be done and improvement to be made in said City, to-wit:

All the Street work and improvement described in Resolution of Intention No. 43715, adopted by the Common Council, November 28, 1927, and on file in the Office of the City Clerk of said City, for the grading, paving and otherwise improving of VOLTAIRE STREET, MUIR AVENUE, BRIGHTON AVENUE, CAPE MAY AVENUE, SARATOGA AVENUE, NEWPORT AVENUE, NIAGARA AVENUE, GUIZOT STREET, and BACON STREET, in said City, within the limits and as particularly described in said Resolution of Intention.

For a particular description of the work reference is hereby made to said Resolution of Intention.

The costs and expenses of said work and improvement are to be assessed upon the district which is more particularly described in said Resolution of Intention.

The said Common Council determined that serial bonds extending over a period of nine years from the second day of January next succeeding the fifteenth day of the next November following their date, bearing interest at the rate of seven per cent. per annum, shall be issued to represent assessments of twenty-five dollars or more for the expenses of said work and improvement, as provided by the Improvement Act of 1911, and amendments thereto. For further particulars, reference is hereby made to said Resolution of Intention. Said Common Council hereby rejects all of said proposals or bids, except the next herein mentioned, and hereby awards the contract for said work or improvement to the lowest, regular, responsible bidder, to-wit: to BERT NOBLE at the prices named in his bid, for said work, on file in theoffice of theClerk of said City of San Diego, to-wit: Excavation, per cubic yd., \$ 0.40 Embankment, per cubic yd., \$ 0.15 Pavement, per sq. foot, \$ 0.175 Sidewalk, per sq. foot, \$ 0.17 Curb, per lineal foot, \$ 0.52 Surfacing of existing gutters, per square foot, \$ 0.13 Fire hydrants with connection to main, EACH, \$ 140.00 Water services, EACH, \$ 16.00 4" sewer laterals, EACH, \$ 20.00 Six-inch sewer laterals, EQCH, \$20.00 Four-inch water main with all appurtenances, laid, per lin. ft. \$ 1.05 Six-inch water main with all appurtenances, laid, per lin. ft. Two-inch water main with all appurtenances, laid, per lin. ft. \$ 1.30 # 1.00 \$ 2.30 14-inch D.S. concrete pipe culvert, laid, per lineal foot, 18-inch R.C. pipe storm drain, M.S., laid, per lineal foot, \$ 2.60 18-inch R.C. pipe culvert, M.S., laid, per lineal foot, \$ 2.60 24" x 42" R.C. storm drain, laid, per lineal foot, \$ 8.75 Std. type B storm drain cleanouts, EACH, \$ 60.00 10' type B2 curb inlets, EACH, \$ 120.00

15' type G curb inlets, EACH, \$ 130.00 20' type B2 curb inlets, EACH, \$ 140.00

Std. type A storm drain cleanouts, Each, \$ 80.00

15' type B2 curb inlets, EACH, \$ 130.00

Eight-inch water main with all appurtenances, laid, per lin. ft. \$ 1.60

Ten-inch water main with all appurtenances, laid, per lin. ft. \$ 2.20 The City Clerk of said City is hereby directed to cause a notice of this award to be published twice in the Evening Tribune, a daily newspaper published and circulated in said City, and hereby designated for that purpose by said Common Council.

Passed and adopted by the said Common Council of the said City of San Diego, California, this 30th day of January, 1928, by the following vote, to-wit: AYES-Councilmen Bruschi, Maire and McMullen NOES-None

ABSENT-Councilmen Dowell and Seifert

President of the Common Council of the City of San Diego, California. I HEREBY CERTIFY that the above and foregoing Resolution of Award was passed by the Common Council of the saidCity of San Diego, at the time and by the vote above stated. ALLEN H. WRIGHT

> City Clerk of the City of San Diego, California, and Ex-Officio Clerk of the Common Council of the City of San Diego. By CLARK M. FOOTE, JR.,

HARRY C. CLARK

Deputy.

RESOLUTION OF AWARD NO. 44346 POLK AVENUE.

RESOLVED, that the Common Council of the City of San Diego, California, having in open session on-the 24th day of January, 1928, opened, examined and publicly declared all sealed proposals or bids for the following work to be done and improvement to be made in said City, to-wit:

All the Street work described in Resolution of Intention No. 43635, adopted by the Common Council, November 21, 1927, and on file in the Office of the City Clerk of said City, for the paving and curbing of POLK AVENUE, in said City, within the limits and as particularly described in said Resolution of Intention.

For a particular description of the work reference is hereby made to said Resolution of Intention.

The costs and expenses of said work and improvement are to be assessed upon the district which is more particularly described in said Resolution of Intention.

The said Common Council determined that serial bonds extending over a period of nine years from the second day of January next succeeding the fifteenth day of the next November following their date, bearing interest at the rate of seven per cent. per annum, shall be issued to represent assessments of twenty-five dollars or more for the expenses of said work and improvement, as provided by the Improvement Act of 1911, and amendments thereto.

For further particulars, reference is hereby made to said Resolution of Intention. Said Common Council hereby rejects all of said proposals or bids, except the next herein mentioned, and hereby awards the contract for s aid work or improvement to the lowest, regular, responsible bidder, to-wit: To G. R. DALEY at the prices named in his bid, for said work, on file in the Office of the Clerk of said City of San Diego, to-wit:

Pavement, per square foot, \$ 0.20 Curb, per lineal foot, \$ 0.65

The City Clerk of said City is hereby directed to cause a notice of this award to be published twice in the Evening Tribune, a daily newspaper published and circulated in said City, and hereby designated for that purpose by said Common Council.

Passed and adopted by the said Common Council of the said City of San Diego, California, this 30th day of January, 1928, by the following vote, to-wit: AYES-Councilmen Bruschi, Maire and McMullen NOES-None

ABSENT-Councilmen Dowell and Seifert

HARRY C. CLARK

President of the Common Council of the City of San Diego, California. I HEREBY CERTIFY that the above and foregoing Resolution of Award was passed by the Common Council of the said City of San Diego, at the time and by the vote above stated. ALLEN H. WRIGHT

City Clerk of the City of San Diego, California, and Ex-Officio Clerk of the Common Council of the City of San Diego.

(SEAL)

(SEAL)

By CLARK M. FOOTE', JR.,, Deputy.

# RESOLUTION OF AWARD NO. 44347

E STREET.

RESOLVED, that the Common Council of the City of San Diego, California, having in open session on the 24th day of January, 1928; opened, examined and publicly declared all sealed proposals or bids for the following work to be done and improvement to be made in saild City, to-wit:

All theStreet work and improvement described in Resolution of Intention No. 43636, adopted by the Common Council of said City on November 21, 1927, and on file in the Office of the City Clerk of said City, for the paving and otherwise improving of E STREET, in said City, within the limits and as particularly described in said Resolution of Intention.

For a particular description of the work reference is hereby made to said Resolution of Intention.

The costs and expenses of said work and improvement are to be assessed upon the district which is more particularly described in said Resolution of Intention.

The said Common Council determined that serial bonds extending over a period of nine years from the second day of January next succeeding the fifteenth day of the next November following their date, bearing interest at the rate of seven per cent. per annum, shall be issued to represent assessments of twenty-five dollars or more for the expenses of said work and improvement, as provided by the Improvement Act of 1911, and amendments thereto.

For further particulars, reference is hereby made to said Resolution of Intention. Said Common Council hereby rejects all of said proposals or bids, except the next herein mentioned, and hereby awards the contract for said work or improvement to the lowest, regular, responsible bidder, to-wit: To WATSON & SUTTON at the prices named in its bid, for said work, on file in the office of the Clerk of said City of San Diego, to-wit:

Pavement, per square foot, \$ 0.194 \$27.50 Water services, EACH, Water main with all appurtenances, laid, per lineal foot, \$ 1.60 The City Clerk of said City is hereby directed to cause a notice of this award to be published twice in the Evening Tribune, a daily newspaper published and circulated in said City, and hereby designated for that purpose by said Common Council. Passed and adopted by the said Common Council of the said City of San Diego, California, this 30th day of January, 1928, by the following vote, to-wit: AYES-Councilmen Bruschi, Maire and McMullen NOES-None ABSENT-Councilmen Dowell and Seifert HARRY C. CLARK President of the Common Council of the City of San Diego, California. I HEREBY CERTIFY that the above and foregoing Resolution of Award was passed by the Common Council of thesaid City of San Diego, at the time and by the vote above stated. ALLEN H. WRIGHT City Clerk of the City of San Diego, California, and Ex-Officio Clerk of the Common Council of the City of San Diego. (SEAL) By CLARK M. FOOTE, JR., Deputy. **RESOLUTION OF AWARD NO. 44348** WOOLMAN AVENUE RESOLVED, that the Common Council of the City of San Diego, California, having in open session on the 24th day of January, 1928, opened, examined and publicly declared all sealed proposals or bids for the following work to be done and improvement to be made in said City, to-wit: All the Street work and improvement described in Resolution of Intention No. 43634 adopted by the Common Council, November 21, 1927, and on file in the Office of the City Clerk of said City, for the grading, paving and otherwise improving of WOOLMAN AVENUE, in said City, within the limits and as particularly described in said Resolution of Intention. For a particular description of the work reference is hereby made to said Resolution of Intention. The costs and expenses of said work and improvement are to be assessed upon the district which is more particularly described in said Resolution of Intention. The said Common Council determined that serial bonds extending over a period of nine years from the second day of January next succeeding the fifteenth day of the next November following their date, bearing interest at the rate of seven per cent. per annum, shall be issued to represent assessments of twenty-five dollars or more for the expenses of said work and improvement, as provided by the Improvement Act of 1911, and amendments theret. For further particulars, reference is hereby made to said Resolution of Intention. Said Common Council hereby rejects all of said proposals or bids, except the next herein mentioned, and hereby awards the contract for said work or improvement to the lowest, regular, responsible bidder, to-wit: To NELSON & SLOAN at the prices named in its bid, for said work, on file in the Office of the Clerk of said City of San Diego, to-wit: Excavation, per cubic yard, \$ 0.40 Embankment, per cubic yard, \$ 0.01 Pavement, per square foot, \$ 0.175 24-inch R.C. pipe culvert, M.S., laid, per lineal foot, \$ 3.10 18-inch R.C. pipe culvert, M.S., laid, per lineal foot, \$ 2.23 20' type A2 curb inlets, EACH, \$ 90.00 20' type B2 curb inlets, EACH, \$ 85.00 18-inch R.C. pipe storm drain, M.S., laid, per lineal foot, \$ 2.50 Construction of retaining wall with all appurtenances, as shown on the plans, complete for the sum of \$480.00 The City Clerk of said City is hereby directed to cause a notice of this award to be published twice in the Evening Tribune, a daily newspaper published and circulated in said City, and hereby designated for that purpose by said Common Council. Passed and adopted by the said Common Council of the said City of San Diego, California, this 30th day of January, 1928, by the following vote, to-wit: AYES-Councilmen Bruschi, Maire and McMullen NOES-None ABSENT-Councilmen Dowell and Seifert HARRY C. CLARK President of the Common Council of the City of San Diego, California. I HEREBY CERTIFY that the above and foregoing Resolution of Award was passed by

;

the Common Council of the said City of San Diego, at the time and by the vote above stated. ALLEN H. WRIGHT City Clerk of the City of San Diego, California, and Ex-Officio Clerk of the Common Council of the City of San Diego. By CLARK M. FOOTE, JR., Deputy.

TEAK STREET, S STREET, T STREET, 38TH STREET, 39TH STREET, WOOLMAN AVENUE AND PUBLIC RIGHT-OF-WAY.

RESOLVED, by the Common Council of the City of San Diego, California, that the public interest and convenience require the work hereinafter described to be done, and therefore the said Common Council hereby orders the following work to be done and improvement to be made in said City, to-wit:

All the Street work and improvement described in Resolution of Intention No. 43850 adopted by the Common Council, December 12, 1927, and on file in the Office of the City Clerk of said City, for the grading and otherwise improving of TEAK STREET, S STREET, T STREET, 38TH STREET, 39TH STREET, WOOLMAN AVENUE and PUBLIC RIGHT-OF-WAY, in said City, within the limits a and as particularly described in said Resolution of Intention.

For a particular description of the work reference is hereby made to said Resolution of Intention.

The costs and expenses of said work and improvement are to be assessed upon the district which is more particularly described in said Resolution of Intention.

The said Common Council determined that serial bonds extending over a period of nine years from the second day of January next succeeding the fifteenth day of the next November following their date, bearing interest at the rate of seven per cent. per annum, shall be issued to represent assessments of twenty-five dollars or more for the expenses of said work and improvement, as provided by the Improvement Act of 1911, and amendments thereto. For further particulars, reference is hereby made to said Resolution of Intention. The City Clerk of said City is hereby directed to post conspicuously for five (5) days, on or near the Council chamber door of the said Common Council, in the manner and form required by law, a notice with specifications inviting sealed proposals or bids for doing the work ordered; and said Clerk is hereby directed to publish twice in The Evening Tribune, a daily newspaper published and circulated in said City, and hereby designated for that purpose by said Common Council a notice inviting such proposals for doing the said work, and referring to the specifications posted or on file.

and and a second second

Passed and adopted by the Common Council of the said City of San Diego, California, this 30th day of January, 1928, by the following vote, to-wit: AYES-Councilmen Bruschi, Maire and McMullen NOES-None ABSENT-Councilmen Dowell and Seifert

HARRY C. CLARK President of the Common Council of the City of San Diego, California. I HEREBY CERTIFY that the above and foregoing Resolution Ordering Work was passed by the Common Council of the said City of San Diego, at the time and by the vote above stated. ALLEN H. WRIGHT

City Clerk of the City of San Diego, California, and Ex-Officio Clerk of the Common Council of the City of San Diego. By CLARK M. FOOTE; JR.,

Deputy

#### RESOLUTION ORDERING WORK NO. 44350

FILBERT STREET, THOR STREET, VESTA STREET AND WODEN-STREET. RESOLVED, by the Common Council of the City of San Diego, California, that the public interest and convenience require the work hereinafter described to be done, and therefore the said Common Council hereby orders the following work to be done and improvement to be made in said City, to-wit:

All the Street work and improvement described in Resolution of Intention No. 43851 adopted by the Common Council, December 12, 1927, and on file in the Office of the City Clerk of said City, for the grading and otherwise improving of FILBERT STREET, THOR STREET, VESTA STREET and WODEN STREET, in said City, within the limits and as particularly described in said Resolution of Intention.

For a particular description of the work reference is hereby made to said Resolution of Intention.

The costs and expenses of said work and improvement are to be assessed upon the district which is more particularly described in said Resolution of Intention.

The said Common Council determined that serial bonds extending over a period of nine years from the second day of January next succeeding the fifteenth day of the next November following their date, bearing interest at the rate of seven per cent. per annum, shall be issued to represent assessments of twenty-five dollars or more for the expenses of said work and improvement, as provided by the Improvement Act of 1911, and amendments thereto.

For further particulars, reference is hereby made to said Resolution of Intention. The City Clerk of said City is hereby directed to post conspicuously for five (5) days, on or near the Council chamber door of the said Common Council, in the manner and form required by law, a notice with specifications inviting sealed proposals or bids for doing the work ordered; and said Clerk is hereby directed to publish twice in the Evening Tribune, a daily newspaper published and circulated in said City, and hereby designated for that purpose by said Common Council a notice inviting such proposals for doing the said work, and

referring to the specifications posted or on file. Passed and adopted by the Common Council of the said City of San Diego, California, this 30th day of January, 1928, by the following vote, to-wit: AYES-Councilmen Bruschi, Maire and McMullen NOES-None

ABSENT-Councilmen Dowell and Seifert

HARRY C. CLARK

President of the Common Council of the City of San Diego, California. I HEREBY CERTIFY that the above and foregoing Resolution Ordering Work was passed by the Common Council of the said City of San Diego, at the time and by the vote above stated.

ALLEN H. WRIGHT City Clerk of the City of San Diego, California, and Ex-Officio Clerk of the Common Council of the City of San Diego. By CLARK M. FOOTE, JR.,

(SEAL)

(SEAL)

Deputy.

#### RESOLUTION ORDERING WORK NO. 44351 AUBURN DRIVE.

RESOLVED, by the Common Council of the City of San Diego, California, that the public interest and convenience require the work hereinafter described to be done, and therefore the said Common Council hereby orders the following work to be done and improvement to be made in said City, to-wit:

All the Street work and improvement described in Resolution of Intention No. 43915 adopted by the Common Council, December 19, 1927, and on file in the Office of the City Clerk of said City, for the paving and otherwise improving of AUBURN DRIVE, in said City, within the limits and as particularly described in said Resolution of Intention.

For a particular description of the work reference is hereby made to said Resolution of Intention.

The costs and expenses of said work and improvement are to be assessed upon the district which is more particularly described in said Resolution of Intention.

The said Common Council determined that serial bonds extending over a period of nine years from the second day of January next succeeding the fifteenth day of the next November following their date, bearing interest at the rate of seven per cent. per annum, shall be issued to represent assessments of twenty-five dollars or more for the expenses of said work and improvement, as provided by the Improvement Act of 1911, and amendments thereto. *Hor further Particulars, reference is hereby hade to raid Resolution of Intertion* The City Clerk of said City is hereby directed to post conspicuously for five(5)

The City Clerk of said City is hereby directed to post conspicuously for five(5) days, on or near the Council chamber door of the said Common Council, in the manner and form required by law, a notice with specifications inviting sealed proposals or bids for doing the work orderéd; and said Clerk is hereby directed to publish twice in the Evening Tribune, a daily newspaper published and circulated in said City, and hereby designated for that purpose by said Common Council a notice inviting such proposals for doing the said work, and referring to the specifications posted or on file. Passed and adopted by the Common Council of the said City of San Diego, California, this 30th day of January, 1928, by the following vote, to-wit: AYES-Councilmen Bruschi, Maire and McMullen an NOES-None ABSENT-Councilmen Dowell and Seifert HARRY C. CLARK President of the Common Council of the City of San Diego, California. I HEREBY CERTIFY that the above and foregoing Resolution ordering Work was passed by the Common Council of the said City of San Diego, at the time and by the vote above stated. ALLEN H. WRIGHT City Clerk of the City of San Diego, California, and Ex-Officio C lerk of the Common Council of the City of San Diego. (SEAL) By CLARK M. FOOTE, JR., Deputy. **RESOLUTION ORDERING WORK NO. 44352** SANITARY SEWER SYSTEM IN PORTIONS OF MIDDLETOWN. OLD SAN DIEGO? UNIVERSITY HEIGHTS AND MISSION VALLEY DIS-TRICTS. RESOLVED, by the Common Council of the City of San Diego, California, that the public interest and convenience require the work hereinafter described to be done, and there fore the said Common Council hereby orders the following work to be done and improvement to be made in said City, to-wit: All the improvement described in Resolution of Intention No. 43964, adopted by the Common Council, December 27, 1927, and on file in the Office of the City Clerk of said City, for the construction and installation of a SANITARY SEWER SYSTEM IN PORTIONS OF MIDDLETOWN, OLD SAN DIEGO, UNIVERSITY HEIGHTS AND MISSION VALLEY DISTRICTS, in said City, within the limits and as particularly described in said Resolution of Intention. For a particular description of the work reference is hereby made to said Resolution of Intention. The costs and expenses of said work and improvement are to be assessed upon the district which is more particularly described in said Resolution of Intention. The said Common Council determined that serial bonds extending over a period of nine years from the second day of January next succeeding the fifteenth day of the next November following their date, bearing interest at the rate of seven per cent. per annum, shall be issued to represent assessments of twenty-five dollars or more for the expenses of said work and improvement, as provided by the Improvement Act of 1911, and amendments theret. For further particulars, reference is hereby made to said Resolution of Intention. The City Clerk of said City is hereby directed to post conspicuously for five (5) days, on or near the Council chamber door of the said Common Council, in the manner and form required by law, a notice with specifications inviting sealed proposals or bids for doing the work ordered; and said Clerk is hereby directed to publish twice in the Evening Tribune, a daily newspaper published and circulated in said City, and hereby designated for that purpose by said Common Council a notice inviting such proposals for doing the said work, and referring to the specifications posted or on file. Passed and adopted by the Common Council of the said City of San Diego, California, this 30th day of January, 1928, by the following vote, to-wit: AYES-Councilmen Bruschi, Maire and McMullen NOES-None ABSENT-Councilmen Dowell and Seifert HARRY C. CLARK President of the Common Council of the City of San Diego, California I HEREBY CERTIFY that the above and foregoing Resolution Ordering Work was passed by the Common Council of the said City of San Diego, at the time and by the vote above stated. ALLEN H. WRIGHT City Clerk of the City of San Diego, California, and Ex-Officio Clerk of the Common Council of the City of San Diego. (SEAL) By CLARK M. FOOTE, JR., Deputy. RESOLUTION OF INTENTION NO. 44353 GENTER STREET AND LA JOLLA BOULEVARD. RESOLVED, that it is the intention of the Common Council of the City of San Diego,

California, to order the following work to be done and improvement to be made in said City, to-wit:

That portions of GENTER STREET, in said City, between the easterly line of La Jolla Boulevard and the southerly production of the westerly line of Girard Avenue, be paved with a Portland cement concrete pavement, and that cement concrete curbs, cement concrete sewer main, connections, fittings and appurtenances, cement concrete dead end and appurtenances, cement concrete sewer laterals and appurtenances, cast iron water main, connections, fittings and appurtenances, cast iron gate valves, valve boxes and covers, cast iron fire hydrants, connections, fittings and appurtenances, and copper water service connections and appurtenances be constructed therein;

That the said work hereinabove described on GENTER STREET, between the easterly line of La Jolla Boulevard and the westerly line of Eads Avenue, shall be done to the modified grade shown and indicated upon the plans and profiles on file in the Office of the City Clerk of said City, and hereinafter referred to; and reference is hereby made to said plans and profiles for the description of the grade at which the work is to be done.

That a cast iron water main, connections, fittings and appurtenances be constructed in portions of LA JOLLA BOULEVARD, in said City, between the westerly prolongations of the north and south lines of Genter Street.

All of the said work hereinbefore generally described shall be constructed in the manner, at the locations, within the limits, of the materials, and of the dimensions as shown upon and in accordance with the plans, profiles, drawings, typical cross-sections and specifications therefor contained in Document No. 217476, on file in the Office of the City Clerk of said City, and copies of which are on file in the Office of the City Engineer of said City, and by this reference thereto all said plans, profiles, drawings, typical cross-sections and specifications are made a part hereof.

The said Common Council hereby determines and declares that serial bonds shall be issued to represent each assessment of twenty-five dollars or more remaining unpaid after the full expiration of thirty days from the date of the warrant, to represent the expenses of said work and improvement. Said serial bonds shall extend over a period of nine years from the second day of January next succeeding the fifteenth day of the next November following their date, and an even annual proportion of the principal sum thereof shall be payable by coupon on the second day of January every year after the fifteenth day of the next November following their date until the whole is paid. Said bonds shall bear interest at the rate of seven per cent. per annum, interest payable semi=annually by coupon, on all sums unpaid until the whole of said principal and interest are paid. Said bonds shall be issued and the principal and interest thereof shall be-paid under and in pursuance of the Improvement Act of 1911, and amendments thereto.

That the contemplated work and improvement hereinbefore mentioned is in the opinion of said Common Council of more than local and ordinary public benefit, and the expenses of such work and improvement are made chargeable upon the district hereinafter described, and said Common Council does hereby declare said district to be the district benefited by said work and improvement, and to be assessed to pay the costs and expenses thereof. Said district is described as follows, to-wit: All that real property in the said City of San Diego included within the exterior boundary lines of said district, as shown upon that certain plat No. 1196, indicating the exterior boundary lines of such district, which plat, approved by the Common Council, is on file in the Office of the City Engineer of said City; excepting therefrom all public streets, roads, alleys, avenues and highways. Reference is hereby made to said plat for a particular description of such district.

NOTICE IS HEREBY GIVEN, that on Monday, the 27th day of February, 1928, at 10:00 o'clock A.M., in the Council Chamber of the City Hall of said The City of San Diego, any and all persons having any objections to the proposed work or improvement, or to the modified grade to which said work is to be done, may appear before said Common Council and show cause why said proposed improvement should not be carried out in accordance with this Resolution.

That the Clerk of said City be, and he is hereby directed to cause this Resolution of Intention to be published twice in the Evening Tribune, a daily newspaper published and circulated in said City, and hereby designated for that purpose by the Common Council.

That the Street Superintendent of said City shall, after the adoption of this Resolution of Intention, cause to be conspicuously posted along the line of said contemplated work or improvement, at not more than three hundred feet in distance apart, but not less than three in all, notices of the passage of this Resolution of Intention, and when the work to be done is only upon an entire crossing or intersection, or any part thereof, he shall cause such notices to be conspicuously posted in front of each quarter block or irregular block liable to be assessed, and when the work is chargeable upon a district, he shall cause such notices to be conspicuously posted upon all open streets within such district at not more than three hundred feet in distance apart on each Street so posted; all in the time, form and manner required by law; and thereupon said Superintendent of Streets shall cause to be filed in the Office of the City Clerk of said City, an affidavit showing the posting of said notices of improvement.

The Common Council does not deem it advisable that the Clerk mail copies of the notice of improvement to owners or reputed owners, and he is not required to mail the same.

All of theherein proposed work shall be done in pursuance of an Act of the Legislature of the State of California, designated as the "Improvement Act of 1911", approved April 7, 1911, and amendments thereto.

Passed and adopted by the said Common Council of the said City of San Diego, California, this 30th day of January, 1928, by the following vote, to-wit: AYES-Councilmen Bruschi, Maire and McMullen NOES-None

ABSENT-Councilmen Dowell and Seifert

HARRY C. CLARK-

By CLARK M. FOOTE, JR.,

Deputy.

City Clerk of the City of San Diego, California, and Ex-Officio

Clerk of the Common Council of the City of San Diego.

President of the Common Council of the City of San Diego, California. I HEREBY CERTIFY that the above and foregoing Resolution of Intention was passed by the Common Council of the said City of San Diego, at the time and by the vote above stated. ALLEN H. WRIGHT

(SEAL)

# RESOLUTION OF INTENTION NO. 44354 ALLEY IN BLOCK 275, SAN DIEGO LAND & TOWN COMPANY'S

ADDITION.

RESOLVED, that it is the intention of the Common Council of the City of San Diego, California, to order the following work to be done and improvement to be made in said City, to-wit:

That the ALLEY IN BLOCK 275, SAN DIEGO LAND & TOWN COMPANY'S ADDITION, in said City, between the southeasterly line of Evans Street and the northwesterly line of Sampson Street, be graded, and paved with a Portland cement concrete sewer laterals and appurtenance's be constructed therein. All of the said work hereinbefore generally described shall be constructed in the manner, at the locations, within the limits, of the materials, and of the dimensions as shown upon and in accordance with the plans, profiles, drawings, typical cross-sections and specifications therefor contained in Document No. 217975, on file in the Office of the City Clerk of said City, and copies of which are on file in the Office of the City Engineer of said City, and by this Reference thereto all said plans, profiles, drawings, typical cross-sections and specifications are made a part hereof. The said Common Council hereby determines and declares that serial bonds shall be issued to represent each assessment of twenty-five dollars or more remaining unpaid after the full expiration of thirty days from the date of the warrant, to represent the expenses of said work and improvement. Said serial bonds shall extend over a period of nine years from the second day of January next succeeding the fifteenth day of the next November following their date, and an even annual proportion of the principal sum thereof shall be payable by coupon on the second day of January every year after the fifteenth day of the next November following their date until the whole is paid. Said bonds shall bear interest at the rate of seven per cent. per annum, interest payable semi-annually by coupon, on all sums unpaid until the whole of said principal and interest are paid. Said bonds shall be issued and the principal and interest thereof shall be paid under and in pursuance of the Improvement Act of 1911, and amendments thereto. That the contemplated work and improvement hereinbefore mentioned is in the opinion of said Common Council of more than local and ordinary public benefit, and the expenses of such work and improvement are made chargeable upon the district hereinafter described, and said Common Council does hereby declare said district to be the district benefited by said work and improvement, and to be assessed to pay the costs and expenses thereof. Said district is described as follows, to-wit: All that real property in the said City of San

Diego included within the exterior boundary lines of said district, as shown upon that certain plat No. 1206, indicating the exterior boundary lines of such district, which plat, approved by the Common Council, is on file in the Office of the City Engineer of said City; excepting therefrom all public streets, roads, alleys, avenues and highways. Reference is hereby made to said plat for a particular description of such district.

NOTICE IS HEREBY GIVEN, that on Monday, the 27th day of February, 1928, at 10:00 o'clock A.M., in the Council Chamber of the City Hall of said The City of San Diego, any and all persons having any objections to the proposed work or improvement may appear before said Common Council and show cause why said proposed improvement should not be carried out in accordance with this Resolution.

That the Clerk of said City be, and he is hereby directed to cause this Resolution of Intention to be published twice in the Evening Tribune, a daily newspaper published and circulated in said City, and hereby designated for that purpose by the Common Council.

That the Street Superintendent of said City shall, after the adoption of this Resolution of Intention, cause to be conspicuously posted along the line of said contemplated work or improvement, at not more than three hundred feet in distance apart, but not less than three in all, notices of the passage of this resolution of intention, and when the work to be done is only upon an entire crossing or intersection, or any part thereof, he shall cause such notices to be conspicuously posted in front of each quarter block or irregular block liable to be assessed, and when thework is chargeable upon a district, he shall cause such notices to be conspicuously posted upon all open Streets within such district at not more than the than three hundred feet in distance apart on each street so posted; all in the time, form and manner required by law; and thereupon said Superintendent of Streets shall cause to be filed in the Office of the City Clerk of said City, an affidavit showing the posting of said notices of improvement.

The Common Council does not deem it advisable that the Clerk mail copies of the Notice of Improvement to owners or reputed owners, and he is not required to mail the same.

All of the herein proposed work shall be done in pursuance of an Act of the Legislature of the State of California, designated as the "Improvement Act of 1911," approved April 7, 1911, and amendments thereto.

Passed and adopted by the said Common Council of the said City of San Diego, California, this 30th day of January, 1928, by the following vote, to-wit: AYES-Councilmen Bruschi, Maire and McMullen NOES-None

ABSENT-Councilmen Dowell and Seifert

#### HARRY C. CLARK

President of the Common Council of the City of San Diego, California. I HEREBY CERTIFY that the above and foregoing Resolution of Intention was passed by the Common Council of the said City of San Diego, at the time and by the vote above stated. ALLEN H. WRIGHT

(SEAL)

390

City Clerk of the City of San Diego, California, and Ex-Officio Clerk of the Common Council of the City of San Diego.

By CLARK M. FOOTE, Jr., Deputy.

RESOLUTION OF INTENTION NO. 44355 ALLEY IN BLOCK 5, HARTLEY'S NORTH- PARK AND BLOCK D, McFADDEN AND BUXTON'S NORTH PARK.

RESOLVED, that it is the intention of the Common Council of the City of San Diego, California, to order the following work to be done and improvement to be made in said City, to-wit:

That the ALLEY IN BLOCK 5, HARTLEY'S NORTH PARK AND BLOCK D, McFADDEN AND BUXTON'S NORTH PARK, in said City, between the south line of Wightman Street and the north line of Landis Street, be graded, and paved with a Portland cement concrete pavement.

All of the said work hereinbefore generally described shall be constructed in the manner, at the locations, within the limits, of the materials, and of the dimensions as shown upon and in accordance with theplans, profiles, drawings, typical cross-sections and specifications therefor contained in Document No. 217477, on file in the Office of the City Clerk of said City, and copies of which are on file in the Office of the City Engineer of said City, and by this reference thereto all said plans, profiles, drawings, typical cross-sections and specifications are made a part hereof.

The said Common Council hereby determines and declares that serial bonds shall be issued to represent each assessment of twenty-five dollars or more remaining unpaid after the full expiration of thirty days from the date of the warrant, to represent the expenses of said work and improvement. Said serial bonds shall extend over a period of nine years from the second day of January next succeeding the fifteenth day of the next November following their date, and an even annual proportion of the principal sum thereof shall be payable by coupon on the second day of January every year after the fifteenth day of the next November following their date until the whole is paid. Said bonds shall bear interest at the rate of seven per cent. per annum, interest payable semi-annually by coupon, on all sums unpaid until the whole of said principal and interest are paid. Said bonds shall be issued and the principal and interest thereof shall be paid under and in pursuance of the Improvement Act of 1911, and amendments thereto. That the contemplated work and improvement hereinbefore mentioned is in the opinion of said Common Council of more than local and ordinary public benefit, and the expenses of such work and improvement are made chargeable upon the district hereinafter described, and said Common Council does hereby declare said district to be the district benefited by said work and improvement, and to be assessed to pay the costs and expenses thereof. Said district is described as follows, to-wit: All that real property in the said City of San Diego included within the exterior boundary lines of said district, as shown upon that certain plat No. 1150, indicating the exterior boundary lines of such district, which plat, approved by theCommon Council, is on file in the Office of the City Engineer of said City; excepting therefrom all public streets, roads, alleys, avenues and highways. Reference is hereby made to said plat for a particular description of such district.

NOTICE IS HEREBY GIVEN, that on Monday, the 27th day of February, 1928, at 10:00 o'clock A.M., in the Council Chamber of the City Hall of said The City of San Diego, any and all persons having any objections to the proposed work or improvement may appear before said Common Council and show cause why said proposed improvement should not be carried out in accordance with this Resolution.

That the Clerk of said City be, and he is hereby directed to cause this Resolution of Intention to be published twice in the Evening Tribune, a daily newspaper published and circulated in said City, and hereby designated for that purpose by the Common Council. That the Street Superintendent of said City shall, after the adoption of this Resolution of Intention, cause to be conspicuously posted along the line of said contemplated work or improvement, at not more than three hundred feet in distance apart, but not less than three in all, notices of the passage of this Resolution of Intention, and when the work to be done is only upon an entire crossing or intersection, or any part thereof, he shall cause such notices to be conspicuously posted in front of each quarter block or irregular block liable to be assessed, and when the work is chargeable upon a district, he shall cause such notices to be conspicuously posted upon all open streets within such district at not more than three hundred feet in distance apart on each Street so posted; all in the time, form and manner required by law; and thereupon said Superintendent of Streets shall cause to be filed in the Office of theCity Clerk of said City, an affidavit showing the posting of said notices of improvement.

gen i në të gja

The Common Council does not deem it advisable that the Clerk mail copies of the Notice of Improvement to owners or reputed owners, and he is not required to mail the same.

All of theherein proposed work shall be done in pursuance of an Act of the Legislature of the State of California, designated as the "Improvement Act of 1911," approved April 7, 1911, and amendments thereto.

Passed and adopted by the said Common Council of the said City of San Diego, California, this 30th day of January, 1928, by the following vote, to-wit: AYES-Councilmen Bruschi, Maire, and McMullen NOES-None

ABSENT-Councilmen Dowell and Seifert

PT

HARRY C. CLARK

By CLARK M. FOOTE, JR.,

Deputy.

President of the Common Council of the City of San Diego, California. I HEREBY CERTIFY that the above and foregoing Resolution of Intention was passed by the Common Council of the said City of San Diego, at the time and by the vote above stated.

Clerk of the Common Council of the City of San Diego.

ALLEN H. WRIGHT City Clerk of the City of Sin Diego, California, and Ex-Officio

(SEAL)

RESOLUTION OF INTENTION NO. 44356 HOWARD AVENUE

RESOLVED, that it is the intention of the Common Council of the City of San Diego, California, to order the following work to be done and improvement to be made in said City, to-wit:

That portions of HOWARD AVENUE, in said City, between the east line of Idaho Street and the west line of Iowa Street, be graded, and paved with a two-inch asphalt concrete wearing surface laid upon a four-inch asphalt concrete base, and that cement concrete curbs and cement concrete sidewalks, be constructed therein.

All of the said work hereinbefore generally described shall be constructed in the manner, at the locations, within the limits, of the materials, and of the dimensions as shown upon and in accordance with the plans, profiles, drawings, typical cross-sections and specifications therefor contained in Document No. 217474, on file in the Office of the City Clerk of said City, and copies of which are on file in the Office of the City Engineer of said City, and by this reference thereto all said plans, profiles, drawings, typical cross-sections and specifications are made a part hereof.

The said Common Council hereby determines and declares that serial bonds shall be issued to represent each assessment of twenty-five dollars or more remaining unpaid after the full expiration of thirty days from the date of the warrant, to represent the expenses of said work and improvement. Said serial bonds shall extend over a period of nine years from the second day of January next succeeding the fifteenth day of the next November following their date, and an even annual proportion of the principal sum thereof shall be payable by coupon on the second day of January every year after the fifteenth day of the next November following their date until the whole is paid. Said bonds shall bear interest at the rate of seven per cent. per annum, interest payable semi-annually by coupon, on all sums unpaid until the whole of said principal and interest are paid. Said bonds shall be issued and the principal and interest thereof shall be paid under and in pursuance of the Improvement Act of 1911, and amendments thereto.

That the contemplated work and improvement hereinbefore mentioned is in the opinion of said Common Council of more than local and ordinary public benefit, and the expenses of such work and improvement are made chargeable upon the district hereinafter described, and said Common Council does hereby declare said district to be the district benefited by said work and improvement, and to be assessed to pay the costs and expenses thereof. Said district is described as follows, to-wit: All that real property in the said City of San Diego, included within the exterior boundary lines of said district, as shown upon that certain plat No. 1081, indicating the exterior boundary lines of such district, which plat, approved by the Common Council, is on file in the Office of the City Engineer of said City; excepting therefrom all public streets, roads, alleys, avenues and highways. Reference is hereby made to said plat for a particular description of such district. NOTICE IS HEREBY GIVEN, that on Monday, the 27th day of February, 1928, at 10:00 o'clock A.M., in the Council chamber of the City Hall of said the City of San Diego, any and all persons having any objections to the proposed work or improvement may appear before said Common Council and show cause why said proposed improvement should not be carried out in accordance with this resolution.

That the Clerk of said City be, and he is hereby directed to cause this Resolution of Intention to be published twice in the Evening Tribune, a daily newspaper published and circulated in said City, and hereby designated for that purpose by the Common Council.

That the Street Superintendent of said City shall, after the adoption of this Resolution of Intention, cause to be conspicuously posted along the line of said contemplated work or improvement, at not more than three hundred feet in distance apart, but not less than three in all, notices of the passage of this Resolution of Intention, and when the work to be done is only upon an entire crossing or intersection, or any part thereof, he shall cause such notices to be conspicuously posted in front of each quarter block or irregular block liable to be assessed, and when thework is chargeable upon a district, he shall cause such notices to be conspicuously posted upon all open Streets within such district at not more than three hundred feet in distance apart on each Street so posted; all in the time, form and manner required by law; and thereupon said Superintendent of Streets shall cause to be filed in the Office of the City Clerk of said City, an affidavit showing the posting of said notices of improvement.

The Common Council does not deem it advisable that the Clerk mail copies of the Notice of Improvement to owners or reputed owners, and he is not required to mail the same.

All of the herein proposed work shall be done in pursuance of an Act of the Legislature of the State of California, designated as the "IMprovement Act of 1911," approved April 7, 1911, and amendments thereto. Passed and adopted by the said Common Council of the said City of San Diego, California, this 30th day of January, 1928, by the following vote, to-wit: AYES-Councilmen Bruschi, Maire and McMullen NOES-None ABSENT-Councilmen Dowell and Seifert HARRY C. CLARK President of the Common Council of the City of San Diego, California. I HEREBY CERTIFY that the above and foregoing Resolution of Intention was passed by the Common Council of the said City of San Diego, at the time and by the vote above stated. ALLEN H. WRIGHT City Clerk of the City of San Diego, California, and Ex-Officio (SEAL) Clerk of the Common Council of the City of San Diego. By CLARK M. FOOTE, JR., Deputy. **RESOLUTION OF INTENTION NO. 44357** WORKS PLACE, ALLEY IN BLOCK J, UNIVERSITY HEIGHTS SUB-DIVISION OF PUEBLO LOT 1113, AND 30TH STREET. RESOLVED, that it is the intention of the Common Council of the City of San Diego, California, to order the following work to be done and improvement to be made in said City, to-wit: That portions of WORKS PLACE, in said City, between the southerly line of Works Avenue and the northerly line of the Alley in Block J, University Heights Subdivision of Pueblo Lot 1113, be graded, and paved with a Portland cement concrete pavement, and that a cast iron water main, connections, fittings and appurtenances be constructed therein; That the ALLEY IN BLOCK J, UNIVERSITY HEIGHTS SUBDIVISION OF PUEBLO LOT 1113, in said City, between the east line of 30th Street and the westerly line of Boundary Street, be graded, and paved with a Portland cement concrete pavement, and that cement concrete sewer laterals and appurtenances be constructed therein; That portions of 30TH STREET, in said City, between Works Avenue and Adams Avenue, be graded, and paved with a Portland cement concrete pavement, and that cement concrete curbs and cement concrete sidewalks be constructed therein. All of the said work hereinbefore generally described shall be constructed in the manner, at the locations, within the limits, of the materials, and of the dimensions as shown upon and in accordance with the plans, profiles, drawings, typical cross-sections and speci-fications therefor contained in Document No. 217473, on file in the Office of the City Clerk of said City, and copies of which are on file in the Office of the City Engineer of said Caty, and by this reference thereto all said plans, profiles, drawings, typical cross-sections and specifications are made a part hereof. The said Common Council hereby determines and declares that serial bonds shall be issued to represent each assessment of twenty-five dollars or more remaining unpaid after the full expiration of thirty days from the date of the warrant, to represent the expenses of said work and improvement. Said serial bonds shall extend over a period of nine years from the second day of January next succeeding the fifteenth day of the next November follow ing their date, and an even annual proportion of the principal sum thereof shall be payable by coupon on the second day of January every year after the fifteenth day of the next November following their date until the whole is paid. Said bonds shall bear interest at the rate of seven per cent. per annum, interest payable semi-annually by coupon, on all sums unpaid until

the whole of said principal and interest are paid. Said bonds shall be issued and the principal and interest thereof shall be paid under and in pursuance of the Improvement Act of 1911, and amendments thereto. That the contemplated work and improvement hereinbefore mentioned is in the opinion

of said Common Council of more than local and ordinany public benefit, and the expenses of such work and improvement are made chargeable upon the district hereinafter described, and said Common Council does hereby declare said district to be the district benefited by said work and improvement, and to be assessed to pay the costs and expenses thereof. Said district is described as follows, to-wit: All that real property in the said City of San Diego included within the exterior boundary lines of said district, as shown upon that certain plat No. 1180, indicating the exterior boundary lines of such district, which plat, approved by the Common Council, is on file in the Office of the City Engineer of said City; excepting therefrom all public streets, roads, alleys, avenues and highways. Reference is hereby made to said plat for a particular description of such district.

NOTICE IS HEREBY GIVEN, that on Monday, the 27th day of February, 1928, at 10:00 o'clock A.M., in the Council Chamber of the City Hall of said The City of San Diego, any and all persons having any objections to the proposed work or improvement may appear before said Common Council and show cause why said proposed improvement should not be carried out in accordance with this Resolution. That the Clerk of said City be, and he is hereby directed to cause this Resolution of Intention to be published twice in the Evening Tribune, a daily newspaper published and circulated in said City, and hereby designated for that purpose by the Common Council. That the Street Superintendent of said City shall, after the adoption of this Resolution of Intention, cause to be conspicuously posted along the line of said contemplated work or improvement, at not more than three hundred feet in distance apart, but not less than three in all, notices of thepassage of this Resolution of Intention, and when the work to be done is only bupon an entire crossing or intersection, or any part thereof, he shall cause such notices to be conspicuously posted in front of each quarter block or irregular block liable to be assessed, and when the work is chargeable upon a district, he shall cause such notices to be conspicuously posted upon all open Streets within such district at not more than three hundred feet in distance apart on-each Street so posted; all in the time, form and manner required by law; and thereupon said Superintendent of Streets shall cause to be filed in the Office of the City Clerk of said City, an affidavit showing the posting of said notices of improvement.

The Common Council does not deem it advisable that the Clerk mail copies of the Notice of Improvement to owners or reputed owners, and he is not required to mail the same. All of the herein proposed work shall be done in pursuance of an Act of the Legislature of the State of California, designated as the "Improvement Act of 1911," approved April 7, 1911, and amendments thereto. Passed and adopted by the said Common Council ôf the said City of San Diego, California, this 30th day of January, 1928, by the following vote, to-wit: AYES-Councilmen Bruschi, Maire and McMullen NOES-None

The start of the second start of the

ABSENT-Councilmen Dowell and Seifert

President of the Common Council of the City of San Diego, California. I HEREBY CERTIFY that the above and foregoing Resolution of Intention was passed by the Common Council of the said City of San Diego, at the time and by the vote above stated. ALLEN H. WRIGHT

> City Clerk of the City of San Diego, California, and Ex-Officio Clerk of the Common Council of the City of San Diego. By CLARK M. FOOTE, JR.,

HARRY C. CLARK

Deputy.

(SEAE)

#### RESOLUTION OF INTENTION NO. 44358 DOVE STREET.

BE IT RESOLVED by the Common Council of the City of San Diego, that the public interest and convenience of said City require the closing up of a portion of the Street hereinafter mentioned; and

BE IT FURTHER RESOLVED, that it is the intention of said Common Council to order the closing of that portion of DOVE STREET, in said City, described as follows:

Beginning at the southwest corner of Lot'4, Block 51, Arnold and Choate's Pueblo Lot B Addition to San Diego, Map No. 334; thence S. 89° 52' W. along the westerly production of the southerly line of said Lot 4, a distance of 20 feet to a point; thence N. 00° 12' W. a distance of 44.4 feet to a point; thence southeasterly along a curve to the right with a radius of 187.50 feet, the center of which bears S. 15° 13' W. from the last described point, a distance of 21.12 feet to a point on the westerly line of said Block 51, Arnold and Choate's Pueblo Lot B Addition to San Diego; thence S. 00° 12' E. along the westerly line of said line of said Block 51 to the point of beginning.

That it is not deemed necessary that any land be taken therefor.

That the exterior boundaries of the district of lands in said City to be affected by said work and improvement, and to be assessed to pay the damages, costs and expenses thereof, are described as follows:

Beginning at the southwest-corner of Lot 4, Block 51, Arnold and Choate's Pueblo Lot B Addition; thence northerly along the west line of said Block 51 a distance of 50 feet to a point; thence easterly on a line parallel to the northerly line of said Block 51, to the east line of said Block 51; thence southerly along the east line of said Block 51 a distance of 50 feet to a point; thence westerly on a direct line to the place of beginning; excepting therefrom all public Streets, roads, alleys, avenues and highways.

That the EVENING TRIBUNE, a daily newspaper published and circulated, and of general circulation, in the said City of San Diego, be and it is hereby designated as the newspaper in which the Street Superintendent of said City shall cause to be published, in the manner and form required by law, notice of the passage of this Resolution of Intention, and the said Street Superintendent is hereby directed to cause notices of the passage of this Resolution to be posted in the manner and form required by law, and to cause a notice similar in substance to be published in said newspaper for a period of ten days in the manner required by law.

Passed and adopted by the said Common Council of the said City of San Diego, California, this 30th day of January, 1928, by the following fote, to-wit: AYES-Councilmen Bruschi, Maire and McMullen NOES-None

ABSENT-Councilmen Dowell and Seifert

21.

HARRY C. CLARK

President of the Common Council of the City of San Diego, California. I HEREBY CERTIFY that the above and foregoing Resolution of Intention was passed by the Common Council of the said City of San Diego, at the time and by the vote above stated. ALLEN H. WRIGHT

> City Clerk of the City of San Diego, California, and Ex-Officio Clerk of the Common Council of the said City of San Diego. By CLARK M. FOOTE, JR.,

> > Deputy.

1

(SEAL)

÷,

RESOLUTION OF INTENTION NO. 44359 UNIVERSITY AVENUE LIGHTING DISTRICT NO. 2.

RESOLVED, that it is the intention of the Common Council of The City of San Diego,

California, pursuant to Chapter 247 of the Statutes of the State of California, approved June 6, 1913 (Statutes of 1913, page 421), to order the following work to be done and improvement to be made in said City, to-wit:

The furnishing of electric current for the lighting of the ornamental street lights located on the following streets in the City of San Diego, California, to-wit:

UNIVERSITY AVENUE, between the east curb line of Third Street and the west curb line of Park Boulevard produced northerly;

FOURTH STREET, between the north curb line of Robinson Avenue and the south curb line of Washington Street;

FIFTH STREET, between the north curb line of Robinson Avenue and the south line of University Avenue; and

The northwesterly side of CLEVELAND AVENUE, between the east line of Tenth Street and the southerly production of the east line of Lot 29, Block 187, University Heights;

Together with themaintenance of the posts, wires, conduits and lamps on the aforesaid Streets, between the points hereinbefore mentioned. Such furnishing of electric current and such maintenance of appliances shall be for the period of one year from and after March 16th, 1928, to-wit, to and including March 15th, 1929.

Said work of improvement shall be done in all respects according to, at the places shown by, and of the materials provided for, in the plans and specifications therefor to be hereafter prepared by the City Engineer of said City, and furnished to this Common Council, as hereinafter set forth.

That the exterior boundaries of the district in said City of San Diego to be benefited by said improvement, and to be assessed to pay the costs and expenses thereof, and to be known as the assessment district, are hereby specified as follows, to-wit:

Beginning at a point on the east line of Third Street distant 91 feet south of the south line of University Avenue; thence north along the east line of Third Street to a point

distant 110 feet north from the north line of University Avenue; thence east on a line parallel to and distant 110 feet north from the north line of University Avenue to a point distant 135 feet west from the west line of Fourth Street; thence north on a line parallel to and distant 135 feet west from the west line of Fourth Street to the south line of Washington Street; thence east along the south line of Washington Street to a point distant 135 feet east from the east line of Fourth Street; thence south on a line parallel to and distant 135 feet east from the east line of Fourth Street to a point distant 110 feet north from the north line of University Avenue; thence east on a line parallel to and distant 110 feet north from the north line of University Avenue to an intersection with the west line of Fifth Street; thence northeasterly in a direct line to a point on the east line of Fifth Street distant 106.5 feet north from the north line of University Avenue; thence east on a line parallel to and distant 106.5 feet north from the north line of University Avenue to an intersection with the west line of Sixth Street; thence southeasterly on a direct line to a point on the east line of Sixth Street distant 100 feet north from the north line of University Avenue; thence east on a line parallel to and distant 100 feet north from the north line of University Avenue to an intersection with the west line of Eighth Street; thence northeasterly on a direct line to a point on the east line of Eighth Street distant 130 feet north from the north line of University Avenue; thence east on a line parallel to and distant 130 feet north from the north line of University Avenue to an intersection with the west line of Tenth Street; thence northeasterly on a direct line to the northwest corner of Lot 42, Block 187, University Heights; thence northeasterly along the northwesterly line of Lots 42 to 29 inclusive, Block 187, University Heights, to the northeast corner of Lot 29, Block 187, University Heights; thence south along the east line of said Lot 29 to the northerly line of Cleveland Avenue; thence easterly on a direct line to the point of intersection of the east line of Vermont Street with the southerly line of Cleveland Avenue; thence northeasterly along the south line of Cleveland Avenue to the northeast corner of Lot 10, Block 188, University Heights; thence south along the east line of said Lot 10 to a point distant 80 feet north from the north line of University Avenue; thence east on a line parallel to and distant 80 feet north from the north line of University Avenue to an intersection with the west line of Lot 13, Block 188, University Heights; thence north along the west line of said Lot 13 to a point distant 100 feet north from the north line of University Avenue; thence easterly on a line parallel to and distant 100 feet north from the north line of University Avenue to an intersection with the west line of Lot 18, Block 188, University Heights; thence northeasterly on a direct line to a point on the west line of Richmond Street distant 128.9 feet north from the north line of University Avenue; thence northeasterly on a direct line to a point on the east line of Richmond Street distant 140 feet north from the north line of University Avenue; thence east on a line parallel to and distant 140 feet north from the north line of University Avenue to the most westerly corner of Lot 21, Block 189, University Heights; thence northeasterly along the northwesterly line of said Lot 21 to the most northerly corner thereof; thence southeasterly along the northerly line of said Lot 21 to the most easterly corner thereof, said corner being on the westerly line of Normal Street; thence southeasterly on a direct line to the most northerly corner of Lot 7, Block 190, University Heights, said corner being on the easterly line of Normal Street; thence southeasterly along the northerly line of said Lot 7 to the most easterly corner thereof; thence northeasterly on a direct line to the most northerly corner of Lot 13, Block 190, University Heights; thence southeasterly along the northerly line of said Lot 13 to the most easterly corner thereof; said corner being on the westerly line of Center Street; thence northeasterly on a direct line to the most northerly corner of Lot 24, Block 193, University Heights, said corner being on the easterly line of Center Street; thence southeasterly along the northerly line of said Lot 24 to the most easterly corner thereof; thence northeasterly on a direct line to the most northerly corner of Lot 28, Block 193, University Heights; thence southeasterly abong the northerly line of said Lot 28 to the northeasterly corner thereof; said corner being on the west line of Park Boulevard; thence south along the west line of Park Boulevard to the north line of University Avenue; thence southeasterly to the point of intersection of the south line of University Avenue with the west line of Park Boulevard; thence south along the west line of Park Boulevard to the point of intersection of the easterly production of the southerly line of Lot 13, Subdivision of Block 239, University Heights, with the west line of Park Boulevard; thence westerly along the easterly prolongation of the southerly line of Lot 13, Subdivision of Block 239 University Heights, and the southerly line of said Lot 13 to the southwest corner thereof; thence westerly in a direct line to the southeast corner of Lot 8, Subdivision of Block 239, University Heights, said corner being 132 feet south from the south line of University Avenue; thence west on a line parallel to and distant 132 feet south from the south line of University Avenue to the southwest corner of Lot 1, Subdivision of Block 239 University Heights; thence northwesterly on a direct line to the southeast corner of Lot 49, Good's Villa Tract, said corner being 100 feet south of the south line of University Avenue; thence west on a line parallel to and dis # tant 100 feet south from the south line of University Avenue to the southwest corner of Lot 4, Good's Villa Tract; thence northwesterly on a direct line to the southeast corner of Lot , Block 3, University Place; thence west along the south line of said Lot 2 to the southwes corner thereof, said corner being on the east line of Herbert Street; thence southwesterly on a direct line to the southeast corner of Lot 9, University Place; thence westerly along the southerly line of Lots 9 to 1 inclusive, Block 1, University Place, to the southwest corner of Lot 1, Block 1, University Place; thence westerly on a direct line to a point on the east line of Richmond Street distant 124.74 feet south from the south line of University Avenue; thence southwesterly on a direct line to a point on the west line of Richmond Street distant 140 feet south from the south line of University Avenue; thence west on a line parallel to and distant 140 feet south from the south line of University Avenue to the east line of Tenth Street; thence northwesterly on a direct line to the southeast corner of Lot 10, Block 1, La Canyada Villa Tract; thence southwesterly along the southeasterly line of Lots 10, 9, 8, 7, 6, and 5, Block 1, La Canyada Villa Tract, to the most southerly corner in said Block 5; thence northwesterly along the southwesterly line of Lots 5, 4 and 3, Block 1, La Canyada Villa Tract, to the southwest corner of said Lot 3; thence north along the west line of said Lot 3 to a point distant 100 feet south from the south line of University Avenue; thence west on a line parallel to and distant 100 feet south from the south line of University Avenue to the east line of Sixth Street; thence southwesterly on a direct line to a point on the west line of Sixth Street distant 116 feet south from the south line of University Avenue; thence west on a line parallel to and distant 116 feet south from the south line of University Avenue to a point distant 100 feet east from the east line of Fifth Street; thence south on a line parallel to and distant 100 feet east from the east line of Fifth Street to the north line of Robinson Avenue; thence west along the north line of Robinson Avenue to a point distant 135 feet west from the west line of Fourth Street; thence north on a line parallel to and distant 135 feet west from the west line of Fourth Street to a point distant 91 feet south from the south line of University Avenue; thence west on a line parallel to and distant 91 feet south from the south line of University Avenue to the point or place of beginning; excepting there from all public Streets, Roads, Alleys, Avenues and Highways.

Said Common Council does hereby order that four-fifths of the costs and expenses of said improvement shall be assessed upon the district above described, and one-fifth of the costs and expenses of said improvement shall be paid out of the Treasury of said City, from the Street Light Fund of said City.

1. N. CA

. March Ande

BE IT FURTHER RESOLVED, that this Common Council by virtue of authority vested in it by provisions of Chapter 620 of the Statutes of the State of California, approved June 4, 1915 (Statutes 1915, page 1171) and acts amendatory thereof and supplemental thereto, does hereby determine to exercise the right, to the exclusion of all other bidders, to acquire in the name of the City of San Diego, California, at the sale for any delinquency arising from the non-payment of any assessment which shall be made and levied in these proceedings, any lien which shall accrue, or any property which is required to be sold, under the said law appertaining to said proceedings, for the non-payment of any such assessment or any delinquency incurred by the non-payment thereof.

That the Superintendent of the Purchasing Department of the City of San Diego, California, be, and he is hereby designated for the purpose, and is hereby directed to attend at any sale of property to be made for any delinquency of any assessment to be made and levied in this proceeding and at such sale he is hereby empowered to bid in and acquire, in the name of the City of San Diego, California, to the exclusiion of other bidders, alleliens and delinquent property at such delinquent sales.

That the proposed improvement is hereby referred to the City Engineer of said City, and said City Engineer is hereby directed to make and file, with the Clerk of said Common Council, a report, in writing, presenting the foblowing:

1. Plans and specifications for the work required in order to make said improvements; 2. An estimate of the cost of said improvement and of the incidental expenses in connection therewith;

3. A diagram showing the district above referred to, and also the boundaries and dimensions of the respective subdivisions of the land within said district, each of which subdivisions shall be given a separate number in red ink upon said diagram.

4. A proposed assessment of the total amount of the costs and expenses of the proposed improvement upon the several subdivisions of land in said district in proportion to the estimated benefits to be received by such subdivisions, respectively, from said improvement; provided, that whenever any portion or percentage of the cost-and expenses of such improvem ment is ordered to be paid out in the treasury of the municipality, as hereinabove provided, the amount of such portion or percentage shall first be deducted from the total estimated cost and expenses of such improvement, and the assessment upon proporty, proposed in said report, shall include only the remainder of said estimated costs and expenses. Said assessment shall refer to such subdivisions upon said diagram by the respective red ink numbers thereof, and shall show the named of the owners, if known, otherwise designating them as unknown. No mistake in the name of the owner of any parcel of land shall affect the validity of the assessment thereon.

This proceeding shall be designated as University Avenue Lighting District No. 2. Passed and adopted by the said Common Council of the said City of San Diego, California, this 30th day of January, 1928, by the following vote, to-wit:

AYES-Councilmen Bruschi, Maire and McMullen NOES-None ABSENT-Councilmen Dowell andSeifert

HARRY C. CLARK

By CLARK M. FOOTE; JR.,

Deputy.

President of the Common Council of the City of San Diego, California. I HEREBY CERTIFY that the above and foregoing Resolution was passed by the Common Council of the said City of San Diego, at the time and by the vote, above stated. ALLEN H. WRIGHT

City Clerk of the City of San Diego, California, and Ex-Officio Clerk of the Common Council of the City of San Diego.

(SEAL)

### RESOLUTION ORDERING IMPROVEMENT NO. 44360 FIVE POINTS LIGHTING DISTRICT NO. 2.

RESOLVED by the Common Council of the City of San Diego, California, that the public interest and convenience of said City require that the following improvement be made within said City, and therefore the said Common Council hereby orders the said following improvement to be made, to-wit:

The furnishing of electric current for the lighting of the ornamental Street lights located on the following Streets in the City of San Diego, California, to-wit:

WEST ATLANTIC STREET, between the northwesterly curb line of Harasthy Street and the southeasterly line of Witherby Street; HARASTHY STREET. between the southwesterly line of California Street and the north

easterly line of West Atlantic Street; and

HANCOCK STREET, between the southeasterly line of Harasthy Street and the northwesterly curb line of Emory Street;

Together with the maintenance of the posts, wires, conduits and lamps on said Streets, within said limits. Such furnishing of electric current and such maintenance of appliances shall be for the period of oneyear from and after the 1st day of December, 1927, to-wit, to and including the 30th day of November, 1928.

All of said work shall be done strictly in accordance with the plans and specifications contained in the report of the City Engineer of said City, being document entitled: "Engineer's Report for Five Points Lighting District No. 2", filed December 19, 1927, in the office of the City Clerk of said City.

AND BE IT FURTHER RESOLVED that said Common Council declares, and said Common Council does hereby declare, that on the 24th day of January, 1928, said Common Council did by Resolution No. 44290 confirm the proposed assessment of the total amount of the costs and expenses of said proposed improvement, heretofore made and filed with the Clerk of said Common Council by the City Engineer of said City, and which said proposed assessment is contained in Document entitled: "Engineer's Report for Five Points Lighting District No.2," on file in the office of said City Clerk; and adopted as a whole the report of said City Engineer, as contained in said Document.

AND BE IT FURTHER RESOLVED that the said assessment is hereby levied upon the respective subdivisions of land in the assessment district, more particularly described in said assessment and report, and the diagram attached thereto, and made a part thereof. That the Clerk of said City of San Diego is hereby directed to transmit to the

That the Clerk of said City of San Diego is hereby directed to transmit to the Tax Collector of the said City of San Diego, the diagram and assessment contained in said report of said City Engineer.

Passed and adopted by the said Common Council of the said City of San Diego, California, this 30th day of January, 1928, by the following vote, to-wit: AYES-Councilmen Bruschi, Maire and McMullen NOES-None

ABSENT-Councilmen Dowell and Seifert

HARRY C. CLARK

President of the Common Council of the City of San Diego, California. I HEREBY CERTIFY that the above and foregoing Resolution was passed by the Common Council of the said City of San Diego, at the time and by the vote, above stated. ALLEN H. WRIGHT

(SEAL)

(SEAL)

5 1

City Clerk of the City of San Diego, California, and Ex-Officio Clerk of the Common Council of said City of San Diego. By CLARK M. FOOTE, JR.,

Deputy.

#### RESOLUTION ORDERING IMPROVEMENT NO. 44361 VOLTAIRE STREET LIGHTING DISTRICT NO.1.

RESOLVED by the Common Council of the City of San Diego, California, that the public interest and convenience of said City require that the following improvement be made within said City, and therefore the said Common Council hereby orders the said following improvement to be made, to-wit:

The furnishing of electric current for the lighting of VOLTAIRE STREET, between the northwesterly curb line of Froude Street and the southeasterly curb line of Abbott Street, in the City of San Diego, California; together with the maintenance of the posts, wires, conduits and lamps on said Voltaire Street, within said limits. Such furnishing of electric current and such maintenance of appliances shall be for the period of eight months and twentyeight days from and after the 16th day of November, 1927, to-wit, to and including the 13th day of August, 1928.

All of said work shall be done strictly in accordance with the plans and specifications contained in the report of the City Engineer of said City, being Document entitled: "Engineer's Report for Voltaire Street Lighting District No. 1", filed December 19, 1927, in the Office of the City Clerk of said City.

AND BE IT FURTHER RESOLVED that said Common Council declares, and said Common Council does hereby declare, that on the 24th day of January, 1928 said Common Council did by Resolution No. 44291 confirm the proposed assessment of the total amount of the costs and expenses of said proposed improvement, heretofore made and filed with the Clerk of said Common Council by the City Engineer of said City, and which said proposed assessment is contained in Document entitled: "Engineer's Report for Voltaire Street Lighting District No. 1", and on file in the Office of said City Clerk; and adopted as a whole the report of said City Engineer as contained in said Document.

AND BE IT FURTHER RESOLVED that the said assessment is hereby levied upon the respective subdivisions of land in the assessment district, more particularly described in said assessment and report, and the diagram attached thereto, and made a part thereof.

That the Clerk of said City of San Diego is hereby directed to transmit to the Tax Collector of the said City of San Diego, the diagram and assessment contained in said report of said City Engineer.

Passed and adopted by the said Common Council of the said City of San Diego, California, this 30th day of January, 1928, by the following vote, to-wit: AYES-Councilmen Bruschi, Maire and McMullen NOES-None

ABSENT-Councilmen Dowell and Seifert

HARRY C. CLARK

President of the Common Council of the City of San Diego, California. I HEREBY CERTIFY that the above and foregoing Resolution was passed by the Common Council of the said City of San Diego, at the time and by the vote, above stated. ALLEN H. WRIGHT

> City Clerk of the City of San Diego, California, and Ex-Officio Clerk of the Common Council of said City of San Diego.

By CLARK M. FOOTE, JR.,

Deputy.

RESOLUTION NO. 44362

DIRECTING NOTICE OF FILING OF ASSESSMENT AND OF THE

TIME AND PLACE OF HEARING THEREOF.

RESOLVED, by the Common Council of the City of San Diego, California:

That the City Clerk of said City be, and he is hereby, authorized and directed to give notice of the filing by the Superintendent of Streets of said City of his assessment No. 1102, made to cover the costs and expenses of the work done upon Albatross Street and Walnut Avenue in said City, under Resolution of Intention No. 42192, adopted July 5, 1927, by said Council and also of the time and the place, to be therein fixed by said Clerk, when all persons interested in said work or assessment will be heard by said Common Council, by posting, mailing and publishing such notice in manner and form required by law, requiring all persons interested therein and feeling aggrieved thereby, to file in writing their appeals therefrom, prior to the day fixed for said hearing. Such notice shall be published twice in the EVENING TRIBUNE, a newspaper published and circulated daily in said City (except Sunday) and hereby designated for that purpose. The first publication of such notice shall be not less than fif teen (15) days before the time fixed for such hearing.

> RESOLUTION NO. 44363 DIRECTING NOTICE OF FILING OF ASSESSMENT AND OF THE TIME AND PLACE- OF HEARING THEREOF.

RESOLVED, by the Common Council of the City of San Diego, California:

That the City Clerk of said City be, and he is hereby, authorized and directed to g give notice of the filing by the Superintendent of Streets of said City of his assessment No 1100, made to cover the costs and expenses of the work done upon Longview Road and Sunset Boulevard in said City, under Resolution of Intention No. 42191, adopted July 5, 1927, by said Council and also of the time and the place, to be therein fixed by said Clerk, when all persons interested in said work or assessment will be heard by said Common Council, by posting, mailing and publishing such notice in manner and form required by law, requiring all persons interested therein and feeling aggrieved thereby, to file in writing their appeals therefrom, prior to the day fixed for said hearing. Such notice shall be published twice in the EVENING TRIBUNE, a newspaper published and circulated daily in said City (except Sunday) and hereby designated for that purpose. The first publication of such notice shall be not less than fifteen (15) days before the time fixed for such hearing.

RESOLUTION NO. 44364 DIRECTING NOTICE OF FILING OF ASSESSMENT AND OF THE TIME AND PLACE OF HEARING THEREOF.

RESOLVED, by the Common Council of the City of San Diego, California:

That the City Clerk of said City be, and he is hereby, authorized and directed to give notice of the filing by the Superintendent of Streets of said City of his assessment No. 1103, made to cover the costs and expenses of the work done upon Spruce Street, Ibis Street and State Street in said City, under Resolution of Intention No. 42524, adopted August 1,1927, by said Council and also of the time and the place, to be therein fixed by said Clerk, when all persons interested in said work or assessment will be heard by said Common Council, by posting, mailing and publishing such notice in manner and form required by law, requiring all persons interested therein and feeling aggrieved thereby, to file in writing their appeals therefrom, prior to the day fixed for said hearing. Such notice shall be published twice in the EVENING TRIBUNE, a newspaper published and circulated daily in said City (except Sunday) and hereby designated for that purpose. The first publication of such notice shall be not less than fifteen (15) days before the time fixed for such hearing.

> RESOLUTION NO. 44365 DIRECTING NOTICE OF FILING OF ASSESSMENT AND OF THE TIME AND PLACE OF HEARING THEREOF.

RESOLVED, by the Common Council of the City of San Diego, California:

That the City Clerk of said City be, and he is hereby, authorized and directed to give notice of the filing by the Superintendent of Streets of said City of his assessment No. 1097, made to cover the costs and expenses of the work done upon Hillside Drive in said City, under Resolution of Intention No. 41339, adopted April 18, 1927, by said Council and also of the time and the place, to be therein fixed by said Clerk, when all persons interested in said work or assessment will be heard by said Common Council, by posting, mailing and publishing such notice in manner and form required by law, requiring all persons interested therein and feeling aggrieved thereby, to file in writing their appeals therefrom, prior to the day fixed for said hearing. Such notice shall be published twice in the EVENING TRIBUNE, a newspaper published and circulated daily in said City (except Sunday) and hereby designated for that purpose. The first publication of such notice shall be not less than fifteen (15) days Before the time fixed for such hearing.

#### RESOLUTION NO. 44366

CIRECTING NOTICE OF FILING OF ASSESSMENT AND OF THE TIME AND PLACE OF HEARING THEREOF.

RESOLVED, by the Common Council of the City of San Diego, California:

That the City Clerk of said City be, and he is hereby, authorized and directed to give notice of the filing by the Superintendent of Streets of said City of his assessment No. 1101, made to cover the costs and expenses of the work done upon Marcey Avenue and Logan Avenue in said City, under Resolution of Intention No. 41950, adopted June 13, 1927, by said Council and also of the time and the place, to be therein fixed by said Clerk, when all persons interested in said work or assessment will be heard by said Common Council, by posting, mailing and publishing such notice in mamner and form required by law, requiring all persons interested therein and feeling aggrieved thereby, to file in writing their appeals therefrom, prior to the day fixed for said hearing. Such notice shall be published twice in the EVENING TRIBUNE, a newspaper published and circulated daily in said City (except Sunday) and hereby designated for that purpose. The first publication of such notice shall be not less than fifteen (15) days before the time fixed for such hearing.

### RESOLUTION NO. 44367

BE IT RESOLVED by the Common Council of the City of San Diego, as follows: That the City Engineer is hereby directed to furnish the Common Council with a diagram of the property affected and benefited by the work and improvement on Capps Street, paving, as particularly described in Resolution of Intention No. 43335 and to be assessed to pay the expenses thereof.

#### RESOLUTION NO. 44368

BE IT RESOLVED by the Common Council of the City of San Diego, as follows: That the City Engineer is hereby directed to furnish the Common Council with a diagram of the property affected and Benefited by the work and improvement on Paving 40th Street, as particularly described in Resolution of Intention No. 43273 and to be assessed to pay the expenses thereof.

#### RESOLUTION NO. 44369

BE IT RESOLVED by the Common Council of the City of San Diego, as follows: That the City Engineer is hereby directed to furnish the Common Council with a diagram of the property affected and benefited by the work and improvement on Paving 48th Street, Trojan Avenue, et al., as particularly described in Resolution of Intention No.43274 and to be assessed to pay the expenses thereof.

#### RESOLUTION NO. 44370

BE IT RESOLVED by the Common Council of the City of San Diego, as follows: That the City Engineer is hereby directed to furnish the Common Council with a diagram of the property affected and benefited by the work and improvement on Paving 49th Street, as particularly described in Resolution of Intention No. 43336 and to be assessed to pay the expenses thereof.

#### RESOLUTION NO. 44371

BE IT RESOLVED by the Common Council of the City of San Diego, as follows: That the City Engineer is hereby directed to furnish the Common Council with a diagram of the property affected and benefited by the work and improvement on Paving Ibsen Street, as particularly described in Resolution of Intention No. 43334 and to be assessed to pay the expenses thereof.

BE IT RESOLVED by the Common Council of the City of San Diego, as follows: That the City Engineer is hereby directed to furnish the Common Council with a diagram of the property affected and benefited by the work and improvement on Paving Sunset Cliffs Boulevard, as particularly described in Resolution of Intention No. 43399 and to be assessed to pay the expenses thereof.

#### R E S O L U T I O N NO. 44373

BE ITRESOLVED by the Common Council of the City of San Diego, as follows: That the City Engineer is hereby directed to furnish the Common Council with a diagram of the property affected and benefited by the work and improvement on Paving Winona Avenue, 50th Street, et al., as particularly described in Resolution of Intention No. 43275 and to be assessed to pay the expenses thereof.

#### RESOLUTION NO. 44374

BE IT RESOLVED by the Common Council of the City of San Diego, as follows: That the deed of A. H. Chapman and Stella R. Chapman, executed in favor of the City of San Diego, bearing date January 18, 1928, conveying to said City an easement and right of way for sewer purposes through, along and across Lots 3 and 4, Block 201, Middletown Addition, according to Map thereof on file in the Office of the County Recorder of San Diego, County, California, be, and the said deed is hereby accepted on the conditions therein expressed;

And the City Clerk of said City is hereby authorized and directed to file the said deed of record in the Office of the County Recorder of San Diego County, California, together with a certified copy of this Resolution.

#### RESOLUTION NO. 44375

BE IT RESOLVED by the Common Council of the City of San Diego, as follows:

That the deed of Earl A. Lombard and Hettie Lombard, executed in favor of the City of San Diego, bearing date January 20, 1928, conveying to said City an easement and right of way for sewer purposes through, along and across a portion of Lot 23, Block 8 of City Heights Annex No. 1, according to map thereof No. 1001, filed in the Office of the County Recorder of San Diego County, California, July 18, 1906, be, and the said deed is hereby accepted on the conditions therein expressed;

And the City Clerk of said City is hereby authorized and directed to file the said deed of record in the Office of the County Recorder of San Diego County, California, together with a certified copy of this Resolution.

#### RESOLUTION NO. 44376

BE IT RESOLVED by the Common Council of the City of San Diego, as follows: That the quitclaim deed of Mead-Haskell Company, a corporation, executed in favor of the City of San Diego, bearing date January 21, 1928, quitclaiming and releasing to said City an easement and right of way for sewer purposes through, along and across the north 4 feet of Lot 23, Block 8 of City Heights Annex No. 1, according to Map thereof No. 1001, filed in the Office of the County Recorder of San Diego County, California, July 18, 1906, be, and the said quitclaim deed is hereby accepted on the conditions therein expressed;

And the City Clerk of said City is hereby authorized and directed to file the said deed of record in the Office of the County Recorder of San Diego County, California, together with a certified copy of this Resolution.

#### RESOLUTION NO. 44377

BE IT RESOLVED by the Common Council of the City of San Diego, as follows: That a majority of the members of the Common Council be, and they are hereby authorized and directed to enter into contract with the Western Metal Supply Company for the furnishing to said City of 24,000' 3/4" and 1,000' 1" copper tubing, in accordance with the specifications referred to in said contract, and for the contract price therein set forth.

#### RESOLUTION NO. 44378

BE IT RESOLVED by the Common Council of the City of San Diego, as follows: That the City Clerk of the City of San Diego be, and he is hereby authorized and directed to advertise for sale the following described municipal bonds of the City of San Diego, to-wit: Six hundred eighty (680) Municipal Air Port Bonds of the City of San Diego, six hundred forty (640) of which are of the denomination of \$1000.00 each, and forty (40) of which are of the denomination of \$250.00 each. All of which bonds were issued by the City of San Diego, by virtue of Ordinance No. 11443 of the Ordinances of the City of San Diego, approved December 5th, 1927. Said advertise-ment shall be published in the official newspaper of said the City of San Diego, for a period of ten (10) consecutive days. Passed and adopted by the said Common Council of the said City of San Diego, California, this 30th day of January, 1928, by the following vote, to-wit: AYES-Councilmen Bruschi, Maire and McMullen NOES-None ABSENT-Councilmen Dowell and Seifert HARRY C. CLARK President of the Common Council of the City of San Diego, California. I HEREBY CERTIFY that the above and foregoing Resolution was passed by the Common . . . . . Council of the said City of San Diego, at the time and by the vote, above stated. ALLEN H. WRIGHT City Clerk of the City of San Diego, California, and Ex-Officio (SEAL) Clerk of the Common Council of the City of San Diego. By CLARK M. FOOTE, Jr, Deputy. RESOLUTION NO. 44379 WHEREAS, it appearing to this Common Council that Lot 11, Block 11, West End, in the City of San Diego, California, was assessed for taxation by the Assessor of the said City

for the year 1927; and

WHEREAS, it further appearing to this Common Council that the taxes upon said assessment for the year 1927, have not been paid, and that the said taxes are now delinquent; and

WHEREAS, it further appearing to this Common Council that said property is owned and used wholly for purposes of religious worship by the All Saints Parish, Episcopal Church, and that said property so owned and used is exempt from taxation under the Constitution of the State of California; and

8 M ( 2 M ( 2 M ( 2 M

WHEREAS, it further appearing to this Common Council that said Church filed a claim for exemption within the time prescribed by law, but that said exemption was erroneously applied to Lot 11, Block 1, West End, instead of Lot 11, Block 11, West End, and that by reason of the premises said assessment against said lot 11, Block 11, West End is unlawful, NOW? THEREFORE,

BE IT RESOLVED by the Common Council of the City of San Diego, as follows:

That the assessment for the year 1927 on Lot 11, Block 11, West End, in the City of San Diego be, and the same is hereby cancelled; and the City Tax Collector, City Auditor and City Clerk be, and they are hereby authorized and directed to cancel any record of any delinquency for the year 1927 appearing of record on any books on file in the respective offices of said officers herein specified.

I hereby approve the cancellation of the foregoing assessment, for the reasons hereinabove stated, this 26th day of January, 1928.

JAS. E. O'KEEFE, City Attorney.

By ARTHUR L. MUNDO, Deputy City Attorney. Passed and adopted by the said Common Council of the said City of San Diego, California, this 30th day of January, 1928, by the following vote, to-wit: AYES-Councilmen Bruschi, Maire and McMullen NOES-None

ABSENT-Councilmen Dowell and Seifert

HARRY C. CLARK President of the Common Council of the City of San Diego, California. I HEREBY CERTIFY that the above and foregoing Resolution was passed by the Common Council of the said City of San Diego, at the time and by the vote, above stated. ALLEN H. WRIGHT

(SEAL)

City Clerk of the City of San Diego, California, and Ex-Officio Clerk of the Common Council of the City of San Diego. By CLARK M. FOOTE, JR.,

Deputy.

### RESOLUTION NO. 44380

BE IT RESOLVED BY the Common Council of the City of San Diego, as follows: That an extension of thirty (30) days time from January 29th, 1928, be, and it is hereby granted to Olof Nelson within which to complete the contract for installing water main in the Alley in Block  $6\frac{1}{2}$ , City Heights Annex No. 1, as more particularly de-scribed in Resolution of Intention No. 41411. The Superintendent of Streets is hereby authorized and directed to endorse said extension of time upon the contract for the doing of said work.

# RESOLUTION NO. 44381

BE IT RESOLVED by the Common Council of the City of San Diego, as follows: That an extension of thirty (30) days time from January 29th, 1928, be, and it is hereby granted to Olof Nelson within which to complete the contract for grading, etc., Siesta Drive, 55th Street, et al., as more particularly described under Resolution of Intention No. 41336. The Superintendent of Streets is hereby authorized and directed to endorse said extension of time upon the contract for the doing of said work.

# RESOLUTION NO. 44382

BE IT RESOLVED by the Common Council of the City of San Diego, as follows: That an extension of thirty (30) days time from February 7th, 1928, be, and it is hereby granted to the V. R. Dennis Construction Company, within which to complete the contract for paving and otherwise improving Sunset Boulevard and Long View Road, as more particularly described under Resolution of Intention No. 42191. The Superintendent of Streets is hereby authorized and directed to endorse said extension of time upon the contract for doing the said work.

# 4438,3

BE IT RESOLVED by the Common Council of the City of San Diego, as follows: That an extension of thirty (30) days time from February 1st, 1928, be, and it is hereby granted to M. D. Goodbody, within which to complete the contract for paving and otherwise improving Monte Mar Vista, as more particularly described in Resolution of Inten-tion No. 40163. The Superintendent of Streets is hereby authorized and directed to endorse said extension of time upon the contract for the doing of said work.

# RESOLUTION NO. 44384

BE IT RESOLVED by the Common Council of the City of San Diego, as follows: That Resolution No. 44231, directing the Building Inspector to issue no permits for oil stations at National Avenue and Highland Avenue, be, and the same is hereby repealed That the Building Inspector be, and he is hereby authorized to issued permits for such stations at the intersection mentioned; provided that the work is done to the satisfaction of the Manager of Operation as to the size of drain pipes, etc.,

#### RESOLUTION NO. 44385

BE IT RESOLVED by the Common Council of the City of San Diego, as follows: That the Purchasing Agent be, and he is hereby authorized and directed to advertise for bids for the construction of an Implement Shed and Stable in the Zoo Gardens in Balboa Park, as recommended by the Board of Park Commissioners under Document No. 218719.

#### RESOLUTION NO. 44386

BE IT RESOLVED by the Common Council of the City of San Diego, as follows:

That Jefferson L. Davis be, and he is hereby appointed a Special Police Officer, to act without compensation, as recommended by the Chief of Police under Document No. 218905.

BE IT RESOLVED by the Common Council of the City of San Diego, as follows: That Rayen T. Yorks and Henry M. Reynolds be, and they are hereby appointed as Patrolmen in the Police Department, to fill existing vacancies, effective February 1st, 1928, a as recommended by the Chief of Police under Document No. 218803.

#### RESOLUTION NO. 44388

BE IT RESOLVED by the Common Council of the City of San Diego, as follows: That J. T. Peterson, be, and he is hereby appointed Lieutenant of Detectives in the Police Department, effective February 5th, 1928, as recommended by the Chief of Police under Document No. 217302.

#### RESOLUTION NO. 44389

BE IT RESOLVED by the Common Council of the City of San Diego, as follows: That the following promotions be and they are hereby made in the San Diego Fire Department, effective January 16th, 1928, as recommended by the Chief Engineer under Document No. 218831.

> J. W. Peterson W. Hillman

400

From Fireman 2nd Class to 1st Class From Fireman 4th Class to 3rd Class.

#### RESOLUTIÓN NO. 44390

OVERRULING AND SUSTAINING APPEALS AND MODIFYING DIA-GRAM AND ASSESSMENT - DIAMOND STREET AND OTHERS.

BE IT RESOLVED by the Common Council of the City of San Diego, as follows:

That the appeal of Lucy L. Gates, filed in the Office of the City Clerk of said City, January 25, 1928, under Document No. 218807; and the appeal of W. H. Saxman, filed in the Office of said City Clerk, January 18, 1928, under Document No. 218461; and the appeal of Edith M. Hoffman, filed in the Office of said City Clerk, January 20, 1928, under Document No. 218542; and the appeal of Ethel M. Clark, filed in the Office of said City Clerk January 27, 1928, under Document No. 218892; and the appeal of Frances C. Wood, Sr., filed in the Office of said City Clerk January 28, 1928, under Document No. 219017, all from the Superintendent of Streets' Assessment No. 1095, made to cover the costs and expenses of the work done upon DIAMOND STREET, MISSOURI STREET, CHALCEDONY STREET, LAW STREET, BERYL STREET, WILBUR AVENUE, LORING STREET, EVERTS STREET, FANUEL STREET, GRESHAM STREET, INGRAHAM STREET, MONMOUTH DRIVE, LANE IN BLOCK 20 NORTH SHORE HIGHLANDS, ALLEY IN BLOCK 16 MORTH SHORE HIGHLANDS and PUBLIC RIGHTS OF WAY, in said City, under Resolution ofIntention No. 40923, adopted by the Common Council March 14, 1927, be, and the said appeals are, and each of them is, hereby overruled.

BE IT FURTHER RESOLVED, that the appeal of Nettleship-Tye Company, filed in the Office of said City Clerk, January 28, 1928, under Document No. 218946, from the Superintendent of Streets' said Assessment No. 1095 for the above mentioned work, be, and the said appeal is hereby sustained.

AND BE IT FURTHER RESOLVED, that the Superintendent of Streets be, and he is hereby ordered and directed to modify and correct the diagram of the property affected and benefited by the work and improvement, as described in Resolution of Intention No. 40923, adopted by the Common Council, March 14, 1927, in the following particulars, to-wit:

the Common Council, March 14, 1927, in the following particulars, to-wit: Change the lot and parcel of land represented on said diagram by Assessment No.781 to conform to the following description, fo-wit:

All that portion of Lot 5, Block B, Nettleship-tye Tract No. 2, lying southerly of a line drawn parallel to and distant 125 feet northerly from the northerly line of Loring Street; ThatAssessment No. 783 shall represent -

> All except the northerly 7.5 feet of Lot 5, Block C, Nettleship-Tye Tract No. 2; That Assessment No. 784 shall represent: All except the northerly 7.5 feet of Lot 6, Block C, Nettleship-Tye Tract No. 2; That Assessment No. 785 shall represent: All except the northerly 7.5 feet of Lot 7, Block C, Nettleship-Tye Tract No. 2;

That AssessmentNo. 786 shall represent: All except the northerly 7.5 feet of Lot 8, Block C, Nettleship-Tye Tract No. 2;

That Assessment No. 787 shall represent: All except the northerly 7.5 feet of Lot 9, Block C, Nettleship-Tye Tract No. 2; That Assessment No. 788 shall represent:

All that portion of Lot 6, Block B, Nettleship-Tye Tract No. 2, lying southerly of a line drawn parallel to anddistant 125 feet northerly from the northerly line of Loring Street; That Assessment No. 789 shall represent:

All that portion of Lot 7, Block B, Nettleship-Tye Tract No. 2, lying southerly of a line drawn parallel to and distant 125 feet northerly from the northerly line of Loring Street;

That Assessment No. 790 shall-represent:

All that portion of Lot 8, Block B, Nettleship-Tye Tract No. 2, lying southerly of a line drawn parallel to and distant 125 feet northerly from the northerly line of Loring Street.

BE IT FURTHER RESOLVED, that the Superintendent of Streets' said Assessment No.1095 be, and the same is hereby modified in the following particulars, to-wit: The amount represented by Assessment No. 781 is changed from \$4146.33 to \$ 177.99; Assess the lands represented by Assessment No. 783 for the sum of \$ 541.31; Assess the lands represented by Assessment No. 784 for the sum of \$ 282.84;

Assess the lands represented by Assessment No. 785 for the sum of \$ 262.34; Assess the lands represented by Assessment No. 786 for the sum of \$ 241.85; Assess the lands represented by Assessment No. 787 for the sum of \$ 409.30; Assess the lands represented by Assessment No. 788 for the sum of \$1190;24; Assess the lands represented by Assessment No. 789 for the sum of \$ 920.74; Assess the lands represented by Assessment No. 790 for the sum of \$ 119.72; AND BE IT FURTHER RESOLVED that the said Superintendent of Streets of said City be, and he is hereby authorized and directed to amend and modify the diagram and original Assess ment No. 1095 to conform to the modifications thereof as hereinabove determined. Passed and adopted by the said Common Council of the said City of San Diego,

California, this 30th day of January, 1928, by the following vote, to-wit: AYES-Councilmen Bruschi, Maire and McMullen NOES-None

ABSENT-Councilmen Dowell and Seifert

#### HARRY C. CLARK

President of the Common Council of the City of San Diego, California.

I HEREBY CERTIFY that the above and foregoing Resolution was passed by the Common Council of the said City of San Diego, at the time and by the vote, above stated. ALLEN H. WRIGHT

(SEAL)

City Clerk of the City of San Diego, California, and Ex-Officio Clerk of the Common Council of the City of San Diego. By CLARK M. FOOTE, JR.,

Deputy.

#### R E S O L U T I O N NO. 44391 CONFIRMING AMENDED DIAGRAM AND ASSESSMENT - DIAMOND, MISSOURI AND OTHER STREETS.

RE IT RESOLVED by the Common Council of the City of San Diego, as follows: That the Superintendent of Streets' diagram and Assessment No. 1095, made to cover the costs and expenses of the work done upon:

DIAMOND STREET, MISSOUKI STREET, CHALCEDONY STREET, LAW STREET, BERYL STREET, WILBUR AVENUE, LORING STREET, EVERTS STREET, FANUEL STREET, GRESHAM STREET, INGRAHAM STREET, MONMOUTH DRIVE, LANE IN BLOCK 20 NORTH SHORE HIGHLANDS, ALLEY IN BLOCK 16 NORTH SHORE HIGH-LANDS and PUBLIC RIGHTS OF WAY, in said City, under Resolution of Intention No. 40923, adopted by the Common Council, March 14, 1927, as corrected and modified by Resolution No. 44390, be, and the said diagram and assessment are hereby confirmed and approved as so corrected and modified; and the Superintendent of Streets is hereby authorized and directed to attach his warrant to the said assessment and record and issue the same in the manner and form required by law.

I HEREBY CERTIFY that the above and foregoing is a full, true and correct copy of Resolutions Nos. 44338, 44339, 44340, 44341, 44342, 44343, 44344, 44345, 44346, 44347, 44348, 44349, 44350, 44351, 44352, 44353, 44354, 44355, 44356, 44357, 44358, 44359, 44360, 44361, 44362, 44363, 44364, 44365, 44366, 44367, 44368, 44369, 44370, 44371, 44372, 44373, 44374, 44375, 44376, 44377, 44378, 44379, 44380, 44381, 44382, 44383, 44384, 44385, 44386, 44387, 44388, 44389, 44390, 44391, of the Resolutions of the City of San Diego, California, as adopted by the Common Council of said City on the 30th day of January, 1928. ALLEN H. WRIGHT

City Clerk of the City of San Diego, California.

By\_\_\_\_\_\_Deputy.

RESOLUTION NO. 44392

BE IT RESOLVED by the Common Council of the City of San Diego, as follows: That the Protest of Fred Fickas, et al, filed in the Office of theCity Clerk, February 4th, 1928, under Document No. 219289, against the paving and otherwise improving of the Alley in Block 63, Sherman's Subdivision of Block 63, Sherman's Addition, and the Unnumbered Block in Lincoln Park lying east of and adjacent to Block 63, Sherman's Subdivision of Block 63, Sherman's Addition, under Resolution of Intention No. 44128, adopted by the Common Council, January 9th, 1928, be, and the said protestic hereby overruled.

# RESOLUTION NO. 44393

. .

BE IT RESOLVED by the Common Council of the City of San Diego, as follows: That the protest of Clarence E. Schwyhart, et al filed in the Office of the City Clerk, February 6th, 1928, under Document No. 219314, against the paving and otherwise improving of PENDLETON STREET, in said City, under Resolution of Intention No. 44127, adopted by the Common Council, January 9th, 1928, be, and the said protestais hereby sustained;

And that Resolution 44113, adopted January 9th, 1928, adopting the plans and specifications and approving the plat of assessment district for said work and that Resolution of Intention No. 44127, adopted January 9th, 1928, be, and the said Resolutions are hereby repealed and all subsequent proceedings taken thereunder are hereby abandoned.

# RESOLUTION NO. 44394

CONFIRMING THE SUPERINTENDENT OF STREETS' ASSESSMENT NO. 1096, FOR WORK UPON ALBERTA PLACE AND HAWK STREET, IN THE CITY OF SAN DIEGO, CALIFORNIA, UNDER RESOLUTION OF INTENTION NO. 41832.

Notice of the time and place fixed for the hearing of appeals in the matter of Assessment No. 1096, made by the Superintendent of Streets of said City to cover the cost and expenses of the work done upon Alberta Place and Hawk Street in said City, under Resolution of Intention No. 41832, adopted by the Common Council on the 31st day of May, 1927, having been duly given and made in the manner required by law, and the legal time for filing such appeals and the time fixed for hearing thereon having passed and elapsed, and no appeals in the matter of said assessment having been filed, and the Common Council being satisfied with the correctness of said assessment; NOW THEREFORE; BE IT RESOLVED by theCommon Council of the City of San Diego, that the said Assessment No. 1096 of the said Superintendent of Streets made to cover the cost and expenses of the work done upon Alberta Place and Hawk Street within the limits as described in said Resolution of Intention No. 41832, be, and the same is hereby approved and confirmed, and the Superintendent of Streets is hereby authorized to attach his warrant thereto and record the same in the manner and form required by law. Said warrant shall bear date of this Order.

# RESOLUTION NO. 44395

BE IT RESOLVED, by the Common Council of the City of San Diego, as follows: That the plans, drawings, typical cross-sections and specifications for the paving and otherwise improving of A STREET, between the southerly production of the east line of Fern Street and the westerly line of 31st Street, in the City of San Diego, California, as prepared by the City Engineer of said City, and filed in the Office of the City Clerk of said City, January 7, 1928, under Document No. 217980, be, and the same are hereby approved and adopted as the official plans, drawings, typical cross-sections and specifications for doing the said work and making said improvement.

AND BE IT FURTHER RESOLVED, that that certain plat No. 1177, showing the exterior boundaries of the district of lands in said City to be included in the assessment for the improvement of said A Street within the limits above mentioned, be, and the same is hereby approved; and the City Clerk of said City is hereby directed to file said plat in the Office of the City Engineer of said City.

BE IT RESOLVED, by the Common Council of the City of San Diego, as follows: That the plans, drawings, typical cross-sections and specifications for the paving and otherwise improving of FOURTH STREET, between the north line of Lewis Street and a line drawn parallel to and distant 275 feet north from the north line of Arbor Drive; and the construction of a culvert over a PUBLIC RIGHT-OF-WAY over a closed portion of Fourth Street, be tween a line drawn parallel to and distant 275 feet north from the north line of Arbor Drive and the westerly production of the northerly line of Lot 12, Block 6, Fifth Street Addition, in the City of San Diego, California, as prepared by the City Engineer of said City, and filed in the Office of the City Clerk of said City, January 7, 1928, under Document No. 217977, be, and the same are hereby approved and adopted as the official plans, drawings, typical crosssections and specifications for doing the said-work and making said improvement. AND BE IT FURTHER RESOLVED, that that certain plat No. 1139, showing the exterior

AND BE IT FURTHER RESOLVED, that that certain plat No. 1139, showing the exterior boundaries of the district of lands in said City to be included in the assessment for the improvement of said Fourth Street and Public Right-of-way, within the limits above mentioned, be, and and the same is hereby approved; and the City Clerk of said City is hereby directed to file said plat in the Office of the City Engineer of said City.

#### RESOLUTION NO. 44397

BE IT RESOLVED, by the Common Council of the City of San Diego, as follows: That the plans, drawings, typical cross-sections and specifications for the grading, paving and otherwise improving of G STREET, between the east line of 27th Street and the west line of 28th Street; and of 28TH STREET, between a line drawn parallel to and distant 20 feet north from the north line of G Street and a line drawn parallel to and distant 25 feet south from the south line of G Street, in the City of San Diego, California, as prepared by the City Engineer of said City, and filed in the Office of the City Clerk of said City, January 7,1928, under Document No. 217981, be, and the same are hereby approved and adopted as the official plans, drawings, typical cross-sections and specifications for doing the said work and making said improvement.

AND BE IT FURTHER RESOLVED, that that certain plat No. 1208, showing the exterior boundaries of the district of lands in said City to be included in the assessment for the improvement of said G Street and 28th Street, within the limits above mentioned, be, and the same is hereby approved; and the City Clerk of said City is hereby directed to file said plat in the Office of the City Engineer of said City.

# RESOLUTION NO. 44398

BE IT RESOLVED, by the Common Council of the City of San Diego, as follows: That the plans, drawings, typical cross-sections and specifications for the grading, paving and otherwise improving of HAMILTON STREET, between the north line of El Cajon Avenue and the north line of University Avenue, in the City of San Diego, California, as prepared by the City Engineer of said City, and filed in the Office of the City Clerk of said City, January 7, 1928, under Document No. 217978, be, and the same are hereby approved and adopted as the official plans, drawings, typical cross-sections and specifications for doing the said work and making said improvement.

AND BE IT FURTHER RESOLVED, that that certain plat No. 1125, showing the exterior boundaries of the district of lands in said City to be included in the assessment for the improvement of said Hamilton Street, within the limits above mentioned, be, and the same is hereby approved; and the City Clerk of said City is hereby directed to file said plat in the Office of the City Engineer of said City.

#### RESOLUTION NO. 44399

BE IT RESOLVED, by the Common Council of the City of San Diego, as follows: That theplans, drawings, typical cross-sections and specifications for the grading, paving and otherwise improving of SUTTER STREET, between the easterly line of Eagle Street and a line drawn parallel to and distant 160 feet easterly from the easterly line of Eagle Street, in the City of San Diego, California, as prepared by the City Engineer of said City, and filed in the Office of the City Clerk of said City, January 7, 1928, under Document No. 217979, be, and the same are hereby approved and adopted as the official plans, drawings, typical crosssections and specifications for doing the said work and making said improvement.

AND BE IT FURTHER RESOLVED, that that certain plat No. 1173, showing the exterior boundaries of the district of lands in said City to be included in the assessment for the improvement of said Sutter Street, within the limits above mentioned, be, and the same is hereby approved; and the City Clerk of said City is hereby directed to file said plat in the Office of the City Engineer of said City.

#### RESOLUTION OF AWARD NO. 44400

LA JOLLA LIGHTING DISTRICT NO. 1.

RESOLVED, that the Common Council of the City of San Diego, California, having in open session on the 30th day of January, 1928, opened, examined and publicly declared all sealed proposals or bids offered for doing the following work, to-wit:

The furnishing of electric current for the lighting of -

LA JOLLA BOULEVARD, between the northerly line of Genter Street produced west and the southerly line of Prospect Street;

PROSPECT STREET, between the westerly line of La Jolla Boulevard and the termination of said Prospect Street in Prospect Place;

PROSPECT PLACE, between the termination of Prospect Street in Prospect Place and a line 2.5 feet southerly from the southerly line of Torrey Road;

GIRARD AVENUE, between the northerly line of Silverado Street and the southerly line of Prospect Street;

WALL STREET, between the easterly line of Girard Avenue and the westerly line of Ivanhoe Avenue; and

HERSCHEL AVENUE, between the southerly line of Prospect Street and the northerly line of Silverado Street,

All in theCity of San Diego, California; together with the maintenance of the posts, wires, conduits and lamps on the said La Jolla Boulevard, Prospect Street, Prospect Place, Girard Avenue, Wall Street and Herschel Avenue, within the limits above mentioned. Such furnishing of electric current and such maintenance of appliances shall be for the period beginning on the 1st day of January, 1928, and ending on the 31st day of December, 1928. All of said work shall be done strictly in accordance with the plans and specifications contained in the report of the City Engineer of said City, being Document entitled: "Engineer's Report on La Jolla Lighting District No. 1", filed November 16, 1927, in the Office of the City Clerk of said City.

Said Common Council hereby rejects all of said proposals or bids, except the next herein mentioned, and hereby awards the contract for said work to the lowest, responsible bidder, to-wit: to SAN DIEGO CONSOLIDATED GAS & ELECTRIC COMPANY, a corporation, at the prices specified in its bid for said work, on file in the Office of the Clerk of said City of San Diego, to-wit: SIXTY-THREE HUNDRED AND SIXTY-NINE DOLLARS (\$6369.00).

And said Common Council does hereby require and fix the sum of sixteen hundred (1600) dollars as the penal sum of the undertaking to be given for the faithful performance of the contract for the doing of said work.

<sup>1</sup>he Clerk of said City of San Diego is hereby directed to serve written notice upon the said SAN DIEGO CONSOLIDATED GAS & ELECTRIC COMPANY the bidder depositing the said lowest responsible bid, that the contract has been awarded to said bidder, for the doing of said work.

AND BE IT FURTHER RESOLVED, that a majority of the members of the Common Council of said City of San Diego be, and they hereby are, authorized and directed to enter into said contract with said SAN DIEGO CONSOLIDATED GAS & ELECTRIC COMPANY on behalf of said City of San Diego.

Passed and adopted by the said Common Council of the said City of San Diego, California, this 6th day of February, 1928, by the following vote, to-wit: AYES-Councilmen Bruschi, Maire and McMullen NOES-None

ABSENT-Councilmen Dowell and Seifert

VIRGILIO BRUSEHI

President pro tempore of the Common Council of the City of San Diego, California.

I HEREBY CERTIFY that the above and foregoing Resolution was passed by the Common Council of the said City of San Diego, at the time and by the vote, above stated. ALLEN H. WRIGHT

City Clerk of the City of San Diego, California, and Ex-Officio Clerk of the Common Council of said City of San Diego.

(SEAL)

By CLARK M. FOOTE, JR.,

Deputy.

403

#### RESOLUTION OF AWARD NO. 44401 ALLEY IN BLOCK 75, UNIVERSITY HEIGHTS.

RESOLVED, that the Common Council of the City of San Diego, California, having in open session on the 30th day of January, 1928, opened, examined and publicly declared all sealed proposals or bids for the following work to be done and improvement to be made in said City, to-wit:

All the Street work and improvement described in Resolution of Intention No.43403 adopted by the Common Council, October 31, 1927, and on file in the Office of the City Clerk of said City, for the grading, paving and otherwise improving of the ALLEY IN BLOCK 75, UNIVERSITY HEIGHTS; in said City, within the limits and as particularly described in said Resolution of Intention.

For a particular description of the work reference is hereby made to said Resolution of Intention.

The costs and expenses of said work and improvement are to be assessed upon the district which is more particularly described in said Resolution of Intention.

The said Common Council determined that serial bonds extending over a period of nine years from the second day of January next succeeding the fifteenth day of the next November following their date, bearing interest at the rate of seven per cent. per annum, shall be issued to represent assessments of twenty-five dollars or more for the expenses of said work and improvement, as provided by the Improvement Act of 1911, and amendments thereto.

For further particulars, reference is hereby made to said Resolution of Intention. Said Common Council hereby rejects all of said proposals or bids, except the next

herein mentioned, and hereby awards the contract for said work or improvement to the lowest, regular, responsible bidder, to-wit: To RICHES & SONS at the prices named in its bid, for said work, on file in the Office of the Clerk of said City of San Diego, to-wit:

> Excavation, per cubic yard, \$ 2.00 Embankment, per cubic yard, \$ 0.04

Pavement, per square foot, \$ 0.192

Four-inch sewer laterals, EACH, \$ 18.00

The City Clerk of said City is hereby directed to cause a notice of this award to

be pub ished twice in the Evening Tribune, a daily newspaper published and circulated in said City, and hereby designated for that purpose by said Common Council. Passed and adopted by the said Common Council of the said City of San Diego, California, this 6th day of February, 1928, by the following vote, to-wit: AYES-Councilmen Bruschi, Maire and McMullen NOES-None ABSENT Councilmen Dowell and Seifert VIRGILIO BRUSCHI President pro tempore of the Common Council of the City of San Diego, California. I HEREBY CERTIFY that the above and foregoing Resolution of Award was passed by the Common Council of the said City of San Diego, at the time and by the vote above stated. ALLEN H. WRIGHT City Clerk of the Čity of San Diego, California, and Ex-Officio (SEAL) Clerk of the Common Council of the City of San Diego. By CLARK M. FOOTE, JR., Deputy.

#### RESOLUTION OF AWARD NO. 44402

ALLEY IN BLOCK 63, AMENDED MAP OF CITY HEIGHTS.

RESOLVED, that the Common Council of the City of San Diego, California, having in open session on the 30th day of January, 1928, opened, examined and publicly declared all sealed proposals or bids for the following work to be done and improvement to be made in said City, to-wit:

All theStreet work and improvement described in Resolution of Intention No. 43637 adopted by the Common Council, November 21, 1927, and on file in the Office of the City Clerk of said City, for the grading, paving and otherwise improving of the ALLEY IN BLOCK 63,

AMENDED MAP OF CITY HEIGHTS, in said City, within the limits and as particularly described in said Resolution of Intention. For a particular description of the work reference is hereby made to said Resolution of Intention. The costs and expenses of said work and improvement are to be assessed upon the district which is more particularly described in said Resolution of Intention. The said Common Council determined that serial bonds extending over aperiod of nine years from the second day of January next succeeding the fifteenth day of the next November following their date, bearing interest at the rate of seven per cent. per annum, shall be issued to represent assessments of twenty-five dollars or more for the expenses of said work and improvement, as provided by the Improvement Act of 1911, and amendments thereto. For further particulars, reference is hereby made to said Resolution of Intention. Said Common Council hereby rejects all of said proposals or bids, except the next herein mentioned, and hereby awards the contract for said work or improvement to the lowest, regular, responsible bidder, to-wit: To RICHES & SONS at the prices named in its bid, for said work, on file in the Office of theClerk of said City of San Diego, to-wit: Excavation, per cubic yard, \$ 1.50 Pavement, per square foot, \$ 0.194 Water services, EACH, \$ 14.00 Four-inch sewer laterals, EACH, \$ 15.00 The City Clerk of said City is hereby directed to cause a notice of this award to be published twice in the Evening Tribune, a daily newspaper published and circulated in said City, and hereby designated for that purpose by said Common Council. Passed and adopted by the saidCommon Council of the said City of San Diego, California, this 6th day of February, 1928, by the following vote, to-wit: AYES-Councilmen Bruschi, Maire and McMullen NOES-None ABSENT-Councilmen Dowell and Seifert VIRGILIO BRUSCHI President pro tempore of the Common Council of the City of San Diego, California. I HEREBY CERTIFY that the above and foregoing Resolution of Award was passed by the Common Council of the said City of San Diego, at the time and by the vote above stated. ALLEN H. WRIGHT City Clerk of the City of San Diego, California, and Ex-Officio Clerk of the Common Council of the City of San Diego. (SEAL) By CLARK M. FOOTE, JR., Deputy. RESOLUTION OF AWARD NO. 44403 WHITTIER STREET, EDITH LANE, WILLOW STREET, WESTCLIFFE PLACE, ROSECRANS STREET AND PUBLIC RIGHTS-OF-WAY. RESOLVED, that the Common Council of the City of San Diego, California, having in open session on the 30th day of January, 1928, opened, examined and publicly declared all sealed proposals or bids for the following work to be done and improvement to be made in said City, to-wit: All the Street work and improvement described in Resolution of Intention No.43398 adopted by the Common Council, October 31, 1927, and on file in the Office of the City Clerk of said City, for the grading, paving and otherwise improving of WHITTIER STREET, EDITH LANE, WILLOW STREET, WESTCLIFFE PLACE, 'ROSECRANS STREET and PUBLIC RIGHTS-OF-WAY, in said City, within the limits and as particularly described in said Resolution of Intention. For a particular description of the work reference is hereby made to said Resolution of Intention. The costs and expenses of said work and improvement are to be assessed upon the district which is more particularly described in said Resolution of Intention. The said Common Council determined that serial bonds extending over a period of nine years from the second day of January next succeeding the fifteenth day of the next November following their date, bearing interest at the rate of seven per cent. per annum, shall be issued to represent assessments of twenty-five dollars or more for the expenses of said work and improvement, as provided by the Improvement Act of 1911, and amendments thereto. For further particulars, reference is hereby made to said Resolution of Intention. Said Common Council hereby rejects all of said proposals or bids, except the next herein mentioned, and hereby awards the contract for said work or improvement to the lowest, regular, responsible bidder, to-wit: To H. H. PETERSON at the prices named in his bid, for said work, on file in the Office of the Clerk of said City of San Diego, to-wit: Excavation, per cubic yard, \$ 1.10 Embankment, per cubic yard, \$ 0.52 Pavement, per square foot, \$ 0.19 Sidewalk, per square foot, \$ Curb, per lineal foot, \$ 0.65 \$ 0.19 Four-inch sewer laterals, EACH, \$ 33.00 Six-inch sewer main, laid, per lineal foot, \$ 1.72 Eight-inch sewer main, laid, per lineal foot, \$1.80 Fire hydrants with connection to main, EACH, \$ 150.00 Manholes, EACH, \$ 92.00 Dead ends, EACH, \$ 15.00 Six-inch water main with all appurtenances, laid, per lineal foot, \$ 1.85 Four-inch Water Main with all appurtenances, laid, per lineal foot, \$ 1.65 Water services, EACH, \$ 28.00 Lighting System, as shown on the plans, complete for the sum of, \$ 4300.00 10' type B curb inlets, EACH, \$ 330.00 Construction of stairs, rails and appurtenances, as shown on the plans, complete for the sum of \$ 6490.00 Ten-inch sewer main, laid, per lineal foot, \$ 2.00 The City Clerk of said City is hereby directed to cause a notice of this award to be published twice in the Evening Trubune, a daily newspaper published and circulated in said City, and hereby designated for that purpose by said Common Council. Passed and adopted by the said Common Council of the said City of San Diego, California, this 6th day of February, 1928, by the following vote, to-wit: AYES-Councilmen Bruschi, Maire and McMullen NOES-None ABSENT-Councilmen Dowell and Seifert VIRGILIO BRUSCHI President protempore of the Common Council of the City of San Diego, California.

I HEREBY CERTIFY that the above and foregoing Resolution of Award was passed by the Common Council of the said City of San Diego, at the time and by the vote above stated. ALLEN H. WRIGHT

(SEAL)

City Clerk of the City of San Diego, California, and Ex-Officio Clerk of the Common Council of the City of San Diego. By CLARK M. FOOTE, JR.,

Deputy.

Ň

#### RESOLUTION OF AWARD NO. 44404 36TH STREET.

RESOLVED, that the Common Council of the City of San Diego, California, having in open session on the 30th day of January, 1928, opened, examined and publicly declared all sealed proposals or bids for the following work to be done and improvement to be made in said City, to-wit:

All the Street work described in Resolution of Intention No. 43716 adopted November 28, 1927, and on file in the Office of the City Clerk of said City, for the paving and curbing of 36TH STREET, in said City, within the limits and as particularly described in said Resolution of Intention.

For a particular description of the work reference is hereby made to said Resolution of Intention.

The costs and expenses of said work and improvement are to be assessed upon the district which is more particularly described in said Resolution of Intention.

The said Common Council determined that serial bonds extending over a period of nine years from the second day of January next succeeding the fifteenth day of the next November following their date, bearing interest at the rate of seven per cent. per annum, shall be issued to represent assessments of twenty-five dollars or more for the expenses of said work and improvement, as provided by the Improvement Act of 1911, and amendments thereto.

For further particulars, reference is hereby made to said Resolution of Intention. Said Common Council hereby rejects all of said proposals or bids, except the next herein mentioned, and hereby awards the contract for said work or improvement to the lowest, regular, responsible bidder, to-wit: To GRIFFITH COMPANY at the prices named in its bid, for said work, on file in the Office of the Clerk of said City of San Diego, to-wit:

Pavement, per square foot, \$ 0.169

Curb, per lineal foot, \$ 0.55

The City Clerk of said City is hereby directed to cause a notice of this award to be published twice in the Evening Tribune, a daily newspaper published and circulated in said City, and hereby designated for that purpose by said Common Council.

Passed and adopted by the said Common Council of the said City of San Diego, California, this 6th day of February, 1928, by the following vote, to-wit: AYES-Councilmen Bruschi, Maire and McMullen NOES-None

ABSENT-Councilmen Dowell and Seifert

VIRGILIO BRUSCHI

President pro teimpore of the Common Council of the City of San Diego, California.

I HEREBY CERTIFY that the above and foregoing Resolution of Award was passed by the Common Council of the said City of San Diego, at the time and by the vote above stated.

ALLEN H. WRIGHT

(SEAL)

City Clerk of the City of San Diego, California, and Ex-Officio Clerk of the Common Council of the City of San Diego. By CLARK M. FOOTE, JR

Deputy

#### RESOLUTION ORDERING WORK NO. 44405 FIRST STREET AND ARBOR DRIVE.

RESOLVED, by the Common Council of the City of San Diego, California, that the public interest and convenience require the work hereinafter described to be done, and therefore the said Common Council hereby orders the following work to be done and improvement to be made in said City, to-wit:

All the Street work and improvement described in Resolution of Intention No. 44062 adopted by the Common Council, January 3, 1928, and on file in the Office of the City Clerk of said City, for the grading, paving and otherwise improving of FIRST STREET and ARBOR DRIVE, in said City, within the limits and as particularly described in said Resolution of Intention. For a particular description of the work reference is hereby made to said

ion of Intention.

The costs and expenses of said work and improvement are to be assessed upon the dis trict which is more particularly described in said Resolution of Intention.

The said Common Council determined that serial bonds extending over a period of nine years from the second day of January next succeeding the fifteenth day of the next November following their date, bearing interest at the rate of seven per cent. per annum, shall be issued to represent assessments of twenty-five dollars or more for the expenses of said work and improvement, as provided by the Improvement Act of 1911, and amendments thereto.

For further particulars, reference is hereby made to said Resolution of Intention.

The City Clerk of said City is hereby directed to post conspicuously for five (5) days, on or near the Council chamber door of the said Common Council, in the manner and form required by law, a notice with specifications inviting sealed proposals or bids for doing the work ordered; and said Clerk is hereby directed to publish twice in the Evening Tribune, a daily newspaper published and circulated in said City, and hereby designated for that purpose by said Common Council a notice inviting such proposals for doing the said work, and referring to the specifications posted or on file.

Passed and adopted by the Common Council of the said City of San Diego, California, this 6th day of February, 1928, by the following vote, to-wit: AYES-Councilmen Bruschi, Maire and McMullen

NOES-None

(SEAL)

ABSENT-Councilmen Dowell and Seifert

VIRGILIO BRUSCHI

President protempore of the Common Council of the City of San Diego, California.

I HEREBY CERTIFY that the above and foregoing Resolution Ordering Work was passed by the Common Council of the said City of San Diego, at the time and by the vote above stated. ALLEN H. WRIGHT

> City Clerk of the City of San Diego, California, and Ex-Officio Clerk of the Common Council of the City of San Diego.

By CLARK M. FOOTE, JR

Deputy

RESOLUTION NO. 44406 DIRECTING CITY CLERK TO READVERTISE FOR SEALED PRO-POSALS OR BIDS ON THE ALLEY IN BLOCK 476, SUBDIVISION OF PART OF THE EAST 1/2 OF P. L. 1122, IN THE CITY OF SAN DIEGO, CALIFORNIA. WHEREAS, the City Clerk of the City of San Diego, California, did, pursuant to direction of the Common Council of said City, advertise for sealed proposals or bids for doing the work ordered in Resolution No. 43963, adopted by said Common Council on the 27th day of December, 1927, and in which said Resolution said Common Council did order work and improvement to be done upon the ALLEY IN BLOCK 476, SUBDIVISION OF PART OF THE EAST ONE-HALE OF PUEBLO LOT 1122, in said City, within the limits described in Resolution of Intention No. 43586, adopted by the Common Council November 14, 1927, which Resolution is by reference thereto incorporated herein and made a part hereof; and WHEREAS, no sealed proposals or bids, or any bids, were offered for the doing of said work; and WHEREAS, this Common Council deems it for the public good to readvertise for sealed proposals or bids for doing said work, NOW, THEREFORE, IT IS HEREBY RESOLVED, that the City Clerk of said City is hereby authorized and directed to readvertise for sealed proposals or bids for doing said work described in said Resolution No. 43963 ordering the improvement work on said ALLEY IN BLOCK 465, SUBDIVISION OF PART OF THE EAST ONE-HALF OF PUEBLO LOT 1122, as in the first instance. That said readvertising shall be done and made in strict conformity to the orders and directions contained in said Resolution No. 43963 ordering work, and for the time and in the manner and in the newspaper in said Resolution No. 43963 particularly designated and ordered. Passed and adopted by the said Common Council of the said City of San Diego, California, this 6th 'day of February, 1928, by the following vote, to-wit: AYES-Councilmen Bruschi, Maire and McMullen NOES-None ABSENT-Councilmen Dowell and Seifert VIRGILIO BRUSCHI President pro tempore of the Common Council of the City of San Diego, California. I HEREBY CERTIFY that the above and foregoing Resolution was passed by the Common Council of the said City of San Diego, at the time and by the vote, above stated. ALLEN H. WRIGHT City Clerk of the City of San Diego, California, and Ex-Officio Clerk of the Common Council of the City of San Diego. (SEAL) By CLARK M. FOOTE, JR., Deputy RESOLUTION NO. 44407 DIRECTING NOTICE INVITING SEALED PROPOSALS. FIVE POINTS LIGHTING DISTRICT NO. 2. BE IT RESOLVED by the Common Council of the City of San Diego, California, as follows: That the City Clerk of the City of San Diego, California, be, and he hereby is, directed to publish for two days, in the newspaper hereinafter designated, in the manner and form required by law, notice inviting sealed proposals or bids for doing all of the following work, to-wit: The furnishing of electric current for the lighting of the ornamental Street lights located on the following Streets in the City of San Diego, California, to-wit: WEST ATLANTIC STREET, between the northwesterly curb line of Harasthy Street and the southeasterly line of Witherby Street; HARASTHY STREET, between the southwesterly line of California Street and the northeasterly line of West Atlantic Street; and HANCOCK STREET, between the southeasterly line of Harasthy Street and the northwest erly curb line of Emory Street; Together-with the maintenance of the posts, wires, conduits and lamps on said Streets, within said limits. Such furnishing of electric current and such maintenance of appliances shall be for the period of one year from and after the 1st day of December, 1927, to-wit, to and including the 30th day of November, 1928. All of said work shall be done strictly in accordance with the plans and specifications contained in the report of the City Engineer of said City, being document entitled: "Engineer's Report for Five Points Lighting District No. 2", filed December 19, 1927, in the office of the City Clerk of said City. That The Evening Tribune, a daily newspaper, published and circulated and of general circulation in said City of San Diego, is hereby designated as the newspaper in which said notice inviting sealed proposals for doing the said work, shall be published, in the manner and form, and by the persons required by law. Passed and adopted by the said Common Council of the said City of San Diego, California, this 6th day of February, 1928, by the following vote, to-wit: AYES-Councilmen Bruschi, Maire and McMullen NOES-None ABSENT-Councilmen Dowell and Seifert VIRGILIO BRUSCHI President pro tempore of the Common Council of the City of San Diego, California. I HEREBY CERTIFY that the above and foregoing Resolution was passed by the Common Council of the said City of San Diego, at the time and by the vote, above stated. ALLEN H. WRIGHT City Clerk of the City of San Diego, California, and Ex-Officio (SEAL) Clerk of the Common Council of said City of San Diego. By CLARK M. FOOTE, JR., Deputy RESOLUTION NO. 44408 DIRECTING NOTICE INVITING SEALED PROPOSALS. VOLTAIRE STREET LIGHTING DISTRICT NO. 1. BE IT RESOLVED by the Common Council of the City of San Diego, California, as follows: That the City Clerk of the City of San Diego, California, be, and he hereby is, directed to publish for two days, in the newspaper hereinafter designated, in the manner and form required by law, notice inviting sealed proposals or bids for doing all of the following work, to-wit:

The furnishing of electric current for the lighting of VOLTAIRE STREET, between the northwesterly curb line of Froude Street and the southeasterly curb line of Abbott Street, in theCity of San Diego, California; together with the maintenance of the posts, wires, conduits and lamps on said Voltaire Street, within said limits. Such furnishing of electric current and such maintenance of appliances shall be for the period of eight months and twentyeight days from and after the 16th day of November, 1927, to-wit, to and including the 13th day of August, 1928.

All of said work shall be done strictly in accordance with the plans and specifications contained in the report of theCity Engineer of said City, being document entitled: "Engineer's Report for Voltaire Street Lighting District No. 1", filed December 19, 1927, in the Office of the City Clerk of said City.

That the Evening Tribune, a daily newspaper, published and circulated and of general circulation in said City of San Diego, is hereby designated as the newspaper in which said said notice inviting sealed proposals for doing the said work, shall be published, in the manner and form, and by the persons required by law.

Passed and adopted by the said Common Council of the said City of San Diego, California, this 6th day of February, 1928, by the following vote, to-wit: AYES-Councilmen Bruschi, Maire and McMullen NOES-None

ABSENT-Councilmen Dowell and Seifert

VIKGILIO BRUSCHI

Deputy.

President pro tempore of the Common Council of the City of San Diego, California.

I HEREBY CERTIFY that the above and foregoing Resolution was passed by the Common Council of the of the saidCity of San Diego, at the time and by the vote, above stated. ALLEN H. WRIGHT

(SEAL)

City Clerk of the City of San Diego, California, and Ex-Officio Clerk of the Common Council of said City of San Diego. By CLARK M. FOOTE, JR.,

RESOLUTION OF INTENTION NO. 44409 G STREET AND 28TH STREET.

RESOLVED, that it is the intention of the Common Council of the City of San Diego, California, to order the following work to be done and improvement to be made in said City, to-wit:

That portions of G STREET, in said City, between the east line of 27th Street and the west line of 28th Street, be,graded, and paved with a Portland cement concrete pavement, and that cement concrete curbs, cement concrete sidewalks, cement concrete sewer laterals and appurtenances, cast iron pipe sewer laterals and appurtenances, cast iron water main, connections, fittings and appurtenances, cast iron gate valve, valve box and cover, and copper water servicesconnections and appurtenances be constructed therein;

That portions of 28th STREET, in said City, between a line drawn parallel to and distant 20 feet north from the north line of G Street and a line drawn parallel to and distant 25 feet south from the south line of G Street, be graded, and paved with a Portland cement concrete pavement, and that cement concrete curbs, cement concrete sidewalks, cement concrete curb inlets and appurtenances, cement concrete culvert, connections, fittings and appurtenances, cast iron water main, connections, fittings and appurtenances, and cast iron gate valve, valve box and cover be constructed therein.

All of the said work hereinbefore generally described shall be constructed in the manner, at the locations, within the limits, of the materials, and of the dimensions as shown upon and in accordance with the plans, profiles, drawings, typical cross-sections and specifications therefor contained in Document No. 217981, on file in the Office of the City Clerk of said City, and copies of which are on file in the Office of the City Engineer of said City, and by this reference thereto all said plans, profiles, drawings, typical cross-sections and specifications are made a part hereof.

The said Common Council hereby determines and declares that serial bonds shall be issued to represent each assessment of twenty-five dollars or more remaining unpaid after the full expiration of thirty days from the date of the warrant, to represent the expenses of said work and improvement. Said serial bonds shall extend over a period of nine years from the second day of January next succeeding the fifteenth day of the next November following their date, and an even annual proportion of the principal sum thereof shall be payable by coupon on the second day of January every year after the fifteenth day of the next November following their date until the whole is paid. Said bonds shall bear interest at the rate of seven per cent. per annum, interest payable semi-annually by coupon, on all sums unpaid until the whole of said principal and interest are paid. Said bonds shall be issued and the principal and interest thereof shall be paid under and in pursuance of the Improvement Act of 1911, and

amendments thereto.

That the contemplated work and improvement hereinbefore mentioned is in the opinion of said Common Council of more than local and ordinary public benefit, and the expenses of such work and improvement are made chargeable upon the district hereinafter described, and said Common Council does hereby declare said district to be the district benefited by said work and improvement, and to be assessed to pay the costs and expenses thereof. Said district is described as follows, to-wit: All that real property in the said City of San Diego includ ed within the exterior boundary lines of said district, as shown upon that certain plat No. 1208, indicating the exterior boundary lines of such district, which plat, approved by the Common Council, is on file in the Office of the City Engineer of said City; excepting therefrom all public streets, roads, alleys, avenues and highways. Reference is hereby made to said plat for a particular description of such district.

NOTICE IS HEREBY GIVEN, that on Monday, the 5th day of March, 1928, at 10:00 o'clock A.M., in the Council Chamber of the City Hall of said The City of San Diego, any and all persons having any objections to the proposed work or improvement may appear before said Common Council and show cause why said proposed improvement should not be carried out in accordance with this resolution.

That the Clerk of said City be, and he is hereby directed to cause this Resolution of Intention to be published twice in the Evening Tribune, a daily newspaper published and circulated in said City, and hereby designated for that purpose by the Common Council.

That the Street Superintendent of said City shall, after the adoption of this Resolution of Intention, cause to be conspicuously posted along the line of said contemplated work or improvement, at not more than three hundred feet in distance apart, but not less than three in all, notices of the passage of this Resolution of Intention, and when the work to be done is only upon an entire crossing or intersection, or any part thereof, he shall cause such notices to be conspicuously posted in front of each quarter block or irregular block liable

to be assessed, and when the work is chargeable upon a district, he shall cause such notices to be conspicuously posted upon all open Streets within such district at not more than three hundred feet in distance apart on each Street so posted; all in the time, form and manner required by law; and thereupon said Superintendent of Streets shall cause to be filed in the Office of the City Clerk of said City, an affidavit showing the posting of said notices of improvement. The Common Council does not deem it advisable that the Clerk mail copies of the' Notice of Improvement to owners or reputed owners, and he is not required to mail the same. All of the herein proposed work shall be done in pursuance of an Act of the Legislature of the State of California, designated as the "Improvement Act of 1911," approved April 7, 1911, and amendments thereto. Passed and adopted by the said Common Council of the said City of San Diego, California, this 6th day of February, 1928, by the following vote, to-wit: AYES-Councilmen Bruschi, Maire andMcMullen NOES-None ABSENT-Councilmen Dowell and Seifert VIRGILIO BRUSCHI President pro tempore of the Common Council of the City of San Diego, California. I HEREBY CERTIFY that the above and foregoing Resolution of Intention was passed by the Common Council of the said City of San Diego, at the time and by the vote above stated. ALLEN H. WRIGHT City Clerk of the City of San Diego, California, and Ex-Officio Clerk of the Common Council of the City of San Diego; (SEAL) By CLARK M. FOOTE, Jr., Deputy. RESOLUTION OF INTENTION NO. 44410 SUTTER STREET. RESOLVED, that it is the intention of the Common Council of the City of San Diego, California, to order the following work to be done and improvement to be made in said City, to-wit: That portions of SUTTER STREET, in said City, between the easterly line of Eagle Street and a line drawn parallel to and distant 160 feet easterly from the easterly line of Eagle Street, be graded, and paved with a Portland cement concrete pavement, and that cement concrete curbs, cement concrete curb inlet and appurtenances, corrugated iron pipe culvert, connections, fittings and appurtenances, cast iron water main, connections, fittings and appurtenances, and wire link highway guard fence be constructed therein. All of the said work hereinbefore generally described shall be constructed in the manner, at the locations, within the limits, of the materials, and of the dimensions as shown upon and in accordance with the plans, profiles, drawings, typical cross-sections and speci-fications therefor contained in Document No. 217979, on file in the Office of the City Clerk of said City, and copies of which are on file in the Office of the City Engineer of said City, and by this reference thereto all said plans, profiles, drawings, typical cross-sections and specifications are made a part hereof. The said Common Council hereby determines and declares that serial bonds shall be issued to represent each assessment of twenty-five dollars or more remaining unpaid after the full expiration of thirty days from the date of the warrant, to represent the expenses of said work and improvement. Said serial bonds shall extend over a period of nine years from the second day of January next succeeding the fifteenth day of the next November following their date, and an even annual proportion of the principal sum thereof shall be payable by coupon on the second day of January every year after the fifteenth day of the next November following their date until thewhole is paid. Said bonds shall bear interest at the rate of seven per cent.

per annum, interest payable semi-annually by coupon, on all sums unpaid until the whole of said principal and interest are paid. Said bonds shall be issued and the principal and interest thereof shall be paid under and in pursuance of the Improvement Act of 1911, and amendments thereto.

That the contemplated work and improvement hereinbefore mentioned is in the opinion of saidCommon Council of more than local and ordinary public benefit, and the expenses of such work and improvement are made chargeable upon the district hereinafter described, and said Common Council does hereby declare said district to be the district benefited by said work and improvement, and to be assessed to pay the costs and expenses thereof. Said district is described as follows, to-wit: All that real property in the said City of San Diego included within the exterior boundary lines of said district, as shown upon that certain plat No. 1173, indicating the exterior boundary lines of such district, which plat, approved by the Common Council, is on file in the Office of the City Engineer of said City; excepting therefrom all public streets, roads, alleys, avenues and highways. Reference is hereby made to said plat

for a particular description of such district.

NOTICE IS HEREBY GIVEN, that on Monday, the 5th day of March, 1928, at 10:00 o'clock A.M., in the Council Chamber of the City Hall of said the City of San Diego, any and all persons having any objections to the proposed work or improvement may appear before said Common Council and show cause why said proposed improvement should not be carried out in accordance with this Resolution.

That the Clerk of said City be, and he is hereby directed to cause this Resolution of Intention to be published twice in the Evening Tribune, a daily newspaper published and circulated in said City, and hereby designated for that purpose by the Common Council.

That the Street Superintendent of said City shall, after the adoption of this Resolution of Intention, cause to be conspicuously posted along the line of said contemplated work or improvement, at not more than three hundred feet in distance apart, but not less than three in all, notices of the passage of this Resolution of Intention, and when the work to be done is only upon an entire crossing or intersection, or any part thereof, he shall cause such notices to be conspicuously posted in front of each quarter block or irregular block liable to be assessed, and when the work is chargeable upon a district, he shall cause such notices to be conspicuously posted upon all open Streets within such district at not more than three hundred feet in distance apart on each Street so posted; all in the time, form and manner required by law; and thereupon said Superintendent of Streets shall cause to be filed in the Office of the City Clerk of said City, an affidavit showing the posting of said notices of improvement.

The Common Council does not deem it advisable that the Clerk mail copies of the Notice of Improvement to owners or reputed owners, and he is not required to mail the same.

All of the herein proposed work shall be done in pursuance of an Act of the Legislature of the State of California, designated as the "Improvement Act of 1911," approved April 7, 1911, and amendments thereto. Passed and adopted by the said Common Council of the said City of San Diego, California, this 6th day of February, 1928, by the following vote, to-wit; AYES-Councilmen Bruschi, Maire and McMullen NOES-None

ABSENT- Countilmen Dowell and Seifert

έ ε

(SEAL)

VIRGILIO BRUSCHI President pro tempore of the Common Council of the City of San Diego, California.

I HEREBY CERTIFY that the above and foregoing Resolution of Intention was passed by the Common Council of the said City of San Diego, at the time and by the vote above stated. ALLEN H. WRIGHT

City Clerk of the City of San Diego, California, and Ex-Officio Clerk of the Common Council of the City of San Diego. By CLARK M. FOOTE, JR.,

### Deputy.

409

#### RESOLUTION OF INTENTION NO. 44411

FOURTH STREET AND PUBLIC RIGHT-OF-WAY.

RESOLVED, that it is the intention of the Common Council of the City of San Diego, California, to order the following work to be done and improvement to be made in said City, to-wit:

That portions of FOURTH STREET, in said City, between the north line of Lewis Street and a line drawn parallel to and distant 275 feet north from the north line of Arbor Drive, be paved with a two-inch asphalt concrete wearing surface laid upon a four-inch asphalt concrete base, and that cement concrete curbs, cement concrete sidewalks, cement concrete curb inlet and appurtenances, corrugated iron pipe culvert, connections, fittings and appurtenances, cement concrete sewer laterals, and appurtenances, cast iron sewer laterals and appurtenances, cast iron water main, connections, fittings and appurtenances, cast iron gate valve, valve box and cover, and copper water service connections and appurtenances be constructed therein;

That a corrugated iron pipe culvert, connections, fittings and appurtenances be constructed in, over and across a PUBLIC RIGHT-OF-WAY over a closed portion of Fourth Street, in said City, between a line drawn parallel to and distant 275 feet north from the north line of Arbor Drive and the westerly production of the northerly line of Lot 12, Block 6, Fifth Street Addition.

All of the said work hereinbefore generally described shall be constructed in the manner, at the locations, within the limits, of the materials, and of the dimensions as shown upon and in accordance with the plans, profiles, drawings, typical cross-sections and specifications therefor contained in Document No. 217977, on file in the Office of the City Clerk of said City, and copies of which are on file in the Office of the City Engineer of said City, and by this reference thereto all said plans, profiles, drawings, typical cross-sections and specifications are made a part hereof.

specifications are made a part hereof. The said Common Council hereby determines and declares that serial bonds shall be issued to represent each assessment of twenty-five dollars or more remaining unpaid after the full expiration of thirty days from the date of the warrant, to represent the expenses of said work and improvement. Said serial bonds shall extend over a period of nine years from the second day of January next succeeding the fifteenth day of the next November following their date, and an even annual proportion of the principal sum thereof shall be payable by coupon on the second day of January every year after the fifteenth day of the next November following their date until the whole is paid. Said bonds shall bear interest at the rate of seven per cent. per annum, interest payable semi-annually by coupon, on all sums unpaid until the whole of said principal and interest are paid. Said bonds shall be issued and the principal and interest thereof shall be paid under and in pursuance of the Improvement Act of 1911, and amendments thereto.

That the contémplated work and improvement hereinbefore mentioned is in the opinion of said Common Council of more than local and ordinary public benefit, and the expenses of such work and improvement are made chargeable upon the district hereinafter described, and said Common Council does hereby declare said district to be the district benefited by said work and improvement, and to be assessed to pay the costs and expenses thereof. Said district is described as follows, to-wit: All that real property in the said City of San Diego included within the exterior boundary lines of said district, as shown upon that certain plat No.1139, indicating the exterior boundary lines of such district, which plat, approved by the Common Council, is on file in the Office of the City Engineer of said City; excepting therefrom all public streets, roads, alleys, avenues and highways. Reference is hereby made to said plat for a particular description of such district.

NOTICE IS HEREBY GIVEN, that on Monday, the 5th day of March, 1928, at 10:00 o'clock A.M., in the Council Chamber of the City Hall of said The City of San Diego, any and all persons having any objections to the proposed work or improvement may appear before said Common Council and show cause thy said proposed improvement should not be carried out in accordance with this Resolution.

That the Clerk of said City be, and he is hereby directed to cause this Resolution of Intention to be published twice in the Evening Tribune, a daily newspaper published and circulated in said City, and hereby designated for that purpose by the Common Council.

That the Street Superintendent of said City shall, after the adoption of this Resolution of Intention, cause to be conspicuously posted along the line of said contemplated work or improvement, at not more than three hundred feet in distance apart, but not less than three in all, notices of the passage of this Resolution of Intention, and when the work to be done is only upon an entire crossing or intersection, or any part thereof, he shall cause such notices to be conspicuously posted in front of each quarter block or irregular block liable to be assessed, and when the work is chargeable upon a district, he shall cause such notices to be conspicuously posted upon all open Streets within such district at not more than three hundred feet in distance apart on each Street so posted; all in the time, form and manner required by law; and thereupon said Superintendent of Streets shall cause to be filed in theOffice of the City Clerk of said City, an affidavit showing the posting of said notices of improvement.

The Common Council does not deem it advisable that the Clerk mail copies of the Notice of Improvement to owners or reputed owners, and he is not required to mail the same.

All of theherein proposed work shall be done in pursuance of an Act of the Legislature of the State of California, designated as the "Improvement Act of 1911," approved April 7, 1911, and amendments thereto.

Passed and adopted by the said Common Council of the said City of San Diego, California, this 6th day of February, 1928, by the following vote, to-wit: AYES-Councilmen Bruschi, Maire and McMullen

NOES-None

ABSENT-Councilmen Dowell and Seifert

VIRGILIO BRUSCHI

President pro tempore of the Common Council of the City of San Diego, California.

I HEREBY CERTIFY that the above and foregoing Resolution of Intention was passed by the Common Council of the said City of San Diego, at the time and by the vote above stated. ALLEN H. WRIGHT

410

(SEAL)

City Clerk of the City of San Drego, California, and Ex-Officio Clerk of the Common Council of the City of San Diego. By CLARK M. FOOTE, JR.,

Deputy.

#### RESOLUTION OF INTENTION NO. 44412 A STREET.

RESOLVED, that it is the intention of the Common Council of the City of San Diego, California, to order the following work to be done and improvement to be made in said City, to-wit:

That portions of A STREET, in said City, between the southerly production of the east line of Fern Street and thw westerly line of 31st Street, be paved with a two-inch asphalt concrete wearing surface laid upon a four-inch asphalt concrete base, and that cement concrete sidewalks and copper water service connections and appurtenances be constructed therein;

That the said work hereinabove described on A STREET, between the southerly production of the east line of Fern Street and the westerly line of 31st Street, shall be done to the grade shown and indicated upon the plans and profiles on file in the Office of the City Clerk of said City, and hereinafter referred to; and reference is hereby made to said plans and profiles for the description of the grade at which the work is to be done.

All of the said work hereinbefore generally described shall be constructed in the manner, at the locations, within the limits, of the materials, and of the dimensions as shown upon and in accordance with the plans, profiles, drawings, typical cross-sections and specifications are made a part hereof. With a solution to the dimension of the constructed in the The said Common Council hereby determines and beclares that served bonds shall be

The said Common Council hereby determines and beclares that serial bonds shall be issued to represent each assessment of twenty-five dollars or more remaining unpaid after the full expiration of thirty days from the date of the warrant, to represent the expenses of said work and improvement. Said serial bonds shall extend over a period of nine years from the second day of January next succeeding the fifteenth day of the next November following their date, and an even annual proportion of the principal sum thereof shall be payable by coupon on the second day of January every year after the fifteenth day of the next November following their date until the whole is paid. Said bonds shall bear interest at the rate of seven per cent. per annum, interest payable semi-annually by coupon, on all sums unpaid until the whole of said principal and interest are paid. Said bonds shall be issued and the principal and interest thereof shall be paid under and in pursuance of the Improvement Act of 1911, and amendments thereto.

That the contemplated work and improvement hereinbefore mentioned is in the opinion of said Common Council of more than local and ordinary public benefit, and the expenses of such work and improvement are made chargeable upon the district hereinafter described, and said Common Council does hereby declare said district to be the district benefited by said work and improvement, and to be assessed to pay the costs and expenses thereof. Said district is described as follows, to-wit: All that real property in the said City of San Diego included within the exterior boundary lines of said district, as shown upon that certain plat No.1177, indicating the exterior boundary lines of such district, which plat, approved by the Common Council, is on file in the Office of the City Engineer of said City; excepting therefrom all public streets, roads, alleys, avenues and highways. Reference is hereby made to said plat for a particular of such district.

NOTICE IS HEREBY GIVEN, that on Monday, the 5th day of March, 1928, at 10:00 o'clock A.M., in the Council Chamber of the City Hall of said The City of San Diego, any and all persons having any objections to the proposed work or improvement, or to the grade to which said work is to be done, may appear before said Common Council and show cause why said proposed improvement should not be carried out in accordance with this Resolution.

That the Clerk of said City be, and he is hereby directed to cause this Resolution of Intention to be published twice in the Evening Tribune, a daily newspaper published and circulated in said City, and hereby designated for that purpose by the Common Council.

That the Street Superintendent of said City shall, after the adoption of this Resolution of Intention, cause to be conspicuously posted along the line of said contemplated work or improvement, at not more than three hundred feet in distance apart, but not less than three in all, notices of thepassage of this Resolution of Intention, and when the work to be done is only upon an entire crossing or intersection, or any part thereof, he shall cause such notices to be conspicuously posted in front of each quarter block or irregular block liable to be assessed, and when the work is chargeable upon a district, he shall cause such notices to be conspicuously posted upon all open Streets within such district at not more than three hundred feet in distance apart on each Street so posted; all in the time, form and manner required by law; and thereupon said Superintendent of Streets shall cause to be filed in the Office of the City Clerk of said City, an affidavit showing the posting of said notices of improvement. The Common Council does not deem it advisable that the Clerk mail copies of the Notice of Improvement to owners or reputed owners, and he is not required to mail the same. All of the herein proposed work shall be done in pursuance of an Act of the Legislature of the State of California, designated as the "Improvement Act of 1911", approved April 7, 1911, and amendments thereto. Passed and adopted by the said Common Council of the said City of San Diego, California, this 6th day of February, 1928, by the following vote, to-wit: AYES-Councilmen Bruschi, Maire and McMullen NOES-None ABSENT-Councilmen Dowell and Seifert VIRGILIO BRUSCHI President pro tempore of the Common Council of the City of San Diego, California. I HEREBY CERTIFY that the above and foregoing Resolution of Intention was passed by the Common Council of the said City of San Diego, at the time and by the vote above stated. ALLEN H. WRIGHT City Clerk of the City of San Diego, California, and Ex-Officio (SEAL) Clerk of the Common Council of the City of San Diego. By CLARK M. FOOTE, JR., Deputy.

#### RESOLUTION OF INTENTION NO. 44413 HAMILTON STREET.

RESOLVED, that it is the intention of the Common Council of the City of San Diego, California, to order the following work to be done and improvement to be made in said City, to-wit:

That portions of HAMILTON STREET, in said City, between the north line of El Cajon Avenue and the north line of University Avenue, be graded, and paved with a two-inch Warrenite Bitulithic Wearing Surface laid upon a four-inch asphalt concrete base, and that cement concrete curbs, cementconcrete sewer main, connections, fittings and appurtenances, cement concrete sewer laterals and appurtenances, cement concrete manholes, connections, fittings and appurtenances, cement concrete dead eands and appurtenances, cast iron water main, connections, fittings and appurtenances, cast iron gate valves, valve boxes and covers, cast iron fire hydrants, connections, connections, fittings and appurtenances, and copper water service connections and appurtenances be constructed therein.

Reference is hereby made to the Warrenite License Agreement of the Warren Brothers Company of Boston, Massachusetts, dated July 10, 1923, and on file in the Office of the City Clerk of the City of San Diego, under Document No. 152433.

All of the said work hereinbefore generally described shall be constructed in the manner, at the locations, within the limits, of the materials, and of the dimensions as shown upon and in accordance with the plans, profiles, drawings, typical cross-sections and specifications therefor contained in Document No.  $217978_{\pi}$  on file in the Office of the City Clerk of said City, and copies of which are on file in the Office of the City Engineer of said City, and by this reference thereto all said plans, profiles, drawings, typical cross-sections and specifications are made a part hereof.

The said Common Council hereby determines and declares that serial bonds shall be issued to represent each assessment of twenty-five dollars or more remaining unpaid after the full expiration of thirty days from the date of the warrant, to represent the expenses of said work and improvement. Said serial bonds shall extend over a period of nine years from the second day of January next succeeding the fifteenth day of the next November following their date, and an even annual proportion of the principal sum thereof shall be payable by coupon on the second day of January every year after the fifteenth day of the next November following their date until the whole is paid. Said bonds shall bear interest at the rate of seven per cent. per annum, interest payable semi-annually by coupon, on all sums unpaid until the whole of said principal and interest are paid. Said bonds shall be issued and the principal andinterest thereof shall be paid under and in pursuance of the Improvement Act of 1911, and amendments thereto.

That the contemplated work and improvement hereinbefore mentioned is in the opinion of said Common Council of more than local and ordinary public benefit, and the expenses of such work and improvement are made chargeable upon the district hereinafter described, and said Common Council does hereby declare said district to be the district benefited by said work and improvement, and to be assessed to pay the costs and expenses thereof. Said district is described as follows, to-wit: All that real property in the said City of San Diego included within the exterior boundary lines of said district, as shown upon that certain plat No. 1125, indicating the exterior boundary lines of such district, which plat, approved by the Common Council, is on file in the Office of the City Engineer of said City; excepting therefrom all public streets, roads, alleys, avenues and highways. Reference is hereby made to said plat for a particular description of such district.

NOTICE IS HEREBY GIVEN, that on Monday, the 5th day of March, 1928, at 10:00 o'clock A.M., in the Council Chamber of the City Hall of said The City of San Diego, any and all persons having any objections to the proposed work or improvement may appear before said Common Council and show cause why said proposed improvement should not be carried out in accordance with this Resolution.

That the Clerk of said City be, and he is hereby directed to cause this Resolution of Intention to be published twice in the Evening Tribune, a daily newspaper published and circulated in said City, and hereby designated for that purpose by the Common Council.

That the Street Superintendent of said City shall, after the adoption of this Resolution of Intention, cause to be conspicuously posted along the line of said contemplated work or improvement, at not more than three hundred feet in distance apart, but not less than three in all, notices of the passage of this Resolution of Intention, and when the work to be done is only upon an entire crossing or intersection, or any part thereof, he shall cause such notices to be conspicuously posted in front of each quarter block or irregular block liable to be assessed, and when thework is chargeable upon a district, he shall cause such notices to be conspicuously posted upon all open Streets within such district at not more than three hundred feet in distance apart on each Street so posted; all in the time, form and manner required by law; and thereupon said Superintendent of Street shall cause to be filed in the Office of theCity Clerk of said City, an affidavit showing the posting of said notices of improvement.

The Common Council does not deem it advisable that the Clerk mail copies of the Notice of Improvement to owners or reputed owners, and he is not required to mail the same. All of the herein proposed work shall be done in pursuance of an Act of the Legislature of the State of California, designated as the "Improvement Act of 1911," approved April 7, 1911, and amendments thereto. Passed and adopted by the said Common Council of the said City of San Diego, California, this 6th day of February, 1928, by the following vote, to-wit: AYES-Councilmen Bruschi, Maire and McMullen NOES-None ABSENT-Councilmen Dowell and Seifert VIRGILIO BRUSCHI President pro tempore of the Common Council of the City of San Diego, California. I HEREBY CERTIFY that the above and foregoing Resolution of Intention was passed by the Common Council of the said City of San Diego, at the time and by the vote above stated. ALLEN H. WRIGHT City Clerk of the City of San Diego, California, and Ex-Officio Clerk of the Common Council of the City of San Diego. (SEAL) By CLARK M. FOOTE, JR. Deputy. RESOLUTION NO.-44414 APPOINTING TIME AND PLACE FOR HEARING PROTESTS, AND DIRECTING CLERK TO GIVE NOTICE OF SAID HEARING. UNIV-ERSITY AVENUE LIGHTING DISTRICT NO. 2. WHEREAS, the City Engineer of the City of San Diego, California, having made and

filed on the 2nd day of February, 1928, with the Clerk of the Common Council of said City of San Diego, a report, in writing, as required by Resolution of Intention No. 44359, adopted by said Common Council on the 30th day of January, 1928, and on file in the Office of the City Clerk of said City, and said Clerk having presented the said report to said Common Council for consideration, and said report appearing in all particulars to be in the form and substance required by law, NOW THEREFORE, BE IT RESOLVED, by the Common Council of the City of San Diego as follows:

That Monday, the 5th day of March, 1928, at 10:00 o'clock in the fore noon of said day, and the Council Chamber on the second floor of the City Hall, situate on the southwest corner of Fifth and G Streets, in said City of San Diego, be, and the same hereby are, appointed as the time and place for hearing protests in relation to the following proposed improvement, to-wit:

The furnishing of electric current for the lighting of the ornamental Street light's located on the following Streets in the City of San Diego, California, to-wit:

UNIVERSITY AVENUE, between the east curb line of Third Street and the west curb line of Park Boulevard produced northerly;

FOURTH STREET, between the north curb line of Robinson Avenue and the south curb line of Washington Street;

FIFTH STREET, between the north curb line of Robinson Avenue and the south line of University Avenue; and

The northwesterly side of CLEVELAND AVENUE, between the east line of Tenth Street and the southerly production of the east line of Lot 29, Block 187, University Heights;

Together with themaintenance of the posts, wires, conduits and lamps on the aforesaid Streets, between the points hereinbefore mentioned. Such furnishing of electric current and such maintenance of appliances shall be for the period of one year from and after March 16th, 1928, to-wit, to and including March 15th, 1929.

All of said work shall be donestrictly in accordance with the plans and specifications contained in the report of the City Engineer of said City, being Document entitled: "Engineer's Report for University Avenue Lighting District No. 2", on file in the Office of the City Clerk of said City.

And said Clerk of said Common Council is hereby directed to cause to be conspicuously posted along all Streets and parts of Streets and other public places and rights of way owned or held by said City where any work or improvement described in said Resolution of Intention is to be done or made, notices of the passage of said Resolution of Intention and of the filing of said report, in the manner and in the form required by law, and shall also cause a notice similar in substance to be published by two consecutive insertions in The Evening Tribune, a daily newspaper published and circulated in the City of San Diego, said newspaper being hereby designated by said Common Council for that purpose.

And said Clerk is hereby further directed to post and publish the said notice, as above provided, at least ten days before the date set for the hearing of said protests.

Passed and adopted by the said Common Council of the said City of San Diego, California, this 6th day of February, 1928, by the following vote, to-wit: AYES-Councilmen Bruschi, Maire and McMullen

NOES-None

ABSENT-Councilmen Dowell and Seifert

#### VIRGILIO BRUSCHI

President pro tempore of the Common Council of the City of San Diego, California.

I HEREBY CERTIFY that the above and foregoing Resolution was passed by the Common Council of the said City of San Diego, at the time and by the vote, above stated. ALLEN H. WRIGHT

City Clerk of the City of Pan Diego, California, and Ex-Officib

(SEAL)

Clerk of the Common Council of the City of San Diego.

By CLARK M. FOOTE, JR.,

Deputy.

# RESOLUTION NO. 44415 ADOPTING MAP OF LA PLAYA HIGHLANDS, AND ACCEPTING THE PUBLIC STREETS AND EASEMENTS THEREIN.

BE IT RESOLVED by the Common Council of the City of San Diego, as follows: Said Common Council hereby finds that that certain map, entitled: "LA PLAYA HIGH-LANDS, Being a Subdivision of all of Pueblo Lots 128 and 130, and of a portion of Pueblo Lot 141 of the Pueblo Lands of San Diego, State of California, according to Map thereof made by James Pascoe in May, 1870, described as a whole as follows: Beginning at the Southwesterly corner of Pueblo Lot 128; thence North 12° 49' East along the Westerly line of said Pueblo Lots 128, 130 and 141 a distance of 1128.0 feet to a point on the said Westerly line of Pueblo Lot 141, distant thereon S. 12° 49' W., 270.0 feet from the Northwesterly corner of said Pueblo Lot 141; thence South 77° 18' East, 465.27 feet to a point on the Easterly line of said Pueblo Lot 141, distant thereon South 12° 46' West, 270.0 feet from the Northeasterly corner of said Pueblo Lot 141; thence South 12º 46' West, along the Easterly line of said Pueblo Lots 141, 130 and 128, a distance of 1128.0 feet to the Southeasterly corner of said Pueblo Lot 128; thence N. 77° 18' W. along the Southerly line of said Pueblo Lot 128 a distance of 466.26 feet to the point of beginning," as surveyed by D. A. Loebenstein, C.E., is made in the manner and form prescribed by law, and conforms to the surrounding surveys; and that said map and the subdivision of land shown thereon is hereby allowed; and said Common Council hereby accepts on behalf of the Public the following Streets shown on said Map, to-wit; La Crescentia Drive, San Remo Way, portion of Tavara Place, and easements shown thereon for public utilities purposes. And said Streets and Easements are hereby declared to be public Streets and Easements, and dedicated to the public use.

The Clerk of said City is hereby authorized and directed to endorse upon said Map, as and for the act of this Common Council, that said Streets and Easements are accepted on behalf of the public as hereinbefore stated.

Passed and adopted by thesaid Common Council of the said City of San Diego, California, this 6th day of February, 1928, by the following vote, to-wit: AYES-Councilmen Bruschi, Maire and McMullen

NOES-None

(SEAL)

ABSENT-Councilmen Dowell and Seifert

VIRGILIO BRUSCHI

President pro tempore of the Common Council of the City of San Diego, California.

I HEREBY CERTIFY that the above and foregoing Resolution was passed by the Common Council of the said City of San Diego, at the time and by the vote, above stated. ALLEN H. WRIGHT

> City Clerk of the City of San Diego, California, and Ex-Officio Clerk of the Common Council of the City of San Diego.

By CLARK M. FOOTE, JR.,

Deputy.

BE IT RESOLVED by the Common Council of the City of San Diego, as follows: That Resolution No. 43387, adopted by the Common Council on October 31, 1927, approving the plans submitted under Document No. 213860, for the improvement of the Alley in Grand View Addition and Block 53, C. L. Carr's Subdivision, and 28th Street, and Resolution of Intention No. 43400, adopted by said Common Council on October 31, 1927, for the improvement of said Alley in Grand View Addition and Block 53, C. L. Carr's Subdivision, and 28th Street, and all proceedings taken subsequent thereto be, and the same are hereby repealed and abandoned.

#### RESOLUTION NO. 44417

BE IT RESOLVED by the Common Council of the City of San Diego, as follows:

That the City Engineer is hereby directed to furnish this Common Council with plans, drawings, typical cross-sections and specifications for the paving of the ALLEY IN BLOCK 3, FRARY HEIGHTS, in said City.

That said City Engineer is further directed to prepare a plat showing the exterior boundaries of the district of lands in said City to be affected and benefited by, and to be assessed to pay the costs and expenses of said improvement.

#### RESOLUTION NO. 44418

BE IT RESOLVED by the Common Council of the City of San Diego, as follows: That the City Engineer is hereby directed to furnish this Common Council with plans, drawings, typical cross-sections and specifications for the paving of the south half of the ALLEY IN BLOCK 184, UNIVERSITY HEIGHTS, in said City.

That said City Engineer is further directed to prepare a plat showing the exterior boundaries of the district of lands in said City to be affected and benefited by, and to be assessed to pay the costs and expenses of said improvement.

# RESOLUTION NO. 44419

BE IT RESOLVED by the Common Council of the City of San Diego, as follows: That the City Engineer is hereby directed to furnish this Common Council with plans, drawings, typical cross-sections and specifications for the paving of EBERS STREET, between Voltaire Street and Pescadero Avenue, in said City.

That said City Engineer is further directed to prepare a plat showing the exterior boundaries of the district of lands in said City to be affected and benefited by, and to be assessed to pay the costs and expenses of said improvement.

#### RESOLUTION NO. 44420

BE IT RESOLVED by the Common Council of the City of San Diego, as follows: That the City Engineer is hereby directed to furnish this Common Council with plans, drawings, typical cross-sections and specifications for the paving of MEADE AVENUE, between Boundary Street and 44th Street, in said City.

That said City Engineer is further directed to prepare a plat showing the exterior boundaries of the district of lands in said City to be affected and benefited by, and to be assessed to pay the costs and expenses of said improvement.

#### RESOLUTION NO. 44421

BE IT RESOLVED by the Common Council of the City of San Diego, as follows: That the City Engineer of said City be, and he is hereby authorized and directed to furnish this Common Council with a particular description of the lands necessary to be taken for the Widening, Opening and Extending of a Street along the former right-of-way of the Point Loma Railway between Rosecrans Street and Voltaire Street, as petitioned for under Document No. 198312.

And the said City Engineer is further directed to furnish this Common Council with a description of the exterior boundaries of the district of lands in said City to be affected and benefited by, and to be assessed to pay the costs, damages and expenses of the said improvement.

#### RESOLUTION NO. 44422

BE IT RESOLVED by the Common Council of the City of San Diego, as follows: That the City Engineer is hereby directed to furnish the Common Council with a diagram of the property affected and benefited by the work and improvement on Alley Block 16 Fairmount Addition, et al., paving, as particularly described in Resolution of Intention No. 42958 and to be assessed to pay the expenses thereof.

#### RESOLUTION NO. 44423

BE IT RESOLVED by the Common Council of the City of San Diego, as follows: That the City Engineer is hereby directed to furnish the Common Council with a diagram of the property affected and benefited by the work and improvement on Lighting system in Curtis, Dumas, Elliott, et al as particularly described in Resolution of Intention No. 43338 and to be assessed to pay the expenses thereof.

#### RESOLUTION NO. 44424

BE IT RESOLVED by the Common Council of the City of San Diego, as follows: That the City Engineer is hereby directed to furnish the Common Council with a diagram of the property affected and benefited by the work and improvement on Paving Dewey Street and 26th Street, as particularly described in Resolution of Intention No. 43497 and to be assessed to pay the expenses thereof.

# RESOLUTION NO. 44425

BE IT RESOLVED by the Common Council of the City of San Diego, as follows: That the City Engineer is hereby directed to furnish the Common Council with a diagram of the property affected and benefited by the work and improvement on Main Street, Beardsley Street and 26th Street, paving, as particularly described in Resolution of Intention No. 43496 and to be assessed to pay the expenses thereof.

RESOLUTION NO. 44426 DIRECTING NOTICE OF FILING OF ASSESSMENT AND OF THE TIME AND PLACE OF HEARING THEREOF.

114

RESOLVED, by the Common Council of the City of San Diego, California: That the City Clerk of said City be, and he is hereby, authorized and directed to give notice of the filing by the Superintendent of Streets of said City of his assessment No. 1104, made to cover the costs and expenses of the work done upon 28TH STREET in said City, under Resolution of Intention No. 43121, adopted October 3, 1927, by said Council and also of the time and the place, to be therein fixed by said Clerk, when all persons interested in said work or assessmentwill be heard by said Common Council, by posting, mailing and publishing such notice in manne'r and form required by law, requiring all persons interested therein and feeling aggrieved thereby, to file in writing their appeals therefrom, prior to the day fixed for said hearing. Such notice shall be published twice in the EVENING TRIBUNE, a newspaper published and circulated daily in said City (except Sunday) and hereby designated for that purpose. The first publication of such notice shall be not less than fifteen (15) days before the time fixed for such hearing.

# RESOLUTION NO. 44427 DIRECTING NOTICE OF FILING 'OF ASSESSMENT AND OF THE TIME AND PLACE OF HEARING THEREOF.

RESOLVED, by the Common Council of the City of San Diego, California: That the City Clerk of said City be, and he is hereby, authorized and directed to give notice of the filing by the Superintendent of Streets of said City of his assessment No. 1105, made to cover the costs and expenses of the work done upon AROSA STREET, GILCHER STREET, SORIA DRIVE, ADAMS AVENUE and PUBLIC RIGHTS OF WAY in said City, under Resolution of Intention No.41751, adopted May 23, 1927, by said Council and also of the time and the place to be therein fixed by said Clerk, when all persons interested in said work or assessment will be heard by said Common Council, by posting, mailing and publishing such notice in manner and form required by law, requiring all persons interested therein and feeling aggrieved thereby, to file in writing their appeals therefrom, prior to the day fixed for said hearing. Such notice shall be published twice in the EVENING TRIBUNE, a newspaper published and circulated daily in said City (except Sunday) and hereby designated for that purpose. The first publication of such notice shall be not less than fifteen (15) days before the time fixed for such hearing.

#### RESOLUTION NO. 44428

BE IT RESOLVED by the Common Council of the City of San Diego, as follows: That the Diagram of the property affected or benefited by the work of improvement to be done on Paving Alley Block 21, University Heights, in said City of San Diego, as described in Resolution of Intention No. 42888, and to be assessed to pay the expenses there-of, which said diagram has been made by the City Engineer of the City of San Diego, California, pursuant to directions from this Common Council, and which said diagram is dated February 3rd, 1928, be, and the same is hereby approved.

And the Clerk of said City is directed at the same time of this approval, to certify the fact and date thereof, and to immediately deliver said diagram so certified to the Superintendent of Streets of said City.

#### RESOLUTION NO. 44429

BE IT RESOLVED by the Common Council of the City of San Diego, as follows: That the manager of operation have placed the following sign posts reading "NO PARKING ON THIS SIDE OF STREET" along west side of Strand Way in Mission Beach, viz: 2 facing east at equal distances between York and San Rafael.

2 between San Rafael and Salem Court.

2 100 feet apart in front of the old Mission Beach bath house.

1 half way between Queenstown and Portsmouth Courts.

2 between Portsmouth and San Juan Courts.

l in each block between San Juan and Isthmus Courts.

3 between Isthmus and Ventura Courts, one of which should be placed at the northwest corner of Strand Way and Ventura Court in plain view of traffic turning off of Ventura on to Strand Way.

2 on south side of San Fernando Court between Mission Boulevard and Strand Way at equal distances from each side of the sign which now stands in the middle of the block.

1 between Dover and Coronado Courts, on Strand Way.

2 at equal distances between Avalon and Coronado Courts.

10 at equal distances between Avalon Court and Mission Boulevard

1 on south side of San Fernando Between Strand Way and the Ocean.

Also 2 signs reading "DO NOT PARK AT END OF THIS STREET," at the west end of San Fernando and at the middle of San Fernando and Ventura, all as recommended by the Police Department.

### RESOLUTION NO. 44430

BE IT RESOLVED by theCommon Council of the City of San Diego, as follows:

That the Manager of Operation be, and he is hereby authorized to have installed the following traffic regulating equipment:

(a) Warts on Broadway Extension at the east and west intersections with Fairmount Avenue.

(b) "Stops" at the north and south intersections of Fairmount Avenue with Broadway Extension.

(c) Warts on Broadway Extension at the east and west intersections with Euclid Avenue.

(d) "Stops" at the north and south intersections of Euclid Avenue with Broadway Extension.

(e) 15-mile speed limit sign posts at following points:

South side of Broadway Extension 200 feet west of Fairmount Avenue.

North side of Broadway Extension 200 feet east of Fairmount Avenue.

South side of Broadway Extension 200 feet west of Euclid Avenue.

North side of Broadway Extension 200 feet east of Euclid Avenue (unless already installed).

(f) A sign post directing traffic to the City to be placed near northeast corner of intersection of Broadway Extension and Fairmount Avenue (on Broadway).

(g) A sign post directing traffic to the <sup>C</sup>ity to be placed at the northwest corner of Euclid Avenue and Broadway Extension (on Euclid).

BE IT RESOLVED by the Common Council of the City of San Diego, as follows: That the following loading and unloading zones be, and they are hereby created for the San Diego Athletic Club building at the southwest corner of Sixth and A Streets: (a) One of 18 feet in front of the main entrance on Sixth Street. (b) One of 18 feet in front of the ladies' entrance on A Street. (c) One of 9 feet in front of the sidewalk elevator and employees' entrance

on Sixth Street, south of the main entrance.

### RESOLUTION NO. 44432

BE IT RESOLVED by the Common Council of the City of San Diego, as follows: That Kenneth Gardner, City Planning Engineer, be, and he is hereby granted a thirty days leave of absence with pay, beginning February 20th, 1928, for the purpose of gathering dats on zoning methods in various eastern cities.

BE IT FURTHER RESOLVED, that the Planning Commission be, and it is hereby authorized to issue requisitions for the payment of railroad and pullman fare involved out of the Planning Commission Fund, Item W-1533, as provided by Ordinance No. 11435 of the Ordinances of the City of San Diego.

#### RESOLUTION NO. 44433

BE IT RESOLVED by the Common Council of the City of San Diego, as follows: That the deed of Charles Kingsley Johnson and Nora E. Johnson, executed in favor of the City of San Diego, bearing date January 24, 1928, conveying to said City an easement and right of way for drain pipe construction and maintenance through, along and across a portion of Lot 5, Pueblo Lot 1783, according to Partition Map thereof No. 839, filed in the Office of the County Recorder of San Diego County, California, be, and the said deed is hereby accepted on the conditions therein expressed;

And the City Clerk of said City is hereby authorized and directed to file the said deed of record in the Office of the County Recorder of San Diego County, California, together with a certified copy of this Resolution.

#### RESOLUTION NO. 44434

WHEREAS, on the 30th day of August, 1926, Southern Title & Trust Company and A. G. Smith made and executed a written guarantee, guaranteeing the installation of water mains and fire hydrants in that certain property in the City of San Diego known as El Cerrito Heights, at a cost not to exceed the sum of \$24,000.00, which said guarantee was filed in the Office of the City Clerk of the City of San Diego on the 3rd day of September, 1926, under Document No. 193673; and

WHEREAS, it appearing to this Common Council that the installation of said water mains and fire hydrants has been completed, and that said guarantee should be released and discharged, NOW, THEREFORE, BE IT RESOLVED by the Common Council of the Eity of San Diego, as follows:

That the Southern Title & Trust Company and A. G. Smith be, and they are hereby released and discharged from that certain guarantee filed in the Office of the City Clerk of The City of San Diego on the 3rd day of September, 1926, under Document No. 193673.

BE IT FURTHER RESOLVED, that the City Clerk of said City be, and he is hereby directed to furnish certified copies of this Resolution to the said Southern Title & Trust Company and A. G. Smith.

Passed and adopted by the said Common Council of the said City of San Diego, California, this 6th day of February, 1928, by the following vote, to-wit: AYES-Councilmen Bruschi, Maire and McMullen NOES-None

ABSENT-Councilmen Dowell and Seifert

#### VIRGILIO BRUSCHI

President prottempore of the Common Council of the City of San Diego, California.

I HEREBY CERTIFY that the above and foregoing Resolution was passed by the Common Council of the said City of San Diego, at the time and by the vote, above stated.

ALLEN H. WRIGHT

City Clerk of the City of San Diego, California, and Ex-Officio Clerk of the Common Council of the City of San Diégo. By CLARK M. FOOTE, JR.,

(SEAL)

V

Deputy.

#### RESOLUTION NO. 44435

WHEREAS, the Richfield Oil Company has filed its petition with the Common Council of the City of San Diego praying that it be granted the right to place a statue on Pueblo Lot 1297, said right to extend over a period of two (2) years; and

WHEREAS, in consideration of the granting of the right and permission to place said statue on said land, the Richfield Oil Company has agreed to pay The City of San Diego the sum of twenty dollars (\$20.00) a year, in advance, and to keep said statue in repair; and WHEREAS, for the purpose of deriving revenue and income from said Pueblo Lot 1297, this Common Council is of the belief that said Richfield Oil Company should be granted the right and permission to place said statue on said land, NOW, THEREFORE, BE IT RESOLVED by the Common Council of the City of San Diego, as follows:

That the Richfield Oil Company is hereby granted the right and permission to place a statue on said Pueblo Lot 1297, in such a place and manner as not to interfere with or obstruct the view of motorists and others passing on the highway near the location of said statue; such location to be approved by the Superintendent of Streets of said City.

That said right and permission hereby granted shall extend over a period of two (2) years commencing February 6th, 1928, and ending February 6th, 1930; provided, that The City of San Diego may terminate this right and permission at any time prior to February 6th, 1930, upon thirty days' notice to the Richfield Oil Company, and in the event of such prior determination of said right and permission the Richfield Oil Company shall be entitled to receive a pro rata refund of any moneys advanced to the City of San Diego as payment for said right and permission.

That the Richfield Oil Company, as a condition of the right and permission hereby granted to place said statue on said land, shall pay to the City of San Diego the sum of Forty Dollars (\$40.00), payable as follows: The sum of twenty dollars (\$20.00) on the 6th day of February, 1928, and the sum of twenty dollars (\$20.00) on the 6th day of February, 1929.

That the Richfield Oil Company as a condition of the right hereby granted shall maintain said statue and keep the same in repair during the existance of the right hereby granted. That on the 6th day of February, 1930, the Richfield Oil Company shall render up said land peaceably to the City of San Diego, and shall remove said statue therefrom. Passed and adopted by the said Common Council of the said City of San Diego, California, this 6th day of February, 1928, by the following vote, to-wit: AYES-Councilmen Maire and McMullen NOES-Councilman Bruschi ABSENT-Councilmen Dowell and Seifert VIRGILIO BRUSCHI President pro tempore of the Common Council of the City of San Diego, California. I HEREBY CERTIFY that the above and foregoing Resolution was passed by the Common Council of the saidCity of San Diego, at the time and by the vote, above stated. ALLEN H. WRIGHT City Clerk of the City of San Diego, California, and Ex-Officio Clerk of the Common Council of the City of San Diego. (SEAL) By CLARK M. FOOTE, JR., Deputy. RESOLUTION NO. 44436 BE IT RESOLVED by the Common Council of the City of San Diego, as follows: That the protest of Lee R. Cass et al, filed in the Office of the City Clerk, January 27th, 1928, under Document No. 218866, against the paving and otherwise improving of MEADE AVENUE, IOWA STREET AND OHIO STREET, under Resolution of Intention No. 44063, adopted by the Common Council, January 3rd, 1928, be, and the same is hereby overruled. RESOLUTION NO. 44437 BE IT RESOLVED by the Common Council of the City of San Diego, as follows: That thirty (30) days leave of absence, commencing December 29th, 1927, be, and it is hereby granted to Councilman Edward H. Dowell, with permission to leave the State. RESOLUTION NO. 44438 BE IT RESOLVED by the Common Council of the City of San Diego, as follows: That an extension of thirty (30) days time, commencing January 28th, 1928, be, and it is hereby granted to Councilman Edward H. Dowell, with permission to remain outside theState. RESOLUTION NO. 44439 BE IT RESOLVED by the Common Council of the City of San Diego, as follows: That permission be, and it is hereby granted to Palmer Hughes, 144 W. Front Street, City, to cut down five or six trees on Pueblo Lot 1311, the trees to be removed to be designated by the Manager of Operation. RESOLUTION NO. 44440 BE IT RESOLVED by the Common Council of the City of San Diego, as follows: That permission be, and it is hereby granted to A. G. Bruce, 902 Scripps Building, to hold a closing-out sale and auction of the Pierce Stock at 751 - 5th Street, from Friday February 10th to Saturday, February 18th, 1928, inclusive; provided that all City Regulation's regarding such sales are complied with. RESOLUTION NO. 44441 BE IT RESOLVED by the Common Council of the City of San Diego, as follows: That permission be, and it is hereby granted to George R. Minter, to build an Auto Court on Lots 1 and 2, Block 427, Old San Diego, to be known as the Fremont Auto Court. RESOLUTION NO. 44442

10

BE IT RESOLVED by the Common Council of the City of San Diego, as follows: That the City Auditor be, and he is hereby authorized to issue to Crafts Greater Shows, c/o Esco Ives, 3745 Mississippi Street, a blanket license for a fee of \$100.00 to

operate shows at 8th and Island Avenue from February 13th, to 21st, 1928, inclusive, this fee to cover all concessions for the period mentioned.

Permission is also granted to operate a calliope south of Market Street to advertise the shows. Permission is also given to use their own electrical equipment, with free inspection by the Electrical Department.

#### RESOLUTION NO. 44443

BE IT RESOLVED by the Common Council of the City of San Diego, as follows: That an extension of sixty (60) days time from February 1st, 1928, be, and it is hereby granted to the V. R. Dennis Construction Company, within which to complete the contract for paving and otherwise improving Texas Street, Hamilton Street, et al., as more particularly described in Resolution of Intention No. 41534. The Superintendent of Streets is hereby authorized and directed to endorse said extension of time upon the contract for doing the said work.

#### RESOLUTION NO. 44444

BE IT RESOLVED by the Common Council of the City of San Diego, as follows: That an extension of thirty (30) days time from February 1st, 1928, be, and it is hereby granted to the V. R. Dennis Construction Company, within which to complete the contract for paving and otherwise improving Brant Street, Palm Street, et al., as more particularly described in Resolution of Intention No. 41830. That the Superintendent of Streets is hereby authorized and directed to endorse said extension of time upon the contract for the doing of the said work.

BE IT RESOLVED by the Common Council of the City of San Diego, as follows: That Resolution No. 34329, adopted June 15, 1925, directing the City Engineer to furnish plans for grading and otherwise improving Herbert Street, between the south line of Robinson Street and the north line of Cypress Street, be, and the same is hereby repealed, and all proceedings subsequent thereto are hereby abandoned.

#### RESOLUTION NO. 44446

BE IT RESOLVED by the Common Council of the City of San Diego, as follows: That the Superintendent of Streets be and he is hereby authorized to take such steps as are necessary to keep open for public travel a road over what has been known as Midway Drive until further action has been taken by the legal department to secure to the public ingress and egress to their property to the north of Barnett Avenue, as was contemplated at the time the Common Council acted upon the petition of the Southlands Corporation to vacate said Street preliminary to the dedication of a new throughfare.

I HEREBY CERTIFY that the above and foregoing is a full, true and correct copy of Resolutions Nos. 44392, 44393, 44394, 44395, 44396, 44397, 44398, 44399, 44400, 44401, 44402, 44403, 44404, 44405, 44406, 44407, 44408, 44409, 44410, 44411, 44412, 44413, 44414, 44415, 44416, 44417, 44418, 44419, 44420, 44421, 44422, 44423, 44424, 44425, 44426, 44427, 44428, 44429, 44430, 44431, 44432, 44433, 44434, 44435, 44436, 44437, 44438, 44439, 44440, 44441, 44442, 44443, 44444, 44445, 44446, of the Resolutions of the City of San Diego, California, as adopted by the common council of said City on the 6th day of February, 1928. ALLEN H. WRIGHT

City Clerk of the City of San Diego, Calif.

By\_\_\_\_\_ Helen Mildelig Deputy.

#### RESOLUTION NO. 44447

BE IT RESOLVED by the Common Council of the City of San Diego, as follows: That the protest of Mrs. M. E. Denniston, filed in the Office of the City Clerk, February 14th, 1928, under Document No. 219631; and the protest of J. W. Chamberlain et al filed in the Office of the City Clerk, February 10th, 1928, under Document No. 219583; both against the grading and otherwise improving of Epsilon Street, Delta Street, Birch Street, Cottonwood Street and others under Resolution of Intention No. 44245, adopted January 16th, 1928, be, and the said protests are hereby overruled.

#### RESOLUTION NO. 44448

BE IT RESOLVED by the Common Council of the City of San Diego, as follows: That the protest of Rex E. Dickinson et al filed in the Office of the City Clerk, February 11th, 1928, under Document No. 219598, against the paving and otherwise improving of PENNSYLVANIA AVENUE, under Resolution of Intention No. 44247, adopted by the Common Council January 16th, 1928, be and the said protests is hereby sustained.

And that Resolution No. 44236, adopted January 16th, 1928, adopting the plans for said work and that Resolution of Intention No. 44247, adopted January 16th, 1928, be, and the same are hereby repealed and all subsequent proceedings abandoned.

#### R E S O L U T I O N NO. 44449

CONFIRMING THE SUPERINTENDENT OF STREETS" ASSESSMENT NO. 1098 FOR WORK UPON NARRAGANSETT AVENUE IN THE CITY OF SAN DIEGO, CALIFORNIA; UNDER RESOLUTION OF INTENTION NO. 42525.

Notice of the time and place fixed for the hearing of appeals in the matter of Assessment No. 1098, made by the Superintendent of Streets of said City to cover the cost and expenses of the work done upon Narragansett Avenue in said City, under Resolution of Intention No. 42525, adopted by the Common Council on the 1st day of August, 1927, having been duly given and made in the manner required by law, and the legal time for filing such appeals and the time fixed for hearing thereon having passed and elapsed, and no appeals in the matter of said Assessment having been filed, and the Common Council being satisfied with the correctness of said assessment; NOW THEREFORE,

BE IT RESOLVED by the Common Council of the City of San Diego, that the said Assessment No. 1098 of the said Superintendent of Streets made to cover the cost and expenses of the work done upon Narragansett Avenue within the limits as described in said Resolution of Intention No. 42525, be, and the same is hereby approved and confirmed, and the Superintendent of Streets is hereby authorized to attach his warrant thereto and record the same in the manner and form required by law. Said warrant shall bear date of this order.

RESOLUTION NO. 44450

SUSTAINING APPEAL AND MODIFYING ASSESSMENT - RENO

STREET, ESTRELLA AVENUE, UNIVERSITY AVENUE AND

EUCLID AVENUE.

BE IT RESOLVED by the Common Council of the City of San Diego, as follows: That the appeal of G. L. Cahalan, filed in the Office of the City Clerk of said City, February 2, 1928, under Document No. 219140, from the Superintendent of Streets' Assessment No. 1099, made to cover the costs and expenses of the work done upon RENO STREET, ESTRELLA AVENUE, UNIVERSITY AVENUE and EUCLID AVENUE, in said City, under Resolution of Intention No. 41413, adopted by the Common Council, April 25, 1927, be, and the said appeal is hereby sustained.

BE IT FURTHER RESOLVED, that the Superintendent of Streets' said Assessment No. 1099 be, and the same is hereby modified in the following particulars, to-wit: The amount represented by Assessment No. 11 is changed from \$ 142.34 to \$ 167.15; The amount represented by Assessment No. 34 is changed from \$ 239.85 to \$ 256.39; The amount represented by Assessment No. 56 is changed from \$ 111.52 to \$ 94.94; The amount represented by Assessment No. 57 is changed from \$ 138.26 to \$ 121.76; The amount represented by Assessment No. 59 is changed from \$ 80.49 to \$ 57.33; The amount represented by Assessment No. 60 is changed from \$ 170.24 to \$ 160.32; The amount represented by Assessment No. 75 is changed from \$ 184.34 to \$ 209.15; AND BE IT FURTHER RESOLVED that the said Superintendent of Streets of said City,

be, and he is hereby authorized and directed to amend and modify the original assessment No. 1099 to conform to the modifications-thereof as hereinabove determined/

Passed and adopted by the said Common Council of the said City of San Diego, California, this 14th day of February, 1928, by the following vote, to-wit: AYES-Councilmen Bruschi, Dowell, Maire and McMullen NOES-None ABSENT-Councilman Seifert

HARRY C. CLARK President of the Common Council of the City of San Diego, California. I HEREBY CERTIFY that the above and foregoing Resolution was passed by the Common Council of the said City of San Diego, at the time and by the vote, above stated. ALLEN H. WRIGHT

(SEAL)

18

# City Clerk of the City of San Diego, California, and Ex-Officio Clerk of the Common Council of the City of San Diego. By CLARK M. FOOTE, JR.,

Deputy.

# RESOLUTION NO. 44451

CONFIRMING AMENDED ASSESSMENT - RENO STREET, ESTRELLA AVE. AND OTHERS.

BE IT RESOLVED, by the Common Council of the City of San Diego, as follows: That the Superintendent of Streets' Assessment No. 1099, made to cover the costs and expenses of the work done upon RENO STREET, ESTRELLA AVENUE, UNIVERSITY AVENUE and EUCLID AVENUE, in said City, under Resolution of Intention No. 41413, adopted by the Common Council, April 25, 1927, as corrected and modified by Resolution No. 44450, be, and the said Assessment is hereby confirmed and approved as so corrected and modified;

And the Superintendent of Streets is hereby authorized and directed to attach his warrant to the said Assessment and record and issue the same in the manner and form required by law.

#### RESOLUTION NO. 44452

BE IT RESOLVED, by the Common Council of the City of San Diego, as follows: That the plans, drawings, typical cross-sections and specifications for the grading, and paving of the ALLEY IN BLOCK 1, ST. LOUIS HEIGHTS, between the south line of Upas Street and the north line of Thorn Street, in the City of San Diego, California, as prepared by the City Engineer of said City, and filed in the Office of the City Clerk of said City, January 14, 1928, under Document No. 218297, be, and the same are hereby approved and adopted as the Official plans, drawings, typical cross-sections and specifications for doing the said work and making said improvement.

AND BE IT FURTHER RESOLVED, that that certain plat No. 1200, showing the exterior boundaries of the district of lands in said City to be included in the assessment for the improvement of said Alley, within the limits above mentioned, be, and the same is hereby approved; and the City Clerk of said City is hereby directed to file said plat in the Office of the City Engineer of said City.

# KESOLUTION NO. 44453

BE IT RESOLVED, by the Common Council of the City of San Diego, as follows: That the plans, drawings, typical cross-sections and specifications for the grading,

paving and otherwise improving of the ALLEY IN BLOCK 163, UNIVERSITY HEIGHTS, between the north line of Lincoln Avenue and the south line of Polk Avenue, in the City of San Diego, California, as prepared by the City Engineer of said City, and filed in the Office of the City Clerk of said City, January 7, 1928, under Document No. 217974, be, and the same are hereby approved and adopted as the Official plans, drawings, typical cross-sections and specifications for doing the said work and making said improvement.

AND BE IT FURTHER RESOLVED, that that certain plat No. 1182, showing the exterior boundaries of the district of lands in said City to be included in the Assessment for the im provement of said Alley, within the limits above mentioned, be, and the same is hereby approved; and the City Clerk of said City is hereby directed to file said plat in the Office of the City Engineer of said City.

#### RESOLUTION NO.b44454

BE IT RESOLVED, by the Common Council of the City of San Diego, as follows: That the plans, drawings, typical cross-sections and specifications for the grading and paving of the ALLEY IN BLOCK 172, UNIVERSITY HEIGHTS, between the south line of Polk Ave nue and the north line of Lincoln Avenue, in the City of San Diego, California, as prepared by the City Engineer of said City, and filed in the Office of the City Clerk of said City, January 14, 1928, under Document No. 218298, be, and the same are hereby approved and adopted as the Official plans, drawings, typical cross-sections and specifications for doing the said work and making said improvement.

AND BE IT FURTHER RESOLVED, that that certain plat No. 1204, showing the exterior boundaries of the district of lands in said City to be included in the Assessment for the  $im \frac{1}{4}$ provement of said Alley, within the limits above mentioned, be, and the same is hereby approved; and the City Clerk of said City is hereby directed to file said plat in the Office of the City Engineer of said City .-

#### RESOLUTION NO. 44455

R E B O L O T I O N NO. 44455 BE IT RESOLVED, by the Common Council of the City of San Diego, as follows: That the plans, drawings, typical cross-sections and specifications for the grading, paving and otherwise improving of the ALLEY IN BLOCK 226, UNIVERSITY HEIGHTS, in the City of San Diego, California, as prepared by the City Engineer of said City, and filed in the Office of the City Clerk of said City, January 7, 1928, under Document No. 217982, be, and the same are hereby approved and adopted as the Official plans, drawings, typical cross-sections and specifications for doing the said work and making said improvement.

AND BE IT FURTHER RESOLVED, that that certain plat No. 1199, showing the exterior boundaries of the district of lands in said City to be included in the Assessment for the im provement of said Alley, within the limits above mentioned, be, and the same is hereby approved; and the City Clerk of said City is hereby directed to file said plat in the Office of the City Engineer of said City. A STATE OF A

BE IT RESOLVED by the Common Council of the City of San Diego, as follows: That the plans, drawings, typical cross-sections and specifications for the improvement of the following named public Streets, in said City, to-wit: WILLOW STREET, RUSSELL STREET, GOLDSMITH STREET, TENNYSON STREET, UDAL STREET, EVERGREEN STREET, XENOPHON STREET, BROWNING STREET, CURTIS STREET, ROSECRANS STREET, YONGE STREET, and ALCOTT STREET, each within the limits and as particularly described and designated upon the said plans, drawings, typical di cross-sections and specifications as prepared by the City Engineer of said City and filed in the Office of the City Clerk of said City, January 14, 1928, under Document No. 218308, be, and the same are hereby approved and adopted as the Official plans, drawings, typical crosssections and specifications for doing the said work and making said improvement. AND BE IT FURTHER RESOLVED, that that certain plat No. 1123, showing the exterior

boundaries of the district of lands in said City to be included in the Assessment for the said improvement, within the limits above mentioned, be, and the same is hereby approved; and the City Clerk of said City is hereby directed to file said plat in the Office of the City Engineer of said City.

#### **RESOLUTION OF AWARD NO. 44457** 31ST STREET.

RESOLVED, that the Common Council of the City of San Diego, California, having in open session on the 6th day of February, 1928, opened, examined and publicly declared all sealed proposals or bids for the following work to be done and improvement to be made in said City, to-wft:

All the Street work and improvement described in Resolution of Intention No. 43783 adopted by the Common Council, December 5, 1927, and on file in the Office of the City Clerk of said City, for the paving and otherwise improving of 31ST STREET, in said City, within the limits and as particularly described in said Resolution of Intention.

For a particular description of the work reference is hereby made to said Resolution of Intention.

The costs and expenses of said work and improvement are to be assessed upon the district which is more particularly described in said Resolution of Intention.

The said Common Council determined that serial bonds extending over a period of nine years from the second day of January next succeeding the fifteenth day of the next November following their date, bearing interest at the rate of seven per cent. per annum, shall be issued to represent assessments of twenty-five dollars or more for the expenses of said work and improvement, as provided by the Improvement Act of 1911, and amendments thereto.

For further particulars, reference is hereby made to said Resolution of Intention. Said Common Council hereby rejects all of said proposals or bids, except the next herein mentioned, and hereby awards the contract for said work or improvement to the lowest, regular, responsible bidder, to-wit: To G. W. CUSHING at the prices named in his bid, for

said work, on file in the Office of theClerk of said City of San Diego, to-wit:

Pavement, per square foot, \$ 0.19

Six-inch water main with all appurtenances, laid, per lineal foot, \$ 1.40 Water services, EACH, \$ 20.00

The City Clerk of said City is hereby directed to cause a notice of this award to be published twice in the Evening Tribune, a daily newspaper published and circulated in said City, and hereby designated for that purpose by said Common Council.

Passed and adopted by the said Common Council of the said City of San Diego, California, this 14th day of February, 1928, by the following vote, to-wit: AYES-Councilmen Bruschi, Dowell, Maire and McMullen NOES-None

ABSENT-Councilman Seifert

#### HARRY C. CLARK

By CLARK M. FOOTE, JR.,

Deputy.

President of the Common Council of the City of San Diego, California. I HEREBY CERTIFY that the above and foregoing Resolution of Award was passed by the Common Council of the said City of San Diego, at the time and by the vote above stated.

ALLEN H. WRIGHT City Clerk of the City of San Diego, California, and Ex-Officio Clerk of the Common Council of the City of San Diego.

(SEAL)

RESOLUTION OF AWARD NO. 44458 JEFFERSON STREET, CALIFORNIA STREET, WITHERBY STREET, ESTUDILLO STREET, BANDINI STREET AND PUBLIC RIGHTS-

OF- WAY.

RESOLVED, that the Common Council of the City of San Diego, California, having in open session on the 6th day of February, 1928, opened, examined and publicly declared all sealed proposals or bids for the following work to be done and improvement to be made in said City, to-wit:

All the Street work and improvement described in Resolution of Intention No. 43785, adopted by theCommon Council, December 5, 1927, and on file in the Office of the City Clerk of said City, for the paving and otherwise improving of JEFFERSON STREET, CALIFORNIA STREET, WITHERBY STREET, ESTUDILLO STREET, BANDINE STREET and PUBLIC RIGHTS-OF-WAY, in said City, within the limits and as particularly described in said Resolution of Intention.

For a particular description of the work reference is hereby made to said Resolution of Intention.

The costs and expenses of said work and improvement are to be assessed upon the district which is more particularly described in said Resolution of Intention.

The said Common Council determined that serial bonds extending over a period of nine years from the second day of January next succeeding the fifteenth day of the next November following their date, bearing interest at the rate of seven per cent. per annum, shall be issued to represent assessments of twenty-five dollars or more for the expenses of said work and improvement, as provided by the Improvement Act of 1911, and amendments thereto. For further particulars, reference is hereby made to said Resolution of Intention.

Said Common Council hereby rejects all of said proposals or bids, except the next herein mentioned, and hereby awards the contract for said work or improvement to the lowest, regular, responsible bidder, to-wit: To M. D. GOODBODY at the prices named in his bid, for said work, on file in the Office of the Clerk of said City of San Diego, to-wit:

420

Pavement, per square foot, \$ 0.18 Sidewalk, per square foot, \$ 0.17 Curb, per lineal foot, \$ 0.58 Four-inch sewer laterals, EACH, \$ 22.50 Water services, EACH, \$ 25.00 Fire hydrants, with connection to main, EACH, \$ 125.00 Manholes, EACH, \$ 80.00 Dead ends, EACH, \$ 10.00 Six-inch water main, with all appurtenances, laid, per lineal foot, \$ 1.60 Six-inch sewer main, laid, per lineal foot, \$ 1.40 Guard fence installed, per lineal foot, \$ 1.50 The City Clerk of said City is hereby directed to cause a notice of this award to be published twice in the Evening Tribune, a daily newspaper published and circulated in said City, and hereby designated for that purpose by said Common Council. Passed and adopted by the said Common Council of the said City of San Diego, California, this 14th day ofFebruary, 1928, by the following vote, to-wit: AYES-Councilmen Bruschi, Dowell, Maire and McMullen NOES-None ABSENT-Councilman Seifert HARRY C. CLARK President of the Common Council of the City of San Diego, California. I HEREBY CERTIFY that the above and foregoing Resolution of Award was passed by the Common Council of the said City of San Diego, at the time and by the vote above stated. ALLEN H. WRIGHT City Clerk of the City of San Diego, California, and Ex-Officio Clerk of the Common Council of the City of San Diego. (SEAL) By CLARK M. FOOTE, JR., Deputy. RESOLUTION OF AWARD NO. 44459 ALABAMA STREET. RESOLVED, that the Common Council of the City of San Diego, California, having in open session on the 6th day of February, 1928, opened, examined and publicly declared all sealed proposals or bids for the following work to be done and improvement to be made in said City, to-wit: All the Street work and improvement described in Resolution of Intention No. 43718, adopted by the Common Council, November 28, 1927, and on file in the Office of the City Clerk of said City, for the paving and otherwise improving of ALABAMA STREET, in said City, within the limits and as particularly described in said Resolution of Intention. For a particular description of the work reference is hereby made to said Resolution of Intention. The costs and expenses of said work and improvement are to be assessed upon the district which is more particularly described in said Resolution of Intention. The said Common Council determined that serial bonds extending over a period of nine years from the second day of January next succeeding the fifteenth day of the next November following their date, bearing interest at the rate of seven per cent. per annum, shall be issued to represent assessments of twenty-five dollars or more for the expenses of said work and improvement, as provided by the Improvement Act of 1911, and amendments thereto. For further particulars, reference is hereby made to said Resolution of Intention. Said Common Council hereby rejects all of said proposals or bids, except the next herein mentioned, and hereby awards the contract for said work or improvement to the lowest, regular, responsible bidder, to-wit: To DAVID H. RYAN at the prices named in his bid, for said work, on file in the Office of the Clerk of said City of San Diego, to-wit: Pavement, per square foot, \$ 0.16 Four-inch water main, with all appurtenances, laid, per lineal foot, \$ 1.50 Six-inch water main with all appurtenances, laid, per lineal foot, \$ 2.00 Water services, EACH, \$ 17.00 Four-inch sewer laterals, EACH, \$ 33.00 The City Clerk of said City is hereby directed to cause a notice of this award to be published twice in the Evening Tribune, a daily newspaper published and circulated in said City, and hereby designated for that purpose by said Common Council. Passed and adopted by the said Common Council of the said City of San Diego, California, this 14th day of February, 1928, by the following vote, to-wit: AYES-Councilmen Bruschi, Dowell, Maire and McMullen NOES-None ABSENT-Councilman Seifert HARRY C. CLARK President of the Common Council of the City of San Diego, California. I HEREBY CERTIFY that the above and foregoing Resolution of Award was passed by the Common Council of the said City of San Diego, at the time and by the vote above stated. ALLEN H. WRIGHT City Clerk of the City of San Diego, California, and Ex-Officio Clerk of the Common Council of the City of San Diego. (SEAL) By CLARK M. FOOTE, JR., Deputy.

### RESOLUTION OF AWARD NO. 44460

MYRTLE AVENUE

RESOLVED, that the Common Council of the City of San Diego, California, having in open session on the 6th day of February, 1928, opened, examined and publicly declared all sealed proposals or bids for the following work to be done and improvement to be made in said City, to-wit:

All the Street work described in Resolution of Intention No. 43714 adopted by the Common Council November 28, 1927; and on file in the Office of the City Clerk of said City, for the grading, paving, curbing and sidewalking of MYRTLE AVENUE, in said City, within the limits and as particularly described in said Resolution of Intention.

For a particular description of the work reference is hereby made to said Resolution of Intention.

The costs and expenses of said work and improvement are to be assessed upon the district which is more particularly described in said Resolution of Intention.

The said Common Council determined that serial bonds extending over a period of nine years from the second day of January next succeeding the fifteenth day of the next November following their date, bearing interest at the rate of seven per cent. per annum, shall be issued to represent assessments of twenty-five dollars or more for the expenses of said work and improvement, as provided by the Improvement Act of 1911, and amendments thereto.

For further particulars, referecne is hereby made to said Resolution of Intention. Said Common Council hereby rejects all of said proposals or bids, except the next herein mentioned, and hereby awards the contract for said work or improvement to the lowest, regular, responsible bidder, to-wit: To LAKESIDE CONSTRUCTION CO. at the prices named in its bid, for said work, on file in the office of the Clerk of said City of San Diego, to-wit:

Excavation, per cubic yard, \$ 0.80 Embankment, per cubic yard, \$ 0.10 Pavement, per square foot, \$ 0.175 Sidewalk, per square foot, \$ 0.17 Curb, per lineal foot, \$ 0.50

The City Clerk of said City is hereby directed to cause a notice of this award to be published twice in the Evening Tribune, a daily newspaper published and circulated in said City, and hereby designated for that purpose by said Common Council.

Passed and adopted by the said Common Council of the said City of San Diego, California, this 14th day of February, 1928, by the following vote, to-wit: AYES-Councilmen Bruschi, Dowell, Maire and McMullen NOES-None

ABSENT-Councilman Seifert

President pro tempore of the Common Council of the City of San Diego, California.

I HEREBY CERTIFY that the above and foregoing Resolution of Award was passed by the Common Council of the said City of San Diego, at the time and by the vote above stated. ALLEN H. WRIGHT

(SEAL)

City Clerk of the City of San Diego, California, and Ex-Officio Clerk of the Common Council of the City of San Diego. By CLARK M. FOOTE, JR.,

Deputy.

E. H. DOWELL

#### RESOLUTION ORDERING WORK NO. 44461 LOMA PASS AND SHERIDAN AVENUE.

RESOLVED, by the Common Council of the City of San Diego, California, that the public interest and convenience require the work hereinafter described to be done, and therefore the said Common Council hereby orders the following work to be done and improvement to be made in said City, to-wit:

All the Street work and improvement described in Resolution of Intention No. 44065, adopted by the Common Council, January 3, 1928, and on file in the Office of the City Clerk of said City, for the grading, paving and otherwise improving of LOMA PASS and SHERIDAN AVE-NUE, in said City, within the limits and as particularly described in said Resolution of Intention.

For a particular description of the work reference is hereby made to said Resolution of Intention.

The costs and expenses of said work and improvement are to be assessed upon the district which is more particularly described in said Resolution of Intention.

The said Common Council determined that serial bonds extending over a period of nine years from the second day of January next succeeding the fifteenth day of the next November following their date, bearing interest at the rate of seven per cent. per annum, shall be issued to represent assessments of twenty-five dollars or more for the expenses of said work and improvement, as provided by the Improvement Act of 1911, and amendments thereto.

For further particulars, reference is hereby made to said Resolution of Intention. The City Clerk of said City is hereby directed to post conspicuously for five (5)

days, on or near the Council chamber door of the said Common Council, in the manner and form required by law, a notice with specifications inviting sealed proposals or bids for doing the work ordered; and said Clerk is hereby directed to publish twice in the Evening Tribune, a daily newspaper published and circulated in said City, and hereby designated for that purpose by said Common Council a notice inviting such proposals for doing the said work, and referring to the specifications posted or on file.

Passed and adopted by the Common Council of the said City of San Diego, California, this 14th day of February, 1928, by the following vote, to-wit: AYES-Councilmen Bruschi, Dowell, Maire and McMullen

NOES-None ABSENT-Councilman Seifert

(SEAL)

HARRY C. CLARK

President of the Common Council of the City of San Diego, California. I HEREBY CERTIFY that the above and foregoing Resolution Ordering Work was passed by the Common Council of the said City of San Diego, at the time and by the vote above stated. ALLEN H. WRIGHT City Clerk of the City of San Diego, California, and Ex-Officio

Clerk of the Common Council of the City of San Diego. By CLARK M. FOOTE, JR.,

Deputy.

RESOLUTION ORDERING WORK NO. 44462 VOLTAIRE STREET, XENOPHON STREET, CLOVE STREET, BROWNING STREET, CURTIS STREET AND CHATSWORTH BOULEVARD.

RESOLVED, by the Common Council of the City of San Diego, California, that the public interest and convenience require the work hereinafter described to be done, and therefore the said Common Council hereby orders the following work to be done and improvement to be made in said City, to-wit:

All the Street work and improvement described in Resolution of Intention No. 44130, adopted by the Common Council January 9, 1928, and on file in the Office of the Gity Clerk of said City, for the paving and otherwise improving of VOLTAIRE STREET, XENOPHON STREET, CLOVE STREET, BROWNING STREET, CURTIS STREET and CHATSWORTH BOULEVARD; in said City, within the limits and as particularly described in said Resolution of Intention.

For a particular description of the work reference is hereby made to said Resolution of Intention.

The costs and expenses of said work and improvement are to be assessed upon the district which is more particularly described in said Resolution of Intention.

The said Common Council determined that serial bonds extending over a period of nine years from the second day of January next succeeding the fifteenth day of the next November following their date, bearing interest at the rate of seven per cent. per annum, shall be issued to represent assessments of twenty-five dollars or more for the expenses of said work and improvement, as provided by the Improvement Act of 1911, and amendments thereto.

For further particulars, reference is hereby made to said Resolution of Intention.

The City Clerk of said City is hereby directed to post conspicuously for five (5) days, on or near the Council chamber door of the said Common Council, in the manner and form required by law, a notice with specifications inviting sealed proposals or bids for doing the work ordered; and said Clerk is hereby directed to publish twice in the Evening Tribune, a daily newspaper published and circulated in said City, and hereby designated for that purpose by said Common Council a notice inviting such proposals for doing the said work, and referring to the specifications posted or on file.

Passed and adopted by the Common Council of the said City of San Diego, California, this 14th day of February, 1928, by the following vote, to-wit: AYES-Councilmen Bruschi, Dowell, Maire and McMullen NOES-None

ABSENT-Councilman Seifert

HARRY C. CLARK

President of the Common Council of the City of San Diego, California. I HEREBY CERTIFY that the above and foregoing Resolution Ordering Work was passed by the Common Council of the said City of San Diego, at the time and by the vote above stated. ALLEN H. WRIGHT

(SEAL)

City Clerk of the City of San Diego, California, and Ex-Officio Clerk of the Common Council of the City of San Diego. By CLARK M. FOOTE, JR.,

Deputy.

RESOLUTION ORDERING WORK NO. 44463

ALLEY IN BLOCK 63, SHERMAN'S SUBDIVISION OF BLOCK 63, SHERMAN'S ADDITION, AND THE UNNUMBERED BLOCK IN LINCOLN PARK LYING EAST OF AND ADJACENT TO BLOCK 63, SHERMAN'S SUBDIVISION OF BLOCK 63, SHERMAN'S ADDITION.

RESOLVED, by the Common Council of the City of San Diego, California, that the public interest and convenience require the work hereinafter described to be done, and therefore the said Common Council hereby orders the following work to be done and improvement to be made in said City, to-wit:

All the Street work described in Resolution of Intention No. 44128 adopted by the Common Council, January 9, 1928, and on file in the Office of the City Clerk of said City, for the grading and paving of the ALLEY IN BLOCK 63, SHERMAN'S SUBDIVISION OF BLOCK 63, SHERMAN'S ADDITION, AND THE UNNUMBERED BLOCK IN LINCOLN PARK LYING EAST OF AND ADJACENT TO BLOCK 63, SHERMAN'S SUBDIVISION OF BLOCK 63, SHERMAN'S ADDITION, in said City, within the limits and as particularly described in said Resolution of Intention.

For a particular description of the work reference is hereby made to said Resolution of Intention.

The costs and expenses of said work and improvement are to be assessed upon the district which is more particularly described in said Resolution of Intention.

The said Common Council determined that serial bonds extending over a period of nine years from the second day of January next succeeding the fifteenth day of the next November following their date, bearing interest at the rate of seven per cent. per annum, shall be issued to represent assessments of twenty-five dollars or more for the expenses of said work and improvement, as provided by the Improvement Act of 1911, and amendments thereto.

For further particulars, reference is hereby made to said Resolution of Intention.

The City Clerk of said City is hereby directed to post conspicuously for five (5) days, on or near the Council chamber door of the said Common Council, in the manner and form required by law, a notice with specifications inviting sealed proposals or bids for doing the work ordered; and said Clerk is hereby directed to publish twice in the Evening Tribune, a daily newspaper published and circulated in said City, and hereby designated for that purpose by said Common Council a notice inviting such proposals for doing the said work, and referring to the specifications posted or on file.

Passed and adopted by the Common Council of the said City of San Diego, California, this 14th day of February, 1928, by the following vote, to-wit: AYES-Councilmen Bruschi, Dowell, Maire and McMullen

NOES-None ABSENT-Councilman Seifert President of the Common Council of the City of San Diego, California. I HEREBY CERTIFY that the above and foregoing Resolution Ordering Work was passed by the Common Council of the said City of San Diego, at the time and by the vote above stated. ALLEN H. WRIGHT City Clerk of the City of San Diego, California, and Ex-Officio (SEAL) Clerk of the Common Council of the City of San Diego. By CLARK M. FOOTE, JR., Deputy. RESOLUTION ORDERING WORK NO. 44464 MEADE AVENUE, IOWA STREET AND OHIO STREET. RESOLVED, by the Common Council of the City of San Diego, California, that the public interest and convenience require the work hereinafter described to be done, and therefore the said Common Council hereby orders the following work to be done and improvement to be

made in said City, to-wit: All the Street work and improvement described in Resolution of Intention No. 44063, adopted by the Common Council, January 3, 1928, and on file in the Office of the City Clerk of said City, for the paving and otherwise improving of MEADE AVENUE, IOWA STREET and OHIO STREET, in said City, within the limits and as particularly described in said Resolution of Intention.

For a particular description of the work reference is hereby made to said Resolution of Intention.

The costs and expenses of said work and improvement are to be assessed upon the district which is more particularly described in said Resolution of Intention.

The said Common Council determined that serial bonds extending over a period of nine years from the second day of January next succeeding the fifteenth day of the next November following their date, bearing interest at the rate of seven per cent. per annum, shall be issued to represent assessments of twenty-five dollars or more for the expenses of said work and improvement, as provided by the Improvement Act of 1911, and amendments thereto.

For further particulars, reference is hereby made to said Resolution of Intention. The City Clerk of said City is hereby directed to post conspicuously for five (5) days, on or near the Council Chamber door of the said Common Council, in the manner and form required by law, a notice with specifications inviting sealed proposals or bids for doing the work ordered; and said Clerk is hereby directed to publish twice in The Evening Tribune, a daily newspaper published and circulated in said City, and hereby designated for that purpose by said Common Council a notice inviting such proposals for doing the said work, and referring to the specifications posted or on file.

Passed and adopted by the Common Council of the said City of San Diego, California, this 14th day of February, 1928, by the following vote, to-wit: AYES-Councilmen Bruschi, Dowell, Maire and McMullen NOES-None

ABSENT-Councilman Seifert

Ę.

HARRY C. CLARK

President of the Common Council of the City of San Diego, California. I HEREBY CERTIFY that the above and foregoing Resolution Ordering Work was passed by the Common Council of the said City of San Diego, at the time and by the vote above stated. ALLEN H. WRIGHT

City Clerk of the City of San Diego, California, and Ex-Officio Clerk of the Common Council of the City of San Diego. By CLARK M. FOOTE, JR., Deputy.

RESOLUTIONNOF INTENTION NO. 44465 WILLOW STREET, RUSSELL STREET, GOLDSMITH STREET, TENNYSON STREET, UDAL STREET, EVERGREEN STREET, XENOPHON STREET; BROWNING STREET, CURTIS STREET, ROSECRANS STREET, YONGE STREET AND ALCOTT STREET.

RESOLVED, that it is the intention of the Common Council of the City of San Diego, California, to order the following work to be done and improvement to be made in said City, to-wit:

That portions of WILLOW STREET, in said City, between a line drawn parallel to and distant 30 feet southwesterly from the southwesterly line of Oliphant Street and the southwesterly line of Goldsmith Street, be paved with a Portland cement concrete pavement with coloring coat of oil, and that portions of said pavement in WILLOW STREET shall be steel reinforced, within the limits and of the materials as indicated on the plans, cross-sections and specifications hereinafter referred to; and that cement concrete curbs, steel reinforced cement concrete curbs, cement concrete sidewalks, cement concrete sewer main, connections, fittings and appurtenances, cement concrete manholes, connections, fittings and appurtenances, cast iron sewer lateral and appurtenances, cement concrete curb inlets and appurtenances, cement/concrete culverts, connections, fittings and appurtenances, cement/concrete culverts, connections, fittings and appurtenances, cast iron sewer lateral and appurtenances, cast iron water main, connections, fittings and appurtenances, cast iron fire hydrants, connections, fittings and appurtenances, cast iron gate valves, valve boxes and covers, copper water service connections and appurtenances, and wire link highway guard fence be constructed therein;

That a corrugated iron pipe culvert, connections, fittings and appurtenances be constructed in portions of RUSSELL STREET, in said City, between the southeasterly line of Willow Street and a line drawn parellel to and distant 60 feet southeasterly from the southeasterly line of Willow Street;

That a cast iron water main, connections, fittings and appurtenances be constructed in portions of GOLDSMITH STREET, in said City, between the northeasterly prolongations of the northwesterly and the southeasterly lines of Willow Street;

That portions of TENNYSON STREET, in said City, between the southeasterly line of Willow Street and the northwesterly line of Evergreen Street, be graded, and paved with a Portland cement concrete pavement with coloring coat of oil, and that cement concrete curbs, cement concrete sidewalks, cement concrete sewer main, connections, fittings and appurtenances, cement concrete dead end and appurtenances, cementconcrete sewer laterals and appurtenances, cast iron water main, connections, fittings and appurtenances, cast iron water main, connections, fittings and appurtenances, cast iron gate valves, valve boxes and covers, and copper water service connections and appurtenances be constructed

(SEAL)

# 423

therein;

That portions of UDAL STREET, in said City, between the southeasterly line of Willow Street and the northeasterly production of the northwesterly line of Locust Street, be graded, and paved with a Portland cement concrete pavement with coloring coat of oil, and that cement concrete curbs, cement concrete sidewalks, cement concrete sewer main, connections, fittings and appurtenances, cement concrete manholes, connections, fittings and appurtenances, cement concrete sewer laterals and appurtenances, cement concrete curb inlet and appurtenances, corrugated iron pipe culvert, connections, fittings and appurtenances, cast iron water main, connections, fittings and appurtenances, cast iron fire hydrant, connections, fittings and appurtenances, cast iron gate valves, valve boxes and covers, copper water service connections and appurtenances, and wire link highway guard fence be constructed therein;

and appurtenances, and wire link highway guard fence be constructed therein; That portions of EVERGREEN STREET, in said City, between the southwesterly line of Sterne Street and the southwesterly line of Udal Street, be graded, and paved with a Portland cement concrete pavement with coloring coat of oil and that cement concrete curbs, cement concrete sidewalks, cement concrete sewer main, connections, fittings and appurtenances, cement concrete manholes, connections, fittings and appurtenances, cement concrete curb inlet and appurtenances, corrugated iron pipe culvert, connections, fittings and appurtenances, cast iron water main, connections, fittings and appurtenances, and wire link highway guard fence be constructed therein;

That portions of XENOPHON STREET, in said City, between the southeasterly line of Willow Street and the northwesterly line of Rosecrans Street, be graded, and paved with a Portland cement concrete pavement with coloring coat of **oil**, and that cement concrete curbs, cement concrete sidewalks, cement concrete sewer main, connections, fittings and appurtenances, cement concrete sewer manholes, connections, fittings and appurtenances, cement concrete sewer laterals and appurtenances, cast iron sewer lateral and appurtenances, cast iron water main, connections, fittings and appurtenances, cast iron gate valves, valve boxes and covers, cast iron fire hydrants, connections, fittings and appurtenances, and copper water service connections and appurtenances be constructed therein; That the said work hereinabove described on XENOPHON STREET, between the southeasterly line of Willow Street and the northwesterly line of Rosecrans Street, shall be done to the modified grade shown and indicated upon the plans and profiles on file in the Office of the City Clerk of said City, and hereinafter referred to; and reference is hereby made to said plans and profiles for the description of the grade at which the work is to be done.

That portions of BROWNING STREET, in said City, between the southeasterly line of Willow Street and the northwesterly line of Rosecrans Street, be graded, and paved with a Portland cement concrete pavement with coloring coat of oil, and that cement concrete curbs, cement concrete sidewalks, cementsconcrete sewer laterals and appurtenances, Acast from water main, connections, fittings and appurtenances, cast iron gate valves, valve boxes and covers, cast iron fire hydrant, connections, fittings and appurtenances, and copper water service connections and appurtenances be constructed therein;

That the said work hereinabove described on BROWNING STREET, between the southeast erly line of Willow Street and the northwesterly line of Rosecrans Street, shall be done to the modified grade shown and indicated upon the plans and profiles on file in the Office of the City Clerk of said City, and hereinafter referred to; and reference is hereby made to said plans and profiles for the description of the grade at which the work is to be done.

That portions of CURTIS STREET, in said City, between the southeasterly line of Willow Street and the northwesterly line of Rosecrans Street, be paved with a Portland cement concrete pavement with coloring coat of oil, and that cement concrete sidewalks, cement concrete sewer laterals and appurtenances, cast iron water main, connections, fittings and appurtenances, cast iron gate valves, valve boxes and covers, cast iron fire hydrant, connections, fittings and appurtenances and copper water service connections and appurtenances be constructed therein;

THAT PORTIONS OF ROSECRANS STREET, in said City, between the southwesterly line of Xenophon Street produced southeasterly and the southeasterly production of the northeasterly line of Curtis Street, be paved with a Portland cement concrete pavement with coloring coat of oil, and that cement concrete curbs, cement concrete sidewalks, cement concrete sewer main, connections, fittings and appurtenances, cement concrete manhole, connections, fittings and appurtenances, and cast iron water main, connections, fittings and appurtenances be constructed therein;

That a corrugated iron pipe culvert, connections, fittings and appurtenances be constructed in portions of YONGE STREET, in said City, between the southeasterly line of Willow Street and a line drawn parallel to and distant 50 feet southeasterly from the southeasterly line of Willow Street.

That a corrugated iron pipe culvert, connections, fittings and appurtenances be constructed in portions of ALCOTT STREET, in said City, between the southeasterly line of Willow Street and a line drawn parallel to and distant 50 feet southeasterly from the southeasterly line of Willow Street.

All of the said work hereinbefore generally described shall be constructed in the manner, at the locations, within the limits, of the materials, and of the dimensions as shown upon and in accordance with theplans, profiles, drawings, typical cross-sections and specifications therefor contained in Document No. 218308, on file in the Office of the City Clerk of said City, and copies of which are on file in the Office of the City Engineer of said City, and by this reference thereto all said plans, profiles, drawings, typical cross-sections and specifications are made a part hereof.

The said Common Council hereby determines and declares that serial bonds shall be issued to represent each assessment of twenty-five dollars or more remaining unpaid after the full expiration of thirty days from the date of the warrant, to represent the expenses of said work and improvement. Said serial bonds shall extend over a period of nine years from the second day of January next succeeding the fifteenth day of the next November following their date, and an even annual proportion of the principal sum thereof shall be payable by coupon on the second day of January every year after the fifteenth day of the next November following their date until the whole is paid. Said bonds shall bear interest at the rate of seven per cent. per annum, interest payable semi-annually by coupon, on all sums unpaid until the whole of said principal and interest are paid. Said bonds shall be issued and the principal and interest thereof shall be paid under and in pursuance of the Improvement Act of 1911, and amendments thereto.

That the contemplated work and improvement hereinbefore mentioned is in the opinion of said Common Council of more than local and ordinary public benefit, and the expenses of such work and improvement are made chargeable upon the district hereinafter described, and said Common Council does hereby declare said district to be the district benefited by said work and improvement, and to be assessed to pay the costs and expenses thereof. Said district is described as follows, to-wit: All that real property in the said City of San Diego included within the exterior boundary lines of said district, as shown upon that certain plat No.1123, indicating the exterior boundary lines of such district, which plat, approved by the Common Council, is on file in the Office of the City Engineer of said City; excepting therefrom all public streets, roads, alleys, avenues and highways. Reference is hereby made to said plat

for a particular description of such district.

NOTICE IS HEREBY GIVEN, that on Monday, the 12th day of March, 1928, at 10:00 o'clock A.M., in the Council Chamber of theCity Hall of said The City of San Diego, any and all persons having any objections to the proposed work or improvement, or to the modified grade to which which said work is to be done, may appear before said Common Council and show cause why said proposed improvement should not be carried out in accordance with this Resolution.

That the Clerk of said City, be, and he is hereby directed to cause this Resolution of Intention to be published twice in the Evening Tribune, a daily newspaper published and circulated in saidCity, and hereby designated for that purpose by the Common Council.

That the Street Superintendent of said City shall, after the adoption of this Resolution of Intention, cause to be conspicuously posted along the line of said contemplated work or improvement, at not more than three hundred feet in distance apart, but not less than three in all, notices of the passage of this Resolution of Intention, and when the work to be done is only upon an entire crossing or intersection, or any part thereof, he shall cause such notices to be conspicuously posted in front of each quarter block or irregular block liable to be assessed, and when the work is chargeable upon a district, he shall cause such notices to be conspicuously posted upon all open.Streets within such district at not more than three hundred feet in distance apart on each Street so posted; all in the time, form and manner required by law; and thereupon said Superintendent of Streets shall cause to be filed in the Office of the City Clerk of said City, an affidavit showing the posting of said notices of improvement.

The Common Council does not deem it advisable that the Clerk mail copies of the notice of improvement to owners or reputed owners, and he is not required to mail the same.

All of the herein proposed work shall be done in pursuance of an Act of the Legislature of the State of California, designated as the "Improvement Act of 1911", approved April 7, 1911, and amendments thereto. Passed and adopted by the said Common Council of the said City of San Diego, California, this l4th day of February, 1928, by the following vote, to-wit: AYES-Councilmen Bruschi, Dowell, Maire and McMullen NOES-None

ABSENT-Councilman Seifert.

(SEAL)

President of the Common Council of the City of San Diego, California. I HEREBY CERTIFY that the above and foregoing Resolution of Intention was passed by the Common Council of the said City of San Diego, at the time and by the vote above stated. ALLEN H. WRIGHT

> City Clerk of the City of San Diego, California, and Ex-Officio C lerk of the Common Gouncil of the City of San Diego. By CLARK M. FOOTE, JR.,

#### Deputy.

HARRY C. CLARK

# RESOLUTION OF INTENTION NO. 44466 ALLEY IN BLOCK 172, UNIVERSITY HEIGHTS.

RESOLVED, that it is the intention of the Common Council of the City of San Diego, California, to order the following work to be done and improvement to be made in said City, to-wit:

That the ALLEY IN BLOCK 172, UNIVERSITY HEIGHTS, in said City, between the south line of Polk Avenue and the north line of Lincoln Avenue, be graded, and paved with a Portland cement concrete pavement.

All of the said work hereinbefore generally described shall be constructed in the manner, at thelocations, within the limits, of the materials, and of the dimensions as shown upon and in accordance with the plans, profiles, drawings, typical cross-sections and specifications therefor contained in Document No. 218298, on file in the Office of the City Clerk of said City, and copies of which are on file in the Office of the City Engineer of said City, and by this reference thereto all said plans, profiles, drawings, typical cross-sections and specifications are made a part hereof.

The said Common Council hereby determines and declares that serial bonds shall be issued to represent each assessment of twenty-five dollars or more remaining unpaid after the full expiration of thirty days from the date of the warrant, to represent the expenses of said work and improvement. Said serial bonds shall extend over a period of nine years from the second day of January next succeeding the fifteenth day of the next November following their date, and an even annual proportion of the principal sum thereof shall be payable by coupon on the second day of January every year after the fifteenth day of the next November following their date until the whole is paid. Said bonds shall bear interest at the rate of seven per cent. per annum, interest payable semi-annually by coupon, on all sums unpaid until the whole of said principal and interest are paid. Said bonds shall be issued and the principal and interest thereof shall be paid under and in pursuance of the Improvement Act of 1911, and amendments thereto.

That the contemplated work and improvement hereinbefore mentioned is in the opinion of said Common Council of more than local and ordinary public benefit, and the expenses of such work and improvement are made chargeable upon the district hereinafter described, and said Common Council does hereby declare said district to be the district benefited by said work and improvement, and to be assessed to pay the costs and expenses thereof. Said district is described as follows, to-wit: All that real property in the said City of San Diego included within the exterior boundary lines of said district, as shown upon that certain plat No. 1204, indicating the exterior boundary lines of such district, which plat, approved by the Common Council, is on file in the Office of the City Engineer of said City; excepting therefrom all public streets, roads, alleys, avenues and highways. Reference is hereby made to said plat for a particular description of such district.

NOTICE IS HEREBY GIVEN, that on Monday, the 12th day of March, 1928, at 10:00 o'clock A.M., in the Council Chamber of the City Hall of said The City of San Diego, any and all persons having any objections to the proposed work or improvement may appear before said Common Council and show cause why said proposed Improvement should not be carried out in accordance with this Resolution.

That the Clerk of said City be, and he is hereby directed to cause this Resolution of Intention to be published twice in the Evening Tribune, a daily newspaper published and circulated in said City, and hereby designated for that purpose by the Common Council.

That the Street Superintendent of said City shall, after the adoption of this Resolution of Intention, cause to be conspicuously posted along the line of said contemplated work or improvement, at not more than three hundred feet in distance apart, but not less than three in all, notices of the passage of this Resolution of Intention, and when the work to be done is only upon an entire crossing or intersection, or any part thereof, he shall cause such notices to be conspicuously posted in front of each quarter block or irregular block liable to be assessed, and when the work is chargeable upon a district, he shall cause such notices to be conspicuously posted upon all open Streets within such district at not more than three hundred feet in distance apart on each Street so posted; all in the time, form and manner required by law; and thereupon said Superintendent of Streets shall cause to be filed in the Office of the City Clerk of said City, antaffidavit showing the posting of said notices of improvement.

The Common Council does not deem it advisable that the Clerk mail copies of the Notice of Improvement to owners or reputed owners, and he is not required to mail the same.

All of the herein proposed work shall be done in pursuance of an Act of the Legislature of the State of California, designated as the "Improvement Act of 1911," approved April 7, 1911, and amendments thereto.

Passed and adopted by the said Common Council of the said City of San Diego, California, this 14th day offFebruary, 1928, by the following vote, to-wit: AYES-Councilmen Bruschi, Dowell, Maire and McMullen NQES-None

ABSENT-Councilman Seifert

(SEAL)

HARRY C. CALRK

President of the Common Council of the City of San Diego, California. I HEREBY CERTITY that the above and foregoing Resolution of Intention was passed by theCommon Council of the said City of San Diego, at the time and by the vote above stated. ALLEN H. WRIGHT City Clork of the City of San Diego, California, and Ex-Officio

City Clerk of the City of San Diego, California, and Ex-Officio Clerk of the Common Council of the City of San Diego. By CLARK M. FOOTE, JR.,

Deputy.

# RESOLUTION OF INTENTION NO. 44467

ALLEY IN BLOCK 1, ST. LOUIS HEIGHTS. RESOLVED, that it is the intention of the Common Council of the City of San Diego, California, to order the following work to be done and improvement to be made in said City, to-wit:

That the ALLEY IN BLOCK 1, ST. LOUIS HEIGHTS, in said City, between the south line of Upas Street and the north line of Thorn Street, be graded, and paved with a Portland cement concrete pavement,

That the said work hereinabove described on the ALLEY IN BLOCK 1, ST. LOUIS HEIGHTS, between the south line of Upas Street and the north line of Thorn Street, shall be done to the modified grade shown and indicated upon the plans and profiles on file in the Office of the City Clerk of said City, and hereinafter referred to; and reference is hereby made to said plans and profiles for the description of the grade at which the work is to be done.

All of the said work hereinbefore generally described shall be constructed in the manner, at the locations, within thelimits, of the materials, and of the dimensions as shown upon and in accordance with the plans, profiles, drawings, typical cross-sections and specifications therefor contained in Document No. 218297, on file in the Office of the City Clerk of said City, and copies of which are on file in the Office of the City Engineer of said City, and by this reference thereto all said plans, profiles, drawings, typical cross-sections and specifications are made a part hereof.

The said Common Council hereby determines and declares that serial bonds shall be issued to represent each assessment of twenty-five dollars or more remaining unpaid after the full expiration of thirty days from the date of the warrant, to represent the expenses of said work and improvement. Said serial bonds shall extend over a period of nine years from the second day of January next succeeding the fifteenth day of the next November following their date, and an even annual proportion of the principal sum thereof shall be payable by coupon on the second day of January every year after the fifteenth day of the next November following their date until the whole is paid. Said bonds shall bear interest at the rate of seven per cent. per annum, interest payable semi-annually by coupon, on all sums unpaid until the whole of said principal and interest are paid. Said bonds shall be issued and the principal and interest thereof shall be paid under and in pursuance of the Improvement Act of 1911, and amendments thereto.

That the contemplated work and improvement hereinbefore mentioned is in the opinion of said Common Council of more than local and ordinary public benefit, and the expenses of such work and improvement are made chargeable upon the district hereinafter described, and said Common Council does hereby declare said district to be the district benefited by said work and improvement, and to be assessed to pay the costs and expenses thereof. Said district is described as follows, to-wit: All that real property in the said City of San Diego included within the exterior boundary lines of said district, as shown upon that certain plat No. 1200, indicating the exterior boundary lines of such district, which plat, approved by the Common Council, is on file in the Office of the City Engineer of said City; excepting therefrom all public streets, roads, alleys, avenues and highways. Reference is hereby made to said plat for a particular description of such district.

NOTICE IS HEREBY GIVEN, that on Monday, the 12th day of March, 1928, at 10:00 o'clock A.M., in the Council Chamber of the City Hall of said The City of San Diego, any and all persons having any objections to the proposed work or improvement, or to the modified grade to which said work is to be done, may appear before said Common Council and show cause why said proposed improvement should not be carried out in accordance with this Resolution.

That the Clerk of said City, be, and he is hereby directed to cause this Resolution of Intention to be published twice in the Evening Tribune, a daily newspaper published and circulated in said City, and hereby designated for that purpose by the Common Council.

That the Street Superintendent of said City shall, after the adoption of this Resolution of Intention, cause to be conspicuously posted along the line of said contemplated work or improvement, at not more than three hundred feet in distance apart, but not less than three in all, notices of the passage of this Resolution of Intention, and when the work to be done is only upon an entire crossing or intersection, or any part thereof, he shall cause such notices to be conspicuously posted in front of each quarter block or irregular block liable to be assessed, andwhen the work is chargeable upon d district, he shall cause such notices to be conspicuously posted upon all open Streets within such district at not more than three hundred feet in distance apart on each Street so posted; all in the time, form and manner required by law; and thereupon said Superintendent of Streets shall cause to be filed in the Office of the City Clerk of said City, an affidavit showing the posting of said notices of improvement.

The Common Council does not deem it advisable that the Clerk mail copies of the notice of improvement to owners or reputed owners, and he is not required to mail the same. All of theherein proposed work shall be done in pursuance of an Act of the Legis-

lature of the State of California, designated as the "Improvement Act of 1911", approved

	April 7, 1911, and amendments thereto.
	Passed and adopted by the said Common Council of the said City of San Diego,
	California, this 14th day offebruary, 1928, by the following vote, to-wit:
	AYES-Councilmen Bruschi, Dowell, Maire and McMullen
	NOES-None
	ABSENT-Councilman Seifert
	HARRY C. CLARK
	President of the Common Council of the City of San Diego, California.
	I HEREBY CERTIFY that the above and foregoing Resolution of Intention was passed
ĺ	by the Common Council of the said City of San Diego, at the time and by the vote above stated.
	ALLEN H. WRIGHT
	City Clerk of the City of San Diego, California, and Ex-Officio
	(SEAL) Clerk of the Common Council of the City of San Diego.
	By CLARK M. FOOTE, Jr.,
	Deputy.
	RESOLUTION OF INTENTION NO. 44468
	ALLEY IN BLOCK 226, UNIVERSITY HEIGHTS.
	RESOLVED, that it is the intention of the Common Council of the City of San Diego,
	California, to order the following work to be done and improvement to be made in said City,
	to-wit:
	That the ALLEY IN BLOCK 226, UNIVERSITY HEIGHTS, in said City, between the east
	line of Vermont Street and the west line of Richmond Street, be graded, and paved with a
	Portland cement concrete pavement, and that cement concrete sewer laterals and appurtenances
	be constructed therein.

All of the said work hereinbefore generally described shall be constructed in the manner, at the locations, within the limits, of the materials, and of the dimensions as shown upon and in accordance with the plans, profiles, drawings, typical cross-sections and specifications therefor contained in Document No. 217982, on file in the Office of the City Clerk of said City, and copies of which are on file in the office of the City Engineer of said City, and by this reference thereto all said plans, profiles, drawings, typical cross-sections and specifications are made a part hereof.

一些"你们的"的复数形式的"当你"的"是"

i sheriyi y

The said Common Council hereby determines and declares that serial bonds shall be issued to represent each assessment of twenty-five dollars or more remaining unpaid after the full expiration of thirty days from the date of the warrant, to represent the expenses of said work and improvement. Said serial bonds shall extend over a period of nine years from the second day of January next succeeding the fifteenth day of the next November following their date, and an even annual proportion of the principal sum thereof shall be payable by coupon on the second day of January every year after the fifteenth day of the next November following their date until the whole is paid. Said bonds shall bear interest at the rate of seven per cent. per annum, interest payable semi-annually by coupon, on all sums unpaid until the whole of said principal and interest are paid. Said bonds shall be issued and the principal and interest thereof shall be paid under and in pursuance of the Improvement Act of 1911, and amendments thereto.

That the contemplated work and improvement hereinbefore mentioned is in the opinion of said Common Council of more than local and ordinary public benefit, and the expenses of such work and improvement are made chargeable upon the district hereinafter described, and said Common Council does hereby declare said district to be the district benefited by said work and improvement, and to be assessed to pay the costs and expenses thereof. Said district is described as follows, to-wit: All that real property in the said City of San Diego included within the exterior boundary lines of said district, as shown upon that certain plat No. 1199, indicating the exterior boundary lines of such district, which plat, approved by the Common Council, is on file in the Office of the City Engineer of said City; excepting therefrom all public streets, roads, alleys, avenues and highways. Reference is hereby made to said plat for a particular description of such district.

NOTICE IS HEREBY GIVEN, that on Monday, the 12th day of March, 1928, at 10:00 o'clock A.M., in the Council Chamber of the City Hall of said The City of San Diego, any and all persons having any objections to the proposed work or improvement may appear before said Common Council and show cause why said proposed improvement should not be carried out in accordance with this Resolution.

That the Clerk of said City be, and he is hereby directed to cause this Resolution of Intention to be published twice in the Evening Tribune, a daily newspaper published and circulated in said City, and hereby designated for that purpose by the Common Council.

That the Street Superintendent of said City shall, after the adoption of this Resolution of Intention, cause to be conspicuously posted along the line of said contemplated work or improvement, at not more than three hundred feet in distance apart, but not less than three in all, notices of the passage of this Resolution of Intention, and when the work to be done is only upon an entire crossing or intersection, or any part thereof, he shall cause such notices to be conspicuously posted in front of each quarter block or irregular block liable to be assessed, and when the work is chargeable upon a district, he shall cause such notices to be conspicuously posted upon all open Streets within such district at not more than three hundred feet in distance apart on each Street so posted; all in the time, form and manner required by law; and thereupon said Superintendent of Streets shall cause to be Wiled in the Office of the City Clerk of said City, an affidavit showing the posting of said notices of improvement.

The Common Council does not deem it advisable that the Clerk mail copies of the Notice of Improvement to owners or reputed owners, and he is not required to mail the same.

All of theherein proposed work shall be done in pursuance of an Act of the Legislature of the State of California, designated as the "Improvement Act of 1911," approved April 7, 1911, and amendments thereto.

Passed and adopted by the said Common Council of the said City of San Diego, California, this 14th day of February, 1928, by the following vote, to-wit: AYES-Councilmen Bruschi, Dowell, Maire and McMullen NOES-None

ABSENT-Councilman Seifert

HARRY C. CLARK President of the Common Council of the City of San Diego, California I HEREBY CERTIFY that the above and foregoing Resolution of Intention was passed by the Common Council of the said City of San Diego, at the time and by the vote above stated. ALLEN H. WRIGHT

City Clerk of the City of San Diego, California, and Ex-Officio Clerk of the Common Council of the City of San Diego:

(SEAL)

N. W.

By CLARK M. FOOTE; Jr., Deputy.

# RESOLUTION OF INTENTION NO. 44469

ALLEY IN BLOCK 163, UNIVERSITY HEIGHTS.

RESOLVED, that it is the intention of the Common Council of the City of San Diego, California, to order the following work to be done and improvement to be made in said City, to-wit:

That the ALLEY IN BLOCK 163, UNIVERSITY HEIGHTS, in said City, between the north line of Lincoln Avenue and the south line of Polk Avenue, be graded, and paved with a Portland cement concrete pavement, and that cement concrete sewer laterals and appurtenances be constructed therein.

All of the said work hereinbefore generally described shall be constructed in the manner, at the locations, within the limits, of the materials, and of the dimensions as shown upon and in accordance with theplans, profiles, drawings, typical cross-sections and specifications therefor contained in Document No. 217974, on file in the Office of the City Clerk of said City, and copies of which are on file in the Office of the City Engineer of said City, and by this reference thereto all said plans, profiles, drawings, typical cross-sections and specifications are made a part hereof.

The said Common Council hereby determines and declares that serial bonds shall be issued to represent each assessment of twenty-five dollars or more remaining unpaid after the full expiration of thirty days from the date of the warrant, to represent the expenses of said work and improvement. Said serial bonds shall extend over a period of nine years from the second day of January next succeeding the fifteenth day of the next November following their date, and an even annual proportion of the principal sum thereof shall be payable by coupon on the second day of January every year after the fifteenth day of the next November following the if their date until the whole is paid. Said bonds shall bear interest at the rate of seven per cent. per annum, interest payable semi-annually by coupon, on all sums unpaid until the whole of said principal and interest are paid. Said bonds shall be issued and the principal and interest thereof shall be paid under and in pursuance of the Improvement Act of 1911, and amendments thereto.

That the contemplated work and improvement hereinbefore mentioned is in the opinion of said Common Council of more than local and ordinary public benefit, and the expenses of such work and improvement are made chargeable upon the district hereinafter described, and said Common Council does hereby declare said district to be the district benefited by said work and improvement, and to be assessed to pay the costs and expenses thereof. Said district is described as follows, to-wit: All that real property in the said City of San Diego included within the exterior boundary lines of said district, as shown upon that certain plat No. 1182, indicating the exterior boundary lines of such district, which plat, approved by the Common Council, is on file in the Office of the City Engineer of said City; excepting therefrom all public streets, roads, alleys, avenues and highways. Reference is hereby made to said plat for a particular description of such district.

NOTICE IS HEREBY GIVEN, that on Monday, the 12th day of March, 1928, at 10:00 o'clock A.M., in the Council Chamber of the City Hall of said the City of San Diego, any and all persons having any objections to the proposed work or improvement may appear before said Common Council and show cause why said proposed improvement should not be carried out in accordance with this Resolution.

That the Clerk of said City be, and he is hereby directed to cause this Resolution of Intention to be published twice in the Evening Tribune, a daily newspaper published and circulated and said City, and hereby designated for that purpose by the Common Council.

That the Street Superintendent of said City shall, after the adoption of this Resolution of Intention, cause to be conspicuously posted along the line of said contemplated work or improvement, at not more than three hundred feet in distance apart, but not less than three in all, notices of the passage of this Resolution of Intention, and when the work to be done is only upon an entire crossing or intersection, or any part thereof, he shall cause such notices to be conspicuously posted in front of each quarter block or irregular block liable to be assessed, and when the work is chargeable upon a district, he shall cause such notices to be conspicuously posted upon all open Streets within such district at not more than three hundred feet in distance apart on each Street so posted; all in the time, form and manner required by law; and thereupon said Superintendent of Streets shall cause to be filed in the Office of the City Clerk of said City, and affidavit showing the posting of said notices of improvement.

The Common Council does not deem it advisable that the Clerk mail copies of the Notice of Improvement to owners or reputed owners, and he is not required to mail the same."

All of the herein proposed work shall be done in pursuance of an Act of the Legislature of the State of California, designated as the "Improvement Act of 1911," approved April 7, 1911, and amendments thereto.

Passed and adopted by the said Common Council of the said City of San Diego, California, this 14th day of February, 1928, by the following vote, to-wit: AYES-Councilmen Bruschi, Dowell, Maire and McMullen NOES-None

ABSENT-Councilman Seifert

HARRY C. CLARK

By CLARK M. FOOTE, JR.,

Deputy.

. : . . . + 4

President of the Common Council of the City of San Diego, California. I HEREBY CERTIFY that the above and foregoing Resolution of Intention was passed by the Common Council of the said City of San Diego, at the time and by the vote above stated ALLEN H. WRIGHT

> City Clerk of the City of San Diego, California, and Ex-Officio Clerk of the Common Council of the City of San Diego.

(SEAL)

RESOLUTION OF INTENTION NO. 44470

DIVISION STREET.

BE IT RESOLVED, by the Common Council of the City of San Diego, California, that the public interest and convenience of said City require the opening and extending of the Street hereinafter mentioned; and

BE IT FURTHER RESOLVED, that it is the intention of said Common Council to order the following work to be done and improvement to be made in said City, to-wit:

The opening and extending of DIVISION STREET, in said City, from the southwesterly line of Dalbergia Street to the northeasterly line of Main Street.

That the land which by this Common Council is deemed necessary to be taken therefor,

and which this Common Council intends to take therefor, is described as follows: 1. All that portion of Lot 17, Block 257, Hayden's Subdivision lying southeasterly of a line parallel to and distant forty (40) feet northwesterly from the southeasterly bound ary of the City of San Diego; containing 17 square feet. 2. All that portion of Lot 18, Block 257, Hayden's Subdivision, lying southeasterly of a line parallel to and distant forty (40) feet northwesterly from the southeasterly of a line parallel to and distant forty (40) feet northwesterly from the southeasterly of a line parallel to and distant forty (40) feet northwesterly from the southeasterly bound-ary of the City of San Diego: containing 671 square feet

ary of the City of San Diego; containing 671 square feet. 3. All that portion of Lot 19, Block 257, Hayden's Subdivision, lying southeasterly of a line parallel to and distant forty (40) feet northwesterly from the southeasterly bound-ary of the City of San Diego; containing 1611 square feet. 4. All that portion of Lot 20, Block 257, Hayden's Subdivision, lying southeasterly of a line parallel to and distant forty (40) feet northwesterly from the southeasterly bound-ary of the City of San Diego; containing 1611 square feet.

of a line parallel to and distantforty (40) feet northwesterly from the southeasterly boundary of the City of San Diego; containing 1863 square feet.

5. All that portion of Lot 21, Block 257, Hayden's Subdivision, lying southeasterly of a line parallel to and distant forty (40) feet northwesterly from the southeasterly boundary of the City of San Diego; containing 2473 square feet.

6. All of Lot 24, Block 257, Hayden's Subdavision; containing 3165 square feet.

7. All that portion of Lot 25, Block 257, Hayden's Subdivision, lying southeasterly of a line parallel to and distant forty (40) feet northwesterly from the southeasterly bound ary of the City of San Diego; containing 1608 square feet.

8. All that portion of Lot 27, Block 257, Hayden's Subdivision, lying southeasterly of a line parallel to and distant forty (40) feet northwesterly from the southeasterly bound ary of the City of San Diego; containing 601 square feet.

9. All that portion of Lot 28, Block 257, Hayden's Subdivision, lying southeasterly of a line parallel to anddistant forty (40) feet northwesterly from the southeasterly boundary of the City of San Diego; containing 6 square feet.

That the exterior boundaries of the district of lands hereby specified, and the exterior boundaries of the district of lands hereby declared to be affected and benefited by said work and improvement, and to be assessed to pay the damages, costs and expenses thereof, are situated in said City of San Diego, and are particularly described as follows, to-wit:

Beginning at the intersection of the southeasterly line of Vesta Street with the northeasterly line of Main Street; thence northeasterly along the southeasterly line of said Vesta Street to an intersection with a line parallel to and distant 140.05 feet southwesterly from the southwesterly line of Dalbergia Street; thence southeasterly along said parallel line to the southwesterly corner of Lot 36, Block K, Arlington, according to Map thereof No. 1638, filed in the Office of the County Recorder of San Diego County, California; thence northeasterly along the northwesterly line of said Lot 36, to the southwesterly line of Dalbergia Street; thence southeasterly along said southwesterly line to the northwesterly line of Yama Street; thence northeasterly along said northwesterly line to the southwesterly line of Cottonwood Street; thence southeasterly and easterly along the southwesterly and southerly lines of said Cottonwood Street and the easterly production thereof to an intersection with the easterly line of Forty-first Street; thence northerly along the easterly line of said Forty-first Street to the southerly line of Nordica Avenue; thence easterly along said southerly line to the westerly line of Highland Avenue; thence southerly along said westerly line of Highland Avenue and the southerly production thereof to an intersection with the southeasterly boundary of the City of San Diego; thence southwesterly along said southeasterly boundary to an intersection with a line parallel to and distant 140 feet south westerly from the southwesterly line of Main Street; thence northwesterly along said parallel line last described to an intersection with the southeasterly line of Vesta Street; thence northeasterly along said southeasterly line to the point of beginning; excepting therefrom

all public streets, roads, alleys, avenues, highways and parks. That THE EVENING THIBUNE, a daily newspaper published and circulated, and of general circulation, in the said City of San Diego, be and it is hereby designated as the newspaper in which the Street Superintendent of said City shall cause to be published, in the manner and form required by law, notice of the passage of this Resolution of Intention, and the said Street Superintendent is hereby directed to cause notices of the passage of this Resolution to be posted in the manner and form required by law, and to cause a notice similar in substance to be published in said newspaper for a period of ten days in the manner required by law.

Passed and adopted by the said Common Council of the said City of San Diego, California, this 14th day of February, 1928, by the following vote, to-wit: AYES-Councilmen Bruschi, Dowell, Maire and McMullen NOES-None

ABSENT-Councilman Seifert

HARRY C. CLARK President of the Common Council of the City of San Diego, California. I HEREBY CERTIFY that the above and foregoing Resolution of Intention was passed by the Common Council of the said City of San Diego, at the time and by the vote above stated. ALLEN H. WRIGHT

(SEAL)

City Clerk of the City of San Diego, California, and Ex-Officio Clerk of the Common Council of the said City of San Diego. By CLARK M. FOOTE, JR.,

Deputy.

# R E S O L U T I O N NO. 44471 DIRECTING NOTICEOOF FILINGOOF ASSESSMENT AND OF THE TIME AND PLACE OF HEARING THEREOF.

RESOLVED, by the Common Council of the City of San Diego, California: That the City Clerk of said City be, and he is hereby, authorized and directed to give notice of the filing by the Superintendent of Streets of said City of his assessment No. 1106, made to cover the costs and expenses of the work done upon ALLEY BLOCK 251, UNIVER-SITY HEIGHTS and PUBLIC RIGHTS OF WAY in said City, under Resolution of Intention No.42731, adopted August 29, 1927, by said Council and also of the time and the place, to be therein fixed by said Clerk, when all persons interested in said work or assessment will be heard by said Common Council, by posting, mailing and publishing such notice in manner and form required by law, requiring all persons interested therein and feeling aggrieved thereby, to file in writing their appeals therefrom, prior to the day fixed for said hearing. Such notice shall be published twice in the EVENING TRIBUNE, a newspaper published and circulated daily in said City (except Sunday) and hereby designated for that purpose. The first publication of such notice shall be not less than fifteen (15) days before the time fixed for such hearing.

#### RESOLUTION NO. 44472

BE IT RESOLVED by the Common Council of the City of San Diego, as follows:

That the Diagram of the property affected or benefited by the work of improvement to be done on Paving Alley Block 65, Park Villas, in said City of San Diego, as described in Resolution of Intention No. 43184, and to be assessed to pay the expenses thereof, which said diagram has been made by the City Engineer of the City of San Diego, California, pursuant to directions from this Common Council, and which said diagram is dated February 10th, 1928, be, and the same is hereby approved.

And theClerk of said City is directed at the same time of this approval, to certify the fact and date thereof, and to immediately deliver said diagram so certified to the Superintendent of Streets of said City.

#### RESOLUTION NO. 44473

BE IT RESOLVED by the Common Council of the City of San Diego, as follows:

That the Diagram of the property affected or benefited by the work of improvement to be done on Hickory Street, Chestnut Street, Whitman St., et al., paving, in said City of San Diego, as described in Resolution of Intention No. 42332, and to be assessed to pay the expenses thereof, which said diagram has been made by the City Engineer of the City of San Diego, California, pursuant to directions from this Common Council, and which said diagram is dated February 10th, 1928, be, and the same is hereby approved. And the Clerk of said City is directed at the same time of this approval, to cert-

And the Clerk of said City is directed at the same time of this approval, to certify the fact and date thereof, and to immediately deliver said diagram so certified to the Superintendent of Streets of said City.

BE IT RESOLVED by the Common Council of the City of San Diego, as follows: That the Diagram of the property affected or benefited by the work of improvement to be done on Paving Wilson Avenue, in said City of San Diego, as described in Resolution of Intention No. 42891, and to be assessed to pay the expenses thereof, which said diagram has been made by the City Engineer of the City of San Diego, California, pursuant to directions from this Common Council, and which said diagram is dated February 10th, 1928, be, and the same is hereby approved.

And the Clerk of said City is directed at the same time of this approval, to certify the fact and date thereof, and to immediately deliver said diagram so certified to the Superintendent of Streets of said City.

# RESOLUTION NO. 44475

BE IT RESOLVED by the Common Council of the City of San Diego, as follows: That the Diagram of the property affected or benefited by the work of improvement to be done on Paving Polk Avenue, in said City of San Diego, as described in Resolution of Intention No. 43272, and to be assessed to pay the expenses thereof, which said diagram has been made by the City Engineer of the City of San Diego, California, pursuant to directions from this Common Council, and which said diagram is dated February 10th, 1928, be, and the same is hereby approved.

And the Clerk of said City is directed at the same time of this approval, to certify the fact and date thereof, and to immediately deliver said diagram so certified to the Superintendent of Streets of said City.

# RESOLUTION NO. 44476

BE IT RESOLVED by the Common Council of the City of San Diego, as follows:

That the Diagram of the property affected or benefited by the work of improvement to be done on Alley Block 58, Amended Map of City Heights, paving, in said City of San Diego, as described in Resolution of Intention No. 42523, and to be assessed to pay the expenses thereof, which said diagram has been made by the City Engineer of the City of San Diego, California, pursuant to directions from this Common Council, and which said diagram is dated February 10th, 1928, be, and the same is hereby approved.

AND THE CLERK of said City is directed at the same time of this approval, to certify the fact and date thereof, and to immediately deliver said diagram so certified to the Superintendent of Streets of said City.

#### RESOLUTION NO. 44477

BE IT RESOLVED by the Common Council of the City of San Diego, as follows:

That the Diagram of the property affected or benefited by the work of improvement to be done on Paving Chatsworth Blvd., Tennyson St., Centraloma Dr., Arlington Dr., WarringtonnSt., Ridge Road, et al., in said City of San Diego, as described in Resolution of Intention No. 42833, and to be assessed to pay the expenses thereof, which said diagram has been made by the City Engineer of the City of San Diego, California, pursuant to directions from this Common Council, and which said diagram is dated February 10th, 1928, be, and the same is hereby approved.

And the Clerk of said City is directed at the same time of this approval, to certify the fact and date thereof, and to immediately deliver said diagram so certified to the Superintendent ofStreets of said City.

#### RESOLUTION NO. 44478

BE IT RESOLVED by the Common Council of the City of San Diego, as follows: That the City Engineer is hereby directed to furnish this Common Council with plans, drawings, typical cross-sections and specifications for the grading and paving of the ALLEY IN BLOCK 99, UNIVERSITY HEIGHTS, in said City, with a six-inch pavement.

That said City Engineer is further directed to prepare a plat showing the exterior boundaries of the district of lands in said City to be affected and benefited by, and to be assessed to pay the costs and expenses of said improvement.

# RESOLUTION NO. 44479

BE IT RESOLVED by the Common Council of the City of San Diego, as follows: That the City Engineer is hereby directed to furnish the Common Council with a dia gram of the property affected and benefited by the work and improvement on Paving Alley Block 11, University Heights, et al., as particularly described in Resolution of Intention No.43402 and to be assessed to pay the expenses thereof.

#### RESOLUTION NO. 44480

BE IT RESOLVED by theCommon Council of the City of San Diego, as follows: That the City Engineer is hereby directed to furnish the Common Council with a dia gram of the property affected and benefited by the work and improvement on Paving Alley Block 164, University Heights, as particularly described in Resolution of Intention No. 43021 and to be assessed to pay the expenses thereof.

#### RESOLUTION NO. 44481

BE IT RESOLVED by the Common Council of the City of San Diego, as follows:

That the City Engineer is hereby directed to furnish the Common Council with a dia gram of the property affected and benefited by the work and improvement on Paving Barr Avenue, as particularly described in Resolution of Intention No. 43585 and to be assessed to pay the expenses thereof.

#### RESOLUTION NO. 44482

BE IT RESOLVED by the Common Council of the City of San Diego, as follows: That the City Engineer is hereby directed to furnish the Common Council with a dia gram of the property affected and benefited by the work and improvement on Grading Estrella Avenue and Polk Avenue as particularly described in Resolution of Intention No. 43498 and to be assessed to pay the expenses thereof.

# RESOLUTION NO. 44483

BE IT RESOLVED by the Common Council of the City of San Diego, as follows: That the City Engineer is hereby directed to furnish the Common Council with a diagram of the property affected and benefited by the work and improvement on Paving Herschel Avenue, as particularly described in Resolution of Intention No. 43495 and to be assessed to pay the expenses thereof.

# RESOLUTION NO. 44484

BE IT RESOLVED by the Common Council of the City of San Diego, as follows: That the City Engineer is hereby directed to furnish the Common Council with a diagram of the property affected and benefited by the work and improvement on Paving Pescadero Avenue, Bermuda Avenue, et al., as particularly described in Resolution of Intention No.43583 and to be assessed to pay the expenses thereof.

# RESOLUTION NO. 44485

BE IT RESOLVED by the Common Council of the City of San Diego, as follows: That the deed of Roy T. Davis and Bernice M. Davis, executed in favor of the City of San Diego, bearing date January 28, 1928, conveying to said City for Street purposes a portion of the intersection of Quince Street and Columbia Street closed to public use by action of the Common Council of said City of San Diego, lying contiguous to and adjoining Lot 12, Block 107, Middletown, according to Partition Map thereof made by J. E. Jackson, C.E., filed in the Office of the County Clerk of San Diego County, California, be, and the said deed is hereby accepted and the lands therein conveyed are hereby set aside and dedicated to the public use as and for a public Street and the same is hereby named QUINCE STREET;

And the City Clerk of said City is hereby authorized and directed to file the said deed of record in the Office of the County Recorder of San Diego County, California, together with a certified copy of this Resolution.

# RESOLUTION NO. 44486

BE IT RESOLVED by the Common Council of the City of San Diego, as follows: That the deed of Guy W. Greenman and Louise C. Greenman, executed in favor of the City of San Diego, bearing date January 11, 1928, conveying to said City an easement and right of way for the deposit of earth material over, upon and across the east 10 feet of Lot 15 and the east 10 feet of the north 16 feet of Lot 16, Block 132, University Heights, according to Amended Map thereof filed in the Office of the County Recorder of San Diego County, California, be, and the said deed ishereby accepted on the conditions therein expressed;

And the City Clerk of said City is hereby authorized and directed to file the said deed of record in the Office of the County Recorder of San Diego County, California, together with a certified copy of this Resolution.

# RESOLUTION NO. 44487

BE IT RESOLVED by the Common Council of the City of San Diego, as follows: That the deed of T. N. P. <sup>M</sup>cCormick, executed in favor of the City of San Diego, bearing date January 17, 1928, conveying to said City an easement and right of way for a drain through, along and across a portion of Lots 1 and 2, Block 1, Bungalow Park Addition, according to Map thereof No. 1175, filed in the Office of the County Recorder of San Diego County, California, be, and the said deed is hereby accepted on the conditions therein expressed;

And the City Clerk of said City is hereby authorized and directed to file the said deed of record in the Office of the County Recorder of San Diego County, California, together with a certified copy of this Resolution.

# $R \in S \cup L \cup T \cup O \cup NO. 44488$

BE IT RESOLVED by the Common Council of the City of San Diego, as follows: That the deed of William Allen McLeod and Edith McLeod, executed in favor of the City of San Diego, bearing date January 3, 1928, conveying to said City an easement and right of way for sewer purposes through, along and across a portion of Section 33, T. 16 S., R 2 W., S.B.M., in the Rancho Mission of San Diego, being a portion of the SE 1/2 of the NE 1/4 of the NE 1/4 of said Section, in the City of San Diego, County of San Diego, State of California, be, and the said deed is hereby accepted on the conditions therein expressed;

And the City Clerk of said City is hereby authorized and directed to file the said deed of record in the Office of the County Recorder of San Diego County, California, together with a certified copy of this Resolution.

#### RESOLUTION NO. 44489

BE IT RESOLVED by the Common Council of the City of San Diego, as follows: That the deed of Samuel Rotanzi, executed in favor of The City of San Diego, bearing date February 3, 1928, conveying to said City an easement and right of way 50 feet wide for use as a public highway across and over the East 1/2 of the NE 1/4 of Section 29, Township 12 South, Range 2 East, S.B.B.& M., as particularly described in said deed, be, and the said deed is hereby accepted on the conditions therein expressed;

And the City Clerk of said City is hereby authorized and directed to file the said deed of record in the Office of the County Recorder of San Diego County, California, together with a certified copy of this Resolution.

## RESOLUTION NO. 44490

BE IT RESOLVED by the Common Council of the City of San Diego, as follows:

That the deed of Mrs. E. V. Scheneman, executed in favor of the City of San Diego, bearing date January 28, 1928, conveying to said City for Street purposes a portion of the intersection of Quince Street and Columbia Street closed to public use by action of the Common Council of said City, lying contiguous to and adjoining Lot 7, Block 116, Middletown, according to Partition Map thereof made by J. E. Jackson, C. E., filed in the Office of the County Clerk of San Diego County, California, be, and the said deed is hereby accepted; and the lands therein conveyed are hereby set aside and dedicated to the public use as and for a public Street and the same is hereby named QUINCE STREET;

And the City Clerk of said City is hereby authorized and directed to file the said deed of record in the Office of the County Recorder of San Diego County, California, together eith a certified copy of this Resolution.

#### RESOLUTION NO. 44491

BE IT RESOLVED by the Common Council of the City of San Diego, as follows: That the deed of Lida Scripps, executed in favor of the City of San Diego, bearing date January 31, 1928, conveying to said City an easement and right of way for a drain pipe through, along and across the south 2 feet of Lot 10, Block 71, Arnold & Choate's Addition, according to Map thereof No. 324, filed in the Office of the County Recorder of San Diego County, California, be, and the said deed is hereby accepted on the conditions therein expressed; And the City Clerk of said City is hereby authorized and directed to file the said

deed of record in the Office of the County Recorder of San Diego County, California, together with a certified copy of this Resolution.

#### RESOLUTION NO. 44492

BE IT RESOLVED by the Common Council of the City of San Diego, as follows: That the deed of Mrs. Patience H. Stonebraker, executed in favor of the City of San Diego, bearing date January 11, 1928, conveying to said City an easement and right of way for the deposit of earth material over, upon and across the east 10 feet of Lots 13 and 14, Block 132, University Heights, according to Amended Map thereof made by G. A. d'Hemecourt filed in the Office of the County Recorder of San Diego County, California, be, and the said deed is hereby accepted on the conditions therein expressed;

And the City Clerk of said City is hereby authorized and directed to file the said deed of recordin the Office of the County Recorder of San Diego County, California, together with a certified copy of this Resolution.

# RESOLUTION NO. 44493

BE IT RESOLVED by the Common Council of the City of San Diego, as follows: That the Subordination Agreement between the Union Trust Company of San Diego and the City of San Diego, dated December 30, 1927, wherein said Union Trust Company of San Diego subordinates all its right, title and interest under a certain deed of trust to the right of way and easement heretofore conveyed to said City of San Diego for drainage purposes through, along and across the east four feet of Lot 26, Block 11, Mission Hills, according to the Official Map thereof on file in the Office of the County Recorder of San Diego County, California, be, and the said subordination agreement is hereby accepted on the conditions therein expressed;

And the City Clerk of said City is hereby authorized and directed to file the said subordination agreement of record in the Office of the County Recorder of San Diego, County, California, together with a certified copy of this Resolution.

# RESOLUTION NO. 44494

BE IT RESOLVED by the Common Council of the City of San Diego, as follows: That the quitclaim deed of the Union Trust Company of San Diego, executed in favor of the City of San Diego, bearing date January 31, 1928, conveying to said City all its right, title and interest in and to an easement and right of way for sewer purposes through, along and across a portion of Lot D, Block 10 of Las Alturas Number Three, according to Map thereof No. 1988 on file in the Office of the County Recorder of San Diego County, California, be, and the said deed is hereby accepted on the conditions therein expressed;

That the City Clerk of said City is hereby authorized and directed to file the said deed of the Office of the County Recorder of San Diego County, California, together with a certified copy of this Resolution.

#### RESOLUTION NO. 44495

BE IT RESOLVED by the Common Council of the City of San Diego, as follows: That the deed of Martha Weeks, Elizabeth Menefre, and Charles H. Weeks, executed in favor of the City of San Diego, bearing date January 14, 1928, conveying to said City an e easement and right of way for the deposit of earth material over, upon and across the east 10 feet of the south 9 feet of Lot 16, the east 10 feet of Lot 17 and the east 10 feet of the north 7 feet of Lot 18, Block 132, University Heights, according to Amended Map thereof made by G. A. d'Hemecourt, filed in the Office of the County Recorder of San Diego County, California, be, and the said deed is hereby accepted on the conditions therein expressed;

And the City Clerk of said City is hereby authorized and directed to file the said deed of record in the Office of the County Recorder of San Diego County, California, together with a certified copy of this Resolution.

# R E S O L U T I O N' NO. 44496

BE IT RESOLVED by the Common Council of the City of San Diego, as follows: That the deed of Martha Zimmerman, executed in favor of the City of San Diego, bearing date December 21, 1927, conveying to said City an easement and right of way for sewer purposes through, along and across the south 6 feet of Lots 53 and 54, Block 42, Resubdivision of a portion of FairmountAddition, according to tract or Map thereof No.1368 filed in the Office of the County Recorder of San Diego County, California, be, and the said deed is hereby accepted on the conditions therein expressed;

And the City Clerk of said City is hereby authorized and directed to file the said deed of record in the Office of the County Recorder of San Diego County, California, together with a certified copy of this Resolution.

### RESOLUTION NO. 44497

BE IT RESOLVED by the Common Council of the City of San Diego, as follows: That permission be, and it is hereby granted to Joe Passofume, c/o Troy Hotel, to sell fruit and vegetables from a truck at the southeast corner of 5th and G Streets, for a period of six months commencing January 27th, 1928.

# RESOLUTION NO. 44498

BE IT RESOLVED by the Common Council of the City of San Diego, as follows: That the City Auditor be, and he is hereby authorized and directed to issue to Wong Que, 328 - 3rd Street, a free license to peddle fruit and vegetables.

# RESOLUTION NO. 44499

BE IT RESOLVED by the Common Council of the City of San Diego, as follows: That a majority of the members of the Common Council of the City of San Diego be, and they are hereby authorized to enter into a contract of employment with Quinton, Code & Hill, Civil Engineers, of Los Angeles, California, for services in connection with all matters pertaining to the water system of the City of San Diego, as particularly specified in said Contract.

> R E S O L U T I O N NO. 44500 ADOPTING AMENDED MAP OF EL CERRITO HEIGHTS UNIT NO. 3. AND ACCEPTING THE PUBLIC STREETS AND PATH THEREIN.

BE IT RESOLVED by the Common Council of the City of San Diego, as follows: Said Common Council hereby finds that that certain Map, entitled: "Amended Map of EL CERRITO HEIGHTS UNIT NO. 3, Being a subdivision of a portion of Lots 14, 15, 16, 18, 19 and 20 of Waterville Heights, according to Map No. 748, filed in the Office of the County Recorder, and a portion of Lots 42 and 43 of Seaman's Subdivision, according to Map No. 71, filed in the Office of said County Recorder, and of a portion of 61st Street, adjoining said Lot 20 on the East, as vacated May 23, 1927, by Resolution No. 41747, of the Common Council of the City of San Diego, County of San Diego, State of California, and described as a whole as follows: Beginning at the point of intersection of the Westerly Line of Lot 42, Seaman's Subdivision, with the Southerly Line of University Avenue, as now located, said point being S. 0° 41' W. 1156.49 feet from the Northwest corner of Lot 14, Waterville Heights; thence N. 0° 41' E., 207.83 feet along the West line of said Lot 42, to its intersection with a line drawn parallel with and 150 feet at right angles Northwesterly from the center line of University Avenue; thence Easterly along said parallel line by the following courses and distances: N. 60° 41' E., 219.89 feet; N. 47° 52' E., 708.84 feet; N. 58° 30' 30" E., 1145.23 feet; N. 55° 37' 30" E., 229.36 feet, and N. 69° 12' 30" E., 461.69 feet, to the East Line of said Waterville Heights; thence S. 0° 39' W. along said East line, 322.32 feet to its intersection with a line drawn parallel with and 150 feet at right angles Southeasterly from the center line of University Avenue; thence Westerly along said parallel line by the following courses and distances: S. 69° 12' 30" W., 308.15 feet; S. 55° 37' 30" W. 201.17 feet; S. 58° 30' 30" W. 1124.85 feet; S. 47° 52' W. 714.61 feet; and S. 60° 41' W. 426.83 feet to a point on the West line of said Lot 42, Seaman's Subdivision; thence N. 0° 41' E. along said West line, 138.55 feet to the point of beginning," as surveyed by D. A. Loebenstein, C.E., is made in the manner and form prescribed by law, and conforms to the surrounding surveys; and that said Map and the subdivision of land shown thereon is hereby allowed; and said Common Council hereby accepts on behalf of the public the following Streets shown on said Map, to-wit: Hacienda Street, Juanita Street, 60th Street, portions of University Avenue, Chollas Road, and unnamed path shown thereon. And said Streets and path are hereby declared to be public Streets and Path, and dedicated to the public use.

The Clerk of said City is hereby authorized and directed to endorse upon said Map, as and for the act of this Common Council, that said Streets and Path are accepted on behalf of the public as hereinbefore stated.

Passed and adopted by the said Common Council of the said City of San Diego, California, this 14th day of February, 1928, by the following vote, to-wit: AYES-Councilmen Bruschi, Dowell, Maire and McMellen NOES-None

ABSENT-Councilman Seifert

HARRY C. CLARK

 $\mathcal{J}_{v}$ 

Deputy.

President of the Common Council of the City of San Diego, California. I HEREBY CERTIFY that the above and foregoing Resolution was passed by the Common Council of the said City of San Diego, at the time and by the vote, above stated. ALLEN H. WRIGHT

City Clerk of the City of San Diego, California, and Ex-Officio Clerk of the Common Council of the City of San Diego. By CLARK M. FOOTE, JR.,

(SEAL)

# RESOLUTION NO. 44501

BE IT RESOLVED by the Common Council of the City of San Diego, as follows: That permission be, and it is hereby granted to Miss A. Putman, 328 Walnut Avenue, to build an ornamental iron fence to protect her garden on the property line at the northwest corner of Forth Street and Walnut Avenue.

# RESOLUTION NO. 44502

BE IT RESOLVED by the Common Council of the City of San Diego, as follows: That the City Auditor be, and he is hereby authorized and directed to issue to G. L. Cahalan, 4785 Reno Street, a free license to sell fruit.

# RESOLUTION NO. 44503

BE IT RESOLVED by the Common Council of the City of San Diego, as follows:

That the City Auditor be, and he is hereby authorized and directed to issue to Wm. L. Edwards, Box 15, North San Diego, a free license to sell olives, cured by himself, from house to house.

#### RESOLUTION NO. 44504

BE IT RESOLVED by the Common Council of the City of San Diego, as follows: That the City Auditor be, and he is hereby authorized and directed to issue to the Normal Heights Methodist Church Ladies' Aid a free license for a Rummage Sale at 3034 Imperial Avenue on February 17th and 18th, 1928.

### RESOLUTION NO. 44505

BE IT RESOLVED by the Common Council of the City of San Diego, as follows: That the City Auditor be, and he is hereby authorized and directed to issue to S. D. Whorf, 4170 Texas Street, a free license to sell fruit and vegetables from house to house with a wagon.

# RESOLUTION NO. 44506

BE IT RESOLVED by the Common Council of the City of San Diego, as follows: That an extension of thirty (30) days time, from February 8th, 1928, be, and it is hereby granted to Councilman Frank W. Seifert, with permission to remain outside of the State.

# RESOLUTION NO. 44507

BE IT RESOLVED by the Common Council of the City of San Diego, as follows: That permission be, and it is hereby granted to J. R. Alvarez, 620 Third Street, to conduct a Spanish Vaudeville Show at the Germainia Hall on February 20th, 21st and 22nd, 1928, upon the payment of the regular license fee, and subject to inspection by the Departments interested.

# RESOLUTION NO. 44508

BE IT RESOLVED by the Common Council of the City of San Diego, as follows: That permission be, and it is hereby granted to Milo Vanek, member of Aviation Committee of the Chamber of Commerce to place a sign on Kettner Boulevard advertising the location of the San Diego Air Port; said sign to consist of an airplane, minus the engine, with arrow pointing to the location of the Air Port; subject to the approval of the Manager of Operation as to the location of said sign.

#### RESOLUTION NO. 44509

BE IT RESOLVED by the Common Council of the City of San Diego, as follows: That permission be, and it is hereby granted to the Ballard & Brockett Company to remove the old iron slat ventilating door on C Street, near 5th Avenue, and to install a solid cement walk in place thereof. Permission is also granted to remove solid iron doors over old sidewalk lift at the location mentioned and to install a new 1000-1b Hydro-electric lift with new iron slat ventilating doors over same. All changes mentioned to be subject to the approval of the Building Inspector.

### RESOLUTION NO. 44510

BE IT RESOLVED by the Common Council of the City of San Diego, as follows: That permission be, and it is hereby granted to the Al G. Barnes Circus to show on March 25th and 26th, 1928; instead of on March 24th and 25th, 1928, as first granted.

# RESOLUTION NO. 44511

BE IT RESOLVED by the Common Council of the City of San Diego, as follows: That the City Auditor be, and he is hereby authorized and directed to issue to Mrs. Grace M. Bottles, 821 W. Washington Street, a free license permitting her small son to sell to consumers home made candy.

### RESOLUTION NO. 44512

BE IT RESOLVED by theCommon Council of the City of San Diego, as follows: That the City Auditor be, and he is hereby authorized and directed to issue to A. G. Bowman, 1445 Columbia Street, a free license to sell Ice Cream.

# RESOLUTION NO. 44513

BE IT RESOLVED by the Common Council of the City of San Diego, as follows: That the City Auditor be, and he is hereby authorized and directed to issue to W. M. Camp, 3351 Herman Avenue, a free license to sell attachments for placing license plates on automobiles.

# RESOLUTION NO. 44514

BE IT RESOLVED by the Common Council of the City of San Diego, as follows: That permission be, and it is hereby granted to D. W. Campbell, c/o The Chamber of Commerce and the Electric Club to hold an "Electric Parade" in honor of Thomas A. Edison Week on the evening of Thursday, February 16th, 1928, at 7:30 P.M., subject to regulation by the Police Department.

# RESOLUTION NO. 44515

BE IT RESOLVED by the Common Council of the City of San Diego, as follows: That the City Auditor be, and he is hereby authorized and directed to issue to C. M. Coomes, 1060 - 4th Street, a free license to exhibit a telescope on the Street, subject to location instructions from the Police Department.

# RESOLUTION NO. 44516

BE IT RESOLVED by the Common Council of the City of San Diego, as follows: That an extension of sixty (60) days time from January 7th, 1928, be, and it is hereby granted to the V. R. Dennis Construction Company, within which to complete the contract for paving Albatross Street, under Resolution of Intention No. 42192. The Superintendent of Streets is hereby authorized and directed to endorse said extension of time upon the contract for the doing of said work.

#### RESOLUTION NO. 44517

BE IT RESOLVED by the Common Council of the City of San Diego, as follows: That the City Auditor be, and he is hereby authorized and directed to issue to W. V. Doty, 3718 Cottonwood Street, a free license to sell fruit and vegetables.

a

# RESOLUTION NO. 44518

BE IT RESOLVED by the Common Council of the City of San Diego, as follows: That the City Auditor be, and he is hereby authorized and directed to issue to Geo. Tootis, Route #--- Box 46-C, El Cajon, California, a free license to sell fruit and vegetables grown by himself.

#### R E S O L U T I O N NO. 44519

BE IT RESOLVED by the Common Council of the City of San Diego, as follows: That the City Auditor be, and he is hereby authorized and directed to issue to Frank A. Fuller, 3526 Park Boulevard, a free license to sell lead pencils and gum at 918 - 5th Avenue. Ø

RESOLUTION NO. 44520 BE IT RESOLVED by the Common Council of the City of San Diego, as follows: That the Health Department be, and they are hereby authorized and directed to issue to the Full Gospel Rescue Mission, 433 - 5th Avenue, a free food handling permit for 1928, providing their methods meet with the approval of the Health Department. RESOLUTION NO. 44521 BE IT RESOLVED by the Common Council of the City of San Diego, as follows: That permission be, and it is hereby granted to Louis J. Gill to construct the sidewalk eleven and one half feet wide, from the curb, at 7th and G Streets, on Lots E and F, Block 72, Horton's Addition, using the remaining sidewalk space for grass, shrubbery and areaways. RESOLUTION NO. 44522 BE IT RESOLVED by the Common Council of the City of San Diego, as follows: That the City Auditor be, and he is hereby authorized and directed to issue to Mr. & Mrs. Robert Henderson, 1558 - 4th Street, a free license to play musical instruments on the Street. RESOLUTION NO. 44523 BE IT RESOLVED by the Common Council of the City of San Diego, as follows: That the City Auditor be, and he is hereby authorized and directed to issue to E. O. Hildreth, 4224 Taylor Street, P.O.Box 525, North San Diego, a free license to sell floor coverings from house to house. RESOLUTION NO. 44524 BE IT RESOLVED by the Common Council of the City of San Diego, as follows: That the City Auditor be, and he is hereby authorized and directed to issue to Julius Janofsky, 1119 Market Street, a free license to collect and sell junk. RESOLUTION NO. 44525 BE IT RESOLVED by the Common Council of the City of San Diego, as follows: That the City Auditor be, and he is hereby authorized and directed to issue to Charles L. Johnson, 3244 Logan Avenue, a free license to sell hair tonic soap made by himself. RESOLUTION NO. 44526 BE IT RESOLVED by the Common Council of theCity of San Diego, as follows: That the City Auditor be, and he is hereby authorized and directed to issue to Jos. H. Lucas, 4278 Swift Avenue, a free license to sell fruit and vegetables from house to house. RESOLUTION NO. 44527 BE IT RESOLVED by the Common Council of the City of San Diego, as follows: That the City Auditor be, and he is hereby authorized and directed to issue to Jos. R. Lynch, 4109 Delta Street, a free license to sell novelties. RESOLUTION NO. 44528 BE IT RESOLVED by the Common Council of the City of San Diego, as follows: That the Provisions of Sections 22 and 23 of Ordinance No. 8924 of the Ordinances of the City of San Diego, California, approved January 23, 1923, as amended by Ordinance No. 9383, approved February 25, 1924, insofar as the terms and provisions of said Ordinance relate to the west 50 feet of Lot 28, Block 6, Florence Heights Addition, owned by C. W. May, 3752 Louisiana Street, be, and the same are hereby suspended.

# RESOLUTION NO. 44529

BE IT RESOLWED by the Common Council of the City of San Diego, as follows: That the City Auditor be, and he is hereby authorized and directed to issue to Joseph Morris, 1492 K Street, a free license to sell flowers.

#### RESOLUTION NO 44530

BE IT RESOLVED by the Common Council of the City of San Diego, as follows: That permission be, and it is hereby granted to the Fire Department to have constructed 7/8" sheathing instead of 1-5/8" sheathing on the roof of the Five Points Fire Station, as recommended by the Purchasing Agent under Document No. 218502, and subject to approval by the Building Inspector.

#### RESOLUTION NO. 44531

BE IT RESOLVED by the Common Council of the City of San Diego, as follows: That the City Auditor be, and he is hereby authorized and directed to issue to Lester Nestell, 1028 - 13th Street, a free license to sell pencils and fobs and to play musical instruments on the Street, as petitioned for under Document No. 218307.

### R E S O L U T I O N NO. 44532

BE IT RESOLVED by the Common Council of the City of San Diego, as follows: That the Provisions of Sections 22 and 23 of Ordinance No. 8924 of the Ordinances of the City of San Diego, California, approved January 23, 1923, as amended by Ordinance No. 9383, approved February 25, 1924, insofar as the terms and provisions of said Ordinance relate to Lots 25 and 26, Block 224, University Heights, owned by Tom Patella, be, and the same are hereby suspended. This permission is granted with the understanding that the building to be erected on the above premi**s**es will be at least sixteen (16) feet from the font property line.

# RESOLUTION NO. 44533

BE IT RESOLVED by the Common Council of the City of San Diego, as follows: That the City Auditor be, and he is hereby authorized and directed to issue to Jack Perelman, 2405 J Street, a free license to sell fruit and vegetables.

### RESOLUTION NO. 44534

BE IT RESOLVED by the Common Council of the City of San Diego, as follows: That the City Auditor be, and he is hereby authorized and directed to issue to Joseph Plant, General Delivery, Lemon Grove, California, a free license to sell eggs, fruit and vegetables, part of which are raised on his own ranch.

# RESOLUTION NO. 44535

BE IT RESOLVED by the Common Council of the City of San Diego, as follows: That the Provisions of Sections 22 and 23 of Ordinance No. 8924 of the Ordinances of the City of San Diego, California, approved January 23, 1923, as amended by Ordinance No. 9383, approved February 25, 1924, insofar as the terms and provisions of said Ordinance relate to Lots 7 and 8, Block 2, Nutts' Addition, owned by T. C. Plumer, 3835 - 3rd Street, be and the same are hereby suspended. This permission is granted with the understanding that the buildings to be erected on the above premises will be at least ten (10) feet from the front property line.

# RESOLUTION NO. 44536

BE IT RESOLVED by the Common Council of the City of San Diego, as follows: That permission be, and it is hereby granted to the San Diego, Electric Sign Company to erect on the corner of the building at 1600 Broadway an horizontal electric sign, same to extend approximately fifteen (15) feet from the building.

#### RESSOLUTION NO. 44537

BE IT RESOLVED by the Common Council of the City of San Diego, as follows: That the City Auditor be, and he is hereby authorized and directed to issue to J. H. Smith, 4078 Texas Street, a free license to sell Furniture and Auto Polish, made by himself.

### RESOLUTION NO. 44538

BE IT RESOLVED by the Common Council of the City of San Diego, as follows: That permission be, and it is hereby granted to the John W. Snyder Company to leave their temporary Office on property at the northeast corner of University Avenue and 36th Street for a period of six months ending July 1, 1928. This property is within the East San Diego Fire Limits.

### RESOLUTION NO. 44539

BE IT RESOLVED by the Common Council of the City of San Diego, as follows: That the Provisions of Sections 22 and 23 of Ordinance No. 8924 of the Ordinances of the City of San Diego, California, approved January 23, 1923, as amended by Ordinance No. 9383, approved February 25, 1924, insofar as the terms and provisions of said Ordinance relate to the E. 90' of Lots 51 to 54, inclusive, and the E. 90' of the N.  $15\frac{1}{2}$ ' of Lot 50, all in Block 250, University Heights, owned by the Third Church of Christ Scientist, c/o A.Edielas, Pres., 813 New California Bldg., be, and the same are hereby suspended.

### RESOLUTION NO. 44540

BE IT RESOLVED by the Common Council of the City of San Diego, as follows: That the City Auditor be, and he is hereby authorized and directed to issue to G. V. Tuttle, 135 W. 7th Street, National City, California, a free license to sell flowers grown by himself.

# RESOLUTION NO. 44541

BE IT RESOLVED by the Common Council of the City of San Diego, as follows: That the City Auditor be, and he is hereby authorized and directed to issue to D. E. Weaver, 335 H Street, Chula Vista, California, a free license to sell fruit and vegetables raised by himself.

#### RESOLUTION NO. 44542

BE IT RESOLVED by the Common Council of the City of San Diego, as follows: That the City Auditor be, and he is hereby authorized and directed to issue to A. M. Wendel, P.O.Box 231, Lemon Grove, California, a free license to sell eggs, rabbits, flowers, furs, fruit and vegetables raised by himself.

# RESOLUTION NO. 44543

BE IT RESOLVED by the Common Council of the City of San Diego, as follows: That Dave Smith be, and he is hereby appointed a special police officer, without compensation, as recommended by the Chief of Police in Document No. 219362.

# RESOLUTION NO. 44544

BE IT RESOLVED by the Common Council of the City of San Diego, as follows: That George Haightman be, and he is hereby appointed a special Police Officer, without compensation, as recommended by the Chief of Police under Document No. 219574.

I HEREBY CERTIFY that the above and foregoing is a full, true and correct copy of Resolutions Nos. 44447, 44448, 44449, 44450, 44451, 44452, 44453, 44454, 44455, 44456, 44457, 444585, 44459, 44460, 44461, 44462, 44463, 44464, 44465, 44466, 44467, 44468, 44469, 44470, 44471, 44472, 44473, 44474, 44475, 44476, 44477, 44478, 44479, 44480, 44481, 44482, 44483, 44484,44485, 44486, 44487, 44488, 44489, 44490, 44491, 44492, 44493, 44494, 44495, 44496, 44497, 44498, 44499, 44500, 44501, 44502, 44503, 44504, 44505, 44506, 44507, 44508, 44509, 44510, 44511, 44512, 44513, 44514, 44515, 44516, 44517, 44518, 44519, 44520, 44521, 44522, 44523, 44524, 44525, 44526, 44527, 44528, 44529, 44530, 44531, 44532, 44533, 44534, 44535, 44536, 44537, 44538, 44539, 44540, 44541, 44542, 44543, 44544, of the Resolutions of the City of San Diego, California, as adopted by the Common Council of said City on the 14th day of February, 1928.

> ALLEN H. WRIGHT City Clerk of the City of San Diego, Calif.

By\_\_\_\_\_\_ Aklen m. Willig\_Deputy.

437

# RESOLUTION NO. 44545

BE IT RESOLVED by theCommon Council of the City of San Diego, as follows: That the appeal of Elizabeth P. Allen, filed in the Office of the City Clerk, February 18th, 1928, under Document No. 219955, from the Superintendent of Streets' Assessment No. 1097, made to cover the costs and expenses of the work done upon HILLSIDE DRIVE, in said City, under Resolution of Intention No. 41339, adopted by the Common Council, April 18th, 1927, be, and the said appeal is hereby overruled;

And the Superintendentof Streets' said Assessment No. 1097 is hereby confirmed and approved, and the Superintendent of Streets of said City is hereby authorized and directed to attach his warrant thereto and record and issue the same in the manner and form provided by law.

# RESOLUTION NO. 44546

BE IT RESOLVED by the Common Council of the City of San Diego, as follows: That the appeal of Catherine E. Hume, et al, filed in the Office of the City Clerk February 18th, 1928, under Document No. 219964, from the Superintendent of Streets' Assessment No. 1101, made to cover the costs and expenses of the work and improvement done on Marcey Avenue and Logan Avenue in said City, under Resolution of Intention No. 41950, adopted by the Common Council, June 13th, 1927, be, and the said appeal is hereby overruled; And the Superintendent of Streets' said Assessment No. 1101 is hereby confirmed

RESOLUTION NO. 44547

CONFIRMING THE SUPERINTENDENT OF STREETS' ASSESSMENT NO. 1102 FOR WORK UPON ALBATROSS STREET AND WALNUT AVENUE IN THE CITY OF SAN DIEGO, CALIFORNIA, UNDER RESOLUTION OF INTENTION NO. 42192.

Notice of the time and place fixed for the hearing of appeals in the matter of Assessment No. 1102, made by the Superintendent of Streets of said City to cover the cost and expenses of the work done upon Albatross Street and Walnut Avenue in said City, under Resolution of Intention No. 42192, adopted by the Common Council on the 5th day of July, 1927, having been duly given and made in the manner required by law, and the legal time for filing such appeals and the time fixed for hearing thereon having passed and elapsed, and no appeals in the matter of said assessment having been filed, and the Common Council being satisfied with the correctness of said assessment; NOW THEREFORE,

BE IT RESOLVED by the Common Council of the City of San Diego, that the said Assessment No. 1102 of the said Superintendent of Streets made to cover the cost and expenses of the work done upon Albatross Street and Walnut Avenue within the limits as described in said Resolution of Intention No. 42192, be, and the same is hereby approved and confirmed, and the Superintendent of Streets is hereby authorized to attach his warrant thereto and record the same in the manner and form required by law. Said warrant shall bear date of this order.

#### RESOLUTION NO. 44548

BE IT RESOLVED by the Common Council of the City of San Diego, as follows: That the appeal of W. M. Herbert, filed in the Office of the City Clerk, February 18th, 1928, under Document No. 219954; and the appeal of Clarabell Muir filed in the Office of the City Clerk February 16th, 1928, under Document No. 219797, from the Superintendent of Streets' Assessment No. 1103, made to cover the costs and expenses of the work done on Sprice Street, Ibis Street and State Street, in said City, under Resolution of Intention No. 42524, adopted by the Common Council, August 1st, 1927, be, and the said appeals are and each of them is hereby overruled; AND the Superintendent of Streets' said Assessment No. 1103 is hereby confirmed and approved and the Superintendent of Streets of said City is hereby authorized and directed to attach his warrant thereto and record and issue the same in the manner and form provided by law.

### RESOLUTION NO. 44549

BE IT RESOLVED, by the Common Council of the City of San Diego, as follows: That the plans, drawings, typical cross-sections and specifications for the grading, paving and otherwise improving of the ALLEY IN BLOCK 186, UNIVERSITY HEIGHTS, between the east line of Vermont Street and the west line of Richmond Street; the construction of curbs in VERMONT STREET, between Hendricks Avenue and Cleveland Avenue; and the construction of a culvert over a PUBLIC RIGHT-OF-WAY over Lots 14, 15, 16 and 33, Block 186, University Heights, in the City of San Diego, California, as prepared by the City Engineer of said City, and filed in the Office of the City Clerk of said City, January 21, 1928, under Document No. 218596, be, and the same are hereby approved and adopted as the official plans, drawings, typical cross-sections and specifications for doing the said work and making said improvement.

AND BE IT FURTHER RESOLVED, that that certain plat No. 1179, showing the exterior boundaries of the district of lands in said City to be included in the Assessment for the improvement of saidAlley in Block 186, University Heights, Vermont Street, and Public Right-of-Way, within thelimits above mentioned, be, and the same is hereby approved; and the City Clerk of said City is hereby directed to file said plat in the Office of the City Engineer of said City.

1

#### RESOLUTION NO. 44550

BE IT RESOLVED by the Common Council of the City of San Diego, as follows: That the plans, drawings, typical cross-sections and specifications for the paving and otherwise improving of EDGEMONT STREET, between the south line of Grape Street and the south line of Cedar Street, in the City of San Diego, California, as prepared by the City Engineer of said City, and filed in the Office of the City Clerk of said City, January 21,1928, under Document No. 218601, be, and the same are hereby approved and adopted as the Official plans, drawings, typical cross-sections and specifications for doing the said work and making said improvement.

AND BE IT FURTHER RESOLVED, that that certain plat No. 929, showing the exterior boundaries of the district of lands in said City to be included in the assessment for the im provement of said Edgemont Street, within the limits above mentioned, be, and the same is hereby approved; and the City Clerk of said City is hereby directed to file said plat in the Office of the City Engineer of said City.

### RESOLUTION NO. 44551

BE IT RESOLVED by the Common Council of the City of San Diego, as follows: That the plans, drawings, typical cross-sections and specifications for the construction of sidewalks in MISSION BOULEVARD, between the westerly production of the southerly line of the Alley in Block 211, Mission Beach, and the northerly line of San Luis Obispo Place, in the City of San Diego, California, as prepared by the City Engineer of said City, and filed in the Office of theCity Clerk of said City January 21, 1928, under Document No. 218599, be, and the same are hereby approved and adopted as the official plans, drawings, typical cross-sections and specifications for doing the said work and making said improvement. 

# RESOLUTION NO. 44552

35.5

寂

BE IT RESOLVED, by the Common Council of the City of San Diego, as follows: That the plans, drawings, typical cross-sections and specifications for the construction of sewers in NEWTON AVENUE, between the west line of 41st Street and the west line of Highland Avenue; in the ALLEY IN HIGHLAND CREST, between the south line of Newton Avenue and the north line of Keeler Avenue; and across a PUBLIC RIGHT-OF-WAY over Lots K, L, M, N, O, P, Q, R, S and T, Highland Crest, in the City of San Diego, California, as prepared by the City Engineer of said City, and filed in the Office of the City Clerk of said City, January 21, 1928, under Document No. 218600, be, and the same are hereby approved and adopted as the Official plans, drawings, typical cross-sections and specifications for doing the said work and making said improvement.

AND BE IT FURTHER RESOLVED, that that certain plat No. 1207, showing the exterior boundaries of the district of lands in said City to be included in the assessment for the said improvement, within the limits above mentioned, be, and the same is hereby approved; and the City Clerk of said City is hereby directed to file said plat in the Office of the City Engineer of said City.

# RESOLUTION NO. 44553

BE IT RESOLVED, by the Common Council of the City of San Diego, as follows:

That the plans, drawings, typical cross-sections and specifications for the grading, paving and otherwise improving of SANTA CRUZ AVENUE, between the northwesterly line of Ebers Street and a line drawn parallel to and distant 225 feet northwesterly from the northwesterly line of Bacon Street; and of CORONADO AVENUE, between the southeasterly line of Bacon Street and the northwesterly line of Sunset Cliffs Boulevard, in the City of San Diego, California, as prepared by the City Engineer of said City, and filed in the Office of the City Clerk of said City, January 21, 1928, under Document No. 218598, be, and the same are hereby approved and adopted as the Official plans, drawings, typical cross-sections and specifications for doing the said work and making said improvement.

AND BE IT FURTHER RESOLVED, that that certain plat No. 1160, showing the exterior boundaries of the district of lands in said City to be included in the assessment for the improvement of said Santa Cruz Avenue and Coronado Avenue, within the limits above mentioned, be, and the same is hereby approved; and the City Clerk of said City is hereby directed to file said plat in the Office of the City Engineer of said City.

# RESOLUTION OF AWARD NO. 44554 ARIZONA STREET.

RESOLVED, that theCommon Council of the City of San Diego, California, having in open session on the 14th day of February, 1928, opened, examined and publicly declared all sealed proposals or bids for the following work to be done and improvement to be made in said

City, to-wit:

All the Street work and improvement described in Resolution of Intention No. 43786 adopted by the Common Council December 5, 1927, and on file in the Office of the City Clerk of said City, for the paving and otherwise improving of ARIZONA STREET, in said City, within the limits and as particularly described in said Resolution of Intention.

For a particular description of the work reference is hereby made to said Resolution of Intention.

The costs and expenses of said work and improvement are to be assessed upon the district which is more particularly described in said Resolution of Intention.

The said Common Council determined that serial bonds extending over a period of nine years from the second day of January next succeeding the fifteenth day of the next November following their date, bearing interest at the rate of seven per cent. per annum, shall be issued to represent assessments of twenty-five dollars or more for the expenses of said work and improvement, as provided by the Improvement Act of 1911, and amendments thereto.

For further particulars, reference is hereby made to said Resolution of Intention.

Said Common Council hereby rejects all of said proposals or bids, except the next herein mentioned, and hereby awards the contract for said work or improvement to the lowest, regular, responsible bidder, to-wit: To DAVID H. RYAN at the prices named in his bid, for said work, on file in the Office of the Clerk of said City of San Diego, to-wit:

Pavement, per square foot, \$ 0.16 Four-inch sewer laterals, EACH, \$ 33.00 Six-inch sewer laterals, EACH, \$ 33000 Six-inch water main, with all appurtenances, laid, per lineal foot, \$ 1.50 Water services, EACH, \$ 17.00 Fire hydrants, with connection to main, EACH, \$ 125.00

The City Clerk of said City is hereby directed to cause a notice of this award to be published twice in the Evening Tribune, a daily newspaper published and circulated in said City, and hereby designated for that purpose by said Common Council.

Passed and adopted by the said Common Council of the said City of San Diego, California, this 20th day of February, 1928, by the following vote, to-wit: AMES-Councilmen Bruachi, Dowell, Maire and McMullen NOES-None

ABSENT-Councilman Seifert

(SEAL)

HARRY C. CLARK

President of the Common Council of the City of San Diego, California. I HEREBY CERTIFY that the above and foregoing Resolution of Award was passed by the Common Council of the said City of San Diego, at the time and by the vote above stated. ALLEN H. WRIGHT

> City Clerk of the City of San Diego, California, and Ex-Officio Clerk of the Common council of the City of San Diego. By CLARK M. FOOTE, JR., Deputy.

# RESOLUTION OF AWARD NO. 44555 49TH STREET.

RESOLVED, that the Common Council of the City of San Diego, California, having in open session on the 14th day of February, 1928, opened, examined and publicly declared all sealed proposals or bids for the following work to be done and improvement to be made in said City, to-wit:

All the Street work and improvement described in Resolution of Intention No. 43717 adopted by the Common Council, November 28, 1927, and on file in the Office of the City Clerk of said City, for the grading and otherwise improving of 49TH STREET, in said City, within the limits and as particularly described in said Resolution of Intention.

For a particular description of the work reference is hereby made to said Resolution of Intention.

The costs and expenses of said work and improvement are to be assessed upon the district which is more particularly described in said Resolution of Intention.

The said Common Council determined that serial bonds extending over a period of nine years from the second day of January next succeeding the fifteenth day of the next November following their date, bearing interest at the rate of seven per cent. per annum, shall be issued to represent assessments of twenty-five dollars or more for the expenses of said work and improvement, as provided by the Improvement Act of 1911, and amendments thereto.

For further particulars, reference is hereby made to said Resolution of Intention. Said Common Council hereby rejects all of said proposals or bids, except the next herein mentioned, and hereby awards the contract for said work or improvement to the lowest, regular, responsible bidder, to-wit: To OLOF NELSON at the prices named in his bid, for said work, on file in the Office of the Clerk of said City of San Diego, to-wit:

Excavation, per cubic yard, \$ 0.40 Embankment, per cubic yard, \$ 0.01 Sidewalk, per square foot, \$ 0.175 Curb, per lineal foot, \$ 0.49

Twelve-inch D.S. concrete pipe culvert, laid, per lineal foot, \$ 1.00 The City Clerk of said City is hereby directed to cause a notice of this award to be published twice in the Evening Tribune, a daily newspaper published and circulated in said City, and hereby designated for that purpose by said Common Council.

Passed and adopted by the said Common Council of the said City of San Diego, California, this 20th day of February, 1928, by the following vote, to-wit: AYES-Councilmen Bruschi, Dowell, Maire and McMullen NOES-None

ABSENT-Councilman Seifert

HARRY C. CLARK

Deputy.

President of the Common Council of the City of San Diego, California. I HEREBY CERTIFY that the above and foregoing Resolution of Award was passed by the Common Council of the said City of San Diego, at the time and by the vote above stated. ALLEN H. WRIGHT

(SEAL)

City Clerk of the City of San Diego, California, and Ex-Officio Clerk of the Common Council of the City of San Diego. By CLARK M. FOOTE, Jr.,

RESOLUTION OF AWARD NO. 44556

MYRTLE AVENUE.

RESOLVED, that the Common Council of the City of San Diego, California, having in open session on the 14th day of February, 1928, opened, examined and publicly declared all sealed proposals or bids for the following work to be done and improvement to be made in said City, to-wit:

All the Street work described in Resolution of Intention No. 43784 adopted by the Common Council, December 5, 1927, and on file in the Office of the City Clerk of said City, for the grading, paving and construction of sidewalks and curbs in MYRTLE AVENUE, in said. City, within the limits and as particularly described in said Resolution of Intention.

For a particular description of the work reference is hereby made to said Resolution of Intention.

The costs and expenses of said work and improvement are to be assessed upon the district which is more particularly described in said Resolution of Intention.

The said Common Council determined that serial bonds extending over a period of nine years from the second day of January next succeeding the fifteenth day of the next November following their date, bearing interest at the rate of seven per cent. per annum, shall be issued to represent assessments of twenty-five dollars or more for the expenses of said work and improvement, as provided by the Improvement Act of 1911, and amendments thereto. For further particulars, reference is hereby made to said Resolution of Intention. Said Common Council hereby rejects all of said proposals or bids, except the next herein mentioned, and hereby awards the contract for said work or improvement to the lowest, regular, responsible bidder, to-wit: To DAVID H. RYAN at the prices named in his bid, for said work, on file in the Office of the Clerk of said City of San Diego, to-wit:

Excavation, per cubic yard, \$ 1.25 Embankment, per cubic yard, \$ 0.01 Pavement, per square foot, \$ 0.19 \$ 0.18 \$ 0.60 Sidewalk, per square foot, Curb, per lineal foot;

The City Clerk of said City is hereby directed to cause a notice of this award to be published twice in the Evening Tribune, a daily newspaper published and circulated in said City, and hereby designated for that purpose by said Common Council. Passed and adopted by the said Common Council of the said City of San Diego, California, this 20th day of February, 1928, by the following vote, to-wit: AYES-Councilmen Bruschi, Dowell, Maire and McMullen NOES-None ABSENT-Councilman Seifert HARRY C. CLARK President of the Common Council of the City of San Diego, California. I HEREBY CERTIFY that the above and foregoing Resolution of Award was passed by the Common Council of the said City of San Diego, at the time and by the vote above stated. ALLEN H. WRIGHT City Clerk of the City of San Diego, California, and Ex-Officio Clerk of the Common Council of the City of San Diego. (SEAL) By CLARK M. FOOTE, JR Deputy. RESOLUTION NO. 44557 REJECTING BIDS, AND DIRECTING CITY CLERK TO READVERTISE FOR SEALED PROPOSALS OR BIDS ON MARINE STREET, SEA LANE, VISTA DEL MAR AVENUE, MONTE VISTA AVENUE, OLIVETAS AVENUE AND CUVIER STREET, IN THE CITY OF SAN DIEGO, CALIFORNIA. WHEREAS, the Common Council of the City of San Diego, California, did in open session on Tuesday, February 14th, 1928, open, examine and publicly declare all sealed proposals or bids offered for doing the work ordered in Resolution Ordering Work No. 44300, adopted by said Common Council on January 24, 1928, wherein and whereby said Common Council did order certain work and improvement to be done and made upon MARINE STREET, SEA LANE, VISTA DEL MAR AVENUE, MONTE VISTA AVENUE, OLIVETAS AVENUE and CUVIER STREET, in said City, within the limits described in Resolution of Intention No. 43782, adopted by the Common Council, December 5, 1927, which Resolution is by reference thereto incorporated herein and made a part hereof; and WHEREAS, this Common Council deems it for the public good to reject all proposals or bids offered for doing said work, NOW, THEREFORE, BE IT RESOLVED by the Common Council of the City of San Diego, as follows: That the Common Council hereby rejects all of the proposals and bids offered for doing the said work described in said Resolution Ordering Work No. 44300, and more particularly described in Resolution of Intention No. 43782. AND BE IT FURTHER RESOLVED, that the City Clerk of said City be, and he is hereby authorized and directed to readvertise notice calling for-sealed proposals or bids for doing the work described in said Resolution No. 44300 ordering the improvement work on said MARINE STREET, SEA LANE; VISTA DEL MAR AVENUE, MONTE VISTA AVENUE, OLIVETAS AVENUE and CUVIER STREET, as in the first instance. That said readvertising shall be done and made in strict conformity to the orders and directions contained in said Resolution No. 44300 ordering work, and for the time and in the manner and in the newspaper in said Resolution No. 44300 particularly designated and ordered. Passed and adopted by the said Common Council of the said City of San Diego, California, this 20th day of February, 1928, by the following vote, to-wit: AYES-Councilmen Bruschi, Dowell, Maire and McMullen NOES-None ABSENT-Councilman Seifert HARRY C. CLARK President of the Common Council of the City of San Diego, California I HEREBY CERTIFY that the above and foregoing Resolution was passed by the Common Council of the said City of San Diego, at the time and by the vote, above stated. ALLEN H. WRIGHT City Clerk of the City of San Diego, California, and Ex-Officio Clerk of the Common Council of the City of San Diego. (SEAL) By CLARK M. FOOTE, JR., Deputy. RESOLUTION ORDERING WORK NO. 44558 CHEROKEE AVENUE.

RESOLVED, by the Common Council of the City of San Diego, California, that the public interest and convenience require the work hereinafter described to be done, and therefore the said Common Council hereby orders the following work to be done and improvement to be made in said City, to-wit: All the Street work and improvement described on Resolution of Intention No. 44246 adopted by the Common Council January 16, 1928, and on file in the Office of the City Clerk of said City, for the paving and otherwise improving of CHEROKEE AVENUE, in said City, within thelimits and as particularly described in said Resolution of Intention.

For a particular description of the work reference is hereby made to said Resolution of Intention.

The costs and expenses of said work and improvement are to be assessed upon the district which is more particularly described in said Resolution of Intention.

The said Common Council determined that serial bonds extending over a period ôf nine years from the second day of January next succeeding the fifteenth day of the next November following their date, bearing interest at the rate of seven per cent. per annum, shall be issued to represent assessments of twenty-five dollars or more for the expenses of said work and improvement, as provided by the Improvement Act of 1911, and amendments thereto.

For further particulars, reference is hereby made to said Resolution of Intention.

The City Clerk of said City is hereby directed to post conspicuously for five (5) days, on or near the Council chamber door of the said Common Council, in the manner and form required by law, a notice with specifications inviting sealed proposals or bids for doing the work ordered; and said Clerk is hereby directed to publish twice in the Evening Tribune, a daily newspaper published and circulated in said City, and hereby designated for that purpose by said Common Council a notice inviting such proposals for doing the said work, and referring to the specifications posted or on file.

Passed and adopted by the Common Council of the said City of San Diego, California, this 20th day ofFebruary, 1928, by the following vote, to-wit: AYES-Coûncilmen Bruschi, Dowell, Maire and McMullen NOES-None

ABSENT-Councilman Seifert

President of the Common Council of the City of San Diego, California. I HEREBY CERTIFY that the above and foregoing Resolution Ordering Work was passed by the Common Council of the said City of San Diego, at the time and by the vote above stated. ALLEN H. WRIGHT

> City Clerk of the City of San Diego, California, and Ex-Officio Clerk of the Common Council of the City of San Diego. By CLARK M. FOOTE, JR.,

HARRY C. CLARK

Deputy.

# RESOLUTION ORDERING WORK NO. 44559 ALLEY IN BLOCK 77, PARK VILLAS.

RESOLVED, by the Common Council of the City of San Diego, California, that the public interest and convenience require the work hereinafter described to be done, and there fore the said Common Council hereby orders the following work to be done and improvement to be made in said City, to-wit:

All the Street work described in Resolution of Intention No. 44248 adopted by the Common Council, January 16, 1928, and on file in the Office of the City Clerk of said City, for the grading and paving of the ALLEY IN BLOCK 77, PARK VILLAS, in said City, within the limits and as particularly described in said Resolution of Intention.

For a particular description of the work reference is hereby made to said Resolution of Intention.

The costs and expenses of said work and improvement are to be assessed upon the district which is more particularly described in said Resolution of Intention.

The said Common Council determined that serial bond's extending over a period of nine years from the second day of January next succeeding the fifteenth day of the next November following their date, bearing interest at the rate of seven per cent. per annum, shall be issued to represent assessments of twenty-five dollars or more for the expenses of said work and improvement, as provided by the Improvement Act of 1911, and amendments thereto.

For further particulars, reference is hereby made to said Resolution of Intention. The City Clerk of said City is hereby directed to post conspicuously for five (5) days, on or near the Council chamber door of the said Common Council, in the manner and form required by law, a notice with specifications inviting sealed proposals or bids for doing the work ordered; and said Clerk is hereby directed to publishetwice in the Evening Tribune, a daily newspaper published and circulated in said City, and hereby designated for that purpose by said Common Council a notice inviting such proposals for doing the said work, and referring to the specifications posted or on file.

Passed and adopted by the Common Council of the said City of San Diego, California, this 20th day of February, 1928, by the following vote, to-wit: AYES-Councilmen Bruschi, Dowell, Maire and McMullen NOES-None

ABSENT-Councilman Seifert

HARRY C. CLARK President of the Common Council of the City of San Diego, California. I HEREBY CERTIFY that the above and foregoing Resolution Ordering Work was passed by the Common Council of the said City of San Diego, at the time and by the vote above stated.

ALLEN H. WRIGHT

(SEAL)

(SEAL)

15

City Clerk of the City of San Diego, California, and Ex-Officio Clerk of the Common Council of the City of San Diego.

By CLARK M. FOOTE, JR., Deputy.

RESOLUTION ORDERING WORK NO. 44560 LINCOLN AVENUE AND PUBLIC RIGHTS-OF-WAY.

RESOLVED, by the Common Council of the City of San Diego, California, that the public interest and convenience require the work hereinafter described to be done, and therefore the said Common Council hereby orders the following work to be done and improvement to be made in saidCity, to-wit:

All the Street work and improvement described in Resolution of Intention No.44244 adopted by the Common Council, January 16, 1928, and on file in the Office of the City Clerk of said City, for the grading, paving and otherwise improving of LINCOLN AVENUE and PUBLIC RIGHTS-OF-WAY, in said City, within the limits and as particularly described in said Resolution of Intention.

For a particular description of the work reference is hereby made to said Resolution of Intention.

The costs and expenses of said work and improvement are to be assessed upon the district which is more particularly described in said Resolution of Intention.

The said Common Council determined that serial bonds extending over a period of nine years from the second day of January next succeeding the fifteenth day of the next November following their date, bearing interest at the rate of seven per cent. per annum, shall be issued to represent assessments of twenty-five dollars or more for the expenses of said work and improvement, as provided by the Improvement Act of 1911, and amendments thereto.

For further particulars, reference is hereby made to said Resolution of Intention.

The City Clerk of said City is hereby directed to post conspicuously for five (5) days, on or near the Council chamber door of the said Common Council, in the manner and form required by law, a notice with specifications inviting sealed proposals or bids for doing the work ordered; and said Clerk is hereby directed to publishetwice in the Evening Tribune, a daily newspaper published and circulated in said City, and hereby designated for that pur? pose by said Common Council a notice inviting such proposals for doing the said work, and referring to the specifications posted or on file.

Passed and adopted by the Common Council of the said City of San Diego, California, this 20th day of February, 1928, by the following vote, to-wit: AYES-Councilmen Bruschi, Dowell, Maire and McMullen NOES-None

ABSENT-Councilman Seifert

(SEAL)

HARRY C. CLARK

President of the Common Council of the City of San Diego, California. I HEREBY CERTIFY that the above and foregoing Resolution Ordering Work was passed by the Common Council of the said City of San Diego, at the time and by the vote above stated. ALLEN H. WRIGHT

City Clerk of the City of San Diego, California, and Ex-Officilo Clerk of the Common Council of the City of San Diego.

By CLARK M. FOOTE, JR.,

Deputy.

RESOLUTION ORDERING WORK NO. 44561 EPSILON STREET, DELTA STREET, BIRCH STREET, COTTONWOOD STREET, 39TH STREET, 40TH STREET, ETA STREET, MARINE VIEW AVENUE, 42ND STREET, and PUBLIC RIGHTS-OF-WAY.

RESOLVED, by the Common Council of the City of San Diego, California, that the public interest and convenience require the work hereinafter described to be done, and there fore the said Common Council hereby orders the following work to be done and improvement to be made in said City, to-wit:

All the Street work and improvement described in Resolution of Intention No. 44245, adopted by the Common Council, January 16, 1928, and on file in the Office of the City Clerk of said City, for the grading and otherwise improving of EPSILON STREET, DELTA STREET, BIRCH STREET, COTTONWOOD STREET, 39TH STREET, 40TH STREET, ETA STREET, MARINE VIEW AVENUE, 42ND STREET, and PUBLIC RIGHTS-OF-WAY, in said City, within the limits and as particularly described in said Resolution of Intention.

For a particular description of the work reference is hereby made to said Resolution of Intention.

The costs and expenses of said work and improvement are to be assessed upon the district which is more particularly described in said Resolution of Intention.

The said Common Council determined that serial bonds extending over a period of nine years from the second day of January next succeeding the fifteenth day of the next November following their date, bearing interest at the rate of seven per cent. per annum, shall be issued to represent assessments of twenty-five dollars or more for the expenses of said work and improvement, as provided by the Improvement Act of 1911, and amendments thereto.

For further particulars, reference is hereby made to said Resolution of Intention.

The City Clerk of said City is hereby directed to post conspicuously for five (5) days, on or near the Council Chamber door of the said Common Council, in the manner and form required by law, a notice with specifications inviting sealed proposals or bids for doing the work ordered; and said Clerk is hereby directed to publish twice in the Evening Tribune, a daily newspaper published and circulated in said City, and hereby designated for that purpose by said Common Council a notice inviting such proposals for doing the said work, and referring to the specifications posted or on file.

Passed and adopted by the Common Council of the said City of San Diego, California, this 20th day of February, 1928, by the following vote, to-wit: AYES-Councilmen Bruschi, Dowell, Maire and McMullen NOES-None ABSENT-Councilman Seifert

#### HARRY C. CLARK

President of the Common Council of the City of San Diego, California I HEREBY CERTIFY that the above and foregoing Resolution Ordering Work was passed by the Common Council of the said City of San Diego, at the time and by the vote above stated. ALLEN H. WRIGHT

(SEAL)

1

City Clerk of the City of San Diego, California, and Ex-Officio Clerk of the Common Council of the City of San Diego. By CLARK M. FOOTE, JR.,

Deputy.

#### RESOLUTION OF INTENTION NO. 44562

SEWERS IN NEWTON AVENUE, ALLEY IN HIGHLAND CREST AND PUBLIC RIGHT-OF-WAY.

RESOLVED, that it is the intention of the Common Council of the City of San Diego, California, to order the following work to be done and improvement to be made in said City, to-wit:

That a cement concrete sewer main, connections, fittings and appurtenances, cast iron sewer main, connections, fittings and appurtenances, cement concrete piers and appurtenances, and cement concrete manholes, connections, fittings and appurtenances be constructed in portions of NEWTON AVENUE, in said City, between the west line of 41st Street and the west line of Highland Avenue;

That a cement concrete sewer main, connections, fittings and appurtenances, cement concrete manholes, connections, fittings and appurtenances, and cement concrete dead end and appurtenances be constructed in the ALLEY IN HIGHLAND CREST, in said City, between the south line of Newton Avenue and the north line of Keeler Avenue;

That a cement concrete sewer main, connections, fittings and appurtenances, and cement concrete dead end and appurtenances be constructed in, over and across a PUBLIC RIGHT OF-WAY over Lots K, L, M, N, O, P, Q, R, S and T, Highland Crest, in said City.

All of the said work hereinbefore generally described shall be constructed in the manner, at the locations, within the limits, of the materials, and of the dimensions as shown upon and in accordance with the plans, profiles, drawings, typical cross-sections and specifications therefor contained in Document No. 218600, on file in the Office of the City Clerk of said City, and copies of which are on file in the Office of the City Engineer of said City, and by this reference thereto all said plans, profiles, drawings, typical cross-sections and specifications are made a part hereof. The said Common Council hereby determines and declares that serial bonds shall be issued to represent each assessment of twenty-five dollars or more remaining unpaid after the full expiration of thirty days from the date of the warrant, to represent the expenses of said work and improvement. Said serial bonds shall extend over a period of nine years from the second day of January next succeeding the fifteenth day of the next November following their date, and an even annual proportion of the principal sum thereof shall be payable by coupon on the second day of January every year after the fifteenth day of the next November following their date until the whole is paid. Said bonds shall bear interest at the rate of seven per cent. per annum, interest payable semi-annually by coupon, on all sums unpaid until the whole of said principal and interest are paid. Said bonds shall be issued and the principal and interest thereof shall be paid under and in pursuance of the Improvement Act of 1911, and amendments thereto. That the contemplated work and improvement hereinbefore mentioned is in the opinion of said Common Council of more than local and ordinary public benefit, and the expenses of such work and improvement are made chargeable upon the district hereinafter described, and said Common Council does hereby declare said district to be the district benefited by said work and improvement, and to be assessed to pay the costs and expenses thereof. Said district is described as follows, to-wit: All that real property in the said City of San Diego included within the exterior boundary lines of said district, as shown upon that certain plat No.1207, indicating the exterior boundary lines of such district, which plat, approved by the Common Council, is on file in the Office of the City Engineer of said City; excepting therefrom all public streets, roads, alleys, avenues and highways. Reference is hereby made to said plat

for a particular description of such district.

NOTICE IS HEREBY GIVEN, that on Monday, the 19th day of March, 1928, at 10:00 o'clock A.M., in the Council Chamber of the City Hall of said The City of San Diego, any and all persons having any objections to the proposed work or improvement may appear before said Common Council and show cause why said proposed improvement should not be carried out in accordance with this Resolution.

That the Clerk of said City be, and he is hereby directed to cause this Resolution of Intention to be published twice in the Evening Tribune, a daily newspaper published and circulated in said City, and hereby designated for that purpose by the Common Council.

That the Street Superintendent of said City shall, after the adoption of this Resolution of Intention, cause to be conspicuously posted along the line of said contemplated work or improvement, at not more than three hundred feet in distance apart, but not less than three in all, notices of the passage of this Resolution of Intention, and when the work to be done is only upon an entire crossing or intersection, or any part thereof, he shall cause such notices to be conspicuously posted in front of each quarter block or irregular block liable to be assessed, and when the work is chargeable upon a district, he shall cause such notices to be conspicuously posted upon all open Streets within such district at not more than three hundred feet in distance apart on each Street so posted; all in the time, form and manner required by law; and thereupon said Superintendent of Streets shall cause to be filed in the Office of the City Clerk of said City, an affidavit showing the posting of said notices of improvement.

The Common Council does not deem it advisable that the Clerk mail copies of the Notice of Improvement to owners or reputed owners, and he is not required to mail the same.

All of the herein proposed work shall be done in pursuance of an Act of the Legislature of the State of California, designated as the "Improvement Act of 1911," approved April 7, 1911, and amendments.

Passed and adopted by the said Common Council of the said City of San Diego, California, this 20th day of February, 1928, by the following vote, to-wit: AYES-Councilmen Bruschi, Dowell, Maire and McMullen NOES-None

ABSENT-Councilman Seifert

HARRY C. CLARK

President of the Common Council of the City of San Diego, California. I HEREBY CERTIFY that the above and foregoing Resolution of Intention was passed by theCommon Council of the said City of San Diego, at the time and by the vote above stated.

ALLEN H. WRIGHT

City Clerk of the City of San Diego, California, and Ex-Officio Clerk of the Common Council of the City of San Diego. By CLARK M. FOOTE, JR.,

Deputy.

(SEAL)

11

# RESOLUTION OF INTENTION NO. 44563 SANTA CRUZ AVENUE AND CORONADO AVENUE.

RESOLVED, that it is the intention of the Common Council of the City of San Diego, California, to order the following work to be done and improvement to be made in said City, to-wit:

That portions of SANTA CRUZ AVENUE, in said City, between the northwesterly line of Ebers Street and a line drawn parallel to and distant 225 feet northwesterly from the northwesterly line of Bacon Street, be graded, and paved with a Portland cement concrete pavement, and that cement concrete curbs, cement concrete sidewalks, cast iron water main, connections, fittings and appurtenances, copper water service connections and appurtenances, and wire link highway guard fence be constructed therein;

That the said work hereinabove described on SANTA CRUZ AVENUE, between the southeasterly line of Sunset Cliffs Boulevard and the northwesterly line of Ebers Street, shall be done to the modified grade shown and indicated upon the plans and profiles on file in the Office of the City Clerk of said City, and hereinafter referred to; and reference is hereby made to said plans and profiles for the description of the grade at which the work is to be done.

That portions of CORONADO AVENUE, in said City, between the southeasterly line of Bacon Street and the northwesterly line of Sunset Cliffs Boulevard, be paved with a Portland cement concrete pavement, and that cement concrete curbs, cast iron water main, connections, fittings and appurtenances, cast iron gate valves, valve boxes and covers, cast iron fire hydrants, connections, fittings and appurtenances, and copper water service connections and appurtenances be constructed therein.

All of the said work hereinbefore generally described shall be constructed in the manner, at the locations, within the limits, of the materials, and of the dimensions as shown upon and in accordance with the plans, profiles, drawings, typical cross-sections and specifications therefor contained in Document No. 218598, on file in the Office of the City C lerk of said City, and copies of which are on file in the Office of the City Engineer of said City, and by this reference thereto all said plans, profiles, drawings, typical crosssections and specifications are made a part hereof. The said Common Council hereby determines and declares that serial bonds shall be issued to represent each assessment of twenty-five dollars or more remaining unpaid after the full expiration of thirty days from the date of the warrant, to represent the expenses of said work and improvement. Said serial bonds shall extend over a period of nine years from the second day of January next succeeding the fifteenth day of the next November following their date, and an even annual proportion of the principal sum thereof shall be payable by coupon on the second day of January every year after the fifteenth day of the next November fillowing their date until the whole is paid. Said bonds shall bear interest at the rate of seven per cent. per annum, interest payable semi-annually by coupon, on all sums unpaid until the whole of said principal and interest are paid. Said bonds shall be issued and the principal and interest thereof shall be paid under and in pursuance of the Improvement Act of 1911, and amendments thereto. That the contemplated work and improvement hereinbefore mentioned is in the opinion of said Common Council of more than local and ordinary public benefit, and the expenses of such work and improvement are made chargeable upon the district hereinafter described, and said Common Council does hereby declare said district to be the district benefited by said work and improvement, and to be assessed to pay the costs and expenses thereof. Said district is described as follows, to-wit: All that real property in the said City of San Diego included within the exterior boundary lines of said district, as shown upon that certain plat No. 1160, indicating the exterior boundary lines of such district, which plat, approved by the Common Council, is on file in the Office of the City Engineer of said City; excepting therefrom all public streets, roads, alleys, avenues and highways. Reference is hereby made to said plat for a particular description of such district.

NOTICE IS HEREBY GIVEN, that on Monday, the 19th day of March, 1928, at 10:00 o'clock A.M., in the Council Chamber of the City Hall of said The City of San Diego, any and all persons having any objections to the proposed work or improvement, or to the modified grade to which said work is to be done, may appear before said Common Council and show cause why said proposed improvement should not be carried out in accordance with this Resolution.

That the Clerk of said City, be, and he is hereby directed to cause this Resolution of Intention to be published twice in the Evening Tribune, a daily newspaper published and circulated in said City, and hereby designated for that purpose by the Common Council.

That the Street Superintendent of said City shall, after the adoption of this Resolution of Intention, cause to be conspicuously posted along the line of said contemplated work or improvement, at not more than three hundred fpet in distance apart, but not less than three in all, notices of the passage of this Resolution of Intention, and when the work to be done is only upon an entire crossing or intersection, or any part thereof, he shall cause such notices to be conspicuously posted in front of each quarter block or irregular block liable to be assessed, and when the work is chargeable upon a district, he shall cause such notices to be conspicuously posted upon all open Streets within such district at not more than three hundred feet in distance apart on each Street so posted; all in the time, form and manner re quired by law; and thereupon said Superintendent of Streets shall cause to be filed in the Office of the City Clerk of said City, an affidavit showing the posting of said notices of Improvement.

The Common Council does not deem it advisable that the Clerk mail copies of the notice of improvement to owners or reputed owners, and he is not required to mail the same.

All of the herein proposed work shall be done in pursuance of ah Act of the Legislature of the State of California, designated as the "Improvement Act of 1911", approved April 7, 1911, and amendments thereto.

Passed and adopted by the said Common Council of the said City of San Diego, California, this 20th day of February, 1928, by the following vote, to-wit: AYES-Councilmen Bruschi, Dowell, Maire and McMullen NOES-None

ABSENT-Councilman Seifert

(SEAL)

#### HARRY C. CLARK

President of the Common Council of the City of San Diego, California I HEREBY CERTIFY that the above and foregoing Resolution of Intention was passed by the Common Council of the said City of San Diego, at the time and by the vote above stated. ALLEN H. WRIGHT

> City Clerk of the City of San Diego, California, and Ex-Officio Clerk of the Common Council of the City of San Diego.

By CLARK M. FOOTE, JR.,

Deputy.

# RESOLUTION OF INTENTION NO. 44564 EDGEMONT STREET.

RESOLVED, that it is the intention of the Common Council of the City of San Diego, California, to order the following work to be done and improvement to be made in said City, to-wit:

That portions of EDGEMONT STREET, in said City, between the south line of Grape Street and the south line of Cedar Street, be paved with a Portland cement concrete pavement, and that cement concrete curbs, cement concrete sidewalks, cement concrete curb inlet and appurtenances, cement concrete culverts, connections, fittings and appurtenances, cast iron water main, connections, fittings and appurtenances, cast iron fire hydrant, connections, fittings and appurtenances, cast iron gate valves, valve boxes and covers, and copper water service connections and appurtenances be constructed therein.

All of the said work hereinbefore generally described shall be constructed in the manner, at the locations, within the limits, of the materials, and of the demensions as shown upon and in accordance with the plans, profiles, drawings, typical cross-sections and specifications therefor contained in Document No. 218601, on file in the Office of the City Clerk of said City, and copies of which are on file in the Office of the City Engineer of said City, and by this reference thereto all said plans, profiles, drawings, typical cross-sections and specifications are made a part hereof.

The said Common Council hereby determines and declares that serial bonds shall be issued to represent each assessment of twenty-five dollars or more remaining unpaid after the full expiration of thirty days from the date of the warrant, to represent the expenses of said work and improvement. Said serial bonds shall extend over a period of nine years from the second day of January next succeeding the fifteenth day of the next November following their date, and an even annual proportion of the principal sum thereof shall be payable by coupon on the second day of January every year after the fifteenth day of the next November following their date until the whole is paid. Said bonds shall bear interest at the rate of seven per cent. per annum, interest payable semi-annually by coupon, on all sums unpaid until the whole of said principal and interest are paid. Said bonds shall be issued and the principal and interest thereof shall be paid under and in pursuance of the Improvement Act of 1911, and amendments thereto. That the contemplated work and improvement hereinbefore mentioned is in the opinion of said Common Council of more than local and ordinary public benefit, and the expenses of such work and improvement are made chargeable upon the district hereinafter described, and said Common Council does hereby declare said district to be the district benefited by said work and improvement, and to be assessed to pay the costs and expenses thereof. Said district is described as follows, to-wit: All that real property in the said City of San Diego included within the exterior boundary lines of said district, as shown upon that certain plat No. 929, indicating the exterior boundary lines of such district, which plat, approved by the Common Council, is on file in the Office of the City Engineer of said City; excepting therefrom all public streets, roads, alleys, avenues and highways. Reference is hereby made to said plat for a particular description of such district.

444

NOTICE IS HEREBY GIVEN, that on Monday, the 19th day of March, 1928, at 10:00 o'clock A.M., in the Council Chamber of the City Hall of said The City of San Diego, any and all persons having any objections to the proposed work or improvement may appear before said Common Council and show cause why said proposed improvement should not be carried out in accordance with this Resolution.

That the Clerk of said City be, and he is hereby directed to cause this Resolution of Intention to be published twice in the Evening Tribune, a daily newspaper published and circulated in said City, and hereby designated for that purpose by the Common Council.

That the Street Superintendent of said City shall, after the adoption of this Resolution of Intention, cause to be conspicuously posted along the line of said contemplated work or improvement, at not more than three hundred feet in distance apart, but not less than the in three in all, notices of the passage of this Resolution of Intention, and when the work to be done is only upon an entire crossing or intersection, or any part thereof, he shall cause such notices to be conspicuously posted in front of each quarter block or irregular block liable to be assessed, and when the work is chargeable upon a district, he shall cause such notices to be conspicuously posted upon all open Streets within such district at not more t than three hundred feet in distance apart on each Street so posted; all in the time, form and manner required by law; and thereupon said Superintendent of Streets shall cause to be filed in the Office of the City Clerk of said City, an affidavit showing the posting of said notices of improvement.

The Common Council does not deem it advisable that the Clerk mail copies of the Notice of Improvement to owners or reputed owners, and he is not required to mail the same.

All of the herein proposed work shall be done in pursuance of an Act of the Legislature of the State of California, designated as the "Improvement Act of 1911, and amendments thereto.

Passed and adopted by the said Common Council of the said City of San Diego, California, this 20th day of February, 1928, by the following vote, to-wit: AYES-Councilmen Bruschi, Dowell, Maire and McMullen NOES-None

ABSENT-Councilman Seifert

HARRY C. CLARK

President of the Common Council of the City of San Diego, California. I HEREBY CERTIFY that the above and foregoing Resolution of Intention was passed by the Common Council of the said City of San Diego, at the time and by the vote above stated.

ALLEN'H. WRIGHT City Clerk of the City of San Diego, California, and Ex-Officio Clerk of the Common Council of the City of San Diego.

# By CLARK M. FOOTE, JR., Deputy.

445

# RESOLUTION OF INTENTION NO. 44565 MISSION BOULEVARD.

RESOLVED, that it is the intention of the Common Council of the City of San Diego, California, to order the following work to be done and improvement to be made in said City, to-wit:

That cement concrete sidewalks be constructed in portions of MISSION BOULEVARD, in said City, between the westerly production of the southerly line of the Alley in Block 211, Mission Beach, and the northerly line of San Luis Obispo Place.

All of the said work hereinbefore generally described shall be constructed in the manner, at the locations, within the limits, of the materials, and of the dimensions as shown upon and in accordance with the plans, profiles, drawings, typical cross-sections and specifications therefor contained in Document No. 218599, on file in the Office of the City Clerk of said City, and copies of which are on file in the Office of the City Engineer of said City, and by this reference thereto all said plans, profiles, drawings, typical cross-sections and specifications are made a part hereof.

The said Common Council hereby determines and declares that serial bonds shall be issued to represent each assessment of twenty-five dollars or more remaining unpaid after the full expiration of thirty days from the date of the warrant, to represent the expenses of said work and improvement. Said serial bonds shall extend over a period of nine years from the second day of January next succeeding the fifteenth day of the next November following their date, and an even annual proportion of the principal sum thereof shall be payable by coupon on the second day of January every year after the fifteenth day of the next November following their date until the whole-is paid. Said bonds shall bear interest at the rate of seven per cent. per annum, interest payable semi-annually by coupon, on all sums unpaid until the whole of said principal and interest are paid. Said bonds shall be issued and the principal and interest thereof shall be paid under and in pursuance of the Improvement Act of 1911, and amendments thereto.

NOTICE IS HEREBY GIVEN, that on Monday, the 19th day of March, 1928, at 10:00 o'clock A.M., in the Council Chamber of the City Hall of said The City of San Diego, any and all personshaving any objections to the proposed work or improvement may appear before said Common Council and show cause why said proposed improvement should not be carried out in accordance with this Resolution.

That the Clerk of said City be, and he is hereby directed to cause this Resolution of Intention to be published twice in the Evening Tribune, a daily newspaper published and circulated in said City, andhereby designated for that purpose by the Common Council.

That the Street Superintendent of said City shall, after the adoption of this Resolution of Intention, cause to be conspicuously posted along the line of said contemplated work or improvement, at not more than three hundred feet in distance apart, but not less than three in all, notices of the passage of this Resolution of intention, and when the work to be done is only upon an entire crossing or intersection, or any part thereof, he shall cause such notices to be conspicuously posted in front of each quarter block or irregular block liable to be assessed, and when the work is chargeable upon a district, he shall cause such notices to be conspicuously posted upon all open Streets within such district at not more than three hundred feet in distance apart on each Street so posted; all in the time, form and manner required by law; and thereupon said Superintendent of Streets shall cause to be filed in the Office of the City Clerk of said City, an affidavit showing the posting of said notices of improvement.

(SEAL)

The Common Council does not deem it advisable that the Clerk mail copies of the Notice of Improvement to owners or reputed owners, and he is not required to mail the same.

All of the herein proposed work shall be done in pursuance of an Act of the Legislature of the State of California, designated as the "Improvement Act of 1911," approved April 7, 1911, and amendments thereto.

Passed and adopted by the said Common Council of the said City of San Diego, California, this 20th day of February, 1928, by the following vote, to-wit: AYES-Councilmen Bruschi, Dowell, Maire and McMullen NOES-None

ABSENT-Councilman Seifert

HARRY C. CLARK

President of the Common Council of the City of San Diego, California. I HEREBY CERTIFY that the above and foregoing Resolution of Intention was passed by the Common Council of the said City of San Diego, at the time and by the vote above stated. ALLEN H. WRIGHT City Clerk of the City of San Diego, California, and Ex-Officio Clerk of the Common Council of the City of San Diego. By CLARK M. FOOTE, JR., Deputy. RESOLUTION OF INTENTION NO. 44566

ALLEY IN BLOCK 186, UNIVERSITY HEIGHTS, VERMONT STREET

AND PUBLIC RIGHT-OF-WAY.

RESOLVED, that it is the intention of the Common Council of the City of San Diego, California, to order the following work to be done and improvement to be made in said City, to-wit:

That the ALDEY IN BLOCK 186, UNIVERSITY HEIGHTS, in said City, BETWEEN THE east line of Vermont Street and the westline of Richmond Street, be graded, and paved with a Portland cementconcrete pavement, and that a corrugated iron pipe culvert, connections, fittings and appurtenances, and cement concrete catch-basin and appurtenances be constructed therein;

That cement concrete curbs be constructed in portions of VERMONT STREET, in said City, between Hendricks Avenue and Cleveland Avenue;

That a corrugated iron pipe culvert, connections, fittings and appurtenances be constructed in, over and across a PUBLIC RIGHT-OF-WAY over Lots 14, 15, 16 and 33, Block 186, University Heights, in said City.

All of the said work hereinbefore generally described shall be constructed in the manner, at the locations, within the limits, of the materials, and of the dimensions as shown upon and in accordance with the plans, profiles, drawings, typical cross-sections and and specifications therefor contained in Document No. 218596, on file in the Office of the City Clerk of said City, and copies of which are on file in the Office of the City Engineer of said City, and by this reference thereto all said plans, profiles, drawings, typical cross-sections are made a part hereof.

The said Common Council hereby determines and declares that serial bonds shall be issued to represent each assessment of twenty-five dollars or more remaining unpaid after the full expiration of thirty days from the date of the warrant, to represent the expenses of said work and improvement. Said serial bonds shall extend over a period of nine years from the second day of January next succeeding the fifteenth day of the next November follow ing their date, and an even annual proportion of the principal sum thereof shall be payable by coupon on the second day of January every year after the fifteenth day of the next November following their date until the whole is paid. Said bonds shall bear interest at the rate of seven per cent. per annum, interest payable semi-annually by coupon, on all sums unpaid until the whole of said principal and interest are paid. Said bonds shall be issued and the principal and interest thereof shall be paid under and in pursuance of the Improvement Act of 1911, and amendments thereto.

That the contemplated work and improvement hereinbefore mentioned is in the opinion of said Common Council of more than local and ordinary public benefit, and the expenses of such work and improvement are made chargeable upon the district hereinafter described, and said Common Council does hereby declare said district to be the district benefited by said work and improvement, and to be assessed to pay the costs and expenses thereof. Said district is described as follows, to-wit: All that real property in the said City of San Diego included within the exterior boundary lines of said district, as shown upon that certain plat No. 1179, indicating the exterior boundary lines of such district, which plat, approved by the Common Council, is on file in the Office of the City Engineer of said City; excepting therefrom all public streets, roads, alleys, avenues and highways. Reference is hereby made to said plat for a particular description of such district.

NOTICE IS HEREBY GIVEN, that on Monday, the 19th day of March, 1928, at 10:00 o'clock A.M., in the Council Chamber of the City Hall of said The City of San Diego, any and all persons having any objections to the proposed work or improvement may appear before said Common Council and show cause why said proposed improvement should not be carried out in accordance with this Resolution.

That the Clerk of said City be, and he is hereby directed to cause this Resolution of Intention to be published twice in the Evening Tribune, a daily newspaper published and circulated in said City, and hereby designated for the purpose by the Common Council.

That the Street Superintendent of said City shall, after the adoption of this Resolution of Intention, cause to be conspicuously posted along the line of said contemplated work or improvement, at not more than three hundred feet in distance apart, but not less than three in all, notices of thepassage of this Resolution of Intention, and when the work to be done is only upon an entire crossing or intersection, or any part thereof, he shall cause such notices to be conspicuously posted in front of each quarter block or irregular block liable to be assessed, and when the work is chargeable upon a district, he shall cause such notices to be conspicuously posted upon all open Streets within such district at not more than three hundred feet in distance apart on each Street so posted; all in the time, form and manner required by law; and thereupon said Superintendent of Streets shall cause to be filed in the Office of the City Clerk of said City, an affidavit showing the posting of said notices of improvement.

The Common Council does not deem it advisable that the Clerk mail copies of the Notice of Improvement to owners or reputed owners, and he is not required to mail the same. All of theherein proposed work shall be done in pursuance of an Act of the Legislature of the State of California, designated as the "Improvement Act of 1911," approved April 7, 1911, and amendments thereto. Passed and adopted by the said Common Council of the said City of San Diego, California, this 20th day of February, 1928, by the following vote, to-wit: AYES-Councilmen Bruschi, Dowell, Maire and McMullen NOES-None ABSENT-Councilman Seifert HARRY C. CLARK President of the Common Council of the City of San Diego, California. I HEREBY CERTIFY that the above and foregoing Resolution of Intention was passed by the Common Council of the said City of San Diego, at the time and by the vote above stated. ALLEN H. WRIGHT City Clerk of the City of San Diego, California, and Ex-Officio (SEAL) Clerk of the Common Council of the City of San Diego. By CLARK M. FOOTE, JR., Deputy **RESOLUTION OF INTENTION NO. 44567** GARNET STREET LIGHTING DISTRICT NO. 1. RESOLVED, that it is theintention of the Common Council of the City of San Diego, California, pursuant to Chapter 247 of the Statutes of the State of California, approved June 6, 1913 (Statutes of 1913, page 421), to order the following work to be done and improvement to be made in said City, to-wit:

The furnishing of electric current for the lighting of the ornamental Street lights on GARNET STREET, between the southwesterly curb line of Cass Street and the northeasterly line of Ocean Boulevard, in the City of San Diego, California; together with the maintenance of the posts, wires, conduits and lamps on said Garnet Street, within the limits above mentioned. Such furnishing of electric current and such maintenance of appliances shall be for the period of one year from and after the 25th day of April, 1928, to-wit, to and including the 24th day of April, 1929.

Said work of improvement shall be done in all respects according to, at the places shown by, and of the materials provided for, in the plans and specifications therefor to be hereafter prepared by the City Engineer of said City, and furnished to this Common Council, as hereinafter set forth.

That the exterior boundaries of the district in said City of San Diego to be benefited by said improvement, and to be assessed to pay the costs and expenses thereof, and to be known as the assessment district, are hereby specified as follows, to-wit:

Beginning at a point on the southwesterly line of Cass Street distant 125 feet southeasterly from the southeasterly line of Garnet Street; thence southwesterly on a line parallel to and distant 125 feet southeasterly from the southeasterly line of Garnet Street to the southwesterly corner of Lot 11, Block 226, Pacific Beach; thence southwesterly in a direct line to the southeasterly corner of Lot 5, Block 226, Pacific Beach; thence southwesterly along the southeasterly line of said Lot 5, Block 226, Pacific Beach; to the northeasterly line of Ocean Boulevard; thence northwesterly along the northeasterly line of Ocean Boulevard to the northwesterly corner of Lot 6, Block 193, Pacific Beach; thence northeasterly along the northwesterly line of said Lot 6, Block 193, Pacific Beach, to the northeasterly corner thereof; thence easterly in a direct line to the northwesterly corner of Lot 24, Block 193, Pacific Beach, said corner being 125 feet northwesterly from the northwesterly line of Garnet Street; thence northeasterly on a line parallel to and distant 125 feet northwesterly from the northwesterly line of Cass Street to a point distant 14 feet northeasterly from thesouthwesterly line of Cass Street; thence southeasterly on a line parallel to and distant 14 feet northeasterly from the southwesterly line of Garnet Street; thence southeasterly in a direct line to the point or place of beginning; excepting therefrom all public streets, roads, alleys, avenues and highways.

Said Common Council does hereby order that four-fifths of the costs and expenses of said improvement shall be assessed upon the district above described, and one-fifth of the costs and expenses of said improvement shall be paid out of the Treasury of said City, from the Street Light Fund of said City.

BE IT FURTHER RESOLVED, that this Common Council by virtue of authority vested in it by provisions of Chapter 620 of the Statutes of the State of California, approved June 4, 1915 (Statutes 1915, page 1171) and acts amendatory thereof and supplemental thereto, does hereby determine to exercise the right, to the exclusion of all other bidders, to acquire in the name of the City of San Diego, California, at the sale for any delinquency arising from the non-payment of any assessment which shall be made and levied in these proceedings, any lien which shall accrue, or any property which is required to be sold, under the said law appertaining to said proceedings, for the non-payment of any such assessment or any delinquency indurred by the non-payment thereof.

That the Superintendent of the Purchasing Department of the City of San Diego, California, be, and he is hereby designated for the purpose, and is hereby directed to attend at any sale of property to be made for any delinquency of any assessment to be made and levied in this proceeding and at such sale he is hereby empowered to bid in and acquire, in the name of the City of San Diego, California, to the exclusion of other bidders, all liens and delinquent property at such delinquent sales.

That the proposed improvement is hereby referred to the City Engineer of said City, and said City Engineer is hereby directed to make and file, with the Clerk of said Common Council, a report, in writing, presenting the following:

1. Plans and specifications for the work required in order to make said improvements; 2. An estimate of the cost of said improvement and of the incidental expenses in connection therewith;

3. A diagram showing the district above referred to, and also the boundaries and dimensions of therespective subdivisions of the land within said district, each of which subdivisions shall be given a separate number in red ink upon said diagram.

4. A proposed assessment of the total amount of the costs and expenses of the proposed improvement upon the several subdivisions of land in said district in proportion to the estimated benefits to be received by such subdivisions, respectively, from said improvement; provided, that whenever any portion or percentage of the cost and expenses of such improvement is ordered to be paid out of the treasury of the municipality, as hereinabove provided, the amount of such portion or percentage shall first be deducted from the total estimated cost and expenses of such improvement, and the assessment upon proporty, proposed in said report, shall include only the remainder of said estimatéd costs and expenses. Said assessment shall refer to such subdivisions upon said diagram by the respective red ink numbers thereof, and shall show the names of the owners, if known, otherwise designating them as unknown. No mistake in the name of the owner of any parcel of land shall affect the validity of the assessment thereon. This proceeding shall be designated as Garnet Street Lighting District No. 1. Passed and adopted by the said Common Council of the said City of San Diego, California, this 20th day of February, 1928, by the following vote, to-wit: AYES-Councilmen Bruschi, Dowell, Maire and McMullen NOES-None ABSENT-Councilman Seifert HARRY C. CLARK President of the Common Council of the City of San Diego, California. I HEREBY CERTIFY that the above and foregoing Resolution was passed by the Common Council of the said City of San Diego, at the time and by the vote, above stated. ALLEN H. WRIGHT City Clerk of the City of San Diego, California, and Ex-Officio (SEAL) Clerk of the Common Council of the City of San Diego. By CLARK M. FOOTE, JR., Deputy. RESOLUTION NO. 44568CHANGING SPECIFICATIONS FOR CENTRAL FIRE ALARM STATION IN BALBOA PARK; BY ELIMINATING PROVISION REGARDING STAIN-ING OF CEMENT FLOORS. WHEREAS, the plans and specifications for a central fire alarm station in Balboa

Park, being Document No. 212121 on file in the Office of the City Clerk of the City of San Diego, require that all the first floor cement floors shall be chemically stained in ceramic tile colors, as selected by the architect, by the Continental Chemical Process as described in said specifications; and WHEREAS, J. A. Hunt, the contractor for the erection Averative Average of said central fire alarm station, has offered and agreed to deduct the sum of two hundred and fifty dollars (\$250.00) from the contract price thereof, provided he is relieved from said require ment to stain said floors; NOW, THEREFORE? BE IT RESOLVED by the Common Council of the City of San Diego, as follows: That the provisions in said specifications requiring the contractor to chemically stain all first floor cement floors in said central fire alarm station in Balboa Park, by the Continental Chemical Process or otherwise, be, and the same is hereby waived, and that said contractor, J. A. Hunt, shall not be required to comply with said provision; provided, however, that there shall be deducted from the contract price payable to said Hunt under said contract the sum of two hundred and fifty dollars (\$250.00) on account and by reason of the waiver of said requirement. Passed and adopted by the said Common Council of the said City of San Diego, California, this 20th day of February, 1928, by the following vote, to-wit: AYES-Councilmen Bruschi, Dowell, Maire, and McMullen NOES-None ABSENT-Councilman Seifert HARRY C. CLARK President of the Common Council of the City of San Diego, California I HEREBY CERTIFY that the above and foregoing Resolution was passed by the Common Council of the said City of San Diego, at the time and by the vote, above stated. ALLEN H. WRIGHT City Clerk of the City of San Diego, California, and Ex-Officio Clerk of the Common Council of the City of San Diego. (SEAL) By CLARK M. FOOTE, JR., Deputy. RESOLUTION NO. 44569 WHEREAS, it appearing to this Common Council that certain property hereinafter described has been assessed for taxation by the Assessor of the City of San Diego for the years 1920, 1921 and 1922; and WHEREAS, it further appearing to this Common Council that the taxes upon said assessments have not been paid, and that the said taxes are now delinquent; and WHEREAS, it further appearing to this Common Council that said property has been acquired, and is now owned and used wholly by the United States of America for public uses and purposes, and that said property so owned and used is exempt from taxation under the Constitution; and WHÉREAS, it further appearing that said delinquent taxes should be cancelled in order to clear the records in the Offices of the City Tax Collector, City Auditor and City Clerk, and in order to prevent said property from being offered by the City for sale at public auction for delinquent taxes, NOW, THEREFORE, BE IT RESOLVED by the Common Council of the City of San Diego, as follows: That the assessments for the years 1920, 1921 and 1922 on Lots 1 to 12, Block 129, Roseville, in the City of San Diego, be and the same are hereby cancelled; and the City Tax Collector, City Auditor and City Clerk be, and they are hereby authorized and directed to cancel any certificate of sale for delinquent taxes on said Lots which may be of record in their respective Offices; and said Officers are further directed to cancel said assessments appearing on any books on file in the respective Offices of the Officers herein named. I Hereby Approve the cancellation of the foregoing Assessment, for the reasons hereinabove stated, this 18th day of February, 1928. JAS. E. O'KEEFE, City Attorney By ARTHUR L. MUNDO, Deputy City Attorney. Passed and adopted by the said Common Council of the said City of San Diego, California, this 20th day of February, 1928, by the following vote, to-wit: AYES-Councilmen Bruschi, Dowell, Maire and McMullen NOES-None ABSENT-Councilman Seifert HARRY C. CLARK President of the Common Council of the City of San Diego, California. I HEREBY CERTIFY that the above and foregoing Resolution was passed by the Common Council of the said City of San Diego, at the time and by the vote, above stated. ALLEN H. WRIGHT

> City Clerk of the City of San Diego, California, and Ex-Officio Clerk of the Common Council of the City of San Diego. By CLARK M. FOOTE, JR., Deputy.

(SEAL)

### RESOLUTION NO. 44570

WHEREAS, it appearing to this Common Council that certain property hereinafter described has been assessed for taxation by the Assessor of the City of San Diego; and

WHEREAS, it further appearing to this Common Council that the taxes upon said assessments have not been paid, and that the said taxes are now delinquent; and

WHEREAS, it further appearing that said property has been acquired, and is now owned and used wholly by the City of San Diego for public uses and purposes, and that said property so owned and used is exempt from taxation under the Constitution of the State of California; and

WHEREAS, it further appearing that said delinquent taxes should be cancelled in order to clear the records in the Offices of the City Tax Collector, City Auditor and City Clerk, and in order to prevent said property from being offered by the City of San Diego for sale at public auction for delinquent taxes, NOW, THEREFORE,

BE IT RESOLVED by the Common Council of the City of San Diego, as follows:

That all assessments heretofore made by the City of San Diego for taxes on the following described property in the City of San Diego, belonging to said City, be, and the same are hereby cancelled:

Blocks 76 and 77, Mission Beach; Lots 3 and 4, Soledad Terrace; Lots 5 and 6, Block 168, University Heights; South 20 feet of Lot 19, Block 246, University Heights; Lot A, Edgemont;

Portion of Pueblo Lot 1148, Switzer Tract, being the south 19 feet of the west 80 feet lying south of B Street and north of 19th Street;

Lot 8, Encanto Park Addition to Encanto Heights; Lot 2, Rosemont Addition to Encanto Heights;

35 feet right-of-way of Bay Shore R.R.Co. through Pueblo Lot 1803, heretofore deeded to the City of San Diego;

BE IT FURTHER RESOLVED, that the City Tax Collector, City Auditor and City Clerk be, and they are hereby authorized and directed to cancel any certificate of gale for delinquent taxes on said Lots which may be of record in their respective Offices; and said Officers are further directed to cancel said assessments appearing on any books on file in the respective offices of the officers herein named.

I Hereby approve the cancellation of the foregoing Assessments for the reasons hereinabove stated, this 18th day of February, 1928.

JAS. E. O'KEEFE, City Attorney. By ARTHUR L. MUNDO, Deputy City Attorney. Passed and adopted by the said Common Council of the said City of San Diego, California, this 20th day of February, 1928, by the following vote, to-wit: AYES-Councilmen Bruschi, Dowell, Maire and McMullen NOES-None ABSENT-Councilman Seifert

HARRY C. CLARK President of the Common Council of the City of San Diego, California. I HEREBY CERTIFY that the above and foregoing Resolution was passed by the Common Council of the said City of San Diego, at the time and by the vote, above stated. ALLEN H. WRIGHT

(SEAL)

City Clerk of the City of San Diego, California, and Ex-Officio Clerk of the Common Council of the City of San Diego. By CLARK M. FOOTE, JR.,

Deputy.

Deputy.

49

RESOLUTION NO. 44571

WHEREAS, by reason of an error in the Office of the City Assessor of the City of San Diego, the Unnumbered Lot west of Lot 1, Block 27, Loma Alta No. 2, in said City, has been assessed for the year 1927; and

WHEREAS, it appearing to this Common Council that said UnNumbered Lot west of Lot 1, Block 27, Loma Alta No. 2, has also been included in the assessment of the North 1/2 of the northeast 1/4 of the southeast 1/4 of Pueblo Lot 212, and that therefore said Unnumbered Lot west of Lot 1, Block 27, Loma Alta No. 2 has been assessed twice for the year 1927, and that said second assessment is unlawful and should be cancelled, NOW, THEREFORE,

BE IT RESOLVED by the Common Council of the City of San Diego, as follows:

That the second assessment for the year 1927 on the Unnumbered Lot west of Lot 1, Block 27, Loma Alta No. 2, in the City of San Diego, be, and the same is hereby cancelled; and the City Tax Collector, City Auditor and City Clerk be, and they are hereby authorized and directed to cancel any record of any delinquency for the year 1927 appearing of record on file in the respective Offices of said Officers herein specified.

I Hereby approve the cancellation of the foregoing assessment for the reasons hereinabove stated, this 18th day of February, 1928.

JAS. E. O'KEEFE, City Attorney.

By ARTHUR L. MUNDO, Deputy City Attorney. Passed and adopted by the said Common Council of the said City of San Diego, California, this 20th day of February, 1928, by the following vote, to-wit: AYES-Councilmen Bruschi, Dowell, Maire and McMullen NOES-None ABSENT=Councilman Seifert HARRY C. CLARK

President of the Common Council of the City of San Diego, California. I HEREBY CERTIFY that the above and foregoing Resolution was passed by the Common Council of the said City of San Diego, at the time and by the vote, above stated. ALLEN H. WRIGHT

City Clerk of the City of San Diego, California, and Ex-Officio Clerk of the Common Council of the City of San Diego. By CLARK M. FOOTE, JR.,

(SEAL)

RESOLUTION NO. 44572 BE IT RESOLVED by the Common Council of the City of San Diego, as follows: That the Diagram of the property affected or benefited by the work of improvement to be done on Bulkhead on Ocean Front Walk, Ocean Boulevard and Rights of way, in said City of San Diego, as described in Resolution of Intention No. 39794, and to be assessed to pay the expenses thereof, which said diagram has been made by the City Enginder of The City of San Diego, California, pursuant to directions from this Common Council, and which said dia-gram is dated February 20th, 1928, be, and the same is hereby approved.

And theClerk of said City is directed at the same time of this approval, to certify the fact and date thereof, and to immediately deliver said diagram so certified to the Superintendent of Streets of said City.

#### RESOLUTION NO. 44573

BE IT RESOLVED BY the Common Council of the City of San Diego, as follows:

That the Diagram of the property affected or benefited by the work of improvement to be done on Paving Robinson Avenue, Robinson Place, et al., in said City of San Diego, as described in Resolution of Intention No. 43182, and to be assessed to pay the expenses there of, which said diagram has been made by the City Engineer of the City of San Diego, California, pursuant to directions from this Common Council, and which said diagram is dated February 20th, 1928, be, and the same is hereby approved.

And the Clerk of said City is directed at the same time of this approval, to certify the fact and date thereof, and to immediately deliver said diagram so certified to the Superintendent of Streets of said City.

RESOLUTION NO. 44574

BE IT RESOLVED by the Common Council of the City of San Diego, as follows: That the diagram of the property affected or benefited by the work of improvement to be done on Alley Block 16, Fairmount Addition, et al., paving, in said City of San Diego, as described in Resolution of Intention No. 42958, and to be assessed to pay the expenses thereof, which said diagram has been made by the City Engineer of the City of San Diego, California, pursuant to directions from this Common Council, and which said diagram is dated February 20th, 1928, be, and the same is hereby approved.

450

And the Clerk of said City is directed at the same time of this approval, to certify the fact and date thereof, and to immediately deliver said diagram so certified to the Superintendent of Streets of said City.

# RESOLUTION NO. 44575

BE IT RESOLVED by the Common Council of the City of San Diego, as follows: That the Diagram of the property affected or benefited by the work of improvement to be done on Alley Block 74, University Heights, paving, in said City of San Diego, as described in Resolution of Intention No. 42613, and to be assessed to pay the expenses thereof, whi which said diagram has been made by the City Engineer of the City of San Diego, California, pursuant to directions from this Common Council, and which said diagram is dated February 20th, 1928, be, and the same is hereby approved.

And the Clerk of said City is directed at the same time of this approval, to certify the fact and date thereof, and to immediately deliver said diagram so certified to the Superintendent of Streets of said City.

# RESOLUTION NO. 44576

BE IT RESOLVED by the Common Council of the City of San Diego, as follows: That the Diagram of the property affected or benefited by the work of improvement to be done on Capps Street, paving, in said City of San Diego, as described in Resolution of Intention No. 43335, and to be assessed to pay the expenses thereof, which said diagram has been made by the City Engineer of the City of San Diego, California, pursuant to directions from this Common Council, and which said diagram is dated February 18th, 1928, be, and the same is hereby approved.

And the Clerk of said City is directed at the same time of this approval, to certify the fact and date thereof, and to immediately deliver said diagram so certified to the Superintendent of Streets of said City.

#### RESOLUTION NO. 44577

BE IT RESOLVED by the Common Council of the City of San Diego, as follows: That the Diagram of the property affected or benefited by the work of improvement to be done on Sidewalking Mission Avenue, in said City of San Diego, as described in Resolution of Intention No. 43119, and to be assessed to pay the expenses thereof, which said diagram has been made by the City Engineer of the City of San Diego, California, pursuant to directions from this Common Council, and which said diagram is dated February 20th, 1928, be, and and the same is hereby approved.

And the Clerk of said City is directed at the same time of this approval, to certify the fact and date thereof, and to immediately deliver said diagram so certified to the Superintendent of Streets of said City.

# RESOLUTION NO. 44578

BE IT RESOLVED by the Common Council of the City of San Diego, as follows: That the City Engineer is directed to furnish this Common Council with a description of the district of lands to be affected and benefited by, and to be assessed to pay the costs, damages and expenses of closing that portion of ALLISON STREET and the unnamed Street between the south line of Thomas Avenue and the north line of Reed Avenue, lying east of a line drawn parallel to and 80 feet east from the east line of Block 261, Pacific Beach; together with a description of the portions of said Streets to be closed.

# RESOLUTION NO. 44579

BE IT RESOLVED by the Common Council of the City of San Diego, as follows: That the City Engineer is hereby directed to furnish the Common Council with a diagram of the property affected and benefited by the work and improvement on Diamond Street, water main, as particularly described in Resolution of Intention No. 43494 and to be assessed to pay the expenses thereof.

#### RESOLUTION NO. 44580

BE IT RESOLVED by the Common Council of the City of San Diego, as follows:

That the deed of S. F. Buckley, executed in favor of the City of San Diego, bearing date January 30, 1928, conveying to said City an easement and right of way for sewer purposes through, along and across Lot 20, Block 1 of Spring Garden Tract, according to Map thereof No. 1331, filed in the Office of the County Recorder of San Diego County, California, May 3, 1911, be, and the said deed is hereby accepted on the conditions therein expressed;

And the City Clerk of said City is hereby authorized and directed to file the said deed of record in the Office of the County Recorder of San Diego County, California, together with a certified copy of this Resolution.

# RESOLUTION NO. 44581

BE IT RESOLVED by the Common Council of the City of San Diego, as follows:

That the deed of Gracie Colson, executed in favor of the Gity of San Diego, bearing date January 19, 1928, conveying to said City an easement and right of way for the construction and maintenance of a sewer and water line through, along and across the south 4 feet of the west 62 feet of Lot 45, in block 40, Teralta, according to Map thereof No. 1036 on file in the Office of the County Recorder of San Diego County, California, be, and the said deed is hereby accepted on the conditions therein expressed;

And the City Clerk of said City is hereby authorized and directed to file the said deed of record in the Office of the County Recorder of San Diego County, California, together with a certified copy of this Resoution.

#### RESOLUTION NO. 44582

BE IT RESOLVED by the Common Council of the City of San Diego, as follows: That the deed of Mary D. Pritchard, executed in favor of the City of San Diego, bearing date June 23, 1927, conveying to said City an easement and right of way for sewer purposes through, along and across the South 1/2 of Lots G and H, in Block 195, Mission Beach, according to Map thereof on file in the Office of the County Recorder of San Diego County, California, be, and the said deed is hereby accepted on the conditions therein expressed;

AND THE City Clerk of said City is hereby authorized and directed to file the said deed of record in the Office of the County Recorder of San Diego County, California, together with a certified copy of this Resolution.

# RESOLUTION NO. 44583

BE IT RESOLVED by the Common Council of the City of San Diego, as follows: That the deed of Elizabeth Wehl, executed in favor of the City of San Diego, bearing date January 25, 1928, conveying to said City an easement and right of way for sewer purposes through, along and across Lot 10, Block 13 of Normal Heights Addition, according to Map thereof on file in the Office of the County Recorder of San Diego County, California, be, and the said deed is hereby accepted on the conditions therein expressed;

And the City Clerk of said City is hereby authorized and directed to file the said deed of record in the Office of the County Recorder of San Diego County, California, togeth er with a certified copy of this Resolution.

#### RESOLUTION NO. 44584

BE IT RESOLVED by the Common Council of the City of San Diego, as follows: That the deed of Gail Hall Winnek, executed in favor ôf the City of San Diego, bearing date January 28, 1928, conveying to said City an easement and right of way for drain pipe purposes through, along and across a portion of the Northeast 1/4 of the Northeast 1/4 of Pueblo Lot 1122 of the Pueblo Lands of the City of San Diego, according to Map thereof made by James Pascoe in the year 1870, filed in the Office of the County Recorder of San Diego County as Miscellaneous Map No. 36, be, and the said deed is hereby accepted on the conditions therein expressed;

And the City Clerk of said City is hereby authorized and directed to file the said deed of record in the Office of the County Recorder of San Diego County, California, together with a certified copy of this Resolution.

### RESOLUTION NO. 44585

BE IT RESOLVED by the Common Council of the City of San Diego, as follows: That loading and unloading zones be and they are hereby created at the following described points, and that the manager of operation be, and he is hereby instructed to mark properly the curbs at the points named, viz:

18-foot zone on the east side of Front Street, the northerly terminus to be 56 feet south of the south line of Broadway.

18-foot zone in front of 1023 10th Street.

18-foot zone in front of 745 7th Street.

18-foot zone in front of 1324 3rd Street.

That a "No Parking Zone" of 36 feet be established in front of the Mira Montes Apartments at 1261 Prospect Street in La Jolla.

That the manager of operation change the curb painting on the north side of Broadway in front of the Pickwick Terminal Hotel building westerly to accomodate the new loading and unloading zone serving the new entrance to the hotel, this space to be 18 feet.

# RESOLUTION NO. 44586

BE IT RESOLVED by the Common Council of the City of San Diego, as follows:

That the City Attorney be and he is hereby instructed to prepare an Ordinance appropriating the necessary funds to install automatic traffic signals at the following locations:

B and 4th, B and 6th, Broadway and 2nd, Broadway and 7th, E and 4th, F and 4th, G and 5th, Market and 5th, Market and 12th.

#### RESOLUTION NO. 44587

BE IT RESOLVED by the Common Council of the City of San Diego, as follows: That Main Street (National City Dyke) be included within the 20-mile an hour speed limit its entire length across the flats, or fill, and that the Manager of Operation have the two remaining unmarked blocks at the eastern limits of the City properly posted to carry this into effect.

15 2

#### RESOLUTION NO. 44588

BE IT RESOLVED by the Common Council of the City of San Diego, as follows: That the Manager of Operation be and he is hereby instructed to have placed the proper signs at the north and south approaches of 30th Street to Imperial Avenue to stop traffic approaching that Avenue, and that he also place "Stop" warts in the center of the Street at thenorth and south boundaries of Imperial Avenue at 30th Street.

# RESOLUTION NO. 44589

BE IT RESOLVED by the Common Council of the City of San Diego, as follows: That the City Attorney of the City of San Diego, California, be, and he is hereby directed to render to this Common Council a written opinion on the legality of embodying in all future contracts, either for Street improvement work or otherwise, a clause to read, "That only San Diego Residents are to be employed".

### R E S O L U T I O N NO. 44590

WHEREAS, an easement was heretofore granted the City of San Diego over and across Lots 11 and 12 of Block 6-1/2 of Subdivision of Blocks 3, 6, 9 and 12 of City Heights Annex No. 1, for the purpose of constructing and maintaining thereon a wood stave main; and

WHEREAS, said wood stave main has been abandoned, and the City of San Diego has no further use for said easement; and WHEREAS, the owner of said Lots has petitioned the Common Council for a relinquish ment of said easement, in order to clear said property from the cloud upon the title occasion-ed by said easement, NOW, THEREFORE, BE IT RESOLVED by the Common Council of the City of San Diego, as follows: That the Mayor and City Clerk of the City of San Diego be, and they are hereby authorized and directed to execute, for and on behalf of the City of San Diego, a quitclaim deed releasing and quitclaiming unto Hans Carstensen, all right, title, interest and estate of said City in and to lots 11 and 12, of block 6-1/2 of Subdivision of Blocks 3, 6, 9 and 12 of City Heights Annex No. 1, according to Map thereof No. 1027, on file in the Office of the County Recorder of San Diego County, California. Passed and adopted by the said Common Council of the said City of San Diego, California, this 20th day of February, 1928, by the following vote, to-wit: AYES-Councilmen Bruschi, Dowell, Maire and McMullen NOES-None ABSENT-Councilman Seifert HARRY C. GBARK President of the Common Council of the City of San Diego, California. I HEREBY CERTIFY that the above and foregoing Resolution was passed by the Common Council of the said City of San Diego, at the time and by the vote, above stated. ALLEN H. WRIGHT City Clerk of the City of San Diego, California, and Ex-Officio Clerk of the Common Council of the City of San Diego. (SEAL) By CLARK M. FOOTE, Jr., Deputy. RESOLUTION NO. 44591 BE IT RESOLVED by the Common Council of the City of San Diego, as follows: That the City Attorney of the City of San Diego, California, be, and he is hereby directed to render to this Common Council an opinion as to whether or not it is legal to pay for furnishing and printing of bonds for unpaid assessments on Street improvements out of the Vrooman Act Fund. RESOLUTION NO. 44592 BE IT RESOLVED by the Common Council of the City of San Diego, as follows: That the City Auditor be, and he is hereby authorized and directed to issue to Harry Resnick, 18th and Island Avenue, a free license to peddle fruit and vegetables. RESOLUTION NO. 44593 BE IT RESOLVED by the Common Council of the City of San Diego, as follows: That the City Auditor be, and he is hereby authorized and directed to issue to Idadore Levey, 2070 Logan Avenue, a free license to sell second hand goods. RESOLUTION NO. 44594 BE IT RESOLVED by the Common Council of the City of San Diego, as follows: That the City Auditor be, and he is hereby authorized and directed to issue to Mr. & Mrs. Chester G. McNeal, General Delivery, a free license to sell herb mixture of their own manufacture, on the Street, subject to location instructions from the Police Department. R E S O L U T I O N NO. 44595BE IT RESOLVED by the Common Council of the City of San Diego, as follows: That the City Auditor be, and he is hereby authorized and directed to issue to John Donald, 729 E Street, a free license to sell pencils on the Street, subject to location instructions from the Police Department.

#### RESOLUTION NO. 44596

BE IT RESOLVED by theCommon Council of the City of San Diego, as follows: That the City Auditor be, and he is hereby authorized and directed to issue to John Kowal, 5112 West Point Loma Boulevard, a free license to sell Kitchen Craft Alüminum ware from house to house.

### $R \in S O L U T IO N NO. 44597$

BE IT RESOLVED by the Common Council of the City of San Diego, as follows: That the City Auditor be, and he is hereby authorized and directed to issue to F. E. Smith, c/o Golden Rule Hotel, a free license to sell flowers on the Street, subject to location instructions from the Police Department.

#### RESOLUTION NO. 44598

BE IT RESOLVED by the Common Council of the City of San Diego, as follows: That the City Auditor be, and he is hereby authorized and directed to issue to Chapulgas Tribe Number 155 of the Improved Order of Redmen c/o Fred McCleneghan, a free license to operate the Wortham Shows on the tidelands from March 1st to March 10th, 1928, inclusive. This free license is granted with the understanding that all wheels and amusement devices will comply with all City and State regulations.

# RESOLUTION NO. 44599

BE IT RESOLVED by the Common Council of the City of San Diego, as follows: That permission be, and it is hereby granted to Thomas E. Smith to place a pop corn wagon on the sidewalk in front of his store at 3043 Imperial Avenue.

#### RESOLUTION NO. 44600

BE IT RESOLVED by the Common Council of the City of San Diego, as follows: That permission be, and it is hereby granted to the Avalon Motion Picture Theatre, M. Waldeh proprietor, to operate with a seating capacity of 500 at 1919 India Street, upon the payment of the regular license fee, and after inspection by the various City Departments.

#### RESOLUTION NO. 44601

BE IT RESOLVED, by the Common Council of the City of San Diego, as follows: That the proposed assessment of the total amount of the costs and expenses of the work or improvement of furnishing electric current for the lighting of NEWPORT AVENUE, between the northwesterly curb line of Sunset Cliffs Boulevard and the southeasterly curb line of of Cable Street, in the City of San Diego, California, together with the maintenance of the posts, wires, conduits and lamps on said Newport Avenue, between the points above mentioned, made and filed with the Clerk of said Common Council by the City Engineer of said City of San Diego, and which said proposed assessment is contained in the document entitled: "Enginee's Report for Newport Avenue Lighting District No. 2", filed January 14, 1928, in the Office of said City clerk, be and the same is hereby confirmed. AND BE IT FURTHER RESOLVED, that the report of said City Engineer, heretofore made

453

AND BE IT FURTHER RESOLVED, that the report of said City Engineer, heretofore made and filed with the Clerk of said Common Council, being contained in said document hereinabove referred to, be, and the same hereby is adopted as a whole.

### RESOLUTION NO. 44602

BE IT RESOLVED by the Common Council of the City of San Diego, as follows: That permission be, and it is hereby granted to M. Weiss, 702 Fifth Avenue, to hold an auction sale at thelocation mentioned for a period of thirty days, beginning March 1st, 1928, providing that all City regulations regarding such sales are complied with.

### RESOLUTION NO. 44603

BE IT RESOLVED by the Common Council of the City of San Diego, as follows: That permission be, and it is hereby granted to Wm. Engler, 541 - 25th Street, to enclose an existing porch in front of his grocery store at the location mentioned, making it part of the store, providing that the structure will extend no further than the porch does at present.

#### RESOLUTION NO. 44604

BE IT RESOLVED by the Common Council of the City of San Diego, as follows: That permission be, and it is hereby granted to the Spreckels Commercial Company to construct and maintain a loading platform of heavy timber construction on the east 100 feet on the north side of K Street, between 3rd and 4th Street, said platform to extend from property line to curb line. All construction to conform to the Building Department's requirements and inspection for safety.

# RESOLUTION NO. 44605

BE IT RESOLVED by the Common Council of the City of San Diego, as follows: That permission be, and it is hereby granted to Cornelia D. Plaister, Librarian, to attend the district and state meeting of the California Library Association with expenses paid. It is understood that the district meeting will be held at Redlands on February 25th, 1928, and the State meeting at Riverside on April 3rd to 5th, 1928, inclusive.

## RESOLUTION NO. 44606

BE IT RESOLVED by the Common Council of the City of San Diego, as follows: That G. F. Cunningham, an electrical contractor, and H. C. Johnson, a journeyman electrician, be and they are hereby appointed members of the Board of Electrical Examiners. This is a confirmation of appointments made by Mayor Harry C. Clark, under Document No. 220057.

I HEREBY CERTIFY that the above and foregoing is a full, true and correct copy of Resolutions Nos. 44545, 44546, 44547, 44548, 44549, 44550, 44551, 44552, 44553, 44554, 44555, 44556, 44557, 44558, 44559, 44560, 44561, 44562, 44563, 44564, 44565, 44566, 44567, 44568, 44569, 44570, 44571, 44572, 44573, 44574, 44575, 44576, 44577, 44578, 44579, 44580, 44581, 44582, 44583, 44584, 44585, 44586, 44587, 44588, 44589, 44590, 44591, 44592, 44593, 44594, 44595, 44596, 44597, 44598, 44599, 44600, 44601, 44602, 44603, 44604, 44605, 44606, of the Resolutions of the City of San Diego, California, as adopted by the Common Council of said City on the 20th day of February', 1928.

City Clerk of the City of San Diego, California.

Denutv

Helen m. Willia

Βv

# RESOLUTION NO. 44607

BE IT RESOLVED by the Common Council of the City of San Diego, as follows: That the protest of Elizabeth J. Thompson et al, filed in the Office of the City Clerk, February 27, 1928, under Document No. 220397 against the paving and otherwise improving of Works Place, Alley in Block J, University Heights and 30th Street, under Resolution of Intention No. 44357, adopted by the Common Council of the City of San Diego, January 30th, 1928, be, and the same is hereby overruled.

### RESOLUTION NO. 44608

BE IT RESOLVED by the Common Council of the Øity of San Diego, as follows: That Resolution No. 44046 adopted January 3, 1928, adopting the plans and specifications and approving the plat of assessment district for the installation of ornamental lights on 4th Street between Ivy Street andRobinson Avenue; and that Resolution of Intention No. 44066 adopted January 3, 1928 for the installation of said lights on Fourth Street, be, and the said Resolutions are hereby repealed; and all subsequent proceedings be, and the same are hereby abandoned.

## RESOLUTION NO. 44609

CONFIRMING THE SUPERINTENDENT OF STREETS' ASSESSMENT NO. 1104 FOR WORK UPON 28TH STREET IN THE CITY OF SAN DIEGO, CALIFORNIA, UNDER RESOLUTION OF INTENTION NO. 43121.

Notice of the time and place fixed for the hearing of appeals in the matter of Assessment No. 1104, made by the Superintendent of Streets of said City to cover the cost and expenses of the work done upon 28th Street in said City, under Resolution of Intention No. 43121, adopted by the Common Council on the 3rd day of October, 1927, having been duly given and made in the manner required by law, and the legal time for filing such appeals and the time fixed for hearing thereon having passed and elapsed, and no appeals in the matter of said assessment having been filed, and the Common Council being satisfied with the correctness of said assessment; NOW THEREFORE, BE IT RESOLVED by the Common Council of the City of San Diego, that the said Assess-

BE IT RESOLVED by the Common Council of the City of San Diego, that the said Assessment No. 1104 of the said Superintendent of Streets made to cover the cost and expenses of the work done upon 28th Street within the limits as described in said Resolution of Intention No. 43121, be, and the same is hereby approved and confirmed, and the Superintendnet of Streets is hereby authorized to attach his warrant thereto and record the same in the manner and form required by law. Said warrant shall bear date of this order.

> R E S O L U T I O N NO. 44610 CONFIRMING THE SUPERINTENDENT OF STREETS' ASSESSMENT NO. 1105 FOR WORK UPON AROSA STREET; GILCHER STREET, SORIA DRIVE, ADAMS AVENUE AND PUBLIC RIGHTS OF WAY IN THE CITY OF SAN DIEGO, CALIFORNIA, UNDER RESOLUTION OF INTENTION NO. 41751.

Notice of the time and place fixed for the hearing of appeals in the matter of Assessment No. 1105, made by the Superintendent of Streets of said City to cover the cost and expenses of the work done upon Arosa Street, Gilcher Street, Soria Drive, Adams Avenue and Public rights of way in said City, under Resolution of Intention No. 41751, adopted by the Common Council on the 23rd day of May, 1927, having been duly given and made in the manner required by law, and the legal time for filing such appeals and the time fixed for hearing thereon having passed and elapsed, and no appeals in the matter of said assessment having been filed, and the Common Council being satisfied with the correctness of said assessment; NOW THEREFORE,

BE IT RESOLVED by the Common Council of the City of San Diego, that the said Assessment No. 1105 of the said Superintendent of Streets made to cover the cost and expenses of the work done upon Arosa Street, Gilcher Street, Soria Drive, Adams Avenue and public rights of way within the limits as described in said Resolution of Intention No. 41751, be, and the same is hereby approved and confirmed, and the Superingendent of Streets is hereby authorized to attach his warrant thereto and record the same in the manner and form required by law. Said warrant shall bear date of this order.

# RESOLUTION NO. 44611 ·

BE IT RESOLVED, by the Common Council of the City of San Diego, as follows: That the plans, drawings, typical cross-sections and specifications for the grading, paving and otherwise improving of the ALLEY IN BLOCK 54, PARK VILLAS, between the south line of of Myrtle Avenue and the north line of Upas Street, in the City of San Diego, California, as prepared by the City Engineer of said City, and filed in the Office of the City Clerk of said City, January 28, 1928, under Document No. 218927, be, and the same are hereby approved and adopted as the official plans, drawings, typical cross-sections and specifications for doing the said work and making said improvement. AND BE IT FURTHER RESOLVED, that that certain plat No. 1185, showing the exterior houndaries of the district of lands in said City to be included in the same are for the included.

AND BE IT FURTHER RESOLVED, that that certain plat No. 1185, showing the exterior boundaries of the district of lands in said City to be included in the assessment for the improvement of saidAlley, within the limits above mentioned, be, and the same is hereby approved; and the City Clerk of said City is hereby directed to file said plat in the Office of the City Engineer of said City.

### RESOLUTION NO. 44612

BE IT RESOLED by the Common Council of the City of San Diego, as follows: That the plans, drawings, typical cross-sections and specifications for the grading, paving and otherwise improving of the ALLEY IN BLOCK 63, PARK VILLAS, between the south line of Wightman Street and the north line of Landis Street; and of LANDIS STREET, between the east line of Pershing Avenue and the west line of 28th Street, in the City of San Diego, California, as prepared by the City Engineer of said City, and filed in the Office of the City Clerk of said City, January 21, 1928, under Document No. 218603, be, and the same are hereby approved and adopted as the official plans, drawings, typical cross-sections and specifications for doing the said work and making said improvement.

AND BE IT FURTHER RESOLVED, that that certain plat No. 1210, showing the exterior boundaries of the district of lands in said City to be included in the assessment for the improvement of said Alley in Block 63, Park Villas, and Landis Street, within the limits above mentioned, be, and the same is hereby approved; and the City Clerk of said City is hereby directed to file saidplat in the Office of the City Engineer of said City.

#### RESOLUTION NO. 44613

BE IT RESOLVED by the Common Council of the City of San Diego, as follows:

That the plans, drawings typical cross-sections and specifications for the grading, and paving of the ALLEY IN BLOCK 1899; UNIVERSITY HEIGHTS, between the southwesterly line of Blaine Avenue and the easterly line of Richmond Street, in the City of San Diego, California, as prepared by the City Engineer of said City, and filed in the Office of the City Clerk of said City, January 28, 1928, under Document No. 218936, be, and the same are hereby approved and adopted as the Official plans, drawings, typical cross-sections and specifications for doing the said work and making said improvement.

AND BE IT FURTHER RESOLVED, that that certain plat No. 1213, showing the exterior boundaries of the district of lands in said City to be included in the assessment for the improvement of said Alley, within the limits above mentioned, be, and the same is hereby approved; and the City Clerk of said City is hereby directed to file said plat in the Office of the City Engineer of said City.

#### RESOLUTION NO. 44614

BE IT RESOLVED by the Common Council of the City of San Diego, as follows: That the plans, drawings, typical cross-sections and specifications for the grading, paving and otherwise improving of CATALINA BOULEVARD, between the northwesterly production of the northeasterly line of Lot 24, Block 6, Loma Alta No. 1, and the northeasterly line of Point Loma Avenue produced northwesterly; of ORCHARD AVENUE, between the northwesterly line of Catalina Boulevard and the southwesterly production of the southeasterly line of Block A, Catalina Manor; of DEL MONTE AVENUE, between the northwesterly line of Catalina westerly production of the northwesterly line of Block I, Catalina Manor; and of SANTA CRUZ AVENUE, between a line drawn parallel to and distant 45 feet northwesterly from the northwesterly line of Catalina Boulevard and a line drawn parallel to and distant 45 feet southeasterly from the southeasterly line of Catalina Boulevard, in the City of San Diego, California, as prepared by the City Engineer of said City, and filed in the Office of the City Clerk of said City, January 28, 1928, under Document No. 218937, be, and the same are hereby approved and adopted as the official plans, drawings, typical cross-sections and specifications for doing the said work and making said improvement.

455

Ň

AND BE IT FURTHER RESOLVED, that that certain plat No. 1110, showing the exterior boundaries of the district of lands in said City to be included in the Assessment for said improvement, within the limits above mentioned, be, and the same is hereby approved; and the City Clerk of said City is hereby directed to file said plat in the Office of the City Engineer of said City.

# RESOLUTION NO. 44615

BE IT RESOLVED, by the Common Council of the City of San Diego, as follows: That the plans, drawings, typical crossesections and specifications for the grading, paving and otherwise improving of EVERETT AVENUE, between the west line of 28th Street and the southeasterly line of Evans Street; and the construction of water mains in EVANS STREET, between the north line of Lot C, Block 11, N. W. Hensley's Addition produced west and a line drawn parallel to and distant 10 feet southwesterly from the northwesterly production of the southwesterly line of Everett Avenue; and in 28TH STREET, between the westerly production of the southerly line of Webster Avenue and the southwesterly line of Everett Avenue produced southeasterly, in the City of San Diego, California, as prepared by the City Engineer of said City, and filed in the Office of the City Clerk of said City, January 28, 1928, under Document No. 218938, be, and the same are hereby approved and adopted as the official plans, drawings, typical cross-sections and specifications for doing the said work and making said improvement.

AND BE IT FURTHER RESOLVED, that that certain plat No. 1215, showing the exterior boundaries of the district of lands in said City to be included in the assessment for the improvement of said Everett Avenue, Evans Street and 28th Street, within the limits above mentioned, be, and the same is hereby approved; and the City Clerk of said City is hereby directed to file said plat in the Office of the City Engineer of said City.

#### RESOLUTION NO. 44616

BE IT RESOLVED by the Common Council of the City of San Diego, as follows: That the plans, drawings, typical cross-sections and specifications for the grading, paving and otherwise improving of HAWTHORN STREET, between the east line of 28th Street and the east line of 29th Street; the construction and installation of a water main in GRANADA AVENUE, between the south line of Hawthorn Street and a line drawn parallel to and distant 15 feet south from the south line of Hawthorn Street; and the construction of a culvert and a water main in 28TH STREET, between the westerly production of the southerly line of Hawthorn Street and a line drawn parallel to and distant 55 feet north from the westerly production of the northerly line of Hawthorn Street, in the City of San Diego, California, as prepared by the City Engineer of said City, and filedin the Office of the City Clerk of said City, February 6, 1928, under Document No. 219343-1/2, be, and the same are hereby approved and adopted as the official plans, drawings, typical cross-sections and specifications for doing the said work and making said improvement. AND BE IT FURTHER RESOLVED, that that certain plat No. 1138, showing the exterior

AND BE IT FURTHER RESOLVED, that that certain plat No. 1138, showing the exterior boundaries of the district of lands in said City to be included in the assessment for the improvementof said Hawthorn Street, Granada Avenue and 28th Street, within the limits above mentioned, be, and the same is hereby approved; and the City Clerk of said City is hereby directed to file said platin the Office of the City Engineer of said City.

# RESOLUTION OF AWARD NO. 44617

TEAK STREET, S STREET, T STREET, 38TH STREET, 39TH STREET, WOOLMAN AVENUE AND PUBLIC RIGHT-OF-WAY.

RESOLVED, that the Common Council of the City of San Diego, California, having in open session on the 20th day of February, 1928, opened, examined and publicly declared all sealed proposals or bids for the following work to be done and improvement to be made in said City, to-wit:

All the Street work and improvement described in Resolution of Intention No. 43850 adopted by the Common Council, December 12, 1927, and on file in the Office of the City Clerk of said City, for the grading and otherwise improving of TEAK STREET, S STREET, T STREET, 38TH STREET, 39TH STREET, WOOLMAN AVENUE and PUBLIC RIGHT-OF-WAY, in said City, within the limits and as particularly described in said Resolution of Intention. For a particular description of the work reference is hereby made to said Resolution of Intention.

The costs and expenses of said work and improvement are to be assessed upon the district which is more particularly described in said Resolution of Intention.

17

5

The said Common Council determined that serial bonds extending over a period of nine years from the second day of January next succeeding the fifteenth day of the next November following their date, bearing interest at the rate of seven per cent. per annum, shall be issued to represent assessments of twenty-five dollars or more for the expenses of said work and improvement, as provided by the Improvement Act of 1911, and amendments thereto. For further particulars, reference is hereby made to said Resolution of Intention. Said Common Council hereby rejects all of said proposals or bids, except the next herein mentioned, and hereby awards the contract for said work or improvement to the lowest, regular, responsible bidder, to-wit: To OLOF NELSON at the prices named in his bid, for said work, on file in the office of the Clerk of said City of San Diego, to-wit: Excavation, per cubic yard, \$ 0.39 Embankment, per cubic yard, \$ 0.01 Pavement, per square foot, \$ 0.185 Sidewalk, per square foot, § 0.17 Curb, per lineal foot, \$ 0.49 Six-inch water main, with all appurtenances, laid, per lineal foot, \$ 1.35 Water services, EACH, \$ 16.00 Fire hydrants, with connection to main, EACH, \$ 135.00 Eighteen-inch concrete pipe culvert, laid, per lineal foot, \$ 2.25 10' type A2 curb inlets, EACH, \$ 75.00 CONSTRUCTION OF CURB outlet, complete for the sum of \$ 100.00 The City Clerk of said City is hereby directed to cause a notice of this award to

be published twice in the Evening Tribune, a daily newspaper published and circulated in said City, and hereby designated for that purpose by said Common Council.

Passed and adopted by the said Common Council of the said City of San Diego, California, this 27th day ofFebruary, 1928, by the following vote, to-wit: AYES-Councilmen Bruschi, Dowell, Maire and McMullen NOES-None

ABSENT-Councilman Seifert

HARRY C. CLARK

President of the Common Council of the City of San Diego, California. I HEREBY CERTIFY that the above and foregoing Resolution of Award was passed by the Common Council of the said City of San Diego, at the time and by the vote above stated. ALLEN H. WRIGHT City Clerk of the City of San Diego. California. and Ex-Officio

(SEAL)

4hb

City Clerk of the City of San Diego, California, and Ex-Officio Clerk of the Common Council of the City of San Diego. By CLARK M. FOOTE, JR.,

Deputy.

# RESOLUTION OF AWARD NO. 44618

FILBERT STREET, THOR STREET, VESTA STREET AND WODEN STREET. RESOLVED, that the Common Council of the City of San Diego, California, having in open session on the 20th day of February, 1928, opened, examined and publicly declared all sealed proposals or bids for the following work to be done and improvement to be made in said City, to-wit: All the Street work and improvement described in Resolution of Intention No. 43851

All the Street work and improvement described in Resolution of Intention No. 43851 adopted by the Common Council, December 12, 1927, and on file in the Office of the City Clerk of said City, for the grading and otherwise improving of FILBERT STREET, THOR STREET, VESTA STREET and WODEN STREET, in said City, within the limits and as particularly described in said Resolution of Intention.

For a particular description of the work reference is hereby made to said Resolution of Intention.

The costs and expenses of said work and improvement are to be assessed upon the district which is more particularly described in said Resolution of Intention.

The said Common Council determined that serial bonds extending over a period of nine years from the second day of January next succeeding the fifteenth day of the next November following their date, bearing interest at the rate of seven per cent. per annum, shall be issued to represent assessments of twenty-five dollars or more for the expenses of said work and improvement, as provided by the Improvement Act of 1911, and amendments thereto.

For further particulars, reference is hereby made to said Resolution of Intention. Said Common Council hereby rejects all of said proposals or bids, except the next herein mentioned, andhereby awards the contract for said work or improvement to the lowest, regular, responsible bidder, to-wit: TO OLOF NELSON at the prices named in his bid, for said work, on file in the Office of the Clerk of said City of San Diego, to-wit:

Excavation, per cubic yard, \$ 0.39 Embankment, per cubic yard, \$ 0.01 Sidewalk, per square foot, \$ 0.165 Curb, per lineal foot, \$ 0.50

Two-inch water main, with all appurtenances, laid, per lineal foot, \$ 1.10 Six-inch water main, with all appurtenances, laid, per lineal foot, \$ 1.40 Fire hydrants, with connection to main, EACH, \$ 140.00 Guard fence, installed, per lineal foot, \$ 1.50

Type B2 curb inlets, EACH, \$ 85.00

Eighteen-inch corrugated ir on pipe culvert, laid, per lineal foot, \$ 2.50 The City Clerk of said City is hereby directed to cause a notice of this award to be published twice in the EveningTribune, a daily newspaper published and circulated in said City, and hereby designated for thatpurpose by said Common Council.

Passed and adopted by the said Common Council of the said City of San Diego, California, this 27th day of February, 1928, by the following vote, to-wit: AYES-Councilmen Bruschi, Dowell, Maire and McMullen NOES-None

ABSENT-Councilman Seifert

# HARRY C. CLARK

President of the Common Council of the City of San Diego, California. I HEREBY CERTIFY that the above and foregoing Resolution of Award was passed by the Common Council of the said City of San Diego, at the time and by the vote above stated. ALLEN H. WRIGHT

(SEAL)

City Clerk of the City of San Diego, California, and Ex-Officio Clerk of the Common Council of the City of San Diego. By CLARK M. FOOTE, JR.,

Deputy.

6

# RESOLUTION OF AWARD NO. 44619

SANITARY SEWER SYSTEM IN PORTIONS OF MIDDLETOWN, OLD SAN DIEGO, UNIVERSITY HEIGHTS AND MISSION VALLEY DIS-TRICTS.

RESOLVED, that the Common Council of the City of San Diego, California, having in open session on the 20th day of February, 1928, opened, examined and publicly declared all sealed proposals or bids for the following work to be done and improvement to be made in said City, to-wit:

All the improvement described in Resolution of Intention No. 43964 adopted by the Common Council, December 27, 1927, and on file in the Office of the City Clerk of said City, for the construction and installation of a SANITARY SEWER SYSTEM IN PORTIONS OF MIDDLETOWN; OLD SAN DIEGO, UNIVERSITY HEIGHTS AND MISSION VALLEY DISTRICTS, in said City, within the limits and as particularly described in said Resolution of Intention.

For a particular description of the work reference is hereby made to said Resolution of Intention.

The costs and expenses of said work and improvement are to be assessed upon the district which is more particularly described in said Resolution of Intention.

The said Common Council determined that serial bonds extending over a period of nine years from the second day of January next succeeding the fifteenth day of the next November following their date, bearing interest at the rate of seven per cent. per annum, shall be issued to represent assessments of twenty-five dollars or more for the expenses of said work and improvement, as provided by the Improvement Act of 1911, and amendments thereto.

For further particulars, reference is hereby made to said Resolution of Intention.

Said Common Council hereby rejects all of said proposals or bids, except the next herein mentioned, and hereby awards the contract for said work or improvement to the lowest, regular, responsible bidder, to-wit: To R. E. HAZARD CONTRACTING CO. at the prices named in its bid, for said work, on file in the Office of the Clerk of said City of San Diego, to-wit: Six-inch concrete sewer pipe, laid, per lineal foot, \$ 1.26 Eight-inch concrete sewer pipe, laid, per lineal foot, \$ 1.36 Ten-inch concrete sewer pipe, laid, per lineal foot, \$ 1.54 Twelve-inch concr. sewer pipe, laid, per lin. foot, \$ 1.72 Fourteen-inch concr. sewer pipe, laid, per lin. foot, § 2.00 Sixteen-inch concr. sewer pipe, laid, per lin. foot, \$ 2.30 Six-inch C. I. pipe, laid, per lineal foot, \$ 1.23 Eight-inch C. I. pipe, laid, per lineal foot, \$ 1.83 Twelve-inch C.I.pipe, laid, per lineal foot, \$ 2.60 Fourteen-inch C.I. pipe, laid, per lineal foot, \$ 3.36 Sixteen-inch C.I. pipe, laid, per lineal foot, \$ 4.00 Manholes, EACH, \$ 87.50 Dropmanholes, EACH, \$ 98.00 Shallow manholes, ÉACH, \$ 54.00 Dead ends, EACH, \$ 9.80 Special shallow manholes, EACH, \$ 43.40 Double dropmanholes, EACH, \$ 105.00 Concrete piers, installed, per cubic yard of concrete \$ 70.00 The City Clerk of said City is hereby directed to cause a notice of this award to be published twice in the Evening Tribune, a daily newspaper published and circulated in said City, and hereby designated for that purpose by said Common Council. Passed and adopted by the said Common Council of the said City of San Diego, California, this 27th day of February, 1928, by the following vote, to-wit: AYES-Councilmen Bruschi, Dowell, Maire and McMullen NOES-None ABSENT-Councilman Seifert HARRY C. CLARK Presidentof the Common Council of the City of San Diego, California. I HEREBY CERTIFY that the above and foregoing Resolution of Award was passed by the Common Council of the said City of San Diego, at the time and by the vote above stated. ALLEN H. WRIGHT City Clerk of the City of San Diego, California, and Ez-Officio Clerk of the Common Council of the City of San Diego. (SEAL) By CLARK M. FOOTE, Jr., Deputy. RESOLUTION OF AWARD NO. 44620 AUBURN DRIVE RESOLVED, that the Common Council of the City of San Diego, California, having in open session on the 20th day of February, 1928, opened, examined and publicly declared all sealed proposals or bids for the following work to be done and improvement to be made in said City, to-wit: All the Street work and improvement described in Resolution of Intention No.43915 adopted by the Common Council, December 19, 1927, and on file in the Office of the City Clerk of said City, for the paving and otherwise improving of AUBURN DRIVE, in said City, within the limits and as particularly described in said Resolution of Intention. For a particular description of the work reference is hereby made to said Resolution of Intention. The costs and expenses of said work and improvement are to be assessed upon the district which is more particularly described in said Resolution of Intention. The said Common Council determined that sevial bonds extending over a period of nine years from the second day of January next succeeding the fifteenth day of the next November following their date, bearing interest at the rate of seven per cent. per annum, shall be issued to represent assessments of twenty-five dollars or more for the expenses of said work and improvement, as provided by the Improvement Act of 1911, and amendments thereto. For further particulars, reference is hereby made to said Resolution of Intention. Said Common Council hereby rejects all of said proposals or bids, except the next herein mentioned, and hereby awards the contract for said work or improvement to the lowest,

work, on file in the office of theClerk of said City of San Diego, to Pwit: Pavement, per square foot, \$ 0.18 \$ 0.17 Sidewalk, per square foot,

Four-inch sewer laterals, EACH, \$ 20.00 Six-inch sewer laterals, EACH, \$ 24.00 Six-inch sewer main, laid, per lineal foot, \$ 1.50 Dead ends, EACH, \$ 15.00 Manholes, EACH, \$ 125.00 Six-inch water main with all appurtenances, laid, per lineal foot, \$ 1.40 Water services, EACH, \$ 23.00 Fire hydrants with connection to main, EACH, \$ 125.00 The City Clerk of said City is hereby directed to cause a notice of this award to be published twice in the Evening Tribune, a daily newspaper published and circulated in said City, and hereby designated for that purpose by said Common Council. Passed and adopted by the said Common Council of the said City of San Diego, California, this 27th day of February, 1928, by the following vote, to-wit: AYES-Councilmen Bruschi, Dowell, Maire and McMullen NOES-None ABSENT-Councilman Seifert HARRY C. CLARK President of the Common Council of the City of San Diego, California. I HEREBY CERTIFY that the above and foregoing Resolution of Award was passed by the Common Council of the said City of San Diego, at the time and by the vote above stated. ALLEN H. WRIGHT City Clerk of the City of San Diego, California, and Ex-Officio Clerk of the Common Council of the City of San Diego. (SEAL) By CLARK M. FOOTE, JR., Deputy.

regular, responsible bidder, to-wit: To O. H. HARRIS at the prices named in his bid, for said

#### OPDEDIMO. WORK MO 44601

58

RESOLUTION ORDERING WORK NO. 44621
ALLEY IN BLOCK 117, UNIVERSITY HEIGHTS.
RESOLVED, by the Common Council of the City of San Diego, California, that the
public interest and convenience require the work hereinafter described to be done, and there fore the said Common Council hereby orders the following work to be done and improvement to
be made in said City, to-wit:
All the Street work described in Resolution of Intention No. 44304 adopted by the
Common Council, January 24, 1928, and on file in the Office of the City Clerk of said City,
for the grading and paving of the ALLEY IN BLOCK 117, UNIVERSITY HEIGHTS, in said City, with
in the limits and as particularly described in said Resolution of Intention.
For a particular description of the work reference is hereby made to said
Resolution of Intention.
The costs and expenses of said work and improvement are to be assessed upon the
district which is more particularly described in said Resolution of Intention. The said Common Council determined that serial bonds extending over a period of
nine years from the second day of January next succeeding the fifteenth day of the next
November following their date, bearing interest at the rate of seven per cent. per annum,
shall be issued to representassessments of twenty-five dollars or more for the expenses of
said work and improvement, as provided by the Improvement Act of 1911, and amendments thereto.
For further particulars, reference is hereby made to said Resolution of Intention.
The City Clerk of said City is hereby directed to post conspicuously for five (5)
days, on or near the Council chamber door of the said Common Council, in the manner and form
required by law, a notice with specifications inviting sealed proposals or bids for doing the
work ordered; and said Clerk is hereby directed to publish twice in the Evening Tribune, a daily newspaper published and circulated in said City, and hereby designated for that purpose
by said Common Council a notice inviting such proposals for doing the said work, and referr-
ing to the specifications posted or on file.
Passed and adopted by the Common Council of the said City of San Diego, California,
this 27th day of February, 1928, by the following vote, to-wit:
AYES-Councilmen Bruschi, Dowell, Maire and McMullen
NOES-None
ABSENT-Councilman Seifert HARRY C. CLARK
President of the Common Council of the City of San Diego, California
I HEREBY CERTIFY that the above and foregoing Resolution Ordering Work was passed
by the Common Council of the said City of San Diego, at the time and by the vote above stated.
ALLEN H. WRIGHT
City Clerk of the City of San Diego, California, and Ex-Officio
(SEAL) Clerk of the Common Council of the City of San Diego. By CLARK M. FOOTE, JR.,
Deputy.
Dopady
REBOLUTION ORDERING WORK NO. 44622
ALLEY IN BLOCK 12, CITY HEIGHTS ANNEX NO. 2, MYRTLE
AVENUE AND THORN STREET. RESOLVED, by the Common Council of the City of San Diego, California, that the pub-
lic interest and convenience require the work hereinafter described to be done, and therefore
the said Common Council hereby orders the following work to be done and improvement to be
made in said City, to-wit: -
All the Street work and improvement described in Resolution of Intention No. 44305
adopted by the Common Council, January 24, 1928, and on file in the Office of the City Clerk
of said City, for the grading, paving and otherwise improving of the ALLEY IN BLOCK 12, CITY
HEIGHTS ANNEX NO. 2, MYRTLE AVENUE and THORN STREET, in said City, within the limits and as particularly described in said Resolution of Intention.
For a particular description of the work reference is hereby made to said
Resolution of Intention.
The costs and expenses of said work and improvement are to be assessed upon the
district which is more particularly described in said Resolution of Intention.
The said Common Council determined that serial bonds extending over a period of
nine years from the second day of January next succeeding the fifteenth day of the next
November following their date, bearing interest at the rate of seven per cent. per annum, shall be issued to represent assessments of twenty-five dollars or more for the expenses
of said work and improvement, as provided by the Improvement Act of 1911, and amendments
thereto.
For further particulars, reference is hereby made to said Resolution of Intention.
The City Clerk of saidCity is hereby directed to post conspicuously for five (5)
days, on or near the Council chamber door of the said Common Council, in the manner and form
required by law a notice with specifications inviting sealed proposals or bids for doing the

required by law, a notice with specifications inviting sealed proposals or bids for doing the work ordered; and said Clerk is hereby directed to publish twice in the Evening Tribune, a daily newspaper published and circulated in said City, and hereby designated for that purpose by said Common Council a notice inviting such proposals for doing the said work, and referring to the specifications posted or on file. Passed and adopted by the Common Council of the said City of San Diego, California, this 27th day of February, 1928, by the following vote, to-wit: AYES-Councilmen Bruschi, Dowell, Maire and McMullen NOES-None ABSENT-Councilman Seifert HARRY C. CLARK President of the Common Council of the City of San Diego, California. I HEREBY CERTIFY that the above and foregoing Resolution Ordering Work was passed by the Common Council of the said City of San Diego, at the time and by the vote above stated. ALLEN H. WRIGHT City Clerk of the City of San Diego, California, and Ex-Officio (SEAL) Clerk of the Common Council of the City of San Diego. By CLARK M. FOOTE, JR., Deputy. ÷ RESOLUTION ORDERING WORK NO. 44623

#### 17TH STREET.

RESOLVED, by the Common Council of the City of San Diego, California, that the public interest and conveniencr require the work hereinafter described to be done, and therefore the said Common Council hereby orders the following work to be done and improvement to be made in said City, to-wit:

All the Street work and improvement described in Resolution of Intention No. 44306 adopted by the Common Council, January 24, 1928, and on file in the Office of the City Clerk of said City, for the paving and otherwise improving of 17TH STREET, in said City, within the limits and as particularly described in said Resolution of Intention.

For a particular description of the work reference is hereby made to said Resolution of Intention.

The costs and expenses of said work and improvement are to be assessed upon the district which is more particularly described in said Resolution of Intention.

The said Common Council determined that serial bonds extending over a period of nine years from the second day of January next succeeding the fifteenth day of the next November following their date, bearing interest at the rate of seven per cent. per annum, shall be issued to represent assessments of twenty-five dollars or more for the expenses of said work and improvement, as provided by the Improvement Act of 1911, and amendments thereto.

For further particulars, reference is hereby made to said Resolution of Intention. The City Clerk of said City is hereby directed to post conspicuously for five (5) days, on or near the Council chamber door of the said Common Council, in the manner and form required by law, a notice with specifications inviting sealed proposals or bids for doing the work ordered; and said Clerk is hereby directed to publish twice in the Evening Tribune, a daily newspaper published and circulated in said City, and hereby designated for that purpose by said Common Council a notice inviting such proposals for doing the said work, and referring to the specifications posted or on file.

Passed and adopted by the Common Council of the said City of San Diego, California, this 27th day of February, 1928, by the following vote, to-wit: AYES-Councilmen Bruschi, Dowell, Maire, and McMullen NOES-None . .

ABSENT=Councilman Seifert

HARRY C. CLARK President of the Common Council of the City of San Diego, California. I HEREBY CERTIFY that the above and foregoing Resolution Ordering Work was passed by the Common Council of the said City of San Diego, at the time and by the vote above stated. ALLEN H. WRIGHT

City Clerk of the City of San Diego, California, and Ex-Officio Clerk of the Common Council of the City of San Diego.

459

Deputy.

(SEAL)

By CLARK M. FOOTE, JR.,

# RESOLUTION ORDERING WORK NO. 44624 COPELAND AVENUE.

RESOLVED, by the Common Council of the City of San Diego, California, that the public interest and conveniencr require the work hereinafter described to be done, and therefore the said Common Council hereby orders the following work to be done and improvement to be made in said City, to-wit:

All the Street work described in Resolution of Intention No. 44307 adopted by the Common Council, January 24, 1928, and on file in the Office of the City Clerk of said City, for the paving and sidewalking of COPELAND AVENUE, in said City, within the limits and as particularly described in said Resolution of Intention.

For a particular description of the work reference is hereby made to said Resolution of Intention.

The costs and expenses of said work and improvement are to be assessed upon the district which is more particularly described in said Resolution of Intention.

The said Common Council determined that serial bonds extending over a period of nine years from the second day of January next succeeding the fifteenth day of the next November following their date, bearing interest at the rate of seven per cent, per annum, shall be issued to represent assessments of twenty-five dollars or more for the expenses of said work and improvement, as provided by the Improvement Act of 1911, and amendments ... thereto.

For furtherparticulars, reference is hereby made to said Resolution of Intention.

The City Clerk of said City is hereby directed to post conspicuously for five (5) days, on or near the Council chamber door of the said Common Council, in the manner and form required by law, a notice with specifications inviting sealed proposals or bids for doing the work ordered; and said Clerk is hereby directed to publish twice in The Evening Tribune, a daily newspaper published and circulated in said City, and hereby designated for that purpose by said Common Council a notice inviting such proposals for doing the said work, and referring to thespecifications posted or on file.

Passed and adopted by the Common Council of the said City of San Diego, California, this 27th day of February, 1928, by the following vote, to-wit: AYES-Councilmen Bruschi, Dowell, Maire and McMullen NOES-None ABSENT-Councilman Seifert HARRY C. CLARK President of the Common Council of the City of San Diego, California. I HEREBY CERTIFY that the above and foregoing Resolution Ordering Work was passed by the Common Council of the said City of San Diego, at the time and by the vote above stated. ALLEN H. WRIGHT City Clerk of the City of San Diego, California, and Ex-Officio (SEAL) Clerk of the Common Council of the City of San Diego. By CLARK M. FOOTE, JR., Deputy. **RESOLUTION ORDERING WORK NO. 44625** 

ARIZONA STREET.

RESOLVED, by the Common Council of the City of San Diego, California, that the public interest and convenience require the work hereinafter described to be done, and therefore the said Common Council hereby orders the following work to be done and improvement to be made in said City, to-wit:

All the Street work and improvement described in Resolution of Intention No. 44308 adopted by the Common Council January 24, 1928, and on file in the Office of the City Clerk of said City, for the paving and otherwise improving of ARIZONA STREET, in said City, within the limits and as particularly described in said Resolution of Intention.

For a particular description of the work reference is hereby made to said Resolution of Intention.

The costs and expenses of said work and improvement are to be assessed upon the district which is more particularly described in said Resolution of Intention.

The said Common Council determined that serial bonds extending over a period of nine years from the second day of January next succeeding the fifteenth day of the next November following their date, bearing interest at the rate of seven per cent. per annum, shall be issued to represent assessments of twenty-five dollars or more for the expenses of said work and improvement, as provided by the Improvement Act of 1911, and amendments thereto.

For further particulars, reference is hereby made to said Resolution of Intention. The City Clerk of said City is hereby directed to post conspicuously for five (5) days, on or near the Council Chamber door of the said Common Council, in the manner and form required by law, a notice with specifications inviting sealed proposals or bids for doing the work ordered; and said Clerk is hereby directed to publish twice in The Evening Tribune, a daily newspaper published and circulated in said City, and hereby designated for that purpose by said Common Council a notice inviting such proposals for doing the said work, and referring to the specifications posted or on file.

Passed and adopted by the Common Council of the said City of San Diego, California, this 27th day of February, 1928, by the following vote, to-wit: AYES-Councilmen Bruschi, Dowell, Msire and McMullen NOES-None

ABSENT-Councilman Seifert

(SEAL)

460

HARRY C. CLARK

President of the Common Council of the City of San Diego, California. I HEREBY CERTIFY that the above and foregoing Resolution Ordering Work was passed by the Common Council of the said City of San Diego, at the time and by the vote above stated. ALLEN H. WRIGHT

> City Clerk of the City of San Diego, California, and Ex-Officio Clerk of the Common Council of the City of San Diego.

By CLARK M. FOOTE, JR.,

Deputy.

# RESOLUTION OF INTENTION NO. 44626 ALLEY IN BLOCK 54, PARK VILLAS.

RESOLVED, that it is the intention of the Common Council of the City of San Diego, California, to order the following work to be done and improvement to be made in said City, to-wit:

That the ALLEY IN BLOCK 54, PARK VILLAS, in said City, between the south line of Myrtle Avenue and the north line of Upas Street, be graded, and paved with a Portland cement concrete pavement, and that cement concrete sewer laterals and appurtenances be constructed therein.

All of the said work hereinbefore generally described shall be constructed in the manner, at the locations, within the limits, of the materials, and of the dimensions as shown upon and in accordance with the plans, profiles, drawings, typical cross-sections and specifications therefor contained in Document No. 218927, on file in the Office of the City Clerk of said City, and copies of which are on file in the Office of the City Engineer of said City, and by this reference thereto all said plans, profiles, drawings, typical cross-sections and specifications are made a part hereof.

The said Common Council hereby determines and declares that serial bonds shall be issued to represent each assessment of twenty-five dollars or more remaining unpaid after the full expiration of thirty days from the date of the warrant, to represent the expenses of said work and improvement. Said serial bonds shall extend over a period of nine years from the second day of January next succeeding the fifteenth day of the next November following their date, and an even annual proportion of the principals sum thereof shall be payable by coupon on the second day of January every year after the fifteenth day of the next November following their date until the whole is paid. Said bonds shall bear interest at the rate of seven per cent. per annum, interest payable semi-annually by coupon, on all sums unpaid until the whole of said principal and interest are paid. Said bonds shall be issued and the principal and interest thereof shall be paid under and in pursuance of the Improvement Act of 1911, and amendments.

That the contemplated work and improvement hereinbefore mentioned is in the opinion of said Common Council of more than local and ordinary public benefit, and the expenses of such work and improvement are made chargeable upon the district hereinafter described, and said Common Council does hereby declare said district to be the district benefited by said work and improvement, and to be assessed to pay the costs and expenses thereof. Said district is described as follows, to-wit: All that real property in the said City of San Diego included within the exterior boundary lines of said district, as shown upon that certain plat No. 1185, indicating the exterior boundary lines of such district, which plat, approved by the Common Council, is on file in the Office of the City Engineer of said City; excepting therefrom all public streets, roads, alleys, avenues and highways. Reference is hereby made to said plat for a particular description of such district. NOTICE IS HEREBY GIVEN, that on Monday, the 26th day of March, 1928, at 10:00 o'clock A.M., in the Council Chamber of the City Hall of said The City of San Diego, any and all persons having any objections to the proposed work or improvement may appear before said Common Council and show cause why said proposed improvement should not be carried out in accordance with this Resolution.

That the Clerk of said City be, and he is hereby directed to cause this Resolution of Intention to be published twice in the Evening Tribune, a daily newspaper published and circulated in said City, andhereby designated for that purpose by the Common Council.

That the Street Superintendent of said City shall, after the adoption of this Resolution of Intention, cause to be conspicuously posted along the line of said contemplated work or improvement, at not more than three hundred feet in distance apart, but not less than three in all, notices of the passage of this Resolution of Intention, and when the work to be done is only upon an entire crossing or intersection, or any part thereof, he shall cause such notices to be conspicuously posted in front of each quarter block or irregular block liable to be assessed, and when the work is chargeable upon a district, he shall cause such notices to be conspicuously posted upon all open streets within such district at not more than three hundred feet in distance apart on each Street so posted; all in the time, form and manner required by law; and thereupon said Superintendent of Streets shall cause to be filed in the Office of the City Clerk of said City, an affidavit showing the posting of said notices of improvement.

The Common Council does not deem it advisable that the Clerk mail copies of the Notice of Improvement to owners or reputed owners, and he is not required to mail the same.

All of the herein proposed work shall be done in pursuance of an Act of the Legislature of the State of California, designated as the "Improvement Act of 1911," approved April 7, 1911, and amendments thereto.

Passed and adopted by the said Common Council of the said City of San Diego, California, this 27th day of February, 1928, by the following vote, to-wit: AYES-Councilmen Bruschi, Dowell, Maire and McMullen NOES-None

ABSENT-Councilman Seifert

President of the Common Council of the City of San Diego, California. I HEREBY CERTIFY that the above and foregoing Resolution of Intention was passed by the Common Council of the said City of San Diego, at the time and by the vote above stated. ALLEN H. WRIGHT

> City Clerk of the City of San Diego, California, and Ex-Officio Clerk of the Common Council of the City of San Diego. By CLARK M. FOOTE, JR.,

HARRY C. CLARK

Deputy.

(SEAL)

# RESOLUTION OF INTENTION NO. 44627 CATALINA BOULEVARD, ORCHARD AVENUE, DEL MONTE AVENUE AND SANTA CRUZ AVENUE.

RESOLVED, that it is the intention of the Common Council of the City of San Diego, California, to order the following work to be done and improvement to be made in said City, to-wit:

said City, to-wit: That portions of CATALINA BOULEVARD, in said City, between the northwesterly production of thenortheasterly line of Lot 24, Block 6, Loma Alta No. 1, and the northeasterly line of Point Loma Avenue produced northwesterly, be graded, and paved with a two-inch asphalt concrete wearing surface laid upon a six-inch Portland cement concrete base, with paint binder, and that cement concrete curbs, cement concrete sidewalks, cement concrete sewer main, connections, fittings and appurtenances, cement concrete manholes; connections, fittings and appurtenances, cement concrete sewer laterals and appurtenances, cement concrete curb inlet and appurtenances, cement concrete culvert, connections, fittings and appurtenances, cement concrete water chute, connections, fittings and appurtenances, cast iron water main, connections, fittings and appurtenances, cast iron gate valves, valve boxes and covers, cast iron fire hydrants, connections, fittings and appurtenances, copper water service connections and appurtenances, and wire link highway guard fence be constructed therein; also, as a part of said work, the surfacing of portions of the existing pavement with a two-inch asphalt concrete wearing surface, within the above described limits;

That the said work hereinabove described on CATALINA BOULEVARD, between a line drawn from a point on the southeasterly line of Catalina Boulevard distant 170.28 feet southwesterly from the southwesterly line of Pescadero Avenue to a point on the northwesterly line of Catalina Boulevard distant 190.84 feet southwesterly from the northwesterly production of the southwesterly line of Pescadero Avenue and the northwesterly production of the northeasterly line of Point Loma Avenue, shall be done to the modified grade shown and indicated upon the plans and profiles on file in the Office of the City Clerk of said City, and hereinafter referred to; and reference is hereby made to said plans and profiles for the description of the grade at which the work is to be done.

That cement concrete curbs and cement concrete sidewalks be constructed in portions of ORCHARD AVENUE, in said City, between the northwesterly line of Catalina Boulevard and and the southwesterly production of the southeasterly line of Block A, Catalina Manor;

That portions of DEL MONTE AVENUE, in said City, between the northwesterly line of Catalina Boulevard and the southwesterly production of the northwesterly line of Block I, Catalina Manor, be graded, and that cement concrete sidewalks and cement concrete curbs be constructed therein;

That portions of SANTA CRUZ AVENUE, in said City, between a line drawn parallel to and distant 45 feet northwesterly from the northwesterly line of Catalina Boulevard and a line drawn parallel to and distant 45 feet southeasterly from the southeasterly line of Catalina Boulevard, be graded, and that cement concrete sidewalks and cement concrete curbs be constructed therein.

All of the said work hereinbefore generally described shall be constructed in the manner, at the locations, within the limits, of the materials, and of the dimensions as shown upon and in accordance with the plans, profiles, drawings, typical cross-sections and specifications therefor contained in Document No. 218937, on file in the Office of the City Clerk of said City, and copies of which are on file in the Office of the City Engineer of said City, and by this reference thereto all said plans, profiles, drawings, typical cross-sections and specifications are made a part hereof.

The said Common Council hereby determines and declares that serial bonds shall be issued to represent each assessmentof twenty-five dollars or more remaining unpaid after the full expiration of thirty days from the date of the warrant, to represent the expenses of said work and improvement. Said serial bonds shall extend over a period of nine years from the second day of January next succeeding the fifteenth day of the next November following their date, and an even annual proportion of the principal sum thereof shall be payable by coupon on the second day of January every year after the fifteenth day of the next November following their date until the whole is paid. Said bonds shall bear interest at the rate of seven per cent. per annum, interest payable semi-annually by coupon, on all sums unpaid until the whole of said principal and interest are paid. Said bonds shall be issued and the principal and interest thereof shall be paid under and in pursuance of the Improvement Act of 1911, and amendments thereto. That the contemplated work and improvement hereinbefore mentioned is in the opinion of said Common Council of more than local and ordinary public benefit, and the expenses of such work and improvement are made chargeable upon the district hereinafter described, and said Common Council does hereby declare said district to be the district benefited by said work and improvement, and to be assessed to pay the costs and expenses thereof. Said district is described as follows, to-wit: All that real property in the said City of San Diego included within the exterior boundary lines of said district, as shown upon that certain plat No. 1110, indicating the exterior boundary lines of such district, which plat, approved by the Common Council, is on file in the office of the City Engineer of said City; excepting therefrom all public streets, roads, alleys, avenues and highways. Reference is hereby made to said plat for a particular description of such district. NOTICE IS HEREBY GIVEN, that on Monday, the 26th day of March, 1928, at 10:00 o'clock A.M., in the Council Chamber of the City Hall of said The City of San Diego, any and all persons having any objections to the proposed work or improvement, or to the modified grade to which said work is to be done, may appear before said Common Council and show ( cause why said proposed improvementshould not be carried out in accordance with this Resolution.

That the Clerk of said City, be, and he is hereby directed to cause this Resolution of Intention to be published twice in the Evening Tribune, a daily newspaper published and circulated in said City, and hereby designated for that purpose by the Common Council. That the Street Superintendent of said City shall, after the adoption of this Resolution of Intention cause to be conspicuously posted along the line of said contemplated work or improvement, at not more than three hundred feet in distance apart, but not less than three in all, notices of the passage of this Resolution of Intention, and when the work to be done is only upon an entire crossing or intersection, or any part thereof, he shall cause such notices to be conspicuously posted in front of each quarter block or irregular block liable to be assessed, and when the work is chargeable upon a district, he shall cause such notices to be conspicuously posted upon all open. Streets within such district at not more than three hundred feet in distance apart on each Street so posted; all in the time, form and manner required by law; and thereupon said Superintendent of Streets shall cause to be filed in the Office of the City Clerk of said City, and affidavit showing the posting of said notices of improvement.

The Common Council does not deem it advisable that the Clerk mail copies of the notice of improvement to owners or reputed owners, and he is not required to mail the same, All of the herein proposed work shall be done in pursuance of an Act of the Legis-

lature of the State of California, designated as the "Improvement Act of 1911", approved April 7, 1911, and amendments thereto.

Passed and adopted by the said Common Council of the said City of San Diego, California, this 27th day of February, 1928, by the following vote, to-wit: AYES-Councilmen Bruschi, Dowell, Maire and McMullen NOES-None

ABSENT-Councilman Seifert

HARRY C. CLARK

President of the Common Council of the City of San Diego, California. I HEREBY CERTIFY that the above and foregoing Resolution of Intention was passed by the Common Council of the said City of San Diego, at the time and by the vote above stated. ALLEN H. WRIGHT

(SEAL)

City Clerk of the City of San Diego, California, and Ex-Officio Clerk of the Common Council of the City of San Diego. By CLARK M. FOOTE, JR.,

Deputy.

RESOLUTION OF INTENTION NO. 44628

ALLEY IN BLOCK 189, UNIVERSITY HEIGHTS. RESOLVED, that it is the intention of the Common Council of the City of San Diego, California, to order the following work to be done and improvement to be made in said City, to-wit:

That the ALLEY IN BLOCK 189, UNIVERSITY HEIGHTS, in said City, between the southwesterly line of Blaine Avenue and the easterly line of Richmond Street, be graded, and paved with a Portland cement concrete pavement.

All of the said work hereinbefore generally described shall be constructed in the manner, at thelocations, within thelimits, of the materials, and of the dimensions as shown upon and in accordance with the plans, profiles, drawings, typical cross-sections and specifications therefor contained in Document No. 218936, on file in the Office of the City Clerk of said City, and copies of which are on file in the Office of the City Engineer of said City, and by this reference thereto all said plans, profiles, drawings, typical cross-sections and specifications are made a part hereof.

The said Common Council hereby determines and declares that serial bonds shall be issued to represent each assessment of twenty-five dollars or more remaining unpaid after the full expiration of thirty days from the date of the warrant, to represent the expenses of said work and improvement. Said serial bonds shall extend over a period of nine years from the second day of January next succeeding the fifteenth day of the next November following their date, and an even annual proportion of the principal sum thereof shall be payable by coupon on the second day of January every year after the fifteenth day of the next November following their date until the whole is paid. Said bonds shall bear interest at the rate of seven per cent. per annum, interest payable semi-annually by coupon, on all sums unpaid until the whole of said principal and interest are paid. Said bonds shall be issued and the principal and interest thereof shall be paid under and in pursuance of the Improvement Act of 1911, and amendments thereto.

That the contemplated work and improvement hereinbefore mentioned is in the opinion of said Common Council of more than local and ordinary public benefit, and the expenses of such work and improvement aremade chargeable upon the district hereinafter described, and said Common Council does hereby declare said district to be the district benefited by said work and improvement, and to be assessed to pay the costs and expenses thereof. Said district is described as follows, to-wit: All that real property in the said City of San Diego included within the exterior boundary lines of said district, as shown upon that certain plat No. 1213, indicating the exterior boundary lines of such district, which plat, approved by the Common Council, is on file in the Office of the City Engineer of said City; excepting therefrom all public Streets, roads, alleys, avenues and highways. Reference is hereby made to said plat for a particular description of such district. NOTICE IS HEREBY GIVEN, that on Monday, the 26th day of March, 1928, at 10:00

NOTICE IS HEREBY GIVEN, that on Monday, the 26th day of March, 1928, at 10:00 o'clock A.M., in the Council Chamber of the City Hall of said The City of San Diego, any and all persons having any objections to the proposed work or improvement may appear before said Common Council and show cause why said proposed improvement should not be carried out in accordance with this Resolution.

That the Clerk of said City be, and he is hereby directed to cause this resolution of intention to be published twice in the Evening Tribune, a daily newspaper published and circulated in said City, and hereby designated for that purpose by the Common Council.

That the Street Superintendent of said City shall, after the adoption of this Resolution of Intention, cause to be conspicuously posted along the line of said contemplated work or improvement, at not more than three hundred feet in distance apart, but not less than three in all, notices of the passage of this Resolution of Intention, and when the work to be doneisonly upon an entire crossing or intersection, or any part thereof, he shall cause such notices to be conspicuously posted in front of each quarter block or irregular block liable to be assessed, and when the work is chargeable upon a district, he shall cause such notices to be conspicuously posted upon all open Streets within such district at not more than three hundred feet in distance apart on each Street so posted; all in the time, form and manner required by law; and thereupon said Superintendent of Streets shall cause to be filed in the Office of the City Clerk of said City, an affidavit showing the posting of said notices of improvement.

The Common Council does not deem it advisable that the Clerk mail copies of the Notice of Improvement to owners or reputed owners, and he is not required to mail the same.

All of theherein proposed work shall be done in pursuance of an Act of the Legislature of the State of California, designated as the "Improvement Act of 1911," approved April 7, 1911, and amendments thereto.

Passed and adopted by the said Common Council of the said City of San Diego, California, this 27th day ofFebruary, 1928, by the following vote, to-wit: AYES-Councilmen Bruschi, Dowell, Maire and McMullen NOES-None ABSENT-Councilman Seifert

HARRY C. CLARK Fresident of the Common Council of the City of San Diego, California. I HEREBY CERTIFY that the above and foregoing Resolution of Intention was passed by the Common Council of the said City of San Diego, at the time and by the vote above stated. ALLEN H. WRIGHT

City Clerk of the City of San Diego, California, and Ex-Officio Clerk of the Common Council of the City of San Diego. By CLARK M. FOOTE; JR.,

Deputy.

(SEAL)

:

# RESOLUTION OF INTENTION NO. 44629

EVERETT AVENUE, EVANS STREET AND 28TH STREET.

RESOLVED, that it is the intention of the Common Council of the City of San Diego, California, to order the following work to be done and improvement to be made in said City, to-wit:

That portions of EVERETT AVENUE, in said City, between the west line of 28th Street and the southeasterly line of Evans Street, be graded, and paved with a two-inch asphalt concrete wearing surface laid upon a four-inch asphalt concrete base, and that cement concrete curbs, cement concrete sidewalks, cast iron water main, connections, fittings and appurtenances, cast iron gate valves, valve boxes and covers, and copper water service connections and appurtenances be constructed therein;

That the said work hereinabove described on EVERETT AVENUE, between the southeasterly line of Evans Street and the west line of 28th Street, shall be done to the modified grade shown and indicated upon the plans and profiles on file in the Office of the City Clerk of said City, and hereinafter referred to; and reference is hereby made to said plans and profiles for the description of the grade at which the work is to be done.

That a cast iron water main, connections, fittings and appurtenances, cast iron gate valve, valve box and cover, cement concrete curbs and cement concrete sidewalks be constructed in portions of EVANS STREET, in said City, between the north line of Lot C, Block 11, N. W. Hensley's Addition, produced west, and a line drawn parallel to and distant 10 feet southwesterly from the northwesterly production of the southwesterly line of Everett Avenue;

That a cast iron water main, connections, fittings and appurtenances, cast iron gate valves, valve box and cover, cement concrete curbs and cement concrete sidewalks be constructed in portions of 28TH STREET, in said City, between the westerly production of the southerly line of Webster Avenue and the southwesterly line of Everett Avenue produced southeasterly.

All of the said work hereinbefore generally described shall be constructed in the manner, at the locations, within the limits, of the materials, and of the dimensions as shown upon and in accordance with the plans, profiles, drawings, typical cross-sections and specifications therefor contained in Document No. 218938, on file in the Office of the City Clerk of said City, and copies of which are on file in the Office of the City Engineer of said City, and by this reference thereto all said plans, profiles, drawings, typical cross-sections and specifications are made a part hereof.

The said Common Council hereby determines and declares that serial bonds shall be issued to represent each assessment of twenty-five dollars or more remaining unpaid after the full expiration of thirty days from the date of the warrant, to represent the expenses of said work and improvement. Said serial bonds shall extend over a period of nine years from the second day of January next succeeding the fifteenth day of the next November following their date, and an even annual proportion of the principal sum thereof shall be payable by coupon on the second day of January every year after the fifteenth day of the next November following their date until the whole is paid. Said bonds shall bear interest at the rate of seven per cent. per annum, interest payable semi-annually by coupon, on all sums unpaid until the whole of said principal and interest are paid. Said bonds shall be issued and the principal and interest thereof shall be paid under and in pursuance of the Improvement Act of. 1911, and amendments thereto.

That the contemplated work and improvement hereinbefore mentioned is in the opinion of said Common Council of more than local and ordinary public benefit, and the expenses of such work and improvement are made chargeable upon the district hereinafter described, and said Common Council does hereby declare said district to be the district benefited by said work and improvement, and to be assessed to pay the costs and expenses thereof. Said district is described as follows, to-wit: All that real property in the said City of San Diego included within the exterior boundary lines of said district, as shown upon that certain plat No. 1215, indicating the exterior boundary lines of such district, which plat, approved by the Common Council, is on file in the Office of the City Engineer of said City; excepting therefrom all public streets, roads, alleys, avenues and highways. Reference is hereby made to said plat for a particular description of such district.

NOTICE IS HEREBY GIVEN, that on Monday, the 26th day of March, 1928, at 10:00 o'clock A.M., in the Council Chamber of the City Hall of said the City of San Diego, any and all person having any objections to the proposed work or improvement, or to the modified grade to which said work is to be done, may appear before said Common Council and show cause why said proposed improvement should not be carried out in accordance with this Resolution.

That the Clerk of said City, be, and he is hereby directed to cause this Resolution of Intention to be published twice in the Evening Tribune, a daily newspaper published and circulated in said City, and hereby designated for that purpose by the Common Council.

That the Street Superintendent of said City shall, after the adoption of this Resolution of Intention, cause to be conspicuously posted along the line of said contemplated work or improvement, at not more than three hundred feet in distance apart, but not less than three in all, notices of the passage of this Resolution of Intention, and when the work to be done is only upon an entire crossing or intersection, or any part thereof, he shall cause such notices to be conspicuously posted in front of each quarter block or irregulat block liable to be assessed, and when the work is chargeable upon a district, he shall cause such notices to be conspicuously posted upon all open Streets within such district at not more than three hundred feet in distance apart on each Street so posted; all in the time, form and manner required by law; and thereupon said Superintendent of Streets shall cause to be filed in the Office of theCity Clerk of said City, an affidavit showing the posting of said notices of improvement. 464

The Common Council does not deem it advisable that the Cherk mail copies of the notice of improvement to owners or reputed owners, and he is not required to mail the same. All of the herein proposed work shall be done in pursuance of an Act of the Legislature of the State of California, designated as the "Improvement Act of 1911", approved April 7, 1911, and amendments thereto. Passed and adopted by the said Common Council of the said City of San Diego, California, this 27th day of February, 1928, by the following vote, to-wit: AYES-Councilmen Bruschi, Dowell, Maire and McMullen NOES-None ABSENT-Councilman Seifert HARRY C. CLARK President of the Common Council of the City of San Diego, California. I HEREBY CERTIFY that the above and foregoing Resolution of Intention was passed by the Common Council of the said City of San Diego, at the time and by the vote above stated. ALLEN H. WRIGHT City Clerk of the City of San Diego, California, and Ex-Officio Clerk of the Common Council of the City of San Diego. (SEAL) By CLARK M. FOOTE, JR., Deputy.

RESOLUTION OF INTENTION NO. 44630

ALLEY IN BLOCK 63, PARK VILLAS, AND LANDIS STREET. RESOLVED, that it is the intention of the Common Council of the City of San Diego, California, to order the following work to be done and improvement to be made in said City, to-wit:

That the ALLEY IN BLOCK 63, PARK VILLAS, in said City, between the south line of Wightman Street and the north line of Landis Street, be graded, and paved with a Portland cement concrete pavement, and that cement concrete sewer lateral and appurtenances, cast iron gate valves, valve box and cover, and copper water service connections and appurtenances be constructed therein;

That cement concrete curbs, cast iron water main, connections, fittings and appurtenances, and cast iron gate valve, valve box and cover be constructed in portions of LANDIS STREET, in said City, between the east line of Pershing Avenue and the west line of 28th Street.

All of the said work hereinbefore generally described shall be constructed in the manner, at the locations, within the limits, of the materials, and of the dimensions as shown upon and in accordance with the plans, profiles, drawings, typical cross-sections and specifications therefor contained in Document No. 218603, on file in the Office of the City Clerk of said City, and copies of which are on file in the Office of the City Engineer of said City, and by this reference thereto all said plans, profiles, drawings, typical cross-sections and specifications are made a part hereof.

The said Common Council hereby determines and declares that serial bonds shall be issued to represent each assessment of twenty-five dollars or more remaining unpaid after the full expiration of thirty days from the date of the warrant, to represent the expenses of said work and improvement. Said serial bonds shall extend over a period of nine years from the second day of January next succeeding the fifteenth day of the next November following their date, and an even annual proportion of the principal sum thereof shall be payable by coupon on the second day of January every year after the fifteenth day of the next November following their date until thewhole is paid. Said bonds shall bear interest at the rate of seven per cent. per annum, interest payable semi-annually by coupon, on all sums unpaid until the whole of said principal and interest are paid. Said bonds shall be issued and the principal and interest thereof shall be paid under and in pursuance of the Improvement Act of 1911, and amendments thereto.

That the contemplated work and improvement hereinbefore mentioned is in the opinion of said Common Council of more than local and ordinary public benefit, and the expenses of such work and improvement are made chargeable upon the district hereinafter described, and said Common Council does hereby declare said district to be the district benefited by said work and improvement, and to be assessed to pay the costs and expenses thereof. Said district is described as follows, to-wit: All that real property in the said City of San Diego included within the exterior boundary lines of said district, as shown upon that certain plat No. 1210, indicating the exterior boundary lines of such district, which plat, approved by the Common Council, is on file in the Office of the City Engineet of said City; excepting therefrom all public streets, roads, alleys, avenues and highways. Reference is hereby made to said plat for a particular description of such district.

NOTICE IS HEREBY GIVEN, that on Monday, the 26th day of March, 1928, at 10:00 o'clock A.M., in the Council Chamber of the City Hall of said The City of San Diego, any and all persons having any objections to the proposed work or improvement may appear before said Common Council and show cause why said proposed improvement should not be carried out in accordance with this Resolution.

That the Clerk of said City be, and he is hereby directed to cause this Resolution of Intention to be published twice in the Evening Tribune, a daily newspaper published and circulated in said City, and hereby designated for that purpose by the Common Council.

That the Street Superintendent of said City shall, after the adoption of this Resolution of Intention, cause to be conspicuously posted along the line of said contemplated work or improvement, at not more than three hundred feet in distance apart, but not less than three in all, notices of the passage of this Resolution of Intention, and when the work to be done is only upon an entire crossing or intersection, or any part thereof, he shall cause such notices to be conspicuously posted in front of each quarter block or irregular block liable to be assessed, and when the work is chargeable upon a district, he shall cause such notices to be conspicuously posted upon all open Streets within such district at not more than three hundred feet in distance apart on each Street so posted; all in the time, form and manner required by law; and thereupon said Superintendent of Streets shall cause to be filed in the Office of the City Clerk of said City, an affidavit showing the posting of said notices of improvement.

The Common Council does not deem it advisable that the Clerk mail copies of the Notice of Improvement to owners or reputed owners, and he is not required to mail the same.

All of the herein proposed work shall be done in pursuance of an Act of the Legislature of theState of California, designated as the "Improvement Act of 1911," approved April 7, 1911, and amendments thereto.

Passed and adopted by the said Common Council of the said City of San Diego, California, this 27th day of February, 1928, by the following vote, to-wit: AYES-Councilmen Bruschi, Dowell, Maire and McMullen NOES-None

ABSENT-Courcilmon S

ABSENT-Councilman Seifert

HARRY C. CLARK

President of the Common Council of the City of San Diego, California.

I HEREBY CERTIFY that the above and foregoing Resolution of Intention was passed by the Common Council of the said City of San Diego, at the time and by the vote above stated. ALLEN H. WRIGHT

(SEAL)

City Clerk of the City of San Diego, California, and Ex-Officio Clerk of the Common Council of the City of San Diego. By CLARK M. FOOTE, JR.,

Deputy.

RESOLUTION OF INTENTION NO. 44631 HAWTHORN STREET, GRANADA AVENUE AND 28TH STREET.

RESOLVED, that it is the intention of the Common Council of the City of San Diego, California, to order the following work to be done and improvement to be made in said City, to-wit:

That portions of HAWTHORN STREET, in said City, between the east line of 28th Street and the east line of 29th Street, be graded, and paved with a two-inch asphalt concrete wearing surface laid upon a four-inch asphalt concrete base, and that cement concrete curbs, cement concrete sidewalks, cement concrete sewer main, connections, fittings and appurtenances, cement concrete dead end and appurtenances, cement concrete manhole, connections, fittings and appurtenances, cement concrete sewer laterals and appurtenances, cement concrete curb inlet and appurtenances, corrugated iron pipe culvert, connections, fittings and appurtenances, cast iron water main, connections, fittings and appurtvalve box and cover, copper water service connections and appurtenances, and wire link highway guard fence be constructed therein;

That a cast iron water main, connections, fittings and appurtenances, and cast iron gate valve, valve box and cover be constructed in portions of GRANADA AVENUE, in said City, between the south line of Hawthorn Street and a line drawn parallel to and distant 15 feet south from thesouth line of Hawthorn Street;

That a corrugated iron pipe culvert, connections, fittings and appurtenances, and cement concrete sewer main, connections, fittings and appurtenances be constructed in portions of 28TH STREET, in said City, between the westerly production of the southerly line of Hawthorn Street and a line drawn parallel to and distant 55 feet north from the westerly production of thenortherly line of Hawthorn Street.

All of the said work hereinbefore generally described shall be constructed in the manner, at the locations, within the limits, of the materials, and of the dimensions as shown upon and in accordance with the plans, profiles, drawings, typical cross-sections and specifications therefor contained in DocumentNo. 219343-1/2, on file in the Office of the City Clerk of saidCity, and copies of which are on file in the Office of the City Engineer of said City, and by this reference thereto all said plans, profiles, drawings, typical cross-sections and specifications are made a part hereof.

The said Common Council hereby determines and declares that serial bonds shall be issued to represent each assessment of twenty-five dollars or more remaining unpaid after the full expiration of thirty days from the date of the warrant, to represent the expenses of said work and improvement. Said serial bonds shall extend over a period of nine years from the second day of January next succeeding the fifteenth day of the next November following their date, and an even annual proportion of the principal sum thereof shall be payable by coupon on the second day of January every year after the fifteenth day of the next November following their date until the whole is paid. Said bonds shall bear interest at the rate of seven per cent. per annum, interest payable semi-annually by coupon, on all sums unpaid until the whole of said principal and interest are paid. Said bonds shall be issued and the principal and interest thereof shall be paid under and in pursuance of the Improvement Act of 1911, and amendments thereto.

ment Act of 1911, and amendments thereto. That the contemplated work and improvement hereinbefore mentioned is in the opinion of said Common Council of more than local and ordinary public benefit, and the expenses of such work and improvement are made chargeable upon the district hereinafter described, and said Common Council does hereby declare said district to be the district benefited by said work and improvement, and to be assessed to pay the costs and expenses thereof. Said district is described as follows, to-wit: All that real property in the said City of San Diego included within the exterior boundary lines of said district, as shown upon that certain plat No. 1138, indicating the exterior boundary lines of such district, which plat, approved by the Common Council, is on file in the Office of the City Engineer of said City; excepting therefrom all public streets, roads, alleys, avenues and highways. Reference is hereby made to said plat for a particular description of such district.

NOTICE IS HEREBY GIVEN, that on Monday, the 26th day of March, 1928, at 10:00 o'clock A.M., in the Council Chamber of the City Hall of said The City of San Diego, any and all persons having any objections to the proposed work or improvement may appear before said Common Council and show cause why said proposed improvement should not be carried out in accordance with this Resolution.

of Intention to be published twice in the Evening Tribune, a daily newspaper published and circulated in said City, and hereby designated for that purpose by the Common Council.

That the Street Superintendent of said City shall, after the adoption of this Resolution of Intention, cause to be conspicuously posted along the line of said contemplated work or improvement, at not more than three hundred feet in distance apart, but not less than three in all, notices of the passage of this Resolution of Intention, and when the work to be done is only upon an entire crossing or intersection, or any part thereof, he shall cause such notices to be conspicuously posted in front of each quarter block or irregular block liable to be assessed, and when the work is chargeable upon a district, he shall cause such notices to be conspicuously posted upon all open Streets within such district at not more than three hundred feet in distance apart on each Street so posted; all in the time, form and manner required by law; and thereupon said Superintendent of Streets shall cause to be filed in the Office of theCity Clerk of said City, an affidavit showing the posting of said notices of improvement.

The Common Council does not deem it advisable that the Clerk mail copies of the Notice of Improvement to owners or reputed owners, and he is not required to mail the same.

All of the herein proposed work shall be done in pursuance of an Act of the Legislature of the State of California, designated as the "Improvement Act of 1911," approved April 7, 1911, and amendments thereto.

Passed and adopted by the said Common Council of the said City of San Diego, California, this 27th day of February, 1928, by the following vote, to-wit: AYES-Councilmen Bruschi, Dowell, Maire and McMullen NOES-None

ABSENT-Councilman Seifert

HARRY C. CLARK

President of the Common Council of the City of San Diego, California.

I HEREBY CERTIFY that the above and foregoing Resolution of Intention was passed by the Common Council of the said City of San Diego, at the time and by the vote above stated. ALLEN H. WRIGHT City Clerk of the City of San Diego, California, and Ex-Officio (SEAL) Clerk of the Common Council of the City of San Diego. By CLARK M. FOOTE, JR., Deputy. RESOLUTION ORDERING IMPROVEMENT NO. 44632 NEWPORT AVENUE LIGHTING DISTRICT NO. 2. RESOLVED by the Common Council of the City of San Diego, California, that the public interest and convenience of said City require that the following improvement be made within said City geguine xtrat xtrat chollowing ximproment xbe made within xaid Sity and therefore the said Common Council hereby orders the said following improvement to be made, to-wit: The furnishing of electric current for the lighting of NEWPORT AVENUE, between the northwesterly curb line of Sunset Cliffs Boulevard and the southeasterly curb line of Cable Street, in the City of San Diego, California; together with the maintenance of the posts, wires, conduits and lamps on said Street, within said limits. Such furnishing of electric current and such maintenance of appliances shall be for the period of one year and one day from and after the 13th day of August, 1927, to-wit, to and including the 13th day of August, 1928. All of said work shall be done strictly in accordance with the plans and specifica tions contained in the report of the City Engineer of said City, being document entitled: "Engineer's Report for Newport Avenue Lighting District No. 2," filed January 14, 1928, in the Office of the City Clerk of said City. AND BE IT FURTHER RESOLVED that said Common Council declares, and said Common Council does hereby declare, that on the 20th day of February, 1928, said Common Council did by Resource lution No. 44601 confirm the proposed assessment of the total amount of the costs and expenses of said proposed improvement, heretofore made and filed with the Clerk of said Common Council by theCity Engineer of said City, and which said proposed assessment is contained in Document entitled: "Engineer's Report for Newport Avenue Lighting District No. 2," on file in the Office of said City Clerk; and adopted as a whole the report of said City Engineer, as contained in said Document. AND BE IT FURTHER RESOLVED that the said assessment is hereby levied upon the respective subdivisions of land in the assessment district, more particularly described in said assessment and report, and the diagram attached thereto, and made a part thereof. That the Clerk of said City of San Diego is hereby directed to transmit to the Tax Collector of the said City of San Diego, the diagram and assessment contained in said report of said City Engineer. Passed and adopted by the said Common Council of the said City of San Diego, California, this 27th day of February, 1928, by the following vote, to-wit: AYES-Councilmen Bruschi, Dowell, Maire and McMullen NOES-None ABSENT-Councilman Seifert HARRY C. CLARK President of the Common Council of the City of San Diego, California I HEREBY CERTIFY that the above and foregoing Resolution was passed by the Common Council of the said City of San Diego, at the time and by the vote, above stated. ALLEN H. WRIGHT City Clerk of the City of San Diego, California, and Ex-Officio (SEAL) Clerk of the Common Council of said City of San Diego. By CLARK M. FOOTE, JR., Deputy. RESOLUTION NO. 44633 WHEREAS, it appearing to this Common Council that certain property hereinafter described has been assessed for taxation by the Assessor of the City of San Diego for the years 1926 and 1927; and WHEREAS, it further appearing to this Common Council that the taxes upon said assessments have not been paid, and that the said taxes are now delinquent; and WHEREAS, it further appearing to this Common Council that said property was acquired by the City of San Diego on February 18th, 1926, and is now owned and used wholly by the City of San Diego for public uses and purposes, and that said property so owned and used is exempt

from taxation under the Constitution of the State of California; and WHEREAS, it further appearing that said delinquent taxes should be cancelled in order to clear the records in the Office of the City Tax Collector, City Auditor and City Clerk, and in order to prevent said property from being offered by the City Additor and City Sale at public auction for delinquent taxes, NOW, THEREFORE, BE IT RESOLVED by the Common Council of the City of San Diego, as follows: That the assessments for the years 1926 and 1927 on Lots 5, 6, 7, 8, 9, 10, 11 and 12, in block 10, La Jolla Park, in said City be, and the same are hereby cancelled; and theCity Tax Collector, City Auditor and City Clerk be, and they are hereby authorized and directed to cancel any certificate of sale for delinquent taxes on said lots which may be of record in their respective offices; and said Officers are further directed to cancel said of record in their respective offices; and said Officers are further directed to cancel said assessments appearing on any books on file in the respective offices of the Officers herein named. I Hereby Approve the cancellation of the foregoing assessment for the reasons hereinabove stated, this 18th day of February, 1928. JAS. E. O'KEEFE, City Attorney By ARTHUR L. MUNDO, Deputy City Attorney. Passed and adopted by the said Common Council of the said City of San Diego, California, this 27th day of February, 1928, by the following vote, to-wit: AYES-Councilmen Bruschi, Dowell, Maire and McMullen NOES-None ABSENT-Councilman Seifert HARRY C. CLARK President of the Common Council of the City of San Diego, California. I HEREBY CERTIFY that the above and foregoing Resolution was passed by the Common Council of the said City of San Diego, at the time and by the vote, above stated. ALLEN H. WRIGHT City Clerk of the City of San Diego, California, and Ex-Officio Clerk of the Common Council of the City of San Diego. (SEAL) By CLARK M. FOOTE, JR., Deputy

BE IT RESOLVED by the Common Council of the City of San Diego, as follows: That the Diagram of the property affectedor benefited by the work of improvement to be done on Trumbull, Hill, Leroy and Evergreen Streets, paving, in said City of San Diego, as described in Resolution of Intention No. 42446, and to be assessed to pay the expenses thereof, which said diagram has been made by the City Engineer of the City of San Diego, California, pursuant to directions from this Common Council, and which said diagram is dated February 27th, 1928, be, and the same is hereby approved.

And the Clerk of said City is directed at the same time of this approval, to certify the fact and date thereof, and to immediately deliver said diagram so certified to the Superintendent of Streets of said City.

## RESOLUTION NO. 44635

BE IT RESOLVED by the Common Council of the City of San Diego, as follows: That the Diagram of the property affected or benefited by the work of improvement to be done on Morena Boulevard, Linda Avenue, Greenwood Street, et al., water system, in saidCity of San Diego, as described in Resolution of Intention No. 41536, and to be assessed to pay the expenses thereof, which said diagram has been made by the City Engineer of the City of San Diego, California, pursuant to directions from this Common Council, and which said diagram is dated February 24th, 1928, be, and the same is hereby approved.

And the Clerk of said City is directed at the same time of this approval, to certify the fact and date thereof, and to immediately deliver said diagram so certified to the Superintendent of Streets of said City.

# RESOLUTION NO. 44636

DIRECTING NOTICE OF FILING OF ASSESSMENT AND OF THE TIME AND PLACE OF HEARING THEREOF.

RESOLVED, by the Common Council of the City of San Diego, California: That theCity Clerk of said City be, and he is hereby, authorized and directed to give notice of the filing by the Superintendent of Streets of said City of his assessment No. 1108, made to cover the costs and expenses of the work done upon Orange Avenue, Bancroft Street, Polk Avenue and Boundary Street in said City, under Resolution of Intention No. 41594, adopted May 9, 1927, by said Council and also of the time and the place, to be therein fixed by said Clerk, when all persons interested in said work or assessment will be heard by said Common council, by posting, mailing and publishing such notice in manner and form required by law, requiring all persons interested therein and feeling aggrieved thereby, to file in writing their appeals therefrom, prior to the day fixed for said hearing. Such notice shall be published twice in the Evening Tribune, a newspaper published and circulated daily in said City (except Sunday) and hereby designated for that purpose. The first publication of such notice shall benot less than fifteen (15) days before the time fixed for such hearing.

> R E S O L U T I O N NO. 44637 DIRECTING NOTICE OF FILING OF ASSESSMENT AND OF THE TIME AND PLACE OF HEARING THEREOF.

RESOLVED, by the Common Council of the City of San Diego, California: That the City Clerk of said City'be, and he is hereby, authorized and directed to give notice of the filing by the Superintendent of Streets of said City of his assessment No. 1110, made to cover the costs and expenses of the work done upon ALLEY IN BLOCK 6½, SUB-DIVISION OF BLOCKS 3, 6, 9 AND 12 CITY HEIGHTS ANNEX NO. 1, UNIVERSITY AVENUE and WIGHTMAN STREET in said City, under Resolution of Intention No. 41411, adopted April 25, 1927, by said Council and also of the time and the place, to be therein fixed by said Clerk, when all persons interestedin said work or assessment will be heard by said Common Council, by posting, mailing and publishing such notice in manner and form required by law, requiring all persons interested therein and feeling apprieved thereby, to file in writing their appeals therefrom, prior to the day fixed for said hearing. Such notice shall be published twice in the EVENING TRIBUNE; a NEWSPAPER published and circulated daily in said City (except Sunday) and hereby designated for that purpose. The first publication of such notice shall be not less than fifteen (15) days before the time fixed for such hearing.

RESOLUTION NO. 44638

DIRECTING NOTICEOOE FIEINGOOF ASSESSMENT AND OF THE TIME AND PLACE OF HEARING THEREOF.

RESOLVED, by the Common Council of the City of San Diego, California: That the City Clerk of said City be, and he is hereby, authorized and directed to give notice of the filing by the Superintendent of Streets of said City of his assessment No. 1111, made to cover the costs and expenses of the work done upon N STREET, 17TH STREET, 18TH STREET, 19TH STREET, 28TH STREET, HENSLEY STREET, J STREET, K STREET, L STREET, IMPER\* IAL AVENUE, ISLAND AVENUE, ALLEY BETWEEN BLOCKS 1 AND 13, N. W. HENSLEY'S ADDITION, ALLEYS IN BLOCKS 20, 21 and 22, L. W. KIMBALL'S SUBDIVISION, ALLEYS IN BLOCKS 17, 18 AND 19, LIN-COLN PARK AND PUBLIC RIGHTS OF WAY in said City, under Resolution of Intention No. 41752, ADopted May 23, 1927, by said Council and also of the time and the place, to be therein fixed by said Clerk, when all persons interested in said work or assessment will be heard by said Common Council, by posting, mailing and publishing such notice in manner and form required by law, requiring all persons interested therein and feeling aggrieved thereby, to file in writing their appeals therefrom, prior to the day fixed for said hearing. Such notice shall be published twice in the EVENING GRIBUNE, a newspaper published and circulated daily in saidCity (except Sunday) and hereby designated for that purpose. The first publication of such notice shall be not less than fifteen (15) days before the time fixed for such hearing.

## R E S O L U T I O N NO. 44639 DIRECTING NOTICE OF FILING OF ASSESSMENT AND OF THE TIME AND PLACE OF HEARING THEREOF.

RESOLVED, by the Common Council of the City of San Diego, California:

That the City Clerk of said City be, and he is hereby, authorized and directed to give notice of the filing by the Superintendent of Streets of said City of his assessment No. 1109, made to cover the costs and expenses of the work done upon WILSON AVENUE in said City, under Resolution of Intention No. 42891, adopted September 12, 1927, by said Council and also of thetime and the place, to be therein fixed by said Clerk, when all persons interested in saidwork or assessment will be heard by said Common Council, by posting, mailing and publishing such notice in manner and form required by law, requiring all persons interested therein and feeling aggrieved thereby, to file in writing their appeals therefrom, prior to the day fixed for said hearing. Such notice shall be published twice in the EVENING TRIBUNE; a newspaper published and circulated daily in said City (except Sunday) and hereby designated for that purpose. The first publication of such notice shall be not less than fifteen (15) days before the time fixed for such hearing.

## R E S O L U T I O N NO. 44640 DIRECTING NOTICE OF FILING OF ASSESSMENT AND OF THE TIME AND PLACE OF HEARING THEREOF.

RESOLVED, by the Common Council of the City of San Diego, California: That the City Clerk of said City be, and he is hereby, authorized and directed to give notice of the filing by the Superintendent of Streets of said City of his assessment No. 1107, made to cover the costs and expenses of the work done upon Mission Avenue in said City, under Resolution of Intention No. 43119, adopted October 3, 1927, by said Council and also of thetime and the place, to be therein fixed by said Clerk, when all persons interested in said work or assessment will be heard by said Common Council, by posting, mailing and publishing such notice in manner and form required by law, requiring all persons interested therein and feeling aggrieved thereby, to file in writing their appeals therefrom, prior to the day fixed for said hearing. Such notice shall be published twice in the EVENING TRIBUNE, a newspaper published and circulated daily in said City (except Sunday) and hereby designated for that purpose. The first publication of such notice shall be not less than fifteen (15) days Before the time fixed for such hearing.

## RESOLUTION NO. 44641

BE IT RESOLVED by the Common Council of the City of San Diego, as follows: That the City Engineer is hereby directed to furnish this Common Council with plans, drawings, typical cross-sections and specifications for the paving of the ALLEY IN BLOCK 20, KIMBALL'S ADDITION, in said City.

That said City Engineer is further directed to prepare a plat showing the exterior boundaries of the district of lands in said City to be affected and benefited by, and to be assessed to pay the costs and expenses of said improvement.

## RESOLUTION NO. 44642

BE IT RESOLVED by the Common Council of the City of San Diego, as follows: That the City Engineer is hereby directed to furnish this Common Council with plans, drawings, typical cross-sections and specifications for the paving of ORANGE AVENUE, between Scott Street and Euclid Avenue, in said City.

That said City Engineer is further directed to prepare a plat showing the exterior boundaries of the district of lands in said City to be affected and benefited by, and to be assessed to pay the costs and expenses of said improvement.

## RESOLUTION NO. 44643

BE IT RESOLVED by the Common Council of the City of San Diego, as follows: That the City Engineer is hereby directed to furnish this Common Council with plans, drawings, typical cross-sections and specifications for the construction and installation of an ORNAMENTAL LIGHTING SYSTEM ON TWELFTH STREET, between B Street and Russ Boulevard, in said City.

That said City Engineer is further directed to prepare a plat showing the exterior boundaries of the district of lands in said City to be affected and benefited by, and to be assessed to pay the costs and expenses of said improvement.

## RESOLUTION NO. 44644

BE ITRESOLVED by the Common Council of the City of San Diego, as follows: That the City Engineer is hereby directed to furnish the Common Council with a diagram of the property affected and benefited by the work and improvement on Paving 38th Street, as particularly described in Resolution of Intention No. 43587 and to be assessed to pay the expenses thereof.

## RESOLUTION NO. 44645

BE IT RESOLVED by the Common Council of the City of San Diego, as follows: That the Mayor of the City of San Diego be, and he is hereby authorized to enter into an agreement with the San Diego and Arizona Railway Company for the maintenance of an undergrade crossing at 47th Street, in said City of San Diego.

## RESOLUTION NO. 44646

BE IT RESOLVED by the Common Council of the City of San Diego, as follows: That a majority of the members of the Common Council be, and they are hereby authorized and directed to enter into contract with the N. O. Nelson Manufacturing Company for a quantity of black and galvanized pipe at the prices set forth in said contract.

## RESOLUTION NO. 44647

BE IT RESOLVED by the Common Council of the City of San Diego, as follows: That the San Diego Consolidated Gas and Electric Company be, and they are hereby authorized and directed to move the Street light at Lewis Street and Bachman Place to the southwest corner of 3rd and Lewis Streets.

## RESOLUTION NO. 44648

BE IT RESOLVED by the Common Council of the City of San Diego, as follows: That an extension of thirty (30) days time from February 29th, 1928, be, and it is hereby granted to Olof Nelson within which to complete the contract for improving 55th Street and Siesta Drive, under Resolution of Intention No. 41336. The Superintendent of Streets is hereby authorized and directed to endorse said extension of time upon the contract for the doing of said work.

BE IT RESOLVED by the Common Council of the City of San Diego, as follows: That an extension of thirty (30) days time from February 29th, 1928, be, and it is hereby granted to Olof Nelson within which to complete the contract for improving the Alley in Block 61 City Heights, under Resolution of Intention No. 41411. The Superintendent of Streets is hereby authorized and directed to endorse said extension of time upon the contract for the doing of the said work.

## RESOLUTION NO. 44650

BE IT RESOLVED by the Common Council of the City of San Diego, as follows: That the Manager of Operation be, and he is hereby authorized and directed to investigate and make recommendations as to the need for and means for providing additional public comfort station facilities in the East San Diego Section.

## RESOLUTION NO. 44651

BE IT RESOLVED by the Common Council of the City of San Diego, as follows: That the deed of H. E. Anthony and MyrtlesAnthony, executed in favor of the City of San Diego, bearing date, February 8, 1928, conveying to said City an easement and right of way for sewer purposes through, along and across a portion of Lots 194 to 217 inclusive, of Sunshine Gardens, according to Map thereof No. 1804 on file in the Office of the County Recorder of San Diego County, California, be, and the said deed is hereby accepted on the conditions therein expressed;

And the City Clerk of said City is hereby authorized and directed to file the said deed of record in the Office of the County Recorder of San Diego County, California, together with a certified copy of this Resolution.

## RESOLUTION NO. 44652

BE IT RESOLVED by the Common Council of the City of San Diego, as follows: That the deed of H. E. Anthony and Myrtle S. Anthony, executed in favor of the City of San Diego, bearing date February 8, 1928, conveying to said City an easement and right of way for sewer purposes through, along and across a portion of Lots 218 - 237 inclusive, Lots 265 - 275 inclusive, Lots 261 - 264 inclusive of Sunshine Gardens, according to Map No. 1804 on file in the Office of the County Recorder of San Diego County, California, be, and the said deed is hereby accepted on the conditions therein expressed; And the City Clerk of said City is hereby authorized and directed to file the said deed of record in the Office of the County Recorder of San Diego County, California,

together with a certified copy of this Resolution.

## R E-S O L U T I O N NO. 44653

BE IT RESOLVED by the Common Council of the City of San Diego, as follows: That the quitclaim deed of the Bank of Italy National Trust & Savings Association, executed in favor of the City of San Diego, bearing date February 9, 1928, releasing and quitclaiming to said City an easement and right of way for sewer purposes through, along and across a portion of Lots 7 and 8, in Block 27 of Normal Heights, according to Map there of No. 985, filed in the Office of the County Recorder of San Diego County, May 9, 1906, be,

and the said quitclaim deed is hereby accepted on the conditions therein expressed; And the City Clerk of said City is hereby authorized and directed to file the said deed of record in the Office of the County Recorder of San Diego County, California,

together with a certified copy of this Resolution.

## RESOLUTION NO. 44654

BE IT RESOLVED by the Common Council of the City of San Diego, as follows: That the deed of Elsie Haywood Barnes and Arthur H. Barnes, executed in favor of the City of San Diego, bearing date April 11, 1927, conveying to said City an easement and right of way for drain purposes through, along and across a portion of Lot 6, Subdivision of Villa Lots 129 and 130, Normal Heights, according to Map thereof No. 1339, filed in the Office of the County Recorder of San Diego County, California, be, and the said deed is hereby accepted on the conditions therein expressed;

And the City Clerk of said City is hereby authorized and directed to file the said deed of record in the Office of the County Recorder of San Diego County, California, together with a certified copy of this Resolution.

## RESOLUTION NO. 44655

BE IT RESOLVED by the Common Council of the City of San Diego, as follows: That the deed of Sylvester Kipp and Belinda A. Kipp, executed in favor of the City of San Diego, bearing date February 6, 1928, conveying to said City an easement and right of way for sewer purposes through, along and across a portion of Lots 24 and 25, in Block 27 of Fairmount Addition, according to Map thereof No. 1035 on file in the Office of theCounty Recorder of San Diego County, California, be, and the said deed is hereby accepted on the conditions therein expressed;

And the City Clerk of said City is hereby authorized and directed to file the said deed of record in the Office of the County Recorder of San Diego County, California, together with a certified copy of this Resolution.

## RESOLUTION NO. 44656

BE IT RESOLVED by the Common Council of the City of San Diego, as follows:

That the deed of Sylvester Kipp and Belinda A. Kipp, executed in favor of the City of San Diego, bearing date February 6, 1928, conveying to said City an easement and right of way for sewer purposes through, along and across a portion of Lots 26, 27 and 28, in Block 35 of Fairmount Addition, according to Map thereof No. 1035 on file in the Office of the County Recorder of San Diego County, California, be, and the said deed is hereby accepted on the conditions therein expressed;

And the City Clerk of said City is hereby authorized and directed to file the said deed of record in the Office of the County Recorder of San Diego, County, California together with a certified copy of this Resolution.

## R E S O L U T I O N NO. 44657

BE IT RESOLVED by the Common Council of the City of San Diego, as follows: That the deed of Sylvester Kipp and Belinda A.Kipp, executed in favor of the City of San Diego, bearing date February 6, 1928, conveying to said City an easement and right of way for sewer purposes through, along and across a portion of Lots 27 and 28, in Block 39 of Fairmount Addition, according to Map thereof No. 1035 on file in the Office of the County Recorder of San Diego County, California, be, and the said deed is hereby accepted on the conditions therein expressed;

And the City Clerk of said City is hereby authorized and directed to file the said deed of record in the Office of the County Recorder of San Diego County, California, together with a certified copy of this Resolution.

## RESOLUTION NO. 44658

BE IT RESOLVED by the Common Council of the City of San Diego, as follows: That the deed of Sylvester Kipp and Belinda A. Kipp, executed in favor of the City of San Diego, bearing date February 6, 1928, conveying to said City an easement and right of way for sewer purposes through, along and across a portion of Lot 2, Block 91 of San Diego Homestead Union, according to Map thereof No. 363 on file in the Office of the County Recorder of San Diego County, California, be, and the said deed is hereby accepted on the conditions therein expressed;

And the City Clerk of said City is hereby authorized and directed to file the said deed of record in the Office of the County Recorder of San Diego County, California, together with a certified copy of this Resolution.

## RESOLUTION NO. 44659

BE IT RESOLVED by the Common Council of the City of San Diego, as follows: That the deed of Sylvester Kipp and Belinda A. Kipp, executed in favor of the City of San Diego, bearing date February 6, 1928, conveying to said City an easement and right of way for sewer purposes through, along and across a portion of Lots 43, 44 and 45, in Block 40 of Fairmount Addition, according to Map thereof No. 1035 on file in the Office of the County Recorder of San Diego County, California, be, and the said deed is hereby accepted on the conditions therein expressed;

And the City Clerk of said City is hereby authorized and directed to file the said deed of record in the Office of the County Recorder of San Diego County, California, together with a certified copy of this Resolution.

## RESOLUTION NO. 44660

BE IT RESOLVED by the Common Council of the City of San Diego, as follows: That the deed of Mary McAuley, executed in favor of the City of San Diego, bearing date December 1, 1927, conveying to said City an easement and right of way for sewer purposes through, along and across the northwest three feet of Lot 7, Block 51, Middletown Addition, according to Map thereof on file in the Office of the County Recorder of San Diego County, California, be, and the said deed is hereby accepted on the conditions therein expressed;

And the City Clerk of said City is hereby authorized and directed to file the said deed of record in the Office of the County Recorder of San Diego county, California, together with a certified copy of this Resolution.

## RESOLUTION NO. 44661

BE IT RESOLVED by the Common Council of the City of San Diego, as follows: That the deed of Ernest W. McClelland and Mae McClelland, executed in favor of the City of San Diego, bearing date December 13, 1927, conveying to said City an easement and right of way for sewer purposes through, along and across Lot 3, Block 1 of Normal Heights, excepting therefrom the East 66 feet of said Lot, according to Map of same on file in the Office of the County Recorder of San Diego County, California, be, and the said deed is hereby accepted on the conditions therein expressed;

And the City Clerk of said City is hereby authorized and directed to file the said deed of record in the Office of the County Recorder of San Diego County, California, together with a certified copy of this Resolution.

## RESOLUTION NO. 44662

BE IT RESOLVED by the Common Council of the City of San Diego, as follows: That the Subordination Agreement of the San Diego Trust & Savings Bank, dated February 9, 1928, wherein said San Diego Trust & Savings Bank subordinates the lien of that certain mortgage dated March 12, 1924, executed by H. E. Anthony and Myrtle S. Anthony, mortgagors, in favor of San Diego Savings Bank, mortgagee, to the easement and right of way heretofore conveyed to the City of San Diego for sewer purposes through, along and across a portion of Lots 194 to 217 inclusive, of Sunshine Gardens, according to Map thereof No. 1804 on file in the Office of the County Recorder of San Diego County, California, be, and the said subordination agreement is hereby accepted on the conditions therein expressed; And the City Clerk of said City is hereby authorized and directed to file the said subordination agreement of record in the Office of the County Recorder of San Diego County, California, together with a certified copy of this Resolution.

470

## RESOLUTION NO. 44663

BE IT RESOLVED by the Common Council of the City of San Diego, as follows: That the Subordination Agreement of the San Diego Trust & Savings Bank, dated February 9, 1928, wherein said San Diego Trust & Savings Bank subordinates the lien of that certain mortgage dated March 12, 1924, executed by H. E. Anthony and Myrtle S. Anthony, mortgagors, in favor of the San Diego Savings Bank, mortgagee, to the easement and right of way heretofore conveyed to the City of San Diego for sewer purposes through, along and across a portion of Lots 218 to 237 inclusive, Lots 265 to 275 inclusive and Lots 261 to 264 inclusive of Sunshine Gardens, according to Map thereof No. 1804 on file in the Office of the County Recorder of San Diego County, California, be, and the said subordination agreement is hereby accepted on the conditions therein expressed;

And the City Clerk of said City is hereby authorized and directed to file the said subordination agreement of record in the Office of the County Recorder of San Diego County, California, together with a certified copy of this Resolution.

BE IT RESOLVED by the Common Council of the City of San Diego, as follows: That the deed of Fred D. Stunkel, executed in favor of the City of San Diego, bearing date January 28, 1927, conveying to said City an easement and right of way for sewer purposed through, along and across Lot 46, in Block 3-1/2 of a Subdivision of Blocks 3, 6, 9 and 12 of City Heights Annex No. 1, according to Map thereof on file in the Office of the County Recorder of San Diego County, California, be, and the said deed is hereby accepted on the conditions therein expressed;

And theCity Clerk of said City is hereby authorized and directed to file the said deed of record in the Office of the County Recorder of San Diego County, California, together with a certified copy of this Resolution.

#### RESOLUTION NO. 44665

BE IT RESOLVED by the Common Council of the City of San Diego, as follows: That the deed signed by Henry E. Trusler, William T. Elmer and Irma A. Elmer, executed in favor of the City of San Diego, bearing date February 8, 1928, conveying to said City an easement and right of way for drain pipe purposes through, along and across a portion of Lots 47 and 48, Block 10, Bungalow Park Addition, according to Map thereof No. 1175, filed in the Office of the County Recorder of San Diego County, California, be, and the said deed is hereby accepted on the conditions therein expressed;

And the City Clerk of said City is hereby authorized and directed to file the said deed of record in the Office of the County Recorder of San Diego County, California, together with a certified copy of this Resolution.

## RESOLUTION NO. 44666

BE IT RESOLVED by the Common Council of the City of San Diego, as follows: That the deed of Union Trust Company of San Diego, executed in favor of the City of San Diego, bearing date February 7, 1928, conveying to said City an easement and right of way for drain pipe purposes and deposit of earth material, upon, along and across a portion of Lots 24 and 25, Block 1, Ocean Villa Tract, according to map thereof No. 977, filed in the Office of the County Recorder of San Diego County, California, together with a portion of Allison Street to be hereafter closed by action of the Common Council of said City of San Diego, adjoining and contiguous to said Lot 24, be, and the said deed is hereby accepted on the conditions therein expressed;

And the City Clerk of saidCity is hereby authorized and directed to file the said deed of record in the Office of the County Recorder of San Diego County, California, together with a certified copy of this Resolution.

#### RESOLUTION NO. 44667

BE IT RESOLVED by the Common Council of the City of San Diego, as follows: That the deed of Union Trust Company of San Diego, executed in favor of the City of San Diego, bearing date February 8, 1928, conveying to said City an easement and right of way for sewer purposes through, along and across a portion of Lot 12 of Ex-Mission Rancho, according to Map thereof on file in the Office of the County Clerk of San Diego County, California, in Superior Court Case No. 348, be, and the said deed is hereby accepted on the conditions therein expressed;

And the City Clerk of said City is hereby authorized and directed to file the said deed of record in the Office of the County Recorder of San Diego County, California, together with a certified copy of this Resolution.

## RESOLUTION NO. 44668

BE IT RESOLVED by the Common Council of the City of San Diego, as follows: That the deed of the Union Trust Company of San Diego, a corporation executed in favor of the City of San Diego, bearing date February 8, 1928, conveying to said City an easement and right of way for sewer purposes through, along and across a portion of Lots 12 and 13, in Block B of Ocean Vista Addition, according to Map thereof No. 1793 on file in the Office of the County Recorder of San Diego County, California, be, and the said deed is hereby acceptedon the conditions therein expressed;

And the City Clerk of said City is hereby authorized and directed to file the said deed of record in the Office of the County Recorder of San Diego County, California, together with a certified copy of this Resolution.

R E S O L U T I O N NO. 44669 BE IT RESOLVED by the Common Council of the City of San Diego, as follows: That the Subordination Agreement between the Union Trust Company of San Diego and The City of San Diego, bearing date February 7, 1928, wherein said Union Trust Company of San Diego subordinates all of its right, title and interest under certain deeds of trust to the right of way and easement heretofore conveyed to the City of San Diego for drain pipe purposes through, along and across a portion of Lot 6, Subdivision of Villa Lots 129 and 130 Normal Heights, according to Map thereof No. 1339, filed in the Office of the County Recorder of San Diego County, California, be, and the said subordination agreement is hereby accepted on theconditions therein expressed;

And the City Clerk of said City is hereby authorized and directed to file the said subordination agreement of record in the Office of the County Recorder of San Diego County, California, together with a certified copy of this Resolution.

## RESOLUTION NO. 44670

BE IT RESOLVED by the Common Council of the City of San Diego, as follows: That H. C. Hopkins, Attorney at Law, be, and he is hereby appointed Deputy City Attorney of the City of San Diego, to fill the vacancy created by the resignation of Arthur F. H. Wright, at a salary of \$225.00 per month; such appointment to become effective April

#### RESOLUTION NO. 44671

lst, 1928.

BE IT RESOLVED by the Common Council of the City of San Diego, as follows:

That a majority of the members of the Common Council be, and they are hereby authorized and directed to enter into contract with the Robert D. Maxwell Company for the furnishing to said City of one five-passenger Buick sedan car, in accordance with the specifications referred to in said contract, and for the contract price therein set forth. R E S O L U T I O N NO. 44672 ACCEPTING THE BID OF R. E. CAMPBELL & COMPANY AND AMERICAN NATIONAL COMPANY, FOR \$650,000.00 MUNICI-PAL AIR PORT BONDS OF THE CITY OF SAN DIEGO, CALIF-ORNIA.

BE IT RESOLVED by the Common Council of the City of San Diego, as follows: That the bid of R. E. Campbell & Company and American National Company, of date February 20, 1928, to purchase six hundred fifty thousand dollars (\$650.000.00) Municipa} Air Port Bonds of the City of San Diego, which said bid has been filed in the Office of the City Clerk of saidCity, on February 20, 1928, under Document No. 220044, be, and the same is hereby accepted. That said bid hereby accepted is in the following words and figures, to-wit: "AMERICAN NATIONAL COMPANY

464 California Street

SAN FRANCISCO, CALIFORNIA.

City Council, City of San Diego, Calif.

Gentlemen:

For the \$650,000 issue of City of San Diego Municipal Airport 4-1/4% Bonds, maturing \$16,250 on January 1st in each of the years 1929 to 1968 both inclusive, which are offered for sale in accordance with your publi lished Noticeof Sale, we bid \$650,000.00 being the par value thereof, and accrued interest to date of delivery together with a premium of \$16,538.40.

As evidence of good faith, we attach hereto a certified check for \$7,000.00 with the understanding that this check is to be applied as part payment bf our bid is accepted, otherwise it is to be promptly returned to us.

Respectfully submitted, RE E. CAMPBELL & COMPANY AMERICAN NATIONAL COMPANY By Ross Thomson."

That said Municipal Air Port Bonds are hereby sold and awarded to said R. E. Campbell & Company and Americal National Company upon the terms of said bid, as hereinabove set forth.

That the City Clerk of said City be, and he is hereby authorized and directed, upon receipt of the Treasurer's receipt for the amount of said bid, to deliver said bonds to said purchaser.

Passed and adopted by the said Common Council of the said City of San Diego, California, this 27th day ofFebruary, 1928, by the following vote, to-wit: AYES-Councilmen Bruschi, Dowell, Maire and McMullen NOES-None ABSENT-Councilman Seifert

ADSENI-Councilman Sellert

HARRY C. CLARK

President of the Common Council of the City of San Diego, California. I HEREBY CERTIFY that the above and foregoing Resolution was passed by the Common Council of the said City of San Diego, at the time and by the vote, above stated.

ALLEN H. WRIGHT

February 20, 1928.

(SEAL)

City Clerk of the City of San Diego, California, and Ex-Officio Clerk of the Common Council of the City of San Diego. By CLARK M. FOOTE, JR.,

Deputy.

## RESOLUTION NO. 44673

BE IT RESOLVED by the Common Council of the City of San Diego, as follows: That the City Clerk, be, and he is hereby authorized and directed to omit from the postal cards which are required under the provisions of the "Improvement Act of 1911", to be mailed to all owners to be assessed for work and improvement thereunder, any and all reference to the number of pieces or parcels of land which appear to be owned by them, and to omit any reference thereon to the amount for which said property owners are to be assessed.

## RESOLUTION NO. 44674

BE IT RESOLVED by the Common Council of the City of San Diego, as follows: That the City Auditor be, and he is hereby authorized and directed to issue to Kenneth Barnum, 1366 - 2nd Street, a free license to sell National Clothes Cleaner on the

Street, subject to location instructions from the Police Department.

## RESOLUTION NO. 44675

BE IT RESOLVED by the Common Council of the City of San Diego, as follows: That the City Auditor be, and he is hereby authorized and directed to issue to Wm. E. Craven, 1564 C Street, a free license to sell fruit and vegetables.

#### RESOLUTION NO. 44676

BE IT RESOLVED by the Common Council of the City of San Diego, as follows: That the City Auditor be, and he is hereby authorized and directed to issue to Joseph L. Ford, 944 - 12th Street, a free license to sell oil liniment manufactured by himself, subject to location instructions from the Police Department.

## RESOLUTION NO. 44677

BE IT RESOLVED by the Common Council of the City of San Diego, as follows: That the City Auditor be, and he is hereby authorized and directed to issue to G. J. Embree, R.F.D. El Cajon, California, a rancher's free license to sell fruit and vegetables grown by himself.

#### RESOLUTION NO. 44678

BE IT RESOLVED by the Common Council of the City of San Diego, as follows: That the City Auditor be, and he is hereby authorized and directed to issue to James Mullins, 735 Front Street, a free license to sell pencils on the Street, subject to location instructions from the Police Department.

## R E S O L U T I O N NO 44679

BE IT RESOLVED by the Common Council of the City of San Diego, as follows: That the City Auditor be, and he is hereby authorized and directed to issue to Albert McCoy, 804 Third Street, City, a free license to sell cloth stain remover from house to house.

## R E S O L U T I O N NO. 44680

BE IT RESOLVED by the Common Council of the City of San Diego, as follows: That the City Auditor be, and he is hereby authorized and directed to issue to Wm. M. Campbell, 1320 - 29th Street, a free license to sell his booklet entitled "Reminiscences of Squandered Days" from house to house.

#### RESOLUTION NO. 44681

BE IT RESOLVED by the Common Council of the City of San Diego, as follows: That permission be, and it is hereby granted to William Fields, Route 1, Box 171, Chula Vista, California, to partly cover the stairway leading to the basement of the store building at the southwest corner of 5th and F Streets, to be used for an out-of-town newspaper stand, providing that this covering will be of iron construction and comply with City building restrictions. This permission is subject to revocation at any time by the Common Council.

## RESOLUTION NO. 44682

BE IT RESOLVED by the Common Council of the City of San Diego, as follows: That Resolution No. 42631, adopted August 15, 1927, directing the Engineer to furnish plans for paving 28th Street, between Grape Street and Hawthorn Street, be, and the same is hereby repealed, and the proceedings for this work are hereby abandoned.

#### RESOLUTION NO. 44683

BE IT RESOLVED by the Common Council of the City of San Diego, as follows: That permission be, and it is hereby granted to the Wortham Shows, c/o L.G.Parks, Room 11, Hill Building, 6th & F Streets, to use their own electrical equipment on the tidelands, and to secure free drinking water from the nearest hydrant, during their exhibition from March 1st to 10th, 1928, inclusive. This permit is to include free inspection by the Electrical Department.

## RESOLUTION NO. 44684

BE IT RESOLVED by the Common Council of the City of San Diego, as follows: That permission be, and it is hereby granted to W. V. Jean, 436 University Avenue, to install an overhanging sign of a clock attached to the building, providing that this is constructed in a substantial manner and subject to the approval of the Building Inspector.

## RESOLUTION NO. 44685

BE IT RESOLVED by the Common Council of the City of San Diego, as follows: That permission be, and it is hereby granted to Rev. Elmer F. Muir, 590 Fir Street, to carry signs on automobiles of members of the Gospel Tabernacle advertising Revival Meetings. Request for permission to hang advertising signs on door knobs is hereby denied.

## RESOLUTION NO. 44686

BE IT RESOLVED by the Common Council of the City of San Diego, as follows: That permission be, and it is hereby granted to C. F. Pearson, c/o San Diego Braille Club, Inc. to hang a banner across 5th Avenue, from Holzwasser's Building to the First National Bank Building, and the Operating Department is hereby authorized and directed to make the necessary inspection free of charge.

## RESOLUTION NO<sup>4</sup> 44687

BE IT RESOLVED by the Common Council of the City of San Diego, as follows: That the Attorney be, and he is hereby authorized and directed to prepare the proper Ordinance to put into force the rotating fund for cleaning vacant lots, etc.

#### RESOLUTION NO. 44688

BE IT RESOLVED by the Common Council of the City of San Diego, as follows:

That Mayor Harry C. Clark and Councilman Edward H. Dowell be, and they are hereby appointed as delegates to represent the City at a conference called by Mayor Oscar Hauge of Long Beach, to be held in that City on February 29th, 1928, to consider the Metropolitan Water Bill, etc.

## RESOLUTIO'N NO. 44689

BE IT RESOLVED by the Common Council of the City of San Diego, as follows: That an extension of thirty (30) days time from February 29th, 1928, be, and it is hereby granted to David H. Ryan, within which to complete the contract for paving and otherwise improving Orange Avenue, Polk Avenue, et al., as more particularly described under Resolution of Intention No. 41594. The Superintendent of Streets is hereby authorized and directed to endorse said extension of time upon the contract for the doing of the said work.

## RESOLUTION NO. 44690

BE IT RESOLVED by the Common Council of the City of San Diego, as follows:

That extension of thirty (30) days time, from March 1st, 1928, be, and it is hereby granted to the Bodenhamer Construction company, within which to complete the paving of Alley Block 17, Fairmount Addition to City Heights under Resolution of Intention No. 42614, and the Alley in Block 1, Eastgate, under Resolution of Intention No. 42447. The Superintendent of Streets is hereby authorized and directed to endorse said extensions of time upon the contracts for the doing of the said work.

BE IT RESOLVED by the Common Council of the City of San Diego, as follows: That, subject to revocation by this Common Council, permission is hereby given to construct an administration building on Lot 23, Block 24, Sunset Cliffs, owned by Pantages, Mills, Shreve & Company.

That Ordinance No. 11142 of the Ordinances of the City of San Diego, entitled, "An Ordinance incorporating certain territory in Point Loma, in the City of San Diego, California, into A Zone; as defined by Ordinance No. 8924 of the Ordinances of said City and amendments thereto," approved June 20th, 1927, insofar as the terms and provisions of said Ordinance relate to the property above mentioned, be, and the same is hereby suspended.

## RESOLUTION NO. 44692

WHEREAS; Edwards, Wildey & Dixon Company, contractors, in the matter of the construction of the Sutherland Dam, in the County of San Diego, State of California, have here tofore filed a claim and demand against the City of San Diego for excavation and other work at the lower Sutherland Dam Site, which said claim and demand is in the sum of \$170,884.49; and,

WHEREAS, a suit has been filed in the Superior Court of the State of California, in and for the County of San Diego, No. 54912, and entitled, "Otto G. Wildey and L. E. Dixon, surviving partners of the co-partnership heretofore existing and doing business under the firmunamepandestyheaofEdwards, Wildey & Dixon Company, plaintiffs, vs. The City of San Diego, a municipal corporation organized and existing under and by virtue of a freeholder's Charter," upon said claim; and

WHEREAS, said contractors have submitted an offer of compromise in full settlement of their said claim and demand against said The City of San Diego, which said offer is in the sum of \$103,721.24; and

WHEREAS, this Common Council is of the opinion that said offer of compromise is favorable to the City of San Diego, and is a just and equitable settlement as to the said contractors, NOW, THEREFORE,

BE IT RESOLMED by the Common Council of the City of San Diego, as follows: That the offer of compromise made by the Edwards, Wildey & Dixon Company, in the sum of \$103,721.24, being in full settlement of all claims and demands of said contractors against The City of San Diego for excavation and other work at the lower Sutherland Dam Site, as contained in the suit of Otto G. Wildey, et al., vs. The City of San Diego, in the Superior Court of the State of California, in and for the County of San Diego, being No. 54912, be, and the same is hereby approved and accepted.

AND BE IT FURTHER RESOLVED, that the Assistant Manager of Operation in charge of Water Development be, and he is hereby authorized and directed to issue a requisition for the payment of said sum of \$103,721.24 to said Edwards, Wildey & Dixon Company; and that the City Auditor of said City be, and he is hereby authorized and directed to issue a warrant for the said sum of \$103,721.24 to said Edwards, Wildey & Dixon Company upon the execution and filing with said City Auditor of a release of all claims and demands of said contractors for excavation and otherwork at the lower Sutherland Dam Site, and upon the filing of a dismissal of said Superior Court Case No. 54912.

Passed and adopted by the said Common Council of the said City of San Diego, California, this 27th day of February, 1928, by the following vote, to-wit: AYES-Councilmen Bruschi, Dowell, Maire and McMullen NOES-None

ABSENT-Councilman Seifert

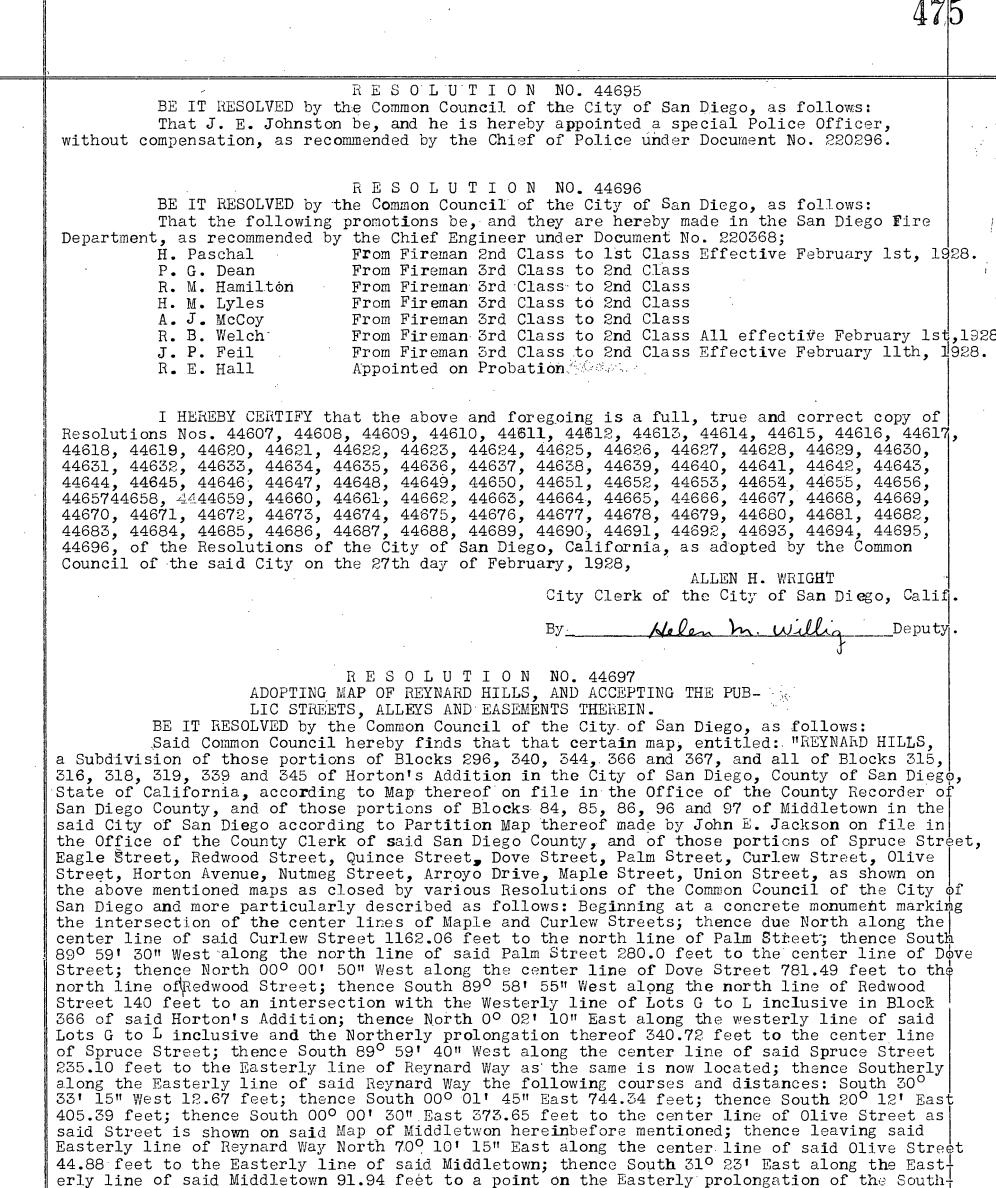
HARRY C. CLARK

President of the Common Council of the City of San Diego, California. I HEREBY CERTIFY that the above and foregoing Resolution was passed by the Common Council of the said City of San Diego, at the time and by the vote, above stated. ALLEN H. WRIGHT City Clerk of the City of San Diego, California, and Ex-Officio Clerk of the Common Council of the City of San Diego. By CLARK M. FOOTE, JR.,

Deputy.

RESOLUTION NO. 44693

BE IT RESOLVED by the Common Council of the City of San Diego, as follows: That John C. Higgins, of 2228 Kettner Boulevard, San Diego, California, be, and he is hereby granted permission to remove molding sand from Pueblo Lot 1266 of the Pueblo Lands of the City of San Diego, for the period ending December 31st, 1929, unless sooner terminated by the Common Council of said City; provided, however, that such permit may be extended for a period beyond December 31st, 1929, if the land is not sold by the City. That for such privilege the said John C. Higgins shall pay to the City of San Diego the sum of ten dollars (\$10.00) per month, plus the sum of ten cents ( $10\phi$ ) per ton royalty for all sand removed from said pueblo lot. Said Common Council does hereby reserve the right to revoke the permission hereby granted at any time upon thirty days' notice. Passed and adopted by the said Common Council of the said City of San Diego, California, this 27th day of February, 1928, by the following vote, to-wit: AYES-Councilmen Bruschi, Dowell, Maire and McMullen NOES-None ABSENT-Councilman Seifert HARRY C. CLARK President of the Common Council of the City of San Diego, California. I HEREBY CERTIFY that the above and foregoing Resolution was passed by the Common Council of the said City of San Diego, at the time and by the vote, above stated. ALLEN H. WRIGHT City Clerk of the City of San Diego, California, and Ex-Officio Clerk of the Common Council of the City of San Diego. (SEAL) By CLARK M. FOOTE, JR., Deputy. RESOLUTION NO. 44694 BE IT RESOLVED by the Common Council of the City of San Diego, as follows: That CharlesBerg be, and he is hereby appointed a Special Police Officer, without compensation, as recommended by the Chief of Police under Document No. 220365.



erly line of Lot 16 in Block 96 of said Middletown; thence South 70° 10' 15" West along said Easterly prolongation of the Southerly line of Lot 16, 24.50 feet to the center line of Horton / Avenue as said Street is shown on the Map of said Middletown; thence South 19° 49' 45" East along said center line of Horton Avenue 50 feet to a point on the Easterly prolongation of the Southerly lineof Lot 15 in Block 96 of said Middletown; thence South 70° 10' 15" West to and along the saidSoutherly line of said Lot 15, 89.23 feet to the Easterly line of said Reynard Way hereinbefore mentioned; thence Southerly along the Easterly line of said Reynard Way the following courses and distances: South oo<sup>o</sup> 00' 30" East 128.62 feet; thence South 15<sup>o</sup> 35' West 649;33 feet; thence South 19° 50' East continuing along the Easterly line of said Reynard Way 30.59 feet; thence South 70° 10' 15" West 2.50 feet to the East line of State Street; thence South 19° 50' East 40 feet along the East line of State Street to the center line of Maple Street; themce North 70° 10' 15" East 576.04 feet along the center line of Maple Street as said Street is shown on the Map of said Middletown to intersect the center line of said Maple Street as said Street is shown on the Map of Horton's Addition hereinbefore mentioned; thence due East132.09 feet along the said center line of said Maple Street to the point of beginning; all the above mentioned center lines of Streets being the center lines of the original Streets as said Streets are shown on the said Maps of Horton's Addition and of Middletown", as surveyed by Tom J. Allen, Licensed Surveyor, is made in the manner and form prescribed by law, and conforms to the surrounding surveys; and that said Map and the subdivision of land shown thereon is hereby allowed; and said Common Council hereby accepts on behalf of the public the following Streets shown on said Map, to-wit: Eagle Street, Redwood Street, Dove Street, Arroyo Drive, Maple Street, Palm Street, and Alleys and easements shown thereon for public utilities purposes. And said Streets, Alleys and easements are hereby declared to be public Streets, Alleys and Easements, and dedicated to the public use.

The Clerk of said City is hereby authorized and directed to endorse upon said Map, as and for the act of this Common Council, that said Streets and easements are accepted on behalf of the public as hereinbefore stated.

Passed and adopted by the said Common Council of the said City of San Diego, California, this 28th day of February, 1928, by the following vote, to-wit: AYES-Councilmen Bruschi, Dowell, Maire and McMullen NOES=None

ABSENT-Coûncilman Seifert

President of the Common Council of the City of San Diego, California I HEREBY CERTIFY that the above and foregoing Resolution was passed by the Common Council of the said City of San Diego, at the time and by the vote, above stated. ALLEN H. WRIGHT City Clerk of the City of San Diego, California, and Ex-Officio Clerk of the Common Council of the City of San Diego.

I HEREBY CERTIFY that the above and foregoing is a full, true and correct copy of Resolution No. 44697 of the Resolutions of the City of San Diego, California as adopted by the Common Council of said City on February 28, 1928.

ALLEN H. WRIGHT City Clerk of the City of San Diego, California.

HARRY C. CLARK

By CLARK M. FOOTE, JR.,

Deputy.

By\_\_\_\_\_ Nelen M. Willig Deputy.

RESOLUTION NO. 44698

BE IT RESOLVED by the Common Council of the City of San Diego, as follows: That the proposed assessment of the total amount of the costs and expenses of the work or improvement of furnishing electric current for the lighting of UNIVERSITY AVENUE, between the east curb line of Third and the west curb line of Park Boulevard produced northerly; of FOURTH STREET, between the north curb line of Robinson Avenue and the south curb line of Washington Street; of FIFTH STREET, between the north curb line of Robinson Avenue and the south line of University Avenue; and of the northwesterly side of CLEVELAND AVENUE, between the east line of Tenth Street and the southerly production of the east line of Lot 29, Block 187, University Heights, in the City of San Diego, California, together with the maintenance cf of the posts, wires, conduits and lamps on said University Avenue, Fourth Street, Fifth Street' and Cleveland Avenue, between the points above mentioned, made and filed with the Clerk of said Common Council by the City Engineer of said City of San Diego, and which said proposed assessment is contained in thedocument entitled: "Engineer's Report for University Avenue Lighting District No. 2", filed February 2, 1928, in the Office of said City Clerk, be, and the same is hereby confirmed.

AND BEIT FURTHER RESOLVED, that the report of said City Engineer, heretofore made and filed with the Clerk of said Common Council, being contained in said Document hereinabove referred to, be, and the same hereby is adopted as a whole.

## RESOLUTION NO. 44699

CONFIRMING THE SUPERINTENDENT OF STREETS' ASSESSMENT NO. 1106 FOR WORK UPON ALLEY IN BLOCK 251, UNIVERSITY HEIGHTS AND PUBLIC RIGHTS OF WAY IN THE CITY OF SAN DIEGO, CALIF-ORNIA, UNDER RESOLUTION OF INTENTION NO. 42731.

Notice of the time and place fixed for the hearing of appeals in the matter of Assessment No. 1106, made by the Superintendent of Streets of said City to cover the cost and expenses of the work done upon Alley in Block 251, University Heights and Public Rights of Way in said City, under Resolution of Intention No. 42731, adopted by the Common Council on the 29th day of August, 1927, having been duly given and made in the manner required by law, and the legal time for filing such appeals and the time fixed for hearing thereon having passed and elapsed, and no appeals in the matter of said assessment having been filed, and the Common Council being satisfied with the correctness of said assessment; NOW THEREFORE,

BE IT RESOLVED by the Common Council of the City of San Diego, that the said Assessment No. 1106 of the said Superintendent of Streets made to cover the cost and expenses of the work done upon Alley in Block 251, University Heights and Public Rights of Way within the limits as described in said Resolution of Intention No. 42731, be, and the same is hereby approved and confirmed, and the Superintendent of Streets is hereby authorized to attach his warrant thereto and record the same in the manner and form required by law. Said warrant shall bear date of this Order.

#### RESOLUTION NO. 44700

BE IT RESOLVED by the Common Council of the City of San Diego, as follows: That the appeal of Florence G. Mark, filed in the Office of the City Clerk, February 14th, 1928, under Document No. 219632, from the Superintendent of Streets' AssessmentNo. 1100, made to cover the costs and expenses of the work done upon Longview Road and Sunset Boulevard, in said City, under Resolution of Intention No. 42191, adopted by the Common Council July 5th, 1927, be, and the said appeal is hereby overruled;

And the Superintendent of Streets' said Assessment No. 1100 is hereby confirmed and approved, and the Superintendent of Streets of said City is hereby authorized and directed to attach his warrant thereto and record and issue the same is the manner and form provided by law.

#### RESOLUTION NO. 44701

BE IT RESOLVED by the Common Council of the City of San Diego, as follows:

That the plans, drawings, typical cross-sections and specifications for the grading, paving and otherwise improving of the ALLEY IN BLOCK 76, AMENDED MAP OF CITY HEIGHTS, between the south line of Landis Street and the north line of Dwight Street; and the construction of a fire hydrant in LANDIS STREET, between Van Dyke Avenue and 43rd Street, in the City of San Diego, California, as prepared by the City Engineer of said City, and filed in the Office of the City Clerk of said City, February 4, 1928, under Document No. 219265, be, and the same are hereby approved and adopted as the Official plans, drawings, typical cross-sections and specifications for doing the said work and making said improvement. AND BE IT FURTHER RESOLVED, that that certain plat No. 1225, showing the exterior boundaries of the district of lands in said City to be included in the assessment for the improvement of said Alley in Block 76, Amended Map of City Heights, and Landis Street, within thelimits above mentioned, be, and the same is hereby approved; and the City Clerk of said City is hereby directed to file said plat in the Office of the City Engineer of said City.

#### RESOLUTIÓN NO. 44702

BE IT RESOLVED, by the Common Council of the City of San Diego, as follows: That the plans, drawings, typical cross-sections and specifications for the grading, paving and otherwise improving of the ALLEY IN BLOCK 26, UNIVERSITY HEIGHTS; and of MADISON AVENUE, between the southerly productions of the east and west lines of the Alley in Block 26, University Heights, in the City of San Diego, California, as prepared by the City Engineer of said City, and filed in the office of the City Clerk of said City, January 21, 1928, under Document No. 218602, be, and the same are hereby approved and adopted as the Official plans, drawings, typical cross-sedtions and specifications for doing the said work and making said improvement.

AND BE IT FURTHER RESOLVED, that that certain plat No. 1174, showing the exterior boundaries of the districtof lands in said City to be included in the assessment for the improvement of said Alley in Block 26, University Heights, and Madison Avenue, within the limits above mentioned, be, and the same is hereby approved; and the City Clerk of said City is hereby directed to file said plat in the Office of the City Engineer of said City.

#### RESOLUTION NO. 44703

BE IT RESOLVED, by the Common Council of the City of San Diego, as follows: That the plans, drawings, typical cross-sections and specifications for the grading, paving and therwise improving of the east-and-west ALLEY IN BLOCK O, VALLE VISTA TERRACE, between the southeasterly line of Panorama Drive and the northerly production of the easterly line of Lot 22, Block O, Valle Vista Terrace, in the City of San Diego, California, as prepared by the City Engineer of said City, and filed in the Office of the City Clerk of said City, January 28, 1928, under Document No. 218925, be, and the same are hereby approved and adopted as theofficial plans, drawings, typical cross-sections and specifications for doing the said work and making said improvement.

AND BE IT FURTHER RESOLVED, that that certain plat No. 1217, showing the exterior boundaries of the district of lands in said City to be included in the assessment for the improvement of said Alley, within thelimits above mentioned, be, and the same is hereby approved; and the City Clerk of said City is hereby directed to file said plat in the Office of the City Engineer of said City.

#### RESOLUTION NO. 44704

BE IT RESOLVED, by the Common Council of the City of San Diego, as follows: That the plans, drawings, typical cross-sections and specifications for the paving and otherwise improving of CLAY AVENUE, between the east line of 28th Street and the west line of Bancroft Street, in the City of San Diego, California, as prepared by the City Engineer of said City, and filed in the Office of the City Clerk of said City, January 28, 1928, under Document No. 218935, be, and the same are hereby approved and adopted as the official plans, drawings, typical cross-sections and specifications for doing the said work and making said improvement.

AND BE IT FURTHER RESOLVED, that that certain plat No. 1219, showing the exterior boundaries of the district of lands in said City to be included in the assessment for the improvement of said Clay Avenue, within the limits above mentioned, be, and the same is hereby approved; and the City Clerk of said City is hereby directed to file said plat in the Office of the City Engineer of said City.

## RESOLUTION NO. 44705

BE ITRESOLVED, by the Common Council of the City of San Diego, as follows: That the plans, drawings, typical cross-sections and specifications for the paving and otherwise improving of WEBSTER AVENUE, between the east line of 28th Street and the west line of Bancroft Street; and the construction of a water main in 28TH STREET, between the westerly productions of the north and south lines of Webster Avenue, in the City of San Diego, California, as prepared by the City Engineer of said City, and filed in the Office of the City Clerk of said City, January 28, 1928, under Document No. 218939, be, and the same are hereby approved and adopted as the official plans, drawings, typical cross-sections and specifications for doing the said work and making said improvement.

AND BE IT FURTHER RESOLVED, that that certain plat No. 1218, showing the exterior

477

boundaries of the district of lands in said City to be included in the assessment for the improvement of said Webster Avenue and 28th Street, within the limits above mentioned, be, and the same is hereby approved; and the City Clerk of said City is hereby directed to file said plat in the Office of the City Engineer of said City.

## RESOLUTION OF AWARD NO. 44706 FIRST STREET AND ARBOR DRIVE

RESOLVED, that the Common Council of the City of San Diego, California, having in open session on the 27th day of February, 1928, opened, examined and publicly declared all sealed proposals or bids for the following work to be done and improvement to be made in said City, to-wit:

All theStreet work and improvement described in Resolution of Intention No. 44062 adopted by the Common Council, January 3, 1928, and on file in the Office of the City Clerk of said City, for the grading, paving and otherwise improving of FIRST STREET and ARBOR DRIVE, in said City, within the limits and as particularly described in said Resolution of Intention.

For a particular description of the work reference is hereby made to said Resolution of Intention.

The costs and expenses of said work and improvement are to be assessed upon the district which is more particularly described in said Resolution of Intention.

The said Common Council determined that serial bonds extending over a period of nine years from the second day of January next succeeding the fifteenth day of the next November following their date, bearing interest at the rate of seven per cent. per annum, shall be issued to represent assessments of twenty-five dollars or more for the expenses of said work and improvement, as provided by the Improvement Act of 1911, and amendments thereto. For further particulars, reference is hereby made to said Resolution of Intention.

Said Common Council hereby rejects all of said proposals or bids, except the next herein mentioned, and hereby awards the contract for said work or improvement to the lowest, regular, responsible bidder, to-wit: To DAVID H. RYAN at the prices named in his bid, for said work, on file in the Office of the Clerk of said City of San Diego, to-wit: Excavation, per cubic yard, \$ 1.90 Embankment, per cubic yard, \$ 0.50 Pavement, per square foot, \$ 0.195 Sidewalk, per square foot, \$ 0.19 \$ 0.68 Curb, per lineal foot, Water services, EACH, \$26.00 Four-inch sewer laterals, EACH, \$ 45.00 Four-inch water main with all appurtenances, laid, per lineal foot, \$ 2.50 Siz-inch water main with all appurtenances, laid, per lineal foot, \$ 2.75 10' type B2 curb inlets, EACH, \$ 175.00 Eighteen-inch corrugatëd iron pipe culvert, laid, per lineal foot, \$ 4.20 Guard fence, installed, per lineal foot, \$ 2.20 The City Clerk of said City is hereby directed to cause a notice of this award to be published twice in the Evening Tribune, a daily newspaper published and circulated in said City, and hereby designated for thatpurpose by said Common Council. Passed and adopted by the said Common Council of the said City of San Diego, California, this 5th day of March, 1928, by the following vote, to-wit: AYES-Councilmen Dowell, Maire, McMullen and Seifert NOES-Noné ABSENT-Councilman Bruschi HARRY C. CLARK President of the Common Council of the City of San Diego, California. I HEREBY CERTIFY that the above and foregoing Resolution of Award was passed by the Common Council of the said City of San Diego, at the time and by the vote above stated. ALLEN H. WRIGHT C ity Clerk of the City of San Diego, California, and Ex-Officio (SEAL) Clerk of the Common Council of the City of San Diego. By CLARK M. FOOTE, JR., Deputy RESOLUTION OF AWARD NO. 44707 FIVE POINTS LIGHTING DISTRICT NO. 2. RESOLVED, that the Common Council of the City of San Diego, California, having in open session on the 27th day of February, 1928, opened, examined and publicly declared all sealed proposals or bids offered for doing the following work, to-wit: The furnishing of electric current for the lighting of the ornamental Street lights located on the following Streets in the City of San Diego, California, to-wit: WEST ATLANTIC STREET, between the northwesterly curb line of Harasthy Street and the southeasterly line of Witherby Street; HARASTHY STREET, between the southwesterly line of California Street and the northeasterly line of West Atlantic Street; and HANCOCK STREET, between the southeasterly line of Harasthy Street and the northwesterly curb line of Emory Street; Together with the maintenance of the posts, wires, conduits and lamps on said Streets, within saidlimits. Such furnishing of electric current and such maintenance of appliances shall be for the period of one year from and after the 1st day of December, 1927, to-wit to and including the 30th day of November, 1928. All of said work shall be done strictly in accordance with the plans and specifications contained in the report of the City Engineer of said City, being Document entitled: "Engineer's Report for Five Points Lighting District No. 2", filed December 19, 1927, in the Office of the City Clerk of said City. Said Common Council hereby rejects all of said proposals or bids, except the next herein mentioned, and hereby awards the contract for said work to the lowest, responsible bidder, to-wit: To SAN DIEGO CONSOLIDATED GAS & ELECTRIC COMPANY, a corporation, at the prices specified in its bid for said work, on file in the Office of the Clerk of said City of San Diego, to-wit: TWENTY-SEVEN HUNDRED AND TWENTY-FOUR DOLLARS (\$2724.00). And said Common Council does hereby require and fix the sum of Seven Hundred (700) dollars as the penal sum of the undertaking to be given for the faithful performance of the contract for the doing of said work. The Clerk of said City of San Diego is hereby directed to serve written notice upon the said SAN DIEGO CONSOLIDATED GAS & ELECTRIC COMPANY the bidder depositing the said lowest responsible bid, that the contract has been awarded to said bidder, for the doing of said work. AND BE IT FURTHER RESOLVED, that a majority of the members of the Common Council of said City of San Diego be, and they hereby are, authorized and directed to enter into said contract with said SAN DIEGO CONSOLIDATED GAS & ELECTRIC COMPANY on behalf of said City of San Diego. Passed and adopted by the said Common Council of the said City of San Diego, California, this 5th day of March, 1928, by the following vote, to-wit: AYES-Councilmen Dowell, Maire, McMullen and Seifert NOES-None ABSENT-Councilman Bruschi HARRY C. CLARK President of the Common Council of the City of San Diego, Californial I HEREBY CERTIFY that the above and foregoing Resolution was passed by the Common Council of the said City of San Diego, at the time and by the vote, above stated. ALLEN H. WRIGHT City Clerk of the City of San Diego, California, and Ex-Officio (SEAL) Clerk of the Common Council of said City of San Diego. - By CLARK M. FOOTE, JR., Deputy. RESOLUTION OF AWARD NO. 44708 VOLTAIRE STREET LIGHTING DISTRICT NO. 1. RESOLVED, that the Common Council of the City of San Diego, California, having in open session on the 27th day of February, 1928, opened, examined and publicly declared all sealed proposals or bids offered for doing the following work, to-wit:

478

The furnishing of electric current for the lighint of VOLTAIRE STREET, between the northwesterly curb line of Froude Street and the southeasterly curb line of Abbott Street, in the City of San Diego, California; together with the maintenance of the posts, wires, conduits and lamps on said Voltaire Street, within said limits. Such furnishing of electric current and such maintenance of appliances shall be for the period of eight months and twentyeight days from and after the 16th day of November, 1927, to-wit, to and including the 13th day of August, 1928.

All of said work shall be done strictly in accordance with the plans and specifical tions contained in the report of the City Engineer of said City, being document entitled: "Engineer's Report for Voltaire Street Lighting District No. 1", filed December 19, 1927, in the Office of the City Clerk of said City.

Said Common Council hereby rejects all of said proposals or bids, except the next herein mentioned, and hereby awards the contract for said work to the lowest, responsible bidder, to-wit: To SAN DIEGO CONSOLIDATED GAS & ELECTRIC COMPANY, a corporation, at the prices specified in its bid for said work, on file in the Office of the Clerk of said City of San Diego, to-wit: Fourteen Hundred Ninety-six and 24/100 dollars (\$1496.24).

And said Common Council does hereby require and fix the sum of Three Hundred and Seventy-five (375) dollars as the penal sum of the undertaking to be given for the faithful performance of the contract for the doing of said work.

The Clerk of said City of San Diego is hereby directed to serve written notice upon the said SAN DIEGO CONSOLIDATED GAS & ELECTRIC COMPANY the bidder depositing the said lowest responsible bid, that the contract has been awarded to said bidder, for the doing of said work.

AND BE IT FURTHER RESOLVED, that a majority of the members of the Common Council of said City of San Diego be, and they hereby are, authorized and directed to enter into said contract with said SAN DIEGO CONSOLIDATED GAS & ELECTRIC COMPANY on behalf of said City of San Diego.

Passed and adopted by the said Common Council of the said City of San Diego, California, this 5th day of March, 1928, by the following vote, to-wit: AYES-Councilmen Dowell, Maire, McMullen and Seifert NOES-None

ABSENT-Councilman Bruschi

HARRY C. CLARK

President of the Common Council of the City of San Diego, California. I HEREBY CERTIFY that the above and foregoing Resolution was passed by the Common Council of the said City of San Diego, at the time and by the voté, above stated.

ALLEN H. WRIGHT

(SEAL)

City Clerk of the City of San Diego, California, and Ex-Officio Clerk of the Common Council of said City of San Diego. By CLARK M. FOOTE, JR.,

Deputy.

RESOLUTION ORDERING WORK NO. 44709 ALLEY IN BLOCK 5, HARTLEY'S NORTH PARK AND BLOCK D, MCFADDEN AND BUXTON'S NORTH PARK.

RESOLVED, by the Common Council of the City of San Diego, California, that the public interest and convenience require the work hereinafter described to be done, and therefore the said Common Council hereby orders the following work to be done and improvement to be made in said City, to-wit:

For a particular description of the work reference is hereby made to said Resolution of Intention.

The costs and expenses of said work and improvement are to be assessed upon the district which is more particularly described in said Resolution of Intention.

The said Common Council determined that serial bonds extending over a period of nine years from the second day of January next succeeding the fifteenth day of the next November following their date, bearing interest at the rate of seven per cent. per annum, shall be issued to represent assessments of twenty-five dollars or more for the expenses of said work and improvement, as provided by the Improvement Act of 1911, and amendments thereto.

For further particulars, reference is hereby made to said Resolution of Intention. The City Clerk of said City is hereby directed to post conspicuously for five (5) days, on or near the Council chamber door of the said Common Council, in the manner and form required by law, a notice with specifications inviting sealed proposals or bids for doing the work ordered; and said Clerk is hereby directed to publish twice in the Evening Tribune, a daily newspaper published and circulated in said City, and hereby designated for that purpose by said Common Council a notice inviting such proposals for doing the said work, and referring to the specifications posted or on file. Passed and adopted by the Common Council of the said City of San Diego, California, this 5th day of March, 1928, by the following vote, to-wit: AYES-Councilmen Dowell, Maire, McMullen and Seifert NOES-None ABSENT-Councilman Bruschi HARRY C. CLARK President of the Common Council of the City of San Diego, California. I HEREBY CERTIFY that the above and foregoing Resolution Ordering Work was passed by the Common Council of the said City of San Diego, at the time and by the vote above stated. ALLEN H. WRIGHT City Clerk of the City of San Diego, California, and Ex-Officio Clerk of the Common Council of the City of San Diego. By CLARK M. FOOTE, JR., (SEAL) Deputy. RESOLUTION ORDERING WORK NO. 44710 ALLEY IN BLOCK 275, SAN DIEGO LAND & TOWN COMPANY'S ADDITION. RESOLVED, by the Common Council of the City of San Diego, California, that the public interest and convenience require the work hereinafter described to be done, and therefore the said Common Council hereby orders the following work to be done and improvement to be made in said City, to-wit:

All the Street work and improvement described in Resolution of Intention No.44354 adopted by the Common Council, January 30, 1928, and on file in the Office of the City Clerk of said City, for the grading, paving and otherwise improving of the ALLEY IN BLOCK 275, SAN DIEGO LAND & TOWN COMPANY'S ADDITION, in said City, within the limits and as particularly ' described in said Resolution of Intention.

For a particular description of the work reference is hereby made to said Resolution of Intention.

The costs and expenses of said work and improvement are to be assessed upon the district which is more particularly described in said Resolution of Intention.

The said Common Council determined that serial bonds extending over a period of nine years from the second day of January next succeeding the fofteenth day of the next November following their date, bearing interest at the rate of seven per cent. per annum, shall be issued to represent assessments of twenty-five dollars or more for the expenses of said work and improvement, as provided by the Improvement Act of 1911, and amendments thereto.

For further particulars, reference is hereby made to said Resolution of Intention. The City Clerk of said City is hereby directed to post conspicuously for five (5)

days, on or near the Council chamber door of the said Common Council, in the manner and form required by law, a notice with specifications inviting sealed proposals or bids for doing the work ordered; and said Clerk is hereby directed to publish twice in the Evening Tribune, a daily newspaper published and circulated in said City, and hereby designated for that purpose by said Common Council a notice inviting such proposals for doing the said work, and referring to the specifications posted or on file.

Passed and adopted by the Common Council of the said City of San Diego, California, this 5th day of March, 1928, by the following vote, to-wit: AYES-Councilmen Dowell, Maire, McMullen and Seifert

NOES-None

ABSENT-Councilman Bruschi

## HARRY C. CLARK

President of the Common Council of the City of San Diego, California. I HEREBY CERTIFY that the above and foregoing Resolution Ordering Work was passed by the Common Council of the said City of San Diego, at the time and by the vote above stated. ALLEN H. WRIGHT

City Clerk of the City of San Diego, California, and Ex-Officio Clerk of the Common Council of the City of San Diego.

By CLARK M. FOOTE, JR.,

## Deputy.

## RESOLUTION ORDERING WORK NO. 44711 HOWARD AVENUE.

RESOLVED, by the Common Council of the City of San Diego, California, that the public interest and convenience require the work hereinafter described to be done, and therefore the said Common Council hereby orders the following work to be done and improvement to be made in said City, to-wit:

All the Street work described in Resolution of Intention No. 44356 adopted by the Common Council, January 30, 1928, and on file in the Office of the City Clerk of said City, for the grading, paving, sidewalking and curbing of HOWARD AVENUE, in said City, within the limits and as particularly described in said Resolution of Intention.

For a particular description of the work reference is hereby made to said Resolution of Intention.

The costs and expenses of said work and improvement are to be assessed upon the district which is more particularly described in said Resolution of Intention.

The said Common Council determined that serial bonds extending over a period of nine years from the second day of January next succeeding the fifteenth day of the next November following their date, bearing interest at the rate of seven per cent. per annum, shall be issued to represent assessments of twenty-five dollars or more for the expenses of said work and improvement, as provided by the Improvement Act of 1911, and amendments thereto.

For further particulars, reference is hereby made to said Resolution of Intention. The City Clerk of said City is hereby directed to post conspicuously for five (5)

days, on or near the Council chamber door of the said Common Council, in the manner and form required by law, a notice with specifications inviting scaled proposals or bids for doing the work ordered; and said Clerk is hereby directed to publishotwice in the Evening Tribune, a daily newspaper published and circulated in said City, and hereby designated for that purpose by said Common Council a notice inviting such proposals for doing the said work, and referring to the specifications posted or on file.

Passed and adopted by the Common Council of the said City of San Diego, California, this 5th day of March, 1928, by the following, vote, to-wit: AYES-Councilmen Dowell, Maire, McMullen and Seifert NOES-None ABSENT-Councilman Bruschi HARRY C. CLARK President of the Common Council of the City of San Diego, California. I HEREBY CERTIFY that the above and foregoing Resolution Ordering Work was passed by the Common Council of the said City of San Diego, at the time and by the vote above stated. ALLEN H. WKIGHT City Clerk of the City of San Diego, California, and Ex-Officio (SEAL) RESOLUTION ORDERING WORK NO. 44712

(SEAL)

GENTER STREET AND LA JOLLA BOULEVARD.

RESOLVED by the Common Council of the City of San Diego, California, that the public interest and conveniencr require the work hereinafter described to be done, and therefore the said Common Council hereby orders the following work to be done and improvement to be made in said City, to-wit:

All the Street work and improvement described in Resolution of Intention No.44353 adopted by the Common Council, January 30, 1928, and on file in the Office of the City Clerk of said City, for the paving and otherwise improving of GENTER STREET and LA JOLLA BOULEVARD, in said City, within the limits and as particularly described in said Resolution of Intention.

For a particular description of the work reference is hereby made to said Resolution of Intention.

The costs and expenses of said work and improvement are to be assessed upon the district which is more particularly described in said Resolution of Intention.

The said Common Council determined that serial bonds extending over a period of hine yeaar from the second day of January next succeeding the fifteenth day of the next November following their date, bearing interest at the rate of seven per cent. per annum, shall be issued to represent assessments of twenty-five dollars or more for the expenses of said work and improvement, as provided by the Improvement Act of 1911, and amendments thereto.

For further particulars, reference is hereby made to said Resolution of Intention.

The City Clerk of said City is hereby directed to post conspicuously for five (5) days, on or near the Council chamber door of the said Common Council, in the manner and form required by law, a notice with specifications inviting sealed proposals or bids for doing the work ordered; and said Clerk is hereby directed to publish twice in the Evening Tribune, a daily newspaper published and circulated in said City, and hereby designated for that purpose by said Common Council a notice inviting such proposals for doing the said work, and re ferring to the specifications posted or on file.

Passed and adopted by the Common Council of the said City of San Diego, California, this 5th day of March, 1928, by the following vote, to-wit: AYES-Councilmen Dowell, Maire, McMullen and Seifert NOES-None

ABSENT-Councilman Bruschi

HARRY C. CLARK

President of the Common Council of the City of San Diego, California. I HEREBY CERTIFY that the above and foregoing Resolution Ordering Work was passed by the Common Council of the said City of San Diego, at the time and by the vote above stated. ALLEN H. WRIGHT

(SEAL)

City Clerk of the City of San Diego, California, and Ex-Officio Clerk of the Common Council of the City of San Diego. By CLARK M. FOOTE, JR.,

Deputy.

481

RESOLUTION ORDERING WORK NO. 44713

WORKS PLACE, ALLEY IN BLOCK J, UNIVERSITY HEIGHTS SUB-

DIVISION OF PUEBLO LOT 113, AND 30TH STREET.

RESOLVED, by the Common Council of the City of San Diego, California, that the public interest and convenience require the work hereinafter described to be done, and there fore the said Common Council hereby orders the following work to be done and improvement to be made in said City, to-wit:

All the Street work and improvement described in Resolution of Intention No. 44357 adopted by the Common Council, January 30, 1928, and on file in the Office of the City Clerk of said City, for the grading, paving and otherwise improving of WORKS PLACE, ALLEY IN BLOCK J, UNIVERSITY HEIGHTS SUBDIVISION OF PUEBLO LOT 1113, and 30TH STREET, in said City, within the limits and as particularly described in said Resolution of Intention.

For a particular description of the work reference is hereby made to said Resolution of Intention.

The costs and expenses of said work and improvement are to be assessed upon the district which is more particularly described in said Resolution of Intention.

The said Common Council determined that serial bonds extending over a period of nine years from the second day of January next succeeding the fifteenth day of the next November following their date, bearing interest at the rate of seven per cent. per annum, shall be issued to represent assessments of twenty-five dollars or more for the expenses of said work and improvement, asprovided by the Improvement Act of 1911, and amendments thereto.

For further particulars, reference is hereby made to said Resolution of Intention. The City Clerk of said City is hereby directed to post conspicuously for five (5) days, on ornear the Council chamber door of the said Common Council, in the manner and form required by law, a notice with specifications inviting sealed proposals or bids for doing the work ordered; and said Clerk is hereby directed to publish twice in the Evening Tribune. a daily newspaper published and circulated in said City, and hereby designated for that purpose by said Common Council a notice inviting such proposals for doing the said work, and referring to the specifications posted or on file.

Passed and adopted by the Common Council of the said City of San Diego, California, this 5th day of March, 1928, by the following vote, to-wit: AYES-Councilmen Dowell, Maire, McMullen and Seifert NOES-None

ABSENT-Councilman Bruschi

HARRY C. CLARK

resident of the Common Council of the City of San Diego,

California I HEREBY CERTIFY that the above and foregoing Resolution Ordering Work was passed by the Common Council of the said City of San Diego, at the time and by the vote above stated ÁLLEN H. WRIGHT City Clerk of the City of San Diego, California, and Ex-Officio

(SEAL)

Clerk of the Common Council of the City of San Diego. By CLARK M. FOOTE, JR.,

Deputy.

#### **RESOLUTION OF INTENTION NO. 44714**

ALLEY IN BLOCK 26, UNIVERSITY HEIGHTS, AND MADISON AVENUE.

RESOLVED, that it is the intention of the Common Council of the City of San Diego, California, to order the following work to be done and improvement to be made in said City, to-wit:

That the ALLEY IN BLOCK 26, UNIVERSITY HEIGHTS, in said City, between the north line of Madison Avenue and the south line of Adams Avenue, be graded, and paved with a Portland cement concrete pavement, and that cement concrete sewer laterals and appurtenances be constructed therein;

That said work hereinabove described on the ALLEY IN BLOCK 26, UNIVERSITY HEIGHTS, between the north line of Madison Avenue and the south line of Adams Avenue, shall be done to the modified grade shown and indicated upon the plans and profiles on file in the Office of the City Clerk of said City, and hereinafter referred to; and reference is hereby made to said plans and profiles for the description of the grade at which the work is to be done. That portions of MADISON AVENUE, in said City, between the southerly productions of the east and west lines of the Alley in Block 26, University Heights, be graded, and paved with a Portland cement concrete pavement.

All of the said work hereinbefore generally described shall be constructed in the manner, at the locations, within the limits, of the materials, and of the dimensions as shown upon and/in accordance with the plans, profiles, drawings, typical cross-sections and specifications therefor contained in Document No. 218602, on file in the Office of the City Clerk of said City, and copies of which are on file in the Office of the City Engineer of said City, and by this reference thereto all said plans, profiles, drawings, typical crosssections and specifications are made a part hereof.

The said Common Council hereby determines and declares that serial bonds shall be issued to represent each assessment of twenty-five dollars or more remaining unpaid after the full expiration of thirty days from the date of the warrant, to represent the expenses of said work and improvement. Said serial bonds shall extend over a period of nine years from the second day of January next succeeding the fifteenth day of the next November following their date, and an even annual proportion of the principal sum thereof shall be payabhe by coupon on the second day of January every year after the fifteenth day of the next November following their date until the whole is paid. Said bonds shall bear interest at the rate of seven per cent. per annum, interest payable semi-annually by coupon, on all sums unpaid until the whole of said principal and interest are paid. Said bonds shall be issued and the principal and interest thereof shall be paid under and in pursuance of the Improvement Act of 1911, and amendments thereto.

That the contemplated work and improvement hereinbefore mentioned is in the opinion of said Common Council of more than local and ordinary public benefit, and the expenses of such work and improvement are made chargeable upon the district hereinafter described, and said Common Council does hereby declare said district to be the district benefited by said work and improvement, and to be assessed to pay the costs and expenses thereof. Said district is described as follows, to-wit: All that real property in the said City of San Diego included within the exterior boundary lines of said district, as shown upon that certain plat No. 1174, indicating the exterior boundary lines of such district, which plat, approved by the Common Council, is on file in the Office of the City Engineer of said City; excepting therefrom all public Streets, roads, alleys, avenues and highways. Reference is hereby made to said plat for a particular description of such district.

NOTICE IS HEREBY GIVEN, that on Monday, the 2nd day of April, 1928, at 10:00 o'clock A.M., in the Council Chamber of the City Hall of said The City of San Diego, any and all per sons having any objections to the proposed work or improvement, or to the modified grade to which said work is to be done, may appear before said Common Council and show cause why said proposed improvement should not be carried out in accordance with this Resolution.

That the Clerk of said City, be, and he is hereby directed to cause this Resolution of Intention to be published twice in the Evening Tribune, a daily newspaper published and circulated in said City, and hereby designated for that purpose by the Common Council.

That the Street Superintendent of said City shall, after the adoption of this Resolution of Intention, cause to be conspicuously posted along the line of said contemplated work or improvement, at not more than three hundred feet in distance apart, but not less than three in all, notices of the passage of this Resolution of Intention, and when the work to be done is only upon an entire crossing or intersection, or any part thereof, he shall cause such notices to be conspicuously posted in front of each quarter block or irregular block liable to be assessed, and when the work is chargeable upon a district, he shall cause such notices to be conspicuously posted upon all open Streets within such district at not more than three hundred feet in distance apart on each Street so posted; all in the time, form and manner required by law; and thereupon said Superintendent of Streets shall cause to be filed in the Office of the City Clerk of said City, an affidavit showing the posting of said notices of improvement.

The Common Council does not deem it advisable that the Clerk mail copies of the notice of improvement to owners or reputed owners, and he is not required to mail the same.

All of the herein proposed work shall be done in pursuance of an Act of the Legislature of the State of California, designated as the "Improvement Act of 1911", approved April 7, 1911, and mendments thereto.

Passed and adopted by the said Common Council of the said City of San Diego, California, this 5th day of March, 1928, by the following vote, to-wit: AYES-Councilmen Dowell, Maire, McMullen and Seifert NOES-None

ABSENT-Councilman Bruschi

#### HARRY C. CLARK

President of the Common Council of the City of San Diego, California. I HEREBY CERTIFY that the above and foregoing Resolution of Intention was passed by the Common Council of the said City of San Diego, at the time and by the vote above stated. ALLEN H. WRIGHT

City Clerk of the City of San Diego, California, and Ex-Officio Clerk of the Common Council of the City of San Diego.

By CLARK M. FOOTE, J

(SEAL)

|82

Deputy.

## RESOLUTION OF INTENTION NO. 44715

ALLEY IN BLOCK 76, AMENDED MAP OF CITY HEIGHTS, AND LANDIS STREET.

RESOLVED, that it is the intention of the Common Council of the City of San Diego, California, to order the following work to be done and improvement to be made in said City, to-wit:

That the ALLEY IN BLOCK 76, AMENDED MAP OF CITY HEIGHTS, in said City, between the south line of Landis Street and the north line of Dwight Street, be graded, and paved with a Portland cement concrete pavement, and that cement concrete sewer laterals and appurtenances, and copper water service connections and appurtenances be constructed therein;

That a cast iron fire hydrant, connections, fittings and appurtenances be constructed in portions of LANDIS STREET, in said City, between Van Dyke Avenue and 43rd Street.

All of the said work hereinbefore generally described shall be constructed in the manner, at the locations, within the limits, of the materials, and of the demensions as shown upon and in accordance with the plans, profiles, drawings, typical cross-sections and specifications therefor contained in DocumentNo. 219265, on file in the Office of the City Clerk of said City, and copies of which are on file in the Office of the City Engineer of said City, and by this reference thereto all said plans, profiles, drawings, typical cross-sections and specifications are made a part hereof.

The said Common Council hereby determines and declares that serial bonds shall be issued to pepresent each assessment of twenty-five dollars or more remaining unpaid after the full expiration of thirty days from the date of the warrant, to represent the expenses of said work and improvement. Said serial bonds shall extend over a period of nine years from the second day of January next succeeding the fifteenth day of the next November following their date, and an even annual proportion of the principal sum thereof shall be payable by coupon on the second day of January every year after the fifteenth day of the next November following their date until the whole is paid. Said bonds shall bear interest at the rate of seven per cent. per annum, interest payable semi-annually by coupon, on all sums unpaid until the whole of said principal and interest are paid. Said bonds shall be issued and the principal and interest thereof shall be paid under and in pursuance of the Improvement Act of 1911, and amendments thereto.

That the contemplated work and improvement hereinbefore mentioned is in the opinion of said Common Council of more than local and ordinary public benefit, and the expenses of such work and improvement are made chargeable upon the district hereinafter described, and said Common Council does hereby declare said district to be the district benefited by said work and improvement, and to be assessed to pay the costs and expenses thereof. Said district is described as follows, to-wit: All that real property in the said City of San Diego included within the exterior boundary lines of said district, as shown upon that certain plat No. 1225, indicating the exterior boundary lines of such district, which plat, approved by the Common Council, is on file in the Office of the City Engineer of said City; excepting therefrom all public streets, roads, alleys, avenues and highways. Reference is hereby made to said plat for a particular description of such district.

NOTICE IS HEREBY GIVEN, that on Monday, the 2nd day of April, 1928, at 10:00 o'clock A.M., in the Council Chamber of the City Hall of said The City of San Diego, any and all persons having any objections to the proposed work or improvement may appear before said Common Council and show cause why said proposed improvement should not be carried out in accordance with this Resolution.

That the Clerk of said City be, and he is hereby directed to cause this Resolution of Intention to be published twice in the Evening Tribune, a daily newspaper published and circulated in said City, and hereby designated for that purpose by the Common Council.

That the Street Superintendent of said City shall, after the adoption of this Resolution of Intention, cause to be conspicuously posted along the line of said Contemplated work or improvement, at not more than three hundred feet in distance apart, but not less than three in all, notices of the passage of this Resolution of Intention, and when the work to be done is only upon an entire crossing or intersection, or any part thereof, he shall cause such notices to be conspicuously posted in front of each quarter block or irregular block liable to be assessed, and when the work is chargeable upon a district, he shall cause such notices to be conspicuously posted upon all open streets within such district at not more than three hundred feet in distance apart on each Street so posted; all in the time, form and manner required by law; and thereupon said Superintendent of Streets shall cause to be filed in the Office of the City Clerk of said City, an affidavit showing the posting of said notices of improvement.

The Common Council does not deem it advisable that the Clerk mail copies of the

Notice of Improvement to owners or reputed owners, and he is not required to mail the same. All of the herein proposed work shall be done in pursuance of an Act of the Legislature of the State of California, designated as the "Improvement Act of 1911," approved April 7, 1911, and amendments thereto.

Passed and adopted by the said Common Council of the said City of San Diego, California, this 5th day of March, 1928, by the following vote, to-wit: AYES-Councilmen Dowell, Maire, McMullen and Seifert NOES-None

ABSENT-Councilman Bruschi

## HARRY C. CLARK

President of the Common Council of the City of San Diego, California I HEREBY CERTIFY that the above and foregoing Resolution of Intention was passed by the Common Council of the said City of San Diego, at the time and by the vote above stated. ALLEN H. WRIGHT

(SEAL)

City Clerk of the City of San Diego, California, and Ex-Officio Clerk of the Common Council of the City of San Diego.

By CLARK M. FOOTE, JR., Deputy.

#### RESOLUTION OF INTENTION NO. 44716 CLAY AVENUE.

RESOLVED, that it is the intention of the Common Council of the City of San Diego, California, to order the following work to be done and improvement to be made in said City, to-wit:

Thatportions of CLAY AVENUE, in said City, between the east line of 28th Street and the west line of Bancroft Street, be paved with a two-inch asphalt concrete wearing surface laid upon a four-inch asphalt concrete base, and that cement concrete curbs, cement concrete sidewalks, cast iron water main, connections, fittings and appurtenances, cast iron gate valves, valve boxes and covers, and copper water service connections and appurtenances be constructed therein. All of the said work hereinbefore generally described shall be constructed in the manner, at the locations, within thelimits, of the materials, and of the dimensions as shown upon and in accordance with the plans, profiles, drawings, typical cross-sections and specifications therefor contained in Document No. 218935, on file in the Office of the City Clerk of said City, and copies of which are on file in the Office of the City Engineer of said City, and by this reference thereto all said plans, profiles, drawings, typical cross-sections and specifications are made a part hereof. The said Common Council hereby determines and declares that serial bonds shall be issued to represent each assessment of twenty-five dollars or more remaining unpaid after the full expiration of thirty days from the date of the warrant, to represent the expenses of said work and improvement. Said serial bonds shall extend over a period of nine years from the second day of January next succeeding the fifteenth day of the next November following their date, and an even annual proportion of the principal sum thereof shall be payable by coupon on the second day of January every year after the fifteenth day of the next November following their date until the whole is paid. Said bonds shall bear interest at the rate of seven per cent. per annum, interest payable semi-annually by coupon, on all sums unpaid until the whole of said principal and interest are paid. Said bonds shall be issued and the principal and interest thereof shall be paid under and in pursuance of the Improvement Act of 1911, and amendments thereto. That the contemplated work and improvement hereinbefore mentioned is in the opinion of said Common Council of more than local and ordinary public benefit, and the expenses of such work and improvement are made chargeable upon the district hereinafter described, and said Common Council does hereby declare said district to be the district benefited by said work and improvement, and to be assessed to pay the costs and expenses thereof. Said district is described as follows, to-wit: All that real property in the said City of San Diego included within the exterior boundary lines of said district, as shown upon that certain plat No. 1219, indicating the exterior boundary lines of such district, which plat, approved by the Common Council, is on file in the Office of the City Engineer of said City; excepting therefrom all public streets, roads, alleys, avenues and highways. Reference is hereby made to said plat for a particular description of such district.

NOTICE IS HEREBY GIVEN, that on Monday, the 2nd day of April, 1928, at 10:00 o'clock A.M., in the Council Chamber of the City Hall of said The City of San Diego, any and all persons having any objections to the proposed work or improvement may appear before said Common Council and show cause why said proposed improvement should not be carried out in accordance with this Resolution.

That the Clerk of said City be, and he is hereby directed to cause this Resolution of Intention to be published twice in the Evening Tribune, a daily newspaper published and circulated in said City, and hereby designated for that purpose by the Common Council.

That the Street Superintendent of said City shall, after the adoption of this Resolution of Intention, cause to be conspicuously posted along the line of said contemplated work or improvement, at not more than three hundred feet in distance apart, but not less than three in all, notices of the passage of this Resolution of Intention, and when the work to be done is only upon an entire crossing or intersection, or any part thereof, he shall cause such notices to be conspicuously posted in front of each quarter block or irregular block liable to be assessed, and when the work is chargeable upon a district, he shall cause such notices to be conspicuously posted upon all open Streets within such district at not more than three hundred feet in distance apart on each Street so posted; all in the time, form and manner required by law; and thereupon said Superintendent of Streets shall cause to be filed in the Office of the City Clerk of said City, an affidavit showing the posting of said notices of improvement.

The Common Councildoes not deem it advisable that the Clerk mail copies of the Notice of the Improvement to owners or reputed owners, and he is not required to mail the same.

All of the herein proposed work shall be done in pursuance of an Act of the Legislature of the State of California, designated as the "Improvement Act of 1911," approved April 7, 1911, and amendments thereto.

Passed and adopted by the said Common Council of the said City of San Diego, California, this 5th day of March, 1928, by the following vote, to-wit: AYES-Councilmen Dowell, Maire, McMullen and Seifert NOES-None

ABSENT-Councilman Bruschi

(SEAL)

ι.

#### HARRY C. CLARK

President of the Common Council of the City of San Diego, California I HEREBY CERTIFY that the above and foregoing Resolutioncof Intention was passed by the Common Council of the said City of San Diego, at the time and by the vote above stated. ALLEN H. WRIGHT

City Clerk of the City of San Diego, California, and Ex-Officio Clerk of the Common Council of the City of San Diego. By CLARK M. FOOTE, JR.,

Deputy.

## RESOLUTION OF INTENTION NO. 44717

EAST-AND-WEST ALLEY IN BLOCK O, VALLE VISTA TERRACE.

RESOLVED, that it is the intention of the Common Council of the City of San Diego, California, to order the following work to be done and improvement to be made in said City, to-wit:

That the east-and-west ALLEY IN BLOCK O, VALLE VISTA TERRACE; in said City, between the southeasterly line of Panorama Drive and the northerly production of the easterly line of Lot 22, Block O, Valle Vista Terrace, be graded, and paved with a Portland cement concrete pavement, and that cement concrete sewer lateral and appurtenances, and cement concrete curbs be constructed therein.

All of the said work hereinbefore generally described shall be constructed in the manner, at the locations, within the limits, of the materials, and of the dimensions as shown upon and in accordance with the plans, profiles, drawings, typical cross-sections and specifications therefor contained in Document No. 218925, on file in the Office of the City Clerk of said City, and copies of which are on file in the Office of the City Engineer of said City, and by this reference thereto all said plans, profiles, drawings, typical cross-sections and specifications are made a part hereof.

The said Common Council hereby determines and declares that serial bonds shall be issued to represent each assessment of twenty-five dollars or more remaining unpaid after the full expiration of thirty days from the date of the warrant, to represent the expenses of said work and improvement. Said serial bonds shall extend over a period of nine years from the second day of January next succeeding the fifteenth day of the next November following their date, and an even annual proportion of the principal sum thereof shall be payable by coupon on the second day of January every year after the fifteenth day of the next November following their date until the whole is paid. Said bonds shall bear interest at the rate of seven per cent. per annum, interest payable semi-annually by coupon, on all sums unpaid until the whole of said principal and interest are paid. Said bonds shall be issued and the principal and in terest thereof shall be paid under and in pursuance of the Improvement Act of 1911, and amendments thereto. That the contemplated work and improvement hereinbefore mentioned is in the opinion of said Common Council of more than local and ordinary public benefit, and the expenses of such work and improvement are made chargeable upon the district hereinafter described, and said Common Council does hereby declare said district to be the district benefited by said work and improvement, and to be assessed to pay the costs and expenses thereof. Said district is described as follows, to-wit: All that real property in the said City of San Diego included within the exterior boundary lines of said district, as shown upon that certain plat No.1217, indicating the exterior boundary lines of such district, which plat, approved by the Common Council, is on file in theOffice of theCity Engineer of said City; excepting therefrom all public streets, roads, alleys, avenues and highways. Reference is hereby made to said plat for a particular description of such district. NOTICE IS HEREBY GIVEN, that on Monday, the 2nd day of April, 1928, at 10:00 o'clock A.M., in the Council Chamber of the City Hall of said The City of San Diego, any and all persons having any objections to the proposed work or improvement may appear before said Common Council and show cause why said proposed improvement should not be carried out in accordance with this Resolution.

That the Clerk of said City be, and he is hereby directed to cause this Resolution of Intention to be published twice in the Evening Tribune, a daily newspaper published and circulated in said City, and hereby designated for that purpose by the Common Council. That the Street Superintendent of said City shall, after the adoption of this Resolution of Intention, cause to be conspicuously posted along the line of said contemplated work or improvement, at not more than three hundred feet in distance apart, but not less than three in all, notices of the passage of this Resolution of Intention, and when the work to be done is only upon an entire crossing or intersection, or any part thereof, he shall cause such notices to be conspicuously posted in front of each quarter block or irregular block liable to be assessed, and when the work is chargeable upon a district, he shall cause such notices to be conspicuously posted upon all open Streets within such district at not more than three hundred feet in distance apart on each Street so posted; all in the time, form and manner required by law; and thereupon said Superintendent of Streets shall cause to be filed in the Office of the City Clerk of said City, an affidavit showing the posting of said notices of improvement.

The Common Council does not deem it advisable that the Clerk mail copies of the Notice of Improvement to owners or reputed owners, and he is not required to mail the same.

All of the herein proposed work shall be done in pursuance of an Act of the Legislature of the State of California, designated as the "Improvement Act of 1911," approved April 7, 1911, and amendments thereto.

Passed and adopted by the said Common Council of the said City of San Diego, California, this 5th day of March, 1928, by the following vote, to-wit: AYES-Councilmen Dowell, Maire, McMullen and Seifert NOES-None

ABSENT-Councilman Bruschi

HARRY C. CLARK

Deputy.

President of the Common Council of the City of San Diego, California. I HELEBY CERTIFY that the above and foregoing Resolution of Intention was passed by the Common Council of the said City of San Diego, at the time and by the vote above stated. ALLEN H. WRIGHT

City Clerk of the City of San Diego, California, and Ex-Officio Clerk of the Common Council of the City of San Diego. By CLARK M. FOOTE, JR.,

(SEAL)

## RESOLUTION OF INTENTION NO. 44718 WEBSTER AVENUE AND 28TH STREET.

RESOLVED, that it is the intention of the Common Council of the City of San Diego, California, to order the following work to be done and improvement to be made in said City, to-wit:

That portions of Webster Avenue, in said City, between the east line of 28th Street and the west line of Bancroft Street, be paved with a two-inch asphalt concrete wearing surface laid upon a four-inch asphalt concrete base, and that cement concrete curbs, cement concrete sidewalks, cast iron water main, connections, fittings and appurtenances, cast iron fire hydrants, connections, fittings and appurtenances, cast iron gate valves, valve boxes and covers, and copper water service connections and appurtenances be constructed therein;

That a cast iron water main, connections, fittings and appurtenances, cast iron gate valve, valve box and cover be constructed in portions of 28TH STREET, in said City, between the westerly productions of the north and south lines of Webster Avenue.

All of the said work hereinbefore generally described shall be constructed in the manner, at the locations, within the limits, of the materials, and of the dimensions as shown upon and in accordance with theplans, profiles, drawings, typical cross-sections and specifications therefor contained in Document No. 218939, on file in the Office of the City Clerk of said City, and copies of which are on file in the Office of the City engineer of said City, and by this reference thereto all said plans, profiles, drawings, typical cross-sections and specifications are made a part hereof.

The said Common Council hereby determines and declares that serial bonds shall be issued to represent each assessment of twenty-five dollars or more remaining unpaid after the full expiration of thirty days from the date of the warrant, to represent the expenses of said work and improvement. Said serial bonds shall extend over a period of nine years from the second day of January next succeeding the fifteenth day of the next November following their date, and an even annual proportion of the principal sum thereof shall be payable by coupon on the second day of Janu ry every year after the fifteenth day of the next November following their date until the whole is paid. Said bonds shall bear interest at the rate of seven per cent. per annum, interest payable semi-annually by coupon, on all sums unpaid until the whole of said principal and interest are paid. Said bonds shall be issued and the principal and interest thereof shall be paid under and in pursuance of the Improvement Act of 1911, and amendments thereto.

That the contemplated work and improvement hereinbefore mentioned is in the opinion of said Common Council of more than local and ordinary public benefit, and the expesses of such work and improvement are made chargeable upon the district hereinafter described, and said Common Council does hereby declare said district to be the district benefited by said work and improvement, and to be assessed to pay the costs and expenses thereof. Said district is described as follows, to-wit: All that real property in the said City of San Diego included within the exterior boundary lines of said district, as shown upon that certain plat No. 1218, indicating the exterior boundary lines of such district, which plat, approved by the Common Council, is on file in the Office of the City Engineer of said City; excepting therefrom all public streets, roads, alleys, avenues and highways. Reference is hereby made to said plat for a particular description of such district. NOTICE IS HEREBY GIVEN, that on Monday, the 2nd day of April, 1928, at 10:00 o'clock A.M., in the Council Chamber of the City Hall of said The City of San Diego, any and all persons having any objections to the proposed work or improvement may appear before said Common Council and show cause why said proposed improvement should not be carried out in accordance with this Resolution.

That the Clerk of said City be, and he is hereby directed to cause this Resolution of Intention to be published twice in the Evening Tribune, a daily newspaper published and circulated in said City, and hereby designated for that purpose by the Common Council.

That the Street Superintendent of said City shall, after the adoption of this Resolution of Intention, cause to be conspicuously posted along the line of said contemplated work or improvement, at not more than three hundred feet in distance apart, but not less than three in all, notices of the passage of this Resolution of Intention, and when the work to be done is only upon an entire crossing or intersection, or any part thereof, he shall cause such notices to be conspicuously posted in front of each quarter block or irregular block liable to be assessed, and when the work is chargeable upon a district, he shall cause such notices to be conspicuously posted upon all open Streets within such district at not more than three hundred feet in distance apart on each Street so posted; all in the time, form and manner required by law; and thereupon said Superintendent of Streets shall cause

Ϋ́,

to be filed in the Office of the City Cherk of said City, an affidavit showing the posting of said notices of improvement. The Common Council does not deem it advisable that the Clerk mail copies of the Notice of Improvement to owners or reputed owners, and he is not required to mail the same. All of the herein proposed work shall be done in pursuance of an Act of the Legislature of the State of California, designated as the "Improvement Act of 1911," approved April 7, 1911, and amendments thereto. Passed and adopted by the Said Common Council of the said City of San Diego, California, this 5th day of March, 1928, by the following vote, to-wit: AYES-Councilmen Dowell, Maire, McMullen and Seifert NOES-None ABSENT-Councilman Bruschi HARRY C. CLARK President of the Common Council of the City of San Diego, California. I HEREBY CERTIFY that the above and foregoing Resolution of Intention was passed by the Common Council of the said City of San Diego, at the time and by the vote above stated. ALLEN H. WRIGHT City Clerk of the City of San Diego, California, and Ex-Officio Clerk of the Common Council of the City of San Diego. (SEAL) By CLARK M. FOOTE, JR., Deputy. RESOLUTION NO. 44719 DIRECTING NOTICE INVITING SEALED PROPOSALS. NEWPORT AVENUE LIGHTING DISTRICT NO. 2. BE IT RESOLVED by the Common Council of the City of San Diego, California, as follows: That the City Clerk of the City of San Diego, California, be, and he hereby is, directed to publish for two days, in the newspaper hereinafter designated, in the manner and form required by law, notice inviting sealed proposals or bids for doing all of the following work, to-wit: The furnishing of electric current for the lighting of NEWBORT AVENUE, between the northwesterly curb line of Sunset Cliffs Boulevard and the southeasterly curb line of Cable Street, in the City of San Diego, California; together with the maintenance of the posts, wires, conduits and lamps on saidStreet, within said limits. Such furnishing of electric current and such maintenance of appliances shall be for the period of one year and one day from and after the 13th day of August, 1927, to-wit, to and including the 13th day of August, 1928, All of said work shall be done strictly in accordance with the plans and specifica tions contained in the report of the City Engineer of said City, being document entitled: "Engineer's Report for Newport Avenue Lighting District No. 2," filed January 14, 1928, in the Office of the City Clerk of said City. That the Evening Tribune, a daily newspaper, published and circulated and of general circulation in said City of San Diego, is hereby designated as the newspaper in which said notice inviting sealed proposals for doing the said work, shall be published, in the manner and form, and by the persons required by law. Passed and adopted by the said Common Council of the said City of San Diego, California, this 5th day of March, 1928, by the following vote, to-wit: AYES-Councilmen Dowell, Maire, McMullen and Seifert NOES-None ABSENT-Councilman Bruschi HARRY C. CLARK President of the Common Council of the City of San Diego, California I HEREBY CERTIFY that the above and foregoing Resolution was passed by the Common Council of the said City of San Diego, at the time and by the vote, above stated. ALLEN H. WRIGHT City Clerk of the City of San Diego, California, and Ex-Officio Clerk of the Common Council of said City of San Diego. (SEAL) By CLARK M. FOOTE, JR., Deputy. RESOLUTION NO. 44720 APPOINTING TIME AND PLACE FOR HEARING PROTESTS, AND DIRECTING CLERK TO GIVE NOTICE OF SAID HEARING. GARNET STREET LIGHTING DISTRICT NO. 1.

WHEREAS, the City Engineer of the City of San Diego, California, having made and filed on the 2nd day of March, 1928, with the Clerk of the Common Council of said City of San Diego, a report, in writing, as required by Resolution of Intention No. 44567, adopted by said Common Council on the 20th day of February, 1928, and on file in the Office of the City Clerk of said City, and said Clerk having presented the said report to said Common Council for consideration, and said report appearing in all particulars to be in the form and substance required by law, NOW THEREFORE,

BE IT RESOLVED, by the Common Council of the City of San Diego, as follows:

That Monday, the 2d day of April, 1928, at 10:00 of clock in the fore noon of said day, and the Council Chamber on the second floor of the City Hall, situate on the southwest corner of Fifth and G Streets, in saidCity of San Diego, be, and the same hereby are, appointed as the time and place for hearing protests in relation to the following proposed improvement, to-wit:

The furnishing of electric current for the lighting of the ornamental Street lights on GARNET STREET, between the southwesterly curb line of Cass Street and the northeasterly line of Ocean Boulevard, in the City of San Diego, California; together with the maintenance of the posts, wires, conduits and lamps on said Garnet Street, within the limits above mentioned. Such furnishing of electric current and such maintenance of appliances shall be for theperiod of one year from and after the 25th day of April, 1928, to-wit, to and including the 24th day of April, 1929.

All of said work shall be done strictly in accordance with the plans and specifications contained in thereport of the City Engineer of said City, being Document entitled: "Engineer's Report for Garnet Street Lighting District No. 1", on file in the Office of the City Clerk of said City.

And said Clerk of said Common Council is hereby directed to cause to be conspicuously posted along all Streets and parts of Streets and other public places and rights of way owned or held by said City where any work or improvement described in said Resolution of Intention is to be done or made, notices of thepassage of said Resolution of Intention and of the filing of said report, in the manner and in the form required by law, and shall also cause a notice similar in substance to be published by two consecutive insertions in the Evening Tribune, a daily newspaper published and circulated in the City of San Diego, said newspaper being hereby designated by said Common Council for that purpose.

and the second 
And said Clerk is hereby further directed to post and publish the said notice, as above provided, at least ten days before the date set for the hearing of said protests. Passed and adopted by the said Common Council of the said City of San Diego,

California, this 5th day of March, 1928, by the following vote, to-wit: AYES-Councilmen Dowell, Maire, McMullen and Seifert NOES-None ABSENT-Councilman Bruschi

HARRY C. CLARK President of the Common Council of the City of San Diego, California. I HEREBY CERTIFY that the above and foregoing Resolution was passed by the Common Council of the said City of San Diego, at the time and by the vote, above stated. ALLEN H. WRIGHT

(SEAL)

City Clerk of the City of San Diego, California, and Ex-Officio Clerk of the Common Council of the City of San Diego. By CLARK M. FOOTE, JR., Deputy.

RESOLUTION ORDERING WORK NO. 44721 ALLISON STREET.

RESOLVED; by the Common Council of the City of San Diego, California, that the public interest and convenience of said City require the work hereinafter described to be done, and the time prescribed during which objections to said work and improvement might be made having expired, and o objection thereto having been made, and said Common Council hereby finding that no assessment is necessary therefor:

NOW, THEREFORE, the said Common Council hereby orders the following work to be done in said City, to-wit:

The closing of that portion of ALLISON STREET, in the City of San Diego, California, described as follows: All that portion of ALLISON STREET, between the south line of Turquoise Street and the north line of Tourmaline Street, lying west of the northerly prolongation of the west line of Allison Street; excepting therefrom the intersections of Allison Street with the Alley in Block 4, Ocean Villa Tract, with the Alley in Block 1, Ocean Villa Tract, and with Sapphire Street;

And the said portion of said Street is hereby closed.

Passed and adopted by the said Common Council of the said City of San Diego, California, this 5th day of March, 1928, by the following vote, to-wit: AYES-Councilmen Dowell, Maire, McMullen and Seifert NOES-None

ABSENT-Councilman Bruschi

HARRY C. CLARK

President of the Common Council of the City of San Diego, California I HEREBY CERTIFY that the above and foregoing Resolution was passed by the Common Council of the said City of San Diego, at the time and by the vote, above stated.

ALLEN H. WRIGHT

City Clerk of the City of San Diego, California, and Ex-Officio Clerk of the Common Council of the City of San Diego. By CLARK M. FOOTE, JR.,

Deputy

(SEAL)

## RESOLUTION CHANGING GRADE NO. 44722 NICHOLS STREET.

WHEREAS; all the acts and things mequired by law to confer jurisdiction upon the Common Council of the City of San Diego, California, to order the change of the grade of NICHOLS STREET, in said City, between the southeasterly line of Rosecrans Street and the northwesterly line of San Antonio Street, as described in Resolution of Intention No. 44131, on file in the Office of the City Clerk of said City, have been done, and no protests against such proposed change or modification of grade having been filed with the Clerk of said Council within the time provided by law, NOW, THEREFORE, BE IT RESOLVED, that the Common Council of the City of San Diego, California, here

by orders the change and modification of the grade of said Nichols Street, between said points, to be made as proposed by and described in said Resolution of Intention, as follows, to-wit:

At the intersection of the southwesterly line of Nichols Street and the southeaster ly line of Rosecrans Street, the grade elevation to remain at 41.00 feet.

At the intersection of the northeasterly line of Nichols Street and the southeasterly line of Rosecrans Street, the grade elevation to remain at 41.50 feet.

At theintersection of the northeasterly line of Nichols, Street with the northwestm erly line of San Antonio Street, change the grade elevation from 8.0 feet to 15.50 feet.

At the intersection of the southwesterly line of Nichols Street with the northwesterly line of San Antonio Street, change the grade elevation from 7.5 feet to 16.00 feet.

And the grades of said Nichols Street, between the points hereinbefore mentioned, shall be of a uniform ascent and descent.

All of said grade elevations to be above the datum line of levels, as fixed by Ordinance No. 3950 of the Ordinances of said City.

That The evening Tribune, a daily newspaper published and circulated, and of general circulation, in the said City of San Diego, be, and it is hereby designated as the newspaper in which this Resolution Ordering change of grade shall be published for two days, in the manner and by the persons required by law.

That the Clerk of said City of San Diego be, and he is hereby directed to cause this Resolution Ordering change of grade to be published by two insertions in said daily newspaper in the manner required by law.

Passed and adopted by the said Common Council of the said City of San Diego, California, this 5th day of March, 1928, by the following vote, to-wit: AYES-Councilmen Dowell, Maire, McMullen and Seifert

NOES-None

ABSENT-Councilman Bruschi

HARRY C. CLARK

Presidentof the Common Council of the City of San Diego, California. I HEREBY CERTIFY that the above and foregoing Resolution was passed by the Common Council of the said City of San Diego, at the time and by the vote, above stated. ALLEN H. WRIGHT City Clerk of the City of San Diego, California, and Ex-Officio (SEAL) Clerk of the Common Council of the City of San Diego.

By CLARK M. FOOTE, JR.,

Deputy

## RESOLUTION CHANGING GRADE NO. 44723 SOLEDAD AVENUE.

WHEREAS, all the acts and things required by law to confer jurisdiction upon the Common Council of the City of San Diego, California, to order the change of the grade of SOLEDAD AVENUE, in said City, between a radial line drawn southwesterly from the intersection of the easterly line of Whitefield Place to the northeasterly line of Soledad Avenue, and a line drawn from the most southerly corner of Lot 10, Block D, Resubdivision of Villa Tract, La Jolla Park, according to Map thereof No. 1535, on file in the Office of the County Recorder of San Diego County, California, to the most easterly corner of Lot 1, Block F, said Resubdivision of Villa Tract, La Jolla Park, as described in Resolution of Intention No. 44206, on file in the Office of the City Clerk of said City, have been done, and no protests against such proposed change or modification of grade having been filed with the Clerk of said Council within the time provided by law, NOW, THEREFORE,

BE IT RESOLVED, that the Common Council of the City of San Diego, California, hereby orders the change and modification of the grade of said SOLEDAD AVENUE, between said points, to be made as proposed by and described in said Resolution of Intention, as follows, to-wit:

At the intersection of the northerly line of Soledad Avenue with the easterly line of Whitefield Place, change the grade elevation from 197.00 feet to 196.27 feet;

At a point in thenortherly line of Soledad Avenue, 118.48 feet easterly from the last described point, change the grade elevation from 211.93 feet to 209.60 feet;

At a point in the northeasterly line of Soledad Avenue 24.17 feet southeasterly from the last described point, change the grade elevation from 215.55 feet to 211.70 feet; At a point in the northeasterly line of Soledad Avenue 24.17 feet southeasterly

from the last described point, change the grade elevation from 218.70 feet to 213.60 feet;

At a point on reverse curve in the northeasterly line of Soledad Avenue lying 24.17 feet southeasterly from thelast described point, change the grade elevation from 222.00 feet to 214.83 feet;

At a point in the northeasterly line of Soledad Avenue 16.50 feet southeasterly from the said point of reverse curve, change the grade elevation from 226.13 feet to 215.72 feet;

At a pointin thenortheasterly line of Soledad Avenue, where it intersects a straight line joining the most southerly corner of Lot 10, Block D, Resubdivision of Villa Tract, La Julla Park, with the most easterly corner of Lot 1, Block F, of said Resubdivision of Villa Tract, La Jolla Park, change the grade elevation from 230.25 feet to 216.24 feet;

At a point in the southwesterly line of Soledad Avenue, where it intersects the said described straight line, change the grade elevation from 230.25 feet to 216.00 feet.

At a point in the southwesterly line of Soledad Avenue, where it intersects the southerly line of Kearsarge Road, change the grade elevation from 220.08 feet to 215.15 feet;

At the point of compound curve in the southwesterly line of Soledad Avenue, located in the northerly line of Lot 1, Block E, of said Resubdivision of Villa Tract, La Jolla Park, being also the intersection of the southwesterly line of Soledad Avenue with the northerly line of Kearsarge Road, change the grade elevation from 203.78 feet to 201.20 feet;

At a point in the southerly line of Soledad Avenue, 36.10 feet westerly from the last described point, the grade elevation to remain at 197.00 feet.

And the grade of said SOLEDAD AVENUE, between the points hereinbefore mentioned, shall have a uniform ascent and descent, and the center line of said Street shall have an average elevation of the opposite curb grades.

All of said grade elevations to be above the datum line of levels, as fixed by Ordinance No. 3950 of the Ordinances of said City.

That the Evening Tribune, a daily newspaper published and circulated, and of general circulation, in the said City of San Diego, be, and it is hereby designated as the newspaper in which this resolution ordering change of grade shall be published for two days, in the manner and by the persons required by law.

That the Clerk of said City of San Diego be, and he is hereby directed to cause this Resolution Ordering Change of Grade to be published by two insertions in said daily newspaper in the manner required by law.

Passed and adopted by the said Common Council of the said City of San Diego, California, this 5th day of March, 1928, by the following vote, to-wit: AYES-Councilmen Dowell, Maire, McMullen and Seifert NOES-None

ABSENT-Councilman Bruschi

## HARRY C. CLARK

President of the Common Council of the City of San Diego, California I HEREBY CERTIFY that the above and foregoing Resolution was passed by the Common Council of the said City of San Diego, at the time and by the vote, above stated. ALLEN H. WRIGHT

City Clerk of the City of San Diego, California, and Ex-Officio Clerk of the Common Council of the City of San Diego.

(SEAL)

By CLARK M. FOOTE, JR., Deputy

#### RESOLUTION NO. 44724

WHEREAS, the State Department of Education of the State of California is about to make a selection of a site in the County of San Diego for a State College; and

WHEREAS, all offers of property for such a site must be made on or before March 5th, 1928; and

WHEREAS, the City of San Diego is the owner of the West Half of Pueblo Lot 1780 and all of Pueblo Lot 1781, containing 240 acres, more or less; NOW, THEREFORE, BE IT RESOLVED by the Common Council of the City of San Diego

NOW, THEREFORE, BE IT RESOLVED by the Common Council of the City of San Diego as follows:

That said Common Council hereby agrees that in the event said State Department of Education should desire and decide to locate said State College upon part of the lands owned by the City of San Diego in said Pueblo Lots 1780 and/or 1781, the Common Council will and shall promptly pass and adopt an Ordinance authorizing the sale and grant, for a nominal consideration, to the State of California, of such of the City of San Diego's said lands, not to exceed 240 acres, as said State Department of Education may deem necessary for the purpose above mentioned, and shall and will thereafter duly cause said Ordinance to be submitted to the electors of the City of San Diego for ratification at the next special or general municipal election held in said City of San Diego.

Passed and adopted by the said Common Council of the said City of San Diego, California, this 5th day of March, 1928, by the following vote, to-wit: AYES-Councilmen Dowell, Maire, Mc<sup>M</sup>ullen and Seifert NOES-None

ABSENT-Councilman Bruschi

HARRY C. CLARK

President of the Common Council of the City of San Diego, California.

I HEREBY CERTIFY that the above and foregoing Resolution was passed by the Common Council of the said City of San Diego, at the time and by the vote, above stated. ALLEN H. WRIGHT City Clerk of the City of San Diego, California, and Ex-Officio

Clerk of the Common Council of the City of San Diego.

(SEAL)

## RESOLUTION NO. 44725

BE IT RESOLVED by the Common Council of the City of San Diego, as follows: That the City Engineer is hereby directed to furnish this Common Council with a Map showing the location of the Old Town Bridge and the land on which the same is constructed together with the land near the abutments of said bridge;

That the Purchasing Department, acting through its real estate deputy, ascertain the ownership of the land upon which said bridge is constructed and the land immediately adjacent thereto.

BE IT FURTHER RESOLVED, that, if it develops that said land is owned by the United States Government, Lowis C. Maire, Councilman of said City, be authorized and instructed to communicate with Congressman Phil Swing, having in view the passage of an Act by Congress whereby the City of San Diego-will be given control of said lands; and that

the legal description of the land sought to be acquired be furnished to Congressman Swing. Passed and adopted by the said Common Council of the said City of San Diego, California, this 5th day of March, 1928, by the following vote, to-wit: AYES-Councilmen Dowell, Maire, McMullen and Seifert NOES-None

ABSENT-Councilman Bruschi

HARRY C. CLARK President of the Common Council of the City of San Diego, California. I HEREBY CERTIFY that the above and foregoing Resolution was passed by the Common Council of the said City of San Diego, at the time and by the vote, above stated. ALLEN H. WRIGHT

City Clerk of the City of San Diego, California, and Ex-Officio Clerk of the Common Council of the City of San Diego. By CLARK M. FOOTE, JR.,

489

By CLARK M. FOOT, JR.,

Deputy.

Deputy

(SEAL)

## RESOLUTION NO, 44726

BE IT RESOLVED by the Common Council of the City of San Diego, as follows: That the Diagram of the property affected or benefited by the work of improvement to be done on El Cajon Avenue, 58th Street, et al, paving, in said City of San Diego, as described in Resolution of Intention No. 40163, and to be assessed to pay the expenses there of, which said diagram has been made by the City Engineer of the City of San Diego, California, pursuant to directions from this Common Council, and which said diagram is dated March 2nd, 1928, be, and the same is hereby approved.

And the Clerk of said City is directed at the same time of this approval, to certify the fact and date thereof, and to immediately deliver said diagram so certified to the Superintendent of Streets of said City.

## RESOLUTION NO. 44727

BE IT RESOLVED by the Common Council of the City of San Diego, as follows: That the Diagram of the property affected or benefited by the work of improvement to be done on Grading Palomar Avenue, Retaheim Way, et al., in said City of San Diego, as described in Resolution of Intention No. 42834, and to be assessed to pay the expenses there-of, which said diagram has been made by the City Engineer of the City of San Diego, California, pursuant to directions from this Common Council, and which said diagram is dated March 2nd,

1928, be, and the same is hereby approved. And the Clerk of said is directed at the same time of this approval, to certify the fact and date thereof, and to immediately deliver said diagram so certified to the Superintendent of Streets of said City.

## RESOLUTION NO. 44728

BE IT RESOLVED by the Common Council of the City of San Diego, as follows: That the Diagram of the property affected or benefited by the work of improvement to be done on Grading Ellison Place in said City of San Diego, as described in Resolution of Intention No. 42959, and to be assessed to pay the expenses thereof, which said diagram has been made by the City Engineer of the City of San Diego, California, pursuant to directions from this Common Council, and which said diagram is dated March 2nd, 1928, be, and the same is hereby approved. And the Clerk of said City is directed at the same time of this approval, to certify the fact and date thereof, and to immediately deliver said diagram so certified to the Superintendent of Streets of said City.

#### RESOLUTION NO. 44729

BE IT RESOLVED by the Common Council of the City of San Diego, as follows:

That the Diagram of the property affected or benefited by the work of improvement to be doneon Paving Pescadero Avenue, Bermuda Avenue, et al., in said City of San Diego, as described in Resolution of Intention No. 43583, and to be assessed to pay the expenses there of, which said diagram has been made by the City Engineer of the City of San Diego, Califor nia, pursuant to directions from this Common Council, and which said diagram is dated March 2nd, 1928, be, and the same is hereby approved.

And the Clerk of said City is directed at the same time of this approval, to certify the fact and date thereof, and to immediately deliver said diagram so certified to the Superintendent of Streets of said City;

RESOLUTION NO. 44730

DIRECTING NOTICE OF FILING OF ASSESSMENT AND OF THE TIME AND PLACE OF HEARING THEREOF.

RESOLVED, by the Common Council of the City of San Diego, California:

That the City Clerk of said City be, ane he is hereby, authorized and directed to give notice of the filing by the Superintendent of Streets of said City of his Assessment No. 1117, made to cover the costs and expenses of the work done upon ALLEY, BLOCK 58, AMENDED MAP OF CITY HEIGHTS in said City, under Resolution of Intention No. 42523, adopted August 1, 1927, by said Council and also of the time and the place, to be therein fixed by said Clerk, when all persons interested in said work or assessment will be heard by said Common Council, by posting, mailing and publishing such notice in manner and form required by law, requiring all persons interested therein and feeling aggrieved thereby, to file in writing their appeals therefrom, prior to the day fixed for said hearing. Such notice shall be published twice in the EVENING TRIBUNE, a newspaper published and circulated daily in said City (except Sunday) and hereby designated for that purpose. The first publication of such notice

shall be not less than fifteen (15) days before the time fixed for such hearing.

R E S O L U T I O N NO. 44731 DIRECTING NOTICE OF FILING OF ASSESSMENT AND OF THE TIME AND PLACE OF HEARING THEREOF.

RESOLVED, by the Common Council of the City of San Diego, California: That the City Clerk of said City be, and he is hereby, authorized and directed to give notice of the filing by the Superintendent of Streets of said City of his assessment No. 1112, made to cover the costs and expenses of the work done upon Georgia Court and Florida Street in said City, under Resolution of Intention No. 42526, adopted August 1,1927, by said Council and also of thetime and the place, to be therein fixed by said Clerk, when all persons interested in said work or assessment will be heard by said Common Council, by posting, mailing and publishing such notice in manner and form required by law, requiring all persons interested therein and feeling aggrieved thereby, to file in writing their appeals therefrom, prior to the day fixed for said hearing. Such notice shall be published twice in the EVENING TRIBUNE, a newspaper published and circulated daily in said City (except Sunday) and hereby designated for that purpose. The first publication of such notice shall be not less than fifteen (15) days before the time fixed for such hearing.

> R E S O L U T I O N NO. 44732 DIRECTING NOTICE OF FILING OF ASSESSMENT AND OF THE TIME AND PLACE OF HEARING THEREOF.

RESOLVED, by the Common Council of the City of San Diego, California: That the City Clerk of said City be, and he is hereby, authorized and directed to give notice of the filing by the Superintendent of Streets of said City of his assessment No. 1114, made to cover the costs and expenses of the work done upon CAPPS STREET in said City, under Resolution of Intention No. 43335, adopted October 24, 1927, by said Council and also of the time and the place, to be therein fixed by said Clerk, when all persons interested in said work or assessment will be heard by said Common Council, by posting, mailing and publishing such noticein manner and form required by law, requiring all persons interested therein and feeling aggrieved thereby, to file in writing their appeals therefrom, prior to the day fixed for said hearing. Such notice shall be published twice in the EVENING THIBUNE, a newspaper published and circulated daily in said City (except Sunday) and hereby designated for that purpose. The first publication of such notice shall be not less than fifteen (15) days before the time fixed for such hearing.

> R E S O L U T I O N NO. 44733 DIRECTING NOTICE OF FILING OF ASSESSMENT AND OF THE TIME AND PLACE OF HEARNG THEREOF.

RESOLVED, by the Common Council of the City of San Diego, California: That the City Clerk of said City be, and he is hereby, authorized and directed to give notice of the filing by the Superintendent of Streets of said City of his assessment No.1115, made to cover the costs and expanses of the work done upon TRUMBULL STREET, HILL STREET, LEROY STREET and EVERGREEN STREET in said City, under Resolution of Intention No. 42446, adopted July 25, 1927, by said Council and also of the time and the place, to be therein fixed by said Clerk, when all persons interested in said work or assessment will be heard by said Common Council, by posting, mailing and publishing such notice in manner and form required by law, requiring all persons interested therein and feeling aggrieved thereby, to file in writing their appelas therefrom, prior to the day fixed for said hearing. Such notice shall be published twice in the EVENING TRIBUNE, a newspaper published and circulated daily in said City (except Sunday) and hereby designated for that purpose. The first publication of such notice shall be not less than fifteen (15) days before the time fixed for such hearing.

## RESOLUTION NO. 44734

DIRECTING NOTICE OF FILING OF ASSESSMENT AND OF THE TIME AND PLACE OF HEARING THEREOF.

RESOLVED, by the Common Council of the City of San Diego, California:

That the City Clerk of said City be, and he is hereby, authorized and directed to give notice of the filing by the Superintendent of Streets of said City of his assessment No. 1113, made to cover the costs and expenses of the work done upon MORENA BOULEVARD, LINDA AVENUE, GREENWOOD STREET, LINDA VISTA ROAD AND PUBLIC RIGHTS OF WAY in said City, under Resolution of Intention No. 41536, adopted May 2, 1927, by said Council and also of the time and the place, to be therein fixed by said Clerk, when all persons interested in said work or assessment will be heard by said Common Council, by posting, mailing and publishing such notice in manner and form required by law, requiring all persons interested therein and feeling aggrieved thereby, to file in writing their appeals therefrom, prior to the day fixed for said hearing. Such notice shall be published twice in the EVENING TRIBUNE, a news paper published and circulated daily in said City (except Sunday) and hereby designated for that purpose. The first publication of such notice shall be not less than fifteen (15) days before the time fixed for such hearing.

## RESOLUTION NO. 44735

BE IT RESOLVED by the Common Council of the City of San Diego, as follows: That the City Engineer is hereby directed to furnish this Common Council with plans, drawings, typical cross-sections and specifications for the paving of the north onehalf of the ALLEY IN BLOCK 184, UNIVERSITY HEIGHTS, in said City.

That said City Engineer is further direction to prepare a plat showing the exterior boundaries of the district of lands in said City to be affected and benefited by, and to be assessed to pay the costs and expenses of said improvement.  $\mathbf{R} \in \mathbf{S} \circ \mathbf{L} \cup \mathbf{T} \circ \mathbf{N} \circ \mathbf{N} \circ \mathbf{A} = \mathbf{A} +  

BE IT RESOLVED by the Common Council of the City of San Diego, as follows:

That the City Engineer is hereby directed to furnish this Common Council with plans, drawings, typical cross-sections and specifications for the paving of HERBERT STREET, between Cypress Avenue and Robinson Avenue, in said City.

That said City Engineer is further directed to prepare a plat showing the exterior boundaries of the district of lands in said City to be affected and benefited by, and to be assessed to pay the costs and expenses of said improvement.

## RESOLUTION NO. 44737

BE IT RESOLVED by the Common Council of the City of San Diego, as follows: That the City Engineer is hereby directed to furnish this Common Council with plans, drawings, typical cross-sections and specifications for the construction and installation of an ORNAMENTAL LIGHTING SYSTEM on the Streets of PLUMOSA PARK, in said City.

That said City Engineer is further directed to prepare a plat showing the exterior boundaries of the district of lands in said City to be affected and benefited by, and to be assessed to pay the costs and expenses of said improvement.

## RESOLUTION NO. 44738

BE IT RESOLVED by the Common Council of the City of San Diego, as follows: That the City Engineer is hereby directed to furnish the Common Council with a diagram of the property affected and benefited by the work and improvement on Paving Alabama Street, as particularly described in Resolution of Intention No. 43718 and to be assessed to pay the expenses thereof.

## RESOLUTION NO. 44739

BE IT RESOLVED by the common council of the City of San Diego, as follows: That the City Engineer is hereby directed to furnish the Common Council with a diagram of the property affected and benefited by the work and improvement on Paving Polk Avenue is particularly described in Resolution of Intention No. 43635 and to be assessed to pay the expenses thereof.

## RESOLUTION NO. 44740

BE IT RESOLVED by the Common Council of the City of San Diego, as follows: That the City Engineer is hereby directed to furnish the Common Council with a diagram of the property affected and benefited by the work and improvement on Paving Boundary Street, 33rd Street, et al., as particularly described in Resolution of Intention No. 43638 and to be assessed to pay the expenses thereof.

## RESOLUTION NO. 44741

BE IT RESOLVED by the Common Council of the City of San Diego, as follows: That the City Engineer is hereby directed to furnish the Common Council with a diagram of the property affected and benefited by the work and improvement on Paving E Street, as particularly described in Resolution of Intention No. 43636 and to be assessed to pay the expenses thereof.

## RESOLUTION NO. 44742

BE IT RESOLVED by the Common Council of the City of San Diego, as follows: That the City Engineer is hereby directed to furnish the Common Council with a diagram of the property affected and benefited by the work and improvement on Paving 36th Street, as particularly described in Resolution of Intention No. 43716 and to be assessed to pay the expenses thereof.

## RESOLUTION NO. 44743

BE IT RESOLVED by the Common Council of the City of San Diego, as follows: That the City Engineer is hereby directed to furnish the Common Council with a diagram of the property affected and benefited by the work and improvement on Paving Whittier Street, et al., as particularly described in Resolution of Intention No. 43398 and to be assessed to pay the expenses thereof.

RESOLUTION NO. 44744

BE IT RESOLVED by the Common Council of the City of San Diego, as follows:

That the Manager of Operation be and he is hereby instructed to do the following: (a) Replace the 15-mile speed limit sign which has been removed by parties unknown at the intersection of Herschel and Prospect Streets in La Jolla.

(b) Install a flasher signal at the intersection of Turquoise Street and La Jolla Boulevard at the turn near the viaduct.

(c) Install a flasher signal at the intersection of Morena Boulevard and Balboa Avenue.

(d) Increase the unloading zone in front of the Holland Hotel at 420 B Street to a total of 27 feet.

(e) Permit the Liberty Food Company to cut the curb for a distance of 50 feet on both the University Avenue and Arizona Street sides of its new market at the intersection of those thoroughfares.R

## RESOLUTION NO. 44745

BE IT RESOLVED by the Common Council 6f the City of San Diego, as follows: That the work authorized by Resolution No. 41501, heretofore performed, and now completed by Edwards, Wildey & Dixon Company, pursuant to the plans and specifications referred to in said Resolution, be, and the same is hereby accepted on behalf of the City of San Diego.

And the City Auditor of said City is hereby authorized and directed to honor requisitions for the payment of said work, in accordance with the contract between Edwards, Wildey & Dixon Company and the City of San Diego, on file in the Office of the City Clerk of said City under Document No. 200853.

BE IT RESOLVED by the Common Council of the City of San Diego, as follows: That the deed of Catherine F. Taylor, executed in favor of the City of San Diego, bearing date February 17, 1928, conveying to said City an easement and right of way for a public highway through, along and across a portion of the northeast quarter of the southeast quarter of Section 29, Township 12 South, Range 2 East, S.B.B. & M., be, and the said deed is hereby accepted on the conditions therein expressed;

And the City Clerk of said City is hereby authorized and directed to file the said deed of record in the Office of the County Recorder of San Diego County, California, together with a certified copy of this Resolution.

# RESOLUTION NO. 44747

REQUESTING THE COUNTY OF SAN DIEGO TO CONVEY TO THE CITY OF SAN DIEGO AN EASEMENT FOR WATER PIPE LINE IN AND ALONG COUNTY ROADS.

WHEREAS, it is the intentionian of the Common Council of the City of San Diego, California, to construct a water pipe line in the County of San Diego, State of California, a portion of which pipe line will necessarily be constructed in and along certain County Roads in the County of San Diego, State of California, now owned and possessed by the County of San Diego, State of California, NOW, THEREFORE,

BE IT RESOLVED by the Common Council of the City of San Diego, as follows:

That the Common Council of the City of San Diego be, and it is hereby authorized to petition the Board of Supervisors of the County of San Diego, State of California, for an easement and right of way for the construction of said water pipe line in, over and along certain County Roads in the County of San Diego, which said petition shall read as follows:

"To the Honorable, the Board of Supervisors

of the County of San Diego, State of California.

Gentlemen:

492

The Common Council of the City of San Diego hereby petition the Board of Supervisors of San Diego County, as follows:

That an easement be granted to the City of San Diego to lay, operate and maintain a water pipe line in and along certain County Highways and across certain County property described as follows:

Beginning at a point on the southerly side of the pavement on Woodside Avenue, in Lakeside, said point being on the line of the El Capitan Pipe Line as now constructed, and also said point being 10 feet easterly from the prolongation southerly of the westerly line of Benedict Avenue in the said town of Lakeside, thence northerly, parallel to and distant 10 feet easterly from the said westerly line of Benedict Avenue, 3000 feet more or less to a connection with present paved highway from Lakeside to Foster.

The pipe line proposed will be made of thirty-six inch Lock Bar Steel Pipe or equal, which is to be thoroughly dipped in a highgrade protective coating and then wrapped in another high grade protective coating; specifications of the method of protection having been hereto-fore furnished your Honorable Body. It is our belief that this protection will obviate for practically the life of the pipe the necessity of carrying on maintenance work.

It is our intention to provide protection against damage from any possible leakage in the County right-of-way by installing sub-surface gravel drains across the highway at low points in the pipe line. The greatest possible care will be maintained at all times to avoid interference with travel, or injury of any kind to the road.

The City, through the contractor and his sureties, will assume responsibility for any accidents or damage that might occur during the progress of this work.

A set of plans showing the location, profile and grade lines, will be filed with your Honorable Body in the immediate future.

Respectfully submitted

S. P. MCMULLEN THE CITY OF SAN DIEGO

: ~

- L. C. MAIRE
- E. H. DOWELL

## FRANK W. SEIFERT

Members of the Common Council of the City of San Diego."

Passed and adopted by the said Common Council of the said City of San Diego, California, this 5th day of March, 1928, by the following vote, to-wit: AYES-Councilmen Dowell, Maire, McMullen and Seifert NOES-None

ABSENT-Councilman Bruschi

#### HARRY C. CLARK

President of the Common Councilof the City of San Diego, California. I HEREBY CERTIFY that the above and foregoing Resolution was passed by the Common

Council of the said City of San Diego, at the time and by the vote, above stated. ALLEN H. WRIGHT City Clerk of the City of San Diego, California, and Ex-Officio Clerk of the Common Council of the City of San Diego. By CLARK M. FOOTE, JR., Deputy.

RESOLUTION NO. 44748

BE IT RESOLVED by the Common Council of the City of San Diego, as follows: That the City Auditor be, and he is hereby authorized and directed to issue to Max Orland, 2488 J Street, a free license to sell fruit and vegetables.

RESOLUTION NO. 44749

BE IT RESOLVED by the Common Council of the City of San Diego, as follows: That permission be, and it is hereby granted to Mrs. L. Tiernan, to build three bungalows on Lots 4 & 5, Block N, University Heights Sub. of P.L.1113.

That Ordinance No. 10275 of the Ordinances of the City of San Diego, entitled, "AN ORDINANCE INCORPORATING CERTAIN TERRITORY IN A ZONE IN THE CITY OF SAN DIEGO, CALIFORNIA, AS DEFINED BY ORDINANCE NO. 8924 OF THE ORDINANCES OF SAID CITY," adopted December 7th, 1925, and approved December 15th, 1925, insofar as the terms and provisions of said Ordinance relate to lots above mentioned, be, and the same is hereby suspended. R E S O L U T I O N NO. 44750

방학장 수는 그는 것은 귀구가 있는

BE IT RESOLVED by the Common Council of the City of San Diego, as follows: That Councilmen Virgilio Bruschi, Edward H. Dowell, Louis C. Maire, S. P. McMullen and Frank W. Seifert be, and they are hereby appointed members of the Board of Equalization for the City of San Diego for the year, 1928.

#### RESOLUTION NO. 44751

BE IT RESOLVED by the Common Council of the City of San Diego, as follows: That the City Engineer is hereby directed to furnish the Common Council with a diagram of the property affected and benefited by the work and improvement on Paving Jefferson Street, California Street, et al., as particularly described in Resolution of Intention No. 43785 and to be assessed to pay the expenses thereof.

#### RESOLUTION NO. 44752

BE IT RESOLVED by the Common Council of the City of San Diego, as follows: That the City Engineer is hereby directed to furnish the Common Council with a diagram of the property affected and benefited by the work and improvement on Paving Voltaire Street, Niagara Avenue, et al., as particularly described in Resolution of Intention No. 43715 and to be assessed to pay the expenses thereof.

#### RESOLUTION NO. 44753

WHEREAS, by reason of an error in the Office of the City Assessor of the City of San Diego, the Unnumbered Lot west of Lot 1, Block 27, Loma Alta No. 2, in said City, has been assessed for the years 1922, 1923, 1924, 1925 and 1926; and

WHEREAS, it appearing to this Common Council that said Unnumbered Lot west of Lot 1, Block 27, Loma Alta No. 2, has also been included in the assessment of the North 1/2 of the northeast 1/4 of the southeast 1/4 of Pueblo Lot 212, and that therefore said Unnumbered Lot west of Lot 1, Block 27, Loma Alta No. 2 has been assessed twice for the years 1922, 1923 1924, 1925 and 1926, and that said second assessments are unlawful and should be cannelled, NOW, THEREFORE,

BE IT RESOLVED by the Common Council of the City of San Diego, as follows:

That the second assessments for the years 1922, 1923, 1924, 1925 and 1926 on the Unnumbered Lot west of Lot 1, Block 27, Loma Alta No. 2, in the City of San Diego, be, and the same are hereby cancelled; and the City Tax Collector, City Auditor and City Clerk be, and they are hereby authorized and directed to cancel any record of any delinquency for the said years 1922, 1923, 1924, 1925 and 1926 appearing of record on file in the respective offices of said officers herein specified.

I Hereby approve the cancellation of the foregoing Assessments for the reasons hereinabove stated, this 3rd day of March, 1928.

JAS. E. O'KEEFE, City Attorney. By ARTHUR L. MUNDO, Deputy City Attorney.

Passed and adopted by the said Common Council of the said City of San Diego, California, this 5th day of March, 1928, by the following vote, to-wit: AYES-Councilmen Bruschi, Dowell, Maire, McMullen and Seifert NOES-None ABSENT-None

HARRY C. CLARK

President of the Common Council of the City of San Diego, California. I HEREBY CERTIFY that the above and foregoing Resolution was passed by the Common Council of the said City of San Diego, at the time and by the vote, above stated. ALLEN H. WRIGHT

(SEAL)

City Clerk of the City of San Diego, California, and Ex-Officio Clerk of the Common Council of the City of San Diego. By CLARK M. FOOTE, JR.,

Deputy.

RESOLUTION NO. 44754

BE IT RESOLVED by the Common Council of the City of San Diego, as follows: That the Board of Health be, and they are hereby authorized and directed to issue to P. W. Cromwell, 16th and K Streets, a free food handling permit for the year 1928.

RESOLUTION NO. 44755

BE IT RESOLVED by the Common Council of the City of San Diego, as follows:

That permission be, and it is hereby granted to the Chaupalgus Tribe No. 155, Order of Redmen, c/o M. S. Hazen, Room 11, Hill Block, to use an electric calliope on the Streets advertising the Wortham Shows, from March 1st to 10th, 1928. This permit is granted subject to Police regulation, and with the understanding that this calliope will be kept away from schools during school hours.

#### RESOLUTION NO. 44756

BE IT RESOLVED by the Common Council of the City of San Diego, as follows: That permission be, and it is hereby granted to Mr. Geo. A. Bane, c/o Colonial Apartment Hotel, to use wood windows and clear glass, instead of metal windows and wire glass, in the rear walls of Class A Apartment Hotel now under construction, as petitioned for under Document No. 220808. It is understood that this property is inside of the La Jolla Fire Limits.

## RESOLUTION NO. 44757

BE IT RESOLVED by the Common Council of the City of San Diego, as follows: That permission be, and it is hereby granted to the San Diego Automotive Association, c/o Bob Cavenagh, 230 W. B Street, to conduct their fourth annual Auto Show on Lower Broadway from March 17th to 24th, inclusive, in a tent as heretofore. Permission is also given to use their own electrical system as heretofore; all work to be in a safe condition and to be inspected by the Electrical Department.

BE IT RESOLVED by the Common Council of the City of San Diego, as follows: That Ordinance No. 8924 of the Ordinances of the City of San Diego, California, approved January 23, 1923, as amended by Ordinance No. 9383, approved, February 25, 1924, insofar as the terms and provisions of said Ordinance relate to lots 19 and 20, Block 103, University Heights, owned by A. C. Goeddel, be, and the same are hereby suspended. Permission is given to build out to the property line on the lots mentioned.

## RESOLUTION NO. 44759

BE IT RESOLVED by the Common Council of the City of San Diego, as follows: That the Provisions of Sections 22 and 23 of Ordinance No. 8924 of the Ordinances of the City of San Diego, California, approved January 23, 1923, as amended by Ordinance No. 9383, approved February 25, 1924, insofar as the terms and provisions of said Ordinance relate to the west 90 feet of Lots 21 to 24, Block 201, University Heights, owned by the Liberty Food Company, Inc., be and the same are hereby suspended. Permission is given to build to the property line on the Arizona Street facing of these lots.

## RESOLUTION NO. 44760

BE IT RESOLVED by the Common Council of the City of San Diego, as follows: That permission be, and it is hereby granted to the Liberty Food Company, Inc., to cut a 50 foot driveway in the curb on Arizona Street, and a fifty-foot driveway in the curb on University Avenue, to serve a Drive-In-Market to be constructed on the west 90 feet of Lots 21 to 24, Block 201, University Heights.

## RESOLUTION NO. 44761

BE IT RESOLVED by the Common Council of the City of San Diego, as follows: That a 25 foot parking space, instead of the 18 foot parking space now in force, be, and it is hereby established in front of the Holland Hotel, 420 B Street. That the Manager of Operation be, and he is hereby authorized and directed to mark the curb in conformity with this Resolution.

R E S O L U T I O N NO. 44762 BE IT RESOLVED by the Common Council of the City of San Diego, as follows: That all bids received under the date of February 17th, 1928, for furnishing trucks for the use of the Park Department, be, and the same are hereby rejected. The Furchasing Agent is hereby authorized and directed to readvertise for bids for six-cylinder trucks to be used by the Department mentioned.

## RESOLUTION NO. 44763

BE IT RESOLVED by the Common Council of the City of San Diego, as follows: That the Manager of Operation be, and he is hereby authorized and directed to halt tree planting in parkingson El Cajon Avenue, between Park Boulevard and Boundary Street for forty (40) days, commencing March 5th, 1928.

## R E S O L U T I O N NO. 44764

BE IT RESOLVED by the Common Council of the City of San Diego, as follows: That permission be, and it is hereby granted to R. M. Gregory, Street Superintendent, to attend the National Road Show in Los Angeles, beginning March 7th, 1928, and to incur not to exceed \$50.00 expense for the trip, to be paid out of the Operating Department Budget.

## RESOLUTION NO. 44765

BE IT RESOLVED by the Common Council of the City of San Diego, as follows: That George W. Eastlick be, and he is hereby appointed a Special Police Officer, without compensation, as recommended by the Chief of Police under Document No. 220674.

## RESOLUTION NO. 44766

BE IT RESOLVED by the Common Council of the City of San Diego, as follows: That John McClellan be, and he is hereby appointed a special Police Officer, withcompensation, as recommended by the Chief of Police in Document No. 220716.

## RESOLUTION NO. 44767

BE IT RESOLVED by the Common Council of the City of San Diego, as follows: That a majority of the members of the Common Council of the City of San Diego be, and they are hereby authorized to enter into a contract with H. Oliver Williams, for the clearing of all brush and trees from the Sutherland Reservoir Site, in the County of San Diego, State of California; provided, however, that said contract is executed by the said H. Oliver Williams within five (5) days from the date hereof.

## RESOLUTION NO. 44768

BE IT RESOLVED by the Common Council of the City of San Diego, as follows: That a majority of the members of the Common Council of the City of San Diego be, and they are hereby authorized to enter into an agreement with the San Diego and Arizona Railway Company, for the construction, maintenance and operation of a thirty-six inch steel pipe line for the conveyance of water, over and across the right of way of said San Diego and Arizona Railway Company, at or near Lakeside, in the County of San Diego, State of California.

#### RESOLUTION NO. 44769

BE IT RESOLVED by the Common Council of the City of San Diego, as follows:

That a majority of the members of the Common Council be, and they are hereby authorized and directed to enter into contract with W. Edward Shaw Company for the purchase of one five-passenger touring car, in accordance with the specifications referred to in said contract, and for the contract price therein set forth.

R E S O L U T I O N NO. 44770 RESOLUTION DIRECTING APPLICATION TO STATE BOARD OF HEALTH FOR PERMIT TO CONSTRUCT EXTENSION TO OLIVE STREET OUTFALL SEWER. BE IT RESOLVED by the Common Council of the City of San Diego, as follows: That pursuant and subject to the terms, conditions and provisions of the Public Health Act of the State of California, approved March 23, 1907, and all amendments thereto, application be made by the City of San Diego to the State Board of Health of the State of California for permit and authority to construct and maintain an outfall sewer pipe line extending westerly from the existing Olive Street outfall sewer line to the proposed U.S. Bulkhead and Pierhead Line, in the Bay of San Diego, said pipe line to extend approximately 1500 feet from the existing Olive Street out-fall sewer line, in accordance with the plans and specifications therefor. BE IT FURTHER RESOLVED, that Harry C. Clark, Mayor of said City of San Diego be, and he is hereby authorized and directed to cause the necessary data to be prepared and investigation to be made, and in the name of the said City of San Diego to sign and file such application with the said State Board of Health. Passed and adopted by the said Common Council of the said City of San Diego, California, this 5th day of March, 1928, by the following vote, to-wit: AYES-Councilmen Bruschi, Dowell, Maire, McMullen and Seifert NOES-None ABSENT-None HARRY C. CLARK President of the Common Council of the City of San Diego, California. I HEREBY CERTIFY that the above and foregoing Resolution was passed by the Common Council of the said City of San Diego, at the time and by the vote, above stated. ALLEN H. WRIGHT City Clerk of the City of San Diego, California, and Ex-Officio Clerk of the Common Council of the City of San Diego. (SEAL) By CLARK M. FOOTE, JR., Deputy. RESOLUTION NO. 44771 BE IT RESOLVED by the Common Council of the City of San Diego, as follows: That the Park Department be, and they are hereby requested to use available material to build guard fences along the most dangerous turns on the west side of Pershing Drive. RESOLUTION NO. 44772 BE IT RESOLVED by the Common Council of the City of San Diego, as follows: That the work of constructing the Normal Heights and Woolman Avenue Fire Stations, heretofore performed, be, and the same is hereby accepted, as recommended by the Purchasing Agent under Document No. 220836. RESOLUTION NO. 44773 BE IT RESOLVED by the Common Council of the City of San Diego, as follows: That the City Attorney be and he is hereby instructed to prepare an Ordinance which will allow the operating department to exceed, between this date and the time of fixing the tax rate and supplemental budget in May, more than one-twelfth of the budget salary item per month in order to provide for extra labor employed to take the place of those who may be on vacation. I HEREBY CERTIFY that the above and foregoing is a full, true and correct copy of Resolutions Nos. 44698, 44699, 44700, 44701, 44702, 44703, 44704, 44705, 44706, 44707, 44708, 44709, 44710, 44711, 44712, 44713, 44714, 44715, 44716, 44717, 44718, 44719, 44720, 44721, 44722, 44723, 44724, 44725, 44726, 44727, 44728, 44729, 44730, 44731, 44732, 44733, 44734, 44735, 44736, 44737, 44738, 44739, 44740, 44741, 44742, 44743, 44744, 44745, 44746, 44747, 44748, 44749, 44750, 44751, 44752, 44753, 44754, 44755, 44756, 44757, 44758, 44759, 44760, 44761, 44762, 44763, 44764, 44765, 44766, 44767, 44768, 44769, 44770, 44771, 44772, 44773,

ALLEN H. WRIGHT City Clerk of the City of San Diego, California.

By\_\_\_\_\_ Kelen M. Willig \_\_Deputy.

RESOLUTION NO. 44774

of the Resolutions of the City of San Diego, California as adopted by the Common Council

of said City on March, 51928.

Ene

BE IT RESOLVED by the Common Council of the City of San Diego, as follows: That paragraphs one (1) and two (2) of the recommendations of the Special Water Committee, contained in Document No. 220845, composed of Harry C. Clark, Mayory and Louis C. Maire, Councilman, appointed by Resolution No. 42313, adopted by the Common Council July 11th, 1927, be, and the said paragraphs: are hereby adopted; and

BE IT FURTHER RESOLVED, that Assistant Manager of Operation, J. W. Williams, in charge of water development; the consulting engineer firm of Quinton, Code and Hill; and Frank J. Bruha, Chief Deputy City Auditor, be, and they are hereby appointed a Committe with authorization to make such further recommendations as they may need by way of help in determining the facts required in said paragraphs herein above referred to; and

BE IT FURTHER RESOLVED, that this latter committee is authorized and directed to work in conjunction with the District representatives and the Special Water Committee representing the City of San Diego.

I HEREBY CERTIFY that the above and foregoing is a full, true and correct copy of Resolution Nol 44774 of the Resolutions of the City of San Diego, California, as adopted by the Common Council of said City on March 7, 1928.

By\_

ALLEN H. WRIGHT City Clerk of the City of San Diego, California.

Kelen m. Willia

Deputy.

•

· · · ·

ο

ji

. . · ,

7 . . .

.